# Distribution and preliminary conservation assessments of commonly used forest species in the Nepalese Himalayas

B. Adhikari<sup>1\*</sup>, C. A. Pendry<sup>1</sup>, I. E. Måren<sup>2</sup>, K. R. Bhattarai<sup>3,4</sup> and R. P. Chaudhary<sup>5</sup>

Balancing the trade-offs between biodiversity conservation and ecosystem service delivery is a colossal challenge in the areas of the globe with high productivity and high demand, such as in south Asia. In order to meet this challenge, we need enhanced knowledge of the species constituting these semi-natural systems. This paper reports the country-level preliminary conservation assessments for 153 woody plant species from the Middle Hills in central Nepal based on the IUCN criteria. Distribution maps and threat categories are provided for all species. Ten species are categorized as Near Threatened, two as Endangered and one as Vulnerable. Conservation assessments could not be completed for 24 species because of insufficient distribution data.

**Key words:** Species distribution, conservation assessments, forest species, Himalayas

In the global north, it is widely recognised that the conservation of semi-natural landscapes and their associated species are of paramount importance for the conservation of biodiversity, but these landscapes do not receive the same recognition in the global south. In south Asia, traditional semi-natural landscapes are still the backdrop for rural livelihoods, and cover large land areas. However, many of the region's traditional land uses are changing due to agricultural intensification or abandonment caused by socio-economic change (Sharma, 2016) in these tightly-linked social-ecological systems. Enhanced knowledge of the dynamics between land use and biodiversity will be critical for future successful biodiversity conservation and ecosystem service delivery. The shift towards a system's view where humans are seen as part of the system (Berkes, 2004; Folke, 2006; Sharma, 2016) will benefit both biodiversity conservation and ecosystem service delivery in Nepal and other countries in the region. A recent study on species diversity, forest structure, ecosystem services and forest management practices both in the community forests (CFs) and government managed forests (GMFs) at Panchase, situated towards the west of Pokhara (Måren et al., 2013) found that the CFs had greater species diversity and less degradation than the GMFs, which in practice acts as a resource which is open for unrestricted exploitation by all. The community forest user groups (CFUGs) at Panchase manage their forests so as to improve their condition by removing undesirable species in favour of the growth of the species with high value for fuel, fodder, fibre and medicine. However, it is not clear whether greater species diversity has any relationship with the numbers of rare species growing in the forest. Nepal's flora is believed to comprise around 7,000 species of flowering plants (Press et. al., 2000; Watson et al., 2011; Miehe et al., 2015), but only few of its species have been evaluated for their conservation status. The distribution data which are used to generate conservation assessments is derived primarily from herbarium specimens (Rich and Lewis, 1999; Antonovics et al., 2003), but these collections are very unevenly spread across Nepal (Watson et al., 2011), so the distribution patterns of most species are inadequately known.

In this study, we examined six locations in central Nepal, the three of which are within the Protected Areas (National Parks or Conservation Areas) and the rest three are outside the Protected Areas, in order to further examine the effects of different legal frameworks on maintenance of forest biodiversity. This paper reports the preliminary conservation assessments for all the species found in this study.

#### Materials and methods

<sup>&</sup>lt;sup>1</sup>Royal Botanic Garden Edinburgh, 20a Inverlieth Row, Edinburgh, EH3 5LR, Scotland UK. E-mail: B.Adhikari@rbge.ac.uk

<sup>&</sup>lt;sup>2</sup>Arboretum and Botanical Gardens, the University Museum, University of Bergen, Allegt. 41, 5006 Bergen, Norway

<sup>&</sup>lt;sup>3</sup> Sheridan Davis Campus, 7899 McLaughlin Rd, Brampton, ON L6Y 5H9, Canada

<sup>&</sup>lt;sup>4</sup> Himalayan Resource & Development Center, GPO Box 7426, Kathmandu, Nepal

<sup>&</sup>lt;sup>5</sup> Research Centre for Applied Science and Technology (RECAST), Tribhuvan University, Kirtipur, Kathmandu, Nepal

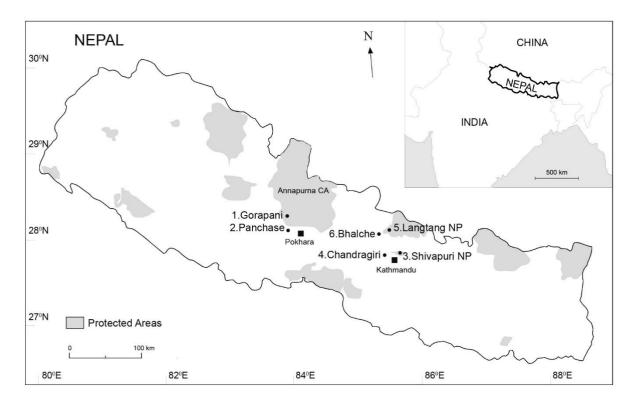
#### **Study sites**

Three forested areas in central Nepal ere studied, each with a study site within the protected area (National Park or Conservation Area) and an equivalent study site outside the protected area. These areas were Annapurna (Ghorepani inside the Annapurna Conservation Area and Panchase outside the protected area), the Kathmandu Valley (Shivapuri-Nagarjun National Park inside and Chandragiri outside the protected area) and Langtang (Langtang National Park inside and Bhalche outside the protected area) (see Figure 1). The study was conducted in the pre-monsoon season from February to June, 2010. Both the CFs and the GMFs (excluding plantations) were sampled using stratified random sampling. Sample plots of 10m×10m size were laid out across the study sites with similar the biophysical factors and elevation (see Måren *et al.* 2013 for further details). In each study site, equal numbers of plots (180) were sampled, totalling 540 plots in the three regions (six sites). Results from pH and loss on ignition (LOI) analyses indicated only small differences in the soil conditions of the sites and the regions.

In the mid-hills, Oak-Laurel forests are situated at higher elevations while the mixed *Schima-Castanopsis* forests are found at lower elevations. These forests differ considerably in their floristic composition and ecology (Dobremez, 1976). *Quercus semecarpifolia* Sm. is the dominant tree species in the Oak-Laurel forests with the species of laurel such as *Lindera pulcherrima* (Nees) Hook. f., *Neolitsea pallens* (D.Don) Momiy. & H. Hara ex H. Hara, *Machilus duthiei* King ex Hook. f. and *Machilus odoratissima* Nees. The Schima-Castanopsis forests are dominated by *Schima wallichii* (DC.) Korth., *Castanopsis indica* (Roxb.) Miq. and *Castanopsis tribuloides* (Sm.) A.DC.

Other species which are also commonly found in the mid-hill forests include several species of *Rhododendron*, *Acer* spp., *Prunus* spp., *Quercus glauca* Thunb., *Quercus lamellosa* Sm., *Quercus lanata* Sm., *Lyonia ovalifolia* (Wall.) Drude, *Eurya acuminate* DC., *Ilex dipyrena* Wall., *Symplocos ramosissima* Wall. ex G. Don and *Daphniphylum himalense* (Benth.) Mull. Arg. *Pinus wallichiana* A. B. Jacks. is found at the higher elevations while *Pinus roxburghii* Sarg. is noticed at the lower altitudes.

The less commonly occurring species include *Magnolia doltsopa* (Buch.-Ham. ex DC.) Figlar, *Taxus wallichiana* Zucc., *Edgeworthia gardneri* (Wall.) Meisn.etc. These forests are home to a number of important species of wildlife such as Himalayan black bear (*Ursus thibetanus*), tiger (*Panthera tigris*), Indian muntjak (*Muntiacus muntjak*), common leopard (*Panthera pardus*), jackal (*Canis aureus*) and several species of bats (Aryal and Dhungel, 2009; Miehe *et al.*, 2015).



**Figure 1:** Map showing the localities of the six study sites within the three regions in central Nepal, the Himalayas.

#### **Calculation of conservation assessments**

The herbaria at the Royal Botanic Garden Edinburgh Herbarium (E), the Natural History Museum London (BM) and the National Herbarium and Plant Laboratories, Kathmandu (KATH) were consulted for specimens of the 153 woody species recorded during the study. All the specimens were photographed and data-based in the 'Padme database', which is used to manage all information for the Flora of Nepal project. Altogether, 4,374 herbarium specimens (1,927 specimens recorded from the E, 1,239 specimens from the BM and 1,208 from the KATH) together with the occurrence-records in the present study and unvouchered field records of the occurrences of the unambiguously identified common species in the 'Padme database' were used for the assessments. In addition to this, the distributions of species in the neighbour countries were also taken into consideration while assigning the categories. The assessments were based mostly on criteria B and A of the IUCN Categories and the criteria using extent of occurrence (EOO) and area of occupancy (AOO) plus evidence (or inferring) of decline in the habitat (IUCN, 2016). Species which are very close to qualifying or likely to qualify for a threatened category (critically endangered, endangered or vulnerable) in the near future were categorised as Near Threatened (NT). Evidence of population size and/or reduction was, generally, not available. The EOO was calculated using GeoCAT (Bachman *et al.* 2011; http://geocat.kew.org/) while the AOO using a facility in the 'Padme database'.

#### Results and discussion

One hundred and fifty-three woody plant species were recorded from the six study sites, comprising 80 species of trees, 48 shrubs and 25 woody climbers (see Annex I attached at the back). The highest species richness of trees and climbers were recorded at the Annapurna sites (trees 53; climbers 21), followed by the Kathmandu Valley (trees 44; climbers 18) and the Langtang sites (trees 26; climbers 11). There was a greater diversity of shrubs in the Kathmandu sites (30) and the Annapurna sites (30) followed by the Langtang sites (16). The most commonly recorded family was Rosaceae (26 species) followed by Lauraceae (9 species), Fagaceae and Ericaceae (both 7 species).

#### Preliminary conservation assessment

Two species, *Taxus wallichiana* Zucc. and *Hoya edenii* King ex Hook. f. were categorised as 'Endangered' (EN), one species, *Hypericum cordifolium* Choisy as' Vulnerable' (VU), ten species as 'Near Threatened' (NT) and 116 species as 'Least Concern' (LS). There were insufficient data to calculate conservation assessments for 24 species, and so those species were categorised as 'Data Deficient' (DD, see Table 1). The complete list of the species (trees, shrubs and climbers) found in the study sites along with their preliminary conservation assessments is presented in Annex I.

Table 1: Preliminary conservation assessments based on the IUCN criteria for 153woody plant species recorded at the Ghorepani, Panchase, Shivapuri, Chandragiri, Langtang and Bhalche sites in central Nepal

Data Deficient	Least Concern (LC)	Near Threatened	Vulnerable (VU)	Endangered (EN)	Critically Endangered
<b>(DD)</b>		(NT)			(CE)
24	116	10	1	2	0

**Tree species**: Among the 80 species of trees, seven were categorised as 'Near Threatened' (NT) based on the IUCN criteria; the species being *Abies spectabilis* (D.Don) Mirb., *Acer caudatum* Wall., *Aesculus indica* (Colebr. ex Cambess.) Hook., *Camellia kissi* Wall., *Eriobotrya elliptica* Lindl., *Euonymus pendulus* Wall. and *Litsea doshia* (D.Don) Kosterm. *Taxus wallichiana* is the only tree species listed as 'EN' (A2 a, c, d). The population of this species is decreasing at an alarming rate because of commercial demand (Liu *et al.*, 2011; Poudel *et al.*, 2012; Gajurel *et al.*, 2013), and it has been listed in the CITES Appendix 2 since 1995. Fifty eight species were fairly well distributed, and were categorized as 'LC' while 14 species were placed under 'DD'.

**Shrubs:** One species, *Hypericum cordifolium* Choisy was recorded as 'VU' (B1 a, b). Three species, *Daphne bholua* Buch.-Ham. ex D.Don, *Daphne papyracea* Wall. ex Steud. and *Edgeworthia gardneri* (Wall.) Meisn. were recorded as 'NT' while thirty-seven species fell into 'LC' category, and seven were categorized as 'DD'.

**Climbers**: One species, *Hoya edenii* King ex Hook. f. was assessed as 'EN', (B1 a, b) while 21were recorded as 'LC', and three were categorized as 'DD'.

#### **Conclusion**

This study clearly reflects the limitations of the data which are currently available. Almost 15% of the species were classified as 'Data Deficient' as their distributions were too poorly known to confidently assign them to any category. Several of these species have very limited distributions, and are known only from a few specimens, and so it is quite possible that a significant number of them are actually under threat of depletion or extinction. Looking at the maps of some of the common species, such as *Pinus roxburghii* and *P. Wallichiana* (see Annex II), it is evident that these species are certainly under-recorded andthe dataset is insufficient to make accurate conservation assessments for these species. Clearly, more distribution records are needed before we can be certain of the conservation status of these commonly occurring and widely utilized Nepalese woody plants.

Many natural resource systems, here exemplified by forests, fall under collective management or are subject to use by multiple individuals, often for a variety of purposes (Poteete and Ostrom, 2004). Sustaining these resources in the face of economic and demographic pressures depends upon an array of interdependent components including legislation and local engagement. In order to facilitate evidence-based natural resource management, we need to enhance our knowledge regarding the species richness, composition and dynamics of these systems. Pandey (2007) found comparatively higher species richness in the community forests than in the national parks and government forests he investigated, and in the sacred groves of the Western Ghats of India. Bhagwat *et al.* (2005) found informal protection traditions to contribute to successful biodiversity conservation. We see similar trends in some of our material; however, we cannot see this as an overriding trend for the dataset as a whole. In other words, these dynamics within social-ecological systems are context-dependent which call for enhanced knowledge in order to manage both ecosystem service delivery to the local people, and contribute to biodiversity conservation.

#### Acknowledgements

We would like to thank Mr. Bishnu Chapagain, Mr. Ashok Chaudhary, Mr. Kuber Bhatta, Mr. Rupesh Gurung, Ms. Lila Sharma, Ms. Asha Suwal, Mr. Rajesh Shrestha and Ms. Keith McInturff for their assistance in our fieldwork. We are thankful to all the villagers who helped us in our fieldwork. We acknowledge Machhapuchhre Development Organisation (MDO) and Ms. Bashuda Gurung for providing insightful information on the Panchase area. We are grateful to the Norwegian Research Council (190153/V10) and Grolle Olsens Legat for their financial support to accomplish this study.

#### References

- Antonovics, J., Hood, M.E., Thrall, P.H., Abrams, J.Y.and Duthie, G.M. 2003. Herbarium studies on the distribution of anther-smut fungus (*Microbotryum violaceum*) and *Silene* species (Caryophyllaceae) in the eastern United States. *American Journal of Botany* **90:** 1522–1531. doi:10.3732/ajb.90.10.1522 accessed on June 14, 2016.
- Aryal, A. and Dhungel, S.K. 2009. Species diversity and distribution of bats in Panchase region of Nepal. *Tigerpaper* **36 (2):** 14–18
- Bachman, S., Moat, J., Hill, A.W., de la Torre, J. and Scott, B. 2011. Supporting Red List threat assessments with GeoCAT: geospatial conservation assessment tool. *ZooKeys* **150:** 117–126. http://dx.doi.org/10.3897/zookeys.150.2109 accessed on June 14, 2016.
- Berkes, F. 2004. Rethinking community-based conservation. Conservation Biology 18 (3): 621–630.
- Bhagwat, S.A., Kushalappa, C.G., Williams, P.H. and Brown, N.D. 2005. The role of informal protected areas in maintaining biodiversity in the Western Ghats of India. *Ecology and Society* **10:** 8.
- Dobremez, J. F. 1976. Le Nepal: Ecologieet Biogeographie. Centre National de la Recherche Scientifique, Paris.
- Folke, C. 2006. Resilience: The emergence of a perspective forsocial-ecological systems analyses. *Global Environmental Change* **16:** 253–267.
- Gajurel, J. P., Cornejo, C., Werth, S., Shrestha, K. K. and Scheidegger, C. 2013. Development and characterization of microsatellite loci in the endangered species *Taxus wallichiana* (Taxaceae). *Applications in Plant Sciences* **1** (3): 1200281. http://doi.org/10.3732/apps.1200281 accessed on July 18, 2016.
- IUCN. 2016. Guidelines for Using the IUCN Red List Categories and Criteria, Version 12. Prepared by the Standards and Petitions Subcommittee, The International Union for Conservation of Nature. http://www.iucnredlist.org/documents/RedListGuidelines.pdf accessed on December 14, 2016.
- Liu J., Gao, L.M., Li, D.Z., Zhang, D.Q. and Moller, M. 2011. Cross-species amplification and development of new microsatellite loci for *Taxus wallichiana* (Taxaceae). *American Journal of Botany* **98:** e70–e73.
- Måren, I., Bhattarai, K.R. and Chaudhary, R.P. 2013. Forest ecosystem services and biodiversity in contrasting Himalayan forest management systems Environmental Conservation, published online doi:10.1017/S0376892913000258 accessed on October 15, 2016.
- Miehe, G., Pendry, C.A. and Chaudhary, R. 2015. Nepal: An introduction to the natural history, ecology, and human environment of the Himalayas. Edinburgh: Royal Botanic Garden Edinburgh.
- Pandey, S.S. 2007. Tree species diversity in existing community-based forest management systems in central mid-hills of Nepal. Uppsala, Sweden: Swedish Biodiversity Centre. Swedish University of Agricultural Sciences.
- Poteete, A. R. and Ostrom, E. 2004. Heterogeneity, Group Size and Collective Action: The Role of Institutions in Forest Management. *Development and Change* **35:** 435–461. doi:10.1111/j.1467-7660.2004.00360.x accessed on January 9, 2017.
- Poudel, R.C., Möller, M., Gao, L.M., Ahrends, A., Baral, S.R., Liu, J., Thomas, P. and Li, D.Z. 2012. Using Morphological, Molecular and Climatic Data to Delimitate Yews along the Hindu Kush-Himalaya and Adjacent Regions. *PLoS ONE* **7** (**10**): e46873.
  - doi: 10.1371/journal.pone.0046873 accessed on December 16, 2016
- Press, J. R., Shrestha, K. K. and Sutton, D. A. 2000. **Annotated Checklist of the Flowering Plants of Nepal**. London: The Natural History Museum.
- Rich, T.C.G. and Lewis, J. 1999.Use of herbarium material for mapping the distribution of *Erophila* (Brassicaceae) taxa sensu Filfilan and Elkington in Britain and Ireland. *Watsonia* 22: 377–385.
- Sharma, L.N. 2016. The disturbance-diversity relationship: integrating biodiversity conservation and resource management in anthropogenic landscapes. PhD Thesis, Department of Biology, University of Bergen, Norway.

Annex I. List of the species recorded in the Annapurna (A) Region (Panchase and Ghorepani), the Kathmandu (K) Valley Region (Chandragiri and Shivapuri) and the Langtang (L) Region (Bhalche and Langtang], and their preliminary conservation assessment

S N	Scientific name	Family	R	Recorded from		P. Con. Asses.
			A	K	L	
	TREES					
1	Abies spectabilis (D.Don) Mirb	Pinaceae	✓			Near Threatened (NT)
2 3	Acer caesium Wall. ex Brandis Acer campbellii Hook. f. & Thomson ex	Sapindaceae	✓		,	Data Deficient (DD)
4	Hiern	Sapindaceae	,		✓	Least Concern (LC)
4	Acer caudatum Wall.	Sapindaceae	<b>√</b>			Near Threatened (NT)
5	Acer sterculiaceum Wall.	Sapindaceae	<b>√</b>			Least Concern (LC)
6	Actinodaphne angustifolia Nees	Lauraceae	<b>√</b>			Data Deficient (DD)
7 8	Actinodaphne sikkimensis Meisn. Aesculus indica (Colebr. ex Cambess.) Hook	Lauraceae Sapindaceae	✓			Data Deficient (DD)  Near Threatened (NT)
9	Alnus nepalensis D.Don	Betulaceae	· ✓			Least Concern (LC)
10	Benthamidia capitata (Wall.) H. Hara	Cornaceae	•		✓	Least Concern (LC)
11	Betula alnoides BuchHam. ex D.Don	Betulaceae	✓	<b>√</b>	· ✓	Data Deficient (DD)
12	Camellia kissi Wall.	Theaceae	✓	✓		Near Threatened (NT)
13	Carpinus viminea Lindl.	Betulaceae		<b>√</b>		Least Concern (LC)
14	Castanopsis tribuloides (Sm.) A.DC.	Fagaceae		✓		Least Concern (LC)
15	Cotoneaster frigidus Wall. exLindl.	Rosaceae		·	✓	Least Concern (LC)
16	Daphniphyllum himalense (Benth.) Mull. Arg.	Daphniphyllaceae	<b>√</b>	<b>√</b>	<ul><li>✓</li></ul>	Least Concern (LC)
17	Deutzia staminea R. Br. ex Wall.	Hydrangeaceae	✓			Least Concern (LC)
18	Dodecadenia grandiflora Nees	Lauraceae	✓	✓		Least Concern (LC)
19	Elaeagnus parvifolia Wall. ex Royle	Elaeagnaceae	✓	✓	✓	Least Concern (LC)
20	Eriobotrya dubia (Lindl.) Decne.	Rosaceae		✓	✓	Data Deficient (DD)
21	Eriobotrya elliptica Lindl.	Rosaceae			✓	Near Threatened (NT)
22	Euonymus pendulus Wall.	Celestraceae		✓	✓	Near Threatened (NT)
23	Eurya acuminate DC.	Pentaphylacaceae	✓	✓	✓	Least Concern (LC)
24	Euryacer asifolia (D.Don) Kobuski	Pentaphylacaceae	✓	✓		Least Concern (LC)
25	Ficus neriifolia Sm.	Moraceae		✓	✓	Least Concern (LC)
26	Ficus pumila L.	Moraceae	✓			Data Deficient (DD)
27	Fraxinus floribund Wall.	Oleaceae	✓			Least Concern (LC)
28	Garuga pinnata Roxb.	Burseraceae		✓		Data Deficient (DD)
29	Hydrangea heteromalla D.Don	Hydrangeaceae			✓	Least Concern (LC)
30	Ilex dipyrena Wall.	Aquifoliaceae	✓	✓	✓	Least Concern (LC)
31	Juglans regia L.	Juglandaceae	✓			Least Concern (LC)
32	Leucosceptrum canum Sm.	Lamiaceae			✓	Least Concern (LC)
33	Ligustrum confusum Decne.	Oleaceae	✓	✓		Data Deficient (DD)
34	Lindera pulcherrima (Nees) Hook. f.	Lauraceae	✓	$\checkmark$	✓	Least Concern (LC)
35	Litsea doshia (D.Don) Kosterm.	Lauraceae		$\checkmark$	✓	Near Threatened (NT)
36	Lyonia ovalifolia (Wall.) Drude	Ericaceae	✓	$\checkmark$	✓	Least Concern (LC)
37	Lyonia villosa (Hook. f.) HandMazz.	Ericaceae		✓		Least Concern (LC)
38	Macaranga pustulata King ex Hook. f.	Euphorbiaceae	✓			Least Concern (LC)
39	Machilus clarkeana King ex Hook. f.	Lauraceae	✓			Data Deficient (DD)
40	Machilus duthiei King ex Hook. f.	Lauraceae	✓	✓	✓	Least Concern (LC)
41	Machilus odoratissima Nees	Lauraceae	✓	$\checkmark$		Least Concern (LC)

42	Magnolia doltsopa (BuchHam. ex DC.) Figlar	Magnoliaceae	✓	✓		Data Deficient (DD)
43	Maytenus rufa (Wall.) H. Hara	Celastraceae		✓		Least Concern (LC)
44	Myrica esculenta BuchHam. ex D.Don	Myricaceae	$\checkmark$	✓	✓	Least Concern (LC)
45 46	Myrsine semiserrata Wall. Neolitsea pallens (D.Don) Momiy. & H.	Primulaceae	✓	✓	✓	Least Concern (LC)
	Hara ex H. Hara	Lauraceae	$\checkmark$	✓	✓	Least Concern (LC)
47	Osmanthus fragrans Lour.	Oleaceae	$\checkmark$			Data Deficient (DD)
48	Photinia integrifolia Lindl.	Rosaceae		✓		Least Concern (LC)
49	Pieris formosa (Wall.) D.Don	Ericaceae	$\checkmark$	✓	✓	Least Concern (LC)
50	Pinus roxburghii Sarg.	Pinaceae	$\checkmark$	✓		Least Concern (LC)
51	Pinus wallichiana A.B.Jacks.	Pinaceae		✓		Least Concern (LC)
52	Prunus cerasoides D.Don	Rosaceae	$\checkmark$	✓	✓	Least Concern (LC)
53	Prunus cornuta (Wall. ex Royle) Steud.	Rosaceae	$\checkmark$			Least Concern (LC)
54	Prunus napaulensis (Ser.) Steud.	Rosaceae	$\checkmark$			Data Deficient (DD)
55	Prunus rufa Hook. f.	Rosaceae		✓		Least Concern (LC)
56	Prunus undulata BuchHam. ex D.Don	Rosaceae	$\checkmark$			Least Concern (LC)
57	Pyrularia edulis (Wall. ex Roxb.) DC.	Santalaceae	$\checkmark$		✓	Least Concern (LC)
58	Pyrus pashia BuchHam. ex D.Don	Rosaceae	$\checkmark$		$\checkmark$	Least Concern (LC)
59	Quercus glauca Thunb.	Fagaceae		✓	$\checkmark$	Least Concern (LC)
60	Quercus lamellosa Sm.	Fagaceae	$\checkmark$	$\checkmark$	$\checkmark$	Data Deficient (DD)
61	Quercus lanata Sm.	Fagaceae		✓	✓	Least Concern (LC)
62	Quercus semecarpifolia Sm.	Fagaceae	$\checkmark$	✓	✓	Least Concern (LC)
63	Rhamnus purpureus Edgew.	Rhamnaceae	$\checkmark$			Least Concern (LC)
64	Rhododendron arboretum Sm.	Ericaceae	$\checkmark$	✓	✓	Least Concern (LC)
65	Rhododendron barbatum Wall. ex G. Don	Ericaceae	$\checkmark$			Least Concern (LC)
66	Rhododendron campanulatum D.Don	Ericaceae	$\checkmark$			Least Concern (LC)
67	Rhus javanica Miller	Anacardiaceae			✓	Least Concern (LC)
68	Rhus succedanea L.	Anacardiaceae	$\checkmark$	✓		Least Concern (LC)
69	Salix obscura Andersson	Salicaceae	$\checkmark$			Data Deficient (DD)
70	Saurauia napaulensis DC.	Actinidiaceae		✓		Least Concern (LC)
71	Schima wallichii (DC.) Korth.	Theaceae		✓		Least Concern (LC)
72	Skimmia arborescens T. Anderson ex Gamble	Rutaceae		✓		Least Concern (LC)
73	Sorbus vestita (Wall. ex G.Don) Lodd.	Rosaceae	✓		✓	Least Concern (LC)
74	Symplocos ramosissima Wall. ex G.Don	Symplocaceae	✓	✓	✓	Least Concern (LC)
75	Symplocos theifolia D.Don	Symplocaceae	✓	✓		Least Concern (LC)
76	Taxu swallichiana Zucc.	Taxaceae	✓			Endangered (EN)
77	Tsuga dumosa (D.Don) Eichler	Pinaceae	✓			Least Concern (LC)
78	Viburnum erubescens Wall. ex DC.	Adoxaceae	✓	✓	✓	Least Concern (LC)
79	Viburnum grandiflorum Wall. ex DC.	Adoxaceae			✓	Least Concern (LC)
80	Zizyphus incurva Roxb.	Rhamnaceae		✓	✓	Least Concern (LC)
	SHRUBS/BUSHES					
4						
1	Eleutherococcus cissifolius (Griff. ex Seem.) Harms	Araliaceae	✓	✓		Least Concern (LC)
2	Arundinaria maling Gamble	Poaceae	✓	✓		Data Deficient (DD)
3	Berberis aristata DC.	Berberidaceae	✓	✓	✓	Least Concern (LC)
4	Berberis asiatica Roxb. ex DC.	Berberidaceae	✓	✓		Least Concern (LC)
5	Berberis insignis Hook. f. & Thomson	Berberidaceae		✓		Least Concern (LC)
6	Berberis napaulensis (DC.) Laferr.	Berberidaceae	$\checkmark$	✓	$\checkmark$	Least Concern (LC)
7	Berberis wallichiana DC.	Berberidaceae	$\checkmark$			Least Concern (LC)
Q						

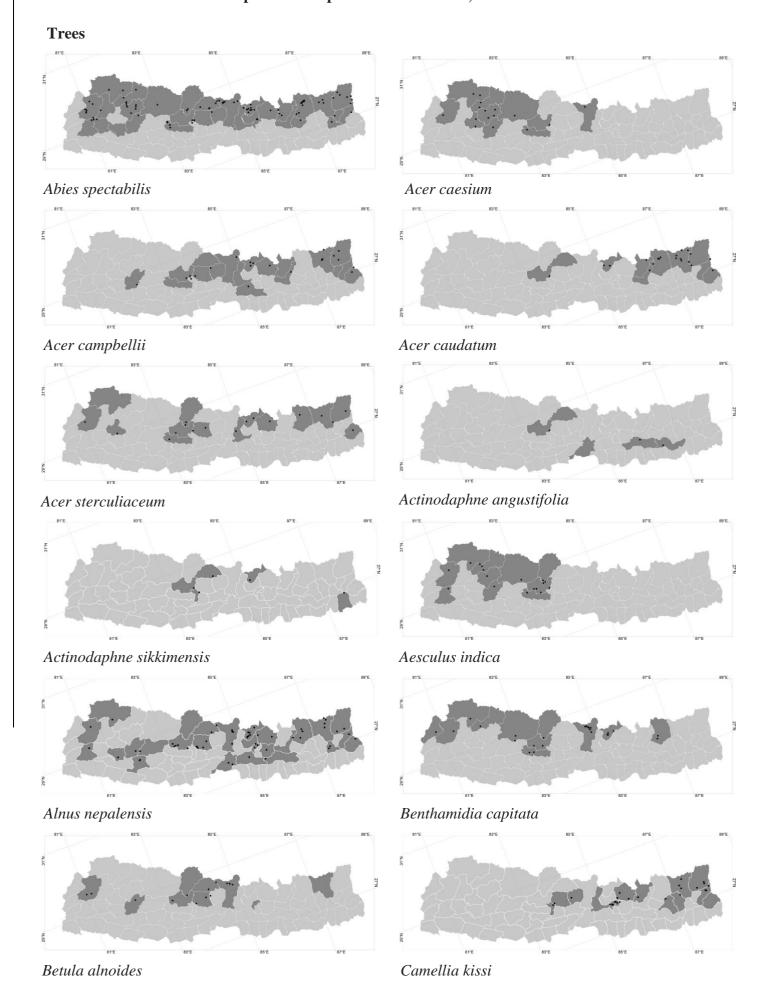
Least Concern (LC)


Boenninghausenia albiflora (Hook.) Rchb. Rutaceae

	ex Meisn.					
9	Colebrookea oppositifolia Sm.	Lamiaceae		✓		Least Concern (LC)
10	Colquhounia coccinea Wall.	Lamiaceae		✓		Least Concern (LC)
11	Cotoneaster acuminatus Lindl.	Rosaceae	$\checkmark$	✓		Least Concern (LC)
12	Cotoneaster microphyllus Wall. ex Lindl.	Rosaceae	✓	✓		Least Concern (LC)
13	Daphne bholua BuchHam. ex D.Don	Thymelaeaceae	✓	✓	✓	Near threatened (NT)
14	Daphne papyracea Wall. ex Steud.	Thymelaeaceae	✓	$\checkmark$		Near threatened (NT)
15	Desmodium elegans DC.	Leguminosae		✓		Least Concern (LC)
16	Desmodium multiflorum DC.	Leguminosae		✓		Least Concern (LC)
17	Drepanostachyum falcatum (Nees) Keng f.	Poaceae	✓			Data Deficient (DD)
18	Edgeworthia gardneri (Wall.) Meisn.	Thymelaeaceae			✓	Near threatened (NT)
19	Gaultheria fragrantissima Wall.	Ericaceae		✓	✓	Least Concern (LC)
20	Hypericum cordifolium Choisy	Hypericaceae		✓		Vulnerable (VU)
21	Hypericum hookeranum Wight&Arn.	Hypericaceae	✓	✓	✓	Least Concern (LC)
22	Indigofera heterantha Wall. ex Brandis	Leguminosae		✓	✓	Least Concern (LC)
23	Inula cappa (BuchHam. ex D.Don) DC.	Compositae		✓		Least Concern (LC)
24	Lonicera ligustrina Wall.	Caprifoliaceae	$\checkmark$			Data Deficient (DD)
25	Maesa chisia BuchHam. ex D.Don	Primulaceae	$\checkmark$			Least Concern (LC)
26	Mussa endatreutleri Stapf	Rubiaceae	✓			Least Concern (LC)
27	Neillia rubiflora D.Don	Rosaceae	✓			Least Concern (LC)
28	Phyllanthus clarkei Hook. f.	Euphorbiaceae	,	✓	✓	Least Concern (LC)
29	Piptanthus nepalensis (Hook.) D.Don	Leguminosae	<b>√</b>			Least Concern (LC)
30 31	Prinsepia utilis Royle Randia tetrasperma (Roxb.) Benth. & Hook. f. ex Brandis	Rosaceae Rubiaceae	✓ ✓	<b>√</b>		Least Concern (LC) Least Concern (LC)
32	Ribesacum inatum Wall. ex G. Don	Grossulariaceae	✓			Least Concern (LC)
33	Rosa brunonii Lindl.	Rosaceae	✓		✓	Least Concern (LC)
34	Rosa macrophylla Lindl.	Rosaceae	✓			Least Concern (LC)
35	Rosa sericea Lindl.	Rosaceae			✓	Least Concern (LC)
36	Rubus calycinus Wall. ex D.Don	Rosaceae				Least Concern (LC)
37	Rubus ellipticus Sm.	Rosaceae	✓	✓	✓	Data Deficient (DD)
38	Rubus pentagonus Wall. ex Focke	Rosaceae	✓			Least Concern (LC)
39	Rubus sumatranus Miq.	Rosaceae		✓		Data Deficient (DD)
40	Sarcococca saligna (D.Don) Mull. Arg.	Buxaceae	✓	✓		Data Deficient (DD)
41	Sarcococca wallichii Stapf	Buxaceae	$\checkmark$	✓		Least Concern (LC)
42	Spiraea canescens D.Don	Rosaceae			✓	Data Deficient (DD)
43	Swidao blonga (Wall.) Sojak	Cornaceae	$\checkmark$			Least Concern (LC)
44	Viburnum cylindricum BuchHam. ex D.Don	Sambucaceae		✓	✓	Least Concern (LC)
45	Viburnum mullaha BuchHam. ex D.Don	Sambucaceae		·	·	Least Concern (LC)
46	Wikstroemia canescens Meisn.	Thymelaeaceae		·	•	Least Concern (LC)
47	Zanthoxylum armatum DC.	Rutaceae	✓	✓	✓	Least Concern (LC)
48	Zanthoxylum oxyphyllum Edgew.	Rutaceae	✓	✓	✓	Least Concern (LC)
	WOODY CLIMBERS					
1	Ampelocissus rugosa (Wall.) Planch.	Vitaceae		✓		Least Concern (LC)
1 2	Aristolochia griffithii Hook. f. & Thoms. Ex Duch.	Aristolochiaceae	✓	<b>∨</b>	<b>√</b>	Least Concern (LC)
3	Ceropegia longifolia Wall.	Apocyanaceae	✓	✓	✓	Data Deficient (DD)
4	Cissampelos pareira L.	Menispermaceae			✓	Least Concern (LC)
5	Clematis connata DC.	Ranunculaceae	✓			Least Concern (LC)
6	Clematis montana BuchHam. ex DC.	Ranunculaceae	✓			Least Concern (LC)
7	Cochlianthus gracilis Benth.	Leguminoceae	✓			Data Deficient (DD)
8	Euonymus echinatus Wall.	Celastraceae	✓	✓		Least Concern (LC)


9	Hedera nepalensis K.Koch	Araliaceae	✓	✓	✓	Least Concern (LC)
10	Hedyotis scandens Roxb.	Rubiaceae		$\checkmark$		Data Deficient (DD)
11	Holboellia latifolia Wall.	Lardizabalaceae	$\checkmark$	✓	✓	Least Concern (LC)
12	Hoya edeniiKing ex Hook. f.	Apocyanaceae	✓	✓		Endangered (EN)
13	Jasminum humile L.	Oleaceae	✓	$\checkmark$		Least Concern (LC)
14	Jasminum officinale L.	Oleaceae	✓	$\checkmark$		Least Concern (LC)
15	Piper mullesua BuchHam. ex D.Don	Piperaceae	✓	$\checkmark$		Least Concern (LC)
16	Rubia manjith Roxb. ex Fleming	Rubiaceae	✓	$\checkmark$	✓	Least Concern (LC)
17	Rubus acuminatus Sm.	Rosaceae		$\checkmark$		Least Concern (LC)
18	Rubus paniculatus Sm.	Rosaceae	$\checkmark$	✓	✓	Least Concern (LC)
19 20	Sabia campanulata Wall. ex Roxb. Schisandra grandiflora (Wall.) Hook. f. &	Sabiaceae	✓	✓		Least Concern (LC)
	Thomson	Schisandraceae	$\checkmark$			Least Concern (LC)
21	Smilax aspera L.	Smilacaceae	$\checkmark$		✓	Least Concern (LC)
22	Smilax elegans Wall. ex Kunth	Smilacaceae		✓	✓	Least Concern (LC)
23	Smilax ferox Wall. ex Kunth	Smilacaceae	$\checkmark$	✓	✓	Least Concern (LC)
24	Smilax menispermoidea A. DC.	Smilacaceae	$\checkmark$			Least Concern (LC)
25	Tetrastigma serrulatum (Roxb.) Planch.	Vitaceae	✓	✓	✓	Least Concern (LC)


AnnexII: Distribution maps of the species recorded from the three Mid-hills regions of Nepal, based on the herbarium specimens deposited at the RBGE, BM and KATH








Eurya acuminata Eurya cerasifolia

























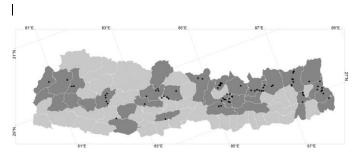
## **Climbers**



## **Climbers**



## Climbers



Tetrastigma serrulatum