

TRAIL LEGEND

- MULTI-USER TRAIL 10' wide bituminous paved trail with mile/distance markers.
- NATURAL / CRUSHED STONE TRAIL 8' wide trail with timber edger and markers for winter use as cross country skiing or snowshoeing trail.
- MOUNTAIN BIKE TRAILS
 dirt trails to mostly happen in restoration
 areas with limited impact to preservation
 zones.

🚤 WATER TRAIL

GENERAL NOTES:

 All trails to have respite areas with benches at appropriate distances.

 Interpretative signage shall be incorporated throughout trail system with information about unique history and local plant communities.

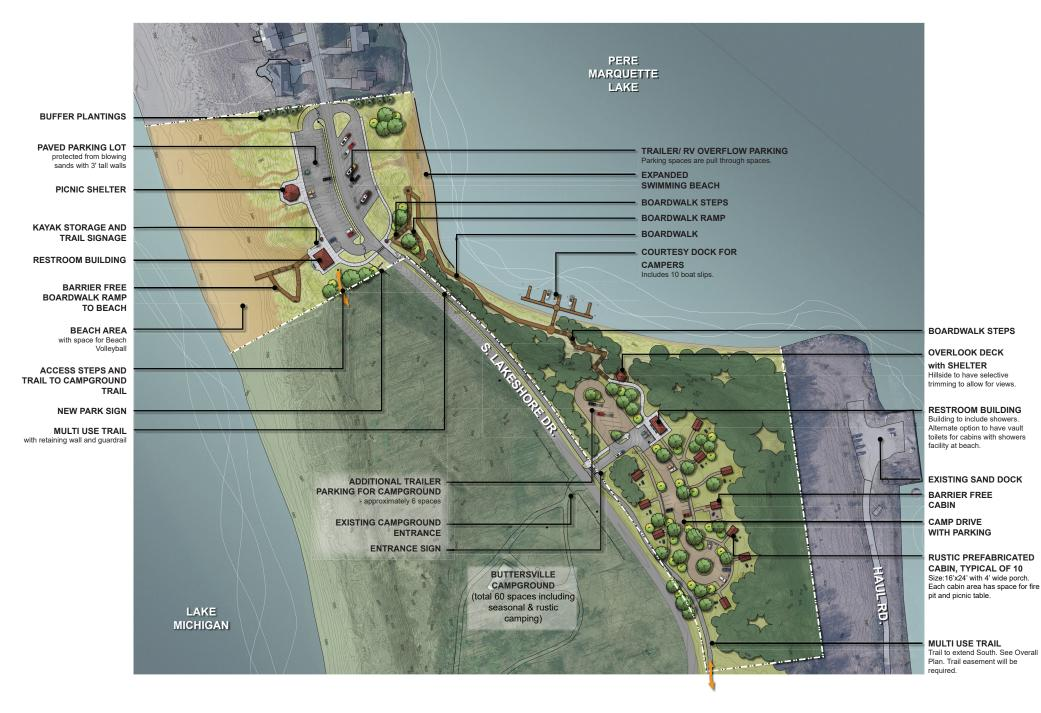
 All trails shown, including Mountain bike trails, are diagrammatic. Final layout/location shall be field staked when implemented.

 See "Overall Considerations and Potentials Plan" for preservation and restoration areas. See Natural Resources Inventory for specific goals for native habitat restoration projects.


OVERALL MASTER DEVELOPMENT PLAN CONSERVATION PARK MASTER PLAN PERE MARQUETTE TOWNSHIP, MICHIGAN







BUTTERSVILLE PARK & CAMPGROUND CONSERVATION PARK MASTER PLAN PERE MARQUETTE TOWNSHIP, MICHIGAN







Page 04

Landscape Architects and Architects



DAY USE PARK CONSERVATION PARK MASTER PLAN PERE MARQUETTE TOWNSHIP, MICHIGAN



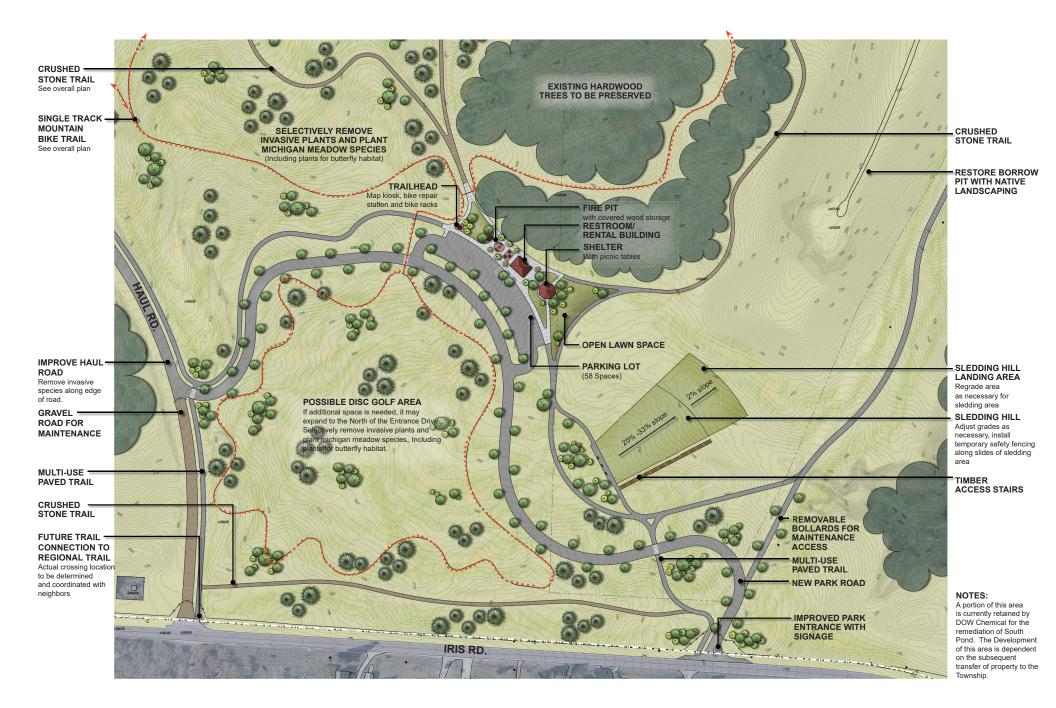


Page 07

DATE 1.18.2021

PROJECT NO.

2081



WINTER SPORTS ACTIVITY AREA **CONSERVATION PARK MASTER PLAN** PERE MARQUETTE TOWNSHIP, MICHIGAN





Page 10

DATE 1.18.2021

PROJECT NO.

2081

Landscape Architects and Architects