

NOTICE OF PUBLIC MEETING

CLARK COUNTY REGIONAL FLOOD CONTROL DISTRICT BOARD OF DIRECTORS

JANUARY 10, 2019 8:30 A.M.

CLARK COUNTY COMMISSION CHAMBERS 500 SOUTH GRAND CENTRAL PARKWAY LAS VEGAS, NV 89155

**FOR ADDITIONAL INFORMATION CONTACT:

SHERRY ALLEN, BOARD SECRETARY 600 SOUTH GRAND CENTRAL PARKWAY, SUITE 300 LAS VEGAS, NEVADA 89106 (702) 685-0000

TT/TDD: Relay Nevada toll free (800) 326-6868

This meeting has been properly noticed and posted at the following locations:


Clark County Regional Flood Control District	Clark County Regional Flood Control District
600 South Grand Central Parkway	Worldwide Website
Las Vegas, Nevada 89106	www.regionalflood.org
Clark County Government Center	City of Boulder City
500 South Grand Central Parkway	401 California
Las Vegas, Nevada 89155	Boulder City, Nevada 89005
City of Henderson	City of Las Vegas
240 Water Street	495 S. Main Street
Henderson, Nevada 89015	Las Vegas, Nevada 89101
City of Mesquite	City of North Las Vegas
10 East Mesquite Boulevard	2250 Las Vegas Boulevard North Ste. 800
Mesquite, Nevada 89027	North Las Vegas, Nevada 89030
The Notice, Agenda, and Agenda Full-Backup have been posted on the District's Website at www.regionalflood.org	The Notice has been posted on the State of Nevada Public Notice Website at <u>https://notice.nv.gov/</u>

By: Norothy Davis

**Supporting material available upon request.

1. Comments By the General Public

This is a period devoted to comments by the general public about items on **this** agenda. If you wish to speak to the Regional Flood Control District Board of Directors about items within its jurisdiction but not appearing on this agenda, you must wait until the "Comments By the General Public" period listed at the end of this agenda. Comments will be limited to three minutes. Please step up to the speaker's podium, clearly state your name and address and please **spell** your last name for the record. If any member of the Regional Flood Control District Board of Directors wishes to extend the length of a presentation, this will be done by the Chairman, or the Regional Flood Control District Board of Directors by majority vote.



CLARK COUNTY REGIONAL FLOOD CONTROL DISTRICT BOARD OF DIRECTORS JANUARY 10, 2019 8:30 A.M.

- Items on the agenda may be taken out of order.
- The Regional Flood Control District Board of Directors may combine two or more agenda items for consideration.
- The Regional Flood Control District Board of Directors may remove an item from the agenda or delay discussion relating to an item on the agenda at any time.

I. Call to Order

1. Comments By the General Public

This is a period devoted to comments by the general public about items on **this** agenda. If you wish to speak to the Regional Flood Control District Board of Directors about items within its jurisdiction but not appearing on this agenda, you must wait until the "Comments By the General Public" period listed at the end of this agenda. Comments will be limited to three minutes. Please step up to the speaker's podium, clearly state your name and address and please **spell** your last name for the record. If any member of the Regional Flood Control District Board of Directors wishes to extend the length of a presentation, this will be done by the Chairman, or the Regional Flood Control District Board of Directors by majority vote.

- 2. Action to approve the agenda with deletion of any items (For possible action)
- 3. Action to approve the minutes of the December 13, 2018 meeting (For possible action)
- 4. Action to accept the Government Finance Officers Association Distinguished Budget Presentation Award – Fiscal Year 2018-19 (*For possible action*)
- 5. Discuss General Manager's Monthly Report

Clark County Regional Flood Control District Board of Directors Agenda January 10, 2019 Page 2

II.

***Consent Agenda – Items #06 through #11 are considered by the Regional Flood Control District to be routine and may be acted upon in one motion. However, the Board of Directors may discuss any consent item individually if requested by a Board member or a citizen when the consent agenda is considered for approval. Items considered for approval include the staff recommendation. Administration

Administration

- 6. Action to accept the financial reports (For possible action)
- 7. Action to adopt amendments to the Ten-Year Construction Program (For possible action)
- 8. Action to accept the final accounting report and close out the interlocal contract for the following project (*For possible action*):
 - Las Vegas Wash "N" Channel, Cheyenne to Gowan NLV01H13
- 9. Human Resources/Personnel Items
 - a. Receive a report on the Fact-Finding Determination and the Collective Bargaining Non-Fiscal Reopener between Clark County and the Service Employees International Union (SEIU), Local 1107
 - b. Action to approve a one percent (1%) salary range increase to nonmanagement employees not otherwise covered by a collective bargaining agreement effective July 1, 2018 and increase the salary ranges for all position classifications not covered under a collective bargaining agreement by one percent (1%) effective July 1, 2018 (For possible action)

Design and Construction

- 10. Action to approve and authorize the Chairman to sign the first supplemental interlocal contract for design to formally change the name of the project from Owens Detention Basin, Collection Basin and Outfall to Jim McGaughey Detention Basin, Collection and Outfall Clark County (*For possible action*)
- 11. Action to approve and authorize the Chairman to sign the fifteenth supplemental interlocal contract for design to increase funding for Pittman North Detention Basin and Outfall City of Henderson *(For possible action)*

*** End of Consent Agenda

Clark County Regional Flood Control District Board of Directors Agenda January 10, 2019 Page 3

III. Discussion Items

Design and Construction

12. Action to adopt the Flood Control Master Plan Update for the Las Vegas Valley as an amendment to the Master Plan (For possible action) – THIS IS A PUBLIC HEARING

13. Comments By the General Public

A period devoted to comments by the general public about matters relevant to the Regional Flood Control District Board of Directors jurisdiction will be held. No vote may be taken on a matter not listed on the posted agenda. Comments will be limited to three minutes. Please step up to the speaker's podium, clearly state your name and address and please **spell** your last name for the record. If any member of the Regional Flood Control District Board of Directors wishes to extend the length of a presentation, this will be done by the Chairman, or the Regional Flood Control District Board of Directors by majority vote.

All comments by speakers should be relevant to the Regional Flood Control District Board of Directors action and jurisdiction.



MEMORANDUM JANUARY 10, 2019

BOARD OF DIRECTORS

FROM:

I.

TO:

: STEVEN C. PARRISH, P.E. GENERAL MANAGER/CHIEF ENGINEER

unchigliani

DATE: January 2, 2019

- Call to Order
 - 1. Comments By the General Public
 - 2. Action to approve the agenda with deletion of any items (For possible action) The agenda is in order for approval.
 - 3. Action to approve the minutes of the December 13, 2018 meeting *(For possible action)* The minutes are in order for approval.
 - 4. Action to accept the Government Finance Officers Association Distinguished Budget Presentation Award – Fiscal Year 2018-19 (For possible action) Staff recommends accepting the award.
 - 5. Discuss General Manager's Monthly Report Receive the report.
- II. ***Consent Agenda Items #06 through #11 are considered by the Regional Flood Control District to be routine and may be acted upon in one motion. However, the Board of Directors may discuss any consent item individually if requested by a Board member or a citizen when the consent agenda is considered for approval. Items considered for approval include the staff recommendation.

600 S. Grand Central Parkway, Suite 300 • Las Vegas, Nevada 89106-4511 (702) 685-0000 • FAX: (702) 685-0001 Website: <u>http://www.regionalflood.org</u>

Steven C. Parrish, P.E. General Manager/Chief Engineer

BOARD OF DIRECTORS

Lawrence L. Brown, III Chairman Clark County

Mayor Debra March Vice-Chairman City of Henderson

> David Ballweg City of Mesquite

Chris Giunchigliani Clark County

Mayor Carolyn Goodman City of Las Vegas

> Mayor John J. Lee City of North Las Vegas

Dr. Lois Tarkanian City of Las Vegas

Mayor Rodney Woodbury City of Boulder City



Memorandum Clark County Regional Flood Control District Board of Directors Meeting of January 10, 2019 Page 2 of 7

Administration

- 6. Action to accept the financial reports (For possible action) The financial reports are in order for acceptance.
- 7. Action to adopt amendments to the Ten-Year Construction **Program** (For possible action) Staff, TAC and CAC recommend approval.
- 8. Action to accept the final accounting report and close out the interlocal contract for the following project (For possible action):
 - Las Vegas Wash "N" Channel, Cheyenne to Gowan NLV01H13

Final accounting reports are routinely prepared for District-funded projects that have been completed. These reports represent an accurate accounting of the charges and the remaining balance for each project. Upon approval, no additional funds can be expended for the projects.

Staff, TAC and CAC recommend accepting the final accounting report and close out the interlocal contract.

9. Human Resources/Personnel Items

a. Receive a report on the Fact-Finding Determination and the Collective Bargaining Non-Fiscal Reopener between Clark County and the Service Employees International Union (SEIU), Local 1107

> On December 18, 2018, the Clark County Board of County Commissioners (BCC) received a report on the Fact-Finding determination between Clark County and the Service Employees International Union (SEIU), Local 1107. Included in the Fact Finder's decision was the reopener of one article (Article 15, Compensation). The Fact Finder ruled in favor of the County's final offer to increase wages by two percent (2%) and increase the salary ranges by an additional one percent (1%).



Memorandum Clark County Regional Flood Control District Board of Directors Meeting of January 10, 2019 Page 3 of 7

Also, on December 18, 2018, the BCC and SEIU reached an agreement on the Collective Bargaining Non-Fiscal Reopener, Article 17, Posting of Vacancies, which included changed and new language.

Included as backup is Attachment I which is the Fact-Finding Report and Article 17, Posting of Vacancies.

Parties to the agreement include Clark County, the Clark County Law Library, the Regional Flood Control District, and the Water Reclamation District.

It is requested that the Regional Flood Control District Board receive the report on the Fact-Finding determination and Collective Bargaining Non-Fiscal Reopener. The Fiscal Year 2018-2019 budget has sufficient funds to support this adjustment. Staff recommends receiving the report.

b. Action to approve a one percent (1%) salary range increase to non-management employees not otherwise covered by a collective bargaining agreement effective July 1, 2018 and increase the salary ranges for all position classifications not covered under a collective bargaining agreement by one percent (1%) effective July 1, 2018 (For possible action)

> On June 19, 2018, the Clark County Board of County Commissioners (BCC) approved a two percent (2%) wage increase to non-management employees not otherwise covered by a collective bargaining agreement and increase the salary ranges for all position classifications not covered under a collective bargaining agreement by two percent (2%), effective July 1, 2018.

> On December 18, 2018, the BCC approved an additional one percent (1%) salary range increase to non-management employees not otherwise covered by a collective bargaining agreement and increase the salary ranges for all position



Memorandum Clark County Regional Flood Control District Board of Directors Meeting of January 10, 2019 Page 4 of 7

classifications not covered under a collective bargaining agreement by one percent (1%), effective July 1, 2018.

Accordingly, to the Clark County Merit Personnel System, employees who occupy a classification not included in a collective bargaining agreement or who occupy a classification covered by a collective bargaining agreement but are not permitted to be a union member because of the nature of their position duties has access to personnel records, sensitive financial records or proprietary information or systems, have been extended the same salary range increase as the Service Employees International Union (SEIU), Local 1107 employees.

To follow suit with the BCC's action and approval, District staff recommends the Regional Flood Control District Board approve this action for a one percent (1%) salary range increase to non-management employees not otherwise covered by a CBA effective July 1, 2018 and increase the salary ranges for all position classifications not covered under a CBA by one percent (1%), effective July 1, 2018.

The Fiscal Year 2018-19 budget has sufficient funds to support this adjustment. Staff recommends approval.

Design and Construction

10. Action to approve and authorize the Chairman to sign the first supplemental interlocal contract for design to formally change the name of the project from Owens Detention Basin, Collection Basin and Outfall to Jim McGaughey Detention Basin, Collection and Outfall – Clark County (For possible action) Clark County has submitted a request to approve a first supplemental interlocal contract for design engineering to formally change the name of the project from Owens Detention Basin, Collection & Outfall to Jim McGaughey Detention Basin, Collection and Outfall to Jim McGaughey Detention Basin, Collection and Outfall to Jim McGaughey Detention Basin, Collection & Outfall to Jim McGaughey Detention Basin, Collection and Outfall.

On June 14, 2018, the Regional Flood Control District approved an



Memorandum Clark County Regional Flood Control District Board of Directors Meeting of January 10, 2019 Page 5 of 7

interlocal contract to provide funding for design for the Owens Detention Basin, Collection & Outfall project.

On November 6, 2018 the Board of County Commissioners approved a request to name a Regional Flood Control District detention basin after former Nevada State Assemblyman Jim McGaughey. Mr. McGaughey served in the State Legislature representing District 13 from 1984 to 1994. In 1985, he contributed to the effort to pass legislation that allowed for the creation of the Clark County Regional Flood Control District.

The detention basin to be named after Jim McGaughey is currently on the Regional Flood Control District Master Plan and is identified as Facility Number SLWA 152-Owens Detention Basin and is located near Owens Avenue and Los Feliz Street, east of Mike O'Callaghan Middle School. The District Attorney has reviewed the contract. Staff, TAC and CAC recommend approval.

11. Action to approve and authorize the Chairman to sign the fifteenth supplemental interlocal contract for design to increase funding for Pittman North Detention Basin and Outfall – City of Henderson (For possible action)

The City of Henderson has submitted a request to approve a fifteenth supplemental interlocal contract for design engineering, right-of-way, environmental mitigation, CLOMR/LOMR and a EAP/dam permit to increase funding in the amount of \$83,000.00 for the Pittman North Detention Basin and Outfall project.

This request will increase the design engineering category to account for consultant and City expenditures to address construction support and ongoing project management related to changes in the design to the detention basin and outfall, account for increased FEMA application and review fees, and reallocate funds in the environmental category to the design engineering category.

The District Attorney has reviewed the contract. Staff, TAC and CAC recommend approval subject to approval of the Ten-Year Construction Program Amendment item on this agenda.

*** End of Consent Agenda



Memorandum Clark County Regional Flood Control District Board of Directors Meeting of January 10, 2019 Page 6 of 7

III. Discussion Items

Design and Construction

12. Action to adopt the Flood Control Master Plan Update for the Las Vegas Valley as an amendment to the Master Plan (For possible action) – THIS IS A PUBLIC HEARING

NRS 543.596 requires that the Master Plan be updated every five years to add any new information relevant to the plan, to assess progress toward fulfillment of the plan during the five-year period, to identify any major obstacles to completion of the plan, and to recommend amendments to the Master Plan.

The recommended plan of facilities remaining to be constructed in the Las Vegas Valley that are considered essential to the protection of existing developed areas (Category A Facilities) is estimated to cost \$2.09 billion. Another group of facilities (Category B Facilities) are intended to guide future development and to provide added capacity in areas already served to a high level by existing Master Plan Facilities. Category B Facilities have an estimated cost of \$1.03 billion.

The value of existing Master Plan Facilities is estimated to be \$4.47 billion. These facilities were either incorporated into the plan at the creation of the District and subsequent MPUs, constructed by District entities with sales tax revenues, or constructed with other public and private funding sources. The total value of existing MPU facilities presented in the 2013 MPU was estimated to be \$2.96 billion.

In accordance with NRS 543.597 a public notice has been issued to alert interested parties that a public hearing will be held to consider adoption of the 2018 "Flood Control Master Plan Update of the Las Vegas Valley" as an amendment to the Master Plan. Upon finding that the MPU is the most cost effective structural and regulatory means for correcting existing problems of flooding within the area and dealing with the probable effects of future development (NRS 543.590) the MPU will be adopted by the Board. The MPU will not become effective until it is adopted by Clark County and the cities of Las Vegas, North Las Vegas and Henderson.



Memorandum Clark County Regional Flood Control District Board of Directors Meeting of January 10, 2019 Page 7 of 7

> The updated estimated cost to complete the facilities remaining on the recommended plan for the Las Vegas Valley in the 2018 MPU is approximately \$3.12 billion. The total cost estimate presented in the September 2013 plan was \$2.58 billion. The total estimated costs have increased from the cost estimates provided in the 2013 MPU because of rising construction costs and additional facilities added to the plan since 2013.

A copy of the Executive Summary is included in the backup.

Staff, TAC and CAC recommends adopting the Master Plan Update of the Las Vegas Valley as an amendment to the Master Plan and find that the MPU is the most cost effective structural and regulatory means for correcting existing problems of flooding within the area and dealing with the probable effects of future development. The MPU will not become effective until it is adopted by Clark County and the cities of Las Vegas, North Las Vegas and Henderson.

13. Comments By the General Public

Respectfully submitted,

Steven C. Parrish, P.E. General Manager/Chief Engineer

MINUTES CLARK COUNTY REGIONAL FLOOD CONTROL DISTRICT BOARD OF DIRECTORS DECEMBER 13, 2018 8:30 A.M.

These minutes are prepared in compliance with NRS 241.035. Text is in summarized rather than verbatim format. For complete contents, please refer to meeting tapes on file at the Regional Flood Control District.

MEETING NOTICES:	Public Notices of this meeting were properly posted by Dorothy Davis of the Regional Flood Control District in the following locations: Boulder City City Hall, Clark County Government Center, Henderson City Hall, Las Vegas City Hall, Mesquite City Hall, North Las Vegas City Hall, Clark County Regional Flood Control District Offices and the Clark County Regional Flood Control District Worldwide Website (<u>www.regionalflood.org</u>) and the State of Nevada Public Notice Website (<u>https://notice.nv.gov/</u>).
MEMBERS PRESENT:	Lawrence L. Brown, III, Chairman, Clark County Debra March, Vice Chair, City of Henderson Carolyn G. Goodman, City of Las Vegas Chris Giunchigliani, Clark County Dr. Lois Tarkanian, City of Las Vegas Isaac Barron, City of North Las Vegas Rodney S. Woodbury, City of Boulder City
MEMBERS ABSENT:	George Gault, City of Mesquite
STAFF:	Andrew Trelease, Assistant General Manager Christopher Figgins, Chief Deputy District Attorney Todd Myers, Engineering Director Jeanine Pitts-Dilworth, Administrative Services Director John Tennert, Environmental Mitigation Manager Erin Neff, Public Information Manager Brian Rowley, Principal Civil Engineer Ching Wang, Senior Civil Engineer Debra Yamachika, Senior Civil Engineer Jessica Butte, Fiscal Services Administrator Deanna Hughes, Senior Management Analyst Chris Russo, Management Analyst II Michael Todd, RFCD Systems Administrator Lillie Collins, Programmer Analyst II Sherry Allen, Office Services Manager Dorothy Davis, Senior Office Specialist

INTERESTED PARTIES: Mr. Raul V. Valdez, P.E., CFM, Atkins North America, Inc.

I. Call to Order

Commissioner Brown called the meeting to order at 8:38 a.m. in the Clark County Board of County Commissioners Chambers, 500 South Grand Central Parkway, Las Vegas, Nevada.

1. **Comments By the General Public**

There was no response to the call for Comments By the General Public.

2. Action to approve the agenda with deletion of any items (For possible action)

Upon a motion by Commissioner Giunchigliani, the agenda was approved.

VOTE: 6 AYES – 0 NAYS

3. Recognition of Board Member for Service to the Regional Flood Control District *(For possible action)*

Mr. Trelease acknowledge Commissioner Chris Giunchigliani for her dedication of ten (10) years of service as a County Commissioner Board Member. Since joining the Regional Flood Control District Board of Directors in January of 2009, her 100 flood control projects have a current value of \$650 million, represents ninety-four (94) miles of channel storm drains, and fifteen (15) detention basins. These successes have made a positive impact on this community and drastically improved the resiliency of the County to the dangers of flooding. Mr. Trelease thanked Commissioner Giunchigliani and gave her best wishes on her future endeavors.

Mr. Trelease also recognized Mayor John Lee and Councilman David Ballweg for their positive and consistent service to the District and community.

4. Action to approve the minutes of the November 8, 2018 meeting (For possible action)

Upon a motion by Mayor March, the minutes of the November 8, 2018 meeting were approved.

VOTE: 6 AYES – 0 NAYS

5. Discuss General Manager's Monthly Report

Mr. Trelease recognized the Regional Flood Control District employee of the Quarter, Mr. Brian Rowley. Mr. Rowley joined the Regional Flood Control District in July 2017. He is the team leader for Capital Improvement Program projects in Las Vegas and North Las Vegas. Mr. Rowley is a world-class Hydrologic Modeler and Master Planner, as well as a GIS expert. He is very friendly, easygoing, and hard-working. Congratulations were extended to Mr. Rowley.

Mr. Trelease also stated he would report on one project, the Hemmingway System Phase IIA (Boulder City). The contractor was Target Construction, construction management was done by CM Works, and the design engineer was Advantage Civil Design Group. The project was completed in several different areas, which was a challenge. This project consists of bridge crossings, a levee, improvements to a few channels, debris basins, and collection facilities. Construction on this project started in June 2018 and was completed in December 2018 (approximately a week ago), and the bid amount was \$2,118,844. Mr. Trelease thanked the Boulder City Public Works department for another job well done.

II. ***Consent Agenda – Items #06 through #16 are considered by the Regional Flood Control District to be routine and may be acted upon in one motion. However, the Board of Directors may discuss any consent item individually if requested by a Board member or a citizen when the consent agenda is considered for approval. Items considered for approval include the staff recommendation.

Administration

- 6. Action to accept the financial reports *(For possible action)*
- 7. Action to adopt amendments to the Ten-Year Construction Program *(For possible action)*
- 8. Action to accept the final accounting reports and close out the interlocal contracts for the following projects (*For possible action*):
 - Brooks Channel (construction) NLV18H14
 - Central Freeway Channel at Cheyenne (construction) NLV18I16

- 9. Action to approve and authorize the General Manager to sign the second amendment to the consultant contract with the University of Nevada, Las Vegas (UNLV) to revise the scope and extend the contract for a Research Project to investigate the impacts of lateral flows to main line channel facilities throughout Clark County (*For possible action*)
- 10. Action to approve and authorize the Chairman to sign the third amendment to the professional services agreement with Atkins North America, Inc., to extend the term of the agreement to prepare a Master Plan Update for the Las Vegas Valley *(For possible action)*
- 11. Action to accept the Quarterly Project Status Reports reporting period August 2018 through October 2018 (*For possible action*)
- 12. Action to approve, adopt and authorize the Chairman to sign Resolution No. 18-7 to augment the FY 2018-19 Regional Flood Control District Fund 2860 budget in the amount of \$2,400,000 *(For possible action)*

Design and Construction

- 13. Action to approve and authorize the Chairman to sign the supplemental interlocal contracts for design and construction to extend the project completion date for the following projects *(For possible action)*:
 - a. Third Supplemental Hollywood System, Dunes South Detention Basin to Centennial Parkway – City of North Las Vegas
 - b. Second Supplemental Hemenway System, Phase IIA Improvements City of Boulder City
 - c. Fourth Supplemental Rancho Road System Elkhorn, Fort Apache to Grand Canyon City of Las Vegas
- 14. Action to approve and authorize the Chairman to sign the eighth supplemental interlocal contract for design to extend the project completion date and change the scope for Hemenway System, Phase II Improvements City of Boulder City (For possible action)
- 15. Rancho Road System Elkhorn, Grand Canyon to Hualapai City of Las Vegas
 - a. Action to approve the request to reallocate funding within the interlocal contract for construction and approve a waiver of the design engineering cap *(For possible action)*
 - b. Receive a report on the award of bid for construction

- 16. Action to approve and authorize the Chairman to sign the supplemental interlocal contracts for design and construction to increase funding for the following projects *(For possible action)*:
 - a. Sixth Supplemental Vandenberg North Detention Basin & Outfall City of North Las Vegas
 - Fifth Supplemental Freeway Channel Washington, MLK to Rancho Drive – City of Las Vegas

Upon a motion by Mayor March, the consent agenda was approved.

VOTE: 6 AYES - 0 NAYS

*** End of Consent Agenda

III. Discussion Items

Design and Construction

***Commissioner Brown left at 8:48 a.m. and returned at 8:49 a.m. ***Mayor Woodbury arrived at 8:54 a.m.

- 17. Vandenberg North Detention Basin, Collection & Outfall Phase I Clark County *(For possible action)*
 - a. Action to accept the project presentation

Mr. Raul V. Valdez, P.E., CFM, Atkins North America, Inc. made a presentation.

Councilman Barron stated it was an honor that on his first day with the Board, an item in his Ward is being discussed. He wanted to know if there would be any disruptions on the road. Mr. Valdez replied stating, yes, that currently there are some disruptions, however, once Phase I is complete, the entrance to the VA Hospital will not be impacted.

Mr. Trelease stated that part of the reason for doing Phase I is so that the storm drain may be completed at the same time the road is being completed.

Staff recommends accepting the project presentation.

Councilman Barron moved to accept the project presentation.

VOTE: 7 AYES – 0 NAYS

b. Action to approve and authorize the Chairman to sign the interlocal contract for construction

Staff recommends approval.

Councilman Barron moved to follow staff recommendation.

VOTE: 7 AYES – 0 NAYS

Administration

18. Action to accept the Financial Statements, accompanying information and report of independent auditors for the Regional Flood Control District as prepared by Eide Bailly LLP for the Fiscal Year that ended June 30, 2018 *(For possible action)*

Staff recommends accepting the report.

Commissioner Giunchigliani moved to follow staff recommendation.

VOTE: 7 AYES - 0 NAYS

19. **Comments By the General Public**

Mr. Trelease welcomed Councilman Isaac Barron to the RFCD Board of Directors.

There was no further response to the call for Comments By the General Public.

ADJOURNMENT

The meeting adjourned at 8:57 a.m.

Respectfully submitted,

Andrew R. Trelease, P.E., CFM Assistant General Manager

Attest January 10, 20189 Sherry aller

Sherry Alleh **Board Secretary**

/dd

P:\Minutes\2018\BOARD\121318 BOARDmins.docx

TT nroc

Lawrence L. Brown, III Chairman

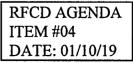
AGENDA ITEM

SUBJECT:

RECOGNITION OF THE DISTRICT'S FINANCIAL BUDGET FISCAL YEAR 2018-19

RECOMMENDATION SUMMARY

STAFF:Accept the award.TECHNICAL ADVISORY:The Technical Advisory Committee did not hear this item.CITIZENS ADVISORY:The Citizens Advisory Committee did not hear this item.



AGENDA ITEM

SUBJECT:

RECOGNITION OF THE DISTRICT'S FINANCIAL BUDGET FISCAL YEAR 2018-19

PETITIONER:

STEVEN C. PARRISH, P.E., GENERAL MANAGER/CHIEF ENGINEER

RECOMMENDATION OF PETITIONER:

ACCEPT THE AWARD

FISCAL IMPACT:

None.

BACKGROUND:

The District has received top honors for its financial program. This is the 25th consecutive year that the District has received the following award:

2018 Government Finance Officers Association of the United States and Canada (GFOA)

• Distinguished Budget Presentation Award for the Fiscal Year 2018-19 Budget and Financial Plan.

This award represents a significant achievement by the District and reflects the District's commitment to meet the highest principles of governmental budgeting. In order to receive the award, the District had to satisfy nationally recognized guidelines for effective budget presentation. These guidelines are designed to assess how well a government's budget serves as a policy document, a financial plan, an operations guide and a communications device. Budget documents must be rated "proficient" in all four categories by three independent evaluators to receive the award.

RFCD AGENDA ITEM #04 Date: 01/10/19 Since the inception of the GFOA's awards program in 1984, award recipients have pioneered efforts to improve the quality of budgeting and provide an excellent example for other governments throughout North America. The Government Finance Officers Association is a nonprofit professional association serving 19,000 government finance professionals throughout North America. GFOA's Distinguished Budget Presentation Awards Program is the only national awards program in governmental budgeting.

Several staff members played a significant role in producing this budget document and should be congratulated for their success. They include Jeanine Pitts-Dilworth, Deanna Hughes, Jessica Butte and Chris Russo.

Respectfully submitted,

Steven C. Parrish, P.E. General Manager/Chief Engineer

RFCD AGENDA ITEM #04 Date: 01/10/19

011019 GFOA-item

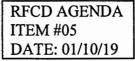
AGENDA ITEM

SUBJECT:

GENERAL MANAGER'S MONTHLY REPORT

RECOMMENDATION SUMMARY

STAFF:Accept the award.TECHNICAL ADVISORY:The Technical Advisory Committee did not hear this item.CITIZENS ADVISORY:The Citizens Advisory Committee did not hear this item.



AGENDA ITEM

SUBJECT:

GENERAL MANAGER'S MONTHLY REPORT

PETITIONER:

STEVEN C. PARRISH, P.E., GENERAL MANAGER/CHIEF ENGINEER

RECOMMENDATION OF PETITIONER:

DISCUSS GENERAL MANAGER'S MONTHLY REPORT

FISCAL IMPACT:

None.

BACKGROUND:

Discuss the General Manager's monthly report:

• Construction project progress

Respectfully submitted,

tun (Punt

Steven C. Parrish, P.E. General Manager/Chief Engineer

RFCD AGENDA ITEM #05 Date: 01/10/19

011019 GM Report-item

AGENDA ITEM

SUBJECT:

FINANCIAL REPORTS – NOVEMBER 2018

RECOMMENDATION SUMMARY

STAFF:

Accept the reports.

TECHNICAL ADVISORY: Accept the reports.

CITIZENS ADVISORY:

Accept the reports.

RFCD AGENDA ITEM #06 DATE: 01/10/19

CLARK COUNTY REGIONAL FLOOD CONTROL DISTRICT AGENDA ITEM

SUBJECT:

FINANCIAL REPORTS – NOVEMBER 2018

PETITIONER:

STEVEN C. PARRISH, P.E., GENERAL MANAGER/CHIEF ENGINEER

RECOMMENDATION OF PETITIONER:

ACCEPT THE REPORTS (FOR POSSIBLE ACTION)

FISCAL IMPACT: None

BACKGROUND: The financial reports for November 2018, are submitted for your review:

Section	Description	Page(s)
A - Fund 2860	Fund Balance Report	
	Appropriation Balance Report – FY 2017-18	2
	Appropriation Balance Report - FY 2018-19	
	Sales Tax Revenue Report – FY 2017-18	
	Sales Tax Revenue Report – FY 2018-19	
	Monthly Expenditure Summary Report	
B - Fund 2870	Fund Balance Report	7
	Maintenance Work Program Monthly Expenditures	
	Maintenance Work Program Status Report - FY 2018	
	Maintenance Work Program Status Report – FY 2019	14-15
C - Fund 3300	Fund Balance Report	16
D - Fund 4430	Fund Balance Report	17
	Monthly Expenditure Report	
E - Fund 4440	Fund Balance Report	19
	Monthly Expenditure Report	

TAC AGENDA	RFCD AGENDA
ITEM # 04	ITEM # 06
DATE: 12/20/2018	DATE: 01/10/2019
CAC AGENDA	
ITEM # 04	
DATE: 12/20/2018	

J

F - Summary	Pay-As-You Go – Current Project Expense Summary	
	Bond Funded – Current Project Expense Summary	50-53
	Capital Improvement Program - Open Projects Summary	54
	Pay-As-You Go CIP – Cumulative Reporting	55-67
	Bond Funded CIP – Cumulative Reporting	
	FY 2018-19 Projects Funded Summary	
	FY 2018-19 Estimated Funding Schedule	

Respectfully submitted,

Sanine Pitts - Oilworth Jeanine Pitts-Dilworth Administrative Services Director

TAC AGENDA ITEM # 04	RFCD AGENDA ITEM # 06
DATE: 12/20/2018	DATE: 01/10/2019
CAC AGENDA	
ITEM # 04	
DATE: 12/20/2018	

1

REGIONAL FLOOD CONTROL DISTRICT FUND 2860 - OPERATING FUND FUND BALANCE REPORT NOVEMBER 2018

BEGINNING CASH BALANCE: Accruals/Adjustments	9,239,485.49 (5,459.04)	
	BALANCE	\$9,234,026.45
REVENUES:		
Sales Tax Revenue	8,991,766.94	
Interest Earnings	0.00	
Fund 4430 - Transfer In Interest Earnings	0.00	
Build America Bonds Rebate	0.00	
Sale of Materials	0.00	
Miscellaneous Other Revenue	0.00	
Petty Cash Reimbursements	0.00	
Miscellaneous Accruals/Adjustments	31,454.29	
TOTAL REVENUES		\$9,023,221.23
EXPENDITURES:		+-10=01== 11=0
Salaries & Benefits	(290,347.23)	
Services & Supplies	(18,957.59)	
Professional Services	(154,759.39)	
Capital Expenditures	0.00	
Fund 2870 - Transfer Out Maintenance Work Program	(1,000,000.00)	
Fund 3300 - Transfer Out Debt Service	(3,211,054.50)	
Fund 4430 - Transfer Out Budgeted Transfers	(4,300,000.00)	
Accruals/Adjustments		
Accounts Payable	3,928.84	
Miscellaneous Accruals/Adjustments	(19.99)	
TOTAL EXPENSES		(\$8,971,209.86)

ENDING CASH BALANCE:

\$9,286,037.82

ł.

.

REGIONAL FLOOD CONTROL DISTRICT FUND 2660 - OPERATING FUND APPROPRIATION BALANCE REPORT FISCAL YEAR 2017-18

REVENUES/FINANCING SOURCES

					ENCUMBRANCE/			
		BUDGET		ACTUAL	ILC	l	JNREALIZED	% UNREALIZED
Revenues Other Sources TOTAL	\$ <u>\$</u>	103,754,635.00 <u>635,262.00</u> 104,389,897.00	\$ \$ \$	106,654,822.67 <u>635,262.00</u> 107,290,084.67	N/A N/A N/A	\$ <u>\$</u>	(2,900,187.67) 	-3% <u>0%</u> -3%

.

EXPENDITURES/TRANSFERS

					ENCL	JMBRANCE/		
		BUDGET		ACTUAL		ILC	AVAILABLE	% AVAILABLE
Expenditures Transfers Out	\$	8,949,078.00	\$	7,059,911.05	\$	-	\$ 1,889,166.95	21%
Debt Service	\$	39,651,400.00	\$	39,651,399.32	\$	•	\$ 0.68	0%
MWP	\$	8,000,000.00	\$	8,000,000.00	\$	-	\$ -	0%
CIP (1)	<u>\$</u>	55,000,000.00	<u>\$</u>	55,000,000.00	<u>\$</u>	-	\$ -	<u>0%</u>
TOTAL	\$	111,600,478.00	\$	109,711,310.37	\$	-	\$ 1,889,167.63	2%

-

•

- \

Notes:

(1) Includes Local Drainage program.

.

.

.

REGIONAL FLOOD CONTROL DISTRICT FUND 2860 - OPERATING FUND APPROPRIATION BALANCE REPORT FISCAL YEAR 2018-19

,

REVENUES/FINANCING SOURCES

	BUDGET	ACTUAL	ENCUMBRANCE/ ILC	I	UNREALIZED	% UNREALIZED
Revenues	\$ 108,309,352.00	\$ 28,115,305.23	N/A	\$	80,194,046.77	74%
Other Sources	\$ 800,000.00	\$ 246,153.86	N/A	\$	553,846.14	69%
TOTAL	\$ 109,109,352.00	\$ 28,361,459.09	N/A	\$	80,747,892.91	74%

EXPENDITURES/TRANSFERS

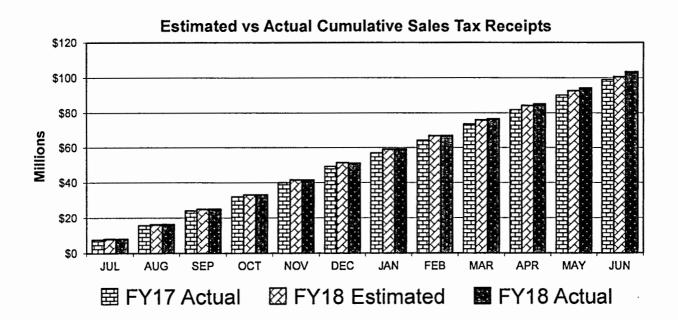
			EN	CUMBRANCE/		
	BUDGET	ACTUAL		ILC	AVAILABLE	% AVAILABLE
Expenditures Transfers Out	\$ 9,348,604.00	\$ 2,287,349.94	\$	2,436,140.60	\$ 4,625,113.46	49%
Debt Service	\$ 39,270,425.00	\$ 19,633,173.16	\$	-	\$ 19,637,251.84	50%
MWP	\$ 12,000,000.00	\$ 3,000,000.00	\$	-	\$ 9,000,000.00	75%
CIP (1)	\$ 52,000,000.00	\$ 12,900,000.00	\$	•	\$ 39,100,000.00	75%
TOTAL	\$ 112,619,029.00	\$ 37,820,523.10	\$	2,436,140.60	\$ 72,362,365.30	64%

Notes:

(1) Includes Local Drainage program.

SALES TAX REVENUE REPORT REGIONAL FLOOD CONTROL DISTRICT FISCAL YEAR 2017-18 MODIFIED ACCRUAL BASIS

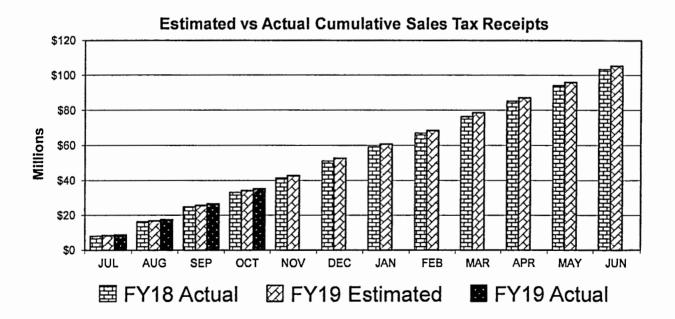
MONTH SALES TAX COLLECTED BY MERCHANT	1/4 CENT SALES TAX ESTIMATE (as approved April 13, 2017)	ACTUAL SALES TAX REVENUES	DIFFERENCE OVER/(UNDER) ESTIMATE	PERCENT +/- FROM ESTIMATE
JULY	8,079,345.77	8,094,384.88	15,039.11	0.19%
AUGUST	8,203,982.32	8,255,778.90	51,796.58	0.63%
SEPTEMBER	8,557,326.01	8,581,751.61	24,425.60	0.29%
OCTOBER	8,172,375.00	8,237,649.83	65,274.83	0.80%
NOVEMBER	8,471,775.21	8,327,302.09	(144,473.12)	-1.71%
DECEMBER	9,983,768.26	9,577,458.25	(406,310.01)	-4.07%
JANUARY	7,603,708.26	8,094,419.86	490,711.60	6.45%
FEBRUARY	7,801,049.35	7,798,723.71	(2,325.64)	-0.03%
MARCH	9,118,685.91	9,541,162.04	422,476.13	4.63%
APRIL	8,233,361.78	8,679,967.10	446,605.32	5.42%
MAY	8,435,509.85	8,983,388.24	547,878.39	6.49%
JUNE	8,039,112.28	9,256,067.76	1,216,955.48	15.14%
гт		TT	· · · · · · · · · · · · · · · · · · ·	
TOTAL:	\$ 100,700,000.00	\$ 103,428,054.27	\$ 2,728,054.27	2.71%



4

SALES TAX REVENUE REPORT REGIONAL FLOOD CONTROL DISTRICT FISCAL YEAR 2018-19 MODIFIED ACCRUAL BASIS

					_			
MONTH SALES TAX	1/4 CENT SALES			ACTUAL	:	DIFFERENCE	4.5	PERCENT
COLLECTED BY	(as approved			SALES TAX		OVER/(UNDER)	Ľ	+/- FROM
MERCHANT	April 12, 2018)			REVENUES		ESTIMATE		ESTIMATE
L			1		<u> </u>	1		
JULY	8,337,216.43	3		8,812,912.62	ľ	475,696.19	111	5.71%
AUGUST	8,503,452.23	·		8,803,958.07		300,505.80	ŀ	3.53%
SEPTEMBER	8,856,367.6	; [·]		8,991,766.94		135,399.29	21 2 2 - 22	1.53%
OCTOBER	8,501,254.63			8,633,436.49		132,181.86		1.55%
NOVEMBER	8,610,430.36	; ['			ľ			
DECEMBER	9,901,526.75							
JANUARY	8,053,625.3						:	
FEBRUARY	7,802,944.08		ĺ				,	
MARCH	9,978,678.81							
APRIL	8,474,253.85							
MAY	8,895,566.19						:	
JUNE	9,384,683.67						÷	
r	4						1 T	
TOTAL:	\$ 105,300,000.00		\$	35,242,074.12		\$ 1,043,783.14	1. 1.	3.05%



12/27/2018

Schedule of Monthly Expenditures - Summary Fund 2860 - Operating Fund 11/1/2018 to 11/30/2018

<u>Fiscal Year</u>	Account #	Account Name		<u>Amount</u>
2019	61*/62*	Salaries and Benefits		290,347.23
	630000	Other Professional Services		136,759.39
	636000	Pro Svcs-Audit		18,000.00
	640340	R & M-Vehicles		2,860.06
	641000	Other Rental Expense	139.60	
	644610	Information System Services	1,374.45	
	646100	Telephone-Local	571.10	
	646110	Telephone-Long Distance	15.20	
	646120	Cell Phones/Beepers	350.32	
	648100	Printing/Reproduction	8,336.52	
	649200	Lodging		759.51
	649300	Auto		10.00
	649400	Meals		186.75
	663000	Operating Supplies	330	
	663400	Office Supplies		1,199.19
	663500	Wearing Apparel		50.16
	663630	Furniture & Fixtures		877.00
	679300	Dues		739.00
	679600	Postage		1,158.36
			Fiscal Year Total	\$464,064.21
			Grand Total	\$464,064.21

.

12/5/2018 - Monthly Expenditures Summary Condensed

X

•

REGIONAL FLOOD CONTROL DISTRICT FUND 2870 - FACILITIES MAINTENANCE FUND FUND BALANCE REPORT NOVEMBER 2018

,

BEGINNING CASH BALANCE: Accruals/Adjustments	7,047,296.80 0.00	
TOTAL BEGINNING CASH BALANCE:		\$7,047,296.80
REVENUES:	0.00	
Interest Income	0.00	
Fund 2860 - Transfer In Maintenance Work Program	1,000,000.00	
Miscellaneous Other Revenue/Adjustments	0.00	
TOTAL MONTHLY REVENUES		\$1,000,000.00
EXPENDITURES:		
Services & Supplies	0.00	
Maintenance Work Program Expenditures	(542,084.37)	
Accruals/Adjustments		
Miscellaneous Accruals/Adjustments	317,971.68	
Contract Retention Payable	0.00	
Contract Retention Interest Payable	0.00	
Accounts Payable	0.00	
TOTAL MONTHLY EXPENSES		(\$224,112.69)
ENDING CASH BALANCE:		\$7,823,184.11

.

Regional Flood Control District Monthly Expenditures Maintenance Work Program 11/1/2018 to 11/30/2018

Fiscal Year - 2019

~

Vendor	<u>Facility</u>	<u>Invoice No.</u>	Inv. Date	P.O. Number	Date Paid	<u>Amount</u>
ATKINS NORTH AMERICA INC	CRF.HN69	1890291	11/28/2018	4500286831	11/30/2018	\$695.40
CITY OF HENDERSON	RF.HN67	MSC5030386	11/21/2018	4500286838	11/30/2018	\$480.47
CITY OF NORTH LAS VEGAS	RF.NL01	352806	11/27/2018	4500286117	11/30/2018	\$25.41
CITY OF NORTH LAS VEGAS	RF.NL01	352806	11/27/2018	4500286117	11/30/2018	\$89.20
CITY OF NORTH LAS VEGAS	RF.NL02	352806	11/27/2018	4500286117	11/30/2018	\$25.41
CITY OF NORTH LAS VEGAS	RF.NL02	352806	11/27/2018	4500286117	11/30/2018	\$10,658.80
CITY OF NORTH LAS VEGAS	RF.NL02	352806	11/27/2018	4500286117	11/30/2018	\$1,521.07
CITY OF NORTH LAS VEGAS	RF.NL02	352806	11/27/2018	4500286117	11/30/2018	\$1,839.93
CITY OF NORTH LAS VEGAS	RF.NL03	352806	11/27/2018	4500286117	11/30/2018	\$25.41
CITY OF NORTH LAS VEGAS	RF.NL03	352806	11/27/2018	4500286117	11/30/2018	\$89.20
CITY OF NORTH LAS VEGAS	RF.NL04	352806	11/27/2018	4500286117	11/30/2018	\$25.41
CITY OF NORTH LAS VEGAS	RF.NL04	352806	11/27/2018	4500286117	11/30/2018	\$89.20
CITY OF NORTH LAS VEGAS	RF.NL05	352806	11/27/2018	4500286117	11/30/2018	\$25.41
CITY OF NORTH LAS VEGAS	RF.NL05	352806	11/27/2018	4500286117	11/30/2018	\$178.40
CITY OF NORTH LAS VEGAS	RF.NL05	352806	11/27/2018	4500286117	-11/30/2018	\$514.09
CITY OF NORTH LAS VEGAS	RF.NL06	352806	11/27/2018	4500286117	11/30/2018	\$25.41
CITY OF NORTH LAS VEGAS	RF.NL06	352806	11/27/2018	4500286117	11/30/2018	\$356.80
CITY OF NORTH LAS VEGAS	RF.NL06	352806	11/27/2018	4500286117	11/30/2018	\$1,245.04
CITY OF NORTH LAS VEGAS	RF.NL06	352806	11/27/2018	4500286117	11/30/2018	\$1,092.40
CITY OF NORTH LAS VEGAS	RF.NL07	352806	11/27/2018	4500286117	11/30/2018	\$25.41
CITY OF NORTH LAS VEGAS	RF.NL07	352806	11/27/2018	4500286117	11/30/2018	\$89.20
CITY OF NORTH LAS VEGAS	RF.NL07	352806	11/27/2018	4500286117	11/30/2018	\$11,573.34
CITY OF NORTH LAS VEGAS	RF.NL08	352806	11/27/2018	4500286117	11/30/2018	\$25.41
CITY OF NORTH LAS VEGAS	RF.NL08	352806	11/27/2018	4500286117	11/30/2018	\$178.40
CITY OF NORTH LAS VEGAS	RF.NL08	352806	11/27/2018	4500286117	11/30/2018	\$966.26
CITY OF NORTH LAS VEGAS	RF.NL08	352806	11/27/2018	4500286117	11/30/2018	\$1,943.00
CITY OF NORTH LAS VEGAS	RF.NL10	352806	11/27/2018	4500286117	11/30/2018	\$25.41
CITY OF NORTH LAS VEGAS	RF.NL10	352806	11/27/2018	4500286117	11/30/2018	\$89.20
CITY OF NORTH LAS VEGAS	RF.NL11	352806	11/27/2018	4500286117	11/30/2018	\$25.41
CITY OF NORTH LAS VEGAS	RF.NL11	352806	11/27/2018	4500286117	11/30/2018	\$89.20
CITY OF NORTH LAS VEGAS	RF.NL11	352806	11/27/2018	4500286117	11/30/2018	\$6,025.54
CITY OF NORTH LAS VEGAS	RF.NL12	352806	11/27/2018	4500286117	11/30/2018	\$25.41
CITY OF NORTH LAS VEGAS	RF.NL12	352806	11/27/2018	4500286117	11/30/2018	\$178.40
CITY OF NORTH LAS VEGAS	RF.NL12	352806	11/27/2018	4500286117	11/30/2018	\$28,550.80
CITY OF NORTH LAS VEGAS	RF.NL13	352806	11/27/2018	4500286117	11/30/2018	\$25.41
CITY OF NORTH LAS VEGAS	RF.NL13	352806	11/27/2018	4500286117	11/30/2018	\$356.80
12/5/2010 1/JUD Commission						

12/5/2018 - MWP Expenditures

Regional Flood Control District Monthly Expenditures Maintenance Work Program 11/1/2018 to 11/30/2018

Vendor	<u>Facility</u>	Invoice No. Inv. Date	P.O. Number	Date Paid	<u>Amount</u>
CITY OF NORTH LAS VEGAS	RF.NL13	352806 11/27/2018	4500286117	11/30/2018	\$1,732.85
CITY OF NORTH LAS VEGAS	RF.NL14	352806 11/27/2018	4500286117	11/30/2018	\$25.41
CITY OF NORTH LAS VEGAS	RF.NL14	352806 11/27/2018	4500286117	11/30/2018	\$356.80
CITY OF NORTH LAS VEGAS	RF.NL14	352806 11/27/2018	4500286117	11/30/2018	\$2,190.87
CITY OF NORTH LAS VEGAS	RF.NL14	352806 11/27/2018	4500286117	11/30/2018	\$405.17
CITY OF NORTH LAS VEGAS	RF.NL15	352806 11/27/2018	4500286117	11/30/2018	\$25.41
CITY OF NORTH LAS VEGAS	RF.NL15	352806 11/27/2018	4500286117	11/30/2018	\$89.20
CITY OF NORTH LAS VEGAS	RF.NL16	352806 11/27/2018	4500286117	11/30/2018	\$25.42
CITY OF NORTH LAS VEGAS	RF.NL16	352806 11/27/2018	4500286117	11/30/2018	\$312.20
CITY OF NORTH LAS VEGAS	RF.NL17	352806 11/27/2018	4500286117	11/30/2018	\$25.42
CITY OF NORTH LAS VEGAS	RF.NL17	352806 11/27/2018	4500286117	11/30/2018	\$178.40
CITY OF NORTH LAS VEGAS	RF.NL17	352806 11/27/2018	4500286117	11/30/2018	\$82,815.43
CITY OF NORTH LAS VEGAS	RF.NL18	352806 11/27/2018	4500286117	11/30/2018	\$25.42
CITY OF NORTH LAS VEGAS	RF.NL18	352806 11/27/2018	4500286117	11/30/2018	\$89.20
DEPARTMENT OF	RF.HN65	J498/2019 11/08/2018	none	11/29/2018	\$1,653.75
CONSERVATION DEPARTMENT OF	RF.HN65	J599/2019 11/08/2018	none	11/29/2018	\$920.00
CONSERVATION	KI.11105	, , , , , , , , , , , , , , , , , , , ,	none	11/29/2010	\$920.00
DEPARTMENT OF CONSERVATION	RF.HN65	J681/2019 11/08/2018	none	11/29/2018	\$1,041.25
DEPARTMENT OF	RF.HN66	J402/2019 11/08/2018	none	11/29/2018	\$1,080.00
CONSERVATION	RF.HN66	J516/2019 11/08/2018		11/29/2018	\$980.00
DEPARTMENT OF CONSERVATION	Kr.HINOO	JJ10/2019 11/08/2018	none	11/29/2018	\$980.00
DEPARTMENT OF	RF.HN67	J531/2019 11/08/2018	none	11/29/2018	\$967.50
CONSERVATION DEPARTMENT OF	RF.HN69	J497/2019 11/08/2018	none	11/29/2018	\$608.75
CONSERVATION		7504/2010 11/00/2010		11/00/0010	
DEPARTMENT OF CONSERVATION	RF.HN71	J504/2019 11/08/2018	none	11/29/2018	\$698.75
DEPARTMENT OF	RF.HN71	J576/2019 11/08/2018	none	11/29/2018	\$1,486.25
CONSERVATION DEPARTMENT OF	RF.HN72	J528/2019 11/08/2018	none	11/29/2018	\$2,798.75
CONSERVATION					-
DEPARTMENT OF CONSERVATION	RF.HN72	J533/2019 11/08/2018	none	11/29/2018	\$945.00
PUBLIC WORKS/CC TREAS	RF.CC01	1519048529 10/29/2018	none	11/01/2018	\$4,275.83
PUBLIC WORKS/CC TREAS	RF.CC01	1519048529 10/29/2018	none	11/01/2018	\$1,973.94
PUBLIC WORKS/CC TREAS	RF.CC01	1519048529 10/29/2018	none	11/01/2018	\$5,990.88
PUBLIC WORKS/CC TREAS	RF.CC01	1519048529 10/29/2018	none	11/01/2018	\$2,588.14
PUBLIC WORKS/CC TREAS	RF.CC01	1519048529 10/29/2018	none	11/01/2018	\$14,259.31
PUBLIC WORKS/CC TREAS	RF.CC01	1519048529 10/29/2018	none	11/01/2018	\$1,667.49
PUBLIC WORKS/CC TREAS	RF.CC01	1519048529 10/29/2018	none	11/01/2018	\$11,034.02
PUBLIC WORKS/CC TREAS	RF.CC01	1519048529 10/29/2018	none	11/01/2018	\$30,286.49

12/5/2018 - MWP Expenditures

Regional Flood Control District Monthly Expenditures Maintenance Work Program 11/1/2018 to 11/30/2018

,

Vendor	Facility	Invoice No. Inv. Date	P.O. Number	Date Paid	Amount
PUBLIC WORKS/CC TREAS	RF.CC01	4019000054 11/30/201	8 none	11/30/2018	\$9,700.00
PUBLIC WORKS/CC TREAS	RF.CC01	4019000063 11/30/201	8 none	11/30/2018	\$10,983.75
PUBLIC WORKS/CC TREAS	RF.CC02	1519048529 10/29/201	8 none	11/01/2018	\$721.22
PUBLIC WORKS/CC TREAS	RF.CC02	1519048529 10/29/201	8 none	11/01/2018	\$6,359.15
PUBLIC WORKS/CC TREAS	RF.CC02	4019000055 11/30/201	8 none	11/30/2018	\$850.00
PUBLIC WORKS/CC TREAS	RF.CC03	1519048529 10/29/201	8 none	11/01/2018	\$2,125.66
PUBLIC WORKS/CC TREAS	RF.CC03	1519048529 10/29/201	8 none	11/01/2018	\$1,022.42
PUBLIC WORKS/CC TREAS	RF.CC03	1519048529 10/29/201	8 none	11/01/2018	\$64,551.30
PUBLIC WORKS/CC TREAS	RF.CC03	1519048529 10/29/201	8 none	11/01/2018	\$13,413.75
PUBLIC WORKS/CC TREAS	RF.CC03	1519048529 10/29/201	8 none	11/01/2018	\$1,324.88
PUBLIC WORKS/CC TREAS	RF.CC03	1519048529 10/29/201	8 none	11/01/2018	\$262.56
PUBLIC WORKS/CC TREAS	RF.CC03	1519048529 10/29/201	8 none	11/01/2018	\$19,492.48
PUBLIC WORKS/CC TREAS	RF.CC03	1519048529 10/29/201	8 none	11/01/2018	\$13,098.48
PUBLIC WORKS/CC TREAS	RF.CC03	1519048529 10/29/201	8 . none	11/01/2018	\$175.95
PUBLIC WORKS/CC TREAS	RF.CC03	4019000056 11/30/201	8 none	11/30/2018	\$3,289.00
PUBLIC WORKS/CC TREAS	RF.CC03	4019000064 11/30/201	8 none	11/30/2018	\$7,275.00
PUBLIC WORKS/CC TREAS	RF.CC05	1519048529 10/29/201	8 none	11/01/2018	\$1,708.14
PUBLIC WORKS/CC TREAS	RF.CC05	1519048529 10/29/201	8 none	11/01/2018	\$455.52
PUBLIC WORKS/CC TREAS	RF.CC05	1519048529 10/29/201	8 none	11/01/2018	\$20,260.92
PUBLIC WORKS/CC TREAS	RF.CC05	1519048529 10/29/201	8 none	11/01/2018	\$2,431.72
PUBLIC WORKS/CC TREAS	RF.CC05	1519048529 10/29/201	8 none	11/01/2018	\$24,050.20
PUBLIC WORKS/CC TREAS	RF.CC05	1519048529 10/29/201	8 none	11/01/2018	\$3,604.45
PUBLIC WORKS/CC TREAS	RF.CC05	4019000057 11/30/201	8 none	11/30/2018	\$1,700.00
PUBLIC WORKS/CC TREAS	RF.CC05	4019000058 11/30/201	8 none	11/30/2018	\$533.93
PUBLIC WORKS/CC TREAS	RF.CC05	4019000065 11/30/201	8 none	11/30/2018	\$2,440.00
PUBLIC WORKS/CC TREAS	RF.CC06	1519048529 10/29/201	8 none	11/01/2018	\$1,475.33
PUBLIC WORKS/CC TREAS	RF.CC06	1519048529 10/29/201	8 none	11/01/2018	\$404.09
PUBLIC WORKS/CC TREAS	RF.CC06	1519048529 10/29/201	8 none	11/01/2018	\$1,136.31
PUBLIC WORKS/CC TREAS	RF.CC06	1519048529 10/29/201	8 none	11/01/2018	\$9,051.29
PUBLIC WORKS/CC TREAS	RF.CC06	1519048529 10/29/201	8 none	11/01/2018	\$1,681.55
PUBLIC WORKS/CC TREAS	RF.CC06	1519048529 10/29/201	8 none	11/01/2018	\$932.17
PUBLIC WORKS/CC TREAS	RF.CC06	1519048529 10/29/201	8 none	11/01/2018	\$9,316.12
PUBLIC WORKS/CC TREAS	RF.CC06	4019000059 11/30/201	8 none	11/30/2018	\$3,650.00
PUBLIC WORKS/CC TREAS	RF.CC06	4019000066 11/30/201	8 none	11/30/2018	\$5,390.00
PUBLIC WORKS/CC TREAS	RF.CC07	1519048529 10/29/201	8 none	11/01/2018	\$151.84
PUBLIC WORKS/CC TREAS	RF.CC07	1519048529 10/29/201	8 none	11/01/2018	\$1,967.18
PUBLIC WORKS/CC TREAS	RF.CC07	1519048529 10/29/201	8 none	11/01/2018	\$6,519.67
,					

12/5/2018 - MWP Expenditures

Regional Flood Control District Monthly Expenditures Maintenance Work Program 11/1/2018 to 11/30/2018

Vendor	<u>Facility</u>	Invoice No. Inv. Date	P.O. Number	Date Paid	<u>Amount</u>
PUBLIC WORKS/CC TREAS	RF.CC08	1519048529 10/29/2018	none	11/01/2018	\$37.97
PUBLIC WORKS/CC TREAS	RF.CC08	1519048529 10/29/2018	none	11/01/2018	\$120.82
PUBLIC WORKS/CC TREAS	RF.CC09	1519048529 10/29/2018	none	11/01/2018	\$379.61
PUBLIC WORKS/CC TREAS	RF.CC09	1519048529 10/29/2018	none	11/01/2018	\$80.81
PUBLIC WORKS/CC TREAS	RF.CC09	4019000060 11/30/2018	none	11/30/2018	\$225.00
PUBLIC WORKS/CC TREAS	RF.CC10	1519048529 10/29/2018	none	11/01/2018	\$189.81
PUBLIC WORKS/CC TREAS	RF.CC10	1519048529 10/29/2018	none	11/01/2018	\$227.76
PUBLIC WORKS/CC TREAS	RF.CC10	1519048529 10/29/2018	none	11/01/2018	\$3,855.61
PUBLIC WORKS/CC TREAS	RF.CC10	1519048529 10/29/2018	none	11/01/2018	\$4,387.58
PUBLIC WORKS/CC TREAS	RF.CC10	4019000067 11/30/2018	none	11/30/2018	\$500.00
PUBLIC WORKS/CC TREAS	RF.CC11	1519048529 10/29/2018	none	11/01/2018	\$189.81
PUBLIC WORKS/CC TREAS	RF.CC11	1519048529 10/29/2018	none	11/01/2018	\$75.92
PUBLIC WORKS/CC TREAS	RF.CC11	1519048529 10/29/2018	none	11/01/2018	\$860.30
PUBLIC WORKS/CC TREAS	RF.CC11	1519048529 10/29/2018	none	11/01/2018	\$3,527.24
PUBLIC WORKS/CC TREAS	RF.CC14	1519048529 10/29/2018	none	11/01/2018	\$75.45
PUBLIC WORKS/CC TREAS	RF.CC14	4019000068 11/30/2018	none	11/30/2018	\$2,455.00
PUBLIC WORKS/CC TREAS	RF.CC15	1519048529 10/29/2018	none	11/01/2018	\$267.42
PUBLIC WORKS/CC TREAS	RF.CC16	1519048529 10/29/2018	none	11/01/2018	\$189.80
PUBLIC WORKS/CC TREAS	RF.CC16	1519048529 10/29/2018	none	11/01/2018	\$759.18
PUBLIC WORKS/CC TREAS	RF.CC16	1519048529 10/29/2018	none	11/01/2018	\$1,234.72
PUBLIC WORKS/CC TREAS	RF.CC16	1519048529 10/29/2018	none	11/01/2018	\$13,179.25
PUBLIC WORKS/CC TREAS	RF.CC16	4019000061 11/30/2018	none	11/30/2018	\$850.00
PUBLIC WORKS/CC TREAS	RF.CC16	4019000069 11/30/2018	none	11/30/2018	\$1,038.75
PUBLIC WORKS/CC TREAS	RF.CC18	1519048529 10/29/2018	none	11/01/2018	\$267.42
PUBLIC WORKS/CC TREAS	RF.CC18	1519048529 10/29/2018	none	11/01/2018	\$267.42
PUBLIC WORKS/CC TREAS	RF.CC18	4019000070 11/30/2018	none	11/30/2018	\$1,105.00
PUBLIC WORKS/CC TREAS	RF.CC19	1519048529 10/29/2018	none	11/01/2018	\$227.75
PUBLIC WORKS/CC TREAS	RF.CC19	1519048529 10/29/2018	none	11/01/2018	\$694.67
PUBLIC WORKS/CC TREAS	RF.CC19	1519048529 10/29/2018	none	11/01/2018	\$2,929.01
PUBLIC WORKS/CC TREAS	RF.CC20	4019000071 11/30/2018	none	11/30/2018	\$605.00
PUBLIC WORKS/CC TREAS	RF.CC21	1519048529 10/29/2018	none	11/01/2018	\$455.51
PUBLIC WORKS/CC TREAS	RF.CC21	1519048529 10/29/2018	none	11/01/2018	\$1,633.32
PUBLIC WORKS/CC TREAS	RF.CC21	1519048529 10/29/2018	none	11/01/2018	\$2,087.07
PUBLIC WORKS/CC TREAS	RF.CC21	4019000062 11/30/2018	none	11/30/2018	\$850.00
,		Total Expenditures			\$542,084.37
		Grand Total		 	\$542,084.37

12/5/2018 - MWP Expenditures .

Regional Flood Control District Maintenance Work Program Status Report - Fiscal Year2018

Boulder City

Doulati				
<u>Facility</u>	Facility Name	Budget	-	Amount Remaining
RF.BC01	-	\$150,000.00	\$135,467.38	\$14,532.62
	Georgia/Buchanan Watershed	\$87,350.00	\$48,022.28	\$39,327.72
	North Railroad Watershed	\$36,650.00	\$8,495.81	\$28,154.19
RF.BC04	West Airport Watershed	\$26,000.00	\$17,584.63	\$8,415.37
		\$300,000.00	\$209,570.10	\$90,429.90
Clark Co	unty			
Facility	Facility Name	Budget	Amount Spent	Amount Remaining
RF.CC01	Flamingo Wash	\$1,167,200.00	\$688,012.00	\$479,188.00
RF.CC02		\$111,500.00	\$29,874.22	\$81,625.78
RF.CC03	-	\$533,000.00	\$363,756.22	\$169,243.78
	Las Vegas Range Wash	\$497,800.00	\$240,268.08	\$257,531.92
RF.CC06	Tropicana Wash	\$276,500.00	\$162,724.70	\$113,775.30
RF.CC07	•	\$48,000.00	\$34,600.79	\$13,399.21
RF.CC08	Monson Channel	\$94,700.00	\$7,561.30	\$87,138.70
RF.CC09	Rawhide Channel	\$80,000.00	\$10,401.59	\$69,598.41
	Van Buskirk Channel	\$40,000.00	\$33,288.37	\$6,711.63
	Flamingo Wash North Fork	\$44,000.00	\$32,937.23	\$11,062.77
	Laughlin Washes	\$36,000.00	\$7,887.99	\$28,112.01
RF.CC15	Moapa Valley	\$137,800.00	\$98,602.72	\$39,197.28
RF.CC16	Blue Diamond Wash	\$264,000.00	\$210,332.79	\$53,667.21
RF.CC17	Searchlight	\$2,000.00	\$678.40	\$1,321.60
RF.CC18	Bunkerville	\$33,200.00	\$17,918.90	\$15,281.10
RF.CC19	Pittman Wash	\$42,500.00	\$15,505.52	\$26,994.48
RF.CC20	Indian Springs	\$9,000.00	\$2,007.92	\$6,992.08
RF.CC21	Northern Beltway Channels	\$70,000.00	\$15,942.01	\$54,057.99
		\$3,487,200.00	\$1,972,300.75	\$1,514,899.25
Henderso	n			
Facility	Facility Name	Budget	Amount Spent	Amount Remaining
	C1 North	\$242,002.92	\$242,002.92	\$0.00
RF.HN66	C1 South	\$1,081,291.27	\$861,925.37	\$219,365.90
	Pittman Central NE	\$147,276.12	\$147,276.12	\$0.00
	Pittman Central SE	\$108,419.35	\$48,419.35	\$60,000.00
	Pittman Central NW	\$219,810.38	\$219,810.38	\$0.00
RF.HN70	Pittman Central SW	\$97,488.42	\$97,488.42	\$0.00
RF.HN71	Pittman Anthem Inspirada	\$36,433.98	\$35,535.45	\$898.53
RF.HN72	Pittman Seven Hills	\$134,129.57	\$133,231.05	\$898.52
RF.HN73	Pittman West Henderson	\$10,697.99	\$10,697.99	\$0.00
		\$2,077,550.00	\$1,796,387.05	\$281,162.95
Las Vega	S			,
<u>Facility</u>	<u>Facility Name</u>	Budget	Amount Spent	Amount Remaining
RF.LV51		\$213,000.00	\$53,344.78	\$159,655.22
	Gowan/Angel Pk/Lone Mtn System	\$600,000.00	\$503,506.46	\$96,493.54
RF.LV53	-	\$50,000.00	\$38,601.67	\$11,398.33
12.2.00	Sys	,		

12/7/2018 - MWP Status Report

Regional Flood Control District

,

Maintenance Work Program Status Report - Fiscal Year2018

Facility Facility Name	-	Budget	Amount Spent	Amount Remaining
RF.LV54 Las Vegas Wash Syste	em	\$576,000.00	\$493,399.82	\$82,600.18
RF.LV55 Meadows/Oakey Syste	em	\$247,000.00	\$216,224.40	\$30,775.60
RF.LV56 Washington Ave/LV (Creek	\$54,000.00	\$21,536.60	\$32,463.40
RF.LV57 US95/Outer Beltway/	Ann Road System	\$1,085,000.00	\$1,013,863.37	\$71,136.63
		\$2,825,000.00	\$2,340,477.10	\$484,522.90
Mesquite				
Facility Facility Name		Budget	Amount Spent	Amount Remaining
RF.ME01 Mesquite Town Wash		\$21,308.00	\$21,308.00	\$0.00
RF.ME02 Abbott Wash Channel		\$20,516.15	\$20,516.15	\$0.00
RF.ME04 Town Wash Detention	ı Basin	\$188,993.61	\$188,993.61	\$0.00
RF.ME07 Pulsipher Wash		\$14,966.44	\$14,966. 4 4	\$0.00
RF.ME08 Abbott Wash Detentio	on Basin	\$69,007.25	\$69,007.25	\$0.00
RF.ME09 Pulsipher Wash Deten	tion Basin	\$20,008.55	\$20,008.55	\$0.00
		\$334,800.00	\$334,800.00	\$0.00
North Las Vegas				
Facility Facility Name		Budget	Amount Spent	Amount Remaining
RF.NL01 LV Wash "N" Channe	1	\$46,698.34	\$46,471.81	\$226.53
RF.NL02 Las Vegas Wash-Mide	ile	\$156,779.65	\$156,553.12	\$226.53
RF.NL03 LV Wash-King Charle	es Channel	\$23,100.39	\$22,873.86	\$226.53
RF.NL04 Vandenberg Detention	a Basin	\$619,271.90	\$619,271.90	\$0.00
RF.NL05 North Las Vegas Dete	ntion Basin	\$3,971.04	\$3,971.04	\$0.00
RF.NL06 Upper LVW DB & M	occasin Levee	\$130,877.16	\$128,750.16	\$2,127.00
RF.NL07 Carey/Lake Mead Det	ention Basin	\$37,260.85	\$37,260.85	\$0.00
RF.NL08 Gowan Outfall Channel	el	\$18,696.40	\$18,696.40	\$0.00
RF.NL10 Upper Las Vegas Was	h	\$5,367.29	\$5,367.29	\$0.00
RF.NL11 Clayton Street Channel	el	\$11,782.31	\$11,555.78	\$226.53
RF.NL12 Lower Las Vegas Dete	ention Basin	\$101,367.81	\$101,367.81	\$0.00
RF.NL13 West Trib-Ranch Hou DB	se to Lower LV	\$78,790.88	\$78,564.34	\$226.54
RF.NL14 Trib to Western Trib @	a) Craig Rd	\$33,579.64	\$33,579.64	\$0.00
RF.NL15 Las Vegas Wash-Smo	ke Ranch	\$11,056.43	\$11,056.43	\$0.00
RF.NL16 Upper Las Vegas Was	h Channel	\$29,783.27	\$29,783.27	\$0.00
RF.NL17 Range Wash-LVW Di	version & Levee	\$466.15	\$466.15	\$0.00
RF.NL18 Cheyenne Peaking Bas	sin	\$18,876.30	\$18,876.30	\$0.00
RF.NL19 LVW-Middle, Cheyen Ave		\$449,774.19	\$449,573.69	\$200.50
		\$1,777,500.00	\$1,774,039.84	\$3,460.16
	Program Total	\$10,802,050.00	\$8,427,574.84	\$2,374,475.16

.

Regional Flood Control District Maintenance Work Program Status Report - Fiscal Year2019

Boulder City

Doulder				
Facility	Facility Name	Budget		Amount Remaining
RF.BC01	Hemenway Watershed	\$182,000.00	\$32,912.72	\$149,087.28
	Georgia/Buchanan Watershed	\$65,000.00	\$0.00	\$65,000.00
	North Railroad Watershed	\$20,000.00	\$7,323.48	\$12,676.52
RF.BC04	West Airport Watershed	\$33,000.00	\$938.32	\$32,061.68
		\$300,000.00	\$41,174.52	\$258,825.48
Clark Co	unty			
<u>Facility</u>	Facility Name	Budget	Amount Spent	Amount Remaining
RF.CC01	Flamingo Wash	\$881,500.00	\$124,759.85	\$756,740.15
RF.CC02	Las Vegas Wash	\$313,000.00	\$10,480.37	\$302,519.63
RF.CC03	Duck Creek	\$455,500.00	\$135,898.48	\$319,601.52
RF.CC05	Las Vegas Range Wash	\$2,609,500.00	\$66,860.85	\$2,542,639.15
RF.CC06	Tropicana Wash	\$265,000.00	\$43,986.86	\$221,013.14
RF.CC07	Airport Channel	\$48,500.00	\$8,638.69	\$39,861.31
RF.CC08	Monson Channel	\$1,854,700.00	\$158.79	\$1,854,541.21
RF.CC09	Rawhide Channel	\$63,500.00	\$2,035.42	\$61,464.58
RF.CC10	Van Buskirk Channel	\$37,000.00	\$9,160.76	\$27,839.24
RF.CC11	Flamingo Wash North Fork	\$45,000.00	\$4,653.27	\$40,346.73
RF.CC14	Laughlin Washes	\$39,500.00	\$2,530.45	\$36,969.55
RF.CC15	Moapa Valley	\$120,500.00	\$267.42	\$120,232.58
RF.CC16	Blue Diamond Wash	\$147,500.00	\$19,801.70	\$127,698.30
RF.CC17	Searchlight	\$7,500.00	\$0.00	\$7,500.00
RF.CC18	Bunkerville	\$14,500.00	\$1,639.84	\$12,860.16
RF.CC19	Pittman Wash	\$41,500.00	\$6,401.43	\$35,098.57
RF.CC20	Indian Springs	\$13,500.00	\$605.00	\$12,895.00
RF.CC21	Northern Beltway Channels	\$34,000.00	\$7,575.90	\$26,424.10
		\$6,991,700.00	\$445,455.08	\$6,546,244.92
Henderso	n			
Facility	Facility Name	Budget	Amount Spent	Amount Remaining
	C1 North	\$1,348,064.18	\$30,691.66	\$1,317,372.52
RF.HN66	C1 South	\$397,814.74	\$194,197.92	\$203,616.82
RF.HN67	Pittman Central NE	\$68,800.00	\$24,252.37	\$44,547.63
RF.HN68	Pittman Central SE	\$39,000.00	\$10,543.28	\$28,456.72
RF.HN69	Pittman Central NW	\$113,021.08	\$69,911.94	\$43,109.14
RF.HN70	Pittman Central SW	\$22,000.00	\$3,070.42	\$18,929.58
RF.HN71	Pittman Anthem Inspirada	\$26,000.00	\$4,697.73	\$21,302.27
RF.HN72	Pittman Seven Hills	\$19,000.00	\$6,348.24	\$12,651.76
RF.HN73	Pittman West Henderson	\$4,300.00	\$2,017.78	\$2,282.22
		\$2,038,000.00	\$345,731.34	\$1,692,268.66
Las Vega	S			
Facility	Facility Name	Budget	Amount Spent	Amount Remaining
RF.LV51		\$100,000.00	\$16,185.69	\$83,814.31
	Gowan/Angel Pk/Lone Mtn System	\$700,000.00	\$13,555.20	\$686,444.80
	Lake Mead/Smoke Ranch/Washington	\$100,000.00	\$8,710.55	\$91,289.45
14.12.00	Sys			
	-			

12/5/2018 - MWP Status Report

Regional Flood Control District

Maintenance Work Program Status Report - Fiscal Year 2019

E- allia.				
Facility	Facility Name	Budget		Amount Remaining
RF.LV54	Las Vegas Wash System	\$700,000.00	\$84,300.65	\$615,699.35
RF.LV55	Meadows/Oakey System	\$100,000.00	\$2,946.56	\$97,053.44
RF.LV56	6	\$225,000.00	\$1,858.11	\$223,141.89
RF.LV57	US95/Outer Beltway/Ann Road System	\$900,000.00	\$13,980.72	\$886,019.28
		\$2,825,000.00	\$141,537.48	\$2,683,462.52
Mesquite				
<u>Facility</u>	Facility Name	Budget	Amount Spent	Amount Remaining
RF.ME01	Mesquite Town Wash	\$19,000.00	\$889.12	\$18,110.88
RF.ME02	Abbott Wash Channel	\$14,300.00	\$86.72	\$14,213.28
RF.ME04	Town Wash Detention Basin	\$292,400.00	\$84,907.05	\$207,492.95
RF.ME07	Pulsipher Wash	\$29,400.00	\$1,200.28	\$28,199.72
RF.ME08	Abbott Wash Detention Basin	\$60,000.00	\$20,229.28	\$39,770.72
RF.ME09	Pulsipher Wash Detention Basin	\$29,700.00	\$8,294.46	\$21,405.54
		\$444,800.00	\$115,606.91	\$329,193.09
North Las	s Vegas		ŗ	,
Facility	<u>Facility Name</u>	Budget	Amount Spent	Amount Remaining
RF.NL01	LV Wash "N" Channel	\$67,575.00	\$895.94	\$66,679.06
RF.NL02	Las Vegas Wash-Middle	\$115,165.38	\$35,553.76	\$79,611.62
RF.NL03	LV Wash-King Charles Channel	\$57,071.00	\$10,810.52	\$46,260.48
RF.NL04	Vandenberg Detention Basin	\$112,747.74	\$1,331.50	\$111,416.24
RF.NL05	North Las Vegas Detention Basin	\$106,432.06	\$2,998.84	\$103,433.22
RF.NL06	Upper LVW DB & Moccasin Levee	\$341,368.98	\$274,608.81	\$66,760.17
RF.NL07	Carey/Lake Mead Detention Basin	\$103,071.00	\$32,447.36	\$70,623.64
RF.NL08	Gowan Outfall Channel	\$57,571.00	\$3,113.07	\$54,457.93
RF.NL10	Upper Las Vegas Wash	\$21,000.00	\$2,133.56	\$18,866.44
RF.NL11	Clayton Street Channel	\$47,571.00	\$9,107.39	\$38,463.61
	Lower Las Vegas Detention Basin	\$140,027.42	\$66,160.23	\$73,867.19
RF.NL13	West Trib-Ranch House to Lower LV	\$58,071.00	\$19,849.87	\$38,221.13
	DB			
	Trib to Western Trib @ Craig Rd	\$49,571.00	\$4,302.55	\$45,268.45
RF.NL15	Las Vegas Wash-Smoke Ranch	\$45,571.00	\$421.03	\$45,149.97
RF.NL16	Upper Las Vegas Wash Channel	\$140,363.28	\$7,222.27	\$133,141.01
RF.NL17	Range Wash-LVW Diversion & Levee	\$186,252.14	\$130,455.96	\$55,796.18
RF.NL18	Cheyenne Peaking Basin	\$68,071.00	\$12,339.03	\$55,731.97
		\$1,717,500.00	\$613,751.69	\$1,103,748.31
		01 / 31 M 000 00		
	Program Total	\$14,317,000.00	\$1,703,257.02	\$12,613,742.98

.

REGIONAL FLOOD CONTROL DISTRICT FUND 3300 - BOND DEBT SERVICE FUND FUND BALANCE REPORT NOVEMBER 2018

BEGINNING CASH BALANCE Accruals/Adjustments	27,893,360.96 0.00	
TOTAL BEGINNING CASH BALANCE		\$27,893,360.96
REVENUES:		
Interest Income	0.00	
Fund 2860 - Transfer In Debt Service	3,211,054.50	
Bonds Issued	0.00	
Premium on Bonds Issued	0.00	
Miscellaneous Other Revenue	0.00	
Accruals/Adjustments		
Miscellaneous Accruals/Adjustments	0.00	
TOTAL MONTHLY REVENUES		\$3,211,054.50
EXPENDITURES:		
Professional Services	(625.00)	
Debt Service Payments*	(28,967,415.00)	
Payments to Escrow Agent	2,080,818.75	
Transfers Out to Other Funds	0.00	
Accruals/Adjustments		
Miscellaneous Accruals/Adjustments	0.00	
TOTAL MONTHLY EXPENSES		(\$26,887,221.25)
ENDING CASH BALANCE:		\$4,217,194.21

*Principal payments paid annually (November); Interest payments paid semi-annually (May and November)

,

REGIONAL FLOOD CONTROL DISTRICT FUND 4430 - CONSTRUCTION FUND FUND BALANCE REPORT NOVEMBER 2018

NOVEMBER 2010		
BEGINNING CASH BALANCE:		
Cash in Custody of Treasurer	122,660,621.98	
Custodial Account Cash Balance	10,521,305.04	
Accruals/Adjustments	0.00	
TOTAL BEGINNING CASH BALANCE		\$133,181,927.02
REVENUES:		
Fund 2860 - Transfer In Budgeted Transfer	4,300,000.00	
Fund 3300 - Transfer In Bond Proceeds	0.00	
Custodial Account - Transfer In to Treasurer	6,100,000.00	
Interest Earnings	0.00	
Custodial Account Interest Earnings	0.00	
Proceeds from Bonds and Loans	0.00	
Miscellaneous Other Revenue	0.00	
Accruals/Adjustments	0.00	
Miscellaneous Accruals/Adjustments	0.00	
TOTAL MONTHLY REVENUES		\$10,400,000.00
EXPENDITURES:		
Capital Improvement Program	(6,687,763.56)	
Professional Services	0.00	
Project Reimbursements	0.00	
Fund 2860 - Transfer Out Interest Earnings	0.00	
Fund 2860 - Transfer Out ILA Closeout/Reductions	0.00	
Custodial Account - Transfer Out to Treasurer	(6,100,000.00)	
Accruals/Adjustments	0.00	
Contracts Retention Payable	267,630.67	
Contracts Retention Interest Payable	0.00	
Accounts Payable	(361,957.60)	
Miscellaneous Accruals/Adjustments	0.00	
TOTAL MONTHLY EXPENDITURES		(\$12,882,090.49)
ENDING CASH BALANCE:		
Cash in Custody of Treasurer	126,278,531.49	
Custodial Account Cash Balance	4,421,305.04	
ENDING CASH BALANCE:	-	\$130,699,836.53

.

,

Regional Flood Control District Monthly Expenditures Capital Improvement Program 11/1/2018 to 11/30/2018

Fund 4430

Fiscal Year 2019

Vendor	Project	<u>Invoice No.</u>	Inv. Date	P.O. Number	<u>Date Paid</u>	<u>Amount</u>
CEEC INC	RF.HEN16F17	#5	11/13/2018	4800008797 00010	11/29/2018	\$52,525.00
CITY OF LAS VEGAS	RF.LAS16P15	271795	10/18/2018	4800007389 00010	11/01/2018	\$3,778.71
CITY OF LAS VEGAS	RF.LAS29C16	271879	10/25/2018	4500255470 00010	11/06/2018	\$3,379.79
CITY OF NORTH LAS VEGAS	RF.NLV03E13	9258	11/19/2018	4800006067 00010	11/30/2018	\$224.41
CITY OF NORTH LAS VEGAS	RF.NLV03F17	9263	11/19/2018	4800008161 00010	11/30/2018	\$19,265.83
CITY OF NORTH LAS VEGAS	RF.NLV03G17	9261	11/19/2018	4800008160 00010	11/30/2018	\$1,333.91
CITY OF NORTH LAS VEGAS	RF.NLV03H17	9259	11/19/2018	4800008676 00020	11/30/2018	\$5,269.37
CITY OF NORTH LAS VEGAS	RF.NLV03118	9262	11/19/2018	4800008711 00010	11/30/2018	\$495,991.75
CITY OF NORTH LAS VEGAS	RF.NLV03118	9262	11/19/2018	4800008711 00020	11/30/2018	\$2,720.59
CITY OF NORTH LAS VEGAS	RF.NLV04K17	9264	11/19/2018	4800008195 00010	11/30/2018	\$1,250.71
CITY OF NORTH LAS VEGAS	RF.NLV09E11	9257	11/19/2018	4800004139 00030	11/30/2018	\$8,242.14
CITY OF NORTH LAS VEGAS	RF.NLV17C16	9260	11/19/2018	4800007933 00010	11/30/2018	\$8,875.15
FISHER SAND & GRAVEL CO	RF.HEN16F17	HEN16F17#3	10/03/2018	4800008656 00010	11/01/2018	\$893,602.77
FISHER SAND & GRAVEL CO	RF.HEN16F17	HEN16F17#4	10/31/2018	4800008656 00010	11/30/2018	\$4,074,390.52
LAS VEGAS PAVING CORP	RF.HEN05G16	HEN05G16#6	08/31/2018	4800008614 00010	11/08/2018	\$384,620.00
NINYO AND MOORE	RF.HEN05G16	222375	10/29/2018	4800008838 00010	11/14/2018	\$23,683.75
PUBLIC WORKS/CC TREAS	RF.CLA04E99	1519054116	11/13/2018	none	11/13/2018	\$7,873.10
PUBLIC WORKS/CC TREAS	RF.CLA08S13	1519054774	11/14/2018	none	11/14/2018	\$33,487.28
PUBLIC WORKS/CC TREAS	RF.CLA08S13	1519054775	11/14/2018	none	11/14/2018	\$57,637.82
PUBLIC WORKS/CC TREAS	RF.CLA08S13	1519054775	11/14/2018	none	11/14/2018	\$210.00
PUBLIC WORKS/CC TREAS	RF.CLA10H13	1519054776	11/14/2018	none	11/14/2018	\$39,630.69
PUBLIC WORKS/CC TREAS	RF.CLD19A17	1519054781	11/14/2018	none	11/14/2018	\$62,033.89
PUBLIC WORKS/CC TREAS	RF.MOA01F10	1519054773	11/14/2018	none	11/14/2018	\$549.45
PUBLIC WORKS/CC TREAS	RF.SEA03B17	1519050519	11/01/2018	none	11/01/2018	\$2,180.00
PUBLIC WORKS/CC TREAS	RF.SEA03B17	1519050520	11/01/2018	none	11/01/2018	\$5,308.75
PUBLIC WORKS/CC TREAS	RF.SEA03B17	1519053167	11/09/2018	none	11/09/2018	\$238,414.76
PUBLIC WORKS/CC TREAS	RF.SEA03B17	1519055577	11/15/2018	none	11/15/2018	\$1,417.50
PUBLIC WORKS/CC TREAS	RF.CLA15E13	1519054124	11/13/2018	none	11/13/2018	\$3,060.78
PUBLIC WORKS/CC TREAS	RF.CLA04W16	1519053171	11/09/2018	none	11/09/2018	\$241,717.14
PUBLIC WORKS/CC TREAS	RF.CLA04W16	1519054117	11/13/2018	none	11/13/2018	\$5,065.00
PUBLIC WORKS/CC TREAS	RF.CLA04W16	1519054123	11/13/2018	none	11/13/2018	\$5,373.00
VTN NEVADA	RF.HEN16A01	7520#58	11/10/2018	4800006059 00020	11/27/2018	\$4,650.00
		Fiscal Ye	ear Total			\$6,687,763.56
		Fur	nd Total			\$6,687,763.56

12/5/2018 - Project Expenditures

.

REGIONAL FLOOD CONTROL DISTRICT FUND 4440 - CAPITAL IMPROVEMENTS BOND FUND FUND BALANCE REPORT NOVEMBER 2018

BEGINNING CASH BALANCE: Accruals/Adjustments	10,377,948.73 0.00	
TOTAL BEGINNING CASH BALANCE		\$10,377,948.73
REVENUES:		
Interest Income	0.00	
Proceeds from Bonds and Loans	0.00	
Other	0.00	
TOTAL MONTHLY REVENUES		\$0.00
EXPENDITURES:		
Capital Improvement Program	(62,687.14)	
Professional Services	0.00	
Project Reimbursements	0.00	
Fund 4430 - Transfer Out Reallocated Expenses	0.00	
Accruals/Adjustments		
Contracts Retention Payable	3,134.36	
Contracts Retention Interest Payable	0.00	
Accounts Payable	0.00	
Miscellaneous Accruals/Adjustments	0.00	
TOTAL MONTHLY EXPENDITURES		(\$59,552.78)

ENDING CASH BALANCE:

\$10,318,395.95

Regional Flood Control District Monthly Expenditures Capital Improvement Program 11/1/2018 to 11/30/2018

Fund 4440

Fiscal Year 2019

<u>Vendor</u>	<u>Project</u>	Invoice No. Inv. Date	P.O. Number	<u>Date Paid</u>	<u>Amount</u>
LAS VEGAS PAVING CORP	RF.HEN23B16	HEN23B16#1 09/30/2018	4800008137 00010	11/28/2018	\$62,687.14
		4			
		Fiscal Year Total			\$62,687.14
		Fund Total			\$62,687.14

.

PAY-AS-YOU-GO FUNDED PROJECTS

ENTITY: Boulder City

BOU01C10

Hemenway System, Phase II Improvements Interlocal Amount \$745,000.00

Original Funding Date 02/11/2010 Expiration Date 01/14/2021

Category	ILC Funding Allocation	Amount Spent	Total Remaining
Right of Way	\$0.00	\$0.00	\$0.00
Pre-Design	\$0.00	\$0.00	\$0.00
Design	\$730,000.00	\$623,869.77	\$106,130.23
Construction	\$0.00	\$0.00	\$0.00
Const Engineering	\$0.00	\$0.00	\$0.00
Environmental	\$15,000.00	\$7,726.67	\$7,273.33
Other	\$0.00	\$0.00	\$0.00
Total	\$745,000.00	\$631,596.44	\$113,403.56

BOU01D17

Hemenway System, Phase IIA Improvements Interlocal Amount \$2,495,000.00

Original Funding Date 02/09/2017 Expiration Date 02/09/2020

Category	ILC Funding Allocation	Amount Spent	Total Remaining
Right of Way	\$0.00	\$0.00	\$0.00
Pre-Design	\$0.00	\$0.00	\$0.00
Design	\$0.00	\$0.00	\$0.00
Construction	\$2,200,000.00	\$0.00	\$2,200,000.00
Const Engineering	\$295,000.00	\$0.00	\$295,000.00
Environmental	\$0.00	\$0.00	\$0.00
Other	\$0.00	\$0.00	\$0.00
Total	\$2,495,000.00	\$0.00	\$2,495,000.00

BOU05J10 North Railroad Conveyance

Interlocal Amount \$530,000.00

Original Funding Date 02/11/2010 Expiration Date 06/30/2019

Category	ILC Funding Allocation	Amount Spent	Total Remaining
Right of Way	\$0.00	\$0.00	\$0.00
Pre-Design	\$0.00	\$0.00	\$0.00
Design	\$515,000.00	\$501,735.55	\$13,264.45
Construction	\$0.00	\$0.00	\$0.00
Const Engineering	\$0.00	\$0.00	\$0.00
Environmental	\$15,000.00	\$7,726.67	\$7,273.33
Other	\$0.00	\$0.00	\$0.00
Total	\$530,000.00	\$509,462.22	\$20,537.78

PAY-AS-YOU-GO FUNDED PROJECTS

BOU05M18

North Railroad Conveyance, Phase II Interlocal Amount \$2,843,962.00

Original Funding Date 06/14/2018 Expiration Date 06/28/2019

Category	ILC Funding Allocation	Amount Spent	Total Remaining
Right of Way	\$0.00	\$0.00	\$0.00
Pre-Design	\$0.00	\$0.00	\$0.00
Design	\$0.00	\$0.00	\$0.00
Construction	\$2,585,420.00	\$0.00	\$2,585,420.00
Const Engineering	\$258,542.00	\$0.00	\$258,542.00
Environmental	\$0.00	\$0.00	\$0.00
Other	\$0.00	\$0.00	\$0.00
Total	\$2,843,962.00	\$0.00	\$2,843,962.00

ENTITY: Clark County

CLA04E99

Flamingo Wash, McLeod Dr to Maryland PKWY Interlocal Amount \$2,980,000.00 Original Funding Date 08/12/1999 Expiration Date 06/30/2021

Category	ILC Funding Allocation	Amount Spent	Total Remaining
Right of Way	\$741,500.00	\$637,505.24	\$103,994.76
Pre-Design	\$0.00	\$0.00	\$0.00
Design	\$1,877,500.00	\$1,546,778.71	\$330,721.29
Construction	\$0.00	\$0.00	\$0.00
Const Engineering	\$0.00	\$0.00	\$0.00
Environmental	\$339,000.00	\$315,950.17	\$23,049.83
Other	\$22,000.00	\$17,086.99	\$4,913.01
Total	\$2,980,000.00	\$2,517,321.11	\$462,678.89

PAY-AS-YOU-GO FUNDED PROJECTS

CLA08Q13 Duck Creek at Dean Martin Interlocal Amount \$480,000.00

Original Funding Date 09/12/2013 Expiration Date 06/30/2019

Category	ILC Funding Allocation	Amount Spent	Total Remaining
Right of Way	\$50,500.00	\$42,319.67	\$8,180.33
Pre-Design	\$0.00	\$0.00	\$0.00
Design	\$414,000.00	\$360,225.48	\$53,774.52
Construction	\$0.00	\$0.00	\$0.00
Const Engineering	\$0.00	\$0.00	\$0.00
Environmental	\$15,500.00	\$10,865.00	\$4,635.00
Other	\$0.00	\$0.00	\$0.00
Total	\$480,000.00	\$413,410.15	\$66,589.85

CLA08R13

Duck Creek, Las Vegas Boulevard Interlocal Amount \$485,000.00

Original Funding Date 09/12/2013 Expiration Date 06/30/2020

Category	ILC Funding Allocation	Amount Spent	Total Remaining
Right of Way	\$22,000.00	\$20,147.60	\$1,852.40
Pre-Design	\$0.00	\$0.00	\$0.00
Design	\$463,000.00	\$378,113.81	\$84,886.19
Construction	\$0.00	\$0.00	\$0.00
Const Engineering	\$0.00	\$0.00	\$0.00
Environmental	\$0.00	\$0.00	\$0.00
Other	\$0.00	\$0.00	\$0.00
Total	\$485,000.00	\$398,261.41	\$86,738.59

CLA08S13

Silverado Ranch Detention Basin and Outfall Facilities Interlocal Amount \$1,370,000.00

Original Funding Date 09/12/2013 Expiration Date 06/30/2021

Category	ILC Funding Allocation	Amount Spent	Total Remaining
Right of Way	\$31,000.00	\$13,185.99	\$17,814.01
Pre-Design	\$0.00	\$0.00	\$0.00
Design	\$1,248,000.00	\$754,783.47	\$493,216.53
Construction	\$0.00	\$0.00	\$0.00
Const Engineering	\$0.00	\$0.00	\$0.00
Environmental	\$81,000.00	\$32,211.46	\$48,788.54
Other	\$10,000.00	\$0.00	\$10,000.00
Total	\$1,370,000.00	\$800,180.92	\$569,819.08

PAY-AS-YOU-GO FUNDED PROJECTS

CLA08W16 Duck Creek at Dean Martin Interlocal Amount \$3,787,357.00

Original Funding Date 10/13/2016 Expiration Date 06/30/2021

Category	ILC Funding Allocation	Amount Spent	Total Remaining
Right of Way	\$0.00	\$0.00	\$0.00
Pre-Design	\$0.00	\$0.00	\$0.00
Design	\$0.00	\$0.00	\$0.00
Construction	\$3,472,857.00	\$2,751,559.14	\$721,297.86
Const Engineering	\$314,500.00	\$0.00	\$314,500.00
Environmental	\$0.00	\$0.00	\$0.00
Other	\$0.00	\$0.00	\$0.00
Total	\$3,787,357.00	\$2,751,559.14	\$1,035,797.86

CLA10F10

Flamingo Wash, Industrial Road to Hotel Rio Drive Interlocal Amount \$46,000.00

Original Funding Date 04/08/2010 Expiration Date 06/30/2020

Category	ILC Funding Allocation	Amount Spent	Total Remaining
Right of Way	\$10,500.00	\$6,574.40	\$3,925.60
Pre-Design	\$0.00	\$0.00	\$0.00
Design	\$32,000.00	\$18,553.85	\$13,446.15
Construction	\$0.00	\$0.00	\$0.00
Const Engineering	\$0.00	\$0.00	\$0.00
Environmental	\$3,500.00	\$2,618.17	\$881.83
Other	\$0.00	\$0.00	\$0.00
Total	\$46,000.00	\$27,746.42	\$18,253.58

CLA10H13

Airport Channel - Naples Interlocal Amount \$1,150,000.00 Original Funding Date 09/12/2013 Expiration Date 06/30/2023

Category	ILC Funding Allocation	Amount Spent	Total Remaining
Right of Way	\$2,000.00	\$1,088.00	\$912.00
Pre-Design	\$0.00	\$0.00	\$0.00
Design	\$1,101,000.00	\$350,365.21	\$750,634.79
Construction	\$0.00	\$0.00	\$0.00
Const Engineering	\$0.00	\$0.00	\$0.00
Environmental	\$47,000.00	\$0.00	\$47,000.00
Other	\$0.00	\$0.00	\$0.00
Total	\$1,150,000.00	\$351,453.21	\$798,546.79

CLA15D12

LVW Sloan-Bonanza, Flam W below Nellis Interlocal Amount \$6,122,000.00

Original Funding Date 06/14/2012

Expiration Date 06/30/2020

Category	ILC Funding Allocation	Amount Spent	Total Remaining
Right of Way	\$22,000.00	\$9,552.24	\$12,447.76
Pre-Design	\$0.00	\$0.00	\$0.00
Design	\$5,246,000.00	\$4,672,763.02	\$573,236.98
Construction	\$0.00	\$0.00	\$0.00
Const Engineering	\$0.00	\$0.00	\$0.00
Environmental	\$220,000.00	\$94,464.74	\$125,535.26
Other	\$634,000.00	\$538,421.23	\$95,578.77
Total	\$6,122,000.00	\$5,315,201.23	\$806,798.77

CLA21A00

Orchard Detention Basin Interlocal Amount \$1,799,700.00

Original Funding Date	07/13/2000
Expiration Date	06/30/2021

Category	ILC Funding Allocation	Amount Spent	Total Remaining
Right of Way	\$448,000.00	\$382,123.56	\$65,876.44
Pre-Design	\$0.00	\$0.00	\$0.00
Design	\$1,073,000.00	\$802,900.43	\$270,099.57
Construction	\$0.00	\$0.00	\$0.00
Const Engineering	\$0.00	\$0.00	\$0.00
Environmental	\$251,900.00	\$172,595.02	\$79,304.98
Other	\$26,800.00	\$20,081.83	\$6,718.17
Total	\$1,799,700.00	\$1,377,700.84	\$421,999.16

CLA27C08

Flamingo Diversion - Rainbow Branch Interlocal Amount \$1,030,000.00

Original Funding Date 08/14/2008 Expiration Date 06/30/2019

Category	ILC Funding Allocation	Amount Spent	Total Remaining
Right of Way	\$33,000.00	\$11,521.30	\$21,478.70
Pre-Design	\$0.00	\$0.00	\$0.00
Design	\$897,000.00	\$768,717.56	\$128,282.44
Construction	\$0.00	\$0.00	\$0.00
Const Engineering	\$0.00	\$0.00	\$0.00
Environmental	\$10,000.00	\$8,791.09	\$1,208.91
Other	\$90,000.00	\$71,702.65	\$18,297.35
Total	\$1,030,000.00	\$860,732.60	\$169,267.40

CLA28D18

Vandenberg North DB, Collection & Outfall, Phase I Interlocal Amount \$3,765,000.00

Original Funding Date 12/13/2018 Expiration Date 06/30/2023

Category	ILC Funding Allocation	Amount Spent	Total Remaining
Right of Way	\$0.00	\$0.00	\$0.00
Pre-Design	\$0.00	\$0.00	\$0.00
Design	\$0.00	\$0.00	\$0.00
Construction	\$3,391,000.00	\$0.00	\$3,391,000.00
Const Engineering	\$374,000.00	\$0.00	\$374,000.00
Environmental	s~ \$0.00	\$0.00	\$0.00
Other	\$0.00	\$0.00	\$0.00
Total	\$3,765,000.00	\$0.00	\$3,765,000.00

CLA36A18

Owens Detention Basin, Collection & Outfall Interlocal Amount \$382,870.00

Original Funding Date 06/14/2018 Expiration Date 06/30/2023

Category	ILC Funding Allocation	Amount Spent	Total Remaining
Right of Way	\$0.00	\$0.00	\$0.00
Pre-Design	\$0.00	\$0.00	\$0.00
Design	\$382,870.00	\$0.00	\$382,870.00
Construction	\$0.00	\$0.00	. \$0.00
Const Engineering	\$0.00	\$0.00	\$0.00
Environmental	\$0.00	\$0.00	\$0.00
Other	\$0.00	\$0.00	\$0.00
Total	\$382,870.00	\$0.00	\$382,870.00

CLD19A17

Katie Avenue Storm Drain - Local Drainage Improvements Interlocal Amount \$767,277.50

Original Funding Date 07/13/2017

Expiration Date 06/30/2019

Category	ILC Funding Allocation	Amount Spent	Total Remaining
Right of Way	\$0.00	\$0.00	\$0.00
Pre-Design	\$0.00	\$0.00	\$0.00
Design	\$0.00	\$0.00	\$0.00
Construction	\$767,277.50	\$714,920.64	\$52,356.86
Const Engineering	\$0.00	\$0.00	\$0.00
Environmental	\$0.00	\$0.00	\$0.00
Other	\$0.00	\$0.00	\$0.00
Total	\$767,277.50	\$714,920.64	\$52,356.86

SEA03B17

Searchlight-South, Encinitas St. Storm Drain Interlocal Amount \$2,530,000.00

Original Funding Date 08/10/2017 Expiration Date 06/30/2022

Category	ILC Funding Allocation	Amount Spent	Total Remaining
Right of Way	\$0.00	\$0.00	\$0.00
Pre-Design	\$0.00	\$0.00	\$0.00
Design	\$0.00	\$0.00	\$0.00
Construction	\$2,330,000.00	\$1,325,333.01	\$1,004,666.99
Const Engineering	\$200,000.00	\$19,993.45	\$180,006.55
Environmental	\$0.00	\$0.00	\$0.00
Other	\$0.00	\$0.00	\$0.00
Total	\$2,530,000.00	\$1,345,326.46	\$1,184,673.54

ENTITY: Clark County Outlying

BUN01D11

Windmill Wash Detention Basin Expansion Interlocal Amount \$880,000.00

Original Funding Date 02/10/2011 Expiration Date 06/30/2021

Category	ILC Funding Allocation	Amount Spent	Total Remaining
Right of Way	\$41,000.00	\$39,928.04	\$1,071.96
Pre-Design	\$0.00	\$0.00	\$0.00
Design	\$656,000.00	\$620,496.24	\$35,503.76
Construction	\$0.00	\$0.00	\$0.00
Const Engineering	\$0.00	\$0.00	\$0.00
Environmental	\$179,000.00	\$176,298.63	\$2,701.37
Other	\$4,000.00	\$0.00	\$4,000.00
Total	\$880,000.00	\$836,722.91	\$43,277.09

GSP01B10

Goodsprings - Phase I Interlocal Amount \$83,400.00 Original Funding Date 03/11/2010 Expiration Date

06/30/2020

Category	ILC Funding Allocation	Amount Spent	Total Remaining
Right of Way	\$57,500.00	\$50,397.24	\$7,102.76
Pre-Design	\$0.00	\$0.00	\$0.00
Design	\$25,400.00	\$19,668.97	\$5,731.03
Construction	\$0.00	\$0.00	\$0.00
Const Engineering	\$0.00	\$0.00	\$0.00
Environmental	\$500.00	\$0.00	\$500.00
Other	\$0.00	\$0.00	\$0.00
Total	\$83,400.00	\$70,066.21	\$13,333.79

PAY-AS-YOU-GO FUNDED PROJECTS

LAU04A08 SR 163 at Casino Drive Interlocal Amount \$473,500.00

Original Funding Date 10/09/2008 Expiration Date 06/30/2021

Category	ILC Funding Allocation	Amount Spent	Total Remaining
Right of Way	\$11,500.00	\$3,926.29	\$7,573.71
Pre-Design	\$0.00	\$0.00	\$0.00
Design	\$386,500.00	\$322,188.96	\$64,311.04
Construction	\$0.00	\$0.00	\$0.00
Const Engineering	\$0.00	\$0.00	\$0.00
Environmental	\$75,500.00	\$71,559.46	\$3,940.54
Other	\$0.00	\$0.00	\$0.00
Total	\$473,500.00	\$397,674.71	\$75,825.29

MOA01B89

Muddy River West Levee, Moapa Valley Interlocal Amount \$13,501,000.00

Original Funding Date 05/11/1989 Expiration Date 06/30/2021

Category	ILC Funding Allocation	Amount Spent	Total Remaining
Right of Way	\$10,811,200.00	\$10,810,530.39	\$669.61
Pre-Design	\$0.00	\$0.00	\$0.00
Design	\$2,448,000.00	\$1,826,342.42	\$621,657.58
Construction	\$0.00	\$0.00	\$0.00
Const Engineering	\$0.00	\$0.00	\$0.00
Environmental	\$132,500.00	\$130,581.84	\$1,918.16
Other	\$109,300.00	\$108,590.00	\$710.00
Total	\$13,501,000.00	\$12,876,044.65	\$624,955.35

MOA01F10

Muddy River Logandale Levee Interlocal Amount \$1,753,000.00 Original Funding Date 03/11/2010 Expiration Date 06/30/2020

Category	ILC Funding Allocation	Amount Spent	Total Remaining
Right of Way	\$566,500.00	\$565,975.14	\$524.86
Pre-Design	\$0.00	\$0.00	\$0.00
Design	\$970,000.00	\$958,949.92	\$11,050.08
Construction	\$0.00	\$0.00	\$0.00
Const Engineering	\$0.00	\$0.00	\$0.00
Environmental	\$83,500.00	\$76,664.65	\$6,835.35
Other	\$133,000.00	\$113,960.31	\$19,039.69
Total	\$1,753,000.00	\$1,715,550.02	\$37,449.98

PAY-AS-YOU-GO FUNDED PROJECTS

MOA01H15

Muddy River Logandale Levee Interlocal Amount \$8,500,000.00

Original Funding Date 01/08/2015 Expiration Date 06/30/2020

Category	ILC Funding Allocation	Amount Spent	Total Remaining
Right of Way	\$0.00	\$0.00	\$0.00
Pre-Design	\$0.00	\$0.00	\$0.00
Design	\$0.00	\$0.00	\$0.00
Construction	\$7,900,000.00	\$7,825,914.65	\$74,085.35
Const Engineering	\$600,000.00	\$376,582.18	\$223,417.82
Environmental	\$0.00	\$0.00	\$0.00
Other	\$0.00	\$0.00	\$0.00
Total	\$8,500,000.00	\$8,202,496.83	\$297,503.17

MOA03A11

Fairgrounds Detention Basin Interlocal Amount \$964,000.00

Original Funding Date	02/10/2011
Expiration Date	06/30/2020

Category	ILC Funding Allocation	Amount Spent	Total Remaining
Right of Way	\$74,500.00	\$23,485.05	\$51,014.95
Pre-Design	\$0.00	\$0.00	\$0.00
Design	\$700,000.00	\$489,010.45	\$210,989.55
Construction	\$0.00	\$0.00	\$0.00
Const Engineering	\$0.00	\$0.00	\$0.00
Environmental	\$172,500.00	\$146,365.41	\$26,134.59
Other	\$17,000.00	\$0.00	\$17,000.00
Total	\$964,000.00	\$658,860.91	\$305,139.09

SEA03A09

Searchlight - South, Encinitas St Storm Drain Interlocal Amount \$138,000.00 Original Funding Date 08/13/2009 Expiration Date 06/30/2019

Category	ILC Funding Allocation	Amount Spent	Total Remaining
Right of Way	\$500.00	\$0.00	\$500.00
Pre-Design	\$0.00	\$0.00	\$0.00
Design	\$137,000.00	\$31,272.42	\$105,727.58
Construction	\$0.00	\$0.00	\$0.00
Const Engineering	\$0.00	\$0.00	\$0.00
Environmental	\$500.00	\$0.00	\$500.00
Other	\$0.00	\$0.00	\$0.00
Total	\$138,000.00	\$31,272.42	\$106,727.58

ENTITY: COE/Clark County

COEG294

Tropicana & Flamingo Washes Interlocal Amount \$36,259,348.00

Original Funding Date 01/12/1995

Expiration Date 06/30/2021

Category	ILC Funding Allocation	Amount Spent	Total Remaining
Right of Way	\$26,846,216.04	\$26,518,772.39	\$327,443.65
Pre-Design	\$0.00	\$0.00	\$0.00
Design	\$0.00	\$0.00	\$0.00
Construction	\$0.00	\$0.00	\$0.00
Const Engineering	\$0.00	\$0.00	\$0.00
Environmental	\$0.00	\$0.00	\$0.00
Other	\$9,413,131.96	\$9,363,742.46	\$49,389.50
Total	\$36,259,348.00	\$35,882,514.85	\$376,833.15

ENTITY: Henderson

HEN05E09 Pittman, Horizon Ridge Detention Basin Interlocal Amount \$792,285.00

Original Funding Date 12/10/2009 Expiration Date 06/30/2019

Category	ILC Funding Allocation	Amount Spent	Total Remaining
Right of Way	\$49,003.78	\$49,003.78	\$0.00
Pre-Design	\$0.00	\$0.00	\$0.00
Design	\$654,803.05	\$601,896.19	\$52,906.86
Construction	\$0.00	\$0.00	\$0.00
Const Engineering	\$0.00	\$0.00	\$0.00
Environmental	\$88,478.17	\$88,478.17	\$0.00
Other	\$0.00	\$0.00	\$0.00
Total	\$792,285.00	\$739,378.14	\$52,906.86

٦

HEN06H09

Equestrian Detention Basin Expansion	Original Funding Date	08/13/2009
Interlocal Amount \$346,797.00	Expiration Date	12/31/2018

Category	ILC Funding Allocation	Amount Spent	Total Remaining
Right of Way	\$29,013.00	\$29,013.00	\$0.00
Pre-Design	\$0.00	\$0.00	\$0.00
Design	\$285,236.00	\$273,267.65	\$11,968.35
Construction	\$0.00	\$0.00	\$0.00
Const Engineering	\$0.00	\$0.00	\$0.00
Environmental	\$12,818.00	\$12,818.00	\$0.00
Other	\$19,730.00	\$19,730.00	\$0.00
Total	\$346,797.00	\$334,828.65	\$11,968.35

HEN07F18

Whitney Ranch Channel Replacement Project Interlocal Amount \$448,800.00

Original Funding Date 08/09/2018 Expiration Date 06/30/2021

Category	ILC Funding Allocation	Amount Spent	Total Remaining
Right of Way	\$0.00	\$0.00	\$0.00
Pre-Design	\$0.00	\$0.00	\$0.00
Design	\$336,800.00	\$2,860.85	\$333,939.15
Construction	\$0.00	\$0.00	\$0.00
Const Engineering	\$0.00	\$0.00	\$0.00
Environmental	\$50,000.00	\$0.00	\$50,000.00
Other	\$62,000.00	\$0.00	\$62,000.00
Total	\$448,800.00	\$2,860.85	\$445,939.15

HEN16A01

Pittman North Detention Basin & Outfall Interlocal Amount \$2,181,514.00

Original Funding Date 07/12/2001 Expiration Date 12/31/2020

Category	ILC Funding Allocation	Amount Spent	Total Remaining
Right of Way	\$108,800.68	\$108,800.68	\$0.00
Pre-Design	\$0.00	\$0.00	\$0.00
Design	\$1,592,369.22	\$1,530,786.39	\$61,582.83
Construction	\$0.00	\$0.00	\$0.00
Const Engineering	\$0.00	\$0.00	\$0.00
Environmental	\$401,827.10	\$400,224.90	\$1,602.20
Other	\$78,517.00	\$49,131.32	\$29,385.68
Total	\$2,181,514.00	\$2,088,943.29	\$92,570.71

HEN16F17

Pittman North Detention Basin & Outfall, Phase III Interlocal Amount \$25,700,000.00

Original Funding Date 07/13/2017 Expiration Date 12/30/2019

Category	ILC Funding Allocation	Amount Spent	Total Remaining
Right of Way	\$0.00	\$0.00	\$0.00
Pre-Design	\$0.00	\$0.00	\$0.00
Design	\$0.00	\$0.00	\$0.00
Construction	\$24,500,000.00	\$7,187,269.09	\$17,312,730.91
Const Engineering	\$1,200,000.00	\$214,379.39	\$985,620.61
Environmental	\$0.00	\$0.00	\$0.00
Other	\$0.00	\$0.00	\$0.00
Total	\$25,700,000.00	\$7,401,648.48	\$18,298,351.52

HEN22A09

Anthem Pkwy Channel, Horizon Ridge to Sienna Heights Interlocal Amount \$179,474.00

_

Original Funding Date 07/09/2009

Expiration Date 06/30/2020

Category	ILC Funding Allocation	Amount Spent	Total Remaining
Right of Way	\$0.00	\$0.00	\$0.00
Pre-Design	\$0.00	\$0.00	\$0.00
Design	\$169,474.00	\$89,026.04	\$80,447.96
Construction	\$0.00	\$0.00	\$0.00
Const Engineering	\$0.00	\$0.00	\$0.00
Environmental	\$10,000.00	\$5,000.00	\$5,000.00
Other	\$0.00	\$0.00	\$0.00
Total	\$179,474.00	\$94,026.04	\$85,447.96

HEN23A09

Center Street Storm Drain Interlocal Amount \$584,255.00

Original Funding Date 08/13/2009 Expiration Date 12/31/2018

Category	ILC Funding Allocation	Amount Spent	Total Remaining
Right of Way	\$13,870.00	\$13,870.00	\$0.00
Pre-Design	\$0.00	\$0.00	\$0.00
Design	\$548,855.00	\$528,313.79	\$20,541.21
Construction	\$0.00	\$0.00	\$0.00
Const Engineering	\$0.00	\$0.00	\$0.00
Environmental	\$21,530.00	\$21,530.00	\$0.00
Other	\$0.00	\$0.00	\$0.00
Total	\$584,255.00	\$563,713.79	\$20,541.21

ENTITY: Las Vegas

LAS14C11

Freeway Channel-Washington, MLK to Rancho Drive Interlocal Amount \$1,073,510.00 Original Funding Date 07/14/2011 Expiration Date 12/30/2019

Category	ILC Funding Allocation	Amount Spent	Total Remaining
Right of Way	\$5,000.00	\$1,792.87	\$3,207.13
Pre-Design	\$0.00	\$0.00	\$0.00
Design	\$1,063,510.00	\$1,011,325.07	\$52,184.93
Construction	\$0.00	\$0.00	\$0.00
Const Engineering	\$0.00	\$0.00	\$0.00
Environmental	\$5,000.00	\$0.00	\$5,000.00
Other	\$0.00	\$0.00	\$0.00
Total	\$1,073,510.00	\$1,013,117.94	\$60,392.06

LAS16013

Rancho Rd System-Elkhorn, Fort Apache to Grand Canyon Interlocal Amount \$2,358,400.00 Original Funding Date 12/12/2013

Expiration Date 01/01/2020

Category	ILC Funding Allocation	Amount Spent	Total Remaining
Right of Way	\$0.00	\$0.00	\$0.00
Pre-Design	\$0.00	\$0.00	\$0.00
Design	\$0.00	\$0.00	\$0.00
Construction	\$2,174,100.00	\$2,028,395.77	\$145,704.23
Const Engineering	\$184,300.00	\$160,227.76	\$24,072.24
Environmental	\$0.00	\$0.00	\$0.00
Other	\$0.00	\$0.00	\$0.00
Total	\$2,358,400.00	\$2,188,623.53	\$169,776.47

PAY-AS-YOU-GO FUNDED PROJECTS

LAS16P15 Rancho Road System - Elkhorn, Grand Canyon to Hualapai Interlocal Amount \$654,000.00

Original Funding Date 07/09/2015

Expiration Date 06/30/2019

Category	ILC Funding Allocation	Amount Spent	Total Remaining
Right of Way	\$2,000.00	\$0.00	\$2,000.00
Pre-Design	\$0.00	\$0.00	\$0.00
Design	\$650,000.00	\$587,569.92	\$62,430.08
Construction	\$0.00	\$0.00	\$0.00
Const Engineering	\$0.00	\$0.00	\$0.00
Environmental	\$2,000.00	\$0.00	\$2,000.00
Other	\$0.00	\$0.00	\$0.00
Total	\$654,000.00	\$587,569.92	\$66,430.08

LAS16Q18

Rancho Road System-Elkhorn, Grand Canyon to Hualapai Interlocal Amount \$5,125,760.00 Original Funding Date 03/08/2018

Expiration Date 01/31/2020

Category	ILC Funding Allocation	Amount Spent	Total Remaining
Right of Way	\$0.00	\$0.00	\$0.00
Pre-Design	\$0.00	\$0.00	\$0.00
Design	\$0.00	\$0.00	\$0.00
Construction	\$4,676,189.00	\$0.00	\$4,676,189.00
Const Engineering	\$449,571.00	\$815.90	\$448,755.10
Environmental	\$0.00	\$0.00	\$0.00
Other	\$0.00	\$0.00	\$0.00
Total	\$5,125,760.00	\$815.90	\$5,124,944.10

LAS22S13

Brent Drainage System-Floyd Lamb Park to Durango Drive Interlocal Amount \$533,365.00 Original Funding Date 07/11/2013

Expiration Date 06/30/2019

Category	ILC Funding Allocation	Amount Spent	Total Remaining
Right of Way	\$1,000.00	\$0.00	\$1,000.00
Pre-Design	\$0.00	\$0.00	\$0.00
Design	\$530,365.00	\$435,783.71	\$94,581.29
Construction	\$0.00	\$0.00	\$0.00
Const Engineering	\$0.00	\$0.00	\$0.00
Environmental	\$2,000.00	\$0.00	\$2,000.00
Other	\$0.00	\$0.00	\$0.00
Total	\$533,365.00	\$435,783.71	\$97,581.29

PAY-AS-YOU-GO FUNDED PROJECTS

LAS22T15

Brent Drainage System - Floyd Lamb Park to Durango Drive Interlocal Amount \$4,900,700.00 Original Funding Date 08/13/2015

Expiration Date 12/31/2019

Category	ILC Funding Allocation	Amount Spent	Total Remaining
Right of Way	\$0.00	\$0.00	\$0.00
Pre-Design	\$0.00	\$0.00	\$0.00
Design	\$0.00	\$0.00	\$0.00
Construction	\$4,600,000.00	\$4,316,960.10	\$283,039.90
Const Engineering	\$300,700.00	\$210,354.82	\$90,345.18
Environmental	\$0.00	\$0.00	\$0.00
Other	\$0.00	\$0.00	\$0.00
Total	\$4,900,700.00	\$4,527,314.92	\$373,385.08

LAS23E13

Centennial Pkwy Channel West-CC 215, Pioneer Way to US95 Interlocal Amount \$1,070,687.00 Original Funding Date 07/11/2013

Expiration Date 06/30/2019

Category	ILC Funding Allocation	Amount Spent	Total Remaining
Right of Way	\$2,000.00	\$604.38	\$1,395.62
Pre-Design	\$0.00	\$0.00	\$0.00
Design	\$1,063,687.00	\$818,045.21	\$245,641.79
Construction	\$0.00	\$0.00	\$0.00
Const Engineering	\$0.00	\$0.00	\$0.00
Environmental	\$5,000.00	\$0.00	\$5,000.00
Other	\$0.00	\$0.00	\$0.00
Total	\$1,070,687.00	\$818,649.59	\$252,037.41

LAS23F14

Centennial Parkway Channel West-CC215, Pioneer Way to US95 Interlocal Amount \$13,900,000.00 Original Funding Date 11/13/2014

Expiration Date 06/30/2019

Category	ILC Funding Allocation	Amount Spent	Total Remaining
Right of Way	\$0.00	\$0.00	\$0.00
Pre-Design	\$0.00	\$0.00	\$0.00
Design	\$0.00	\$0.00	\$0.00
Construction	\$12,800,000.00	\$12,552,817.62	\$247,182.38
Const Engineering	\$1,100,000.00	\$57,065.13	\$1,042,934.87
Environmental	\$0.00	\$0.00	\$0.00
Other	\$0.00	\$0.00	\$0.00
Total	\$13,900,000.00	\$12,609,882.75	\$1,290,117.25

PAY-AS-YOU-GO FUNDED PROJECTS

LAS23G15

Centennial Parkway Channel West-US95, CC215 to Durango Interlocal Amount \$1,261,471.00 Original Funding Date 07/09/2015

Expiration Date 06/30/2019

Category	ILC Funding Allocation	Amount Spent	Total Remaining
Right of Way	\$4,000.00	\$0.00	\$4,000.00
Pre-Design	\$0.00	\$0.00	\$0.00
Design	\$1,253,471.00	\$1,005,705.51	\$247,765.49
Construction	\$0.00	\$0.00	\$0.00
Const Engineering	\$0.00	\$0.00	\$0.00
Environmental	\$4,000.00	\$0.00	\$4,000.00
Other	\$0.00	\$0.00	\$0.00
Total	\$1,261,471.00	\$1,005,705.51	\$255,765.49

LAS23H15

Centennial Parkway Channel West-US95, Durango to Grand Teton Interlocal Amount \$985,231.00 Original Funding Date 07/09/2015

Expiration Date 06/30/2019

Category	ILC Funding Allocation	Amount Spent	Total Remaining
Right of Way	\$2,000.00	\$0.00	\$2,000.00
Pre-Design	\$0.00	\$0.00	\$0.00
Design	\$981,231.00	\$563,389.31	\$417,841.69
Construction	\$0.00	\$0.00	\$0.00
Const Engineering	\$0.00	\$0.00	\$0.00
Environmental	\$2,000.00	\$0.00	\$2,000.00
Other	\$0.00	\$0.00	\$0.00
Total	\$985,231.00	\$563,389.31	\$421,841.69

LAS23I17

Cent Pkwy Chnl West-US95, CC215 to Grand Teton, Kyle Cyn Interlocal Amount \$26,425,221.00

.

Original Funding Date 03/09/2017

Expiration Date 06/30/2020

Category	ILC Funding Allocation	Amount Spent	Total Remaining
Right of Way	\$0.00	\$0.00	\$0.00
Pre-Design	\$0.00	\$0.00	\$0.00
Design	\$0.00	\$0.00	\$0.00
Construction	\$23,825,221.00	\$11,618,144.98	\$12,207,076.02
Const Engineering	\$2,600,000.00	· \$6,111.03	\$2,593,888.97
Environmental	\$0.00	\$0.00	\$0.00
Other	\$0.00	\$0.00	\$0.00
Total	\$26,425,221.00	\$11,624,256.01	\$14,800,964.99

PAY-AS-YOU-GO FUNDED PROJECTS

LAS24H13

Gowan North-Buffalo Branch,Lone Mtn to Washburn Rd

Interlocal Amount \$992,000.00

Original Funding Date 07/11/2013

Expiration Date 06/30/2019

Category	ILC Funding Allocation	Amount Spent	Total Remaining
Right of Way	\$30,000.00	\$6,219.61	\$23,780.39
Pre-Design	\$0.00	\$0.00	\$0.00
Design	\$960,000.00	\$931,936.45	\$28,063.55
Construction	\$0.00	\$0.00	\$0.00
Const Engineering	\$0.00	\$0.00	\$0.00
Environmental	\$2,000.00	\$0.00	\$2,000.00
Other	\$0.00	\$0.00	\$0.00
Total	\$992,000.00	\$938,156.06	\$53,843.94

LAS24I15

Gowan Box Canyon - Lone Mountain Road Interlocal Amount \$704,000.00 Original Funding Date 07/09/2015 Expiration Date 06/30/2019

Category	ILC Funding Allocation	Amount Spent	Total Remaining
Right of Way	\$2,000.00	\$0.00	\$2,000.00
Pre-Design	\$0.00	\$0.00	\$0.00
Design	\$700,000.00	\$367,140.60	\$332,859.40
Construction	\$0.00	\$0.00	\$0.00
Const Engineering	\$0.00	\$0.00	\$0.00
Environmental	\$2,000.00	\$0.00	\$2,000.00
Other	\$0.00	\$0.00	\$0.00
Total	\$704,000.00	\$367,140.60	\$336,859.40

LAS24J15

Gowan North - El Capitan Branch, Lone Mountain to Ann Road Interlocal Amount \$785,478.00 Original Funding Date 07/09/2015

Expiration Date 06/30/2019

Category	ILC Funding Allocation	Amount Spent	Total Remaining
Right of Way	\$2,000.00	\$0.00	\$2,000.00
Pre-Design	\$0.00	\$0.00	\$0.00
Design	\$781,478.00	\$713,180.66	\$68,297.34
Construction	\$0.00	\$0.00	\$0.00
Const Engineering	\$0.00	\$0.00	\$0.00
Environmental	\$2,000.00	\$0.00	\$2,000.00
Other	\$0.00	\$0.00	\$0.00
Total	\$785,478.00	\$713,180.66	\$72,297.34

PAY-AS-YOU-GO FUNDED PROJECTS

LAS24K17

Gowan North-Buffalo Branch, Lone Mtn to Washburn Rd Interlocal Amount \$9,232,062.00

Original Funding Date 05/18/2017

Expiration Date 04/30/2019

Category	ILC Funding Allocation	Amount Spent	Total Remaining
Right of Way	\$0.00	\$0.00	\$0.00
Pre-Design	\$0.00	\$0.00	\$0.00
Design	\$0.00	\$0.00	\$0.00
Construction	\$8,179,100.00	\$6,611,501.68	\$1,567,598.32
Const Engineering	\$1,052,962.00	\$460,431.60	\$592,530.40
Environmental	\$0.00	\$0.00	\$0.00
Other	\$0.00	\$0.00	\$0.00
Total	\$9,232,062.00	\$7,071,933.28	\$2,160,128.72

LAS24L17

Gowan North-El Capitan Branch, Ann Rd to **Centennial Pkwy** Interlocal Amount \$861,670.00

Original Funding Date 08/10/2017

Expiration Date 06/30/2020

Category	ILC Funding Allocation	Amount Spent	Total Remaining
Right of Way	\$2,000.00	\$0.00	\$2,000.00
Pre-Design	\$0.00	\$0.00	\$0.00
Design	\$857,670.00	\$1,820.15	\$855,849.85
Construction	\$0.00	\$0.00	\$0.00
Const Engineering	\$0.00	\$0.00	\$0.00
Environmental	\$2,000.00	\$0.00	\$2,000.00
Other	\$0.00	\$0.00	\$0.00
Total	\$861,670.00	\$1,820.15	\$859,849.85

LAS24M17

Gowan North-El Capitan Branch, Lone Mtn to Ann Rd. Interlocal Amount \$9,630,600.00

Original Funding Date 10/12/2017 Expiration Date 09/30/2020

Category	ILC Funding Allocation	Amount Spent	Total Remaining
Right of Way	\$0.00	\$0.00	\$0.00
Pre-Design	\$0.00	\$0.00	\$0.00
Design	\$0.00	\$0.00	\$0.00
Construction	\$8,700,500.00	\$19,724.73	\$8,680,775.27
Const Engineering	\$930,100.00	\$39,334.33	\$890,765.67
Environmental	\$0.00	\$0.00	\$0.00
Other	\$0.00	\$0.00	\$0.00
Total	\$9,630,600.00	\$59,059.06	\$9,571,540.94

PAY-AS-YOU-GO FUNDED PROJECTS

LAS25B13

Cedar Avenue Channel Improvements Interlocal Amount \$831,489.00

Original Funding Date 07/11/2013

Expiration Date 06/30/2019

Category	ILC Funding Allocation	Amount Spent	Total Remaining
Right of Way	\$2,000.00	\$0.00	\$2,000.00
Pre-Design	\$0.00	\$0.00	\$0.00
Design	\$827,489.00	\$689,566.15	\$137,922.85
Construction	\$0.00	\$0.00	\$0.00
Const Engineering	\$0.00	\$0.00	\$0.00
Environmental	\$2,000.00	\$0.00	\$2,000.00
Other	\$0.00	\$0.00	\$0.00
Total	\$831,489.00	\$689,566.15	\$141,922.85

LAS28C12

Las Vegas Wash - Sloan Channel to Cedar Avenue Interlocal Amount \$110,000.00

Original Funding Date 06/14/2012 Expiration Date 06/30/2019

Category	ILC Funding Allocation	Amount Spent	Total Remaining
Right of Way	\$0.00	\$0.00	\$0.00
Pre-Design	\$0.00	\$0.00	\$0.00
Design	\$110,000.00	\$85,682.50	\$24,317.50
Construction	\$0.00	\$0.00	\$0.00
Const Engineering	\$0.00	\$0.00	\$0.00
Environmental	\$0.00	\$0.00	\$0.00
Other	\$0.00	\$0.00	\$0.00
Total	\$110,000.00	\$85,682.50	\$24,317.50

LAS29B15

Flamingo-Boulder HWY N-Boulder HWY Sahara to Charleston Interlocal Amount \$1,726,003.00

Original Funding Date 12/10/2015

Expiration Date 12/31/2019

Category	ILC Funding Allocation	Amount Spent	Total Remaining
Right of Way	\$34,000.00	\$0.00	\$34,000.00
Pre-Design	\$0.00	\$0.00	\$0.00
Design	\$1,673,003.00	\$1,264,193.84	\$408,809.16
Construction	\$0.00	\$0.00	\$0.00
Const Engineering	\$0.00	\$0.00	\$0.00
Environmental	\$19,000.00	\$0.00	\$19,000.00
Other	\$0.00	\$0.00	\$0.00
Total	\$1,726,003.00	\$1,264,193.84	\$461,809.16

PAY-AS-YOU-GO FUNDED PROJECTS

LAS29C16

Flamingo-Bldr Hwy, N Charleston-Maryland Pkwy System Original Funding Date 09/08/2016

Interlocal Amount \$2,488,829.00

Expiration Date 06/30/2019

Category	ILC Funding Allocation	Amount Spent	Total Remaining
Right of Way	\$5,000.00	\$0.00	\$5,000.00
Pre-Design	\$0.00	\$0.00	\$0.00
Design	\$2,478,829.00	\$943,178.27	\$1,535,650.73
Construction	\$0.00	\$0.00	\$0.00
Const Engineering	\$0.00	\$0.00	\$0.00
Environmental	\$5,000.00	\$0.00	\$5,000.00
Other	\$0.00	\$0.00	\$0.00
Total	\$2,488,829.00	\$943,178.27	\$1,545,650.73

LAS29D17

Flamingo-Boulder Hwy North, Charleston, Main to Maryland Interlocal Amount \$1,529,674.00 Original Funding Date 08/10/2017

Expiration Date 06/30/2020

Category	ILC Funding Allocation	Amount Spent	Total Remaining
Right of Way	\$2,000.00	\$0.00	\$2,000.00
Pre-Design	\$0.00	\$0.00	\$0.00
Design	\$1,525,674.00	\$2,212.63	\$1,523,461.37
Construction	\$0.00	\$0.00	\$0.00
Const Engineering	\$0.00	\$0.00	\$0.00
Environmental	\$2,000.00	\$0.00	\$2,000.00
Other	\$0.00	\$0.00	\$0.00
Total	\$1,529,674.00	\$2,212.63	\$1,527,461.37

LAS29E18

Flamingo - Boulder Hwy North - Boulder Hwy, Sahara to Charleston Interlocal Amount \$26,115,786.00 Original Funding Date 10/11/2018

Expiration Date 01/31/2021

Category	ILC Funding Allocation	Amount Spent	Total Remaining
Right of Way	\$0.00	\$0.00	\$0.00
Pre-Design	\$0.00	\$0.00	\$0.00
Design	\$0.00	\$0.00	\$0.00
Construction	\$24,407,277.00	\$0.00	\$24,407,277.00
Const Engineering	\$1,708,509.00	\$0.00	\$1,708,509.00
Environmental	\$0.00	\$0.00	\$0.00
Other	\$0.00	\$0.00	\$0.00
Total	\$26,115,786.00	\$0.00	\$26,115,786.00

PAY-AS-YOU-GO FUNDED PROJECTS

LAS30A13

Gowan-Alexander Rd., Rancho Drive to Decatur Boulevard Interlocal Amount \$711,938.00

Original Funding Date 07/11/2013

Expiration Date 06/30/2019

Category	ILC Funding Allocation	Amount Spent	Total Remaining
Right of Way	\$3,000.00	\$0.00	\$3,000.00
Pre-Design	\$0.00	\$0.00	\$0.00
Design	\$706,938.00	\$260,779.40	\$446,158.60
Construction	\$0.00	\$0.00	\$0.00
Const Engineering	\$0.00	\$0.00	\$0.00
Environmental	\$2,000.00	\$0.00	\$2,000.00
Other	\$0.00	\$0.00	\$0.00
Total	\$711,938.00	\$260,779.40	\$451,158.60

LAS31A17

LVW-Moccasin, Skye Canyon Park to Upper LVW Interlocal Amount \$60,000.00

Original Funding Date 12/14/2017 Expiration Date 06/30/2020

Category	ILC Funding Allocation	Amount Spent	Total Remaining
Right of Way	\$0.00	\$0.00	\$0.00
Pre-Design	\$0.00	\$0.00	\$0.00
Design	\$60,000.00	\$78.78	\$59,921.22
Construction	\$0.00	\$0.00	\$0.00
Const Engineering	\$0.00	\$0.00	\$0.00
Environmental	\$0.00	\$0.00	\$0.00
Other	\$0.00	\$0.00	\$0.00
Total	\$60,000.00	\$78.78	\$59,921.22

LAS31B18

LVW - Moccasin, Skye Canyon Park to Upper LVW Interlocal Amount \$15,393,582.00

Original Funding Date 11/08/2018 Expiration Date 01/31/2021

Category	ILC Funding Allocation	Amount Spent	Total Remaining
Right of Way	\$0.00	\$0.00	\$0.00
Pre-Design	\$0.00	\$0.00	\$0.00
Design	\$0.00	\$0.00	\$0.00
Construction	\$14,386,525.00	\$0.00	\$14,386,525.00
Const Engineering	\$1,007,057.00	\$0.00	\$1,007,057.00
Environmental	\$0.00	\$0.00	\$0.00
Other	\$0.00	\$0.00	\$0.00
Total	\$15,393,582.00	\$0.00	\$15,393,582.00

PAY-AS-YOU-GO FUNDED PROJECTS

LLD10B13

Buckskin Avenue Storm Drain	
Interlocal Amount \$1,200,000.00	

Original Funding Date 07/11/2013 Expiration Date 12/30/2019

Category	ILC Funding Allocation	Amount Spent	Total Remaining
Right of Way	\$0.00	\$0.00	\$0.00
Pre-Design	\$0.00	\$0.00	\$0.00
Design	\$0.00	\$0.00	\$0.00
Construction	\$1,200,000.00	\$0.00	\$1,200,000.00
Const Engineering	\$0.00	\$0.00	\$0.00
Environmental	\$0.00	\$0.00	\$0.00
Other	\$0.00	\$0.00	\$0.00
Total	\$1,200,000.00	\$0.00	\$1,200,000.00

LLD19A18

Luning Drive Storm Drain Interlocal Amount \$1,201,965.00

Original Funding Date 07/12/2018 Expiration Date 06/30/2021

Category	ILC Funding Allocation	Amount Spent	Total Remaining
Right of Way	\$0.00	\$0.00	\$0.00
Pre-Design	\$0.00	\$0.00	\$0.00
Design	\$0.00	\$0.00	\$0.00
Construction	\$1,201,965.00	\$0.00	\$1,201,965.00
Const Engineering	\$0.00	\$0.00	\$0.00
Environmental	\$0.00	\$0.00	\$0.00
Other	\$0.00	\$0.00	\$0.00
Total	\$1,201,965.00	\$0.00	\$1,201,965.00

ENTITY: Mesquite

MES01E17

Town Wash-Mesa Boulevard, El Dorado to Town Wash Interlocal Amount \$416,516.00

Original Funding Date 09/14/2017 Expiration Date 09/30/2021

Category	ILC Funding Allocation	Amount Spent	Total Remaining
Right of Way	\$0.00	\$0.00	\$0.00
Pre-Design	\$0.00	\$0.00	\$0.00
Design	\$391,516.00	\$273,347.60	\$118,168.40
Construction	\$0.00	\$0.00	\$0.00
Const Engineering	\$0.00	\$0.00	\$0.00
Environmental	\$25,000.00	\$0.00	\$25,000.00
Other	\$0.00	\$0.00	\$0.00
Total	\$416,516.00	\$273,347.60	\$143,168.40

PAY-AS-YOU-GO FUNDED PROJECTS

MES04A15 Virgin River Flood Wall Interlocal Amount \$1,433,903.00

Original Funding Date 11/12/2015 Expiration Date 07/30/2020

Category	ILC Funding Allocation	Amount Spent	Total Remaining
Right of Way	\$18,680.00	\$0.00	\$18,680.00
Pre-Design	\$208,278.00	\$207,278.00	\$1,000.00
Design	\$886,060.00	\$132,091.75	\$753,968.25
Construction	\$0.00	\$0.00	\$0.00
Const Engineering	\$0.00	\$0.00	\$0.00
Environmental	\$157,630.00	\$0.00	\$157,630.00
Other	\$163,255.00	\$0.00	\$163,255.00
Total	\$1,433,903.00	\$339,369.75	\$1,094,533.25

ENTITY: North Las Vegas

NLD14A15 Oak Island Drive Storm Drain Interlocal Amount \$497,750.00

Original Funding Date 07/09/2015 Expiration Date 12/31/2020

Category	ILC Funding Allocation	Amount Spent	Total Remaining
Right of Way	\$0.00	\$0.00	\$0.00
Pre-Design	\$0.00	\$0.00	\$0.00
Design	\$0.00	\$0.00	\$0.00
Construction	\$497,750.00	\$0.00	\$497,750.00
Const Engineering	\$0.00	\$0.00	\$0.00
Environmental	\$0.00	\$0.00	\$0.00
Other	\$0.00	\$0.00	\$0.00
Total	\$497,750.00	\$0.00	\$497,750.00

NLV01H13

Las Vegas Wash - "N" Channel, Cheyenne to Gowan Interlocal Amount \$317,990.00

Original Funding Date 10/10/2013 Expiration Date 06/30/2020

Category	ILC Funding Allocation	Amount Spent	Total Remaining
Right of Way	\$38,500.00	\$34,533.51	\$3,966.49
Pre-Design	\$0.00	\$0.00	\$0.00
Design	\$235,880.00	\$225,125.73	\$10,754.27
Construction	\$0.00	\$0.00	\$0.00
Const Engineering	\$0.00	\$0.00	\$0.00
Environmental	\$23,030.00	\$22,583.97	\$446.03
Other	\$20,580.00	\$19,830.00	\$750.00
Total	\$317,990.00	\$302,073.21	\$15,916.79

NLV03E13

Hollywood System, Dunes South DB to Centennial Parkway Interlocal Amount \$2,706,972.00

Original Funding Date 10/10/2013

Expiration Date 12/31/2022

Category	ILC Funding Allocation	Amount Spent	Total Remaining
Right of Way	\$1,116,972.00	\$54,521.52	\$1,062,450.48
Pre-Design	\$0.00	\$0.00	\$0.00
Design	\$1,580,000.00	\$1,548,084.08	\$31,915.92
Construction	\$0.00	\$0.00	\$0.00
Const Engineering	\$0.00	\$0.00	\$0.00
Environmental	\$10,000.00	\$0.00	\$10,000.00
Other	\$0.00	\$0.00	\$0.00
Total	\$2,706,972.00	\$1,602,605.60	\$1,104,366.40

NLV03F17

Range Wash - Ann Branch Interlocal Amount \$1,081,889.00 Original Funding Date 03/09/2017 Expiration Date

06/30/2021

Category	ILC Funding Allocation	Amount Spent	Total Remaining
Right of Way	\$250,000.00	\$16,680.92	\$233,319.08
Pre-Design	\$0.00	\$0.00	\$0.00
Design	\$821,889.00	\$358,742.01	\$463,146.99
Construction	\$0.00	\$0.00	\$0.00
Const Engineering	\$0.00	\$0.00	\$0.00
Environmental	\$10,000.00	\$0.00	\$10,000.00
Other	\$0.00	\$0.00	\$0.00
Total	\$1,081,889.00	\$375,422.93	\$706,466.07

NLV03G17

Hollywood System, Centennial Pkwy-Speedway #2 DB Interlocal Amount \$1,586,850.00 Original Funding Date 03/09/2017 Expiration Date 06/30/2022

Expiration	Date	06/30/
1		

Category	ILC Funding Allocation	Amount Spent	Total Remaining
Right of Way	\$507,125.00	\$28,120.00	\$479,005.00
Pre-Design	\$0.00	\$0.00	\$0.00
Design	\$1,069,725.00	\$338,411.56	\$731,313.44
Construction	\$0.00	\$0.00	\$0.00
Const Engineering	\$0.00	\$0.00	\$0.00
Environmental	\$10,000.00	\$0.00	\$10,000.00
Other	\$0.00	\$0.00	\$0.00
Total	\$1,586,850.00	\$366,531.56	\$1,220,318.44

NLV03H17

Hollywood System, Dunes S DB to Centennial Pkwy-Phase I Interlocal Amount \$13,109,000.00

Expiration Date 06/30/2020

Original Funding Date 11/09/2017

Category	ILC Funding Allocation	Amount Spent	Total Remaining
Right of Way	\$0.00	\$0.00	\$0.00
Pre-Design	\$0.00	\$0.00	\$0.00
Design	\$0.00	\$0.00	\$0.00
Construction	\$12,290,000.00	\$8,428.58	\$12,281,571.42
Const Engineering	\$819,000.00	\$27,307.27	\$791,692.73
Environmental	\$0.00	\$0.00	\$0.00
Other	\$0.00	\$0.00	\$0.00
Total	\$13,109,000.00	\$35,735.85	\$13,073,264.15

NLV03I18

Range Wash - Ann Branch, Phase I Interlocal Amount \$2,668,000.00 Original Funding Date 02/08/2018 Expiration Date 12/31/2020

ILC Funding Allocation Category Amount Spent **Total Remaining** Right of Way \$0.00 \$0.00 \$0.00 Pre-Design \$0.00 \$0.00 \$0.00 Design \$0.00 \$0.00 \$0.00 Construction \$2,470,000.00 \$524,193.89 \$1,945,806.11 \$10,063.54 \$198,000.00 \$187,936.46 **Const Engineering** Environmental \$0.00 \$0.00 \$0.00 Other \$0.00 \$0.00 \$0.00 \$2,668,000.00 \$534,257.43 \$2,133,742.57 Total

PAY-AS-YOU-GO FUNDED PROJECTS

NLV04K17 Gowan Outfall, Alexander Rd - Decatur to Simmons Street Interlocal Amount \$1,931,156.00

Original Funding Date 02/09/2017

Expiration Date 06/30/2022

Category	ILC Funding Allocation	Amount Spent	Total Remaining
Right of Way	\$0.00	\$0.00	\$0.00
Pre-Design	\$0.00	\$0.00	\$0.00
Design	\$1,921,156.00	\$562,456.11	\$1,358,699.89
Construction	\$0.00	\$0.00	\$0.00
Const Engineering	\$0.00	\$0.00	\$0.00
Environmental	\$10,000.00	\$0.00	\$10,000.00
Other	\$0.00	\$0.00	\$0.00
Total	\$1,931,156.00	\$562,456.11	\$1,368,699.89

NLV09E11

Vandenberg North Detention Basin & Outfall Interlocal Amount \$1,413,000.00

Original Funding Date 04/14/2011 Expiration Date 06/30/2022

Category	ILC Funding Allocation	Amount Spent	Total Remaining
Right of Way	\$64,673.77	\$39,596.43	\$25,077.34
Pre-Design	\$123,326.23	\$123,326.23	\$0.00
Design	\$1,220,000.00	\$818,528.09	\$401,471.91
Construction	\$0.00	\$0.00	\$0.00
Const Engineering	\$0.00	\$0.00	\$0.00
Environmental	\$5,000.00	\$0.00	\$5,000.00
Other	\$0.00	\$0.00	\$0.00
Total	\$1,413,000.00	\$981,450.75	\$431,549.25

NLV09I13

Beltway Detention Basin and Channel Interlocal Amount \$1,334,000.00 Original Funding Date 10/10/2013 Expiration Date 06/30/2022

Category	ILC Funding Allocation	Amount Spent	Total Remaining
Right of Way	\$400,000.00	\$118,166.48	\$281,833.52
Pre-Design	\$0.00	\$0.00	\$0.00
Design	\$924,000.00	\$629,058.72	\$294,941.28
Construction	\$0.00	\$0.00	\$0.00
Const Engineering	\$0.00	\$0.00	\$0.00
Environmental	\$10,000.00	\$1,185.69	\$8,814.31
Other	\$0.00	\$0.00	\$0.00
Total	\$1,334,000.00	\$748,410.89	\$585,589.11

PAY-AS-YOU-GO FUNDED PROJECTS

NLV17C16

Fifth Street Collector, Centennial Pkwy to Deer Springs Way

Interlocal Amount \$726,079.00

Original Funding Date 11/10/2016

Expiration Date 06/30/2021

Category	ILC Funding Allocation	Amount Spent	Total Remaining
Right of Way	\$259,088.00	\$7,481.16	\$251,606.84
Pre-Design	\$0.00	\$0.00	\$0.00
Design	\$456,991.00	\$312,237.55	\$144,753.45
Construction	\$0.00	\$0.00	\$0.00
Const Engineering	\$0.00	\$0.00	\$0.00
Environmental	\$10,000.00	\$0.00	\$10,000.00
Other	\$0.00	\$0.00	\$0.00
Total	\$726,079.00	\$319,718.71	\$406,360.29

NLV17D18

Fifth St Collector, Centennial Pkwy to Deer Spgs Way Interlocal Amount \$5,124,000.00 Original Funding Date 09/13/2018 Expiration Date 06/30/2022

Category **ILC Funding Allocation Amount Spent Total Remaining** \$0.00 \$0.00 \$0.00 Right of Way \$0.00 \$0.00 \$0.00 Pre-Design \$0.00 \$0.00 \$0.00 Design \$4,658,000.00 \$4,658,000.00 Construction \$0.00 **Const Engineering** \$466,000.00 \$0.00 \$466,000.00 Environmental \$0.00 \$0.00 \$0.00 \$0.00 \$0.00 \$0.00 Other \$5,124,000.00 \$0.00 \$5,124,000.00 Total

NLV18B07

Brooks Channel Interlocal Amount \$595,749.00 Original Funding Date 09/13/2007 Expiration Date 06/30/2020

Category	ILC Funding Allocation	Amount Spent	Total Remaining
Right of Way	\$10,000.00	\$9,616.85	\$383.15
Pre-Design	\$0.00	\$0.00	\$0.00
Design	\$545,839.00	\$544,842.91	\$996.09
Construction	\$0.00	\$0.00	\$0.00
Const Engineering	\$0.00	\$0.00	- \$0.00
Environmental	\$24,910.00	\$24,752.87	\$157.13
Other	\$15,000.00	\$8,250.00	\$6,750.00
Total	\$595,749.00	\$587,462.63	\$8,286.37

PAY-AS-YOU-GO FUNDED PROJECTS

NLV18F13

Central Freeway Channel At CheyenneOriginal Funding Date12/12/2013Interlocal Amount \$772,549.00Expiration Date06/30/2019

Category	ILC Funding Allocation	Amount Spent	Total Remaining
Right of Way	\$5,000.00	\$270.36	\$4,729.64
Pre-Design	\$0.00	\$0.00	\$0.00
Design	\$767,549.00	\$691,762.23	\$75,786.77
Construction	\$0.00	\$0.00	\$0.00
Const Engineering	\$0.00	\$0.00	\$0.00
Environmental	\$0.00	\$0.00	\$0.00
Other	\$0.00	\$0.00	\$0.00
Total	\$772,549.00	\$692,032.59	\$80,516.41

NLV18H14

Brooks Channel Interlocal Amount \$4,689,970.93

Original Funding Date	09/11/2014
Expiration Date	07/30/2019

Category	ILC Funding Allocation	Amount Spent	Total Remaining
Right of Way	\$0.00	\$0.00	\$0.00
Pre-Design	\$0.00	\$0.00	\$0.00
Design	\$0.00	\$0.00	\$0.00
Construction	\$4,465,399.37	\$4,465,399.37	\$0.00
Const Engineering	\$224,571.56	\$224,571.56	\$0.00
Environmental	\$0.00	\$0.00	\$0.00
Other	\$0.00	\$0.00	\$0.00
Total	\$4,689,970.93	\$4,689,970.93	\$0.00

PAY-AS-YOU-GO FUNDED PROJECTS

NLV18I16

Central Freeway Channel at Cheyenne	Original Funding Date	12/08/2016
Interlocal Amount \$9,663,354.07	Expiration Date	12/31/2018

Category	ILC Funding Allocation	Amount Spent	Total Remaining
Right of Way	\$0.00	\$0.00	\$0.00
Pre-Design	\$0.00	\$0.00	\$0.00
Design	\$0.00	\$0.00	\$0.00
Construction	\$9,289,670.05	\$9,289,670.05	\$0.00
Const Engineering	\$373,684.02	\$373,684.02	\$0.00
Environmental	\$0.00	\$0.00	\$0.00
Other	\$0.00	\$0.00	\$0.00
Total	\$9,663,354.07	\$9,663,354.07	\$0.00

Pay-As-You-Go Totals

Category	ILC Funding Allocation	Amount Spent	Total Remaining
Right of Way	\$42,738,142.27	\$39,655,324.09	\$3,082,818.18
Pre-Design	\$331,604.23	\$330,604.23	\$1,000.00
Design	\$49,933,757.27	\$34,189,163.65	\$15,744,593.62
Construction	\$186,968,250.92	\$71,240,233.30	\$115,728,017.62
Const Engineering	\$14,656,496.58	\$2,180,921.98	\$12,475,574.60
Environmental	\$2,580,123.27	\$1,830,992.58	\$749,130.69
Other	\$10,818,313.96	\$10,330,526.79	\$487,787.17
Total	\$308,026,688.50	\$159,757,766.62	\$148,268,921.88
	Construction Projects = 25	Design / Other Projects = 55	

.

•

BOND FUNDED PROJECTS

ENTITY: Clark County

CLA04W16 Flamingo Wash, Eastern Avenue

Interlocal Amount \$1,420,000.00

Original Funding Date 05/19/2016 **Expiration Date** 06/30/2021

Category **ILC Funding Allocation Amount Spent Total Remaining** Right of Way \$0.00 \$0.00 \$0.00 \$0.00 Pre-Design \$0.00 \$0.00 Design \$0.00 \$0.00 \$0.00 Construction \$1,315,000.00 \$1,235,320.14 \$79,679.86 **Const Engineering** \$105,000.00 \$10,438.00 \$94,562.00 Environmental \$0.00 \$0.00 \$0.00 Other \$0.00 \$0.00 \$0.00 Total \$1,420,000.00 \$174,241.86 \$1,245,758.14

CLA08T14

Duck Creek, Las Vegas Boulevard Interlocal Amount \$7,400,000.00

Original Funding Date 09/11/2014 Expiration Date 06/30/2019

Category	ILC Funding Allocation	Amount Spent	Total Remaining
Right of Way	\$0.00	\$0.00	\$0.00
Pre-Design	\$0.00	\$0.00	\$0.00
Design	\$0.00	\$0.00	\$0.00
Construction	\$6,700,000.00	\$6,339,394.37	\$360,605.63
Const Engineering	\$700,000.00	\$638,828.35	\$61,171.65
Environmental	\$0.00	\$0.00	\$0.00
Other	\$0.00	\$0.00	\$0.00
Total	\$7,400,000.00	\$6,978,222.72	\$421,777.28

CLA15E13

LVW-Sloan to Stewart-Flam Wash below Nellis Interlocal Amount \$84,184,000.00

Original Funding Date 10/10/2013 Expiration Date

06/30/2023

Category	ILC Funding Allocation	Amount Spent	Total Remaining
Right of Way	\$0.00	\$0.00	\$0.00
Pre-Design	\$0.00	\$0.00	\$0.00
Design	\$0.00	\$0.00	\$0.00
Construction	\$73,952,000.00	\$71,935,126.87	\$2,016,873.13
Const Engineering	\$7,432,000.00	\$6,670,834.76	\$761,165.24
Environmental	\$0.00	\$0.00	\$0.00
Other	\$2,800,000.00	\$261,264.35	\$2,538,735.65
Total	\$84,184,000.00	\$78,867,225.98	\$5,316,774.02

12/5/2018 - proexpsum443

BOND FUNDED PROJECTS

CLA15F16

Las Vegas Wash - Water Reclamation Channel Interlocal Amount \$3,400,000.00

Original Funding Date 05/19/2016 Expiration Date 06/30/2021

Category	ILC Funding Allocation	Amount Spent	Total Remaining
Right of Way	\$0.00	\$0.00	\$0.00
Pre-Design	\$0.00	\$0.00	\$0.00
Design	\$0.00	\$0.00	\$0.00
Construction	\$3,400,000.00	\$3,400,000.00	\$0.00
Const Engineering	\$0.00	\$0.00	\$0.00
Environmental	\$0.00	\$0.00	\$0.00
Other	\$0.00	\$0.00	\$0.00
Total	\$3,400,000.00	\$3,400,000.00	\$0.00

ENTITY: Clark County Outlying

LAU04B17 SR 163 at Casino Drive Interlocal Amount \$2,000,000.00

Original Funding Date 07/13/2017 Expiration Date 06/30/2022

Category	ILC Funding Allocation	Amount Spent	Total Remaining
Right of Way	\$0.00	\$0.00	\$0.00
Pre-Design	\$0.00	\$0.00	\$0.00
Design	\$0.00	\$0.00	\$0.00
Construction	\$1,835,000.00	\$0.00	\$1,835,000.00
Const Engineering	\$165,000.00	\$0.00	\$165,000.00
Environmental	\$0.00	\$0.00	\$0.00
Other	\$0.00	\$0.00	\$0.00
Total	\$2,000,000.00	\$0.00	\$2,000,000.00

BOND FUNDED PROJECTS

ENTITY: Henderson

HEN05G16

Horizon Ridge Detention Basin Interlocal Amount \$7,506,000.00

Original Funding Date 04/14/2016 Expiration Date 06/30/2019

Category	ILC Funding Allocation	Amount Spent	Total Remaining
Right of Way	\$0.00	\$0.00	\$0.00
Pre-Design	\$0.00	\$0.00	\$0.00
Design	\$0.00	\$0.00	\$0.00
Construction	\$6,950,000.00	\$4,681,909.00	\$2,268,091.00
Const Engineering	\$556,000.00	\$199,600.47	\$356,399.53
Environmental	\$0.00	\$0.00	\$0.00
Other	\$0.00	\$0.00	\$0.00
Total	\$7,506,000.00	\$4,881,509.47	\$2,624,490.53

HEN23B16

Center Street Storm Drain Interlocal Amount \$9,731,435.15 Original Funding Date 03/10/2016 Expiration Date 12/31/2018

Category	ILC Funding Allocation	Amount Spent	Total Remaining
Right of Way	\$0.00	\$0.00	\$0.00
Pre-Design	\$0.00	\$0.00	\$0.00
Design	\$0.00	\$0.00	\$0.00
Construction	\$8,915,326.25	\$8,053,547.43	\$861,778.82
Const Engineering	\$816,108.90	\$207,882.49	\$608,226.41
Environmental	\$0.00	\$0.00	\$0.00
Other	\$0.00	\$0.00	\$0.00
Total	\$9,731,435.15	\$8,261,429.92	\$1,470,005.23

HLD06A15

Appaloosa Storm Drain, Local Drainage Project Interlocal Amount \$925,834.35

Original Funding Date 07/09/2015 Expiration Date 12/31/2018

Category	ILC Funding Allocation	Amount Spent	Total Remaining
Right of Way	\$0.00	\$0.00	\$0.00
Pre-Design	\$0.00	\$0.00	\$0.00
Design	\$0.00	\$0.00	\$0.00
Construction	\$925,834.35	\$925,332.15	\$502.20
Const Engineering	\$0.00	\$0.00	\$0.00
Environmental	\$0.00	\$0.00	\$0.00
Other	\$0.00	\$0.00	\$0.00
Total	\$925,834.35	\$925,332.15	\$502.20

12/5/2018 - proexpsum443

BOND FUNDED PROJECTS

ENTITY: Las Vegas

LAS14D14

Freeway Channel-Washington, MLK to Rancho Drive Interlocal Amount \$11,455,343.00

Original Funding Date 02/13/2014 Expiration Date 12/31/2019

Category	ILC Funding Allocation	Amount Spent	Total Remaining
Right of Way	\$0.00	\$0.00	\$0.00
Pre-Design	\$0.00	\$0.00	\$0.00
Design	\$0.00	\$0.00	\$0.00
Construction	\$10,500,343.00	\$8,267,583.19	\$2,232,759.81
Const Engineering	\$955,000.00	\$898,582.50	\$56,417.50
Environmental	\$0.00	\$0.00	\$0.00
Other	\$0.00	\$0.00	\$0.00
Total	\$11,455,343.00	\$9,166,165.69	\$2,289,177.31

Bond Totals

Category	ILC Funding Allocation	Amount Spent	Total Remaining
Right of Way	\$0.00	\$0.00	\$0.00
Pre-Design	\$0.00	\$0.00	\$0.00
Design	\$0.00	\$0.00	\$0.00
Construction	\$114,493,503.60	\$104,838,213.15	\$9,655,290.45
Const Engineering	\$10,729,108.90	\$8,626,166.57	\$2,102,942.33
Environmental	\$0.00	\$0.00	\$0.00
Other	\$2,800,000.00	\$261,264.35	\$2,538,735.65
Total	\$128,022,612.50	\$113,725,644.07	\$14,296,968.43
	Construction Projects = 9	Design / Other Projects $= 0$	

Capital Improvement Program - Open Projects Summary

Category	ILC Funding Allocation	Amount Spent	Total Remaining
Right of Way	\$42,738,142.27	\$39,655,324.09	\$3,082,818.18
Pre-Design	\$331,604.23	\$330,604.23	\$1,000.00
Design	\$49,933,757.27	\$34,189,163.65	\$15,744,593.62
Construction	\$301,461,754.52	\$176,078,446.45	\$125,383,308.07
Const Engineering	\$25,385,605.48	\$10,807,088.55	\$14,578,516.93
Environmental	\$2,580,123.27	\$1,830,992.58	\$749,130.69
Other	\$13,618,313.96	\$10,591,791.14	\$3,026,522.82
Total	\$436,049,301.00	\$273,483,410.69	\$162,565,890.31
Construction Projects = 34		Design / Other Projects = 55	

Pay-As-You-Go And Bond Totals

Pay-As-You-Go Totals

Category	ILC Funding Allocation	Amount Spent	Total Remaining
Right of Way	\$42,738,142.27	\$39,655,324.09	\$3,082,818.18
Pre-Design	\$331,604.23	\$330,604.23	\$1,000.00
Design	\$49,933,757.27	\$34,189,163.65	\$15,744,593.62
Construction	\$186,968,250.92	\$71,240,233.30	\$115,728,017.62
Const Engineering	\$14,656,496.58	\$2,180,921.98	\$12,475,574.60
Environmental	\$2,580,123.27	\$1,830,992.58	\$749,130.69
Other	\$10,818,313.96	\$10,330,526.79	\$487,787.17
Total	\$308,026,688.50	\$159,757,766.62	\$148,268,921.88
	Construction Projects = 25	Design / Other Projects = 55	

Bond Totals

Category	ILC Funding Allocation	Amount Spent	Total Remaining
Right of Way	\$0.00	\$0.00	\$0.00
Pre-Design	\$0.00	\$0.00	\$0.00
Design	\$0.00	\$0.00	\$0.00
Construction	\$114,493,503.60	\$104,838,213.15	\$9,655,290.45
Const Engineering	\$10,729,108.90	\$8,626,166.57	\$2,102,942.33
Environmental	\$0.00	\$0.00	\$0.00
Other	\$2,800,000.00	\$261,264.35	\$2,538,735.65
Total	\$128,022,612.50	\$113,725,644.07	\$14,296,968.43
	Construction Projects = 9	Design / Other Projects $= 0$	

0	8		
Boulder City			
<u>PROJECT</u>	NAME	<u>STATUS</u>	TOTAL
BOU01A87	Hemenway Wash	Closed	\$4,649,000.00
BOU01B88	Hemenway Wash Debris Basin	Closed	\$0.00
BOU01C10	Hemenway System, Phase II Improvements	Open	\$745,000.00
BOU01D17	Hemenway System, Phase IIA Improvements	Open	\$2,495,000.00
BOU02A88	Georgia Avenue Channel	Closed	\$613,590.23
BOU03A88	Buchanan Blvd. Channel	Closed	\$412,719.91
BOU03B98	Buchanan Watershed Facilities	Closed	\$420,240.41
BOU03C10	Buchanan Blvd., Phase III Improvements	Closed	\$344,263.01
BOU03D11	Buchanan Blvd., Phase III Improvements	Closed	\$0.00
BOU03E12	Buchanan Blvd., Phase III Improvements	Closed	\$4,689,402.24
BOU04A96	West Airport Watershed	Closed	\$128,138.69
BOU04B97	West Airport Watershed Construction	Closed	\$1,839,686.60
BOU04C01	Hemenway Wash	Closed	\$101,580.75
BOU05A98	North Railroad Watershed (Industrial Road Facility)	Closed	\$448,873.75
BOU05B00	North Railroad Watershed, Veteran Memorial Dr Culvert	Closed	\$129,206.79
BOU05G07	Yucca Street Drainage	Ċlosed	\$71,036.09
BOU05H07	Bootleg Canyon Detention Basin Outfall	Closed	\$521,408.23
BOU05J10	North Railroad Conveyance	Open	\$530,000.00
BOU05K11	Bootleg Canyon Detention Basin, Phase II	Closed	\$829,854.43
BOU05L11	North Railroad Conveyance	Closed	\$3,503,502.20
BOU05M18	North Railroad Conveyance, Phase II	Open	\$2,843,962.00
BOU06A99	Ville Drive Flood Control Facilities	Closed	\$144,261.08
BOU06B01	Ville Drive Flood Control Facilities	Closed	\$747,314.67
DOCUDUI	vine Drive i lood Control i demites	Closed	\$26,208,041.08
			\$20,200,041,00
Clark County			
PROJECT	NAME	STATUS	TOTAL
CLA01A87	Upper Flamingo Wash Detention Basin & Outfall	Closed	\$6,932,932.63
CLA01B04	F4 Patrick Lane/Ft Apache Road Lateral	Closed	\$482,000.00
CLA01D07	Flamingo Hacienda	Closed	\$4,037,385.53
CLA02A88	Rawhide Channel	Closed	\$69,932.30
CLA02B90	Rawhide Channel/Eastern Av Drainage Structure	Closed	\$155,540.00
CLA02C90	Rawhide Channel/Eastern Outfall	Closed	\$115,000.00
CLA02D90	Rawhide Channel/Eastern-Topaz	Closed	\$1,069,252.07
CLA02E91	Rawhide Channel/McLeod-Mtn Vista	Closed	\$166,990.74
CLA02G99	Rawhide Channel at Sagebrush Street	Closed	\$441,753.51
CLA03A88	Van Buskirk Channel - Predesign	Closed	\$118,463.30
CLA03B90	Van Buskirk Channel Outfall	Closed	\$3,332,227.08
CLA03C90	Van Buskirk Channel - ROW	Closed	(\$202,889.63)
CLA03D91	Van Buskirk System/Spencer-Rochelle	Closed	\$808,963.97
CLA03H93	Van Buskirk Channel / Phases IIA & VI Construction	Closed	\$6,112,843.32
CLA04A89	Flamingo Wash Bridge @ Eastern	Closed	\$61,900.00
CLA04B89	Flamingo Wash Bridge @ Arville	Closed	\$294,818.61
CLA04C90	Flamingo Wash Bridge @ Paradise & Palos Verde	Closed	\$1,711,276.60
CLA04D93	Flamingo Wash - Winnick Ave. Improvements	Closed	\$2,739,120.64

	N A ME		TOTAL
<u>PROJECT</u> CLA04E99	NAME Elemines Week MeLeed Date Memland	STATUS	TOTAL
CLA04E99	Flamingo Wash, McLeod Dr to Maryland PKWY	Open	\$2,980,000.00
CLA04F99	Flamingo Wash, I-515 to McLeod Dr	Closed	\$1,252,537.43
CLA04G00	Flamingo Wash at Boulder Highway	Closed	\$860,102.20
CLA04H00	Flamingo Wash, Boulder Highway to Mojave	Closed	\$6,284,809.40
	Rd	0.0000	\$0,201,005110
CLA04I01	Flamingo Wash, Spencer Street Bridge &	Closed	\$2,436,743.83
	Approach Channel		
CLA04M06	Flamingo - Boulder HWY N, Sahara Ave to	Closed	\$1,027,029.82
CT 404009	Flamingo Wash		\$005 000 00
CLA04Q08 CLA04R08	Flamingo Wash, Nellis Blvd to I-515	Closed	\$995,990.90
	Flamingo Wash, Desert Inn to Eastern Avenue	Closed	\$7,869,248.66
CLA04U10	Flamingo-Boulder Highway North, Sahara Ave to Flamingo Wash	Closed	\$10,933,404.28
CLA04V10	Flamingo Wash, Nellis Boulevard to I-515	Closed	\$11,132,175.16
CLA05A91	Duck Creek Bridges @ Tomiyasu & La Casita	Closed	\$814,243.47
CLA06A91	Range Wash Confluence Detention Basin	Closed	\$479,952.25
01/100/171	Facilities	Ciosca	Ψ <i>Π</i> , <i>)</i> , <i>j</i>
CLA07A92	Sloan Channel (Las Vegas Wash to Owens)	Closed	\$4,820,788.11
CLA07B01	Sloan Channel, Las Vegas Wash to Charleston	Closed	\$340,747.81
CLA08A92	Lower Duck Creek Detention Basin Predesign	Closed	\$807,918.53
CLA08B93	Lower Duck Creek DB ROW	Closed	\$5,921,794.42
CLA08C98	Lower Duck Creek Detention Basin & Outfall	[·] Closed	(\$11,828.26)
	Channel		
CLA08D01	Duck Creek, Lower Detention Basin to I-15	Closed	\$9,691,844.67
CLA08F03	Duck Creek, Lower Detention Basin to	Closed	\$3,717,281.04
	Silverado Ranch Blvd		
CLA08H05	Duck Creek, Railroad Detention Basin	Closed	\$673,683.44
CLA08K07	Duck Creek Channel, Silverado Ranch Blvd to	Closed	\$8,698,135.53
CLA08M08	Las Vegas Blvd Duck Creek, Railroad Detention Basin	Closed	\$13,302,732.94
CLA08Q13	Duck Creek at Dean Martin	Open	\$480,000.00
CLA08R13	Duck Creek, Las Vegas Boulevard	Open	\$485,000.00
CLA08S13	Silverado Ranch Detention Basin and Outfall	Open	\$1,370,000.00
011100015	Facilities	open	\$1,570,000.00
CLA08W16	Duck Creek at Dean Martin	Open	\$3,787,357.00
CLA09A97	Durango Collector (Hacienda to Twain)	Closed	\$366,253.18
CLA09B99	Durango Collector (Twain to Hacienda)	Closed	\$100,005.00
CLA09C06	Durango Collector (Twain to Hacienda)	Closed	\$1,126.53
CLA10A97	Tropicana Wash (Paradise Road to Koval	Closed	\$228,665.56
	Lane)		
CLA10D07	Tropicana Wash at Swenson Street	Closed	\$1,253,646.20
CLA10F10	Flamingo Wash, Industrial Road to Hotel Rio	Open	\$46,000.00
CT A 10C12	Drive Transiana Wash at Swansan Street	Closed	¢7 001 755 50
CLA10G12 CLA10H13	Tropicana Wash at Swenson Street		\$7,081,755.52
CLA12A97	Airport Channel - Naples Desert Inn Detention Basin & Collection	Open Closed	\$1,150,000.00
CLAIZA?	System	Closed	\$346,843.68
CLA12B98	Desert Inn Detention Basin & Collection	Closed	\$43,197.00
~ ~ ~ ~ ~ ~ ~ ~ ~ ~ ~ ~ ~ ~ ~ ~	System/DI Lateral	21000	+ .3,121100
CLA12C99	Desert Inn Detention Basin & Collection	Closed	\$689.01
	System		

PROJECTNAMESTATUSCLA13A97Lakes Detention Basin, Collection System, & OutfallClosedCLA13B98Lakes Detention Basin Collection System & OutfallClosedCLA13C98Lakes DB Collection SystemClosedCLA14A97Duck Creek (Hollywood to Stephanie Street)ClosedCLA14B99Duck Creek Channel (Hollywood Blvd to Sturkeing St)Closed	TOTAL \$531,803.87 \$788,631.74 \$783,619.03 \$138,962.97 \$375,552.00 \$560,650.99 \$1,651,449.79 \$321,054.87
OutfallClosedCLA13B98Lakes Detention Basin Collection System & OutfallClosedCLA13C98Lakes DB Collection SystemClosedCLA14A97Duck Creek (Hollywood to Stephanie Street)ClosedCLA14B99Duck Creek Channel (Hollywood Blvd toClosed	\$788,631.74 \$783,619.03 \$138,962.97 \$375,552.00 \$560,650.99 \$1,651,449.79
CLA13B98Lakes Detention Basin Collection System & OutfallClosedCLA13C98Lakes DB Collection SystemClosedCLA14A97Duck Creek (Hollywood to Stephanie Street)ClosedCLA14B99Duck Creek Channel (Hollywood Blvd toClosed	\$783,619.03 \$138,962.97 \$375,552.00 \$560,650.99 \$1,651,449.79
CLA13C98Lakes DB Collection SystemClosedCLA14A97Duck Creek (Hollywood to Stephanie Street)ClosedCLA14B99Duck Creek Channel (Hollywood Blvd toClosed	\$138,962.97 \$375,552.00 \$560,650.99 \$1,651,449.79
CLA14A97Duck Creek (Hollywood to Stephanie Street)ClosedCLA14B99Duck Creek Channel (Hollywood Blvd toClosed	\$138,962.97 \$375,552.00 \$560,650.99 \$1,651,449.79
CLA14B99 Duck Creek Channel (Hollywood Blvd to Closed	\$375,552.00 \$560,650.99 \$1,651,449.79
	\$560,650.99 \$1,651,449.79
Stephaine St)ROWA	\$1,651,449.79
CLA14C99 Duck Creek, Sunset Road to Eastern Ave Closed	
CLA14D99 Duck Creek, Hollywood Blvd to Stephanie Closed Street	\$321,054.87
CLA14E99 Duck Creek, Stephanie St to Green Valley Closed PKWY	
CLA14F00 Duck Creek, Emerald Avenue to Stephanie St Closed	\$5,987,176.80
CLA14G00 Duck Creek at Robindale Road Closed	\$1,066,974.02
CLA14H00 Duck Creek, Tomiyasu Lane to Topaz St Closed	\$3,548,160.77
CLA14I02 Duck Creek, US 95 Branch Closed	\$1,107,637.45
CLA14L02 Duck Creek, Phase II and Lower Pittman Closed \$	\$13,651,024.74
CLA14R04 Duck Creek, Mountain Vista Street to Green Closed Valley PKWY	\$707,824.31
	\$6,139,169.42
CLA14U09 Duck Creek, Robindale to I-215 Closed	\$23,516.83
	\$8,976,052.51
Parkway	0,0002.01
CLA15B99 Colorado Avenue Storm Drain System Closed	(\$41,517.92)
CLA15C09 Las Vegas Wash, Sloan Lane to Stewart Ave Closed	\$193,555.23
CLA15D12 LVW Sloan-Bonanza, Flam W below Nellis Open	\$6,122,000.00
CLA16A98 Upr Duck Ck, Ctrl Duck Ck, Lwr Blue Closed Diamond & Bird Sp/ROW	\$2,226,784.41
	\$1,363,624.69
	\$8,060,995.11
CLA16G05 Blue Diamond Wash Wigwam, UPRR to Jones Closed Boulevard	\$535,000.00
	\$2,444,155.20
	\$1,694,368.59
CLA16J07 Blue Diamond Wash Wigwam, Jones Blvd to Closed Rainbow	\$357,603.89
	\$3,000,000.00
••	\$1,495,409.16
	\$1,333,173.93
CLA19C02 Red Rock Channel, Naples Branch - Flamingo Closed	\$674,561.31
Connector	
CLA20A99 Washington Collection System Closed	\$69,701.68
CLA20B00 Washington Collection System Closed	\$680,964.62
	\$1,799,700.00
	\$4,929,886.35
CLA22A00 Flamingo Diversion - Jones Branch Closed	\$100,001.71
e e e e e e e e e e e e e e e e e e e	\$1,100,000.00
CLA26C08 Flam Div - South Buffalo Branch, Flamingo Closed Wash to Patrick Lane	\$776,336.79

DDOIECT	NAME		TOTAT
PROJECT	NAME Eleminas Diversion Beinhow Brench	STATUS	<u>TOTAL</u>
CLA27C08	Flamingo Diversion - Rainbow Branch	Open	\$1,030,000.00
CLA28D18	Vandenberg North DB, Collection & Outfall, Phase I	Open	\$3,765,000.00
CLA35A11	Tropicana Avenue Conveyance, LVW to Mtn. Vista	Closed	\$249,789.19
CLA36A18	Owens Detention Basin, Collection & Outfall	Open	\$382,870.00
CLD02A11	Annie Oakley Drive at Rawhide Channel Storm Drain	Closed	\$84,203.00
CLD04A08	Twain at Pecos-McLeod Storm Drain	Closed	\$442,521.57
CLD07A07	Sunrise Area Storm Drain	Closed	\$914,982.31
CLD07B08	Carey Avenue Storm Drain	Closed	\$1,351,525.62
CLD07C10	Sunrise Ave. Storm Drain, Fogg St. to Clayton St.	Closed	\$154,935.40
CLD07D12	Toiyabe Street Storm Drain	Closed	\$0.00
CLD14A10	Tunis Ave and Karvel Street Storm Drain	Closed	\$189,391.53
CLD15A09	Olive Street Storm Drain, US-95 to Palm Street	Closed	\$800,286.13
CLD17A09	Las Vegas Blvd/Serene Ave Storm Drain	Closed	\$133,338.79
CLD19A17	Katie Avenue Storm Drain - Local Drainage Improvements	Open	\$767,277.50
CLD20A12	Washington/Hollywood Storm Drain	Closed	\$259,862.20
CLD98A06	Hickam Avenue Storm Drain	Closed	\$465,091.07
CLD99A05	Red Coach Ave/Cimarron Rd Improvements	Closed	\$388,200.00
SEA03B17	Searchlight-South, Encinitas St. Storm Drain	Open	\$2,530,000.00
011100217		optin	\$239,402,226.15
Clark Court	. Outlains		,
Clark County			TOTAL
PROJECT	NAME	STATUS	TOTAL
BUN01A90	Bunkerville Channel (aka Windmill Channel)	Closed	\$817,795.45
BUN01B98	Bunkerville Flood Control Improvements	Closed	\$5,734,536.80
BUN01C05	Windmill Wash Outfall	Closed	\$2,839,135.00
BUN01D11	Windmill Wash Detention Basin Expansion	Open	\$880,000.00
GSP01A88	Goodsprings Flood Control Improvements	Closed	\$72,275.84
GSP01B10	Goodsprings - Phase I	Open	\$83,400.00
IND01A98	Indian Springs Flood Control Improvements	Closed	\$579,193.24
LAU01A89	Unnamed Wash, Laughlin	Closed	\$349,995.99
LAU02A89	Hiko Springs, Laughlin	Closed	\$369,974.40
LAU02B92	Hiko Springs, Laughlin, Remap	Closed	\$8,000.00
LAU03A96	Hiko Springs Outfall Channel	Closed	\$7,771,291.25
LAU04A08	SR 163 at Casino Drive	Open	\$473,500.00
MOA01A89	Cooper Ave. Crossing - Moapa Valley	Closed	\$185,000.00
MOA01B89	Muddy River West Levee, Moapa Valley	Open	\$13,501,000.00
MOA01C06	Muddy River, Gubler Avenue Bridge	Closed	\$745,638.67
MOA01D07	Muddy River, Gubler Avenue Bridge	Closed	\$5,319,472.98
MOA01E08	Muddy River & Trib - Cooper Ave to Yamashita St	Closed	\$966,120.32
MOA01F10	Muddy River Logandale Levee	Open	\$1,753,000.00
MOA01G11	Muddy River, Cooper Street Bridge	Closed	\$15,793,908.74
MOA01H15	Muddy River Logandale Levee	Open	\$8,500,000.00
MOA02A89	Logan Wash (aka Benson), Moapa Valley	Closed	\$235,040.74
MOA02B92	Logan Wash Construction	Closed	\$3,510,528.60
MOA03A11	Fairgrounds Detention Basin	Open	\$964,000.00
NEL01A88	Nelson Flood Control Improvements	Closed	\$2,961.95
•			

1 49 110 104 0	5 · * *******.6		
PROJECT	NAME	<u>STATUS</u>	<u>TOTAL</u>
SEA01A88	Searchlight Flood Control Improvements	Closed	\$861,099.97
SEA01B99	Searchlight Flood Control Improvements	Closed	\$5,500.00
SEA02A07	Searchlight - West, US-95	Closed	\$162,000.00
SEA03A09	Searchlight - South, Encinitas St Storm Drain	Open	\$138,000.00
		-	\$72,622,369.94
COE/Clark C	ounty		
PROJECT	NAME	STATUS	TOTAL
COEESCRO	COE Escrow Account	Closed	\$15,126,215.56
COEG194	COE General Project Information	Closed	\$97,744.28
COEG294	Tropicana & Flamingo Washes	Open	\$36,259,348.00
COETF	TROPFLAM-Haz Mat	Closed	\$280,550.00
			\$51,763,857.84
Henderson			
PROJECT	NAME	STATUS	TOTAL
HEN01A87	Pittman Wash Channel Design (Phases I, II,	Closed	\$533,554.14
	III)	010000	
HEN01B87	Warm Springs & Stephanie Street Bridges	Closed	\$1,660,108.81
HEN01C90	Pittman Wash Channel - Phase I Construction	Closed	\$2,744,110.10
HEN01F00	Pittman Wash Lower Reach	Closed	\$324,343.79
HEN01H09	Pittman Wash, Duck Creek at I-515	Closed	\$349,813.57
HEN01I14	Pittman Wash, Duck Creek at I-515	Closed	\$2,295,044.97
HEN02A89	Green Valley Parkway Bridge	Closed	\$1,128,513.78
HEN03A91	UPRR Channel	Closed	\$117,073.57
HEN04A91	C-1 Predesign / Mission Hills Design	Closed	\$1,009,074.06
HEN04B93	C-1 Channel / Lake Mead Dr. to Burkholder	Closed	\$173,333.98
HEN04E96	Design Mission Hills Western Interceptor Diversion	Closed	\$2,636,599.02
HEN04E90 HEN04F97	Black Mountain Detention Basin	Closed	\$275,048.92
HEN04197 HEN04198	C-1 Channel (Culvert) at Lake Mead	Closed	\$907,210.00
HEN04K99	Upper and Middle Reaches of the C-1 Channel	Closed	\$521,871.29
	••	Closed	•
HEN04O09	C-1, Four Kids Wash - Lake Mead to Eagle Rock	Closed	\$22,905.46
HEN04P09	Racetrack Channel, Drake to Burkholder	Closed	\$76,414.93
HEN04Q15	Racetrack Channel, Drake to Burkholder	Closed	\$833,948.46
HEN05A92	Sunset D B, Collection Sys, & Outfall (Pioneer DB)	Closed	\$3,749,294.23
HEN05C01	Pioneer Detention Basin	Closed	\$4,323,566.57
HEN05D09	Pioneer Detention Basin Expansion and Inflow	Closed	\$325,840.81
HEN05E09	Pittman, Horizon Ridge Detention Basin	Open	\$792,285.00
HEN06A93	Equestrian Drive Detention Basin	Closed	\$388,624.49
HEN06B95	Equestrian Detention Basin	Closed	\$6,128,895.08
HEN06C02	Equestrian Detention Basin Equestrian Detention Basin Outfall	Closed	\$681,288.27
	C-1 Equestrian Tributary	Closed	\$227,591.57
HEN06D05		Closed	\$2,711,795.15
HEN06F08	C-1 Equestrian Tributary	Closed	\$4,200,444.03
HEN06G08	Equestrian Detention Basin Outfall - Heritage Channel	Closed	\$4,200,444.03
HEN06H09	Equestrian Detention Basin Expansion	Open	\$346,797.00
HEN06IO9	Equestrian Tributary Phase II	Closed	\$405,636.14
HEN07A96	Pittman Park Detention Basin	Closed	\$1,546,249.59
HEN07B09	Pittman Wash, UPRR to Santiago	Closed	\$843,016.21
HEN07D09	Whitney Wash Channel	Closed	\$130,264.67
12/5/2018 - pavas443			

			TOTAL
PROJECT	NAME	STATUS	TOTAL
HEN07E11	Pittman Wash, UPRR to Santiago	Closed	\$8,796,470.83
HEN07F18	Whitney Ranch Channel Replacement Project	Open	\$448,800.00
HEN08A96	Railroad East Detention Basin	Closed	\$6,416,341.47
HEN08B08	Pittman Railroad East Conveyance	Closed	\$444,380.89
HEN08C08	Pittman Railroad East Conveyance	Closed	\$8,518,517.91
HEN09A99	Pittman East Detention Basin (collapse with HEN09A97)	Closed	\$119,918.19
HEN09B00	Pittman Eastern Detention Basin	Closed	\$6,099,436.41
HEN09D09	Pittman Seven Hills Park Channel	Closed	\$0.00
HEN10B99	South Pittman Detention Basin	Closed	\$3,202,101.72
HEN12A99	Gibson Channel at Sunset Road	Closed	\$40,125.00
HEN12B01	Gibson Channel Culvert at Sunset Road	Closed	\$364,211.76
HEN12C02	Gibson Conveyance System	Closed	\$237,718.78
HEN12F05	Pittman Gibson, Warm Springs Road to Kelso Dunes Avenue	Closed	\$10,000.00
HEN12GO6	Pittman Wash - Burns	Closed	\$4,251,084.08
HEN12H09	Pittman Burns, Sunset to Galleria	Closed	\$770,231.86
HEN12109	Pittman, West Horizon - Palm Hills	Closed	\$249,028.80
HEN13A00	Boulder Highway Channel	Closed	\$360,070.00
HEN14A00	Pittman Pecos West Conveyance & Eastern	Closed	\$2,355,800.39
HEN14B06	Ave Tributary Pittman Pecos West Conveyance & Eastern	Closed	\$6,787,948.72
	Ave Tributary	<i></i>	
HEN15A00	Pittman Wash Railroad Channel	Closed	\$568,801.51
HEN16A01	Pittman North Detention Basin & Outfall	Open	\$2,181,514.00
HEN16D15	Pittman North Detention Basin and Outfall, Phase 1	Closed	\$3,458,916.31
HEN16E15	Pittman North DB & Outfall, Phase II - Starr Avenue	Closed	\$1,865,136.31
HEN16F17	Pittman North Detention Basin & Outfall, Phase III	Open	\$25,700,000.00
HEN19B06	Northeast Detention Basin Outfall	Closed	\$337,852.88
HEN19C07	Northeast Detention Basin, Levee and Outfall	Closed	\$13,366,601.89
HEN21A05	Pittman Railroad, MacDonald Ranch Channel	Closed	\$253,025.49
HEN21B08	Pittman Railroad, MacDonald Ranch Channel	Closed	\$2,025,749.22
HEN22A09	Anthem Pkwy Channel, Horizon Ridge to	Open	\$179,474.00
	Sienna Heights	-1	,···
HEN23A09	Center Street Storm Drain	Open	\$584,255.00
HEN24A11	Duck Creek, Sunset to Sandhill	Closed	\$535,983.84
HEN24B13	Duck Creek, Sunset to Sandhill	Closed	\$3,475,829.83
HLD15A06	Blackridge Road Storm Drain System	Closed	\$529,071.04
			\$146,944,955.79
Las Vegas			
PROJECT	NAME	STATUS	TOTAL
LAS01A87	Angel Park Detention Basin Outflow Structure	Closed	\$397,978.73
LAS01B95	Angel Park Detention Basin Expansion	Closed	\$1,356,534.40
LAS01D09	Angel Park North - Detention Basin	Closed	\$597,382.00
LAS02A87	Buffalo Channel	Closed	\$4,167,183.73
LAS02B91	Buffalo Channel/Summerlin PKWY - Vegas	Closed	\$126,491.20
LAS02C91	Drive Buffalo Channel/Westcliff-Summerlin Pkwy	Closed	\$471,594.88
LAS02C91 LAS02D92	Buffalo Channel/Doe AvWestcliff Dr	Closed	\$84,175.72
LA302D92		Closed	004,175.72

12/5/2018 - payas443

.

BDOFECT	NI A BATE	OT A TELO	
<u>PROJECT</u> LAS02F93	<u>NAME</u> Buffalo Channel / Doe-Westcliff	<u>STATUS</u> Closed	<u>TOTAL</u>
LAS02F95 LAS03A89	Gowan Rd Detention System	Closed	\$1,685,430.55
LAS03B89	Gowan Detention Basin & Outfall	Closed	\$195,685.16 \$4,813,519.80
LAS03D98	Gowan South Detention Basin & Outlan Gowan South Detention Basin Expansion	Closed	\$126,398.42
LAS03E00	Gowan South DE Expansion	Closed	\$2,609,639.23
LAS04A87	Oakey Boulevard System	Closed	\$111,106.72
LAS04B90	Oakey Bl System	Closed	\$631,418.63
LAS04D90	Oakey Bl System/Decatur Bl Crossing	Closed	\$35,000.00
LAS04C91 LAS04E94	Oakey Conveyance Phase II	Closed	\$1,083,848.86
LAS04194 LAS05A87	Meadows Detention Basin	Closed	\$120,000.00
LAS05R87 LAS05B87	Meadows Detention Basin	Closed	\$3,432,123.00
LAS05C00	Meadows Detention Basin Meadows Detention Basin Expansion (Resol	Closed	\$150,000.00
	00-2)		·
LAS05D01	Meadows Detention Basin Expansion (Resol 01-3)	Closed	\$3,422,258.00
LAS05H08	Alta Parallel System	Closed	\$8,165,350.58
LAS05108	Oakey-Meadows Storm Drain, Phase I	Closed	\$12,686,286.59
LAS05J10	Oakey Meadows Storm Drain-Phase II	Closed	\$9,822,984.14
LAS06A87	Major Conveyance System West of I-15	Closed	\$229,005.59
LAS06B87	Major Conveyance System East of I-15	Closed	\$29,022.50
LAS06C93	Freeway Channel/Sahara - Ivanhoe	Closed	\$670,067.29
LAS07A89	Durango Storm Drain	Closed	\$596,059.22
LAS08A89	Carey Ave./Lake Mead Detention &	Closed	\$6,148,651.98
	Conveyance System		
LAS09A89	Washington Ave. System	Closed	\$313,726.91
LAS09B91	Washington Ave. System/Sandhill-Bruce	Closed	\$497,000.00
LAS09D92	Washington Ave./Sandhill-Virgil	Closed	\$1,594,925.69
LAS09F93	Washington/Sagman-LV Creek Right-of-Way	Closed	\$245,428.78
LAS09G94	Washington Ave. / Lena-Eastern (LOMR)	Closed	\$4,643,824.92
LAS09H94	Upper Washington Channel & Freeway Channel	Closed	\$1,206,684.74
LAS09196	Washington/Eastern-Sagman	Closed	\$3,078,027.28
LAS09J97	Freeway Channel System - Alta Drive to UPRR	Closed	\$13,839,202.95
LAS09K97	Upper Washington Avenue - Sagman to	Closed	\$4,421,963.25
LAS09L98	Bonanza Freeway Channel - Alta Dr to Sahara Avenue	Closed	\$2,778,531.48
LAS09L98	Freeway Channel North/ Washington Avenue -	Closed	\$2,778,531.48
LA30910190	Vegas Drive	Closed	\$237,910.43
LAS09099	Freeway Channel - Alta Dr to Sahara Ave &	Closed	(\$5,613.65)
2.1007077	Bypass Facility	chooda	. (40,010.00)
LAS09P00	Freeway Channel - Alta to Sahara & Bypass Facilities (CM)	Closed	\$2,280,263.22
LAS09R01	Las Vegas Creek Channel - Parallel System at Decatur Blvd (Resol 01-4)	Closed	\$247,000.00
LAS09U05	Las Vegas Creek Channel - Parallel System	Closed	\$5,628,281.00
LAS09V05	Oakey Drain, Birch Street to Cahlan Drive	Closed	\$851,548.86
LAS09W08	Oakey Drain, Birch Street to Cahlan Drive	Closed	\$6,500,607.90
LAS09Y09	Oakey Drain - Cahlan Dr to Barnard Dr	Closed	\$370,483.19
LAS10A91	Gowan North Channel	Closed	\$110,000.00
LAS10B93	CAM-10 & Lone Mtn. Detention Basins	Closed	\$212,800.00
	Predesign		-
LAS10C94	Lone Mtn. Detention Basin	Closed	\$905,972.72
12/5/2018 - payas443			

j			
PROJECT	<u>NAME</u>	<u>STATUS</u>	<u>TOTAL</u>
LAS10D95	Gowan North Channel - Gowan North	Closed	\$904,292.71
	Detention Basin		
LAS10E97	Gowan North Channel - Gowan Detention	Closed	\$3,150,210.59
	Basin to Buffalo		
LAS10F97	Gowan Outfall Lone Mtn Branch - Ferrell St to	Closed	\$111,327.87
	Kenny Way		
LAS10H98	Gowan North Buffalo Branch (Chnl) - Atwood	Closed	\$285,859.78
	to Lone Mtn Rd		-
LAS10J98	Gowan North Chnl-Alexander Dr to Lone Mtn	Closed	\$651,405.16
	Rd & LM Outfall		
LAS10K99	CAM 10 Detention Basin (aka Ann Road DB)	Closed	\$682,577.04
LAS10L99	Gowan North-Buffalo Branch	Closed	\$162,106.81
LAS10M00	Gowan North - Buffalo Branch (Gowan Road	Closed	\$608,179.39
	& Buckskin Ave)		+ ,
LAS10N00	Gowan Outfall, Lone Mountain Branch (Allen	Closed	\$1,545,053.54
2.1010100	Lane-Ferrell)		<i><i><i>v</i> - <i>j²</i> · <i>v j</i> = <i>v v v v v v v v v v</i></i></i>
LAS10P00	Gowan/Lone Mountain System - Gilmore	Closed	\$8,492.19
2.12.01.00	Channel (CM)		~~, ·· _ ···
LAS10Q01	Gowan/Lone Mountain System - Gilmore	Closed	\$1,383,723.00
2.10.0201	Channel (Developer Participation)	0.000	• • • • • • • • • • • • • • •
LAS10R00	Gowan North - Buffalo Branch (Cheyenne	Closed	\$2,462,085.23
2.12.10100	Avenue to Lone Mtn Road)	010010	<i>42,102,000.20</i>
LAS10Y05	Gowan Lone Mountain System - Cliff Shadows	Closed	\$1,549,850.67
	Park		•••••••••••••
LAS11A92	Rampart Storm Drain (Angel Park-Peccole 1)	Closed	\$44,809.03
LAS11B93	Rampart Storm Drain Construction	Closed	\$185,842.34
LAS12A92	Alta Storm Drain (Meadows V)	Closed	\$851,465.76
LAS12A92	Cheyenne Channel / Buffalo - Gowan Design	Closed	\$86,475.85
		Closed	\$709,000.00
LAS13B94	Cheyenne Channel Crossings Developer	Closed	\$709,000.00
LAS13C93	Participation Cheyenne Channel / Buffalo - Gowan	Closed	\$1,107,787.47
LAS14A95	Washington Avenue - I-15 to Martin Luther	Closed	\$74,429.00
1 4 5 1 4 5 0 0	King Washington Avenue & Freeway Channel North	Closed	\$4,887,278.94
LAS14B00	<i>c .</i>		
LAS14C11	Freeway Channel-Washington, MLK to	Open	\$1,073,510.00
T A 015 A 05	Rancho Drive	Closed	¢201 220 42
LAS15A95	Oakey Storm Drain - I-15 to Decatur Blvd	Closed	\$391,238.42
LAS16A98	Ann Road Channel West/ Allen Lane - Rancho	Closed	\$657,583.31
1 4 01 (200	Drive	Class I	¢1 100 151 00
LAS16B99	Rancho Road System/Centennial PKWY to	Closed	\$1,198,151.00
1 401(000	Rancho DB	Closed	¢17 (07 52
LAS16C99	Rancho Road System/Centennial PKWY to	Closed	\$17,697.53
1 4816007	Rancho DB Rancho Detention Basin, Phase II	Closed	\$3,953,168.82
LAS16G07			
LAS16H07	Rancho Drive System - El Campo Grande	Closed	\$4,634,244.76
T A 01/100	Storm Drain	Cloud	¢175 175 22
LAS16I09	Ann Rd Channel West - Rainbow Blvd	Closed	\$475,475.33
LAS16J09	Rancho System - Beltway to Elkhorn	Closed	\$927,245.27
LAS16L11	Rancho Road System - Elkhorn, Ft Apache to	Closed	\$394,023.05
	Grand Canyon		MO 101 100 10
LAS16M12	Ann Road Channel West - Rainbow Boulevard	Closed	\$3,474,459.19
LAS16N13	Rancho System - Beltway to Elkhorn Road	Closed	\$8,681,088.21
LAS16013	Rancho Rd System-Elkhorn, Fort Apache to	Open	\$2,358,400.00
	Grand Canyon		

	NAME		TOTAL
PROJECT	NAME	STATUS	TOTAL
LAS16P15	Rancho Road System - Elkhorn, Grand Canyon	Open	\$654,000.00
LAS16Q18	to Hualapai Rancho Road System-Elkhorn, Grand Canyon	Open	\$5,125,760.00
LASIQIS	to Hualapai	Open	\$5,125,700.00
LAS17A98	Las Vegas Wash/ Rancho Drive System (Peak	Closed	\$419,095.42
2	Dr - Lake Mead)	0.000	<i>•••••••••••••••••••••••••••••••••••••</i>
LAS17D02	Las Vegas Wash - Rancho Drive System	Closed	\$6,273,291.56
	(Carey/Lake Mead DB to Peak Dr)		
LAS17F07	Peak Drive System (Jones Blvd to Michael	Closed	\$4,501,941.03
	Way)		
LAS18A98	Las Vegas Wsh/Smoke Ranch Sys: Peak	Closed	\$147,617.92
	Dr/Torrey Pines-Jones	CI 1	
LAS18B00	Las Vegas Wash - Smoke Ranch System (Peak	Closed	\$1,782,103.78
1 4 5 10 4 00	Drive: Torrey Pines - Jones)	Closed	\$202 162 00
LAS19A99	Owens Avenue System: Rancho Drive to I-15	Closed	\$292,162.08
LAS19B01	Owens Avenue System (Rancho Drive to I-15)	Closed	\$4,430,278.94
LAS19D11	Vegas Dr Storm Drain - Rancho to Shadow	Closed	\$10,997,022.53
1 4 5 20 4 00	Mountain	Closed	¢110 261 70
LAS20A00	Rancho Rd System: Durango to US-95 Interchange	Closed	\$448,364.70
LAS22B05	Las Vegas Wash - Jones Blvd, Elkhorn Rd to	Closed	\$92,244.72
17922002	Farm Rd	Closed	Ψ72,277.72
LAS22C06	Las Vegas Wash - Elkhorn (Rainbow Blvd to	Closed	\$274,272.89
2.10-2000	Torrey Pines Drive)		4 -1 11 -1 11 -1
LAS22D06	N & S Environ Enhancement Areas - Floyd	Closed	\$2,252,837.16
	Lamb Park		
LAS22E06	Las Vegas Wash - Decatur Blvd (Centennial	Closed	\$2,454,915.36
	PKWY to Farm Road)		
LAS22F07	Las Vegas Wash - Rainbow (Elkhorn Road to	Closed	\$951,355.17
	Grand Teton Drive)	C1 1	#200 502 51
LAS22G07	Elkhorn Springs and Buffalo Storm Drain	Closed	\$280,782.51
LAS22H07	Las Vegas Wash - Elkhorn Rd, Rainbow Blvd	Closed	\$6,561,592.06
1 4 5 2 2 1 0 9	to Torrey Pines Dr Las Vegas Wash - Decatur Blvd (Elkhorn Rd to	Closed	\$2 050 702 PA
LAS22I08	Farm Rd)	Closed	\$2,950,783.84
LAS22J08	Las Vegas Wash - Jones Blvd, Elkhorn to Farm	Closed	\$1,683,390.48
LAS22K08	LVW - Grand Teton, Mountain Spa to	Closed	\$850,522.21
LA322N00	DurangoDrive	Closed	\$650,522.21
LAS22L08	LVW - Grand Teton, Buffalo Drive to Durango	Closed	\$172,513.02
2.1022200	Drive		
LAS22R12	LVW-Grand Teton, Mountain Spa to Durango	Closed	\$12,250,368.51
	Drive		
LAS22S13	Brent Drainage System-Floyd Lamb Park to	Open	\$533,365.00
	Durango Drive		
LAS22T15	Brent Drainage System - Floyd Lamb Park to	Open	\$4,900,700.00
	Durango Drive	CI 1	#C 000 410 01
LAS23C08	Horse Drive Interchange	Closed	\$5,392,419.91
LAS23D13	Centennial Parkway Channel West - US95	Closed	\$1,411,812.73
1 4 00 2 5 1 2	Crossing	0	¢1 070 697 00
LAS23E13	Centennial Pkwy Channel West-CC 215, Biomage Way to US05	Open	\$1,070,687.00
LAS23F14	Pioneer Way to US95 Centennial Parkway Channel West-CC215,	Open	\$13,900,000.00
LA323114	Pioneer Way to US95	Орец	913,200,000.00
LAS23G15	Centennial Parkway Channel West-US95,	Open	\$1,261,471.00
21023013	CC215 to Durango	-point	,,,

.

DDOTECT	NAME	<u>STATUS</u>	TOTAL
PROJECT LAS23H15	NAME Centennial Parkway Channel West-US95,		TOTAL
LASZSHIS	Durango to Grand Teton	Open	\$985,231.00
LAS23I17	Cent Pkwy Chnl West-US95, CC215 to Grand	Open	\$26,425,221.00
LA 1023117	Teton, Kyle Cyn	open	<i>420,123,221.00</i>
LAS24B06	Gowan North Channel - El Capitan Way to the	Closed	\$7,636,880.18
	Western Beltway		
LAS24D06	Gowan Lone Mountain System - Branch 4	Closed	\$2,824,592.10
LAS24E07	Gowan Outfall - Lone Mountain Branch	Closed	\$1,595,874.26
	(Rancho Drive to Decatur Boulevard)		
LAS24H13	Gowan North-Buffalo Branch, Lone Mtn to	Open	\$992,000.00
	Washburn Rd		
LAS24I15	Gowan Box Canyon - Lone Mountain Road	Open	\$704,000.00
LAS24J15	Gowan North - El Capitan Branch, Lone	Open	\$785,478.00
	Mountain to Ann Road		
LAS24K17	Gowan North-Buffalo Branch, Lone Mtn to	Open	\$9,232,062.00
	Washburn Rd	0	6 0/1/ 7 0.00
LAS24L17	Gowan North-El Capitan Branch, Ann Rd to	Open	\$861,670.00
LAS24M17	Centennial Pkwy Gowan North-El Capitan Branch, Lone Mtn to	Onen	£0.620.600.00
LAS24M17	Ann Rd.	Open	\$9,630,600.00
LAS25B13	Cedar Avenue Channel Improvements	Open	\$831,489.00
LAS26A07	Grand Teton Overpass - Storm Drain	Closed	\$612,614.83
LAS26B08	Grand Teton Overpass - Storm Drain	Closed	\$1,936,755.45
LAS26C13	Grand Teton - Hualapai to Tee Pee	Closed	\$401,560.15
	Boulder HWY Sahara Ave - Mojave Rd to	Closed	\$411,967.68
LAS27A09	Boulder HWY	Closed	\$411,907.00
LAS28B11	Oakey Drain - Cahlan to Barnard	Closed	\$5,372,969.90
LAS28C12	Las Vegas Wash - Sloan Channel to Cedar	Open	\$110,000.00
211020012	Avenue	opun	\$110,000.00
LAS29A10	Flamingo Wash, Boulder Highway North-Main	Closed	\$346,572.69
	Street		,
LAS29B15	Flamingo-Boulder HWY N-Boulder HWY	Open	\$1,726,003.00
	Sahara to Charleston		
LAS29C16	Flamingo-Bldr Hwy, N Charleston-Maryland	Open	\$2,488,829.00
	Pkwy System		
LAS29D17	Flamingo-Boulder Hwy North, Charleston,	Open	\$1,529,674.00
T A COOT 19	Main to Maryland	0	\$2C 115 79C 00
LAS29E18	Flamingo - Boulder Hwy North - Boulder Hwy, Sahara to Charleston	Open	\$26,115,786.00
LAS30A13	Gowan-Alexander Rd., Rancho Drive to	Open	\$711,938.00
LASSOATS	Decatur Boulevard	Open	\$711,950.00
LAS31A17	LVW-Moccasin, Skye Canyon Park to Upper	Open	\$60,000.00
LIGSTITT	LVW	optin	400,000.00
LAS31B18	LVW - Moccasin, Skye Canyon Park to Upper	Open	\$15,393,582.00
	LVW		
LLD04A03	Holmby Channel	Closed	\$621,698.68
LLD04B07	Oakey Boulevard & Tenaya Way Storm Drain	Closed	\$574,017.45
LLD05A08	Jones Blvd - Alta to Borden Storm Drain	Closed	\$716,389.74
LLD08A11	Lexington Street Storm Drain	Closed	\$926,610.34
LLD09A04	Bruce Street Storm Drain	Closed	\$431,221.89
LLD10A05	Jay Avenue Improvements	Closed	\$548,443.62
LLD10B13	Buckskin Avenue Storm Drain	Open	\$1,200,000.00
LLD12A04	Brush Street Storm Drain	Closed	\$411,351.53
			•

•

149 110 104	ov r unumg		
PROJECT	NAME	STATUS	TOTAL
LLD13A02	Crystal Water Way, Lake South Dr to Desert	Closed	\$227,132.20
	Inn Rd		
LLD18A02	Peak Drive, Rainbow Blvd to Torrey Pines Dr	Closed	\$371,781.85
LLD19A18	Luning Drive Storm Drain	Open	\$1,201,965.00
LLD99A09	Gilmore Ave - Decatur Blvd to Thom Blvd	Closed	\$410,867.01
	Storm Drain		
			\$385,314,810.95
Mesquite			
PROJECT	NAME	STATUS	TOTAL
MES01A88		Closed	\$9,600.50
	Town Wash Detention Basin (Right-of-Way)		•
MES01B89	Town Wash Detention Basin (Design & Construction)	Closed	\$660,000.00
MES01C02	Town Wash Conveyance, I-15 to Virgin River	Closed	\$977,665.86
MESOIC02 MESOIE17	Town Wash-Mesa Boulevard, El Dorado to	Open	\$416,516.00
MESULEI/	Town Wash	Open	\$410,510.00
MES02A00	Abbott Wash Channel, I-15 to Virgin River	Closed	\$632,380.00
	Virgin River Flood Wall		\$1,433,903.00
MES04A15	virgin River Flood wall	Open	
	·		\$4,130,065.36
North Las Ve	gas		
PROJECT	NAME	<u>STATUS</u>	TOTAL
NLD14A15	Oak Island Drive Storm Drain	Open	\$497,750.00
NLV01A87	Las Vegas Wash/I-15 to Pecos (Facility Study)	Closed	\$304,000.00
NLV01B87	Las Vegas Wash/Craig-Civic Center (King	Closed	\$2,415,411.73
112101201	Charles)		<i>4-,,</i>
NLV01C00	Upper Las Vegas Wash	Closed	\$2,590,459.93
NLV01E07	Tropical Parkway Channel East	Closed	\$1,161,535.61
NLV01G11	Ann Road Channel East, ULVW to Fifth Street	Closed	\$960,970.98
NLV01H13	Las Vegas Wash - "N" Channel, Cheyenne to	Open	\$317,990.00
112 / 011112	Gowan	-1	<i>•••••••••••••••••••••••••••••••••••••</i>
NLV01J15	Las Vegas Wash - "N" Channel, Cheyenne to	Closed	\$3,044,495.91
	Gowan	,	
NLV02A87	W. Trib Las Vegas Wash/Craig -Alexander	Closed	\$1,268,170.85
NLV02B88	W. Trib Las Vegas Wash/Craig Ranch Golf	Closed	\$1,057,430.33
	Course-Craig		
NLV03A88	West Range Wash Detention Basin (Facility	Closed	\$273,068.12
	Study)	<i></i>	*** * * * * * *
NLV03B88	East Range Wash Detention Basin (Facility	Closed	\$30,000.00
	Study)		¢220.220.71
NLV03C91	West Range Wash Diversion Dike	Closed	\$339,338.71
NLV03E13	Hollywood System, Dunes South DB to	Open	\$2,706,972.00
	Centennial Parkway	0	¢1 001 000 00
NLV03F17	Range Wash - Ann Branch	Open	\$1,081,889.00
NLV03G17	Hollywood System, Centennial Pkwy-	Open	\$1,586,850.00
NII X/021117	Speedway #2 DB	Onen	\$12 100 000 00
NLV03H17	Hollywood System, Dunes S DB to Centennial	Open	\$13,109,000.00
NLV03I18	Pkwy-Phase I Range Wash - Ann Branch, Phase I	Open	\$2,668,000.00
	Gowan Outfall Structure	Closed	\$13,373,572.56
NLV04A89	Gowan Outfall, Craig to Channel	Closed	\$301,821.67
NLV04B00		Closed	\$1,566,299.84
NLV04C01	Gowan Outfall, Craig to Channel	Closed	\$2,110,016.45
NLV04F07	Simmons Street Drainage Improvements -	Closed	\$2,110,010.45
	Carey to Craig		

12/5/2018 - payas443

.

,

	NAME	STATUS	TOTAL
PROJECT	NAME		
NLV04G07	Gowan Outfall - Lone Mountain Branch, Decatur Blvd to Channel	Closed	\$15,057,798.44
NLV04I11	Simmons Street - Phase II, Carey to Cheyenne	Closed	\$5,464,819.43
NLV04K17	Gowan Outfall, Alexander Rd - Decatur to	Open	\$1,931,156.00
NL V 04IX17	Simmons Street	Open	φ1, <i>3</i> 51,130.00
NLV05A89	Upper Las Vegas Wash Detention Basin	Closed	\$1,342,892.36
NLV06A91	Kyle Detention Basin	Closed	\$601,126.71
NLV06B93	Kyle Detention Basin	Closed	\$8,452,713.96
NLV07A92	Camino Al Norte Culvert	Closed	\$86,191.00
NLV08A94	Lower Las Vegas Wash Detention Basin	Closed	\$2,650,037.50
NLV08B97	Lower Las Vegas Wash Detention Basin	Closed	\$3,316,222.35
112,002,7	Construction		
NLV09A94	Range Wash Chnl W Trib/Confl DB-LV Blvd. + Vandenberg DB	Closed	\$2,299,092.06
NLV09C03	Range Wash - Lamb Blvd Storm Drain	Closed	\$337,143.54
NLV09D07	Range Wash - Lamb Blvd Storm Drain	Closed	\$5,733,340.83
NLV09E11	Vandenberg North Detention Basin & Outfall	Open	\$1,413,000.00
NLV09F13	Beltway Detention Basin and Channel	Closed	\$0.00
NLV09G13	Centennial Collector	Closed	\$50,086.74
NLV09I13	Beltway Detention Basin and Channel	Open	\$1,334,000.00
NLV10A97	A - Channel/Lake Mead Blvd Alexander	Closed	\$1,822,067.69
	Road		
NLV10B99	Cheyenne Peaking Basin	Closed	\$3,445,309.49
NLV10F02	Las Vegas Wash Main Branch, Cheyenne	Closed	\$353,900.87
	Avenue to Lake Mead Boulevard		
NLV10H07	Las Vegas Wash - Lake Mead Blvd to Las Vegas Blvd	Closed	\$2,069,215.34
NLV10I09	Las Vegas Wash - Las Vegas Blvd to Cheyenne Ave	Closed	\$697,124.80
NLV10K11	LVW - LV Blvd to Cheyenne Avenue	Closed	\$6,382,656.86
NLV11A97	W. Trib Las Vegas Wash (Camino Al Norte to	Closed	\$1,494,634.14
	Ann Rd)		
NLV11B97	W. Trib Las Vegas Wash, Ph II (Ann Rd to Centennial PKWY)	Closed	\$2,154,439.86
NLV12A97	Clayton Channel- WTLVW >Centennial PKWY> Allen Ln	Closed	\$40,408.90
NLV13A98	Tributary to the Western Tributary @ Craig Rd	Closed	\$801,419.92
NLV13B02	Tributary to the Western Tributary at Craig	Closed	\$5,443,730.21
	Road		
NLV14A00	Tributary to the Western Tributary @	Closed	\$735,930.14
	Alexander Rd	01	607 (12 01
NLV15A00	Las Vegas Wash - Losee Project	Closed	\$87,613.81
NLV16A00	Simmons Street Channel	Closed	\$1,013,785.70
NLV17A00	Centennial Parkway Channel East	Closed	\$2,486,927.42
NLV17B08	Centennial Parkway Channel East	Closed	\$19,334,832.52
NLV17C16	Fifth Street Collector, Centennial Pkwy to Deer Springs Way	Open	\$726,079.00
NLV17D18	Fifth St Collector, Centennial Pkwy to Deer Spgs Way	Open	\$5,124,000.00
NLV18A07	Colton Channel	Closed	\$1,175,047.77
NLV18B07	Brooks Channel	Open	\$595,749.00
NLV18C07	Freeway Channel - Owens Avenue to Miller	Closed	\$1,528,308.05
	Avenue		

12/5/2018 - payas443

.

PROJECT	NAME	STATUS	TOTAL
NLV18D09	Freeway Channel - Owens Ave to Miller Ave,	Closed	\$4,389,989.00
	Phase I		
NLV18E11	Freeway Channel - Owens Ave to Miller	Closed	\$6,441,348.71
	Avenue - Phase II		
NLV18F13	Central Freeway Channel At Cheyenne	Open	\$772,549.00
NLV18H14	Brooks Channel	Open	\$4,689,970.93
NLV18I16	Central Freeway Channel at Cheyenne	Open	\$9,663,354.07
			\$186,305,057.81
		Grand Total	\$1,112,691,384.92

4

Boulder City

PROJECT	NAME	<u>STATUS</u>	TOTAL
BOU01A87	Hemenway Wash	Closed	\$867,000.00
BOU04D02	West Airport Facilities	Closed	\$568,602.56
BOU04E03	Valley View, Red Mountain and DD Facilities	Closed	\$76,468.23
BOU04F05	Valley View and DD Facilities	Closed	\$632,017.12
BOU05D04	Veterans Memorial Detention Basin	Closed	\$3,236,343.92
BOU05E04	Yucca Debris Basin, Collection & Outfall	Closed	\$69,028.25
BOU05F04	Bootleg Canyon Facilities	Closed	\$365,646.88
BOU05I10	Yucca Debris Basin, Collection and Outfall	Closed	\$1,189,960.47
			\$7,005,067.43

Clark County

PROJECT	NAME	STATUS	TOTAL
CLA02F92	Rawhide Channel Improv/McLeod-Mtn Vista	Closed	\$2,678,784.24
CLA03E92	Van Buskirk Channel/ Phase III Construction	Closed	\$884,145.27
CLA03F92	Van Buskirk Channel/Phase V/Harmon-Harrison & Tropicana	Closed	\$1,318,316.18
CLA03G92	Van Buskirk Channel / Phase IV	Closed	\$949,302.79
CLA03H93	Van Buskirk Channel / Phases IIA & VI Construction	Closed	\$7,076,269.80
CLA04J03	Flamingo Wash, Algonquin Dr to Maryland Parkway	Closed	\$3,708,620.21
CLA04K03	Flamingo Wash, I-515 to Boulder Highway	Closed	\$4,358,838.58
CLA04L03	Lower Flamingo Detention Basin	Closed	\$1,078,896.68
CLA04T09	Lower Flamingo Detention Basin	Closed	\$3,387,621.44
CLA04W16	Flamingo Wash, Eastern Avenue	Open	\$1,420,000.00
CLA06B93	Range Wash Confluence DB ROW & Construction	Closed	\$9,575,705.90
CLA07C03	Sloan Channel, Las Vegas Wash to Charleston	Closed	\$11,371,793.05
CLA08C98	Lower Duck Creek Detention Basin & Outfall Channel	Closed	\$12,823,423.07
CLA08T14	Duck Creek, Las Vegas Boulevard	Open	\$7,400,000.00
CLA09B99	Durango Collector (Twain to Hacienda)	Closed	\$9,485,138.68
CLA10B99	Tropicana Wash, Paradise Road to Koval Lane	Closed	\$2,087,199.75
CLA10C03	Tropicana North Branch Detention Basin	Closed	\$3,763,800.00
CLA10E09	Tropicana North Branch Detention Basin	Closed	\$950,229.12
CLA12C99	Desert Inn Detention Basin & Collection System	Closed	\$5,327,982.96
CLA13C98	Lakes DB Collection System	Closed	\$17,986,141.42
CLA14B99	Duck Creek Channel (Hollywood Blvd to Stephaine St)ROWA	Closed	\$1,598,918.50
CLA14M03	Duck Creek, Broadbent Blvd Bridge and Channel	Closed	\$2,176,640.38
CLA14N03	Duck Creek, Broadbent Blvd to Boulder Highway	Closed	\$5,832,117.22
CLA14P03	Duck Creek, Eldorado Lane to Spencer Street	Closed	\$343,994.59
CLA14Q04	Duck Creek, Topaz Street to Eastern Avenue	Closed	\$2,119,552.08
CLA14W11	Duck Creek, Robindale to I-215	Closed	\$650,561.15
CLA15B99	Colorado Avenue Storm Drain System	Closed	\$15,259,421.39
CLA15E13	LVW-Sloan to Stewart-Flam Wash below Nellis	Open	\$84,184,000.00
CLA15F16	Las Vegas Wash - Water Reclamation Channel	Open	\$3,400,000.00

PROJECT	NAME	STATUS	TOTAL
CLA16L09	Lower Blue Diamond Detention Basin	Closed	\$2,581,701.25
CLA16M09	Blue Diamond Wash Wigwam, UPRR to Rainbow Blvd	Closed	\$5,067,171.04
CLA16N09	Blue Diamond Wash Wigwam, UPRR to Jones Blvd	Closed	\$0.00
CLA17A98	Blue Diamond Chnl/Durango Dr - Rainbow Blvd (Beltway 7B)	Closed	\$1,021,760.73
CLA17D04	Blue Diamond Channel - Jones Branch	Closed	\$641,602.04
CLA18A98	Red Rock Channel/Russell Rd - Hualapai Way	Closed	\$1,793,162.82
CLA19D03	Red Rock Channel, Naples Branch	Closed	\$9,885,005.24
CLA26D11	Flamingo Diversion-South Buffalo Branch, Flamingo Wash to Sunset Rd	Closed	\$7,030,263.37
CLA27D13	Flamingo Diversion - Rainbow Branch	Closed	\$9,654,169.07
			\$260,872,250.01

Clark County Outlying

PROJECT	NAME	<u>STATUS</u>	TOTAL
IND01B04	Indian Springs Detention Basin	Closed	\$2,650,794.34
LAU01B92	Unnamed Wash, Laughlin	Closed	\$2,577,722.08
LAU02C94	Hiko Springs, Laughlin	Closed	\$1,200,000.00
LAU04B17	SR 163 at Casino Drive	Open	\$2,000,000.00
			\$8,428,516.42

.

·

Henderson

PROJECT	NAME	STATUS	TOTAL
HEN01D91	Pittman Wash Channel - Phase II Construction	Closed	\$2,071,148.80
HEN01E93	Pittman Wash Channel Phase IIIA Construction	Closed	\$776,682.83
HEN03B92	UPRR Channel Construction	Closed	\$2,149,477.47
HEN04C93	Mission Hills System Construction	Closed	\$5,503,671.37
HEN04D94	C-1 Channel / Lake Mead Dr Burkholder	Closed	\$3,398,432.50
HEN04E96	Mission Hills Western Interceptor Diversion	Closed	\$2,100,000.00
HEN04J99	Black Mountain Detention Basin & Outfall	Closed	\$5,233,184.00
HEN04L01	C-1 Chnl, Mdl & Upr Reaches-PhI: Burkholder - Boulder HWY	Closed	\$4,784,787.10
HEN04M03	C-1 Channel, Upper & Middle Reaches - Vermillion Dr - Boulder HWY	Closed	\$3,689,653.67
HEN05B98	Pioneer DB Outfall	Closed	\$2,952,988.96
HEN05F12	Pioneer Detention Basin Expansion and Inflow	Closed	\$1,330,852.11
HEN05G16	Horizon Ridge Detention Basin	Open	\$7,506,000.00
HEN06J13	Equestrian Detention Basin Expansion	Closed	\$1,025,764.52
HEN06K13	Equestrian Tributary, Phase II	Closed	\$2,147,066.76
HEN07C11	Pittman Park Peaking Basin Modification	Closed	\$0.00
HEN12D03	Pittman Wash - Burns	Closed	\$257,326.75
HEN12E05	Gibson Conveyance System	Closed	\$2,164,571.54
HEN12J16	Palm Hills Channel	Closed	\$1,880,256.03
HEN13B03	Boulder Highway Channel	Closed	\$6,534,523.99
HEN15B02	Pittman Wash Railroad Channel, Phase I (Resol. No. 02-6)	Closed	\$1,989,679.32
HEN15C04	Pittman Wash Railroad Channel, US-95 to Major Avenue	Closed	\$5,537,919.81
HEN18A03	Drake Channel	Closed	\$75,265.32
HEN19A03	Northeast Detention Basin and Levee	Closed	\$1,134,804.61
HEN20B04	C-1 Channel, US-95 Tributary 1	Closed	\$1,522,849.50
HEN23B16	Center Street Storm Drain	Open	\$9,731,435.15
HLD06A15	Appaloosa Storm Drain, Local Drainage Project	Open	\$925,834.35
			\$76,424,176.46

Las Vegas

.

PROJECT	NAME	<u>STATUS</u>	TOTAL
LAS01E13	Angel Park Detention Basin Expansion	Closed	\$4,085,640.34
LAS02E92	Buffalo Channel/Summerlin Pkwy-Vegas Dr.	Closed	\$1,911,377.65
LAS03C91	Gowan Detention Basin	Closed	\$7,184,517.75
LAS04D92	Oakey Detention Basin & Conveyance	Closed	\$6,887,121.59
LAS05E03	Oakey - Meadows Storm Drain	Closed	\$5,221,885.40
LAS05F03	Alta Parallel System	Closed	\$2,093,934.39
LAS05K15	Oakey-Meadows Storm Drain, Phase III	Closed	\$24,265,142.63
LAS09C91	Washington Ave./Sandhill Outlet	Closed	\$1,496,312.93
LAS09E93	Washington Ave. / Virgil-Lena	Closed	\$2,862,675.33
LAS09N99	Upr Wash Ave Conv Sys, Ph II: Veterans Memorial Dr - UPRR	Closed	\$6,279,449.66
LAS09O99	Freeway Channel - Alta Dr to Sahara Ave & Bypass Facility	Closed	\$36,285,968.75

PROJECT	NAME	<u>STATUS</u>	TOTAL
LAS09T04	Freeway Channel, Charleston Lateral	Closed	\$4,336,897.56
LAS10C94	Lone Mtn. Detention Basin	Closed	\$315,482.25
LAS10I98	Gowan North Channel, Ph II/Durango Dr	Closed	\$5,455,374.03
LAS10T02	Gowan North System - Ph III: Alexander Rd to Lone Mtn Rd	Closed	\$7,539,040.96
LAS10V03	GNC - Lone Mountain Road (El Capitan Way to the Western Beltway)	Closed	\$634,984.37
LAS10W04	Lone Mountain System, Lone Mtn DB Outfall to Durango	Closed	\$2,734,160.02
LAS10X05	Ann Road Detention Basin Facilities (CAM 10 DB)	Closed	\$9,317,720.04
LAS14D14	Freeway Channel-Washington, MLK to Rancho Drive	Open	\$11,455,343.00
LAS16D01	Ann Road, Allen Lane to Rancho Drive	Closed	\$7,069,867.82
LAS16E04	Rancho Detention Basin, Phase II	Closed	\$464,510.86
LAS16F04	Rancho Road System (El Campo Grande Storm Drain)	Closed	\$573,652.99
LAS17E03	Peak Drive System (Jones Blvd to Michael Way)	Closed	\$456,338.90
LAS19C05	Owens Avenue System (Vegas Dr Storm Drain) - Michael Way to Rancho Drive	Closed	\$1,596,671.67
LAS21A03	Upper Las Vegas Wash Facility Study	Closed	\$243,392.60
LAS22A03	Decatur/Elkhorn/Rainbow System Predesign	Closed	\$368,594.70
LAS22M09	Las Vegas Wash - Rainbow (Elkhorn Rd to Grand Teton Dr)	Closed	\$7,696,565.04
LAS22N09	Las Vegas Wash - Decatur & Elkhorn, CC 215	Closed	\$25,788,320.03
LAS22O09	N & S Environ Enhancement Areas - Floyd Lamb Park	Closed	\$25,314,907.94
LAS22P09	Elkhorn Springs & Buffalo Storm Drain	Closed	\$1,567,520.54
LAS24F10	Gowan Outfall - Lone Mountain Branch (Rancho to Decatur)	Closed	\$10,109,824.95
LAS26D14	Grand Teton - Hualapai to Tee Pee	Closed	\$6,245,247.37
LAS28A10	Langtry Channel Bonanza to Washington Avenue	Closed	\$1,002,676.43
			\$228,861,120.49
Mesquite			
PROJECT	NAME	STATUS	TOTAL

PROJECT	NAME	<u>STATUS</u>	TOTAL
MES01B89	Town Wash Detention Basin (Design &	Closed	\$3,692,545.65
	Construction)		
MES01D10	Town Wash Conveyance, I-15 to the Virgin River	Closed	\$7,366,966.99
MES02B03	Abbott Wash Conveyance System, Pioneer Blvd	Closed	\$10,625,472.16
	to the Virgin River		
			\$21,684,984.80

North Las Vegas

NLV01D03Upper Las Vegas WashClosed\$31,132,709.7NLV01F09Tropical Parkway Channel EastClosed\$5,900,026.8NLV01114Ann Road Channel East, ULVW to Fifth StreetClosed\$5,580,349.4NLV03D93West Range Wash Diversion DikeClosed\$2,251,608.7NLV04D04Gowan Outfall - Lone Mountain Branch, DecaturClosed\$2,251,608.7NLV04H09Simmons Street Drainage Improvements - GowanClosed\$2,280,988.6OutfallNLV04H14Simmons Street Drainage Improvements - GowanClosed\$14,878,224.0to Gowan OutfallNLV05B92Upper Las Vegas Wash Detention BasinClosed\$8,010,318.8'ConstructionConstructionClosed\$5,037,000.0NLV06B93Kyle Detention BasinClosed\$5,037,000.0NLV08B97Lower Las Vegas Wash Detention BasinClosed\$5,347,006.7/NLV09B99Vandenberg Detention BasinClosed\$5,225,692.29'NLV10E03"A" Channel Three Bridges Project (Cheyenne Ave, Las Vegas Blvd, and Carey Ave)Closed\$1,482,525.6/NLV10G03Cheyenne Peaking Basin, Collection & Outfall - Alexander Rd to Cheyenne Ave Claston St)Closed\$2,161,048.8'NLV11C98W. Trib Las Vegas Wash Chnl, Ph I (Ann Rd - Claston St)Closed\$7,772,320.91'NLV11D99W. Trib Las Vegas Wash, Ph III (LLVWDB to Carmino Al Norte)Closed\$7,772,320.91'NLV11E99W. Trib Las Vegas Wash, Ph II (Ann to Claston St)S7,772,320.91' Carmino Al Norte)Closed\$7,772,320.91	PROJECT	NAME	<u>STATUS</u>	TOTAL
NLV01114Ann Road Channel East, ULVW to Fifth StreetClosed\$5,580,349.4NLV03D93West Range Wash Diversion DikeClosed\$2,251,608.7NLV04D04Gowan Outfall - Lone Mountain Branch, DecaturClosed\$1,179,589.4Blvd to ChannelNLV04H09Simmons Street Drainage Improvements - GowanClosed\$2,280,988.6OutfallNLV04J14Simmons Street Drainage Improvements - AlexanderClosed\$2,280,988.6NLV04J14Simmons Street Drainage Improvements-AlexanderClosed\$14,878,224.0to Gowan OutfallClosed\$14,878,224.0\$16,878,224.0NLV05B92Upper Las Vegas Wash Detention BasinClosed\$5,037,000.0NLV06B93Kyle Detention BasinClosed\$5,037,000.0NLV08B97Lower Las Vegas Wash Detention BasinClosed\$5,347,006.7NLV09B99Vandenberg Detention BasinClosed\$5,347,006.7NLV09B14Centennial CollectorClosed\$2,256,922.92NLV10E03"A" Channel Three Bridges Project (CheyenneClosed\$2,256,922.92NLV10G03Cheyenne Peaking Basin, Collection & Outfall - Alexander Rd to Cheyenne AveClosed\$21,161,048.8Blvd.NLV1010LV Wash Main Branch-LV Blvd. to Lake Mead Blvd.Closed\$2,499,963.50NLV11098W. Trib Las Vegas Wash Chnl, Ph I (Ann Rd - Clasiton St)Closed\$2,499,963.50NLV11E99W. Trib Las Vegas Wash, Ph III (LLVWDB to Cantino Al Norte)Closed\$7,772,320.92NLV14B03Tributary to the Western Tributary				\$31,132,709.75
NLV03D93West Range Wash Diversion DikeClosed\$2,251,608.7NLV04D04Gowan Outfall - Lone Mountain Branch, Decatur Blvd to ChannelClosed\$1,179,589.4NLV04H09Simmons Street Drainage Improvements - Gowan OutfallClosed\$2,280,988.6NLV04J14Simmons Street Drainage Improvements - Gowan to Gowan OutfallClosed\$14,878,224.0NLV05B92Upper Las Vegas Wash Detention Basin ConstructionClosed\$14,878,224.0NLV06B93Kyle Detention BasinClosed\$5,037,000.0NLV08B97Lower Las Vegas Wash Detention Basin ConstructionClosed\$5,347,006.7NLV09B99Vandenberg Detention BasinClosed\$5,347,006.7NLV09B14Centennial CollectorClosed\$2,256,922.9?NLV10E03"A" Channel Three Bridges Project (Cheyenne Ave, Las Vegas Blvd, and Carey Ave)Closed\$15,482,525.6NLV10G03Cheyenne Peaking Basin, Collection & Outfall - Alexander Rd to Cheyenne AveClosed\$21,161,048.8NLV11D98W. Trib Las Vegas Wash Chnl, Ph I (Ann Rd - Clayton St)Closed\$2,499,963.5NLV11D99W. Trib Las Vegas Wash, Ph III (LLVWDB to Camino Al Norte)Closed\$7,772,320.91NLV14B03Tributary to the Western Tributary @ Alexander RdClosed\$7,636,332.81NLV15B03Las Vegas Wash - Losee RoadClosed\$1,142,595.44NLV16B03Simmons Street ChannelClosed\$1,482,595.42	NLV01F09	Tropical Parkway Channel East	Closed	\$5,900,026.83
NLV04D04Gowan Outfall - Lone Mountain Branch, Decatur Blvd to ChannelClosed\$1,179,589.4NLV04H09Simmons Street Drainage Improvements - Gowan OutfallClosed\$2,280,988.6NLV04J14Simmons Street Drainage Improvements - Alexander to Gowan OutfallClosed\$14,878,224.0NLV05B92Upper Las Vegas Wash Detention Basin ConstructionClosed\$8,010,318.8OnstructionClosed\$5,037,000.0NLV06B93Kyle Detention BasinClosed\$5,037,000.0NLV09B97Lower Las Vegas Wash Detention Basin ConstructionClosed\$5,347,006.7/NLV09B99Vandenberg Detention BasinClosed\$2,256,922.97NLV109B14Centennial CollectorClosed\$9,966,315.67NLV10603Cheyenne Paking Basin, Collection & Outfall - Alexander Rd to Cheyenne Ave Blvd.Closed\$15,482,525.66NLV10100LV Wash Main Branch-LV Blvd. to Lake Mead Blvd.Closed\$21,161,048.86NLV11C98W. Trib Las Vegas Wash Chnl, Ph I (Ann Rd - Clayton St)Closed\$7,7898,144.87NLV11E99W. Trib Las Vegas Wash, Ph III (LLVWDB to Camino Al Norte)Closed\$7,772,320.97NLV14B03Tributary to the Western Tributary @ Alexander RdClosed\$7,636,332.87NLV15B03Las Vegas Wash - Losee RoadClosed\$1,142,595.47NLV16B03Simmons Street ChannelClosed\$4,885,102.97	NLV01114	Ann Road Channel East, ULVW to Fifth Street	Closed	\$5,580,349.42
Blvd to ChannelClosed\$2,280,988.6NLV04H09Simmons Street Drainage Improvements - GowanClosed\$2,280,988.6OutfallNLV04J14Simmons Street Drainage Improvements-AlexanderClosed\$14,878,224.0to Gowan OutfallNLV05B92Upper Las Vegas Wash Detention BasinClosed\$8,010,318.8OnstructionConstructionStoget Age and Age	NLV03D93	West Range Wash Diversion Dike	Closed	\$2,251,608.79
OutfallNLV04J14Simmons Street Drainage Impvments-Alexander to Gowan OutfallClosed\$14,878,224.0NLV05B92Upper Las Vegas Wash Detention Basin ConstructionClosed\$8,010,318.8'NLV06B93Kyle Detention BasinClosed\$5,037,000.0'NLV08B97Lower Las Vegas Wash Detention Basin ConstructionClosed\$5,037,000.0'NLV09B99Vandenberg Detention BasinClosed\$4,433,240.9'ConstructionClosed\$5,347,006.7'NLV09B14Centennial CollectorClosed\$2,256,922.9'NLV10E03"A" Channel Three Bridges Project (Cheyenne Ave, Las Vegas Blvd, and Carey Ave)Closed\$15,482,525.6'NLV10G03Cheyenne Peaking Basin, Collection & Outfall - Alexander Rd to Cheyenne Ave Blvd.Closed\$21,161,048.8'NLV10J10LV Wash Main Branch-LV Blvd. to Lake Mead Blvd.Closed\$7,898,144.8'NLV11C98W. Trib Las Vegas Wash, Chnl, Ph I (Ann Rd - Clayton St)Closed\$7,772,320.9'NLV11E99W. Trib of the Las Vegas Wash, Ph III (LLVWDB to Centennial)Closed\$7,636,332.8'NLV14B03Tributary to the Western Tributary @ Alexander RdClosed\$7,636,332.8'NLV15B03Las Vegas Wash - Losee RoadClosed\$1,42,595.4'NLV16B03Simmons Street ChannelClosed\$4,885,102.9'	NLV04D04		Closed	\$1,179,589.48
to Gowan Outfall NLV05B92 Upper Las Vegas Wash Detention Basin Construction NLV06B93 Kyle Detention Basin Closed \$5,037,000.00 NLV08B97 Lower Las Vegas Wash Detention Basin Closed \$4,433,240.90 Construction NLV09B99 Vandenberg Detention Basin Closed \$5,347,006.77 NLV09H14 Centennial Collector NLV10E03 "A" Channel Three Bridges Project (Cheyenne Ave, Las Vegas Blvd, and Carey Ave) NLV10G03 Cheyenne Peaking Basin, Collection & Outfall - Alexander Rd to Cheyenne Ave NLV10J10 LV Wash Main Branch-LV Blvd. to Lake Mead Blvd. NLV11C98 W. Trib Las Vegas Wash Chnl, Ph I (Ann Rd - Closed \$7,898,144.86 Blvd. NLV11D99 W. Trib Las Vegas Wash, Ph III (LLVWDB to Closed \$2,499,963.50 Camino Al Norte) NLV11B99 W. Trib tas Vegas Wash, Ph II (Ann to Closed \$7,772,320.90 Centennial) NLV14B03 Tributary to the Western Tributary @ Alexander Rd NLV15B03 Las Vegas Wash - Losee Road NLV16B03 Simmons Street Channel	NLV04H09	Outfall	Closed	\$2,280,988.68
ConstructionClosed\$5,037,000.00NLV06B93Kyle Detention BasinClosed\$4,433,240.90NLV08B97Lower Las Vegas Wash Detention BasinClosed\$4,433,240.90ConstructionConstructionClosed\$5,347,006.70NLV09B99Vandenberg Detention BasinClosed\$2,256,922.90NLV10E03"A" Channel Three Bridges Project (Cheyenne Ave, Las Vegas Blvd, and Carey Ave)Closed\$9,966,315.60NLV10G03Cheyenne Peaking Basin, Collection & Outfall - Alexander Rd to Cheyenne AveClosed\$15,482,525.66NLV10J10LV Wash Main Branch-LV Blvd. to Lake Mead Blvd.Closed\$21,161,048.86NLV11C98W. Trib Las Vegas Wash Chnl, Ph I (Ann Rd - Clayton St)Closed\$7,898,144.87NLV11D99W. Trib Las Vegas Wash, Ph III (LLVWDB to Camino Al Norte)Closed\$7,772,320.91NLV14B03Tributary to the Western Tributary @ Alexander RdClosed\$7,636,332.81NLV15B03Las Vegas Wash - Losee RoadClosed\$1,142,595.41NLV16B03Simmons Street ChannelClosed\$4,885,102.92	NLV04J14			\$14,878,224.09
NLV08B97Lower Las Vegas Wash Detention Basin ConstructionClosed\$4,433,240.94NLV09B99Vandenberg Detention BasinClosed\$5,347,006.74NLV09H14Centennial CollectorClosed\$2,256,922.92NLV10E03"A" Channel Three Bridges Project (Cheyenne Ave, Las Vegas Blvd, and Carey Ave)Closed\$9,966,315.67NLV10G03Cheyenne Peaking Basin, Collection & Outfall - Alexander Rd to Cheyenne AveClosed\$15,482,525.64NLV10J10LV Wash Main Branch-LV Blvd. to Lake Mead Blvd.Closed\$21,161,048.84NLV11C98W. Trib Las Vegas Wash Chnl, Ph I (Ann Rd - Clayton St)Closed\$7,898,144.87NLV11D99W. Trib Las Vegas Wash, Ph III (LLVWDB to Camino Al Norte)Closed\$7,772,320.97NLV11E99W. Trib of the Las Vegas Wash, Ph III (Ann to Centennial)Closed\$7,636,332.87NLV15B03Las Vegas Wash - Losee RoadClosed\$1,142,595.47NLV16B03Simmons Street ChannelClosed\$4,485,102.97	NLV05B92	Construction	Closed	\$8,010,318.87
ConstructionNL V09B99Vandenberg Detention BasinClosed\$5,347,006.74NL V09H14Centennial CollectorClosed\$2,256,922.92NL V10E03"A" Channel Three Bridges Project (Cheyenne Ave, Las Vegas Blvd, and Carey Ave)Closed\$9,966,315.65NL V10G03Cheyenne Peaking Basin, Collection & Outfall - Alexander Rd to Cheyenne AveClosed\$15,482,525.64NL V10J10LV Wash Main Branch-LV Blvd. to Lake Mead Blvd.Closed\$21,161,048.84NL V11C98W. Trib Las Vegas Wash Chnl, Ph I (Ann Rd - Clayton St)Closed\$7,898,144.87NL V11D99W. Trib Las Vegas Wash, Ph III (LLVWDB to Camino Al Norte)Closed\$7,772,320.99NL V11E99W. Trib of the Las Vegas Wash, Ph II (Ann to Centennial)Closed\$7,636,332.87NL V15B03Las Vegas Wash - Losee RoadClosed\$1,142,595.47NL V16B03Simmons Street ChannelClosed\$4,885,102.97	NLV06B93		Closed	\$5,037,000.00
NLV09H14Centennial CollectorClosed\$2,256,922.92NLV10E03"A" Channel Three Bridges Project (Cheyenne Ave, Las Vegas Blvd, and Carey Ave)Closed\$9,966,315.63NLV10G03Cheyenne Peaking Basin, Collection & Outfall - Alexander Rd to Cheyenne AveClosed\$15,482,525.64NLV10J10LV Wash Main Branch-LV Blvd. to Lake Mead Blvd.Closed\$21,161,048.84NLV11C98W. Trib Las Vegas Wash Chnl, Ph I (Ann Rd - Clayton St)Closed\$7,898,144.87NLV11D99W. Trib Las Vegas Wash, Ph III (LLVWDB to Camino Al Norte)Closed\$7,772,320.93NLV14B03Tributary to the Western Tributary @ Alexander RdClosed\$1,142,595.47NLV15B03Las Vegas Wash - Losee RoadClosed\$4,885,102.97	NLV08B97		Closed	\$4,433,240.98
NLV10E03"A" Channel Three Bridges Project (Cheyenne Ave, Las Vegas Blvd, and Carey Ave)Closed\$9,966,315.63NLV10G03Cheyenne Peaking Basin, Collection & Outfall - Alexander Rd to Cheyenne AveClosed\$15,482,525.64NLV10J10LV Wash Main Branch-LV Blvd. to Lake Mead Blvd.Closed\$21,161,048.84NLV11C98W. Trib Las Vegas Wash Chnl, Ph I (Ann Rd - Clayton St)Closed\$7,898,144.87NLV11D99W. Trib Las Vegas Wash, Ph III (LLVWDB to Camino Al Norte)Closed\$2,499,963.54NLV11E99W. Trib of the Las Vegas Wash, Ph II (Ann to Centennial)Closed\$7,636,332.87NLV15B03Las Vegas Wash - Losee RoadClosed\$1,142,595.47NLV16B03Simmons Street ChannelClosed\$4,885,102.97	NLV09B99			\$5,347,006.76
Ave, Las Vegas Blvd, and Carey Ave)NLV10G03Cheyenne Peaking Basin, Collection & Outfall - Alexander Rd to Cheyenne AveNLV10J10LV Wash Main Branch-LV Blvd. to Lake Mead Blvd.ClosedNLV11C98W. Trib Las Vegas Wash Chnl, Ph I (Ann Rd - Clayton St)ClosedNLV11D99W. Trib Las Vegas Wash, Ph III (LLVWDB to Camino Al Norte)ClosedNLV11E99W. Trib of the Las Vegas Wash, Ph III (Ann to Centennial)ClosedNLV14B03Tributary to the Western Tributary @ Alexander RdClosedNLV15B03Las Vegas Wash - Losee RoadClosedNLV16B03Simmons Street ChannelClosed	NLV09H14	Centennial Collector	Closed	\$2,256,922.92
Alexander Rd to Cheyenne AveNLV10J10LV Wash Main Branch-LV Blvd. to Lake MeadClosed\$21,161,048.84Blvd.Blvd.Closed\$7,898,144.85NLV11C98W. Trib Las Vegas Wash Chnl, Ph I (Ann Rd - Clayton St)Closed\$7,898,144.85NLV11D99W. Trib Las Vegas Wash, Ph III (LLVWDB to Camino Al Norte)Closed\$2,499,963.56NLV11E99W. Trib of the Las Vegas Wash, Ph III (Ann to Centennial)Closed\$7,772,320.95NLV14B03Tributary to the Western Tributary @ Alexander RdClosed\$7,636,332.85NLV15B03Las Vegas Wash - Losee RoadClosed\$1,142,595.45NLV16B03Simmons Street ChannelClosed\$4,885,102.95	NLV10E03		Closed	\$9,966,315.63
Blvd.Closed\$7,898,144.8°NLV11C98W. Trib Las Vegas Wash Chnl, Ph I (Ann Rd - Clayton St)Closed\$7,898,144.8°NLV11D99W. Trib Las Vegas Wash, Ph III (LLVWDB to Camino Al Norte)Closed\$2,499,963.5°NLV11E99W. Trib of the Las Vegas Wash, Ph II (Ann to Centennial)Closed\$7,772,320.9°NLV14B03Tributary to the Western Tributary @ Alexander RdClosed\$7,636,332.8°NLV15B03Las Vegas Wash - Losee RoadClosed\$1,142,595.4°NLV16B03Simmons Street ChannelClosed\$4,885,102.9°	NLV10G03		Closed	\$15,482,525.64
Clayton St)Clayton St)NLV11D99W. Trib Las Vegas Wash, Ph III (LLVWDB to Camino Al Norte)Closed\$2,499,963.50NLV11E99W. Trib of the Las Vegas Wash, Ph II (Ann to Centennial)Closed\$7,772,320.91NLV14B03Tributary to the Western Tributary @ Alexander RdClosed\$7,636,332.81NLV15B03Las Vegas Wash - Losee RoadClosed\$1,142,595.41NLV16B03Simmons Street ChannelClosed\$4,885,102.91	NLV10J10	Blvd.	Closed	\$21,161,048.84
Camino Al Norte)Camino Al Norte)NLV11E99W. Trib of the Las Vegas Wash, Ph II (Ann to Centennial)Closed\$7,772,320.94NLV14B03Tributary to the Western Tributary @ Alexander RdClosed\$7,636,332.84NLV15B03Las Vegas Wash - Losee RoadClosed\$1,142,595.44NLV16B03Simmons Street ChannelClosed\$4,885,102.94	NLV11C98			\$7,898,144.87
Centennial)NLV14B03Tributary to the Western Tributary @ AlexanderClosed\$7,636,332.84RdNLV15B03Las Vegas Wash - Losee RoadClosed\$1,142,595.45NLV16B03Simmons Street ChannelClosed\$4,885,102.95	NLV11D99		Closed	\$2,499,963.56
RdClosed\$1,142,595.43NLV15B03Las Vegas Wash - Losee RoadClosed\$1,142,595.43NLV16B03Simmons Street ChannelClosed\$4,885,102.93	NLV11E99		Closed	\$7,772,320.98
NLV16B03 Simmons Street Channel Closed \$4,885,102.92	NLV14B03		Closed	\$7,636,332.88
	NLV15B03	Las Vegas Wash - Losee Road	Closed	\$1,142,595.43
NLV18G14 Colton Avenue Flood Control Improvements Closed \$6.811.918.64	NLV16B03	Simmons Street Channel	Closed	\$4,885,102.93
	NLV18G14	Colton Avenue Flood Control Improvements	Closed	\$6,811,918.64
\$173,544,255.9				\$173,544,255.97

Grand Total \$776,820,371.58

 \smile

12/5/2018 - payas444

~

FY 2018-19 PROJECTS FUNDED SUMMARY

Facility Description	Project Number	Project Scope (1)	Year-1 Programmed (2)	Year-2/Year-3 Programmed (2)/(3)	Funding Amount (4)	Approval Date	ltem #
HENDERSON (Southeast Las Vegas Valley)					ч.]
Anthem Parkway Channel - Horizon Ridge to Sienna Heights		Construction	0.00	933,046.00			
Whitney Wash Channel Replacement Project	HEN07F18	Design	448,800.00	0.00	448,800.00	8/9/2018	12
Whitney Wash Channel		Construction	0.00	7,810,235.00			
Pittman North DB & Outfall, Phase II - Starr Avenue Closeout	HEN16E15	Construction	(135,184.69)	0.00	(135,184.69)	8/9/2018	7
Pittman North Detention Basin and Outfall-15th Supplemental	HEN16A01	Design	83,000.00	0.00	83,000.00	1/10/2019	
				0.00			
		Henderson Total	\$396,615.31	\$8,743,281.00	\$396,615.31		
					1		
	PROJECT	S PROGRAMMED	\$9,139,	896.31]		
HENDERSON 3-YEAR TOTALS:	ESTIMA	TED RESOURCES	\$11,788	,651.00]		
	REMAINING RESOURCES \$11,392,035.69]				

LAS VEGAS (Central Las Vegas Valley)						
	Construction	0.00	4,916,089 00			
LAS29E18	Construction	0.00	26,115,786 00	26,115,786.00	10/11/2018	17b
	Construction	0.00	25,732,897.00			
	Construction	0.00	32,001,616.00			
	Construction	0.00	8,243,755.00			
	Construction	0.00	12,172,711.00			
LAS31B18	Construction	0 00	15,393,582 00	15,393,582.00	11/8/2018	16b
LAS14D14	Construction	50,000.00	0 00	50,000.00	12/13/2018	16b
NLV04F07	Design	6,455.00	0 00	6,455 00	9/13/2018	7
	Design	100,000.00	0 00	100,000.00	8/9/2018	13
	Las Vegas Total	\$156,455.00	\$124,576,436.00	\$41,665,823.00		
PROJECT	S PROGRAMMED	\$124,73	2,891.00			
TOTALS: ESTIMATED RESOURCES \$127,209,468.00						
REMAIN	IING RESOURCES	\$85,54	3,645.00			
	LAS31B18 LAS14D14 NLV04F07 PROJECT ESTIMA	LAS29E18 Construction Construction Construction Construction Construction LAS31B18 Construction LAS14D14 Construction NLV04F07 Design Design Las Vegas Total PROJECTS PROGRAMMED	LAS29E18 Construction 0.00 LAS31B18 Construction 0.00 LAS14D14 Construction 50,000.00 NLV04F07 Design 6,455.00 Design 100,000.00 100,000.00 Las Vegas Total \$156,455.00 PROJECTS PROGRAMMED \$124,73 ESTIMATED RESOURCES \$127,20	LAS29E18 Construction 0.00 26,115,786 00 Construction 0.00 25,732,897.00 Construction 0.00 32,001,616.00 Construction 0.00 32,001,616.00 Construction 0.00 8,243,755.00 Construction 0.00 12,172,711.00 LAS31B18 Construction 0.00 15,393,582 00 LAS14D14 Construction 50,000.00 0.00 NLV04F07 Design 6,455.00 0.00 Design 100,000.00 0.00 PROJECTS PROGRAMMED \$124,732,891.00 ESTIMATED RESOURCES \$127,209,468.00	LAS29E18 Construction 0.00 26,115,786.00 26,115,786.00 Construction 0.00 25,732,897.00	LAS29E18 Construction 0.00 26,115,786.00 26,115,786.00 10/11/2018 Construction 0.00 25,732,897.00

NORTH LAS VEGAS (Northern Las Vegas Valley)

NORTH LAS VEGAS (Northern Las Vegas Valley)							
Fifth Street Collector - Centennial Parkway to Deer Springs Way	NLV17D18	Construction	0 00	5,124,000.00	5,124,000 00	9/13/2018	15b
Orchard Collector - Charleston to Linden		Construction	3,210,000 00	0 00			
Owens Detention Basin and Outfall		ROW	0 00	595,440 00			
Range Wash - Alto Conveyance, Confluence DB to Los Feliz		Design	323,490 00	0 00			
Range Wash - Alto Conveyance, Confluence DB to Los Feliz		ROW	0.00	465,825.00			
Range Wash - Beltway Conveyance		Design	174,789.00	0 00			
Range Wash - Beltway Conveyance		ROW	233,051.00	0.00			
Range Wash - Beltway Conveyance		Construction	0.00	2,446,643.00			
Vandenberg North Detention Basin & Outfall - 6th Supplemental	NLV09E11	Design	145,000.00	0.00	145,000 00	12/13/2018	16a
Vandenberg North Detention Basin, Collection & Outfall, Phase I	CLA28D18	Construction	0.00	3,765,000 00	3,765,000 00	12/13/2018	17b
Brooks Channel - Closeout	NLV18H14	Construction	(36,029 07)	0.00	(36,029 07)	12/13/2018	8
Central Freeway Channel at Cheyenne - Closeout	NLV18116	Construction	(1,636,645.93)	0.00	(1,636,645.93)	12/13/2018	8
Vandenberg North Detention Basin, Collection & Outfail		Construction	0.00	20,993,255.00			
Beltway Collection System - Pecos		Design	486,425.00	0.00			
Beltway Collection System - Pecos		Construction	0.00	6,808,831.00			
Hollywood System, Dunes South Detention Basin to Centennial Parkway - Phase I - 1st Supplemental	NLV03H17	Construction	(1,360,000 00)	0 00	(1,360,000 00)	11/8/2018	15a
Hollywood System, Dunes South Detention Basin to Centennial Pkwy. - Phase 2		Construction	15,361,413.00	0 00			
Range Wash - Ann Branch, Phase 2		Construction	0.00	9,998,188.00			
Hollywood System, Centennial Pkwy. to Speedway #2 Detention Basin - 2nd Supplemental	NLV03G17	Design	689,380 00	0.00	689,380 00	10/11/2018	16
Hollywood System, Centennial Pkwy. to Speedway #2 Detention Basin		Construction	0 00	5,799,754.00			
Las Vegas Wash - "N" Channel, Cheyenne to Gowan - Closeout	NLV01H13	Design	(15,916.79)	0.00	(15,916.79)	1/10/2019	
	Nort	h Las Vegas Total	\$17,574,956.21	\$55,996,936.00	\$6,674,788.21		
PROJECTS PROGRAMMED \$73,571,892							
NORTH LAS VEGAS 3-YEAR TOTALS:		TED RESOURCES	\$82,890, \$76,215,				

CLARK COUNTY (Southwest Las Vegas Valley and Outlying Areas) Airport Channel - Naples Flamingo Wash - Industrial Road to Hotel Rio Drive Wagon Trail Channel - Sunset to Teco Wagon Trail Channel - Sunset to Teco Wagon Trail Channel - Sunset to Teco Flamingo Wash, Maryland to Palos Verde Flamingo Wash, Maryland to Palos Verde Tropicana Avenue Conveyance - Las Vegas Wash to Boulder Hwy. 9,549,217.00 1,400,000 00 130,207.00 Construction 0.00 0 00 Construction Design ROW 0.00 173,609.00 0 00 Construction 0.00 1,769,508.00 Design 199,149 00 0.00 0.00 2,706,430.00 Construction Tropicana Avenue Conveyance - Las Vegas Wash to Boulder Hwy. 670,000.00 0 00 Design 1

FY 2018-19 PROJECTS FUNDED SUMMARY

Facility Description	Project Number	Project Scope (1)	Year-1 Programmed (2)	Year-2/Year-3 Programmed (2)/(3)	Funding Amount (4)	Approval Date	ltem #
CLARK COUNTY (Southwest Las Vegas Valley and Outlying - Co	ntinued						
Tropicana Avenue Conveyance - Las Vegas Wash to Boulder Hwy.	1	Construction	0.00	18,925,790.00			
Blue Diamond Wash - Arville to I-15		Design	372,390 00	0.00			
Blue Diamond Wash - Arville to I-15		Construction	0.00	5,060,784.00			
Duck Cr./Blue Diamond, Bermuda to Las Vegas Blvd.		Design	374,780.00	0.00			
Duck Cr./Blue Diamond, Bermuda to Las Vegas Blvd.		ROW	499,707.00	0.00			
Duck Cr./Blue Diamond, Bermuda to Las Vegas Blvd.		Construction	0.00	5,246,061.00			
Duck Creek Jones Boulevard		Construction	2,243,302.00	0.00			
Silverado Ranch Detention Basin and Outfall Facilities		Construction	0.00	23,554,540.00			
Blue Diamond Channel 02, Decatur - Le Baron to Richmar		Construction	3,500,000 00	0 00			
Blue Diamond Wash Railroad		ROW	352,286.00	0.00			
Duck Creek Wash Tributary 4 - Detention Basin to Jones		Design	379,757.00	0.00			
Duck Creek Wash Tributary 4 - Detention Basin to Jones		Construction	0.00	5,315,718.00			
Duck Creek, Sunset Park		Design	1,020,882 00	0.00			
Duck Creek Wash, Torrey Pines to Rainbow		Construction	600,000.00	0.00			
Duck Creek Haven Street		Construction	4,146,462 00	0 00			
Tropicana Wash at Swenson Street - Amended Closeout	CLA10G12	Construction	(2,042.55)	0 00	(2,042.55)	10/11/2018	07b
Red Rock Channel, Naples Branch - Amended Closeout	CLA19D03	Construction	(231.56)	0.00	(231.56)	10/11/2018	07a
Flamingo Diversin - Rainbow Branch - Amended Closeout	CLA27D13	Construction	(24,376.40)	0.00	(24,376 40)	10/11/2018	07c
SR 163 at Casino Drive - 1st Supplemental	LAU04817	Construction	848,000.00	0 00	848,000 00	10/11/2018	15
Goodsprings - Phase I		ROW	68,939.00	0.00			
Goodsprings - Phase I		Construction	0 00	919,494 00			
Fairgrounds - Detention Basin (Whipple Street)		Construction	10,405,257.00	0.00			
		Clark County Total	\$36,907,293.49	\$63,498,325.00	\$821,349.49		
	PROJECT	S PROGRAMMED	\$100,40	5,618.49			
CLARK COUNTY 3-YEAR TOTALS:		TED RESOURCES	\$120,790 \$119,965				

CITY OF MESQUITE				· · · · · · · · · · · · · · · · · · ·			T
Town Wash - Mesa Boulevard, El Dorado to Town Wash		Construction	0.00	5,142,665 00			
Town Wash - Mesa Boulevard, El Dorado to Town Wash - 1st							
Supplemental	MES01E17	Design	50,000.00	0.00	50,000 00	7/12/2018	11
Town Wash - Mesa Boulevard, El Dorado to Town Wash - 2nd							
Supplemental	MES01E17	Design	26,213.00	0.00	26,213 00	9/13/2018	_13
Virgin River Flood Wall		Construction	0.00	8,560,000.00			
	City of Mesquite Total		\$76,213.00	\$13,702,665.00	\$76,213.00		
		S PROGRAMMED	\$13,778,				
MESQUITE 3-YEAR TOTALS:	ESTIMA	TED RESOURCES	\$10,395				
	REMAIN	ING RESOURCES	\$10,319,	,680.00			

BOULDER CITY					
Hemenway System, Phase IIB Improvements	Construction	0.00	729,416.00		
	Boulder City Total	\$0.00	\$729,416.00	\$0.00	
		Sity Total \$0.00 \$729,416.00 \$0.00 XAMMED \$729,416.00 \$0.00 <td></td>			
	PROJECTS PROGRAMMED	\$729,416	5.00		
BOULDER CITY 3-YEAR TOTALS:	ESTIMATED RESOURCES	\$4,776,67	7.00		
	REMAINING RESOURCES	\$4,776,67	7.00		

SUMMARY	
TOTAL 3-YEAR PROJECTS PROGRAMMED ^[2]	\$322,358,592.01
TOTAL ESTIMATED RESOURCES (Year-1)	\$76,622,748.00
TOTAL REMAINING DESIGN PROJECTS (Year-1)	\$4,131,869.00
TOTAL PROJECTS FUNDED (Year-1)	\$49,634,789.01
CURRENT AVAILABLE CONSTRUCTION RESOURCES (Year-1)	\$22,856,089.99

LOCAL DRAINAGE (5)

Luning Drive Storm Drain	LLD19A18	Construction	1,201,965 00	0 00	1,201,965 00	7/12/2018	12
	Lo	cal Drainage Total	\$1,201,965.00	\$0.00	\$1,201,965.00		

<sup>Notes:
(1) Construction typically includes Construction and/or Construction Administration. Design typically includes Predesign, Design, Right-of-way, Environmental, and/or Other.
(2) Includes amendments to the Ten-Year Construction Program.
(3) Year-2/Year-3 do not include design projects. Design projects are not eligible for acceleration.
(4) Action is being taken in current month on projects in bold/italics.
(5) Local Drainage projects are not part of the Ten-Year Construction Program.</sup>

ESTIMATED FUNDING SCHEDULE

	Funding Requests	Received		Estimated Res	sources for CIP	Priority	
Month-Year	Facility Description	Project #	Amount	Resources (1)	Available (1)	Date	
							Notes
	FISCAL YEAR 2018-19						料 しっぷん しったん スクロ 後 しっぷん しったん しっぽ 載 だん しんれい しんだいひゃ
Jan-19	ESTIMATED REMAINING FISCAL YEAR CIP RESOURCES				\$5,567,307		
	Pittman North Detention Basin and Outfall - 15th Supplemental	HEN16A01	\$83,000		\$5,484,307		
	Las Vegas Wash - "N" Channel, Cheyenne to Gowan (design) - Closeout	NLV01H13	-\$15,917		\$5,500,223		
	No Projects Awaiting Funding		\$-				

Notes (1) Estimated CIP resources are from the FY2018-19 Ten-Year Construction Program and may be adjusted for current economic conditions.

•

-

.

CLARK COUNTY REGIONAL FLOOD CONTROL DISTRICT

AGENDA ITEM

SUBJECT:

TEN-YEAR CONSTRUCTION PROGRAM AMENDMENTS

RECOMMENDATION SUMMARY

STAFF:

Approve.

Approve.

TECHNICAL ADVISORY:

CITIZENS ADVISORY:

Approve.

RFCD AGENDA ITEM #07 DATE: 01/10/19

CLARK COUNTY REGIONAL FLOOD CONTROL DISTRICT

AGENDA ITEM

SUBJECT:

TEN YEAR CONSTRUCTION PROGRAM AMENDMENTS

PETITIONER:

STEVEN C. PARRISH, P.E., GENERAL MANAGER/CHIEF ENGINEER

RECOMMENDATION OF PETITIONER:

ADOPT AMENDMENTS TO THE TEN YEAR CONSTRUCTION PROGRAM (FOR POSSIBLE ACTION)

FISCAL IMPACT: None.

BACKGROUND: In accordance with Policies and Procedures Section II.B.9 general amendments can be processed to address scheduling changes and/or the need for additional funding. This agenda item addresses requested changes in funding, positive and negative, associated with this agenda as they impact the Ten Year Construction Program (TYCP). Amendments to the TYCP are shown for:

Project Description	Project Number	Item No. / ActionCurrent TYCP AmountItem #08 		YCP	Requested Amendment Amount
Las Vegas Wash – "N" Channel, Cheyenne to Gowan (design)	NLV01H13		\$	0.00	(\$ 15,916.79
Pittman North Detention Basin and Outfall	HEN16A01	Item #11 15 th Supplemental	\$	0.00	\$ 83,000.00

Respectfully submitted,

tur c la

Steven C. Parrish, P.E. General Manager/Chief Engineer

TAC AGENDA	RFCD AGENDA
ITEM #05	ITEM #07
Date: 12/20/18	Date: 01/10/19
CAC AGENDA	
ITEM #05	
Date: 12/20/18	

011019 TYCP Amend-item

Regional Flood Control District AGENDA ITEM DEVELOPMENT

Staff Discussion:	Date: 12/10/18
TEN YEAR CONSTRUCTION PROGRAM AMENDMENTS	
In accordance with Policies and Procedures Section II.B.9 general amendment address scheduling changes and/or the need for additional funding. This a requested changes in funding, positive and negative, associated with this agenda Year Construction Program (TYCP).	genda item addresses
Staff Recommendation:	
Approve.	
Discussion by Technical Advisory Committee:	AGENDA #05 Date: 12/20/18
Recommendation:	
Approve.	
Discussion by Citizens Advisory Committee:	AGENDA #05 Date: 12/20/18
Recommendation:	
Approve.	
11019 TYCP-aid	

CITY OF HENDERSON

10-YEAR CONSTRUCTION PROGRAM

nended January 10, 2019					FIRST FI	VE YEARS 7/2018 THR	U 6/2023				
		Existing Value/	Project Cost	Total	(Year 1)	(Year 2)	(Year 3)				
		Comments	Per MPU	Plan	FY 18/19	FY 19/20	FY 20/21				
TAL PLAN		Southerne	Annual Resources	\$913,426,313	\$49,548,970	\$237,862,133	\$43,366,964				
Unencumbered from previous year	\$27,073,778	0	umulative Available Resources	\$853,241,053	\$21,511,215	\$38,667,743	\$26,875,822				-
	\$27,073,778	0				\$19,856,129	\$3,620,165		Funding Rea	uests 18/19	
TITY RESOURCES			Annual Resources	\$58,928,407	(\$11,687,643)					1	I n. L. H
Unencumbered from previous year	(\$15,823,866)		umulative Available Resources		(\$12,084,258)	\$6,280,412	\$727,876	Board Date	Amount	Amendment?	Project
ENTITY TOTAL		\$511,244,291	\$152,887,140	\$44,778,489	\$396,615	\$1,491,460	\$9,172,700		\$396,615		
YDROGRAPHIC BASIN: PITTMAN		\$385,345,198	\$119,723,073	\$30,861,004	\$396,615	\$980,586	\$8,322,943		\$396,615		
SYSTEM: Pittman Burns		\$62,860,544	\$16,710,795	\$389,636	\$0	\$0	\$0		\$0		1
PROJECT: Galleria to Boulde	or Hwy.	and the second second		and the second second		Contraction Contraction			Martin States		
Design/Admin		Design Started 09/10	\$331,728								
Right-of-way	PTSU 0023, 0034	HEN12H09 (Closed)	\$265,382	\$389,636			Contraction of the second				
Construction		Eng. Est.	\$2,371,852				and the second		101 (101 M. C. T. T. C. T.		
SYSTEM: Pittman Beltway		\$197,079,852	\$26,037,688	\$4,431,457	\$0	\$980,586	\$512,708	1. C. C. C.	\$0	A State of the	1000
PROJECT: Anthem Parkway C	Channel - Horizon Rid										
Design/Admin		Design Started 09/10	\$92,803		Contraction of the second second	\$49,433	1			and the second second	
Right-of-way	PTAP 0018	HEN22A09	\$74,242 \$663,541	\$933,048		\$883,613					
Construction PROJECT: Pittman North Dete	antion Pasin Outfall	St Para to Spancer	\$663,541			\$663,013					
Design/Admin	ention basin outrall	St. Rose to Spencer	\$1,319,867				Statement of the second s				
Right-of-way	PTNO 0000, 0073		\$1,055,894	\$2,938,163							
Construction			\$9,437,053							24	
PROJECT: Pittman East Dete	ntion Basin Stormwa	ter Quality Retrofit									
Design/Admin		Estimated costs	\$0			\$47,540	\$32,644				
Right-of-way	PTEA 0439		\$0	\$560,248							
Construction			\$0	and the second second			\$480,054				1
SYSTEM: Lower Pittman		\$124,601,910	\$21,181,633	\$9,412,366	\$448,800	\$0	\$7,810,235	4	\$448,800		
PROJECT: Whitney Ranch Ch	annel Replacement I							Service and and			
Design/Admin	WWDC 0001, 0018, 0031,	Design Started 09/10	\$808,000		\$448,80	0	\$443,305	8/9/2018	\$448,800	YES	HEN07
Right-of-way Construction	0034, 0053, 0059, 0070	HEN07D09 (closed)	\$161,000 \$5,371,000	\$8,259,035			\$7,366,930				
PROJECT: Pittman Wash, Ea	etem to Pecce	Eng. Est.	\$5,371,000				37,300,830				1
Design/Admin	stem to recos		\$1,208,885								1
Right-of-way	PTWA 0346, 0409,		\$967,107	\$1,153,330							
Construction	0412, 0478, 0486		\$8,643,527	41,100,000							
SYSTEM: Pittman Pabco		\$173,330	\$7,135,222	\$760,595	\$0	\$0	\$0	Sterring and the		1 2 4 2 2 3	1.1.1
			\$1,135,222	\$160,335		**	40		\$0		-
PROJECT: Warm Springs Rd.	to Lake Mead Pkwy	(Boulder Hwy)	-		and the second second		-	2			1
Design/Admin			\$797,232	\$760,595							
Right-of-way Construction	PTPA 0261, 0285, 0325		\$637,786 \$5,700,206	ar00,000							
2 martine and a second s				A15 000 054		\$0	\$0		(\$52,185)		
SYSTEM: Upper Pittman	and an and the second se	\$629,562	\$48,657,734	\$15,866,951	(\$52,185)	\$0	şu		(\$52,105)		
PROJECT: Pittman North Det	tention Basin and Ou		venue								
Design/Admin		HEN16A01									
Right-of-way	PTWA 0884		4700.400	(\$135,185)				8/9/2018	(\$135,185)	YES	HEN16
CLOSEOUT Construction	antion Basis and Co	1	\$580,422		(\$135,18			0/0/2010	(\$135,165)	160	The Mole
PROJECT: Pittman North Dete	ention basin and Out		\$1,668,359		\$83,00			1/10/2019	\$83,000	YES	HEN16
15th Supplement Design/Admin Right-of-way	PTNO 0180, 0181,0182	HEN16A01	\$1,668,359 \$1,334,687	\$63,000	\$83,00			0102010	469,000	100	read too
Construction		Eng. Est.	\$9,872,999	400,000			and the second second		A specific less		
PROJECT: Pittman North Det	ention Basin to Larso	on Lane			A CONTRACTOR OF THE OWNER						
Design/Admin		1	\$396,976	And a second sec							
Right-of-way	PTSD 0000, 0016, 0017, 0043		\$317,581	\$5,412,074							
Construction			\$2,838,375								
PROJECT: Pittman, Larson L	ane - Las Vegas Blvo	, to Bermuda Rd.					-				-
Design/Admin			\$726,451				and the second second second	A CONTRACTOR OF A CONTRACTOR		and the second second	-
					Palation in the second s						
Right-of-way Construction	PTLA 0000, 0045, 0069, 0070, 0093, 0094, 0126	A	\$581,162 \$5,194,132	\$10,507,062							

EXHIBIT C

CITY OF HENDERSON

10-YEAR CONSTRUCTION PROGRAM

Amended January 10, 201	9				FIRST FI	VE YEARS 7/2018 THE	U 6/2023				
	1	Existing Value/	Project Cost	Total	(Year 1)	(Year 2)	(Year 3)	1			
		Comments	Per MPU	Plan	FY 18/19	FY 19/20	FY 20/21				
TOTAL PLAN			Annual Resources	\$913,426,313	\$49,548,970	\$237,862,133	\$43,366,964				
Unencumbered from previous year	\$27,073,778	0	umulative Available Resources	\$853,241,053	\$21,511,215	\$38,667,743	\$26,875,822				
NTITY RESOURCES			Annual Resources	\$58,928,407	(\$11,687,643)	\$19,856,129	\$3,620,165	Funding Requests 18/19			
	Unencumbered from previous year (\$15,823,866) Cumulative Available Resource		umulative Available Resources	400,020,101	(\$12.084,258)	\$6,280,412	\$727,876	Board Date	Amount	Amendment?	Project N
ENTITY TOTAL	(810,023,000)	\$511,244,291	\$152,887,140	\$44,778,489	Contraction of Contraction of Contraction of Contraction	\$1,491,460	\$9,172,700	Dourd Dute		Amendment	Projecti
ENTITYTOTAL		\$511,244,291	\$152,887,140	\$44,778,489	\$396,615	\$1,491,460	\$9,172,700		\$396,615		
HYDROGRAPHIC BASIN: C-1		\$125,899,093	\$33,164,068	\$13,917,485	\$0	\$510,874	\$849,757		\$0		
SYSTEM: C-1		\$125,899,093	\$33,164,068	\$13,917,485	\$0	\$510,874	\$849,757		\$0	-	
PROJECT: Cadiz Storm Drain	n - Racetrack to Puebk	,			Contraction of the local sectors in the local secto						
Design/Admin			\$274,026			\$218,946					
Right-of-way	C1CA 0000		\$219,220	\$3,521,414		\$291,928	\$291,928				
Construction			\$1,959,285						Contraction of the second second		
PROJECT: Four Kids Wash -						1					
Design/Admin Right-of-way		Design Started 09/10	\$71,969	\$954,634							
Construction	CIPKIDHU	HEN04009	\$57,575 \$514,579	\$304,034							
PROJECT: C-1 Channel, SN	WA Drop Structure to	Lake Mead									
Design/Admin			\$442.522				\$364,182		Name and a state of the state of the		-
Right-of-way			\$354,018	\$6,241,022			\$485,575				
Construction		1. S	\$3,420,050								State of the second
PROJECT: Burkholder to Wa	irm Springs (Lake Mea	d Pkwy)									
Design/Admin	C1LM 0141, 0144, 0156,		\$227,913		and the second second			And the second second	A DESCRIPTION OF THE OWNER		
Right-of-way			\$182,331	\$3,200,414			And the second sec				
Construction			\$1,629,578			A CONTRACTOR OF THE					

EXHIBIT C

CITY OF NORTH LAS VEGAS 10-YEAR CONSTRUCTION PROGRAM

mandad lanuari 40.00	40						1.	1			
mended January 10, 20	19	10 C 10 C 10 C			FIRST F	IVE YEARS 7/2018 THI	RU 6/2023				
	Fac. ID	Existing Value/	Project Cost	Total	(Year 1)	(Year 2)	(Year 3)				
and the second se	Mile Range	Comments	Per MPU	Plan	FY 18/19	FY 19/20	FY 20/21				
TAL PLAN			Annual Resources	\$913,426,313	\$49,548,970	\$237,862,133	\$43,366,964	· · · · · · · · · · · · · · · · · · ·			
Unencumbered from previous y	ear \$27,073,778	C	umulative Available Resources	\$853,241,053	\$21,511,215	\$38,667,743	\$26,875,822		Funding Req	unate 19/40	
TITY RESOURCES			Annual Resources	\$191,420,410	\$28,840,587	\$45,714,905	\$8,334,730		runding reed	uesus 10/13	
Unencumbered from previous ye	ear \$19,317,733	C	umulative Available Resources		\$11,265,630	\$10,239,073	\$8,918,061	Board Date	Amount	Amendment?	Project
TITY TOTAL		\$488,547,325	\$340,609,220	\$169,571,723	\$17,574,957	\$46,741,462	\$9,655,742		\$6,674,788		
HYDROGRAPHIC BASIN: LOWER WASH	R NORTHERN LV	\$258,586,054	\$151,646,075	\$33,541,252	(\$1,688,592)	\$5,124,000	\$400,268		\$3,435,408		
SYSTEM: Lower Western Tributa	ary	\$97,913,008	\$17,756,271	(\$1,672,675)	(\$1,672,675)	\$0	\$0		(\$1,672,675)		
PROJECT: Central Freewa	av Channel at Chevenn	e									
Design/Adr	nin	Design Started 13/14	\$619,236								
Design/Adr		NLV18F13		(\$1,636,846)		1-					
Right-of-w CLOSEOUT Construct	way	NLV18F13	\$495,389 \$4,427,535	((\$1,636,646)			12/13/2018	(\$1,636,646)	YES	NLV18
PROJECT: Brooks Chan			\$4,421,535		(31,636,646)			12/13/2018	(\$1,630,640)	TES	NLVIDI
Design/Adr		Design Started 07/08	\$56,498				In the second second				-
Right-of-v				(\$36,029)						Contraction of the	a star and
CLOSEOUT Construct	ion	NLV18B07	\$45,198		(\$36,029)			12/13/2018	(\$36,029)	YES	NLV18H
SYSTEM: LV Wash Craig		\$109,468,557	\$40,950,363	\$10,390,161	\$0	\$5,124,000	\$400,268	1	\$5,124,000		
PROJECT: North Las Veg		ograde									
Design/Adm			\$486,372				\$400,268				
Right-of-v Construct			\$389,097	\$5,268,161							
PROJECT: Fifth Street Co		Deen Perdinan	\$3,051,982								-
Design/Adr		Design started 16/17	\$470,561			\$466.000		9/13/2018	\$465,000	YES	NLV17D
Right-of-v		NLV17C16	\$385,432	\$5,124,000				3/13/2010	4100,000	120	HEV HO
Construct			\$3,444,794			\$4,658,000		9/13/2018	\$4,658,000	YES	NLV17D
SYSTEM: Cheyenne Lamb Nellis	and the second sec	\$51,204,489	\$92,939,441	\$24,823,766	(\$15,917)	\$0	\$0	1	(\$15,917)	1	
PROJECT: Lake Mead Dr.	ain to Las Vegas Wash										
Design/Adr			\$1,054,874				The second second second				
Right-of-v Construct			\$843,900	\$14,020,837							
			\$7,542,353		and the second	and the second se	Charles and the second second	Second Second	En marganet and		-
PROJECT: Las Vegas Bo											
Design/Adm Right-of-w			\$865,296 \$692,237	\$10,818,846							
Construct			\$6,186,866	\$10,010,040			-				
PROJECT: Las Vegas Wa		nne to Gowan	40,000,000				The second se				
CLOSEOUT Design/Adm		Design Started 13/14	\$150,941		(\$15,917)			1/10/2019	(\$15,917)	YES	NLV01H
Design/Adm	nin LVNC 0038	NLV01H13	\$120,753	(\$15,917)							
Construct		Eng. Est.	\$1,079,232					in the second se			

CITY OF NORTH LAS VEGAS

10-YEAR CONSTRUCTION PROGRAM

	9				FIRST	VE YEARS 7/2018 THE	U 6/2023				
	Fac. ID	Existing Value/	Project Cost	Total	(Year 1)	(Year 2)	(Year 3)	1			
	· Mile Range	Comments	Per MPU	Plan	FY 18/19	FY 19/20	FY 20/21				
	· Mile Range	Comments	Annual Resources		\$49,548,970		\$43,366,964				
AL PLAN				\$913,426,313		\$237,862,133	distanting.				
Unencumbered from previous year	\$27,073,778	Ci	imulative Available Resources	\$853,241,053	\$21,511,215	\$38,667,743	\$26,875,822		Funding Req	uests 18/19	
TY RESOURCES			Annual Resources	\$191,420,410	\$28,840,587	\$45,714,905	\$8,334,730			-	-
Unencumbered from previous year	\$19,317,733		imulative Available Resources	and the second second	\$11,265,630	\$10,239,073	\$8,918,061	Board Date	Amount	Amendment?	Project
ITY TOTAL		\$488,547,325	\$340,609,220	\$169,571,723	\$17,574,957	\$46,741,462	\$9,655,742		\$6,674,788		
YDROGRAPHIC BASIN: RAN	GE	\$126,569,409	\$162,096,557	\$136,030,471	\$19,263,549	\$41,617,462	\$9,255,474		\$3,239,380	1	1
SYSTEM: Lower Range		\$65,749,662	\$24,394,411	\$15,533,708	\$3,533,490	\$1,061,265	\$0		\$0	1	1
PROJECT: Range Wash - A	to Conveyance, Con	fluence DB to Los Fe	liz					1			
Design/Admin			\$437,260		\$323,490						
Right-of-way	RWAL 0000, 0068		\$349,807 \$3,126,408	\$5,453,279		\$465,825					-
Construction PROJECT: Orchard Collect	or - Charleston to Li	nden	33,120,400							1	1
Design/Admin		Design Started 00/01	\$34,705		\$210,000	1				1	1
Right-of-way	SLOR 0158	CLA21A00	\$27,765	\$3,210,000	1210,000						
Construction		Est	\$205,629		\$3,000,000						1
PROJECT: Owens Detention	n Basin & Outfall										
Design/Admin			\$558,925								
Right-of-way	SLOW 0000, 0005	-	\$447,140	\$6,318,998		\$595,440					
Construction PROJECT: Range Wash - S	the state of the state of the	art Bridge	\$3,827,758	-		1					1
Design/Admin		nt Bridge	\$60,043								
Right-of-way	RWSL 0188		\$00,043	\$551,431							-
Construction	1111000100		\$300,214								
EVETEN. West Deser		\$58,235,363		PT4 040 CBC	\$1,039,265	\$24,758,255	\$9,255,474		\$3,910,000		
SYSTEM: West Range		\$58,235,363	\$101,410,556	\$74,213,686	\$1,039,265	\$24,150,255	\$9,255,474		\$3,910,000		
PROJECT: Beltway Detenti	on Basin & Channel	2									_
Design/Admin	RWRR 0107 thru 0261	Design Started 13/14 NLV09I13	\$879,720 \$703,778	\$12,205,081							-
, Right-of-way Construction	& RWBE 0000	Eng. Est.	\$6,002,580	\$12,205,081							
PROJECT: Nellis Storm Dra	in - Sloan Channel t		40,002,000			1				-1	
Design/Admin			\$1,858,202								
Right-of-way	SLNL 0000, 0064		\$1,486,562	\$25,387,555		a				3	
Construction			\$13,286,145								
PROJECT: Las Vegas Boul	evard Storm Drain - M	Nellis to Range								1	
Design/Admin Right-of-way	SLLV 0000		\$1,643,608 \$1,314,886	\$1,568,076							
Construction	301.0 0000		\$1,314,000	41,000,010							
PROJECT: Range Wash - B	eltway Conveyance					<u>.</u>				1	
Design/Admin		1	\$236,261		\$174,789		\$129,624			1	
Right-of-way	RW8W 0030, RWWE 0493 & 0517		\$189,009	\$2,854,484	\$233,051						
Construction			\$1,689,267				\$2,317,020				
PROJECT: Vandenberg Nor	th Detention Basin, (
Design/Admin	RWWE 0352, 0397 thru	PreDesign Started 10/11				\$374,000		12/13/2018	\$374,000	YES	CLA280
Right-of-way Construction	0439	NLV09E11 Eng. Est.	\$441,696 \$3,828,386	\$3,765,000		\$3,391,000		12/13/2018	\$3,391,000	YES	CLA28
PROJECT: Vandenberg Nor	th Detention Basin (1
6th Supplement Design/Admin	T	PreDesign Started 10/11	\$1,428,097		\$125,000	\$626,000		12/13/2018	\$125,000	YES	NLV09
6th Supplement Right-of-way	RWWE 0352, 0397 thru 0439	NLV09E11	\$1,142,479	\$21,138,255	\$20,000			12/13/2018	\$20,000	YES	NLV09
Construction		Eng. Est.	\$9,828,121			\$20,367,255					
PROJECT: Beltway Collection	on System - Pecos										
Design/Admin	RWWE 0463 &		\$657,498 \$525,998		\$486,425		\$360,733				
Right-of-way Construction	RWBW 0000		\$525,998 \$4,701,108	\$7,295,255			\$6.448.098				
SYSTEM: East Range		\$2,584,385	\$36,291,589	\$46,283,076	\$14,690,793	\$15,797,942	\$0		(\$670,620)		
2 2 3 4 2 4 2					\$14,030,193	\$10,131,342	40		(4010,020)		-
PROJECT: Hollywood Syst		tention Basin to Cent	ennial Parkway, Phase	1				Sector and			-
Design/Admin		Design Started 13/14	\$2,088,226	(\$1,360,000) -							
Right-of-way 1st Supplement Construction		NLV03E13 Eng. Est.	\$1,670,581 \$14,930,825	(a1,300,000) ·	(\$1,360,000)			11/8/2018	(\$1,360,000)	YES	NLV03
PROJECT: Hollywood Syst		and the second se									
Design/Admin		Design Started 13/14	\$1,282,887		\$181,000						
Right-of-way	RWHW 0000, 0038, 0080, 0136, 0173	NLV03E13	\$1,026,309	\$15,361,413							
		Eng. Est.	\$8,843,901		\$15,180,413					1	1
Construction		Decision of a second	#1 050 000			\$671,056				1	1
PROJECT: Range Wash - A		Design started 16/17 NLV03F17	\$1,259,809 \$1,007,847	\$9,998,188		\$6/1,056					
PROJECT: Range Wash - A Design/Admin	Titletent occas and	NEVG3F17		wa,ww0,100		\$9,327,132					
PROJECT: Range Wash - A	RWAN 0000, 0050		\$9.007.636		-						
PROJECT: Range Wash - A Design/Admin Right-of-way Construction		to Speedway #2 Dete	\$9,007,636		and the second sec						
PROJECT: Range Wash - A Design/Admin Right-of-way Construction PROJECT: Hollywood Syst	em, Centennial Pkwy				\$689,380	\$310,544	1	10/11/2018	\$689,380	YES	NLV030
PROJECT: Range Wash - A Design/Admin Right-6-way Construction PROJECT: Hollywood Syst 2nd Supplement Design/Admin Right-6-way	em, Centennial Pkwy RWHW 0300, 0355,	/ to Speedway #2 Dete Design started 16/17 NLV03G17	stead and a start and a start and a start a st	\$6,489,134	\$689,380			10/11/2018	\$689,380	YES	NLV030
PROJECT: Range Wash - A Design/Ahrin Right-d/way Construction PROJECT: Hollywood Syst 2nd Supplement Design/Ahrin Right-d/way Construction	em, Centennial Pkwy RWHW 0300, 0355, 0369, 0410, 0412	Design started 16/17 NLV03G17	stead	\$5,489,134	\$689,380	\$310,544 \$5,489,210		10/11/2018	\$689,380	YES	NLV03G
PROJECT: Range Wash - A Design/Admin Right-drway Construction PROJECT: Hollywood Syst 2nd Supplement Design/Admin Right-drway Construction PROJECT: Speedway North	em, Centennial Pkwy RWHW 0300, 0355, 0369, 0410, 0412 1 Detention Basin and	Design started 16/17 NLV03G17	ention Basin \$583,000 \$466,399 \$4,122,073	\$6,489,134	\$689,380			10/11/2018	\$589,380	YES	NLV03G
PROJECT: Range Wash - A Design/Ahrin Right-d/way Construction PROJECT: Hollywood Syst 2nd Supplement Design/Ahrin Right-d/way Construction	em, Centennial Pkwy RWHW 0300, 0355, 0369, 0410, 0412 1 Detention Basin and	Design started 16/17 NLV03G17	stead and a start and a start and a start a st	\$5,489,134 \$15,794,341	\$689,380			10/11/2018	\$689,380	YES	NLV03G

CLARK COUNTY REGIONAL FLOOD CONTROL DISTRICT

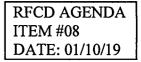
AGENDA ITEM

SUBJECT:

FINAL ACCOUNTING REPORT AND PROJECT CLOSEOUT NLV01H13

RECOMMENDATION SUMMARY

STAFF:	Accept the final accounting report and close out the interlocal contract.
TECHNICAL ADVISORY:	Accept the final accounting report and close out the interlocal contract.
CITIZENS ADVISORY:	Accept the final accounting report and close out the interlocal contract.



CLARK COUNTY REGIONAL FLOOD CONTROL DISTRICT AGENDA ITEM

SUBJECT:

FINAL ACCOUNTING REPORT AND PROJECT CLOSEOUT

PETITIONER:

STEVEN C. PARRISH, P.E., GENERAL MANAGER/CHIEF ENGINEER

RECOMMENDATION OF PETITIONER:

THAT THE BOARD ACCEPT THE FINAL ACCOUNTING REPORT AND CLOSE OUT THE INTERLOCAL CONTRACT (FOR POSSIBLE ACTION)

FISCAL IMPACT: \$15,916.79 Release in Fund 4430 and/or 4440

BACKGROUND:

Final accounting reports are routinely prepared for District-funded projects that have been completed. These reports represent an accurate accounting of the charges and the remaining balance for each project. Upon approval, no additional funds can be expended for the projects.

The final accounting report has been prepared by the District and approved by the corresponding entity for the following project:

PROJECT	NUMBER	FUND	BALANCE
Las Vegas Wash – "N" Channel,			
Cheyenne to Gowan (design)	NLV01H13	4430.000	\$15,916.79
Total Fund 4430 and/or 4440			\$15,916.79

Respectfully submitted,

Steven C. Parrish P.E. General Manager/Chief Engineer

TAC AGENDA	RFCD AGENDA
ITEM #06	ITEM # 08
Date: 12/20/18	Date: 01/10/19
CAC AGENDA	
ITEM #06	
Date: 12/20/18	

122018 Closeout-item

Staff Discussion:

Date: 12/10/18

FINAL ACCOUNTING REPORT AND PROJECT CLOSEOUT

Final accounting reports are routinely prepared for District-funded projects that have been completed. These reports represent an accurate accounting of the charges and the remaining balance for each project. Upon approval, no additional funds can be expended for the projects.

The final accounting report has been prepared by the District and approved by the corresponding entity for the following project:

PROJECT	NUMBER	FUND	BALANCE
Las Vegas Wash – "N" Channel, Cheyenne			
to Gowan (design)	NLV01H13	4430.000	\$15,916.79
Total – Fund 4430 and/or 4440			\$15,916.79

Staff Recommendation:

Accept the final accounting report and close out the interlocal contract.

Discussion by Technical Advisory Committee:

AGENDA #06 Date: 12/20/18

Recommendation:

Accept the final accounting report and close out the interlocal contract.

Discussion by Citizens Advisory Committee:

AGENDA #06 Date: 12/20/18

Recommendation:

Accept the final accounting report and close out the interlocal contract.

011019 Closeout-aid

Clark County Regional Flood Control District Final Accounting Report Report Date 11/28/2018



Project: NLV01H13, Las Vegas Wash - "N" Channel, Cheyenne to Gowan Interlocal Value: \$317,990.00

Funding Category	Right of Way	Predesign	Design	Construction	Construction Mgt	Environmental	Other
Interlocal Funding Allocation	\$38,500.00	\$0.00	\$235,880.00	\$0.00	\$0.00	\$23,030.00	\$20,580.00
Amount Spent by Category	\$34,533.51	\$0.00	\$225,125.73	\$0.00	\$0.00	\$22,583.97	\$19,830.00
Remaining by Category	\$3,966.49	\$0.00	\$10,754.27	\$0.00	\$0.00	\$446.03	\$750.00

\$317,990.00	\checkmark
\$302,073.21	1
\$15,916.79	/
	\$317,990.00 \$302,073.21 \$15,916.79

ID Miles: LVNC0038

Concur:

Accepted and Approved:

Juhemandaz 11/28/18 DATE

/ 12-3-18 DATE

sap_finalacc1

Project Audit Report

Project: RF.NLV01H13, Las Vegas Wash - "N" Channel, Cheyenne to Gowan

Purchase Order Total

Page 1 of 2

Status: Open

11/28/2018

sap_auditrepbyFY

Status: Open						
11/28/2018						Berden in Second Mark Verbourse
Purchase Order - 4800006068 0	0010					
Vendor	Invoice #	Invoice Date	Amount	WBS	<u>FY</u>	<u>Memo/Text</u>
CITY OF NORTH LAS VEGAS	5958	06/12/2014	14,765.86	RF.NLV01H13.2-2D - DENG	2014	RF.NLV01H13.2-2D 4/5/14 - 5/30/14
CITY OF NORTH LAS VEGAS	6032	07/03/2014	4,712.53	RF.NLV01H13.2-2D - DENG	2014	Period covered: 05/31/14-06/27/14.
CITY OF NORTH LAS VEGAS	6101	08/06/2014	1,881.33	RF.NLV01H13.2-2D - DENG	2015	RF.NLV01H13.2-2D 6/8/14 - 7/25/14
CITY OF NORTH LAS VEGAS	6157	09/03/2014	4,436.92	RF.NLV01H13.2-2D - DENG	2015	RF.NLV01H13.2-2D Period of 7/26/14 - 8/22/14
CITY OF NORTH LAS VEGAS	6224	10/02/2014	5,550.26	RF.NLV01H13.2-2D - DENG	2015	RF.NLV01H13.2-2D Period of 8/23/14 - 9/19/14
CITY OF NORTH LAS VEGAS	6292	11/05/2014	2,712.13	RF.NLV01H13.2-2D - DENG	2015	RF.NLV01H13.2-2D 9/20/14 - 10/17/14
CITY OF NORTH LAS VEGAS	6348	12/01/2014	2,375.03	RF.NLV01H13.2-2D - DENG	2015	RF.NLV01H13.2-2D 10/18/14 - 11/14/14
CITY OF NORTH LAS VEGAS	6425	01/13/2015	3,661.26	RF.NLV01H13.2-2D - DENG	2015	RF.NLV01H13.2-2D 11/15/14 - 12/12/14
CITY OF NORTH LAS VEGAS	6488	02/11/2015	101,951.26	RF.NLV01H13.2-2D - DENG	2015	RF.NLV01H13.2-2D 10/31/14 -1/23/15
CITY OF NORTH LAS VEGAS	6547	03/10/2015	3,491.00	RF.NLV01H13.2-2D - DENG	2015	RF.NLV01H13.2-2D 1/24/15 - 2/20/15
CITY OF NORTH LAS VEGAS	6616	04/13/2015	18,180.36	RF.NLV01H13.2-2D - DENG	2015	RF.NLV01H13.2-2D 2/21/15 - 4/3/15
CITY OF NORTH LAS VEGAS	6961	09/17/2015	2,915.70	RF.NLV01H13.2-2D - DENG		Period 7/11/15-8/7/15
CITY OF NORTH LAS VEGAS	7112	12/03/2015	15,653.73	RF.NLV01H13.2-2D - DENG	2016	Period 8/8/15 -10/30/15
CITY OF NORTH LAS VEGAS	10376A	01/20/2016	2,592.63	RF.NLV01H13.2-2D - DENG	2016	Period 10/31/15-01/08/16
CITY OF NORTH LAS VEGAS	7334	04/21/2016	3,300.90	RF.NLV01H13.2-2D - DENG	2016	Period 2/26/16 -4/1/16
CITY OF NORTH LAS VEGAS	7160	02/16/2016	1,979.75	RF.NLV01H13.2-2D - DENG	2016	Period 1/09/16 - 2/05/16
CITY OF NORTH LAS VEGAS	7537A	06/30/2016	6,887.00	RF.NLV01H13.2-2D - DENG	2017	Period 4/29/16 - 6/30/16
CITY OF NORTH LAS VEGAS	7745A	09/15/2016	300.00	RF.NLV01H13.2-2D - DENG	2017	Period 7/29/16
CITY OF NORTH LAS VEGAS	7674	08/15/2016	(2,047.92)	RF.NLV01H13.2-2D - DENG	2017	Period 7/17/16 - 7/22/16
CITY OF NORTH LAS VEGAS	7809	10/27/2016	300.00	RF.NLV01H13.2-2D - DENG	2017	Period 07/30/16 - 08/26/16
CITY OF NORTH LAS VEGAS	7855#1	11/22/2016	3,876.16	RF.NLV01H13.2-2D - DENG	2017	Period 9/30/2016
CITY OF NORTH LAS VEGAS	7909	12/19/2016	6,315.00	RF.NLV01H13.2-2D - DENG	2017	Period 10/29/16 - 11/25/16
CITY OF NORTH LAS VEGAS	8006	02/07/2017	520.00	RF.NLV01H13.2-2D - DENG	2017	Period 11/26/16-12/30/16
CITY OF NORTH LAS VEGAS	8062	03/16/2017	1,645.00	RF.NLV01H13.2-2D - DENG	2017	Period 12/31/16 - 01/27/17
CITY OF NORTH LAS VEGAS	8284A	07/11/2017	440.00	RF.NLV01H13.2-2D - DENG	2017	Period 5/27/17 - 6/30/17
CITY OF NORTH LAS VEGAS	8641	12/21/2017	3,074.55	RF.NLV01H13.2-2D - DENG	2018	Period 10/28/17 - 12/15/17
	WBS Tota		\$211,470.44			
	Purchase Order Tota		\$211,470.44			
Purchase Order - 4800006068 0	0020					
Vendor	Invoice #	Invoice Date	Amount	WBS	<u>FY</u>	<u>Memo/Text</u>
CITY OF NORTH LAS VEGAS	6348	12/01/2014	1,053.97	RF.NLV01H13.6 - ENVR	2015	RF.NLV01H13.6 10/18/14 - 11/14/14
	WBS Tota	.ı —	\$1,053.97			

\$1,053.97



Project Audit Report

Project: RF.NLV01H13, Las Vegas Wash - "N" Channel, Cheyenne to Gowan

Status: Open

11/28/2018

Purchase Order - 4800006068 00030

<u>Vendor</u> CITY OF NORTH LAS VEGAS	<u>Invoice #</u> 6961	<u>Invoice Date</u> 09/17/2015	<u>Amount</u> 198.44	<u>WBS</u> RF.NLV01H13.1-2 - ROW	<u>FY</u> 2016	<u>Memo/Text</u> Period 7/11/15-8/7/15
	WBS Total	-	\$198.44			
P	urchase Order Total	-	\$198.44			
Purchase Order - none						
<u>Vendor</u> CITY OF NORTH LAS VEGAS CITY OF NORTH LAS VEGAS REGIONAL FLOOD CONTROL/TF	<u>Invoice #</u> M-082415 7035 EAS 1016003160	Invoice Date 08/17/2015 10/19/2015 10/22/2015	<u>Amount</u> 395.32 396.88 33,542.87	<u>WBS</u> RF.NLV01H13.1-2 - ROW RF.NLV01H13.1-2 - ROW RF.NLV01H13.1-2 - ROW	2016	Memo/Text Period 4/4/15 - 7/10/15 Period 8/8/15-10/2/15 NLV01H13 Expense adjust between funding categories
	WBS Total	-	\$34,335.07			
CITY OF NORTH LAS VEGAS CITY OF NORTH LAS VEGAS REGIONAL FLOOD CONTROL/TF REGIONAL FLOOD CONTROL/TF REGIONAL FLOOD CONTROL/TF	EAS 1917000867 EAS 1016007348	08/17/2015 10/19/2015 06/30/2016 08/18/2016 02/24/2016 10/22/2015	73,163.32 5,742.10 6,887.00 (6,887.00) 1,402.74 (66,652.87)	RF.NLV01H13.2-2D - DENG RF.NLV01H13.2-2D - DENG RF.NLV01H13.2-2D - DENG RF.NLV01H13.2-2D - DENG RF.NLV01H13.2-2D - DENG RF.NLV01H13.2-2D - DENG	2016 2016 2017 2016	Period 4/4/15 - 7/10/15 Period 8/8/15-10/2/15 Manual AP - Doc 3117003532 Manual AP - Doc 3117003532 Expenditure adj to WBS / CNLV INV. 10376B (Non-PO) NLV01H13 Expense adjust between funding categories
	WBS Total		\$13,655.29			
REGIONAL FLOOD CONTROL/TF	EAS 1016003160	10/22/2015	21,530.00	RF.NLV01H13.6 - ENVR	2016	NLV01H13 Expense adjust between funding categories
	WBS Total	-	\$21,530.00			
CITY OF NORTH LAS VEGAS REGIONAL FLOOD CONTROL/TF	8678 EAS 1016003160	01/22/2018 10/22/2015	8,250.00 11,580.00	RF.NLV01H13.7 - OTHE RF.NLV01H13.7 - OTHE		NLV01H13 CLOMR NLV01H13 Expense adjust between funding categories
	WBS Total	-	\$19,830.00			
P	urchase Order Total	-	\$89,350.36			
P	roject Expense Total	-	\$302,073.21			



CLARK COUNTY REGIONAL FLOOD CONTROL DISTRICT

AGENDA ITEM

SUBJECT:

SERVICE EMPLOYEES INTERNATIONAL UNION (SEIU), LOCAL 1107 REPORT ON THE FACT-FINDING DETERMINATION AND THE COLLECTIVE BARGAINING NON-FISCAL REOPENER

RECOMMENDATION SUMMARY

 STAFF:
 Receive the report.

 TECHNICAL ADVISORY:
 The Technical Advisory Committee did not hear this item.

 CITIZENS ADVISORY:
 The Citizens Advisory Committee did not hear this item.

RFCD AGENDA ITEM #09a DATE: 01/10/19

CLARK COUNTY REGIONAL FLOOD CONTROL DISTRICT AGENDA ITEM

SUBJECT:

SERVICE EMPLOYEES INTERNATIONAL UNION (SEIU), LOCAL 1107 REPORT ON THE FACT-FINDING DETERMINATION AND THE COLLECTIVE BARGAINING NON-FISCAL REOPENER

PETITIONER:

STEVEN C. PARRISH, P.E., GENERAL MANAGER/CHIEF ENGINEER

RECOMMENDATION OF PETITIONER:

RECEIVE A REPORT ON THE FACT-FINDING DETERMINATION AND THE COLLECTIVE BARGAINING NON-FISCAL REOPENER BETWEEN CLARK COUNTY AND THE SERVICE EMPLOYEES INTERNATIONAL UNION (SEIU), LOCAL 1107

FISCAL IMPACT: \$37,255.54

SEIU:

- 1.0% salary range increase for topped out employees
- 2.0% COLA

BACKGROUND:

On December 18, 2018, the Clark County Board of County Commissioners (BCC) received a report on the Fact-Finding determination between Clark County and the Service Employees International Union (SEIU), Local 1107. Included in the Fact Finder's decision was the reopener of one article (Article 15, Compensation). The Fact Finder ruled in favor of the County's final offer to increase wages by two percent (2%) and increase the salary ranges by an additional one percent (1%).

Also, on December 18, 2018, the BCC and SEIU reached an agreement on the Collective Bargaining Non-Fiscal Reopener, Article 17, Posting of Vacancies, which included changed and new language.

Included as backup is Attachment I which is the Fact-Finding Report and Article 17, Posting of Vacancies.

RFCD AGENDA ITEM #09a Date: 01/10/19 Parties to the agreement include Clark County, the Clark County Law Library, the Regional Flood Control District, and the Water Reclamation District.

It is requested that the Regional Flood Control District Board receive the report on the Fact-Finding determination and Collective Bargaining Non-Fiscal Reopener.

The Fiscal Year 2018-2019 budget has sufficient funds to support this adjustment.

Respectfully submitted,

ing (lan')

Steven C. Parrish, P.E. General Manager/Chief Engineer

RFCD AGENDA ITEM #09a Date: 01/10/19

011019 HR-Factfinder Decision-SEIU-item

Susan Grody Ruben, Esq. Labor Arbitrator

PURSUANT TO NRS 288.200

IN THE MATTER BETWEEN)	
SERVICE EMPLOYEES)	
INTERNATIONAL UNION)	
LOCAL 1107	ý	FACTFINDING REPORT
	ý	AND AWARD
and	ý	
CLARK COUNTY)	

This Factfinding arises pursuant to NRS 288.200. The Parties, SERVICE EMPLOYEES INTERNATIONAL UNION, LOCAL 1107 ("the Union") and CLARK COUNTY ("the County"), selected Susan Grody Ruben to serve as sole, impartial Factfinder, whose binding Award is issued below.

Hearing was held July 20, 2018 in Las Vegas, Nevada. The Parties were represented by counsel and were afforded the opportunity for the presentation of positions and evidence. Both Parties submitted Post-Hearing Briefs and Final Offers.

APPEARANCES:

for the Union:

Michael A. Urban, Esq., The Urban Law Firm, Las Vegas, NV. for the County:

Mark J. Ricciardi, Esq. and Holly E. Walker, Esq., Fisher & Phillips, LLP, Las Vegas, NV.

FACTFINDER'S REPORT

Statutory Criteria

In reaching the Award on the open issue, the Factfinder has reviewed the

Parties' submissions, the evidence and positions presented at the Factfinding

Hearing, the Post-Hearing Briefs, and the Final Offers. The Factfinder has

analyzed this information in the context of the statutory criteria found in NRS

288.200(7):

- 7. ...any fact finder...shall base [the] award on the following criteria:
- (a) A preliminary determination must be made as to the financial ability of the local government employer based on all existing available revenues as established by the local government employer and within the limitations set forth in NRS 354.6241, with due regard for the obligation of the local government employer to provide facilities and services guaranteeing the health, welfare and safety of the people residing within the political subdivision.
- (b) Once the fact finder has determined in accordance with paragraph (a) that there is a current financial ability to grant monetary benefits, and subject to the provisions of paragraph (c), the fact finder shall consider, to the extent appropriate, compensation of other government employees, both in an out of the State and use normal criteria for interest disputes regarding the terms and provisions to be included in an agreement in assessing the reasonableness of the position of each party as to each issue in dispute....
- (c) A consideration of funding for the current year being negotiated. If the parties mutually agree to arbitrate a multiyear contract, the fact finder must consider the ability to pay over the life of the contract being...arbitrated.

Unresolved Issue

Article 15 – Compensation

The only issue before the Factfinder is the Article 15 Wage Reopener for the

period July 1, 2018 through June 30, 2019.

Union Final Offer

Effective July 1, 2018, the salary schedule for all employees covered in Appendix A will be increased by three percent (3.00%). The Salary Schedules and Ranges in Appendix C will reflect these changes. Additionally, there shall be a two percent (2%) increase to the top of all Salary Schedules and Ranges in Appendix C effective July 1, 2018.

The retroactive increases set forth herein shall have retroactive application to all compensation in the Collective Bargaining Agreement affected by a compensation increase.

County Final Offer

Effective July 1, 2018, there shall be a one percent (1%) increase to all Salary Schedules and Ranges in Appendix C.

Effective upon issuance of the Factfinder's Report, the Salary Schedules for all employees covered in Appendix A will be increased by two percent (2%).

The Salary Schedules and Ranges in Appendix C will reflect these changes.

Factfinder's Analysis

First, it must be expressly stated, pursuant to NRS 288.200, that the

County has stated as part of the record that it has the financial ability to grant

monetary benefits. Accordingly, I find the County has the ability to pay either

Party's Final Offer. Pursuant to NRS 288.200(7)(c), "the facts upon which the

factfinder based the factfinder's determination of financial ability to grant monetary benefits" is the fact of the County's record statement that it can do so.

Second, it must be noted, also pursuant to NRS 288.200 and the April 16, 2018 Agreement for Binding Factfinding between the Parties, that the Factfinder must select one of the Party's Final Offer in its entirety; she does not have jurisdiction to combine elements of the two Final Offers. Nor does she have jurisdiction to craft a finding she finds most reasonable based on the record evidence. Pursuant to NRS 288.200(7)(b), the Factfinder must "assess[] the reasonableness of the position of each party." Accordingly, the Factfinder must select the Final Offer she finds most reasonable in its totality.

The Union's Final Offer is twofold:

- 1. A 3% increase to overall Salary Schedules; and
- 2. A 2% increase to the top of the Salary Schedules.

The County's Final Offer also is twofold, albeit with lesser increases:

- 1. A 2% increase to overall Salary Schedules; and
- 2. A 1% increase to the top of the Salary Schedules.

According to the County, the difference between the Parties' Final Offers is approximately \$7 million.

1. <u>Overall Salary Schedules</u>

The County has the additional \$7 million the Union seeks. The question is whether it is more reasonable for the County to allocate that \$7 million to this bargaining unit's wages¹ or to other pressing County needs established in the

¹ Despite the Union's contention that different contractual wage increases should be considered separately, it is reasonable to consider that pursuant to Article 21, this

record such as infrastructure, capital needs², technology, long-term unfunded obligations, and additional employees³.

The Union accurately notes County revenues have been increasing, that the County is successfully recovering from the recent national recession that began in approximately 2008. It also is true bargaining unit employees' wages and benefits suffered during the recession.⁴

The Union also points to the savings the County will reap from the 2015 Factfinding between the Parties due to longevity pay being eliminated for new hires. In that proceeding, according to Factfinder Runkel's Report, the County told the Factfinder if longevity were eliminated for new hires, the County would

bargaining unit already will be receiving a 4% wage increase on each employee's anniversary date during the time period in question. (Pursuant to Article 21, employees must "Meet Performance Standards" for the previous year, in order to receive the 4% wage increase. The record shows it is unusual for a bargaining unit member not to receive the 4% wage increase.)

² In the most recent budget cycle, County Departments made \$200 million in capital requests; the County determined it could fund only \$65.4 million of those requests.

³ Also in the most recent budget cycle, County Departments made 278 position requests; the County determined it could fund only 81 new positions.

⁴ In its Post-Hearing Brief, the County disputes the Union's claim that the Union cooperated with the County in reducing wages and benefits during the recessionary collective bargaining agreements. The County contends concessions were a matter of state law. The Union points out, for example, it agreed to a concessionary contract for 2012-13, including a 0% wage increase, a 2-year freeze on merit adjustments, and a freeze in longevity pay increases. Whether the concessions were collaborative or required by the State, by either process, bargaining unit employees suffered. It is not unreasonable for them to ask to share in the better economy the County is now experiencing. At the same time, while much construction is taking place in the County, County revenues rise relatively slowly due in large part to property tax caps. (*See* 2015 Factfinding Report at p. 21.)

save \$264,440,685 over a period of 30 years. (2015 Factfinding Report at p. 10.) This obviously is a significant savings. However, because new hires (those hired after August 25, 2015) have not currently reached the number of service years (8) that would have been required for longevity, those savings cannot be considered to have been realized yet.

The record demonstrates the County's 2% wage increase proposal for 2018 mirrors what was in the collective bargaining agreement for 2017. With regard to internal comparability, a 2% wage increase for 2018 also is consistent with most of the County's 11 other bargaining units (though some of those bargaining units are on a different negotiating cycle). The record also shows a 2% wage increase would keep this bargaining unit in a decent position with regard to external comparables.

Top of Salary Schedules

Pursuant to Article 21, once an employee has reached maximum salary within the employee's salary range, the employee is no longer eligible for a 4% anniversary adjustment. To address this stagnancy, the Union seeks a 2% increase to the top of each salary range. The County has offered a 1% increase to the top of each salary range.

The County points out that once an employee reaches the top of the employee's salary range, he or she can apply for an internal transfer to a position with a higher salary range. The record shows that since 2014, approximately 88% of the supervisory openings in the SEIU unit were filled through internal promotions.

6

Given that the opportunity for internal promotions is strong, as well as the fact that many employees who have reached the top of the salary range are still eligible for longevity pay, the Factfinder finds a 1% increase to the top of salary ranges is sufficient at this time.

Conclusion

The duty of a Factfinder has been described as a:

search for what would be in light of all the relevant factors and circumstances, a fair and equitable answer to a problem which the parties have not been able to resolve themselves.

See New York Shipping Ass'n, 36 LA 44, 45 (Stein 1960), quoted in the Union's

Post-Hearing Brief at p.6. The task here is difficult due to the requirement that

the Factfinder select one Party's Final Offer in its entirety. Nevertheless, the task

must be done.

<u>AWARD</u>

Based on the record as discussed above, the Factfinder finds the County

Final Offer is more reasonable under all the statutory circumstances set out

above. Accordingly, the following language will be added to Article 15:

Effective July 1, 2018, there shall be a one percent (1%) increase to all Salary Schedules and Ranges in Appendix C.

Effective upon issuance of the Factfinder's Report, the Salary Schedules for all employees covered in Appendix A will be increased by two percent (2%).

The Salary Schedules and Ranges in Appendix C will reflect these changes.

DATED: December 3, 2018

Susan Grody Ruben

Susan Grody Ruben, Esq. Factfinder

ARTICLE 17 Posting of Vacancies

 The Union acknowledges that the County has the exclusive right to fill vacancies and make reassignments in accordance with the Clark County Merit Personnel System as revised and adopted by the Clark County Board of Commissioners. The methods used to classify employees in the bargaining unit shall be established in the Clark County Merit Personnel System.

When a new position is created or an existing position becomes vacant in a classification in the bargaining unit, the Clark County Human Resources Director, after consulting with the appointing authority, shall determine, in accordance with the Clark County Merit Personnel System, how the vacancy is to be filled. IN DETERMINING HOW THE VACANCY WILL BE FILLED, THE APPOINTING AUTHORITY WILL SHALL FIRST REVIEW THE TRANSFER LIST. If a permanent position vacancy is created within a classification represented by the bargaining unit, and there is no current eligibility list, the County will post a job announcement using the agreed upon standardized format of posting for at least seven (7) calendar days if a departmental recruitment or fourteen (14) calendar days if a County or open recruitment to accept applications, except when such vacancies are to be temporarily filled on an emergency basis. For those positions that it is determined by the Clark County Human Resources Director and the appointing authority to have an open examination, an announcement of the open examination may be posted concurrently with the promotional announcement. Departmental promotional job announcements shall include a statement as to the subject areas that will be assessed in the interview. Copies of all job announcements shall be mailed FORWARDED to the Union ELECTRONICALLY and posted in areas readily available to employees WHICH INCLUDES THE CLASSIFICATION FOR WHICH THE ELIGIBILITY LIST WILL BE CREATED AND THE DURATION OF SUCH LIST.

The County shall encourage promotion within the competitive service on the basis of ability and efficiency, and the equality of opportunity for all qualified employees to vie for promotions in the competitive service. THE COUNTY AGREES TO CERTIFY THE TOP TWO RANKING EMPLOYEES FROM THE APPROPRIATE OPEN RECRUITMENT ELIGIBILITY LIST IF NO COUNTY EMPLOYEES WOULD OTHERWISE BE CERTIFIED TO A DEPARTMENT TO BE INTERVIEWED. Therefore, qualified employees meeting the established criteria shall be given the first consideration for promotion by being interviewed for the position before the County fills such vacancy. UPON CONCLUSION OF THE FINAL STEP IN THE INTERVIEW PROCESS, if two (2) or more employees have similar job related knowledge, skills and abilities (KSA's) and demonstrated performance records (DPR's), the employee with the greatest class seniority shall be given first consideration. The County agrees to certify to a department to be interviewed on all open recruitments the top ranking County employee from

1

Story Ball

2.

3.

SEIU PROPOSAL January 30, 2018 Version # <u>5</u>

4.

5.

the appropriate open-recruitment eligibility list if no County employees would otherwise be certified. The Union shall be notified of the establishment of eligibility lists, which will include the duration of such list, as well as the classifications for which the list is compiled. An open recruitment shall be defined as an examination process which has the potential of resulting in an eligibility list containing names of County employees and applicants from outside County employment.

The decision to fill permanent full-time vacancies on a temporary basis pending the completion of selection procedures will not be grievable. A vacancy filled by a demotion, transfer, management reassignment, rehire, or recall in a position that is equal to or less than the employee's previous position does not require posting.

Candidates on an existing eligibility list that have been appointed to a grant funded position shall remain on the eligibility list for consideration for appointment to a permanent position.

The Union will be furnished a copy of all job announcements; promotional announcements; monthly reports of vacancies; and if the position is within the bargaining unit, the name of the person filling the vacancy, the position filled, and the type of list from which the person filling the vacancy is selected. When the County modifies any job description listed in Appendix A, the County shall provide the notice of the changes fourteen (14) calendar days prior to implementation. The Union shall be notified in advance when classifications are added to or deleted from Appendix A in accordance with Article 3.

2

Sandy Jeantete Clark County Chief Spokesperson

Michael A. Urban

SEIU Chief Spokesperson

1/30/18

Date

Date

106543 2

CLARK COUNTY REGIONAL FLOOD CONTROL DISTRICT

AGENDA ITEM

SUBJECT:

SALARY RANGE INCREASE FOR NON-MANAGEMENT EMPLOYEES NOT COVERED BY A COLLECTIVE BARGAINING AGREEMENT

RECOMMENDATION SUMMARY

STAFF: Approve a one percent (1%) salary range increase to nonmanagement employees not otherwise covered by a collective bargaining agreement effective July 1, 2018 and increase the salary ranges for all position classifications not covered under a collective bargaining by one percent (1%) effective July 1, 2018.

TECHNICAL ADVISORY: The Technical Advisory Committee did not hear this item.

CITIZENS ADVISORY: The Citizens Advisory Committee did not hear this item.

RFCD AGENDA ITEM #09b DATE: 01/10/19

CLARK COUNTY REGIONAL FLOOD CONTROL DISTRICT AGENDA ITEM

SUBJECT:

SALARY RANGE INCREASE FOR NON-MANAGEMENT EMPLOYEES NOT COVERED BY A COLLECTIVE BARGAINING AGREEMENT

PETITIONER:

STEVEN C. PARRISH, P.E., GENERAL MANAGER/CHIEF ENGINEER

RECOMMENDATION OF PETITIONER:

APPROVE A ONE PERCENT (1%) SALARY RANGE INCREASE TO NON-MANAGEMENT EMPLOYEES NOT OTHERWISE COVERED BY A COLLECTIVE BARGAINING AGREEMENT (CBA) EFFECTIVE JULY 1, 2018 AND INCREASE THE SALARY RANGES FOR ALL POSITION CLASSIFICATIONS NOT COVERED UNDER A COLLECTIVE BARGAINING AGREEMENT BY ONE PERCENT (1%) EFFECTIVE JULY 1, 2018 (FOR POSSIBLE ACTION)

FISCAL IMPACT: None.

BACKGROUND:

On June 19, 2018, the Clark County Board of County Commissioners (BCC) approved a two percent (2%) wage increase to non-management employees not otherwise covered by a collective bargaining agreement and increase the salary ranges for all position classifications not covered under a collective bargaining agreement by two percent (2%), effective July 1, 2018.

On December 18, 2018, the BCC approved an additional one percent (1%) salary range increase to non-management employees not otherwise covered by a collective bargaining agreement and increase the salary ranges for all position classifications not covered under a collective bargaining agreement by one percent (1%), effective July 1, 2018.

Accordingly, to the Clark County Merit Personnel System, employees who occupy a classification not included in a collective bargaining agreement or who occupy a classification covered by a collective bargaining agreement but are not permitted to be a union member because of the nature

> RFCD AGENDA ITEM #09b Date: 01/10/19

of their position duties has access to personnel records, sensitive financial records or proprietary information or systems, have been extended the same salary range increase as the Service Employees International Union (SEIU), Local 1107 employees.

To follow suit with the BCC's action and approval, District staff recommends the Regional Flood Control District Board approve this action for a one percent (1%) salary range increase to non-management employees not otherwise covered by a CBA effective July 1, 2018 and increase the salary ranges for all position classifications not covered under a CBA by one percent (1%), effective July 1, 2018.

The Fiscal Year 2018-19 budget has sufficient funds to support this adjustment.

Respectfully submitted,

Steven C. Parrish, P.E. General Manager/Chief Engineer

RFCD AGENDA ITEM #09b Date: 01/10/19

£

011019 HR NONU and M-Plan-item

CLARK COUNTY REGIONAL FLOOD CONTROL DISTRICT

AGENDA ITEM

SUBJECT:

OWENS DETENTION BASIN, COLLECTION BASIN AND OUTFALL (AKA) JIM MCGAUGHEY DETENTION BASIN, COLLECTION BASIN AND OUTFALL – CLA36A18

Approve.

RECOMMENDATION SUMMARY

STAFF: Approve.

TECHNICAL ADVISORY: Approve.

CITIZENS ADVISORY:

RFCD AGENDA ITEM #10 DATE: 01/10/19

CLARK COUNTY REGIONAL FLOOD CONTROL DISTRICT

AGENDA ITEM

SUBJECT:

OWENS DETENTION BASIN, COLLECTION BASIN AND OUTFALL (AKA) JIM McGAUGHEY DETENTION BASIN, COLLECTION BASIN AND OUTFALL

PETITIONER:

DENIS CEDERBURG, DIRECTOR OF PUBLIC WORKS

RECOMMENDATION OF PETITIONER:

THAT THE REGIONAL FLOOD CONTROL DISTRICT APPROVE A FIRST SUPPLEMENTAL INTERLOCAL CONTRACT FOR DESIGN TO FORMALLY CHANGE THE NAME OF THE PROJECT FROM OWENS DETENTION BASIN, COLLECTION AND OUTFALL TO JIM MCGAUGHEY, DETENTION BASIN, COLLECTION BASIN AND OUTFALL, CLA36A18 (FOR POSSIBLE ACTION)

FISCAL IMPACT: NONE

BACKGROUND:

On June 14, 2018, the Regional Flood Control District approved an interlocal contract to provide funding for design for the Owens Detention Basin, Collection & Outfall project.

On November 6, 2018 the Board of County Commissioners approved a request to name a Regional Flood Control District detention basin after former Nevada State Assemblyman Jim McGaughey. Mr. McGaughey served in the State Legislature representing District 13 from 1984 to 1994. In 1985, he contributed to the effort to pass legislation that allowed for the creation of the Clark County Regional Flood Control District.

The detention basin to be named after Jim McGaughey is currently on the Regional Flood Control District Master Plan and is identified as Facility Number SLWA 152-Owens Detention Basin and is located near Owens Avenue and Los Feliz Street, east of Mike O'Callaghan Middle School.

This First Supplemental Interlocal Contract will formally change the name of the project from Owens Detention Basin, Collection Basin and Outfall to Jim McGaughey Detention Basin, Collection Basin and Outfall.

Respectfully submitted,



DENIS CEDERBURG Director of Public Works

TAC AGENDA	RFCD AGENDA
ITEM # 09	ITEM # 10
Date: 12.20.18	Date: 01.10.19
CAC AGENDA ITEM # 09 Date: 12.20.18	

Regional Flood Control District AGENDA ITEM DEVELOPMENT

Staff Discussion:

Date: 12/10/18

OWENS DETENTION BASIN, COLLECTION & OUTFALL (AKA) JIM MCGAUGHEY DETENTION BASIN, COLLECTION AND OUTFALL FIRST SUPPLEMENTAL INTERLOCAL CONTRACT – CLA36A18

Clark County has submitted a request to approve a first supplemental interlocal contract for design engineering to formally change the name of the project from Owens Detention Basin, Collection & Outfall to Jim McGaughey Detention Basin, Collection and Outfall.

On June 14, 2018, the Regional Flood Control District approved an interlocal contract to provide funding for design for the Owens Detention Basin, Collection & Outfall project.

On November 6, 2018 the Board of County Commissioners approved a request to name a Regional Flood Control District detention basin after former Nevada State Assemblyman Jim McGaughey. Mr. McGaughey served in the State Legislature representing District 13 from 1984 to 1994. In 1985, he contributed to the effort to pass legislation that allowed for the creation of the Clark County Regional Flood Control District.

The detention basin to be named after Jim McGaughey is currently on the Regional Flood Control District Master Plan and is identified as Facility Number SLWA 152-Owens Detention Basin and is located near Owens Avenue and Los Feliz Street, east of Mike O'Callaghan Middle School.

The District Attorney has reviewed the contract.

Staff Recommendation:

Approve.

Discussion by Technical Advisory Committee:

AGENDA #09 Date: 12/20/18

Recommendation:

Approve.

Discussion by Citizens Advisory Committee:

AGENDA #09 Date: 12/20/18

Recommendation:

Approve.

011019 CLA36A-ilc1-aid

SUPPLEMENTAL NO. 1 INTERLOCAL CONTRACT FOR OWENS DETENTION BASIN, COLLECTION & OUTFALL (AKA) JIM McGAUGHEY DETENTION BASIN, COLLECTION BASIN AND OUTFALL

THIS FIRST SUPPLEMENTAL INTERLOCAL CONTRACT, made and entered into this _____ day of _____, 2019, by and between the Clark County Regional Flood Control District, hereinafter referred to as "DISTRICT", and the County of Clark, hereinafter referred to as "COUNTY".

WITNESSETH

WHEREAS, pursuant to Chapter 543 of the Nevada Revised Statutes, the DISTRICT may approve a project to design and construct flood control improvements; and

WHEREAS, the flood control improvements proposed herein are generally described in the 2013 Clark County Flood Control Master Plan Update, Structures Nos SLWA 0130, 0150, 0151, 0152, 0153, 0175 and SLOW 0000 and 0005, hereinafter referred to as "PROJECT"; and

WHEREAS, the PROJECT is identified and shown on the attached Exhibit "A"; and,

WHEREAS, the PROJECT has been approved by the DISTRICT on its annual Ten-Year Construction Program; and

WHEREAS, the COUNTY wishes to formally change the name of the project to Jim McGaughey Detention Basin, Collection Basin and Outfall; and

WHEREAS, the PROJECT has regional flood control significance and is located in the same hydrographic area as the Las Vegas Valley.

NOW, THEREFORE, in consideration of the covenants, conditions, contracts, and promises of the parties hereto, the DISTRICT and the COUNTY agree to supplement the Interlocal Contract approved June 14, 2018 as follows:

SECTION I - SCOPE OF PROJECT, shall be changed to read as follows:

This Interlocal Contract applies to design associated with the Owens Detention Basin, Collection & Outfall, now known as Jim McGaughey Detention Basin, Collection Basin and Outfall. The basic improvements shall consist of flood water facilities including pipes, channels, dikes, energy dissipators, channel structures, channel access, and other appurtenances as may be necessary to control floodwaters. The improvements shall be funded through DISTRICT funds as herein described. The Project is further identified and shown on the attached Exhibit "A."

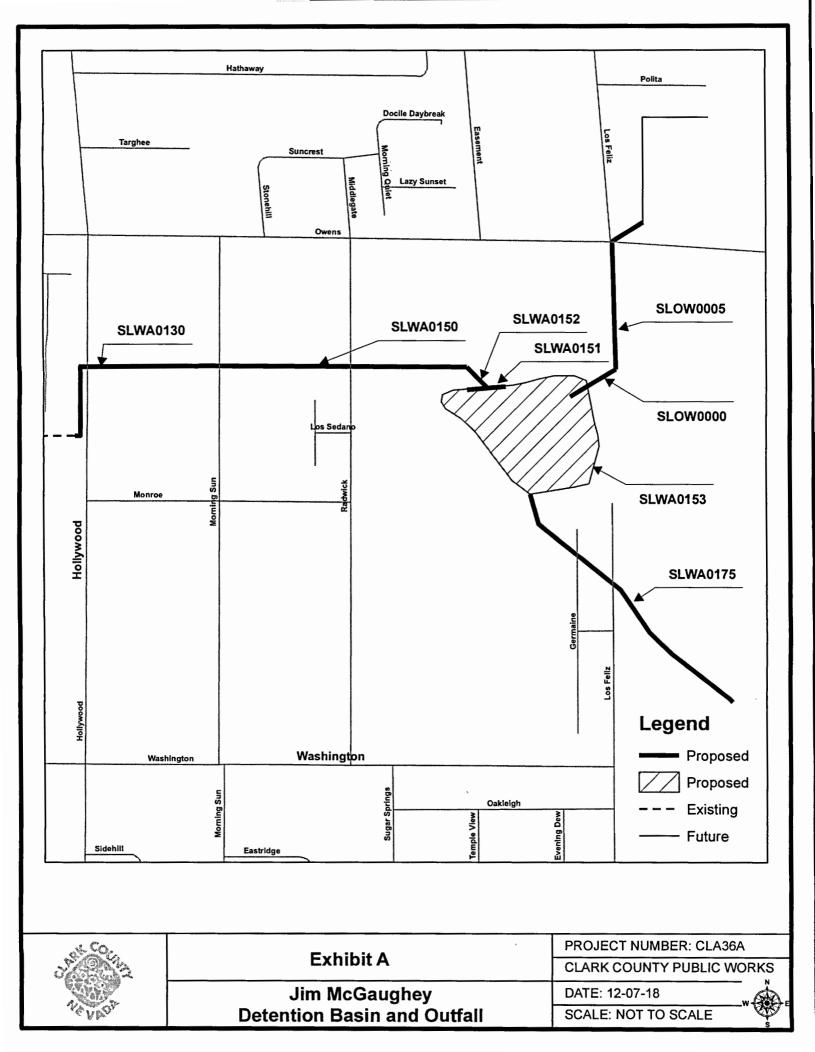
All other sections of the Interlocal Contract dated June 14, 2018 shall remain unchange	ed.
---	-----

Date of Commission Action:

CLARK COUNTY BOARD OF COMMISSIONERS

	Ву:
	STEVE SISOLAK Chairman
	Attest:
	LYNN MARIE GOYA County Clerk
******	**********
Date of District Action:	REGIONAL FLOOD CONTROL DISTRICT
	Ву:
	LAWRENCE L. BROWN, III, Chairman
	Attest:
	SHERRY ALLEN Secretary to the Board
	Approved as to Form:
	CHRISTOPHER FIGGINS
	Chief Deputy District Attorney

a.



CLARK COUNTY REGIONAL FLOOD CONTROL DISTRICT

AGENDA ITEM

SUBJECT:

PITTMAN NORTH DETENTION BASIN AND OUTFALL FIFTEENTH SUPPLEMENTAL INTERLOCAL CONTRACT – HEN16A01

RECOMMENDATION SUMMARY

STAFF:	Approve subject to approval of the Ten-Year Construction Program amendment item on this agenda.
TECHNICAL ADVISORY:	Approve subject to approval of the Ten-Year Construction Program amendment item on this agenda.
CITIZENS ADVISORY:	Approve subject to approval of the Ten-Year Construction Program amendment item on this agenda.

RFCD AGENDA ITEM #11 DATE: 01/10/19

Ţ

CLARK COUNTY REGIONAL FLOOD CONTROL DISTRICT AGENDA ITEM

SUBJECT:

PITTMAN NORTH DETENTION BASIN AND OUTFALL

PETITIONER: CITY OF HENDERSON

RECOMMENDATION OF PETITIONER: THAT THE REGIONAL FLOOD CONTROL DISTRICT APPROVE THE FIFTEENTH SUPPLEMENTAL INTERLOCAL CONTRACT FOR DESIGN TO INCREASE FUNDING FOR PITTMAN NORTH DETENTION BASIN AND OUTFALL – HEN16A01 (FOR POSSIBLE ACTION)

FISCAL IMPACT:

	Current Funding	Proposed Funding	Impact
Design Engineering	\$ 1,592,369.22	\$ 1,672,971.42	\$ 80,602.20
Right-of-Way	108,800.68	108,800.68	0.00
Environmental Mitigation	401,827.10	400,224.90	(1,602.20)
Other (CLOMR/LOMR)	59,927.00	63,927.00	4,000.00
Other (EAP, Dam Permit)	<u> </u>	18,590.00	0.00
Total	\$ 2,181,514.00	\$ 2,264,514.00	\$ 83,000.00

BACKGROUND:

The District entered into an Interlocal Contract with the City of Henderson on July 12, 2001 to fund design engineering, right-of-way and environmental mitigation for the Pittman North Detention Basin and Outfall (previously known as Southwest Pittman Detention Basin and Outfall). A First Supplemental Interlocal Contract dated October 10, 2002 increased funding, a Second Supplemental Interlocal Contract dated January 8, 2004 extended the project completion date, a Third Supplemental Interlocal Contract dated May 20, 2004 added a line item for a CLOMR and decreased funding, a Fourth Supplemental Interlocal Contract dated November 9, 2006 increased funding, a Sixth Supplemental Interlocal Contract dated November 9, 2006 increased funding, a Sixth Supplemental Interlocal Contract dated December 8, 2011 increased funding and extended the project completion date, a Seventh Supplemental Interlocal Contract dated December 8, 2011 increased funding and extended the project completion date for continued monitoring of ongoing mining activities approved through February 2015, and an Eighth Supplemental Interlocal Contract dated October 10, 2013 increased funding and extended the project completion date. The Ninth Supplemental Interlocal Contract dated March 13, 2014 increased funding to address shortfalls in the funding categories. The Ninth Supplemental Interlocal Contract

TAC AGENDA	RFCD AGENDA
ITEM # 10	ITEM # 11
Date: 12/20/18	Date: 01/10/19
CAC AGENDA	· · · · · · · · · · · · · · · · · · ·
ITEM # 10	
Date: 12/20/18	

also added ID miles PTNO 0190 and PTNO 0195 to the scope to include the design of an inlet structure and bridge, and of a riprap levee along Volunteer Road, respectively. The Tenth Supplemental Interlocal Contract dated September 11, 2014 added the channel from St. Rose Parkway to Starr Avenue, ID mile PTWA 0884, to the design engineering scope of work and increased funding for design engineering. The Eleventh Supplemental Interlocal Contract dated March 12, 2015 increased funding for completing the construction documents for PTWA 0884 for construction phase services and extended the project completion date. The Twelfth Supplemental Interlocal Contract dated April 14, 2016 increased funding required to perform desert tortoise monitoring and protection services required during the animals' active season.

The Thirteenth Supplemental Interlocal Contract dated December 8, 2016 increased funding for design engineering and CLOMR/LOMR. The Fourteenth Supplemental Interlocal Contract dated October 11, 2018 extended the project completion date.

This Fifteenth Supplemental Interlocal Contract will increase the design engineering category to account for consultant and City expenditures to address construction support and ongoing project management related to changes in the design to the detention basin and outfall, account for increased FEMA application and review fees, and reallocate funds in the environmental category to the design engineering category.

Respectfully submitted,

DocuSigned by: Edward Meguin

Edward McGuire, P.E. Director of Public Works City of Henderson

TAC AGENDA	RFCD AGENDA
ITEM # 10	ITEM # 11
Date: 12/20/18	Date: 01/10/19
CAC AGENDA ITEM #10 Date: 12/20/18	

Staff Discussion:

Date: 12/10/18

PITTMAN NORTH DETENTION BASIN AND OUTFALL FIFTEENTH SUPPLEMENTAL INTERLOCAL CONTRACT – HEN16A01

The City of Henderson has submitted a request to approve a fifteenth supplemental interlocal contract for design engineering, right-of-way, environmental mitigation, CLOMR/LOMR and a EAP/dam permit to increase funding in the amount of \$83,000.00 for the Pittman North Detention Basin and Outfall project.

This request will increase the design engineering category to account for consultant and City expenditures to address construction support and ongoing project management related to changes in the design to the detention basin and outfall, account for increased FEMA application and review fees, and reallocate funds in the environmental category to the design engineering category.

District funding will be provided as follows:

	Current Funding	Increase/Decrease	Proposed Funding
Design Engineering	\$1,592,369.22	\$80,602.20	\$1,672,971.42
Right-of-Way	\$ 108,800.68	\$ 0.00	\$ 108,800.68
Environmental Mitigation	\$ 401,827.10	(\$1,602.20)	\$ 400,224.90
CLOMR/LOMR	\$ 59,927.00	\$ 4,000.00	\$ 63,927.00
EAP, Dam Permit	\$ 18,590.00	\$ 0.00	\$ 18,590.00
Total ILC Value	\$2,181,514.00	\$83,000.00	\$2,264,514.00

The District Attorney has reviewed the contract.

Staff Recommendation:

Approve subject to approval of the Ten-Year Construction Program Amendment item on this agenda.

Discussion by Technical Advisory Committee: AGENDA #10 Date: 12/20/18

Recommendation:

Approve subject to approval of the Ten-Year Construction Program Amendment item on this agenda.

Discussion by Citizens Advisory Committee:	AGENDA
	#10 Date: 12/20/18

Recommendation:

Approve subject to approval of the Ten-Year Construction Program Amendment item on this agenda.

011019 HEN16A-ilc15-aid

FIFTEENTH SUPPLEMENTAL INTERLOCAL CONTRACT

PITTMAN NORTH DETENTION BASIN AND OUTFALL (formerly known as Southwest Pittman Detention Basin and Outfall)

THIS FIFTEENTH SUPPLEMENTAL INTERLOCAL CONTRACT made and entered into as of this _____ day of ______, 2019, by and between the Clark County Regional Flood Control District, hereinafter referred to as "DISTRICT" and the City of Henderson, hereinafter referred to as "CITY."

WITNESSETH

WHEREAS, pursuant to Chapter 543 of the Nevada Revised Statutes, the DISTRICT may approve a project to design and construct flood control improvements, and;

WHEREAS, the flood control improvements proposed herein are generally the same as those identified in the 2013 Master Plan Update as Structure No.'s PTNO 0140, 0155, 0180, 0181, 0182, 0190, 0195, and PTWA 0884, hereinafter referred to as "PROJECT"; and

WHEREAS, the PROJECT is identified and shown on the attached Exhibit "A"; and

WHEREAS, the PROJECT has been approved by the DISTRICT on its annual Ten Year Construction Program; and

WHEREAS, the PROJECT has regional flood control significance and is located in the same hydrographic area as the CITY and the COUNTY OF CLARK; and

WHEREAS, an Interlocal Contract dated July 12, 2001, a First Supplemental Interlocal Contract dated October 10, 2002, a Second Supplemental Interlocal Contract dated January 8, 2004, a Third Supplemental Interlocal Contract dated May 20, 2004, a Fourth Supplemental Interlocal Contract dated April 14, 2005, a Fifth Supplemental Interlocal Contract dated November 9, 2006, a Sixth Supplemental Interlocal Contract dated November 10, 2010, a Seventh Supplemental Interlocal

Contract dated December 8, 2011, an Eighth Supplemental Interlocal Contract dated October 10, 2013, a Ninth Supplemental Interlocal Contract dated March 13, 2014, a Tenth Supplemental Interlocal Contract dated September 11, 2014, an Eleventh Supplemental Interlocal Contract dated March 12, 2015, a Twelfth Supplemental Interlocal Contract dated April 14, 2016, a Thirteenth Supplemental Interlocal Contract dated December 8, 2016 and a Fourteenth Supplemental Interlocal Contract dated October 11, 2018 were entered into between the DISTRICT and the CITY for design of the Pittman North Detention Basin and Outfall; and

WHEREAS, the CITY wishes to increase funding for the project;

NOW, THEREFORE, in consideration of the covenants, conditions, contracts, and promises of the parties hereto, the DISTRICT and the CITY agree to the following:

SECTION II - PROJECT COSTS shall be deleted and replaced with the following:

The DISTRICT agrees to fund project costs within the limits specified below:

- 1. The engineering and design shall not exceed \$1,672,971.42.
- 2. Right-of-Way costs shall not exceed \$108,800.68.
- 3. Environmental costs shall not exceed \$400,224.90.
- 4. Other/(CLOMR/LOMR) costs shall not exceed \$63,927.00.
- 5. Other/(EAP/Dam Permit) costs shall not exceed \$18,590.00.
- 6. The total cost of this Contract shall not exceed \$2,264,514.00 which includes all the items described in the paragraphs above.
- 7. If at any time during the term of this contract the entity determines that a portion of the funds provided pursuant to this Contract will not be needed for the project, then the entity will notify the District in writing of the amount of funds that are not

anticipated to be used for the project. Upon receipt of said notification the District's obligation to pay the maximum amount set forth herein will automatically be reduced by the amount specified in the notification.

- 8. A written request must be made to the DISTRICT and approved by the Board to reallocate funds between phases of the project. No other approval by the Lead Entity is required.
- 9. A written request must be made to the DISTRICT and a Supplemental Interlocal Contract approved by the Board to increase the total cost of the contract noted above prior to payment of any additional funds.

The remainder of the original Interlocal Contract dated July 12, 2001, and Supplemental Interlocal Contracts dated October 10, 2002; January 8, 2004; May 20, 2004; April 14, 2005; November 9, 2006; November 10, 2010; December 8, 2011; October 10, 2013, March 13, 2014, September 11, 2014, March 12, 2015, April 14, 2016, December 8, 2016 and October 11, 2018 shall remain unchanged.

///

///

///

///

IN WITNESS WHEREOF, this Fifteenth Supplemental Interlocal Contract is hereby executed

as of the date first set forth above.

Date of District Action:

ATTEST:

REGIONAL FLOOD CONTROL DISTRICT

BY:_

LAWRENCE L. BROWN III, Chairman

SHERRY ALLEN, Secretary to the Board

Approved as to Form:

BY:__

Date of Council Action:

CITY OF HENDERSON

Richard A. Derrick, City Manager/CEO

ATTEST:

Approved as to Form:

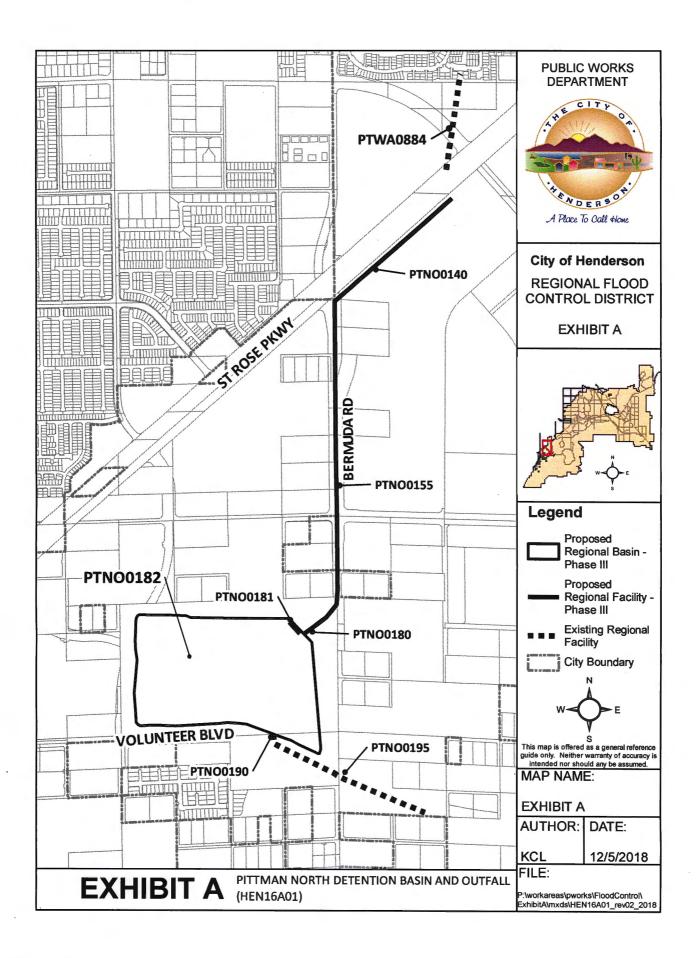
Sabrina Mercadante, MMC, City Clerk

Approved as to Funding:

Jim McIntosh Finance Director Chief Financial Officer Nicholas G. Vaskov, City Attorney

Approved as to Content:

Edward McGuire Director of Public Works



CLARK COUNTY REGIONAL FLOOD CONTROL DISTRICT

AGENDA ITEM

SUBJECT:

ADOPT THE MASTER PLAN UPDATE FOR THE LAS VEGAS VALLEY

THIS IS A PUBLIC HEARING

RECOMMENDATION SUMMARY

STAFF:

Adopt the Master Plan Update of the Las Vegas Valley as an amendment to the Master Plan and find that the MPU is the most cost effective structural and regulatory means for correcting existing problems of flooding within the area and dealing with the probable effects of future development. The MPU will not become effective until it is adopted by Clark County and the cities of Las Vegas, North Las Vegas and Henderson.

TECHNICAL ADVISORY: Follow staff recommendation.

CITIZENS ADVISORY:

Follow staff recommendation.

RFCD AGENDA ITEM #12 DATE: 01/10/19

CLARK COUNTY REGIONAL FLOOD CONTROL DISTRICT AGENDA ITEM

SUBJECT:

MASTER PLAN UPDATE (MPU) FOR THE LAS VEGAS VALLEY

PETITIONER:

STEVEN C. PARRISH, P.E., GENERAL MANAGER/CHIEF ENGINEER

RECOMMENDATION OF PETITIONER:

THAT THE BOARD ADOPT THE FLOOD CONTROL MASTER PLAN UPDATE FOR THE LAS VEGAS VALLEY AND FIND THAT THE MPU IS THE MOST COST EFFECTIVE STRUCTURAL AND REGULATORY MEANS FOR CORRECTING EXISTING PROBLEMS OF FLOODING WITHIN THE AREA AND DEALING WITH THE PROBABLE EFFECTS OF FUTURE DEVELOPMENT (FOR POSSIBLE ACTION)

FISCAL IMPACT:

None.

BACKGROUND:

NRS 543.596 requires that the Master Plan be updated every five years to add any new information relevant to the plan, to assess progress toward fulfillment of the plan during the five-year period, to identify any major obstacles to completion of the plan, and to recommend amendments to the Master Plan.

On September 8, 2016 the District contracted with Atkins North America Inc. to perform a Master Plan Update for the Las Vegas Valley (MPU). This update affects flood control facility planning in the Las Vegas Valley within the unincorporated areas of Clark County and the cities of Las Vegas, North Las Vegas and Henderson. This study was coordinated with representatives of the affected entities through regular progress meetings, correspondence, individual meetings and solicitation of draft review comments by the District and the consultant.

TAC AGENDA	RFCD AGENDA
ITEM #08	ITEM # 12
Date: 12/20/18	Date: 01/10/19
CAC AGENDA	
ITEM #08	
Date: 12/20/18	

The recommended plan of facilities remaining to be constructed in the Las Vegas Valley that are considered essential to the protection of existing developed areas (Category A Facilities) is estimated to cost \$2.09 billion. Another group of facilities (Category B Facilities) are intended to guide future development and to provide added capacity in areas already served to a high level by existing Master Plan Facilities. Category B Facilities have an estimated cost of \$1.03 billion.

The value of existing Master Plan Facilities is estimated to be \$4.47 billion. These facilities were either incorporated into the plan at the creation of the District and subsequent MPUs, constructed by District entities with sales tax revenues, or constructed with other public and private funding sources. The total value of existing MPU facilities presented in the 2013 MPU was estimated to be \$2.96 billion.

In accordance with NRS 543.597 a public notice has been issued to alert interested parties that a public hearing will be held to consider adoption of the 2018 "Flood Control Master Plan Update of the Las Vegas Valley" as an amendment to the Master Plan. Upon finding that the MPU is the most cost effective structural and regulatory means for correcting existing problems of flooding within the area and dealing with the probable effects of future development (NRS 543.590) the MPU will be adopted by the Board. The MPU will not become effective until it is adopted by Clark County and the cities of Las Vegas, North Las Vegas and Henderson.

The updated estimated cost to complete the facilities remaining on the recommended plan for the Las Vegas Valley in the 2018 MPU is approximately \$3.12 billion. The total cost estimate presented in the September 2013 plan was \$2.58 billion. The total estimated costs have increased from the cost estimates provided in the 2013 MPU because of rising construction costs and additional facilities added to the plan since 2013.

TAC AGENDA	RFCD AGENDA
ITEM #08	ITEM # 12
Date: 12/20/18	Date: 01/10/19
CAC AGENDA	
ITEM #08	
Date: 12/20/18	

The following table shows the anticipated costs associated with the implementation of the master plan updated for 2018.

WATERSHED		2018							
		CATEGORY A PROPOSED		CATEGORY B* PROPOSED		Total Cost			
	(\$ x 1000)		(\$ x 1000)		(\$ x 1000)				
APEX	\$	76,029	\$	\$230,321	\$	306,350			
C1	\$	20,504	\$	\$9,234	\$	29,738			
CENTRAL	\$	520,535	\$	\$52,682	\$	573,217			
DUCK CREEK/BLUE DIAMOND	\$	309,044	\$	\$93,162	\$	402,206			
GOWAN	\$	132,163	\$	\$110,629	\$	242,792			
LOWER LAS VEGAS WASH	\$	40,639	\$	\$561	\$	41,200			
LOWER NORTHERN	\$	197,141	\$	\$123,235	\$	320,376			
PITTMAN	\$	144,761	\$	\$67,321	\$	212,082			
RANGE WASH	\$	290,537	\$	\$102,991	\$	393,528			
TROPICANA/FLAMINGO	\$	32,073	\$	\$61,510	\$	193,583			
UPPER NORTHERN	\$	227,887	\$	\$174,188	\$	402,075			
Total	\$	2,091,313	\$	\$1,025,834	\$	3,117,147			

Estimated Construction Cost of Proposed Facilities

*Cat B are assumed to be constructed by developers without public funds and upgrades to existing facilities with insufficient but already high capacity.

Respectfully submitted,

Steven C. Parrish, P.E. General Manager/Chief Engineer

TAC AGENDA	RFCD AGENDA
ITEM #08	ITEM # 12
Date: 12/20/18	Date: 01/10/19
CAC AGENDA	
ITEM #08	
Date: 12/20/18	

122018 MPU LVV 2018 item

Staff Discussion:

Date: 12/10/18

MASTER PLAN UPDATE (MPU) FOR THE LAS VEGAS VALLEY

NRS 543.596 requires that the Master Plan be updated every five years to add any new information relevant to the plan, to assess progress toward fulfillment of the plan during the five-year period, to identify any major obstacles to completion of the plan, and to recommend amendments to the Master Plan.

The recommended plan of facilities remaining to be constructed in the Las Vegas Valley that are considered essential to the protection of existing developed areas (Category A Facilities) is estimated to cost \$2.09 billion. Another group of facilities (Category B Facilities) are intended to guide future development and to provide added capacity in areas already served to a high level by existing Master Plan Facilities. Category B Facilities have an estimated cost of \$1.03 billion.

The value of existing Master Plan Facilities is estimated to be \$4.47 billion. These facilities were either incorporated into the plan at the creation of the District and subsequent MPUs, constructed by District entities with sales tax revenues, or constructed with other public and private funding sources. The total value of existing MPU facilities presented in the 2013 MPU was estimated to be \$2.96 billion.

In accordance with NRS 543.597 a public notice has been issued to alert interested parties that a public hearing will be held to consider adoption of the 2018 "Flood Control Master Plan Update of the Las Vegas Valley" as an amendment to the Master Plan. Upon finding that the MPU is the most cost effective structural and regulatory means for correcting existing problems of flooding within the area and dealing with the probable effects of future development (NRS 543.590) the MPU will be adopted by the Board. The MPU will not become effective until it is adopted by Clark County and the cities of Las Vegas, North Las Vegas and Henderson.

The updated estimated cost to complete the facilities remaining on the recommended plan for the Las Vegas Valley in the 2018 MPU is approximately \$3.12 billion. The total cost estimate presented in the September 2013 plan was \$2.58 billion. The total estimated costs have increased from the cost estimates provided in the 2013 MPU because of rising construction costs and additional facilities added to the plan since 2013.

A copy of the Executive Summary is included in the backup.

Staff Recommendation:

Adopt the Master Plan Update of the Las Vegas Valley as an amendment to the Master Plan and find that the MPU is the most cost effective structural and regulatory means for correcting existing problems of flooding within the area and dealing with the probable effects of future development. The MPU will not become effective until it is adopted by Clark County and the cities of Las Vegas, North Las Vegas and Henderson.

Discussion by Technical Advisory Committee:	AGENDA #08 Date: 12/20/18			
Recommendation:				
Follow staff recommendation.				
Discussion by Citizens Advisory Committee:	AGENDA #08 Date: 12/20/18			
Recommendation:	9707			
Follow staff recommendation.				

011019 MPU LVV-aid





2018 Las Vegas Valley Flood Control Master Plan Update FINAL REPORT

Clark County Regional Flood Control District

December 2018

Acknowledgments

2018 LAS VEGAS VALLEY FLOOD CONTROL MASTER PLAN UPDATE Clark County Regional Flood Control District

December 2018

Prepared for Clark County Regional Flood Control District 600 S. Grand Central Pkwy Suite 300 Las Vegas, NV 89106-4511



Prepared by ATKINS, a member of SNC Lavalin 2270 Corporate Circle Suite 200 Henderson, NV 89074-6382



ATKINS



Board of Directors

Larry Brown, Clark County – Chairman Debra March, City of Henderson – Vice-Chairman Dave Ballweg, City of Mesquite Chris Giunchigliani, Clark County Lois Tarkanian, City of Las Vegas John Lee, City of North Las Vegas Carolyn Goodman, City of Las Vegas Rod Woodbury, City of Boulder City

Chief Engineer/General Manager Steven C. Parrish, PE

*Preparation of the Master Plan Update Report would not have been possible without the cooperation of numerous individuals in the public and private sectors in the Las Vegas Valley.

*Atkins would like to acknowledge the ongoing review and direction provided by the Local Entity Advisory Committee for this project.

Clark County Regional

Flood Control District Andrew Trelease Todd Myers Abigail Mayrena Brian Rowley John Tennert Ching Wang Debra Yamachika Ed Demars Michael Todd Lillie Collins

City of Las Vegas Peter Jackson Oh Sang Kwon Jeremy Leavitt

City of Henderson Al Jankowiak Doug Bergstrom

City of North Las Vegas Quang Phan Dan Le

Clark County Public Works Joe Yatson Layne Weber Patrick Robinson Brian Churchill ATKINS, a member of SNC Lavalin, in association with Louis Berger Group

Project Director/Principal Harshal Desai

Project Manager Matt Wilkinson

Lead Engineers

Manogya Khanal Jeff Douglas Rachael Dennis Emily Thornley

Engineering Analysis

Justin Relitz Raul Valdez Jill Reilly Mike Warnick Vance Skidmore Molly Anderson Drew McInnis

GIS Ty Summerville Vilasini Shrinivasan





Executive Summary

In response to severe flooding problems in Clark County, the Nevada Legislature authorized the creation of the Clark County Regional Flood Control District (RFCD) in 1985. Among other activities, the RFCD is responsible for developing and implementing a comprehensive flood control master plan to alleviate flooding within Clark County. Starting with the original flood control master plan in 1986 that encompassed the entire county, the RFCD has reviewed and updated flood control master plans at least every five years in accordance with Nevada Revised Statute (NRS) 543.596. The 2018 Las Vegas Valley Flood Control Master Plan Update (MPU) is one of those updates. Master Plan Updates for Las Vegas Valley were prepared and adopted in 1991, 1997, 2002, 2008, and 2013.¹ The purpose of the update is to add any new relevant information, to assess progress towards fulfillment of the Master Plan, to identify obstacles in completing the Plan, and to recommend changes resulting from growth and development. The 2018 MPU has been developed to satisfy these requirements.

The study area for Las Vegas Valley MPU is 1,637 square miles and is divided into eleven hydrographic planning areas or watersheds to facilitate the implementation of the flood control plan. Each watershed is analyzed using consistent criteria and methodology. The 2018 MPU and previous MPUs are based on assumptions about future growth and development in Las Vegas Valley to represent the ultimate hydrologic condition and to aid in the planning of future flood control facilities. The ultimate hydrologic condition uses land use data that represents the full "build out" condition. To facilitate the use of this condition, an Ultimate Development Boundary (UDB) was generated for the Las Vegas Valley that factors in the mountainous terrain that surrounds the Valley and the locations of protected lands. Future land use and existing soil data are used in conjunction with the 100-year frequency flood event to develop hydrologic models that establish peak flow rates and flow volumes for drainage corridors. These peak flow rates and flow volumes are then used to analyze the flood control system to identify deficiencies in the existing flood control plan. The final flood control facility plan is then recommended to mitigate these identified deficiencies.

The 2018 MPU serves as a planning tool for implementation of the flood control system in Las Vegas Valley and the planning of future flood control facilities. The flood control system identified and described in this MPU may be subject to further amendments and revisions in the future as more detailed analyses are completed for facilities during pre-design, design, and other activities that may warrant modification of the flood control plan. The hydrologic analyses developed with the 2018 MPU are intended to aid in the planning of the flood control system in the Las Vegas Valley. Therefore, more detailed hydrologic analyses should be completed during the design phase of flood control facilities.

¹ The 2013 MPU updated cost information and incorporated any facilities that were constructed or any Master Plan Amendments/Changes since the 2008 MPU. However, new hydrologic analysis was not performed with the 2013 MPU.

The 2018 MPU was developed in close coordination with RFCD staff and representatives of four local entities: City of North Las Vegas, City of Las Vegas, City of Henderson and Clark County Public Works. Many progress meetings were held, and representatives of these agencies were informed of project progress and given the opportunity to provide input. These agencies were also provided with the opportunity to review and comment on the information collected and developed for the master plan, which included information on the major master plan tasks such as data collection, hydrology, and facility planning. Representatives of the agencies reviewed the master plan information, and their comments and assistance toward development of the 2018 MPU are greatly appreciated.

Modifications made to the flood control plan during development of this 2018 MPU are based on the following:

- Identification of flood control facilities constructed after the 2013 MPU
- Modifications made, through Master Plan Amendments, to the flood control plan after the 2008 MPU
- Updates to UDB, drought ordinance methodology and land use data
- Incorporation of the 2014 National Resources Conservation Service (NRCS) soils data
- Updates to the hydrologic methodology
- Revisions to watershed and subbasin boundaries
- Updates to hydrologic models that reflect changes in the watershed that have occurred since the 2008 MPU was completed
- Revisions to facility sizes and alignments due to changes in flow rates and volumes generated from the updated hydrologic models
- Addition of new facilities where deemed necessary to better address flood hazards

The 2018 MPU is based on current information available during its development in late 2016, 2017, and early 2018. The resulting plan should be viewed as a living document capable of being adjusted in response to changing conditions and priorities.

Key enhancements and updates that were made in the 2018 MPU include:

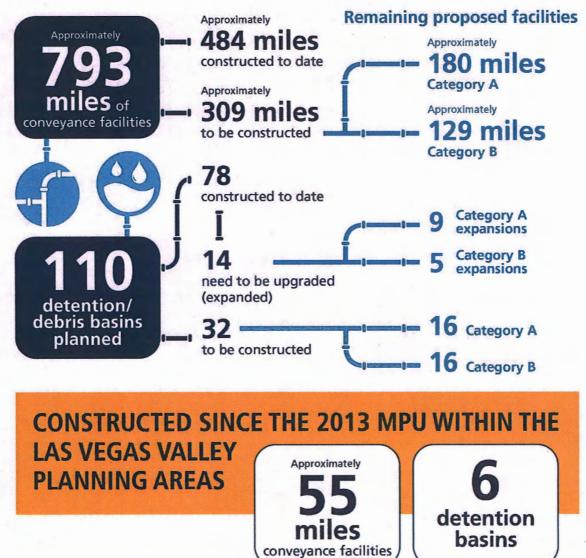
- Employed GIS-based master planning approach by developing and using a multi-user, spatial GIS database that served as a foundation for all aspects of MPU development and presentation such as data collection, hydrology, facility planning, cost estimation, quality assurance/control and report creation.
- Development of GIS-based curve number tool which utilizes a subbasin layer, land use layer and soils layer to automatically calculate curve numbers for each subbasin.
- Updates to the hydrologic methodology: revisions were made to the hydrologic parameters such as percent impervious, open space distribution, land use and soils data. The details of the updates are included in Chapter 2 of this report.



- Development of a GIS-based facility sizing tool that computes facility conveyance capacity and proposed sizes.
- Updated the Cost Estimation Tool to include:
 - Unit costs equations based on recent construction bid tabulations.
 - Development of a GIS-based Cost Estimation Tool that that computes costs.
- Developed Watershed Maps (W-Maps) to replace the H-Maps. W-Maps include land use, subbasin delineations, concentration points with peak flow rates, flow arrows, soils data and aerial imagery. W-Maps and F-Maps are provided digitally as a dynamic PDF which allows users to turn layers or labels on or off as they please.
- Utilized an ESRI tool called Production Mapping to facilitate the generation of facility inventory tables that accompany the F-Maps.

Below is a summary of the existing and proposed conveyance facilities and detention basins for the 2018 MPU.

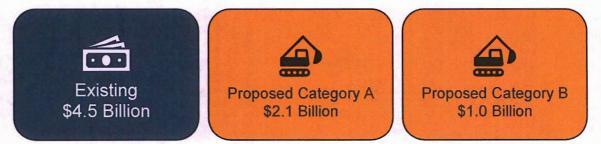
LAS VEGAS VALLEY PLANNING AREAS IN THE 2018 MPU INCLUDE:



- 1. Total length for facilities does not include floodways, natural washes, or existing facilities that are planned to be replaced
- 2. Category A Given priority for RFCD funding over Category B.
- Category B Primarily located in undeveloped areas to protect land or eventually replace an existing facility which provides a high level of flood protection but cannot convey the entire 100-year peak flow.

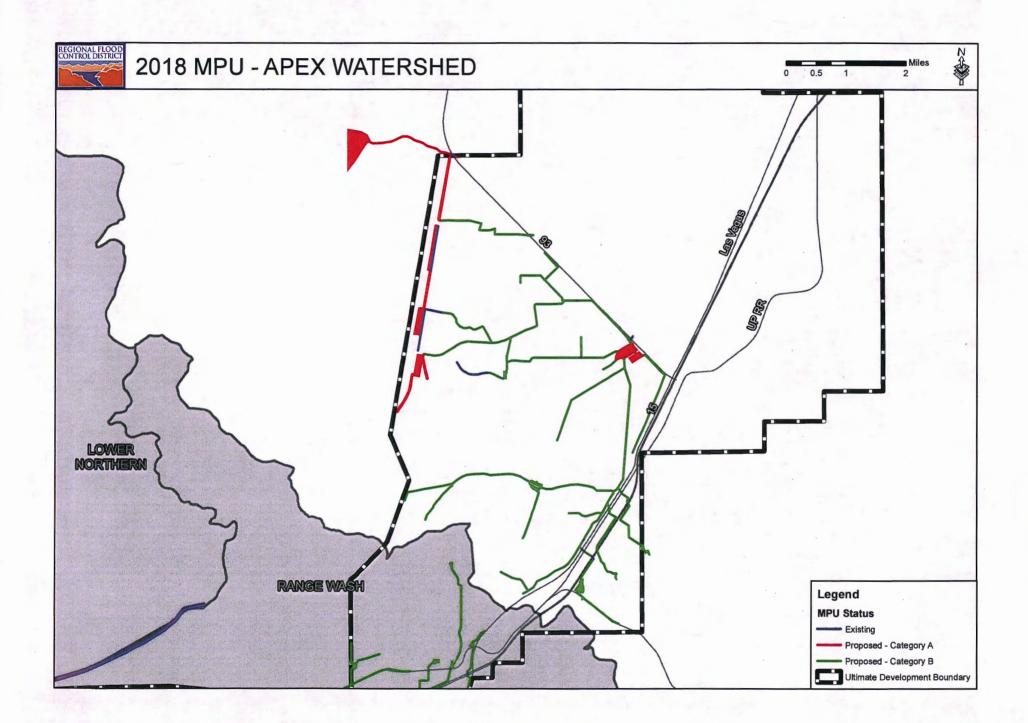
Category A proposed facilities are given priority for RFCD funding over Category B facilities. Category A facilities are considered essential for the protection of existing development and constitute around 58 percent of all proposed facilities. Category B facilities are either located in undeveloped areas and primarily protect undeveloped land (that is planned to be developed in the future) or they will eventually replace an existing facility which provides a high level of flood protection but cannot convey the entire 100-year peak flow. Category B facilities associated with future development are not expected to require public funds for implementation.

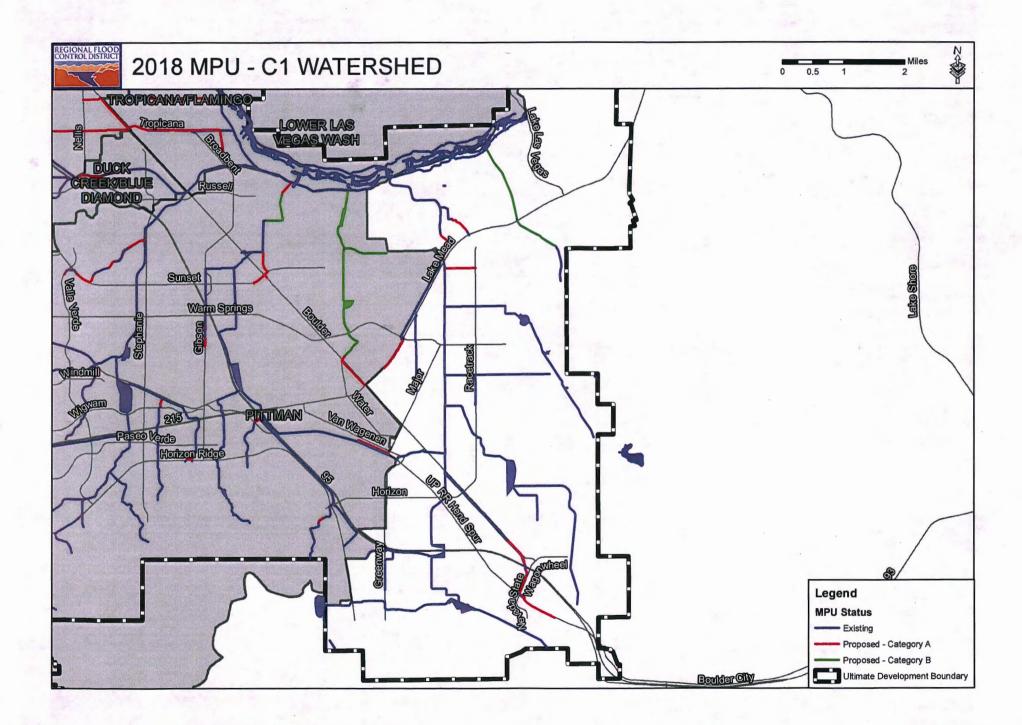
The estimated value of all existing regional flood control facilities in the Las Vegas Valley and the estimated construction costs of proposed Category A and B facilities are shown below.

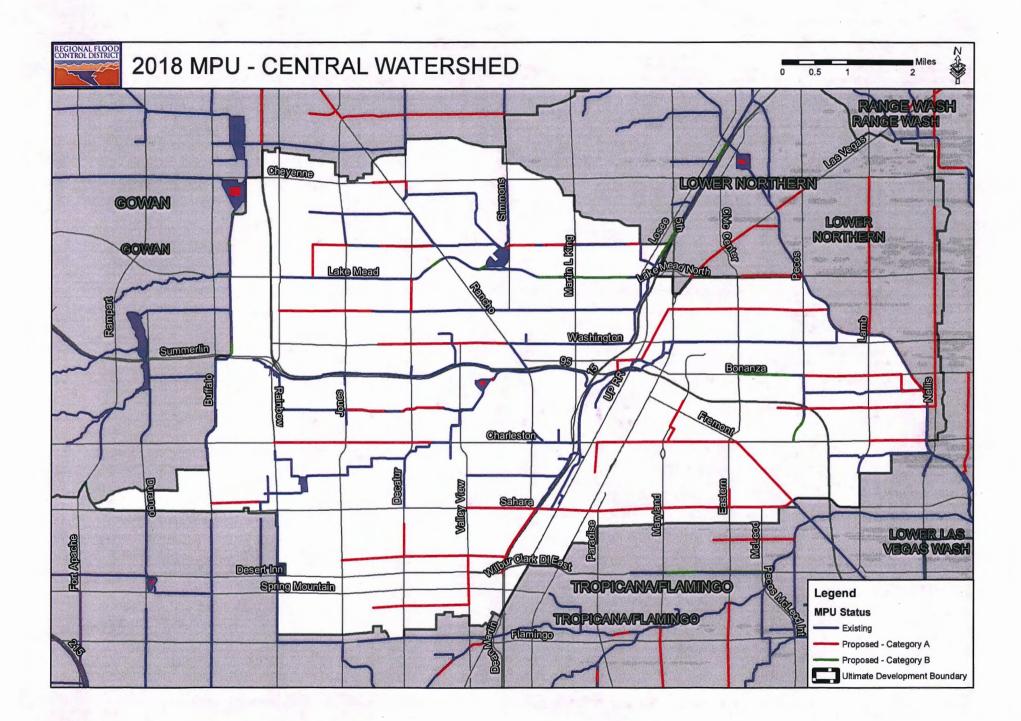


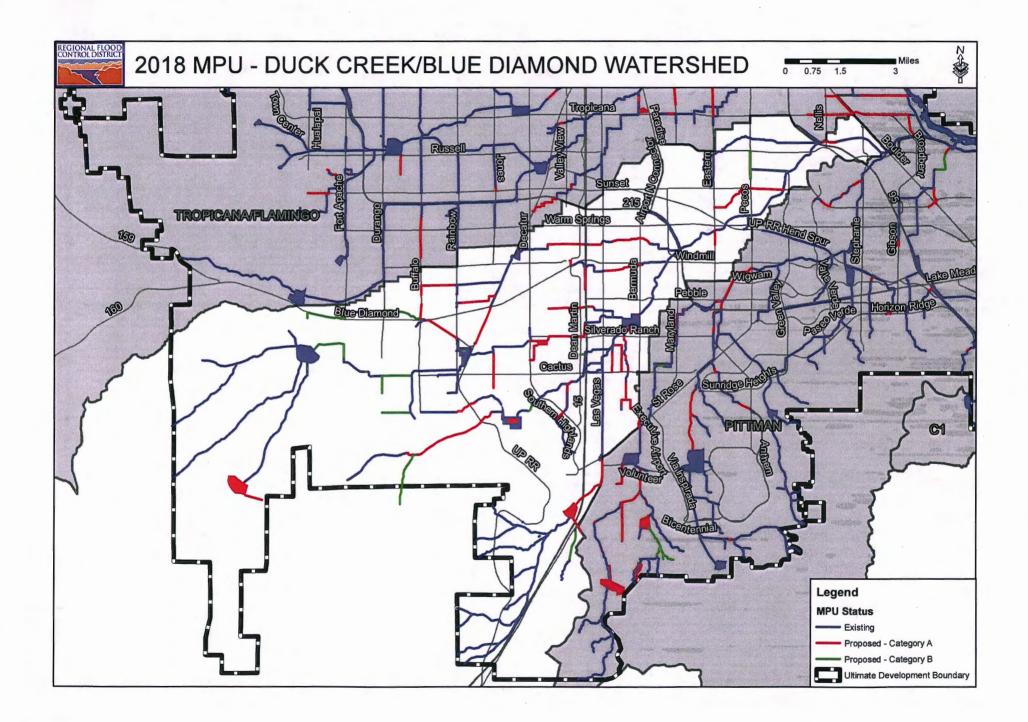
The total estimated construction cost of Category A and Category B proposed facilities has increased from that estimated in the 2013 MPU by \$537 million and can be attributed to both the rising construction costs and modifications made to the flood control facility plan (see **Section 2.6** for more detailed information). The total estimated value of existing flood control assets has increased from that estimated in the 2013 MPU by \$1.5 billion.

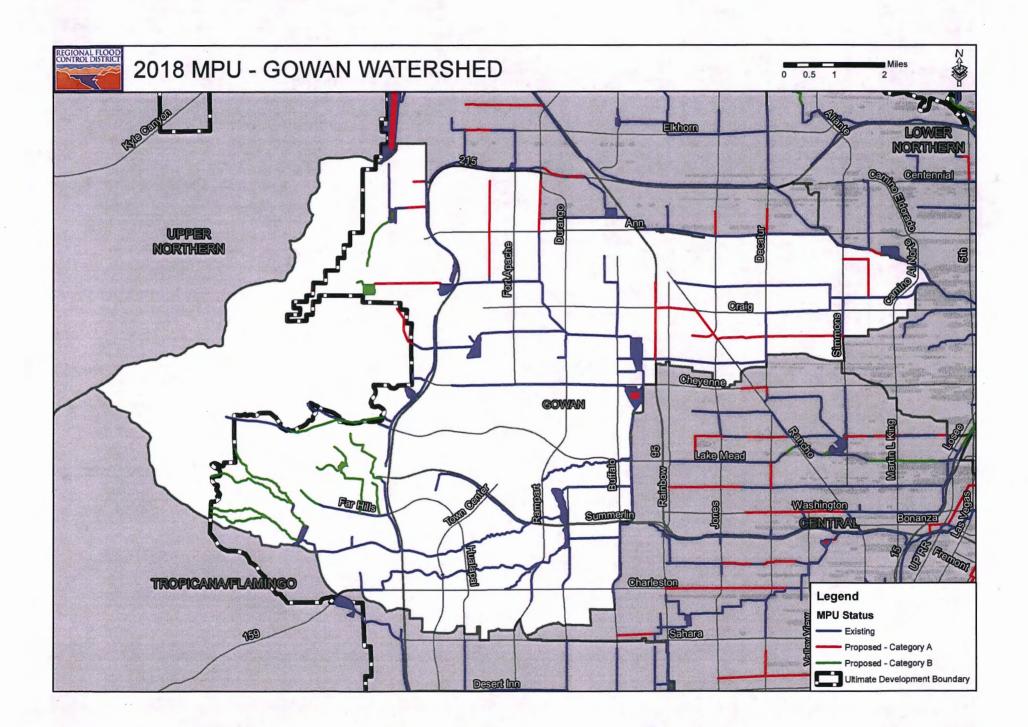
	EXISTING	CATEGORY A PROPOSED				CATEGORY B PROPOSED				
		Design &	Right-of-	Constructi	State of the	Design &	Right-of-	Constructi		
WATERSHED	Total Cost	Admin	Way	on	Total Cost	Admin	Way	on	Total Cost	
		Cost	Cost	Cost		Cost	Cost	Cost		
	(\$ x 1000)	(\$ x 1000)	(\$ x 1000)	(\$ x 1000)	(\$ x 1000)	(\$ x 1000)	(\$ x 1000)	(\$ x 1000)	(\$ x 1000)	
APEX	\$10,557	\$11,156	\$8,925	\$55,947	\$76,029	\$33,725	\$26,980	\$169,616	\$230,321	
C1	\$199,673	\$2,958	\$2,366	\$15,180	\$20,504	\$1,358	\$1,086	\$6,790	\$9,234	
CENTRAL	\$570,388	\$76,549	\$61,239	\$382,746	\$520,535	\$7,747	\$6,198	\$38,737	\$52,682	
DUCK CREEK/BLUE DIAMOND	\$489,457	\$45,448	\$36,358	\$227,238	\$309,044	\$13,700	\$10,960	\$68,501	\$93,162	
GOWAN	\$447,692	\$19,436	\$15,549	\$97,179	\$132,163	\$16,269	\$13,015	\$81,345	\$110,629	
LOWER LAS VEGAS WASH	\$200,657	\$5,906	\$4,725	\$30,008	\$40,639	\$82	\$66	\$412	\$561	
LOWER NORTHERN	\$420,935	\$28,991	\$23,193	\$144,957	\$197,141	\$18,075	\$14,460	\$90,699	\$123,235	
PITTMAN	\$627,639	\$21,288	\$17,031	\$106,442	\$144,761	\$9,900	\$7,920	\$49,501	\$67,321	
RANGE WASH	\$198,388	\$42,696	\$34,157	\$213,692	\$290,537	\$15,102	\$12,082	\$75,807	\$102,991	
TROPICANA/FLAMINGO	\$903,607	\$19,375	\$15,500	\$97,199	\$132,073	\$9,046	\$7,236	\$45,228	\$61,510	
UPPER NORTHERN	\$398,527	\$33,513	\$26,810	\$167,564	\$227,887	\$25,486	\$20,389	\$128,314	\$174,188	
Total	\$4,467,520				\$2,091,313				\$1,025,834	

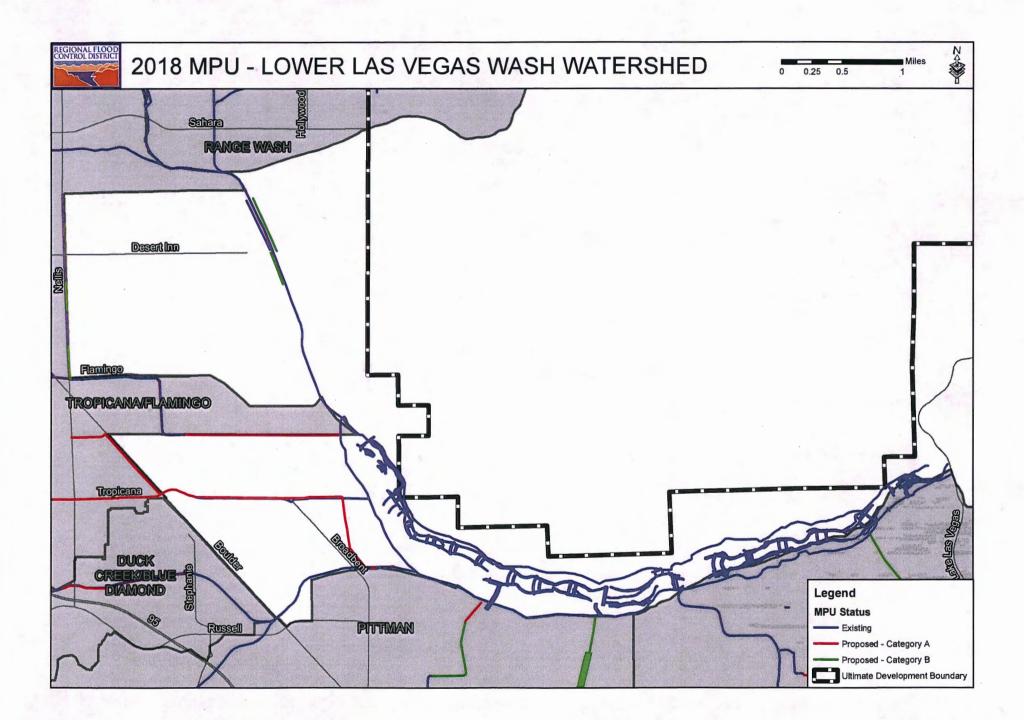


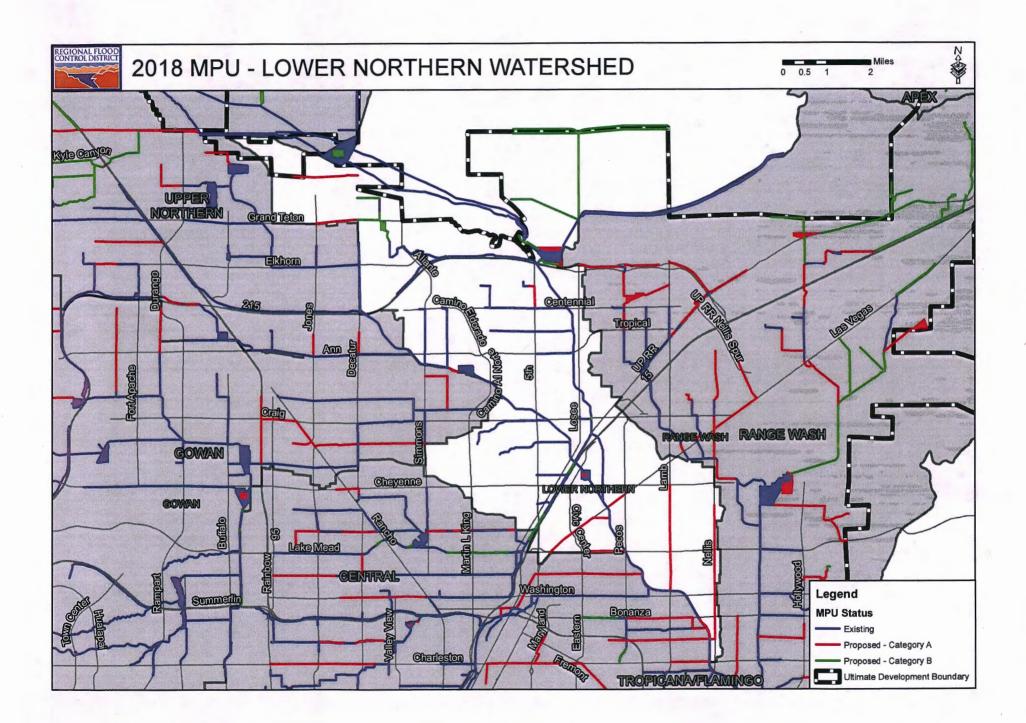


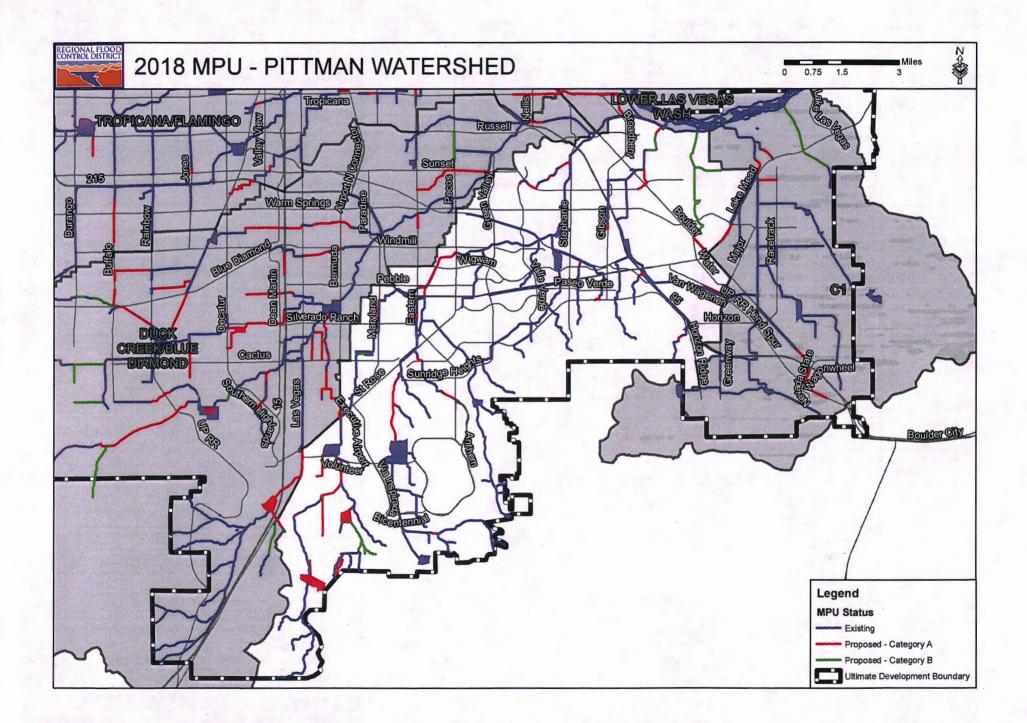


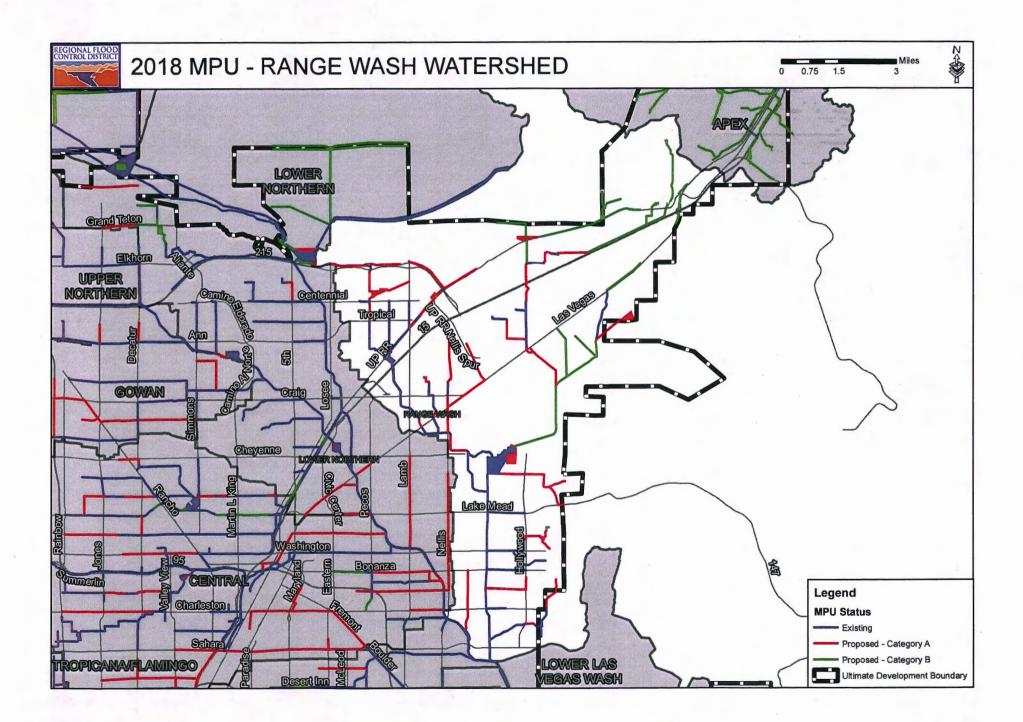


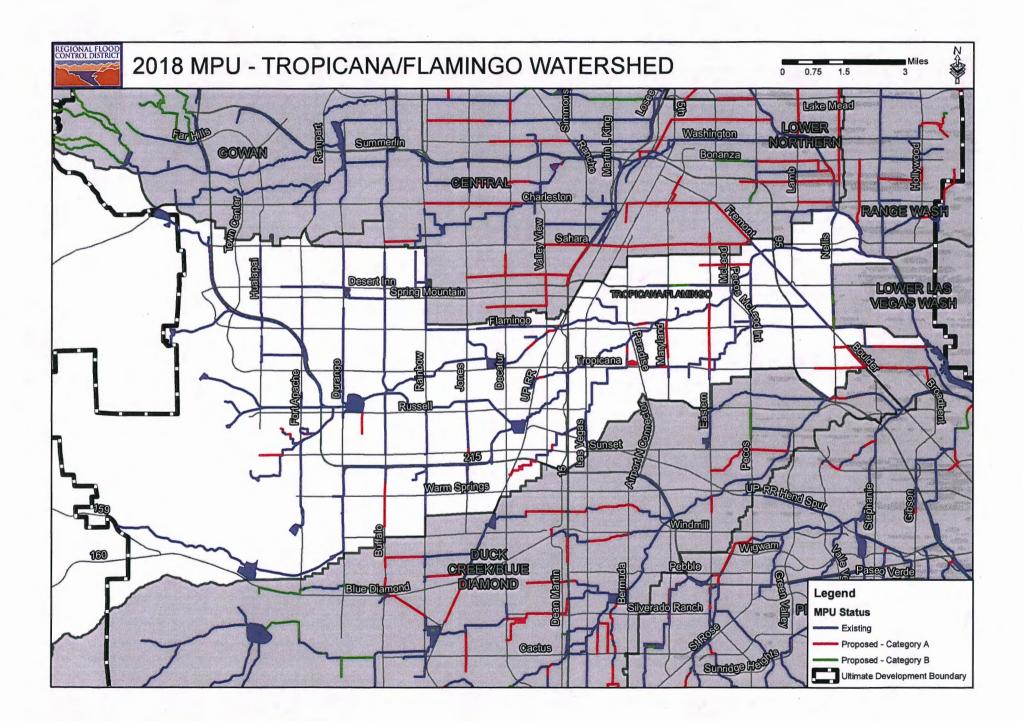


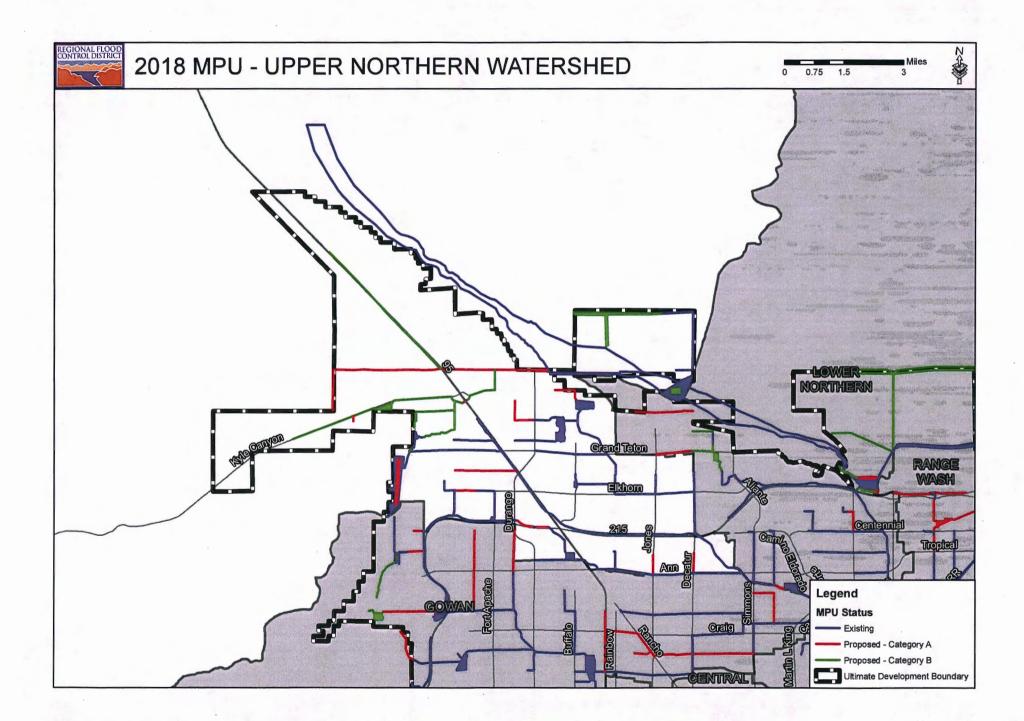












13. Comments By the General Public

A period devoted to comments by the general public about matters relevant to the Regional Flood Control District Board of Directors jurisdiction will be held. No vote may be taken on a matter not listed on the posted agenda. Comments will be limited to three minutes. Please step up to the speaker's podium, clearly state your name and address and please **spell** your last name for the record. If any member of the Regional Flood Control District Board of Directors wishes to extend the length of a presentation, this will be done by the Chairman, or the Regional Flood Control District Board of Directors by majority vote.

All comments by speakers should be relevant to the Regional Flood Control District Board of Directors action and jurisdiction.