

Vegetation Classification at Lake Mead National Recreation Area, Mojave National Preserve, Castle Mountains National Monument, and Death Valley National Park

Final Report (Revised with Cost Estimate)

Natural Resource Report NPS/MOJN/NRR—2020/2178





The production of this document cost \$1,053,454, including costs associated with data collection, processing, analysis, and subsequent authoring, editing, and publication.

ON THIS PAGE

From top left, clockwise: Pinus monophylla - (Juniperus osteosperma) / Shrub Understory Woodland Alliance in Death Valley National Park (DEVA), Hymenoclea salsola - Bebbia juncea Desert Wash Alliance in DEVA, Ephedra spp. - Leymus salinus - Eriogonum corymbosum Badlands Cold Desert Sparse Vegetation Alliance in Lake Mead National Recreation Area, and Panicum urvilleanum and Pleuraphis rigida grassland associations in Mojave National Preserve. Photographs courtesy of Julie M. Evens.

ON THE COVER

Overview landscape of the Mojave Desert ecosystem, Mojave National Preserve. Photograph courtesy of Julie M. Evens.

Vegetation Classification at Lake Mead National Recreation Area, Mojave National Preserve, Castle Mountains National Monument, and Death Valley National Park

Final Report (Revised with Cost Estimate)

Natural Resource Report NPS/MOJN/NRR—2020/2178

Julie M. Evens, Kendra G. Sikes, and Jaime S. Ratchford

California Native Plant Society 2707 K Street, Suite 1 Sacramento, CA 95816

October 2020

U.S. Department of the Interior National Park Service Natural Resource Stewardship and Science Fort Collins, Colorado The National Park Service, Natural Resource Stewardship and Science office in Fort Collins, Colorado, publishes a range of reports that address natural resource topics. These reports are of interest and applicability to a broad audience in the National Park Service and others in natural resource management, including scientists, conservation and environmental constituencies, and the public.

The Natural Resource Report Series is used to disseminate comprehensive information and analysis about natural resources and related topics concerning lands managed by the National Park Service. The series supports the advancement of science, informed decision-making, and the achievement of the National Park Service mission. The series also provides a forum for presenting more lengthy results that may not be accepted by publications with page limitations.

All manuscripts in the series receive the appropriate level of peer review to ensure that the information is scientifically credible, technically accurate, appropriately written for the intended audience, and designed and published in a professional manner.

This report received formal peer review by subject-matter experts who were not directly involved in the collection, analysis, or reporting of the data, and whose background and expertise put them on par technically and scientifically with the authors of the information.

Views, statements, findings, conclusions, recommendations, and data in this report do not necessarily reflect views and policies of the National Park Service, U.S. Department of the Interior. Mention of trade names or commercial products does not constitute endorsement or recommendation for use by the U.S. Government.

This report is available in digital format from the Mojave Desert Network Inventory and Monitoring website, the California Native Plant Society website, and the Natural Resource Publications

Management website. If you have difficulty accessing information in this publication, particularly if using assistive technology, please email irma@nps.gov.

Please cite this publication as:

Evens, J. M., K. G. Sikes, and J. S. Ratchford. 2020. Vegetation classification at Lake Mead National Recreation Area, Mojave National Preserve, Castle Mountains National Monument, and Death Valley National Park: Final report (Revised with Cost Estimate). Natural Resource Report NPS/MOJN/NRR—2020/2178. National Park Service, Fort Collins, Colorado. https://doi.org/10.36967/nrr-2279201.

Contents

	Page
Figures	iv
Tables	iv
Appendices	v
Executive Summary	vi
Acknowledgments	viii
Introduction	1
Geographic and Climatic Setting	3
Climate and Elevation	4
Geology and Soils	5
Flora	6
The National Vegetation Classification Standard	7
Methods	9
Timeline	9
Data Collection	9
Review of Existing Datasets	9
Collection of New Data	13
Data Analysis	18
General Classification Standards	18
Classification Analysis Procedures	18
Mapping Classification	21
Results and Discussion.	22
Literature Cited	51

Figures

Page
Figure 1. Boundaries (red lines) of the four national park units included in this study: Death Valley National Park, Mojave National Preserve, Castle Mountains National Monument, and Lake Mead National Recreation Area.
Figure 2. The biogeographical, ecological sections of the study area overlaid with the boundaries of the four national park units
Figure 3. Location of field surveys for the vegetation classification of LAKE
Figure 4. Location of field surveys for the vegetation classification of DEVA
Figure 5. Location of field surveys for the vegetation classification of MOJA
Figure 6. Ordination for the full set of classification samples, shown with USNVC Macrogroups and correlated environmental variables (r>0.16)
Figure 7. Ordination for a subset of classification samples, shown with USNVC Groups and correlated environmental variables ($r > 0.16$)
Tables
Page
Table 1. Summary of USNVC revised hierarchy levels and definitions for natural vegetation. 8
Table 2. List of legacy datasets used in the current MOJN I&M vegetation mapping project, arranged by date
Table 3. List of vegetation alliances, nested within the USNVC hierarchy, found at DEVA, LAKE, MOJA, and CAMO. 25
Table 4. Vegetation alliances at LAKE and Newberry Mountains, including the current and former USNVC alliance names 36
Table 5. Vegetation alliances at DEVA, MOJA, and CAMO, arranged by lifeform41

Appendices

Pa	age
Appendix A. Field Forms for New Vegetation Data (Phase 2)	\- 1
Appendix B. Locations for Vegetation Field Surveys Representing Riparian/Wash and Upland Alliances at Lake Mead National Recreation Area	3-1
Appendix C. Locations for Vegetation Field Surveys Representing Riparian/Wash and Upland Alliances at Death Valley National Park	C-1
Appendix D. Locations for Vegetation Field Surveys Representing Riparian/Wash and Upland Alliances at Mojave National Preserve and Castle Mountains National Monument)- 1
Appendix E. Plant taxa identified in the field surveys used for the DEVA, LAKE and MOJA vegetation classification	E-1
Appendix F. Select photographs of rare vegetation at DEVA, LAKE, MOJA, and CAMO F	F-1

Executive Summary

Vegetation inventory and mapping is a process to document the composition, distribution and abundance of vegetation types across the landscape. The National Park Service's (NPS) Inventory and Monitoring (I&M) program has determined vegetation inventory and mapping to be an important resource for parks; it is one of 12 baseline inventories of natural resources to be completed for all 270 national parks within the NPS I&M program. The Mojave Desert Network Inventory & Monitoring (MOJN I&M) began its process of vegetation inventory in 2009 for four park units as follows: Lake Mead National Recreation Area (LAKE), Mojave National Preserve (MOJA), Castle Mountains National Monument (CAMO), and Death Valley National Park (DEVA).

Mapping is a multi-step and multi-year process involving skills and interactions of several parties, including NPS, with a field ecology team, a classification team, and a mapping team. This process allows for compiling existing vegetation data, collecting new data to fill in gaps, and analyzing the data to develop a classification that then informs the mapping. The final products of this process include a vegetation classification, ecological descriptions and field keys of the vegetation types, and geospatial vegetation maps based on the classification. In this report, we present the narrative and results of the sampling and classification effort. In three other associated reports (Evens et al. 2020a, 2020b, 2020c) are the ecological descriptions and field keys. The resulting products of the vegetation mapping efforts are, or will be, presented in separate reports: mapping at LAKE was completed in 2016, mapping at MOJA and CAMO will be completed in 2020, and mapping at DEVA will occur in 2021.

The California Native Plant Society (CNPS) and NatureServe, the classification team, have completed the vegetation classification for these four park units, with field keys and descriptions of the vegetation types developed at the alliance level per the U.S. National Vegetation Classification (USNVC). We have compiled approximately 9,000 existing and new vegetation data records into digital databases in Microsoft Access. The resulting classification and descriptions include approximately 105 alliances and landform types, and over 240 associations. CNPS also has assisted the mapping teams during map reconnaissance visits, follow-up on interpreting vegetation patterns, and general support for the geospatial vegetation maps being produced.

A variety of alliances and associations occur in the four park units. Per park, the classification represents approximately 50 alliances at LAKE, 65 at MOJA and CAMO, and 85 at DEVA. Several riparian alliances or associations that are somewhat rare (ranked globally as G3) include shrublands of *Pluchea sericea*, meadow associations with *Distichlis spicata* and *Juncus cooperi*, and woodland associations of *Salix laevigata* and *Prosopis pubescens* along playas, streams, and springs. Other rare to somewhat rare types (G2 to G3) include shrubland stands with *Eriogonum heermannii*, *Buddleja utahensis*, *Mortonia utahensis*, and *Salvia funerea* on rocky calcareous slopes that occur sporadically in LAKE to MOJA and DEVA. Types that are globally rare (G1) include the associations of *Swallenia alexandrae* on sand dunes and *Hecastocleis shockleyi* on rocky calcareous slopes in DEVA. Two USNVC vegetation groups hold the highest number of alliances: 1) Warm Semi-Desert Shrub & Herb Dry Wash & Colluvial Slope Group (G541) has nine alliances, and 2) Mojave Mid-

Elevation Mixed Desert Scrub Group (G296) has thirteen alliances. These two groups contribute significantly to the diversity of vegetation along alluvial washes and mid-elevation transition zones.

Acknowledgments

The production of this vegetation inventory was motivated by the dedication and support of many people for over a decade. The authors gratefully acknowledge the commitment of all involved in the completion of this project and production of this report.

We are especially grateful to the staff at the Mojave Desert Network Inventory and Monitoring Program (MOJN I&M), in Boulder City, Nevada, of the National Park Service (NPS) who helped provide support and funding for the project. This includes Jeanne Taylor and Mindy Trask (previous Vegetation Mapping Coordinators), Nicole Hupp (Ecologist), Nita Tallent (previous Program Manager), and Mark Lehman (Data Manager) for their assistance with data acquisition, coordination with the field sampling teams, and overall coordination with the many people involved, and specifically Nicole Hupp for her technical review of the report. Additionally, we thank Tasha LaDoux from Joshua Tree National Park, and Chris Lea for assisting with technical peer review of the report.

We specifically thank Debra Hughson (Chief of Science and Resource Stewardship) and Andrew Kaiser (Biological Science Technician) at the Mojave National Preserve (MOJA), and Jane Cipra (former Botanist) at Death Valley National Park (DEVA) for their input and guidance during this project. Also, Andrew provided field assistance and help with plant identification at Castle Mountains National Monument (CAMO) and DEVA. Additionally, we want to acknowledge the staff at University of Nevada, Las Vegas (UNLV), for their keen ability to collect field data across MOJA, as well as DEVA and Lake Mead National Recreation Area (LAKE). This includes Scott Abella, Kathryn Prengaman, Joslyn Curtis, Teague Embrey, Karin Edwards, Julia Gehring, Shannon E. Henke, Carl Howard, and Sarah Schmid.

We appreciate the expert assistance of NatureServe staff with classification review, description writing, and data management, including Mark Hall, Gwen Kittel, Patrick McIntyre, Marion Reed, Mary Russo, Keith Schulz, and Kristin Snow. We also thank many people for sharing legacy datasets in California, including Jane Cipra and Andrew Kaiser (NPS), Steven Delfavero (NPS), Tom Dilts and Peter Weisberg (University of Nevada Reno), Julie Evens (CNPS), Tasha La Doux and Jim André (NPS and University of California Riverside), Todd Keeler-Wolf (California Department of Fish and Wildlife), Michele Slaton (formerly NPS, now U.S. Forest Service (USFS)), and Kathryn Thomas (US Geological Survey, USGS). We thank others for sharing datasets from Arizona and Nevada, including Dianne Bangle (LAKE), Chris Roberts (LAKE), and Dave Charlet and Craig Westenburg (USGS), and John Matchett (USGS). Tasha La Doux and Jim André also assisted with providing insight on the vegetation and accessible routes for reconnaissance in MOJA and CAMO.

Special recognition goes to Karl Brown and Tammy Cook with the National Park Service Vegetation Inventory Program in Fort Collins, Colorado, for prioritizing this project and providing funding. They ensured this project was successfully completed due to their financial support, contract support, and overall oversight.

Introduction

The National Park Service (NPS) Vegetation Mapping Inventory (VMI) program is an effort to classify, describe, and map baseline vegetation communities of national park units. The goal of VMI is to provide the NPS Natural Resource Inventory and Monitoring (I&M) Program, resource managers, biological researchers and the general public with useful vegetation information at the park level. This vegetation information supports a wide variety of natural resource, park management, and planning efforts. In 2009, the Mojave Desert Network Inventory & Monitoring (MOJN I&M) began its process to develop classifications and vegetation maps for Lake Mead National Recreation Area (LAKE), Death Valley National Park (DEVA), and Mojave National Preserve (MOJA). In 2016, the Castle Mountains National Monument (CAMO) study area was newly dedicated as a National Park Service unit. Due to its small size and location (directly adjacent to MOJA), the vegetation classification for CAMO was incorporated into the MOJA classification.

Mapping is a multi-step and multi-year process involving skills and interactions of several parties, including NPS staff with a field ecology team, a classification team, and a mapping team. This process begins with compiling existing vegetation data, collecting new data to fill in gaps, and analyzing the data to develop a classification that then informs the geospatial mapping. University of Nevada at Las Vegas (UNLV), the field ecology team, conducted over 1,400 vegetation field surveys at LAKE, MOJA and DEVA from 2010–2012 to fill in data gaps. The California Native Plant Society (CNPS), the classification team, has been tasked to develop the vegetation classification, associated digital vegetation databases, field keys, and ecological descriptions to the vegetation types; all of these products are being presented in this report. Partner ecologists at NatureServe and California Department of Fish and Wildlife (CDFW) have peer reviewed the classification between 2014 and 2016. The field keys and classification are being utilized by the mapping teams to develop geospatial vegetation maps at the four park units (see Figure 1). These new maps will be more detailed (e.g., alliance-level) than pre-existing maps (e.g., Lennartz et al. 2008, Thomas et al. 2004).

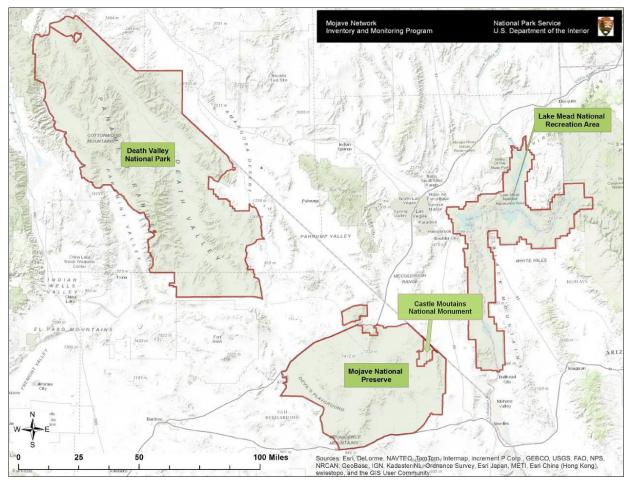


Figure 1. Boundaries (red lines) of the four national park units included in this study: Death Valley National Park, Mojave National Preserve, Castle Mountains National Monument, and Lake Mead National Recreation Area (from west to east).

Our primary project goal has been to create an integrated vegetation classification that can be applied consistently within LAKE, DEVA, MOJA, and CAMO. To achieve this, vegetation data, such as floristic composition, vegetation structure, and plant species cover, have been collected. Pooling collected data from these park areas provides a more robust sample size to define vegetation types common to all parks, as well as those unique to each park. Legacy datasets were used from many neighboring areas, including other park units within the MOJN I&M. These legacy datasets help inform current efforts and perhaps more importantly, provide additional data to refine and revise the past classifications, such as the Joshua Tree National Park classification completed in 2012. Using a multi-step analysis process, detailed below, allows vegetation types to be classified and defined, ultimately providing information for mapping at a fine-scale. Steps to achieve our primary project goal have been as follows:

- 1. Assemble field vegetation datasets; standardize and reconcile differences in the datasets
- 2. Develop preliminary and interim classifications of vegetation data

- 3. Train field crews on standard field sampling protocols for collecting new vegetation data
- 4. Develop a field key representing the interim classification of LAKE
- 5. Complete classification of all vegetation data, and prepare a key to the vegetation of LAKE, DEVA, MOJA, and CAMO (see below for the standard used for this classification)
- 6. In collaboration with the mapping team, identify the map classes that will be utilized during vegetation mapping
- 7. Draft vegetation descriptions for LAKE, DEVA, MOJA, CAMO, and JOTR
- 8. Train field staff on map accuracy assessment sampling and review accuracy assessment analysis
- 9. Compile a report describing vegetation classification methods and results that includes vegetation keys and descriptions

This goal of this report is to describe the methods and results, including an integrated vegetation classification, field keys, and ecological descriptions. Associated databases and electronic files are provided to MOJN I&M and VMI in support of the fine-scale vegetation mapping in these parks.

Geographic and Climatic Setting

The four park units are part of the deserts of the southwestern United States, which are characterized by lower rainfall because they are in the rain shadow of mountain ranges to the west of each desert. Biogeographically, the four park units occur primarily within the Mojave Desert Section of the American Semi-Desert and Desert Province, the Tropical/Subtropical Desert Division and Dry Domain (Figure 2). However, a portion of one park is also in Southeastern Great Basin Section of the Intermountain Semi-desert and Desert Province. While primarily within the Mojave Desert, these parks have some elements of both the Great Basin Desert (in the north) and the Sonoran Desert (in the south). The Mojave Desert is the smallest of these three North American deserts, and is intermediate between these two other deserts both spatially and floristically (Bailey 1995, 1998, Turner 1994, Johnson 1976).

The Mojave Desert and southeastern Great Basin are diverse in topography, geologic substrates, and soils, and precipitation varies both seasonally and annually across these deserts. Topographically, the mountain ranges typically run north-south with basins in-between the mountains. Topographic diversity varies and increases from west to east and from south to north in the region, wherein Death Valley is recognized as having the lowest elevation in North America, and its tallest mountain rises more than 3,000 meters as the highest elevation across the four park units. However, roughly three-fourths of this desert is between 610 and 1,220 m elevation (Johnson 1976, Keeler-Wolf 2007). Death Valley National Park (DEVA) is the largest park in the continental U.S. at 1.4 million hectares (or 3.4 million acres) with a majority of the park in California. Most of the Saline, Eureka, northern Panamint, and Greenwater valleys were added in 1994 when the former National Monument (declared in 1933) became a National Park (NPS 2015a). The Mojave National Preserve (MOJA)

consists of nearly 647,500 hectares (or 1.6 million acres) protected in 1994 (USGS 2009), and the adjacent Castle Mountains National Monument (CAMO) is nearly 8,500 hectares (or 21,000 acres) being proclaimed as a monument in 2016 (NPS 2017a). Lake Mead National Recreation Area (LAKE) consists of 607,000 hectares (or 1.5 million acres) of land and water in southern Nevada and northwestern Arizona (LAKE 2014).

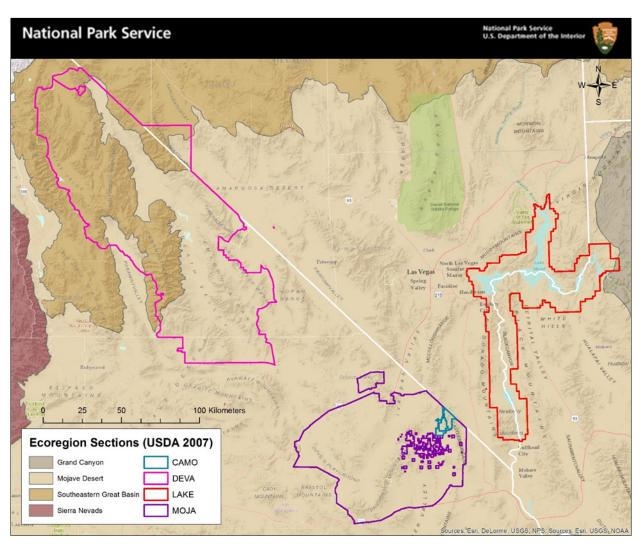


Figure 2. The biogeographical, ecological sections of the study area overlaid with the boundaries of the four national park units.

Climate and Elevation

The climate generally is characterized by very hot summers and relatively mild winters. The eastern Mojave Desert receives significant inputs of precipitation from summer monsoon thunderstorms, and summer precipitation drops towards the west and north. As with precipitation, elevation gradients influence temperature with higher-elevation mountain ranges having cooler temperatures and more precipitation (Johnson 1976).

For DEVA, Death Valley is a 250 km long north-south trending valley, which has the hottest temperatures in the park. Summers can reach 49°C (120°F) high. Winter lows in the valley average around 4°C (40°F), and temperatures drop 2 to 3°C (3 to 5°F) with every 300 m in elevation increase. Badwater Basin contains the lowest point, at 86 m below sea level. It lies in the afternoon shadow only 24 km away from the highest point in the Panamint Mountains, Telescope Peak at 3,368 m. The valley receives less than 5 cm (2 in.) in rainfall per year, while the higher elevations of the Panamint Mountains have received up to 51 cm (20 in.) in precipitation per year (NPS 2016a).

For MOJA and CAMO, temperatures vary considerably along a large range in elevation, i.e., from 268 m at Soda Lake near Baker to 2,417 m at Clark Mountain; summer temperatures average from 32.2 to 40.5°C (90 to 105°F), while winters can drop to the below -6°C (20°F). As with temperatures, elevation also influences precipitation where lower elevations average 8.6 cm (3.4 in.) annually and mountainous areas receive around 22.9 cm (9 in.) annually. At least 25 percent of precipitation falls in localized summer rainstorms, and snow often blankets the higher areas in winter (NPS 2015b).

For LAKE, temperatures range from 43.3°C (110°F) in summer to -1°C (30°F) in winter at Boulder City. The lower elevations generally receive less than 5 cm (2 in.) in rainfall per year (NPS 2017b). The lowest elevation is at Lake Mohave at 151 m, and the highest elevation is Spirit Mountain in the Newberry Mountains at 1720 m, which had received 25 cm (10 in.) average precipitation prior to and in the 1970s, and now receives 6 cm less than that because of climate change (Guida 2011). Modification of this landscape includes two massive reservoirs—Mead and Mohave. These two lakes supply municipal water, power production, and agricultural irrigation water to tens of millions of people across Nevada, Arizona, California, and Mexico (LAKE 2014). Lake Mead is the larger reservoir along the main stem of Colorado River; it is also fed by three smaller tributaries (Las Vegas Wash in the west plus Muddy and Virgin Rivers in the north, which drain into the 52.9 km long Overton Arm), and has four narrow canyons as important features. This lake surface has fluctuated in elevation over the last 30 years with an over 39 m drop to an elevation of 335 m in 2010 due to extensive drought and increasing water needs (NPS 2016b).

Geology and Soils

The region's rugged topography of isolated mountains and buttes rising up from extensive alluvial fans, along with many interior basins, flood-carved canyons, volcanic fields, sand dunes, and springfed oases indicate a lengthy and complex geologic history. Magma has erupted both at and below the earth's surface particularly during plate tectonic movement. Volcanic activity has occurred from over 60 million to <1 million years ago in the region. With hot magma coming up from beneath the earth's surface, volcanic eruptions have covered the landscape with ash, lava, and volcanic debris. At LAKE, the earth's crust had stretched at least 17 million years ago, creating fractures and pathways for increased magma reaching the earth's surface, and peaking about 15 million years ago. Black Canyon below Hoover Dam and the River Mountains by Boulder City are examples of this interplay of volcanic activity and fracturing (NPS 2017c). At MOJA, many periods of volcanic activity have occurred, such as at Cima volcanic field from 7.6 to <1 million years ago, where rock formation and erosion have interacted over the millennia (Dohrenwend et al. 1984).

Magma that is trapped deep below the earth's surface will cool and solidify slowly in the form of granitic plutons. With ample time for large crystals to develop, granitic rocks have coarse and grainy textures. However, many millions of years later, tectonic activity have lifted these buried rocks and exposed them, and high mountain ranges have formed. Once exposed at the earth's surface, other forces such as weathering and erosion, break down the mountains. A great example of this interplay of uplifted crystalline magma with significant weathering over time is Cima Dome in MOJA, where igneous, granitic rocks crystallized long ago from molten rock dating back to the Mesozoic Era (from 180 to 80 million years ago) and have since been weathered over time (USGS 2017).

Over parts of the region, shallow seas have formed historically in interior basins. Formations of limestone and shale formations are visible today in the uplifted mountain sediments, yet they were created when remnants of plants and animals (which lived and died along the inland seas) were incorporated with sediments eroded from older rocks. At LAKE in southern Nevada, a shallow sea covering the area over 500 million years throughout the Paleozoic Era (from 540 to 250 million years ago) has expanded and retreated several times over this long time period where Lakes Mead and Mohave now lie (NPS 2017c). At DEVA in Badwater Basin, a shallow sea also has expanded and retreated several times for over 250 million years during the Paleozoic Era. With the earth's crust being composed of inter-connected sections or plates, Death Valley lies near the boundary between two plates. Widespread rock deformation and faulting occurred through most of the Mesozoic Era (251 to 65.5 million years ago) and various mountain ranges have been uplifted (NPS 2015a).

The soils within the four park units are primarily of alluvial or colluvial nature. They are either derived from or weathered from a variety of parent material such as igneous (volcanic and plutonic), sedimentary (e.g., sandstones, shales, limestones), or metamorphic rocks. Smaller amounts of lacustrine (shallow playa lake) or aeolian (wind-blown) soils also exist. Derivatives of limestone and dolomites are scattered in LAKE, DEVA, and MOJA, such as in the Clark Mountains in MOJA and the Funeral and Panamint Mountains in DEVA (USGS 2009).

Flora

The Mojave Desert shares floristic characteristics of the other two desert regions of the southwestern U.S., yet it also is rich in its own "indicator" species. For example, a large number of Great Basin species enter the Mojave from the north (e.g., Achnatherum hymenoides, Coleogyne ramosissima, Grayia spinosa, Picrothamnus desertorum, Pleuraphis jamesii, Sarcobatus vermiculatus, and Tetradymia canescens). The separation along the Mojave's southern border is blurred with species from the Sonoran Desert (e.g., Ambrosia dumosa, Cylindropuntia bigelovii, Ephedra trifurca, Senegalia greggii, Psorothamnus spinosus, Salazaria mexicana, and Simmondsia chinensis). However, the Mojave has a large number of endemic species including both ephemeral annual plants, within the genera of Camissonia (sensu lato), Chamaesyce, Eriogonum, Gilia, Lupinus, Phacelia, etc., as well as perennial plants, such as Acamptopappus sphaerocephalus, Agave utahensis, Echinocactus polycephalus, Ephedra funerea, Menodora spinescens, various Opuntia spp., Psorothamnus arborescens, P. fremontii, Salvia funerea, etc. In particular, the Death Valley region with its many isolated mountain ranges is well known for its unique taxa for both genera (e.g., Gilmania and Oxystylis), and species (Enceliopsis covilleii, Eriogonum rixfordii). Specific plant

communities primarily characterize the Mojave Desert, including *Yucca brevifolia* and *Yucca schidigera*, while other communities characterize both the Mojave and Great Basin deserts include *Artemisia* spp., *Ephedra* spp., and *Coleogyne ramosissima* (Johnson 1976, Turner 1994, Keeler-Wolf 2007).

The National Vegetation Classification Standard

Following the guidelines provided by the VMI Program, MOJN I&M and CNPS have developed this vegetation classification at the alliance level, and the association level when possible. These are the finest two levels of the United States National Vegetation Classification (USNVC) hierarchy, following the National Vegetation Classification Standard (FGDC 2008) and A Manual of California Vegetation (Sawyer et al. 2009). These classification levels are floristically and environmentally defined, and are used to denote plant community types categorized by the major ecological regions of the nation. The USNVC supports the development and use of a consistent national vegetation classification to produce uniform statistics about vegetation resources across the country, based on vegetation data gathered at local, regional or national levels (FGDC 2008). The USNVC hierarchy was applied to this classification according to the most current information; however, the hierarchy is being revised iteratively based on vegetation inventory efforts such as this project, so the final product presented here will inevitably need to be revised in the future.

The United States Federal Geographic Data Committee (FGDC) promotes coordinated development, use, sharing, and dissemination of geographic data through a set of representatives from numerous federal and multi-state agencies. In 1997, FGDC Vegetation Subcommittee created a federal vegetation classification standard with supporting definitions and protocols contained in a report: FGDC-STD-005-1997 (FGDC 1997). Since then, the FGDC Vegetation Subcommittee has derived a major revision, the National Vegetation Classification (NVC) Standard, Version 2: FGDC-STD-005-2008 (FGDC 2008). The 1997 version and its revision provide documentation for a standard, synoptic view of vegetation resources in the United States and a cohesive effort among Federal agencies in their approaches to classify vegetation, thus reducing duplicative efforts among multiple agencies while promoting consistent classification of vegetation resources across regions. Version 2 replaced the original, addressed several issues known with the first version, and included a substantial reorganization of the classification's hierarchical structure. The use of a national standard aids effective resource stewardship by augmenting compatibility and widespread use of the information throughout the NPS and other Federal and State agencies.

The NVC standard classifies existing vegetation within a hierarchical structure (See Table 1). In brief, the classification is separated into two overriding categories: natural vegetation (including ruderal/semi-natural) and cultural (including ornamental/developed) vegetation. From there, each category is further divided into three main sections: (1) Upper (where physiognomy plays a predominant role), (2) Mid (where both floristics and physiognomy play a significant role), and (3) Lower (where floristics plays a predominant role). Within each section, additional levels are subset. Separate hierarchies are developed for cultural and natural vegetation types. Definitions of these various levels are detailed within Section 2 of the NVC standard (FGDC 2008); however, emphasis

by the NPS VMI Program for mapping of natural/semi-natural vegetation types is at the lower floristic levels (alliance and association) and the middle level (group).

Table 1. Summary of USNVC revised hierarchy levels and definitions for natural vegetation.

Hierarchy Level	Category	Definition
Upper: Physiognomy plays	L1 – Formation Class	Broad combination of dominant general growth forms adapted to basic moisture, temperature, and/or substrate or aquatic conditions.
a predominant role.	L2 – Formation Subclass	Combination of general dominant and diagnostic growth forms that reflect global mega- or macroclimatic factors driven primarily by latitude and continental position, or that reflect overriding substrate or aquatic conditions.
	L3 – Formation	Combination of dominant and diagnostic growth forms that reflect global macroclimatic conditions as modified by altitude, seasonality of precipitation, substrates, and hydrologic conditions.
Mid: Floristics and physiognomy play predominant roles	L4 – Division	Combination of dominant and diagnostic growth forms and a broad set of diagnostic plant species that reflect biogeographic differences in composition and continental differences in mesoclimate, geology, substrates, hydrology, and disturbance regimes.
	L5 – Macrogroup	Moderate set of diagnostic plant species and diagnostic growth forms that reflect biogeographic differences in composition and subcontinental to regional differences in mesoclimate, geology, substrates, hydrology, and disturbance regimes.
	L6 – Group	Relatively narrow set of diagnostic plant species (including dominants and co-dominants), broadly similar composition, and diagnostic growth forms that reflect regional mesoclimate, geology, substrates, hydrology and disturbance regimes.
Lower: Floristics plays a predominant role	L7 – Alliance	Characteristic range of species composition, habitat conditions, physiognomy, and diagnostic species, typically at least one of which is found in the uppermost or dominant stratum of the vegetation. Alliances reflect regional to subregional climate, substrates, hydrology, moisture/nutrient factors, and disturbance regimes.
	L8 – Association	Characteristic range of species composition, diagnostic species occurrence, habitat conditions and physiognomy, usually from multiple growth forms or layers. Associations reflect subregional to topo-edaphic climate, substrates, hydrology, and disturbance regimes.

The NVC standard is available to the public and is regularly updated through NatureServe Explorer (2012; see http://www.natureserve.org/explorer) and the USNVC (2016; see http://www.usnvc.org). The online USNVC allows for access to the classification at all levels of the hierarchy, and it provides a process for peer review and updates to the classification through collaboration with federal agencies and the Ecological Society of American (ESA; see Faber-Langendoen et al. 2009, 2014).

Methods

Timeline

The compilation and analysis of data to complete vegetation classifications, geospatial maps, related databases, and ecological descriptions progress is a complex, multi-year process. A general timeline is provided below to clarify the stages of the work presented here in the overall project scheme.

- 2009—Initial meeting for project planning. NPS and CNPS begin compiling legacy datasets
- **2010**—New field surveys in LAKE begin by UNLV (see Prengaman et al. 2011)
- 2011—New field surveys in DEVA and MOJA are completed by UNLV
- 2012—Interim classification analysis is completed by CNPS for LAKE mapping
- **2013**—Mapping begins in LAKE by BOR
- **2014**—Compiled database with full draft classification; field key and descriptions written by CNPS Mapping begins in MOJA by Cogan Tech, Inc; Field verification of map at LAKE by NPS
- **2016**—Mapping and Accuracy Assessment sampling is completed in LAKE (see Salas et al. 2016); CAMO is dedicated and added into project; CNPS completes 30 field surveys
- **2017**—Mapping begins in DEVA by Cogantech, CNPS submits draft MOJN classification report, ecological descriptions, and databases for all four parks
- **2019**—Accuracy Assessment sampling in MOJA begins by Chris Lea et al., MOJN classification report completed
- **2020-21**—Planned Completion of mapping, Accuracy Assessment analysis, and report for MOJA and DEVA

Data Collection

Review of Existing Datasets

CNPS obtained, reviewed, and compiled/standardized legacy datasets from many sources. Jeanne Taylor, the former MOJN Vegetation Mapping Coordinator (VMC), provided some data during 2009–2012, and botanists at DEVA provided other data during 2010–2013. These recent datasets were from a variety of vegetation resource assessment and monitoring projects undertaken within and near LAKE, DEVA, and MOJA. CNPS obtained, compiled, and standardized legacy datasets from Kathryn Thomas, Todd Keeler-Wolf, and Julie Evens from the Central Mojave Vegetation Database mapping project, Joshua Tree National Park (JOTR) mapping project, the Northern and Eastern Colorado Desert mapping project, and watercourse thesis in California's eastern Mojave Desert. CNPS reformatted other recent or new field data from NPS and USFS staff, including Steven Delfavero, Michele Slaton, Jane Cipra, and Andrew Kaiser. See Table 2 for a list of legacy datasets.

Table 2. List of legacy datasets used in the current MOJN I&M vegetation mapping project, arranged by date (newest to oldest).

Document/Study Title	Authors	Year	Spatial Data	# Samples	Classifi -cation	Mapping	Synopsis
Vegetation plot database, DEVA	Slaton, M.	2004– 2010(18)	Yes	250 [+157]	Х	Х	Circular plots of 800 m ² for woody vegetation, rectangular plots 10 x 10 m for herbaceous vegetation.
Perennial Grass-dominated Plant Communities, MOJA	McAuliffe, J.R.	1989- 2017	Yes	74+	Х	Х	Plots size from 1,000 to 2,500 m ² for classification of perennial plants, including data from the New York Mountains area.
Exotic Species Survey Methods, DEVA	Delfavero, S.	2008- 2010	Yes	115	х	Х	Rapid assessments with complete or partial plant data. Focus was for exotic species inventory yet included data on habitats where exotics do and do not occur.
Death Valley Springs Monitoring dataset, DEVA	Dilts, T. and Weisberg, P.	2010	Yes	42 (800+)	Х	Х	Detailed field mapping at 42 representative springs including quadrats (1m²), transects, photo lines, and vegetation patches with over 800 polygons (minimum size 10 m²) of the dominant vegetation.
Vegetation mapping classification data, JOTR	La Doux, T.; Babich, E.; Keeler-Wolf, T.	2009	Yes	110	Х	Х	Rapid assessments in plots of 10 m x 100 m in area or 50 m radius.
Vegetation mapping accuracy assessment data, JOTR	La Doux, T.; Babich, E.; Lea, C.	2009	Yes	1,313	_	Х	Accuracy assessments in plot sizes of 25 m radius or 50 m radius.
Rare plant monitoring data for rare plant species in Las Vegas Valley, LAKE, and environs	Bangle, D.	2008, 2009	Yes	21 macro- plots (529 quadrats)	Х	Х	Long-term monitoring data for <i>Arctomecon californica</i> , found on gypsum soils in Las Vegas Valley, and near springs associated with the Colorado River. Additional rare plant data for <i>Anulocaulis leiosolenus</i> , <i>Astragalus geyeri</i> var. <i>triquetrus</i> , and <i>Eriogonum viscidulum</i> .
High resolution imagery project, LAKE	Jornada Experimental Range Station (JERS) & LAKE staff	2009	Yes	23 macro- plots (138 transects) + 32 transects	Х	Х	Two datasets: One at various sites/communities with 50 m x 50 m macro-plots with 6 line transects per plot; 23 macro-plots (and 138 transects). Second at springs with varying numbers of transects (32 transects). Intercept data along each transect at 0.5-meter intervals.

Table 2 (continued). List of legacy datasets used in the current MOJN I&M vegetation mapping project, arranged by date (newest to oldest).

Document/Study Title	Authors	Year	Spatial Data	# Samples	Classifi -cation	Mapping	Synopsis
High resolution imagery project, MOJA	JERS & LAKE staff	2009	Yes	4 macro- plots (24 transects)	Х	Х	50 m x 50 m plots with 6 line transects per plot. Four macro-plots in Joshua Tree/Blackbrush community. Point intercept data along transects at 1-meter intervals.
A floristic and vegetation analysis of the Newberry mountains, Clark County, Nevada	Abella, S. (UNLV); Roberts, C. and Holland, J.S. (LAKE)	2008, 1982	Yes	107	х	X	Study originally conducted in 1982; plots re-read in 2008. Project goal: identify the major vegetation units of the Newberry Mountains. Four major vegetation communities defined: <i>Encelia, Larrea-Ambrosia</i> , Mixed Shrub, and Mixed Shrub-Woodland.
Vegetation plot data, Red Rock Canyon National Conservation Area	Charlet, D.; Westenburg, C.	2008	Yes	300	Х	Х	400 m ² plots (e.g., 20 x 20 m, or rectilinear) for vegetation classification and mapping.
Vegetation classification of data from the Northern and Eastern Colorado Desert Management Planning project	Evens, J.M.; Hartman, S.	2007 (1997)	Yes	729	Х	Х	Relevé data of 2,100 m² plots or helicopter surveys; reference information for the MOJN I&M classification, since majority of data is not within NPS lands.
Riparian vegetation following tamarisk removal (Sacatone Wash, Burro Spring, Meadow Springs), LAKE	Matchett, J.R.	2007	Yes	16	X	X	30-meter line transects with a 5-meter brush belt, using the point-intercept method. In areas with tamarisk plots installed, tamarisk was cut and burned. All areas have native vegetation reestablishment.
Travertine Springs complex vegetation, DEVA	Thomas, K.	2006	Yes	_	_	Х	Polygon and point data of the springs complex.
Central Mojave Vegetation Database, including CAMO, DEVA, & MOJA	Thomas, K.; Keeler-Wolf, T.; Franklin, J.; and Stine, P.	2004 (1997- 1998)	Yes	1,199	Х	Х	Relevé plots of 1,000 m ² , including 1,199 plots with plant data and 45 plots without plant data. Technical report has more information about dataset and related data used in project.
Preliminary vegetation mapping data, JOTR	AIS	2000– 2001	Yes	300	Х	Х	Rapid assessments in plots of 1,000 m² (20 x 50 m in area or 17.85 m radius in area).

Table 2 (continued). List of legacy datasets used in the current MOJN I&M vegetation mapping project, arranged by date (newest to oldest).

Document/Study Title	Authors	Year	Spatial Data	# Samples	Classifi -cation	Mapping	Synopsis
Watercourse vegetation in the eastern Mojave Desert, MOJA	Evens, J.M.	2000	Yes	262	Х	Х	Relevé plots of 1,000 m ² . Watercourse plots for master's thesis and desert riparian/wash classification.
Preliminary vegetation mapping data, JOTR	Long, J.; et.al.	1997	No	74	X	_	Relevés averaging 2,100 m² (or 2 x 100 m²) in representative stands.
Preliminary data from vegetation mapping of Malapai Hill quad, JOTR	Watts, J.	1996	Yes	108	Х	Х	100 m ² plots with average size of all shrubs estimated for cover.
Ft. Irwin	Novak, P.	1996	Yes	300	_	_	5-10 parallel 100-ft line intercepts per plot.
Preliminary data from vegetation mapping of Ft. Irwin (N of Barstow)	Watts, J.	1996	Yes	125	_	_	Abundance and cover data (cover used in analysis) in 100 m ² plots with average size of all shrubs estimated for cover.
East Mojave Scenic Area	Johnson, H.	1978	No	751	Х	_	100-pace toe-point within representative predelineated polygons.
Ground truthing NASA-NPS Landsat Mapping, DEVA	Root, R.	1978	Yes	152	Х	Х	100 ft. x 100 ft. orthogonal transects from a central point.
Master's thesis within Black Mountains, DEVA	Schramm, D.	1977	No	88 (92)	_	_	Master's thesis data of Belt transects 100 x 6 yd, line intercept 2-33 m lines.

CNPS resolved various data type and transcription issues of data received. For example, the plant data from datasets contained different types of species codes and scientific names, which we resolved to merge the datasets. Upon downloading USDA Plants Database codes and names from July 2014, for Arizona, California, and Nevada (USDA-NRCS 2014), we assigned current taxonomic names to the legacy data. The plant data from the various projects also included different vegetation cover / abundance types such as cover classes, actual percent covers, relative percent covers, or numbers of hits. We resolved the cover data by storing data as specific number values (with midpoint values for cover classes and specific values for percent cover or hits). Associated plot and environmental data from each dataset were also varied, from only a few fields of information to many. More than half the datasets contained geographic UTM coordinate values while others lacked these values, and datasets contained elevation in feet or in meters. We standardized elevation to meters; if elevation was missing but UTM coordinates were present, then we derived elevation using a digital elevation model (in meters). We also derived other environmental variables (e.g., precipitation, temperature, soil characteristics) from existing GIS layers for those plots with UTM coordinates.

Collection of New Data

UNLV staff collected new classification/mapping data specifically for this NPS vegetation mapping project (Prengaman et al. 2011, Salas 2009). They collected data following the standard NPS protocols; see Appendix A for revised, second-phase field data forms used in DEVA, MOJA, and CAMO. The new data filled in data gaps across the four park areas, providing current inventory information of the parks especially in various areas where burns have occurred recently.

CNPS staff compiled existing legacy and new data from the Mojave Desert region primarily in 2013–2014. We utilized new and existing data from LAKE, DEVA, MOJA and immediate environs for a full classification analysis in 2014 and subsequently in 2017. Analysis data included approximately 4,000 surveys, as follows; Figures 3, 4, and 5 represent the locations of field survey for these parks:

- DEVA new vegetation plot and observation surveys from NPS/UNLV (2011, n=620)
- DEVA plot data from Slaton (n=233 [+157 newer surveys]) and Delfavero (n=114)
- DEVA plot data, plus plots within a 4 km buffer of DEVA from Thomas et al. (2004, n=411)
- DEVA plot data from Root (n=102)
- LAKE new vegetation plot and observation surveys from NPS/UNLV (n=439)
- LAKE fire monitoring handbook riparian/tamarisk removal transects from USGS (n=16)
- LAKE macroplots and transects from Jornada Experimental Range Station (n=55)
- LAKE/Newberry Mountains vegetation data from Roberts (n=107)
- East Mojave Scenic Area transect data subset from Johnson (1978, n=750)
- MOJA new vegetation plot and observation surveys from NPS/UNLV (n=600)
- MOJA plot data, plus plots within a 4 km buffer of MOJA from the Thomas et al. (2004, n=244)
- MOJA plot data in watercourses/washes from Evens (2000, n=264)
- MOJA transect and plot data from other sources (NRCS, Jornada Exp. Range Station; n=6)
- CAMO plot data from NPS/CNPS (2016, n=30)
- MOJA and CAMO plot data from McAuliffe (2017, n=74)

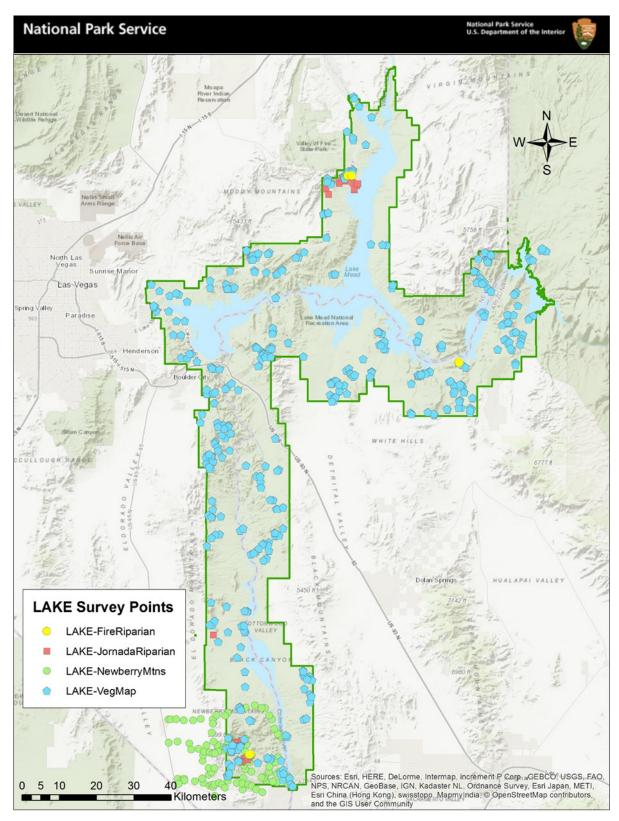


Figure 3. Location of field surveys for the vegetation classification of LAKE. Surveys from the Newberry Mountains were included in the analysis to better inform the classification of vegetation types found in the southern portion of LAKE (green circles). Map by D. Hastings and K. Sikes, CNPS, September 2017.

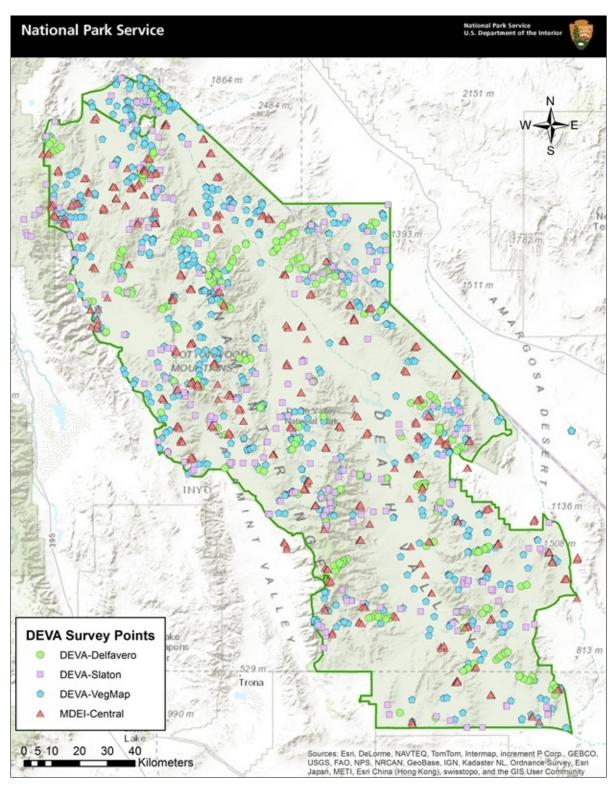


Figure 4. Location of field surveys for the vegetation classification of DEVA (outlined in green). Map by D. Hastings and K. Sikes, CNPS, February 2014.

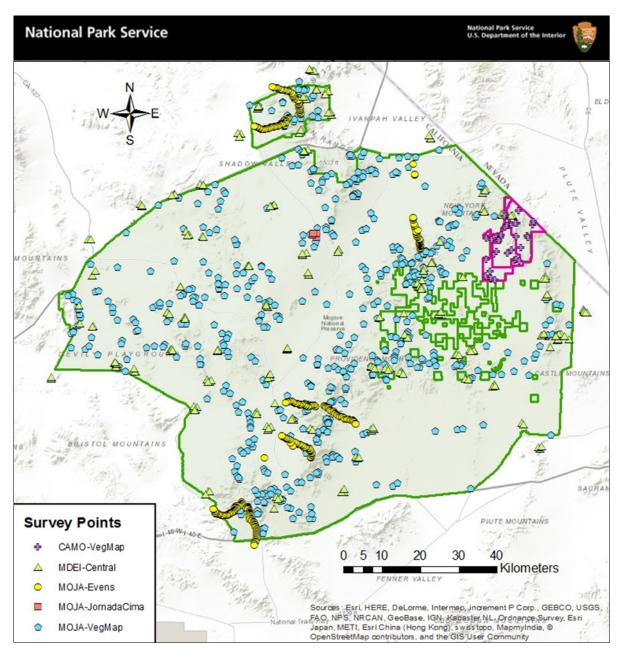


Figure 5. Location of field surveys for the vegetation classification of MOJA (outlined in green) and CAMO (outlined in magenta). Map by D. Hastings and K. Sikes, CNPS, January 2017.

We compiled the legacy and new data in a large merged database with three primary data tables of plant, plot, and site impact data (when available) along with related lookup tables. The merged dataset tables are in a Microsoft (MS) Access database format, which includes a combination of plot-based (relevé) data and stand-based (e.g., observation level, rapid assessment, and accuracy assessment) data. We merged different datasets together by placing similar, appropriate attributes into a standard set of table columns. When certain quantitative or categorical plot data values were unique a dataset, we placed those values in PlotOther fields with a description of the unique attribute.

We used the NPS Metadata Tools and Editor to create a metadata file explaining the data types and fields in the merged database, and we transferred the legacy data into the NPS PLOTS 4.0 database.

Additionally, CNPS conducted new surveys at Castle Mountains National Monument (CAMO) in 2016, using the NPS protocols after the main datasets were compiled and analyzed. Therefore, CNPS applied alliance and association names to the surveys from the existing classification. These new data from CAMO are archived within the PLOTS database along with LAKE, DEVA and MOJA surveys. More recently, we received and analyzed grasslands-focused field data from McAuliffe (2016) including MOJA and CAMO; we added this dataset to the PLOTS database and noted brief references in the written local descriptions.

Before analysis, we reviewed existing vegetation reports for current desert vegetation classifications. Primary literature included vegetation projects of the Central Mojave Desert Ecosystem Project (Keeler-Wolf and Thomas 2000, Thomas et al. 2004), Anza-Borrego Desert (Keeler-Wolf et al. 1998), Joshua Tree National Park (Keeler-Wolf et al. 2005, Evens et al. 2012), Northern and Eastern Colorado Desert (Evens and Hartman 2007), Grand Canyon and Great Basin (NatureServe 2010, Schulz and Hall 2011), Death Valley springs (Thomas 2006, Dilts and Weisberg 2010, Sada and Cooper 2012), Desert Renewable Energy Conservation Plan (VegCAMP and AIS 2013), A Manual of California Vegetation (Sawyer et al. 2009), and the NatureServe website (2012–2017).

Since data came from a variety of sources, CNPS performed a thorough quality control of the plant composition data, which resulted in various plant identification and/or taxonomic issues. Working with MOJN VMC, we made many plant data corrections or simplifications. We also developed some guidelines to resolve plant data that were assigned identifications at different taxonomic levels. For example, some taxa had been determined to the genus level and other times to the species and/or subspecies level (e.g., *Achnatherum* vs. *A. hymenoides* vs. *A. speciosum*, etc). The following decisions were made to generate a plants analysis file:

- For taxa with 2 or 3 species and the genus level determined, where the taxa generally appear as ecological equivalents (occurring in a small range of habitats), we merged all into the genus level (e.g., *Antheropeas, Allium*) and retained them in the analysis.
- For taxa with very few records (≤10) determined at both the species level and the genus level, where the species are ecologically dissimilar (ranging across many different habitats), and where a higher number of records were at genus level compared to species level, the genus records were removed for analysis (e.g., *Arabis*).
- For taxa where we have many records (>10 records) at the species level as well as at the genus level (e.g., *Camissonia*), these records were both retained and removed from the cluster analysis runs to the see if there were difference results. In comparing these two runs, groupings appeared similar and not weighted by the genus level being retained, so we did not remove the genus determinations from the analysis.

Data Analysis

General Classification Standards

The alliance and association levels of the vegetation classification for this project are based upon the U.S. National Vegetation Classification (USNVC). This classification has been developed by NatureServe in partnership with federal agency partners and the State Natural Heritage Programs, including the Department of Fish and Wildlife (CDFW) and California Native Plant Society (CNPS) in California. While the first and second editions of the national classification provide thorough introductions to the classification, its structure, and the list of vegetation units known in the United States (FGDC 2008), refinements to the classification are expected to occur during its application through peer review, including during this project. Refinements and updates are served on the web at NatureServe (2014) and USNVC (2016). Taxonomy of scientific names used in vegetation types follow the NVC standard (including Kartesz 1999).

Classification Analysis Procedures

Since plant community datasets were inherently complex, and multiple environmental variables determined the heterogeneity in the patterns, we employed cluster analysis with a hierarchical agglomerative technique, typically using Sørenson distance and flexible beta group linkage method at -0.25 in PC-ORD (McCune and Mefford 2006). Though Two Way Indicator Species Analysis's (TWINSPAN's) divisive technique is sometimes employed for this type of analysis when one main underlying environmental determinant is evident in a dataset, we chose an agglomerative clustering technique with Sørenson distance instead since various environmental factors appear to influence the vegetation patterns (McCune and Grace 2002). We pooled together field surveys of both fixed-area plots (relevés) and stand-based samples (rapid assessment observations) with species abundance (cover) values, which we have converted to 7 different classes using the following modified Braun-Blanquet (1932/1951) cover categories: 1=<1%, 2=1-5%, 3=>5-15%, 4=>15-25%, 5=>25-50%, 6=>50-75%, 7=>75%. The majority of the species values in the desert fell within the first four cover classes. For data not based on percent cover, and instead as point intercept (proportion) data, we used an arc sine square root transformation on the data within PC-ORD before performing cluster analysis.

Prior to the cluster analysis runs, we performed outlier analysis on the datasets using PC-ORD to delete both outlier plots and species. We discarded plots with Sørenson distances of more than three standard deviations away from the mean (of the pairwise distances across the entire dataset). We also discarded rare species occurring in fewer than 2 or up to fewer than 6 plots from datasets in these analyses.

We displayed the cluster analysis groupings in dendrogram outputs, in which we interpreted dendrograms at 2 to 30 or more cluster group levels. After generating the cluster analysis groups, we also employed Indicator Species Analysis (ISA) to objectively decide at what number of "groups" or cut levels to explicitly interpret the cluster dendrograms (McCune and Grace 2002, Dufrêne and Legendre 1997). The intent was to display and interpret the groups generated by the cluster analyses first at generic levels (to classify higher level macrogroups and alliances) and subsequently finer levels (to classify associations).

Further, we used ISA to determine which species were characteristic indicators for the different groups. With ISA producing indicator values for each species according to their group membership for all levels of groups within the dendrogram, we evaluated the statistical significance of the indicator species using a Monte Carlo test with 1000 randomizations. By repeating ISA for datasets divided into 2 groups through 30 or more groups, we evaluated all analyses to determine the total number of significant indicator species (p-value ≤0.5) and the mean p-value for all species within each group level. We selected the group levels with highest numbers of significant indicators and low overall mean p-values for final evaluations of the community classification (McCune and Grace 2002).

At the most significant group level per ISA, we applied plant community names within floristic levels (i.e., alliance and association names) to each field survey. We designated alliance and association names by reviewing species composition, degree of constancy, indicator species, and species cover values. Further, we reviewed each field survey within the context of the cluster to which it had been assigned to determine association names, and we employed an ordination (e.g., Non-metric multidimensional scaling) to review the main groupings of plots.

Upon revisiting each survey, some appeared to be misclassified in earlier versions of the cluster analysis, usually because of their rarity in the dataset. We classified these surveys based on their similarity to existing associations or defined as new provisional associations. Thus, we consulted pre-existing classifications and floras to locate analogous/similar classifications or descriptions of vegetation. A summary of the above analysis process is provided in the following steps:

- Run cover category cluster analysis to display a specific arrangement of field surveys based on species presence and abundance.
- Run Indicator Species Analysis (ISA) at each of the successive group levels for each of the Cluster Analysis dendrograms from 2 groups up to the maximum number of groups (all groups with at least 2 samples).
- Settle on the representative grouping level of each Cluster Analysis in preliminary labeling.
- Preliminarily label alliance and association for all surveys, noting indicator species from the ISA.
- Review existing classifications to determine relatedness of current dataset to existing alliances and associations, and assign each association and alliance based on review of species constancy and cover on a sample-by-sample basis.
- Review ordination of the same field surveys to identify main groupings of surveys.
- Re-label final alliance names for each survey and arrange in a database table.

By 2012, CNPS coordinated with the MOJN VMC about the newer 2010–2011 data that UNLV field crews collected for use in vegetation classification analysis, and we subsequently received new data in two batches for the analysis process. We initially analyzed data in two previous (preliminary and intermediate) classification analyses, when data from within LAKE and surrounding areas were available. Our analyses proceeded from 2012–2014 upon receiving new data.

We pooled the successive data analyses together in a Microsoft (MS) Access database to review and standardize classification names. We used the resulting analyses, in addition to existing classifications and keys, as guides to assign classification names of alliances and associations. We standardized the classification names with existing USNVC and other desert classifications, and we produced MS Access and Excel summary tables of the classification for review by our partners at NatureServe and CDFW. We placed this classification within a newly revised version of the USNVC hierarchy, by nesting alliances within groups and macrogroups. At the same time, we provided expert review of the new hierarchy and placed new alliances within this hierarchy; therefore, dialog with NatureServe and CDFW has been necessary to complete the hierarchical assignments.

To further examine and display patterns of plant community composition among groups and macrogroups, we used non-metric multidimensional scaling ordination (NMDS) in PC-ORD (McCune and Mefford 2006). In this ordination, we used Sørensen (Bray &Curtis) distance measures. We removed species found in fewer than three field surveys from the analysis. We also removed outlier surveys, based on having distance measures more than two standard deviations from the mean (of each survey from every other survey). We compared 50 iterations with real data and 50 iterations with randomized data to select a dimensionality. Then we performed 200 iterations with the chosen dimensionality to find a stable solution with minimal stress (McCune and Grace 2002). To assess the variance represented by each axis, we calculated the coefficient of determination between distances in the ordination space and distances in the original space (i.e., Sørensen [Bray &Curtis] distances). We additionally combined environmental variables in a secondary matrix to determine the correlation between environmental variables and the NMDS axes. We displayed correlations, with an R-value greater than 0.16, as vectors overlain on the NMDS ordination graph indicating the direction and strength of the correlations.

Upon classifying the vegetation, we conferred with NPS staff on the type, content and format of descriptions to be written. With input from Nita Tallent, Tammy Cook, and Tom Philippi, a decision was made for CNPS to write alliance-level descriptions for the local park areas. We also received input from MOJN I&M staff, Jean Pan, and NatureServe staff, Kristin Snow and Marion Reid, on the format and content for the descriptions. We drafted sets of alliance-level vegetation descriptions, including woodland, shrub, and herbaceous vegetation types, which we merged subsequently into a complete set of descriptions organized by the USNVC hierarchy. We supplemented data compilation with information from literature searches.

Subsequently, NPS has funded association-level descriptions for those types that were new to the USNVC. CNPS staff wrote local descriptions for all associations with a sample size of at least 3 or more that resulted from the classification, while NatureServe wrote global descriptions for all associations that had a sample size of at least 10 and/or that had at least one other literature citation supporting the vegetation type. NatureServe also assigned associations with database codes as either CEGL (community element global) or CEPP (community element proposed, or provisional associations) for all associations from this project.

NPS has later funded data collection and written descriptions for new classification units at CAMO once the management of that area transitioned from the Bureau of Land Management (BLM) to NPS.

This included two grassland vegetation associations. Additionally, we received another set of DEVA data from Slaton (data from 2015–2018; n=157), from a separate BLM-funded project. We coanalyzed this later dataset with other data from the Owens Valley to obtain classification names, and we subsequently archived the most recent data in the same PLOTS database as the other compiled data for MOJN. Since these datasets were collected after the main analysis and description writing, we primarily appended the plot/survey numbers at the end of the written descriptions and made minor updates to the descriptions.

Mapping Classification

Mapping at LAKE of vegetation alliances and higher-level group and macrogroups has been completed (see Salas et al. 2016); the mapping at MOJA began in 2015 and will be completed in 2020; and mapping at DEVA is occurring in subsequently by 2021. The lead mapping contractor for LAKE was David Salas at Bureau of Reclamation (BOR), and for MOJA and DEVA is Dan Cogan of Cogan Technology, Inc. CNPS staff have provided David Salas and Dan Cogan with the compiled data sets and the resulting alliance-level classification for LAKE, MOJA and DEVA, and we have addressed questions on the plot data during the LAKE mapping. This classification information also has been used to establish working map classifications at the alliance level and at higher group and macrogroup levels.

Based on the analysis of legacy and new samples at LAKE, CNPS staff has worked with BOR and with Cogan Technology, Inc.'s mapping staff to translate and simplify the classification of alliances (e.g., *Quercus turbinella* Shrubland Alliance) and landform types (e.g., playa and cultural/ornamental developed mapping units) into a coarser mapping classification. CNPS also has assisted BOR with comparing and reconciling differences in the vegetation map units at the overlapping, border area with Grand Canyon-Parashant National Monument (GRCA-PARA) and LAKE.

Results and Discussion

Using data received by MOJN I&M and various partners from 2009–2013, CNPS has compiled approximately 9,000 vegetation data records into an MS Access database. This database holds a wealth of information regarding vegetation communities, including local species presence and distribution. The data within this database will prove useful for years to come in assessing climate driven changes, shifts in dominance, and variation in species assemblages across the large area of the Mojave Desert. Already, this dataset has been used to assess the range and extent of blackbrush scrub (*Coleogyne ramosissima*) by NPS and USGS.

Of the surveys available, approximately 4,000 had adequate vegetation and/or landform information (i.e., species composition and abundance data) to inform the classification of LAKE, DEVA, MOJA, CAMO, and environs. Upon combining datasets and analyzing them using agglomerative cluster analysis, indicator species analysis, and other summary statistics using the PC-ORD suite of multivariate software tools, we found the newly compiled dataset for analysis to be large and complex in nature.

Thus, we split up the dataset into smaller subsets to perform successive cluster and indicator species analyses. The first cluster analysis run provided a separation of the field surveys into nine different groups, based on where a peak in the number of significant indicator species occurred. These nine groups included the following significant indicator taxa:

- Artemisia tridentata, Pinus monophylla, Ephedra viridis, Elymus elymoides, Chrysothamnus viscidiflorus, Artemisia tridentata spp. vaseyana (193 plots)
- Atriplex confertifolia, Tetradymia axillaris, Krascheninnikovia lanata, Lycium andersonii, Picrothamnus desertorum, Grayia spinosa (293 plots)
- Yucca schidigera, Porophyllum gracile and other herbs, Cryptogamic crust (721 plots)
- Suaeda moquinii, Salsola, Pluchea sericea, Distichlis spicata, Atriplex polycarpa (474 plots)
- Ambrosia eriocentra, Chilopsis linearis, Acacia greggii, Adenophyllum cooperi, Hymenoclea salsola (297 plots)
- Plantago ovata, Encelia farinosa, Atriplex hymenelytra, Chorizanthe rigida and other herbs (590 plots)
- Gutierrezia sarothrae, Prunus fasciculata, Artemisia ludoviciana, Rhus trilobata, Yucca baccata, Sphaeralcea ambigua, Baccharis sergiloides (535 plots)
- Ambrosia dumosa, Larrea tridentata, Krameria erecta, Cylindropuntia ramosissima, Senna armata, Encelia frutescens, Cylindropuntia echinocarpa (424 plots)*
- Ericameria cooperi, Ephedra nevadensis, Pleuraphis rigida, Coleogyne ramosissima, Gutierrezia microcephala (326 plots)*

We analyzed these nine groups separately using cluster analysis and ISA. The latter two groups (*) were from the Johnson dataset of toe-point transects, a sampling technique that is non-standard

relative to the plot- or stand-based techniques by which all other data were collected. Out of the 750 field surveys included from Johnson, 736 surveys grouped together into these latter two groups, and 14 other surveys were included in other groups above. Because most of the Johnson data grouped apart from the rest of the data, we analyzed the Johnson data separately.

The final classification has resulted in the identification of 105 alliances and landform types, and over 240 associations. These alliances and associations are nested within the upper levels of the newly revised USNVC hierarchy (see Table 3). Upon evaluating the revised USNVC hierarchy and previously described alliances, ecologists with CDFW, CNPS and NatureServe also have proposed and incorporated updates to this hierarchy, including new alliances and changes in upper-level hierarchy placements for some existing alliances. For example, temperate wetland shrubland and herbaceous groups, which had been designated in a Formation (e.g., 2.B.6. Temperate & Boreal Freshwater Marsh, Wet Meadow & Shrubland Formation), have been changed to nest within a separate Subclass level (i.e., 2.C. Shrub & Herb Wetland Subclass, instead of under 2.B. Temperate & Boreal Grassland & Shrubland Subclass). These recent changes are reflected in the classification, which is nested within the USNVC hierarchy, for all four park units (see Table 3).

By providing expert review and newly collected data, we are better able to represent desert ecosystems in the USNVC. Importantly, some additional revisions are a direct result of this current effort, in which we have placed new alliances within the revised hierarchy and moved others to more appropriate locations within the hierarchy. However, since the hierarchy is still undergoing peer-review, changes like this are expected to occur even after this project is completed, and future updates will be needed.

Based on the analysis of almost 640 legacy and new surveys at LAKE, 51 alliances and 108 associations from LAKE are nested within the upper levels of the newly revised USNVC hierarchy. A diagram that geographically displays the location of vegetation field surveys representing the major alliances for the LAKE classification is provided in Appendix B. This classification has been subsequently reviewed and vetted by partners at MOJN (Jeanne Taylor), NatureServe (Mark Hall and Keith Schulz) and CDFW (Todd Keeler-Wolf) in 2012.

The LAKE area has since been mapped at either the alliance or higher level units in the USNVC hierarchy (see Salas et al. 2016). For the map area, alliance-level updates or changes are reflected specifically in Table 4 for LAKE and the map buffer area with GRCA-PARA. During this classification and mapping effort, we have made a variety of recommendations and/or updates for the USNVC classification in this region. For example, *Ephedra* spp. - *Leymus salinus* - *Eriogonum corymbosum* Badlands Cold Desert Sparse Vegetation Alliance has been recently redefined by NatureServe, instead of the former *Ephedra torreyana* Sparsely Vegetated Alliance. Other recent recommendations that were accepted include an *Encelia farinosa* Desert Scrub Alliance and a mixed *Prunus fasciculata* - *Salazaria mexicana* Shrubland Alliance, instead of separate alliances for these two taxa previously described in Sawyer et al. (2009) and Evens et al. (2012). Other alliance concept changes during the course of peer-review in the USNVC include the *Fouquieria splendens* Desert Scrub alliance being merged with the *Larrea tridentata* - *Encelia farinosa* alliance. While the USNVC has recently merged these two alliances into the *Larrea tridentata* - *Encelia farinosa* -

Fouquieria splendens Upper Bajada & Rock outcrop Desert Scrub Alliance, we have kept them separated here because the two types were mapped in different mapping units at LAKE.

Table 3. List of vegetation alliances, nested within the USNVC hierarchy, found at DEVA, LAKE, MOJA, and CAMO.

Class	Subclass	Formation	Division	Macrogroup	Group	Alliance
Forest to Open Woodland	1.B. Temperate & Boreal Forest	1.B.1. Warm Temperate Forest & Woodland	1.B.1.Nc. Californian Warm Temperate Forest	M009. Californian Forest & Woodland	G195. Californian Broadleaf Forest & Woodland	Quercus chrysolepis - Quercus kelloggii
	1.B. Temperate & Boreal Forest	1.B.2. Cool Temperate Forest & Woodland	1.B.2.Nb. Rocky Mountain Forest & Woodland	M020. Rocky Mountain Subalpine-High Montane Conifer Forest	G224. Intermountain Basins Subalpine Limber Pine - Bristlecone Pine Woodland	Pinus flexilis
	1.B. Temperate & Boreal Forest	1.B.2. Cool Temperate Forest & Woodland	1.B.2.Nb. Rocky Mountain Forest & Woodland	M020. Rocky Mountain Subalpine-High Montane Conifer Forest	G224. Intermountain Basins Subalpine Limber Pine - Bristlecone Pine Woodland	Pinus longaeva
	1.B. Temperate & Boreal Forest	1.B.2. Cool Temperate Forest & Woodland	1.B.2.Nb. Rocky Mountain Forest & Woodland	M022. Southern Rocky Mountain Lower Montane Forest	G226. Southern Rocky Mountain White Fir - Douglas- fir Dry Forest	Abies concolor Dry
	1.B. Temperate & Boreal Forest	1.B.2. Cool Temperate Forest & Woodland	1.B.2.Nc. Western North American Pinyon - Juniper Woodland & Scrub	M026. Intermountain Singleleaf Pinyon - Juniper Woodland	G246. Colorado Plateau-Great Basin Juniper Open Woodland	Juniperus osteosperma / Shrub Understory
	1.B. Temperate & Boreal Forest	1.B.2. Cool Temperate Forest & Woodland	1.B.2.Nc. Western North American Pinyon - Juniper Woodland & Scrub	M026. Intermountain Singleleaf Pinyon - Juniper Woodland	G247. Great Basin Pinyon - Juniper Woodland	Pinus monophylla - Juniperus osteosperma / Shrub Understory
	1.B. Temperate & Boreal Forest	1.B.2. Cool Temperate Forest & Woodland	1.B.2.Nc. Western North American Pinyon - Juniper Woodland & Scrub	M026. Intermountain Singleleaf Pinyon - Juniper Woodland	G249. Intermountain Basins Curl-leaf Mountain-mahogany Woodland & Scrub	Cercocarpus ledifolius / Shrub Understory
	1.B. Temperate & Boreal Forest	1.B.2. Cool Temperate Forest & Woodland	1.B.2.Nc. Western North American Pinyon - Juniper Woodland & Scrub	M027. Southern Rocky Mountain-Colorado Plateau Two-needle Pinyon - Juniper Woodland	G250. Colorado Plateau Pinyon - Juniper Woodland	Pinus edulis - Juniperus osteosperma / Shrub
	1.B. Temperate & Boreal Forest	1.B.2. Cool Temperate Forest & Woodland	1.B.2.Nd. Vancouverian Forest & Woodland	M025. Vancouverian Subalpine Forest	G243. Sierra-Cascade Cold- Dry Subalpine Woodland	Juniperus occidentalis var. australis - Pinus albicaulis
	1.B. Temperate & Boreal Forest	1.B.3. Temperate Flooded & Swamp Forest	1.B.3.Nd. Western North American Interior Flooded Forest	M036. Interior Warm & Cool Desert Riparian Forest	G797. Western Interior Riparian Forest & Woodland	Populus fremontii - Fraxinus velutina - Salix gooddingii
	1.B. Temperate & Boreal Forest	1.B.3. Temperate Flooded & Swamp Forest	1.B.3.Nd. Western North American Interior Flooded Forest	M036. Interior Warm & Cool Desert Riparian Forest	G797. Western Interior Riparian Forest & Woodland	Salix gooddingii - Salix laevigata

Table 3 (continued). List of vegetation alliances, nested within the USNVC hierarchy, found at DEVA, LAKE, MOJA, and CAMO.

Class	Subclass	oclass Formation Division Made		Macrogroup	Group	Alliance	
Forest to Open Woodland (continued)	1.B. Temperate & Boreal Forest	1.B.3. Temperate Flooded & Swamp Forest	1.B.3.Nd. Western North American Interior Flooded Forest	M298. Interior West Ruderal Flooded & Swamp Forest & Woodland	G510. Interior West Ruderal Riparian Forest & Scrub	Rubus armeniacus - Sesbania punicea - Ficus carica Ruderal	
	1.B. Temperate & Boreal Forest	1.B.3. Temperate Flooded & Swamp Forest	1.B.3.Nd. Western North American Interior Flooded Forest	M298. Interior West Ruderal Flooded & Swamp Forest & Woodland	G510. Interior West Ruderal Riparian Forest & Scrub	Phoenix dactylifera - Washingtonia filifera Ruderal	
	1.B. Temperate & Boreal Forest	1.B.3. Temperate Flooded & Swamp Forest	1.B.3.Nd. Western North American Interior Flooded Forest	M298. Interior West Ruderal Flooded & Swamp Forest & Woodland	G510. Interior West Ruderal Riparian Forest & Scrub	Tamarix spp. Ruderal	
Grassland (2.B. Temperate & Boreal Grassland & Shrubland	2.B.1. Mediterranean Scrub & Grassland	2.B.1.Na. Californian Scrub & Grassland	M045. Californian Annual & Perennial Grassland	G766. Californian Annual Grassland & Forb Meadow	Amsinckia menziesii - Amsinckia tessellata - Phacelia spp.	
	2.B. Temperate & Boreal Grassland & Shrubland	2.B.2. Temperate Grassland & Shrubland	2.B.2.Na. Western North American Grassland & Shrubland	M048. Central Rocky Mountain Montane-Foothill Grassland & Shrubland	G305. Central Rocky Mountain-North Pacific High Montane Mesic Shrubland	Abies lasiocarpa - Populus tremuloides / Acer glabrum	
	2.B. Temperate & Boreal Grassland & Shrubland	2.B.2. Temperate Grassland & Shrubland	2.B.2.Na. Western North American Grassland & Shrubland	M049. Southern Rocky Mountain Montane Shrubland	G276. Southern Rocky Mountain Mountain-mahogany - Mixed Foothill Shrubland	Amelanchier utahensis - Cercocarpus montanus - Cercocarpus intricatus	
	2.B. Temperate & Boreal Grassland & Shrubland	2.B.2. Temperate Grassland & Shrubland	2.B.2.Na. Western North American Grassland & Shrubland	M168. Rocky Mountain- Vancouverian Subalpine-High Montane Mesic Meadow	G271. Rocky Mountain-North Pacific Subalpine-Montane Mesic Grassland & Meadow	Poa secunda - Muhlenbergia richardsonis - Carex douglasii	
	2.B. Temperate & Boreal Grassland & Shrubland	2.B.2. Temperate Grassland & Shrubland	2.B.2.Nd. Western North American Interior Chaparral	M091. Warm Interior Chaparral	G281. Western Madrean Chaparral	Arctostaphylos pungens - Arctostaphylos pringlei - Ceanothus greggii	
	2.B. Temperate & Boreal Grassland & Shrubland	2.B.2. Temperate Grassland & Shrubland	2.B.2.Nd. Western North American Interior Chaparral	M091. Warm Interior Chaparral	G281. Western Madrean Chaparral	Quercus turbinella	
	2.C. Shrub & Herb Wetland	2.C.4. Temperate to Polar Freshwater Marsh, Wet Meadow & Shrubland	2.C.4.Nb. Western North American Temperate & Boreal Freshwater Marsh, Wet Meadow & Shrubland	M075. Western North American Montane-Subalpine-Boreal Marsh, Wet Meadow & Shrubland	G521. Vancouverian-Rocky Mountain Montane Wet Meadow & Marsh	Juncus balticus - Juncus mexicanus	

Table 3 (continued). List of vegetation alliances, nested within the USNVC hierarchy, found at DEVA, LAKE, MOJA, and CAMO.

Class	Subclass	Formation	Division	Macrogroup	Group	Alliance
2. Shrubland & Grassland (continued)	2.C. Shrub & Herb Wetland	2.C.4. Temperate to Polar Freshwater Marsh, Wet Meadow & Shrubland	2.C.4.Nb. Western North American Temperate & Boreal Freshwater Marsh, Wet Meadow & Shrubland	M075. Western North American Montane-Subalpine-Boreal Marsh, Wet Meadow & Shrubland	G526. Rocky Mountain-Great Basin Lowland-Foothill Riparian Shrubland	Rhus trilobata - Crataegus rivularis - Forestiera pubescens
	2.C. Shrub & Herb Wetland	2.C.4. Temperate to Polar Freshwater Marsh, Wet Meadow & Shrubland	2.C.4.Nb. Western North American Temperate & Boreal Freshwater Marsh, Wet Meadow & Shrubland	Shrubland		Cornus sericea - Dasiphora fruticosa ssp. floribunda - Ribes spp.
	2.C. Shrub & Herb Wetland	2.C.4. Temperate to Polar Freshwater Marsh, Wet Meadow & Shrubland	2.C.4.Nb. Western North American Temperate & Boreal Freshwater Marsh, Wet Meadow & Shrubland	M888. Arid West Interior Freshwater Marsh	G531. Arid West Interior Freshwater Marsh	Schoenoplectus americanus - Schoenoplectus acutus - Schoenoplectus californicus Marsh
	2.C. Shrub & Herb Wetland	2.C.4. Temperate to Polar Freshwater Marsh, Wet Meadow & Shrubland	2.C.4.Nb. Western North American Temperate & Boreal Freshwater Marsh, Wet Meadow & Shrubland	M888. Arid West Interior Freshwater Marsh G531. Arid West Interior Freshwater Marsh		Typha domingensis - Typha latifolia - Typha angustifolia Western Marsh
	2.C. Shrub & Herb Wetland	2.C.4. Temperate to Polar Freshwater Marsh, Wet Meadow & Shrubland	2.C.4.Nb. Western North American Temperate & Boreal Freshwater Marsh, Wet Meadow & Shrubland	M301. Western North American Ruderal Marsh, Wet Meadow & Shrubland	G524. Western North American Ruderal Marsh, Wet Meadow & Shrubland	Phragmites australis - Arundo donax - Alopecurus pratensis Ruderal Marsh
	2.C. Shrub & Herb Wetland	2.C.4. Temperate to Polar Freshwater Marsh, Wet Meadow & Shrubland	2.C.4.Nc. Southwestern North American Warm Desert Freshwater Marsh & Bosque	M076. Warm Desert Lowland Freshwater Marsh, Wet Meadow & Shrubland	G533. North American Warm Desert Riparian Low Bosque & Shrubland	Baccharis emoryi - Baccharis sergiloides
	2.C. Shrub & Herb Wetland	2.C.4. Temperate to Polar Freshwater Marsh, Wet Meadow & Shrubland	2.C.4.Nc. Southwestern North American Warm Desert Freshwater Marsh & Bosque	M076. Warm Desert Lowland Freshwater Marsh, Wet Meadow & Shrubland	G533. North American Warm Desert Riparian Low Bosque & Shrubland	Pluchea sericea
	2.C. Shrub & Herb Wetland	2.C.4. Temperate to Polar Freshwater Marsh, Wet Meadow & Shrubland	2.C.4.Nc. Southwestern North American Warm Desert Freshwater Marsh & Bosque	M076. Warm Desert Lowland Freshwater Marsh, Wet Meadow & Shrubland	G533. North American Warm Desert Riparian Low Bosque & Shrubland	Prosopis glandulosa - Prosopis velutina - Prosopis pubescens
	2.C. Shrub & Herb Wetland	2.C.4. Temperate to Polar Freshwater Marsh, Wet Meadow & Shrubland	2.C.4.Nc. Southwestern North American Warm Desert Freshwater Marsh & Bosque	M076. Warm Desert Lowland Freshwater Marsh, Wet Meadow & Shrubland	G533. North American Warm Desert Riparian Low Bosque & Shrubland	Salix exigua

Table 3 (continued). List of vegetation alliances, nested within the USNVC hierarchy, found at DEVA, LAKE, MOJA, and CAMO.

Class	Subclass	Formation	Division	Macrogroup	Group	Alliance
2. Shrubland & Grassland (continued)	2.C. Shrub & Herb Wetland	2.C.4. Temperate to Polar Freshwater Marsh, Wet Meadow & Shrubland	2.C.4.Nc. Southwestern North American Warm Desert Freshwater Marsh & Bosque	M076. Warm Desert Lowland Freshwater Marsh, Wet Meadow & Shrubland	G533. North American Warm Desert Riparian Low Bosque & Shrubland	Salix lasiolepis
	2.C. Shrub & Herb Wetland	2.C.4. Temperate to Polar Freshwater Marsh, Wet Meadow & Shrubland	2.C.4.Nc. Southwestern North American Warm Desert Freshwater Marsh & Bosque	M076. Warm Desert Lowland Freshwater Marsh, Wet Meadow & Shrubland	G533. North American Warm Desert Riparian Low Bosque & Shrubland	Vitis arizonica - Vitis girdiana
	2.C. Shrub & Herb Wetland	2.C.5. Salt Marsh	2.C.5.Nd. North American Western Interior Brackish Marsh, Playa & Shrubland	M082. Warm & Cool Desert Alkali-Saline Marsh, Playa & Shrubland	G537. North American Desert Alkaline-Saline Wet Scrub	Allenrolfea occidentalis
	2.C. Shrub & Herb Wetland	2.C.5. Salt Marsh	2.C.5.Nd. North American Western Interior Brackish Marsh, Playa & Shrubland	thwestern North m Desert		Atriplex lentiformis
	2.C. Shrub & Herb Wetland	2.C.5. Salt Marsh	2.C.5.Nd. North American Western Interior Brackish Marsh, Playa & Shrubland	Alkali-Saline Marsh, Playa &		Atriplex parryi
	2.C. Shrub & Herb Wetland	2.C.5. Salt Marsh	2.C.5.Nd. North American Western Interior Brackish Marsh, Playa & Shrubland	Alkali-Saline Marsh, Playa &		Sarcobatus vermiculatus
	2.C. Shrub & Herb Wetland	2.C.5. Salt Marsh	2.C.5.Nd. North American Western Interior Brackish Marsh, Playa & Shrubland	Alkali-Saline Marsh, Playa &		Suaeda moquinii - Salicornia rubra - Isocoma acraden
	2.C. Shrub & Herb Wetland	2.C.5. Salt Marsh	2.C.5.Nd. North American Western Interior Brackish Marsh, Playa & Shrubland	Alkali-Saline Marsh, Playa &		Cladium californicum
	2.C. Shrub & Herb Wetland	2.C.5. Salt Marsh	2.C.5.Nd. North American Western Interior Brackish Marsh, Playa & Shrubland	Alkali-Saline Marsh, Playa &		Calamagrostis scopulorum - Andropogon glomeratus
	2.C. Shrub & Herb Wetland	2.C.5. Salt Marsh	2.C.5.Nd. North American Western Interior Brackish Marsh, Playa & Shrubland	M082. Warm & Cool Desert Alkali-Saline Marsh, Playa & Shrubland	G538 North American Desert Alkaline-Saline Marsh & Playa	Distichlis spicata

Table 3 (continued). List of vegetation alliances, nested within the USNVC hierarchy, found at DEVA, LAKE, MOJA, and CAMO.

Class	Subclass	Formation	Division	Macrogroup	Group	Alliance
2. Shrubland & Grassland (continued)	2.C. Shrub & Herb Wetland	2.C.5. Salt Marsh	2.C.5.Nd. North American Western Interior Brackish Marsh, Playa & Shrubland	M082. Warm & Cool Desert Alkali-Saline Marsh, Playa & Shrubland	G538 North American Desert Alkaline-Saline Marsh & Playa	Eleocharis palustris - Eleocharis rostellata Alkaline-Saline
	2.C. Shrub & Herb Wetland	2.C.5. Salt Marsh	2.C.5.Nd. North American Western Interior Brackish Marsh, Playa & Shrubland	M082. Warm & Cool Desert Alkali-Saline Marsh, Playa & Shrubland	G538 North American Desert Alkaline-Saline Marsh & Playa	Anemopsis californica - Helianthus nuttallii - Solidago spectabilis
	2.C. Shrub & Herb Wetland	2.C.5. Salt Marsh	2.C.5.Nd. North American Western Interior Brackish Marsh, Playa & Shrubland	M082. Warm & Cool Desert Alkali-Saline Marsh, Playa & Shrubland	G538 North American Desert Alkaline-Saline Marsh & Playa	Sporobolus airoides - Muhlenbergia asperifolia - Spartina gracilis
	2.C. Shrub & Herb Wetland	2.C.5. Salt Marsh	2.C.5.Nd. North American Western Interior Brackish Marsh, Playa & Shrubland	M082. Warm & Cool Desert Alkali-Saline Marsh, Playa & Shrubland	G538 North American Desert Alkaline-Saline Marsh & Playa	Alliance undetermined, refer to group level
3. Desert & Semi- Desert	3.A. Warm Desert & Semi-Desert Woodland, Scrub & Grassland	3.A.2. Warm Desert & Semi- Desert Scrub & Grassland	3.A.2.Na. North American Warm Desert Scrub & Grassland	Desert Scrub Mixed Cacti Desert Scrub		Carnegiea gigantea - Parkinsonia microphylla - Prosopis velutina
	3.A. Warm Desert & Semi-Desert Woodland, Scrub & Grassland	3.A.2. Warm Desert & Semi- Desert Scrub & Grassland	3.A.2.Na. North American Warm Desert Scrub & Grassland	M088. Mojave-Sonoran Semi- Desert Scrub	G295. Mojave-Sonoran Bajada & Valley Desert Scrub	Ambrosia dumosa
	3.A. Warm Desert & Semi-Desert Woodland, Scrub & Grassland	3.A.2. Warm Desert & Semi- Desert Scrub & Grassland	3.A.2.Na. North American Warm Desert Scrub & Grassland	M088. Mojave-Sonoran Semi- Desert Scrub	G295. Mojave-Sonoran Bajada & Valley Desert Scrub	Cylindropuntia bigelovii
	3.A. Warm Desert & Semi-Desert Woodland, Scrub & Grassland	3.A.2. Warm Desert & Semi- Desert Scrub & Grassland	3.A.2.Na. North American Warm Desert Scrub & Grassland	M088. Mojave-Sonoran Semi- Desert Scrub	G295. Mojave-Sonoran Bajada & Valley Desert Scrub	Encelia farinosa
	3.A. Warm Desert & Semi-Desert Woodland, Scrub & Grassland	3.A.2. Warm Desert & Semi- Desert Scrub & Grassland	3.A.2.Na. North American Warm Desert Scrub & Grassland	M088. Mojave-Sonoran Semi- Desert Scrub	G295. Mojave-Sonoran Bajada & Valley Desert Scrub	Larrea tridentata
	3.A. Warm Desert & Semi-Desert Woodland, Scrub & Grassland	3.A.2. Warm Desert & Semi- Desert Scrub & Grassland	3.A.2.Na. North American Warm Desert Scrub & Grassland	M088. Mojave-Sonoran Semi- Desert Scrub	G295. Mojave-Sonoran Bajada & Valley Desert Scrub	Larrea tridentata - Ambrosia dumosa

Table 3 (continued). List of vegetation alliances, nested within the USNVC hierarchy, found at DEVA, LAKE, MOJA, and CAMO.

Class	Subclass	Formation	Division	Macrogroup	Group	Alliance
3. Desert & Semi- Desert (continued)	3.A. Warm Desert & Semi-Desert Woodland, Scrub & Grassland	3.A.2. Warm Desert & Semi- Desert Scrub & Grassland	3.A.2.Na. North American Warm Desert Scrub & Grassland	M088. Mojave-Sonoran Semi- Desert Scrub	G295. Mojave-Sonoran Bajada & Valley Desert Scrub	Larrea tridentata - Encelia farinosa - Fouquieria splendens
	3.A. Warm Desert & Semi-Desert Woodland, Scrub & Grassland	3.A.2. Warm Desert & Semi- Desert Scrub & Grassland	3.A.2.Na. North American Warm Desert Scrub & Grassland	M088. Mojave-Sonoran Semi- Desert Scrub	G675. North American Warm Semi-Desert Dune & Sand Flats	Dicoria canescens - Abronia villosa - Panicum urvilleanum
	3.A. Warm Desert & Semi-Desert Woodland, Scrub & Grassland	3.A.2. Warm Desert & Semi- Desert Scrub & Grassland	3.A.2.Na. North American Warm Desert Scrub & Grassland	M088. Mojave-Sonoran Semi- Desert Scrub	G675. North American Warm Semi-Desert Dune & Sand Flats	Pleuraphis rigida
	3.A. Warm Desert & Semi-Desert Woodland, Scrub & Grassland	3.A.2. Warm Desert & Semi- Desert Scrub & Grassland	3.A.2.Na. North American Warm Desert Scrub & Grassland	M092. North American Warm- Desert Xeric-Riparian Scrub	G541. Warm Semi-Desert Shrub & Herb Dry Wash & Colluvial Slope	Acacia greggii - Hyptis emoryi - Justicia californica
	3.A. Warm Desert & Semi-Desert Woodland, Scrub & Grassland	3.A.2. Warm Desert & Semi- Desert Scrub & Grassland	3.A.2.Na. North American Warm Desert Scrub & Grassland	M092. North American Warm- Desert Xeric-Riparian Scrub	G541. Warm Semi-Desert Shrub & Herb Dry Wash & Colluvial Slope	Chilopsis linearis - Psorothamnus spinosus
	3.A. Warm Desert & Semi-Desert Woodland, Scrub & Grassland	3.A.2. Warm Desert & Semi- Desert Scrub & Grassland	3.A.2.Na. North American Warm Desert Scrub & Grassland	M092. North American Warm- Desert Xeric-Riparian Scrub	G541. Warm Semi-Desert Shrub & Herb Dry Wash & Colluvial Slope	Encelia actonii - Encelia virginensis - Viguiera reticulata
	3.A. Warm Desert & Semi-Desert Woodland, Scrub & Grassland	3.A.2. Warm Desert & Semi- Desert Scrub & Grassland	3.A.2.Na. North American Warm Desert Scrub & Grassland	M092. North American Warm- Desert Xeric-Riparian Scrub	G541. Warm Semi-Desert Shrub & Herb Dry Wash & Colluvial Slope	Ephedra californica - Ephedra trifurca
	3.A. Warm Desert & Semi-Desert Woodland, Scrub & Grassland	3.A.2. Warm Desert & Semi- Desert Scrub & Grassland	3.A.2.Na. North American Warm Desert Scrub & Grassland	M092. North American Warm- Desert Xeric-Riparian Scrub	G541. Warm Semi-Desert Shrub & Herb Dry Wash & Colluvial Slope	Ericameria paniculata
	3.A. Warm Desert & Semi-Desert Woodland, Scrub & Grassland	3.A.2. Warm Desert & Semi- Desert Scrub & Grassland	3.A.2.Na. North American Warm Desert Scrub & Grassland	M092. North American Warm- Desert Xeric-Riparian Scrub	G541. Warm Semi-Desert Shrub & Herb Dry Wash & Colluvial Slope	Fallugia paradoxa
	3.A. Warm Desert & Semi-Desert Woodland, Scrub & Grassland	3.A.2. Warm Desert & Semi- Desert Scrub & Grassland	3.A.2.Na. North American Warm Desert Scrub & Grassland	M092. North American Warm- Desert Xeric-Riparian Scrub	G541. Warm Semi-Desert Shrub & Herb Dry Wash & Colluvial Slope	Hymenoclea salsola - Bebbia juncea Includes: Desert Wash and River Bottom Sparsely Vegetated

Table 3 (continued). List of vegetation alliances, nested within the USNVC hierarchy, found at DEVA, LAKE, MOJA, and CAMO.

Class	Subclass	Formation	Division	Macrogroup	Group	Alliance
3. Desert & Semi- Desert (continued)	3.A. Warm Desert & Semi-Desert Woodland, Scrub & Grassland	3.A.2. Warm Desert & Semi- Desert Scrub & Grassland	3.A.2.Na. North American Warm Desert Scrub & Grassland	M092. North American Warm- Desert Xeric-Riparian Scrub	G541. Warm Semi-Desert Shrub & Herb Dry Wash & Colluvial Slope	Prunus fasciculata- Salazaria mexicana
	3.A. Warm Desert & Semi-Desert Woodland, Scrub & Grassland	3.A.2. Warm Desert & Semi- Desert Scrub & Grassland	3.A.2.Na. North American Warm Desert Scrub & Grassland	M092. North American Warm- Desert Xeric-Riparian Scrub	G541. Warm Semi-Desert Shrub & Herb Dry Wash & Colluvial Slope	Psorothamnus fremontii - Psorothamnus polydenius
	3.A. Warm Desert & Semi-Desert Woodland, Scrub & Grassland	3.A.2. Warm Desert & Semi- Desert Scrub & Grassland	3.A.2.Na. North American Warm Desert Scrub & Grassland	M117. North American Warm Semi-Desert Cliff, Scree & Rock Vegetation	G569. North American Warm Semi-Desert Cliff, Scree & Pavement Sparse Vegetation	Aloysia wrightii - Pericome caudata - Ephedra nevadensis
	3.A. Warm Desert & Semi-Desert Woodland, Scrub & Grassland	3.A.2. Warm Desert & Semi- Desert Scrub & Grassland	3.A.2.Na. North American Warm Desert Scrub & Grassland	M117. North American Warm Semi-Desert Cliff, Scree & Rock Vegetation	G569. North American Warm Semi-Desert Cliff, Scree & Pavement Sparse Vegetation	Atriplex hymenelytra
	3.A. Warm Desert & Semi-Desert Woodland, Scrub & Grassland	3.A.2. Warm Desert & Semi- Desert Scrub & Grassland	3.A.2.Na. North American Warm Desert Scrub & Grassland	M117. North American Warm Semi-Desert Cliff, Scree & Rock Vegetation	G569. North American Warm Semi-Desert Cliff, Scree & Pavement Sparse Vegetation	Chorizanthe rigida - Geraea canescens Desert Pavement
	3.A. Warm Desert & Semi-Desert Woodland, Scrub & Grassland	3.A.2. Warm Desert & Semi- Desert Scrub & Grassland	3.A.2.Na. North American Warm Desert Scrub & Grassland	M117. North American Warm Semi-Desert Cliff, Scree & Rock Vegetation	G569. North American Warm Semi-Desert Cliff, Scree & Pavement Sparse Vegetation	Peucephyllum schottii - Pleurocoronis pluriseta
	3.A. Warm Desert & Semi-Desert Woodland, Scrub & Grassland	3.A.2. Warm Desert & Semi- Desert Scrub & Grassland	3.A.2.Na. North American Warm Desert Scrub & Grassland	M512. North American Warm Desert Ruderal Scrub & Grassland	G677. North American Warm Desert Ruderal Scrub & Grassland	Bromus rubens - Schismus arabicus - Schismus barbatus Ruderal
	3.A. Warm Desert & Semi-Desert Woodland, Scrub & Grassland	3.A.2. Warm Desert & Semi- Desert Scrub & Grassland	3.A.2.Na. North American Warm Desert Scrub & Grassland	M512. North American Warm Desert Ruderal Scrub & Grassland	G677. North American Warm Desert Ruderal Scrub & Grassland	Brassica tournefortii - Malcolmia africana Ruderal
	3.B. Cool Semi-Desert Scrub & Grassland	3.B.1. Cool Semi-Desert Scrub & Grassland	3.B.1.Ne. Western North American Cool Semi-Desert Scrub & Grassland	M093. Great Basin Saltbush Scrub	G300. Intermountain Shadscale - Saltbush Scrub	Atriplex canescens
	3.B. Cool Semi-Desert Scrub & Grassland	3.B.1. Cool Semi-Desert Scrub & Grassland	3.B.1.Ne. Western North American Cool Semi-Desert Scrub & Grassland	M093. Great Basin Saltbush Scrub	G300. Intermountain Shadscale - Saltbush Scrub	Atriplex confertifolia

Table 3 (continued). List of vegetation alliances, nested within the USNVC hierarchy, found at DEVA, LAKE, MOJA, and CAMO.

Class	Subclass	Formation	Division	Macrogroup	Group	Alliance
3. Desert & Semi- Desert (continued)	3.B. Cool Semi-Desert Scrub & Grassland	3.B.1. Cool Semi-Desert Scrub & Grassland	3.B.1.Ne. Western North American Cool Semi-Desert Scrub & Grassland	M093. Great Basin Saltbush Scrub	G300. Intermountain Shadscale - Saltbush Scrub	Atriplex polycarpa
	3.B. Cool Semi-Desert Scrub & Grassland	3.B.1. Cool Semi-Desert Scrub & Grassland	3.B.1.Ne. Western North American Cool Semi-Desert Scrub & Grassland	M095. Great Basin & Intermountain Xeric-Riparian Scrub	G559. Cool Semi-Desert Shrub & Herb Wash-Arroyo	Ericameria nauseosa
	3.B. Cool Semi-Desert Scrub & Grassland	3.B.1. Cool Semi-Desert Scrub & Grassland	3.B.1.Ne. Western North American Cool Semi-Desert Scrub & Grassland	M118. Intermountain Basins Cliff, Scree & Badland Sparse Vegetation	G570. Intermountain Basins Cliff, Scree & Badland Sparse Vegetation	Ephedra viridis - Chrysothamnus viscidiflorus - Rhus trilobata Talus Sparse
	3.B. Cool Semi-Desert Scrub & Grassland	3.B.1. Cool Semi-Desert Scrub & Grassland	3.B.1.Ne. Western North American Cool Semi-Desert Scrub & Grassland	M118. Intermountain Basins Cliff, Scree & Badland Sparse Vegetation	G570. Intermountain Basins Cliff, Scree & Badland Sparse Vegetation	Ephedra spp Leymus salinus - Eriogonum corymbosum
	3.B. Cool Semi-Desert Scrub & Grassland	3.B.1. Cool Semi-Desert Scrub & Grassland	3.B.1.Ne. Western North American Cool Semi-Desert Scrub & Grassland	M169. Great Basin- Intermountain Tall Sagebrush Steppe & Shrubland	G302. Intermountain Mesic Tall Sagebrush Steppe & Shrubland	Purshia tridentata - Artemisia tridentata
	3.B. Cool Semi-Desert Scrub & Grassland	3.B.1. Cool Semi-Desert Scrub & Grassland	3.B.1.Ne. Western North American Cool Semi-Desert Scrub & Grassland	M169. Great Basin- Intermountain Tall Sagebrush Steppe & Shrubland	G303. Intermountain Dry Tall Sagebrush Steppe & Shrubland	Artemisia tridentata - Mixed Shrub
	3.B. Cool Semi-Desert Scrub & Grassland	3.B.1. Cool Semi-Desert Scrub & Grassland	3.B.1.Ne. Western North American Cool Semi-Desert Scrub & Grassland	M169. Great Basin- Intermountain Tall Sagebrush Steppe & Shrubland	G304. Intermountain Mountain Big Sagebrush Steppe & Shrubland	Artemisia tridentata ssp. vaseyana
	3.B. Cool Semi-Desert Scrub & Grassland	3.B.1. Cool Semi-Desert Scrub & Grassland	3.B.1.Ne. Western North American Cool Semi-Desert Scrub & Grassland	M170. Great Basin- Intermountain Dwarf Sagebrush Steppe & Shrubland	G308. Intermountain Low & Black Sagebrush Steppe & Shrubland	Artemisia arbuscula ssp. arbuscula
	3.B. Cool Semi-Desert Scrub & Grassland	3.B.1. Cool Semi-Desert Scrub & Grassland	3.B.1.Ne. Western North American Cool Semi-Desert Scrub & Grassland	M170. Great Basin- Intermountain Dwarf Sagebrush Steppe & Shrubland	G308. Intermountain Low & Black Sagebrush Steppe & Shrubland	Artemisia nova
	3.B. Cool Semi-Desert Scrub & Grassland	3.B.1. Cool Semi-Desert Scrub & Grassland	3.B.1.Ne. Western North American Cool Semi-Desert Scrub & Grassland	M171. Great Basin- Intermountain Dry Shrubland & Grassland	G296. Mojave Mid-Elevation Mixed Desert Scrub	Amphipappus fremontii - Salvia funerea

Table 3 (continued). List of vegetation alliances, nested within the USNVC hierarchy, found at DEVA, LAKE, MOJA, and CAMO.

Class	Subclass	Formation Division Macrogroup		Group	Alliance	
3. Desert & Semi- Desert (continued)	3.B. Cool Semi-Desert Scrub & Grassland	3.B.1. Cool Semi-Desert Scrub & Grassland	3.B.1.Ne. Western North American Cool Semi-Desert Scrub & Grassland	M171. Great Basin- Intermountain Dry Shrubland & Grassland	G296. Mojave Mid-Elevation Mixed Desert Scrub	Coleogyne ramosissima
	3.B. Cool Semi-Desert Scrub & Grassland	3.B.1. Cool Semi-Desert Scrub & Grassland	3.B.1.Ne. Western North American Cool Semi-Desert Scrub & Grassland	M171. Great Basin- Intermountain Dry Shrubland & Grassland	G296. Mojave Mid-Elevation Mixed Desert Scrub	Cylindropuntia acanthocarpa / Pleuraphis rigida
	3.B. Cool Semi-Desert Scrub & Grassland	3.B.1. Cool Semi-Desert Scrub & Grassland	3.B.1.Ne. Western North American Cool Semi-Desert Scrub & Grassland	M171. Great Basin- Intermountain Dry Shrubland & Grassland	G296. Mojave Mid-Elevation Mixed Desert Scrub	Ephedra funerea
	3.B. Cool Semi-Desert Scrub & Grassland	3.B.1. Cool Semi-Desert Scrub & Grassland	3.B.1.Ne. Western North American Cool Semi-Desert Scrub & Grassland	M171. Great Basin- Intermountain Dry Shrubland & Grassland	G296. Mojave Mid-Elevation Mixed Desert Scrub	Ephedra nevadensis - Lycium andersonii - Grayia spinosa
	3.B. Cool Semi-Desert Scrub & Grassland	3.B.1. Cool Semi-Desert Scrub & Grassland	3.B.1.Ne. Western North American Cool Semi-Desert Scrub & Grassland	M171. Great Basin- Intermountain Dry Shrubland & Grassland	G296. Mojave Mid-Elevation Mixed Desert Scrub	Eriogonum fasciculatum - Viguiera parishii
	3.B. Cool Semi-Desert Scrub & Grassland	3.B.1. Cool Semi-Desert Scrub & Grassland	3.B.1.Ne. Western North American Cool Semi-Desert Scrub & Grassland	M171. Great Basin- Intermountain Dry Shrubland & Grassland	G296. Mojave Mid-Elevation Mixed Desert Scrub	Eriogonum wrightii - Eriogonum heermannii -Buddleja utahensis
	3.B. Cool Semi-Desert Scrub & Grassland	3.B.1. Cool Semi-Desert Scrub & Grassland	3.B.1.Ne. Western North American Cool Semi-Desert Scrub & Grassland	M171. Great Basin- Intermountain Dry Shrubland & Grassland	G296. Mojave Mid-Elevation Mixed Desert Scrub	Juniperus californica
	3.B. Cool Semi-Desert Scrub & Grassland	3.B.1. Cool Semi-Desert Scrub & Grassland	3.B.1.Ne. Western North American Cool Semi-Desert Scrub & Grassland	M171. Great Basin- Intermountain Dry Shrubland & Grassland	G296. Mojave Mid-Elevation Mixed Desert Scrub	Menodora spinescens
	3.B. Cool Semi-Desert Scrub & Grassland	3.B.1. Cool Semi-Desert Scrub & Grassland	3.B.1.Ne. Western North American Cool Semi-Desert Scrub & Grassland	M171. Great Basin- Intermountain Dry Shrubland & Grassland	G296. Mojave Mid-Elevation Mixed Desert Scrub	Mortonia utahensis
	3.B. Cool Semi-Desert Scrub & Grassland	3.B.1. Cool Semi-Desert Scrub & Grassland	3.B.1.Ne. Western North American Cool Semi-Desert Scrub & Grassland	M171. Great Basin- Intermountain Dry Shrubland & Grassland	G296. Mojave Mid-Elevation Mixed Desert Scrub	Purshia stansburiana

Table 3 (continued). List of vegetation alliances, nested within the USNVC hierarchy, found at DEVA, LAKE, MOJA, and CAMO.

Class	Subclass	Formation	Division	Macrogroup	Group	Alliance
3. Desert & Semi- Desert (continued)	3.B. Cool Semi-Desert Scrub & Grassland	3.B.1. Cool Semi-Desert Scrub & Grassland	3.B.1.Ne. Western North American Cool Semi-Desert Scrub & Grassland	M171. Great Basin- Intermountain Dry Shrubland & Grassland	G296. Mojave Mid-Elevation Mixed Desert Scrub	Yucca brevifolia
	3.B. Cool Semi-Desert Scrub & Grassland	3.B.1. Cool Semi-Desert Scrub & Grassland	3.B.1.Ne. Western North American Cool Semi-Desert Scrub & Grassland	M171. Great Basin- Intermountain Dry Shrubland & Grassland	G296. Mojave Mid-Elevation Mixed Desert Scrub	Yucca schidigera
	3.B. Cool Semi-Desert Scrub & Grassland	3.B.1. Cool Semi-Desert Scrub & Grassland	3.B.1.Ne. Western North American Cool Semi-Desert Scrub & Grassland	M171. Great Basin- Intermountain Dry Shrubland & Grassland	G312. Colorado Plateau Blackbrush - Mormon-tea Shrubland	Ephedra viridis
	3.B. Cool Semi-Desert Scrub & Grassland	3.B.1. Cool Semi-Desert Scrub & Grassland	3.B.1.Ne. Western North American Cool Semi-Desert Scrub & Grassland	M171. Great Basin- Intermountain Dry Shrubland & Grassland	G310. Intermountain Semi- Desert Steppe & Shrubland	Chrysothamnus viscidiflorus
	3.B. Cool Semi-Desert Scrub & Grassland	3.B.1. Cool Semi-Desert Scrub & Grassland	3.B.1.Ne. Western North American Cool Semi-Desert Scrub & Grassland	M171. Great Basin- Intermountain Dry Shrubland & Grassland	G310. Intermountain Semi- Desert Steppe & Shrubland	Ericameria teretifolia
	3.B. Cool Semi-Desert Scrub & Grassland	3.B.1. Cool Semi-Desert Scrub & Grassland	3.B.1.Ne. Western North American Cool Semi-Desert Scrub & Grassland	M171. Great Basin- Intermountain Dry Shrubland & Grassland	G310. Intermountain Semi- Desert Steppe & Shrubland	Gutierrezia sarothrae - Gutierrezia microcephala
	3.B. Cool Semi-Desert Scrub & Grassland	3.B.1. Cool Semi-Desert Scrub & Grassland	3.B.1.Ne. Western North American Cool Semi-Desert Scrub & Grassland	M171. Great Basin- Intermountain Dry Shrubland & Grassland	G310. Intermountain Semi- Desert Steppe & Shrubland	Krascheninnikovia lanata
	3.B. Cool Semi-Desert Scrub & Grassland	3.B.1. Cool Semi-Desert Scrub & Grassland	3.B.1.Ne. Western North American Cool Semi-Desert Scrub & Grassland	M171. Great Basin- Intermountain Dry Shrubland & Grassland	G311. Intermountain Semi- Desert Grassland	Achnatherum hymenoides - Pseudoroegneria spicata - Muhlenbergia pungens
	3.B. Cool Semi-Desert Scrub & Grassland	3.B.1. Cool Semi-Desert Scrub & Grassland	3.B.1.Ne. Western North American Cool Semi-Desert Scrub & Grassland	M171. Great Basin- Intermountain Dry Shrubland & Grassland	G311. Intermountain Semi- Desert Grassland	Achnatherum speciosum
	3.B. Cool Semi-Desert Scrub & Grassland	3.B.1. Cool Semi-Desert Scrub & Grassland	3.B.1.Ne. Western North American Cool Semi-Desert Scrub & Grassland	M171. Great Basin- Intermountain Dry Shrubland & Grassland	G311. Intermountain Semi- Desert Grassland	Pleuraphis jamesii

Table 3 (continued). List of vegetation alliances, nested within the USNVC hierarchy, found at DEVA, LAKE, MOJA, and CAMO.

Class	Subclass	Formation	Division	Macrogroup	Group	Alliance
3. Desert & Semi- Desert (continued)	3.B. Cool Semi-Desert Scrub & Grassland	3.B.1. Cool Semi-Desert Scrub & Grassland	3.B.1.Ne. Western North American Cool Semi-Desert Scrub & Grassland	M171. Great Basin- Intermountain Dry Shrubland & Grassland	G311. Intermountain Semi- Desert Grassland	Sphaeralcea (ambigua, coccinea, parviflora)
	3.B. Cool Semi-Desert Scrub & Grassland	3.B.1. Cool Semi-Desert Scrub & Grassland	3.B.1.Ne. Western North American Cool Semi-Desert Scrub & Grassland	M171. Great Basin- Intermountain Dry Shrubland & Grassland	G311. Intermountain Semi- Desert Grassland	Sporobolus cryptandrus - Aristida purpurea var. longiseta - Poa secunda
	3.B. Cool Semi-Desert Scrub & Grassland	3.B.1. Cool Semi-Desert Scrub & Grassland	3.B.1.Ne. Western North American Cool Semi-Desert Scrub & Grassland	M499. Western North American Cool Semi-Desert Ruderal Scrub & Grassland	G600. Great Basin- Intermountain Ruderal Dry Shrubland & Grassland	Bromus tectorum - Taeniatherum caput-medusae Ruderal
7. Agricultural & Developed Vegetation	_	7.C.1. Lawn, Garden & Recreational and 7.C.2. Other Developed Vegetation	7.C.1.2. Horticultural Garden Vegetation 7.C.2.1 Other Developed Vegetation	CGR038, CGR040 and CGR039. Tree Garden Macrogroup, Tree Developed Vegetation Macrogroup and Shrub & Herb Developed Vegetation	CSG038. Temperate Tree Garden, CSG047 Temperate Tree Developed Vegetation and CSG045. Temperate Shrub & Herb Developed Vegetation	North American Desert Tree Garden Cultural Type (<i>Tamarix</i> <i>aphylla</i> Planted)
12. Natural Surface Bare Areas	-	12.A.x. Consolidated Natural Bare Areas Landform	12.A.x.x. Consolidated Natural Bare Areas Landform	U001. Consolidated Natural Bare Areas Landform	U001. Consolidated Natural Bare Areas Landform	Cliff, Scree & Pavement
	-	12.B.x. Unconsolidated Natural Bare Areas Landform	12.B.x.x. Unconsolidated Natural Bare Areas Landform	U002. Unconsolidated Natural Bare Areas Landform	U002. Unconsolidated Natural Bare Areas Landform	Desert Playa
	_	12.B.x. Unconsolidated Natural Bare Areas Landform	12.B.x.x. Unconsolidated Natural Bare Areas Landform	U002. Unconsolidated Natural Bare Areas Landform	U002. Unconsolidated Natural Bare Areas Landform	Semi-Desert Dunes & Sand Flats

Table 4. Vegetation alliances at LAKE and Newberry Mountains, including the current and former USNVC alliance names. The table is organized by life form and sorted by current USNVC alliance scientific name, and includes the alliance code (e.g., A####, or "Park Special" code) and vegetation sample size (N).

Life Form	Current Name (USNVC or other)	Alliance Code	N	Former Alliance Name	Former Code
Forest,	Chilopsis linearis - Psorothamnus spinosus Desert Wash Scrub	A1044	5	Chilopsis linearis Woodland	A.1044
Woodland, and Wooded	Chilopsis linearis - Psorothamnus spinosus Desert Wash Scrub	A1044	1	Psorothamnus spinosus Woodland	PS.015
Shrubland	Juniperus californica Mojave Scrub	A0502	7	Juniperus californica Wooded Shrubland	A.502
	Phoenix dactylifera - Washingtonia filifera Ruderal Woodland	A4161	2	Washingtonia filifera Woodland	A.485
	Pinus monophylla - Juniperus osteosperma / Shrub Understory Woodland	A2108	3	Pinus monophyla - (Juniperus osteosperma) Woodland	A.543
	Populus fremontii - Fraxinus velutina - Salix gooddingii Flooded Forest & Woodland	A3803	3	Populus fremontii Forest	A.313
	Prosopis glandulosa - Prosopis velutina - Prosopis pubescens Riparian Forest, Woodland & Shrubland	A3877	21	Prosopis glandulosa Woodland	A.1031
	Prosopis glandulosa - Prosopis velutina - Prosopis pubescens Riparian Forest, Woodland & Shrubland	A3877	15	Prosopis pubescens Woodland	A.1042
	Salix gooddingii - Salix laevigata Riparian Forest	A3752	2	Salix gooddingii Woodland	A.640
	Salix gooddingii - Salix laevigata Riparian Forest	A3752	_	Salix laevigata Woodland*	A.646
	Tamarix spp. Planted Woodland**	cf. A0842	_	Tamarix spp. Planted Woodland**	A.842
	Yucca brevifolia Wooded Shrubland	A3148	4	Yucca brevifolia Wooded Shrubland	A.884
Shrubland	Acacia greggii - Hyptis emoryi - Justicia californica Desert Wash Shrubland	A4187	18	Acacia greggii Shrubland	A.1036
	Acacia greggii - Hyptis emoryi - Justicia californica Desert Wash Shrubland	A4187	1	Hyptis emoryi Shrubland	A.2537
	Allenrolfea occidentalis Wet Shrubland**	A0866	_	Allenrolfea occidentalis Shrubland**	A.866
	Ambrosia dumosa Desert Dwarf Scrub	A3279	19	Ambrosia dumosa Shrubland	PS.012

^{*} Types not sampled during the classification stage at LAKE but expected in the study area are denoted with single asterisk.

^{**} Types either found during the map accuracy assessment field sampling or contained in the map product, including at the border with GRCA-PARA, are denoted with double asterisk.

Table 4 (continued). Vegetation alliances at LAKE and Newberry Mountains, including the current and former USNVC alliance names. The table is organized by life form and sorted by current USNVC alliance scientific name, and includes the alliance code (e.g., A####, or "Park Special" code) and vegetation sample size (N).

Life Form	Current Name (USNVC or other)	Alliance Code	N	Former Alliance Name	Former Code
Shrubland	Atriplex canescens Scrub	A0869	2	Atriplex canescens Shrubland	A.869
(continued)	Atriplex confertifolia Scrub	A0870	3	Atriplex confertifolia Shrubland	A.870
	Atriplex lentiformis Shrubland	A3173	2	Atriplex lentiformis Shrubland	PS.006
	Atriplex polycarpa Shrubland	A3174	1	Atriplex polycarpa Shrubland	A.873
	Baccharis emoryi - Baccharis sergiloides Wet Shrubland	A3874	9	Baccharis sergiloides Shrubland	A.2531
	Carnegiea gigantea - Parkinsonia microphylla - Prosopis velutina Desert Scrub	A3282	8	Parkinsonia microphylla Shrubland	A.883
	Coleogyne ramosissima Mojave Desert Scrub	A3144	11	Coleogyne ramosissima Shrubland	A.874
	Encelia farinosa Desert Scrub	A4125	30	Encelia farinosa Shrubland	PS.013
	Ephedra fasciculata Shrubland**	A3139	-	Ephedra (fasciculata, nevadensis)**	A.857
	Ephedra viridis Colorado Plateau Shrubland	A3201	2	Ephedra viridis Shrubland	A.858
	Ericameria paniculata Mojave Desert Wash Shrubland	A2509	6	Ericameria paniculata Shrubland	A.2509
	Eriogonum fasciculatum - Viguiera parishii Shrubland	A3150	40	Eriogonum fasciculatum–Viguiera parishii Shrubland	PS.011
	Eriogonum wrightii - Eriogonum heermannii - Buddleja utahensis Shrubland	A4167	1	Eriogonum heermannii Shrubland	PS.008
	Fallugia paradoxa Desert Wash Shrubland**	A3259	_	Fallugia paradoxa**	A.934
	Fouquieria splendens Desert Scrub	cf. A3278	5	Fouquieria splendens Shrubland	A.863
	Gutierrezia sarothrae - Gutierrezia microcephala Dwarf- shrubland**	A3203	_	Gutierrezia (microcephala, sarothrae)**	A.2528
	Hymenoclea salsola - Bebbia juncea Mojave-Sonoran Desert Wash	A4188	35	Hymenoclea salsola Shrubland	A.2512

^{*} Types not sampled during the classification stage at LAKE but expected in the study area are denoted with single asterisk.

^{**} Types either found during the map accuracy assessment field sampling or contained in the map product, including at the border with GRCA-PARA, are denoted with double asterisk.

Table 4 (continued). Vegetation alliances at LAKE and Newberry Mountains, including the current and former USNVC alliance names. The table is organized by life form and sorted by current USNVC alliance scientific name, and includes the alliance code (e.g., A####, or "Park Special" code) and vegetation sample size (N).

Life Form	Current Name (USNVC or other)	Alliance Code	N	Former Alliance Name	Former Code
Shrubland	Krascheninnikovia lanata Steppe & Dwarf-shrubland Herbaceous	A3202	1	Krascheninnikovia lanata Shrubland	A.1104
(continued)	Larrea tridentata - Ambrosia dumosa Bajada & Valley Desert Scrub	A3277	10	Larrea tridentata-Ambrosia dumosa Dune	PS.030
	Larrea tridentata - Ambrosia dumosa Bajada & Valley Desert Scrub	A3277	N Former Alliance Name 1 Krascheninnikovia lanata Shrubland 10 Larrea tridentata—Ambrosia dumosa Dune 141 Larrea tridentata—Ambrosia dumosa Shrubland 13 47 Larrea tridentata—Encelia farinosa Shrubland 14 Lycium (andersonii, cooperi) Shrubland 15 Mortonia utahensis Shrubland 16 Cylindropuntia acanthocarpa Shrubland 17 Prunus fasciculata - Salazaria mexicana Shrubland 18 Prunus fasciculata - Salazaria mexicana Shrubland 19 Porothamnus (arborescens, fremontii, polydenius) Shrubland 11 Quercus turbinella Shrubland 12 Arctostaphylos - Quercus turbinella Shrubland Alliance** - Salix exigua Shrubland* - Canotia holacantha Association**	A.2532	
	Larrea tridentata - Encelia farinosa - Fouquieria splendens Upper Bajada & Rock outcrop Desert Scrub	cf. A3278	47		A.2533
	Larrea tridentata Desert Scrub	cf. A3278	25	Larrea tridentata Shrubland	A.851
	Lycium andersonii - Lycium cooperi Shrubland	A3142	1	Lycium (andersonii, cooperi) Shrubland	na
	Mortonia utahensis Shrubland	A4158	5	Mortonia utahensis Shrubland	PS.009
	Cylindropuntia acanthocarpa / Pleuraphis rigida Shrubland	A4156	2	Cylindropuntia acanthocarpa Shrubland	na
	Cylindropuntia bigelovii Shrubland	A3146	8	Cylindropuntia bigelovii Shrubland	A.877
	Pluchea sericea Wet Shrubland	A0798	16	Pluchea sericea Shrubland	A.798
	Prunus fasciculata - Salazaria mexicana Northern Mojave Desert Wash	A4185	3		A.2519
	Psorothamnus fremontii - Psorothamnus polydenius Wash	A4186	11	· ·	PS.014
	Quercus turbinella Chaparral	A0793	11	Quercus turbinella Shrubland	A.793
	Arctostaphylos pungens - Arctostaphylos pringlei - Ceanothus greggii Shrubland**	A3790	_		A.789
	Salix exigua Warm Desert Riparian Shrubland*	A0947	_	Salix exigua Shrubland*	A.649
	Simmondsia chinensis - Canotia holacantha - Eriogonum fasciculatum Desert Scrub**	A3283	_	Canotia holacantha Association**	CEGL 005296

^{*} Types not sampled during the classification stage at LAKE but expected in the study area are denoted with single asterisk.

^{**} Types either found during the map accuracy assessment field sampling or contained in the map product, including at the border with GRCA-PARA, are denoted with double asterisk.

Table 4 (continued). Vegetation alliances at LAKE and Newberry Mountains, including the current and former USNVC alliance names. The table is organized by life form and sorted by current USNVC alliance scientific name, and includes the alliance code (e.g., A####, or "Park Special" code) and vegetation sample size (N).

Life Form	Current Name (USNVC or other)	Alliance Code	N	Former Alliance Name	Former Code
Shrubland (continued)	Suaeda moquinii - Salicornia rubra - Isocoma acradenia Alkaline Wet Scrub	A3880	1	Suaeda moquinii Shrubland	A.941
	Tamarix spp. Ruderal Riparian Scrub	A0842	15	Tamarix spp. Semi-natural Shrubland	A.842
	Vitis arizonica - Vitis girdiana Shrubland	A4162	12	Vitis (arizonica, girdiana) Shrubland	PS.001
	Yucca schidigera Shrubland	A3147	7	Yucca schidigera Shrubland	A.881
Herbaceous	Achnatherum hymenoides - Pseudoroegneria spicata - Muhlenbergia pungens Grassland*	A1262	_	Achnatherum hymenoides Herbaceous*	A.1262
	Amsinckia menziesii - Amsinckia tessellata - Phacelia spp. Herbaceous	A4182	1	Amsinckia (menziesii, tessellata) Herbaceous	PS.002
	Brassica tournefortii - Malcolmia africana Ruderal Desert Forb	A4166	1	Brassica tournefortii and other mustards Semi-natural Herbaceous	PS.003
	Bromus rubens - Schismus arabicus - Schismus barbatus Ruderal Herbaceous	A4121	3	Bromus rubens-Schismus (arabicus, barbatus) Semi-natural Herbaceous	PS.004
	Calamagrostis scopulorum - Andropogon glomeratus Saturated Hanging Garden Herbaceous**	A2655	_	Andropogon glomeratus-Schoenus nigricans*	A.1338
	Cladium californicum Alkaline Seep	A4164	1	Cladium californicum (provisional) Herbaceous	PS.005
	Distichlis spicata Alkaline Wet Meadow**	A1332	_	Distichlis spicata Herbaceous**	A.1332
	Sporobolus airoides - Muhlenbergia asperifolia - Spartina gracilis Alkaline Wet Meadow**	A1334	_	Sporobolus airoides Herbaceous**	A.1267
	Phragmites australis - Arundo donax - Alopecurus pratensis Ruderal Marsh	A3847	2	Phragmites australis Herbaceous	A.1431
	Pleuraphis rigida Desert Grassland	A3170	1	Pleuraphis rigida Herbaceous	A.1246

^{*} Types not sampled during the classification stage at LAKE but expected in the study area are denoted with single asterisk.

^{**} Types either found during the map accuracy assessment field sampling or contained in the map product, including at the border with GRCA-PARA, are denoted with double asterisk.

Table 4 (continued). Vegetation alliances at LAKE and Newberry Mountains, including the current and former USNVC alliance names. The table is organized by life form and sorted by current USNVC alliance scientific name, and includes the alliance code (e.g., A####, or "Park Special" code) and vegetation sample size (N).

Life Form	Current Name (USNVC or other)	Alliance Code	N	Former Alliance Name	Former Code
Sparsely Vegetated &	Aloysia wrightii - Pericome caudata - Ephedra nevadensis Sparsely Vegetated Bedrock Cliff & Lava Field	A4025	2	Sparsely Vegetated Rock Outcrop	PS.019
Non-vegetated	Aloysia wrightii - Pericome caudata - Ephedra nevadensis Sparsely Vegetated Bedrock Cliff & Lava Field	A4025	1	Sparsely Vegetated Carbonate Rock Open Scrub	na
	Atriplex hymenelytra Scrub	A0872	13	Atriplex hymenelytra Sparsely Vegetated	A.872
	Chorizanthe rigida - Geraea canescens Desert Pavement	A4024	1	Chorizanthe rigida–Geraea canescens Desert Pavement Sparsely Vegetated	PS.017
	Desert Wash and River Bottom Sparsely Vegetated**	na	_	Alluvial Wash Sparsely Vegetated**	PS.021
	Dicoria canescens - Abronia villosa - Panicum urvilleanum Dune	A4026	1	Dicoria canescens–Abronia villosa Sparsely Vegetated	PS.016
	Ephedra spp Leymus salinus - Eriogonum corymbosum Badlands Cold Desert Sparse Vegetation	A4052	15	Ephedra torreyana Sparsely Vegetated	A.2571
	Ephedra spp Leymus salinus - Eriogonum corymbosum Badlands Cold Desert Sparse Vegetation	A4052	9	Psorothamnus spp. Sparsely Vegetated	PS.018
	Lake Margin**	na	_	Lake Margin**	PS.025
	Montane Ravine Sparsely Vegetated**	na	_	Montane Ravine Sparsely Vegetated**	PS.020
	Peucephyllum schottii Pleurocoronis pluriseta Scrub	A3143	15	Peucephyllum schottii Sparsely Vegetated	A.2516
	Playa**	na	_	Playa Map Class**	PS.023

^{*} Types not sampled during the classification stage at LAKE but expected in the study area are denoted with single asterisk.

^{**} Types either found during the map accuracy assessment field sampling or contained in the map product, including at the border with GRCA-PARA, are denoted with double asterisk.

Based on the map crosswalk created for the buffer area of LAKE with GRCA-PARA, the mappers included six additional alliances or associations in this region, which we added to the classification tables and keys. These types are further described in the report for GRCA-PARA (NatureServe 2010). Local descriptions for these six types in LAKE have not been included in this report since no new classification plots were not sampled. However, three of these have been sampled and classified for DEVA and MOJA; thus, brief notations are made in their vegetation alliance descriptions. Additionally, three other alliances have been discovered during the LAKE map accuracy assessment sampling (i.e., *Allenrolfea occidentalis* Shrubland, *Distichlis spicata* Alkaline Wet Meadow, and *Sporobolus airoides - Muhlenbergia asperifolia - Spartina gracilis* Alkaline Wet Meadow alliances) and thus, are added to the LAKE classification table with brief notes included in the alliance descriptions.

The classification for DEVA has resulted in 84 alliances including natural and ruderal (semi-natural) types, and 3 landform types documented from approximately 1,600 legacy and new field surveys, while the classification for MOJA and CAMO has resulted in 64 alliances and 2 landform types from approximately 1,230 legacy and new surveys. Table 5 lists these alliances (approximately 105 alliances and landform types), with the sample sizes of field surveys in DEVA, MOJA, and CAMO for this classification. In addition, Appendices C and D show graphical displays of the field surveys representing the vegetation alliances for DEVA and MOJA/CAMO, respectively. Our partners at NatureServe and CDFW reviewed this resulting classification for DEVA and MOJA during 2012–2014, and we have made updates to the classification and the alliance descriptions upon receiving their input. Additionally, we have collected field surveys at CAMO in spring 2016, which we have keyed to their respective alliances and associations since the classification analyses were already completed for the multi-park area.

Table 5. Vegetation alliances at DEVA, MOJA, and CAMO, arranged by lifeform. The number of field surveys attributed to the alliance is shown on the right (CAMO surveys are included in MOJA totals).

Lifeform	Alliance	Alliance Code	DEVA samples	MOJA samples
Forest,	Abies concolor Dry Forest & Woodland	A3420	_	1
Woodland, and	Chilopsis linearis - Psorothamnus spinosus Desert Wash Scrub	A1044	ı	87
Wooded	Juniperus californica Mojave Scrub	A0502	-	3
Shrubland	Juniperus occidentalis var. australis - Pinus albicaulis Woodland **	A3622	1	_
	Juniperus osteosperma / Shrub Understory Woodland	A3496	2	36
	Phoenix dactylifera - Washingtonia filifera Ruderal Woodland	A4161	18	*
	Pinus edulis - Juniperus osteosperma / Shrub Understory Colorado Plateau Woodland & Scrub	A3573	_	8
	Pinus flexilis Intermountain Basins Forest & Woodland	A2035	5	_

^{*} Types not sampled during the classification stage at CAMO and MOJA but expected in the study area are denoted with single asterisk.

^{**} Types not sampled specifically in these parks, but within a 4 km buffer of them, are denoted with double asterisk.

Table 5 (continued). Vegetation alliances at DEVA, MOJA, and CAMO, arranged by lifeform. The number of field surveys attributed to the alliance is shown on the right (CAMO surveys are included in MOJA totals).

Lifeform	Alliance	Alliance Code	DEVA samples	MOJA samples
Forest,	Pinus longaeva Forest & Woodland	A0518	6	_
Woodland, and Wooded	Pinus monophylla - Juniperus osteosperma / Shrub Understory Woodland	A2108	68	91
Shrubland (continued)	Populus fremontii - Fraxinus velutina - Salix gooddingii Flooded Forest & Woodland	A3803	6	3
	Prosopis glandulosa - Prosopis velutina - Prosopis pubescens Riparian Forest, Woodland & Shrubland	A3877	41	9
	Quercus chrysolepis - Quercus kelloggii Forest & Woodland	A3349	_	9
	Salix gooddingii - Salix laevigata Riparian Forest	A3752	6	2
	North American Desert Tree Garden Cultural Type [<i>Tamarix</i> spp. Planted]	CTY022	4	*
	Yucca brevifolia Wooded Shrubland	A3148	28	96
Shrubland, Dwarf	Abies lasiocarpa - Populus tremuloides / Acer glabrum Central Rocky Mountain Avalanche Chute Shrubland	A3968	1	_
Shrubland, and Scrub	Acacia greggii - Hyptis emoryi - Justicia californica Desert Wash Scrub	A4187	_	88
	Allenrolfea occidentalis Shrubland	A0866	26	1
	Ambrosia dumosa Desert Dwarf Scrub	A3279	9	3
	Amelanchier utahensis - Cercocarpus montanus - Cercocarpus intricatus Shrubland	A3732	5	1
	Amphipappus fremontii - Salvia funerea Shrubland	A4159	26	_
	Arctostaphylos pungens - Arctostaphylos pringlei - Ceanothus greggii Shrubland	A3790	2	_
	Artemisia arbuscula ssp. arbuscula Shrubland	A3219	1	_
	Artemisia nova Shrubland	A3222	2	_
	Artemisia tridentata - Mixed Shrub Dry Steppe & Shrubland	A3198	28	1
	Artemisia tridentata ssp. vaseyana - Mixed Shrubland	A3208	31	_
	Atriplex canescens Scrub	A0869	14	3
	Atriplex confertifolia Scrub	A0870	93	-
	Atriplex parryi Shrubland	A2507	2	-
	Atriplex polycarpa Shrubland	A3174	22	17
	Baccharis emoryi - Baccharis sergiloides Wet Shrubland	A3874	5	21
	Celtis laevigata - Rhus trilobata Wet Shrubland	A1033	_	1
	Cercocarpus ledifolius / Shrub Understory Woodland **	A0586	2	_

^{*} Types not sampled during the classification stage at CAMO and MOJA but expected in the study area are denoted with single asterisk.

^{**} Types not sampled specifically in these parks, but within a 4 km buffer of them, are denoted with double asterisk.

Table 5 (continued). Vegetation alliances at DEVA, MOJA, and CAMO, arranged by lifeform. The number of field surveys attributed to the alliance is shown on the right (CAMO surveys are included in MOJA totals).

Lifeform	Alliance	Alliance Code	DEVA samples	MOJA samples
Shrubland,	Chrysothamnus viscidiflorus Shrubland & Shrub Herbaceous	A3195	3	_
Dwarf Shrubland,	Coleogyne ramosissima Mojave Desert Scrub	A3144	69	36
and Scrub (continued)	Cornus sericea - Dasiphora fruticosa ssp. floribunda - Ribes spp. Wet Shrubland	A3773	1	_
	Cylindropuntia acanthocarpa / Pleuraphis rigida Shrubland	A4156	_	34
	Encelia actonii - Encelia virginensis - Viguiera reticulata Shrubland	A4163	35	11
	Encelia farinosa Desert Scrub	A4215	15	6
	Ephedra californica - Ephedra trifurca Desert Wash Scrub	A2536	_	29
	Ephedra funerea Shrubland	A4157	18	2
	Ephedra nevadensis - Lycium andersonii - Grayia spinosa Scrub	A4245	55	18
	Ephedra viridis Colorado Plateau Shrubland	A3201	15	1
	Ericameria nauseosa Steppe & Shrubland	A3196	13	4
	Ericameria paniculata Mojave Desert Wash Scrub	A2509	27	27
	Ericameria teretifolia Shrubland	A2540	6	2
	Eriogonum fasciculatum - Viguiera parishii Shrubland	A3150	29	45
	Eriogonum wrightii - Eriogonum heermannii - Buddleja utahensis Shrubland	A4167	17	1
	Fallugia paradoxa Desert Wash Shrubland	A3259	1	4
	Gutierrezia sarothrae - Gutierrezia microcephala Dwarf-shrubland	A3203	1	7
	Hymenoclea salsola - Bebbia juncea Mojave-Sonoran Desert Wash	A4188	55	73
	Krascheninnikovia lanata Steppe & Dwarf-shrubland	A3202	16	10
	Larrea tridentata - Ambrosia dumosa Bajada & Valley Desert Scrub	A3277	268	109
	Larrea tridentata - Encelia farinosa - Fouquieria splendens Upper Bajada & Rock Outcrop Desert Scrub	A3278	12	14
	Larrea tridentata Desert Scrub	cf. A3278	100	19
	Menodora spinescens Dwarf-shrubland	A2515	50	_
	Mortonia utahensis Scrub	A4158	5	3
	Pluchea sericea Wet Shrubland	A0798	13	*
	Prunus fasciculata - Salazaria mexicana Northern Mojave Desert Wash	A4185	17	64
	Psorothamnus fremontii - Psorothamnus polydenius Wash	A4186	10	*
	Purshia stansburiana Scrub	A0833	13	10

^{*} Types not sampled during the classification stage at CAMO and MOJA but expected in the study area are denoted with single asterisk.

^{**} Types not sampled specifically in these parks, but within a 4 km buffer of them, are denoted with double asterisk.

Table 5 (continued). Vegetation alliances at DEVA, MOJA, and CAMO, arranged by lifeform. The number of field surveys attributed to the alliance is shown on the right (CAMO surveys are included in MOJA totals).

Lifeform	Alliance	Alliance Code	DEVA samples	MOJA samples
Shrubland,	Purshia tridentata - Artemisia tridentata Mesic Steppe & Shrubland	A3179	5	4
Dwarf Shrubland,	Quercus turbinella Chaparral	A0793	_	8
and Scrub (continued)	Rhus trilobata - Crataegus rivularis - Forestiera pubescens Shrubland	A3799	1	3
	Rubus armeniacus - Sesbania punicea - Ficus carica Ruderal Scrub	A4160	5	_
	Salix exigua Warm Desert Riparian Shrubland	A0947	5	7
	Salix lasiolepis Warm Desert Riparian Shrubland	A3878	2	1
	Sarcobatus vermiculatus Intermountain Wet Shrubland	A1046	1	1
	Suaeda moquinii - Salicornia rubra - Isocoma acradenia Alkaline Wet Scrub	A3880	12	9
	Tamarix spp. Ruderal Temporarily Flooded Shrubland	A0842	2	1
	Vitis arizonica - Vitis girdiana Shrubland	A4162	6	_
	Yucca schidigera Shrubland	A3147	_	93
Herbaceous	Achnatherum hymenoides - Pseudoroegneria spicata - Muhlenbergia pungens Grassland	A1262	3	*
	Achnatherum speciosum Grassland	A1290	1	*
	Anemopsis californica - Helianthus nuttallii - Solidago spectabilis Alkaline Wet Meadow	A4247	4	*
	Bromus rubens - Schismus arabicus - Schismus barbatus Ruderal Herbaceous	A4121	3	1
	Bromus tectorum - Taeniatherum caput-medusae Ruderal Annual Grassland	A1814	1	_
	Calamagrostis scopulorum - Andropogon glomeratus Saturated Hanging Garden Herbaceous	A2655	6	_
	Cladium californicum Alkaline Seep	A4164	1	-
	Distichlis spicata Alkaline Wet Meadow	A1332	6	5
	Eleocharis palustris - Eleocharis rostellata Alkaline-Saline Herbaceous	A3930	2	_
	Juncus balticus - Juncus mexicanus Herbaceous	A1374	3	*
	Phragmites australis - Arundo donax - Alopecurus pratensis Ruderal Marsh	A3847	3	1
	Pleuraphis jamesii Grassland	A1287	_	29
	Pleuraphis rigida Desert Grassland	A3170	_	16

^{*} Types not sampled during the classification stage at CAMO and MOJA but expected in the study area are denoted with single asterisk.

^{**} Types not sampled specifically in these parks, but within a 4 km buffer of them, are denoted with double asterisk.

Table 5 (continued). Vegetation alliances at DEVA, MOJA, and CAMO, arranged by lifeform. The number of field surveys attributed to the alliance is shown on the right (CAMO surveys are included in MOJA totals).

Lifeform	Alliance	Alliance Code	DEVA samples	MOJA samples
Herbaceous (continued)	Poa secunda - Muhlenbergia richardsonis - Carex douglasii Moist Meadow	A4165	2	-
	Schoenoplectus americanus - Schoenoplectus acutus - Schoenoplectus californicus Marsh	A3895	13	*
	Sphaeralcea (ambigua, coccinea, parvifolia) Dry Meadow	A4216	6	8
	Sporobolus airoides - Muhlenbergia asperifolia - Spartina gracilis Alkaline Wet Meadow	A1334	1	2
	Sporobolus cryptandrus - Aristida purpurea var. longiseta - Poa secunda Sandy Stream Terrace Grassland *	A3977	_	1
	Typha domingensis - Typha latifolia - Typha angustifolia Western Marsh	A3896	3	1
	Unclassified Alkali Seep & Playa	_	2	1
Sparsely Vegetated	Aloysia wrightii - Pericome caudata - Ephedra nevadensis Sparsely Vegetated Bedrock Cliff & Lava Field	A4025	3	*
& Non-	Atriplex hymenelytra Scrub	A0872	106	4
vegetated	Chorizanthe rigida - Geraea canescens Desert Pavement	A4024	12	1
	Dicoria canescens - Abronia villosa - Panicum urvilleanum Dune	A4026	23	17
	Ephedra viridis - Chrysothamnus viscidiflorus - Rhus trilobata Talus Sparse Scrub	A4050	3	1
	Peucephyllum schottii - Pleurocoronis pluriseta Scrub	A3143	11	*
	Cliff, Scree & Pavement	_	2	*
	Playa Mapping Unit	_	16	2
	Semi-Desert Dunes & Sand Flats	_	1	1
Total Numbe	r of Samples	_	1,597	1,228

^{*} Types not sampled during the classification stage at CAMO and MOJA but expected in the study area are denoted with single asterisk.

CNPS staff have inspected the classification with ordination analysis using non-metric multidimensional scaling (NMDS). For example, we examined an ordination of the entire set of approximately 4,000 field surveys to review the USNVC Macrogroup and Group determinations. An ordination diagram of the full dataset (see Figure 6) includes the following patterns: montane and mid-elevation vegetation types on the right-hand side; riparian forest, shrubland and other wetland types on the lower left-hand side; and lower elevation creosote bush, bursage, and related scrub as well as warm semi-desert cliff, rock and pavement vegetation on the upper left-hand side. We also examined the alliance determinations for specific subsets of USNVC groups (e.g., wash groups and mid to higher elevation shrub and herb groups). An ordination diagram of selected shrubland and

^{**} Types not sampled specifically in these parks, but within a 4 km buffer of them, are denoted with double asterisk.

herbaceous vegetation groups (see Figure 7) includes the following patterns: lower elevation creosote bush, bursage and related scrub (in G295) and warm semi-desert dune vegetation (in G675) are on the upper left-hand side of the graph, correlated with higher temperatures and lower rainfall, while the mid-elevation mixed desert scrub (G296) is on the lower right-hand side of the graph (correlated with lower temperatures and higher rainfall). While these three USNVC Groups had been placed previously in the same Macrogroup (M088), our data analysis has shown that G296 should be separate (at least at the Macrogroup level) because of its distinctly different correlations with climatic variables. We brought this issue to the attention of the USNVC peer review committee; as a result, this change has been made. Additionally, this ordination assisted our evaluation of the placement of specific alliances in the USNVC hierarchy. For example, *Pleuraphis rigida* Desert Grassland Alliance was previously placed in the Mojave Mid-elevation Mixed Desert Scrub group (G296) and has now been moved partially into the North American Warm Semi-Desert Dune & Sand Flats group (G675), as indicated by the oval drawn around the center of the alliance's plot distribution in Figure 7.

The current classification lists reflect the NVC hierarchy as of early 2019. However, other changes will continue to be made as further analyses are completed and peer-reviewed in the Southwestern U.S., such as a recent update in the summer of 2019 where the intermountain alliances of *Juniperus osteosperma* have been combined and split into various new Group designations with *Pinus monophylla* or *Pinus edulis*, and these entities have been combined into one Macrogroup instead of being in two Macogroups. Since we completed this classification in early 2019, we are using the Group designations from that timeframe for this project, in which all of associations of *J. osteosperma* are in one alliance and in one group, instead of having them split up into at least two different alliances and groups as was done in the summer of 2019.

Based on the classification results, CNPS staff has written a set of field keys and local vegetation descriptions for the 105 alliances and landform types classified in this project. The field key for the alliances defined in the three parks of LAKE, DEVA, and MOJA, which was adapted from an initial field key for LAKE (Salas et al. 2016), is provided in a separate report (Evens et al. 2020a). This key was field tested at LAKE by NPS staff (Jeanne Taylor and Jean Pan); at DEVA by CNPS staff (Julie Evens and Deborah Stout), NPS staff (Jane Cipra and Andrew Kaiser), and NatureServe staff (M. Hall and K. Schulz); and at MOJA by CNPS staff (Scott Batiuk, J. Evens, and D. Stout). The 105 local alliance descriptions, arranged within the USNVC hierarchy for these three parks, are provided in a separate report (Evens et al. 2020b). While these alliance descriptions had already been written before the 2016 CAMO fieldwork, sample sizes for new CAMO field surveys have been added to these alliance descriptions (no new alliances unique to CAMO were found).

Of the 240 associations identified in the four parks, we have written local association descriptions for 145 new associations that have been added to the USNVC (i.e., those with a sample size of at least 3). These local descriptions of new associations found at LAKE, DEVA, MOJA and CAMO are provided in a separate report (Evens et al. 2020c). Additionally, Appendix E provides the plant species names used in the classification of field vegetation data, as well as in the supporting keys and descriptions, in which taxonomy is based on USDA-NRCS (2010–2014).

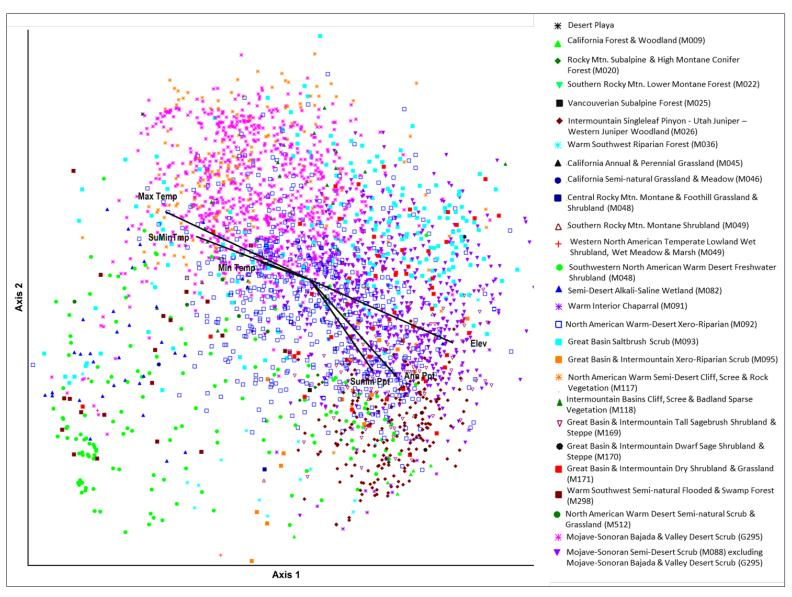


Figure 6. Ordination for the full set of classification samples, shown with USNVC Macrogroups and correlated environmental variables (r>0.16)

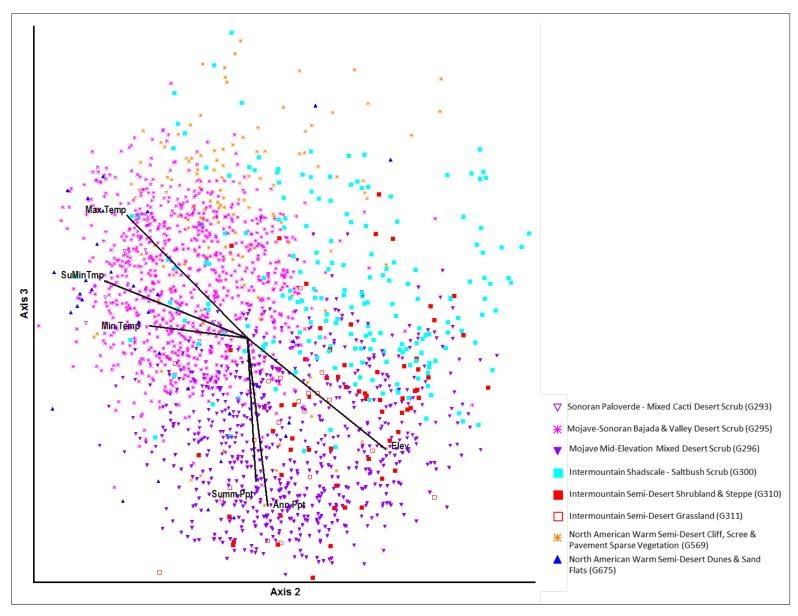


Figure 7. Ordination for a subset of classification samples, shown with USNVC Groups and correlated environmental variables (r > 0.16)

NatureServe staff has also updated or written global vegetation descriptions, which were added to their BIOTICS database. Global information on 100 alliances and on 115 new associations (i.e., those associations with a sample size of at least 10 and with at least one other citation) is provided online (see: http://usnvc.org/ or https://explorer.natureserve.org/ for Ecological Communities & Systems).

In this classification, we also have documented a variety of rare alliances and associations within the four park units. The global ranks and state ranks (for California) can be found in the descriptions. Riparian alliances or associations that are somewhat rare (ranked globally as G3) include shrublands of *Pluchea sericea*, meadow associations with *Distichlis spicata* and *Juncus cooperi*, and woodland associations of *Salix laevigata* and *Prosopis pubescens* along playas, streams, and springs in DEVA and MOJA. Upland types that are globally rare (G1) include the associations of *Swallenia alexandrae* on sand dunes and *Hecastocleis shockleyi* on rocky calcareous slopes in DEVA. Other rare to somewhat rare types (G2 to G3) include shrubland stands with *Eriogonum heermannii*, *Buddleja utahensis*, *Mortonia utahensis*, and *Salvia funerea* on rocky calcareous slopes distributed from DEVA to LAKE and MOJA. See Appendix F for select photographs of rare vegetation types.

From the data in this vegetation inventory project, we have classified a variety of alliances and associations that are new to the USNVC and the *Manual of California Vegetation* state classification. These include the *Phoenix dactylifera - Washingtonia filifera* ruderal woodland alliance; *Amphipappus fremontii - Salvia funerea, Cylindropuntia acanthocarpa / Pleuraphis rigida, Mortonia utahensis, Peucephyllum schottii - Pleurocoronis pluriseta,* and *Vitis arizonica - Vitis girdiana* scrub and shrubland alliances; *Calamagrostis scopulorum - Andropogon glomeratus* hanging garden alliance, *Amsinckia menziesii - Amsinckia tessellata - Phacelia* spp. herbaceous, *Brassica tournefortii - Malcolmia africana* ruderal herbaceous, and *Sphaeralcea ambigua - Sphaeralcea coccinea - Sphaeralcea parvifolia* dry meadow alliances; and the *Chorizanthe rigida - Geraea canescens* desert pavement alliance.

We also have broadened and/or redefined various mixed species alliances, including the following updates: Eriogonum wrightii - Eriogonum heermannii - Buddleja utahensis, Eriogonum fasciculatum - Viguiera parishii, Hymenoclea salsola - Bebbia juncea, Ephedra nevadensis - Lycium andersonii - Grayia spinosa, Prunus fasciculata - Salazaria mexicana, Psorothamnus fremontii - Psorothamnus polydenius shrubland alliances, and the Eleocharis palustris - Eleocharis rostellata alkaline-saline herbaceous alliance. Additionally, NatureServe has broadened 10 other alliance concepts upon revising the USNVC. We have written new descriptions for these alliances, which have been collapsed from two or more separate alliance concepts, including Acacia greggii - Hyptis emoryi - Justicia californica, Baccharis emoryi - Baccharis sergiloides, Chilopsis linearis - Psorothamnus spinosus, Prosopis glandulosa - Prosopis velutina - Prosopis pubescens, Salix gooddingii - Salix laevigata riparian and desert wash alliances; Suaeda moquinii - Salicornia rubra - Isocoma acradenia Alkaline Wet Scrub Alliance; Leymus cinereus - Leymus triticoides and Sporobolus airoides - Muhlenbergia asperifolia - Spartina gracilis alkaline wet meadow alliances; Aloysia wrightii - Pericome caudata - Ephedra nevadensis sparsely vegetated and Dicoria canescens - Abronia villosa - Panicum urvilleanum dune alliances.

Reflecting upon this variety of vegetation types, two USNVC groups have the highest number of alliances. The Warm Semi-Desert Shrub & Herb Dry Wash & Colluvial Slope Group (G541) has nine alliances, and the Mojave Mid-Elevation Mixed Desert Scrub Group (G296) has thirteen alliances. These groups exhibit an unusual diversity of vegetation along alluvial washes and midelevation transition zones, representing significant importance to the ecological and regional habitats of the Mojave Desert.

Of the four MOJN parks, DEVA has the highest number of vegetation alliances (i.e., approximately 20 more than MOJA and 30 more than LAKE), which reflects this park's tremendous diversity in elevation range, climatic variability, topographic features, and geomorphic surfaces. Specific to this park are high-elevation conifer alliances with *Pinus longaeva* and *Pinus flexilis*, as well as higher-elevation sagebrush alliances with *Artemisia arbuscula* and *Artemisia nova*. DEVA also has more significant wetland spring, playa and meadow areas with alliances such as *Eleocharis palustris* - *Eleocharis rostellata* Alkaline-Saline Herbaceous and *Poa secunda* - *Muhlenbergia richardsonis* - *Carex douglasi*i Moist Meadow, among others. Particular to both LAKE and MOJA (and not in DEVA) are mid-elevation scrub alliances of *Quercus turbinella* and *Juniperus californica*, plus wash types of *Chilopsis linearis* - *Psorothamnus spinosus* and *Acacia greggii* - *Hyptis emoryi* - *Justicia californica* Desert Wash Scrub. Additionally, MOJA and CAMO have unusual herbaceous assemblages, including rare grasslands of *Pleuraphis jamesii*, while LAKE has unique gypsum barrens with *Ephedra* spp. - *Leymus salinus* - *Eriogonum corymbosum* sparse vegetation.

CNPS and partners also are providing input on the vegetation mapping efforts. This includes the LAKE effort by BOR and partners (see Salas et al. 2016), and the mapping efforts at MOJA and DEVA by Cogan Technology, Inc. and partners. Staff at CNPS, Julie Evens, and CDFW, Todd Keeler-Wolf, have reviewed the LAKE mapping classification with other partners, including Joe Stevens of the Colorado Natural Heritage Program (CNHP), in September 2012. CNPS staff have participated with BOR on two map reconnaissance trips (in January and April 2013), and we have provided general input on the ecological and floristic components of the vegetation classification. Additionally, CNPS and CNHP staff have participated in training of field crews on accuracy assessment (AA) sampling at LAKE (in February 2014), which included field testing of the key, plant identification, and general overview of AA sampling. All partners also have participated in the AA analysis meeting at LAKE (in August 2015) to discuss types that appeared to be mis-classified or that did not meet desired accuracy, and a completed map and mapping report has been produced for LAKE (Salas et al. 2016). The mapping effort at MOJA and CAMO is mid-way in process with a draft vegetation map, a map reconnaissance trip in 2014, and two map verification trips completed in the spring of 2017 and 2019, while the mapping at DEVA has begun as of 2018.

Literature Cited

- Bailey, R. G. 1995. Description of the Ecoregions of the United States. U.S. Forest Service Miscellaneous Publication 1391 (Revised). U.S. Department of the Agriculture, U.S. Forest Service, Washington, D.C.
- Bailey, R. G. 1998. Ecoregion map of North America: Explanatory note. Miscellaneous Publication No. 1548. U.S. Department of the Agriculture, U.S. Forest Service, Washington, D.C.
- Braun-Blanquet, J. 1932/1951. Plant sociology: the study of plant communities. McGraw Hill Book Company, Inc., New York, NY.
- Dilts, T., and P. Weisberg. 2010. Death Valley Springs monitoring dataset. University of Nevada Unpublished Data, Reno, NV.
- Dufrêne, M., and P. Legendre. 1997. Species assemblages and indicator species: the need for a flexible asymmetrical approach. *Ecological Monographs* 67:345–366.
- Dohrenwend, J. C., L. D. McFadden, B. D. Turrin, and S. G. Wells. 1984. K-Ar dating of the Cima volcanic field, eastern Mojave Desert, California: Late Cenozoic volcanic history and landscape evolution. Geology 12: 163–167.
- Evens, J. M. 2000. Water course vegetation on granitic and calcareous substrates in the eastern Mojave Desert, California. Thesis. Humboldt State University, Arcata, CA.
- Evens, J. M., and S. Hartman. 2007. Vegetation survey and classification for the Northern and Eastern Colorado Desert Coordinated Management Plan (NECO). California Native Plant Society Unpublished Report, Sacramento, CA.
- Evens, J. M., D. Roach-McIntosh, and D. Stout. 2012. Vegetation descriptions for Joshua Tree National Park. Submitted to USDI, National Park Service, Mojave Desert Inventory and Monitoring Network. California Native Plant Society Unpublished Report, Sacramento, CA.
- Evens, J. M., K. Sikes, J. Ratchford, and D. Stout. 2020a. Field Key to the Vegetation Alliances of Lake Mead National Recreation Area, Death Valley National Park, Mojave National Preserve, and Castle Mountains National Monument. California Native Plant Society Unpublished Report, submitted to USDI, National Park Service, Mojave Desert Network Inventory and Monitoring Program. Sacramento, CA. Available at: https://irma.nps.gov/DataStore/Reference/Profile/2275672.
- Evens, J. M., K. Sikes, D. Hastings, K. Schulz, and J. Ratchford. 2020b. Vegetation Alliance Descriptions for Lake Mead National Recreation Area, Death Valley National Park, Mojave National Preserve, and Castle Mountains National Monument. California Native Plant Society, Report submitted to USDI, National Park Service, Mojave Desert Network Inventory and Monitoring Program, Sacramento, CA. Available at: https://irma.nps.gov/DataStore/Reference/Profile/2275674.

- Evens, J. M., K. Sikes, J. Curtis, C. Curley, K. Schulz, and J. Ratchford. 2020c. Vegetation Association Descriptions for Lake Mead National Recreation Area, Death Valley National Park, Mojave National Preserve, and Castle Mountains National Monument. California Native Plant Society, Report submitted to USDI, National Park Service, Mojave Desert Network Inventory and Monitoring Program, Sacramento, CA. Available at: https://irma.nps.gov/DataStore/Reference/Profile/2275675.
- Faber-Langendoen, D., T. Keeler-Wolf, D. Meidinger, D. Tart, B. Hoagland, C. Josse, G. Navarro, S. Ponomarenko, J. Saucier, A. Weakley, and P. Comer. 2014. EcoVeg: a new approach to vegetation description and classification. Ecological Monographs 84: 533–561.
- Faber-Langendoen, D., D. L Tart, and R. H. Crawford. 2009. Contours of the revised U.S. National Vegetation Classification standard. Bulletin of the Ecological Society of America 90:87-93.
- Federal Geographic Data Committee (FGDC). 1997. Vegetation Classification Standard. FGDC-STD-005. Vegetation Subcommittee, Federal Geographic Data Committee, U.S. Geological Survey, Reston, VA, USA. Available at: https://www.fgdc.gov/standards/projects/FGDC-standards-projects/vegetation/vegclass.pdf/view (accessed 02 June 2017).
- Federal Geographic Data Committee (FGDC). 2008. National Vegetation Classification Standard, Version 2. FGDC-STD-005-2008. (Version 2). Vegetation Subcommittee, Federal Geographic Data Committee, Vegetation Committee. Reston, VA. Available at: https://www.fgdc.gov/standards/standards/publications/ (accessed 02 June 2017).
- Guida, R. J. 2011. Climate and vegetation change in the Newberry Mountains, Southern Clark County, Nevada. Thesis. University of Nevada, Las Vegas.
- Jennings, M. D., D. Faber-Langendoen, R. K. Peet, O. L. Loucks, D. C. Glenn-Lewin, A. Damman, M. G. Barbour, R. Pfister, D. H. Grossman, D. Roberts, D. Tart, M. Walker, S. S. Talbot, J. Walker, G. S. Hartshorn, G. Waggoner, M. D. Abrams, A. Hill, and M. Rejmanek. 2006.
 Description, documentation, and evaluation of associations and alliances within the U.S. National Vegetation Classification, Version 4.5. Ecological Society of America, Vegetation Classification Panel. Washington, D.C.
- Johnson, H. B. 1976. Vegetation and plant communities of southern California Deserts -- A functional view. Pages 125–164 *in* J. Latting, editor. *Plant Communities of Southern California*. Special Publication No. 2. California Native Plant Society, Berkeley, CA.
- Johnson, H. 1978. Unpublished Data from the East Mojave Scenic Area, CA.
- Kartesz, J. T. 1999. A synonymized checklist and atlas with biological attributes for the vascular flora of the United States, Canada, and Greenland. First edition. *In*: Kartesz, J. T. and C. A. Meacham. Synthesis of the North American flora [computer program]. Version 1.0. North Carolina Botanical Garden: Chapel Hill, NC.

- Keeler-Wolf, T. Mojave Desert scrub vegetation. 2007. Pages 609–656 in M. G. Barbour, T. Keeler-Wolf, and A. Schoenherr, editors. *Terrestrial vegetation of California, 3rd edition*. University of California Press, Berkeley, CA.
- Keeler-Wolf, T., and K. A. Thomas. 2000. Draft list of vegetation alliances and associations for the Mojave ecosystem mapping project. California Department of Fish and Game Unpublished Report, Sacramento, CA.
- Keeler-Wolf, T., S. San, and D. Hickson. 2005. Vegetation classification of Joshua Tree National Park, Riverside and San Bernardino counties, California. USDI, National Park Service and California Department of Fish and Game Unpublished Report, Sacramento, CA.
- Keeler-Wolf, T., C. Roye, and K. Lewis. 1998. Vegetation classification and mapping of Anza-Borrego Desert State Park. California Department of Fish and Game Unpublished Report, Sacramento, CA.
- Lake Mead National Recreation Area (LAKE). 2014. Resource Stewardship Strategy. National Park Service, Boulder City, NV.
- Lennartz, S., T. Bax, J. Aycrigg, A. Davidson, M. Reid, and R. Congalton. 2008. Final Report on Land Cover Mapping Methods for California Map Zones 3, 4, 5, 6, 12, and 13. Sanborn Solutions, Portland, OR, for the USGS Gap Analysis Program (GAP) Headquarters, Moscow, ID.
- McCune, B., and J. B. Grace. 2002. Analysis of ecological communities. MjM Software, Gleneden Beach, OR.
- McCune, B., and M. J. Mefford. 2006. PC-Ord. Multivariate analysis of ecological data, Version 5.33. MJM Software, Gleneden Beach, OR.
- NatureServe. 2010. International Ecological Classification Standard: Terrestrial Ecological Classifications. Vegetation Associations of Grand Canyon National Park [Draft]. NatureServe Central Databases. Arlington, VA. [Data current as of 27 Oct 2010].
- NatureServe. 2012+. International ecological classification standard: terrestrial ecological classifications. NatureServe Explorer [Online] and NatureServe Central Databases, Arlington, VA. Available at: https://explorer.natureserve.org/ (accessed Jan 2012 to Sept 2014).
- National Park Service (NPS). 2015a. Nature & Science. Death Valley National Park, Death Valley, CA. Available at: https://www.nps.gov/deva/learn/nature/index.htm (accessed 21 Sept 2017).
- National Park Service (NPS). 2015b. Nature & Science. Mojave National Preserve, Barstow, CA. Available at: https://www.nps.gov/moja/learn/nature/index.htm (accessed 21 Sept 2017).
- National Park Service (NPS). 2016a. Weather. Death Valley National Park, Death Valley, CA. Available at: https://www.nps.gov/deva/learn/nature/weather-and-climate.htm (accessed 21 Sept 2017).

- National Park Service (NPS). 2016b. Overview of Lake Mead. Lake Mead National Recreation Area, Boulder City, NV. Available at: https://www.nps.gov/lake/learn/nature/overview-of-lake-mead.htm (accessed Sept 2017).
- National Park Service (NPS). 2017a. Brochures. Castle Mountains National Park. Barstow, CA. Available at: https://www.nps.gov/camo/learn/brochures.htm (accessed 21 Sept 2017).
- National Park Service (NPS). 2017b. Weather, Lake Levels, and Temperature. Lake Mead National Recreation Area, Boulder City, NV. Available at: https://www.nps.gov/lake/planyourvisit/weather.htm (accessed 21 Sept 2017).
- National Park Service (NPS). 2017c. Geology. Lake Mead National Recreation Area, Boulder City, NV. Available at: https://www.nps.gov/lake/learn/geology.htm (accessed 21 Sept 2017).
- Prengaman, K. A., T. M. Embrey, S. M. Schmid, K. J. Edwards, S. E. Henke, J. T. Curtis, C. Howard, J. S. Gehring, and S. R. Abella. 2011. Vegetation mapping for the Mojave Network Parks: Final report for the fieldwork at Death Valley National Park, Lake Mead National Recreation Area, and Mojave National Preserve. University of Nevada, Las Vegas Unpublished Report, Las Vegas, NV.
- Root, R. 1978. Unpublished Data from Death Valley National Park, CA.
- Sada, D. W., and D. J. Cooper. 2012. Furnace Creek springs restoration and adaptive management plan, Death Valley National Park, California. Submitted to USDI Death Valley National Park. Desert Research Institute, Reno, NV, and Colorado State University, Fort Collins, CO.
- Salas, D. E. 2009. Stratified sampling for field survey for vegetation description of Lake Mead National Recreation Area. U.S. Bureau of Reclamation—Denver Federal Center Unpublished Report, Denver, CO. Available at: https://irma.nps.gov/DataStore/Reference/Profile/2177194. (accessed 02 June 2017).
- Salas, D. E., J. Stevens, J. Evens, D. Cogan, J. S. Ratchford, and D. Hastings. 2016. Vegetation mapping of Lake Mead National Recreation Area, including Appendix C Field Key to the Vegetation Alliances of Lake Mead National Recreation Area, Nevada and Arizona. Natural Resource Report NPS/MOJN/NRR—2016/1344. National Park Service, Fort Collins, Colorado.
- Sawyer, J. O., T. Keeler-Wolf, and J. M. Evens. 2009. A manual of California vegetation, second edition. California Native Plant Society, Sacramento, CA.
- Schulz, K. A., and M. E. Hall. 2011. Vegetation inventory project: Great Basin National Park [Draft Final Report]. Submitted to USDI, National Park Service, Mojave Desert Inventory and Monitoring Network. NatureServe, Western Regional Office Unpublished Report, Boulder, CO.
- Thomas, K.A. 2006. Death Valley National Park Travertine Springs complex vegetation. Technical Report. US Geological Survey Southwest Biological Science Center. Flagstaff, Arizona.

- Thomas, K. A., J. Franklin, T. Keeler-Wolf, and P. Stine. 2004. Mojave Desert ecosystem program central Mojave vegetation database. Final report, USGS, Western Ecological Research Center and Southwest Biological Science Center, Sacramento, CA. Colorado Plateau Field Station, Flagstaff, AZ.
- Turner, R. M. 1994. Mohave desert scrub. Pages 157–168 in D. E. Brown, editor. *Biotic communities of the American Southwest—United States and Northwestern Mexico*. University of Utah Press, Salt Lake City, UT.
- United States Department of Agriculture–National Resources Conservation Service (USDA-NRCS). 2010–2014. The PLANTS Database. National Plant Data Team, Greensboro, NC Available at: https://plants.sc.egov.usda.gov/java/ (accessed from August 2010 to August 2014).
- United States Geological Survey (USGS). 2009. Desert Landforms and Surface Processes in the Mojave National Preserve and Vicinity [online]. U.S. Geological Survey, Reston, VA. Available at: https://pubs.usgs.gov/of/2004/1007/intro.html (accessed 21 Sept 2017).
- United States Geological Survey (USGS). 2017. Mojave National Preserve: Cima Dome [online]. U.S. Geological Survey, Reston, VA. Available at: http://geomaps.wr.usgs.gov/parks/mojave/cima1.html (accessed 21 Sept 2017).
- United States National Vegetation Classification (USNVC). 2016. United States National Vegetation Classification Database, V2.0. Federal Geographic Data Committee, Vegetation Subcommittee, Washington DC. Available at: http://usnvc.org (accessed from March to December 2016).
- Vegetation Classification and Mapping Program and Aerial Information Systems (VegCAMP and AIS). 2013. 2013 California desert vegetation map and accuracy assessment in support of the Desert Renewable Energy Conservation Plan. Submitted to the California Department of Fish and Wildlife Renewable Energy Program and the California Energy Commission Unpublished Report, Sacramento, CA.

Appendix A. Field Forms for New Vegetation Data (Phase 2)

Figures A1-A4 are the field forms used for new vegetation data in Phase 2 (Fall 2010-Spring 2011).

	CATION INF	ORMATIO	N				
	e:			:		Park (Circle one): LAM	E, DEVA, MOJA
Park Site	Name:					State (Circle one): AZ, C	CA, NV
Surveyor	rs:				Prov	visional Alliance:	
						onal Association:	
Datum:	UTM NAD	83 11/12	Other	Waypoint #:			
GPS Uni	it#:		121 127 N W 1 W	GPS Error (+/-): _ Elev. (n	92		
ID#/BPU	J#	-	Grid Code	Elev. (n	n)	Rectangle: Length	
Plot Corr	ner SW/- LITM	ИF		UTMN		comment was a record of the contract of the co	bearing
	nments:					Circle: Radius 17.8 m Monument Placed at:	Declination: 14 ° East
Discostina	ns to Plot (dr	ande e e e e e e	. 11.1			World Helit Flaced at	
				oking diagonally acro photos in the 'View f Photographer		e a whiteboard to include plot #, ' column. Ca View from Photopol	mera #:
1	111010#		SW corner→ NE	i notographier	-	view nom rnotopol	
2			SE corner → NW				
3			NE corner → NW	+	-		
1,6751			1 Andrewsternament we reduce 1				
4			NW corner → SE				
- 1							
	presentativ	eness: De	scribe how represental	tive the plot is of the st	tand surrounding i	t.	
Plot rep ENVIROI Relative 1-3000	NMENTAL D Stand Size 0m2 3	ESCRIPTIO 2: 000-10,00	N 00m2 (1ha) 1h	na-10ha >10	D ha SI	t. ope(degrees) spect(degrees- use 3	360 for N)
Plot rep ENVIROI Relative 1-3000 (1-3x plot	NMENTAL D Stand Size Om2 3 ot size)	ESCRIPTIO 2: 000-10,00 (3-10x p	N DOm2 (1ha) 1h olot) (10 -	na-10ha >10 - 100x plot) (> 10	D ha SI 00x plot) A	ope(degrees)	Property - General General Control of the Control o
Plot rep ENVIROI Relative 1-3000 (1-3x plo	NMENTAL D e Stand Size Om 2 3 ot size) ·m: Alluvia	ESCRIPTIO 3: 000-10,00 (3-10x p	N D0m2 (1ha) 1h llot) (10 - vial flat, Bajada, Ba	na-10ha >10 - 100x plot) (> 10 adlands, Basin, Bas	Dha Si DOx plot) A Sin floor, Playa	ope(degrees) spect(degrees- use 3	Pavement, Cinder cone,
ENVIROR Relative 1-3000 (1-3x ple Landfor	NMENTAL D e Stand Size Om2 3 ot size) rm: Alluvia Id, Dome, E	ESCRIPTIO e: 000-10,00 (3-10x p I fan, Allu Butte, Me	N 00m2 (1ha) 1h olot) (10 - vial flat, Bajada, Ba sa, Hill, Ridge, Ben	na-10ha >10 - 100x plot) (> 10 adlands, Basin, Bas nch, Mountain, Mo	O ha SI Ox plot) A Sin floor, Playa Duntain slope, I	ope(degrees) spect(degrees- use 3 a, Valley, Valley floor, Desert	Pavement, Cinder cone, vine, Sand dune, Sand
ENVIROR Relative 1-3000 (1-3x pla Landfor Lava fie sheet, D	NMENTAL D Stand Size Om2 3 ot size) m: Alluvia Id, Dome, E Oune field,	ESCRIPTIO 2: 000-10,00 (3-10x p I fan, Allu Butte, Me Interfluve n: Highle	N DOm2 (1ha) 1h olot) (10 - vial flat, Bajada, Ba sa, Hill, Ridge, Ben , Bluff, Stream ter	na-10ha >10 - 100x plot) (> 10 adlands, Basin, Bas nch, Mountain, Mo race, Stream chan	D ha SI DOX plot) A sin floor, Playa buntain slope, I nel, Drainage o	ope(degrees) spect(degrees- use 3 a, Valley, Valley floor, Desert Vountain valley, Canyon, Rav	Pavement, Cinder cone, vine, Sand dune, Sand
ENVIROI Relative 1-3000 (1-3x plotandor Landfor Lava fie sheet, D Topogra Channel Geology breccia,	Stand Size Stand Size Size 3 Stard 3 Stard 3 Stard 4 Stard 5 Stard 6 Stard 7 Stard 7	ESCRIPTIO 2: 000-10,00 (3-10x p I fan, Allu Butte, Me Interfluve In: HighLe Floor I, Igneous Bary, Congle	N DOm2 (1ha) 1h Dolot) (10 - Vial flat, Bajada, Basa, Hill, Ridge, Ben , Bluff, Stream ter Vel HighSlope Mid Plutonic, Granite, omerate (rounded	na-10ha >10 - 100x plot) (> 10 adlands, Basin, Basich, Mountain, Mo race, Stream chan Slope BackSlope Si Diorite, Gabbro, I	Dha Si Dox plot) A sin floor, Playa buntain slope, I nel, Drainage of tepinSlope Low gneous Volcar r), Claystone, N	ope(degrees) spect(degrees- use 3 a, Valley, Valley floor, Desert Mountain valley, Canyon, Rav channel, Wash, Other	Pavement, Cinder cone, vine, Sand dune, Sand erfluve Channel Wall hyolite, Volcanic ne, Shale, Dolostone,
ENVIROR Relative 1-3000 (1-3x plot Landfor Lava fie sheet, E Topogra Channel Geology breccia, Limesto Other Cowardii	Stand Size Stand Size Size) Size)	ESCRIPTIO 2: 000-10,00 (3-10x p I fan, Allu Butte, Me interfluve n: HighLe Floor n, Igneous ary, Congli gypsum, M	N DOm2 (1ha) 1h plot) (10 - vial flat, Bajada, Basa, Hill, Ridge, Ben , Bluff, Stream ter vel HighSlope Mid Plutonic, Granite, omerate (rounded Metamorphic, Gnei rologic Regime (base	na-10ha >10 - 100x plot) (> 10 adlands, Basin, Basich, Mountain, Morace, Stream chan Slope BackSlope Si Diorite, Gabbro, I 1), Breccia (angulariss, Schist, Slate, E	D ha SI DOX plot) A Sin floor, Playa buntain slope, I nel, Drainage of tepinSlope Low gneous Volcar r), Claystone, N Aeolian Deposi	ope(degrees) spect(degrees- use 3 a, Valley, Valley floor, Desert Wountain valley, Canyon, Rav shannel, Wash, Other Slope ToeSlope LowLevel Inte	Pavement, Cinder cone, vine, Sand dune, Sand erfluve Channel Wall hyolite, Volcanic ne, Shale, Dolostone, oscured by soil,
Plot rep ENVIROP Relative 1-3000 (1-3x plot Landfor Lava fie sheet, D Topogra Channel Geology breccia, Limesto Other Cowardii	Stand Size Stand Size Size) Size)	ESCRIPTIO 2: 000-10,00 (3-10x p I fan, Allu Butte, Me interfluve n: HighLe Floor n, Igneous ary, Congli gypsum, M	N DOm2 (1ha) 1h plot) (10 - vial flat, Bajada, Basa, Hill, Ridge, Ben , Bluff, Stream teri vel HighSlope Mid Plutonic, Granite, omerate (rounded Metamorphic, Gne	na-10ha >10 - 100x plot) (> 10 adlands, Basin, Basich, Mountain, Morace, Stream chan Slope BackSlope St Diorite, Gabbro, I Diorite, Gabbro, I Slope BackSlope St Diorite, Gabbro, I Sepilope State of Cangular Session of Cangular	Dha Si Dox plot) A sin floor, Playa buntain slope, I nel, Drainage of tepinSlope Low gneous Volcar r), Claystone, Nacolian Deposi	ope(degrees) spect(degrees- use 3 a, Valley, Valley floor, Desert Wountain valley, Canyon, Rav shannel, Wash, Other Slope ToeSlope LowLevel Inte	Pavement, Cinder cone, vine, Sand dune, Sand erfluve Channel Wall hyolite, Volcanic ne, Shale, Dolostone, oscured by soil,

Figure A1. Classification plot field form (page 1) for the MOJN Vegetation Classification and Mapping Program.

MENTAL DESCRIPTION (cont.) **tated Surface Cover: (For cover of <1% record percent cover to the new for = Fines (<2 mm)	d rock) aterial <3 cm diameter)
tated Surface Cover: (For cover of <1% record percent cover to the near = Fines (<2 mm) Bedrock (non-transported land)	d rock) aterial <3 cm diameter) d ≥3cm)
er = Fines (<2 mm) Bedrock (non-transported	d rock) aterial <3 cm diameter) d ≥3cm)
Rocks (2 mm - 25cm)	aterial <3 cm diameter) d ≥3cm)
e Rocks (>25cm) Woody debris (dead wood water re (see soil key): silt loam sandy clay silty clay sand silt clay peat loam nuck	d ≥3cm)
re (see soil key):silt_loamsandy claysilty clay sandsiltclaypeat oamloamday loammuck	
re (see soil key): silt_loamsandy claysilty clay sandsiltclaypeat oamloammuck	Phenology:
silt loamsandy claysilty clay sandsiltclay peat loamloammuck	
sandsiltclay peat loamloamclay loammuck	1-Leaf Out, 2-Flower, 3-Past Flower, 4-Winter (leafless)
loam loam clay loammuck	AND REPORT OF THE PROPERTY OF
c Evidence (More than one feature may be circled if present)	Herbaceous: Shrub: Trees:
c Evidence (More than one feature may be circled if present)	0/0 Had in 1/2 1/2 1/2 1/2 1/2 1/2 1/2 1/2 1/2 1/2
ater w/in 25m? YES/NO Wash Seep Spring Stream River	% Soil Moisture (Estimation of 3 categories should total 100%)% dry% moist% saturated
se Evidence:	
ows Animal / Game Trails	Animal Sighting (Who?
Whose? Vegetation Damage	(animal) Other:
sing Evidence Bedding Sites	None
ng Evidence Nests (Whose?	
genic Disturbance:	Natural Disturbances:
site Evidence Vegetation Damage (human	
ORV Evidence	Fire
Cairns Historic Feature	Flood
biotic Crust Damage Archaeological Feature Other:	Mass Wasting Water gullies
opmentsNone	
None	Other:
	None
scription\General Comments: Describe general vegetation condition ical phase at time of observation, successional stage, recent fire and/	ns (e.g. healthy, large percent dead), homogeneity of the vegetation,
car phase at time of observation, successional stage, recent fire analy	or other distarbances.
Alliances:	
Distance/Direction	Describe Location:
Distance/Direction	Describe Location:

Figure A2. Classification plot field form (page 2) for the MOJN Vegetation Classification and Mapping Program.

Strat		ta and Veget			5-10m. T 3	3 – tree or	shruh	2-5m. S1	l – shrub	1-2m, S2 - sh	ub 50c	m – 1m. S 3	- shrub
		ous, N -nonva			20,111, 11		51 II GID					,	5111 015
S	Species	%Cover	S	Species	·	%Cover	S	Species	5	%Cover	S	Species	%Cov
													_
								_					
											N	CRUST	
											N N		
												Species (Outside Pla
					-								
			Marin										
									-01				
Note Spec	: Epiphytes	reference: <1° and vines are r Plot: Record sp Stratum	ecorde	d in the s	tratum i	n which th	еу осс	ur	5%				
Note Spec Perce Strat	e: Epiphytes ies Outside I ent Cover by	and vines are r	ecorde	d in the s	tratum i	n which th	еу осс	ur	S2	S3		Н	N
Note Spec Perce	e: Epiphytes ies Outside I ent Cover by	and vines are related to the second specification.	ecorde pecies w	d in the s	tratum i	n which th	ey occ	ur		37047000	vegeta	H ation cover	N
Note Spec Perce Strat	e: Epiphytes ies Outside I ent Cover by	and vines are related to the second specification.	ecorde pecies w	d in the s	tratum i	n which th	ey occ	ur		37047000	vegeta		N
Note Spec Perce Strat % Co	e: Epiphytes ies Outside I ent Cover by tum ever	and vines are r rlot: Record s Stratum T1	ecorde pecies w	d in the s	stand b	n which th ut not with	ey occi nin the S1	ur plot.		37047000	vegeta		N
Note Spec Perco Strat % Co Unio	e: Epiphytes ies Outside I ent Cover by um ver dentified P nown Plant	and vines are r rlot: Record s Stratum T1	ecorde pecies w	d in the s	tratum in stand b	n which th	ey occi nin the S1	ur plot.		Total		tion cover	N
Speci Perco Strat % Co Unic	e: Epiphytes ies Outside I ent Cover by um ever dentified P nown Plant os:	Plot: Record s Stratum T1 lants Code:	recorder pecies v	d in the s	T3 Unknov Photos:	n which th ut not with	s1	ur plot.	52	Unknown Photos:	n Plant	t Code:	
Perco Strat % Co Unic Unker	e: Epiphytes ies Outside I ent Cover by cum over dentified P nown Plant os: s Annual P	and vines are r rlot: Record s Stratum T1	recorder pecies v	d in the s	T3 Unknov Photos: Grass A	n which th ut not with	s1	ur plot.	52	Unknown Photos: Grass An	n Plant	tion cover	
Speci Perco Strat % Co Unic	e: Epiphytes ies Outside I ent Cover by cum over dentified P nown Plant os: s Annual P ly?	Plot: Record s Stratum T1 lants Code:	recorder pecies v	d in the s	T3 Unknov Photos:	n which th ut not with	s1	ur plot.	52	Unknown Photos:	n Plant	t Code:	
Spec Strat % Co Unic Unker Photo Grass Famil Leave	e: Epiphytes ies Outside I ent Cover by cum over dentified P nown Plant os: s Annual P ly? es?	Plot: Record s Stratum T1 lants Code:	recorder pecies v	d in the s	Unknov Photos: Grass A Family? Leaves?	n which th ut not with vn Plant (s1	ur plot.	52	Unknown Photos: Grass An Family? Leaves?	n Plant	t Code:	
Note Spec Perce Strat % Co Unic Unker Photo Grass Fami	e: Epiphytes ies Outside I ent Cover by cum over dentified P nown Plant os: s Annual P ly? es?	Plot: Record s Stratum T1 lants Code:	recorder pecies v	d in the s	T3 Unknov Photos: Grass A Family?	n which th ut not with vn Plant (s1	ur plot.	52	Unknown Photos: Grass An Family?	n Plant	t Code:	
Spec Strat % Co Unic Unker Photo Grass Famil Leave	e: Epiphytes ies Outside I ent Cover by rum over dentified P nown Plant os: s Annual P ly? ess?	Plot: Record s Stratum T1 lants Code:	recorder pecies v	d in the s	Unknov Photos: Grass A Family? Leaves?	n which th ut not with vn Plant (s1	ur plot.	52	Unknown Photos: Grass An Family? Leaves?	n Plant	t Code:	
Note Spec Perco Strat % Co Unic Unker Photo Grass Fami Leave	e: Epiphytes ies Outside I ent Cover by rum over dentified P nown Plant os: s Annual P ly? ers?	lants Code:	recorder pecies v	d in the s	Unknov Photos: Grass A Family? Leaves?	n which th ut not with wn Plant (st	ur plot.	52	Unknow: Photos: Grass An Family? Leaves? Flowers?	n Plant	t Code:	
Note Spec Perco Strat % Co Unic Unker Photo Grass Fami Leave	e: Epiphytes ies Outside I ent Cover by rum over dentified P nown Plant os: s Annual P ly? ess?	lants Code:	recorder pecies v	d in the s	Unknov Photos: Grass A Family? Leaves?	n which th ut not with vn Plant (st	ur plot.	52	Unknown Photos: Grass An Family? Leaves? Flowers?	n Plant	t Code:	
Note Spec Perce Strat % Co Unic Unk Photo Grass Fami Leave Flow Seed Othe	e: Epiphytes ies Outside I ent Cover by rum over dentified P nown Plant os: s Annual P ly? ers?	lants Code:	recorder pecies v	d in the s	Unknov Photos: Grass A Family? Leaves?	vn Plant (st	ur plot.	52	Unknow: Photos: Grass An Family? Leaves? Flowers?	n Plant	t Code:	

Figure A3. Classification plot field form (page 3) for the MOJN Vegetation Classification and Mapping Program.

	Observa	tion Point I	ield Forn	ı, ver. 10	/04/2	010			
OBSERVATION LOCATION INFORMA									
Plot Code:			Gear#:		Park	(Circle one):	AME, DEVA, MO.	JA	
Park Site Name:					State	e (Circle one):	AZ, CA, NV		
Surveyors:				Provision	al Alliano	:e:	ACC CAS		
				rovisional A	ssociation	on:			
Datum: UTM NAD83 11/12 Oth	er G	iPS Unit#:	V	'aypoint #:		GPS Er	ror (+/-):		
ID#/BPU# Grid Coo									
GPS Location : UTME					vation (r	n):			
Camera#: Photo#: N									
Site description: Describe general ve disturbances.	getation condition	ons, landscape	context, hor	nogeneity of	the veg	etation, succe	ssional stage, rec	ent fire, o	other
ENVIRONMENTAL DESCRIPTION									
Relative Stand Size:				1					
1-3000m2 3000-10,000m2 (1	na) 1ha-10ha	>10 h	a	Slope _		(degree	s)		
1-3x plot size) (3-10x plot)	(10 – 100x	plot) (> 100	(plot)			(use 3			
Landform: Alluvial fan, Alluvial f	lat, Bajada, Bad	lands, Basin,	Basin floor,	Playa, Va	lley, Va	lley floor, De	sert Pavement,	Cinder co	one,
Lava field, Dome, Butte, Mesa, H	ill, Ridge, Bench	n, Mountain,	Mountain s	ope, Mour	ntain va	lley, Canyon	, Ravine, Sand d	lune, San	nd
sheet, Dune field, Interfluve, Blut	ff, Stream terra	ce, Stream ch	annel, Drai	nage chanr	nel, Was	sh, Other_		· ·ce · · · · · · · · · · · · · · · · ·	
Topographic Position: HighLeve	The state of the s	VIII II AND THE	this and the second		annual of the second	one of the section of the section of		nterfluve	_
Channel Wall Channel Bed Basi					P				
Geology: Alluvium, Igneous Plut	7730	iorite Gabba	n Igneous '	/olcapic A	ndesite	Basalt Daci	te Rhyolite Val	canic	17 N
breccia, Sedimentary, Conglome			A STATE OF THE PARTY OF THE PAR						
				7	18				,
Limestone, Marl, Gypsum, Metar	norpnic, Gneiss	s, scrist, slate	, Aeolian L	eposit, Sar	ia aune	, sand sneet	s, Obscured by s	oll,	
Other									
Non-Vegetated Surface Cover:			4.005.1		Phen	ology:			
(For cover of <1% record percent cover					100000000000000000000000000000000000000		r, 3-Past Flower,	4-Winter	
Other = Fines (<2 mm) Small Rocks (2 mm – 25cm)	Bedrock (no Litter/Duff (liameter)		ess)	NAME OF TAXABLE PARTY.		
The second secon	Woody debi			nameter)	Herba	iceous:	Shrub: Tre	es:	
Large nocks (25CHT)	Water	is (ucau wood	- 30111)		COWS	rdin System	Upland/Palustrine		
Soil Texture (see soil key):	vvaler					pance Natural		•	
sandsilt loam _	sandy clav	silty clav			Disturi	Jane Haturdi			
		peat			Distur	oance Anthrop	ogenic:	-7.51	
	clay loam	muck					an application of the second		
		T3	S1	100	2	S3	н	N	
T1	T2	2 -			-1m	<0.5m			
T1 Stratum Categories >10m	T2 5-10m	2-5m	1-2m	0.5			a a	1	%
Stratum Categories >10m % Stratum Cover	5-10m						Dominant Co.	CIOC	/0
Stratum Categories >10m % Stratum Cover	1000			ominant Spe		% S	Dominant Spe	ecies	
Stratum Categories >10m % Stratum Cover	5-10m						Dominant Spe	ecies	
Stratum Categories >10m % Stratum Cover	5-10m						Dominant Spe	ecies	
Stratum Categories >10m % Stratum Cover	5-10m						Dominant Spe	ecies	
Stratum Categories >10m % Stratum Cover	5-10m						Dominant Spe	ecies	
Stratum Categories >10m % Stratum Cover	5-10m						Dominant Spe	ecies	
Stratum Categories >10m % Stratum Cover	5-10m						Dominant Spe	ecles	
Stratum Categories >10m % Stratum Cover	5-10m								
Stratum Categories % Stratum Cover Dominant Species % S	5-10m Dominant Sp	ecies %	S D	ominant Spe			Dominant Spe		
Stratum Categories % Stratum Cover Dominant Species % S	5-10m Dominant Sp	ecies %	S D	ominant Spe					
Stratum Categories % Stratum Cover Dominant Species % S	5-10m Dominant Sp	ecies	s D	ominant Spe	ecies				
Stratum Categories >10m % Stratum Cover	5-10m Dominant Spo	ecies	s D	ominant Spe	ecies				

Figure A4. Observation point field form for the MOJN Vegetation Classification and Mapping Program.

Appendix B. Locations for Vegetation Field Surveys Representing Riparian/Wash and Upland Alliances at Lake Mead National Recreation Area

Figures B1-B2 are vegetation survey maps for Lake Mead National Recreation Area.

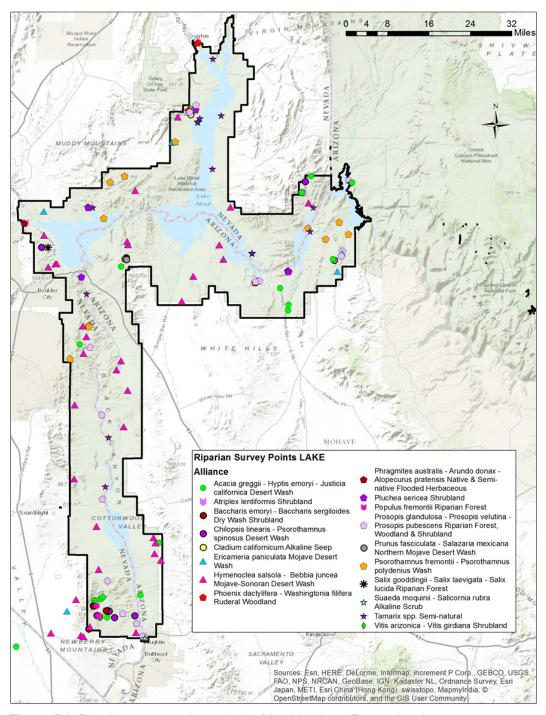


Figure B1. Riparian survey points at Lake Mead National Recreation Area.

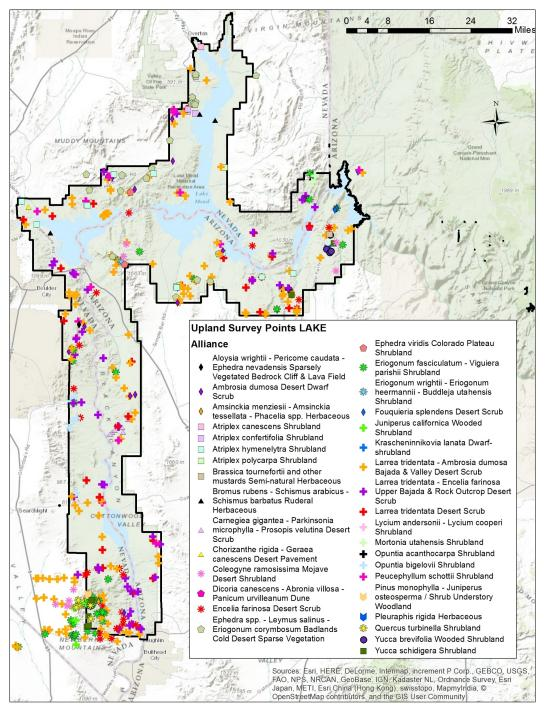


Figure B2. Upland survey points at Lake Mead National Recreation Area.

Appendix C. Locations for Vegetation Field Surveys Representing Riparian/Wash and Upland Alliances at Death Valley National Park

Figures C1–C4 are vegetation survey maps for Death Valley National Park.

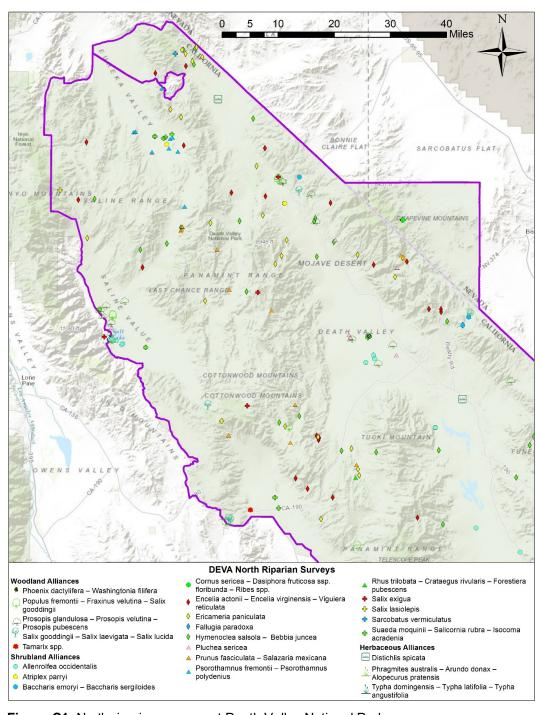


Figure C1. North riparian surveys at Death Valley National Park.

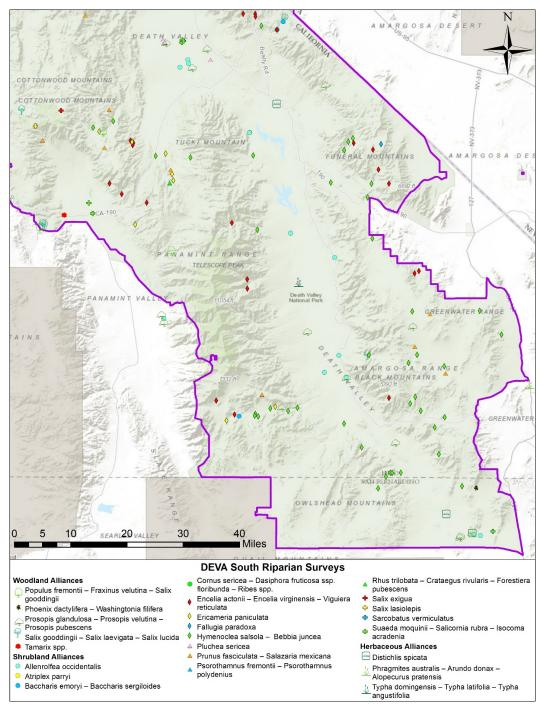


Figure C2. South riparian surveys at Death Valley National Park.

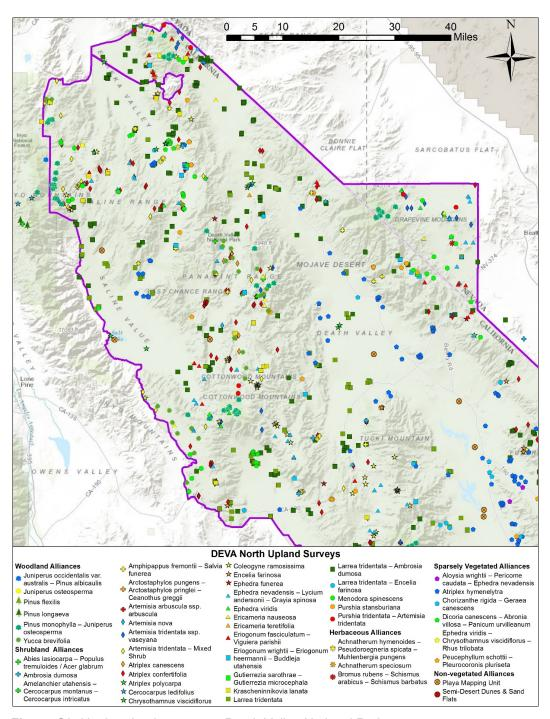


Figure C3. North upland surveys at Death Valley National Park.

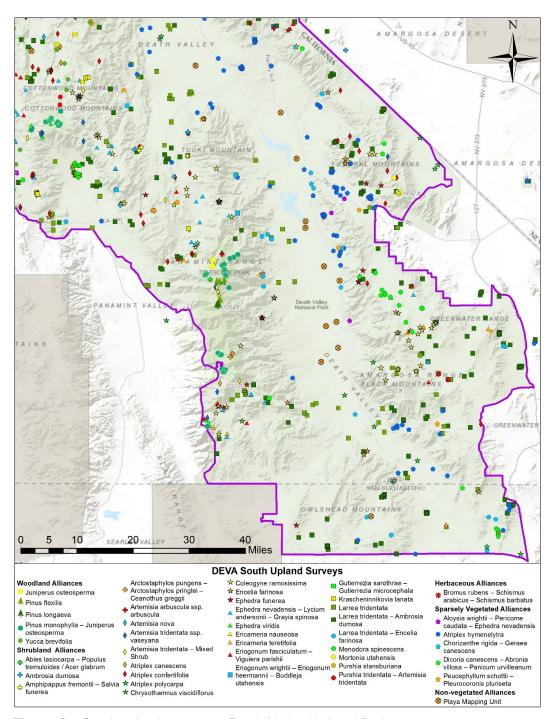


Figure C4. South upland surveys at Death Valley National Park.

Appendix D. Locations for Vegetation Field Surveys Representing Riparian/Wash and Upland Alliances at Mojave National Preserve and Castle Mountains National Monument

Figures D1–D2 are vegetation survey maps for Mojave National Preserve and Castle Mountains National Monument.

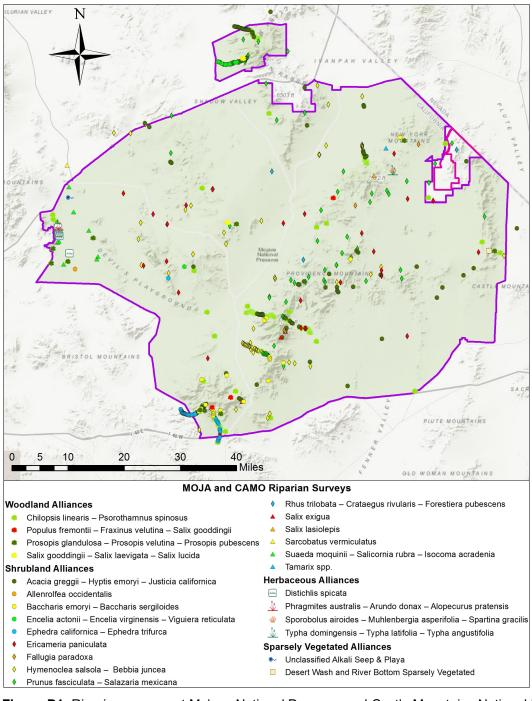


Figure D1. Riparian surveys at Mojave National Preserve and Castle Mountains National Monument.

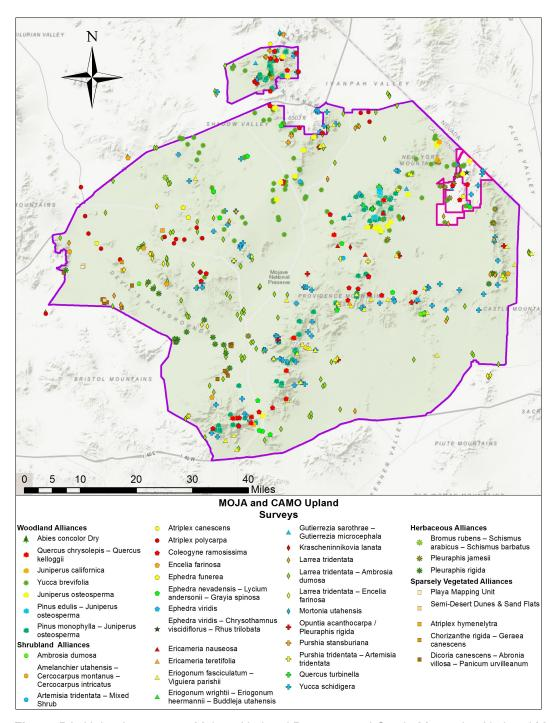


Figure D2. Upland surveys at Mojave National Preserve and Castle Mountains National Monument.

Appendix E. Plant taxa identified in the field surveys used for the DEVA, LAKE and MOJA vegetation classification

Scientific Name	Common Name	Life Form	Family	DEVA	LAKE	MOJA
Abies concolor	white fir	Tree	Pinaceae	_	_	Х
Abronia	sand verbena	Herb	Nyctaginaceae	х	_	_
Abronia nana	dwarf sand verbena	Herb	Nyctaginaceae	Х	_	_
Abronia villosa	desert sand verbena	Herb	Nyctaginaceae	Х	Х	Х
Abutilon parvulum	dwarf Indian mallow	Herb	Malvaceae	_	_	Х
Acacia greggii	catclaw acacia	Shrub	Fabaceae	_	Х	Х
Acamptopappus	goldenhead	Shrub	Asteraceae	Х	х	Х
Acamptopappus shockleyi	Shockley's goldenhead	Shrub	Asteraceae	Х	_	Х
Acamptopappus sphaerocephalus	rayless goldenhead	Shrub	Asteraceae	х	х	х
Acer glabrum	Rocky Mountain maple	Shrub	Aceraceae	Х	_	_
Achnatherum	needlegrass	Herb	Poaceae	Х	Х	Х
Achnatherum aridum	Mormon needlegrass	Herb	Poaceae	Х	х	_
Achnatherum hymenoides	Indian ricegrass	Herb	Poaceae	Х	Х	Х
Achnatherum nevadense	Nevada needlegrass	Herb	Poaceae	Х	_	_
Achnatherum parishii	Parish's needlegrass	Herb	Poaceae	Х	_	Х
Achnatherum pinetorum	pine needlegrass	Shrub	Poaceae	х	-	х
Achnatherum speciosum	desert needlegrass	Herb	Poaceae	х	х	х
Achyronychia cooperi	onyxflower	Herb	Caryophyllaceae	х	х	Х
Acourtia wrightii	brownfoot	Herb	Asteraceae	_	х	х
Adenophyllum cooperi	Cooper's dogweed	Herb	Asteraceae	х	х	х
Adenophyllum porophylloides	San Felipe dogweed	Herb	Asteraceae	х	х	х
Adiantum capillus-veneris	common maidenhair	Herb	Pteridaceae	х	х	Х
Agave deserti	desert agave	Shrub	Agavaceae	_	_	Х
Agave utahensis	Utah agave	Shrub	Agavaceae	_	Х	Х
Ageratina herbacea	fragrant snakeroot	Shrub	Asteraceae	_	_	Х
Agrostis	bentgrass	Herb	Poaceae	_	_	Х
Aliciella hutchinsifolia	desert pale gilia	Herb	Polemoniaceae	х	_	_
Aliciella latifolia	broad-leaf gilia	Herb	Polemoniaceae	Х	_	_
Aliciella leptomeria	sand gilia	Herb	Polemoniaceae	Х	Х	_
Aliciella micromeria	dainty gilia	Herb	Polemoniaceae	_	Х	_
Aliciella triodon	coyote gilia	Herb	Polemoniaceae	Х	_	_
Allenrolfea occidentalis	iodinebush	Shrub	Chenopodiaceae	Х	Х	Х
Allionia incarnata	trailing windmills	Herb	Nyctaginaceae	Х	Х	Х

Scientific Name	Common Name	Life Form	Family	DEVA	LAKE	MOJA
Allium	onion	Herb	Liliaceae	Х	х	Х
Allophyllum gilioides	dense false gilyflower	Herb	Polemoniaceae	Х	-	_
Aloysia wrightii	Wright's beebrush	Shrub	Verbenaceae	_	Х	Х
Amaranthus	pigweed	Herb	Amaranthaceae	х	_	Х
Amaranthus albus	prostrate pigweed	Herb	Amaranthaceae	_	Х	_
Amaranthus fimbriatus	fringed amaranth	Herb	Amaranthaceae	_	Х	Х
Ambrosia	ragweed	Herb	Asteraceae	Х	_	_
Ambrosia acanthicarpa	flatspine bur ragweed	Herb	Asteraceae	_	_	Х
Ambrosia dumosa	burrobush	Shrub	Asteraceae	х	х	х
Ambrosia eriocentra	woolly fruit bur ragweed	Shrub	Asteraceae	_	х	х
Amelanchier utahensis	Utah serviceberry	Shrub	Rosaceae	Х	_	Х
Amorpha fruticosa	false indigo bush	Shrub	Fabaceae	_	х	_
Amphipappus fremontii	Fremont's chaffbush	Shrub	Asteraceae	х	х	Х
Amsinckia	fiddleneck	Herb	Boraginaceae	х	х	Х
Amsonia tomentosa	woolly bluestar	Herb	Apocynaceae	х	Х	Х
Andropogon glomeratus	bushy bluestem	Herb	Poaceae	х	х	х
Androstephium breviflorum	pink funnel lily	Herb	Liliaceae	_	х	_
Anemone tuberosa	tuber anemone	Herb	Ranunculaceae	х	_	х
Anemopsis californica	yerba mansa	Herb	Saururaceae	х	х	х
Anisocoma acaulis	scalebud	Herb	Asteraceae	х	Х	Х
Antheropeas	easterbonnets	Herb	Asteraceae	х	х	х
Anulocaulis annulatus	valley ringstem	Herb	Nyctaginaceae	Х	_	_
Anulocaulis leiosolenus	southwestern ringstem	Herb	Nyctaginaceae	_	х	_
Apocynum cannabinum	Indianhemp	Herb	Apocynaceae	_	Х	_
Arabis	rockcress	Herb	Brassicaceae	Х	Х	Х
Arabis glaucovalvula	bluepod rockcress	Herb	Brassicaceae	х	_	_
Arabis holboellii	Holboell's rockcress	Herb	Brassicaceae	Х	_	_
Arabis inyoensis	Inyo rockcress	Herb	Brassicaceae	Х	_	_
Arabis Iyallii	Lyall's rockcress	Herb	Brassicaceae	х	_	_
Arabis perennans	perennial rockcress	Herb	Brassicaceae	Х	Х	Х
Arabis puberula	silver rockcress	Herb	Brassicaceae	_	х	Х
Arabis pulchra	beautiful rockcress	Herb	Brassicaceae	х	_	Х
Arabis shockleyi	Shockley's rockcress	Herb	Brassicaceae	х	_	_
Arceuthobium divaricatum	pinyon dwarf mistletoe	Shrub	Viscaceae	х	_	_
Arctomecon californica	California bearpoppy	Herb	Papaveraceae	_	х	_
Arctomecon merriamii	desert bearpoppy	Herb	Papaveraceae	х	_	х
Arctostaphylos nevadensis	pinemat manzanita	Shrub	Ericaceae	_	х	_

Scientific Name	Common Name	Life Form	Family	DEVA	LAKE	MOJA
Arctostaphylos pungens	pointleaf manzanita	Shrub	Ericaceae	_	_	х
Arenaria	sandwort	Herb	Caryophyllaceae	х	х	х
Arenaria aberrans	Mt. Dellenbaugh sandwort	Herb	Caryophyllaceae	_	_	х
Arenaria kingie	King's sandwort	Herb	Caryophyllaceae	х	_	_
Arenaria macradenia	Mojave sandwort	Herb	Caryophyllaceae	Х	Х	Х
Argemone	pricklypoppy	Herb	Papaveraceae	Х	Х	Х
Argemone corymbosa	Mojave pricklypoppy	Herb	Papaveraceae	х	_	х
Argemone munita	flatbud pricklypoppy	Herb	Papaveraceae	х	Х	Х
Argyrochosma jonesii	Jones' false cloak fern	Herb	Pteridaceae	Х	_	Х
Argythamnia neomexicana	New Mexico silverbush	Herb	Euphorbiaceae	_	Х	Х
Aristida adscensionis	sixweeks threeawn	Herb	Poaceae	Х	_	Х
Aristida purpurea	purple threeawn	Herb	Poaceae	х	х	х
Artemisia	sagebrush	Shrub	Asteraceae	х	_	х
Artemisia arbuscula	little sagebrush	Shrub	Asteraceae	х	-	х
Artemisia bigelovii	Bigelow sage	Shrub	Asteraceae	х	_	х
Artemisia dracunculus	tarragon	Shrub	Asteraceae	х	_	х
Artemisia ludoviciana	white sagebrush	Shrub	Asteraceae	х	х	х
Artemisia nova	black sagebrush	Shrub	Asteraceae	х	_	х
Artemisia tridentata	big sagebrush	Shrub	Asteraceae	х	_	х
Artemisia tridentata ssp. vaseyana	mountain big sagebrush	Shrub	Asteraceae	х	_	1
Asclepias asperula	spider milkweed	Herb	Asclepiadaceae	_	_	х
Asclepias eriocarpa	woollypod milkweed	Herb	Asclepiadaceae	_	_	Х
Asclepias erosa	desert milkweed	Herb	Asclepiadaceae	х	_	х
Asclepias nyctaginifolia	Mojave milkweed	Herb	Asclepiadaceae	_	х	_
Asclepias subulata	rush milkweed	Herb	Asclepiadaceae	_	х	х
Asclepias vestita	woolly milkweed	Herb	Asclepiadaceae	х	_	_
Astragalus	milkvetch	Herb	Fabaceae	х	х	х
Astragalus amphioxys	Crescent milkvetch	Herb	Fabaceae	_	х	-
Astragalus coccineus	scarlet milkvetch	Herb	Fabaceae	Х		Х
Astragalus geyeri var. triquetrus	Geyer's milkvetch	Herb	Fabaceae	-	х	_
Astragalus inyoensis	Inyo milkvetch	Herb	Fabaceae	Х	_	_
Astragalus layneae	widow's milkvetch	Herb	Fabaceae	х	_	х
Astragalus lentiginosus	freckled milkvetch	Herb	Fabaceae	х	х	х
Astragalus mohavensis	Mojave milkvetch	Herb	Fabaceae	х	_	х
Astragalus newberryi	Newberry's milkvetch	Herb	Fabaceae	х	_	х

Scientific Name	Common Name	Life Form	Family	DEVA	LAKE	MOJA
Astragalus nutans	Providence Mountain milkvetch	Herb	Fabaceae	-	х	х
Astragalus nuttallianus	smallflowered milkvetch	Herb	Fabaceae	Х	Х	Х
Astragalus oophorus	egg milkvetch	Herb	Fabaceae	Х	_	_
Astragalus panamintensis	Panamint milkvetch	Herb	Fabaceae	Х	_	-
Astragalus preussii	Preuss' milkvetch	Herb	Fabaceae	-	Х	-
Astragalus purshii	woollypod milkvetch	Herb	Fabaceae	Х	_	-
Astragalus sabulonum	gravel milkvetch	Herb	Fabaceae	_	Х	-
Astrolepis cochisensis	Cochise scaly cloakfern	Herb	Pteridaceae	_	_	Х
Atrichoseris platyphylla	parachute plant	Herb	Asteraceae	х	х	х
Atriplex	saltbush	Shrub	Chenopodiaceae	Х	Х	-
Atriplex canescens	fourwing saltbush	Shrub	Chenopodiaceae	х	Х	Х
Atriplex confertifolia	shadscale saltbush	Shrub	Chenopodiaceae	Х	Х	Х
Atriplex hymenelytra	desertholly	Shrub	Chenopodiaceae	Х	Х	Х
Atriplex lentiformis	big saltbush	Shrub	Chenopodiaceae	х	х	х
Atriplex parryi	Parry's saltbush	Shrub	Chenopodiaceae	х	_	-
Atriplex phyllostegia	leafcover saltweed	Herb	Chenopodiaceae	_	_	х
Atriplex polycarpa	cattle saltbush	Shrub	Chenopodiaceae	х	х	х
Atriplex spinifera	spinescale saltbush	Shrub	Chenopodiaceae	х	_	_
Atriplex torreyi	Torrey's saltbush	Shrub	Chenopodiaceae	х	_	_
Avena fatua	wild oat	Herb	Poaceae	_	_	х
Baccharis	baccharis	Shrub	Asteraceae	х	х	_
Baccharis brachyphylla	shortleaf baccharis	Shrub	Asteraceae	х	х	х
Baccharis emoryi	Emory's baccharis	Shrub	Asteraceae	х	х	_
Baccharis salicifolia	mule-fat	Shrub	Asteraceae	х	х	х
Baccharis sarothroides	desertbroom	Shrub	Asteraceae	_	х	_
Baccharis sergiloides	desert baccharis	Shrub	Asteraceae	х	х	х
Baileya	desert marigold	Herb	Asteraceae	х	_	х
Baileya multiradiata	desert marigold	Herb	Asteraceae	х	х	х
Baileya pauciradiata	laxflower	Herb	Asteraceae	_	_	х
Baileya pleniradiata	woolly desert marigold	Herb	Asteraceae	х	_	Х
Bassia americana	green molly	Herb	Chenopodiaceae	Х	_	_
Bassia scoparia	burningbush	Herb	Chenopodiaceae	_	х	-
Bebbia juncea	sweetbush	Shrub	Asteraceae	х	х	х
Berula erecta	cutleaf waterparsnip	Herb	Apiaceae	х	_	_
Blepharidachne kingii	King's eyelashgrass	Herb	Poaceae	х	_	_
Boerhavia	spiderling	Herb	Nyctaginaceae	_	_	х
Boerhavia coulteri	Coulter's spiderling	Herb	Nyctaginaceae	_	_	Х

Scientific Name	Common Name	Life Form	Family	DEVA	LAKE	MOJA
Bothriochloa barbinodis	cane bluestem	Herb	Poaceae	-	_	Х
Bouteloua	grama	Herb	Poaceae	Х	-	-
Bouteloua aristidoides	needle grama	Herb	Poaceae	-	Х	Х
Bouteloua barbata	sixweeks grama	Herb	Poaceae	_	Х	Х
Bouteloua curtipendula	sideoats grama	Herb	Poaceae	_	х	Х
Bouteloua eriopoda	black grama	Herb	Poaceae	_	_	Х
Bouteloua gracilis	blue grama	Herb	Poaceae	-	_	Х
Bouteloua trifida	red grama	Herb	Poaceae	_	Х	Х
Brassica tournefortii	Asian mustard	Herb	Brassicaceae	_	х	Х
Brickellia	brickellbush	Shrub	Asteraceae	х	Х	Х
Brickellia arguta	pungent brickellbush	Shrub	Asteraceae	Х	Х	Х
Brickellia atractyloides	spearleaf brickellbush	Shrub	Asteraceae	х	х	х
Brickellia californica	California brickellbush	Shrub	Asteraceae	_	х	х
Brickellia desertorum	desert brickellbush	Shrub	Asteraceae	х	х	х
Brickellia grandiflora	tasselflower brickellbush	Shrub	Asteraceae	х	_	_
Brickellia incana	woolly brickellbush	Shrub	Asteraceae	_	х	х
Brickellia knappiana	Knapp brickellbush	Shrub	Asteraceae	_	_	Х
Brickellia longifolia	longleaf brickellbush	Shrub	Asteraceae	х	х	Х
Brickellia microphylla	littleleaf brickellbush	Shrub	Asteraceae	х	х	х
Brickellia nevinii	Nevin's brickellbush	Shrub	Asteraceae	х	_	Х
Brickellia oblongifolia	Mojave brickellbush	Shrub	Asteraceae	х	_	х
Bromus	brome	Herb	Poaceae	х	х	Х
Bromus arizonicus	Arizona brome	Herb	Poaceae	х	х	_
Bromus berteroanus	Chilean chess	Herb	Poaceae	х	х	х
Bromus carinatus	California brome	Herb	Poaceae	Х	_	Х
Bromus diandrus	ripgut brome	Herb	Poaceae	_	х	Х
Bromus rubens	red brome	Herb	Poaceae	Х	Х	Х
Bromus tectorum	cheatgrass	Herb	Poaceae	Х	Х	Х
Buddleja utahensis	Utah butterflybush	Shrub	Buddlejaceae	х	Х	Х
Calochortus	mariposa lily	Herb	Liliaceae	Х	Х	Х
Calochortus clavatus	clubhair mariposa lily	Herb	Liliaceae	_	х	_
Calochortus flexuosus	winding mariposa lily	Herb	Liliaceae	х	х	Х
Calochortus kennedyi	desert mariposa lily	Herb	Liliaceae	х	_	х
Calycoseris	tackstem	Herb	Asteraceae	х	х	х
Camissonia	suncup	Herb	Onagraceae	х	х	х
Camissonia boothii	Booth's evening primrose	Herb	Onagraceae	Х	Х	Х
Camissonia brevipes	yellow cups	Herb	Onagraceae	х	Х	х

Scientific Name	Common Name	Life Form	Family	DEVA	LAKE	MOJA
Camissonia californica	California suncup	Herb	Onagraceae	_	х	_
Camissonia cardiophylla	heartleaf suncup	Herb	Onagraceae	Х	_	_
Camissonia chamaenerioides	longcapsule suncup	Herb	Onagraceae		Х	-
Camissonia claviformis	browneyes	Herb	Onagraceae	Х	Х	Х
Camissonia kernensis	Kern County evening primrose	Herb	Onagraceae	х	_	ı
Camissonia multijuga	froststem suncup	Herb	Onagraceae	_	х	_
Camissonia pallida	paleyellow suncup	Herb	Onagraceae	_	_	х
Camissonia pterosperma	wingfruit suncup	Herb	Onagraceae	х	_	_
Camissonia refracta	narrowleaf suncup	Herb	Onagraceae	х	х	х
Camissonia walkeri	Walker's suncup	Herb	Onagraceae	х	_	_
Carex	sedge	Herb	Cyperaceae	х	х	х
Carex alma	sturdy sedge	Herb	Cyperaceae	_	_	х
Carex douglasii	Douglas' sedge	Herb	Cyperaceae	Х	_	_
Carex praegracilis	clustered field sedge	Herb	Cyperaceae	х	_	х
Castilleja	Indian paintbrush	Herb	Scrophulariaceae	х	х	х
Castilleja angustifolia	northwestern Indian paintbrush	Herb	Scrophulariaceae	х	х	х
Castilleja applegatei	wavyleaf Indian paintbrush	Herb	Scrophulariaceae	х	-	_
Castilleja linariifolia	Wyoming Indian paintbrush	Herb	Scrophulariaceae	х	х	х
Castilleja minor ssp. minor	lesser Indian paintbrush	Herb	Scrophulariaceae	х	-	_
Castilleja nana	dwarf alpine Indian paintbrush	Herb	Scrophulariaceae	х	-	_
Catalpa bignonioides	southern catalpa	Tree	Bignoniaceae	_	-	х
Caulanthus	wild cabbage	Herb	Brassicaceae	х	_	х
Caulanthus cooperi	Cooper's wild cabbage	Herb	Brassicaceae	х	х	х
Caulanthus crassicaulis	thickstem wild cabbage	Herb	Brassicaceae	х	-	_
Caulanthus glaucus	glaucous wild cabbage	Herb	Brassicaceae	Х	_	_
Caulanthus pilosus	hairy wild cabbage	Herb	Brassicaceae	х	_	_
Ceanothus greggii	desert ceanothus	Shrub	Rhamnaceae	_	_	Х
Ceanothus greggii var. vestitus	Mojave ceanothus	Shrub	Rhamnaceae	х	-	_
Celtis laevigata var. reticulata	netleaf hackberry	Tree	Ulmaceae	_	_	х
Centaurium exaltatum	desert centaury	Herb	Gentianaceae	_	_	х
Centrostegia thurberi	red triangles	Herb	Polygonaceae	х	х	х
Cercis orbiculata	California redbud	Shrub	Fabaceae	х	_	_

Scientific Name	Common Name	Life Form	Family	DEVA	LAKE	MOJA
Cercocarpus intricatus	littleleaf mountain mahogany	Shrub	Rosaceae	х	_	х
Cercocarpus ledifolius	curl-leaf mountain mahogany	Shrub	Rosaceae	х	_	1
Chaenactis	pincushion	Herb	Asteraceae	х	х	Х
Chaenactis carphoclinia	pebble pincushion	Herb	Asteraceae	Х	Х	Х
Chaenactis douglasii	Douglas' dustymaiden	Herb	Asteraceae	Х	_	1
Chaenactis fremontii	pincushion flower	Herb	Asteraceae	Х	Х	Х
Chaenactis macrantha	bighead dustymaiden	Herb	Asteraceae	Х	Х	1
Chaenactis stevioides	Esteve's pincushion	Herb	Asteraceae	Х	Х	Х
Chaenactis xantiana	fleshcolor pincushion	Herb	Asteraceae	_	х	_
Chaetopappa ericoides	rose heath	Herb	Asteraceae	х	_	х
Chamaebatiaria millefolium	desert sweet	Shrub	Rosaceae	х	_	_
Chamaesyce	sandmat	Herb	Euphorbiaceae	х	х	х
Chamaesyce albomarginata	whitemargin sandmat	Herb	Euphorbiaceae	х	х	х
Chamaesyce fendleri	Fendler's sandmat	Herb	Euphorbiaceae	-	х	_
Chamaesyce micromera	Sonoran sandmat	Herb	Euphorbiaceae	х	х	_
Chamaesyce ocellata	Contura Creek sandmat	Herb	Euphorbiaceae	_	х	_
Chamaesyce parishii	Parish's sandmat	Herb	Euphorbiaceae	х	_	_
Chamaesyce parryi	Parry's sandmat	Herb	Euphorbiaceae	-	х	Х
Chamaesyce polycarpa	smallseed sandmat	Herb	Euphorbiaceae	х	х	х
Chamaesyce revoluta	threadstem sandmat	Herb	Euphorbiaceae	_	_	х
Chamaesyce setiloba	Yuma sandmat	Herb	Euphorbiaceae	Х	_	Х
Cheilanthes	lipfern	Herb	Pteridaceae	х	_	х
Cheilanthes covillei	Coville's lipfern	Herb	Pteridaceae	-	-	Х
Cheilanthes feei	slender lipfern	Herb	Pteridaceae	х	_	х
Cheilanthes parryi	Parry's lipfern	Herb	Pteridaceae	х	х	Х
Cheilanthes viscida	viscid lipfern	Herb	Pteridaceae	-	_	х
Cheilanthes wootonii	beaded lipfern	Herb	Pteridaceae	_	_	Х
Chenopodium	goosefoot	Herb	Chenopodiaceae	Х	х	Х
Chilopsis linearis	desert willow	Tree	Bignoniaceae	-	х	х
Chorisiva nevadensis	Nevada sumpweed	Herb	Asteraceae	_	х	_
Chorizanthe	spineflower	Herb	Polygonaceae	х	_	х
Chorizanthe brevicornu	brittle spineflower	Herb	Polygonaceae	х	х	х
Chorizanthe corrugata	wrinkled spineflower	Herb	Polygonaceae	х	х	_
Chorizanthe rigida	devil's spineflower	Herb	Polygonaceae	х	х	х
Chorizanthe watsonii	fivetooth spineflower	Herb	Polygonaceae	х	_	_
Chrysothamnus	rabbitbrush	Shrub	Asteraceae	х	_	Х

Scientific Name	Common Name	Life Form	Family	DEVA	LAKE	MOJA
Chrysothamnus albidus	whiteflower rabbitbrush	Shrub	Asteraceae	Х	_	_
Chrysothamnus depressus	longflower rabbitbrush	Shrub	Asteraceae	х	_	х
Chrysothamnus greenei	Greene's rabbitbrush	Shrub	Asteraceae	х	_	_
Chrysothamnus viscidiflorus	yellow rabbitbrush	Shrub	Asteraceae	х	-	х
Cirsium	thistle	Herb	Asteraceae	х	х	х
Cirsium arizonicum	Arizona thistle	Herb	Asteraceae	_	_	х
Cirsium mohavense	Mojave thistle	Herb	Asteraceae	Х	х	_
Cirsium neomexicanum	New Mexico thistle	Herb	Asteraceae	Х	х	Х
Cirsium occidentale	cobwebby thistle	Herb	Asteraceae	х	Х	_
Cirsium virginense	virgin thistle	Herb	Asteraceae	_	х	_
Cistanthe monandra	common pussypaws	Herb	Portulacaceae	_	х	х
Cladium californicum	California sawgrass	Herb	Cyperaceae	х	Х	_
Claytonia	springbeauty	Herb	Portulacaceae	_	_	Х
Claytonia perfoliata	miner's lettuce	Herb	Portulacaceae	х	х	Х
Clematis ligusticifolia	western white clematis	Shrub	Ranunculaceae	х	_	_
Cleome isomeris	bladderpod spiderflower	Shrub	Capparaceae	_	_	Х
Cleome lutea	yellow spiderflower	Herb	Capparaceae	Х	_	-
Cleomella obtusifolia	Mojave cleomella	Herb	Capparaceae	Х	_	Х
Coleogyne ramosissima	blackbrush	Shrub	Rosaceae	х	Х	Х
Collinsia callosa	desertmountain blue eyed Mary	Herb	Scrophulariaceae	х	_	-
Conyza	horseweed	Herb	Asteraceae	х	х	х
Cordylanthus	bird's-beak	Herb	Scrophulariaceae	х	_	х
Cordylanthus parviflorus	purple bird's-beak	Herb	Scrophulariaceae	_	-	Х
Coreopsis	tickseed	Herb	Asteraceae	х	_	х
Coreopsis bigelovii	Bigelow's tickseed	Herb	Asteraceae	х	_	_
Crepis acuminata	tapertip hawksbeard	Herb	Asteraceae	Х	_	_
Crepis runcinata ssp. hallii	Hall's hawksbeard	Herb	Asteraceae	х	_	-
Cressa truxillensis	spreading alkaliweed	Herb	Convolvulaceae	х	-	х
Croton californicus	California croton	Herb	Euphorbiaceae	х	х	х
Cryptantha	cryptantha	Herb	Boraginaceae	х	х	х
Cryptantha angustifolia	Panamint cryptantha	Herb	Boraginaceae	х	Х	Х
Cryptantha barbigera	bearded cryptantha	Herb	Boraginaceae	Х	Х	Х
Cryptantha cinerea	James' cryptantha	Herb	Boraginaceae	х	-	_
Cryptantha circumscissa	cushion cryptantha	Herb	Boraginaceae	х	х	х
Cryptantha confertiflora	basin yellow cryptantha	Herb	Boraginaceae	х	_	Х
Cryptantha decipiens	gravelbar cryptantha	Herb	Boraginaceae	х	_	_
Cryptantha echinella	prickly cryptantha	Herb	Boraginaceae	х		_

Scientific Name	Common Name	Life Form	Family	DEVA	LAKE	MOJA
Cryptantha flavoculata	roughseed cryptantha	Herb	Boraginaceae	х	_	х
Cryptantha gracilis	narrowstem cryptantha	Herb	Boraginaceae	х	_	_
Cryptantha holoptera	winged cryptantha	Herb	Boraginaceae	х	_	_
Cryptantha maritima	Guadalupe cryptantha	Herb	Boraginaceae	х	х	_
Cryptantha micrantha	redroot cryptantha	Herb	Boraginaceae	Х	Х	Х
Cryptantha nevadensis	Nevada cryptantha	Herb	Boraginaceae	х	х	х
Cryptantha pterocarya	wingnut cryptantha	Herb	Boraginaceae	х	х	х
Cryptantha racemosa	bushy cryptantha	Herb	Boraginaceae	х	-	_
Cryptantha recurvata	curvenut cryptantha	Herb	Boraginaceae	_	х	х
Cryptantha tumulosa	New York Mountain cryptantha	Herb	Boraginaceae	х	_	х
Cryptantha utahensis	scented cryptantha	Herb	Boraginaceae	х	Х	Х
Cryptantha virginensis	Virgin River cryptantha	Herb	Boraginaceae	х	_	х
Cryptogamic crust	_	Non- vasc	_	х	Х	х
Cucurbita palmata	coyote gourd	Herb	Cucurbitaceae	Х	Х	Х
Cuscuta	dodder	Herb	Cuscutaceae	х	Х	Х
Cylindropuntia acanthocarpa	buck-horn cholla	Shrub	Cactaceae	Х	Х	Х
Cylindropuntia bigelovii	teddybear cholla	Shrub	Cactaceae	_	х	-
Cylindropuntia echinocarpa	Wiggins' cholla	Shrub	Cactaceae	х	х	х
Cylindropuntia ramosissima	branched pencil cholla	Shrub	Cactaceae	х	х	х
Cymopterus	springparsley	Herb	Apiaceae	Х	_	_
Cymopterus aboriginum	Indian springparsley	Herb	Apiaceae	х	_	-
Cymopterus gilmanii	Gilman's springparsley	Herb	Apiaceae	х	-	-
Cymopterus multinervatus	purplenerve springparsley	Herb	Apiaceae	_	х	-
Cymopterus purpurascens	widewing springparsley	Herb	Apiaceae	Х	х	х
Cynanchum utahense	Utah swallow-wort	Herb	Asclepiadaceae	_	х	х
Cynodon dactylon	Bermudagrass	Herb	Poaceae	Х	х	х
Cyperus	flatsedge	Herb	Cyperaceae	_	_	Х
Dactylis glomerata	orchardgrass	Herb	Poaceae	Х	_	_
Dalea	prairie clover	Herb	Fabaceae	Х	_	Х
Dalea mollis	hairy prairie clover	Herb	Fabaceae	Х	Х	_
Dalea mollissima	soft prairie clover	Herb	Fabaceae	х	х	х
Dalea searlsiae	Searls' prairie clover	Herb	Fabaceae	_	_	Х
Dasyochloa pulchella	low woollygrass	Herb	Poaceae	х	х	х
Datura wrightii	sacred thorn-apple	Herb	Solanaceae	_	х	Х
Daucus pusillus	American wild carrot	Herb	Apiaceae	_	_	Х
Dedeckera eurekensis	July gold	Shrub	Polygonaceae	х	_	_

Scientific Name	Common Name	Life Form	Family	DEVA	LAKE	MOJA
Delphinium parishii	desert larkspur	Herb	Ranunculaceae	х	Х	Х
Descurainia	tansymustard	Herb	Brassicaceae	х	х	х
Descurainia californica	Sierra tansymustard	Herb	Brassicaceae	х	_	_
Descurainia pinnata	western tansymustard	Herb	Brassicaceae	х	х	х
Descurainia sophia	herb sophia	Herb	Brassicaceae	Х	х	х
Dichelostemma capitatum	bluedicks	Herb	Liliaceae	Х	Х	х
Dicoria canescens	desert twinbugs	Herb	Asteraceae	Х	Х	Х
Distichlis spicata	saltgrass	Herb	Poaceae	Х	Х	Х
Dithyrea californica	California shieldpod	Herb	Brassicaceae	х	Х	Х
Draba cuneifolia	wedgeleaf draba	Herb	Brassicaceae	Х	Х	Х
Dudleya	dudleya	Herb	Crassulaceae	_	-	х
Dudleya pulverulenta	chalk dudleya	Herb	Crassulaceae	_	Х	Х
Dudleya saxosa	Panamint liveforever	Herb	Crassulaceae	х	_	Х
Echinocactus polycephalus	cottontop cactus	Shrub	Cactaceae	х	Х	Х
Echinocereus engelmannii	Engelmann's hedgehog cactus	Shrub	Cactaceae	х	х	х
Echinocereus mojavensis	Mojave kingcup cactus	Shrub	Cactaceae	х	х	х
Echinochloa crus-galli	barnyardgrass	Herb	Poaceae	_	х	_
Echinomastus johnsonii	Johnson's fishhook cactus	Shrub	Cactaceae	Х	Х	_
Eleocharis	spikerush	Herb	Cyperaceae	Х	Х	Х
Eleocharis geniculata	Canada spikesedge	Herb	Cyperaceae	_	Х	-
Eleocharis palustris	common spikerush	Herb	Cyperaceae	_	Х	_
Eleocharis parishii	Parish's spikerush	Herb	Cyperaceae	Х	_	х
Eleocharis rostellata	beaked spikerush	Herb	Cyperaceae	х	х	
Elymus elymoides	squirreltail	Herb	Poaceae	Х	Х	х
Elymus glaucus	blue wildrye	Herb	Poaceae	Х	_	_
Elymus multisetus	big squirreltail	Herb	Poaceae	х	_	_
Elymus trachycaulus	slender wheatgrass	Herb	Poaceae	_	_	х
Emmenanthe penduliflora	whisperingbells	Herb	Hydrophyllaceae	х	х	х
Encelia	brittlebush	Shrub	Asteraceae	х	х	х
Encelia actonii	Acton's brittlebush	Shrub	Asteraceae	х	_	Х
Encelia farinosa	brittlebush	Shrub	Asteraceae	х	Х	Х
Encelia frutescens	button brittlebush	Shrub	Asteraceae	х	Х	Х
Encelia resinifera	sticky brittlebush	Shrub	Asteraceae	_	Х	_
Encelia virginensis	Virgin River brittlebush	Shrub	Asteraceae	х	х	х
Enceliopsis argophylla	silverleaf sunray	Herb	Asteraceae	_	Х	_
Enceliopsis covillei	Panamint daisy	Herb	Asteraceae	х	_	_
Enceliopsis nudicaulis	nakedstem sunray	Herb	Asteraceae	х	_	_

Scientific Name	Common Name	Life Form	Family	DEVA	LAKE	MOJA
Enneapogon desvauxii	nineawn pappusgrass	Herb	Poaceae	_	_	Х
Ephedra	jointfir	Shrub	Ephedraceae	Х	Х	Х
Ephedra aspera	rough jointfir	Shrub	Ephedraceae	_	-	Х
Ephedra californica	California jointfir	Shrub	Ephedraceae	х	_	Х
Ephedra funerea	Death Valley jointfir	Shrub	Ephedraceae	х	_	Х
Ephedra nevadensis	Nevada jointfir	Shrub	Ephedraceae	Х	Х	Х
Ephedra torreyana	Torrey's jointfir	Shrub	Ephedraceae	_	Х	_
Ephedra trifurca	longleaf jointfir	Shrub	Ephedraceae	х	_	Х
Ephedra viridis	mormon tea	Shrub	Ephedraceae	Х	Х	Х
Epilobium	willowherb	Herb	Onagraceae	_	_	Х
Epipactis gigantea	stream orchid	Herb	Orchidaceae	х	Х	_
Equisetum	horsetail	Herb	Equisetaceae	Х	_	_
Equisetum laevigatum	smooth horsetail	Herb	Equisetaceae	Х	_	Х
Eragrostis cilianensis	stinkgrass	Herb	Poaceae	_	Х	-
Eragrostis minor	little lovegrass	Herb	Poaceae	_	_	Х
Eremalche exilis	white mallow	Herb	Malvaceae	_	_	Х
Eremalche rotundifolia	desert fivespot	Herb	Malvaceae	Х	Х	Х
Eriastrum	woollystar	Herb	Polemoniaceae	Х	Х	Х
Eriastrum densifolium	giant woollystar	Herb	Polemoniaceae	_	_	Х
Eriastrum diffusum	miniature woollystar	Herb	Polemoniaceae	Х	Х	Х
Eriastrum eremicum	desert woollystar	Herb	Polemoniaceae	Х	Х	_
Eriastrum pluriflorum	Tehachapi woollystar	Herb	Polemoniaceae	_	Х	Х
Eriastrum sparsiflorum	Great Basin woollystar	Herb	Polemoniaceae	Х	Х	_
Eriastrum wilcoxii	Wilcox's woollystar	Herb	Polemoniaceae	х	_	Х
Ericameria	goldenbush	Shrub	Asteraceae	Х	Х	Х
Ericameria cooperi	Cooper's goldenbush	Shrub	Asteraceae	х	_	Х
Ericameria cuneata	cliff goldenbush	Shrub	Asteraceae	х	х	х
Ericameria gilmanii	whiteflower goldenbush	Shrub	Asteraceae	Х	_	_
Ericameria laricifolia	turpentine bush	Shrub	Asteraceae	х	х	Х
Ericameria linearifolia	narrowleaf goldenbush	Shrub	Asteraceae	Х	Х	Х
Ericameria nana	dwarf goldenbush	Shrub	Asteraceae	Х	Х	_
Ericameria nauseosa	rubber rabbitbrush	Shrub	Asteraceae	х	х	Х
Ericameria paniculata	Mojave rabbitbrush	Shrub	Asteraceae	Х	Х	Х
Ericameria parryi var. aspra	Parry's rabbitbrush	Shrub	Asteraceae	х	_	Х
Ericameria teretifolia	green rabbitbrush	Shrub	Asteraceae	Х		Х
Erigeron	fleabane	Herb	Asteraceae	х	_	Х
Erigeron aphanactis	rayless shaggy fleabane	Herb	Asteraceae	Х	_	Х

Scientific Name	Common Name	Life Form	Family	DEVA	LAKE	MOJA
Erigeron argentatus	silver fleabane	Herb	Asteraceae	Х	-	-
Erigeron breweri	Brewer's fleabane	Herb	Asteraceae	Х	-	х
Erigeron clokeyi	Clokey's fleabane	Herb	Asteraceae	Х	_	_
Erigeron concinnus	Navajo fleabane	Herb	Asteraceae	Х	-	х
Erigeron divergens	spreading fleabane	Herb	Asteraceae	-	_	х
Erigeron eatonii	Eaton's fleabane	Herb	Asteraceae	Х	_	_
Erigeron utahensis	Utah fleabane	Shrub	Asteraceae	-	-	х
Eriodictyon angustifolium	narrowleaf yerba santa	Shrub	Hydrophyllaceae	-	_	х
Eriogonum	buckwheat	Herb	Polygonaceae	Х	х	х
Eriogonum brachypodum	Parry's buckwheat	Herb	Polygonaceae	Х	х	х
Eriogonum cernuum var. cernuum	nodding buckwheat	Herb	Polygonaceae	х	-	_
Eriogonum contiguum	Reveal's buckwheat	Herb	Polygonaceae	_	_	Х
Eriogonum corymbosum var. glutinosum	crispleaf buckwheat	Shrub	Polygonaceae	_	х	-
Eriogonum davidsonii	Davidson's buckwheat	Herb	Polygonaceae	Х	_	Х
Eriogonum deflexum	flatcrown buckwheat	Herb	Polygonaceae	Х	х	Х
Eriogonum divaricatum	divergent buckwheat	Herb	Polygonaceae	_	х	_
Eriogonum elatum	tall woolly buckwheat	Herb	Polygonaceae	Х	_	_
Eriogonum eremicola	Telescope Peak buckwheat	Herb	Polygonaceae	х	_	_
Eriogonum fasciculatum	Eastern Mojave buckwheat	Shrub	Polygonaceae	х	х	х
Eriogonum gilmanii	Gilman's buckwheat	Shrub	Polygonaceae	Х	_	_
Eriogonum glandulosum	acorn buckwheat	Herb	Polygonaceae	Х	_	_
Eriogonum gracillimum	rose and white buckwheat	Herb	Polygonaceae	х	_	_
Eriogonum heermannii	Heermann's buckwheat	Shrub	Polygonaceae	Х	х	Х
Eriogonum hoffmannii	Hoffmann's buckwheat	Herb	Polygonaceae	х	_	_
Eriogonum inflatum	desert trumpet	Herb	Polygonaceae	Х	х	Х
Eriogonum intrafractum	napkinring	Herb	Polygonaceae	Х	-	-
Eriogonum maculatum	spotted buckwheat	Herb	Polygonaceae	Х	х	х
Eriogonum mensicola	crescent buckwheat	Herb	Polygonaceae	Х	_	_
Eriogonum microthecum	slender buckwheat	Shrub	Polygonaceae	Х	х	х
Eriogonum mohavense	Western Mojave buckwheat	Herb	Polygonaceae	х	-	_
Eriogonum nidularium	birdnest buckwheat	Herb	Polygonaceae	х	х	х
Eriogonum nudum	naked buckwheat	Herb	Polygonaceae	х	_	_
Eriogonum nutans	Dugway buckwheat	Herb	Polygonaceae	х	_	_
Eriogonum ovalifolium	cushion buckwheat	Herb	Polygonaceae	х	_	_

Scientific Name	Common Name	Life Form	Family	DEVA	LAKE	MOJA
Eriogonum palmerianum	Palmer's buckwheat	Herb	Polygonaceae	Х	х	Х
Eriogonum panamintense	Panamint Mountain buckwheat	Herb	Polygonaceae	х	-	х
Eriogonum plumatella	yucca buckwheat	Shrub	Polygonaceae	_	х	х
Eriogonum pusillum	yellowturbans	Herb	Polygonaceae	х	х	Х
Eriogonum reniforme	kidneyleaf buckwheat	Herb	Polygonaceae	Х	_	_
Eriogonum rixfordii	pagoda buckwheat	Herb	Polygonaceae	Х	_	_
Eriogonum rupinum	Wyman Creek buckwheat	Herb	Polygonaceae	Х	_	_
Eriogonum saxatile	hoary buckwheat	Herb	Polygonaceae	Х	Х	_
Eriogonum shockleyi	Shockley's buckwheat	Herb	Polygonaceae	Х	_	_
Eriogonum thomasii	Thomas' buckwheat	Herb	Polygonaceae	х	х	Х
Eriogonum thornei	Thorne's buckwheat	Herb	Polygonaceae	_	_	Х
Eriogonum trichopes	little deserttrumpet	Herb	Polygonaceae	Х	х	Х
Eriogonum umbellatum	sulphur-flower buckwheat	Shrub	Polygonaceae	х	_	х
Eriogonum viscidulum	sticky buckwheat	Herb	Polygonaceae	_	х	_
Eriogonum wrightii	bastardsage	Shrub	Polygonaceae	Х	х	х
Erioneuron pilosum	hairy woollygrass	Herb	Poaceae	_	_	Х
Eriophyllum	woolly sunflower	Herb	Asteraceae	Х	х	х
Erodium cicutarium	redstem stork's bill	Herb	Geraniaceae	х	х	х
Erodium texanum	Texas stork's bill	Herb	Geraniaceae	х	х	х
Erysimum capitatum	sanddune wallflower	Herb	Brassicaceae	Х	_	_
Eschscholzia	California poppy	Herb	Papaveraceae	Х	х	х
Eschscholzia glyptosperma	desert poppy	Herb	Papaveraceae	Х	х	х
Eschscholzia minutiflora	рудту рорру	Herb	Papaveraceae	х	х	х
Escobaria vivipara	spinystar	Shrub	Cactaceae	х	_	х
Eucnide urens	desert stingbush	Shrub	Loasaceae	Х	х	х
Eucrypta	hideseed	Herb	Hydrophyllaceae	Х	Х	Х
Eucrypta chrysanthemifolia	spotted hideseed	Herb	Hydrophyllaceae	Х	х	_
Eucrypta micrantha	dainty desert hideseed	Herb	Hydrophyllaceae	Х	Х	Х
Euphorbia	spurge	Herb	Euphorbiaceae	Х	х	Х
Fagonia laevis	California fagonbush	Shrub	Zygophyllaceae	Х	_	_
Fallugia paradoxa	Apache plume	Shrub	Rosaceae	Х	Х	Х
Fendlerella utahensis	Utah fendlerbush	Shrub	Hydrangeaceae	Х	_	х
Ferocactus cylindraceus	California barrel cactus	Shrub	Cactaceae	х	х	х
Ficus carica	edible fig	Shrub	Moraceae	Х	_	_
Forestiera pubescens	stretchberry	Shrub	Oleaceae	Х	_	Х
Fouquieria splendens	ocotillo	Tree	Fouquieriaceae	_	х	_
	-L	1	1	1	l .	

Scientific Name	Common Name	Life Form	Family	DEVA	LAKE	MOJA
Frangula californica ssp. ursina	California buckthorn	Shrub	Rhamnaceae	_	_	х
Frasera albomarginata	desert frasera	Herb	Gentianaceae	х	_	Х
Frasera puberulenta	Inyo frasera	Herb	Gentianaceae	х	_	_
Fraxinus anomala	singleleaf ash	Tree	Oleaceae	х	-	х
Funastrum cynanchoides	fringed twinevine	Herb	Asclepiadaceae	_	х	х
Funastrum hirtellum	hairy milkweed	Herb	Asclepiadaceae	х	х	Х
Galium	bedstraw	Herb	Rubiaceae	х	_	Х
Galium angustifolium	narrowleaf bedstraw	Herb	Rubiaceae	_	_	х
Galium aparine	stickywilly	Herb	Rubiaceae	_	х	_
Galium hilendiae	Hilend's bedstraw	Shrub	Rubiaceae	Х	_	_
Galium multiflorum	shrubby bedstraw	Shrub	Rubiaceae	х	_	_
Galium munzii	Munz's bedstraw	Herb	Rubiaceae	_	_	Х
Galium parishii	Parish's bedstraw	Herb	Rubiaceae	_	_	Х
Galium proliferum	limestone bedstraw	Herb	Rubiaceae	_	Х	_
Galium stellatum	starry bedstraw	Shrub	Rubiaceae	Х	Х	Х
Garrya flavescens	ashy silktassel	Shrub	Garryaceae	_	Х	Х
Gaura coccinea	scarlet beeblossom	Herb	Onagraceae	_	_	Х
Gaura sinuata	wavyleaf beeblossom	Herb	Onagraceae	_	_	Х
Gayophytum diffusum ssp. parviflorum	spreading groundsmoke	Herb	Onagraceae	х	_	_
Gayophytum ramosissimum	pinyon groundsmoke	Herb	Onagraceae	Х	_	-
Geraea canescens	hairy desertsunflower	Herb	Asteraceae	х	х	Х
Gilia	gilia	Herb	Polemoniaceae	Х	Х	Х
Gilia brecciarum	Nevada gilia	Herb	Polemoniaceae	х	_	_
Gilia cana	showy gilia	Herb	Polemoniaceae	Х	_	_
Gilia latiflora	hollyleaf gilia	Herb	Polemoniaceae	Х	Х	Х
Gilia minor	little gilia	Herb	Polemoniaceae	_	Х	_
Gilia ophthalmoides	eyed gilia	Herb	Polemoniaceae	х	_	_
Gilia scopulorum	rock gilia	Herb	Polemoniaceae	х	х	_
Gilia sinuata	rosy gilia	Herb	Polemoniaceae	_	х	_
Gilia transmontana	transmontane gilia	Herb	Polemoniaceae	х	х	_
Gilmania luteola	goldencarpet	Herb	Polygonaceae	х	_	_
Glandularia gooddingii	southwestern mock vervain	Herb	Verbenaceae	х	х	х
Glossopetalon spinescens	spiny greasebush	Shrub	Crossosomataceae	х	_	Х
Glycyrrhiza lepidota	American licorice	Herb	Fabaceae	х	-	-
Glyptopleura marginata	carveseed	Herb	Asteraceae	х	х	х

Scientific Name	Common Name	Life Form	Family	DEVA	LAKE	MOJA
Gnaphalium	cudweed	Herb	Asteraceae	_	_	х
Grayia spinosa	spiny hopsage	Shrub	Chenopodiaceae	х	х	х
Grusonia	cholla	Shrub	Cactaceae	_	х	_
Grusonia parishii	matted cholla	Shrub	Cactaceae	_	х	х
Guillenia lasiophylla	California mustard	Herb	Brassicaceae	Х	Х	Х
Gutierrezia	snakeweed	Shrub	Asteraceae	Х	Х	Х
Gutierrezia microcephala	threadleaf snakeweed	Shrub	Asteraceae	х	х	х
Gutierrezia sarothrae	broom snakeweed	Shrub	Asteraceae	х	х	Х
Hazardia brickellioides	brickellbush goldenweed	Shrub	Asteraceae	х	_	_
Hecastocleis shockleyi	prickleleaf	Shrub	Asteraceae	х	_	_
Hedeoma nana	dwarf false pennyroyal	Herb	Lamiaceae	_	Х	Х
Helianthus	sunflower	Herb	Asteraceae	_	Х	_
Helianthus annuus	common sunflower	Herb	Asteraceae	-	1	Х
Helianthus nuttallii	Nuttall's sunflower	Herb	Asteraceae	Х	_	_
Heliomeris hispida	rough false goldeneye	Herb	Asteraceae		ı	х
Heliomeris multiflora	showy goldeneye	Herb	Asteraceae	Х	1	Х
Heliotropium curassavicum	salt heliotrope	Herb	Boraginaceae	Х	Х	Х
Hesperocallis undulata	desert lily	Herb	Liliaceae	-	Х	Х
Hesperostipa comata	needle and thread	Herb	Poaceae	Х	Х	_
Heuchera	alumroot	Herb	Saxifragaceae	х	_	х
Hibiscus denudatus	paleface	Shrub	Malvaceae	_	Х	_
Holmgrenanthe petrophila	rocklady	Herb	Scrophulariaceae	х	_	_
Holodiscus discolor	oceanspray	Shrub	Rosaceae	Х	-	Х
Holodiscus dumosus	rockspirea	Shrub	Rosaceae	х	-	_
Hordeum murinum	mouse barley	Herb	Poaceae	х	х	х
Hymenoclea salsola	burrobrush	Shrub	Asteraceae	х	х	х
Hymenopappus filifolius	fineleaf hymenopappus	Herb	Asteraceae	_	_	Х
Hymenoxys cooperi	Cooper's rubberweed	Herb	Asteraceae	_	_	х
Hyptis emoryi	desert lavender	Shrub	Lamiaceae	_	Х	_
Ipomopsis arizonica	Arizona ipomopsis	Herb	Polemoniaceae	_	_	х
Ipomopsis congesta	ballhead ipomopsis	Herb	Polemoniaceae	х	-	_
Ipomopsis polycladon	manybranched ipomopsis	Herb	Polemoniaceae	х	х	х
Iris	iris	Herb	Iridaceae	х	_	_
Isocoma acradenia	alkali goldenbush	Shrub	Asteraceae	_	Х	х
Jamesia americana	fivepetal cliffbush	Shrub	Hydrangeaceae	х	_	_
Juncus	rush	Herb	Juncaceae	х	_	х
Juncus acutus	spiny rush	Herb	Juncaceae	_	Х	_

Scientific Name	Common Name	Life Form	Family	DEVA	LAKE	MOJA
Juncus arcticus	arctic rush	Herb	Juncaceae	Х	х	Х
Juncus bufonius	toad rush	Herb	Juncaceae	1	Х	1
Juncus cooperi	Cooper's rush	Herb	Juncaceae	Х	Х	Х
Juncus interior	inland rush	Herb	Juncaceae	_	_	Х
Juncus macrophyllus	longleaf rush	Herb	Juncaceae	_	_	Х
Juncus mexicanus	Mexican rush	Herb	Juncaceae	Х	_	Х
Juncus orthophyllus	straightleaf rush	Herb	Juncaceae	х	_	_
Juncus torreyi	Torrey's rush	Herb	Juncaceae	_	_	х
Juncus xiphioides	irisleaf rush	Herb	Juncaceae	х	х	х
Juniperus	juniper	Tree	Cupressaceae	х	_	_
Juniperus californica	California juniper	Tree	Cupressaceae	Х	Х	Х
Juniperus grandis	western juniper	Tree	Cupressaceae	х	-	_
Juniperus osteosperma	Utah juniper	Tree	Cupressaceae	х	_	х
Kallstroemia californica	California caltrop	Herb	Zygophyllaceae	_	_	х
Kallstroemia parviflora	warty caltrop	Herb	Zygophyllaceae	_	_	х
Keckiella antirrhinoides	snapdragon penstemon	Shrub	Scrophulariaceae	х	х	х
Keckiella rothrockii	Rothrock's keckiella	Shrub	Scrophulariaceae	х	_	_
Koeleria macrantha	prairie Junegrass	Herb	Poaceae	х	_	_
Krameria	ratany	Shrub	Krameriaceae	х	-	х
Krameria erecta	littleleaf ratany	Shrub	Krameriaceae	х	х	х
Krameria grayi	white ratany	Shrub	Krameriaceae	_	х	х
Krascheninnikovia lanata	winterfat	Shrub	Chenopodiaceae	х	х	х
Lactuca	lettuce	Herb	Asteraceae	х	х	х
Langloisia	langloisia	Herb	Polemoniaceae	х	х	_
Langloisia setosissima	Great Basin langloisia	Herb	Polemoniaceae	Х	Х	Х
Lappula occidentalis	flatspine stickseed	Herb	Boraginaceae	_	_	х
Larrea tridentata	creosote bush	Shrub	Zygophyllaceae	Х	Х	Х
Lasthenia glabrata	yellowray goldfields	Herb	Asteraceae	_	_	Х
Layia glandulosa	whitedaisy tidytips	Herb	Asteraceae	х	_	Х
Lepidium	pepperweed	Herb	Brassicaceae	Х	Х	Х
Lepidium densiflorum	common pepperweed	Herb	Brassicaceae	х	Х	-
Lepidium flavum	yellow pepperweed	Herb	Brassicaceae	х	_	_
Lepidium fremontii	desert pepperweed	Shrub	Brassicaceae	х	х	х
Lepidium lasiocarpum	shaggyfruit pepperweed	Herb	Brassicaceae	х	х	х
Lepidium virginicum	Virginia pepperweed	Herb	Brassicaceae	х		_
Lepidospartum latisquamum	Nevada broomsage	Shrub	Asteraceae	х	_	х
Lepidospartum squamatum	California broomsage	Shrub	Asteraceae	х	_	_

Scientific Name	Common Name	Life Form	Family	DEVA	LAKE	MOJA
Leptochloa fusca	Malabar sprangletop	Herb	Poaceae	_	Х	_
Leptodactylon	pricklyphlox	Herb	Polemoniaceae	Х	-	-
Leptosiphon aureus	golden linanthus	Herb	Polemoniaceae	Х	Х	Х
Leptosiphon nuttallii	Nuttall's linanthus	Herb	Polemoniaceae	х	_	-
Lesquerella kingii	King bladderpod	Herb	Brassicaceae	х	_	х
Lesquerella tenella	Moapa bladderpod	Herb	Brassicaceae	_	Х	_
Lessingia lemmonii	Lemmon's lessingia	Herb	Asteraceae	_	_	х
Lewisia rediviva	bitter root	Herb	Portulacaceae	х	_	-
Leymus cinereus	basin wildrye	Herb	Poaceae	х	-	-
Leymus salinus	saline wildrye	Herb	Poaceae	х	-	х
Leymus triticoides	beardless wildrye	Herb	Poaceae	х	_	-
Linanthus	linanthus	Herb	Polemoniaceae	х	х	Х
Linanthus arenicola	sanddune linanthus	Herb	Polemoniaceae	х	х	_
Linanthus bigelovii	Bigelow's linanthus	Herb	Polemoniaceae	х	х	_
Linanthus demissus	desertsnow	Herb	Polemoniaceae	Х	х	_
Linanthus dichotomus	eveningsnow	Herb	Polemoniaceae	Х	Х	-
Linanthus filiformis	yellow gilia	Herb	Polemoniaceae	х	х	_
Linanthus jonesii	Jones' linanthus	Herb	Polemoniaceae	Х	Х	-
Linanthus pungens	granite prickly phlox	Herb	Polemoniaceae	х	х	Х
Linum	flax	Herb	Linaceae	х	х	Х
Loeseliastrum	calico	Herb	Polemoniaceae	х	х	Х
Loeseliastrum depressum	depressed ipomopsis	Herb	Polemoniaceae	х	_	_
Logfia californica	California cottonrose	Herb	Asteraceae	_	_	Х
Lolium rigidum	Wimmera ryegrass	Herb	Poaceae	_	Х	_
Lomatium	desertparsley	Herb	Apiaceae	х	_	Х
Lomatium foeniculaceum ssp. inyoense	Inyo biscuitroot	Herb	Apiaceae	х	_	-
Lomatium nevadense	Nevada biscuitroot	Herb	Apiaceae	Х	_	Х
Lomatium parryi	Utah desertparsley	Herb	Apiaceae	х	Х	Х
Lotus	trefoil	Herb	Fabaceae	х	х	Х
Lotus humistratus	foothill deervetch	Herb	Fabaceae	_	Х	_
Lotus rigidus	shrubby deervetch	Shrub	Fabaceae	х	х	Х
Lotus salsuginosus	coastal bird's-foot trefoil	Herb	Fabaceae	_	х	х
Lotus strigosus	strigose bird's-foot trefoil	Herb	Fabaceae	х	_	_
Lupinus	lupine	Herb	Fabaceae	х	х	х
Lupinus andersonii	Anderson's lupine	Herb	Fabaceae	х	_	_
Lupinus argenteus	silvery lupine	Shrub	Fabaceae	х	_	_
Lupinus arizonicus	Arizona lupine	Herb	Fabaceae	х	х	_

Scientific Name	Common Name	Life Form	Family	DEVA	LAKE	MOJA
Lupinus brevicaulis	shortstem lupine	Herb	Fabaceae	х	_	-
Lupinus caudatus ssp. caudatus	tailcup lupine	Herb	Fabaceae	х	_	-
Lupinus concinnus	bajada lupine	Herb	Fabaceae	_	Х	х
Lupinus excubitus	grape soda lupine	Shrub	Fabaceae	Х	-	-
Lupinus flavoculatus	yelloweyes	Herb	Fabaceae	Х	_	-
Lupinus holmgrenianus	Holmgren's lupine	Herb	Fabaceae	Х	-	-
Lupinus magnificus	Panamint Mountain lupine	Shrub	Fabaceae	Х	_	-
Lupinus meionanthus	Lake Tahoe lupine	Herb	Fabaceae	Х	_	-
Lupinus palmeri	bluebonnet lupine	Herb	Fabaceae	х	_	-
Lupinus shockleyi	purple desert lupine	Herb	Fabaceae	_	х	х
Lupinus sparsiflorus	Coulter's lupine	Herb	Fabaceae	_	х	х
Lycium	desert-thorn	Shrub	Solanaceae	Х	Х	Х
Lycium andersonii	water jacket	Shrub	Solanaceae	Х	Х	Х
Lycium californicum	California desert-thorn	Shrub	Solanaceae	_	х	-
Lycium cooperi	peach thorn	Shrub	Solanaceae	х	х	х
Lycium pallidum	pale desert-thorn	Shrub	Solanaceae	х	х	-
Lycium parishii	Parish's desert-thorn	Shrub	Solanaceae	х	_	-
Lycium torreyi	Torrey wolfberry	Shrub	Solanaceae	_	х	_
Lythrum californicum	California loosestrife	Herb	Lythraceae	Х	_	Х
Machaeranthera	tansyaster	Herb	Asteraceae	х	_	х
Machaeranthera arida	arid tansyaster	Herb	Asteraceae	_	_	х
Machaeranthera canescens	hoary tansyaster	Herb	Asteraceae	х	_	х
Machaeranthera carnosa	shrubby alkaliaster	Herb	Asteraceae	х	_	_
Machaeranthera gracilis	slender goldenweed	Herb	Asteraceae	_	_	Х
Machaeranthera pinnatifida	lacy tansyaster	Shrub	Asteraceae	_	х	_
Machaeranthera tanacetifolia	tanseyleaf tansyaster	Herb	Asteraceae	_	_	х
Mahonia fremontii	Fremont's mahonia	Shrub	Berberidaceae	_	_	х
Maianthemum stellatum	starry false lily of the valley	Herb	Liliaceae	х	_	1
Malacothrix	desertdandelion	Herb	Asteraceae	х	х	х
Malacothrix californica	California desertdandelion	Herb	Asteraceae	Х	_	Х
Malacothrix coulteri	snake's head	Herb	Asteraceae	Х	х	1
Malacothrix glabrata	smooth desertdandelion	Herb	Asteraceae	Х	Х	Х
Malacothrix sonchoides	sowthistle desertdandelion	Herb	Asteraceae	х	_	-
Malcolmia africana	African mustard	Herb	Brassicaceae	_	х	_
Malva neglecta	common mallow	Herb	Malvaceae	_	х	-

Scientific Name	Common Name	Life Form	Family	DEVA	LAKE	MOJA
Mammillaria tetrancistra	common fishhook cactus	Shrub	Cactaceae	Х	Х	Х
Marah fabaceus	California manroot	Herb	Cucurbitaceae	_	х	_
Marah macrocarpus	Cucamonga manroot	Herb	Cucurbitaceae	_	х	_
Marina parryi	Parry's false prairie-clover	Herb	Fabaceae	_	х	_
Marrubium vulgare	horehound	Herb	Lamiaceae	Х	_	Х
Matelea parvifolia	spearleaf	Herb	Asclepiadaceae	_	_	х
Maurandella antirrhiniflora	roving sailor	Herb	Scrophulariaceae	_	х	Х
Medicago sativa	alfalfa	Herb	Fabaceae	х	_	_
Melica frutescens	woody melicgrass	Herb	Poaceae	_	_	Х
Melica imperfecta	smallflower melicgrass	Herb	Poaceae	_	_	Х
Melilotus	sweetclover	Herb	Fabaceae	Х	х	Х
Menodora	menodora	Shrub	Oleaceae	_	_	Х
Menodora scabra	rough menodora	Shrub	Oleaceae	_	х	Х
Menodora spinescens	spiny menodora	Shrub	Oleaceae	Х	Х	Х
Mentzelia	blazingstar	Herb	Loasaceae	х	х	Х
Mentzelia albicaulis	whitestem blazingstar	Herb	Loasaceae	х	х	Х
Mentzelia involucrata	whitebract blazingstar	Herb	Loasaceae	х	_	_
Mentzelia montana	variegated-bract blazingstar	Herb	Loasaceae	х	-	-
Mentzelia multiflora var. Iongiloba	Adonis blazingstar	Herb	Loasaceae	-	-	х
Mentzelia nitens	shining blazingstar	Herb	Loasaceae	Х	Х	_
Mentzelia obscura	Pacific blazingstar	Herb	Loasaceae	х	_	_
Mentzelia oreophila	Argus blazingstar	Herb	Loasaceae	х	х	_
Mentzelia pterosperma	wingseed blazingstar	Herb	Loasaceae	_	_	Х
Mentzelia reflexa	reflexed blazingstar	Herb	Loasaceae	х	_	_
Mentzelia tricuspis	spinyhair blazingstar	Herb	Loasaceae	_	х	_
Microseris lindleyi	Lindley's silverpuffs	Herb	Asteraceae	Х	Х	Х
Mimulus	monkeyflower	Herb	Scrophulariaceae	Х	Х	Х
Mimulus bigelovii	Bigelow's monkeyflower	Herb	Scrophulariaceae	х	х	Х
Mimulus cardinalis	scarlet monkeyflower	Herb	Scrophulariaceae	_	х	-
Mimulus fremontii	Fremont's monkeyflower	Herb	Scrophulariaceae	х	х	-
Mimulus guttatus	seep monkeyflower	Herb	Scrophulariaceae	х	х	х
Mimulus parishii	Parish's monkeyflower	Herb	Scrophulariaceae	_	_	х
Mimulus parryi	annual redspot monkeyflower	Herb	Scrophulariaceae	_	х	_
Mimulus rubellus	little redstem monkeyflower	Herb	Scrophulariaceae	_	х	х

Scientific Name	Common Name	Life Form	Family	DEVA	LAKE	MOJA
Mimulus rupicola	Death Valley monkeyflower	Herb	Scrophulariaceae	х	_	-
Mirabilis	four o'clock	Herb	Nyctaginaceae	Х	Х	Х
Mirabilis albida	white four o'clock	Herb	Nyctaginaceae	_	_	Х
Mirabilis coccinea	scarlet four o'clock	Herb	Nyctaginaceae	_	_	х
Mirabilis laevis	desert wishbone-bush	Herb	Nyctaginaceae	х	Х	Х
Mirabilis multiflora	Colorado four o'clock	Herb	Nyctaginaceae	Х	х	Х
Mirabilis pumila	dwarf four o'clock	Herb	Nyctaginaceae	_	_	Х
Mohavea	mohavea	Herb	Scrophulariaceae	х	_	_
Mohavea breviflora	golden desert- snapdragon	Herb	Scrophulariaceae	х	х	-
Mohavea confertiflora	ghost flower	Herb	Scrophulariaceae	_	Х	Х
Mollugo cerviana	threadstem carpetweed	Herb	Molluginaceae	_	_	Х
Monardella	monardella	Shrub	Lamiaceae	х	_	Х
Monardella linoides	flaxleaf monardella	Shrub	Lamiaceae	Х	Х	Х
Monoptilon	desertstar	Herb	Asteraceae	х	Х	Х
Mortonia utahensis	Utah mortonia	Shrub	Celastraceae	Х	Х	Х
Muhlenbergia	Muhly	Herb	Poaceae	х	_	х
Muhlenbergia asperifolia	scratchgrass	Herb	Poaceae	х	Х	Х
Muhlenbergia fragilis	delicate muhly	Herb	Poaceae	_	_	Х
Muhlenbergia microsperma	littleseed muhly	Herb	Poaceae	Х	_	Х
Muhlenbergia porteri	bush muhly	Herb	Poaceae	Х	Х	Х
Muhlenbergia rigens	deergrass	Herb	Poaceae	_	_	Х
Myosurus cupulatus	Arizona mousetail	Herb	Ranunculaceae	_	_	Х
Nama	fiddleleaf	Herb	Hydrophyllaceae	Х	_	_
Nama aretioides	ground nama	Herb	Hydrophyllaceae	х	_	_
Nama demissum	purplemat	Herb	Hydrophyllaceae	х	Х	Х
Nama pusillum	eggleaf fiddleleaf	Herb	Hydrophyllaceae	Х	Х	_
Nasturtium officinale	watercress	Herb	Brassicaceae	Х	_	Х
Nemacaulis	cottonheads	Herb	Polygonaceae	Х	Х	_
Nemacaulis denudata	cottonheads	Herb	Polygonaceae	_	_	Х
Nemacladus	threadplant	Herb	Campanulaceae	Х	х	Х
Neogaerrhinum filipes	yellow twining snapdragon	Herb	Scrophulariaceae	х	х	х
Nerium oleander	oleander	Shrub	Apocynaceae	Х	Х	_
Nicolletia occidentalis	Mojave hole-in-the-sand plant	Herb	Asteraceae	_	х	х
Nicotiana	tobacco	Herb	Solanaceae	х	-	х

Scientific Name	Common Name	Life Form	Family	DEVA	LAKE	MOJA
		1	Family Solanaceae			WOJA
Nicotiana attenuata	coyote tobacco	Herb		X	X	_
Nicotiana obtusifolia	desert tobacco	Herb	Solanaceae	Х	Х	Х
Nitrophila occidentalis	boraxweed	Herb	Chenopodiaceae	Х	_	Х
Nolina bigelovii	Bigelow's nolina	Shrub	Liliaceae	_	Х	_
Notholaena californica	California cloak fern	Herb	Pteridaceae	_	_	Х
Oenothera	evening primrose	Herb	Onagraceae	Х	Х	Х
Oenothera caespitosa	tufted evening primrose	Herb	Onagraceae	Х	Х	Х
Oenothera californica	California evening primrose	Herb	Onagraceae	Х	-	Х
Oenothera deltoides	birdcage evening primrose	Herb	Onagraceae	Х	Х	Х
Oenothera elata	Hooker's evening primrose	Herb	Onagraceae	х	-	-
Oenothera primiveris	desert evening primrose	Herb	Onagraceae	Х	_	х
Oligomeris linifolia	lineleaf whitepuff	Herb	Resedaceae	х	х	х
Opuntia	pricklypear	Shrub	Cactaceae	Х	_	Х
Opuntia basilaris	beavertail pricklypear	Shrub	Cactaceae	Х	Х	Х
Opuntia chlorotica	dollarjoint pricklypear	Shrub	Cactaceae	_	х	х
Opuntia engelmannii	cactus apple	Shrub	Cactaceae	_	х	х
Opuntia phaeacantha	tulip pricklypear	Shrub	Cactaceae	_		х
Opuntia polyacantha var. erinacea	grizzlybear pricklypear	Shrub	Cactaceae	х	х	х
Oreostemma alpigenum var. andersonii	tundra aster	Herb	Asteraceae	х	_	-
Orobanche	broomrape	Herb	Orobanchaceae	х	_	Х
Orobanche fasciculata	clustered broomrape	Herb	Orobanchaceae	Х	_	Х
Oxytheca perfoliata	roundleaf oxytheca	Herb	Polygonaceae	х	_	х
Packera multilobata	lobeleaf groundsel	Herb	Asteraceae	Х	_	Х
Palafoxia arida	desert palafox	Herb	Asteraceae	х	_	х
Panicum	panicgrass	Herb	Poaceae	_	_	Х
Panicum urvilleanum	desert panicgrass	Herb	Poaceae	_	_	х
Parietaria hespera	rillita pellitory	Herb	Urticaceae	Х	Х	Х
Parkinsonia	paloverde	Tree	Fabaceae	_	Х	_
Parkinsonia aculeata	Jerusalem thorn	Tree	Fabaceae	_	Х	_
Parkinsonia microphylla	yellow paloverde	Tree	Fabaceae	_	Х	_
Pectis papposa	manybristle chinchweed	Herb	Asteraceae	х	_	Х
Pectocarya	combseed	Herb	Boraginaceae	х	х	х
Pectocarya heterocarpa	chuckwalla combseed	Herb	Boraginaceae	х	Х	Х
Pectocarya platycarpa	broadfruit combseed	Herb	Boraginaceae	х	х	х

Scientific Name	Common Name	Life Form	Family	DEVA	LAKE	MOJA
Pectocarya recurvata	curvenut combseed	Herb	Boraginaceae	Х	Х	Х
Pectocarya setosa	moth combseed	Herb	Boraginaceae	Х	Х	Х
Pediomelum castoreum	beaver Indian breadroot	Herb	Fabaceae	_	Х	1
Pellaea	cliffbrake	Herb	Pteridaceae	х	_	Х
Pellaea breweri	Brewer's cliffbrake	Herb	Pteridaceae	Х	_	Х
Pellaea mucronata	birdfoot cliffbrake	Herb	Pteridaceae	_	_	Х
Pellaea truncata	spiny cliffbrake	Herb	Pteridaceae	_	_	х
Penstemon	beardtongue	Herb	Scrophulariaceae	х	х	х
Penstemon calcareus	limestone beardtongue	Herb	Scrophulariaceae	Х	_	Х
Penstemon eatonii	firecracker penstemon	Herb	Scrophulariaceae	х	х	х
Penstemon floridus	Panamint beardtongue	Herb	Scrophulariaceae	х	_	_
Penstemon fruticiformis	Death Valley beardtongue	Shrub	Scrophulariaceae	Х	_	_
Penstemon monoensis	Mono penstemon	Herb	Scrophulariaceae	Х	_	_
Penstemon pahutensis	Paiute beardtongue	Herb	Scrophulariaceae	Х	_	_
Penstemon palmeri	Palmer's penstemon	Herb	Scrophulariaceae	х	х	х
Penstemon rostriflorus	Bridge penstemon	Herb	Scrophulariaceae	х	_	х
Penstemon scapoides	pinyon beardtongue	Herb	Scrophulariaceae	х	_	_
Penstemon speciosus	royal penstemon	Herb	Scrophulariaceae	х	_	х
Penstemon stephensii	Stephens' penstemon	Herb	Scrophulariaceae	_	_	Х
Penstemon thurberi	Thurber's penstemon	Shrub	Scrophulariaceae	_	-	х
Perityle emoryi	Emory's rockdaisy	Herb	Asteraceae	Х	х	Х
Perityle megalocephala	Nevada rockdaisy	Shrub	Asteraceae	х	_	х
Petalonyx nitidus	shinyleaf sandpaper plant	Shrub	Loasaceae	Х	Х	Х
Petalonyx parryi	Parry's sandpaper plant	Shrub	Loasaceae	_	х	_
Petalonyx thurberi	Thurber's sandpaper plant	Shrub	Loasaceae	х	х	х
Petradoria pumila	rock goldenrod	Herb	Asteraceae	_	-	х
Petrophytum caespitosum	mat rockspirea	Shrub	Rosaceae	х	_	х
Peucephyllum schottii	Schott's pygmycedar	Shrub	Asteraceae	х	х	Х
Phacelia	phacelia	Herb	Hydrophyllaceae	х	х	х
Phacelia affinis	limestone phacelia	Herb	Hydrophyllaceae	х	х	_
Phacelia austromontana	Southern Sierra phacelia	Herb	Hydrophyllaceae	_	-	х
Phacelia calthifolia	calthaleaf phacelia	Herb	Hydrophyllaceae	х	х	_
Phacelia campanularia	desertbells	Herb	Hydrophyllaceae	_	-	х
Phacelia crenulata	cleftleaf wildheliotrope	Herb	Hydrophyllaceae	х	х	х
Phacelia curvipes	Washoe phacelia	Herb	Hydrophyllaceae	х	_	_
Phacelia distans	distant phacelia	Herb	Hydrophyllaceae	х	х	_
Phacelia fremontii	Fremont's phacelia	Herb	Hydrophyllaceae	х	Х	Х

Scientific Name	Common Name	Life Form	Family	DEVA	LAKE	MOJA
Phacelia hastata	silverleaf phacelia	Herb	Hydrophyllaceae	х	_	_
Phacelia ivesiana	lves' phacelia	Herb	Hydrophyllaceae	_	х	х
Phacelia lemmonii	Lemmon's phacelia	Herb	Hydrophyllaceae	х	х	х
Phacelia mustelina	weasel phacelia	Herb	Hydrophyllaceae	х	_	_
Phacelia neglecta	alkali phacelia	Herb	Hydrophyllaceae	_	х	Х
Phacelia palmeri	Palmer's phacelia	Herb	Hydrophyllaceae	-	Х	_
Phacelia pedicellata	pedicellate phacelia	Herb	Hydrophyllaceae	-	_	Х
Phacelia perityloides	Panamint phacelia	Herb	Hydrophyllaceae	х	_	-
Phacelia pulchella	beautiful phacelia	Herb	Hydrophyllaceae	х	х	_
Phacelia rotundifolia	roundleaf phacelia	Herb	Hydrophyllaceae	х	х	Х
Phacelia vallis-mortae	Death Valley phacelia	Herb	Hydrophyllaceae	х	х	х
Philadelphus microphyllus	littleleaf mock orange	Shrub	Hydrangeaceae	_	_	Х
Phlox	phlox	Herb	Polemoniaceae	х	х	_
Phlox caespitosa	tufted phlox	Shrub	Polemoniaceae	х	_	_
Phlox diffusa	spreading phlox	Herb	Polemoniaceae	х	_	_
Phlox stansburyi	cold-desert phlox	Herb	Polemoniaceae	Х	_	Х
Phoenix dactylifera	date palm	Tree	Arecaceae	Х	_	_
Pholisma arenarium	desert christmas tree	Herb	Lennoaceae	_	_	Х
Pholistoma auritum	blue fiestaflower	Herb	Hydrophyllaceae	х	_	_
Pholistoma membranaceum	white fiestaflower	Herb	Hydrophyllaceae	х	х	Х
Phoradendron californicum	mesquite mistletoe	Shrub	Viscaceae	х	Х	Х
Phoradendron densum	dense mistletoe	Shrub	Viscaceae	х	_	_
Phoradendron juniperinum	juniper mistletoe	Shrub	Viscaceae	х	_	Х
Phragmites australis	common reed	Herb	Poaceae	х	х	Х
Physalis	groundcherry	Herb	Solanaceae	х	х	х
Physalis crassifolia	yellow nightshade groundcherry	Herb	Solanaceae	х	х	х
Physalis hederifolia	ivyleaf groundcherry	Herb	Solanaceae	х	х	Х
Physalis pubescens	husk tomato	Herb	Solanaceae	_	_	х
Physaria chambersii	Chambers' twinpod	Herb	Brassicaceae	-	_	Х
Picrothamnus desertorum	bud sagebrush	Shrub	Asteraceae	х	_	_
Pinus edulis	twoneedle pinyon	Tree	Pinaceae	-	-	Х
Pinus flexilis	limber pine	Tree	Pinaceae	х	_	-
Pinus longaeva	Great Basin bristlecone pine	Tree	Pinaceae	х	-	_
Pinus monophylla	singleleaf pinyon	Tree	Pinaceae	х	х	х
Plagiobothrys	popcornflower	Herb	Boraginaceae	х	х	х
Plantago	plantain	Herb	Plantaginaceae	х	х	Х

Scientific Name	Common Name	Life Form	Family	DEVA	LAKE	MOJA
Plantago major	common plantain	Herb	Plantaginaceae	х	_	х
Plantago ovata	desert Indianwheat	Herb	Plantaginaceae	х	х	х
Plantago patagonica	woolly plantain	Herb	Plantaginaceae	х	х	х
Platanthera sparsiflora	sparse-flowered bog orchid	Herb	Orchidaceae	х	-	-
Pleiacanthus spinosus	thorn skeletonweed	Shrub	Asteraceae	х	_	_
Pleuraphis	galleta grass	Herb	Poaceae	х	_	_
Pleuraphis jamesii	James' galleta	Herb	Poaceae	х	_	Х
Pleuraphis rigida	big galleta	Herb	Poaceae	х	Х	Х
Pleurocoronis pluriseta	bush arrowleaf	Shrub	Asteraceae	х	х	Х
Pluchea odorata	sweetscent	Herb	Asteraceae	_	х	_
Pluchea sericea	arrowweed	Shrub	Asteraceae	х	х	_
Poa	bluegrass	Herb	Poaceae	х	х	Х
Poa annua	annual bluegrass	Herb	Poaceae	х	_	_
Poa bigelovii	Bigelow's bluegrass	Herb	Poaceae	_	_	Х
Poa fendleriana	muttongrass	Herb	Poaceae	х	х	Х
Poa secunda	Sandberg bluegrass	Herb	Poaceae	х	_	Х
Polygala acanthoclada	desert polygala	Shrub	Polygalaceae	_	Х	Х
Polygala heterorhyncha	beaked spiny polygala	Shrub	Polygalaceae	х	_	_
Polygonum douglasii	Douglas' knotweed	Herb	Polygonaceae	х	_	_
Polypogon interruptus	ditch rabbitsfoot grass	Herb	Poaceae	х	х	_
Polypogon monspeliensis	annual rabbitsfoot grass	Herb	Poaceae	х	х	х
Polypogon viridis	beardless rabbitsfoot grass	Herb	Poaceae	-	х	х
Populus angustifolia	narrowleaf cottonwood	Tree	Salicaceae	х	Х	_
Populus fremontii	Fremont cottonwood	Tree	Salicaceae	х	х	Х
Porophyllum gracile	slender poreleaf	Herb	Asteraceae	х	Х	Х
Portulaca	purslane	Herb	Portulacaceae	_	_	Х
Portulaca halimoides	silkcotton purslane	Herb	Portulacaceae	_	_	Х
Portulaca oleracea	little hogweed	Herb	Portulacaceae	_	_	Х
Potentilla	cinquefoil	Herb	Rosaceae	х	_	_
Prenanthella exigua	brightwhite	Herb	Asteraceae	х	х	Х
Prosopis	mesquite	Tree	Fabaceae	х	_	х
Prosopis glandulosa	honey mesquite	Tree	Fabaceae	х	х	х
Prosopis pubescens	screwbean mesquite	Tree	Fabaceae	х	х	х
Prunus	plum	Shrub	Rosaceae	_	_	х
Prunus andersonii	desert peach	Shrub	Rosaceae	х	_	_
Prunus eremophila	Mojave Desert plum	Shrub	Rosaceae	_	_	х

Scientific Name	Common Name	Life Form	Family	DEVA	LAKE	MOJA
Prunus fasciculata	desert almond	Shrub	Rosaceae	Х	Х	Х
Psathyrotes annua	annual psathyrotes	Herb	Asteraceae	х	х	_
Psathyrotes pilifera	hairybeast turtleback	Herb	Asteraceae	_	х	_
Psathyrotes ramosissima	velvet turtleback	Herb	Asteraceae	х	х	_
Pseudognaphalium Iuteoalbum	Jersey cudweed	Herb	Asteraceae	х	-	-
Psilostrophe cooperi	whitestem paperflower	Shrub	Asteraceae	_	х	Х
Psorothamnus	dalea	Shrub	Fabaceae	Х	_	Х
Psorothamnus arborescens	Mojave indigobush	Shrub	Fabaceae	Х	х	Х
Psorothamnus emoryi	dyebush	Shrub	Fabaceae	Х	_	_
Psorothamnus fremontii	Fremont's dalea	Shrub	Fabaceae	Х	Х	Х
Psorothamnus polydenius	Nevada dalea	Shrub	Fabaceae	х	_	_
Psorothamnus spinosus	smoketree	Tree	Fabaceae	х	х	Х
Pterostegia drymarioides	woodland pterostegia	Herb	Polygonaceae	Х	Х	Х
Pteryxia terebinthina	turpentine wavewing	Herb	Apiaceae	х	_	_
Purshia glandulosa	desert bitterbrush	Shrub	Rosaceae	х	_	Х
Purshia stansburiana	Stansbury cliffrose	Shrub	Rosaceae	х	_	х
Purshia tridentata	antelope bitterbrush	Shrub	Rosaceae	х	_	Х
Quercus chrysolepis	canyon live oak	Tree	Fagaceae	_	х	Х
Quercus turbinella	Sonoran scrub oak	Shrub	Fagaceae	_	Х	Х
Rafinesquia	plumeseed	Herb	Asteraceae	х	х	_
Rafinesquia neomexicana	New Mexico plumeseed	Herb	Asteraceae	х	х	Х
Ranunculus andersonii	Anderson's buttercup	Herb	Ranunculaceae	Х	_	_
Ranunculus cymbalaria	alkali buttercup	Herb	Ranunculaceae	Х	_	_
Rhamnus ilicifolia	hollyleaf redberry	Shrub	Rhamnaceae	_	Х	Х
Rhus trilobata	skunkbush sumac	Shrub	Anacardiaceae	Х	х	Х
Ribes	currant	Shrub	Grossulariaceae	х	_	_
Ribes cereum	wax currant	Shrub	Grossulariaceae	х	_	_
Ribes montigenum	gooseberry currant	Shrub	Grossulariaceae	х	_	_
Ribes velutinum	desert gooseberry	Shrub	Grossulariaceae	Х	Х	Х
Rosa woodsii	Woods' rose	Shrub	Rosaceae	Х	_	_
Rumex	dock	Herb	Polygonaceae	_	_	Х
Rumex crispus	curly dock	Herb	Polygonaceae	_	_	Х
Rumex hymenosepalus	canaigre dock	Herb	Polygonaceae	_	_	х
Rumex salicifolius	willow dock	Herb	Polygonaceae	х	_	_
Salazaria mexicana	Mexican bladdersage	Shrub	Lamiaceae	х	х	х
Salix	willow	Tree	Salicaceae	х	х	_
Salix exigua	narrowleaf willow	Shrub	Salicaceae	х	х	Х

Scientific Name	Common Name		Family	DEVA	LAKE	MOJA
Salix gooddingii	Goodding's willow	Tree	Salicaceae	Х	Х	Х
Salix laevigata	red willow	Tree	Salicaceae	х	_	-
Salix lasiolepis	arroyo willow	Shrub	Salicaceae	Х	-	Х
Salix tracyi	Tracy's willow	Shrub	Salicaceae	_	х	-
Salsola	Russian thistle	Herb	Chenopodiaceae	х	х	х
Salvia	sage	Shrub	Lamiaceae	_	Х	_
Salvia columbariae	chia	Herb	Lamiaceae	х	х	х
Salvia dorrii	purple sage	Shrub	Lamiaceae	х	х	х
Salvia funerea	woolly sage	Shrub	Lamiaceae	х	_	-
Salvia mohavensis	Mojave sage	Shrub	Lamiaceae	_	х	х
Salvia pachyphylla	blue sage	Shrub	Lamiaceae	х	_	х
Sambucus nigra	black elderberry	Shrub	Caprifoliaceae	Х	_	Х
Samolus valerandi ssp. parviflorus	seaside brookweed	Herb	Primulaceae	_	х	-
Sanvitalia abertii	Abert's creeping zinnia	Herb	Asteraceae	_	_	Х
Sarcobatus vermiculatus	greasewood	Shrub	Chenopodiaceae	Х	_	Х
Sarcocornia utahensis	Utah swampfire	Herb	Chenopodiaceae	Х	_	_
Schismus	Mediterranean grass	Herb	Poaceae	х	х	х
Schoenoplectus americanus	chairmaker's bulrush	Herb	Cyperaceae	х	х	х
Schoenoplectus pungens	common threesquare	Herb	Cyperaceae	х	_	_
Schoenus nigricans	black bogrush	Herb	Cyperaceae	х	_	_
Scirpus	bulrush	Herb	Cyperaceae	Х	Х	_
Sclerocactus polyancistrus	redspined fishhook cactus	Shrub	Cactaceae	х	_	-
Scleropogon brevifolius	Burrograss	Herb	Poaceae	_	_	Х
Scopulophila rixfordii	Rixford's rockwort	Shrub	Caryophyllaceae	х	_	-
Scrophularia	figwort	Herb	Scrophulariaceae	х	_	-
Sedum niveum	Davidson's stonecrop	Herb	Crassulaceae	_	_	Х
Selaginella leucobryoides	Mojave spikemoss	Herb	Selaginellaceae	_	_	х
Selinocarpus nevadensis	desert moonpod	Herb	Nyctaginaceae	_	х	_
Senecio	ragwort	Shrub	Asteraceae	х	_	х
Senecio flaccidus	threadleaf ragwort	Shrub	Asteraceae	Х	Х	Х
Senecio mohavensis	Mojave ragwort	Herb	Asteraceae	Х	Х	Х
Senecio spartioides	broom-like ragwort	Shrub	Asteraceae	Х	_	1
Senna armata	desertsenna	Shrub	Fabaceae	х	х	х
Senna covesii	Coues' cassia	Shrub	Fabaceae	_	Х	_
Sesuvium verrucosum	verrucose seapurslane	Herb	Aizoaceae	_	Х	_
Sibara deserti	desert winged rockcress	Herb	Brassicaceae	х	_	_
Silene antirrhina	sleepy silene	Herb	Caryophyllaceae	_	х	_

Scientific Name	cientific Name Common Name		Family	DEVA	LAKE	MOJA
Silene verecunda	San Francisco campion	Herb	Caryophyllaceae	_	_	Х
Sisymbrium	hedgemustard	Herb	Brassicaceae	Х	Х	Х
Sisyrinchium funereum	Funeral Mountain blue- eyed grass	Herb	Iridaceae	х	_	_
Sisyrinchium halophilum	Nevada blue-eyed grass	Herb	Iridaceae	_	_	Х
Solanum	nightshade	Herb	Solanaceae	Х	_	_
Solidago	goldenrod	Herb	Asteraceae	Х	_	Х
Solidago canadensis	Canada goldenrod	Herb	Asteraceae	Х	х	_
Solidago spectabilis	Nevada goldenrod	Herb	Asteraceae	Х	-	_
Solidago spectabilis var. confinis	Nevada goldenrod	Herb	Asteraceae	х	х	х
Sonchus asper	spiny sowthistle	Herb	Asteraceae	Х	х	_
Sonchus oleraceus	common sowthistle	Herb	Asteraceae	Х	Х	Х
Sphaeralcea ambigua	desert globemallow	Herb	Malvaceae	Х	х	Х
Sphaeralcea rusbyi	Rusby's globemallow	Herb	Malvaceae	_	_	Х
Sphaeromeria cana	gray chickensage	Shrub	Asteraceae	Х	_	_
Sporobolus	dropseed	Herb	Poaceae	Х	_	Х
Sporobolus airoides	alkali sacaton	Herb	Poaceae	Х	х	х
Sporobolus contractus	spike dropseed	Herb	Poaceae	Х	_	х
Sporobolus cryptandrus	sand dropseed	Herb	Poaceae	Х	х	х
Stachys albens	whitestem hedgenettle	Herb	Lamiaceae	Х	_	-
Stanleya elata	Panamint princesplume	Herb	Brassicaceae	Х	_	_
Stanleya pinnata	desert princesplume	Herb	Brassicaceae	Х	х	х
Stenotus acaulis	stemless mock goldenweed	Herb	Asteraceae	х	-	_
Stephanomeria	wirelettuce	Herb	Asteraceae	Х	_	х
Stephanomeria exigua	small wirelettuce	Herb	Asteraceae	Х	х	Х
Stephanomeria minor	lesser wirelettuce	Herb	Asteraceae	_	х	_
Stephanomeria parryi	Parry's wirelettuce	Herb	Asteraceae	Х	х	Х
Stephanomeria pauciflora	brownplume wirelettuce	Shrub	Asteraceae	Х	х	х
Stillingia linearifolia	queen's-root	Herb	Euphorbiaceae	_	х	х
Stillingia spinulosa	annual toothleaf	Herb	Euphorbiaceae	_	_	Х
Streptanthella longirostris	longbeak streptanthella	Herb	Brassicaceae	Х	Х	Х
Streptanthus cordatus	heartleaf twistflower	Herb	Brassicaceae	Х	-	х
Stylocline	neststraw	Herb	Asteraceae	х	х	х
Suaeda moquinii	Mojave seablite	Shrub	Chenopodiaceae	х	х	х
Swallenia alexandrae	Eureka dunegrass	Herb	Poaceae	х	_	_
Symphoricarpos	snowberry	Shrub	Caprifoliaceae	х	_	х

Scientific Name	Common Name	Life Form	Family	DEVA	LAKE	MOJA
Syntrichopappus fremontii	yellowray Fremont's-gold	Herb	Asteraceae	х	_	х
Tamarix	tamarisk	Tree	Tamaricaceae	_	Х	_
Tamarix aphylla	Athel tamarisk	Tree	Tamaricaceae	х	х	_
Tamarix ramosissima	saltcedar	Shrub	Tamaricaceae	Х	Х	Х
Taraxacum officinale	common dandelion	Herb	Asteraceae	х	_	Х
Tetracoccus hallii	Hall's shrubby-spurge	Shrub	Euphorbiaceae	_	Х	_
Tetracoccus ilicifolius	hollybush	Shrub	Euphorbiaceae	х	_	_
Tetradymia	horsebrush	Shrub	Asteraceae	х	_	х
Tetradymia argyraea	striped cottonthorn	Shrub	Asteraceae	_	_	Х
Tetradymia axillaris	longspine horsebrush	Shrub	Asteraceae	Х	_	_
Tetradymia canescens	spineless horsebrush	Shrub	Asteraceae	Х	-	х
Tetradymia glabrata	littleleaf horsebrush	Shrub	Asteraceae	Х	_	_
Tetradymia spinosa	shortspine horsebrush	Shrub	Asteraceae	Х	Х	_
Tetradymia stenolepis	Mojave cottonthorn	Shrub	Asteraceae	х	х	х
Thamnosma montana	turpentinebroom	Shrub	Rutaceae	х	х	х
Thelypodium integrifolium	entireleaved thelypody	Herb	Brassicaceae	х	х	Х
Thymophylla pentachaeta var. belenidium	fiveneedle pricklyleaf	Herb	Asteraceae	_	х	х
Thysanocarpus curvipes	sand fringepod	Herb	Brassicaceae	Х	Х	Х
Thysanocarpus laciniatus	mountain fringepod	Herb	Brassicaceae	_	_	х
Tidestromia	honeysweet	Shrub	Amaranthaceae	х	х	х
Tiquilia canescens	woody crinklemat	Shrub	Boraginaceae	_	Х	Х
Tiquilia latior	matted crinklemat	Shrub	Boraginaceae	_	Х	_
Tiquilia nuttallii	Nuttall's crinklemat	Herb	Boraginaceae	Х	_	_
Tiquilia plicata	fanleaf crinklemat	Herb	Boraginaceae	Х	Х	Х
Tragia ramosa	branched noseburn	Herb	Euphorbiaceae	_	_	Х
Tricardia watsonii	threehearts	Herb	Hydrophyllaceae	х	х	_
Trichoptilium incisum	yellowdome	Herb	Asteraceae	_	х	Х
Tridens muticus	slim tridens	Herb	Poaceae	х	х	х
Triglochin	arrowgrass	Herb	Juncaginaceae	Х	_	_
Tsuga mertensiana	mountain hemlock	Tree	Pinaceae	х	_	_
Typha	cattail	Herb	Typhaceae	Х	х	Х
Urtica dioica	stinging nettle	Herb	Urticaceae	Х	_	_
Veronica americana	American speedwell	Herb	Scrophulariaceae	х	_	_
Veronica anagallis-aquatica	water speedwell	Herb	Scrophulariaceae	Х	_	Х
Viguiera parishii	Parish's goldeneye	Shrub	Asteraceae	Х	Х	Х
Viguiera reticulata	netvein goldeneye	Shrub	Asteraceae	х	_	_
Vitis	grape	Shrub	Vitaceae	Х	_	_

Scientific Name	Common Name	Life Form	Family	DEVA	LAKE	MOJA
Vitis arizonica	canyon grape	Shrub	Vitaceae	_	х	_
Vitis girdiana	desert wild grape	Shrub	Vitaceae	х	х	_
Vulpia	fescue	Herb	Poaceae	х	х	Х
Washingtonia filifera	California fan palm	Tree	Arecaceae	Х	Х	Х
Woodsia	cliff fern	Herb	Dryopteridaceae	_	_	х
Xanthium strumarium	rough cocklebur	Herb	Asteraceae	х	х	_
Xylorhiza cognata	Mecca woodyaster	Shrub	Asteraceae	Х	_	_
Xylorhiza tortifolia	Mojave woodyaster	Herb	Asteraceae	Х	Х	Х
Yabea microcarpa	false carrot	Herb	Apiaceae	_	_	Х
Yucca baccata	banana yucca	Shrub	Agavaceae	_	х	х
Yucca brevifolia	Joshua tree	Tree	Agavaceae	х	х	х
Yucca elata	soaptree yucca	Tree	Agavaceae	_	х	_
Yucca schidigera	Mojave yucca	Shrub	Agavaceae	_	х	х
Zigadenus brevibracteatus	desert deathcamas	Herb	Liliaceae	_	_	х
Ziziphus obtusifolia	lotebush	Shrub	Rhamnaceae	_	х	_

Appendix F. Select photographs of rare vegetation at DEVA, LAKE, MOJA, and CAMO

Figures F1–F8 are photographs of rare vegetation at Death Valley National Park, Lake Mead National Recreation Area, Mojave National Preserve, and Castle Mountains National Monument.





Figure F1. Pluchea sericea Wet Shrubland Alliance at DEVA in Badwater Basin (left) and Juncus cooperi Herbaceous Association at MOJA along Soda Lake (right).





Figure F2. Salix gooddingii - Salix laevigata Riparian Forest Alliance at DEVA at Darwin Falls (left) and *Prosopis glandulosa - Prosopis velutina - Prosopis pubescens* Riparian Alliance at DEVA in Grapevine Spring (right).





Figure 3. Amphipappus fremontii - Salvia funerea Shrubland Alliance at DEVA in Titus Canyon (left) and Encelia actonii - Encelia virginensis - Viguiera reticulata Shrubland Alliance at DEVA in Echo Canyon (right).





Figure 4. Hecastocleis shocklei Shrubland Association at DEVA in Titus Canyon (left) and Eriogonum wrightii spp. wrightii Shrubland Association at MOJA at 4th of July Canyon in the New York Mountains (right).





Figure 5. *Mortonia utahensis* Scrub Alliance at LAKE on Gold Butte in the Indian Hills (left) and *Purshia stansburiana* Scrub Alliance at DEVA in the Last Chance Range (right).





Figure 6. Viguiera reticulata Shrubland Association at DEVA in the Red Amphitheatre of the Funeral Mountains (left) and *Pleuraphis jamesii* Grassland Alliance at CAMO in the Pinto Valley of the Castle Mountains (right).





Figure 7. Dicoria canescens - Abronia villosa - Panicum urvilleanum Dune Alliance at DEVA in the Panamint Dunes (left) and Swallenia alexandrae Sparse Vegetation Association at DEVA on the Eureka Dunes (right).





Figure 8. Panicum urvilleanum Sparse Vegetation Association at MOJA on the Kelso Dunes (left) and Pleuraphis rigida Desert Grassland Alliance at MOJA on the dune apron of the Kelso Dunes (right).



National Park Service U.S. Department of the Interior



Natural Resource Stewardship and Science

1201 Oakridge Drive, Suite 150 Fort Collins, CO 80525