An Ecological Analysis of Conservation Priorities in the Apache Highlands Ecoregion

January 2004





Instituto del Medio Ambiente y el Desarrollo Sustentable del estado de Sonora **Cover Photo:** South side of the Huachuca Mountains, Arizona, as seen from Rancho Los Fresnos, Sonora, in the heart of Conservation Area 66. This privately-owned ranch in Mexico retains some of the largest and healthiest grasslands in the Apache Highlands Ecoregion but lacks permanent conservation protections. It also contains some of the finest ciénega habitat in the ecoregion, in a watershed that flows from the U.S. to Mexico and back to the U.S. as part of the San Pedro River. Photo by Dale Turner.

Preferred Citation:

Marshall, R.M., D. Turner, A. Gondor, D. Gori, C. Enquist, G. Luna, R. Paredes Aguilar, S. Anderson, S. Schwartz, C. Watts, E. Lopez, P. Comer. 2004. An Ecological Analysis of Conservation Priorities in the Apache Highlands Ecoregion. Prepared by The Nature Conservancy of Arizona, Instituto del Medio Ambiente y el Desarrollo Sustentable del Estado de Sonora, agency and institutional partners. 152 pp.

Executive Summary

A bi-national team worked from August 2001 through February 2003 to systematically analyze the best scientific information available for the 30-million acre (12-million ha) Apache Highlands ecoregion. The objective was to identify a network of conservation areas that, with proper management, would ensure the long-term persistence of the ecoregion's biological diversity. The technical team included staff from The Nature Conservancy, Instituto del Medio Ambiente y el Desarrollo Sustentable del Estado de Sonora (IMADES), and the Arizona Game and Fish Department. A companion study initiated to fill a critical data gap - on the status of the ecoregion's grasslands – was completed with the assistance of the Natural Resources Conservation Service, University of Arizona, Bureau of Land Management, U.S. Forest Service, and Instituto Naciónal de Investigaciónes Forestales, Agricolas y Pecuarias (INIFAP). To generate awareness of the project and attract assistance we initiated an outreach program with more than a dozen presentations made to public agencies, tribes, private entities, and regional conferences and symposia.

The Apache Highlands ecoregion comprises portions of four states in two countries: Arizona and New Mexico in the U.S., and Sonora and Chihuahua in Mexico. It is bounded on the north by the Mogollon Rim (the southern edge of the Colorado Plateau), to the west by the Sonoran and Mojave deserts, to the south by the Sierra Madre Occidental, and to the east by the Chihuahuan Desert. We selected a representative sample of the ecoregion's species and ecological systems to serve as the focal units of analysis, or conservation targets. In total, 223 species of amphibians, birds, fish, mammals, reptiles, invertebrates, and vascular plants were selected with special emphasis given to imperiled, endemic, or keystone species, or those which are limited by area, dispersal, or particular ecological processes. Twenty-six terrestrial ecological systems were identified and incorporated into the analysis as conservation targets.

We developed numerical conservation goals for all targets as a quantitative basis for guiding analyses and evaluating outcomes. Conservation goals also serve as a hypothesis for evaluating two critical questions in conservation - How much is enough? How many discrete populations and in what spatial distribution are needed for long-term viability? The combination of selecting a representative suite of conservation targets and setting quantitative goals for targets are two attributes, in particular, that distinguish this regional conservation planning effort.

We used a variety of spatial and traditional data sets to assist in the identification of conservation areas, including species' population data housed in Natural Heritage programs, Conservation Data Centers, and museums throughout North America, and spatially-referenced data on vegetation, land use, land management, hydrography, topography, infrastructure, and protection status. In addition, we developed three new spatial data sets: a literature review to develop a complete spatial coverage depicting the location of the ecoregion's ciénegas; a 14-month field study done in conjunction with agency partners to delineate and characterize the status of the ecoregion's remaining grasslands; and a linear mapping of native fish distributions in streams.

We used the computer algorithm, SITES, to identify the network of conservation areas. SITES selects areas to meet established conservation target goals while balancing objectives of efficiency, defined as the greatest number of goals met for the lowest "cost" or least amount of suitable land. The capability of the program to integrate multiple data sets in a repeatable process enabled rapid evaluation of alternative conservation area configurations. We developed and evaluated 27 different scenarios before settling on a draft conservation area network. The draft network was reviewed by regional experts to identify omissions of areas that are important to conservation targets as well as commissions of areas where conservation is no longer feasible.

The final network consists of 90 conservation areas encompassing just over 12.5 million acres (5 million hectares), about 40% of the ecoregion. Conservation areas range in size from 1,235 to 1.9 million acres (500 to 757,500 ha), with an average of 138,967 acres (56,239 ha). Individual conservation areas captured from 1 to 119 conservation targets, with an average of 17 targets. The network captured 2,118 miles (3,408 km) of perennial streams, 86% of the perennial stream length in the ecoregion. Aquatic or riparian targets occur in 69 (77%) of the conservation areas.

Conservation goals were met for 83% of the targets, including 189 species and 12 ecological system targets. We came close to meeting goals (90% or more) for an additional 24 targets. Some conservation areas incorporate a continuous area from valley bottom to mountaintop; others span continuous areas from mountain range to mountain range. The former approach, if fully protected, should buffer conservation targets against the impacts of climate-induced changes in habitat, while the latter approach is needed to maintain dispersal areas and connectivity for wide-ranging, forest-dwelling species such as black bear.

Nearly 3.7 million acres (1.4 million ha) were identified for conservation in the Mexico portion of the ecoregion, while the remaining 8.8 million acres (3.6 million ha) of the conservation network was identified in the U.S. An analysis of protected status using a modified Gap classification revealed that only 5% of the ecoregion is in Gap categories 1 and 2, the highest levels of protection afforded. Twenty-seven percent of the ecoregion is in Gap category 3, where protection of natural land cover is balanced with extractive uses (e.g., federal multiple-use lands in the U.S.). Nearly 60% of the ecoregion, however, permits intensive land uses and lacks mandates preventing the conversion of native vegetation cover by anthropogenic uses.

We used two measures to rank the biodiversity value of the 90 conservation areas; target richness, or the number of targets found in each conservation area, and a measure of the uniqueness or "irreplaceability" of each area. Of the 10 highest-ranking conservation areas identified in the two analyses, 8 areas were the same across analyses. In both the richness and irreplaceability measures the Huachuca Mountains Grassland Valley Complex (#66) and Sierra San Luis/Peloncillo Mountains (#67) were the first- and second-ranked areas, respectively. Both conservation areas straddle the U.S.-Mexico border region. The Upper Verde Watershed (#9) ranks 3rd in richness and 4th in irreplaceability, while the Chiricahua Mountains (#58) ranks 3rd in irreplaceability and 4th in richness.

Several key stressors will continue to challenge our collective ability to grow sustainably and promote conservation of the region's biological diversity. Growth in urban, ex-urban and rural areas that does not consider the region's biological diversity will continue to foreclose opportunities and will result in the extirpation of more species. With increasing residents regionwide comes increasing demands on our limited surface and groundwater supplies. Again, a lack of planning that effectively integrates the needs of our aquatic and riparian fauna and flora will needlessly limit options for conservation and will likely result in expensive, crisis-driven recovery programs as more species receive protection under the Endangered Species Act. The effects of altered fire regimes in our forests are now more widely appreciated by the public after several years of catastrophic fires. But awareness is still low on the importance of fire in maintaining the region's dwindling grasslands. Finally, invasive species, particularly in our aquatic systems, have placed some native species and native vegetation communities at a competitive disadvantage. Proactive conservation efforts, such as Pima County's Sonoran Desert Conservation Plan, need to be replicated throughout the ecoregion before conservation issues reach crisis proportions, at which time it will be far more costly to develop effective solutions. Such efforts will not only require the best available scientific information, as presented here, but also commitments by community leaders to engage the public in a focused dialogue about balancing future growth with conservation of the natural heritage we have inherited. The results of this analysis and the data developed for this study, collectively, provide a scientific basis for decision-making by federal, state, county and municipal agencies in planning for land and water conservation.

Acknowledgments

This conservation analysis of the Apache Highlands Ecoregion would not have been possible without the support of numerous individuals, agencies, institutions, and organizations in Mexico and the United States. We wish to express special appreciation to the Wallace Research Foundation and the Ian Cummings Fund for their financial support of the project, and to the David and Lucile Packard Foundation for supporting the participation of IMADES.

We thank the following organizations and agencies for their technical support:

Arizona Game and Fish Department Game Branch Habitat Branch Heritage Data Management System Nongame Branch Research Branch Arizona State Land Department Arizona State University Department of Biology Bureau of Land Management Kingman District Phoenix District Safford District **Tucson District** Arizona-Sonora Desert Museum California Academy of Sciences Centro de Investigación en Alimentos y Desarrollo, Biblioteca **Drvlands** Institute Field Museum of Natural History Fish and Wildlife Service **Ecological Services** Forest Service Prescott National Forest Coronado National Forest Tonto National Forest Region 3 Illinois Natural History Survey Instituto del Medio Ambiente y el Desarrollo Sustentable del Estado de Sonora (IMADES)

Instituto Naciónal de Investigaciónes Forestales, Agricolas y Pecuarias (INIFAP) Malpai Borderlands Group Natural History Museum of Los Angeles County Natural Resources Conservation Service New Mexico Natural Heritage Program San Diego Natural History Museum Sky Island Alliance Sonoran Arthropod Studies Institute Sonoran Institute The Nature Conservancy Tucson Field Office New Mexico Field Office Northwest Mexico Program **Rocky Mountain Division** Universidad de Sonora (DICTUS) Universidad Nacional Autónoma de Mexico (UNAM) Instituto de Ecología University of Arizona **Cooperative Extension Service Ecology and Evolutionary Biology** Renewable Natural Resources University of California, Berkeley Museum of Vertebrate Zoology University of Kansas Natural History Museum University of Michigan Museum of Zoology US Geological Service, Sonoran Desert Field Station

We thank the following communities and individuals for help on the grassland assessment in Mexico:

Muncipio de Nacozari de García, Sonora, René Rogelio Galaz Bustamante Municipio de Cananea, Sonora, Mario César Cuen Miranda Municipio de Agua Prieta, Sonora, Irma Villalobos Rascón Municipio de Arizpe, Sonora, Flavio Romero Ruiz Municipio de Bacerac, Sonora, Oscar Castro Parra Municipio de Bacoachi, Sonora, Marcos Antonio Martínez Barrios Municipio de Banámichi, Sonora, José Francisco Sigueiros Encinas Municipio de Baviácora, Sonora, Edgardo Gautrín Contreras Municipio de Cumpas, Sonora, Ricardo Ballesteros Guzmán Municipio de Fronteras, Sonora, Adán Zuzurregui Miranda Municipio de Granados, Sonora, Juan Bautista Valencia Durazo Municipio de Huachineras, Sonora, Tomás Romero Ramírez Municipio de Huépac, Sonora, Jorge Enrique Padilla Ballesteros Municipio de Imuris, Sonora, Josefina Aurelia Romero Salazar Municipio de Magdalena de Kino, Sonora, Luis Noberto Fernández Riesgo Municipio de Moctezuma, Sonora, Héctor Zagasta Molina Municipio de Naco, Sonora, José Lorenzo Villegas Vásquez Municipio de Nogales, Sonora, Abraham, Faruk Zaied Dabdoub Municipio de Rayón, Sonora, Luis Tobias Trujillo Ramírez Municipio de San Felipe de Jesús, Sonora, Roberto Ochoa Luna Municipio de Santa Cruz, Sonora, Carlos Manuel Ballesteros León Municipio de Ures, Sonora, Arnolfo Trujillo Fuentes Municipio de Villa Hidalgo, Sonora, Benjamín Durazo Arvizu

The following individuals graciously assisted by sharing their expertise in biology, ecology, and resource management during this project: Bob Adams, Rafael Aguirre, Norman Ambos, Barry Baker, Marc Baker, Gary Bell, Ron Bemis, Rob Bettaso, Pat Boles, Bill Brandau, Kirby Bristow, Jim Brock, Alberto Burquez, Alejandro Castellanos Villegas, Pat Comer, Dixie Damrel, Don Decker, Chuck Duncan, Doug Duncan, Richard Felger, David Fisher, Julia Fonseca, Michele Girard, Larry Gorenflo, Mark Haberstich, Jim Heffelfinger, Katy Hinman, David Hodges, Andy Holycross, Fernando Ibarra, Ken Kingsley, John Koprowski, Rurik List, Rigoberto López Estudillo, Carlos Lopez Gonzalez, David Lytle, Theresa Mau-Crimmins, Doug McFee, Steven P. McLaughlin, Guy McPherson, Francisco Molina Freaner, Esteban Muldavin, Joaquin Murrieta, Bill Peachey, Steve Prchal, Mike Rabe, Bill Radke, Ana-Lilia Reina, Wayne Robbie, George Robertson, Dan Robinett, Bob Rogers, Steve Russell, Earl Saxon, Jeff Schalau, Cecil Schwalbe, Ronnie Sidner, Gilberto Solís Garza, Mike Sredl, Tice Supplee, Sarah Swope, Barbara Terkanian, Dwayne Thwaits, Peter Unmack, Tom Van Devender, Bill van Pelt, Jeremy Voeltz, David Wagner, Peter Warren, Peter Warshall and Sartor Williams.

We thank Dr. Guy McPherson and Theresa Mau-Crimmins of the University of Arizona for their assistance with conceptualizing the climate change problem and for conducting the modeling component of that analysis.

We are grateful for review of the draft conservation portfolio provided by Jim Heffelfinger, Katy Hinman, Bill van Pelt, and Mike Rabe of AGFD, along with Carlos Lopez Gonzalez and Rurik List. The draft plan was improved by review comments from Dana Backer, Gary Bell, Jean Calhoun, Julia Fonseca, Guadalupe Morales, Heather Schussman, Stephanie Weinstein, and members of the planning team.

THIS PAGE INTENTIONALLY LEFT BLANK.

The Apache Highlands Ecoregional Analysis was prepared by the following team:

Rob Marshall (*Team Leader*), Director of Science *The Nature Conservancy*, Tucson, Arizona

Dale Turner, Conservation Planner *The Nature Conservancy*, Tucson, Arizona

Anne Gondor, GIS Specialist The Nature Conservancy, Tucson, Arizona

Dave Gori, Senior Ecologist *The Nature Conservancy*, Tucson, Arizona

Carolyn Enquist, Conservation Science Specialist The Nature Conservancy, Tucson, Arizona

Gonzalo Luna, Ecologist *IMADES*, Hermosillo, Sonora

Rafaela Paredes Aguilar, Biologist Conservation Data Center Coordinator *IMADES*, Hermosillo, Sonora

Susan Anderson, Northwest Mexico Program Director The Nature Conservancy, Tucson, Arizona

Sabra Schwartz, Coordinator Arizona's Heritage Data Management System Arizona Game and Fish Department, Phoenix, Arizona

Chris Watts, Hydrologist *IMADES*, Hermosillo, Sonora

Eduardo Lopez, Director of Conservation *IMADES*, Hermosillo, Sonora

Pat Comer, Senior Ecologist NatureServe, Boulder, Colorado

With assistance provided by Gary Bell, Victoria Khalidi, Rosalina Leon, Guadalupe Morales, Sonia Najera Meyer, Julio Rodriguez, Erin Rogers, Ed Smith, Peter Warren, and Stephanie Weinstein.

Table of contents

Executive summary	i
Acknowledgments	iv
Ecoregional technical team	vii
1. Introduction	1
Background and purpose	1
The Apache Highlands Ecoregion	2
Use of ecoregional assessments	6
Outreach, coordination and engagement with partners	7
2. Biodiversity conservation targets	9
Coarse-filter conservation targets	9
Fine-filter conservation targets	. 10
Aquatic conservation targets	. 14
Determining viability	. 16
3. Grassland assessment	. 21
4. Conservation goals	. 24
Stratification	. 24
Species target goals	. 25
Ecological system target goals	. 25
Aquatic target goals	. 28
5. Data preparation and sources	. 31
Delineation of ecoregion boundaries	. 31
Species locality sources	. 31
Ecological systems data	. 31
Biophysical analysis	. 32
Data storage	. 32
6. Identification of conservation areas	. 33
Analytical steps	. 33
Suitability index/cost surface	. 34
Target penalty	. 34
SITES in operation	. 34
Conservation areas deleted or changed	. 36
7. Portfolio of conservation areas	. 37
Portfolio analyses	. 43
Land management and ownership	. 43
Setting priorities	. 44
8. Protected areas assessment	. 50
9. Threats to biodiversity	
Human population growth	. 54
Altered fire regimes	
Altered hydrologic functions	. 61
Invasive species	. 61
Climate change	. 62
10. Next steps and recommendations	. 65
Focus on grasslands	
Maintain or restore natural fire regimes	. 65
Improve conservation management at conservation areas	
Strengthen binational conservation efforts	
Plan for climate-induced changes in habitat	. 66
Fill data gaps	
Literature cited	. 69

Appendix 1. Terrestrial ecological systems classification crosswalk	. 78
Appendix 2. Global rank and federal status definitions	
Appendix 3. Sources of target species locality data	
Appendix 4. Methodology for Terrestrial Ecological Land Units	86
Appendix 5. Suitability index/cost surface parameters for SITES input	89
Appendix 6. SITES run parameters	90
Appendix 7. Post-hoc analyses of portfolio	92
Appendix 8. Invasive species in the Apache Highlands	94
Appendix 9. Conservation targets by taxonomic group	96
Appendix 10. Conservation targets identified within conservation areas	111

Figures

1.	Apache Highlands and adjacent ecoregions	3
2.	Sequence of montane vegetation communities with altitude and latitude	4
3.	Ecological systems in the Apache Highlands	. 18
4.	Native fish species in Eagle Creek and Blue River	. 19
5.	Three Subdivisions of the Apache Highlands Ecoregion	. 26
6.	Estimated species loss with % habitat loss over time	. 27
7.	Cost surface for the Sierra Vista area	. 35
8.	Frequency distribution for the size of conservation areas	. 37
9.	Conservation areas in the Apache Highlands Ecoregion	. 42
10	. Gap status of land stewardship in the Apache Highlands Ecoregion	. 53
11	. Apache Highlands population density, year 2000	. 55
12	. Land subdivision patterns in the Prescott area	. 59

Tables

1.	Land management status in the Apache Highlands	
2.	Typical spatial patterns for natural vegetation communities used to define ecological systems	11
3.	Global Priority Ranking Definitions	12
4.	Conservation targets for the Apache Highlands Ecoregion by taxonomic group and global rank	12
5.	Global Distribution Characteristics for Conservation Targets	13
6.	Overlap with USFS sensitive species	14
7.	Overlap with BLM sensitive species	14
8.	Aquatic target species in the Apache Highlands	17
9.	Extent, in acres, and percent abundance of grassland types in U.S. and Mexico	22
10.	Grasslands and shrublands, in acres, by land manager in the U.S. portion of the Ecoregion	23
11.	Conservation Goals for Species Targets in the Apache Highlands Ecoregion	29
12.	Conservation goals for terrestrial and aquatic systems in the Apache Highlands Ecoregion	30
	Conservation areas and targets	
14.	Comparison of conservation areas by target richness	40
15.	Land management status summary for conservation areas	44
16.	Prioritization index for conservation areas	46
17.	Prioritization index for conservation areas with aquatic systems	48
18.	Criteria used to assign Gap status ranks for the Apache Highlands Ecoregion	51
19.	Land area in each Gap status	52
20.	Population statistics for US counties and Mexican municipios in or adjacent to Apache Highlands	
	Ecoregion: 1950, 1990, 2000	56
21.	Current fire regime conditions in the Apache Highlands	60

THIS PAGE INTENTIONALLY LEFT BLANK.

1. Introduction

Background and Purpose

Any comprehensive effort to protect our rich biological heritage must answer two questions: "What are the most important places?" and "How much conservation is enough?"

In 1996, The Nature Conservancy began developing ecoregion-based conservation assessments for the entire United States and portions of the 31 other countries in which the Conservancy works. Assessments are science-based attempts to determine how much and what parts of the landscape are needed to maintain biological diversity over the long term. They require large amounts of data and a wide array of agency, academic, institutional, Tribal, and private-sector expertise.

Ecoregions are large areas of land and water – on the scale of tens of millions of acres – that are characterized by distinct plant communities, species, and environmental conditions such as climate and landforms. The Nature Conservancy used the U.S. Forest Service ECOMAP framework (Bailey 1994, 1995, 1998) as the basis for delineating North American ecoregions, making minor modifications where regional data sets or expertise resulted in enhanced boundaries for conservation-based analyses.

There are several advantages to analyzing the conservation needs of biological diversity at an ecoregional scale. First, ecoregions typically capture large proportions, if not entire distributions, of major plant communities and individual species. By capturing a large proportion of a species' distribution in a single unit of analysis, conservation goals may be developed that better integrate two important components of biological diversity - ecological and genetic variation. Second, maintenance or recovery of declining species may be more effectively planned for and accomplished at ecoregional scales, particularly if the target organism requires large expanses of unfragmented habitat (e.g., pronghorn), relies on disturbance regimes or other ecological processes that occur across multiple agency/jurisdictional boundaries, or the organism's population structure is maintained by immigration and emigration over a large area. Finally, accommodating potential changes in the distribution of plant communities and species that result from changes in climate may require conservation efforts carried out at ecoregional scales.

The foundation of ecoregional assessments is a comprehensive scientific analysis of existing and, in some cases, newly-developed data (Groves et al. 2000). Integral components to the analysis include:

- identification of conservation targets, or a group of organisms and ecological systems that comprehensively represent an ecoregion's biological diversity. Targets include ecological systems, typically characterized by plant community (e.g., ponderosa pine forest) and supporting ecological processes, and a broad range of species representing major taxonomic groups (e.g., amphibians, birds, fish, insects, mammals, mollusks, plants, reptiles) and spanning all levels of rarity (i.e., rare to common). For example, 223 species and 26 ecological systems were analyzed for the Apache Highlands;
- 2) identification of conservation goals for each target that serve as a hypothesis about the number and distribution needed to maintain long-term viability;
- 3) identification of conservation areas sufficient in size and distribution to capture ecological variation and meet conservation goals for targets.

Collectively, ecoregional assessments represent the most comprehensive scientific analyses on important areas to manage for biological diversity. They also represent a new source

of information to better frame conservation issues, support development of conservation strategies, and support partner needs for new scientific information.

This document presents the results for the Apache Highlands Ecoregion and represents the fifth and final assessment for ecoregions that overlap Arizona. This project was conducted as a bi-national assessment in collaboration with colleagues from IMADES, the Sonora State Institute for Environment and Sustainable Development, in Mexico.

The Apache Highlands Ecoregion

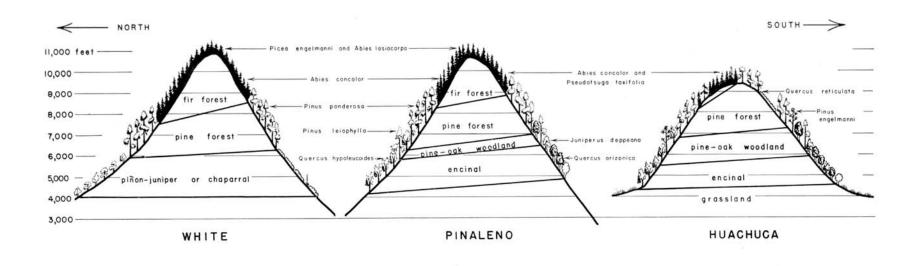
The Apache Highlands ecoregion spans 30 million acres (12 million hectares) and portions of four states in two countries: Arizona and New Mexico in the U.S., and Sonora and Chihuahua in Mexico. It is bounded on the north by the Mogollon Rim (the southern edge of the Colorado Plateau), to the west by the Sonoran and Mojave deserts, to the south by the Sierra Madre Occidental, and to the east by the Chihuahuan Desert (Figure 1).

The region is best known among the scientific community for its "sky islands." Over 40 mountain ranges cloaked in pine-oak woodland and mixed conifer forests rise abruptly from surrounding basins comprised of grassland and desert scrub to form forested islands among a "desert sea" (Figure 2; Marshall 1957). These have also been called the "Madrean archipelago" for their similarity to a chain of islands extending off the "continent" of the Sierra Madre (DeBano et al. 1995).

The mountains of the Apache Highlands are unique on Earth, for they form the only sky island complex that extends from the sub-tropical to the temperate latitudes (Warshall 1995). The ecological result of these geographic and geologic phenomena is an unusually rich fauna and flora whose evolutionary patterns continue to be influenced by different environmental conditions to the south and north. As a result, jaguar and thick-billed parrots meet bighorn sheep and northern goshawks. More than 4,000 vascular plant species have been documented, as have 110 mammals (Felger et al. 1997, Simpson 1964). At least 468 bird species have been verified in southeastern Arizona during the past 50 years, along with more than 240 butterfly species and 580 species of wood-rotting fungi (Edison et al. 1995, Bailowitz and Brock 1991, Gilbertson and Bigelow 1998).

While the sky island moniker has helped focus research and conservation attention on the region's mountains, it also may have inadvertently relegated the "desert seas" in between to second-class biological status. Although there are distinct differences in species richness between the basins comprised of desert or grassland and our sky island Madrean forests, species richness is only one attribute of biological diversity that is important to protect. The juxtaposition and change in major biotic communities as one moves across landscape gradients has played a critical role in the evolution of the biodiversity present today and, likely, will continue to play a role in shaping the biodiversity of tomorrow. Without conservation focused on the grassland basins of the Apache Highlands we are unlikely to recover species such as the black-tailed prairie dog or maintain wide-ranging species such as the pronghorn. Protecting the full variety of biotic communities characteristic of a complex ecoregion such as the Apache Highlands is the fundamental challenge of conservation in the rapidly growing southwestern U.S. and northwestern Mexico.

Land management forms one major influence on current patterns of biodiversity and threats to it (Table 1). All of the major mountain ranges in the U.S. portion of the ecoregion are managed by the U.S. Forest Service or Bureau of Land Management, and thus are largely protected from permanent development. This contrasts with our grassland basins, which are



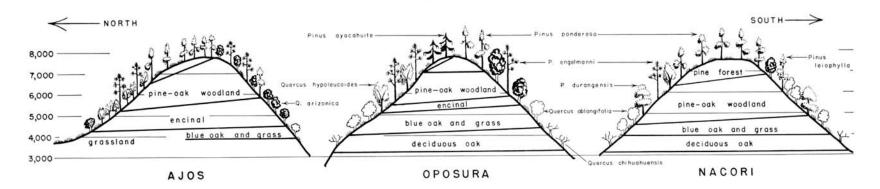
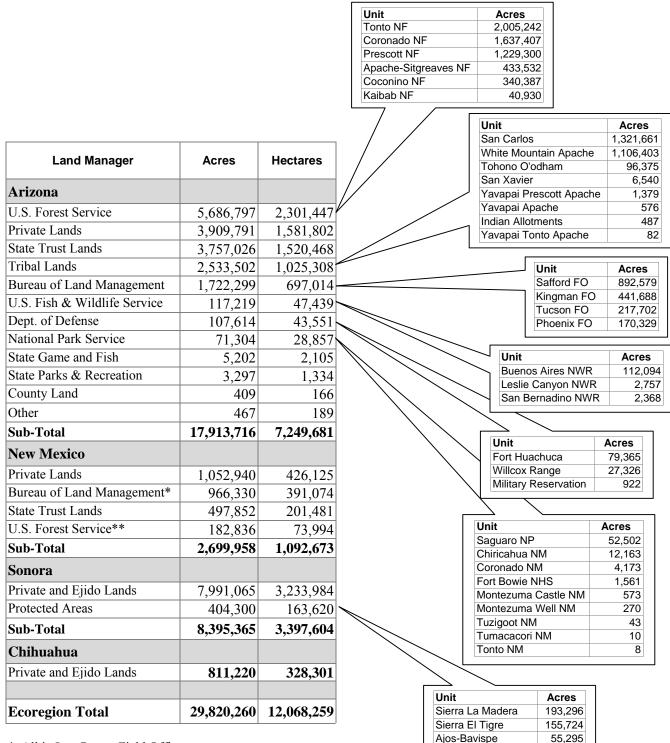


Figure 2. Sequence of montane vegetation communities with altitude and latitude. The White Mountains, just to the north of the Apache Highlands, are close to the Rocky Mountain flora and fauna. The Sierra Nacori, just south of the Apache Highlands, represents the full expression of the Sierra Madre communities (from Marshall 1957, figure copyrighted by the Cooper Ornithological Society, reprinted with permission).

Table 1. Land management status in the Apache Highlands.



* All in Las Cruces Field Office

**All in Coronado National Forest

comprised mainly of private and state trust lands. Grasslands have experienced and continue to undergo rapid change. Gori and Enquist (2003) documented a substantial decline in the area of grasslands throughout the Apache Highlands; 37% of historic grasslands were found to have undergone a permanent cover-type conversion to shrublands and an additional 32% had a level of shrub encroachment that, without grazing rest and re-introduction of fire, would be converted to shrubland in the near future.

By virtue of their position on the landscape – covering the large valleys where the climate is suitable for human habitation – grasslands are now subject to economic and demographic forces causing a wave of land conversion as traditional land uses, such as ranching and agriculture, give way to new subdivisions for growing communities. Prescott, Tucson, Sierra Vista, Nogales, and Douglas are all experiencing population growth rates at or exceeding three times the U.S. national average. This expansion, occurring at the margins of these communities in what recently was rural, mostly unfragmented land, presents a challenge on two fronts.

First, increasing the degree of fragmentation of the landscape with roads and subdivisions makes conservation increasingly more challenging and costly, and it raises the prospect of additional species requiring protection under the Endangered Species Act. Precluding species from reaching such low population levels as to warrant listing as endangered or threatened should be a high priority for communities and conservationists, alike, if we are to pass on to future generations the lifestyle and natural heritage that has made the sky island region such a special place.

Second, while the Apache Highlands covers approximately 25% of Arizona, it contains 32% of the state's perennial stream systems. Arizona's freshwater systems, including rivers, streams, creeks, ciénegas, other wetland types, and their associated riparian habitats, support a disproportionately high number of species relative to their total extent throughout the state. In addition, the riparian communities along these streams provide migratory birds and pollinating insects and bats with critical trans-hemispheric travel corridors.

It is difficult to overstate the importance of Arizona's freshwater systems. The status of these resources – their quantity, quality, distribution, and the biological diversity they harbor - is the single most important issue to both the sustainability of biological diversity and human communities in Arizona. Water resources in many of the sub-basins of the Gila River watershed, including the San Pedro, Verde, and Santa Cruz, are already over-allocated such that conflicts are increasing between human uses and maintenance of biological diversity. Without better, proactive land and water management planning we will not accommodate rapidly increasing population growth without serious consequences to the quality of life, including the rich biological heritage we have inherited.

Use of Ecoregional Assessments

This study is meant to inform proactive efforts to shape the future of our region. We integrated the use of a sophisticated new assessment tool – SITES – that enables rapid selection of conservation areas with boundaries that account for both biological values and social constraints. This tool, described in Chapter 6, makes the tradeoffs explicit in ways that can be adjusted repeatedly in pursuit of an optimum solution. In performing analyses this way we have created a baseline that can be refined as new data become available regarding changes across the landscape that affect land use and conservation needs.

Perhaps a testament to the way communities value the biological heritage of this region is simply the number of active conservation efforts already ongoing. Pima County has shepherded

its award-winning Sonoran Desert Conservation Plan to its final stages and will hold a bond election in May of 2004 to develop the necessary funding. The Upper San Pedro Partnership, composed of many federal, state, municipal and private entities, is working to solve the water deficit facing the San Pedro River in Arizona. Just across the border in Sonora, IMADES is working with landowners in the Mexican portion of the San Pedro River basin to restore grasslands and riparian areas. In the same area, the Mexican National Agency for Environment and Natural Resources (SEMARNAP in Spanish) is conducting sustainable development projects with local residents. The Malpai Borderlands Group has implemented the best example of a multi-partner science-based adaptive management plan for a large grassland, desert and forested landscape. And the Sonoita Valley Partnership is working with the Bureau of Land Management to develop a similar approach for the Las Ciénegas Conservation Area in the Empire Valley. Numerous groups, such as the Sky Island Alliance, are working to restore important habitats on private and public lands or to conduct land and species inventories to better inform public planning processes.

Proactive conservation efforts need to be replicated throughout the ecoregion before issues reach crisis proportions, at which time it will be far more costly to develop effective solutions. Such efforts will not only require the best available scientific information as presented here but also commitments by community leaders to engage the public in a focused dialogue about balancing future growth with conservation of the natural heritage we have inherited.

Outreach, Coordination and Engagement with Partners

The initial exercise of compiling and analyzing data for the Apache Highlands Ecoregion involved scientists, land managers, and other technical experts familiar with the Ecoregion's landscapes. To help ensure broad understanding of the effort by both those we had hoped to engage on the technical issues as well as others interested in the process, The Nature Conservancy developed and carried out an outreach program over an 18-month period to a broad suite of interests within and beyond the Ecoregion.

The purpose of this effort was to build an understanding of the project's goals, the scientific foundation underlying the project, the various project steps; to illustrate how the results might be used in a variety of local and regional conservation or other land planning/management efforts; and to garner support for participation by various agencies, institutions, and individuals. Over this period we took the opportunity to introduce the project at numerous meetings throughout the Ecoregion. In some cases special meetings were called. In many cases we took advantage of other gatherings to inform and update different audiences, with special attention given to public land managers, non-governmental organizations, Tribal and community leaders.

As detailed in the acknowledgements, this wide array of partners was then engaged as resources to develop and strengthen the plan. They helped identify conservation targets and provided technical data and advice on species, vegetation communities, geology, threats, and modes of analysis. Staff from other offices of The Nature Conservancy shared planning expertise and helped coordinate this effort with those for adjacent ecoregions. Key partners reviewed the draft maps and reports and greatly improved them with their comments.

Outreach and Coordination Efforts.

Below is a partial accounting of our outreach efforts during this project.

- Tonto National Forest, Forest Leadership Team Meeting, Mesa, AZ, May 2001. Audience: resource managers, forest leadership.
- Prescott National Forest, Forest Leadership Team Meeting, Prescott, AZ, June 2001. Audience: resource managers, forest leadership.
- Joint Coconino and Kaibab National Forest, Forest Leadership Team Meeting, Flagstaff, AZ, June 2001. Audience: resource managers, forest leadership.
- Coronado National Forest, Forest Leadership Team Meeting, Tucson, AZ, August 2001. Audience: resource managers, forest leadership.
- Natural Resources Conservation Service, Tucson Resource Support Office, August 2001. Audience: range management specialists.
- The Nature Conservancy, Tucson Field Office, August 2001. Audience: agency resource managers, university staff, conservation groups, interested individuals.
- Phelps Dodge Corporation, Phoenix, AZ, October 2001. Audience: Corporate heads of natural resource management.
- White Mountain Apache Tribe, Wildlife & Outdoor Recreation Division, November 2001. Audience: Wildlife Program Managers and technical staff.
- USDA Agricultural Research Station, Tucson, AZ, November 2001. Audience: agency researchers.
- U.S. Bureau of Land Management, Tucson, AZ, December 2001. Audience: State leadership.
- U.S. Fish & Wildlife Service, Phoenix, AZ, March 2002. Audience: State leadership and biologists.
- 4th Conference on Research and Resource Management in the Southwestern Deserts: Meeting Resource Management Information Needs. Tucson, AZ, May 2002. Audience: State, Federal, Tribal, and Private natural resource managers and biologists.
- All-Bird Conference, Phoenix, AZ, September 2002. Audience: State, Federal, Tribal, and Private biologists and planners involved with developing Bird Conservation Plans.
- U.S. Forest Service Region 3 Forest Planners Meeting, Tucson, AZ, November 2002. Audience: Forest Planners, NEPA, and Resource staff.

2. Biodiversity Conservation Targets

The ultimate goal of this project is to maintain the native biodiversity of the Apache Highlands. For this study we consider biodiversity as: *the natural variety and variability among living organisms, the ecological complexes in which they naturally occur, and the ways in which they interact with each other and the natural environment* (Redford and Richter 1999). We used the key components of biodiversity – variety, variability, ecological complexes, and interaction – in identifying the basic unit for this analysis, the conservation target.

Conservation targets are the basic unit of analysis for this study. To determine the places and priorities for protecting biodiversity across a landscape as large as the Apache Highlands, the ideal approach would be to consider the needs of all native species. Despite the steady accumulation of biological knowledge and recent advances in computational ability, that ideal remains far out of reach. Instead, we focused on a much smaller but carefully-selected set of conservation targets – species, native vegetation communities, and ecological systems – to represent the full suite of biological diversity within the ecoregion.

Our selection was based on the Coarse Filter/Fine Filter approach to conservation planning (Groves et al. 2002). We assume that protection for plant communities and ecological systems serves as a coarse filter to capture most of the biological diversity present, while the fine filter is the deliberate choice of species with distributions that might otherwise fall through the gaps or which have particular characteristics which would not otherwise be protected.

Coarse-filter conservation targets

The Coarse Filter is comprised of terrestrial and aquatic ecological systems. These are assemblages of plant communities or aquatic systems found in recurring patterns across the landscape. We assumed that because ecological systems occur at broader scales than individual species they also capture abiotic components that support biodiversity and ecological processes (e.g., soil types, microclimates)(Poiani et al. 2000). Thus, they were used to represent the vast

majority of species in the ecoregion from common plants to insects to soil microbes. We also assumed that for a community occurrence to persist over long time frames it must be large enough to sustain, absorb, and buffer natural disturbances such as fire, flood, and insect outbreaks, as part of a dynamic landscape mosaic (Anderson et al. 1999). We chose coarse-filter targets representing the full range of spatial scales from small patch vegetation communities found in ciénegas to large matrix systems like Chihuahuan desert scrub.

This coarse-filter approach requires

Terrestrial Ecological Systems

- 1. Share similar ecological processes (e.g. fire, flooding), substrates (e.g. shallow soils, limestone bedrock), and/or environmental gradients (e.g. local climate, hydrology).
- Spatial and temporal criteria influence the grouping of communities and habitats. Spatial aggregations are intermediate in scale (10 ha – 100,000 ha), persisting for at least 50-100 years.

development and refinement of classifications for terrestrial and freshwater ecological systems. In developing these classifications, we addressed the conceptual and spatial scales of the resulting ecological systems so that they would be most useful for conservation action (e.g., mapping, land management, monitoring).

All mapped native vegetation community types were grouped to define ecological systems with a modified biotic communities classification similar to that mapped by Brown and Lowe (1980). This classification includes explicit assumptions about the composition and structure of ecosystems, and about key ecological processes that operate on them. This grouping was chosen for the finest resolution of data available for vegetation community types across the whole region.

Coarse-filter targets were identified by using existing maps of vegetation communities, from the GAP program for the U.S. portions and the Forest Inventory 2000 for the Mexico portions (Halvorson et al. 2002, Palacio Prieto et al. 2000, Velázquez et al. 2001). We regrouped vegetation communities from each state into the single classification system (Appendix 1) and reconciled border differences.

Existing knowledge of the characteristic spatial pattern, environmental setting, and driving ecological processes for plant associations formed the basis for defining terrestrial ecological systems. While dominant vegetation is commonly used to name these systems, they represent an integration of vegetation, environment, and disturbance regimes. Examples of Apache Highlands terrestrial ecological systems include Pinyon-Juniper Woodland, and Madrean Encinal.

We augmented the existing vegetation data with original data collection for grasslands, using condition classes for the grasslands as separate targets (Gori and Enquist 2003). We also collated data from many sources for the location of extant ciénegas (Weinstein 2002a).

Ecological systems were categorized by their typical spatial expression in the Ecoregion (Table 2) and global distribution pattern (Table 5) to ensure that records were captured based on both qualitative and quantitative characteristics and to ensure that evaluations of biodiversity were based on criteria other than global rarity ranks (e.g., distribution).

All 26 of the native terrestrial ecological systems identified as occurring in the Apache Highlands ecoregion were considered as conservation targets in the analysis (Appendix 9).

This classification provided the basis for biophysical modeling (Chapter 7) and for integrating all mapped information on the occurrence of terrestrial ecological systems (Figure 3). Among the major ecological systems, Apachean Shrubland and Chihuahuan Desert Scrub combined have the highest relative distribution (27%) within the Apache Highlands, followed by Pinyon Juniper Woodland (12%), Apachean Grassland Condition Class B and Madrean Encinal each at (11%), and Interior Chaparral (8%). Other systems each have less than 6% cover within the ecoregion.

Fine-filter conservation targets

Individual species comprise fine filter targets, and we worked with taxonomic experts to choose 223 species or subspecies of amphibians, birds, fish, mammals, reptiles, invertebrates, and vascular plants (Appendix 9). For these, we chose imperiled, endemic, or keystone species, or those which are limited by area, dispersal, resources, or ecological processes (Groves et al. 2002).

Part of our selection was based on the principle that some species have particular habitat needs that may not be met by the coarse-filter approach without special consideration, such as the barking frog (*Eleutherodactylus augusti*) which depends on deeply-fissured limestone or rhyolite outcrops in this region (Bezy et al. 1966, Goldberg and Schwalbe 2000). We also chose species which may be so rare that every population needs to be accounted for in conservation

Table 2. Typical spatial patterns for natural vegetation communities used to define
ecological systems ¹ .

Spatial Pattern	Characteristics
Matrix	Vegetation communities form extensive and contiguous cover 2,000 to 500,000 ha in size. Occur on Ecoregion's most extensive landforms and typically have wide ecological tolerances; aggregate of all matrix communities covers 70-80% of Ecoregion; often influenced by large-scale processes (<i>e.g.</i> , climate patterns). <i>Example</i> : Chihuahuan desert scrub.
Large Patch	Vegetation communities with interrupted cover ranging in size from 50 to 2,000 ha. Aggregate of all large patch communities may cover as much as 20% of the Ecoregion. <i>Examples:</i> montane mixed conifer forest, playa.
Small Patch	Vegetation communities that form small, discrete areas of cover one to 50 ha in size. Occur in very specific ecological settings, such as on specialized landform types or in unusual microhabitats. May contain disproportionately large percentage of Ecoregion's total flora, and also support a specific and restricted set of specialized fauna. <i>Examples:</i> ciénega, montane grassland.
Linear	Communities occur as linear strips. Often represent ecotone between terrestrial and aquatic systems. Aggregate of all linear communities covers only a small percentage of the natural vegetation of the Ecoregion. Local scale processes, such river flow regimes, strongly influence community structure and function, leaving communities highly vulnerable to alterations in the surrounding land- and water-scape. <i>Examples:</i> montane riparian woodland and shrubland, desert wash.

¹ spatial pattern characteristics from Anderson *et al.* 1999.

planning, such as the Fish Creek fleabane (*Erigeron piscaticus*) which has two known populations worldwide (AGFD 1994a).

We used the Natural Heritage Program ranking system to assist in selecting fine filter targets. That system describes species' rarity with a five-category ranking, whereby the rarest species get a G1 (Global 1) rank and the most common are ranked G5 (Tables 3, 4). Global ranks were also used in setting conservation goals for species. Complex ranks such as G2G3 were conservatively treated as the rarest category (thus G2G3 would be considered a G2; see Appendix 2). Target species were also classified as endemic, limited, disjunct, widespread, or peripheral, relative to the Apache Highlands ecoregion (Table 5, Appendix 9). This allowed consideration of distribution in target selection and the setting of conservation goals.

We selected most of the viable imperiled, threatened, and endangered species in the ecoregion, including: all species with a global rank of G1 or G2, most species listed or proposed for listing under the U.S. Endangered Species Act, and most species listed as endangered (Peligro de Extincion) under the Mexican Endangered Species List (NOM-059-ECOL-1994).

Table 3. Global Priority Ranking Definitions. Priority ranking (1 to 5) based on the number of occurrences throughout the entire range of the element (from Arizona Game and Fish Department Heritage Data Management System, 1/12/94).

Global Rank G1	State Rank S1	Very Rare: 1 to 5 occurrences or very few individuals or acres.
G2	S2	Rare: 6 to 20 occurrences or few individuals or acres
G3	S 3	Uncommon or Restricted: 21 to 100 occurrences, rather rare throughout a fairly wide range, or fairly common in a rather restricted range.
	S3S4	Fairly Common: 51 to 100 occurrences and found over a rather wide range within the State.
G4	S4	Apparently Secure: more than 100 occurrences, though it could be quite rare in some parts of its range.
G5	S5	Demonstrably Secure: more than 100 occurrences.
GU		Unranked.

We also selected other species of concern which are not included under the above categories, which may not be captured by system-level targets, and which have ecological characteristics of concern. These include: wide-ranging species which depend on very large areas (e.g., pronghorn), narrowly endemic species that have apparently healthy populations but which only occur at one or a few sites (e.g., Wet Canyon talussnail), keystone species whose impact on a community is disproportionately large for their abundance (e.g., prairie dog), extirpated species for which reintroduction has a high probability of success (e.g., prairie dog), and indicators of trophic integrity (e.g., river otter). We also chose a few species which serve as good surrogates for particular natural community types and for which there is better data for the species than for the community type (e.g., common black-hawk for riparian areas in Mexico).

Taxon	Total	G1 (rarest)	G2	G3	G4	G5 (most common)	GU (unranked)
Amphibian	12	2	0	4	2	3	1
Bird	24	1	3	6	8	6	0
Fish	21	3	7	7	3	1	0
Mammal	28	3	0	6	9	10	0
Reptile	14	3	0	5	4	2	0
Invertebrate	29	17	8	2	0	0	2
Vascular plant	95	27	49	17	2	0	0
Total	223	56	67	47	28	22	3

 Table 4. Conservation targets for the Apache Highlands Ecoregion by taxonomic group and global rank.

Distribution	Characteristics
Restricted/ Endemic	Species or vegetation community occurs primarily in one Ecoregion: it is either entirely endemic to the Ecoregion or has more than 80% of its range within Ecoregion.
Limited	Species or vegetation community occurs in the Ecoregion, but also within a few other adjacent Ecoregions (<i>i.e.</i> , its core range is in one or two Ecoregions, yet it may be found in several other Ecoregions).
Widespread	Species or vegetation community is distributed widely in several to many Ecoregions, and is distributed relatively equally among Ecoregions. Widespread does not necessarily mean "common." For example, some wetland types are distributed widely, although total acreage is small and the occurrences are widely separated.
Disjunct	Species or vegetation community occurs in the Ecoregion as a disjunct from the core of its distribution (less than 10% of its total distribution is in Ecoregion), and is more commonly found in other Ecoregions. Disjunct occurrences of communities reflect similarly disjunct occurrences of key environmental factors or ecological processes, and these occurrences may represent variation in composition, structure, and potential for evolutionary divergence.
Peripheral	Species or vegetation community is more commonly found in other adjacent Ecoregions (less than 10% of its total distribution is in the ecoregion of interest). Peripheral occurrences may or may not represent significant variation relative to occurrences in adjacent ecoregions. Goals for peripheral communities should account for the fact that most of their conservation will take place in other ecoregions. Opportunistic capture of these types often may be sufficient. Selection of examples for conservation should be informed by consideration of how they compare in size, quality, and variation with those in the adjacent or other ecoregions.

Table 5. Global Distribution Characteristics for Conservation Targets¹.

¹ distribution characteristics from Anderson et al. 1999.

Several large carnivores native to this region were not chosen as targets, despite their high profile in the conservation community. Mountain lions (*Felis concolor*) are habitat generalists with apparently secure populations in this region. They have general needs for habitat connectivity, but it remains unclear if those connections require specific landscape characteristics beyond an absence of physical barriers (Logan and Sweanor 2001). The Mexican wolf (*Canis lupus baileyi*) was extirpated from this region and has recently been reintroduced in the adjacent Arizona-New Mexico Mountains ecoregion. It is a habitat generalist which once ranged throughout the ecoregion, and its successful recovery depends more on human attitudes than on any land tenure changes which might result from this conservation analysis. The grizzly bear (*Ursus arctos*) historically ranged throughout the ecoregion, but was extirpated in 1935 (Hoffmeister 1986). Another generalist, its recovery will depend on changes in human attitude and a reintroduction program, neither of which seem likely in the foreseeable future.

Comparing our target species with those of several management agencies shows substantial overlap: our targets include 142 (72%) of the sensitive species considered by the U.S. Forest Service for forests in this region (Table 6), and 34 (51%) of the sensitive species for the Arizona Bureau of Land Management districts in this region (Table 7). With these high levels of overlap, this ecoregional analysis should provide a useful context for prioritizing agency protection efforts. **Table 6. Overlap with USFS sensitive species.** Comparison of USFS Southwestern Region Sensitive Species list (7/1999 draft) to Apache Highlands target list (8/2001 draft), using only those species shown on USFS lists as found on forests in the Apache Highlands (Coronado, Coconino, Tonto, Prescott, Kaibab, Apache-Sitgreaves).

	ON Apache Highlands list and USFS		
AZ plants	63	49	112
invertebrates	21	0	20
birds	5	2	7
amphibians	5	1	6
fish	3	0	2
mammals	4	3	7
reptiles	6	0	6
ESA listed	35	2**	37
TOTALS	142	55	197

* Two totals do not add up due to species on Apache Highlands list and USFS which were not listed as in Apache Highlands forests.

** Mexican gray wolf, desert tortoise

Table 7. Overlap with BLM sensitive species. Comparison of Arizona BLM Sensitive Species list (10/2000) to Apache Highlands target list (8/2001 draft), using only those species shown on BLM lists as on districts in the Apache Highlands (Kingman, Phoenix, Safford, Tucson).

		OFF Apache Highlands list but on BLM	
plants	13	18	31
invertebrates	2	6	8
birds	1	3	4
fish	4	1	5
mammals	11	2	13
reptiles	3	3	6
TOTALS	34	33	67

Aquatic conservation targets

In this relatively arid region where water is key to both human and wild communities, aquatic species have generally suffered the greatest habitat losses. We addressed their conservation by several different means.

To insure the protection of whole aquatic communities, we invested significant efforts in improving our mapped coverage of perennial streams, riparian woodlands, and ciénegas (valleybottom wetlands; Weinstein 2002a). These involved combining state and federal map sources with scientific literature and expert interviews.

Ciénegas were of particular concern, being a wetland community type important to fish and invertebrate diversity. Approximately one-third of native fish species and subspecies in the arid southwestern U.S. are restricted to springs and ciénegas (Meffe 1989). A variety of invertebrates in the ecoregion are restricted to ciénegas, including the Sunrise skipper, (Adopaeoides prittwitzi) (Bailowitz and Brock 1991). Some snails are endemic to one or a few nearby ciénegas, such as the Page springsnail (*Pyrgulopsis morrisoni*) which is found only in a complex of six ciénegas near the town of Page Springs, Arizona (Landye 1981, USFWS 1999). Ciénegas also host several plants with very limited distributions, such as the Canelo Hills ladies tresses (*Spiranthes delitescens*)(AGFD 2000). The Apache Highlands ecoregion includes the area of greatest known past and present abundance of ciénegas, but they "have been reduced in recent times from a formerly widespread distribution to small, scattered remnants" (Hendrickson and Minckley 1984).

We also identified playas (seasonally-filled valley-bottom lakes) as a community target on the basis of their unique biotic assemblages (warm-temperate interior strand; Minckley and Brown 1994:265). Playas are also significant as they increase the distribution and extent of surface water on a seasonal basis, serving an important role for migratory waterfowl, wading birds such as the sandhill crane (*Grus canadensis*) and other wildlife (AGFD 1997a, 1997b).

In addition, we chose a suite of 47 aquatic target species, including plants, beetles, snails, frogs, mammals, and most fish native to the ecoregion (Table 8). Among these are species with particular stream habitat requirements ranging from tiny mountain streams to large rivers, along with some that depend on ciénegas, permanent springs, or permanent pools in otherwise ephemeral streams.

For the stream-dwelling fish targets, we enhanced the available data by integrating existing point localities for fish specimens and expert input on fish distributions with our GIS coverage of perennial stream segments. Specifically, point localities were examined to determine the approximate stream reaches in which individual fish species are known or believed to occur.

We acquired digitized point localities from the Arizona Game & Fish Department's Heritage Data Management System and a database compiled by the late Dr. Wendell Minckley of ichthyology specimens (Fagan et al. 2002). For the initial attribution we used only recent (1975 or later) records. We used perennial stream segments from an Arizona Land Resource Information System digital file ("HYDRO") and a stream file from Mexico.

Using ArcView 3.3 (Environmental Systems Research Institute), we attributed each perennial stream segment with each native fish species and the total number of species found there, based on proximity of each point (<1 mile from the stream segment) and the stream name listed in each point's locality data field. For the initial attribution, all stream segments with the same name (e.g., East Verde River) were combined and given the same species attributions. Where we could identify breaks in stream continuity with biological significance (e.g., ephemeral stream reaches, dams), attribution for a given species stopped at the break and only resumed on the next segment if there was an additional record adjacent to that segment.

The process of attributing lines from points involved making assumptions to interpolate distribution between and beyond points. This created a risk of overstating current distribution due to variations in stream habitat between headwaters and the low-elevation big rivers. It also disregarded varying exotic species presence and other human influences.

To address these issues, we got review by agency and academic biologists to refine and validate the resulting map, with particular attention to which streams still have which species, and where each species starts and ends within a given stream.

Linear stream segments were thus attributed with each native fish species present (Figure 4). The resultant spatial data set enabled development of conservation goals for fish that better reflect the actual habitat occupied by each species.

Determining viability

In gathering and using data for this analysis, we used several criteria of population viability for our conservation targets, incorporating measures of size, condition and landscape context. The goal was to focus our selection of conservation areas on those populations expected to remain viable for at least the next 100 years. Marginally viable occurrences of some targets were almost certainly captured in some portfolio areas where the focus was on other targets, but the intent was to identify intact, functional, viable areas for conservation. For this purpose, we considered a functional conservation area as "a geographic domain that maintains focal ecosystems, species, and supporting ecological processes within their natural ranges of variability" (Poiani et al. 2000).

We used three measures to assess viability. To determine the landscape context for potential conservation areas, we used road density as a measure of fragmentation and human disturbance. We compiled the best available road data for the ecoregion, and classified the type and density of roads into a "cost" surface that was integrated into our analyses (Chapter 6).

Where they existed, we used the element occurrence ranks from the Arizona and New Mexico Natural Heritage Programs to determine the condition of localities of target species. Occurrences with ranks of "poor" ("D") were considered not viable and dropped from consideration. There were no ranks available for ecological system targets.

We consulted experts about the viability of some species' populations, and used both experts and available literature to evaluate occurrences of vegetation communities. For grassland communities, in particular, we conducted extensive field mapping, expert interviews and quantitative sampling in the field to verify results (Chapter 3). For ciénegas we compiled an expert-verified GIS data set that focused on capturing all extant, viable ciénega systems remaining in the ecoregion (Weinstein 2002a).

We also used minimum size criteria for ecological system targets to maintain minimum dynamic areas where natural disturbance regimes and metapopulation dynamics can be maintained (Wilcox 1980) and to minimize capture of system occurrences with questionable viability. We examined frequency distributions for the current size of all ecological system types and compared them to available data on historical spatial patterns. Minimum dynamic areas were set separately for each target and were distributed within each of three stratification units in an attempt to maintain viability of those targets across their current distribution (Chapter 4).

Taxonomic group	Scientific name	English common name	Spanish common name
Amphibian	Ambystoma rosaceum		Salamandra
Amphibian	Ambystoma tigrinum stebbinsi	Sonoran tiger salamander	Salamandra tigre
		Plains leopard frog	
Amphibian	Rana chiricahuensis	Chiricahua leopard frog	Rana leopardo Chiricahua
Amphibian	Rana pipiens *	Northern leopard frog	
Amphibian	Rana subaquavocalis	Ramsey Canyon leopard frog	
Amphibian	Rana tarahumarae	Tarahumara frog	Rana de Tarahumara
Amphibian	Rana yavapaiensis	Lowland leopard frog	Rana de Yavapai
Reptile	Thamnophis eques megalops	Mexican garter snake	
Mammal	Lontra canadensis sonora	Southwestern river otter	
Mammal	Lontra longicaudis		Nutria neotropical
Fish	Agosia chrysogaster	Longfin dace	Charalito aleta larga
Fish	Campostoma ornatum	Mexican stoneroller	Rodapiedra mexicana
Fish	Catostomus bernardini	Yaqui sucker	Matalote yaqui
Fish			
Fish	Catostomus clarki	Desert sucker	Matalote del desierto Matalote sonorense
-	Catostomus insignis	Sonora sucker	
Fish Fish	Catostomus wigginsii	Poputiful obinor	Matalote opata
-	Cyprinella formosa	Beautiful shiner	Sardinita hermosa
Fish	Cyprinodon macularius	Desert pupfish	Pupo del desierto
Fish	Gila ditaenia	Sonora chub	Charalito de Concepcion
Fish	Gila eremica	Desert chub	Charalito desierto
Fish	Gila intermedia	Gila chub	Charal de Gila
Fish	Gila purpurea	Yaqui chub	Charalito Yaqui
Fish	Gila robusta	Roundtail chub	
Fish	Ictalurus pricei	Yaqui catfish	Bagre Yaqui
Fish	Meda fulgida	Spikedace	
Fish	Oncorhynchus apache	Apache (Arizona) trout	
Fish	Poeciliopsis occidentalis occidentalis	Gila topminnow	Charalito de Sonora
Fish	Poeciliopsis occidentalis sonoriensis	Yaqui topminnow	
Fish	Rhinichthys osculus	Speckled dace	
Fish	Tiaroga cobitis	Loach minnow	
Fish	Xyrauchen texanus	Razorback sucker	
Invertebrate	Abedus herberti	Giant water bug	
Invertebrate	Anodonta californiensis	California floater	
Invertebrate	Cylloepus parkeri	Parker's cylloepus riffle beetle	
Invertebrate	Heterelmis stephani	Stephan's heterelmis riffle beetle	
Invertebrate	Metrichia volada	Page Spring micro caddisfly	
Invertebrate	Psephenus arizonensis	Arizona water penny beetle	
Invertebrate	Pyrgulopsis bernardina	San Bernardino springsnail	
Invertebrate	Pyrgulopsis glandulosa	Verde Rim springsnail	
Invertebrate	Pyrgulopsis montezumensis	Montezuma Well springsnail	
Invertebrate	Pyrgulopsis morrisoni	Page springsnail	
Invertebrate	Pyrgulopsis simplex	Fossil springsnail	
Invertebrate	Pyrgulopsis sola	Brown springsnail	
Invertebrate	Pyrgulopsis thompsoni	Huachuca springsnail	
Vascular plant	Carex ultra	Arizona giant sedge	
Vascular plant	Lilaeopsis schaffneriana var. recurva	Huachuca water umbel	

Table 8. Aquatic target species in the Apache Highlands.

* Occurrence records of *Rana pipiens* from Mexico are assumed to be either *R. chiricahuensis* or *R. yavapaiensis. Rana pipiens* was split into several additional species and is no longer thought to exist in Mexico.

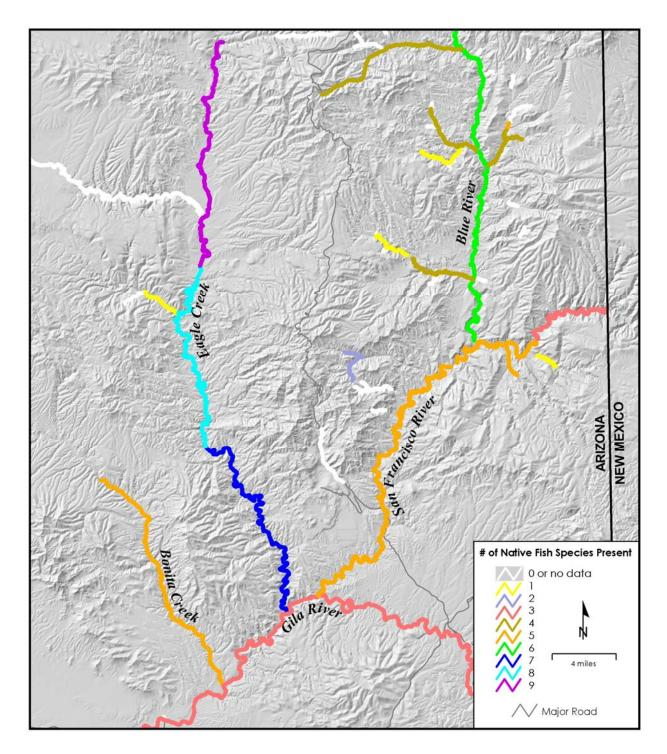


Figure 4. Native Fish Species in Eagle Creek and Blue River. Species richness shown is a composite of separate mappings of all native fish distributions, derived from perennial stream maps, fish specimen records, and scientific literature. Similar mapping was done for all perennial streams in the Apache Highlands.

THIS PAGE INTENTIONALLY LEFT BLANK.

3. Grassland Assessment

Grasslands of the Apache Highlands have undergone dramatic vegetation changes over the last 130 years, including encroachment by shrubs, loss of perennial grass cover, and spread of non-native species.

These changes have affected a variety of animal species in addition to the plant communities. While not all animals associated with grasslands are strictly dependent on natural conditions, at least 23 native species of mammals and birds have been extirpated from grasslands in the Southwest or have experienced significant range reductions (Brown and Davis 1995).

Changes in grassland composition and structure have not occurred uniformly across the region, and their extent and distribution are poorly understood at a regional scale. Moreover, these changes are dynamic and ongoing. As part of this ecoregional analysis, we conducted a study to assess and characterize the extent of vegetation changes to grasslands and to identify the best remaining native and restorable grasslands for conservation planning and ecological management purposes (Gori and Enquist 2003).

We used an expert-based approach, interviewing 24 range management specialists from the Forest Service (USFS), Natural Resources Conservation Service, Bureau of Land Management (BLM), University of Arizona, Arizona State Land Department, The Nature Conservancy, New Mexico Natural Heritage Program, Instituto del Medio Ambiente y el Desarrollo Sustentable del Estado de Sonora (IMADES), and Instituto Naciónal de Investigaciónes Forestales, Agricolas y Pecuarias (INIFAP). Expert input was verified and corrected where necessary through extensive field reconnaissance and quantitative vegetation sampling at random sampling points.

Six primary grassland condition types were identified through the course of this study: native grassland with low shrub cover (Type A); shrub-encroached native grassland with restoration potential using prescribed fire (Type B); sacaton riparian grassland (Type C); non-native grassland with low shrub cover (Type D); shrub-encroached non-native grassland (Type E); and former grassland that has undergone a type conversion to shrubland (Type F). Experts identified 13,115,000 acres (5,310,000 ha) in the U.S. and Mexico as current or former grassland; we assume that this represents the historic distribution/extent of grasslands. Most current and former grasslands, 10,724,000 acres (4,342,000 ha), occur in the U.S. portion of the study area.

Vegetation change in grasslands has been extensive and dramatic (Table 9). Native grasslands with low shrub cover now cover only 2 million acres or 15% of historic grassland. Roughly three-quarters of this high-quality native grassland, or 1.4 million acres, occurs in the U.S. Shrub encroachment has occurred on over 9.2 million acres or 71% of historic grasslands. Approximately 3.8 million acres (29%) of this is restorable back to native grassland using grazing rest and prescribed burns. However, shrub cover has exceeded a threshold producing a type conversion from grassland to shrubland on over 4.1 million acres (31%).

In the U.S., shrub encroachment has been more extensive and severe, affecting over 84% of historic U.S. grasslands. Shrub-invaded native grasslands with restoration potential make up approximately 3.5 million acres (33%) of this total, while type conversion to shrubland has occurred on approximately 3.8 million acres (36%). Thus, the opportunity for restoration of shrub-invaded native grassland using prescribed fire is substantial in the U.S. and time-sensitive, considering the amount of grassland that has already been converted to shrubland.

The opportunities for grassland restoration are also significant in Mexico. Shrub-invaded native grasslands with restoration potential occur on about 351,000 acres, 31% of current and former grasslands there.

The spread of non-native perennial grasses within grasslands has also been significant. Lehmann lovegrass (*Eragrostis lehmanniana*) and, to a lesser extent, Boer lovegrass (*Eragrostis curvula*), are now common or dominant on more than 1.4 million acres. Restricted to

Grassland Type	U.S. Acres	MX Acres	U.SMX Acres	% All Grasslands*	
Native (A, A&D)	1,472,056	547,046	2,019,098	15.4	
Native with Restoration Potential (A&B, B)	3,478,246	350,702	3,828,948	29.2	
Non-Native (D, E)	1,469,319	0	1,469,319	11.2	
Riparian (C)	45,735	7,239	52,974	0.4	
Former Grassland (F)	3,837,691	215,635	4,053,326	30.9	
Unknown (UNK)	381,386	1,270,018	1,651,404	12.6	

 Table 9. Extent, in acres, and percent abundance of grassland types in U.S. and Mexico (Gori and Enquist 2003).

* Value represents the proportion of the total grassland acreage (13,114,857) for each U.S.-MX grassland type.

southeastern Arizona where the two species were originally introduced, non-native grasslands comprise 23% of current U.S. grasslands.

Although high-quality native grasslands are more abundant in overall acreage in the U.S., these grasslands (types A, A&D) are proportionately 3.6 times more common in Mexico (57% in Mexico vs. 14% in the U.S., excluding unknown grasslands from the analysis) and sacaton riparian grasslands are 1.5 times more common in Mexico (0.6% vs. 0.4%).

In the U.S., most remaining native grasslands with low shrub cover are privately owned or are managed by the State Land Dept. (Table 10). Shrub-invaded native grasslands with restoration potential include 1.3 million acres of BLM and USFS land and 1.2 million acres of State lands.

Most native grasslands have no legal protective status which would prevent conversion or clearing of their natural land cover (Weinstein 2002b). In the Mexico portion of the ecoregion, essentially all remaining grasslands are on private land and have no permanent protection. In the U.S. portion, only 1.2% of native grasslands with low shrub cover are permanently protected from land cover conversion and have a mandated management plan to maintain them in a primarily natural state. In contrast, 59% of these grasslands have no protective status. Similarly, only 5% of restorable native grasslands in the U.S. are highly protected compared to 55% of these that have no protective status. Thus, in a region that is experiencing one of the highest rates of population growth in the U.S., native grasslands are extremely vulnerable to urban, suburban, and exurban development (Gorenflo 2003).

Restoration and maintenance of native grasslands can be achieved through a significant portion of the ecoregion but will require coordinated management of fire and grazing, along with protection from development.

Table 10. Grasslands and shrublands, in acres, by land manager in the U.S. portion of the	è
Ecoregion (Gori and Enquist 2003).	

Land Manager	Native, <10% Shrub Cover (A, A&D)	Non-Native (D, E)	Riparian Grassland (C)	Shrubland- Former Grassland (F)	Unknown Grassland	Native w/ Restoration Potential (B, A&B)
State Land	342,333 (23.3%)	456,718 (31.1%)	10,032 (21.9%)	1,289,518 (33.7%)	14,946 (3.9%)	1,171,278 (33.8%)
Private	549,055 (37.3%)	641,092 (43.6%)	26,680 (58.3%)	935,198 (24.5%)	92,074 (24.1%)	752,831 (21.7%)
USFS	137,823 (9.4%)	157,975 (10.8%)	149 (0.3%)	145,814 (3.8%)	17,164 (4.5%)	747,803 (21.6%)
BLM	112,591 (7.7%)	19,903 (1.4%)	1,199 (2.6%)	1,094,944 (28.6%)	104,002 (27.3%)	534,597 (15.4%)
Native Americans	212,427 (14.4%)			311,133 (8.1%)	141,989 (37.2%)	123,281 (3.6%)
Private NGO	102,780 (7.0%)	501 (0.0%)	4,056 (8.9%)	21,944 (0.6%)	11,206 (2.9%)	97,032 (2.8%)
USFWS	0 (0%)	95,844 (6.5%)	3,120 (6.8%)	6,076 (0.2%)		16,170 (0.5%)
Arizona State Parks	2,967 (0.2%)	2,657 (0.2%)	498 (1.1%)	672 (0.0%)		10,440 (0.3%)
USDOD	8,881 (0.6%)	48,849 (3.3%)		1,237 (0.0%)		622 (0.0%)
City of Tucson	0 (0%)	671 (0.0%)				5,769 (0.2%)
AGFD	614 (0%)	19 (0.0%)		429 (0.0%)		2,562 (0.1%)
U of A	0 (0%)	41,657 (2.8%)		1,570 (0.0%)		2,214 (0.1%)
Pima County	0 (0%)	434 (0.0%)		6,483 (0.2%)		2,038 (0.1%)
USNPS	1,485 (0.1%)	2,600 (0.2%)		7,034 (0.2%)		16 (0.0%)
N/A	0 (0%)	0 (0.0%)				154 (0.0%)
TOTAL	1,470,956	1,468,921	45,735	3,822,054	381,382	3,466,808

4. Conservation Goals

In this effort, we used explicit goals to direct conservation efforts for targeted species, communities, and systems. Goals provide the quantitative basis for identifying and prioritizing areas that contribute to the reserve network. Reserve design is appropriately dictated by target goals, thus creating a vision of landscape functionality at a regional scale. Establishing conservation goals is among the most difficult - and most important - scientific questions in biodiversity conservation (e.g., How much is enough? How many discrete populations and in what spatial distribution are needed for long-term viability?). Estimates made in various settings have reached different conclusions, but one review estimated that the land area needed to represent and protect most elements of biodiversity, including wide-ranging species, is about 50% (Soulé and Sanjayan 1998). These questions can't really be answered by theory, but require an empirical approach, target-by-target, and a commitment to monitoring and continual re-evaluation over the long-term (Noss 1996, Soulé and Sanjayan 1998).

Fine filter strategies emphasize recovery and evolutionary adaptation of individual species. In addition to species viability, coarse filter strategies emphasize the conservation of ecosystem services (e.g. air, water, nutrient cycling, etc.), perhaps better characterized as ecological integrity at an ecoregion scale (Pimentel et al. 2000). These differences may result in different approaches for setting conservation goals. While conservation goals for species correctly emphasize genetic fitness and the functional roles of species in ecosystems, coarse filter goals focus more strongly on representation of ecological variability and environmental gradients (Comer 2001).

For this effort, our goals were set based on current distributions of the targets. Ideally, our goals would be stated in terms of historical extent to better inform recovery efforts for those targets that have declined, but we lacked adequate data for most targets to approximate their historic distributions across the ecoregion.

To maintain consistency across boundaries, we set conservation goals using methods similar to those used for the Sonoran Desert Ecoregional Analysis (Marshall et al. 2000).

Stratification

The available data on species distributions were not evenly distributed. The commonlyrecognized history of more biological research in the U.S. portion has produced far more data in the U.S., despite the greater levels of species richness and endemism known to occur in the Mexican portion (Felger et al. 1997, MacArthur and Wilson 1967:116). In using program SITES (Chapter 6), we faced a serious risk of weighting the conservation portfolio in favor of U.S. areas due simply to lack of data from Mexico.

We also had to address the changes in a few vegetation communities distributed across the ecoregion, which were partially a result of grouping communities into coarse-scale ecological systems. For example, the Madrean oak-pine woodland has progressively fewer species of both oak and pine as one moves from south to north, forming different assemblages in each mountain range (Marshall 1957), and we wanted to capture places along that range of variation.

We also faced some large differences in land management history. The montane forests of northern Mexico have had little or no fire suppression, resulting in communities that probably have higher resilience and habitat diversity than those in the U.S. (Swetnam and Baisan 1996).

In making the final portfolio selection, we tried to ensure that conservation targets were captured in a distribution that approximates the current distribution of those species or

communities. To do this we divided the input data according to a stratification scheme, breaking the ecoregion into nearly equal thirds (Figure 5).

The northern 33% covered the area below the Mogollon Rim, and included about 27% of the species locality data. It was bounded on its south side by a line near the Gila River, taken from a U.S. Forest Service map of their section/subsection classifications (Cleland 1997, http://www.na.fs.fed.us/sustainability/nhfeu.htm). This Forest Service effort refines the more widely-used biotic community map of Brown and Lowe (1980). This stratification unit is mostly comprised of the Tonto Transition Section (Section 313C), along with small pieces of the Mojave Desert Section (322A), Sonoran Desert Section (322B), and White Mountain/San Francisco Peaks/Mogollon Rim Section (M313A).

The central 36%, incorporating the U.S. sky island region, was bounded on the south by the international boundary. It contained about 59% of the species data. This stratification unit is comprised almost entirely of the Basin & Range Section (Chihuahuan Semi-Desert) (321A), with a few small pieces of the Sonoran Desert Section (322B).

The southern 31% contains the sky islands of Mexico. Its southern boundary, the edge of the ecoregion, was dictated by the approximate edge of the continuous Sierra Madre ranges and, in the valleys, by the northern edge of the tropical deciduous forest. It included about 14% of the species data.

Species target goals

We used the global rarity ranks (G-rank) for most species to set their conservation goals, with higher goals for the rarest species (Table 11). For those species ranked G3 to G5, we developed their goals based on the G3 definition of "21 to 100 occurrences." Working from a conceptual goal of keeping species from becoming "rare" we set a numeric goal of 24 occurrences or 100% of the known populations, whichever is less (Marshall et al. 2000). The overall goal for each species was then broken into subgoals, one for each of the three stratification units where that species occurs.

We did not assume each locality record for a species to represent a population since some species are highly mobile and for a few species (e.g., Chiricahua leopard frog) we had many records in close proximity. In those cases, we used a function of program SITES to set a minimum separation distance between records that would count toward achieving the target goals.

Ecological system target goals

We first examined frequency distributions for the current size of all ecological system types and compared them to available historical data on spatial patterns to identify gross-scale changes in the status of ecological systems and as a basis for identifying conservation goals. We initially selected a minimum goal of 40% of current extent for each system in the ecoregion. This percentage suggests that we could lose between 15% and 25% of native species currently present if the natural land cover is reduced to only that portion (Figure 6). We then considered each system according to its distribution, spatial pattern, and ecological significance (i.e., rarity and magnitude of historic losses), and modified individual goals (Table 12). Some goals were raised, but for large patch and matrix systems which have their primary distribution in adjacent ecoregions, the goals were lowered to 30% on the assumption that they are better conserved there and to match the goals set in those ecoregions.

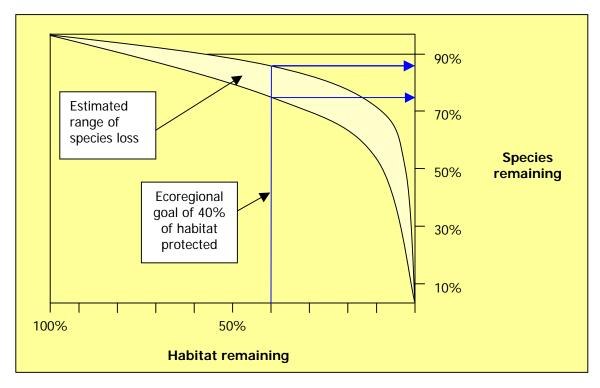


Figure 6. Estimated species loss with % habitat loss over time (modified from Dobson 1996).

Once we set an overall goal for each system, we divided it into separate goals for all subdivisions where the system occurs. Those subdivision goals were set according to the proportion of modern occurrence in the subdivisions. For example, of the overall distribution of Desert Riparian Woodland and Shrubland, 38% occurs in the Northern subdivision, 48% in the Central, and 14% in the Southern, and the subdivision goals match those proportions.

Goals for the grasslands were set differently because we had current information on their condition (Gori and Enquist 2003). We began with an overall goal of 62% for current and confirmed grasslands, determined by visual inspection of a species/area graph as the amount needed to protect approximately 90% of the native species diversity (Figure 6). That overall goal was divided among the different condition classes such that we would try to conserve all remaining occurrences that are in good condition and dominated by native grass species, while setting lower goals for lower condition classes. The resulting goal for each condition class was then broken into proportional subdivision goals, as described above.

We recognize that using species/area curves for predictive modeling is somewhat problematic without empirical data on actual species/area relationships for the systems of interest (Brown and Lomolino 1998). We felt its use was appropriate in this case for setting rough goals for the first analysis of a large ecoregion, but suggest that future iterations of this analysis should incorporate additional data to better refine these models.

In setting goals for ecological system targets, we set minimum size limits for patches that would be counted toward meeting the representation goals. This insured that we wouldn't settle for many small fragments of a system target which historically occurred as large patches or landscape matrices, on the assumption that the largest remaining patches are likely to be the most viable. We examined a frequency distribution of map polygon sizes for each system target and typically selected the 75% or 90% quantile as the minimum cutoff size, taking into account its

historic spatial pattern and the requirements of target species occurring there. Minimum sizes were set separately for each subdivision in which the targets occurred, to maintain the natural variation in patch sizes that occurs across the ecoregion.

Aquatic target goals

The Apache Highlands contains two major types of aquatic systems, perennial streams and ciénegas. Both are extremely important to maintaining biodiversity in the region and both have been greatly reduced in number and size in the ecoregion, though exact accounting of losses is difficult (Hendrickson and Minckley 1984, Tellman et al. 1997). A recent study (TNC unpubl. data) found that 91% of the free-flowing perennial miles on Arizona's big rivers (i.e., Colorado, Gila, Salt, Verde) and 37% of perennial reaches on mid-sized streams (i.e., San Pedro, Santa Cruz, Little Colorado, White, Black, Blue, San Francisco and Babocomari rivers) have been lost.

Native fish in this ecoregion have declined with the loss of perennial streams: 17 of the 21 fish species have global status ranks of G1-G3, 12 are listed or candidates for listing under the U.S. Endangered Species Act, and 11 are listed under Mexico's equivalent law (NOM-059-ECOL-1994). Among the declining native species in the ecoregion, fish have suffered some of the biggest losses (Minckley and Deacon 1968, Minckley and Rinne 1991, Williams et al. 1985). In particular, native fishes in this ecoregion face a high and growing risk of extinction due to habitat fragmentation caused by water diversions, dam construction, introduction of exotic species, and other human influences (Fagan et al. 2002).

Beyond that, fish serve as good surrogates for communities of organisms dependent on perennial water, critical in this region since many aquatic organisms are poorly known, particularly invertebrates (Williams et al. 1985). Fremont Cottonwood/ Goodding's Willow riparian forests are largely restricted to perennial stream floodplains, and have thus become a rare (G2) community type (Minckley and Brown 1994:269). One analysis found that about 70% of the rare species in Arizona and New Mexico depend on aquatic or riparian habitat, while some 90% of that habitat has been lost (Johnson 1989). In this arid region, migratory birds make heavy use of both continuous riparian corridors and isolated riparian oases as stopover sites, and even small, disjunct patches serve as critical links (Skagen et al. 1998).

Due to the importance of stream systems in this ecoregion and a desire to develop conservation goals that better reflect habitat requirements, particularly for fish, we set conservation goals in kilometers of occupied stream for each fish species (see page 15 for description of point data conversion to stream reaches). We established conservation goals of 100% for all but the three most-common fish species: Longfin dace, Desert sucker, and Speckled dace (*Agosia chrysogaster, Catostomus clarki*, and *Rhinichthys osculus*, respectively, listed in declining order by number of streams in which they're found). This was justified because an analysis of the distribution of fish targets revealed that 13 of the 19 stream-dwelling species currently occur in 10 or fewer stream systems (out of 200 total in the ecoregion) and 15 occur in less than 600 km of stream length (out of 4,000 km total perennial reaches). Also, recovery plans for listed species call not only for maintenance of all existing populations but also recovery of populations in historic locations (USFWS 1991a, 1991b), which reflects the critical status of more than half of the fish targets in the Apache Highlands ecoregion.

Species Target (Based on Combined Global Ranks)	Conservation Goal	Justification				
G1-G2	All viable occurrences.	All remaining populations may be critical to survival of species with status of "very rare" or "rare."				
G3-G5	At least 24 viable occurrences maintaining current extent of geographic representation.	Maintains species that are "fairly common," "apparently secure and "demonstrably secure" in same status and geographic extent.				
Special Cases:						
American Pronghorn	All occurrences for which viability is not dependent on translocations, as determined in post-hoc analysis.	Widespread but declining and sensitive to habitat fragmentation. Evaluation of viability will require review of population data and expert input.				
Black Bear	Include potential or known movement corridors between draft conservation areas in post-hoc analysis.	Habitat generalist and poor discriminator of specific landscape features or habitat types. Primary conservation issue is habitat isolation resulting from barriers to movement between ranges.				
Gunnison's Prairie Dog	All remaining occurrences.	Keystone species. Most populations in ecoregion lost due to eradication or plague.				
Black-tailed Prairie Dog	All remaining occurrences, with primary reintroduction sites added in post-hoc analysis.	Keystone species. All populations in U.S. lost due to eradication, but reintroduction plan has been drafted.				
All bat species except Lesser Long-Nosed	All occurrences of roosting sites.	Each of these is a G3-G5 species with limited occurrence data on habitat use.				
Baird's Sparrow	All viable occurrences.	Total non-breeding season distribution limited to small area of Apache Highlands and Chihuahuan Desert.				
Sandhill Crane	Entire wintering range in ecoregion	This migratory species overwinters in only two sites in ecoregion.				
All native fish species except Longfin Dace, Speckled Dace, and Desert Sucker	All occupied stream reaches.	Most are G1-G3 species with major threats to their limited habitat. Recovery goals for listed species require maintenance of all existing populations plus recovery in historically-occupied areas.				

Table 11. Conservation Goals for Species Targets in the Apache Highlands Ecoregion.

Table 12. Conservation goals for terrestrial and aquatic systems in the Apache Highlands Ecoregion. Goals stated in hectares except for "Ciénega point" which is in number of occurrences.

Sinaloan Thornscrubperipheralmatrix68,013 areas.Captures 30% of community; achieves parity with Sonoran goals; areas identified should be contiguous with AZ-NM M Conservation Areas.Sinaloan Thornscrubperipheralmatrix68,013 areas identified should be contiguous with Sonoran goals; areas identified should be contiguous with Sonoran Desert Ecoregional Conservation Areas.Sonoran Paloverde-Mixed Cacti Desert Scrubperipherallarge patch65,56422,38371,083 areas identified should be contiguous with Sonoran goals; areas identified should be contiguous with Sonoran goals; areas identified should be contiguous with Sonoran Desert Ecoregional Conservation Areas.Sonoran Short Tree / Desert Scrubperipherallarge patch5,247 goals; areas identified should be contiguous with Sonoran goals; areas identified should be contiguous with Sonoran Desert Ecoregional Conservation Areas.	Ecological System	Distribution	Spatial Pattern	Northern Subdivision Goal	Central Subdivision Goal	Southern Subdivision Goal	Justification
Apachean Grassland and Savanna Condition Class B Imited Isrge patch 17.738 Captures 100% of community. Apachean Grassland and Savanna Condition Class B Imited Isrge patch 160.059 644.928 85.237 Captures 100% of community. Sporabolus wrightil occupies Apachean Grassland and Savanna Condition Class D Imited Isrge patch 180.059 644.928 85.237 Captures 60% of community. Sporabolus wrightil occupies Apachean Grassland and Savanna Condition Class D Imited Isrge patch 39.211 Captures 30% of community. Captures 30% of community. Apachean Shrubland endernic matrix 15.388 327.222 93.142 Captures 30% of community. Cienega point endernic small patch 9 177 Captures 100% of community. Desert Riparian Woodland and Shrubland limited linear 12.218 15.521 4.335 Captures 30% of community. Desert Riparian Woodland ilmited matrix 24.478 23.39 4.137 Captures 30% of community. Interior Chaparral widespread matrix <t< td=""><td>Apachean Grassland and Savanna Condition Class A</td><td>limited</td><td>large patch</td><td>269,778</td><td>302,530</td><td>,</td><td>been lost or shrub invaded.</td></t<>	Apachean Grassland and Savanna Condition Class A	limited	large patch	269,778	302,530	,	been lost or shrub invaded.
Apachean Grassland and Savanna Condition Class B limited large patch 160,059 644.422 85.237 Captures 65% of community. Sportbals wrightil occupies Apachean Grassland and Savanna Condition Class C limited small patch 17.534 2.929 Captures 100% of community. Sportbals wrightil occupies Apachean Grassland and Savanna Condition Class D limited large patch 39.211 Captures 30% of community. Apachean Grassland and Savanna Condition Class D limited matrix 66.186 39.211 Captures 30% of community. Chinahuan Desert Scrub limited matrix 15.388 327.232 93.142 Captures 30% of community. Cienega polygon endemic small patch 9 177 Captures 100% of community. Desert Riparian Woodland and Shrubland limited lineer 12.18 15.521 4.335 Captures 30% of community. Desert Wash peripheral matrix 24.478 23.359 4.137 Captures 30% of community. Madrean Encinal limited matrix 5.383 76.258 45.144	Apachean Grassland and Savanna Condition Class A & B	limited	large patch	48,954	51,192	12,663	Captures 65% of community.
Apachean Grassland and Savanna Condition Class C limited small patch 17,53 2,920 Captures 100% of community. Sporabolus wrighti occupies less than 5% of its original distribution (Humphrey 1960). Apachean Grassland and Savanna Condition Class D limited large patch Captures 85% of community. Apachean Shrubland endemic matrix 66,186 95,768 388,163 Captures 30% of community. Clenega polyton endemic small patch 9 17 Captures 100% of community. Clenega point endemic small patch 9 177 Captures 100% of community. Desert Riparian Woodland and Shrubland limited inear 12,218 15,521 4,335 Captures 30% of community. Interior Chaparral widespread matrix 244,378 23,359 4,137 Captures 30% of community. Madrean Encinal limited matrix 12,153 91,829 404,502 Captures 30% of community. acptures backs. Mortane Grassland disjunct small patch 35 Captures 30% of community. acptures 30% of community. acptures 30% of community. acptures 30% of community. acptures 30% of community. Mortane Grassland </td <td>Apachean Grassland and Savanna Condition Class A & D</td> <td>limited</td> <td>large patch</td> <td></td> <td>17,738</td> <td></td> <td>Captures 100% of community.</td>	Apachean Grassland and Savanna Condition Class A & D	limited	large patch		17,738		Captures 100% of community.
(Sacton Grassland) Imited I	Apachean Grassland and Savanna Condition Class B	limited	large patch	160,059	644,928	85,237	Captures 65% of community.
Apachean Shrubland endemic matrix 66,186 95,768 388,163 Captures 30% of community. Chihuahuan Desert Scrub limited matrix 15,388 327,322 03,142 Captures 30% of community. Cienega point endemic small patch 9 177 Captures 100% of community. Desert Riparian Woodland and Shrubland limited inear 12,218 15,521 4,335 Captures 30% of community. Desert Wash peripheral inear 324 223 Captures 30% of community. Madrean Call limited matrix 12,418 15,521 4,335 Gaptures 30% of community. Madrean Call limited matrix 12,443,778 23,359 4,137 Captures 30% of community. Madrean Call limited matrix 12,453 91,629 404,502 Captures 30% of community. Madrean Call limited matrix 1,981 Captures 30% of community. Captures 30% of community. Mortane Riparian Woodland disjunct stantic 1,981 Captures 30% of community. Captures 30% of community. Montane Ri		limited	small patch		17,534	2,929	
Chihuahuan Desert Scrub limited matrix 15,388 327,232 93,142 Captures 30% of community. Cienega polygon endernic small patch 9 177 Captures 100% of community. Desert Riparian Woodland and Shrubland limited linear 12,218 15,521 4,335 Captures 75% of community. Desert Wash peripheral linear 12,218 15,521 4,335 Captures 30% of community. Interior Chaparral widespread matrix 244,378 23,359 4,137 Captures 30% of community. Madrean Encinal limited matrix 12,153 91,829 404,502 Captures 30% of community. Intrage blocks. Madrean ChaPrine Woodland limited matrix 1,981 Captures 30% of community. achieves parity with Mohave goals: areas identified should be contiguous with Mohave Goals: areas identified should be contiguous with Mohave Goals: areas identified should be contiguous with Mohave Conservation Areas. Montane Grassland disjunct small patch 3.5 Captures 30% of community. Pinyon-Juniper Woodland and Shrubland disjunct small patch	Apachean Grassland and Savanna Condition Class D	limited	large patch		39,211		Captures 85% of community.
Clenega polygon endemic small patch 9 177 Captures 100% of community. Clenega point endemic small patch 25 36 14 Captures 100% of community. Desert Riparian Woodland and Shrubland limited linear 12,218 15,521 4,335 Captures 30% of community. Desert Riparian Woodland and Shrubland peripheral linear 324 223 Captures 30% of community. Madrean Encinal limited matrix 12,153 91,829 404,502 Captures 40% of community in large blocks. Madrean Oak-Pine Woodland limited matrix 1,153 91,829 404,502 Captures 40% of community in large blocks. Mohave Desert Scrub peripheral matrix 1,981 Captures 30% of community. achieves parity with Mohave goals; areas identified should be contiguous with Mohave Conservation Areas. Montane Grassland disjunct small patch 35 Captures 30% of community. Montane Riparian Woodland and Shrubland disjunct linear 2,219 2,508 35 Captures 30% of community. Playa	Apachean Shrubland	endemic	matrix	66,186	95,768	388,163	Captures 30% of community.
Cienega porjatiendemicsmall patch253614Captures 100% of community.Desert Riparian Woodland and Shrublandlimitedlinear12,21815,5214,335Captures 30% of community.Desert Washperipheralwidespreadmatrix224,37823,3594,137Captures 30% of community.Interior Chaparralwidespreadmatrix12,15391,829404,502Captures 40% of community.Madrean Encinallimitedmatrix12,15391,829404,502Captures 40% of community in large blocks.Madrean Oak-Pine Woodlandlimitedmatrix5,38376,25845,144Captures 40% of community. achieves parity with Mohave goals; areas identified should be contiguous with Mohave goals; areas identified should be contiguous with Mohave goals; areas identified should be contiguous with AZ-NM MutasMontane GrasslanddisjunctIarge patch1,57916,500Captures 30% of community. achieves parity with AZ-NM MutasMontane Riparian Woodland and Shrublanddisjunctlinear2,2192,50835Captures 75% of community.Pinyon-Juniper Woodlandwidespreadmatrix548,9324,25210,141Captures 75% of community.Ponderosa Pine Forest and Woodlandperipheralmatrix136,62525Captures 75% of community.Ponderosa Pine Forest and Woodlandperipheralmatrix136,62525Captures 30% of community.Sinaloan Thornscrubperipheralmatrix136,62525Cap	Chihuahuan Desert Scrub	limited	matrix	15,388	327,232	93,142	Captures 30% of community.
Cienega pointendemicsmall patch253614Captures 10% of community.Desert Riparian Woodland and Shrublandlimitedlinear12.21815,5214,335Captures 75% of community.Desert Washperipheralmatrix224,378223,3594,137Captures 30% of community.Madrean Encinallimitedmatrix12,15391,829404,502Captures 40% of community.Madrean Dak-Pine Woodlandlimitedmatrix12,15391,829404,502Captures 40% of community.Mohave Desert Scrubperipheralmatrix1,981Captures 40% of community. achieves parity with Mohave goals; areas identified should be contiguous with Mohave Conservation Areas.Montane Grasslanddisjunctsmall patch35Captures 30% of community. achieves parity with AZ-NM Mtras.Montane Riparian Woodland and Shrublanddisjunctlinear2,2192,50035Captures 40% of community.Pinyon-Juniper Woodlanddisigunctlinear2,2192,50035Captures 75% of community.Pinyon-Juniper Woodlanddisigunctlinear2,45210,111Captures 40% of community.Playawidespreadmatrix54,9324,25210,111Captures 40% of community.Ponderosa Pine Forest and Woodlandperipheralmatrix136,62525Captures 30% of community.Playawidespreadmatrix136,62525Captures 30% of community.Ponderosa Pine Forest and Woodlandp	Cienega polygon	endemic	small patch	9	177		Captures 100% of community.
Desert Riparian Woodland and Shrublandlimitedlinear12,21815,5214,335Captures 75% of community.Desert Washperipherallinear324223Captures 30% of community.Interior Chaparralwidespreadmatrix224,37823,3594,137Captures 30% of community.Madrean Encinallimitedmatrix12,15391,82940,4502Captures 40% of community in large blocks.Madrean Oak-Pine Woodlandlimitedmatrix5,38376,25845,144Captures 30% of community in large blocks.Mohave Desert Scrubperipheralmatrix1,981Captures 30% of community: achieves parity with Mohave goals; areas identified should be contiguous with Mohave Conservation Areas.Montane Grasslanddisjunctsmall patch35Captures 30% of community: achieves parity with AZ-NM Mtns.Montane Riparian Woodland and Shrublanddisjunctlinear2,2192,50835Captures 75% of community.Pinyon-Juniper Woodlandwidespreadmatrix548,9324,25210,11Captures 75% of community.Playawidespreadmatrix136,62525Captures 75% of community.achieves parity with AZ-NM Mtns.Sinaloan Thornscrubperipheralmatrix136,62525Captures 75% of community.achieves parity with Sonoran goals; areas identified should be contiguous with		endemic	small patch	25	36	14	Captures 100% of community.
Desert Wash peripheral linear 324 223 Captures 30% of community. Interior Chaparral widespread matrix 244,378 23,359 4,137 Captures 30% of community. Madrean Encinal limited matrix 12,153 91,829 404,502 Captures 40% of community in large blocks. Madrean Oak-Pine Woodland limited matrix 5,383 76,258 45,144 Captures 30% of community. achieves parity with Mohave goals; areas identified should be contiguous with Mohave Conservation Areas. Montane Grassland disjunct small patch 35 Captures 30% of community. achieves parity with A2-NIM Muts. Montane Riparian Woodland and Shrubland disjunct large patch 1,579 16,500 Captures 30% of community. Pinyon-Juniper Woodland disjunct large patch 1,579 10,401 Captures 40% of community. Playa widespread matrix 548,932 4,252 10,141 Captures 30% of community. Playa widespread large patch 98 13,641 9,533 Captures 30% of community. A2-NIM M Cons		limited	linear	12,218	15,521	4,335	Captures 75% of community.
Madrean Encinal limited matrix 12,153 91,829 404,502 Captures 40% of community in large blocks. Madrean Oak-Pine Woodland limited matrix 5,383 76,258 45,144 Captures 40% of community in large blocks. Mohave Desert Scrub peripheral matrix 1,981 Captures 30% of community; achieves parity with Mohave goals; areas identified should be contiguous with Mohave goals; areas identified should be contiguous with Mohave Conservation Areas. Montane Grassland disjunct small patch 35 Captures 30% of community; achieves parity with AZ-NM Mtras. Montane Riparian Woodland and Shrubland disjunct large patch 1,579 16,500 Captures 75% of community. Pinyon-Juniper Woodland widespread matrix 548,932 4,252 10,141 Captures 40% of community. Playa widespread matrix 548,932 4,252 10,141 Captures 40% of community. elimitation. Ponderosa Pine Forest and Woodland peripheral matrix 136,625 25 Captures 30% of community. achieves parity with A2-NM M Conservation Areas. Sinaloan Thornscrub peripheral	Desert Wash	peripheral	linear	324	223		Captures 30% of community.
Madrean Encinal limited matrix 12,153 91,829 404,502 Captures 40% of community in large blocks. Madrean Oak-Pine Woodland limited matrix 5,383 76,258 45,144 Captures 40% of community in large blocks. Mohave Desert Scrub peripheral matrix 1,981 Captures 30% of community. Captures parity with Mohave goals; areas identified should be contiguous with Mohave goals; areas identified should be contiguous with Mohave Conservation Areas. Montane Grassland disjunct small patch 35 Captures 30% of community: achieves parity with AZ-NM Mtrus. Montane Riparian Woodland and Shrubland disjunct linear 2.219 2.508 35 Captures 75% of community. Pinyon-Juniper Woodland widespread matrix 548,932 4,252 10,141 Captures 75% of community. Playa widespread large patch 98 13,641 9,533 Captures 30% of community. achieves parity with AZ-NM M goals; areas identified should be contiguous with AZ-NM M Conservation Areas. Sinaloan Thornscrub peripheral matrix 136,625 25 Captures 30% of community: achieves parity with Sonoran goals; areas id	Interior Chaparral	widespread	matrix	244,378	23,359	4,137	Captures 30% of community.
Mohave Desert Scrubperipheralmatrix1,981Captures 30% of community: achieves parity with Mohave goals; areas identified should be contiguous with Mohave Conservation Areas.Montane Grasslanddisjunctsmall patch35Captures 30% of community: achieves parity with Mohave Conservation Areas.Montane Riparian Woodland and Shrublanddisjunctlarge patch1,57916,500Captures 30% of community: achieves parity with AZ-NM Mtns.Pinyon-Juniper Woodlandand Shrublanddisjunctlinear2,2192,50835Captures 75% of community.Playawidespreadmatrix548,9324,25210,141Captures 75% of community. achieves parity with AZ-NM M goals; areas identified should be contiguous with AZ-NM M 		limited	matrix	12,153	91,829	404,502	Captures 40% of community in large blocks.
Mohave Desert Scrubperipheralmatrix1,981Captures 30% of community; achieves parity with Mohave goals; areas identified should be contiguous with AZ-NM M Mtns.Montane Riparian Woodland and Shrublanddisjunctlinear2.2192,50835Captures 30% of community; achieves parity with AZ-NM Mtns.Pinyon-Juniper Woodlandwidespreadmatrix548,9324,25210,141Captures 40% of community.Playawidespreadlarge patch9813,6419,533Captures 75% of community; achieves parity with AZ-NM M Mtns.Ponderosa Pine Forest and Woodlandperipheralmatrix136,62525Captures 30% of community; achieves parity with AZ-NM M Conservation Areas.Sinaloan Thornscrubperipheralmatrix136,62525Captures 30% of community; achieves parity with Sonoran poals; areas identified should be contiguous with Sonoran poa	Madrean Oak-Pine Woodland	limited	matrix	5,383	76,258	45,144	Captures 40% of community in large blocks.
Montane Mixed-Conifer Forestdisjunctlarge patch1,57916,500Captures 30% of community; achieves parity with AZ-NM Mtns.Montane Riparian Woodland and Shrublanddisjunctlinear2,2192,50835Captures 75% of community.Pinyon-Juniper Woodlandwidespreadmatrix548,9324,25210,141Captures 75% of community.Playawidespreadlarge patch9813,6419,533Captures 75% of community.Ponderosa Pine Forest and Woodlandperipheralmatrix136,62525Captures 30% of community; achieves parity with AZ-NM M goals; areas identified should be contiguous with AZ-NM M conservation Areas.Sinaloan Thornscrubperipheralmatrix136,62525Captures 30% of community; achieves parity with Sonoran goals; areas identified should be contiguous with		peripheral	matrix	1,981			goals; areas identified should be contiguous with Mohave
Montane Riparian Woodland and Shrublanddisjunctlinear2,2192,50835Captures 75% of community.Pinyon-Juniper Woodlandwidespreadmatrix548,9324,25210,141Captures 40% of community.Playawidespreadlarge patch9813,6419,533Captures 75% of community with no size limitation.Ponderosa Pine Forest and Woodlandperipheralmatrix136,62525Captures 30% of community; achieves parity with AZ-NM M goals; areas identified should be contiguous with AZ-NM M Conservation Areas.Sinaloan Thornscrubperipheralmatrix68,013Captures 30% of community; achieves parity with Sonoran goals; areas identified should be contiguous with Sonoran goals; areas identified should be c	Montane Grassland	disjunct	small patch	35			Captures single occurrence
Pinyon-Juniper Woodlandwidespreadmatrix548,9324,25210,141Captures 40% of community.Playawidespreadlarge patch9813,6419,533Captures 75% of community with no size limitation.Ponderosa Pine Forest and Woodlandperipheralmatrix136,62525Captures 30% of community; achieves parity with AZ-NM M goals; areas identified should be contiguous with AZ-NM M Conservation Areas.Sinaloan Thornscrubperipheralmatrix136,62525Captures 30% of community; achieves parity with Sonoran goals; areas identified should be contiguous with Sonoran goals; areas identified conservation Areas.Sonoran Paloverde-Mixed Cacti Desert Scrubperipherallarge patch65,56422,38371,083Captures 30% of community; achieves parity with Sonoran goals; areas identified should be contiguous with Sono	Montane Mixed-Conifer Forest	disjunct	large patch	1,579	16,500		
Playawidespreadlarge patch9813,6419,533Captures 75% of community with no size limitation.Ponderosa Pine Forest and Woodlandperipheralmatrix136,62525Captures 30% of community; achieves parity with AZ-NM M goals; areas identified should be contiguous with AZ-NM M Conservation Areas.Sinaloan Thornscrubperipheralmatrix136,62525Captures 30% of community; achieves parity with Sonoran goals; areas identified should be contiguous with Sonoran Desert Ecoregional Conservation Areas.Sonoran Paloverde-Mixed Cacti Desert Scrubperipherallarge patch65,56422,38371,083Captures 30% of community; achieves parity with Sonoran goals; areas identified should be contiguous with Sonoran Desert Ecoregional Conservation Areas.Sonoran Short Tree / Desert Scrubperipherallarge patch5,247Captures 30% of community; achieves parity with Sonoran goals; areas identified should be contiguous with Sonoran	Montane Riparian Woodland and Shrubland	disjunct	linear	2,219	2,508	35	Captures 75% of community.
Ponderosa Pine Forest and Woodlandperipheralmatrix136,62525Captures 30% of community; achieves parity with AZ-NM M goals; areas identified should be contiguous with AZ-NM M Conservation Areas.Sinaloan Thornscrubperipheralmatrix136,62525Captures 30% of community; achieves parity with AZ-NM M Conservation Areas.Sinaloan Thornscrubperipheralmatrix68,013Captures 30% of community; achieves parity with Sonoran goals; areas identified should be contiguous with Sonoran Desert Ecoregional Conservation Areas.Sonoran Paloverde-Mixed Cacti Desert Scrubperipherallarge patch65,56422,38371,083Captures 30% of community; achieves parity with Sonoran goals; areas identified should be contiguous with Sonoran Desert Ecoregional Conservation Areas.Sonoran Short Tree / Desert Scrubperipherallarge patch5,247Captures 30% of community; achieves parity with Sonoran goals; areas identified should be contiguous with Sonoran Desert Ecoregional Conservation Areas.	Pinyon-Juniper Woodland	widespread	matrix	548,932	4,252	10,141	Captures 40% of community.
Sinaloan Thornscrubperipheralmatrix68,013 goals; areas identified should be contiguous with AZ-NM M Conservation Areas.Sinaloan Thornscrubperipheralmatrix68,013 goals; areas identified should be contiguous with Sonoran goals; areas identified should be contiguous with Sonoran Desert Ecoregional Conservation Areas.Sonoran Paloverde-Mixed Cacti Desert Scrubperipherallarge patch65,56422,38371,083 goals; areas identified should be contiguous with Sonoran Desert Ecoregional Conservation Areas.Sonoran Short Tree / Desert Scrubperipherallarge patch5,247 goals; areas identified should be contiguous with Sonoran Desert Ecoregional Conservation Areas.	Playa	widespread	large patch	98	13,641	9,533	Captures 75% of community with no size limitation.
Sonoran Paloverde-Mixed Cacti Desert Scrub peripheral large patch 65,564 22,383 71,083 Captures 30% of community; achieves parity with Sonoran goals; areas identified should be contiguous with Sonoran goals; areas identified should be contiguous with Sonoran goals; areas identified should be contiguous with Sonoran Desert Ecoregional Conservation Areas. Sonoran Short Tree / Desert Scrub peripheral large patch 5,247 Captures 30% of community; achieves parity with Sonoran Desert Ecoregional Conservation Areas.	Ponderosa Pine Forest and Woodland	peripheral	matrix	136,625	25		Captures 30% of community; achieves parity with AZ-NM Mtns goals; areas identified should be contiguous with AZ-NM Mtns Conservation Areas.
Sonoran Short Tree / Desert Scrub peripheral large patch 5,247 Captures 30% of community; achieves parity with Sonoran goals; areas identified should be contiguous with Sonoran desert Ecoregional Conservation Areas.	Sinaloan Thornscrub	peripheral	matrix				goals; areas identified should be contiguous with Sonoran
goals; areas identified should be contiguous with Sonoran	Sonoran Paloverde-Mixed Cacti Desert Scrub	peripheral	large patch	65,564	22,383		goals; areas identified should be contiguous with Sonoran
Desert Ecoregional Conservation Areas.	Sonoran Short Tree / Desert Scrub	peripheral	large patch				
Subalpine Spruce-Fir Forest and Woodland disjunct large patch 862 Captures 90% of community.	Subalpine Spruce-Fir Forest and Woodland	disjunct	large patch		862		Captures 90% of community.

5. Data Preparation and Sources

Delineation of ecoregion boundaries

Ecoregions are large areas of land and water that share similar climate, physiography, and biotic communities (Bailey 1998). The Apache Highlands Ecoregion was initially defined using the U.S. Forest Service ECOMAP Province scale (Bailey 1994). The final boundary for the Apache Highlands was subsequently modified on the west, north, and east sides through refinements of the adjacent ecoregional boundaries.

The result was a very large ecoregion extending from central Arizona south to Jalisco. An Ecoregion Stitch Working Group meeting was held in June 1997 to finalize boundaries of ecoregions in southwestern North America. The map that came out of that workshop delineated a region comprised of the sub-Mogollon Rim transition zone between the Arizona-New Mexico Mountains and the Sonoran Desert, along with the sky islands to the south. The southern boundary was chosen, in part, to reflect the transition between the Sierra Madre Occidental and the Madrean Archipelago, where the mountain mass breaks into discrete ranges surrounded by much lower valleys. Within the valleys of Sonora, it approximates the northern edge of the tropical deciduous forest. That southern boundary was further modified in 2001 by the Arizona Chapter of The Nature Conservancy, based on additional expert input.

Species locality sources

Natural Heritage Program Databases in Arizona and New Mexico, along with the Centro de Datos para la Conservación in Sonora, provided approximately 10,800 records for conservation target species that occur within or near the Apache Highlands Ecoregion and other species of concern in the region which were not selected as conservation targets for this analysis. All records were spatially referenced and depicted as points, though the U.S. data were deliberately "fuzzed" by up to a mile. Some, but not all records, included estimates of viability and dates of last observation. Heritage data were not available for Chihuahua.

We received 7,838 records in the region from a database of fish specimens compiled by Dr. Wendell Minckley of Arizona State University (Fagan et al. 2002). Data requests to other museums, searches of online museum databases (Appendix 3), and data from experts provided an additional 362 specimen records for target species in the region.

We also were given a database of reputable bird observations from Sonora compiled by Dr. Stephen Russell with University of Arizona (Russell and Monson 1998), which yielded 459 localities of target species.

After removing non-target species, duplicate records, old records (prior to 1970 for most species), and localities outside the ecoregion, we incorporated 4,565 point localities into this analysis.

As noted in the discussion of aquatic targets, we combined point localities for specimens of the stream-dwelling fishes and expert input on fish distributions with our GIS coverage of perennial stream segments. This allowed us to identify the linear stream segments occupied by each native fish species (Turner in prep). Those linear distributions replaced the point records for subsequent analyses.

Ecological systems data

Occurrences of individual plant communities typically take the form of small to mediumsized polygons, representing discrete identifiable patches on the landscape. Occurrences of extensive terrestrial ecological systems are typically large mapped polygons. We obtained Gap Analysis Program (GAP) vegetation coverages for Arizona and New Mexico, and the Forest Inventory 2000 for Sonora and Chihuahua. Those data were developed from imagery dating from the early 1990s (Halvorson et al. 2002, Palacio Prieto et al. 2000, Thompson et al. 1996, Velázquez et al. 2001). Those data were supplemented for riparian ecological systems with results from the Arizona Statewide Riparian Inventory and Mapping Project and the USGS National Land Cover Data (AGFD 1993, USGS 2000). Differences in the cover classifications between states were reconciled, particularly along borders, to form a consistent coverage for the ecoregion.

Biophysical analysis

In many cases, ecoregion-wide data are both geographically and biologically incomplete. To enhance the interpretation of existing data, we used a model that predicts the general location, extent and range of environmental gradients within ecological communities. This method uses the underlying abiotic ecological features while factoring in the derived terrestrial ecological systems distribution to predict the potential range of topographic variation within a community type. Terrestrial analysis (Moore et al. 1988, 1993, Fels and Zobel 1995, Skidmore 1990) was done using a digital elevation model (DEM) to create a landform layer which was combined with data layers of surficial geology, terrestrial ecological systems and elevation derived from the DEM, to form ecological features, or Ecological Land Units (ELU). The developed ELUs attempt to extract the key biotic and abiotic factors while still using widely available data (Anderson et al. 1998; see Appendix 4).

The DEM used for the analysis was a mosaic of data from two sources. We used 100meter resolution USGS 1998 North American Landscape Characterization (NALC) data for Sonora and Chihuahua. We used 30-meter resolution 1999 USGS National Elevation Dataset (NED) data for Arizona and New Mexico, but resampled it to 100-meter resolution for consistency.

Surficial geology was derived from existing geologic data from Arizona (Reynolds 1988), New Mexico (Anderson and Jones 1994), Sonora and Chihuahua (INEGI 1998). Geologic formations from each state were re-grouped into a lower-resolution classification system and border differences were reconciled (Appendix 4).

Data storage

Tabular data compiled or developed for this assessment were integrated into the Conservation Planning Tool, a standardized database developed in Microsoft Access 2000 by The Nature Conservancy. The primary archive copy for this database is in the Tucson office of The Nature Conservancy.

6. Identification of Conservation Areas

Analytical Steps

Conservation areas (also known as Areas of Biodiversity Significance) were identified through a combination of computer-assisted and manual processes that evaluated the following data: (1) point localities for conservation targets; (2) spatial data sets for the ecoregion's topography, hydrography, land use/land cover, terrestrial ecosystem data, land management status, and Thematic Mapper satellite imagery; and (3) ecoregional cost surface/suitability index.

We attempted to select an interconnected network of conservation areas (portfolio) using a systematically explicit and replicable process. Computer analysis facilitated the selection process with a site-selection software program, SITES, designed for ecoregional assessment and developed for TNC by the National Center for Ecological Analysis and Synthesis, University of California at Santa Barbara (Andelman et al. 1999). SITES incorporates target occurrences represented as points, polygons, or lines in a Geographic Information System (GIS) environment, allowing us to set conservation goals as numbers of point occurrences, area, or linear distances. The capability of the program to integrate many spatial data sets such as land use pattern and conservation status enables a rapid evaluation of alternative portfolio configurations. Millions of potential combinations of portfolio designs are compared before determining the "optimal" portfolio. SITES selects areas to meet established conservation target goals while balancing objectives of efficiency, defined as the greatest number of goals met for the lowest cost or least amount of suitable land. The following equation summarizes the program's algorithm (Andelman et al. 1999):

Total Portfolio Cost =	Σ Cost of Selected Area +	Σ Target Penalty +	Σ Boundary Length
Minimized by selecting a set of conservation areas which covers as many targets as possible as cheaply as possible in as compact a set of areas as possible.	The score total for all units selected for the portfolio from the suitability index parameters (road density, ag/urban, mining/industrial and minimum cost per hex).	Cost of not meeting conservation goals for each target.	Cost of spatial dispersion of the selected areas as measured by the total boundary length of the portfolio.

See Appendix 5 for Suitability Index parameters and Appendix 6 for SITES run parameters.

A uniform hexagon grid with a cell size of 1,235 acres (500 ha) was established as the unit of analysis for input into SITES. Hexagon polygons are a common spatial unit for habitat analysis which effectively captures natural variability, especially among spatially heterogeneous data sets (Keister et al. 1996, White et al. 1992). The shape also approximates a circle, having a low edge/area ratio, most desired for this type of analysis (Elkie et al. 1999). The 500 ha size was selected to effectively divide a topographically diverse landscape (some areas have elevation changes of approximately 7,000 ft (2,100 m) within a 6.5 mile (10.5 km) horizontal distance) and to appropriately capture rural area fragmentation patterns.

The division of the ecoregion into hexagons resulted in 25,446 analysis units. Individual hexagons were attributed by intersecting GIS data with points and polygon information for targeted species, terrestrial ecological systems, and the suitability index.

Suitability Index/Cost Surface

The representative cost of conserving an area was derived through the Apache Highlands suitability index, which integrated major land use factors, such as road class density, mines/industrial development, agricultural/urban development, and minimum land area (Figure 7, Appendix 5). The suitability index is a hypothesis that provides a measure for environmental conditions on the landscape. It is not a direct measure of ecological integrity however the model does determine a level of potential habitat fragmentation. A unit-free value was applied as a "cost" factor to each 500-hectare hexagon. Index factors were assigned different weight depending on the assumed impact the factor might have on conservation targets (e.g., four-lane paved roads have greater impact than one-lane dirt roads, and are thus assigned higher values). A base land "cost" of 250 was also assigned to each hex in recognition that all land has some inherent costs associated with protecting it. The resulting index had cell values ranging from 250 and 2300.

Target penalty

Each conservation target was assigned a quantitative *goal* (number of occurrences, area, or linear distance) expressed as a numeric value for each stratification unit (Appendix 9). Failure to meet the goal for a target in the resultant portfolio had a *penalty* value set at 200 points per target. For coarse-filter targets, a *minimum size* was established (e.g., at least 50,000 contiguous hectares for the Ponderosa Pine Forest and Woodland ecosystem to represent the minimum dynamic area necessary for maintaining viability and integrity). This requires SITES to find contiguous hexagons that contain sufficient area or length of each target in order to count toward the conservation goal of the target. A *boundary length modifier* of 1.0 was used to reduce fragmentation of the portfolio and increase clustering of the conservation areas. The modifier is a factor multiplied by the total perimeter of the portfolio. The model attempts to minimize this overall perimeter measure, so a higher boundary length modifier results in a more "clumped" portfolio. Selection of the boundary length modifier was done through trial and error. A modifier that is too high will force the model to bring in hexagons that may lack conservation targets, simply to increase "clumping."

SITES in operation

At the start of each SITES run, a "seed" portfolio is derived from a randomly chosen set of hexagons. Another randomly selected set of hexagons is chosen, and then compared with the first to determine which is better at meeting conservation goals for the least cost. The better portfolio is kept and the process is repeated one million times per run (the "simulated annealing" algorithm), with the whole process repeated for a total of 10 runs. If the portfolio produced by one run meets the goal for one less target than an alternative portfolio, it is assigned a penalty cost of 200 points, making its total cost higher than the alternative portfolio. By selecting the best of those ten runs, this process configures a portfolio that is most efficient in meeting conservation goals while incurring the lowest possible conservation cost.

We used the SITES algorithm in an iterative, experimental approach designed to test the algorithm's sensitivity to different input values. We ran 27 separate iterations of SITES before settling on a draft portfolio that met the greatest number of conservation goals. Appendix 6 lists

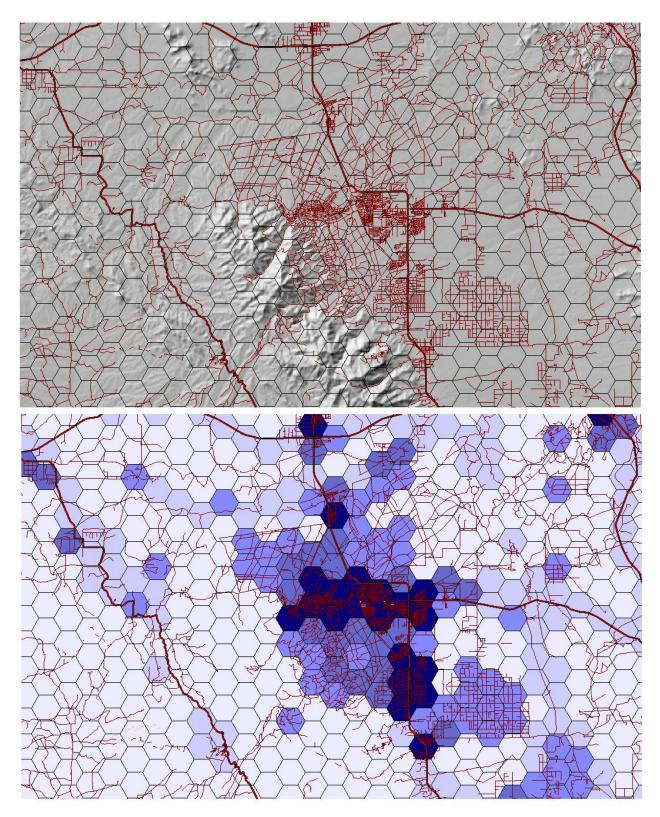


Figure 7. Cost Surface for the Sierra Vista Area.

a.) Analysis grid of 500-ha hexagons shown for vicinity of Sierra Vista and Huachuca Mountains, Arizona, with the road network and shaded topographic relief.

b.) Analysis grid for the same area shown with cost surface assigned, using weighted values for road class density and other factors. Darker cells represent a higher "cost" for protecting biodiversity.

the input values used and the major lesson learned from each iteration. The resultant portfolio was used as a draft map, subject to refinement (Chapter 7). Adjustments to area boundaries were made at the hex unit level; finer boundary modifications will be made during site conservation planning.

Conservation areas deleted or changed

In seven places, relatively small areas remained unselected by Program SITES despite being surrounded by large areas, a result of the targets present there having their goals met elsewhere; these "doughnut holes" were filled to maintain landscape connectivity.

Team examination of several large "doughnut holes" in large mountainous conservation areas within Mexico revealed a classification discrepancy between the Arizona Gap vegetation and the Mexico Forest Inventory classes for the terrestrial ecological system, Montane Mixed-Conifer. The Mexico classification had combined all conifer community types into Madrean Oak-Pine Woodland. Using the elevation break of greater than 6,000 ft (1,830 m) for the distribution of the Douglas-fir-Mixed Conifer association found in the Arizona Gap vegetation report (Halvorson et al. 2002), hexagons meeting this criteria were added in the Sierra de San Luis and the Sierra el Tigre.

More common were small areas, $\leq 12,355$ ac (5,000 ha), selected by SITES for the presence of a single target occurrence record. These were judged on a case-by-case basis to evaluate their likely viability and whether they were critical to the survival of the species or ecological system present. A few were incorporated into larger, nearby areas, but most were eliminated as not viable for conservation action.

In a few cases, larger areas were eliminated due to considerations that couldn't be adequately modeled in SITES. For example, an area north of Oracle, Arizona, had been selected solely to protect a "B" class grassland identified during our grassland assessment. We learned later that the northern third of the area was private or state trust land with all the planning and zoning in place for an 8,500-home development. As a "B" grassland it has undergone significant shrub encroachment and would require an aggressive fire program to restore healthy grassland conditions, something unlikely to be allowed in this social context.

We also made minor changes to remaining areas, based on expert input. For example, a small area between the Galiuro and Winchester mountains was added based on advice from Arizona Game and Fish Department biologists that it serves as an important movement corridor for pronghorn.

7. Portfolio of Conservation Areas

Program SITES generated a draft portfolio of conservation areas which met most of our numeric goals, but the results needed careful review and adjustment. We incorporated expert input, analysis of species distribution maps, comparison to land parcel boundary maps, and consideration of restoration potential in considering the boundaries of each area. The draft portfolio was reviewed by biologists with Arizona Game and Fish Department and IMADES, along with several taxonomic group experts from Mexico, and revisions made based on review comments.

The resulting portfolio consists of 90 areas which encompass just over 12.5 million acres (5 million hectares), about 40% of the ecoregion (Figure 9, Table 13. Areas range in size from 1,235 to 1.9 million acres (500 to 757,500 ha), with an average of 138,967 acres (56,239 ha; Figure 8). Individual areas captured from 1 to 119 conservation targets, with an average of 17 targets (Table 14, Appendix 10).

The final conservation portfolio captured 2,118 miles (3,408 km) of perennial streams, 86% of the perennial stream length in the ecoregion. Aquatic or riparian targets occur in 69 (77%) of the conservation areas (Table 17).

We met our conservation goals for 83% of the targets, including 189 species and 12 ecological system targets (Appendix 9). We came close to meeting the goals (90% or more) for an additional 24 targets.

Major ecological gradients and variability are well represented across the portfolio of conservation areas, as shown by the high degree of representation of ecological systems and the abiotic variables that occur within each (e.g., elevation, aspect). Many areas incorporate a continuous area from valley bottom to mountaintop. If fully protected, that sort of elevational range should help buffer the conservation targets against the impacts of climate change and other unanticipated stresses.

Some of the larger areas contain continuous areas from mountain to mountain, identifying the connectivity that may be needed for wide-ranging species such as black bear.

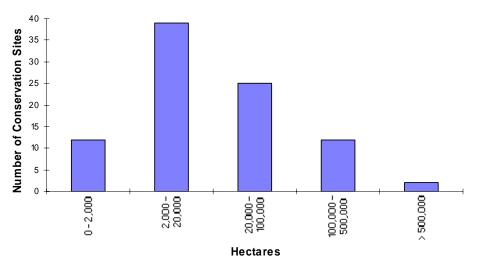


Figure 8. Frequency distribution for the size of conservation areas.

Table 13. Conservation areas and targets. This list includes all 90 areas that were identified but the numbering runs to 91 since one area (#45) was deleted after area numbers were assigned.

Targets Targets Ecological Amphibian Bird Fish Invertebrate Mammal Rep 1 Peacock/ Cottonwood Mountains 10 4.0% 10 3 9 3 Trout Creak 11 4.4% 5 1 1 4 4 Chino Valley 14 5.6% 7 1 5 5 Trout Creak Matershed 27 10.8% 10 2 4 2 6 Buro Creek Watershed 67 10 1 4 2 9 Upper Verde River Watershed 65 2.0% 1 1 4 2 10 Twentymine Mile Lake 3 1.2% 1 1 1 1 11 Bradshaw Mountains 9 3.6% 6 1 2 1 1 1 1 1 1 1 1 1 1 1 1 1 1 1 1 1 1 1 <		Proportion of	Total Conservation	Area # Conservation Area Name
2 Hualapai Mountains 22 8.8% 10 3 J 4 3 Trout Creek 11 4.4% 5 1 1 4 4 Chino Valley 14 5.8% 7 1 - 5 5 Trout Creek/ Matershed 27 10.8% 10 2 4 5 1 2 6 Burco Creek Watershed 27 10.8% 10 2 4 5 1 4 2 9 Upper Verde River Watershed 65 2.6% 5 1 1 4 2 10 Twentynine Mile Lake 3 1.2% 1 1 1 2 12 Crinch Hook Butte 3 1.2% 1 1 1 2 1 1 1 13 Webber Creek 5 2.0% 1 <th>ets Ecological Amphibian Bird Fish Invertebrate Mammal Reptile F</th> <th>-</th> <th></th> <th></th>	ets Ecological Amphibian Bird Fish Invertebrate Mammal Reptile F	-		
3 Troul Creek 11 4.4% 5 1 1 4 4 Chino Valley 14 5.6% 7 1 5 5 Troul Creek/Big Sandy River Confluence 12 4.8% 6 2 4 6 Burro Creek/Watershed 27 10.3% 10 2 4 5 1 2 7 NW Diamond Joe Peak 6 2.4% 4 2 2 9 Upper Varde River Watershed 65 2.60% 16 5 8 9 8 6 2 10 Twentynine Mile Lake 3 1.2% 1 1 2 1 1 1 13 Webber Creek 5 2.0% 1	5 10	4.0%	10	
4 Chino Valley 14 5.6% 7 1 5 5 Trout Creek/Big Sandy River Confluence 12 4.8% 6 2 4 5 1 2 6 Burro Creek/Vatershed 27 10.8% 10 2 4 5 1 2 8 Cottonwood/Smith Canyon 15 6.0% 16 5 8 9 8 6 2 10 Twentynine Mile Lake 3 1.2% 1 1 1 1 1 1 11 Bradshaw Mountains 9 3.6% 6 1 1 2 1 1 12 Cinch Hook Butte 3 1.2% 1 1 1 2 1 1 13 Webber Creek 5 2.0% 1	5 10 3 9	8.8%	22	2 Hualapai Mountains
5 Trout Creek/ Big Sandy River Confluence 12 4.8% 6 2 4 6 Burro Creek Watershed 27 10.8% 10 2 4 5 1 2 7 NWD Diamond Joe Peak 6 2.60% 16 5 8 9 8 6 2 9 Upper Verde River Watershed 65 26.0% 16 5 8 9 8 6 2 10 Twentynine Mile Lake 3 1.2% 1 1 2 1 1 1 2 12 Cinch Hook Butte 3 1.2% 1 1 2 3 6 2 4 7 1 1 2 1 1 1 2 1 </td <td>5 1 1 4</td> <td>4.4%</td> <td>11</td> <td>3 Trout Creek</td>	5 1 1 4	4.4%	11	3 Trout Creek
6 Burro Creek Watershed 27 10.8% 10 2 4 5 1 2 7 NW Diamond Joe Peak 6 2.4% 4 2 8< Cottonwood/Smith Caryon	5 7 1 5	5.6%	14	4 Chino Valley
7 NW Diamond Joe Peak 6 2.4% 4 2 8 Cottonwood/ Smith Canyon 15 6.0% 5 1 1 4 2 9 Upper Verce River Watershed 65 26.0% 16 5 8 9 8 6 1 1 11 Bradshaw Mountains 9 3.6% 6 1 1 1 1 12 Cinch Hook Bute 3 1.2% 1 1 2 1 1 1 2 1 1 1 2 1 1 1 2 1	6 2 4	4.8%	12	5 Trout Creek/ Big Sandy River Confluence
8 Cottonwood/ Smith Canyon 15 6.0% 5 1 1 4 2 9 Upper Verde River Watershed 65 26.0% 16 5 8 9 8 6 1 10 Twentypine Mile Lake 3 1.2% 1 1 1 1 11 Bradshaw Mountains 9 3.6% 6 1 1 2 12 Cinch Hook Butte 3 1.2% 1 1 2 1 1 2 13 Webber Creek 5 2.0% 1 1 2 3 6 2 4 7 15 Agua Fria River/ Sycamore Mesa 28 11.2% 10 2 3 6 2 4 7 16 Kirkalad Creek/ Peeples Valley Grassland 10 4.0% 6 2 1 <td< td=""><td>% 10 2 4 5 1 2</td><td>10.8%</td><td>27</td><td>6 Burro Creek Watershed</td></td<>	% 10 2 4 5 1 2	10.8%	27	6 Burro Creek Watershed
9 Upper Verde River Watershed 65 26.0% 16 5 8 9 8 6 2 10 Twentynine Mile Lake 3 1.2% 1 1 1 1 11 Bradshaw Mountains 9 3.6% 6 1 2 21 Cinch Hook Butte 3 1.2% 1 1 2 13 Webber Creek 5 2.0% 1 1 2 14 McCloud Mountains 4 1.6% 3 1 1 1 15 Agua Fria River/ Sycamore Mesa 28 11.2% 10 2 3 6 2 4 1 16 Kirkland Creek/ Peeples Valley Grassland 10 4.0% 6 2 1 1 1 17 Bunger Point 3 1.2% 1 <td>5 4 2</td> <td>2.4%</td> <td>6</td> <td>7 NW Diamond Joe Peak</td>	5 4 2	2.4%	6	7 NW Diamond Joe Peak
10 Twentynine Mile Lake 3 1.2% 1 1 1 11 Bradshaw Mountains 9 3.6% 6 1 2 12 Cinch Hook Butte 3 1.2% 1 1 2 13 Webber Creek 5 2.0% 1 1 2 14 McCloud Mountains 4 1.6% 3 1 1 2 14 McCloud Mountains 4 1.6% 3 1 1 1 1 15 Agua Fina River/ Sycamore Mesa 28 11.2% 10 2 3 6 2 4 2 3 1 18 Canyon Creek Complex 16 6.4% 3 2 4 2 3 1 20 Hassayampa River/ Bind Indian Creek 11 4.4% 3 2 2 3 1 1 21 Tonto Creek/ Mazatzal 20 8.0% 11 1 1 5 2 2 3 1 24 Deadman Creek/ Mazatzal	5 1 1 4 2	6.0%	15	8 Cottonwood/ Smith Canyon
11 Bradshaw Mountains 9 3.6% 6 1 2 12 Cinch Hook Butte 3 1.2% 1 1 13 Webber Creek 5 2.0% 1 1 2 14 McCloud Mountains 4 1.6% 3 1 1 2 15 Agua Fria River/ Sycamore Mesa 28 11.2% 10 2 3 6 2 4 7 16 Kirkland Creek/ Peeples Valley Grassland 10 4.0% 6 2 1 1 1 17 Bunger Point 3 1.2% 1 <	% 16 5 8 9 8 6 2	26.0%	65	9 Upper Verde River Watershed
12 Cinch Hook Butte 3 1.2% 1 1 1 13 Webber Creek 5 2.0% 1 1 2 14 McCloud Mountains 4 1.6% 3 1 1 15 Agua Fria River/ Sycamore Mesa 28 11.2% 10 2 3 6 2 4 7 16 Kirkland Creek/ Peeples Valley Grassland 10 4.0% 6 2 1 1 1 17 Bunger Point 3 1.2% 1 </td <td>5 1 1 1 1</td> <td>1.2%</td> <td>3</td> <td>10 Twentynine Mile Lake</td>	5 1 1 1 1	1.2%	3	10 Twentynine Mile Lake
13 Webber Creek 5 2.0% 1 1 2 14 McCloud Mountains 4 1.6% 3 1 15 Agua Fria River/ Sycamore Mesa 28 11.2% 10 2 3 6 2 4 7 16 Kirkland Creek/ Peeples Valley Grassland 10 4.0% 6 2 1	6 1 2	3.6%	9	11 Bradshaw Mountains
14 McCloud Mountains 4 1.6% 3 1 15 Agua Fria River/ Sycamore Mesa 28 11.2% 10 2 3 6 2 4 16 Kirkland Creek/ Peples Valley Grassland 10 4.0% 6 2 1 1 1 17 Bunger Point 3 1.2% 1 1 1 1 1 1 18 Canyon Creek Complex 16 6.4% 3 2 4 2 3 7 19 Castle Creek/Pland Craek 11 4.4% 3 2 2 3 1 1 20 Hassayampa River/Bind Indian Creek 40 16.0% 14 4 5 6 1 4 2 23 Cooley Mountains 8 3.2% 5 2 2 3 1 1 2 2 2 24 Deadman Creek/ Maxatzal 20 8.0% 11 1 1 1 2 2 1 2 2 1 2 2	o 1 1	1.2%	3	12 Cinch Hook Butte
15 Agua Fria River/ Sycamore Mesa 28 11.2% 10 2 3 6 2 4 16 Kirkland Creek/ Peeples Valley Grassland 10 4.0% 6 2 1 1 17 Bunger Point 3 1.2% 1 1 1 1 1 18 Canyon Creek Complex 16 6.4% 3 2 4 2 3 1 19 Castle Creek/Black Canyon 7 2.8% 3 2 2 3 1 1 20 Hassayampa River/ Bind Indian Creek 11 4.4% 3 2 2 3 1 4 2 21 Tonto Creek/ Hellsgate Wilderness 40 16.0% 14 4 5 6 1 4 2 23 Cooley Mountain 6 2.4% 4 2 2 3 1 4 2 24 Deadman Creek/ Mazatzal 20 8.0% 11 1 1 5 2 1 2 26 Salt River Watershed 45 18.0% 14 3 6 6 2 <	6 1 1 2	2.0%	5	13 Webber Creek
16 Kirkland Creek/ Peeples Valley Grassland 10 4.0% 6 2 1 1 17 Bunger Point 3 1.2% 1 1 1 1 18 Canyon Creek Complex 16 6.4% 3 2 4 2 3 1 19 Castle Creek/Black Canyon 7 2.8% 3 2 1 1 1 20 Hassayampa River/ Bind Indian Creek 11 4.4% 3 2 2 3 1 21 Tonto Creek/ Heligate Wilderness 40 16.0% 14 4 5 6 1 4 2 22 New River Mountains 8 3.2% 5 2 2 3 1 2 24 Deadman Creek/ Maztzal 20 8.0% 11 1 1 5 2 2 3 1 2 25 Campaign Creek/ New River Mesa 16 6.4% 5 2 3 1 2 1 2 1 2 2 2 1	5 3 1	1.6%	4	14 McCloud Mountains
16 Kirkland Creek/ Peeples Valley Grassland 10 4.0% 6 2 1 1 17 Bunger Point 3 1.2% 1 1 1 1 18 Canyon Creek Complex 16 6.4% 3 2 4 2 3 1 19 Castle Creek/Black Canyon 7 2.8% 3 2 1 1 1 20 Hassayampa River/ Bind Indian Creek 11 4.4% 3 2 2 3 1 21 Tonto Creek/ Heligate Wilderness 40 16.0% 14 4 5 6 1 4 2 22 New River Mountains 8 3.2% 5 2 2 3 1 2 24 Deadman Creek/ Maztzal 20 8.0% 11 1 1 5 2 2 3 1 2 25 Campaign Creek/ New River Mesa 16 6.4% 5 2 3 1 2 1 2 1 2 2 2 1	% 10 2 3 6 2 4 1	11.2%	28	15 Agua Fria River/ Svcamore Mesa
17 Bunger Point 3 1.2% 1 1 1 18 Canyon Creek Complex 16 6.4% 3 2 4 2 3 19 Castle Creek/Black Canyon 7 2.8% 3 2 1 1 20 Hassayampa River/Plind Indian Creek 11 4.4% 3 2 2 3 1 21 Tonto Creek/Hellsgate Wilderness 40 16.0% 14 4 5 6 1 4 2 22 New River Mountains 8 3.2% 5 2 2 3 1 2 24 Deadman Creek/ Mazatzal 20 8.0% 11 1 1 5 2 2 3 1 26 Salt River Watershed 45 18.0% 14 3 6 6 2 4 7 28 Campaign Creek/ Superstition Mountains 8 3.2% 5 2 1 1 2 1 1 1 1 1 1 1 1 1 <td></td> <td></td> <td></td> <td></td>				
18 Canyon Creek Complex 16 6.4% 3 2 4 2 3 1 19 Castle Creek/Black Canyon 7 2.8% 3 2 1 1 20 Hassayampa River/Bind Indian Creek 11 4.4% 3 2 2 3 1 21 Tonto Creek/Helsgate Wilderness 40 16.0% 14 4 5 6 1 4 2 22 New River Mountains 6 2.4% 4 2 2 3 1 2 23 Cooley Mountain 6 2.4% 4 2 2 3 1 1 24 Deadman Creek/Mazatzal 20 8.0% 11 1 1 5 2 2 3 1 26 Salt River Watershed 45 18.0% 14 3 6 6 2 4 7 29 Apache Peaks 10 4.0% 6 1 2 1 1 1 29 Apache Peaks 10 <				
19 Castle Creek/Black Canyon 7 2.8% 3 2 1 1 20 Hassayampa River/ Blind Indian Creek 11 4.4% 3 2 2 3 1 21 Tonto Creek/ Hellsgate Wilderness 40 16.0% 14 4 5 6 1 4 2 22 New River Mountains 8 3.2% 5 2 2 3 1 2 24 Deadman Creek/ Mazatzal 20 8.0% 11 1 5 2 2 3 1 26 Salt River Watershed 45 18.0% 14 3 6 6 2 4 7 28 Campaign Creek/ Superstition Mountains 8 3.2% 4 1 2 1 1 2 1 1 2 1 1 2 1 1 2 1 1 2 1 1 1 2 1 1 1 2 1 1 1 1 1 1 1 1 2				-
20 Hassayampa River/ Blind Indian Creek 11 4.4% 3 2 2 3 1 21 Tonto Creek/ Hellsgate Wilderness 40 16.0% 14 4 5 6 1 4 2 22 New River Mountains 8 3.2% 5 2 2 2 2 23 Cooley Mountain 6 2.4% 4 1 1 5 2 2 24 Deadman Creek/ Mazatzal 20 8.0% 11 1 1 5 2 2 3 1 26 Salt River Watershed 45 18.0% 14 3 6 6 2 4 7 28 Campaign Creek/ Superstition Mountains 8 3.2% 4 1 2 1 1 29 Apache Peaks 10 4.0% 6 1 2 1 </td <td></td> <td></td> <td></td> <td></td>				
21 Tonto Creek/ Hellsgate Wilderness 40 16.0% 14 4 5 6 1 4 2 22 New River Mountains 8 3.2% 5 2 2 23 Cooley Mountain 6 2.4% 4 2 2 24 Deadman Creek/ Mazatzal 20 8.0% 11 1 1 5 2 25 Camp Creek/ New River Mesa 16 6.4% 5 2 2 3 1 26 Salt River Watershed 45 18.0% 14 3 6 6 2 4 7 27 Four Peaks 10 4.0% 6 1 2 1 1 2 1 1 2 1 1 2 1 1 2 1 1 2 1 1 2 1 1 1 2 1 1 1 2 1 1 1 2 1 1 1 1 1 1 1 1 1 1 1				-
22 New River Mountains 8 3.2% 5 2 23 Cooley Mountain 6 2.4% 4 2 24 Deadman Creek/ Mazatzal 20 8.0% 11 1 1 5 2 25 Camp Creek/ New River Mesa 16 6.4% 5 2 2 3 1 26 Salt River Watershed 45 18.0% 14 3 6 6 2 4 27 Four Peaks 10 4.0% 6 1 2 1 28 Campaign Creek/ Superstition Mountains 8 3.2% 4 1 2 1 29 Apache Peaks 10 4.0% 6 - - 3 30 Pinal Creek/ Webster Mountain 8 3.2% 5 2 - 1 - 32 Barge Canyon/ Superstition Mountains 10 4.0% 5 1 1 1 1 34 Ash Flat 23 9.2% 13 2 3 3 2 <t< td=""><td></td><td></td><td></td><td></td></t<>				
23 Cooley Mountain 6 2.4% 4 2 24 Deadman Creek/ Mazatzal 20 8.0% 11 1 1 5 2 25 Camp Creek/ New River Mesa 16 6.4% 5 2 2 3 1 26 Salt River Watershed 45 18.0% 14 3 6 6 2 4 7 27 Four Peaks 10 4.0% 6 1 2 1 1 2 1 1 2 1 1 2 1 1 2 1 1 2 1 1 2 1 1 2 1 <td></td> <td></td> <td></td> <td>0</td>				0
24 Deadman Creek/ Mazatzal 20 8.0% 11 1 1 5 2 25 Camp Creek/ New River Mesa 16 6.4% 5 2 2 3 1 26 Salt River Watershed 45 18.0% 14 3 6 6 2 4 27 Four Peaks 10 4.0% 6 1 2 1 28 Campaign Creek/ Superstition Mountains 8 3.2% 4 1 2 1 29 Apache Peaks 10 4.0% 6 1 2 1 30 Pinal Creek 5 2.0% 4 1 1 1 1 32 Barge Canyon/ Superstition Mountains 3 1.2% 2 1 1 1 33 Sawtooth Ridge/ Superstition Mountains 10 4.0% 5 1 1 1 1 34 Ash Flat 23 9.2% 13 2 3 3 2 2 36 Mescal Creek/ Upper Gila River 7 2.8% 5 1 1 1 37 Dripping Spring Mountains <td< td=""><td></td><td></td><td></td><td></td></td<>				
25 Camp Creek/ New River Mesa 16 6.4% 5 2 2 3 1 26 Salt River Watershed 45 18.0% 14 3 6 6 2 4 7 27 Four Peaks 10 4.0% 6 1 2 1 2 1 28 Campaign Creek/ Supersition Mountains 8 3.2% 4 1 2 1 1 2 1 29 Apache Peaks 10 4.0% 6 - - 3				
26 Salt River Watershed 45 18.0% 14 3 6 6 2 4 4 27 Four Peaks 10 4.0% 6 1 2 1 28 Campaign Creek/ Superstition Mountains 8 3.2% 4 1 2 1 29 Apache Peaks 10 4.0% 6 3 3 3 30 Pinal Creek 5 2.0% 4 1 2 1 3 31 Pinto Creek/ Webster Mountain 8 3.2% 5 2 1 1 32 Barge Canyon/ Superstition Mountains 3 1.2% 2 1 1 33 Sawtooth Ridge/ Superstition Mountains 10 4.0% 5 1 1 1 34 Ash Flat 23 9.2% 13 2 3 3 2 2 36 Mescal Creek/ Upper Gila River 7 2.8% 5 1 1 1 1 37 Dripping Spring Mountains 5 2.0% <				
27 Four Peaks 10 4.0% 6 1 2 1 28 Campaign Creek/ Superstition Mountains 8 3.2% 4 1 2 1 29 Apache Peaks 10 4.0% 6 3 3 30 Pinal Creek 5 2.0% 4 3 3 3 31 Pinto Creek/ Webster Mountain 8 3.2% 5 2 1 1 32 Barge Canyon/ Superstition Mountains 3 1.2% 2 1 1 33 Sawtooth Ridge/ Superstition Mountains 10 4.0% 5 1 1 1 34 Ash Flat 23 9.2% 13 2 3 3 2 35 Pinal Mountains 15 6.0% 7 1 2 2 2 36 Mescal Creek/ Upper Gila River 7 2.8% 5 1 1 1 37 Dripping Spring Mountains 5 2.0% 3 2 5 2 39 B				•
28 Campaign Creek/ Superstition Mountains 8 3.2% 4 1 2 1 29 Apache Peaks 10 4.0% 6 3 3 30 Pinal Creek 5 2.0% 4 3 3 31 Pinto Creek/ Webster Mountain 8 3.2% 5 2 1 1 32 Barge Canyon/ Superstition Mountains 3 1.2% 2 1 1 1 33 Sawtooth Ridge/ Superstition Mountains 10 4.0% 5 1 1 1 1 34 Ash Flat 23 9.2% 13 2 3 3 2 2 35 Pinal Mountains 15 6.0% 7 1 2 2 2 36 Mescal Creek/ Upper Gila River 7 2.8% 5 1 1 1 37 Dripping Mountains 5 2.0% 3 2 5 2 2 38 Bonita Creek/ Gila Box Wilderness 15 6.0% 6 2 5 <td></td> <td></td> <td></td> <td></td>				
29 Apache Peaks 10 4.0% 6 3 30 Pinal Creek 5 2.0% 4 1 31 Pinto Creek/ Webster Mountain 8 3.2% 5 2 1 32 Barge Canyon/ Superstition Mountains 3 1.2% 2 1 1 33 Sawtooth Ridge/ Superstition Mountains 10 4.0% 5 1 1 1 34 Ash Flat 23 9.2% 13 2 3 3 2 35 Pinal Mountains 15 6.0% 7 1 2 2 2 36 Mescal Creek/ Upper Gila River 7 2.8% 5 1 1 1 37 Dripping Spring Mountains 5 2.0% 3 1 1 1 38 Bonita Creek/ Gila Box Wilderness 15 6.0% 6 2 5 2 2 39 Blue River/ Eagle Creek 43 17.2% 14 4 8 9 3 4 40 Santa T				
30 Pinal Creek 5 2.0% 4 31 Pinto Creek/ Webster Mountain 8 3.2% 5 2 1 32 Barge Canyon/ Superstition Mountains 3 1.2% 2 1 1 33 Sawtooth Ridge/ Superstition Mountains 10 4.0% 5 1 1 1 34 Ash Flat 23 9.2% 13 2 3 3 2 35 Pinal Mountains 15 6.0% 7 1 2 2 2 36 Mescal Creek/ Upper Gila River 7 2.8% 5 1 1 1 37 Dripping Spring Mountains 5 2.0% 3 1 1 1 38 Bonita Creek/ Gila Box Wilderness 15 6.0% 6 2 5 2 2 39 Blue River/ Eagle Creek 43 17.2% 14 4 8 9 3 3 40 Santa Teresa Mountains 7 2.8% 4 1 1 1 1				
31 Pinto Creek/ Webster Mountain 8 3.2% 5 2 1 32 Barge Canyon/ Superstition Mountains 3 1.2% 2 1 1 33 Sawtooth Ridge/ Superstition Mountains 10 4.0% 5 1 1 1 34 Ash Flat 23 9.2% 13 2 3 3 2 35 Pinal Mountains 15 6.0% 7 1 2 2 2 36 Mescal Creek/ Upper Gila River 7 2.8% 5 1 1 1 37 Dripping Spring Mountains 5 2.0% 3 1 1 1 38 Bonita Creek/ Gila Box Wilderness 15 6.0% 6 2 5 2 2 39 Blue River/ Eagle Creek 43 17.2% 14 4 8 9 3 1 40 Santa Teresa Mountains 7 2.8% 4 1 1 1 41 Gila Mountains/ Superb 4 1.6% 2 6				•
32 Barge Canyon/ Superstition Mountains 3 1.2% 2 33 Sawtooth Ridge/ Superstition Mountains 10 4.0% 5 1 1 1 34 Ash Flat 23 9.2% 13 2 3 3 2 35 Pinal Mountains 15 6.0% 7 1 2 2 2 36 Mescal Creek/ Upper Gila River 7 2.8% 5 1 1 1 37 Dripping Spring Mountains 5 2.0% 3 1 1 1 38 Bonita Creek/ Gila Box Wilderness 15 6.0% 6 2 5 2 39 Blue River/ Eagle Creek 43 17.2% 14 4 8 9 3 1 40 Santa Teresa Mountains 7 2.8% 4 1 1 1 41 Gila Mountains/ Superb 4 1.6% 2 5 2 1 42 Blue Creek/ Lemmons Canyon 7 2.8% 4 3 3 3				
33 Sawtooth Ridge/ Superstition Mountains 10 4.0% 5 1 1 1 34 Ash Flat 23 9.2% 13 2 3 3 2 35 Pinal Mountains 15 6.0% 7 1 2 2 36 Mescal Creek/ Upper Gila River 7 2.8% 5 1 1 1 37 Dripping Spring Mountains 5 2.0% 3 1 1 1 38 Bonita Creek/ Gila Box Wilderness 15 6.0% 6 2 5 2 39 Blue River/ Eagle Creek 43 17.2% 14 4 8 9 3 7 40 Santa Teresa Mountains 7 2.8% 4 1 1 1 41 Gila Mountains/ Superb 4 1.6% 2 1 1 1 42 Blue Creek/ Lemmons Canyon 7 2.8% 4 3 3 3 43 Aravaipa Watershed 41 16.4% 15 2 6				
34 Ash Flat 23 9.2% 13 2 3 3 2 35 Pinal Mountains 15 6.0% 7 1 2 2 36 Mescal Creek/ Upper Gila River 7 2.8% 5 1 1 37 Dripping Spring Mountains 5 2.0% 3 1 1 38 Bonita Creek/ Gila Box Wilderness 15 6.0% 6 2 5 2 39 Blue River/ Eagle Creek 43 17.2% 14 4 8 9 3 4 40 Santa Teresa Mountains 7 2.8% 4 1 1 1 41 Gila Mountains/ Superb 4 1.6% 2 5 1 1 42 Blue Creek/ Lemmons Canyon 7 2.8% 4 3 3 4 43 Aravaipa Watershed 41 16.4% 15 2 6 7 2 4 44 Pinaleno Mountains 35 14.0% 14 1 4 1 7 2 4				
35 Pinal Mountains 15 6.0% 7 1 2 2 36 Mescal Creek/ Upper Gila River 7 2.8% 5 1 1 37 Dripping Spring Mountains 5 2.0% 3 1 1 38 Bonita Creek/ Gila Box Wilderness 15 6.0% 6 2 5 2 39 Blue River/ Eagle Creek 43 17.2% 14 4 8 9 3 7 40 Santa Teresa Mountains 7 2.8% 4 1 1 1 41 Gila Mountains/ Superb 4 1.6% 2 5 1 1 42 Blue Creek/ Lemmons Canyon 7 2.8% 4 3 3 1 43 Aravaipa Watershed 41 16.4% 15 2 6 7 2 4 44 Pinaleno Mountains 35 14.0% 14 1 4 1 7 2 4				2 .
36 Mescal Creek/ Upper Gila River 7 2.8% 5 1 1 37 Dripping Spring Mountains 5 2.0% 3 1 38 Bonita Creek/ Gila Box Wilderness 15 6.0% 6 2 5 2 39 Blue River/ Eagle Creek 43 17.2% 14 4 8 9 3 7 40 Santa Teresa Mountains 7 2.8% 4 1 1 1 1 41 Gila Mountains/ Superb 4 1.6% 2 - 1 1 42 Blue Creek/ Lemmons Canyon 7 2.8% 4 3 - 1 1 43 Aravaipa Watershed 41 1.6% 2 - - 1 1 43 Aravaipa Watershed 41 16.4% 15 2 6 7 2 4 44 Pinaleno Mountains 35 14.0% 14 1 4 1 7 2 7				
37 Dripping Spring Mountains 5 2.0% 3 1 38 Bonita Creek/ Gila Box Wilderness 15 6.0% 6 2 5 2 39 Blue River/ Eagle Creek 43 17.2% 14 4 8 9 3 4 40 Santa Teresa Mountains 7 2.8% 4 1 1 1 41 Gila Mountains/ Superb 4 1.6% 2 - 1 1 42 Blue Creek/ Lemmons Canyon 7 2.8% 4 3 - 1 1 43 Aravaipa Watershed 41 16.4% 15 2 6 7 2 4 44 Pinaleno Mountains 35 14.0% 14 1 4 1 7 2 4				
38 Bonita Creek/ Gila Box Wilderness 15 6.0% 6 2 5 2 39 Blue River/ Eagle Creek 43 17.2% 14 4 8 9 3 40 Santa Teresa Mountains 7 2.8% 4 1 1 41 Gila Mountains/ Superb 4 1.6% 2 1 1 42 Blue Creek/ Lemmons Canyon 7 2.8% 4 3 3 43 Aravaipa Watershed 41 16.4% 15 2 6 7 2 4 44 Pinaleno Mountains 35 14.0% 14 1 4 1 7 2 4				
39 Blue River/ Eagle Creek 43 17.2% 14 4 8 9 3 4 40 Santa Teresa Mountains 7 2.8% 4 1 1 1 41 Gila Mountains/ Superb 4 1.6% 2 1 1 1 42 Blue Creek/ Lemmons Canyon 7 2.8% 4 3 3 4 43 Aravaipa Watershed 41 16.4% 15 2 6 7 2 4 44 Pinaleno Mountains 35 14.0% 14 1 4 1 7 2 4			-	
40 Santa Teresa Mountains 7 2.8% 4 1 1 41 Gila Mountains/ Superb 4 1.6% 2 1 Beardtongue Penstemon 7 2.8% 4 3 42 Blue Creek/ Lemmons Canyon 7 2.8% 4 3 43 Aravaipa Watershed 41 16.4% 15 2 6 7 2 4 44 Pinaleno Mountains 35 14.0% 14 1 4 1 7 2 7				
41 Gila Mountains/ Superb 4 1.6% 2 1 Beardtongue Penstemon 7 2.8% 4 3 42 Blue Creek/ Lemmons Canyon 7 2.8% 4 3 43 Aravaipa Watershed 41 16.4% 15 2 6 7 2 4 44 Pinaleno Mountains 35 14.0% 14 1 4 1 7 2 4				6
Beardtongue Penstemon 7 2.8% 4 3 42 Blue Creek/ Lemmons Canyon 7 2.8% 4 3 43 Aravaipa Watershed 41 16.4% 15 2 6 7 2 4 44 Pinaleno Mountains 35 14.0% 14 1 4 1 7 2 4			7	
42 Blue Creek/Lemmons Canyon 7 2.8% 4 3 43 Aravaipa Watershed 41 16.4% 15 2 6 7 2 4 44 Pinaleno Mountains 35 14.0% 14 1 4 1 7 2 4	b 2 1	1.6%	4	41 Gila Mountains/ Superb
43 Aravaipa Watershed4116.4%152672444 Pinaleno Mountains3514.0%14141724				-
44 Pinaleno Mountains 35 14.0% 14 1 4 1 7 2 4			7	· · · · · · · · · · · · · · · · · · ·
		16.4%	41	
	% 14 1 4 1 7 2 1	14.0%	35	
46 Kielberg Canyon 7 2.8% 5 1	5 1	2.8%	7	46 Kielberg Canyon
47 Knight Canyon/ Thompson Canyon 2 0.8% 2	2	0.8%	2	47 Knight Canyon/ Thompson Canyon
48 Buehman Canyon/ Bingham Ciénega 10 4.0% 4 1 2 1 1	5 4 1 2 1 1	4.0%	10	48 Buehman Canyon/ Bingham Ciénega
49 Dos Cabezas/ Pinaleno Foothills 10 4.0% 6 1 2	6 1 2	4.0%	10	
50 Pusch Ridge/ Sabino Creek 28 11.2% 9 1 3 2 3 2 7	% 9 1 3 2 3 2 1	11.2%	28	50 Pusch Ridge/ Sabino Creek
51 Langford Mountains 1 0.4% 1			1	-

Table 13 continued.

Area	# Conservation Area Name	Total	Proportion o	f CON	ISERVATIO		RGE	ETS BY TAX		GROU	IP
		Conservation Targets	Ecoregion Targets	Ecological System	Amphibian	Bird	Fish	Invertebrate	Mammal	Reptile	Plant
52	Peloncillo Mountains/ Lordsburg Playas and Valley	7	2.8%	4		1				1	1
53	Winchester Mountains/ Allen Flat/ Willcox Playa	53	21.2%	15	3	11	6	1	7	2	8
54	Tanque Verde Ridge	18	7.2%	7	1	1			4	1	4
55	Comobabi Wash	3	1.2%	3							
56	San Pedro River/ Little Dragoon Mountai	ns 8	3.2%	6		1					1
57	Helmet Peak	6	2.4%	1		1		1	2		1
58	Chiricahua Mountains	62	24.8%	14	2	7	3	2	11	4	19
59	Dragoon Mountains	16	6.4%	4	1	2			4		5
60	Baboquivari Mountains	15	6.0%	6		1			1		7
61	Sierrita Mountains/ Black Hills	9	3.6%	5	1	2					1
62	San Pedro River/ Mule Mountains	25	10.0%	6	2	7	2		2	2	4
63	Altar Valley	28	11.2%	10	1	8			5	1	3
64	Big Hatchet Mountains	6	2.4%	4				2			
65	Atascosa/ Pajarito Mountains	53	21.2%	8	4	10	4	2	6	2	17
	Huachuca Mountains Grassland Valley Complex	119	47.6%	18	7	20	8	6	13	9	38
	Sierra San Luis/ Peloncillo Mountains	71	28.4%	15	3	15	9	3	10	7	9
	Patagonia Mountains	12	4.8%	10	0	4	0	Ū	3	1	3
	El Fresnal Arroyo	3	1.2%	2		1			U	•	Ŭ
	Arroyo La Ciénega	7	2.8%	4		3					
	Sierra Cibuta/ Sierra Pinito	, 19	7.6%	6	3	9				1	
	Sierra Cibuta/ Punta de Agua	2	0.8%	2	5	3				1	
	Sierra Los Azules/ Arroyo Los Azules	2	0.0 <i>%</i> 3.6%	6		2			1		
	Grassland	-									
	Canon El Pulpito	5	2.0%	2	1	1			1		
75	Arroyo Bambuto/ Rio Magdalena	10	4.0%	3		2	1			2	2
	Sierra Buenos Aires	4	1.6%	4							
77	Cerro El Picacho/ Upper Rio Sonora	20	8.0%	4		8	5			1	2
	Sierra La Madera	5	2.0%	3	1	1					
	Sierra Azul	6	2.4%	4		1			1		
80	Mesa Las Guacamayas/ Sierra El Palom	o 4	1.6%	4							
81	Canon La Palma	4	1.6%	3							1
82	Sierra El Tigre/ Rio Bavispe	57	22.8%	10	8	16	8		6	3	6
	Rio Fronteras	23	9.2%	7	1	7	5			2	1
84	Arroyo Agua Caliente/ Sierra Jucaral	24	9.6%	5	1	12	2			2	2
85	Sierra El Carmen	2	0.8%	2							
86	Arroyo La Sauceda/ Cerro Caloso	5	2.0%	2	3						
87	Sierra La Sandia/ Sierra La Madera	4	1.6%	4							
88	Cordon El Alamo	6	2.4%	3		3					
89	Sierra El Oso/ Sierra Verde	5	2.0%	3	1					1	
90	Sierra Aconchi	14	5.6%	3	3	5			1	1	1
91	Sierra Del Jaralito	3	1.2%	2		1					

Table 14. Comparison of conservation areas by target richness. Rare targets are those with G1 or G2 ranks. Areas are sorted by proportion of all ecoregional conservation targets present in each, then by size.

(iii) Laiges Laiges Laiges Laiges GAP1 GAP2 GAP3 66 Huachuca Mountains Grassland 569,000 52 18 119 47.8% 766 1.4 5.5 26.5 67 Sierra San Luis/ Pednotillo Mountains 757.500 22 15 71 28.5% 295 0.3 2.0 294 9 Upper Verde River Watershed 107.500 22 14 62 24.4% 2.44 0.1 15.7 63.0 25 Sierra El Tiger/ Rio Bavispe 310.00 13 10 57 22.9% 113 1.9 6.7 10.3 26 Salt Niver Watershed 230,500 15 14 45 18.1% 95 4.4 22.8 21 Tont Creek 33.5000 13 44 53 14.1% 86 0.4 76.9 21 Tont Creek 35.000 11 14 35 14.1% 15 92.4 1.3	Area #	Conservation Area Name	Area Size (ha)	Rare and Endemic Targets	System Targets	Total Conservation Targets	Proportion of Ecoregion Targets	Total Target Occurrences	-		%) of Are ed Statu	-
Valley Complex 67 Sierra San Luis/ Peloncillo Mountains 71, 57,500 22 15 71 28.5% 295 0.3 2.0 29.4 9 Upper Verde River Watershed 312,000 23 16 65 26.1% 244 0.1 15.7 63.0 58 Chiricahua Mountains 107,500 22 14 62 24.9% 244 0.1 15.7 63.00 53 Winchester Mountains/ Allen Flat/ 203,500 11 15 53 21.3% 198 1.1 1.9 6.7 10.3 Wilcox Playa 210 203,500 15 14 45 11.8 1.9 2.0 2.8 1.2 81.5 2.1 2.8 1.2 2.1 2.8 1.2 2.1 2.8 1.2 2.1 2.1 2.1 2.8 1.2 4.1 2.8 1.2 4.1 2.4 2.8 1.2 8.1 2.4 2.8 1.2 8.1 2.4 2.5 4.1 1.8 3.9			(na)	Targets		Targets	Targets		GAP 1	GAP 2	GAP 3	GAP 4
9 Upper Verde River Watershed 312.00 23 16 65 28.1% 244 0.1 15.7 63.0 58 Chriticahua Mountains 107.500 22 14 62 24.9% 247 4.8 26.9 25.2 25 Sierra El Tigre/ Rio Bavispe 30.00 13 10 57 22.9% 146 15 15 14 45 18.1% 95 4.4 22.8 27.8	66		569,00	0 52	18	119	47.8%	786	1.4	5.5	26.5	66.5
58 Chiricahua Mountains 107,00 22 14 62 24.9% 247 4.8 26.9 25.2 62 Sierra El Tigre/ Rio Bavispe 381,000 13 10 57 22.9% 146 15.0 15.0 53 Wincox Playa 203,500 11 15 53 21.3% 198 1.1 2.1 59.7 26 Salt River Watershed 203,000 15 14 45 18.1% 65 4.2 28.9 28 Bue River/ Eagle Creek 351,000 13 14 40 16.1% 81 1.8 5.0 2.1 21 Tonto Creek/ Helispate Wildernes 9.2500 8 14 40 16.1% 89 2.8 11.2% 58 66.0 2.4 24 Phaleno Mountains 49,500 10 2.8 11.2% 59 1.3 8.6 50 Pusch Ridge/ Sabino Creek 21,000 8 9.2 11.4 15 Agar Valley 55 60 2.4 11.4 14 6 11.4 <td< td=""><td>67</td><td>Sierra San Luis/ Peloncillo Mountains</td><td>757,50</td><td>0 22</td><td>15</td><td>71</td><td>28.5%</td><td>295</td><td>0.3</td><td>2.0</td><td>29.4</td><td>68.3</td></td<>	67	Sierra San Luis/ Peloncillo Mountains	757,50	0 22	15	71	28.5%	295	0.3	2.0	29.4	68.3
58 Chiricahua Mountains 107,00 22 14 62 24.9% 146 15.0 63 Alascoar Pajarito Mountains 107,00 19 8 53 21.3% 198 1.1 2.1 59.7 53 Winchester Mountains/ Allen Flat/ 203,00 15 14 45 18.1% 198 1.1 8.1 53 21.3% 119 6.7 10.3 26 Salt River Watershed 203,000 15 14 45 18.1% 65 4.2 28 21 Tonto Creek/ Hellsgate Wildernes 92,500 8 14 40 16.1% 81 1.8 5.0 2.6 5.4 23 Atar Valley 56,500 4 10 28 11.2% 58 66.0 2.4 44 Phaleno Mountains 49,500 11 14 35 14.1% 59 1.3 8.6 66.0 2.4 11.2% 58 66.0 2.4 25 San Lefr Niver/ Mue Mountains 44,500 5 10 27 10.8% <td< td=""><td>9</td><td>Upper Verde River Watershed</td><td>312,00</td><td>0 23</td><td>16</td><td>65</td><td>26.1%</td><td>244</td><td>0.1</td><td>15.7</td><td>63.0</td><td>19.1</td></td<>	9	Upper Verde River Watershed	312,00	0 23	16	65	26.1%	244	0.1	15.7	63.0	19.1
65 Atascosa/ Pajarito Mountains 107,000 19 8 53 21.3% 198 1.1 2.1 69.7 53 Winkovs Playa 203,500 15 14 45 18.1% 95 -4.4 22.8 26 Salt River Watershed 236,500 15 14 45 18.1% 95 -4.2 28.8 29 Blue River/Lagle Creek 351,000 13 14 43 17.3% 119 18.2 26.5 54.2 43 Aravaipa Watershed 136,500 9 15 41 16.65% 81 18.2 26.500 28.11/2% 95 61.5 11.4 50 Pusch Ridge/Sabino Creek 21,000 8 9 28 11.2% 95 61.5 11.4 15 Apua Fria River/ Sycamore Mesa 79,000 5 10 28 11.2% 95 61.5 11.4 15 Apua Fria River/ Sycamore Mesa 73.000 5 6 27 39.2% 32 12.7 23 Rof Tontersk 123,500			107,50	0 22	14	62	24.9%	247	4.8	26.9	25.2	42.4
65 Atascosa/ Pajarito Mountains 107,000 19 8 53 21.3% 198 1.1 2.1 69.7 53 Winkovs Playa 203,500 15 14 45 18.1% 95 -4.4 22.8 26 Salt River Watershed 236,500 15 14 45 18.1% 95 -4.2 28.8 29 Blue River/Lagle Creek 351,000 13 14 43 17.3% 119 18.2 26.5 54.2 43 Aravaipa Watershed 136,500 9 15 41 16.65% 81 18.2 26.500 28.11/2% 95 61.5 11.4 50 Pusch Ridge/Sabino Creek 21,000 8 9 28 11.2% 95 61.5 11.4 15 Apua Fria River/ Sycamore Mesa 79,000 5 10 28 11.2% 95 61.5 11.4 15 Apua Fria River/ Sycamore Mesa 73.000 5 6 27 39.2% 32 12.7 23 Rof Tontersk 123,500	82	Sierra El Tigre/ Rio Bavispe	381,00	0 13	10	57	22.9%	146			15.0	83.6
53 Willcox Playa 11 15 53 21.3% 131 1.9 6.7 10.3 Willcox Playa 230,500 15 14 45 18.1% 95 .4.4 22.8 39 Blue River/ Eagle Creek 351,000 13 14 43 17.3% 119 1.8 2.6 54.2 24 Aravaipa Watershed 136,500 9 15 41 46.5% 81 1.8 5.9 21.6 54.4 53 65.0 0.2 22 13.2 53 65.0 0.29.2 63 41.1% 98 0.4 76.9 29.4 63.8 65.0 28 11.2% 53 65.0 29.4 1.3 84.6 6 64.5 1.0 28 11.2% 53 61.5 1.1 84.6 6 61.5 1.3 84.6 6 61.5 1.3 84.6 6 0.3 8.2 9.4 4.3 1.4 435 66.0 29.4 9.6% 43 1.4 4.3 1.6 6.4.9 29 1.6 7.		e .	107,00	0 19	8	53		198	1.1	2.1	59.7	37.1
26 Salt River Watershed 230,500 15 14 43 17.3% 119 1.8 2.6 5.4 39 Blue River/ Eagle Creek 351,000 13 14 43 17.3% 119 1.8 2.6 5.4 21 Tonto Creek/ Hellsgate Wilderness 92,500 8 14 40 16.1% 98 0.4 76.9 50 Pusch Ridge/ Sabino Creek 21,000 8 9 2.8 11.2% 53 65.0 0.0 29.2 63 Atar Valley 56,600 4 10 2.8 11.2% 59 1.3 84.6 6 Burro Creek Watershed 158,000 5 10 2.7 10.8% 55 6.0 2.4 4.8 36 0.3 1.4 44 Aroxy Agua Caliente' Sierra Jucaral 55,000 4 12 2.8 8% 36 0.3 8.2 44 Aroxy Agua Caliente' Sierra Jucaral 55,000 2 7 2.3 9.2% 2.9 0.8 8.6 7 2.9 7.5		Winchester Mountains/ Allen Flat/	203,50	0 11	15	53	21.3%	131	1.9	6.7	10.3	81.0
39 Blue River/ Eagle Creek 351,000 13 14 43 17.3% 119 1.8 2.6. 21.6 41 Aravaipa Watershed 136,500 9 15 41 10.6% 81 1.8 5.9 21.6 21 Tonto Creek/ Hellsgate Wilderness 92,00 11 14 43 11.2% 53 66.0 0.0 29.2 50 Pusch Ridge/ Sabino Creek 21,000 8 9 28 11.2% 59 61.5 11.4 15 Agua Fria River/ Sycamore Mesa 79,000 5 10 28 11.2% 59 61.5 1.6 25 61.0 24 6.6 25 1.0.6% 73 35.3 14.7 6 Buro Creek Watershed 158,000 4 5 24 9.6% 43 2 2 24 34.3 14.7.3% 36.3 14.7.3% 35.3 14.7.3% 36.3 24.1.2 24.4 34 Arsh Flat 166,000 2 13 23 9.2% 29 .8.6 24.2	26		230.50	0 15	14	45	18.1%	95		4.4	22.8	68.1
43 Aravaipa Watershed 136,500 9 15 41 16.5% 81 1.8 5.9 21.6 21 Tonto Creek/ Hellsgate Wilderness 92,500 8 14 40 16.1% 92 13.2 81.5 44 Pinaleno Mountains 49,500 11 14 35 14.1% 92 65.0 0.0 29.2 63 Altar Valley 56,500 4 10 28 11.2% 55 61.5 11.4 15 Agua Fria River Systamore Mesa 79,000 5 10 27 10.8% 55 6.0 29.4 62 San Pedro River/ Mule Mountains 45,500 5 6 25 10.0% 73 35.3 1.4.7 44 Arroy Agua Caliente/ Sierra Jucaral 55,000 4 10 22 8.9% 36 0.0.3 82.8 24 Arroya Agua Caliente/ Sierra Jucaral 123,500 5 7 23 9.2% 29 .0.8 3.6 24 Healapal Mountains 38,500 0 10 22 8.8% 36 0.3 82.1 24 Teacach/ Upper Rio									1.8			39.0
21 Tonto Oreek/ Hellsgate Wilderness 92,500 8 14 40 16.1% 92 13.2 81.5 44 Pinaleno Mountains 49,500 11 14 35 14.1% 98 0.4 76.9 50 Pusch Ridge/ Sabino Creek 21,000 8 928 11.2% 59 61.5 11.4 15 Agua Fria River/ Sycamore Mesa 79,000 5 10 28 11.2% 59 61.0 24 6 Buro Creek Watershed 156,000 5 6 25 10.0% 73 35.3 14.7 84 Arroyo Agua Caliente/ Sierra Jucaral 55,000 4 5 24 9.6% 43 14.7 34 Ash Flat 166,000 2 13 23 9.2% 29 .0.8 3.6 7 Cerro El Picacho/ Upper Rio Sonora 51,000 6 11 20 8.0% 22 7.50 17.6 7 Sierro Cituda/ Sierra Pinito 45.500 0 6 19 7.23 9.76% 29		5										62.6
44 Pinaleno Mountains 49,500 11 14 35 14.1% 98 0.4 76.9 50 Pusch Ridge' Sabino Creek 21,000 8 9 28 11.2% 53 66.0 0.0 29.2 3 Altar Valley 56,500 4 10 28 11.2% 59 61.5 11.4 15 Agua Fria River/ Sycamore Mesa 79,000 5 10 27 10.8% 55 6.0 29.4 6 Euro Creek Watershed 158,000 5 7 23 9.2% 22 1.2 34 Ash Flat 166,000 2 13 23 9.2% 22 0.8 3.6 24 Deadman Creek/ Mazatzal Wildemess 22,000 4 11 20 8.0% 22 7.5 17.6 7 Cero EI Picach/ Upper Rio Sonora 51,000 6 4 20 8.0% 22 7.5 17.6 59 Dragon Mountains 10,500 4 4 16 6.4% 23 84.26 50		•							1.0			1.7
50 Pusch Ridge/ Sabino Creek 21,000 8 9 28 11.2% 53 65.0 0.0 29.2 63 Altar Valley 56,500 4 10 28 11.2% 95 61.5 11.4 15 Agua Fina River/ Sycamore Mesa 79,000 5 10 27 10.8% 55 6.0 29.4 62 San Pedro River/ Mule Mountains 44,500 5 6 25 10.0% 73 35.3 14.7 84 Arroyo Agua Caliente/ Siera Jucaral 56,00 4 5 24 9.6% 43 14.7 34 Ash Flat 166,000 2 113 23 9.2% 32 1.2 34 Ash Flat 166,000 2 113 23 9.2% 22 7.9 1.6 77 Cerro El Picacho/ Upper Rio Sonora 51,000 6 4 20 8.9% 22 7.9 1.6 71 Sierra Cibuta/ Sierra Pinito 45,500 0 6 1.9 7.2% 6 6.9.2 3.5.7		5							0.4			19.7
63 Altar Valley 56,500 4 10 28 11.2% 95 61.5 11.3 84.6 15 Agua Fria River/ Sycamore Mesa 79,000 5 10 27 10.8% 55 6.0 29.4 62 San Pedro River/ Mule Mountains 44,500 5 6 25 10.0% 73 35.3 14.7 84 Arroyo Agua Caliente/ Sierra Jucaral 55.00 4 5 24 99.2% 32 1.2 3 38 Rio Fronteras 123.00 5 7 23 9.2% 29 0.8 8.6 24 Deadman Creek/ Mazatzal Wilderness 22.00 4 11 20 8.0% 22 75.9 17.6 7 Cerro El Picacho/ Upper Rio Sonora 51.000 6 14 20 8.0% 22 75.9 17.6 45 Tanque Verde Ridge 11.500 2 7 18 7.2.% 26 69.2 3.5 59 Dragoon Mountains 9,500 3 7 15 6.0% 21 <td></td> <td></td> <td></td> <td></td> <td></td> <td></td> <td></td> <td></td> <td></td> <td>0.0</td> <td></td> <td>0.3</td>										0.0		0.3
15 Agua Fria River/ Sycamore Mesa 79,000 5 10 28 11.2% 59 1.3 84.6 6 Burro Creek Watershed 156,000 5 10 27 10.8% 55 6.0 29.4 82 San Pedro River/ Mule Mountains 44,500 5 6 22 9.6% 43 14.7 83 Rio Fronteras 123,500 5 7 23 9.2% 32 1.2 34 34 Ash Flat 166,000 2 13 23 9.2% 29 0.8 36.28 24 Deadman Creek/ Mazatzal Wilderness 22,000 4 11 20 8.0% 22 75.9 17.6 77 Cerro El Picacho/ Upper Rio Sonora 51,000 6 4 20 8.0% 22 75.9 17.6 71 Sierra Cibuta/ Sierra Pinito 45,500 0 6 4.20 8.0% 29 .89.7 18 Caryon Creek Complex 12,000 1 3 16 6.4% 29 .50.5 5 15 <td></td> <td></td> <td></td> <td></td> <td></td> <td></td> <td></td> <td></td> <td></td> <td>0.0</td> <td></td> <td>27.1</td>										0.0		27.1
6 Burro Creek Watershed 158,000 5 10 27 10.8% 55 6.0 29.4 62 San Pedro River/ Mule Mountains 44,500 5 6 25 10.0% 73 35.3 14.7 84 Arroyo Agua Caliente/ Sierra Jucaral 55,000 4 5 24 9.6% 43 34 Ash Flat 166,000 2 13 23 9.2% 29 0.8 36.2 24 Deadman Creek/ Mazatzal Wilderness 22,000 4 11 20 8.0% 22 7.5.9 17.6 7 Cerro El Picacho/ Upper Rio Sonora 51,000 6 44 20 8.0% 22 75.9 17.8 54 Tanque Verde Ridge 11.500 2 7 18 7.2% 26 69.2 .3.5 59 Dragoon Mountains 10.500 4 416 6.4% 29 .807 18 Canyon Creek Complex 12.000 1 3 16 6.4% 23 .84.8 59 Dragoon Mountains		,							01.0	13		10.6
62 San Pedro River/ Mule Mountains 44,500 5 6 25 10.0% 73 35.3 14.7 84 Arroyo Agua Caliente/ Sierra Jucaral 55,000 4 5 24 9.6% 43 88 Rio Fronteras 123,500 5 7 23 9.2% 29 0.8 3.6 2 Hualapai Mountains 38,500 0 10 22 8.8% 36 0.3 82.8 24 Deadman Creek/ Mazatzal Wilderness 22,000 4 11 20 8.0% 22 75.9 17.6 7 Caro El Picacho/ Upper Rio Sonora 51,000 6 4 20 8.0% 22 75.9 17.6 59 Dragoon Mountains 10,500 4 4 16 6.4% 29 89.7 18 Canyon Creek Complex 12,000 1 3 16 6.4% 23 8.48.8 35 Pinal Mountains 9,500 3 7 15 6.0% 21 12.9 17.4 8 Cottonwood/ Smit												62.5
84 Arroyo Agua Caliente/ Sierra Jucaral 55,000 4 5 24 9.6% 43 83 Rio Fronteras 123,500 5 7 23 9.2% 32 1.2 34 Ash Flat 166,000 2 13 23 9.2% 32 0.8 3.6 2 Hualapai Mountains 38,500 0 10 22 8.8% 36 0.3 82.8 24 Deadman Creek/ Mazatzal Wilderness 22,000 4 11 20 8.0% 22 75.9 17.6 77 Cerro El Picacho/ Upper Rio Sonora 51,000 6 4 20 8.0% 22 75.9 17.6 54 Tanque Verde Ridge 11,500 2 7 18 7.2% 26 69.2 3.5 59 Dragoon Mountains 10,500 4 4 16 6.4% 23 84.8 35 Pinal Mountains 9,500 3 7 15 6.0%									35.3	0.0		50.0
83 Rio Fronteras 123,500 5 7 23 9.2% 32 1.2 34 Ash Flat 166,000 2 13 23 9.2% 29 0.8 3.6 2 Hualapai Mountains 38,500 0 10 22 8.8% 36 0.3 82.8 24 Deadman Creek/ Mazatzal Wilderness 22,000 4 11 20 8.0% 22 75.9 17.6 71 Sierra Cibuta/ Sierra Pinito 45,500 0 66 19 7.6% 29 8.9.7 54 Tangue Verde Ridge 11,500 2 7 18 7.2% 26 69.2 3.5 55 Dragoon Mountains 10,500 4 4 16 6.4% 29 8.9.7 18 Canyon Creek Complex 12,000 1 3 16 6.4% 23 8.4.8 55 Pinal Mountains 9,500 3 7 15 6.0% 12 12.9 17.4 8 Cottonwood/ Smith Canyon 24,500 <t< td=""><td></td><td></td><td></td><td></td><td></td><td></td><td></td><td></td><td>00.0</td><td></td><td>14.7</td><td>100.</td></t<>									00.0		14.7	100.
34 Ash Flat 166,000 2 13 23 9.2% 29 0.8 3.6 2 Hualapai Mountains 38,500 0 10 22 8.8% 36 0.3 82.8 24 Deadman Creek/ Mazatzal Wildemess 22,000 4 11 20 8.0% 22 7.5 17.6 77 Cerro El Picacho/ Upper Rio Sonora 51,000 6 4 20 8.0% 22 71 Sierra Cibuta/ Sierra Pinito 45,500 0 6 19 7.6% 29 54 Tanque Verde Ridge 11,500 2 7 18 7.2% 26 69.2 3.5 59 Dragoon Mountains 10,500 4 4 16 6.4% 23 84.8 35 Pinal Mountains 9,500 3 7 15 6.0% 19 32.5 60 Baboquivari Mountains 27,500 6 6 15 6.0% 23 2.7 3.0 5.1 90 Sierra Aconchi 37,000 0 <										12		98.8
2 Hualapai Mountains 38,500 0 10 22 8.8% 36 0.3 82.8 24 Deadman Creek/ Mazatzal Wilderness 22,000 4 11 20 8.0% 22 75.9 17.6 77 Cerro El Picacho/ Upper Rio Sonora 51,000 6 4 20 8.0% 22 75.9 17.6 74 Sierra Cibuta/ Sierra Pinito 45,500 0 6 19 7.6% 29 89.7 54 Tanque Verde Ridge 11,500 2 7 18 7.2% 26 69.2 .8.7 18 Canyon Creek Complex 12,000 1 3 16 6.4% 23 .84.8 58 Bonita Creek/ Sila Box Wilderness 9,500 3 7 15 6.0% 19 .50.5 38 Bonita Creek/ Gila Box Wilderness 9,500 5 15 6.0% 23 2.7 3.0 5.1 40 Chinovaoid Smith Canyon 24,500 5 15 6.0% 23 2.7 3.0 5.1											36	91.7
24 Deadman Creek/ Mazatzal Wilderness 22,000 4 11 20 8.0% 22 75.9 17.6 77 Cerro El Picacho/ Upper Rio Sonora 51,000 6 4 20 8.0% 22 71 Sierra Cibuta/ Sierra Pinito 45,500 0 6 19 7.6% 29 54 Tanque Verde Ridge 11,500 2 7 18 7.2% 26 69.2 3.5 59 Dragoon Mountains 10,500 4 4 16 6.4% 29 89.7 18 Canyon Creek Complex 12,000 1 3 16 6.4% 23 84.8 35 Pinal Mountains 9,500 3 7 15 6.0% 19 50.5 38 Bonita Creek/ Gila Box Wilderness 9,500 4 6 15 6.0% 21 12.9 17.4 8 Cottonwood/ Smith Canyon 24,500 5 5 15 6.0% 22 0.6 18.0 9 Sierra Aconchi 37,000 0 3 <td></td> <td>15.6</td>												15.6
77 Cerro El Picacho/ Upper Rio Sonora 51,000 6 4 20 8.0% 22 71 Sierra Cibuta/ Sierra Pinito 45,500 0 66 19 7.6% 29 54 Tanque Verde Ridge 11,500 2 7 18 7.2% 26 69.2 3.5 59 Dragoon Mountains 10,500 4 4 16 6.4% 29 89.7 18 Canyon Creek Complex 12,000 1 3 16 6.4% 23 84.8 35 Pinal Mountains 9,500 3 7 15 6.0% 19 50.5 38 Bonita Creek/ Gila Box Wilderness 9,500 4 6 15 6.0% 21 12.9 17.4 80 Ottomwood/ Smith Canyon 24,500 5 5 15 6.0% 23 2.7 3.0 5.1 90 Sierra Aconchi 37,000 0 3 14 5.6% 22 0.6 18.0 9 Patagonia Mountains 5,500 5 1 <td></td> <td>•</td> <td></td> <td></td> <td></td> <td></td> <td></td> <td></td> <td></td> <td></td> <td></td> <td>0.3</td>		•										0.3
71 Sierra Cibuta/ Sierra Pinito 45,500 0 6 19 7.6% 29 54 Tanque Verde Ridge 11,500 2 7 18 7.2% 26 69.2 3.5 59 Dragoon Mountains 10,500 4 4 16 6.4% 29 88.7 18 Canyon Creek Complex 12,000 1 3 16 6.4% 23 42.0 25 Camp Creek/ New River Mesa 22,000 4 5 16 6.4% 23 84.8 5 Pinal Mountains 9,500 3 7 15 6.0% 19 50.5 38 Bonita Creek/ Gila Box Wilderness 9,500 4 6 15 6.0% 21 12.9 17.4 8 Cottonwood/ Smith Canyon 24,500 5 15 6.0% 23 2.7 3.0 5.1 90 Sierra Aconchi 37,000 0 3 14 5.6% 22 0.6 18.0 68 Patagonia Mountains 5,500 5 1										75.9	17.0	100.
54 Tanque Verde Ridge 11,500 2 7 18 7.2% 26 69.2 3.5 59 Dragoon Mountains 10,500 4 4 16 6.4% 29 89.7 18 Canyon Creek Complex 12,000 1 3 16 6.4% 27 42.0 25 Camp Creek Complex 12,000 4 5 16 6.4% 23 84.8 35 Pinal Mountains 9,500 3 7 15 6.0% 19 50.5 38 Bonita Creek/ Gila Box Wilderness 9,500 5 5 15 6.0% 19 32.5 60 Baboquivari Mountains 27,500 6 6 15 6.0% 23 2.7 3.0 5.1 90 Sierra Aconchi 37,000 0 3 14 5.6% 22 0.6 18.0 8 Patagonia Mountains 5,500 5 1 12 4.8% 13 -47.3 3 Trout Creek/ Big Sandy River Confluence 8,000 3												100.
59 Dragoon Mountains 10,500 4 4 16 6.4% 29 89.7 18 Canyon Creek Complex 12,000 1 3 16 6.4% 23 84.8 35 Pinal Mountains 9,500 3 7 15 6.0% 19 50.5 38 Bonita Creek/ Gila Box Wilderness 9,500 4 6 15 6.0% 19 32.5 60 Baboquivari Mountains 27,500 6 6 15 6.0% 19 32.5 60 Baboquivari Mountains 27,500 6 6 15 6.0% 23 2.7 3.0 5.1 90 Sierra Aconchi 37,000 0 3 14 5.6% 22 0.6 18.0 68 Patagonia Mountains 5,500 5 1 12 4.8% 13 47.3 3 Trout Creek/ Big Sandy River Confluence 8,000 3 6 12 4.8% 13 0.9 77.6 27 Four Peaks 8,000 2 <td< td=""><td></td><td></td><td></td><td></td><td></td><td></td><td></td><td></td><td>60.2</td><td></td><td>2 5</td><td>5.0</td></td<>									60.2		2 5	5.0
18 Carryon Creek Complex 12,000 1 3 16 6.4% 27 42.0 25 Camp Creek/ New River Mesa 22,000 4 5 16 6.4% 23 84.8 35 Pinal Mountains 9,500 3 7 15 6.0% 19 50.5 38 Bonita Creek/ Gila Box Wilderness 9,500 4 6 15 6.0% 21 12.9 17.4 8 Cottonwood/ Smith Canyon 24,500 5 5 15 6.0% 23 2.7 3.0 5.1 90 Sierra Aconchi 37,000 0 3 14 5.6% 22 0.6 18.0 81 Trout Creek/ Big Sandy River Confluence 8,000 3 6 12 4.8% 19 91.0 5 Trout Creek 11,500 3 5 11 4.4% 13 0.9 77.6 27 Four Peaks 8,000 2 6 10 4.0% 12 70.1 15.8 3.0 5 Trout Creek/									09.2			10.3
25 Camp Creek/ New River Mesa 22,000 4 5 16 6.4% 23 84.8 35 Pinal Mountains 9,500 3 7 15 6.0% 19 50.5 38 Bonita Creek/ Gila Box Wilderness 9,500 4 6 15 6.0% 21 12.9 17.4 8 Cottonwood/ Smith Canyon 24,500 5 5 15 6.0% 23 2.7 3.0 5.1 90 Sierra Aconchi 37,000 0 3 14 5.6% 22 0.6 18.0 68 Patagonia Mountains 5,500 5 1 12 4.8% 19 91.0 5 Trout Creek/ Big Sandy River Confluence 8,000 3 6 12 4.8% 13 47.3 3 Trout Creek/ Big Sandy River Confluence 8,000 3 5 11 4.4% 12 70.1 15.8 3.0 27 Four Peaks 8,000 2 6 10 4.0% 12 70.1 15.8 3.0 <		-		-								37.9
35 Pinal Mountains 9,500 3 7 15 6.0% 19 50.5 38 Bonita Creek/ Gila Box Wilderness 9,500 4 6 15 6.0% 21 12.9 17.4 8 Cottonwood/ Smith Canyon 24,500 5 5 15 6.0% 19 32.5 60 Baboquivari Mountains 27,500 6 6 15 6.0% 23 2.7 3.0 5.1 90 Sierra Aconchi 37,000 0 3 14 5.6% 22 0.6 18.0 68 Patagonia Mountains 5,500 5 1 12 4.8% 19 91.0 5 Trout Creek/ Big Sandy River Confluence 8,000 3 6 12 4.8% 13 47.3 3 Trout Creek Bind Indian Creek 11,500 1 3 11 4.4% 13 0.9 77.6 27 Four Peaks 8,000 2 6 10 4.0% 12 70.1 15.8 3.0 75 <td></td>												
38 Bonita Creek/ Gila Box Wilderness 9,500 4 6 15 6.0% 21 12.9 17.4 8 Cottonwood/Smith Canyon 24,500 5 5 15 6.0% 19 32.5 60 Baboquivari Mountains 27,500 6 6 15 6.0% 23 2.7 3.0 5.1 90 Sierra Aconchi 37,000 0 3 14 5.6% 22 0.6 18.0 90 Sierra Aconchi 37,000 0 7 14 5.6% 22 0.6 18.0 68 Patagonia Mountains 5,500 5 1 12 4.8% 13 47.3 3 Trout Creek/ Big Sandy River Confluence 8,000 3 6 12 4.8% 13 9 9 1.0 5 Trout Creek Big Sandy River Confluence 8,000 2 6 10 4.0% 12 70.1 15.8 3.0 20 Hassayampa River/ Bind Indian Creek 11,500 1 3 11 4.4%		•										1.8 49.5
8 Cottonwood/ Smith Canyon 24,500 5 5 15 6.0% 19 32.5 60 Baboquivari Mountains 27,500 6 6 15 6.0% 23 2.7 3.0 5.1 90 Sierra Aconchi 37,000 0 3 14 5.6% 22 0.6 18.0 4 Chino Valley 112,000 0 7 14 5.6% 22 0.6 18.0 68 Patagonia Mountains 5,500 5 1 12 4.8% 13 47.3 3 Trout Creek/ Big Sandy River Confluence 8,000 3 6 12 4.8% 13 9 9 10 5 Trout Creek Big Sandy River Confluence 8,000 1 3 11 4.4% 12 7.3 3 77.6 20 Hassayampa River/ Blind Indian Creek 11,500 1 3 11 4.4% 13 0.9 77.6 27 Four Peaks 8,000 2 6 10 4.0% 12 70.1 </td <td></td> <td></td> <td></td> <td></td> <td></td> <td></td> <td></td> <td></td> <td></td> <td>12.0</td> <td></td> <td>49.5</td>										12.0		49.5
60Baboquivari Mountains27,500666156.0%232.73.05.190Sierra Aconchi37,00003145.6%2511218.04Chino Valley112,00007145.6%220.618.068Patagonia Mountains5,50051124.8%1991.05Trout Creek/ Big Sandy River Confluence8,00036124.8%1347.33Trout Creek11,50035114.4%130.977.620Hassayampa River/ Blind Indian Creek11,50013114.4%130.977.627Four Peaks8,00026104.0%1270.115.83.075Arroyo Bambuto/ Rio Magdalena9,50043104.0%1270.115.83.075Arroyo Bambuto/ Rio Magdalena9,50043104.0%1059.44.933Sawtooth Ridge/ Superstition Mountains17,50025104.0%114.933Sawtooth Ridge/ Superstition Mountains17,50025104.0%111.528.349Dos Cabezas/ Pinaleno Foothills27,50016104.0%1013.24.111Bradshaw Mountains33,00001010 <td></td> <td></td> <td></td> <td></td> <td></td> <td></td> <td></td> <td></td> <td></td> <td>12.9</td> <td></td> <td></td>										12.9		
90 Sierra Aconchi 37,000 0 3 14 5.6% 25 4 Chino Valley 112,000 0 7 14 5.6% 22 0.6 18.0 68 Patagonia Mountains 5,500 5 1 12 4.8% 19 91.0 5 Trout Creek/ Big Sandy River Confluence 8,000 3 6 12 4.8% 13 47.3 3 Trout Creek Big Sandy River Confluence 11,500 3 5 11 4.4% 12 4.8% 13 0.9 77.6 20 Hassayampa River/ Blind Indian Creek 11,500 1 3 11 4.4% 13 0.9 77.6 27 Four Peaks 8,000 2 6 10 4.0% 12 70.1 15.8 3.0 75 Arroyo Bambuto/ Rio Magdalena 9,500 4 3 10 4.0% 11 4.9 33 Sawtooth Ridge/ Superstition Mountains 17,500 2 5 10 4.0% 11 1.5 28.3		-							0.7	2.0		61.6 82.5
4 Chino Valley 112,000 0 7 14 5.6% 22 0.6 18.0 68 Patagonia Mountains 5,500 5 1 12 4.8% 19 91.0 5 Trout Creek/ Big Sandy River Confluence 8,000 3 6 12 4.8% 13 47.3 3 Trout Creek 11,500 3 5 11 4.4% 12 70.1 15.8 3.0 20 Hassayampa River/ Blind Indian Creek 11,500 1 3 11 4.4% 13 0.9 77.6 27 Four Peaks 8,000 2 6 10 4.0% 12 70.1 15.8 3.0 75 Arroyo Bambuto/ Rio Magdalena 9,500 4 3 10 4.0% 12 70.1 15.8 3.0 75 Arroyo Bambuto/ Rio Magdalena 9,500 4 3 10 4.0% 10 59.4 4.9 33 Sawtooth Ridge/ Superstition Mountains 17,500 2 5 10 4.0% 11 <td< td=""><td></td><td>•</td><td></td><td></td><td></td><td></td><td></td><td></td><td>2.1</td><td>3.0</td><td>5.1</td><td>02.5 97.5</td></td<>		•							2.1	3.0	5.1	02.5 97.5
68 Patagonia Mountains 5,500 5 1 12 4.8% 19 91.0 5 Trout Creek/ Big Sandy River Confluence 8,000 3 6 12 4.8% 13 47.3 3 Trout Creek 11,500 3 5 11 4.4% 12 47.3 20 Hassayampa River/ Blind Indian Creek 11,500 1 3 11 4.4% 13 0.9 77.6 27 Four Peaks 8,000 2 6 10 4.0% 12 70.1 15.8 3.0 75 Arroyo Bambuto/ Rio Magdalena 9,500 4 3 10 4.0% 12 70.1 15.8 3.0 75 Arroyo Bambuto/ Rio Magdalena 9,500 4 3 10 4.0% 12 70.1 15.8 3.0 75 Arroyo Bambuto/ Rio Magdalena 9,500 4 3 10 4.0% 10 59.4 16 Kirkland Creek/ Peeples Valley Grassland 16,500 1 6 10 4.0% 11 1.5										0.6	10 0	77.8
5 Trout Creek/ Big Sandy River Confluence 8,000 3 6 12 4.8% 13 47.3 3 Trout Creek 11,500 3 5 11 4.4% 12 20 Hassayampa River/ Blind Indian Creek 11,500 1 3 11 4.4% 13 0.9 77.6 20 Hassayampa River/ Blind Indian Creek 11,500 1 3 11 4.4% 13 0.9 77.6 27 Four Peaks 8,000 2 6 10 4.0% 12 70.1 15.8 3.0 75 Arroyo Bambuto/ Rio Magdalena 9,500 4 3 10 4.0% 12 70.1 15.8 3.0 75 Arroyo Bambuto/ Rio Magdalena 9,500 4 3 10 4.0% 10 59.4 16 Kirkland Creek/ Peeples Valley Grassland 16,500 1 6 10 4.0% 11 4.9 33 Sawtooth Ridge/ Superstition Mountains 17,500 2 5 10 4.0% 11 1.5 28.3		-								0.0		9.0
3 Trout Creek 11,500 3 5 11 4.4% 12 20 Hassayampa River/ Blind Indian Creek 11,500 1 3 11 4.4% 13 0.9 77.6 27 Four Peaks 8,000 2 6 10 4.0% 12 70.1 15.8 3.0 75 Arroyo Bambuto/ Rio Magdalena 9,500 4 3 10 4.0% 12 70.1 15.8 3.0 29 Apache Peaks 10,000 1 6 10 4.0% 10 59.4 16 Kirkland Creek/ Peeples Valley Grassland 16,500 1 6 10 4.0% 11 4.9 33 Sawtooth Ridge/ Superstition Mountains 17,500 2 5 10 4.0% 11 4.2 48 Buehman Canyon/ Bingham Ciénega 24,500 2 4 10 4.0% 11 1.5 28.3 49 Dos Cabezas/ Pinaleno Foothills 27,500 1 6 10 4.0% 10 20.6 1 Peacock/ Cottonwood Mountains 33,000 0 10 10 4.0% 9 <		-			-							
20 Hassayampa River/ Blind Indian Creek 11,500 1 3 11 4.4% 13 0.9 77.6 27 Four Peaks 8,000 2 6 10 4.0% 12 70.1 15.8 3.0 75 Arroyo Bambuto/ Rio Magdalena 9,500 4 3 10 4.0% 12 70.1 15.8 3.0 29 Apache Peaks 10,000 1 6 10 4.0% 10 59.4 16 Kirkland Creek/ Peeples Valley Grassland 16,500 1 6 10 4.0% 11 4.9 33 Sawtooth Ridge/ Superstition Mountains 17,500 2 5 10 4.0% 11 4.2 48 Buehman Canyon/ Bingham Ciénega 24,500 2 4 10 4.0% 11 1.5 28.3 49 Dos Cabezas/ Pinaleno Foothills 27,500 1 6 10 4.0% 10 20.6 1 Peacock/ Cottonwood Mountains 33,000 0 10 10 4.0% 10 13.2											47.3	44.2
27 Four Peaks 8,000 2 6 10 4.0% 12 70.1 15.8 3.0 75 Arroyo Bambuto/ Rio Magdalena 9,500 4 3 10 4.0% 12 70.1 15.8 3.0 29 Apache Peaks 10,000 1 6 10 4.0% 10 59.4 16 Kirkland Creek/ Peeples Valley Grassland 16,500 1 6 10 4.0% 11 4.9 33 Sawtooth Ridge/ Superstition Mountains 17,500 2 5 10 4.0% 11 1.5 28.3 48 Buehman Canyon/ Bingham Ciénega 24,500 2 4 10 4.0% 11 1.5 28.3 49 Dos Cabezas/ Pinaleno Foothills 27,500 1 6 10 4.0% 10 20.6 1 Peacock/ Cottonwood Mountains 33,000 0 10 10 4.0% 10 13.2 11 Bradshaw Mountains 8,000 1 6 9 3.6% 9 92.6										0.0	77.0	62.4
75 Arroyo Bambuto/ Rio Magdalena 9,500 4 3 10 4.0% 12 29 Apache Peaks 10,000 1 6 10 4.0% 10 59.4 16 Kirkland Creek/ Peeples Valley Grassland 16,500 1 6 10 4.0% 11 4.9 33 Sawtooth Ridge/ Superstition Mountains 17,500 2 5 10 4.0% 11 4.3 48 Buehman Canyon/ Bingham Ciénega 24,500 2 4 10 4.0% 11 1.5 28.3 49 Dos Cabezas/ Pinaleno Foothills 27,500 1 6 10 4.0% 10 20.6 1 Peacock/ Cottonwood Mountains 33,000 0 10 10 4.0% 10 13.2 11 Bradshaw Mountains 8,000 1 6 9 3.6% 9 92.6									70.4			21.5
29 Apache Peaks 10,000 1 6 10 4.0% 10 59.4 16 Kirkland Creek/ Peeples Valley Grassland 16,500 1 6 10 4.0% 11 4.9 33 Sawtooth Ridge/ Superstition Mountains 17,500 2 5 10 4.0% 24 51.3 42.3 48 Buehman Canyon/ Bingham Ciénega 24,500 2 4 10 4.0% 11 1.5 28.3 49 Dos Cabezas/ Pinaleno Foothills 27,500 1 6 10 4.0% 10 20.6 1 Peacock/ Cottonwood Mountains 33,000 0 10 10 4.0% 9 92.6 11 Bradshaw Mountains 8,000 1 6 9 3.6% 9 92.6									10.1	10.0	3.0	00 5
16 Kirkland Creek/ Peeples Valley Grassland 16,500 1 6 10 4.0% 11 4.9 33 Sawtooth Ridge/ Superstition Mountains 17,500 2 5 10 4.0% 24 51.3 42.3 48 Buehman Canyon/ Bingham Ciénega 24,500 2 4 10 4.0% 11 1.5 28.3 49 Dos Cabezas/ Pinaleno Foothills 27,500 1 6 10 4.0% 10 20.6 1 Peacock/ Cottonwood Mountains 33,000 0 10 10 4.0% 10 13.2 11 Bradshaw Mountains 8,000 1 6 9 3.6% 9 92.6		, ,									E0 4	90.5
33Sawtooth Ridge/ Superstition Mountains17,50025104.0%2451.342.348Buehman Canyon/ Bingham Ciénega24,50024104.0%111.528.349Dos Cabezas/ Pinaleno Foothills27,50016104.0%1020.61Peacock/ Cottonwood Mountains33,000010104.0%1013.211Bradshaw Mountains8,0001693.6%992.6		•										40.6
48 Buehman Canyon/ Bingham Ciénega 24,500 2 4 10 4.0% 11 1.5 28.3 49 Dos Cabezas/ Pinaleno Foothills 27,500 1 6 10 4.0% 10 20.6 1 Peacock/ Cottonwood Mountains 33,000 0 10 10 4.0% 10 13.2 11 Bradshaw Mountains 8,000 1 6 9 3.6% 9 92.6										E4 0		95.1
49 Dos Cabezas/ Pinaleno Foothills 27,500 1 6 10 4.0% 10 20.6 1 Peacock/ Cottonwood Mountains 33,000 0 10 10 4.0% 10 13.2 11 Bradshaw Mountains 8,000 1 6 9 3.6% 9 92.6										51.3		3.1
1 Peacock/ Cottonwood Mountains 33,000 0 10 10 4.0% 10 13.2 11 Bradshaw Mountains 8,000 1 6 9 3.6% 9 92.6									1.5			57.7
11 Bradshaw Mountains 8,000 1 6 9 3.6% 9 92.6												79.4
												78.5
o1 Signification Black Hills 20,500 1 5 9 3.6% 14 1.0												7.4
	61	Sierrita Mountains/ Black Hills	20,50	U 1	5	9	3.6%	14			1.0	99.0

Table 14 continued.

Area #	Conservation Area Name	Area Size (ha)	Rare and Endemic Targets	System Targets	Total Conservation Targets	Proportion of Ecoregion Targets		Proportion (GAP Protect	ted Statu	s
								GAP 1 GAP 2	GAP 3	
73	Sierra Los Azules/ Arroyo Los Azules Grassland	37,00	0 1	6	9	3.6%	14			100.
28	Campaign Creek/ Superstition Mountains	5,00	0 1	4	8	3.2%	10	25.8	43.9	0.1
31	Pinto Creek/ Webster Mountain	5,50	0 0	5	8	3.2%	10		92.3	6.0
22	New River Mountains	9,00	0 1	5	8	3.2%	28		93.4	0.1
56	San Pedro River/ Little Dragoon Mountains	13,50	0 0	6	8	3.2%	10		1.1	98.9
	Santa Teresa Mountains	1,50	0 1	4	7	2.8%	7	67.3	15.8	16.9
36	Mescal Creek/ Upper Gila River	1,50	0 0	5	7	2.8%	7	8.7	18.8	32.8
70	Arroyo La Ciénega	2,00	0 0	4	7	2.8%	8			90.9
	Kielberg Canyon	3,50	0 1	5	7	2.8%	7	57.2	0.0	40.1
	Blue Creek/ Lemmons Canyon	5,00		4	7	2.8%	7		1.9	95.9
	Castle Creek/Black Canyon	8,00		3	7	2.8%	9	0.0	72.3	1.3
	Peloncillo Mountains/ Lordsburg	73,50		4	7	2.8%	12	3.4	45.9	50.8
	Playas and Valley	-,								
57	Helmet Peak	2,00	0 2	1	6	2.4%	7		18.4	80.0
	Cordon El Alamo	3,50		3	6	2.4%	7		17.0	83.0
	NW Diamond Joe Peak	4,00		4	6	2.4%	6		92.1	7.9
	Cooley Mountain	6,00		4	6	2.4%	8			83.5
	Big Hatchet Mountains	10,50		4	6	2.4%	7	32.1	36.0	31.9
	Sierra Azul	32,50		4	6	2.4%	7	0211	00.0	100.
	Webber Creek	50		1	5	2.0%	5		84.1	
	Dripping Spring Mountains	1,50		3	5	2.0%	5		81.3	12.0
	Pinal Creek	3,00		4	5	2.0%	10		63.6	18.1
	Canon El Pulpito	5,50		2	5	2.0%	8		0010	100.
	Arroyo La Sauceda/ Cerro Caloso	9,00		2	5	2.0%	6		73.5	26.5
	Sierra La Madera	10,50		3	5	2.0%	6			100.
-	Sierra El Oso/ Sierra Verde	24,00		3	5	2.0%	5			100.
	Gila Mountains/ Superb	50		2	4	1.6%	4		51.9	48.1
	Beardtongue Penstemon		· _	-					0.10	
14	McCloud Mountains	1,50	0 0	3	4	1.6%	4			100.
	Sierra Buenos Aires	4,50		4	4	1.6%	4	20.1		79.9
-	Canon La Palma	8,00		3	4	1.6%	7	2011		92.2
-	Mesa Las Guacamayas/ Sierra El Palomo	18,50		4	4	1.6%	4			86.0
	Sierra La Sandia/ Sierra La Madera	19,00		4	4	1.6%	4		56.6	43.4
	Cinch Hook Butte	50		1	3	1.2%	3		32.2	10.1
	Twentynine Mile Lake	1,00		1	3	1.2%	4		1.3	
	Bunger Point	1,00		1	3	1.2%	4		27.6	5.0
	Barge Canyon/ Superstition Mountains	2,00		2	3	1.2%	5	63.8	21.0	0.0
	El Fresnal Arroyo	4,00		2	3	1.2%	3	00.0		75.4
	Sierra Del Jaralito	4,50		2	3	1.2%	3			91.2
	Comobabi Wash	7,50		3	3	1.2%	3			89.7
	Sierra Cibuta/ Punta de Agua	7,00		2	2	0.8%	2			100.
	Sierra El Carmen	25,00		2	2	0.8%	2			100.
	Knight Canyon/ Thompson Canyon	25,50		2	2	0.8%	2		40.4	52.5
	Langford Mountains	8,50		1	1	0.4%	1		3.8	88.7
51		5,50		1		0.770	i		0.0	00.1

Portfolio analyses

We conducted a variety of analyses on the portfolio after the fact, using spatial data that were difficult to integrate into the SITES algorithm. Most of those data sets were only available for Arizona. These included maps of population densities for several wildlife game species, Breeding Bird Atlas survey blocks which contained some bird species, and designated Critical Habitat for some species protected under the Endangered Species Act (Appendix 7).

The portfolio captured 95-100% of Critical Habitat for 10 of the 11 species for which that has been designated under the Endangered Species Act. It only captured 64% of Critical Habitat for the Mexican spotted owl, missing portions of Saguaro National Park but also capturing large areas of occupied spotted owl habitat which did not receive official protection. It captured 33% of the first draft Critical Habitat for Cactus ferruginous pygmy owl, a species more thoroughly captured in the adjacent Sonoran Desert ecoregion (a second draft of Critical Habitat was published shortly before this document was completed and was not analyzed).

One goal of this ecoregional assessment was to design an interconnected network of landscapes and waterscapes that represent all major environmental gradients. This approach aids in conserving ecological processes and species habitats within their natural range of variability. Conserving environmental variability and gradients provides a buffer against a changing environment, either through changes in climate, or through other agents. When evaluating an ecoregional portfolio, we need to ask, "*Does this set of conservation areas represent the ecoregion as a whole*?"

To address this goal, we used a biophysical model of the Apache Highlands ecoregion as a tool to represent the natural variability of terrestrial and freshwater ecological systems (Chapter 5, Appendix 4). This model coupled with mapped information of conservation targets enabled us to determine if the portfolio captured environmental gradients throughout the draft network of conservation areas. We found the portfolio captured all "ecological land units" derived through the biophysical model.

We compared the portfolio against private property parcel boundaries in the two Arizona counties (Pima and Yavapai) for which those boundaries were available digitally. We then modified or deleted several conservation areas due to extensive subdivision in those areas which would make conservation work difficult or impossible.

Land management and ownership

Reflecting the overall land management pattern in the U.S. portion of the ecoregion, the majority of conservation areas identified in Arizona and New Mexico are lands managed by federal or state public agencies (Table 15). In Mexico, private land and communal ejido property comprise most of the areas.

Most of The Nature Conservancy's existing Arizona preserves fall within the Apache Highlands, so it was interesting to note that all the preserves and 97% of the preserve area within the ecoregion fell within conservation areas (Appendix 7), even though nothing in the input data or post-hoc adjustments biased that selection. The area for preserves shown in Table 15 does not include federal lands cooperatively managed by The Nature Conservancy.

Land Manager/Owner	Total Conservation Areas Managed	Acres within Conservation Areas	Hectares within Conservation Areas
Mexico Private or Ejido	27	3,466,859	1,403,038
U.S. Forest Service	42	2,935,528	1,188,008
U.S. Private Land	59	2,007,868	812,584
U.S. State Trust Land	39	1,666,311	674,356
U.S. Bureau of Land Management	37	1,032,086	417,685
U.S. Tribal Land	16	953,545	385,900
Mexico Protected Areas	7	219,897	88,992
U.S. Fish & Wildlife Service	3	87,881	35,565
U.S. Military	3	68,491	27,718
U.S. National Park Service	7	44,303	17,929
The Nature Conservancy	7	17,008	6,883
AZ Game & Fish Department	6	3,801	1,538
U.S. State Parks	2	2,891	1,170
Other	4	721	292
Total		12,507,188	5,061,659

Table 15. Land management status summary for conservation areas.

Setting priorities

The portfolio of conservation areas represents a hypothetical minimum area which, if managed well, would maintain the native biodiversity of the ecoregion through the next century. Acknowledging that, we recognize that practical constraints dictate some setting of priorities for conservation action among the various areas.

The two most common criteria for setting priorities are relative measures of biodiversity present and relative levels of threat (Groves 2003).

One approach to assess biodiversity value is a comparison of target richness within the areas. In Table 14, we sorted conservation areas by the number of targets contained in each, then by conservation area size, on the principles that more targets are better than fewer, and a smaller area is better than a larger one with the same number of targets. This comparison has an obvious bias toward larger areas, given that larger areas typically contain more species (Wilcox 1980), but the correlation is fairly loose. In the most noticeable anomaly, the largest area has only 61% of the targets and 38% of the target occurrences of the second-largest area. A less-obvious but more troublesome bias stems from the inconsistent biological knowledge between the U.S. and Mexico. While we attempted to select targets and gather locality data that would minimize the difference, there clearly has been far less study in Mexico of species, communities, and their distribution, which constrained our knowledge of appropriate targets there.

Another measure of priorities is whether a particular conservation area contains species found in few or no other places. To determine this, we calculated an index to the biological uniqueness or "irreplaceability" of an area in the portfolio (Pressey et al. 1994). For each conservation target, we determined the number of conservation areas in which it occurs, then calculated the inverse of that number to represent the importance of a particular area. Thus, a target that occurs at 20 areas would have an index value of 1/20, since protecting any of those 20 areas would protect an occurrence of the target. Targets captured at fewer areas would have higher index values (e.g., 1/2 is larger than 1/20), thus giving them greater weight. We then added those index values for all targets present in a given conservation area:

Index = 1/(count of areas with target a) + 1/(count of areas with target b) + 1/(count of areas with target c)... for all targets at a given area.

The resulting score compares the difficulty of protecting the conservation targets in that area by substituting another area in the portfolio if the first area is lost or compromised. This was calculated twice: first using all conservation targets (Table 16) and then using only aquatic and riparian targets (Table 17). Once again, this analysis is biased by lack of information from Mexico, but it provides an important measure of the critical places to protect first.

As described in Chapter 8, we also compared the areas by their GAP protected status as one measure of the level of threats they face. Since most have little or no land in the highest protective status – GAP 1 or 2 – this comparison serves primarily as a filter for the few places that are already largely protected.

Particular threats are discussed in Chapter 9.

 Table 16. Prioritization index for conservation areas.
 All conservation areas are sorted by an index of irreplaceability and then by total targets present.

Priority Order	Conservation Area Name	Index	Total Conservation Targets	Area #	Subdivision
1	Huachuca Mountains Grassland Valley Complex	38.75	119	66	Central/Southern
2	Sierra San Luis/ Peloncillo Mountains	20.00	71	67	Central/Southern
	Chiricahua Mountains	19.77	62		Central
	Upper Verde River Watershed	16.32	65		Northern
	Pinaleno Mountains	13.65	35		Central
	Sierra El Tigre/ Rio Bavispe Watershed	11.28	57		Southern
	Atascosa/ Pajarito Mountains	9.96	53		Central/Southern
-	Salt River Watershed	7.97	45		Northern
	Winchester Mountains/ Allen Flat/ Willcox Playa	6.94	53		Central
	Pusch Ridge/ Sabino Creek	6.49	28		Central
	Blue River/ Eagle Creek	5.94	43		Central/Northern
	Aravaipa Watershed	4.97	41	-	Central
	Altar Valley	4.47	28		Central/Southern
	Baboquivari Mountains	3.43	15		Central
	Burro Creek Watershed	3.22	27		Northern
	Tonto Creek/ Hellsgate Wilderness	3.20	40		Northern
	Cerro El Picacho/ Upper Rio Sonora	3.20	20		Southern
	San Pedro River/ Mule Mountains	3.09	25	-	Central
	Agua Fria River/ Sycamore Mesa	3.06	28		Northern
	Hualapai Mountains	2.92	22		Northern
	Rio Fronteras	2.70	23		Southern
	Arroyo Agua Caliente/ Sierra Jucaral	2.61	24	-	Southern
	Camp Creek/ New River Mesa	2.37	16	-	Northern
	Chino Valley	2.33	14		Northern
	Canyon Creek Complex	2.28	16	-	Northern
	Big Hatchet Mountains	2.13	6		Central
	Patagonia Mountains	2.11	12		Central
	Arroyo Bambuto/ Rio Magdalena	1.75	10	-	Southern
	Tanque Verde Ridge	1.73	18		Central
	Dragoon Mountains	1.73	16		Central
	Helmet Peak	1.62	6		Central
-	Sierra Cibuta/ Sierra Pinito	1.59	19		Southern
	Cottonwood/ Smith Canyon	1.58	15		Northern
	Pinal Mountains	1.56	15		Northern
	Sierra Aconchi	1.56	14		Southern
	Ash Flat	1.11	23		Northern
	Peloncillo Mountains/ Lordsburg Playas and Valley	1.07	7		Central
	Canon La Palma	1.06	4		Southern
	Barge Canyon/ Superstition Mountains	1.04	3		Northern
	Sierra Los Azules/ Arroyo Los Azules Grassland	0.90	9		Southern
	Deadman Creek/ Mazatzal Wilderness	0.89	20		Northern
	Cordon El Alamo	0.87	6		Southern
	Sawtooth Ridge/ Superstition Mountains	0.79	10		Northern
	Trout Creek/ Big Sandy River Confluence	0.78	12		Northern
45	Sierra El Oso/ Sierra Verde	0.78	5	89	Southern

Priority Order	Conservation Area Name	Index	Total Conservation Targets	Area #	Subdivision
	Canon El Pulpito	0.75	5	74	Southern
47	Dos Cabezas/ Pinaleno Foothills	0.72	10	49	Central
48	Bonita Creek/ Gila Box Wilderness	0.70	15	38	Northern
49	Sierrita Mountains/ Black Hills	0.68	9	61	Central
50	Peacock/ Cottonwood Mountains	0.67	10	1	Northern
51	Apache Peaks	0.63	10	29	Northern
52	Cinch Hook Butte	0.57	3	12	Northern
	NW Diamond Joe Peak	0.53	6		Northern
54	Buehman Canyon/ Bingham Ciénega	0.51	10	48	Central
55	Hassayampa River/ Blind Indian Creek	0.50	11	20	Northern
	Four Peaks	0.50	10	27	Northern
	San Pedro River/ Little Dragoon Mountains	0.50	8	56	Central
58	New River Mountains	0.48	8	22	Northern
59	Trout Creek	0.45	11	3	Northern
60	Kirkland Creek/ Peeples Valley Grassland	0.44	10	16	Northern
61	Santa Teresa Mountains	0.42	7	40	Central
62	Pinto Creek/ Webster Mountain	0.41	8	31	Northern
63	Arroyo La Ciénega	0.41	7	70	Southern
64	Kielberg Canyon	0.39	7	46	Central
65	Bradshaw Mountains	0.35	9	11	Northern
66	Webber Creek	0.32	5	13	Northern
67	Campaign Creek/ Superstition Mountains	0.30	8	28	Northern
68	Mescal Creek/ Upper Gila River	0.30	7	36	Northern
69	Castle Creek/Black Canyon	0.30	7	19	Northern
70	Blue Creek/ Lemmons Canyon	0.29	7	42	Northern
71	Arroyo La Sauceda/ Cerro Caloso	0.29	5	86	Southern
72	Pinal Creek	0.28	5	30	Northern
73	Sierra La Madera	0.27	5	78	Southern
	Twentynine Mile Lake	0.27	3	10	Northern
75	Sierra Del Jaralito	0.26	3	91	Southern
76	Cooley Mountain	0.24	6	23	Northern
77	Gila Mountains/ Superb Beardtongue Penstemon	0.23	4	41	Northern
78	Dripping Spring Mountains	0.22	5	37	Northern
79	Sierra La Sandia/ Sierra La Madera	0.21	4	87	Southern
80	McCloud Mountains	0.19	4	14	Northern
81	Bunger Point	0.17	3	17	Northern
82	Sierra Azul	0.16	6	79	Southern
83	Sierra Buenos Aires	0.12	4	76	Southern
84	El Fresnal Arroyo	0.11	3	69	Southern
85	Mesa Las Guacamayas/ Sierra El Palomo	0.09	4	80	Southern
86	Knight Canyon/ Thompson Canyon	0.08	2	47	Central
87	Comobabi Wash	0.06	3	55	Central
88	Langford Mountains	0.06	1	51	Central
89	Sierra Cibuta/ Punta de Agua	0.04	2	72	Southern
90	Sierra El Carmen	0.04	2	85	Southern

Table 17. Prioritization index for conservation areas with aquatic systems. Conservation areas containing aquatic or riparian conservation targets are sorted by priority index and then by total aquatic or riparian targets.

Aquatic Priority Order	Conservation Area Name	Index	Total Aquatic or Riparian Conservation Targets	Area #	Subdivision
1	Huachuca Mountains Grassland Valley Complex	11.55	40	66	Central/Southern
2	Upper Verde River Watershed	9.07	34	9	Northern
3	Sierra San Luis/ Peloncillo Mountains	4.88	26	67	Central/Southern
4	Sierra El Tigre/ Rio Bavispe Watershed	4.64	25	82	Southern
5	Chiricahua Mountains	3.77	17	58	Central
6	Winchester Mountains/ Allen Flat/ Willcox Playa	3.58	23	53	Central
7	Aravaipa Watershed	3.49	21	43	Central
8	Pusch Ridge/ Sabino Creek	3.38	12	50	Central
9	Salt River Watershed	2.77	19	26	Northern
10	Agua Fria River/ Sycamore Mesa	2.36	16	15	Northern
11	Blue River/ Eagle Creek	2.22	21	39	Central/Northern
12	Atascosa/ Pajarito Mountains	1.81	16	65	Central/Southern
13	Cerro El Picacho/ Upper Rio Sonora	1.56	8	77	Southern
14	Pinaleno Mountains	1.51	8	44	Central
15	Rio Fronteras	1.44	10	83	Southern
16	Arroyo Agua Caliente/ Sierra Jucaral	1.30	12	84	Southern
	Tonto Creek/ Hellsgate Wilderness	1.26	17	21	Northern
18	Sierra Cibuta/ Sierra Pinito	1.01	9	71	Southern
19	Arroyo Bambuto/ Rio Magdalena	0.94	5	75	Southern
	San Pedro River/ Mule Mountains	0.93	12	62	Central
21	Altar Valley	0.90	8	63	Central/Southern
	Canyon Creek Complex	0.73	8	18	Northern
	Burro Creek Watershed	0.70	12	6	Northern
24	Sierra Aconchi	0.58	4	90	Southern
25	Ash Flat	0.54	10	34	Northern
26	Deadman Creek/ Mazatzal Wilderness	0.53	9	24	Northern
27	Bonita Creek/ Gila Box Wilderness	0.51	9	38	Northern
28	Camp Creek/ New River Mesa	0.45	7	25	Northern
	Buehman Canyon/ Bingham Ciénega	0.44	7	48	Central
	Trout Creek	0.38	8		Northern
31	Hassayampa River/ Blind Indian Creek	0.37	7	20	Northern
	Cottonwood/ Smith Canyon	0.32	6	8	Northern
	Trout Creek/ Big Sandy River Confluence	0.30	6	5	Northern
	Dragoon Mountains	0.29	3		Central
	Pinto Creek/ Webster Mountain	0.26	4		Northern
	Arroyo La Sauceda/ Cerro Caloso	0.26	3		Southern
	Kielberg Canyon	0.25	1		Central
	Mescal Creek/ Upper Gila River	0.20	3		Northern
	Canon El Pulpito	0.22	2		Southern
	Sierra Los Azules/ Arroyo Los Azules Grassland	0.21	2		Southern
	Campaign Creek/ Superstition Mountains	0.21	4		Northern
	Webber Creek	0.21	2		Northern
	Tanque Verde Ridge	0.18	3		Central
	Peacock/ Cottonwood Mountains	0.18	3		Northern
45	Sierra La Madera	0.17	1	78	Southern

Aquatic Priority Order	Conservation Area Name	Index	Total Aquatic or Riparian Conservation Targets	Area #	Subdivision
46	Blue Creek/ Lemmons Canyon	0.16	3	42	Northern
47	Arroyo La Ciénega	0.15	2	70	Southern
48	Castle Creek/Black Canyon	0.14	2	19	Northern
49	McCloud Mountains	0.13	1	14	Northern
50	Baboquivari Mountains	0.13	1	60	Central
51	Hualapai Mountains	0.12	3	2	Northern
52	Peloncillo Mountains/ Lordsburg Playas and Valley	0.11	1	52	Central
53	Cordon El Alamo	0.10	2	88	Southern
54	Bunger Point	0.10	1	17	Northern
55	Sierra El Oso/ Sierra Verde	0.10	1	89	Southern
56	Sierra Del Jaralito	0.10	1	91	Southern
57	Kirkland Creek/ Peeples Valley Grassland	0.10	3	16	Northern
58	Cooley Mountain	0.09	2	23	Northern
59	Sierrita Mountains/ Black Hills	0.09	2	61	Central
60	Pinal Mountains	0.08	2	35	Northern
61	Four Peaks	0.08	2	27	Northern
62	Sawtooth Ridge/ Superstition Mountains	0.07	2	33	Northern
63	Chino Valley	0.07	2	4	Northern
64	New River Mountains	0.07	2	22	Northern
65	Patagonia Mountains	0.05	1	68	Central
66	Sierra Buenos Aires	0.05	1	76	Southern
67	Bradshaw Mountains	0.04	1	11	Northern
68	NW Diamond Joe Peak	0.03	1	7	Northern
69	San Pedro River/ Little Dragoon Mountains	0.03	1	56	Central

8. Protected Areas Assessment

Land management in the Apache Highlands forms a patchwork with varying levels of commitment to biodiversity conservation. We conducted a Gap analysis of land stewardship to highlight critical areas that lack legally binding protection (Weinstein 2002b).

The National Gap Analysis Program (GAP) developed a ranking scheme to indicate the level of commitment to management for biodiversity protection for a land unit. A GAP status rank is assigned based on four main criteria: a) the permanence of protection from conversion of natural land cover to unnatural cover, b) the relative amount of the land unit managed for natural cover, c) the inclusiveness of the management (single species or whole system focus) and d) the degree to which management allows the maintenance (or mimicking) of natural ecological processes (Crist et al. 2000).

The GAP method of assigning management status ranks is not entirely clear about how each of the four criteria listed above contribute to a rank, making some rank assignments subjective and difficult to repeat. In an attempt to remedy this deficiency and address some ecoregion-specific land uses, a slightly modified version of the GAP ranking scheme was adopted and applied to the Apache Highlands Ecoregion. It was developed by evaluating the criteria used in Gap analyses done at different scales: nationally, state-wide in Arizona, and for Pima County, Arizona (Crist et al. 2000, Halvorson et al. 2002, RECON 2001). We attempted to clarify all uncertainties and inconsistencies in ranking strategies, and to develop a ranking scheme that was clear and detailed from the outset, in order to create a ranking method as repeatable and objective as possible (Table 18).

We made two primary changes to the national GAP ranking scheme. Gap status 2 was split into subgroups as defined by different levels of unnatural land cover and degrading activities. We also added a new status, Gap 5, to distinguish those unprotected lands (Gap 4) from those with unknown levels of protection (Gap 5). The national GAP combined those two categories, but that would have meant assigning a Gap 4 status to Native American lands which comprise more than 2.5 million acres (1.0 million ha) in the Apache Highlands Ecoregion, since we have essentially no information about their protected status.

An additional change, which did not directly affect GAP status, was to characterize each land unit by the degree to which protection was binding. Information on the permanence of protection is useful as it shows potential opportunities to increase protective management as natural resource management plans are revised.

To develop an accurate land management spatial layer, we updated and refined the boundaries of Arizona (ALRIS) and New Mexico (RGIS) base layers with 57 additional GIS layers received from land managing agencies, incorporating changes like new national monuments and wilderness areas. We also digitized some boundaries of Arizona State Parks and private lands derived from legal descriptions and hard copy maps. Gap ranks were assigned to 209 land units in the ecoregion based on information from numerous management plans and interviews with 27 land managers and other experts. An important component of our analysis was including all known private lands in the ecoregion with legally binding protection, such as conservation easements and Habitat Conservation Plans. This incorporated 43 parcels representing 344,865 acres (139,567 ha) that were classified as a higher protected status than other private lands.

Table 18. Criteria used to assign Gap status ranks for the Apache Highlands Ecoregion. Bold cells within a row indicate the characteristics that define the Gap status ranking and distinguish it from a more protected status.

GAP status	Permanent protection of natural land cover ¹	Relative amount of land managed for natural cover	Inclusiveness of management	Management of natural processes/ disturbance	Management activities that may degrade land	Other comments
1	Protected legally; institutionally binding	<5% is unnatural/ anthropogenic	Biodiversity	Allows and/or mimics natural disturbance	May be subject to/contain heavy visitation, trails, visitor centers, military activity on <5% of the tract	Invasive species management will be noted, but will not influence GAP status ranking because of difficulties in addressing this threat
2a	Protected legally; institutionally binding	<5% is unnatural/ anthropogenic	Selected species	Natural processes suppressed	May be subject to/contain heavy visitation, trails, visitor centers, military activity on <5% of the tract	May include retired grazing allotments
2b	Protected legally; institutionally binding	>5% is unnatural/ anthropogenic	Selected species	Natural processes suppressed	May include low- level anthropogenic disturbance such as grazing, logging or recreation	Low-level grazing is defined by adhering to BLM's revised grazing regulations and/or seasonal grazing
3	Protected legally; institutionally binding	>5% is unnatural/ anthropogenic	Selected species	Natural processes suppressed	May include disturbances that are broad, low level (e.g. logging, grazing) or local and intense (e.g. mining, bombing, residential development)	Anthropogenic disturbances are greater in this ranking than in status 2b.
4	No management plan or no legally- binding protection conferred				Allows intensive use and conversion to anthropogenic cover throughout the land tract	e.g. Most State Trust lands
5	Unknown					Includes some Tribal lands and private parcels

¹ Where land units have legal protection or a binding management plan (all Gap Ranks except 4 and 5), legal protection is subcategorized as follows: (1) Legally binding according to Mission Statement or Organic Act or (2) Binding according to a periodically revised management plan. The subcategorization does not directly affect Gap Ranks.

The analysis revealed that 59% of the ecoregion permits intensive land uses and lacks mandates preventing the conversion of native vegetation cover by anthropogenic uses (Gap status 4; Table 19, Figure 10). We found 96% (9 million acres, 3.6 million ha) of the Mexican portion of the ecoregion is in Gap 4, although more than half of this area (5,461,373 acres; 2,210,218 ha) has been declared a priority for conservation by branches of the Sonoran state and Mexican federal governments but is not legally protected by a presidential decree. Only 1% of the ecoregion achieves Gap 1, the highest level of protection of biodiversity, characterized by a legally-binding management plan, 95% of the land unit protected from disturbances that alter natural cover types, and management that is inclusive of all biodiversity elements and natural ecological processes. The majority of land units in Gap 1 are small, disjunct parcels, with a mean size of 2,049 acres (829 ha).

Gap Rank	Acres	Hectares	% of ecoregion	Number of land units
1	319,599	129,342	1%	155
2a	20,696	8,376	0%	5
2b	1,185,242	479,667	4%	77
3	8,173,255	3,307,716	27%	151
4	17,793,939	7,201,207	59%	324
5	2,542,084	1,028,781	8%	30
Total	30,034,814	12,155,089	100%	742

Table 19. Land area in each Gap status	Table 19.). Land area in ea	ch Gap status
--	-----------	--------------------	---------------

Livestock grazing is a particularly important activity that affects the protected status of land in the ecoregion. While not an automatic disqualifier from high protected status, we required evidence of grazing management plans with high standards and range condition assessments showing good conditions. For example, of the 974,922 acres (394,551 ha) that are designated wilderness and managed by the USFS and BLM, only 5% are in Gap 1. The remaining wilderness areas are subject to livestock grazing and there were insufficient data to demonstrate that at least 95% of the natural cover of these areas was maintained under the current grazing management practices—a requirement in order to achieve Gap 1 status. With additional information on range condition and trend, or improvement in range management where necessary, the grazed wilderness areas could attain Gap 1 Status, increasing the area of land in Gap 1 by over 50%, and doubling the size of the largest parcel currently in this protection category.

We attempted to address this issue by gathering monitoring data from management agencies. We contacted 25 agency staff requesting data on the approximately 1,572 grazing allotments in the ecoregion. About 58% of the allotments had no data available, including none for state or private lands. Most of the available data were old, with at least 78% gathered before 1990. Only 19% of the reports described the monitoring methods used, and 81% of those relied on qualitative judgements. The quantitative methods used were inconsistent between and within agencies, making it hard to compare results. As a result, we concluded that the existing data do not meet an information standard that warrants changing the Gap status of any area.

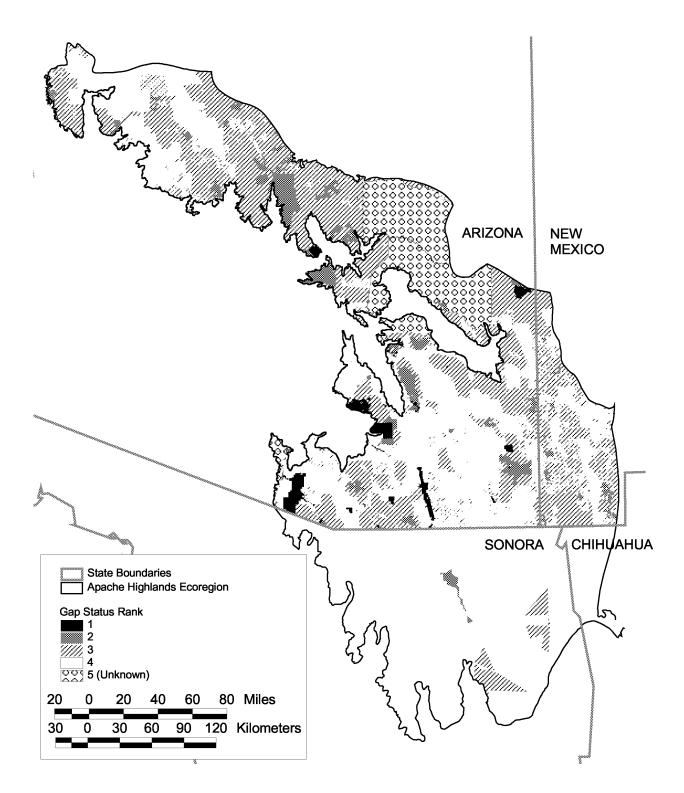


Figure 10. Gap Status of Land Stewardship in the Apache Highlands Ecoregion. See Table 18 for ranking criteria.

9. Threats to Biodiversity

Threats to biodiversity form a major consideration in determining conservation priorities for an ecoregion. They contribute to both the urgency of conservation needs and the feasibility of taking effective action.

We attempted to identify threats that apply across much of the ecoregion to aid in identifying strategies that can be applied at that scale and to help determine priorities among conservation areas. Because of its scale, this analysis cannot go into the threats facing each conservation area with adequate detail to plan site-specific actions; that approach must be addressed in individual site conservation planning efforts.

Based on available literature, expert interviews, Conservancy site conservation plans, and our collective experience in conservation efforts in this region, we identified the following threat categories as currently most important across the Apache Highlands Ecoregion: human population growth, altered fire regimes, altered hydrologic regimes, and invasive species. An additional threat – global climate change – was identified as something that may cause new problems and compound many other threats but is still poorly understood.

Human population growth

The human population of the Apache Highlands remained low and largely dispersed into the first half of the 20th Century, but economic and technological changes have brought dramatic growth since then. By 1990 ecoregion population approached 569,000. By 2000, population of the region exceeded 797,000—an increase of 40% in only 10 years and more than the entire population of Arizona only five decades earlier (Gorenflo 2003).

Analysis of population density by U.S. census blocks and the Mexican equivalent (*areas geoestadisticas basicas*) indicates that ecoregion inhabitants tend to reside in definite concentrations: the hamlets, towns, and cities that characterize most human settlement throughout the modern world (Table 20). Surrounding these communities are geographic units containing less-dense population, declining with distance from population centers (Figure 11). The distribution of people in the Apache Highlands differs from patterns found in many other places in the extremely sparse settlement found outside of communities and their immediate surroundings (Gorenflo 2003).

It should also be noted that the ecoregional boundaries neatly exclude the rapidlygrowing urban areas of Phoenix and Tucson, but the suburban sprawl from those cities has moved into the ecoregion, as have effects of recreational use (Gorenflo 2002).

Recent patterns of population change varied considerably among census blocks, with different patterns in the United States and Mexico portions of ecoregion. Consistent with evidence of widespread population growth among most counties in the region, the vast majority of U.S. block groups experienced increases in population during the 1990s. Moreover, much of the widespread population growth was quite rapid (in excess of 4.0% annually), with more than 8 percent of the block groups doubling their population every 10 years (Gorenflo 2003).

In the Mexican portion of the ecoregion, however, slightly more than half the census blocks *lost* population between 1990 and 2000. Most of those that gained population were those with established communities. As a consequence, areas of population growth tend to be more concentrated—yielding a more narrowly-focused pattern of population growth than found north of the border, amidst widespread rural demographic decline (Gorenflo 2003).

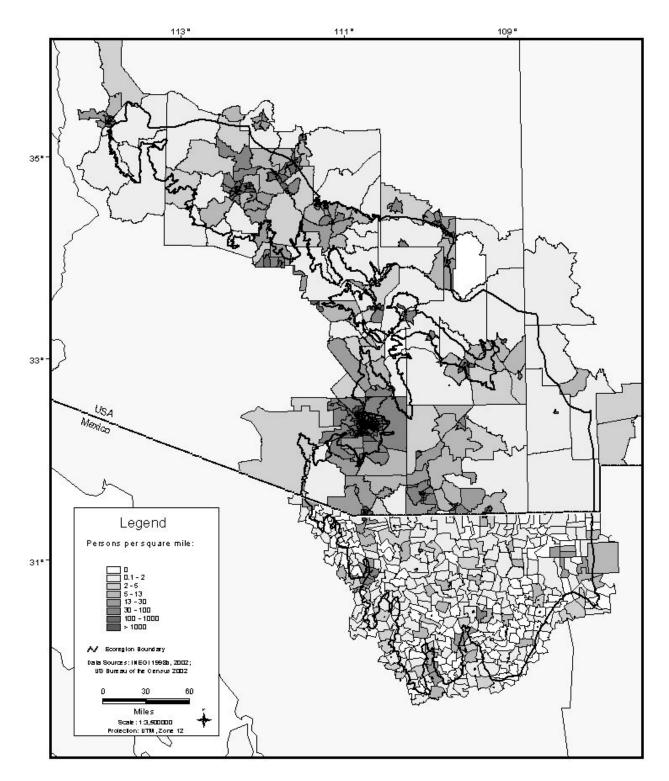


Figure 11. Apache Highlands population density, year 2000. Reprinted from Gorenflo 2003.

Table 20. Population statistics for U.S. counties and Mexican municipios in or adjacent to ApacheHighlands Ecoregion: 1950, 1990, 2000 (Gorenflo 2003).

		County/ Municipio				1990-2000 Average	Doubling Time
	County/	°. % Area in	1950	1990	2000	Annual	(approx.
State	Municipio	Ecoregion	Population	Population	Population	Change (%)	years)
Arizona	Apache ¹	-	27,767	61,591	69,423	1.2	58
Arizona	Cochise	99.4	31,488	97,624	117,755	1.9	37
Arizona	Coconino	0.4	23,910	96,591	116,320	1.9	37
Arizona	Gila	83.6	24,158	40,216	51,335	2.5	29
Arizona	Graham	73.7	12,985	26,554	33,489	2.3	31
Arizona	Greenlee	67.6	12,805	8,008	8,547	0.7	101
Arizona	Maricopa	4.5	331,770	2,122,101	3,072,149	3.8	19
Arizona	Mohave	9.6	8,510	93,497	155,032	5.2	14
Arizona	Navajo	9.6	29,446	77,658	97,470	2.3	31
Arizona	Pima	25.8	141,216	666,880	843,746	2.4	30
Arizona	Pinal	14.8	43,191	116,379	179,727	4.4	15
Arizona	Santa Cruz	100.0	9,344	29,676	38,381	2.6	27
Arizona	Yavapai	73.1	24,991	107,714	167,517	4.5	15
New Mexico		1.1	3,533	2,563	3,543	3.3	22
New Mexico		20.8	21,649	27,676	31,002	1.1	63
New Mexico	0	95.1	5,095	5,958	5,932	-	
Chihuahua	Casas Grandes	0.2	10,679	10,042	10,027	-	
Chihuahua	Janos	47.6	4,201	10,898	10,225	-0.6	
Sonora	Aconchi	38.8	1,775	2,356	2,412	0.2	>200
Sonora	Agua Prieta	100.0	13,121	39,120	61,821	4.7	15
Sonora	Altar ¹	-	2,036	6,458	7,224	1.1	63
Sonora	Arizpe	100.0	4,659	3,855	3,397	-1.3	
Sonora	Bacadéhuachi	57.7	1,659	1,499	1,347	-1.1	
Sonora	Bacerac	33.7	2,573	1,775	1,369	-2.6	
Sonora	Bacoachi	100.0	2,095	1,593	1,497	-0.6	
Sonora	Banámichi	90.5	1,617	1,701	1,478	-1.4	
Sonora	Baviácora	29.9	3,122	3,979	3,700	-0.7	
Sonora	Bavispe	95.7	2,299	1,755	1,383	-2.4	
Sonora	Benjamin Hill ²	0.1	NA		5,729	-0.4	20
Sonora	Cananea	100.0	18,869	26,931	32,074	1.8	39
Sonora	Cucurpe	54.1	1,902	1,036	935	-1.0	
Sonora	Cumpas	73.5	6,284	6,932	6,188	-1.1 -0.9	
Sonora	Divisaderos	23.5	1,098	901	823		22
Sonora	Fronteras	100.0	4,183	6,336	7,872	2.2	32
Sonora	Granados Huachinera ³	99.0	1,271	1,290	1,214	-0.6 -2.7	
Sonora		38.1	NA		1,146	-2.7	
Sonora	Huásabas	100.0	1,621	1,084	983	-1.0	
Sonora	Huépac	35.4	1,236	1,262	1,144	-1.0	23
Sonora	Imuris Magdalana	97.1	4,999	7,365	10,006	2.0	23 35
Sonora	Magdalena	64.8	9,034	20,071	24,409	2.0 0.6	35 117
Sonora	Moctezuma	37.0	3,132	3,947	4,185	1.4	50
Sonora	Naco Nácori Chico	100.0	2,495	4,645	5,352	-1.1	50
Sonora	Nácori Chico	0.2	2,594	2,513	2,252	-1.1	

		County/ Municipio				1990-2000 Average	Doubling Time
	County/	% Area in	1950	1990	2000	Annual	(approx.
State	Municipio	Ecoregion	Population	Population	Population	Change (%)	years)
Sonora	N` de García	100.0	5,500	13,171	14,344	0.9	79
Sonora	Nogales	94.7	26,016	107,936	159,103	4.0	18
Sonora	Opodepe	18.3	3,899	3,288	2,842	-1.4	
Sonora	Rayón	25.4	2,250	1,838	1,602	-1.4	
Sonora	S.F. de Jesús	71.7	830	470	429	-0.9	
Sonora	Santa Ana	25.2	9,974	12,745	13,534	0.6	117
Sonora	Santa Cruz	100.0	1,456	1,476	1,642	1.1	63
Sonora	Sáric	42.2	1,479	2,112	2,252	0.6	117
Sonora	Tubutama ¹	-	2,186	1,842	1,790	-0.3	
Sonora	Ures	5.6	8,603	10,140	9,553	-0.6	
Sonora	Villa Hidalgo ⁴	100.0	3,262	2,233	1,995	-1.1	

"-" = a percent that rounds to 0; "NA" = "not available"

1: Outside though near ecoregion

2: Part of Trincheras Municipio in 1950

3: Part of Bacerac Municipio in 1950

4: Named Oputo in 1950

Sources: Dirección General de Estadística 1952a, 1952b; INEGI 1996, 2001; U.S. Bureau of the Census 1996, 2000.

Most of the high population densities and rapid growth has occurred in the region's broad valleys. One effect of this has been subdivision and development of private lands in the remaining grasslands, often in the form of low-density suburban or exurban housing (Figure 12). This has caused direct habitat loss for grassland-dependent wildlife like pronghorn and loss of wildlife corridors between mountain ranges through creation of barriers like roads and fences (Ockenfels et al. 1994, Heckert 1994). It also has long-term implications for the viability of remaining grasslands nearby, as a growing human population creates growing social resistance to grassland fires which are needed to maintain or restore healthy grasslands.

Subdivision of rural landscapes is fragmenting and destroying important valley-bottom habitat more rapidly than conservation action can be taken to protect key areas. An analysis of land ownership near the Chiricahua Mountains in 2002 showed that habitat connections to adjacent mountains are being lost as traditional ranches are subdivided. On the east side of the Chiricahuas all of the private land in a ten mile-wide swath between the Chiricahua and Peloncillo Mountains has been subdivided. On the south end of the Chiricahuas, most of the private land between the Chiricahua and the Perilla Mountains was subdivided in the late 1990's. Within less than four years, thousands of acres were split into over 80 tracts, mostly of 40 and 80 acres each. The buyers of these parcels live in 20 different states from all parts of the U.S., as far away as Hawaii and Florida, and from Canadian provinces from British Columbia to Quebec. Most of those lots are currently undeveloped, but their splits and subsequent sales have greatly inflated land values and multiplied the number of land owners, making land protection strategies even more expensive and complex (Peter Warren, personal communication).

Local decision-makers have an opportunity to minimize the impacts of future population growth by directing land subdivision and development away from the conservation areas identified in this assessment.

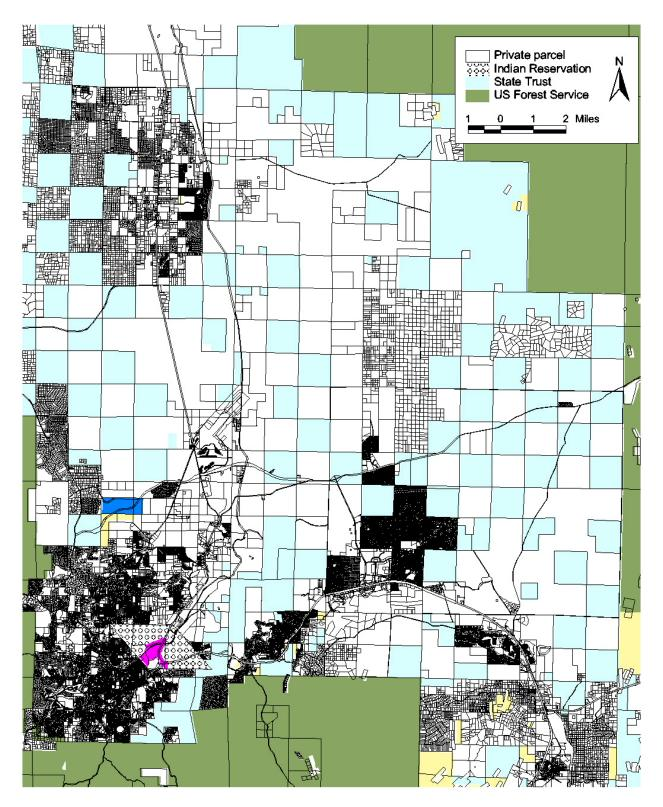


Figure 12. Land Subdivision Patterns in the Prescott Area. Most of the area shown is open grassland or was recently subdivided for residential uses. The city of Prescott, Arizona, is shown in the lower left. Areas in black depict dense concentrations of small parcels. Derived from Yavapai County parcel data, June 2002.

Altered fire regimes

People have made both deliberate and accidental changes in the natural fire regimes throughout the region, with dramatic consequences for the health and viability of natural plant and animal communities. Fire regime changes include reduced frequency of fire at a given place and a general shift from low-intensity ground fires to high-intensity crown fires

Deliberate changes have come through governmental programs of fire suppression, particularly in National Forest lands of the US. Active suppression programs for much of the last century, combined with removal of fine fuels through grazing, have caused abnormally high tree densities in places, especially within the high-elevation ponderosa pine communities (Moore et al. 1999, Barton et al. 2001). That condition has increased the likelihood of large, stand-replacing fires, especially when combined with recent die-offs caused by drought and insect infestations (Baisan and Swetnam 1990, Swetnam and Betancourt 2001).

Montane forests in Mexico have been largely free from fire suppression activities until recently (Swetnam and Baisan 1996), with the effect that they exhibit a far more natural mosaic of tree stand densities.

Fire suppression has also affected vegetation communities at lower elevations, but larger effects have come as an unintended consequence of livestock grazing on both sides of the international border. With steady grazing pressure for more than a century in the grassland and encinal communities, lack of fine fuels (i.e., dried grass) has limited the spread of any fires that ignite. The result has been encroachment of woody shrubs like mesquite and juniper into areas previously dominated by grasses, along with reductions in plant species diversity (Gori and Enquist 2003, McPherson 1995, Valone and Kelt 1999).

A spatial analysis of fire conditions based on U.S. Forest Service data found that 84% of forested lands in the Apache Highlands within the U.S. have a moderately or severely altered fire regime, with 60% of grasslands and shrublands in those conditions (Table 21)(Schmidt et al. 2002, Yanoff 2003). Fire conditions within the conservation portfolio are very similar to the ecoregion overall.

Table 21.	Current fire	reaime a	conditions	in the	Apache	Highlands.

Adapted from Yanoff (2003). Total may not match values shown elsewhere due to different data sources.

Ecoregion	Forested	Not Forested
8,330,800	1,953,500	6,200,000
33.4%	16.1%	39.8%
54.8%	42.4%	60.2%
9.8%	41.5%	0.0%
	8,330,800 33.4% 54.8%	8,330,800 1,953,500 33.4% 16.1% 54.8% 42.4%

There are a variety of barriers to restoration of historical fire regimes through use of prescribed burns or wildland fires. These include:

- High fuel loads in forest communities;
- Wildland/urban interface (WUI) issues;
- Public misunderstanding of the natural role of fire in Apache Highland ecosystems, and of the risks of living in or near burnable vegetation;
- Reluctance to allow fires to burn in non-WUI areas due to risks of damage to private property (e.g., dwellings, livestock developments);
- Federal and state funding that favors mechanical fuel treatments in WUI areas over fire management in non-WUI natural areas;

- Greater federal and state agency experience with fire suppression than with using fire to meet ecological objectives;
- Lack of prescriptions for prescribed burns in woodland or forest communities with high fuel loads;
- Inadequate fire behavior models and fuel load assessment methodologies;
- Uncertainty about effects of low- and high-intensity fires on watershed functions, endangered species, invasive species, and the composition of vegetation communities;
- Difficulties to planning across jurisdictional boundaries, even between federal agencies. Strategies to remove some of these barriers could bring great progress toward

ecologically sustainable fire management.

Altered hydrologic functions

Human activities have changed both surface water and groundwater functions across the Apache Highlands, with resulting ecological effects.

Groundwater pumping in the ecoregion has lowered local aquifers enough to reduce or eliminate perennial surface flows in some streams, such as the San Pedro River (CEC 1999). It has also caused the disappearance of springs and ciénegas, eliminating whole communities of aquatic and riparian life (Hendrickson and Minckley 1984, Contreras-B. and Lozano-V. 1994).

Streams and ciénegas have also been lost due to floodplain incision, where stream channels become deep gullies which carry surface waters away instead of allowing them to infiltrate, and which intersect and drain shallow aquifers (Hendrickson and Minckley 1984). These effects, and their likely sources in overgrazing and wood-cutting, were described as early as 1904 during fish surveys in the Gila River basin (Minckley 1999), and the greatest impact may have been during a cattle boom in 1873-1893 (Bahre and Shelton 1996, Sayre 1999).

Dam construction has also altered surface flows, creating impoundments that range from large reservoirs to small lakes and stock-watering ponds. The volume of surface water stored in the ecoregion has probably increased, but the effects on native wildlife have been largely negative due to the presence of non-native species. The native aquatic fauna, particularly fish and frogs, evolved with highly variable flow regimes and are generally unharmed by flood events or normal seasonal periods of low flow. Non-native predators or competitors, such as or bullfrogs or the many fish introduced for sport, are strongly affected by flooding or drying but gain an advantage in the pooled waters behind dams (Rosen et al. 1994, Williams et al. 1985). Paradoxically, stock ponds have become important habitat for two federally-protected native amphibians, Chiricahua leopard frog (*Rana chiricahuensis*) and Sonoran tiger salamander (*Ambystoma tigrinum stebbinsi*), in the absence of the streams and ciénegas which they presumably once occupied (USFWS 2002a, 2002b).

Invasive species

Invasive, non-native plants and animals form a large and growing threat to biodiversity worldwide (Paddock 2000). Their impacts and threats are as diverse as the species involved, ranging from competition for habitat, as in tamarisk (*Tamarix* sp.) which displace native riparian trees and shrubs, to predation, as in bullfrogs (*Rana catesbeiana*) which eat native leopard frogs and any other animals they can swallow (Tellman 2002).

We compiled a list of known invasive species in the Apache Highlands, using descriptions of Weed Management Areas in the region, existing Conservancy site conservation plans, and agency lists (Appendix 8). Problematic invasive species have recently been listed and discussed for the adjacent Sonoran Desert ecoregion (Tellman 2002) and many of the same species occur in the Apache Highlands, but no comparable analysis has focused specifically on this ecoregion.

One of the most troublesome invasive species in the Sonoran Desert – buffel grass (*Pennisetum ciliare*) – has undergone selection to form a cold-tolerant variety and is currently being tested in Sonora. This could cause serious competition for native plants and significantly change natural fire regimes in the Apache Highlands, just as it has in the Sonoran Desert.

The regional warming anticipated as a result of climate change may favor the spread of some invasive species already present. For example, Lehmann lovegrass is currently dominant in some semidesert grasslands but rare or absent in adjacent oak savannas. A small increase in regional temperature would allow the species to move up in elevation and invade the savannas (McPherson 1997).

Climate change

Although a wide variety of threats and influences are typically considered in the Conservancy's ecoregional and conservation area planning efforts, the threat of climate change has received relatively little attention. Because a greater understanding of this threat may be important to ultimately preventing an unnatural wave of species extinctions, we attempted to analyze the ecological impacts of future climate change in the Apache Highlands Ecoregion. Our goals were to:

- Acquire a better understanding of the state of the knowledge;
- Determine which species or communities may be most vulnerable to climate change;
- Develop a suite of computer-generated models, or future scenarios, that would depict spatial shifts in the distributions of species and communities resulting from predicted climate change to better inform the selection of ecoregional portfolio areas, or at least determine what information we would need to make further analyses more tenable in the future;
- In the context of conservation planning, determine the steps we might take to maintain the existence and viability of vulnerable species and communities in the ecoregion.

Lessons Learned

State of the knowledge: Climate Change. In the past 100 years, our climate has changed with unusual speed, apparently due to the effects of some human activities (IPCC 2001). This has spurred the development of sophisticated predictive climate models (General Circulation Models). While much uncertainty still exists, general predictions for the southwestern U.S. show an increase in mean annual temperature of $2-3^{\circ}$ C ($4-5^{\circ}$ F) by 2030 and $4-7^{\circ}$ C ($7-12^{\circ}$ F) by 2090 (SRAG 2000). They also predict an increase in winter precipitation up to 5mm/day (0.2 inches/day) by 2090.

State of the knowledge: Impacts on Species and Communities. Determining how predicted changes will affect native species and ecological communities is challenging on many levels. On a general level, most changes are non-linear and complex, making predictions difficult based on ecological theory or short-term empirical studies (Brown et al. 2001). Environmental changes can be tempered or amplified depending on factors specific to local ecosystems. Within

these systems, species at the limits of their distribution or those that are otherwise stressed are likely to be most affected (Brown et al. 2001). On the species level, each will respond to changes in a unique way, depending on climatic tolerances, other habitat requirements, and ability to disperse across the landscape (Gleason 1926, Whittaker 1975, Davis and Zabinsky 1992).

In light of these findings, it is generally agreed that species most likely to persist in an era of rapid change are those that are short-lived and opportunistic with "weedy" characteristics such as high reproductive rates, broad habitat tolerances, and rapid dispersal ability (Huntley et al. 1995). For those species and communities whose distribution is currently limited by high temperatures, their persistence during a regional warming trend may depend on their ability to shift to a cooler place. For mountain dwellers, that may be achieved by the population moving up in elevation, since a vertical rise of 500 m produces cooling of about 3° C (Peters and Darling 1985). For the rest, it will require a latitudinal shift toward the nearest polar region. These shifts will not be simultaneous, since species-specific time lags in movement are to be expected (Davis 1986).

Species and community vulnerability in the Apache Highlands Ecoregion. We have particular concern for two groups of species: the mountaintop and valley-floor endemics. This region of "sky islands" contains a variety of species that occupy only high-elevation portions of the tallest mountains. Species such as the Mount Graham red squirrel, twin-spotted rattlesnake, and subalpine fir persisted on mountaintops when the regional climate warmed after the last ice age. Future warming trends may completely eliminate suitable habitat in the region for these species, whereas those that occupy mid-elevation slopes may be able to disperse to sites at higher elevations (McDonald and Brown 1992). A slightly different set of conditions may affect those species restricted to valley floors of the ecoregion, such as the blacktailed prairie dog (*Cynomys ludovicianus*). If these species require the deep soils found in valleys, or are dependent on plants that require deep soils, and are also constrained by climate, then the nearest suitable habitat may be in valleys far to the north and east, outside the boundaries of the ecoregion.

Another confounding issue related to the physical landscape is increased substrate heterogeneity with elevation. The open aspect of many valley floor grasslands is at least partially a function of homogenous soil horizons. As soil texture and moisture patchiness increases with elevation, competition with other plant growth forms (e.g., subshrubs, shrubs, and trees) becomes more prevalent (Burgess 1995). In the event of predicted climate changes, the persistence of open-aspect grasslands and their associated flora and fauna may be more closely tied to latitudinal than elevational dispersal ability.

Furthermore, increased winter rainfall over the past century has already been linked to increased shrub encroachment in Apacherian grasslands (Brown et al. 1997). Predicted regional climate changes, coupled with the continued alteration of natural fire regimes, may only continue to exacerbate the current loss and degradation of native grasslands via the encroachment of shrubs and exotic grasses, over-grazing, and human-induced development.

Future Scenario Modeling. We found that because our first adopted methodology (developed by USGS; Thompson et al. 1999a, 1999b, 2001) over-predicted the current spatial distribution of our selected climate-sensitive focal species, we did not have adequate confidence in predicting future distributions (or, more appropriately, suitable habitat) based on the modeled current distributions. We then adopted a more sophisticated modeling approach ("GARP," Genetic Algorithm for Rule-set Prediction; Stockwell and Peters 1999, Townsend Peterson 2001, Townsend Peterson et al. 2002) that was specifically designed to predict current species distributions. Not only did we encounter numerous technical problems, we also experienced

extensive data incongruities between the U.S. and Mexico portion of the ecoregion (e.g., not at a comparable resolution, lack of source data, etc.). We concluded that we would need both time and resources beyond the scope of the Apache Highlands ecoregional analysis to generate reasonable results.

Conclusion

Although our understanding of the ecological impacts of climate change is clouded by uncertainty, it is unequivocal that the issue warrants attention. Indeed, the stakes are high. This is especially true for the Apache Highlands Ecoregion, home to nearly 10% of all species found in the U.S. (EPA 1998). Of these species, it is clear that those associated with native grasslands and high elevation sites are the ones that will likely suffer the consequences of climate change most severely.

10. Next Steps and Recommendations

This analysis was completed primarily to identify those areas most important for maintaining biodiversity in the ecoregion. Determining the conservation action to be taken in those areas must be done in a separate process, both to determine the site-specific needs and opportunities, and to find strategies that address issues across multiple conservation areas. However, during this process we identified some particular steps that would contribute to such efforts, including data gaps that need to be filled.

Focus on Grasslands

Approximately 43% of the ecoregion, historically, was comprised of grasslands (Gori and Enquist 2003). Today that figure has been reduced to 22%, highlighting the fact that the basins of this ecoregion have experienced the heaviest human impacts. Among those impacts is the absence of fire, which has contributed to an increase in shrubs at the expense of grasses. Research completed for this analysis produced a contemporary, accurate map of remaining grasslands (Gori and Enquist 2003), which should serve as a guide to important places for protection, management, and restoration. Also notable were the conclusions that the highest proportion of healthy native grasslands in the U.S. is on private lands, while the greatest areas of grassland with restoration potential are found on federal and state lands.

- In areas where shrub encroachment is increasing but where grassland can be restored (see Gori and Enquist 2003) implement a schedule of grazing rest to promote development of fine fuels and prescribed fire to improve grassland and watershed conditions (see Brunson et al. 2001).
- Catalyze the formation of, or participate in, partnerships between private and agency land managers (e.g., Malpai Borderlands Group) so that coordinated grazing and fire management can be targeted at the region's most important grasslands.
- Reduce the loss of grasslands by integrating the results of this analysis and that of Gori and Enquist (2003) in local and county land use planning efforts to determine where community objectives for conservation, open space, watershed, and aquifer protection overlap with areas identified as important for the protection of biological diversity. Work with community leaders and conservation organizations to identify available tools that could be used to accomplish these objectives, such as conservation easements, purchase of development rights, transfers of development rights, habitat conservation plans, open space initiatives, and the USDA Grassland Reserve Program.

Maintain or Restore Natural Fire Regimes

Fire has been identified as a critical ecological factor in most vegetation communities in the ecoregion. Much work has been done to understand the historic frequency and extent of fire in various communities, but restoring those historic fire regimes remains an elusive goal. Land managers in northern Mexico oversee forests with little or no history of fire suppression, and those in the U.S. can learn from the Mexican examples which benefit biological diversity and reduce long-term management costs.

This analysis identified a variety of barriers to restoring fire in the Apache Highlands. Some potential solutions include:

- Increase public education on the ecological role of fire in natural vegetation communities, including the risks and responsibilities associated with living adjacent to natural areas;
- Work with agencies to promote fuels reduction in wildland/urban interface areas, wildland fire use, and prescribed burning of grasslands (*these efforts should include monitoring and research components to document the ecological effects of burning, especially the relationship between shrub or tree reduction and perennial grass response, and watershed-scale hydrologic effects)*;
- Increase funding for private partnerships and non-governmental organizations to catalyze cross-jurisdictional fire management planning and implementation.

Improve Conservation Management at Conservation Areas

In the course of our protected areas assessment, we noted whether the existing protections appear binding. This was distinguished by language in the mission statement or organic act of the land steward which is institutionally binding versus an administrative management plan which is periodically updated and revised. While this did not affect protected status rank for the areas, it provided some useful insight. Perhaps the greatest potential for increasing the commitment to conservation management in the Apache Highlands exists on the 25% of the ecoregion (7.6 million acres; 3.1 million ha) that is subject to periodically revised management plans, such as multiple-use BLM and USFS lands. This potential could be achieved if agencies would ensure that permitted activities maintain or restore natural ecological processes on the landscape and support the continued persistence of native plant cover. Agencies could implement robust monitoring programs that clearly demonstrate the effects of their management and inform adaptive changes in management.

For private and state trust lands, local decision-makers have an opportunity to minimize the impacts of future population growth on biodiversity by directing land subdivision and development away from the conservation areas identified in this assessment.

Strengthen Binational Conservation Efforts

The native species of the Apache Highlands exist on both sides of the U.S./Mexico boundary, as do the major threats to their persistence. Collaborative efforts are underway in several places along the border, such as the San Pedro River watershed. This analysis identified several new areas along the border that rank in the top 5 of biodiversity importance and that would benefit from enhanced collaborative conservation efforts or, at minumum, provide opportunities to share knowledge and resources across borders.

Plan for Climate-Induced Changes in Habitat

Review of the scientific literature on climate change and discussion with experts led us to several recommendations for ecoregional planning which we incorporated into this analysis through post-hoc review of the portfolio. We also derived recommendations for future conservation area planning and land management.

Land management and policy: (1) Reduce edge effects and promote landscape connectivity by adaptively managing the surrounding semi-natural matrix via regional collaborations; (2) maintain native species and community viability by avoiding fragmentation of natural areas, promoting habitat diversity, and protecting climatic gradients and refugia at multiple scales; (3) restore or maintain natural fire regimes; (4) ensure the persistence of genetic

variation within species; and (5) attempt to minimize exogenous threats to vulnerable habitats (Halpin 1997, Noss 2001, Hannah et al. 2002).

Generation of future scenarios: (1) More time and resources are needed to fully develop data sets to better capture ecological variables affecting species distributions and to be more consistent across the international boundary; (2) while the GARP modeling tool shows promise in predicting species distributions, two additional approaches should be examined that have recently demonstrated some success: Vegetation/Ecosystem Modeling and Analysis Project (VEMAP, Pan et al. 1998) and Multivariate Geographic Clustering (Hargrove and Hoffman 1999). We believe that modeling potential suitable habitat under varying degrees of climate change could still be a useful conservation planning tool. Future analysis on the state-wide impacts of climate change should be pursued with the assistance of a graduate student or a post-doctoral fellow.

Ecoregional planning and portfolio area selection: (1) Capture both elevational and latitudinal ecological gradients when selecting sites, including potential refugia (Noss 2001, Saxon 2003); (2) select redundant sites for each target community to hedge against future losses (Halpin 1997, Saxon 2003); (3) in future ecoregional analyses, the approach to target selection may need to be modified to (a) include three levels of biological organization: landscape/ ecosystem, community, species, and (b) include carbon sequestration sites/systems as targets (Saxon 2003).

Conservation area planning: (1) On the level of species, observe phenological change and behavior (timing may be out of sync); (2) on the level of communities, plan for increased frequency of extreme events and amplified disturbance regimes; (3) identify species that are already stressed and implement specific conservation strategies; and (4) prepare for increased invasions by exotics as well as the arrival of new assemblages of native species (Halpin 1997, Saxon 2003).

Fill Data Gaps

This ecoregional analysis was conducted using the best scientific information available. However, a variety of gaps still exist and filling them will be an important part of moving forward with protection or restoration of the region's biodiversity, and for improving future iterations of this analysis. The following are what we believe to be the most important to address.

- Better mapping and analysis of the distribution of rare and declining species in aquatic and riparian communities, and the threats to those communities. While those communities are widely recognized as among the most threatened, only limited work (aside from this assessment) has been done to prioritize freshwater areas according to the biological diversity present. Likewise, there have been few efforts in this ecoregion to identify the freshwater areas most threatened by activities such as groundwater pumping or dam operations. The combination of threat and biodiversity maps would support focused conservation efforts for key places.
- Field inventories on the distribution of rare species in northeastern Sonora and northwestern Chihuahua. Within the Apache Highlands, there are far fewer known localities for nearly all species south of the international border. This data weakness affects all taxonomic groups, though in relative terms birds and fish appear to be the best-sampled groups. Better knowledge of species distributions would allow better prioritization of which species need protection and more efficient conservation efforts.

- Better knowledge of needs for and distribution of movement corridors between mountain ranges. We have general knowledge of long-distance movements by some large mammals (e.g., cougar, jaguar, black bear) but do not know whether particular landscape corridors or habitat features are critical to those movements. Such knowledge would support focused conservation efforts for key places.
- Better vegetation community mapping. The best existing maps on a landscape scale are becoming outdated and use categories that are inconsistent across state and national boundaries. Better mapping would enable better evaluation of conservation requirements for large suites of species. The current effort to update the Gap vegetation maps for Arizona and New Mexico may fill this need for the U.S. portion of the region.
- Field surveys on the status and condition of ciénegas. We were able to verify the existence of mapped ciénegas using expert input, but there has been no systematic survey of current conditions.
- Predictions about the effects of climate change on species or vegetation communities in this region. This will require better climate modeling for the portion in Mexico and better modeling of climate-driven species distributions across the region. Such predictions would allow better planning for the effects of climate change, and may allow the orderly prevention of extinctions.
- A comprehensive survey of invasive plant and animal species in the ecoregion, and a coordinated strategy for their control. This would be an important contribution to land management efforts throughout the region.

Literature Cited

- Andelman, S., I. Ball, F. Davis, and D. Stoms. 1999. SITES v. 1.0: an analytical toolbox for designing ecoregional conservation portfolios. Manual prepared for The Nature Conservancy. http://www.biogeog.ucsb.edu/projects/tnc/toolbox.html
- Anderson, M., P. Comer, D. Grossman, C. Groves, K. Poiani, M. Reid, R. Schneider, B. Vickery, and A. Weakley. 1999. Guidelines for representing ecological communities in ecoregional conservation plans. The Nature Conservancy, Arlington, VA.
- Anderson, M.G., M.D. Merrill, and F.B. Biasi. 1998. Connecticut River watershed analysis: ecological communities and neo-tropical migratory birds, final report summary. The Nature Conservancy, Boston, MA.
- Anderson, O.J., and G.E. Jones. 1994. Geologic Map of New Mexico. New Mexico Bureau of Mines and Mineral Resources, Santa Fe, NM.
- AGFD (Arizona Game and Fish Department). 1993. Arizona riparian inventory and mapping project: a report to the Governor, President of the Senate, and Speaker of the House. Arizona Game and Fish Department, Phoenix, AZ. Data available at http://www.land.state.az.us/alris/index.html
- AGFD (Arizona Game and Fish Department). 1994a. *Erigeron piscaticus*. Unpublished abstract compiled and edited by the Heritage Data Management System, Arizona Game and Fish Department, Phoenix, AZ.
- AGFD (Arizona Game and Fish Department). 1994b. Arizona breeding bird atlas, atlasing handbook. Arizona Game and Fish Department, Phoenix, AZ.
- AGFD (Arizona Game and Fish Department). 1997a. Bog Hole Wildlife Area management plan. Arizona Game and Fish Department, Phoenix, AZ.
- AGFD (Arizona Game and Fish Department). 1997b. Willcox Playa Wildlife Area Management Plan. Arizona Game and Fish Department, Phoenix, AZ.
- AGFD (Arizona Game and Fish Department). 2000. *Spiranthes delitescens*. Unpublished abstract compiled and edited by the Heritage Data Management System, Arizona Game and Fish Department, Phoenix, AZ.
- AGFD (Arizona Game and Fish Department). 2001. Interagency management plan for Blacktailed Prairie Dogs in Arizona. Arizona Game and Fish Dept., Nongame and Endangered Wildlife Program, Phoenix, Ariz.
- Bahre, C.J. and M.L. Shelton. 1996. Rangeland destruction: cattle and drought in southeastern Arizona at the turn of the century. Journal of the Southwest 38(1): 1-22.
- Bailowitz, R.A. and J.P. Brock. 1991. Butterflies of southeastern Arizona. Sonoran Arthropod Studies, Inc., Tucson, AZ.
- Bailey, R.G. 1994. Ecoregions of the United States (revised map). U.S.D.A. Forest Service. Washington D.C.
- Bailey, R.G. 1995. Descriptions of the Ecoregions of the United States. Second Edition. U.S.D.A. Forest Service Miscellaneous Publication Number 1391. Washington, DC.
- Bailey, R.G. 1998. Ecoregions Map of North America: Explanatory Note. Prepared in Cooperation with The Nature Conservancy and the U.S. Geological Survey. U.S.D.A. Forest Service, Miscellaneous Publication Number 1548. Washington, DC.
- Baisan, C.H. and T.W. Swetnam. 1990. Fire history on a desert mountain range: Rincon Mountain Wilderness, Arizona, U.S.A. Canadian Journal of Forest Research 20: 1559-1569.

- Barton, A.M., T.W. Swetnam, and C.H. Baisan. 2001. Arizona pine (*Pinus arizonica*) stand dynamics: local and regional factors in a fire-prone-madrean gallery forest of southeast Arizona, USA. Landscape Ecology 16: 351-369.
- Bezy, R.L., W.C. Sherbrooke, and C.H. Lowe. 1966. The rediscovery of *Eleutherodactylus augusti* in Arizona. Herpetologica 22: 221-225.
- Brown, D.E. 1984. Arizona's tree squirrels. Arizona Game and Fish Department, Phoenix.
- Brown, D.E., ed. 1994. Biotic Communities: Southwestern United States and Northwestern Mexico. University of Utah Press, Salt Lake City, UT.
- Brown, D.E. and R. Davis. 1995. One hundred years of vicissitude: terrestrial bird and mammal distribution changes in the American Southwest, 1890-1990. Pages 231-244 *in* L.F. DeBano, ed. Biodiversity and management of the Madrean Archipelago: the sky islands of southwestern United States and northwestern Mexico. Rocky Mountain Forest and Range Experiment Station, Fort Collins, Colorado.
- Brown, D.E., and C.H. Lowe. 1980. Biotic communities of the Southwest (map). U.S.D.A. Forest Service General Technical Report RM-78, Fort Collins, CO.
- Brown, J.H. and M.V. Lomolino. 1998. Biogeography. Sinauer Associates, Inc., Sunderland, MA. 692 pp.
- Brown, J.H., T.G. Whitham, S.K.M. Ernest, and C.A. Gehring. 2001. Complex species interactions and the dynamics of ecological systems: long-term experiments. Science 293: 643-650.
- Brown, J.H., T.J. Valone, and C.G. Curtin. 1997. Reorganization of an arid ecosystem in response to recent climate change. Proceedings of the National Academy of Sciences 94: 9729-9733.
- Brunson, E., D.F. Gori, and D. Backer. 2001. Watershed improvement to restore riparian and aquatic habitat on the Muleshoe Ranch Cooperative Management Area. Tucson, AZ, Prepared by The Nature Conservancy for the Arizona Water Protection Fund Commission.
- Burgess, T.L. 1995. Desert grassland, mixed shrub savanna, shrub steppe, or semidesert scrub: the dilemma of coexisting growth forms. Pages 31-67 *in* M.P. McClaren and T.R. Van Devender, The Desert Grassland.
- CEC (Commission for Environmental Cooperation) and San Pedro Expert Study Team. 1999. Sustaining and enhancing riparian migratory bird habitaton [sic] on the Upper San Pedro River. Final draft edition. Commission for Environmental Cooperation, Montréal.
- Chambers, N., and J. Hall. 2001. A resource guide for invasive plant management in the Sonoran Desert. Sonoran Institute and The Nature Conservancy, Tucson, Arizona.
- Cleland, D.T., P.E. Avers, W.H. McNab, M.E. Jensen, and R.G. Bailey. 1997. National hierarchical framework of ecological units. Pages 181-200 *in* M.S. Boyce and A. Haney, Ecosystem Management: applications for sustainable forest and wildlife resources. Yale University Press, New Haven, CN.
- Comer, P. 2001. Observations and recommendations for setting conservation goals in ecoregional plans. Memo to ecoregional planning team leaders west. The Nature Conservancy, Boulder, CO.
- Contreras-B., S., and M.L. Lozano-V. 1994. Water, endangered fishes, and development perspectives in arid lands of Mexico. Conservation Biology 8: 379-387.
- Crist, P.J., T.C. Edwards, Jr., C.G. Homer, Bassett S.D., and B.C. Thompson. 2000. Mapping and categorizing land stewardship. Version 2.1.0 GAP Analysis Program.

- Davis, M.B. 1986. Climatic instability, time lags, and community disequilibrium. Pp. 269-284 *in* J. Diamond and T.J. Case, eds. Community Ecology. Harper and Row, New York.
- Davis, M.B., and C. Zabinsky. 1992. Changes in geographical range resulting from greenhouse warming: effects on biodiversity in forests. Pages 297-308 in R.L. Peters and T.E. Lovejoy, Global warming and biological diversity. Yale University Press, New Haven, CN.
- DeBano, L.F., P.F. Ffolliott, A. Ortega-Rubio, G.J. Gottfried, R.H. Hamre, and C.B. Edminster. 1995. Biodiversity and management of the Madrean Archipelago: the sky islands of southwestern United States and northwestern Mexico: September 19-23, 1994, Tucson, Arizona. Rocky Mountain Forest and Range Experiment Station, Fort Collins, CO.

Devine, J.M. 1994. Site conservation plan: Muleshoe ecosystem. The Nature Conservancy, Tucson, AZ.

- Dick-Peddie, W.A. 1993. New Mexico vegetation: Past, present and future. University of New Mexico Press, Albuquerque, NM.
- Dirección General de Estadística. 1952a. Septimo censo general de población, 6 de junio de 1950, estado de Chihuahua. Secretaria de Economía; México, D.F.
- Dirección General de Estadística. 1952b. Septimo censo general de población, 6 de junio de 1950, estado de Sonora. Secretaria de Economía; México, D.F.
- Dobson, A.P. 1996. Conservation and biodiversity. Scientific American Library, New York, NY.
- Edison, J., M. Malone, R. Ruisinger, R.O. Russell, J. Tweit, R. Tweit, and D. Yetman. 1995. Davis and Russell's finding birds in southeast Arizona. Tucson Audubon Society, Tucson, AZ.
- EPA (United States Environmental Protection Agency). 1998. Climate change and Arizona. Environmental Protection Agency.
- Fagan, W.F., P.J. Unmack, C. Burgess, and W.L. Minckley. 2002. Rarity, fragmentation, and extinction risk in desert fishes. Ecology 83(12): 3250-3256.
- Felger, R.F., G.P. Nabhan, and R. Bye. 1997. Apachian/Madrean region of southwestern North America as a center of plant diversity. Pages 172-180 in S.D. Davis and others, Centres of plant diversity: a guide and strategy for their conservation - volume 3: the Americas. World Wide Fund for Nature and International Union for Conservation and Nature, Cambridge, U.K.
- Fels, J., and R. Zobel. 1995. Landscape position and classified landtype mapping for the statewide DRASTIC mapping project. North Carolina State University.
- Fichtel, C. 1994. Sonoita Creek Basin ecosystem site conservation plan. The Nature Conservancy, Tucson, AZ.
- Fichtel, C. 1999. Conservation plan for the Huachuca Mountains. The Nature Conservancy, Tucson, AZ.
- Gallo-Reynoso, J.P., G. Suarez-Gracida, H. Cabrera-Santiago, E. Coria-Galindo, J. Egido-Villarreal, and L. C. Ortiz. 2002. Status of beavers (*Castor canadensis frondator*) in Rio Bavispe, Sonora, Mexico. Southwestern Naturalist 47: 501-504.
- Gilbertson, R.L., and D.M. Bigelow. 1998. Annotated checklist of wood-rotting basidiomycetes of the sky islands in southeastern Arizona. Journal of the Arizona-Nevada Academy of Science 31: 13-36.
- Gleason, H.A. 1926. The individualistic concept of the plant association. Bulletin of the Torrey Botanical Club 53: 7-26.
- Goldberg, C.S., and C.R. Schwalbe. 2000. Population ecology of the barking frog. Arizona

Game and Fish Department Heritage Fund report, IIPAM project number 198014. Phoenix, AZ.

- Gorenflo, L.J. 2002. The evaluation of human population in conservation planning: an example from the Sonoran Desert Ecoregion. The Nature Conservancy, Arlington, VA.
- Gorenflo, L.J. 2003. Human demography, land use, and conservation in the Apache Highlands Ecoregion, US-Mexico borderlands. Argonne National Laboratory and Conservation International, Washington, DC.
- Gori, D.F., and C.A.F. Enquist. 2003. An assessment of the spatial extent and condition of grasslands in central and southern Arizona, southwestern New Mexico and northern Mexico. The Nature Conservancy, Tucson, AZ.
- Groves, C., L. Valutis, D. Vosick, B. Neely, K. Wheaton, J. Touval, and B. Runnels. 2000. Designing a geography of hope: a practitioner's handbook for ecoregional conservation planning. The Nature Conservancy, Arlington, VA.
- Groves, C.R., D.B. Jensen, L.L. Valutis, K.H. Redford, M.L. Shaffer, J.M. Scott, J.V. Baumgartner, J.V. Higgins, M.W. Beck, and M.G. Anderson. 2002. Planning for biodiversity conservation: putting conservation science into practice. Bioscience 52: 499-512.
- Groves, C.R., ed. 2003. Drafting a conservation blueprint: A practitioner's guide to planning for biodiversity. Island Press, Washington, DC.
- Halpin, P.N. 1997. Global climate change and natural-area protection: management responses and research directions. Ecological Applications 7: 828-843.
- Halvorson, W.L., K. Thomas, L. Graham, M.R. Kunzmann, P.S. Bennett, C. Van Riper, and C. Drost. 2002. The Arizona Gap Analysis Project final report. U.S. Geological Survey, Biological Resources Division, Western Ecological Research Center, Tucson, AZ.
- Hannah, L., G.F. Midgley, T. Lovejoy, W.J. Bond, M. Bush, J.C. Lovett, D. Scott, and F.I. Woodward. 2002. Conservation of biodiversity in a changing climate. Conservation Biology 16: 264-268.
- Hargrove, W.W., and F.M. Hoffman. 1999. An analytical assessment tool for predicting changes in a species distribution map following changes in environmental conditions. http://gis.esri.com/library/userconf/proc99/proceed/papers/pap308/p308.htm
- Heckert, J.R. 1994. The effects of habitat fragmentation on mid-western grassland bird communities. Ecological Applications 4: 461-471.
- Hendrickson, D.A. and W.L. Minckley. 1984. Ciénegas vanishing climax communities of the American Southwest. Desert Plants 6(3): 131-175.
- Hoffmeister, D.F. 1986. Mammals of Arizona. University of Arizona Press, Tucson.
- Huntley, B., P.M. Berry, W. Cramer, and A.P. McDonald. 1995. Modelling present and potential future ranges of some European higher plants using climate response surfaces. Journal of Biogeography. 22: 967-1001.
- INEGI (Instituto Nacional de Estadística, Geografía, e Informática). 1996. Los municipios de México, información censal. Compact disk. Aguascalientes: Instituto National de Estadística, Geografía, e Informática.
- INEGI (El Instituto Nacional de Estadística, Geografía e Informática). 1998. Datos Geológicos. INEGI, Mexico City, MX.
- INEGI (Instituto Nacional de Estadística, Geografía, e Informática). 2001. XII censo general de poblacion y vivienda, 2000. Sintesis de Resultatados; accessed for the states of Chihuahua and Sonora, respectively, via

http://hades.inegi.gob.mx/sitio_inegi/difusion/espanol/poblacion/definitivos/chih/sintesis/ indice.html and

http://hades.inegi.gob.mx/sitio_inegi/difusion/espanol/poblacion/definitivos/son/sintesis/indice.html

- IPCC (Intergovernmental Panel on Climate Change). 2001. Climate Change 2001: the scientific basis. Intergovernmental Panel on Climate Change.
- Johnson, A.S. 1989. The thin green line: riparian corridors and endangered species in Arizona and New Mexico. Pages 35-46 *in* G. Mackintosh, ed. Preserving communities and corridors. Defenders of Wildlife, Washington, DC.
- Jones, C.K. 1996. Upper San Pedro River ecosystem site conservation plan. The Nature Conservancy, Tucson, AZ.
- Landye, J.J. 1981. Current status of endangered, threatened, and/or rare mollusks of New Mexico and Arizona. Unpublished report. BIO-GEO Southwest, Inc., Flagstaff, AZ.
- Logan, K.A. and L.L. Sweanor. 2001. Desert puma: evolutionary ecology and conservation of an enduring carnivore. Island Press, Washington, DC. 463 pp.
- MacArthur, R.H. and E.O. Wilson. 1967. Theory of island biogeography. Princeton University Press, Princeton, NJ.
- Marshall, J.T. 1957. Birds of pine-oak woodland in southern Arizona and adjacent Mexico. Cooper Ornithological Society, Berkeley, CA. Pacific Coast Avifauna.
- Marshall, R. 1999. Site conservation plan for the Middle Verde River Valley. The Nature Conservancy, Tucson, AZ.
- Marshall, R.M., S. Anderson, M. Batcher, P. Comer, S. Cornelius, R. Cox, A. Gondor, D. Gori, J. Humke, R. Paredes Aguilar, I.E. Parra, S. Schwartz. 2000. An Ecological Analysis of Conservation Priorities in the Sonoran Desert Ecoregion. Prepared by The Nature Conservancy Arizona Chapter, Sonoran Institute, and Instituto del Medio Ambiente y el Desarrollo Sustentable del Estado de Sonora with support from Department of Defense Legacy Program, Agency and Institutional partners. 146 pp.
- McDonald, K.A. and J.H. Brown. 1992. Using montane mammals to model extinctions due to global change. Conservation Biology 6: 409-415.
- McPherson, G.R. 1995. The role of fire in desert grasslands. Pages 130-151 *in* M.P. McLaren and T.R. Van Devender, The desert grassland. University of Arizona Press, Tucson, AZ.
- McPherson, G.R. 1997. Ecology and management of North American savannas. University of Arizona Press, Tucson, AZ.
- Meffe, G.K. 1989. Fish utilization of springs and ciénegas in the arid southwest. Freshwater Wetlands and Wildlife Conference : 475-485.
- Minckley, W.L. 1999. Frederic Morton Chamberlain's 1904 survey of Arizona fishes, with annotations. Journal of the Southwest 41(2): 177-237.
- Minckley, W.L., and D.E. Brown. 1994. Wetlands. Pages 223-287 *in* D.E. Brown, ed. Biotic Communities: Southwestern United States and Northwestern Mexico. University of Utah Press, Salt Lake City, UT.
- Minckley, W.L., and J.E. Deacon. 1968. Southwestern fishes and enigma of endangered species. Science 159:1424-1432.
- Minckley, W., and J.N. Rinne. 1991. Native fishes of arid lands: a dwindling resource of the desert southwest.

- Moore, I. D., E. M. O'Loughlin, and G. J. Burch. 1988. A contour-based topographic model for hydrological and ecological applications. Earth Surface Processes and Landforms 13:305-320.
- Moore, I.D., P.E. Gessler, G.A. Nielson. 1993. Soil attribute prediction using terrain analysis. Soil Sci. Soc. Am. J. 57: 443-452.
- Moore, M.M., W.W. Covington, and P.Z. Fule. 1999. Reference conditions and ecological restoration: a southwestern ponderosa pine perspective. Ecological Applications 9(4): 1266-1277.
- Noss, R.F. 1996. Protected areas: how much is enough? *In* R.G. Wright, ed. National parks and protected areas. Blackwell Science, Cambridge, MA.
- Noss, R.F. 2001. Beyond Kyoto: forest management in a time of rapid climate change. Conservation Biology 15: 578-590.
- Ockenfels, R.A. 1994. Home ranges, movement patterns, and habitat selection of pronghorn in central Arizona: a final report. Arizona Game and Fish Department, Research Branch, Phoenix, AZ.
- Paddock, D.N. 2000. Exotic species compendium. Natural Areas Association, Mukwonago, WI.
- Palacio Prieto, J.L., G. Bocco, A. Velazquez, J.F. Mas, F. Takaki, A. Victoria, L. Luna Gonzales, G. Gomez Rodriguez, J. Lopez Garcia, M. Palma, I. Trejo Vazquez, A. Peralta, J. Prado Molina, A. Rodriquez Aguilar, R. Mayorga Saucedo and E. Gonzalez Medrano. 2000. La condicion actual de los recursos forestales en Mexico: resultados del inventario forestal nacional 2000. Investigaciones Geograficas, Boletin del Instituto de Geografia, UNAM 43: 183-203.
- Pan, Y.D., J.M. Melillo, A.D. McGuire, D.W. Kicklighter, L.F. Pitelka, K. Hibbard, L.L. Pierce, S.W. Running, D.S. Ojima, W.J. Parton, and D.S. Schimel. 1998. Modeled responses of terrestrial ecosystems to elevated atmospheric CO₂: a comparison of simulations by the biogeochemistry models of the Vegetation/Ecosystem Modeling and Analysis Project (VEMAP). Oecologia 114: 389-404.
- Peters, R.L. and J.D.S. Darling. 1985. The greenhouse effect and nature reserves. Bioscience 35: 707-717.
- Pimentel, D., L. Westra, and R.F. Noss. 2000. Ecological integrity: integrating environment, conservation, and health. Island Press, Washington, DC.
- Poiani, K.A., B.D. Richter, M.G. Anderson, and H.E. Richter. 2000. Biodiversity conservation at multiple scales: functional sites, landscapes, and networks. Bioscience 50(2): 133-146.
- Pressey, R.L., I.R. Johnson, and P.D. Wilson. 1994. Shades of irreplaceability: towards a measure of the contribution of sites to a reservation goal. Biodiversity and Conservation 3:242-262.
- RECON. 2001. The role of adaptive management; Sonoran Desert Conservation Plan. Unpublished report to Pima County, Arizona, Tucson, AZ.
- Redford, K.H. and B.D. Richter. 1999. Conservation of biodiversity in a world of use. Conservation Biology 13: 1246-1256.
- Reynolds, S.J. 1988. Geologic Map of Arizona. Arizona Geological Survey, Phoenix, AZ.
- Rosen, P.C., C.R. Schwalbe, D.A. Parizek, P.A. Holm, and C.H. Lowe. 1995. Introduced aquatic vertebrates in the Chiricahua region: effects on declining native ranid frogs. Pages 251-261 *in* L.F. DeBano et al., eds. Biodiversity and management of the Madrean Archipelago, the sky islands of southwestern United States and northwestern Mexico: September 19-23, 1994, Tucson, Arizona.

Russell, S.M., and G. Monson. 1998. The birds of Sonora. University of Arizona Press.

- Saxon, E.C. 2003. Adapting ecoregional plans to anticipate the impacts of climate change. *In* C. Groves, ed. Drafting a Conservation Blueprint. Island Press, Washington, DC.
- Sayre, N. 1999. The cattle boom in southern Arizona: towards a critical political ecology. Journal of the Southwest 41(2): 239-271.
- Schmidt, K.M., J.P. Menakis, C.C. Hardy, W.J. Hann, and D.L. Bunnell. 2002. Development of coarse-scale spatial data for wildland fire and fuel management. USDA Forest Service, Rocky Mountain Research Station, Fort Collins, CO.
- Skagen, S.K., C.P. Melcher, W.H. Howe, and F.L. Knopf. 1998. Comparative use of riparian corridors and oases by migrating birds in southeast Arizona. Conservation Biology 12:896-909.
- Skidmore, A.K. 1990. Terrain position as mapped from a gridded digital elevation model. International Journal of Geographical Information Systems 4(1): 33-49.
- Simpson, G.G. 1964. Species density of North American mammals. Systematic Zoology 13: 57-73.
- Soulé, M.E. and M.A. Sanjayan. 1998. Conservation targets: do they help? Science 279(5359): 2060-2061.
- SRAG (Southwest Regional Assessment Group). 2000. Preparing for a changing climate: southwest regional assessment. Southwest Regional Assessment Group.
- Stockwell, D., and D. Peters. 1999. The GARP modelling system: problems and solutions to automated spatial prediction. International Journal of Geographical Information Science 13: 143-158.
- Swetnam, T.W., and C.H. Baisan. 1996. Fire histories of montane forests in the Madrean borderlands. Pp. 15-36 *in* Ffolliott, P.F. et al., eds. Effects of fire on Madrean Province ecosystems a symposium proceedings. General Technical Report RM-GTR-289. USDA Forest Service, Rocky Mountain Forest and Range Experiment Station, Fort Collins, CO.
- Swetnam, T.W. and J.L. Betancourt. 1990. Fire southern oscillation relations in the southwestern United-States. Science 249:1017-1020.
- Tellman, B., ed. 2002. Invasive exotic species in the Sonoran region. University of Arizona Press and Arizona-Sonora Desert Museum, Tucson, AZ.
- Tellman, B., R. Yarde, and M.G. Wallace. 1997. Arizona's changing rivers: how people have affected the rivers. Water Resources Research Center, College of Agriculture, University of Arizona, Tucson, AZ.
- Thompson, B. C., P. J. Crist, J. S. Prior-Magee, R. A. Deitner, D. L. Garber, and M. A. Hughes. 1996. Gap analysis of biological diversity conservation in New Mexico using geographic information systems. Final GapAnalysis Report, U.S. Dep. Interior, New Mexico Cooperative Fish and Wild. Res. Unit, Las Cruces, NM. http://www.gap.uidaho.edu/gap/index.html or New Mexico Resource Geographic Information home page http://rgis.unm.edu
- Thompson, R.S., K.H. Anderson, and P.J. Bartlein. 1999a. Atlas of Relations Between Climate Parameters and Distributions of Important Trees and Shrubs in North America – Introduction and conifers. United States Geological Survey Professional Paper 1650-A.
- Thompson, R.S., K.H. Anderson, and P.J. Bartlein. 1999b. Atlas of Relations Between Climate Parameters and Distributions of Important Trees and Shrubs in North America – hardwoods. United States Geological Survey Professional Paper 1650-B.

- Thompson, R.S., K.H. Anderson, P.J. Bartlein and S.A. Smith. 2001. Atlas of Relations Between Climate Parameters and Distributions of Important Trees and Shrubs in North America – additional conifers, hardwoods, and monocots. United States Geological Survey Professional Paper 1650-C.
- Tomberlin, B., and T. Malone. 2002. The Nature Conservancy Chiricahua Foothills wildlife project final report. Hatari Invertebrates, Portal, AZ.
- Townsend Peterson, A. 2001. Predicting species' geographic distributions based on ecological niche modeling. The Condor 103: 599-605.
- Townsend Peterson, A., M.A. Ortega-Huerta, J. Bartley, V. Sanchez-Cordero, J. Soberon, R.H. Buddemeier, and D.R.B. Stockwell. 2002. Future projections for Mexican faunas under global climate change scenarios. Nature 216: 626-628.
- Turner, D. 2002. Aravaipa Canyon watershed site conservation plan. The Nature Conservancy, Tucson, AZ.
- Turner, D.S. In prep. Distribution and species richness of Arizona's native fish. The Nature Conservancy, Tucson, AZ.
- U.S. Bureau of the Census. Population of states and counties of the United States: 1790 to 1990. Washington, D.C: U.S. Bureau of the Census; 1996.
- U.S. Bureau of the Census. 2000 census of population and housing, state and county statistics. Washington, D.C: U.S. Bureau of the Census; 2000. (Statistics for Arizona available at http://quickfacts.census.gov/qfd/states/04000.html and for New Mexico at http://quickfacts.census.gov/qfd/states/35000.html).
- USFWS (U.S. Fish and Wildlife Service). 1991a. Recovery plan for the spikedace, *Meda fulgida*. U.S. Fish and Wildlife Service, Albuquerque, NM.
- USFWS (U.S. Fish and Wildlife Service). 1991b. Recovery plan for the loach minnow, Tiaroga cobitis. U.S. Fish and Wildlife Service, Albuquerque, NM.
- USFWS (U.S. Fish and Wildlife Service). 1999. Conservation assessment and strategy for the Page springsnail, *Pyrgulopsis morrisoni*, draft. U.S. Fish and Wildlife Service, Phoenix, AZ.
- USFWS (U.S. Fish and Wildlife Service). 2002a. Endangered and threatened wildlife and plants; listing of the Chiricahua leopard frog; final rule. Federal Register 67(114): 40790-40811.
- USFWS (U.S. Fish and Wildlife Service). 2002b. Sonora tiger salamander (*Ambystoma tigrinum stebbinsi*) recovery plan final. U.S. Fish and Wildlife Service, Phoenix, AZ.
- USGS (U.S. Geological Survey). 2000. NLCD Regional Land Cover, "Arizona and New Mexico." U.S. Geological Survey, EROS Data Center. http://edcwww.cr.usgs.gov/programs/lccp/natllandcover.html
- Valone, T.J. and D.A. Kelt. 1999. Fire and grazing in a shrub-invaded arid grassland community: independent or interactive ecological effects? Journal of Arid Environments. 42:15-28.
- Velázquez, A., J. François Mas, M. Saucedo, J.L. Palacio, G. Bocco, G. Gómez Rodríguez, L. Luna González, I. Trejo, J. López García, M. Palma, A. Peralta, J. Prado Molina, and F. Gónzalez Medrano. 2001. El Inventario Forestal Nacional 2000. Ciencias No. 64:12-19 http://www.ejournal.unam.mx/ciencias/no64/CNS06403.pdf
- Warshall, P. 1995. Southwestern sky island ecosystems. Pp. 318-322 *in* E.T. LaRoe, G.S. Farris, C.E. Puckett, P.D. Doran, and M.J. Mac, eds. Our living resources: a report to the nation on the distribution, abundance, and health of U.S. plants, animals, and ecosystems. U.S. Department of the Interior, National Biological Service, Washington, DC.

- Weinstein, S. 2002a. Ciénegas of Arizona and the Apache Highlands ecoregion, including portions of New Mexico, Sonora and Chihuahua. The Nature Conservancy, Tucson, AZ.
- Weinstein, S. 2002b. Gap analysis of land stewardship in the Apache Highlands ecoregion. The Nature Conservancy, Tucson, AZ.
- West, N.E. and J.A. Young. 2000. Intermountain valleys and lower mountain slopes. Pages 255-284 in Barbour, M.G., and W.D. Billings, eds. North American terrestrial vegetation, second edition.
- Whittaker, R.H. 1975. Communities and ecosystems. MacMillan, New York.
- Wilcox, B.A. 1980. Insular ecology and conservation. Pages 95-117 in M.E. Soule and B.A. Wilcox, Conservation biology: an evolutionary-ecological perspective. Sinauer Associates, Inc., Sunderland, MA.
- Williams, J.E., D.B. Bowman, J.E. Brooks, A.A. Eschelle, and R.J. Edwards. 1985. Endangered aquatic ecosystems in North American deserts with a list of vanishing fishes of the region. Journal of the Arizona-Nevada Academy of Sciences 20(1): 1-61.
- Yanoff, S. 2003. Spatial analysis of the risk of altered fire regimes to RMD conservation areas; interim report. New Mexico Field Office of The Nature Conservancy, Albuquerque, NM.

State/ Country	Apache Highlands Ecoregion Terrestrial Ecological Systems	Original Vegetation Type - Arizona Gap ¹ , New Mexico Gap ² , and Mexico Forest inventory ³	Revision Rationale	Original Acreage
AZ	Apachean Grassland and Savanna ⁴	GB Mixed Grass-Mixed Scrub		460,836.39
AZ	Apachean Grassland and Savanna ⁴	Semidesert Mixed Grass-Yucca-Agave	Veg-type polygons changed to Apachean Shrubland in some areas informed by Grassland Assessment Class F, east of San Pedro River and goes to Chihuahuan Desert Scrub per Peter Warren-increase in Chihuahuan elements due to elevation change, GA-F and BLP.	
AZ	Apachean Grassland and Savanna ⁴	Semidesert Tobosa Grass-Scrub	Veg-type polygons changed to Apachean Shrubland in some areas informed by Grassland Assessment Class F, east of San Pedro River and goes to Chihuahuan Desert Scrub per Peter Warren-increase in Chihuahuan elements due to elevation change, GA-F and BLP.	160,361.82
NM	Apachean Grassland and Savanna ⁴	Chihuahuan Foothill-Piedmont Desert Grassland	Several polygons recoded to Chihuahuan Desert Scrub informed by the Grassland Assessment Classes F, BLP (east of San Pedro), D.Gori, C.Enquist, P.Warren.	535,333.45
MEX	Apachean Grassland and Savanna ⁴	BOSQUE BAJO-ABIERTO		250,299.67
MEX	Apachean Grassland and Savanna ⁴	BOSQUE BAJO-ABIERTO CON VEGETACION SECUNDARIA ARBUSTIVA Y HERBACEA		34,341.75
MEX	Apachean Grassland and Savanna ⁴	PASTIZAL NATURAL (INCLUYE PASTIZAL-HUIZACHAL)	Some Polygons to Apachean Grassland and Savanna informed by Grassland Assessment classes A-E	
AZ	Apachean Grassland and Savanna ⁴	GB Mixed Grass	Plains Grassland type (mixed short grass)	67,058.43
NM	Apachean Grassland and Savanna ⁴	Mid-Grass Prairie		79,751.36
NM	Apachean Grassland and Savanna ⁴	Short Grass Steppe	Several polygons recoded to Chihuahuan Desert Scrub informed by the Grassland Assessment Classes F, BLP (east of San Pedro), D.Gori, C.Enquist, Pwarren.	238,746.58
AZ	Apachean Riparian Grassland ⁵	GB Riparian/Sacaton Grass Scrub	fr: Desert Riparian Woodland, per D.Gori, C. Enquist presence of Sacaton.	204.15
AZ	Apachean Riparian Grassland ⁵	Son. Riparian/Sacaton Grass Scrub		4,935.80
NM	Apachean Riparian Grassland ⁵	Chihuahuan Lowland/Swale Desert Grassland	Several polygons recoded to Chihuahuan Desert Scrub informed by the Grassland Assessment Classes F, BLP (east of San Pedro), D.Gori, C.Enquist, Pwarren.	54,657.51
AZ	Apachean Shrubland ⁶	Mohave Mixed Scrub		498.39
AZ	Apachean Shrubland ⁶ Semidesert Mixed Grass-Mesquite Veg-type remains as Apachean Shrubland informed by Grassland Assessment Class F east of San Pedro River and goes to Chihuahuan Desert Scrub per Peter Warren-increating in Chihuahuan elements due to elevation change, GA-F and BLP. Others go to		Veg-type remains as Apachean Shrubland informed by Grassland Assessment Class F east of San Pedro River and goes to Chihuahuan Desert Scrub per Peter Warren-increase in Chihuahuan elements due to elevation change, GA-F and BLP. Others go to Apachean Grassland and Savanna informed by GA/ A-E polys.	1,742,705.34
AZ			3,500,605.31	
MEX	Apachean Shrubland ⁶	MEZQUITAL (INCLUYE HUIZACHAL)		93,206.76
MEX	Apachean Shrubland ⁶	MEZQUITAL (INCLUYE HUIZACHAL) CON VEGETACION SECUNDARIA	UYE HUIZACHAL)	
NM	Barren Land	Barren	Several polygons recoded to Apachean Grassland and Savanna informed by the Grassland Assessment Classes A - E. Several polygons recoded to Chihuahuan Desert	35,588.42

Appendix 1. Terrestrial Ecological Systems Classification Crosswalk.

State/ Country	Apache Highlands Ecoregion Terrestrial Ecological Systems	Original Vegetation Type - Arizona Gap ¹ , New Mexico Gap ² , and Mexico Forest inventory ³	Revision Rationale	Original Acreage
			Scrub informed by the Grassland Assessment Classes F, BLP (east of San Pedro), D.Gori, C.Enquist, Pwarren.	
MEX	Barren Land	AREA SIN VEGETACION APARENTE		30,035.55
AZ	Chihuahuan Desert Scrub	Chihuahuan Creosotebush-Tarbush Scrub	Some Polygons to Apachean Grassland and Savanna informed by Grassland Assessment classes A-E	412,885.18
AZ	Chihuahuan Desert Scrub	Chihuahuan Mesquite Shrub Hummock	Team consensus on keeping Chihuahuan associations all in Chihuahuan Desert scrub. Some Polygons to Apachean Grassland and Savanna informed by Grassland Assessment classes A-E	38,365.36
AZ	Chihuahuan Desert Scrub	Chihuahuan Mixed Scrub	Team consensus on keeping Chihuahuan associations all in Chihuahuan Desert scrub. Some Polygons to Apachean Grassland and Savanna informed by Grassland Assessment classes A-E	190,099.35
AZ	Chihuahuan Desert Scrub	Chihuahuan Whitethorn Scrub	Team consensus on keeping Chihuahuan associations all in Chihuahuan Desert scrub. Some Polygons to Apachean Grassland and Savanna informed by Grassland Assessment classes A-E	135,872.44
NM	Chihuahuan Desert Scrub	Chihuahuan Broadleaf Deciduous Desert Scrub	Several polygons recoded to Apachean Grassland and Savanna informed by the Grassland Assessment Classes A - E.	600,096.10
NM	Chihuahuan Desert Scrub	Chihuahuan Broadleaf Evergreen Desert Scrub		
MEX	Chihuahuan Desert Scrub	MATORRAL DESERTICO MICROFILO		2,391,786.41
MEX	Chihuahuan Desert Scrub	MATORRAL DESERTICO MICROFILO CON VEGETACION SECUNDARIA		265,168.39
MEX	Chihuahuan Desert Scrub	MATORRAL DESERTICO ROSETOFILO		487.76
AZ	Cienega	GB Riparian/Reed-Cattail Marsh	fr:DesRip Wood, area from former Verde R meander near Peck's Lake, P. Warren	16.01
AZ	Cienega	Son./Chih. Riparian/Reed-Cattail Marsh		474.37
AZ	Desert Riparian Woodland and Shrubland ⁷	GB Riparian Forest/Mixed Riparian Scrub	Elevation break of < 4500 ft	6,318.47
AZ	Desert Riparian Woodland and Shrubland ⁷	GB Riparian/Wet Mountain Meadow	Elevation break of < 4500 ft	26.19
AZ	Desert Riparian Woodland and Shrubland ⁷	Riparian/Flood-damaged 1993	Elevation break of < 4500 ft	5,645.35
AZ	Desert Riparian Woodland and Shrubland ⁷	Son. Riparian/Cottonwood-Mesquite Forest	Elevation break of < 4500 ft	1,312.05
AZ	Desert Riparian Woodland and Shrubland ⁷	Son. Riparian/Cottonwood-Willow Forest	Elevation break of < 4500 ft	2,341.91
AZ	Desert Riparian Woodland and Shrubland ⁷	Son. Riparian/Low-lying Riparian Scrub	Elevation break of < 4500 ft	1,861.79
AZ	Desert Riparian Woodland and Shrubland ⁷	Son. Riparian/Mesquite Forest	Elevation break of < 4500 ft	
AZ	Desert Riparian Woodland and Shrubland ⁷	Son. Riparian/Mixed Broadleaf Forest	Elevation break of < 4500 ft	
AZ	Desert Riparian Woodland and Shrubland ⁷	Son. Riparian/Mixed Riparian Scrub	Elevation break of < 4500 ft	13,460.39
MEX	Desert Riparian Woodland and Shrubland ⁷	VEGETACION DE GALERIA (INCLUYE BOSQUE, SELVA Y VEGETACION DE GALERIA)		
AZ	Desert Wash	Son. Riparian/Leguminous Short-Tree		4,599.45

State/ Country	Apache Highlands Ecoregion Terrestrial Ecological Systems	Original Vegetation Type - Arizona Gap ¹ , New Mexico Gap ² , and Mexico Forest inventory ³	Revision Rationale	Original Acreage
MEX	Dry-Land Agriculture	Forest/Scrub AGRICULTURA DE TEMPORAL CON		24,689.82
WILA	Dry-Land Agriculture	CULTIVOS ANUALES		24,009.02
NM	Igneous Outcrops	Rock Outcrop		54,961.26
AZ	Industrial	Industrial		64,389.95
AZ	Interior Chaparral	GB Blackbrush-Mixed Scrub	Some Polygons to Apachean Grassland and Savanna informed by Grassland Assessment classes A-E	26,845.78
AZ	Interior Chaparral	GB Mixed Scrub	Some Polygons to Apachean Grassland and Savanna informed by Grassland Assessment classes A-E	1,163.57
AZ	Interior Chaparral	Int. Chaparral (Mixed)/Son. Paloverde- Mixed Cacti	Some Polygons to Apachean Grassland and Savanna informed by Grassland Assessment classes A-E	181,195.74
AZ	Interior Chaparral	Int. Chaparral-Mixed Evergreen Sclerophyll	Some Polygons to Apachean Grassland and Savanna informed by Grassland Assessment classes A-E	1,071,058.41
AZ	Interior Chaparral	Int. Chapparal (Mixed)/Mixed Grass-Scrub Complex	Some Polygons to Apachean Grassland and Savanna informed by Grassland Assessment classes A-E	179,903.92
AZ	Interior Chaparral	Int. Chapparal-Shrub Live Oak-Pointleaf Manzanita	Some Polygons to Apachean Grassland and Savanna informed by Grassland Assessment classes A-E	943,710.27
NM	Interior Chaparral	Rocky Mountain Montane Scrub & Interior Chaparral	Some Polygons to Apachean Grassland and Savanna informed by Grassland Assessment classes A-E	198,565.96
MEX	Interior Chaparral	CHAPARRAL	Some Polygons to Apachean Grassland and Savanna informed by Grassland Assessment classes A-E	33,580.27
MEX	Interior Chaparral	CHAPARRAL CON VEGETACION SECUNDARIA	Some Polygons to Apachean Grassland and Savanna informed by Grassland Assessment classes A-E	
AZ	Irrigated Agriculture	Agriculture		357,697.38
NM	Irrigated Agriculture	Irrigated Agriculture		7,434.09
MEX	Irrigated Agriculture	AGRICULTURA DE RIEGO (INCLUYE RIEGO EVENTUAL)		151,862.30
AZ	Madrean Encinal	Arizona Cypress	Some Polygons to Apachean Grassland and Savanna informed by Grassland Assessment classes A-E	20,906.26
AZ	Madrean Encinal	Encinal Mixed Oak	Some Polygons to Apachean Grassland and Savanna informed by Grassland Assessment classes A-E	320,169.34
AZ	Madrean Encinal	Encinal Mixed Oak-Mesquite	Some Polygons to Apachean Grassland and Savanna informed by Grassland Assessment classes A-E	48,651.61
AZ	Madrean Encinal	Encinal Mixed Oak-Pinyon-Juniper	changed from Pinyon-Juniper woodland, distinctly different from other PJ veg types with oak.	241,935.14
AZ	Madrean Encinal	Encinal Mixed Oak/Mixed Chapparal/Semidesert Grass	Some Polygons to Apachean Grassland and Savanna informed by Grassland Assessment classes A-E	53,836.79
NM	Madrean Encinal	Madrean Open Oak Woodland (Encinal)	Some Polygons to Apachean Grassland and Savanna informed by Grassland Assessment classes A-E	
MEX	Madrean Encinal	BOSQUE DE ENCINO	Some Polygons to Apachean Grassland and Savanna informed by Grassland Assessment classes A-E	
MEX	Madrean Encinal	BOSQUE DE ENCINO CON VEGETACION SECUNDARIA ARBUSTIVA Y HERBACEA	O CON Some Polygons to Apachean Grassland and Savanna informed by Grassland Assessment classes A-E	
AZ	Madrean Oak-Pine Woodland	Encinal Mixed Oak-Mexican Mixed Pine		491,784.89
AZ	Madrean Oak-Pine Woodland	Encinal Mixed Oak-Mexican Pine-Juniper		2,329.78

State/ Country	Apache Highlands Ecoregion Terrestrial Ecological Systems	Original Vegetation Type - Arizona Gap ¹ , New Mexico Gap ² , and Mexico Forest inventory ³	Revision Rationale	Original Acreage
NM	Madrean Oak-Pine Woodland	Madrean Closed Conifer Woodland		68,108.03
NM	Madrean Oak-Pine Woodland	Madrean Lower Montane Conifer Forest		1,125.61
MEX	Madrean Oak-Pine Woodland ⁸	BOSQUE DE PINO		25,825.87
MEX	Madrean Oak-Pine Woodland ⁸	SECUNDARIA ARBUSTIVA Y HERBACEA		5,421.05
MEX	Madrean Oak-Pine Woodland ⁸	BOSQUE DE PINO-ENCINO (INCLUYE ENCINO-PINO)		204,423.03
MEX	Madrean Oak-Pine Woodland ⁸	BOSQUE DE PINO-ENCINO (INCLUYE ENCINO-PINO) CON VEGETACION SECUNDARIA		43,030.31
MEX	Managed Pasture	PASTIZAL CULTIVADO		6,131.58
AZ	Mohave Desert Scrub	Mohave Blackbrush-Mixed Scrub		235.68
AZ	Mohave Desert Scrub	Mohave Catclaw Acacia-Mixed Scrub		2,872.23
AZ	Mohave Desert Scrub	Mohave Creosotebush-Bursage-Mixed Scrub		11,145.41
AZ	Mohave Desert Scrub	Mohave Creosotebush-Yucca spp. (incl. Joshuatree)		5,125.11
AZ	Mohave Desert Scrub	Mohave Joshuatree		102.21
AZ	Montane Grassland	Madrean Dry Meadow		85.84
NM	Montane Grassland and Wet Meadow	Rocky Mountain Subalpine and Montane Grassland		186.45
AZ	Montane Mixed-Conifer Forest8	Douglas Fir-Mixed Conifer		5,412.16
AZ	Montane Mixed-Conifer Forest8	Douglas Fir-Mixed Conifer (Madrean)		17,313.48
AZ	Montane Mixed-Conifer Forest8	Ponderosa Pine (Madrean)	fr: Madrean Oak-Pine, Team concensus-Gap assoc. sp. warrant placing in mixed conifer	126,235.82
AZ	Montane Riparian Woodland and Shrubland ⁷	Int. Riparian/Cottonwood-Willow Forest	Elevation break of > 4500 ft.	6,215.07
AZ	Montane Riparian Woodland and Shrubland ⁷	Int. Riparian/Mesquite Forest	Elevation break of > 4500 ft.	19,920.60
AZ	Montane Riparian Woodland and Shrubland ⁷	Int. Riparian/Mixed Broadleaf Forest	Elevation break of > 4500 ft.	7,133.41
AZ	Montane Riparian Woodland and Shrubland ⁷	Int. Riparian/Mixed Riparian Scrub	Elevation break of > 4500 ft.	50,843.08
AZ	Montane Riparian Woodland and Shrubland ⁷	Madrean Riparian/ Wet Meadow	Elevation break of > 4500 ft.	63.90
MEX	Old Field	PASTIZAL INDUCIDO	Polygons evaluated with 92 TM Mosaic Satellite imagery and recoded to surrounding vegetation	310,635.86
AZ	Pinyon-Juniper Woodland	GB Juniper		548.70
AZ	Pinyon-Juniper Woodland	Pinyon-Juniper (Mixed) Some Polygons to Apachean Grassland and Savanna informed by Grassland Assessme classes A-E		338,657.11
AZ	Pinyon-Juniper Woodland	Pinyon-Juniper-Mixed Grass-Scrub	Some Polygons to Apachean Grassland and Savanna informed by Grassland Assessment classes A-E	184,838.21
AZ	Pinyon-Juniper Woodland	Pinyon-Juniper-Mixed Shrub		
AZ	Pinyon-Juniper Woodland	Pinyon-Juniper-Shrub Live Oak-Mixed Shrub		63,192.66
AZ	Pinyon-Juniper Woodland	PJ (Mixed)/Mixed Chapparal-Scrub		2,981,994.42

State/ Country	Apache Highlands Ecoregion Terrestrial Ecological Systems	Original Vegetation Type - Arizona Gap ¹ , New Mexico Gap ² , and Mexico Forest inventory ³	Revision Rationale	Original Acreage
AZ	Pinyon-Juniper Woodland	PJ-Shrub/Ponderosa Pine-Gambel Oak- Juniper		84,918.02
AZ	Pinyon-Juniper Woodland	PJ/Sagebrush/Mixed Grass-Scrub	Some Polygons to Apachean Grassland and Savanna informed by Grassland Assessment classes A-E	277,452.17
NM	Pinyon-Juniper Woodland	Rocky Mnt/Great Basin Closed Conifer Woodland		65,360.88
NM	Pinyon-Juniper Woodland	Rocky Mnt/Great Basin Open Conifer Woodland		55,959.99
MEX	Pinyon-Juniper Woodland	Pinyon-Juniper Woodland BOSQUE DE TASCATE		67,797.88
AZ	Playa	GB Shadscale-Mixed Grass-Mixed Scrub		5.70
AZ	Playa	Mohave Saltbush-Mixed Scrub		2.52
AZ	Playa	Playa/Semi-Permanent Water		35,324.37
MEX	Playa	VEGETACION HALOFILA Y GIPSOFILA	Some polygons on eastern border evaluated using 92 TM Mosaic Satellite images and recoded to surrounding vegetation type	45,691.60
AZ	Ponderosa Pine Forest and Woodland	Ponderosa Pine		316,617.19
AZ	Ponderosa Pine Forest and Ponderosa Pine-Gambel Oak-Juniper/Pinyon-Juniper			72,423.74
AZ	Ponderosa Pine Forest and Ponderosa Pine-Mixed Conifer Woodland Ponderosa Pine-Mixed Conifer			8,744.78
AZ	Ponderosa Pine Forest and Ponderosa Pine/Pinyon-Juniper Woodland Ponderosa Pine/Pinyon-Juniper			738,640.20
NM	Ponderosa Pine Forest and Rocky Mountain Lower Montane Conifer Woodland Forest			1,911.56
NM	Ponderosa Pine Forest and Woodland	Rocky Mountain Montane Deciduous Scrub		38.52
MEX	Sinaloan Thornscrub	MATORRAL SUBTROPICAL		322,930.51
MEX	Sinaloan Thornscrub	MATORRAL SUBTROPICAL CON VEGETACION SECUNDARIA ARBUSTIVA Y HERBACEA		236,442.67
AZ	Sonoran Paloverde-Mixed Cacti Desert Scrub	Sonoran Brittlebush-Mixed Scrub		884.68
AZ	Sonoran Paloverde-Mixed Cacti Desert Scrub	Sonoran Creosotebush-Bursage Scrub	Team concensus on keeping all desert associations within the desert location name for accepted naming conventions with outside partners and experts.	27,824.63
AZ	Sonoran Paloverde-Mixed Cacti Desert Scrub	Sonoran Creosotebush-Bursage-Paloverde- Mixed Cacti	Team concensus on keeping all desert associations within the desert location name for accepted naming conventions with outside partners and experts.	5,600.53
AZ	Sonoran Paloverde-Mixed Cacti Desert Scrub	Sonoran Crucifixion Thorn		5,057.92
AZ	Sonoran Paloverde-Mixed Cacti Desert Scrub	Sonoran Paloverde Mixed Cacti/Sonoran Creosote-Bur		55,025.43
AZ	Sonoran Paloverde-Mixed Cacti Desert Scrub	Sonoran Paloverde-Mixed Cacti-Mixed Scrub		640,728.03
AZ	Sonoran Paloverde-Mixed Cacti Desert Scrub	Sonoran Paloverde-Mixed Cacti/Semidesert Grassland		531,872.45
MEX	Sonoran Short Tree / Desert Scrub	MATORRAL SARCOCAULE		10,234.87
MEX	Sonoran Short Tree / Desert Scrub	MATORRAL SARCOCAULE CON		32,987.76

State/ Country	Apache Highlands Ecoregion Terrestrial Ecological Systems	Original Vegetation Type - Arizona Gap ¹ , New Mexico Gap ² , and Mexico Forest inventory ³	Revision Rationale	Original Acreage
		VEGETACION SECUNDARIA		
AZ	Subalpine Spruce-Fir Forest and Woodland	Englemann Spruce-Mixed Conifer		2,365.81
AZ	Urban	Mixed		67,977.86
AZ	Urban	Urban		83,632.78
MEX	Urban	ASENTAMIENTO HUMANO		24,617.21
AZ	Water	Water		16,724.97
NM	Water	Riverine/Lacustrine		256.03
MEX	Water	CUERPO DE AGUA		13,328.56
AZ		State Boundary		8,724.50

1. Arizona Gap Analysis Project (Halvorson et al. 2002) - 1:250,000 scale vegetation maps created using Landsat Thematic Mapper data (Dates: May 1993 - June 1993) and Airborne Video (Dates: Nov 1991 - May 1992)

2. New Mexico Gap (Thompson et al. 1996).

3. El Inventario Forestal Nacional 2000 (Velázquez et al. 2001) - 1: 250,000 scale maps created using Landsat Thematic Mapper ETM + data (Dates: Nov 1999 - May 2000).

4. Augmented Gap with Grassland Assessment Data Apachean Grassland and Savanna Condition Classes A,B, D, E, A&B, A&D, B&F (Gori and Enquist 2003).

5. Augmented Gap with Grassland Assessment Data - Apachean Grassland and Savanna Condition Class C (Gori and Enquist 2003).

6. Augmented Gap with Grassland Assessment Data Apachean Grassland and Savanna Condition Class F (Gori and Enquist 2003).

7. Applied an elevation break critera of < 4500 ft. for Desert Riparian and >4500 ft. for Montane Riparian and augmented Gap with data from: Arizona Game and Fish Department Statewide Riparian Inventory and Mapping Project 1993 types cottonwood and mixed broadleaf -This data set was developed at Arizona Game & Fish Department in 1993 - 1994. It identifies riparian vegetation associated with perennial waters mapped in response to the requirements of the Waters -Riparian Protection Program (Laws 1992, Ch. 298). Maps were created using two major sources of imagery - Landsat Thematic Mapper digital satellite data and Multiple Resolution Aerial Videography.
National Land Cover Dataset 1992 (NLCD) types 91 Wood Wetlands and 92 Emergent Herbaceous Wetlands - This land cover data set was produced as part of a cooperative project between the U.S. Geological Survey (USGS) and the U.S. Environmental Protection Agency (USEPA) to produce a consistent, land cover data layer for the conterminous U.S. based on 30-meter Landsat thematic mapper (TM) data (Dates:Sep 1988 - July 1993). National Land Cover Data (NLCD) was developed from TM data acquired by the Multi-resoultion Land Characterization (MRLC) Consortium. Partners include the USGS (National Mapping, Biological Resources, and Water Resources Divisions), USEPA, the U.S. Forest Service, and the National Oceanic and Atmospheric Administration.

8. This vegetation type was not modified in the resultant Ecological Systems map, however a finer resolution classification in the Arizona vegetation data has Madrean Oak Woodland type and a Montane Mixed Conifer type. In the final assessment for the design of the portfolio an 1,830 m elevation break was applied to compensate for the lack of a Mixed Conifer type in Mexico.

Appendix 2. Global Rank And Federal Status Definitions.

Criteria	Criteria for Converting Global Ranks to Combined Global Ranks			
G1=	G1, G1Q, G1T1, G4T1, G3T1Q, G5T1Q, G4G5T1, G5T1, G1G2			
G2=	G2, G2?, G3T2, G1G3, G2G3, G3T2, G3G4T2, G2G4T1T2Q, G4T1T2, G4T2, G4?T2?, G5T2, G5T1T2, G5T1T2Q			
G3=	G3, G3?, G3Q, G3?Q, G2G3Q, G2G4, G2G4T?, G3G4T3, G3G4, G3QT2T3, G3T3Q, G4T2T3, G4T3, G4T3?, G4?T3, G4?T3, G4?T3, G5T2T3, G5T3, G5T3?, G5T2T3Q			
G4=	G4, G4?, G?, G4T4, G3G5, G4T3T4, G5T4, G5T3T4, G4G5T3T4, G4G5T4, G4G5			
G5=	G5, G5?, G5T, G5T?			

U.S. Endangered Species Status Definitions

Federal U.S. Status under Endangered Species Act of 1973 (as amended) U.S. Department of Interior, Fish and Wildlife Service (from Arizona Game and Fish Department Heritage Data Management System, 7/23/99).

Listed Species

LE	Listed Endangered: imminent j	eopardy of extinction.

- LT Listed Threatened: imminent jeopardy of becoming Endangered.
- **XN** Experimental Nonessential population.

Species Proposed for Listing

PE	Proposed Endangered

PT Proposed Threatened.

Candidates for Listing (Federal Notice of Review: 1996)

Candidate. Species for which USFWS has sufficient information on biological vulnerability and threats to support proposals to list as Endangered or Threatened under ESA. However, proposed rules have not yet been issued because such actions are precluded at present by other listing activity.

Protected Status In Mexico

С

Mexican Federal Endangered Species List (May 16, 1994)

Secretaría de Desarollo Social, NORMA Oficial Mexicana NOM-059-ECOL-1994

- P Peligro de Extincion (in danger of extinction)
- A Amenazadas (threatened)
- R Raras (rare)
- Pr Sujetas a Proteccion Especial (subject to special protection)
- **SN(T)** Determined Threatened in Sonora: could become endangered if factors causing habitat deterioration or population decline continue.

Appendix 3. Sources of Target Species Locality Data.

Databases searched which provided useful locality data

Arizona Game & Fish Dept. Heritage Data Management System New Mexico Natural Heritage Program IMADES Centro de Datos para la Conservación Wendell Minckley's database of fish records: Sonora and Chihuahua fish Steve Russell's database of bird records: Sonora birds University of California Museum Vertebrate Zoology, Berkeley: Ornithology, Mammalogy University of Arizona: Herbarium, Herpetology, Mammalogy Field Museum: Sonora and Chihuahua herps Los Angeles County Museum: Sonora herps University of Kansas: Sonora and Chihuahua herps California Academy of Science: Sonora and Chihuahua herps University of Illinois Museum of Natural History: Sonora and Chihuahua herps University of Michigan: Sonora herps, Sonora and Chihuahua fish New Mexico Museum of Southwestern Biology The Herbarium of the Institute of Ecology The Herbarium of the University of Sonora, Mexico The Herbarium of the University of Texas, Austin The Herbarium of the New York Botanical Garden

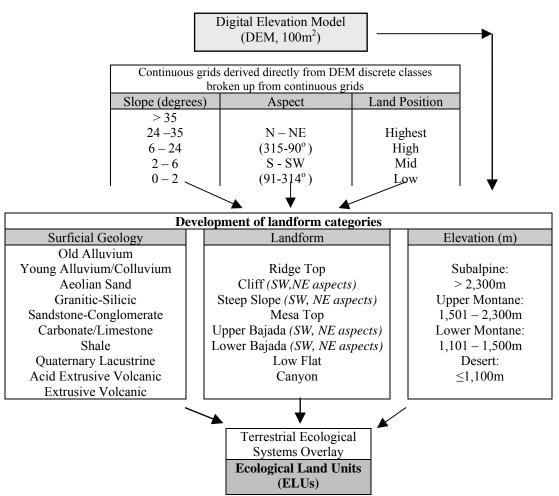
Other databases searched from which no data was used

San Diego Natural History Museum: herpetology The Herbarium of the Institute of Ecology, A.C. Mexico The Herbarium of the National school of Biological Sciences, MX National Vegetable Germplasm Bank, MX Collection of Pines from the Northeast of Mexico The Herbarium of the National Institute of Biodiversity of Costa Rica Collection of Native Trees and Shrubs for Restoration and Reforestation of MX Collection of Mammals, Museum of Zoology, MX Collection of Mammals from Southeast of MX Collection of Mammals from Nuevo Leon, MX Collection of Mammals of the Museum of Zoology 'Alfonso L. Herrera', MX

Appendix 4. Methodology for Terrestrial Ecological Land Units

A variety of factors, such as insolation, temperature, soil moisture, and nutrients, are considered to be driving abiotic variables that influence vegetation patterns. A model depicting these variables (or indirect measures of them) can be combined with a vegetation map to characterize and assess biophysical variation in terrestrial ecological systems. Indirect measures applicable in the Apache Highlands could include climatic zone, elevation, landform, slope, aspect, hydrologic regime, fire regime, soil depth, soil texture, soil pH and salinity, exposed bedrock, and others.

Using available spatial data, the team created and mapped terrestrial *Ecological Land Units* (ELUs) to represent the scope of biophysical variation on the Apache Highlands. Variables used to develop these ELUs were derived from documented knowledge of driving ecological factors within the ecoregion (e.g. Dick-Peddie 1993, West and Young 2000). Spatial data sets used in the analysis were elevation and landform derived from a digital elevation model (DEM) using a grid of 100m² cells. and surficial geology from each state in the region and overlayed with the Apache Highlands ecological systems map (Figure 3). The following is a schematic diagram of the process used to develop these ecological land units, and a description of the process.



Schematic for development of terrestrial ecological land units in the Apache Highlands.

The DEM was used to develop a classification of eight major landforms that are known to influence vegetation pattern. Landform character is primarily a function of slope angle (e.g. from flat topography to steep cliff faces), and landscape position (from low to highest) relative to adjacent areas. As shown above, the continuous elevation grid of the DEM was broken into discrete classes for slope angle and landscape position. Five classes of slope angle were created, ranging from very flat topography at low angles, to steep cliff faces at higher angles. Four classes of landscape position were also identified; they represent a relative measure assigned to each grid cell using the relative elevation of surrounding grid cells. For example, if a given cell were fully surrounded by cells of higher elevation, then that cell received a positive value; conversely, a cell surrounded by others of lower elevation received a negative value. Cells along side slopes (with surrounding cells both higher and lower) and cells along flat topography (elevations similar to original grid cell) received neutral values. All 100m² grid cells were categorized into the four major landscape positions, highest, high, mid, low. The various combinations of slope angle and landscape position were then combined to highlight characteristic landforms for the ecoregion.

Slong Angle	Landscape Position			
Slope Angle	Highest	High	Mid	Low
> 35°	Cliff			
24° - 35°	Steep Slope			
6° - 24°	Didge Ten	Upper	Canyon	
2° - 6°	Ridge Top flat summit	T D 1		slope bottom
0° - 2°		Mesa Top	Low Flat	DOLIDIII

Landform types derived from relative landscape position and slope angle.

All landforms were nested within four major elevation zones that are reflected in major vegetation distributions: Desert, Lower Montane, Upper Montane, and Subalpine (Brown and Lowe 1980, Brown 1994).

IELEVATION ZONES	APPROXIMATE RANGE	Brown, Lowe, & Pase
SUBALPINE	>2,300m	121.3
UPPER MONTANE	1,501-2,300m	122.3, 122.4, 123.3
LOWER MONTANE	1,101-1,500m	142.1, 143.1, 133.3, 134.3
DESERT	≤1,100m	145.13, 153.1, 153.2, 154.12

Each landform was further classified by one of ten classes for surficial geology, developed from groups modified from digital geology maps for Arizona, New Mexico, Sonora and Chihuahua (see geology crosswalk below). Three classes of unconsolidated deposits used are old alluvium, young alluvium/colluvium, and aeolian sand. Six classes of bedrock exposed at the surface were defined by major physical and chemical properties likely to affect vegetation: granitic-silicic, sandstone-conglomerate, quaternary lacustrine, shale, extrusive volcanic, and acid extrusive volcanic.

Surficial Geology of the Apache Highlands Crosswalk					
GEO CLASS	ARIZONA ¹ FORMATIONS	NEW MEXICO ² FORMATIONS	SONORA ³ FORMATIONS	CHIHUAHUA ⁴ FORMATIONS	
OLD ALLUVIUM	Qo				
YOUNG ALLUVIUM- COLLUVIUM	Q, Qy,	Qa, Qpl, Qp	Q(al)	Q(al)	
EOLEAN SAND		Qe		Q(eo)	
GRANITIC-SILICIC	Pz, Jg, Tg, Ti, Tkg, TKgm, Yg, Xg, Xm, Yxg	QTg, Ti, TKi, Tli, Tuim, Yp, Kbm	K(D), M(Gd), M(Gn)*, M(Gr), P(Gr), PE(D), PE(E), T(Da), T(Gd), T(Gr)		
SANDSTONE- CONGLOMERATE	KJs, Js, Ks, P, Tsm, Tso, Tsy, Xms, Ys	M, M_, MD, O_, P, Pz, QTp, SO_, Tps, Kl, Tus*	C(cg), M(cg),	C(cg)	
EXTRUSIVE VOLCANIC		Qb, Tkav, Tla, Tlrf, Tlrp, Tlv, Tnb, Tnr, Tos, Tpb, Tual, Tuau, Turf, Turp, Tuv, Xm	C(B), C(A), C(ar-cg-Im), C(ar), K(ar-cg), Ks(Rd-Ta), M(A), M(R-Rd), M(ar), M(Im- ar), M(Iu-ar), T(A-Ti), T(Cataclasita), T(Mz), T(R), T(Rd-Ta), T(Rd), T(porfido)	C(B), T (R)	
ACID EXTRUSIVE VOLCANIC			C(Bva), C(Bvb), K(R - Ta), Ks (ar-Ta), M(Ta), T(R-Ta), T(Ta), T(ar-Ta)	T (R - Ta)	
CARBONATE - LIMESTONE	MC,	P&	K(cz), Ki(cz-lm), P(cz), T(cz- lu)*	K(cz)	
SHALE	PP	Ku	1		
*QUATERNARY LACUSTRINE			Q(la)	Q(la)	

¹Reynolds, Stephen J. 1988. Arizona Geological Survey. The Geologic Map of Arizona. Digital map scale of 1:1,000,000.

² Anderson, O. J., and Jones, G. E., 1994, Geologic Map of New Mexico: New Mexico Bureau of Mines and Mineral Resources, Open-file Report 408-A and B, Geologic map and 15 magnetic disks, 1:500,000.

³ INEGI, 1984 Geology of Sonora at 1:250,000.

⁴ INEGI, 1984 Geology of Chihuahua at 1:250,000. (Digitization by IMADES 2003).

The unique combinations of the landform, surficial geology, and elevation classes were used to produce a draft set of ELU types, mapped across the Apache Highlands. This data set yielded a total of 384 ELU types.

As previously mentioned, a comprehensive map of existing vegetation was produced by combining data from the Gap Analysis Programs of Arizona, New Mexico, and the Mexico National Forest Inventory 2000 for Sonora and Chihuahua. Map classes were reconciled across state borders and re-coded appropriately to represent terrestrial ecological systems (Chapter 2, Figure 3, Appendix 1). This refined vegetation map was then overlaid on the combined grids of surficial geology, landform and elevation to create the final ELU grid. With additional smoothing to eliminate minor combinations (<100 hectares total, or <1% of the region's vegetative extent), a total of 446 vegetation/ELU combinations were defined as the tool to represent variability within the dominant terrestrial ecosystem targets, and to capture the major physical gradients for the ecoregion. In a post-hoc assessment of the SITES-derived portfolio, the ELUs were then intersected with the conservation areas to confirm that the portfolio fully captured the range of environmental gradient variability within the ecoregion. This post-hoc assessment is on file in The Nature Conservancy's Arizona field office.

Appendix 5. Suitability Index/Cost Surface Parameters for SITES input.

Suitability Index (Cost Surface A ¹) - Road Density Costs Index values for each column category are added to the cost separately per 500 hectare hexagon										
Road Density km/ 500 hectare hexagon ²	Highway (Hwy)	Hwy public ³	Local road	Local public ³	4wd road	4wd public ³				
.001 -5 km	75	20	25	5	10	0				
5.001-10 km	250	40	50	10	20	5				
10.001-20 km	750	60	350	15	30	10				
20.001-63.52 km	1500	80	700	20	40	15				
Land Use Costs hectares/ 500 hectare hexagon	Open Pi t (from NLC GapV	D-92 ⁴ &		gapveg)						
0 - 250 hectares	100		100		100					
251-500 hectares	200		200		200					

Suitability Index (Cost Surface B ⁶) Grassland Assessment Condition Class "Benefit" Index Values for each column category are added separately per hexagon. These values are added to those of Cost Surface A.											
Grassland Assessment "Benefit" hectares/ 500 hectare hexagon	Class A, C	Class A&B	Class B	Class D, B&F	Class E	Class F ⁷					
D - 250 hectares 1 11 21 301 501											
251-500 hectares	0	10	20	300	500						

1 Road data derived from 1997 TIGER/Line files as enhanced by ESRI.

2 Cost Surface A included both index costs for Road density and Land use. An additional **minimum hex area cost = 250** was applied only on SITES runs > 4.2

3 Land Management Agency criteria for roads on public lands = USFS, USNPS, USFWS, State Parks, AGFD.

4 National Land Cover Dataset 1992 (NLCD) types: 21-Low density residential, 22-High desity residential, 23-Commercial/Industrial/Transportation. (USGS 2000)

5 Arizona Gap Analysis Project (Halvorson et al. 2002) - 1:250,000 scale vegetation maps created using Landsat Thematic Mapper data (Dates: May 1993 - June 1993) and Airborne Video (Dates: Nov 1991 - May 1992) New Mexico Gap Vegetation Map (Thompson et al. 1996) - 1:250,000 scale vegetation map created using Landsat Thematic Mapper data 1992-1993.

0

6 Cost Surface B included a **minimum hex area cost = 250** in addition to all the index values for Cost Surface A and the Grassland Assessment Condition Class "Benefit". The concept of the "benefit" was to lower the cost of SITES selecting desired condition class grasslands. This was abandoned and achieved through adding each Grassland condition class as a separate conservation target.

7 Class F treated in terrestrial ecological systems crosswalk as Apachean Shrubland.

Appendix 6. SITES Run Parameters.

Run	Species EOs	Point value	Penalty factor	Minimum area	Boundary modifier	Seed portfolio	Algorithm	Cost surface	Grassland Assessment	Riparian	Cienegas	How dealt with border	Misc. notes	Learned
1.0	2039	1	1	1	0.2?	not set	Annealing	A	no	no	no	not	Includes all G1, G2.	selection driven by data density.
1.1	2039	1000	1	1	0.2?	not set	Annealing	A	no	no	no	not	Includes all G1, G2.	
1.2	3588	1000	1	1	0.0	not set	Annealing	A	no	no	no	not	Includes all G1, G2.	Not all EOs included-problem with access query.
1.3	3588	1000	1	2	0.0	not set	Annealing	A	no	no	no	not	Includes all G1, G2.	
1.4	3588	1000	1	2	0.0	not set	Greedy Heuristic	A	no	no	no	not	Includes all G1, G2.	
2.0	3963	1	1000	1	0.0	not set	Annealing	В	yes	no	yes	not	Includes all G1, G2, point EOs for cienegas.	Cost surface works well, but selection not clumped. Need to refine comm. goals.
2.1	2980	1	1000	1	0.0	not set	Annealing	в	yes	no	yes	not	Includes only G3-G5.	Captured ~30% of G1/G2 EOs.
2.2	0	1	1000	1	0.0	not set	Annealing	в	yes	no	yes	not	No species targets included.	Captured ~20% of G1/G2 EOs.
3.0	4656	1	1000	1	0.0	not set	Annealing	В	yes	yes	yes	not	Includes all species targets.	minimum area unit is the number of hexes not hectares
3.1	4656	1	1000	1	0.0	not set	Annealing	В	yes	yes	yes	not	Includes all species targets, but goal set to "0" for G1, G2 species.	minimum area unit is the number of hexes not hectares
3.2	4656	1	1000	1	0.0	not set	Annealing	В	yes	yes	yes	not	Includes all species targets, but goal set to "0" for all species.	minimum area unit is the number of hexes not hectares
4.0	4656	1	325	1	0	not set	Annealing	В	yes	yes	yes	not	Species targets same as 3.0, adjusted penalty factor through quartiles analysis of cost surface.Cienagas points not included however poly data was included.	3 hours run time. Captured about half of ecoregion.
4.1	4657	1	325	1	0	not set	Annealing	В	yes	yes	yes	not	Species targets same as 3.1, adjusted penalty factor through quartiles analysis of cost surface.Cienagas includes (non-overlapping) points and polygons.	Captured about half of ecoregion.
4.2	4657	1	325	1	0	not set	Annealing	В	yes	yes	yes	not	Species targets same as 3.2, adjusted penalty factor through quartiles analysis of cost surface.Cienagas includes (non-overlapping) points and polygons.	Captured about half of ecoregion, yet stopped at about 100% of goal for most community targets. Did a very poor job of capturing species EOs.Still need more clumping.
5.0a		1	275	1			Annealing	A	yes	yes	yes	not	Cost surface A used, Grassland Condition classes were converted to targets. Goals for Grassland Condition classes, Pine and Montane Mixed conifer increased. Fish pt. data replaced with lines.	Mixed conifer mostly captured. P-pine minimum still too low. Most perennial streams w/ fish captured, but not all. Captured 39% of ecoregion.
5.1a	3442	1	275	1	0	not set	Annealing	A	yes	yes	yes	not	Goals for Grassland Condition classes modified	Same as 5.0a but captured 41% of ecoregion.

			L	ø		0						£		
Run	Species EOs	Point value	Penalty factor	Minimum area	Boundary modifier	Seed portfolio	Algorithm	Cost surface	Grassland Assessment	Riparian	Cienegas	How dealt with border	Misc. notes	Learned
6.0	3442	1	275	*	0.1	seeded GAP 1&2, edge sites	Annealing	A	yes	yes	yes	not	Increased p-pine minimum to 25K. Adjusted grassland & other community minimums to reflect polygon quantiles. Grassland classes not weighted.	Seeding favored U.S. part of ecoregion. Slight clumping. Didn't handle linear features at all (omitted from puvspr.dat).
6.1	3442	1	275	*	0.2	seeded GAP 1&2, edge sites	Annealing	A	yes	yes	yes	not		
6.2	3442	1	275	*	0.4	seeded GAP 1&2, edge sites	Annealing	A	yes	yes	yes	not		
6.3	3442	1	275	*	0.6	seeded GAP 1&2, edge sites	Annealing	A	yes	yes	yes	not		Reasonable clumping, but could be better.
7.0	3442	1	275	*	0.6	none	Annealing	A	yes	yes	no	not	Use weighted goals for grassland classes (Method B, run 1). Merge subdivided polygons. Up p-pine min. to 50K. Set shrubland goal to 30%, including grassland class F. Include linear features in puvspr.	P-pine better, though still not the monolithic site we expected. Large site on SE edge may be artifact of GAP veg data. Still slighting sites in MX. Cienega pts accidently omitted.
7.1	3442	1	275	*	0.8	none	Annealing	A	yes	yes	no	not		Much better clumping, nearly adequate. Should try a run with boundary mod. of 1. Also lower penalty factor for species goals.
8.0	3442	1	200	*	0.8	none	Annealing	A	yes	yes	yes	stratified	Include cienega points. Set minimum community size and overall conservation goals by subdivision. Lowered goals for 3 common fish species. Separation distances set for selected species.	Captured 39.7% of ecoregion. Some linear fish occurrence data omitted from puvspr.dat. ID # reversed for cienega pt/Apachean shrubland in central stratum.
8.1	3442	1	200	*	0.6	none	Annealing	A	yes	yes	yes	stratified		Captured 39.5% of ecoregion
8.2	3442	1	200	*	1.0	none	Annealing	A	yes	yes	yes	stratified		Testing lower penalty factor and effect of goals by subdivision. Captured 40% of ecoregion
9.0	3442	1	200	*	1.0	none	Annealing	A	yes	yes	yes	stratified	Re-run 8.2 with corrected puvspr.dat & species.dat	Captured 40.5% of ecoregion. Didn't meet goals for most fish.
9.1	3442	1	200	*	1.0	seeded GAP 1&2	Annealing	A	yes	yes	yes	stratified	8.2 rerun corrected with seeding Gap and post-hoc comparison to ELU.	Captured 40.6% of ecoregion.

*minimum area set distinctly for community polygons for assisting aggregation

Appendix 7. Post-hoc Analyses of Portfolio.

Target	Scientific Name	Description	Data Source	Total area or length in Ecoregion		Percent of Target Captured by Portfolio
portfolio draft 1/20		SITES output, after removal of sites <5000 ha that had only community targets present.	run9_0_cleaned_dislv_merge.shp	12,723,000	ha	40%
SITES run 9.0		SITES output.	run9_0dslv.shp	12,723,000	ha	41%
perennial streams			ah_perennial14.shp	4,062	km	84%
intermittent streams			ah_intermit.shp	5,234	km	44%
black bear	Ursus americanus	High/ 0.8 - 1.0 Animals per Square Mile	AGFD Bear Distribution 1989	494,332	ha	43%
black bear	Ursus americanus	Medium/ 0.5 - 0.8 Animals per Square Mile	-	431,988	ha	52%
black bear	Ursus americanus	Low/ 0.2 - 0.5 Animals per Square Mile	-	665,868	ha	31%
pronghorn	Antilocapra americana	high quality with no problems	AGFD Pronghorn Habitat Evaluation Model 1997	3,815	ha	100%
pronghorn	Antilocapra americana	high quality with problems		47,229	ha	93%
pronghorn	Antilocapra americana	moderate quality	-	443,727	ha	79%
pronghorn	Antilocapra americana	low quality	-	758,595	ha	53%
pronghorn summer	Antilocapra americana	High/ 2.5 - 4.0 Animals per Square Mile	AGFD Pronghorn Summer Distribution 1997	24,873	ha	91%
pronghorn summer	Antilocapra americana	Medium/ 1.5 - 2.5 Animals per Square Mile		134,764	ha	67%
pronghorn summer	Antilocapra americana	Low/ 0.5 - 1.5 Animals per Square Mile	-	319,612	ha	73%
Botteri's sparrow	Aimophila botterii	Breeding bird blocks with the species present	AGFD Breeding Bird Atlas 2000			75%
Grasshopper sparrow	Ammodramus savannarum var. ammolegus		data (AGFD 1994b)			78%
Scaled quail	Callipepla squamata					74%
Scaled quail	Callipepla squamata	Current distribution of primary range in Arizona. Digitized by TNC.	AGFD map, undated	1,234,216	ha	42%
Southwestern willow flycatcher	Empidonax traillii extimus	designated Critical Habitat	AGFD digitized USFWS Critical Habitat 1995	289	km	97%
loachminnow	Tiaroga cobitis	designated Critical Habitat	AGFD digitized USFWS Critical	795	km	95%
Mount Graham red squirrel	Tamiasciurus hudsonicus grahamensis	designated Critical Habitat	Habitat 1999	749	ha	100%
razorback sucker	Xyrauchen texanus	designated Critical Habitat]	293	km	99%

Target	Scientific Name	Description	Data Source	Total area or length in Ecoregion		Percent of Target Captured by Portfolio
Yaqui Catfish, Yaqui chub, Yaqui shiner	Ictalurus pricei, Gila purpurea, Cyprinella formosa	designated Critical Habitat		1	km	100%
Sonora chub	Gila ditaenia	designated Critical Habitat		12	km	100%
Huachuca water umbel	Lilaeopsis schaffneriana var recurva	designated Critical Habitat	AGFD digitized USFWS Critical Habitat 2000	84	km	99%
Spikedace	Meda fulgida	designated Critical Habitat		763	km	95%
Cactus ferruginous pygmy owl	Glaucidium brasilianum cactorum	draft Critical Habitat	AGFD digitized USFWS Critical Habitat 2001	82,424	ha	23%
Mexican spotted owl	Strix occidentalis lucida	designated Critical Habitat		34,988	ha	66%
Swwf Acquisition priorities	Empidonax traillii extimus		BOR SWWF Rangewide Habitat Assessment 2000	7,594	ha	88%
Cave fauna site potential		Identified from limestone formations	Apache Highlands Surficial Geology TNC 2003*	288,751	ha	55%
Gunnison's prairie dog	Cynomys gunnisoni	Existing prairie dog colonies.	Status assessment by David Wagner, NAU	92	ha	74%
Black-tailed prairie dog	Cynomys ludovicianus	Potential prairie dog habitat for reintroduction. Digitized by TNC.	AGFD Draft Interagency Management Plan, 2001	1,197,239	ha	40%
Southwestern river otter	Lontra canadensis sonora	Historic distribution in Arizona.	Hoffmeister, 1986. Mammals of			100%
Beaver	Castor canadensis	Historic distribution in Arizona.	Arizona. Visual comparison with maps in book.			90%
Beaver	Castor canadensis	Current distribution along Rio Bavispe, Sonora.	Gallo-Reynosa et al., 2002. Southwestern Naturalist 47:501- 504.	68	km	100%
Arizona tree squirrel	Sciurus arizonensis	Current distribution in Arizona. Digitized by TNC.	Brown, 1984. Arizona's Tree Squirrels.	1,552,568	ha	43%
black bear	Ursus americanus	Current distribution in San Simon and San Bernardino Valleys.	Tomberlin, 2002. Chiricahua Foothills Wildlife Project Final			100%
pronghorn	Antilocapra americana	Current distribution in San Simon and San Bernardino Valleys.	Report. Visual comparison with maps.			100%
Mexico Proposed Protected Areas (Priority Conservation Sites)				2,210,148	ha	43%
Mexico Protected Areas			Apache Highlands Gap Land Status Analysis TNC 2002	163,621	ha	46%
National Audubon Society		Audubon Research Ranch.		3,142	ha	100%
The Nature Conservancy		The Nature Conservancy preserves. Area includes only TNC private lands, without associated federal lands that are cooperatively managed.		6,489	ha	97%

Appendix 8. Invasive Species in the Apache Highlands.

Compiled from lists developed by state and federal agencies, weed management areas (Chambers and Hall 2001), Conservancy site conservation plans (Devine 1994, Fichtel 1994, Fichtel 1999, Jones 1996, Marshall 1999, Turner 2002), species listing and recovery plans (USFWS 2002a, 2002b), and Rosen et al. 1995. This is not intended as a comprehensive list of non-native species, but of those non-native species found to be problematic for native species.

Invasive plant species.

Invasive plant species. Scientific name	Family	Common	Synonym
Acroptilon repens	Asteraceae	Russian knapweed	
Aegilops cylindrica	Poaceae	jointed goatgrass	Centaurea repens
		tree of heaven	
Ailanthus altissima	Simaroubaceae Fabaceae	camel thorn	A pooudollagi (Bioh) Doou
Alhagi maurorum			A. pseudalhagi (Bieb.) Desv., A.camelorum
Arundo donax	Poaceae	giant reed	
Asphodelus fistulosus	Lilaceae	asphodel, onionweed	
Avena fatua	Poaceae	wild oat	
Brassica tournefortii	Brassicaceae	African mustard, Sahara mustard	
Bromus madritensis ssp. rubens	Poaceae	red brome	B. rubens
Bromus rigidus	Poaceae	ripgut brome	
Cardaria draba	Brassicaceae	white-top, hoary cress	
Cardaria pubescens	Brassicaceae	hairy whitetop	
Carduus nutans	Asteraceae	musk thistle	
Centaurea biebersteinii	Asteraceae	spotted knapweed	C. maculosa L., Acosta maculosa
Centaurea diffusa	Asteraceae	diffuse knapweed	
Centaurea melitensis	Asteraceae	Malta starthistle	
Centaurea solstitialis	Asteraceae	yellow starthistle	
Chorispora tenella	Brassicaceae	blue mustard	
Cirsium vulgare	Asteraceae	bull thistle	
Conium maculatum	Apiaceae	poison hemlock	
Convolvulus arvensis	Convolvulaceae	field bindweed	
Cynodon dactylon	Poaceae	Bermuda grass	
Descurainia sophia	Brassicaceae	flixweed	
Eichhornia crassipes	Pontederiaceae	common water hyacinth	
Elaeagnus angustifolia	Elaeagnaceae	Russian olive	
Eragrostis cilianensis	Poaceae	stink grass	
Eragrostis curvula	Poaceae	Boer lovegrass	
Eragrostis lehmanniana	Poaceae	Lehmann lovegrass	
Erodium cicutarium		redstem filaree	
	Geraniaceae		
Erysimum repandum	Brassicaceae	spreading wallflower	
Euphorbia esula	Euphorbiaceae	leafy spurge	
Euphorbia myrsinites	Euphorbiaceae	myrtle spurge	L
Euryops subcarnosus vulgaris	Asteraceae	sweet resinbush, hawk's eye	E. multifidus
Hordeum murinum	Poaceae	wild barley	Dessis esta di
Kochia scoparia	Chenopodiaceae	kochia; Mexican fireweed	Bassia scoparia
Lepidium latifolium	Brassicaceae	broad-leaved pepperweed	
Linaria dalmatica	Scrophulariaceae		L. genistifolia ssp. dalmatica
Marrubium vulgare	Lamiaceae	horehound	
Myriophyllum spicatum	Haloragaceae	Eurasian water milfoil	
Onopordum acanthium	Asteraceae	Scotch thistle	
Panicum antidotale	Poaceae	blue panic	
Pennisetum setaceum	Poaceae	fountaingrass	
Pentzia incana	Asteraceae	karoobush; African sheepbush	
Rhus lancea	Anacardiaceae	African sumac	_
Rubus discolor	Rosaceae	Himalayan blackberry	R. procerus
Salsola kali	Chenopodiaceae		S. tragus, S. australis, S. iberica
Salvia aethiopis	Laminaceae	Mediterranean sage	
Schismus arabicus	Poaceae	Mediterranean grass	
Sisymbrium irio	Brassicaceae	London rocket	
Sorghum halepense	Poaceae	Johnson grass	
Tamarix chinensis	Tamaricaceae	saltcedar	
Tamarix gallica	Tamaricaceae	saltcedar	
Tamarix parviflora	Tamaricaceae	saltcedar	
Tamarix ramosissima	Tamaricaceae	saltcedar	T. pentandra
Tribulus terrestris	Zygophyllaceae	puncturevine	
Verbascum thapsus	Scrophulariaceae	common mullein	

Invasive animal species.

Scientific name	Family	Common name	Synonym	
INVERTEBRATES				
Elatobium abietinum	Aphididae	spruce aphid		
Orconectes virilis	Cambaridae	virile crayfish		
VERTEBRATES				
Rana catesbeiana	Ranidae	bullfrog		
Ameiurus melas	Ictaluridae	Black bullhead		
Ameiurus natalis	Ictaluridae	Yellow bullhead		
Cyprinella lutrensis	Cyprinidae	Red shiner		
Cyprinus carpio	Cyprinidae	Carp		
Gambusia affinis	Poeciliidae	Mosquitofish		
Ictalurus punctatus	Ictaluridae	Channel catfish		
Lepomis cyanellus	Centrarchidae	Green sunfish		
Lepomis macrochirus	Centrarchidae	Bluegill sunfish		
Micropterus dolomieui	Centrarchidae	Smallmouth bass		
Micropterus salmoides	Centrarchidae	Largemouth bass		
Onchorhynchus mykiss	Salmonidae	Rainbow trout		
Pylodictis olivaris	Ictaluridae	Flathead catfish		
Pimephales promelas	Cyprinidae	Fathead minnow		

Appendix 9. Conservation Targets by Taxonomic Group.

Species targets with an asterisk (*) shown after the conservation goal had some occurrences documented as distribution polygons or survey blocks; those occurrences were not included in calculations of "total amount captured."

In some cases there are apparent discrepancies between the "Number of areas in subdivision" and "Amount captured in subdivision" columns, because some Conservation Areas overlap subdivision boundaries. Each area was assigned to the ecoregional subdivision which held the majority of its surface area, and a target's presence was attributed to that subdivision for the former count. The latter count was based strictly on the location of target occurrences relative to subdivision boundaries.

For ecological system targets, only those occurrences that met minimum size criteria were included in the accounting of "Number of areas in subdivision" and "Amount captured in subdivision."

Common Name		ESA Status		Northern	Central	Southern	
Scientific Name		bialus		Number o	f Areas in S	ubdivision	Total Areas with Target
	Distribution	Patch Type	Conservation Goal	Amount C	aptured in S	Subdivision	Total Amount Captured
Ecological System							
Apachean Grassland and Savanna Condition Class A	GU			8	7	1	16
	Endemic	Matrix	743,119 Hectares	232,100	283,548	170,816	686,464 Hectares
Apachean Grassland and Savanna Condition Class A&B	GU			4	6		10
	Endemic	Matrix	112,809 Hectares	43,046	49,471	14,388	106,905 Hectares
Apachean Grassland and Savanna Condition Class A&D	GU				1		1
	Endemic	Matrix	17,738 Hectares		17,739		17,739 Hectares
Apachean Grassland and Savanna Condition Class B	GU			14	19	2	35
	Endemic	Matrix	890,224 Hectares	154,362	584,338	84,891	823,591 Hectares
Apachean Grassland and Savanna Condition Class C	GU				6		6
	Endemic	Small Patch	20,463 Hectares		17,535	2,929	20,464 Hectares
Apachean Grassland and Savanna Condition Class D	GU				5		5
	Endemic	Matrix	39,211 Hectares		38,049		38,049 Hectares
Apachean Shrubland	GU			18	20	22	60
	Endemic	Matrix	550,117 Hectares	61,868	91,641	371,774	525,283 Hectares
Chihuahuan Desert Scrub	GU			1	15	2	18
	Widespread	Matrix	435,762 Hectares	12,339	266,812	85,571	364,722 Hectares
Cienega point	GU			7	10	4	21
	Widespread	Small Patch	75 Occurrences	24	35	15	74 Occurrences
Cienega polygon	GU			1	2		3
	Widespread	Small Patch	186 Hectares	9	177		186 Hectares
Desert Riparian Woodland and Shrubland	GU			20	14	3	37
	Peripheral	Linear	32,074 Hectares	9,729	15,424	4,458	29,611 Hectares
Desert Wash	GU			9	4		13
	Peripheral	Linear	547 Hectares	920	742		1,662 Hectares
Interior Chaparral	GU			33	16	2	51
	Widespread	Matrix	271,874 Hectares	220,726	18,255	11,060	250,041 Hectares
Madrean Encinal	GU			10	21	21	52
	Limited	Matrix	508,484 Hectares	7,642	126,165	416,532	550,339 Hectares
Madrean Oak-Pine Woodland	GU			8	15	8	31
	Limited	Matrix	126,785 Hectares	4,782	111,198	94,196	210,176 Hectares
Mohave Desert Scrub	GU			3	, - ,	,	3
	Peripheral	Matrix	1,981 Hectares	2,146			2,146 Hectares
Montane Grassland	GU			1			1
	Limited	Small Patch	35 Hectares	35			35 Hectares
Montane Mixed-Conifer Forest	GU			6	7		13
	Endemic	Large Patch	18.079 Hectares	2,460	45,943		48,403 Hectares

Apache Highlands Ecoregional Analysis

Common Name		ESA		Northern	Central	Southern	
Scientific Name	Rank S	Status		Number of	Areas in S	ubdivision	Total Areas with Target
	Distribution	Patch Type	Conservation Goal	Amount C	aptured in S	Subdivision	Total Amount Captured
Montane Riparian Woodland and Shrubland	GU			17	9		26
	Limited	Linear	4,762 Hectares	2,026	2,544	45	4,615 Hectares
Pinyon-Juniper Woodland	GU			29	5	4	38
	Widespread	Matrix	563,325 Hectares	514,590	9,663	9,808	534,061 Hectares
Playa	GU			3	5	1	9
	Endemic	Large Patch	23,272 Hectares	107	17,502	10,164	27,773 Hectares
Ponderosa Pine Forest and Woodland	GU			18	2		20
	Widespread	Matrix	136,650 Hectares	133,941	83		134,024 Hectares
Sinaloan Thornscrub	GU					7	7
	Peripheral	Matrix	68,013 Hectares			62,879	62,879 Hectares
Sonoran Paloverde-Mixed Cacti Desert Scrub	GU			26	11	9	46
	Peripheral	Large Patch	159,030 Hectares	60,648	13,954	56,229	130,831 Hectares
Sonoran Short Tree / Desert Scrub	GU					2	2
	Peripheral	Large Patch	5,247 Hectares			5,439	5,439 Hectares
Subalpine Spruce-Fir Forest and Woodland	GU	_			1		1
	Disjunct	Large Patch	862 Hectares		957		957 Hectares
Amphibian							
Salamandra	GU					3	3
Ambystoma rosaceum	Peripheral		7 Occurrences			7	7 Occurrences
Sonoran tiger salamander	G1	LE			1	1	2
Ambystoma tigrinum stebbinsi	Endemic		36 Occurrences		38	2	40 Occurrences
Arizona toad	G3			13	1	1	15
Bufo microscaphus microscaphus	Limited		24 Occurrences	27		1	28 Occurrences
Western barking frog	G3				2		2
Eleutherodactylus augusti cactorum	Limited		5 Occurrences		4	1	5 Occurrences
Great Plains narrowmouth toad	G5				1	1	2
Gastrophryne olivacea	Peripheral		14 Occurrences		11	2	13 Occurrences
Mountain treefrog	G4			4	1		5
Hyla eximia	Limited		16 Occurrences	10	6		16 Occurrences
Plains leopard frog	G5				3		3
Rana blairi	Peripheral		19 Occurrences		17		17 Occurrences
Chiricahua leopard frog	G3	LT		4	11	2	17
Rana chiricahuensis	Limited		53 Occurrences	18	154	2	174 Occurrences
Northern leopard frog	G5			3	2	5	10
Rana pipiens	Peripheral		14 Occurrences	6		8	14 Occurrences
Ramsey Canyon leopard frog	G1				1		1
Rana subaguavocalis	Endemic		9 Occurrences		5		5 Occurrences

Apache Highlands Ecoregional Analysis

Common Name	Global ESA Rank Status		Northern	Central	Southern			
Scientific Name	Rank Status		Number of A	Areas in Su	ubdivision	Total Areas with Target		
	Distribution Patch Type	Conservation Goal	Amount Cap	otured in S	ubdivision	Total Amount Captured		
Tarahumara frog	G3				6	6		
Rana tarahumarae	Limited	23 Occurrences			23	23 Occurrences		
Lowland leopard frog	G4		18	11	3	32		
Rana yavapaiensis	Limited	25 Occurrences	77	45	6	128 Occurrences		
Bird								
Northern goshawk	G5		6	7	1	14		
Accipiter gentilis	Peripheral	27 Occurrences	11	37	4	52 Occurrences		
Botteri's sparrow	G4			5	3	8		
Aimophila botterii	Peripheral	23 Occurrences		45	6	23 Occurrences		
Rufous-winged sparrow	G4			2	7	9		
Aimophila carpalis	Limited	25 Occurrences		1	24	25 Occurrences		
Baird's sparrow	G4			4		4		
Ammodramus bairdii	Limited	22 Occurrences		17	5	22 Occurrences		
Northern gray hawk	G3			7	6	13		
Asturina nitida maxima	Peripheral	39 Occurrences	0	44	20	64 Occurrences		
Western burrowing owl	G4		1	4	1	6		
Athene cunicularia hypugaea	Widespread	8 Occurrences	1	4	2	7 Occurrences		
Zone-tailed hawk	G4		7	9	4	20		
Buteo albonotatus	Peripheral	36 Occurrences	12	31	17	60 Occurrences		
Common black-hawk	G4		11	6	5	22		
Buteogallus anthracinus	Limited	43 Occurrences	86	28	22	136 Occurrences		
Scaled quail	G5			13	2	15		
Callipepla squamata	Peripheral	5 Occurrences		16	4	4 Occurrences		
Belted kingfisher	G5		2	2	6	10		
Ceryle alcyon	Widespread	19 Occurrences	4		14	18 Occurrences		
Green kingfisher	G5			4	4	8		
Chloroceryle americana	Peripheral	22 Occurrences		9	12	21 Occurrences		
Western yellow-billed cuckoo	G3 C		3	9	8	20		
Coccyzus americanus occidentalis	Peripheral	42 Occurrences	30	55	26	111 Occurrences		
Masked bobwhite	G1 LE			1		1		
Colinus virginianus ridgwayi	Endemic	16 Occurrences		16		16 Occurrences		
Montezuma quail	G4			1	7	8		
Cyrtonyx montezumae	Peripheral	18 Occurrences			17	17 Occurrences		
Southwestern willow flycatcher	G2 LE		2	4	4	10		
Empidonax traillii extimus	Limited	29 Occurrences	13	9	7	29 Occurrences		
, Northern aplomado falcon	G2 LE			2		2		
Falco femoralis septentrionalis	Peripheral	9 Occurrences		7	2	9 Occurrences		

Apache Highlands Ecoregional Analysis

Common Name	Global ESA Rank Status		Northern	Central	Southern	
Scientific Name	Nank Status		Number o	f Areas in S	Subdivision	Total Areas with Target
	Distribution Patch Type	Conservation Goal	Amount C	aptured in S	Subdivision	Total Amount Captured
American peregrine falcon	G3	_	4	11	2	17
Falco peregrinus anatum	Widespread	27 Occurrences	19	25	3	47 Occurrences
Cactus ferruginous pygmy-owl	G3 LE	_		6		6
Glaucidium brasilianum cactorum	Limited	16 Occurrences		14	2	16 Occurrences
Sandhill crane	G5			1		1
Grus canadensis	Widespread	1 Occurrences		1		1 Occurrences
Bald eagle	G4 LT		4	2	1	7
Haliaeetus leucocephalus	Peripheral	25 Occurrences	17		9	26 Occurrences
Abert's towhee	G3			3		3
Pipilo aberti	Limited	4 Occurrences	1	1	1	3 Occurrences
Thick-billed parrot	G2 LE					
Rhynchopsitta pachyrhyncha	Peripheral	_				
Mexican spotted owl	G3 LT		9	9	6	24
Strix occidentalis lucida	Limited	44 Occurrences	40	79	25	144 Occurrences
Elegant trogon	G5			4	5	9
Trogon elegans	Peripheral	38 Occurrences		44	21	65 Occurrences
Crustacean						
Arizona cave amphipod	G2			1		1
Stygobromus arizonensis	Endemic	1 Occurrences		1		1 Occurrences
Fish						
Longfin dace	G4		14	10	3	27
Agosia chrysogaster	Endemic	582 Stream kilometers	1,061	326	459	1,846 Stream kilometers
Mexican stoneroller	G3			2	4	6
Campostoma ornatum	Disjunct	191 Stream kilometers		20	171	191 Stream kilometers
Yaqui sucker	G4			1	2	3
Catostomus bernardini	Endemic	522 Stream kilometers			522	522 Stream kilometers
Desert sucker	G3		14	5		19
Catostomus clarki	Limited	561 Stream kilometers	1,463	312	33	1,809 Stream kilometers
Sonora sucker	G3		10	5		15
Catostomus insignis	Endemic	1,493 Stream kilometers	1,244	249	0	1,493 Stream kilometers
Matalote opata	G3			1	2	3
Catostomus wigginsii	Endemic	6 Occurrences			6	6 Occurrences
Beautiful shiner	G2 LT			1	2	3
Cyprinella formosa	Limited	234 Stream kilometers		4	230	234 Stream kilometers
Desert pupfish	G1 LE		1	1		2
Cyprinodon macularius	Limited	2 Occurrences	1	1		2 Occurrences

Common Name	Global ESA Rank Status		Northern	Central		
Scientific Name	Rank Status		Number o	f Areas in S	Subdivision	Total Areas with Target
	Distribution Patch Type	e Conservation Goal	Amount C	aptured in S	Subdivision	Total Amount Captured
Sonora chub	G2 LT	_		1	1	2
Gila ditaenia	Limited	35 Stream kilometers		15	20	35 Stream kilometers
Desert chub	G4	_			2	2
Gila eremica	Limited	59 Stream kilometers			59	59 Stream kilometers
Gila chub	G2 C		6	5		11
Gila intermedia	Endemic	367 Stream kilometers	247	91	25	363 Stream kilometers
Yaqui chub	G1 LE			2		2
Gila purpurea	Disjunct	58 Stream kilometers		19	39	58 Stream kilometers
Roundtail chub	G2		8	3	1	12
Gila robusta	Limited	1,098 Stream kilometers	959	28	110	1,098 Stream kilometers
Yaqui catfish	G2 LT			1	1	2
Ictalurus pricei	Peripheral	91 Stream kilometers		4	87	91 Stream kilometers
Spikedace	G2 LT		1	2		3
Meda fulgida	Limited	259 Stream kilometers	186	73		259 Stream kilometers
Apache (Arizona) trout	G3 LT			1		1
Oncorhynchus apache	Limited	10 Stream kilometers		10		10 Stream kilometers
Gila topminnow	G3 LE		7	2		9
Poeciliopsis occidentalis occidentalis	Limited	308 Stream kilometers	162	112	33	308 Stream kilometers
Yaqui topminnow	G3 LE			1	3	4
Poeciliopsis occidentalis sonoriensis	Endemic	491 Stream kilometers		5	473	477 Stream kilometers
Speckled dace	G5		11	4		15
Rhinichthys osculus	Widespread	310 Stream kilometers	878	99		977 Stream kilometers
Loach minnow	G2 LT			3		3
Tiaroga cobitis	Endemic	183 Stream kilometers	127	56		183 Stream kilometers
Razorback sucker	G1 LE		2	1		3
Xyrauchen texanus	Peripheral	228 Stream kilometers	228			228 Stream kilometers
Insect						
Giant water bug	GU		1	7		8
Abedus herberti	Limited	24 Occurrences	1	25		26 Occurrences
Agathon arizonicus	G1		1			1
Agathon arizonicus	Endemic	1 Occurrences	1			1 Occurrences
Huachuca giant-skipper	G2			1		1
Agathymus evansi	Limited	1 Occurrences		1		1 Occurrences
Sabino Canyon damselfly	G1			1		1
Argia sabino	Endemic	1 Occurrences		1		1 Occurrences
Arizona metalmark	G3			3		3
Calephelis arizonensis	Endemic	5 Occurrences		5		5 Occurrences

Global ESA Rank Status			Central Southern	
				Total Areas with Target
71	Conservation Goal	· · · · · ·	tured in Subdivision	Total Amount Captured
G3		7	1	8
Limited	18 Occurrences	14	1	15 Occurrences
G1		1		11
	3 Occurrences	3		3 Occurrences
G2			1	1
Endemic	1 Occurrences		1	1 Occurrences
G2 C			1	1
Endemic	3 Occurrences		3	3 Occurrences
GU		1		1
Endemic	1 Occurrences	1		1 Occurrences
G2			1	1
Endemic	1 Occurrences		1	1 Occurrences
G5		7	6	13
Widespread		12	10	
G5				
Widespread				
G5		1		1
Peripheral		2		
G4 C			2 1	3
Widespread	22 Occurrences		20	20 Occurrences
G4		2		2
Limited	3 Occurrences	3		3 Occurrences
G4		1	2 1	
Widespread	7 Occurrences	4		
•			2	4
Limited	7 Occurrences			7 Occurrences
G3 LE				7
Limited	25 Occurrences		-	
				1
	14 Occurrences			
•				
•				
•				
			3 1	4
04	9 Occurrences	0	4 3	
	DistributionPatch TypeG3LimitedG1-G2-Endemic-G2CEndemic-GU-G2-Endemic-G2-Endemic-G2-G4-G5-Widespread-G5-Widespread-G4CWidespread-G3-Limited-	DistributionPatch TypeConservation GoalG318 OccurrencesG13 OccurrencesG21 OccurrencesG2CEndemic3 OccurrencesG2CEndemic1 OccurrencesG2CEndemic1 OccurrencesG2CEndemic1 OccurrencesG21 OccurrencesG21 OccurrencesG21 OccurrencesG21 OccurrencesG21 OccurrencesG42 OccurrencesG422 OccurrencesG31 OccurrencesG31 OccurrencesG41 OccurrencesG31 OccurrencesG41 OccurrencesG11 OccurrencesG31 OccurrencesG31 OccurrencesG31 OccurrencesG31 OccurrencesG31 OccurrencesG41 OccurrencesPeripheral1 OccurrencesG41 OccurrencesO1 OccurrencesO1 Occurrences	Number of ADistributionPatch TypeConservation GoalAmount CapG3	DistributionPatch TypeConservation GoalAmount Captured in SubdivisionG371Limited18 Occurrences141G13 Occurrences31G2111Endemic1 Occurrences1G211G211G211G211Endemic1 Occurrences1G211Endemic1 Occurrences1G211G311G421G322G422G312G322G311G311G311G311G47 Occurrences2G312G47 Occurrences2G311Peripheral14G312G42G42G31G42G42G31G114WidespreadG312G412G412G412G412G412G412G412G412G412G412G412G412<

Common Name	Global ESA Rank Status		Northern	Central Southe	rn
Scientific Name	Rank Status		Number of A	reas in Subdivisio	Total Areas with Target
	Distribution Patch Ty	vpe Conservation Goal	Amount Cap	tured in Subdivisio	n Total Amount Captured
Western small-footed myotis	G5		1	2	3
Myotis ciliolabrum		6 Occurrences	3	3	6 Occurrences
Occult little brown bat	G3		5		5
Myotis lucifugus occultus		7 Occurrences	6		6 Occurrences
Fringed myotis	G4		6	3	9
Myotis thysanodes		16 Occurrences	10	6	16 Occurrences
Cave myotis	G5		2	9	1 12
Myotis velifer		25 Occurrences	2	30	2 34 Occurrences
_ong-legged myotis	G5		2	1	3
Myotis volans		9 Occurrences	6	3	9 Occurrences
Yuma myotis	G5				1 1
Myotis yumanensis		2 Occurrences			2 2 Occurrences
Big free-tailed bat	G5		1	1	2
Nyctinomops macrotis		4 Occurrences	1	3	4 Occurrences
laguar	G3 LE			4	4
Panthera onca	Peripheral	5 Occurrences		4	1 5 Occurrences
Pale Townsend's big-eared bat	G4		3	5	1 9
Plecotus townsendii pallescens		24 Occurrences	5	24	1 30 Occurrences
Arizona tree squirrel	G4		13	6	19
Sciurus arizonensis	Endemic	1 Occurrences	14	9	1 Occurrences
Chiricahua fox squirrel	G1			1	1 2
Sciurus nayaritensis chiricahuae	Endemic	5 Occurrences		4	1 5 Occurrences
fellow-nosed cotton rat	G4			8	8
Sigmodon ochrognathus		24 Occurrences		25	25 Occurrences
Arizona shrew	G3			3	3
Sorex arizonae	Endemic	14 Occurrences		13	1 14 Occurrences
Nount Graham red squirrel	G1 LE			1	1
Tamiasciurus hudsonicus grahamensis	Endemic	4 Occurrences		4	4 Occurrences
Southern pocket gopher	G5			1	1
Thomomys umbrinus	Disjunct	24 Occurrences		29	29 Occurrences
Black bear	G5		28	16	3 47
Ursus americanus	Widespread		33	35	3
Mollusk					
Animas Peak woodlandsnail	G1			1	1
Ashmunella animasensis	Endemic	2 Occurrences		2	2 Occurrences
Hacheta Grande woodlandsnail	G1			1	1
Ashmunella hebardi	Endemic	2 Occurrences		2	2 Occurrences

Common Name	Global ESA Rank Status		Northern Central Southern	
Scientific Name	Naik Status		Number of Areas in Subdivision	Total Areas with Target
	Distribution Patch T	ype Conservation Goal	Amount Captured in Subdivision	Total Amount Captured
Pinaleno mountainsnail	G2		1	1
Oreohelix grahamensis	Endemic	14 Occurrences	14	14 Occurrences
San Bernardino springsnail	G1		1	1
Pyrgulopsis bernardina	Endemic	1 Occurrences	1	1 Occurrences
Verde Rim springsnail	G1		1	1
Pyrgulopsis glandulosa	Endemic	1 Occurrences	1	1 Occurrences
Montezuma Well springsnail	G1		1	1
Pyrgulopsis montezumensis	Endemic	1 Occurrences	1	1 Occurrences
Page springsnail	G1 C		1	1
Pyrgulopsis morrisoni	Endemic	4 Occurrences	4	4 Occurrences
Fossil springsnail	G1		1	1
Pyrgulopsis simplex	Endemic	1 Occurrences	1	1 Occurrences
Brown springsnail	G1		1	1
Pyrgulopsis sola	Endemic	1 Occurrences	1	1 Occurrences
Huachuca springsnail	G2 C		1	1
Pyrgulopsis thompsoni	Endemic	11 Occurrences	11	11 Occurrences
Hacheta mountainsnail	G1		1	1
Radiocentrum hachetana	Endemic	1 Occurrences	1	1 Occurrences
Animas talussnail	G1		1	1
Sonorella animasensis	Endemic	2 Occurrences	2	2 Occurrences
Clark Peak talussnail	G1		1	1
Sonorella christenseni	Endemic	4 Occurrences	4	4 Occurrences
San Xavier talussnail	G1		1	1
Sonorella eremita	Endemic	2 Occurrences	2	2 Occurrences
Pinaleno talussnail	G1		1	1
Sonorella grahamensis	Endemic	5 Occurrences	5	5 Occurrences
Mimic talussnail	G2		1	1
Sonorella imitator	Endemic	11 Occurrences		11 Occurrences
Wet Canyon talussnail	G1 C		1	1
Sonorella macrophallus	Endemic	1 Occurrences	1	1 Occurrences
Reptile				
Giant spotted whiptail	G3		5 2	7
Cnemidophorus burti stictogrammus	Limited	24 Occurrences	16 5	21 Occurrences
Huico de oputo	G1		1 1	2
Cnemidophorus opatae	Endemic	12 Occurrences	12	12 Occurrences
Twin-spotted rattlesnake	G5		3	3
Crotalus pricei	Disjunct	24 Occurrences	24	24 Occurrences

Common Name	Global ESA Rank Status		Northern Central So	uthern	
Scientific Name	Rank Status		Number of Areas in Subdiv	vision	Total Areas with Target
	Distribution Patch Type	Conservation Goal	Amount Captured in Subd	ivision	Total Amount Captured
New Mexico ridgenose rattlesnake	G1 LT		1		1
Crotalus willardi obscurus	Endemic	6 Occurrences	5	1	6 Occurrences
Arizona ridgenose rattlesnake	G3		2	1	3
Crotalus willardi willardi	Endemic	24 Occurrences	30	3	33 Occurrences
Mountain skink	G5		2		2
Eumeces callicephalus	Peripheral	10 Occurrences	10		10 Occurrences
Texas horned lizard	G4		6	1	7
Phrynosoma cornutum	Peripheral	29 Occurrences	19	3	22 Occurrences
Rock horned lizard	G1			2	2
Phrynosoma ditmarsi	Endemic	2 Occurrences		2	2 Occurrences
Bunch grass lizard	G4		3		3
Sceloporus slevini	Limited	24 Occurrences	25		25 Occurrences
Striped plateau lizard	G4		2		2
Sceloporus virgatus	Peripheral	7 Occurrences	6	1	7 Occurrences
Desert massasauga	G3		1		1
Sistrurus catenatus edwardsii	Limited	12 Occurrences	11		11 Occurrences
Desert box turtle	G4		2	2	4
Terrapene ornata luteola	Limited	5 Occurrences	3	2	5 Occurrences
Mexican garter snake	G3		3 4	4	11
Thamnophis eques megalops	Limited	27 Occurrences	11 24	6	41 Occurrences
Narrow-headed garter snake	G3		4 1		5
Thamnophis rufipunctatus	Limited	24 Occurrences	24		24 Occurrences
Vascular plant					
Thurber indian mallow	G2		1	1	2
Abutilon thurberi	Endemic	3 Occurrences	2	1	3 Occurrences
Arizona agave	G1 LE		4		4
Agave arizonica	Endemic	24 Occurrences	24		24 Occurrences
Tonto Basin agave	G2		5		5
Agave delamateri	Limited	24 Occurrences	26		26 Occurrences
Maguey	G3		1	3	4
Agave parviflora ssp flexiflora	Limited	9 Occurrences		8	8 Occurrences
Santa Cruz striped agave	G3		3		3
Agave parviflora ssp parviflora	Endemic	24 Occurrences	39		39 Occurrences
Trelease agave	G1		1		1
Agave schottii var treleasei	Limited	5 Occurrences	5		5 Occurrences
Goodding onion	G4		1		1
Allium gooddingii	Limited	4 Occurrences	4		4 Occurrences

Common Name	Global ESA Rank Status		Northern Central So	outhern	
Scientific Name	Rank Status		Number of Areas in Subd	livision	Total Areas with Target
	Distribution Patch Type	Conservation Goal	Amount Captured in Subo	division	Total Amount Captured
Saiya	G1		1		1
Amoreuxia gonzalezii	Limited	3 Occurrences	3		3 Occurrences
Large-flowered blue star	G2		2	2	4
Amsonia grandiflora	Endemic	24 Occurrences	15	6	21 Occurrences
Kearney's blue star	G1 LE		1		1
Amsonia kearneyana	Endemic	7 Occurrences	7		7 Occurrences
Chiricahua rock flower	G2		1		1
Apacheria chiricahuensis	Limited	8 Occurrences	8		8 Occurrences
Chiricahua rock cress	G1		2		2
Arabis tricornuta	Endemic	4 Occurrences	4		4 Occurrences
Greene milkweed	G3		1		1
Asclepias uncialis	Widespread	2 Occurrences	2		2 Occurrences
Asplenium dalhousiae	G3		1	1	2
Asplenium dalhousiae	Limited	2 Occurrences	1	1	2 Occurrences
_emmon's aster	G2		1	1	2
Aster potosinus	Widespread	14 Occurrences	4	10	14 Occurrences
Coppermine milk-vetch	G2		2		2
Astragalus cobrensis var maguirei	Endemic	10 Occurrences	10		10 Occurrences
Huachuca milk-vetch	G1		2		2
Astragalus hypoxylus	Endemic	6 Occurrences	6		6 Occurrences
Creeping milk vetch	G2		1		1
Astragalus troglodytus		1 Occurrences	1		1 Occurrences
Griffith saltbush	G2		2		2
Atriplex griffithsii	Endemic	8 Occurrences	8		8 Occurrences
Bernardia myricaefolia	G2			1	1
Bernardia myricaefolia	Endemic	2 Occurrences		2	2 Occurrences
Palma lisa	G1			1	1
Brahea nitida	Limited	4 Occurrences		4	4 Occurrences
Elusive new browallia species	G2		1		1
Browallia eludens	Endemic	3 Occurrences	3		3 Occurrences
Arizona giant sedge	G3		1 6	2	9
Carex ultra	Endemic	23 Occurrences	1 18	4	23 Occurrences
Santa Cruz star leaf	G2		1		1
Choisya mollis	Endemic	11 Occurrences	11		11 Occurrences
Arizona bugbane	G2		1		1
Cimicifuga arizonica	Endemic	2 Occurrences	2		2 Occurrences

Common Name		SA atus		Northern Central	Southern	
Scientific Name	Rank St	alus		Number of Areas in S	Subdivision	Total Areas with Target
	Distribution	Patch Type	Conservation Goal	Amount Captured in	Subdivision	Total Amount Captured
Playa spider plant	G2			1		1
Cleome multicaulis	Widespread		1 Occurrences	1		1 Occurrences
Mexican hemlock parsley	G2			1		1
Conioselinum mexicanum	Endemic		1 Occurrences	1		1 Occurrences
Cochise pincushion cactus	G1	LT		1		1
Coryphantha robbinsorum	Endemic		3 Occurrences	3		3 Occurrences
Pima pineapple cactus	G2	LE		5		5
Coryphantha scheeri var robustispina	Endemic		24 Occurrences	25		25 Occurrences
Gentry indigo bush	G1			2	2	4
Dalea tentaculoides	Endemic		17 Occurrences	10	7	17 Occurrences
Standley whitlow-grass	G2			1		1
Draba standleyi	Limited		9 Occurrences	9		9 Occurrences
Mexican shield fern	G1			1		1
Dryopteris patula var rossii			2 Occurrences	2		2 Occurrences
Arizona hedgehog cactus	G2	LE		4		4
Echinocereus triglochidatus var arizonicus	Endemic		18 Occurrences	18		18 Occurrences
Needle-spined pineapple cactus	G3			4		4
Echinomastus erectocentrus var erectocentrus	Limited		22 Occurrences	18		18 Occurrences
Mogollon fleabane	G2			4		4
Erigeron anchana	Endemic		8 Occurrences	8		8 Occurrences
Erigeron arisolius	G2			3		3
Erigeron arisolius	Endemic		21 Occurrences	18	2	20 Occurrences
Pinalenos fleabane	G1			1		1
Erigeron heliographis	Endemic		7 Occurrences	7		7 Occurrences
Chiricahua fleabane	G1			1		1
Erigeron kuschei	Endemic		7 Occurrences	7		7 Occurrences
Lemmon fleabane	G1	С		1		1
Erigeron lemmonii	Endemic		1 Occurrences	1		1 Occurrences
Fish Creek fleabane	G1			1		1
Erigeron piscaticus	Endemic		2 Occurrences	2		2 Occurrences
Pringle's fleabane	G2			1 1		2
Erigeron pringlei	Endemic		3 Occurrences	1 2		3 Occurrences
Apache wild-buckwheat	G1			1		1
Eriogonum apachense	Endemic		12 Occurrences	12		12 Occurrences
Ripley wild-buckwheat	G2			2		2
Eriogonum ripleyi	Limited		13 Occurrences	13		13 Occurrences

Common Name	Global ESA Rank Status		Northern Central Southern	
Scientific Name	Rank Status		Number of Areas in Subdivision	Total Areas with Target
	Distribution Patch Type	Conservation Goal	Amount Captured in Subdivision	Total Amount Captured
Bigelow thoroughwort	G2		1	1
Eupatorium bigelovii	Limited	2 Occurrences	2	2 Occurrences
Woodland spurge	G4		2	2
Euphorbia macropus	Endemic	9 Occurrences	9	9 Occurrences
Wislizeni gentian	G2		2	2
Gentianella wislizeni	Limited	9 Occurrences	9	9 Occurrences
Bartram stonecrop	G3		6	6
Graptopetalum bartramii	Endemic	17 Occurrences	17	17 Occurrences
Mock pennyroyal	G3		8	8
Hedeoma dentatum	Limited	24 Occurrences	33 1	34 Occurrences
Sparseleaf hermannia	G2		1	1
Hermannia pauciflora	Limited	1 Occurrences	1	1 Occurrences
Huachuca golden aster	G2		2	2
Heterotheca rutteri	Endemic	14 Occurrences	13	13 Occurrences
Chisos coral-root	G1		2	2
Hexalectris revoluta	Limited	3 Occurrences	3	3 Occurrences
Texas purple spike	G2		2	2
Hexalectris warnockii	Limited	3 Occurrences	3	3 Occurrences
Pringle hawkweed	G2		1	1
Hieracium pringlei	Endemic	6 Occurrences	6	6 Occurrences
Rusby hawkweed	G2		1	1
Hieracium rusbyi	Limited	1 Occurrences	1	1 Occurrences
Pinaleno mountain plummera	G1		1 3	4
Hymenoxys ambigens var ambigens	Endemic	6 Occurrences	1 9	10 Occurrences
Pinaleno mountain rubberweed	G2			
Hymenoxys ambigens var neomexicana	Endemic	4 Occurrences	4	4 Occurrences
Hymenoxys jamesii	G2		2	2
Hymenoxys jamesii		3 Occurrences	3	3 Occurrences
Huachuca water umbel	G2 LE		4 1	5
Lilaeopsis schaffneriana var recurva	Endemic	34 Occurrences	26 8	34 Occurrences
_emmon lily	G3		2	2
Lilium parryi	Endemic	13 Occurrences	11 2	13 Occurrences
Horseshoe deer vetch	G1		1	1
Lotus mearnsii var equisolensis		1 Occurrences	1	1 Occurrences
Huachuca mountain lupine	G2		1	1
Lupinus huachucanus	Endemic	8 Occurrences	6 2	8 Occurrences

Common Name	Global ESA Rank Status		Northern Central Southern		
Scientific Name	Rank Status		Number of Areas in Subdivision	Total Areas with Target	
	Distribution Patch Type	Conservation Goal	Amount Captured in Subdivision	Total Amount Captured	
Lemmon's lupine	G1		4	4	
Lupinus lemmonii	Widespread	4 Occurrences	1 3	4 Occurrences	
Mapleleaf false snapdragon	G2		1	1	
Mabrya acerifolia		3 Occurrences	3	3 Occurrences	
Supine bean	G2		2	2	
Macroptilium supinum	Limited	19 Occurrences	10 6	16 Occurrences	
Wiggins milkweed vine	G3		3	3	
Metastelma mexicanum	Endemic	10 Occurrences	10	10 Occurrences	
Box Canyon muhly	G1		1	1	
Muhlenbergia dubioides	Endemic	2 Occurrences	2	2 Occurrences	
Nissolia schottii	G2				
Nissolia schottii		3 Occurrences	3	3 Occurrences	
Lemmon cloak fern	G3		3	3	
Notholaena lemmonii	Limited	10 Occurrences	10	10 Occurrences	
Beardless chinch weed	G3		3	3	
Pectis imberbis	Endemic	7 Occurrences	7	7 Occurrences	
Catalina beardtongue	G2		5	5	
Penstemon discolor	Endemic	15 Occurrences	14	14 Occurrences	
Maguire's penstemon	G1		1	1	
Penstemon linarioides ssp maguirei	Endemic	1 Occurrences	1	1 Occurrences	
Flagstaff beardtongue	G2		2	2	
Penstemon nudiflorus	Limited	2 Occurrences	2	2 Occurrences	
Superb beardtongue	G2		2 5	7	
Penstemon superbus	Endemic	11 Occurrences	6 5	11 Occurrences	
Chiricahua rock daisy	G1		1	1	
Perityle cochisensis	Endemic	2 Occurrences	2	2 Occurrences	
Gila rock daisy	G2		1	1	
Perityle gilensis var salensis		1 Occurrences	1	1 Occurrences	
Fish Creek rock daisy	G1		1	1	
Perityle saxicola	Limited	1 Occurrences	1	1 Occurrences	
Arizona phlox	G2		2	2	
Phlox amabilis	Endemic	4 Occurrences	4	4 Occurrences	
Broad-leaf ground-cherry	G1		3	3	
Physalis latiphysa	Endemic	3 Occurrences	3	3 Occurrences	
Hinckley's ladder	G2		1	1	
Polemonium pauciflorum ssp hinckleyi	Widespread	11 Occurrences	11	11 Occurrences	

Common Name	Global ESA Rank Status			Central Sou			
Scientific Name			Number of Areas in Subdivision			Total Areas with Target	
	Distribution Patch Type	Conservation Goal	Amount Cap	otured in Subdiv	vision	Total Amount Captured	
White-flowered cinquefoil	G2			1		1	
Potentilla albiflora	Endemic	4 Occurrences		4		4 Occurrences	
Mexican bare-ray-aster	G2			1		1	
Psilactis gentryi	Limited	1 Occurrences		1		1 Occurrences	
Arizona cliff rose	G1 LE		1			1	
Purshia subintegra	Limited	7 Occurrences	7			7 Occurrences	
Blumer's dock	G3		5	3		8	
Rumex orthoneurus	Limited	25 Occurrences	18	15	2	35 Occurrences	
Aravaipa sage	G2		1	3		4	
Salvia amissa	Endemic	11 Occurrences	2	9		11 Occurrences	
Verde Valley sage	G3		1			1	
Salvia dorrii ssp mearnsii	Endemic	24 Occurrences	37			37 Occurrences	
Chiricahua mountain brookweed	G2			3		3	
Samolus vagans	Endemic	14 Occurrences		13	1	14 Occurrences	
Huachuca groundsel	G2			2		2	
Senecio huachucanus	Endemic	8 Occurrences		8		8 Occurrences	
Toumey groundsel	G2			1		1	
Senecio neomexicanus var toumeyi	Endemic	1 Occurrences		1		1 Occurrences	
Madrean ladies'-tresses	G1 LE			1		1	
Spiranthes delitescens	Endemic	4 Occurrences		4		4 Occurrences	
Porsild's starwort	G1			1		1	
Stellaria porsildii	Limited	2 Occurrences		2		2 Occurrences	
Pinos Altos flame flower	G2			1		1	
Talinum humile	Limited	2 Occurrences		2		2 Occurrences	
Tepic flame flower	G2			1		1	
Talinum marginatum	Limited	6 Occurrences		5	1	6 Occurrences	
Tusayan flame flower	G3		3			3	
Talinum validulum	Limited	16 Occurrences	16			16 Occurrences	
Aravaipa wood fern	G3			2		2	
Thelypteris puberula var. sonorensis	Limited	2 Occurrences		2		2 Occurrences	
Limestone Arizona rosewood	G3			1		1	
Vauquelinia californica ssp pauciflora	Limited	8 Occurrences		8		8 Occurrences	

Appendix 10. Conservation Targets Identified within Conservation Areas.

For ecological system targets, only those occurrences that met minimum size criteria were included in the accounting for each conservation area. Thus, other ecological systems may be present in a given conservation area, but their occurrence there was considered nonviable and therefore was not among the motivations for identifying that area.

This appendix includes all ninety areas that were identified but the numbering runs to 91 since one area (#45) was deleted after area numbers were assigned.

Conservation	n Area	1 Peacoc	k/ Cottonwo	ood Mountains	Total Conservatio	n Targets	s 10
Site size (hect	ares):	33,000	(acres):	81,543			
Taxonomic Group	Scienti	fic Name		Common Name		Global Rank	ESA Status
Ecological Sys	stem			Apachean Grassland and Sa Apachean Shrubland Desert Riparian Woodland an Interior Chaparral Mohave Desert Scrub Montane Riparian Woodland Pinyon-Juniper Woodland Playa Ponderosa Pine Forest and V Sonoran Paloverde-Mixed Ca	nd Shrubland and Shrubland Woodland	GU GU GU GU GU GU GU GU GU	

Conservation Site size (here)	· ··· ··· ···	ns Total Conservatio	on Targets 22
Taxonomic Group	Scientific Name	Common Name	Global ESA Rank Status
Ecological S	System	Apachean Grassland and Savanna Condition Class B	GU
0		Apachean Shrubland	GU
		Desert Riparian Woodland and Shrubland	GU
		Interior Chaparral	GU
		Madrean Encinal	GU
		Mohave Desert Scrub	GU
		Montane Riparian Woodland and Shrubland	GU
		Pinyon-Juniper Woodland	GU
		Ponderosa Pine Forest and Woodland	GU
		Sonoran Paloverde-Mixed Cacti Desert Scrub	GU
Bird	Accipiter gentilis	Northern goshawk	G5
	Buteo albonotatus	Zone-tailed hawk	G4
	Strix occidentalis lucida	Mexican spotted owl	G3 LT
Mammal	Euderma maculatum	Spotted bat	G4
	Eumops perotis californicus	Greater western mastiff bat	G4
	Idionycteris phyllotis	Allen's big-eared bat	G3
	Myotis ciliolabrum	Western small-footed myotis	G5
	Myotis lucifugus occultus	Occult little brown bat	G3
	Myotis thysanodes	Fringed myotis	G4
	Myotis velifer	Cave myotis	G5
	Myotis volans	Long-legged myotis	G5
	Plecotus townsendii pallescens	Pale Townsend's big-eared bat	G4

Conservation Area 3 Trout Creek			Creek	Total Cons	servation Targets 11
Site size (hectares): 11,500 (acres):		(acres):	28,417		
Taxonomic Group	Scient	ific Name		Common Name	Global ESA Rank Status
Ecological Sy	/stem			Desert Riparian Woodland and Shrubland Interior Chaparral Montane Riparian Woodland and Shrubland Pinyon-Juniper Woodland Sonoran Paloverde-Mixed Cacti Desert Scrub	GU GU GU GU GU
AmphibianRana yavapaiensisBirdButeogallus anthracinusFishAgosia chrysogaster Catostomus clarki Gila robusta			r	Lowland leopard frog Common black-hawk Longfin dace Desert sucker Sonora sucker Roundtail chub	G4 G4 G3 G3 G2
Conservatio Site size (hec		4 Chino 112,000	Total Cons 276,752	servation Targets 14	

Site size (hectares): 11	12,000 (acres):	276,752		
Taxonomic Scientific N Group	lame	Common Name	Global Rank	ESA Status
Ecological System		Apachean Grassland and Savanna Condition Class A	GU	Slalus

		Apachean Grassland and Savanna Condition Class B	GU
		Desert Riparian Woodland and Shrubland	GU
		Interior Chaparral	GU
		Madrean Encinal	GU
		Montane Riparian Woodland and Shrubland	GU
		Pinyon-Juniper Woodland	GU
Amphibian	Bufo microscaphus microscaphus	Arizona toad	G3
Mammal	Antilocapra americana	Pronghorn	G5
	Cynomys gunnisoni	Gunnison's prairie dog	G5
	Euderma maculatum	Spotted bat	G4
	Myotis thysanodes	Fringed myotis	G4
	Ursus americanus	Black bear	G5
Vascular plant	Talinum validulum	Tusayan flame flower	G3

Conservatio		•	ervation Targets 12
Site size (hec Taxonomic Group	tares): 8,000 (acres): Scientific Name	19,768 Common Name	Global ESA Rank Status
Ecological Sy	ystem	Apachean Shrubland	GU
0,		Desert Riparian Woodland and Shrubland	GU
		Interior Chaparral	GU
		Madrean Encinal	GU
		Mohave Desert Scrub	GU
		Sonoran Paloverde-Mixed Cacti Desert Scrub	GU
Amphibian	Bufo microscaphus microscaphus	Arizona toad	G3
	Rana yavapaiensis	Lowland leopard frog	G4
Fish	Agosia chrysogaster	Longfin dace	G4
	Catostomus clarki	Desert sucker	G3
	Catostomus insignis	Sonora sucker	G3
	Gila robusta	Roundtail chub	G2

Conservation Site size (hecta		6 Burro (158,000	(acres):	390,418	Total Conservation	rargets	s 27
Taxonomic Group	Scientifi	-	(acres).	Common Name		Global Rank	-
Ecological Sys	stem			Apachean Grasslan	d and Savanna Condition Class A	GU	
				•	d and Savanna Condition Class A&B	GU	
				•	d and Savanna Condition Class B	GU	
					odland and Shrubland	GU	
				Desert Wash		GU	
				Interior Chaparral		GU	
					loodland and Shrubland	GU	
				Pinyon-Juniper Woo		GU	
				Ponderosa Pine For		GU	
				Sonoran Paloverde-	Mixed Cacti Desert Scrub	GU	
Amphibian	Bufo mic	croscaphus n	nicroscaphu	s Arizona toad		G3	
•	Rana ya	, vapaiensis		Lowland leopard fro	g	G4	
Bird	Accipite	r gentilis		Northern goshawk	0	G5	
	Buteo al	bonotatus		Zone-tailed hawk		G4	
	Buteoga	llus anthraci	านร	Common black-haw	k	G4	
	Haliaeet	us leucocepl	halus	Bald eagle		G4	LT
Fish	Agosia d	hrysogaster		Longfin dace		G4	
Fish	Catosto	mus clarki		Desert sucker		G3	
	Catostor	mus insignis		Sonora sucker		G3	
	Gila rob	usta		Roundtail chub		G2	
	Rhinicht	hys osculus		Speckled dace		G5	
Insect	Cicindel	a oregona m	aricopa	Maricopa tiger beetl	e	G3	
Mammal	Antiloca	pra americar	a	Pronghorn		G5	
	Ursus ai	mericanus		Black bear		G5	
Vascular plant		us troglodytu	IS	Creeping milk vetch		G2	
	Phlox ar			Arizona phlox		G2	
	Talinum	validulum		Tusayan flame flowe	er	G3	

Conservation			mond Joe I		n Targets	s 6
Site size (hecta	res):	4,000	(acres):	9,884		
Taxonomic Group	Scientif	ic Name		Common Name	Global Rank	ESA Statu
Ecological Sys	tem			Apachean Shrubland	GU	
				Desert Riparian Woodland and Shrubland	GU	
				Interior Chaparral Pinyon-Juniper Woodland	GU GU	
Mammal	Mvotis i	thysanodes		Fringed myotis	GU G4	
Nammai	Myotis			Long-legged myotis	G5	
Conservation	Area	8 Cottonv	vood/ Smith	Canyon Total Conservation	n Targets	s 15
Site size (hecta	res):	24,500	(acres):	60,540	-	
Taxonomic Group	Scientif	ic Name		Common Name	Global Rank	
Ecological Sys	tem			Apachean Grassland and Savanna Condition Class B	GU	
				Desert Riparian Woodland and Shrubland	GU	
				Interior Chaparral	GU	
				Pinyon-Juniper Woodland Sonoran Paloverde-Mixed Cacti Desert Scrub	GU	
Amphibian	Bufo mi	icroscaphus n	nicroscanhus	Sonoran Paloverde-Mixed Cacti Desert Scrub Arizona toad	GU G3	
Bird		lbonotatus	แต่บริเลยานร	Zone-tailed hawk	G3 G4	
Fish		chrysogaster		Longfin dace	G4 G4	
	0	omus clarki		Desert sucker	G3	
		mus insignis		Sonora sucker	G3	
	Gila rob			Roundtail chub	G2	
Mammal		apra american	a	Pronghorn	G5	
, , , , ,		mericanus		Black bear	G5	
		mon nuditiorus			G2	
vascular plant			5	Flagstaff beardtongue		
Vascular plant	Penster Phlox a		5	Arizona phlox	G2	
Conservation	Phlox a Area	mabilis 9 Upper V	Verde River	Arizona phlox Total Conservation	G2	s 65
Conservation Site size (hecta	Phlox a Area ares):	mabilis 9 Upper V 312,000	Verde River	Arizona phlox • Watershed Total Conservation 770,952	G2 n Targets	
Conservation Site size (hecta	Phlox a Area ares):	mabilis 9 Upper V	Verde River	Arizona phlox Total Conservation	G2	ESA
Conservation Site size (hecta Taxonomic Group	Phlox a Area res): Scientif	mabilis 9 Upper V 312,000	Verde River	Arizona phlox • Watershed Total Conservation 770,952 Common Name Apachean Grassland and Savanna Condition Class A	G2 n Targets Global	ESA
Conservation Site size (hecta Taxonomic Group	Phlox a Area res): Scientif	mabilis 9 Upper V 312,000	Verde River	Arizona phlox • Watershed Total Conservation 770,952 Common Name Apachean Grassland and Savanna Condition Class A Apachean Grassland and Savanna Condition Class A&B	G2 n Targets Global Rank GU GU	ESA
Conservation Site size (hecta Taxonomic Group	Phlox a Area res): Scientif	mabilis 9 Upper V 312,000	Verde River	Arizona phlox • Watershed Total Conservation 770,952 Common Name Apachean Grassland and Savanna Condition Class A Apachean Grassland and Savanna Condition Class A&B Apachean Grassland and Savanna Condition Class B	G2 n Targets Global Rank GU GU GU GU	ESA
Conservation Site size (hecta Taxonomic Group	Phlox a Area res): Scientif	mabilis 9 Upper V 312,000	Verde River	Arizona phlox • Watershed Total Conservation 770,952 Common Name Apachean Grassland and Savanna Condition Class A Apachean Grassland and Savanna Condition Class A&B Apachean Grassland and Savanna Condition Class B Apachean Shrubland	G2 n Targets Global Rank GU GU GU GU	ESA
Conservation Site size (hecta Faxonomic Group	Phlox a Area res): Scientif	mabilis 9 Upper V 312,000	Verde River	Arizona phlox Total Conservation	G2 n Targets Global Rank GU GU GU GU GU	ESA
Conservation Site size (hecta Faxonomic Group	Phlox a Area res): Scientif	mabilis 9 Upper V 312,000	Verde River	Arizona phlox • Watershed Total Conservation 770,952 Common Name Apachean Grassland and Savanna Condition Class A Apachean Grassland and Savanna Condition Class A&B Apachean Grassland and Savanna Condition Class B Apachean Shrubland Cienega point Cienega polygon	G2 n Targets Global Rank GU GU GU GU GU GU	ESA
Conservation Site size (hecta Taxonomic Group	Phlox a Area res): Scientif	mabilis 9 Upper V 312,000	Verde River	Arizona phlox Total Conservation 770,952 Common Name Apachean Grassland and Savanna Condition Class A Apachean Grassland and Savanna Condition Class A Apachean Grassland and Savanna Condition Class B Apachean Grassland and Savanna Condition Class B Apachean Shrubland Cienega point Cienega polygon Desert Riparian Woodland and Shrubland	G2 n Targets Global Rank GU GU GU GU GU GU GU GU	ESA
Conservation Site size (hecta Taxonomic Group	Phlox a Area res): Scientif	mabilis 9 Upper V 312,000	Verde River	Arizona phlox Total Conservation	G2 n Targets Global Rank GU GU GU GU GU GU	ESA
Conservation Site size (hecta Faxonomic Group	Phlox a Area res): Scientif	mabilis 9 Upper V 312,000	Verde River	Arizona phlox Total Conservation Total Conse	G2 n Targets Global Rank GU GU GU GU GU GU GU GU GU	ESA
Conservation Site size (hecta Taxonomic Group	Phlox a Area res): Scientif	mabilis 9 Upper V 312,000	Verde River	Arizona phlox Total Conservation	G2 Targets Global Rank GU GU GU GU GU GU GU GU GU GU	ESA
Conservation Site size (hecta Taxonomic Group Ecological Sys	Phlox a Area res): Scientif tem	mabilis 9 Upper V 312,000	Verde River	Arizona phlox Total Conservation	G2 Targets Global Rank GU GU GU GU GU GU GU GU GU GU	ESA
Conservation Site size (hecta Taxonomic Group Ecological Sys	Phlox a Area res): Scientif tem	mabilis 9 Upper V 312,000	Verde River	Arizona phlox Total Conservation 770,952 Common Name Apachean Grassland and Savanna Condition Class A Apachean Grassland and Savanna Condition Class A Apachean Grassland and Savanna Condition Class B Apachean Grassland and Savanna Condition Class B Apachean Shrubland Cienega point Cienega point Cienega polygon Desert Riparian Woodland and Shrubland Desert Wash Interior Chaparral Madrean Encinal Montane Mixed-Conifer Forest Montane Riparian Woodland and Shrubland Pinyon-Juniper Woodland	G2 n Targets Global Rank GU GU GU GU GU GU GU GU GU GU GU GU GU	ESA
Conservation Site size (hecta Faxonomic Group Ecological Sys	Phlox a Area res): Scientif tem	mabilis 9 Upper V 312,000	Verde River	Arizona phlox Total Conservation 770,952 Common Name Apachean Grassland and Savanna Condition Class A Apachean Grassland and Savanna Condition Class A Apachean Grassland and Savanna Condition Class B Apachean Grassland and Savanna Condition Class B Apachean Grassland and Savanna Condition Class B Apachean Shrubland Cienega point Cienega point Cienega polygon Desert Riparian Woodland and Shrubland Desert Wash Interior Chaparral Madrean Encinal Montane Mixed-Conifer Forest Montane Riparian Woodland and Shrubland Pinyon-Juniper Woodland Playa	G2 n Targets Global Rank GU GU GU GU GU GU GU GU GU GU GU GU GU	ESA
Conservation Site size (hecta Faxonomic Group Ecological Sys	Phlox a Area res): Scientif tem	mabilis 9 Upper V 312,000	Verde River	Arizona phlox Total Conservation	G2 n Targets Global Rank GU GU GU GU GU GU GU GU GU GU GU GU GU	ESA
Conservation Site size (hecta Faxonomic Group Ecological Sys	Phlox a Area res): Scientif tem	mabilis 9 Upper V 312,000 ic Name	Verde River (acres):	Arizona phlox Total Conservation Apachean Grassland and Savanna Condition Class A Apachean Grassland and Savanna Condition Class A Apachean Grassland and Savanna Condition Class B Apachean Grassland and Savanna Condition Class A B Apachean Grassland and Savanna Condition Class A B Apachean Grassland and Savanna Condition Class B Apachean Grassland and Shrubland Desert Wash Interior Chaparral Madrean Encinal Montane Riparian Woodland and Shrubland Pinyon-Juniper Woodland Pinyon-Juniper Woodland Pinyon-Juniper Woodland Sonoran Paloverde-Mixed Cacti Desert Scrub	G2 Targets Global Rank GU GU GU GU GU GU GU GU GU GU	ESA
Conservation Site size (hecta Faxonomic Group Ecological Sys	Phlox a Area res): Scientif tem tem	mabilis 9 Upper V 312,000 ic Name ic roscaphus n	Verde River (acres):	Arizona phlox Total Conservation Apachean Grassland and Savanna Condition Class A Apachean Grassland and Savanna Condition Class A Apachean Grassland and Savanna Condition Class B Apachean Grassland and Savanna Condition Class A B Apachean Grassland and Savanna Condition Class A Apachean Grassland and Savanna Condition Class B Apachean Grassland and Shrubland Desert Wash Interior Chaparral Madrean Encinal Montane Mixed-Conifer Forest Montane Riparian Woodland and Shrubland Pinyon-Juniper Woodland Pinyon-Juniper Woodland Sonoran Paloverde-Mixed Cacti Desert Scrub Arizona toad	G2 Targets Global Rank GU GU GU GU GU GU GU GU GU GU	ESA
Conservation Site size (hecta Faxonomic Group Ecological Sys	Phlox a Area res): Scientif tem tem Bufo mi Hyla ex	mabilis 9 Upper V 312,000 ic Name ic roscaphus n	Verde River (acres):	Arizona phlox Total Conservation Apachean Grassland and Savanna Condition Class A Apachean Grassland and Savanna Condition Class A Apachean Grassland and Savanna Condition Class B Apachean Grassland and Savanna Condition Class A B Apachean Grassland and Savanna Condition Class A B Apachean Grassland and Savanna Condition Class B Apachean Grassland and Shrubland Desert Wash Interior Chaparral Madrean Encinal Montane Riparian Woodland and Shrubland Pinyon-Juniper Woodland Pinyon-Juniper Woodland Pinyon-Juniper Woodland Sonoran Paloverde-Mixed Cacti Desert Scrub	G2 Targets Global Rank GU GU GU GU GU GU GU GU GU GU	ESA
Conservation Site size (hecta Faxonomic Group Ecological Sys	Phlox a Area res): Scientif tem tem Bufo mi Hyla ex	mabilis 9 Upper V 312,000 ic Name ic Name icroscaphus n imia hiricahuensis	Verde River (acres):	Arizona phlox Total Conservation Apachean Grassland and Savanna Condition Class A Apachean Grassland and Savanna Condition Class A Apachean Grassland and Savanna Condition Class A Apachean Grassland and Savanna Condition Class B Apachean Grassland and Savanna Condition Class A Apachean Grassland and Savanna Condition Class B Apachean Grassland and Savanna Condition Class B Apachean Grassland and Savanna Condition Class B Apachean Grassland and Savanna Condition Class A B Apachean Grassland and Savanna Condition Class A B Apachean Grassland and Savanna Condition Class A B Apachean Grassland and Savanna Condition Class B Apachean Grassland and Shrubland Pinyon-Juniper Woodland and Shrubland Pinyon-Juniper Woodland Sonoran Paloverde-Mixed Cacti Desert Scrub Arizona toad Mountain treefrog	G2 Targets Global Rank GU GU GU GU GU GU GU GU GU GU	ESA Statu
Conservation Site size (hecta Faxonomic Group Ecological Sys	Phlox a Area res): Scientif tem tem Bufo mi Hyla ex Rana ci Rana pi Rana ya	mabilis 9 Upper V 312,000 ic Name ic Name icroscaphus n imia hiricahuensis ipiens avapaiensis	Verde River (acres):	Arizona phlox Total Conservation T70,952 Common Name Apachean Grassland and Savanna Condition Class A Apachean Grassland and Savanna Condition Class A Apachean Grassland and Savanna Condition Class A Apachean Grassland and Savanna Condition Class B Apachean Grassland and Savanna Condition Class A Apachean Grassland and Savanna Condition Class B Apachean Grassland and Savanna Condition Class A B Apachean Grassland and Savanna Condition Class A B Apachean Grassland and Savanna Condition Class A B Apachean Grassland and Savanna Condition Class B Apachean Grassland and Shrubland Desert Wash Interior Chaparral Madrean Encinal Montane Mixed-Conifer Forest Montane Riparian Woodland and Shrubland Pinyon-Juniper Woodland Pilaya Ponderosa Pine Forest and Woodland Sonoran Paloverde-Mixed Cacti Desert Scrub Arizona toad Mountain treefrog Chiricahua leopard frog	G2 Targets Global Rank GU GU GU GU GU GU GU GU GU GU	ESA Statu
Conservation Site size (hecta Faxonomic Group Ecological Sys Ecological Sys	Phlox a Area res): Scientif tem tem Bufo min Hyla ex Rana ci Rana pi Rana ya Accipite	mabilis 9 Upper V 312,000 ic Name ic Name icroscaphus n imia hiricahuensis ipiens avapaiensis er gentilis	Verde River (acres):	Arizona phlox Total Conservation	G2 Targets Global Rank GU GU GU GU GU GU GU GU GU GU	ESA Statu
Conservation Site size (hecta Faxonomic Group Ecological Sys Ecological Sys	Phlox a Area res): Scientif tem tem Bufo mi Hyla ex Rana pi Rana ya Accipite Buteoga	mabilis 9 Upper V 312,000 ic Name ic Name icroscaphus n imia hiricahuensis ipiens avapaiensis er gentilis allus anthracir	Verde River (acres):	Arizona phlox Total Conservation T70,952 Common Name Apachean Grassland and Savanna Condition Class A Apachean Grassland and Savanna Condition Class A Apachean Grassland and Savanna Condition Class B Apachean Grassland and Savanna Condition Class B Apachean Grassland and Savanna Condition Class B Apachean Shrubland Cienega point Cienega polygon Desert Riparian Woodland and Shrubland Desert Wash Interior Chaparral Madrean Encinal Montane Mixed-Conifer Forest Montane Riparian Woodland and Shrubland Pinyon-Juniper Woodland Pinyon-Juniper Woodland Pinyon-Juniper Forest and Woodland Sonoran Paloverde-Mixed Cacti Desert Scrub Arizona toad Mountain treefrog Chiricahua leopard frog Northern leopard frog Northern goshawk Common black-hawk	G2 Targets Global Rank GU GU GU GU GU GU GU GU GU GU	ESA Statu
Conservation Site size (hecta Faxonomic Group Ecological Sys Ecological Sys	Phlox a Area res): Scientif tem tem Bufo mi Hyla ex Rana pi Rana yi Accipite Buteoga Ceryle a	mabilis 9 Upper V 312,000 ic Name ic Name icroscaphus n imia hiricahuensis piens avapaiensis er gentilis allus anthracir alcyon	Verde River (acres):	Arizona phlox Total Conservation T70,952 Common Name Apachean Grassland and Savanna Condition Class A Apachean Grassland and Savanna Condition Class A Apachean Grassland and Savanna Condition Class B Apachean Shrubland Cienega point Cienega polygon Desert Riparian Woodland and Shrubland Desert Wash Interior Chaparral Madrean Encinal Montane Mixed-Conifer Forest Montane Riparian Woodland and Shrubland Pinyon-Juniper Woodland Playa Ponderosa Pine Forest and Woodland Sonoran Paloverde-Mixed Cacti Desert Scrub Arizona toad Mountain treefrog Chiricahua leopard frog Northern leopard frog Northern goshawk Common black-hawk Belted kingfisher	G2 Targets Global Rank GU GU GU GU GU GU GU GU GU GU	LT
Conservation Site size (hecta Faxonomic Group Ecological Sys Ecological Sys	Phlox a Area res): Scientif tem tem Bufo mi Hyla ex Rana cl Rana ya Accipite Buteogg Ceryle a Coccyz	mabilis 9 Upper V 312,000 ic Name ic Name ic Name icroscaphus n imia hiricahuensis ipiens avapaiensis avapaiensis ar gentilis allus anthracin alcyon us americanu	Verde River (acres):	Arizona phlox Total Conservation Apachean Grassland and Savanna Condition Class A Apachean Grassland and Savanna Condition Class A Apachean Grassland and Savanna Condition Class B Apachean Grassland and Savanna Condition Class B Apachean Grassland and Savanna Condition Class B Apachean Grassland and Savanna Condition Class A Apachean Grassland and Savanna Condition Class B Apachean Grassland and Savanna Condition Class A B Apachean Grassland and Savanna Condition Class B Apachean Grassland and Shrubland Desert Wash Interior Chaparral Madrean Encinal Montane Mixed-Conifer Forest Montane Riparian Woodland Sonoran Paloverde-Mixed Cacti Desert Scrub Arizona toad Mountain treefrog Chiricahua leopard frog Northern leopard frog Northern leopard frog Northern goshawk Common black-hawk Belted kingfisher We	G2 Targets Global Rank GU GU GU GU GU GU GU GU GU GU	LT C
Conservation Site size (hecta Taxonomic Group Ecological Sys Ecological Sys	Phlox a Area res): Scientif tem Bufo mi Hyla ex Rana pi Rana ya Accipite Buteoga Ceryle a Suteoga Ceryle a Euteoga Ceryle a	mabilis 9 Upper V 312,000 ic Name ic Name ic Name icroscaphus n imia hiricahuensis ipiens avapaiensis ar gentilis allus anthracin alcyon us americanuu nax traillii exti	Verde River (acres):	Arizona phlox Total Conservation Apachean Grassland and Savanna Condition Class A Apachean Grassland and Savanna Condition Class A Apachean Grassland and Savanna Condition Class B Apachean Grassland and Savanna Condition Class B Apachean Grassland and Savanna Condition Class B Apachean Grassland and Savanna Condition Class A Apachean Grassland and Savanna Condition Class B Apachean Grassland and Shrubland Desert Wash Interior Chaparral Madrean Encinal Montane Riparian Woodland and Shrubland Piaya Ponderosa Pine Forest and Woodland Sonoran Paloverde-Mixed Cacti Desert Scrub Arizona toad Mountain treefrog Chiricahua leopard frog Northern leopard frog Northern leopard frog Northern goshawk Common black-hawk Belted kingfisher Western yellow-billed cucko	G2 n Targets Global Rank GU GU GU GU GU GU GU GU GU GU	LT
Conservation Site size (hecta Taxonomic Group Ecological Sys	Phlox a Area res): Scientif tem tem Bufo mi Hyla ex Rana pi Rana yi Accipite Buteoga Ceryle a Suteoga Ceryle o Suteoga Ceryle o Suteo Suteoga Ceryle o Suteoga Ceryle o Suteoga Ceryle o Suteoga Ceryle o Suteoga Suteog	mabilis 9 Upper V 312,000 ic Name ic Name ic Name icroscaphus n imia hiricahuensis ipiens avapaiensis avapaiensis ar gentilis allus anthracin alcyon us americanu	Verde River (acres): nicroscaphus nus s occidentalis imus tum	Arizona phlox Total Conservation Apachean Grassland and Savanna Condition Class A Apachean Grassland and Savanna Condition Class A Apachean Grassland and Savanna Condition Class B Apachean Grassland and Savanna Condition Class B Apachean Grassland and Savanna Condition Class B Apachean Grassland and Savanna Condition Class A Apachean Grassland and Savanna Condition Class B Apachean Grassland and Savanna Condition Class A B Apachean Grassland and Savanna Condition Class B Apachean Grassland and Shrubland Desert Wash Interior Chaparral Madrean Encinal Montane Mixed-Conifer Forest Montane Riparian Woodland Sonoran Paloverde-Mixed Cacti Desert Scrub Arizona toad Mountain treefrog Chiricahua leopard frog Northern leopard frog Northern leopard frog Northern goshawk Common black-hawk Belted kingfisher We	G2 Targets Global Rank GU GU GU GU GU GU GU GU GU GU	LT C

Fish	Agosia chrysogaster Catostomus clarki	Longfin dace Desert sucker	G4 G3	
	Catostomus insignis	Sonora sucker	G3	
	Gila intermedia	Gila chub	G2	С
	Gila robusta	Roundtail chub	G2	0
	Meda fulgida	Spikedace	G2	LT
	Poeciliopsis occidentalis	Gila topminnow	G3	LE
	Rhinichthys osculus	Speckled dace	G5	
	Xyrauchen texanus	Razorback sucker	G1	LE
Insect	Abedus herberti	Giant water bug	GU	
Insect	Cicindela oregona maricopa	Maricopa tiger beetle	G3	
	Cylloepus parkeri	Parker's cylloepus riffle beetle	G1	
	Metrichia volada	Page Spring micro caddisfly	GU	
Mammal	Antilocapra americana	Pronghorn	G5	
Mammai	Myotis lucifugus occultus	Occult little brown bat	G3	
	Myotis thysanodes	Fringed myotis	G4	
	Nyctinomops macrotis	Big free-tailed bat	G4 G5	
	Sciurus arizonensis	Arizona tree squirrel	G4	
	Ursus americanus	Black bear	G4 G5	
Mollusk		Montezuma Well springsnail	G5 G1	
WOILUSK	Pyrgulopsis montezumensis		G1	С
	Pyrgulopsis morrisoni Pyrgulopsis simplex	Page springsnail Fossil springsnail	G1	C
		1 0	G1	
Dontilo	Pyrgulopsis sola	Brown springsnail	G3	
Reptile	Thamnophis eques megalops	Mexican garter snake	G3	
Veccular plant	Thamnophis rufipunctatus	Narrow-headed garter snake	G3 G2	
Vascular plant	Agave delamateri Carex ultra	Tonto Basin agave	G2 G3	
		Arizona giant sedge	G3 G2	
	Erigeron anchana	Mogollon fleabane	G2 G1	
	Eriogonum apachense	Apache wild-buckwheat		
	Eriogonum ripleyi	Ripley wild-buckwheat	G2	
	Hymenoxys jamesii	Hymenoxys jamesii	G2	
	Penstemon nudiflorus	Flagstaff beardtongue	G2	
	Purshia subintegra	Arizona cliff rose	G1	LE
	Rumex orthoneurus	Blumer's dock	G3	
	Salvia dorrii ssp mearnsii	Verde Valley sage	G3	
	Talinum validulum	Tusayan flame flower	G3	

Conservation	n Area 10 Twent	ynine Mile L	ake	Total Conservation	Fargets	3
Site size (hect	ares): 1,000	(acres):	2,471			
Taxonomic Group	Scientific Name		Common Name		Global Rank	ESA Status
Ecological Sy	stem		Ponderosa Pine Forest and Woodlan	d	GU	
Amphibian	Hyla eximia		Mountain treefrog		G4	
Mammal	Ursus americanus		Black bear		G5	

Conservation	on Area 1	1 Bradsl	naw Mounta	ins T	otal Conservation	Targets	s 9
Site size (he	ctares):	8,000	(acres):	19,768			
Taxonomic Group	Scientific	: Name		Common Name		Global Rank	ESA Status
Ecological S	System			Interior Chaparral		GU	
•	-			Madrean Encinal		GU	
				Montane Mixed-Conifer Forest		GU	
				Montane Riparian Woodland and Shrub	land	GU	
				Pinyon-Juniper Woodland		GU	
				Ponderosa Pine Forest and Woodland		GU	
Bird	Strix occ	identalis lu	cida	Mexican spotted owl		G3	LT
Mammal	Sciurus a	arizonensis		Arizona tree squirrel		G4	
	Ursus an	nericanus		Black bear		G5	

Conservati	on Area 12	Cinch H	ook Butte		Total Conservation	Targets	3
Site size (he	ectares):	500	(acres):	1,236			
Taxonomic Group	Scientific N	lame		Common Name		Global Rank	ESA Status
Ecological S	System			Ponderosa Pine Forest and Woodlan	d	GU	
Mammal	Ursus ame	ricanus		Black bear		G5	

Vascular plant Hymenoxys jamesii

Hymenoxys jamesii

Conservation	Area 13 Webber	Creek	Total C	Conservation Targets 5
Site size (hecta	ares): 500	(acres):	1,236	
Taxonomic Group	Scientific Name		Common Name	Global ESA Rank Status
Ecological Sys	tem		Ponderosa Pine Forest and Woodland	GU
Fish	Rhinichthys osculus		Speckled dace	G5
Mammal			Arizona tree squirrel	G4
	Ursus americanus		Black bear	G5
Vascular plant	Rumex orthoneurus		Blumer's dock	G3

Conservation	n Area 1	4 McClo	ud Mountai	ins	Total Conservation Targets	4
Site size (hect	ares):	1,500	(acres):	3,707		
Taxonomic Group	Scientifi	c Name		Common Name	Global ESA Rank Stat	-
Ecological Sy	stem			Apachean Shrubland Interior Chaparral Pinyon-Juniper Woodland	GU GU GU	
Insect	Cicindela	a oregona n	naricopa	Maricopa tiger beetle	G3	

Conservation Area	15 Agua Fria River/ Sycamore Mesa			Total Conservation Targets	28
Site size (hectares):	79,000	(acres):	195,209		

Taxonomic Group	Scientific Name	Common Name	Global Rank	-
Ecological System		Apachean Grassland and Savanna Condition Class A	GU	
		Apachean Grassland and Savanna Condition Class A&B	GU	
		Apachean Grassland and Savanna Condition Class B	GU	
		Apachean Shrubland	GU	
		Cienega point	GU	
Ecological Sy	stem	Desert Riparian Woodland and Shrubland	GU	
		Interior Chaparral	GU	
		Montane Riparian Woodland and Shrubland	GU	
		Pinyon-Juniper Woodland	GU	
		Sonoran Paloverde-Mixed Cacti Desert Scrub	GU	
Amphibian	Bufo microscaphus microscaphus	Arizona toad	G3	
	Rana yavapaiensis	Lowland leopard frog	G4	
Bird	Buteo albonotatus	Zone-tailed hawk	G4	
	Buteogallus anthracinus	Common black-hawk	G4	
	Coccyzus americanus occidentalis	Western yellow-billed cuckoo	G3	С
Fish	Agosia chrysogaster	Longfin dace	G4	
	Catostomus clarki	Desert sucker	G3	
	Cyprinodon macularius	Desert pupfish	G1	LE
	Gila intermedia	Gila chub	G2	С
	Poeciliopsis occidentalis	Gila topminnow	G3	LE
	Rhinichthys osculus	Speckled dace	G5	
Insect	Cicindela oregona maricopa	Maricopa tiger beetle	G3	
Mammal	Antilocapra americana	Pronghorn	G5	
	Myotis lucifugus occultus	Occult little brown bat	G3	
	Sciurus arizonensis	Arizona tree squirrel	G4	
	Ursus americanus	Black bear	G5	
Mollusk	Pyrgulopsis glandulosa	Verde Rim springsnail	G1	
Reptile	Thamnophis eques megalops	Mexican garter snake	G3	

Conservation	Area	16 Kirklaı	nd Creek/	Peeples Valley Grassland	Total Conservation	Targets	10
Site size (hecta	res):	16,500	(acres):	40,772			
Taxonomic Group	Scient	ific Name		Common Name		Global Rank	-
Ecological Sys	tem			Apachean Grassland and Sa	vanna Condition Class A&B	GU	
				Apachean Grassland and Sa	vanna Condition Class B	GU	
				Desert Riparian Woodland ar	nd Shrubland	GU	
				Interior Chaparral		GU	
				Pinyon-Juniper Woodland		GU	

		Sonoran Paloverde-Mixed Cacti Desert Scrub	GU
Amphibian	Bufo microscaphus microscaphus	Arizona toad	G3
	Rana yavapaiensis	Lowland leopard frog	G4
Fish	Agosia chrysogaster	Longfin dace	G4
Mammal	Antilocapra americana	Pronghorn	G5

Conservation Area 17 Bunger Point			• Point		Total Conservation Targe	ets 3
Site size (hect	ares):	1,000	(acres):	2,471		
Taxonomic	Scientific N	Name		Common Name	Glob	al ESA
Group					Rank	Status
Ecological Sy	stem			Ponderosa Pine Forest and Woodlar	nd GL	J
Amphibian	Rana pipie	ns		Northern leopard frog	G5	
Mammal	Ursus ame	ericanus		Black bear	G5	

Conservation	n Area 18 Canyon Cre	k Complex Total C	Conservation Targets 16
Site size (hect	ares): 12,000 (ac	es): 29,652	
Taxonomic	Scientific Name	Common Name	Global ESA
Group			Rank Status
Ecological Sy	stem	Montane Grassland	GU
		Montane Riparian Woodland and Shrubland	GU
		Ponderosa Pine Forest and Woodland	GU
Amphibian	Hyla eximia	Mountain treefrog	G4
	Rana pipiens	Northern leopard frog	G5
Bird	Accipiter gentilis	Northern goshawk	G5
	Buteogallus anthracinus	Common black-hawk	G4
Bird	Ceryle alcyon	Belted kingfisher	G5
	Strix occidentalis lucida	Mexican spotted owl	G3 LT
Fish	Catostomus clarki	Desert sucker	G3
	Rhinichthys osculus	Speckled dace	G5
Mammal	Myotis thysanodes	Fringed myotis	G4
	Sciurus arizonensis	Arizona tree squirrel	G4
	Ursus americanus	Black bear	G5
Reptile	Thamnophis rufipunctatus	Narrow-headed garter snake	G3
Vascular plant	Rumex orthoneurus	Blumer's dock	G3

Conservatio	on Area 19 Castle Creek/Black	Canyon Total Conservat	ion Targets 7
Site size (hec	etares): 8,000 (acres):	19,768	
Taxonomic Group	Scientific Name	Common Name	Global ESA Rank Status
Ecological S	ystem	Apachean Grassland and Savanna Condition Class B Interior Chaparral Sonoran Paloverde-Mixed Cacti Desert Scrub	GU GU GU
Amphibian	Bufo microscaphus microscaphus Rana yavapaiensis	Arizona toad Lowland leopard frog	G3 G4
Fish Mammal	Poeciliopsis occidentalis Ursus americanus	Gila topminnow Black bear	G3 LE G5

Conservation	Area	20 Hassay	ampa River	/ Blind Indian Creek	Total Conservation	n Targets	11
Site size (hecta	ares):	11,500	(acres):	28,417			
Taxonomic Group	Scientif	ic Name		Common Name		Global Rank	
Ecological Sys	stem			Interior Chaparral		GU	
0,				Montane Riparian Woodland and	I Shrubland	GU	
				Sonoran Paloverde-Mixed Cacti	Desert Scrub	GU	
Amphihian	Rufo mi	croscanhus	microscanhus	Arizona toad		G3	

			00	
Amphibian	Bufo microscaphus microscaphus	Arizona toad	G3	
	Rana yavapaiensis	Lowland leopard frog	G4	
Bird	Buteogallus anthracinus	Common black-hawk	G4	
	Coccyzus americanus occidentalis	Western yellow-billed cuckoo	G3	С
Fish	Agosia chrysogaster	Longfin dace	G4	
	Catostomus clarki	Desert sucker	G3	
	Poeciliopsis occidentalis	Gila topminnow	G3	LE
Mammal	Ursus americanus	Black bear	G5	

Site size (hecta	Area 21 Tonto Creek/ H res): 92,500 (acres)	•	Targets	40
Taxonomic Group	Scientific Name	Common Name	Global Rank	-
Ecological Sys	tem	Apachean Grassland and Savanna Condition Class A	GU	
		Apachean Grassland and Savanna Condition Class B	GU	
		Apachean Shrubland	GU	
		Cienega point	GU	
		Desert Riparian Woodland and Shrubland	GU	
		Desert Wash	GU	
		Interior Chaparral	GU	
		Madrean Encinal	GU	
		Madrean Oak-Pine Woodland	GU	
		Montane Mixed-Conifer Forest	GU	
		Montane Riparian Woodland and Shrubland	GU	
		Pinyon-Juniper Woodland	GU	
		Ponderosa Pine Forest and Woodland	GU	
		Sonoran Paloverde-Mixed Cacti Desert Scrub	GU	
Amphibian	Bufo microscaphus microscap	hus Arizona toad	G3	
	Hyla eximia	Mountain treefrog	G4	
Amphibian	Rana chiricahuensis	Chiricahua leopard frog	G3	LT
	Rana yavapaiensis	Lowland leopard frog	G4	
Bird	Accipiter gentilis	Northern goshawk	G5	
	Buteogallus anthracinus	Common black-hawk	G4	
	Falco peregrinus anatum	American peregrine falcon	G3	
	Haliaeetus leucocephalus	Bald eagle	G4	LT
	Strix occidentalis lucida	Mexican spotted owl	G3	LT
Fish	Agosia chrysogaster	Longfin dace	G4	
	Catostomus clarki	Desert sucker	G3	
	Catostomus insignis	Sonora sucker	G3	
	Gila intermedia	Gila chub	G2	С
	Gila robusta	Roundtail chub	G2	Ũ
	Rhinichthys osculus	Speckled dace	G5	
nsect	Cicindela oregona maricopa	Maricopa tiger beetle	G3	
Vammal	Myotis thysanodes	Fringed myotis	G4	
	Plecotus townsendii pallescer		G4	
	Sciurus arizonensis	Arizona tree squirrel	G4	
	Ursus americanus	Black bear	G5	
Reptile	Thamnophis eques megalops	Mexican garter snake	G3	
toptilo	Thamnophis rufipunctatus	Narrow-headed garter snake	G3	
/ascular plant	Agave arizonica	Arizona agave	G1	LE
accular plant	Agave delamateri	Tonto Basin agave	G2	
	Erigeron anchana	Mogollon fleabane	G2	
	Rumex orthoneurus	Blumer's dock	G3	
Conservation	Area 22 New River Mo	Intains Total Conservation	Targets	. 8
Site size (hecta	res): 9,000 (acres)	: 22,239		
Faxonomic Group	Scientific Name	Common Name	Global Rank	
Jioup	tom	Desert Riparian Woodland and Shrubland	GU	
•	lem			
•	lem	Interior Chaparral	GU	
•	lem	Interior Chaparral Montane Riparian Woodland and Shrubland	GU GU	
•	lem	Montane Riparian Woodland and Shrubland		
•	lem	Montane Riparian Woodland and Shrubland Pinyon-Juniper Woodland	GU GU	
Ecological Sys		Montane Riparian Woodland and Shrubland Pinyon-Juniper Woodland Sonoran Paloverde-Mixed Cacti Desert Scrub	GU GU GU	
Ecological Sys	Antilocapra americana	Montane Riparian Woodland and Shrubland Pinyon-Juniper Woodland Sonoran Paloverde-Mixed Cacti Desert Scrub Pronghorn	GU GU GU G5	
Ecological Sys Mammal		Montane Riparian Woodland and Shrubland Pinyon-Juniper Woodland Sonoran Paloverde-Mixed Cacti Desert Scrub	GU GU GU	LE
Ecological Sys Mammal /ascular plant	Antilocapra americana Ursus americanus Agave arizonica	Montane Riparian Woodland and Shrubland Pinyon-Juniper Woodland Sonoran Paloverde-Mixed Cacti Desert Scrub Pronghorn Black bear Arizona agave	GU GU G5 G5 G1	
Ecological Sys Mammal Vascular plant	Antilocapra americana Ursus americanus Agave arizonica Area 23 Cooley Mount a	Montane Riparian Woodland and Shrubland Pinyon-Juniper Woodland Sonoran Paloverde-Mixed Cacti Desert Scrub Pronghorn Black bear Arizona agave	GU GU G5 G5 G1	
Ecological Sys Mammal Vascular plant Conservation	Antilocapra americana Ursus americanus Agave arizonica Area 23 Cooley Mount a	Montane Riparian Woodland and Shrubland Pinyon-Juniper Woodland Sonoran Paloverde-Mixed Cacti Desert Scrub Pronghorn Black bear Arizona agave	GU GU G5 G5 G1	ESA
Ecological Sys Mammal /ascular plant Conservation Site size (hecta Faxonomic Group	Antilocapra americana Ursus americanus Agave arizonica Area 23 Cooley Mounta res): 6,000 (acres) Scientific Name	Montane Riparian Woodland and Shrubland Pinyon-Juniper Woodland Sonoran Paloverde-Mixed Cacti Desert Scrub Pronghorn Black bear Arizona agave Total Conservation : 14,826 Common Name	GU GU G5 G5 G1 Targets	ESA
Ecological Sys Mammal /ascular plant Conservation Site size (hecta 'axonomic	Antilocapra americana Ursus americanus Agave arizonica Area 23 Cooley Mounta res): 6,000 (acres) Scientific Name	Montane Riparian Woodland and Shrubland Pinyon-Juniper Woodland Sonoran Paloverde-Mixed Cacti Desert Scrub Pronghorn Black bear Arizona agave Total Conservation : 14,826	GU GU G5 G5 G1 Targets	ESA

		Ponderosa Pine Forest and Woodland	GU
Mammal	Sciurus arizonensis	Arizona tree squirrel	G4
	Ursus americanus	Black bear	G5

Conservatio Site size (hec		nan Creek/ (acres):	Mazatzal Wilderness Total Conservation 54,362 54,362	on Targets 20
Taxonomic Group	Scientific Name	(deres).	Common Name	Global ESA Rank Statu
Ecological S			Apachean Grassland and Savanna Condition Class A Apachean Grassland and Savanna Condition Class B Apachean Shrubland Desert Riparian Woodland and Shrubland Desert Wash Interior Chaparral	GU GU GU GU GU GU
			Madrean Encinal Montane Riparian Woodland and Shrubland Pinyon-Juniper Woodland Ponderosa Pine Forest and Woodland Sonoran Paloverde-Mixed Cacti Desert Scrub	GU GU GU GU GU
Amphibian Bird Fish	Rana yavapaiensis Strix occidentalis lu Catostomus clarki Catostomus insign	ıcida	Lowland leopard frog Mexican spotted owl Desert sucker Sonora sucker	G4 G3 LT G3 G3
Mammal	Gila intermedia Gila robusta Rhinichthys osculu Sciurus arizonensi Ursus americanus	s	Gila chub Roundtail chub Speckled dace Arizona tree squirrel Black bear	G2 C G2 G5 G4 G5

Conservation	Area 25 Camp Creek/ Ne	w River Mesa	Total Conservation Targets 16
Site size (hecta	ares): 22,000 (acres):	54,362	
Taxonomic Group	Scientific Name	Common Name	Global ESA Rank Statu
Ecological Sys	tem	Apachean Shrubland Interior Chaparral Pinyon-Juniper Woodland Playa Sonoran Paloverde-Mixed Cacti Desel	GU GU GU GU rt Scrub GU
Amphibian	Bufo microscaphus microscaphu Rana yavapaiensis	us Arizona toad Lowland leopard frog	G3 G4
Bird	Buteo albonotatus Buteogallus anthracinus	Zone-tailed hawk Common black-hawk	G4 G4
Fish Mammal	Agosia chrysogaster Poeciliopsis occidentalis Rhinichthys osculus Ursus americanus	Longfin dace Gila topminnow Speckled dace Black bear	G4 G3 LE G5 G5
Vascular plant		Arizona agave Ripley wild-buckwheat Horseshoe deer vetch	G1 LE G2 G1

Conservation Area26Site size (hectares):23	Salt River Watershed 0,500 (acres): 569,566	Total Conservation	on Targets	45
Taxonomic Scientific N Group	ame Commo	on Name	Global Rank	ESA Status
Ecological System	Apache	an Grassland and Savanna Condition Class A	GU	
	Apache	an Grassland and Savanna Condition Class B	GU	
	Apache	an Shrubland	GU	
	Ciénega	a point	GU	
	Desert	Riparian Woodland and Shrubland	GU	
	Desert	Wash	GU	
	Interior	Chaparral	GU	
	Madrea	n Encinal	GU	
	Madrea	n Oak-Pine Woodland	GU	
	Montan	e Mixed-Conifer Forest	GU	
	Montan	e Riparian Woodland and Shrubland	GU	

		Pinyon-Juniper Woodland	GU	
		Ponderosa Pine Forest and Woodland	GU	
		Sonoran Paloverde-Mixed Cacti Desert Scrub	GU	
Amphibian	Bufo microscaphus microscaphus	Arizona toad	G3	
•	Rana chiricahuensis	Chiricahua leopard frog	G3	LT
Amphibian	Rana yavapaiensis	Lowland leopard frog	G4	
Bird	Accipiter gentilis	Northern goshawk	G5	
	Buteogallus anthracinus	Common black-hawk	G4	
	Empidonax traillii extimus	Southwestern willow flycatcher	G2	LE
	Falco peregrinus anatum	American peregrine falcon	G3	
	Haliaeetus leucocephalus	Bald eagle	G4	LT
	Strix occidentalis lucida	Mexican spotted owl	G3	LT
Fish	Agosia chrysogaster	Longfin dace	G4	
	Catostomus clarki	Desert sucker	G3	
	Catostomus insignis	Sonora sucker	G3	
	Gila robusta	Roundtail chub	G2	
	Rhinichthys osculus	Speckled dace	G5	
	Xyrauchen texanus	Razorback sucker	G1	LE
Insect	Agathon arizonicus	Agathon arizonicus	G1	
	Cicindela oregona maricopa	Maricopa tiger beetle	G3	
Mammal	Idionycteris phyllotis	Allen's big-eared bat	G3	
	Myotis lucifugus occultus	Occult little brown bat	G3	
	Sciurus arizonensis	Arizona tree squirrel	G4	
	Ursus americanus	Black bear	G5	
Reptile	Thamnophis rufipunctatus	Narrow-headed garter snake	G3	
Vascular plant		Arizona agave	G1	LE
	Agave delamateri	Tonto Basin agave	G2	
	Cimicifuga arizonica	Arizona bugbane	G2	
	Echinocereus triglochidatus var	Arizona hedgehog cactus	G2	LE
	arizonicus			
	Erigeron anchana	Mogollon fleabane	G2	
	Perityle gilensis var salensis	Gila rock daisy	G2	
	Perityle saxicola	Fish Creek rock daisy	G1	
	Rumex orthoneurus	Blumer's dock	G3	
	Salvia amissa	Aravaipa sage	G2	
			5=	

Conservation Area	27 Four P	eaks		Total Conservation Targets 10
Site size (hectares):	8,000	(acres):	19,768	
Taxonomic Scientif	fic Name		Common Name	Global ESA
Group				Rank Stat
Ecological System			Cienega point	GU
- ,				011

		Interior Chaparral	GU	
		Madrean Oak-Pine Woodland	GU	
		Pinyon-Juniper Woodland	GU	
		Ponderosa Pine Forest and Woodland	GU	
		Sonoran Paloverde-Mixed Cacti Desert Scrub	GU	
Amphibian	Rana yavapaiensis	Lowland leopard frog	G4	
Mammal	Sciurus arizonensis	Arizona tree squirrel	G4	
	Ursus americanus	Black bear	G5	
Vascular plant	Agave delamateri	Tonto Basin agave	G2	

Conservation	n Area 28 Campai	gn Creek/ Superstition Mountains	Total Conservation Targets	8
Site size (hect	tares): 5,000	(acres): 12,355		
Taxonomic Group	Scientific Name	Common Name	Global ES Rank Sta	SA atus
Ecological Sy	vstem	Desert Riparian Woodland and Interior Chaparral Pinyon-Juniper Woodland Sonoran Paloverde-Mixed Cad	GU GU	
Amphibian Fish	Rana yavapaiensis Agosia chrysogaster Poeciliopsis occidenta	Lowland leopard frog Longfin dace alis Gila topminnow	G4 G4 G3 LE	Ξ
Mammal	Ursus americanus	Black bear	G5	

Conservation Site size (hecta	Area 29 Apach ares): 10,000	e Peaks (acres):	Total Conservation 24,710	largets	10
Taxonomic Group	Scientific Name		Common Name	Global Rank	-
Ecological Sys	stem		Apachean Grassland and Savanna Condition Class B	GU	olulu
			Apachean Shrubland	GU	
			Interior Chaparral	GU	
			Pinyon-Juniper Woodland	GU	
			Ponderosa Pine Forest and Woodland	GU	
Mammal	Mustic valifar		Sonoran Paloverde-Mixed Cacti Desert Scrub	GU	
Mammal	Myotis velifer Plecotus townsendi	nallescens	Cave myotis Pale Townsend's big-eared bat	G5 G4	
	Ursus americanus	pallescens	Black bear	G5	
Vascular plant	Echinocereus trigloc arizonicus	chidatus var	Arizona hedgehog cactus	G2	LE
Conservation	Area 30 Pinal (Creek	Total Conservation	Targets	5
Site size (hecta	ares): 3,000	(acres):	7,413	e	
Taxonomic Group	Scientific Name		Common Name	Global Rank	-
Ecological Sys	stem		Apachean Shrubland	GU	
			Interior Chaparral	GU	
			Pinyon-Juniper Woodland	GU	
			Sonoran Paloverde-Mixed Cacti Desert Scrub	GU	
Vascular plant	Agave delamateri		Tonto Basin agave	G2	
	Area 31 Pinto (Creek/ Webs	ter Mountain Total Conservation	Targets	8
Site size (hecta	ares): 5,500	(acres):	13,591		
Taxonomic	Scientific Name		Common Name	Global	-
Group				Rank	Statu
Ecological Sys	stem		Desert Riparian Woodland and Shrubland	GU	
			Desert Wash	GU	
			Interior Chaparral Madrean Oak-Pine Woodland	GU GU	
			Pinyon-Juniper Woodland	GU	
Amphibian	Bufo microscaphus	microscaphus	Arizona toad	G3	
	Rana yavapaiensis	· · · · · · · · · · · · · · · · · · ·	Lowland leopard frog	G4	
Insect	Cicindela oregona n	naricopa	Maricopa tiger beetle	G3	
Conservation	Area 32 Barge	Canyon/ Su	perstition Mountains Total Conservation	Targets	3
Site size (hecta	ares): 2,000	(acres):	4,942	-	
Taxonomic Group	Scientific Name		Common Name	Global Rank	
Ecological Sys	stem		Interior Chaparral	GU	
			Sonoran Paloverde-Mixed Cacti Desert Scrub	GU	
Vascular plant	Mabrya acerifolia		Mapleleaf false snapdragon	G2	
Conservation	Area 33 Sawtoo	oth Ridge/ Si	uperstition Mountains Total Conservation	Targets	10
Site size (hecta		(acres):	43,243	0	
Taxonomic	Scientific Name		Common Name	Global	
Group				Rank	Statu
Ecological Sys	stem		Interior Chaparral	GU	
			Madrean Oak-Pine Woodland Montane Mixed-Conifer Forest	GU GU	
			Montane Riparian Woodland and Shrubland	GU	
			Pinyon-Juniper Woodland	GU	
Amphibian	Rana yavapaiensis		Lowland leopard frog	G4	
Bird	Strix occidentalis luc	cida	Mexican spotted owl	G3	LT
Mammal	Ursus americanus		Black bear	G5	
Vascular plant	Echinocereus trigloo	chidatus var	Arizona hedgehog cactus	G2	LE
	arizonicus Erigeron anchana		Mogollon fleabane	G2	

Conservatio	on Area 34 Ash Flat	Total Conservation	on Targets 23
Site size (hec	etares): 166,000 (acres):	410,186	
Taxonomic Group	Scientific Name	Common Name	Global ESA Rank Status
Ecological S	ystem	Apachean Grassland and Savanna Condition Class A	GU
-	-	Apachean Grassland and Savanna Condition Class B	GU
		Apachean Shrubland	GU
		Cienega point	GU
		Desert Riparian Woodland and Shrubland	GU
		Desert Wash	GU
		Interior Chaparral	GU
		Madrean Encinal	GU
		Madrean Oak-Pine Woodland	GU
		Montane Riparian Woodland and Shrubland	GU
		Pinyon-Juniper Woodland	GU
		Ponderosa Pine Forest and Woodland	GU
		Sonoran Paloverde-Mixed Cacti Desert Scrub	GU
Amphibian	Rana chiricahuensis	Chiricahua leopard frog	G3 LT
	Rana yavapaiensis	Lowland leopard frog	G4
Bird	Athene cunicularia hypugaea	Western burrowing owl	G4
	Buteogallus anthracinus	Common black-hawk	G4
	Falco peregrinus anatum	American peregrine falcon	G3
Fish	Catostomus clarki	Desert sucker	G3
	Gila intermedia	Gila chub	G2 C
	Rhinichthys osculus	Speckled dace	G5
Mammal	Sciurus arizonensis	Arizona tree squirrel	G4
	Ursus americanus	Black bear	G5

Conservation	Area 35 Pinal Mo	ountains		Total Conservation	Targets	s 15
Site size (hecta	res): 9,500	(acres): 23	3,475			
Taxonomic Group	Scientific Name		Common Name		Global Rank	ESA Status
Ecological Sys	tem		Apachean Shrubland Interior Chaparral Madrean Encinal Madrean Oak-Pine Woodland Montane Mixed-Conifer Forest		GU GU GU GU GU GU	otatus
Amphibian Bird	Rana yavapaiensis Buteo albonotatus		Pinyon-Juniper Woodland Sonoran Paloverde-Mixed Cacti Dese Lowland leopard frog Zone-tailed hawk	ert Scrub	GU GU G4 G4	
Mammal	Strix occidentalis lucio Myotis lucifugus occul Ursus americanus		Mexican spotted owl Occul little brown bat Black bear		G3 G3 G5	LT
Vascular plant	Echinocereus trigloch arizonicus	idatus var	Arizona hedgehog cactus		G2	LE
	Erigeron pringlei Hymenoxys ambigens	s var <i>ambigens</i>	Pringle's fleabane Pinaleno mountain plummera		G2 G1	

Conservation	n Area 36 Mescal Creek/	Upper Gila River	Total Conservation Target	ts 7
Site size (hect	tares): 1,500 (acres	: 3,707		
Taxonomic Group	Scientific Name	Common Name	Globa Rank	I ESA Status
Ecological Sy	vstem	Desert Riparian Woodland and Shru Desert Wash	bland GU GU	
		Interior Chaparral	GU	
		Pinyon-Juniper Woodland	GU	
		Sonoran Paloverde-Mixed Cacti Des		
Fish	Poeciliopsis occidentalis	Gila topminnow	G3	LE
Mammal	Ursus americanus	Black bear	G5	

•

6

Conservation	n Area 37 Dripping Spring M	ountains Total Conservation	on Targets	5 5
Site size (hect		3,707	-	
Taxonomic	Scientific Name	Common Name	Global	-
Group			Rank	Statu
Ecological Sy	vstem	Apachean Shrubland	GU	
		Interior Chaparral Sonoran Paloverde-Mixed Cacti Desert Scrub	GU GU	
Mammal	Ursus americanus	Black bear	G5	
	t Penstemon superbus	Superb beardtongue	G2	
Conservation	n Area 38 Bonita Creek/ Gila	Box Wilderness Total Conservation	n Targets	s 15
Site size (hect		23,475	n raigets	, 10
Taxonomic	Scientific Name	Common Name	Global	ECA
Group	Scientific Name	Common Name		Statu
Ecological Sy	vstem	Apachean Shrubland	GU	oluli
		Desert Riparian Woodland and Shrubland	GU	
		Desert Wash	GU	
		Interior Chaparral	GU	
		Pinyon-Juniper Woodland	GU	
D : 1		Ponderosa Pine Forest and Woodland	GU	
Bird	Buteo albonotatus	Zone-tailed hawk	G4	
Fich	Buteogallus anthracinus	Common black-hawk	G4 G4	
Fish	Agosia chrysogaster Catostomus clarki	Longfin dace Desert sucker	G4 G3	
	Catostomus insignis	Sonora sucker	G3	
	Gila intermedia	Gila chub	G2	С
	Rhinichthys osculus	Speckled dace	G5	-
	Sciurus arizonensis	Arizona tree squirrel	G4	
Mammal	0010103 0112011011313			
Conservation Site size (hect	Ursus americanus n Area 39 Blue River/ Eagle C tares): 351,000 (acres): 8	Black bear Total Conservation		
Mammal Conservation Site size (hect Taxonomic Group	Ursus americanus n Area 39 Blue River/ Eagle C	Black bear Total Conservation		ESA
Conservation Site size (hect Taxonomic	Ursus americanus n Area 39 Blue River/ Eagle C tares): 351,000 (acres): 8 Scientific Name	Black bear Total Conservation 667,321 Common Name Apachean Grassland and Savanna Condition Class A	on Targets Global Rank GU	ESA
Conservation Site size (hect Taxonomic Group	Ursus americanus n Area 39 Blue River/ Eagle C tares): 351,000 (acres): 8 Scientific Name	Black bear Total Conservation 667,321 Common Name Apachean Grassland and Savanna Condition Class A Apachean Grassland and Savanna Condition Class B	On Targets Global Rank GU GU	ESA
Conservation Site size (hect Taxonomic Group	Ursus americanus n Area 39 Blue River/ Eagle C tares): 351,000 (acres): 8 Scientific Name	Black bear Total Conservation 667,321 Common Name Apachean Grassland and Savanna Condition Class A Apachean Grassland and Savanna Condition Class B Apachean Shrubland	Global Rank GU GU GU GU	ESA
Conservation Site size (hect Taxonomic Group	Ursus americanus n Area 39 Blue River/ Eagle C tares): 351,000 (acres): 8 Scientific Name	Black bear Total Conservation 667,321 Common Name Apachean Grassland and Savanna Condition Class A Apachean Grassland and Savanna Condition Class B Apachean Shrubland Chihuahuan Desert Scrub	Global Rank GU GU GU GU GU	ESA
Conservation Site size (hect Taxonomic Group	Ursus americanus n Area 39 Blue River/ Eagle C tares): 351,000 (acres): 8 Scientific Name	Black bear Total Conservation 167,321 Common Name Apachean Grassland and Savanna Condition Class A Apachean Grassland and Savanna Condition Class B Apachean Shrubland Chihuahuan Desert Scrub Cienega point	Global Rank GU GU GU GU GU GU	ESA
Conservation Site size (hect Taxonomic Group	Ursus americanus n Area 39 Blue River/ Eagle C tares): 351,000 (acres): 8 Scientific Name	Black bear Total Conservation 167,321 Common Name Apachean Grassland and Savanna Condition Class A Apachean Grassland and Savanna Condition Class B Apachean Shrubland Chihuahuan Desert Scrub Cienega point Desert Riparian Woodland and Shrubland	Global Rank GU GU GU GU GU GU GU	ESA
Conservation Site size (hect Taxonomic Group	Ursus americanus n Area 39 Blue River/ Eagle C tares): 351,000 (acres): 8 Scientific Name	Black bear Total Conservation 167,321 Common Name Apachean Grassland and Savanna Condition Class A Apachean Grassland and Savanna Condition Class B Apachean Shrubland Chihuahuan Desert Scrub Cienega point	Global Rank GU GU GU GU GU GU	ESA
Conservation Site size (hect Taxonomic Group	Ursus americanus n Area 39 Blue River/ Eagle C tares): 351,000 (acres): 8 Scientific Name	Black bear Total Conservation 167,321 Common Name Apachean Grassland and Savanna Condition Class A Apachean Grassland and Savanna Condition Class B Apachean Grassland and Savanna Condition Class B Apachean Shrubland Chihuahuan Desert Scrub Cienega point Desert Riparian Woodland and Shrubland Desert Wash	Global Rank GU GU GU GU GU GU GU GU	ESA
Conservation Site size (hect Taxonomic Group	Ursus americanus n Area 39 Blue River/ Eagle C tares): 351,000 (acres): 8 Scientific Name	Black bear Total Conservation 667,321 Common Name Apachean Grassland and Savanna Condition Class A Apachean Grassland and Savanna Condition Class B Apachean Grassland and Savanna Condition Class B Apachean Shrubland Chihuahuan Desert Scrub Cienega point Desert Riparian Woodland and Shrubland Desert Wash Interior Chaparral Madrean Encinal Madrean Oak-Pine Woodland	Global Rank GU GU GU GU GU GU GU GU GU GU	ESA
Conservation Site size (hect Taxonomic Group	Ursus americanus n Area 39 Blue River/ Eagle C tares): 351,000 (acres): 8 Scientific Name	Black bear Total Conservation 667,321 Common Name Apachean Grassland and Savanna Condition Class A Apachean Grassland and Savanna Condition Class B Apachean Shrubland Chihuahuan Desert Scrub Cienega point Desert Riparian Woodland and Shrubland Desert Wash Interior Chaparral Madrean Encinal Madrean Oak-Pine Woodland Montane Riparian Woodland and Shrubland	on Targets Global Rank GU GU GU GU GU GU GU GU GU GU	ESA
Conservation Site size (hect Taxonomic Group	Ursus americanus n Area 39 Blue River/ Eagle C tares): 351,000 (acres): 8 Scientific Name	Black bear Total Conservation 667,321 Common Name Apachean Grassland and Savanna Condition Class A Apachean Grassland and Savanna Condition Class B Apachean Grassland and Savanna Condition Class B Apachean Shrubland Chihuahuan Desert Scrub Cienega point Desert Riparian Woodland and Shrubland Desert Wash Interior Chaparral Madrean Encinal Madrean Oak-Pine Woodland Montane Riparian Woodland and Shrubland Pinyon-Juniper Woodland	on Targets Global Rank GU GU GU GU GU GU GU GU GU GU GU	ESA
Conservation Site size (hect Taxonomic Group	Ursus americanus n Area 39 Blue River/ Eagle C tares): 351,000 (acres): 8 Scientific Name	Black bear Total Conservation 667,321 Common Name Apachean Grassland and Savanna Condition Class A Apachean Grassland and Savanna Condition Class B Apachean Grassland and Savanna Condition Class B Apachean Shrubland Chihuahuan Desert Scrub Cienega point Desert Riparian Woodland and Shrubland Desert Wash Interior Chaparral Madrean Encinal Madrean Oak-Pine Woodland Montane Riparian Woodland and Shrubland Pinyon-Juniper Woodland Ponderosa Pine Forest and Woodland	on Targets Global Rank GU GU GU GU GU GU GU GU GU GU GU GU	ESA
Conservation Site size (hect Taxonomic Group Ecological Sy	Ursus americanus n Area 39 Blue River/ Eagle C tares): 351,000 (acres): 8 Scientific Name //stem	Black bear Total Conservation 667,321 Common Name Apachean Grassland and Savanna Condition Class A Apachean Grassland and Savanna Condition Class B Apachean Grassland and Savanna Condition Class B Apachean Shrubland Chihuahuan Desert Scrub Cienega point Desert Riparian Woodland and Shrubland Desert Wash Interior Chaparral Madrean Encinal Madrean Qak-Pine Woodland Montane Riparian Woodland and Shrubland Pinyon-Juniper Woodland Ponderosa Pine Forest and Woodland Sonoran Paloverde-Mixed Cacti Desert Scrub	on Targets Global Rank GU GU GU GU GU GU GU GU GU GU GU GU GU	ESA
Conservation Site size (hect Taxonomic Group Ecological Sy	Ursus americanus n Area 39 Blue River/ Eagle C tares): 351,000 (acres): 8 Scientific Name //stem	Black bear Total Conservation 667,321 Common Name Apachean Grassland and Savanna Condition Class A Apachean Grassland and Savanna Condition Class B Apachean Grassland and Savanna Condition Class B Apachean Shrubland Chihuahuan Desert Scrub Cienega point Desert Riparian Woodland and Shrubland Desert Wash Interior Chaparral Madrean Encinal Madrean Oak-Pine Woodland Montane Riparian Woodland and Shrubland Pinyon-Juniper Woodland Ponderosa Pine Forest and Woodland Sonoran Paloverde-Mixed Cacti Desert Scrub Arizona toad	on Targets Global Rank GU GU GU GU GU GU GU GU GU GU GU GU GU	ESA Stati
Conservation Site size (hect Taxonomic Group Ecological Sy	Ursus americanus n Area 39 Blue River/ Eagle C tares): 351,000 (acres): 8 Scientific Name //stem	Black bear Total Conservation 667,321 Common Name Apachean Grassland and Savanna Condition Class A Apachean Grassland and Savanna Condition Class B Apachean Grassland and Savanna Condition Class B Apachean Shrubland Chihuahuan Desert Scrub Cienega point Desert Riparian Woodland and Shrubland Desert Wash Interior Chaparral Madrean Encinal Madrean Qak-Pine Woodland Montane Riparian Woodland and Shrubland Pinyon-Juniper Woodland Ponderosa Pine Forest and Woodland Sonoran Paloverde-Mixed Cacti Desert Scrub	on Targets Global Rank GU GU GU GU GU GU GU GU GU GU GU GU GU	ESA
Conservation Site size (hect Taxonomic Group Ecological Sy	Ursus americanus n Area 39 Blue River/ Eagle C tares): 351,000 (acres): 8 Scientific Name /stem Bufo microscaphus microscaphus Rana chiricahuensis Rana pipiens Rana yavapaiensis	Black bear Total Conservation 667,321 Common Name Apachean Grassland and Savanna Condition Class A Apachean Grassland and Savanna Condition Class B Apachean Grassland and Savanna Condition Class B Apachean Shrubland Chihuahuan Desert Scrub Cienega point Desert Riparian Woodland and Shrubland Desert Wash Interior Chaparral Madrean Encinal Madrean Oak-Pine Woodland Montane Riparian Woodland and Shrubland Pinyon-Juniper Woodland Ponderosa Pine Forest and Woodland Sonoran Paloverde-Mixed Cacti Desert Scrub Arizona toad Chiricahua leopard frog Lowland leopard frog	on Targets Global Rank GU GU GU GU GU GU GU GU GU GU GU GU GU	ESA Statu
Conservation Site size (hect Taxonomic Group Ecological Sy Amphibian Amphibian	Ursus americanus n Area 39 Blue River/ Eagle C tares): 351,000 (acres): 8 Scientific Name /stem Bufo microscaphus microscaphus Rana chiricahuensis Rana pipiens Rana yavapaiensis Athene cunicularia hypugaea	Black bear Total Conservation 667,321 Common Name Apachean Grassland and Savanna Condition Class A Apachean Grassland and Savanna Condition Class B Apachean Grassland and Savanna Condition Class B Apachean Shrubland Chihuahuan Desert Scrub Cienega point Desert Riparian Woodland and Shrubland Desert Wash Interior Chaparral Madrean Encinal Madrean Oak-Pine Woodland Montane Riparian Woodland and Shrubland Pinyon-Juniper Woodland Ponderosa Pine Forest and Woodland Sonoran Paloverde-Mixed Cacti Desert Scrub Arizona toad Chiricahua leopard frog Northern leopard frog Lowland leopard frog Western burrowing owl	on Targets Global Rank GU GU GU GU GU GU GU GU GU GU	ESA Statu
Conservation Site size (hect Taxonomic Group Ecological Sy Amphibian Amphibian	Ursus americanus n Area 39 Blue River/ Eagle C tares): 351,000 (acres): 8 Scientific Name <i>I</i> stem <i>I</i> stem Bufo microscaphus microscaphus Rana chiricahuensis Rana pipiens Rana yavapaiensis Athene cunicularia hypugaea Buteo albonotatus	Black bear Total Conservation 667,321 Common Name Apachean Grassland and Savanna Condition Class A Apachean Grassland and Savanna Condition Class B Apachean Grassland and Savanna Condition Class B Apachean Shrubland Chihuahuan Desert Scrub Cienega point Desert Riparian Woodland and Shrubland Desert Wash Interior Chaparral Madrean Encinal Madrean Oak-Pine Woodland Montane Riparian Woodland and Shrubland Pinyon-Juniper Woodland Ponderosa Pine Forest and Woodland Sonoran Paloverde-Mixed Cacti Desert Scrub Arizona toad Chiricahua leopard frog Northern leopard frog Western burrowing owl Zone-tailed hawk	on Targets Global Rank GU GU GU GU GU GU GU GU GU GU	ESA Stati
Conservation Site size (hect Taxonomic Group Ecological Sy Amphibian Amphibian	Ursus americanus n Area 39 Blue River/ Eagle C tares): 351,000 (acres): 8 Scientific Name <i>r</i> stem <i>Bufo microscaphus microscaphus</i> <i>Rana chiricahuensis</i> <i>Rana pipiens</i> <i>Rana pipiens</i> <i>Rana yavapaiensis</i> <i>Athene cunicularia hypugaea</i> <i>Buteo albonotatus</i> <i>Buteogallus anthracinus</i>	Black bear Total Conservation 667,321 Common Name Apachean Grassland and Savanna Condition Class A Apachean Grassland and Savanna Condition Class B Apachean Shrubland Chihuahuan Desert Scrub Cienega point Desert Riparian Woodland and Shrubland Desert Wash Interior Chaparral Madrean Cak-Pine Woodland Montane Riparian Woodland and Shrubland Pinyon-Juniper Woodland Montane Riparian Woodland Montane Riparian Woodland Montane Riparian Woodland Sonoran Paloverde-Mixed Cacti Desert Scrub Arizona toad Chiricahua leopard frog Northern leopard frog Lowland leopard frog Western burrowing owl Zone-tailed hawk Common black-hawk	on Targets Global Rank GU GU GU GU GU GU GU GU GU GU	ESA State
Conservation Site size (hect Taxonomic Group Ecological Sy Amphibian Amphibian	Ursus americanus n Area 39 Blue River/ Eagle C tares): 351,000 (acres): 8 Scientific Name <i>r</i> stem Bufo microscaphus microscaphus Rana chiricahuensis Rana pipiens Rana yavapaiensis Athene cunicularia hypugaea Buteo albonotatus Buteogallus anthracinus Coccyzus americanus occidentalis	Black bear Total Conservation 667,321 Common Name Apachean Grassland and Savanna Condition Class A Apachean Grassland and Savanna Condition Class B Apachean Grassland and Savanna Condition Class B Apachean Shrubland Chihuahuan Desert Scrub Cienega point Desert Riparian Woodland and Shrubland Desert Wash Interior Chaparral Madrean Oak-Pine Woodland Montane Riparian Woodland and Shrubland Pinyon-Juniper Woodland Montane Riparian Woodland Montane Riparian Woodland Sonoran Paloverde-Mixed Cacti Desert Scrub Arizona toad Chiricahua leopard frog Northern leopard frog Lowland leopard frog Western burrowing owl Zone-tailed hawk Common black-hawk Western yellow-billed cuckoo	on Targets Global Rank GU GU GU GU GU GU GU GU GU GU	ESA Statt
Conservation Site size (hect Taxonomic Group Ecological Sy Amphibian Amphibian	Ursus americanus n Area 39 Blue River/ Eagle C tares): 351,000 (acres): 8 Scientific Name <i>r</i> stem Bufo microscaphus microscaphus Rana chiricahuensis Rana pipiens Rana yavapaiensis Athene cunicularia hypugaea Buteo albonotatus Buteogallus anthracinus Coccyzus americanus occidentalis Empidonax traillii extimus	Black bear Total Conservation 667,321 Common Name Apachean Grassland and Savanna Condition Class A Apachean Grassland and Savanna Condition Class B Apachean Grassland and Savanna Condition Class B Apachean Shrubland Chihuahuan Desert Scrub Cienega point Desert Riparian Woodland and Shrubland Desert Wash Interior Chaparral Madrean Cak-Pine Woodland Montane Riparian Woodland and Shrubland Pinyon-Juniper Woodland Montane Riparian Woodland Montane Riparian Woodland Montane Riparian Woodland Sonoran Paloverde-Mixed Cacti Desert Scrub Arizona toad Chiricahua leopard frog Lowland leopard frog Lowland leopard frog Western burrowing owl Zone-tailed hawk Common black-hawk Western yellow-billed cuckoo Southwestern willow flycatcher	on Targets Global Rank GU GU GU GU GU GU GU GU GU GU	ESA Stat
Conservation Site size (hect Taxonomic Group Ecological Sy Amphibian Amphibian	Ursus americanus n Area 39 Blue River/ Eagle C tares): 351,000 (acres): 8 Scientific Name ustem Us	Black bear Total Conservation 667,321 Common Name Apachean Grassland and Savanna Condition Class A Apachean Grassland and Savanna Condition Class B Apachean Grassland and Savanna Condition Class B Apachean Shrubland Chihuahuan Desert Scrub Cienega point Desert Riparian Woodland and Shrubland Desert Wash Interior Chaparral Madrean Encinal Madrean Oak-Pine Woodland Montane Riparian Woodland and Shrubland Pinyon-Juniper Woodland Montane Riparian Woodland and Shrubland Pinyon-Juniper Woodland Sonoran Paloverde-Mixed Cacti Desert Scrub Arizona toad Chiricahua leopard frog Lowland leopard frog Lowland leopard frog Western burrowing owl Zone-tailed hawk Common black-hawk Western yellow-billed cuckoo Southwestern willow flycatcher American peregrine falcon	on Targets Global Rank GU GU GU GU GU GU GU GU GU GU	ESA Statt
Conservation Site size (hect Taxonomic Group Ecological Sy Amphibian Amphibian	Ursus americanus n Area 39 Blue River/ Eagle C tares): 351,000 (acres): 8 Scientific Name stem Ursus Urs	Black bear Total Conservations 667,321 Common Name Apachean Grassland and Savanna Condition Class A Apachean Grassland and Savanna Condition Class B Apachean Shrubland Chihuahuan Desert Scrub Cienega point Desert Riparian Woodland and Shrubland Desert Wash Interior Chaparral Madrean Encinal Madrean Oak-Pine Woodland Montane Riparian Woodland and Shrubland Pinyon-Juniper Woodland Montane Riparian Woodland Montane Riparian Woodland Montane Riparian Woodland Sonoran Paloverde-Mixed Cacti Desert Scrub Arizona toad Chiricahua leopard frog Northern leopard frog Lowland leopard frog Western burrowing owl Zone-tailed hawk Common black-hawk Western yellow-billed cuckoo Southwestern willow flycatcher American peregrine falcon Abert's towhee	on Targets Global Rank GU GU GU GU GU GU GU GU GU GU	ESA State
Conservation Site size (hect Taxonomic Group Ecological Sy Amphibian Amphibian Bird	Ursus americanus n Area 39 Blue River/ Eagle C tares): 351,000 (acres): 8 Scientific Name ustem Us	Black bear Total Conservation 667,321 Common Name Apachean Grassland and Savanna Condition Class A Apachean Grassland and Savanna Condition Class B Apachean Grassland and Savanna Condition Class B Apachean Shrubland Chihuahuan Desert Scrub Cienega point Desert Riparian Woodland and Shrubland Desert Wash Interior Chaparral Madrean Encinal Madrean Oak-Pine Woodland Montane Riparian Woodland and Shrubland Pinyon-Juniper Woodland Montane Riparian Woodland and Shrubland Pinyon-Juniper Woodland Sonoran Paloverde-Mixed Cacti Desert Scrub Arizona toad Chiricahua leopard frog Lowland leopard frog Lowland leopard frog Western burrowing owl Zone-tailed hawk Common black-hawk Western yellow-billed cuckoo Southwestern willow flycatcher American peregrine falcon	on Targets Global Rank GU GU GU GU GU GU GU GU GU GU	ESA Statt
Conservation Site size (hect Taxonomic Group Ecological Sy Amphibian Amphibian Bird	Ursus americanus In Area 39 Blue River/ Eagle C tares): 351,000 (acres): 8 Scientific Name //stem //stem Bufo microscaphus microscaphus Rana chiricahuensis Rana pipiens Rana yavapaiensis Athene cunicularia hypugaea Buteo albonotatus Buteo gallus anthracinus Coccyzus americanus occidentalis Empidonax traillii extimus Falco peregrinus anatum Pipilo aberti Strix occidentalis lucida	Black bear Total Conservation 667,321 Common Name Apachean Grassland and Savanna Condition Class A Apachean Grassland and Savanna Condition Class B Apachean Grassland and Savanna Condition Class B Apachean Shrubland Chihuahuan Desert Scrub Cienega point Desert Riparian Woodland and Shrubland Desert Wash Interior Chaparral Madrean Dak-Pine Woodland Montane Riparian Woodland and Shrubland Pinyon-Juniper Woodland Montane Riparian Woodland Moodland Sonoran Paloverde-Mixed Cacti Desert Scrub Arizona toad Chiricahua leopard frog Northern leopard frog Lowland leopard frog Western burrowing owl Zone-tailed hawk Common black-hawk Western yellow-billed cuckoo Southwestern willow flycatcher American peregrine falcon Abert's towhee Mexican spotted owl	on Targets Global Rank GU GU GU GU GU GU GU GU GU GU	ESA Statu LT C LE
Conservation Site size (hect Taxonomic Group	Ursus americanus n Area 39 Blue River/ Eagle C tares): 351,000 (acres): 8 Scientific Name <i>s s s s s s s s s s</i>	Black bear Total Conservations 667,321 Common Name Apachean Grassland and Savanna Condition Class A Apachean Grassland and Savanna Condition Class B Apachean Shrubland Chihuahuan Desert Scrub Cienega point Desert Riparian Woodland and Shrubland Desert Wash Interior Chaparral Madrean Encinal Madrean Oak-Pine Woodland Montane Riparian Woodland and Shrubland Pinyon-Juniper Woodland Montane Riparian Woodland and Shrubland Pinyon-Juniper Woodland Sonoran Paloverde-Mixed Cacti Desert Scrub Arizona toad Chiricahua leopard frog Lowland leopard frog Western burrowing owl Zone-tailed hawk Common black-hawk Western yellow-billed cuckoo Southwestern willow flycatcher American peregrine falcon Abert's towhee Mexican spotted owl Longfin dace	on Targets Global Rank GU GU GU GU GU GU GU GU GU GU	ESA Statu LT C LE
Conservation Site size (hect Taxonomic Group Ecological Sy Amphibian Amphibian Bird	Ursus americanus n Area 39 Blue River/ Eagle C tares): 351,000 (acres): 8 Scientific Name //stem //stem Bufo microscaphus microscaphus Rana chiricahuensis Rana pipiens Rana yavapaiensis Athene cunicularia hypugaea Buteo albonotatus Buteogallus anthracinus Coccyzus americanus occidentalis Empidonax traillii extimus Falco peregrinus anatum Pipilo aberti Strix occidentalis lucida Agosia chrysogaster Catostomus clarki	Black bear Total Conservation 667,321 Common Name Apachean Grassland and Savanna Condition Class A Apachean Grassland and Savanna Condition Class B Apachean Grassland and Savanna Condition Class B Apachean Shrubland Chihuahuan Desert Scrub Cienega point Desert Riparian Woodland and Shrubland Desert Wash Interior Chaparral Madrean Oak-Pine Woodland Montane Riparian Woodland and Shrubland Pinyon-Juniper Woodland Montane Riparian Woodland Shrubland Pinyon-Juniper Woodland Sonoran Paloverde-Mixed Cacti Desert Scrub Arizona toad Chiricahua leopard frog Lowland leopard frog Western burrowing owl Zone-tailed hawk Common black-hawk Western yellow-billed cuckoo Southwestern willow flycatcher American peregrine falcon Abert's towhee Mexican spotted owl Longfin dace Desert sucker	on Targets Global Rank GU GU GU GU GU GU GU GU GU GU	ESA Statu LT C LE

	Meda fulgida	Spikedace	G2	LT
	Rhinichthys osculus	Speckled dace Loach minnow	G5 G2	1 T
	Tiaroga cobitis		GZ	
	Xyrauchen texanus	Razorback sucker	G1	LE
Mammal	Eumops perotis californicus	Greater western mastiff bat	G4	
	Sciurus arizonensis	Arizona tree squirrel	G4	
	Ursus americanus	Black bear	G5	
Reptile	Thamnophis rufipunctatus	Narrow-headed garter snake	G3	
Vascular plant	Conioselinum mexicanum	Mexican hemlock parsley	G2	
	Lupinus lemmonii	Lemmon's lupine	G1	
	Penstemon linarioides ssp maguirei	Maguire's penstemon	G1	
	Penstemon superbus	Superb beardtongue	G2	

Conservation	Area 40 Santa Teresa Mounta	ains	Total Conservation Targets	7
Site size (hecta	ares): 1,500 (acres):	3,707		
Taxonomic	Scientific Name	Common Name	Global	ESA
Group			Rank	Status
Ecological Sys	tem	Apachean Shrubland	GU	
		Interior Chaparral	GU	
		Madrean Encinal	GU	
		Madrean Oak-Pine Woodland	GU	
Bird	Falco peregrinus anatum	American peregrine falcon	G3	
Mammal	Ursus americanus	Black bear	G5	
Vascular plant	Hymenoxys ambigens var ambigens	Pinaleno mountain plummera	G1	

Conservation	Area 4	l Gila M	ountains/ S	Superb Beardtongue Penstemon	Total Conservation Targ	ets 4
Site size (hecta	res):	500	(acres):	1,236		
Taxonomic Group	Scientific	Name		Common Name		oal ESA k Status
Ecological Sys	Ecological System		Apachean Shrubland	GI	J	
				Sonoran Paloverde-Mixed Cacti De	esert Scrub GI	J
Mammal	Sciurus a	rizonensis		Arizona tree squirrel	G4	1
Vascular plant	Penstemo	on superbu	s	Superb beardtongue	Gź	2

Conservati	on Area 42 Blue Cr	eek/ Lemmo	ons Canyon	Total Conservation Targe	ts 7
Site size (he	ectares): 5,000	(acres):	12,355		
Taxonomic	Scientific Name		Common Name	Globa	al ESA
Group				Rank	Status
Ecological S	System		Chihuahuan Desert Scrub	GU	
-	-		Interior Chaparral	GU	
			Madrean Oak-Pine Woodland	GU	
			Pinyon-Juniper Woodland	GU	
Fish	Agosia chrysogaster		Longfin dace	G4	
Fish	Catostomus clarki		Desert sucker	G3	
	Catostomus insignis		Sonora sucker	G3	

Conservation Area	43 Aravai	pa Waters	hed	Total Conservation	Targets	s 41
Site size (hectares):	136,500	(acres):	337,292		-	
Taxonomic Scient Group	ific Name		Common Name		Global Rank	
Ecological System			Apachean Grassland and Savanna Apachean Grassland and Savanna Apachean Grassland and Savanna Apachean Grassland and Savanna Apachean Shrubland Chihuahuan Desert Scrub Cienega point Desert Riparian Woodland and Shr Interior Chaparral Madrean Encinal Madrean Oak-Pine Woodland Montane Mixed-Conifer Forest Montane Riparian Woodland and S	a Condition Class A&B a Condition Class B a Condition Class C rubland		

		Pinyon-Juniper Woodland	GU	
	B	Sonoran Paloverde-Mixed Cacti Desert Scrub	GU	
Amphibian	Rana chiricahuensis	Chiricahua leopard frog	G3	LT
	Rana yavapaiensis	Lowland leopard frog	G4	
Bird	Asturina nitida maxima	Northern gray hawk	G3	
	Buteo albonotatus	Zone-tailed hawk	G4	
	Buteogallus anthracinus	Common black-hawk	G4	
	Callipepla squamata	Scaled quail	G5	_
	Coccyzus americanus occidentalis	Western yellow-billed cuckoo	G3	С
	Falco peregrinus anatum	American peregrine falcon	G3	
Fish	Agosia chrysogaster	Longfin dace	G4	
	Catostomus clarki	Desert sucker	G3	
	Catostomus insignis	Sonora sucker	G3	
	Gila robusta	Roundtail chub	G2	
	Meda fulgida	Spikedace	G2	LT
	Rhinichthys osculus	Speckled dace	G5	
	Tiaroga cobitis	Loach minnow	G2	LT
Insect	Abedus herberti	Giant water bug	GU	
	Cicindela oregona maricopa	Maricopa tiger beetle	G3	
Mammal	Antilocapra americana	Pronghorn	G5	
	Idionycteris phyllotis	Allen's big-eared bat	G3	
	Sigmodon ochrognathus	Yellow-nosed cotton rat	G4	
	Ursus americanus	Black bear	G5	
Vascular plant		Fish Creek fleabane	G1	
	Penstemon discolor	Catalina beardtongue	G2	
	Penstemon superbus	Superb beardtongue	G2	
	Salvia amissa	Aravaipa sage	G2	
	Thelypteris puberula var.	Aravaipa wood fern	G3	
	sonorensis			

Conservation	Area 44 Pinaleñ	o Mountains	Total Conservation	n Targets	s 35
Site size (hecta	ares): 49,500	(acres): 12	2,315		
Taxonomic Group	Scientific Name		Common Name	Global Rank	ESA Status
Ecological Sys	tem		Apachean Grassland and Savanna Condition Class B	GU	
			Apachean Shrubland	GU	
			Chihuahuan Desert Scrub	GU	
			Cienega point	GU	
Ecological Sys	tem		Desert Riparian Woodland and Shrubland	GU	
			Interior Chaparral	GU	
			Madrean Encinal	GU	
			Madrean Oak-Pine Woodland	GU	
			Montane Mixed-Conifer Forest	GU	
			Montane Riparian Woodland and Shrubland	GU	
			Pinyon-Juniper Woodland	GU	
			Playa	GU	
			Sonoran Paloverde-Mixed Cacti Desert Scrub	GU	
			Subalpine Spruce-Fir Forest and Woodland	GU	
Amphibian	Rana yavapaiensis		Lowland leopard frog	G4	
Bird	Accipiter gentilis		Northern goshawk	G5	
	Callipepla squamata		Scaled quail	G5	
	Falco peregrinus ana	atum	American peregrine falcon	G3	
	Strix occidentalis luc	ida	Mexican spotted owl	G3	LT
Fish	Oncorhynchus apaci	he	Apache (Arizona) trout	G3	LT
Insect	Abedus herberti		Giant water bug	GU	
	Eumorsea pinaleno		Pinaleno monkey grasshopper	G2	
Mammal	Tamiasciurus hudso. grahamensis	nicus	Mount Graham red squirrel	G1	LE
	Ursus americanus		Black bear	G5	
Mollusk	Oreohelix grahamen	sis	Pinaleno mountainsnail	G2	
	Sonorella christense	ni	Clark Peak talussnail	G1	
	Sonorella grahamen	sis	Pinaleno talussnail	G1	
	Sonorella imitator		Mimic talussnail	G2	
	Sonorella macropha	llus	Wet Canyon talussnail	G1	С
Reptile	Crotalus pricei		Twin-spotted rattlesnake	G5	
Vascular plant	Erigeron heliographi	s	Pinalenos fleabane	G1	
	Eupatorium bigelovii		Bigelow thoroughwort	G2	
	Hymenoxys ambiger	ns var ambigens	Pinaleno mountain plummera	G1	

		tilla albiflora x orthoneurus		White-flowered cinquefoil Blumer's dock	G2 G3	
Conservation				Total Conservation	Targets	5 7
Site size (hecta		3,500	(acres):	8,649		
Taxonomic	Scient	ific Name		Common Name	Global	-
Group					Rank	Status
Ecological Sys	stem			Apachean Grassland and Savanna Condition Class B Apachean Shrubland	GU GU	
				Interior Chaparral	GU	
				Madrean Encinal	GU	
				Madrean Oak-Pine Woodland	GU	
Mammal		americanus		Black bear	G5	
Vascular plant	Salvia	amissa		Aravaipa sage	G2	
Conservation		-	Canyon/ T	hompson Canyon Total Conservation	Targets	s 2
Site size (hecta	res):	25,500	(acres):	63,011		
Taxonomic	Scient	ific Name		Common Name	Global	ESA
Group					Rank	Status
Ecological Sys	stem			Apachean Grassland and Savanna Condition Class B	GU	
				Chihuahuan Desert Scrub	GU	
Conservation	Area	48 Buehm	an Canyon/	Bingham Cienega Total Conservation	Targets	10
Site size (hecta	res):	24,500	(acres):	60,540		
Taxonomic Group	Scient	ific Name		Common Name	Global Rank	-
Ecological Sys	tem			Apachean Grassland and Savanna Condition Class B	GU	otata
Ecological Cyc				Cienega point	GU	
Ecological Sys	tem			Desert Riparian Woodland and Shrubland	GU	
				Madrean Encinal	GU	
Amphibian	-	yavapaiensis		Lowland leopard frog	G4	
Bird		albonotatus		Zone-tailed hawk	G4	
Fish		gallus anthraci a chrysogaster		Common black-hawk Longfin dace	G4 G4	
Mammal	•	americanus		Black bear	G4 G5	
Vascular plant			ana var recur		G2	LE
	•	40 D C	1 (D:		The second secon	10
Site size (hecta		49 Dos Ca 27,500	(acres):	leño FoothillsTotal Conservation67,953	Targets	s 10
	'	ific Name	(Common Name	Global	FSA
Group	Scient			Common Name	Rank	-
Ecological Sys	tem			Apachean Grassland and Savanna Condition Class B	GU	
				Apachean Shrubland	GU	
				Chihuahuan Desert Scrub	GU	
				Interior Chaparral	GU	
				Madrean Encinal	GU	
Dird	Callin	nlo oguameta		Madrean Oak-Pine Woodland	GU	
Bird Mammal		epla squamata don ochrogna		Scaled quail Yellow-nosed cotton rat	G5 G4	
Mammai	•	americanus	inus	Black bear	G5	
				Broad-leaf ground-cherry	G1	
Vascular plant			Ridge/ Sabir	no Creek Total Conservation	Targete	28
	Area	50 Puech			rargets	0
Vascular plant Conservation Site size (hecta		50 Pusch I 21,000	(acres):	51,891		
Conservation Site size (hecta Taxonomic	ures):		•	51,891 Common Name	Global	-
Conservation Site size (hecta Taxonomic Group	ares): Scient	21,000	•	Common Name	Rank	-
Conservation Site size (hecta Taxonomic	ares): Scient	21,000	•	Common Name Apachean Grassland and Savanna Condition Class B	Rank GU	-
Conservation Site size (hecta Taxonomic Group	ares): Scient	21,000	•	Common Name Apachean Grassland and Savanna Condition Class B Apachean Shrubland	Rank GU GU	-
Conservation Site size (hecta Taxonomic Group	ares): Scient	21,000	•	Common Name Apachean Grassland and Savanna Condition Class B	Rank GU	ESA Status

		Madrean Encinal	GU	
		Montane Mixed-Conifer Forest	GU	
		Montane Riparian Woodland and Shrubland	GU	
		Sonoran Paloverde-Mixed Cacti Desert Scrub	GU	
Amphibian	Rana yavapaiensis	Lowland leopard frog	G4	
Bird	Accipiter gentilis	Northern goshawk	G5	
	Falco peregrinus anatum	American peregrine falcon	G3	
	Strix occidentalis lucida	Mexican spotted owl	G3	LT
Fish	Agosia chrysogaster	Longfin dace	G4	
	Gila intermedia	Gila chub	G2	С
Insect	Abedus herberti	Giant water bug	GU	
	Argia sabino	Sabino Canyon damselfly	G1	
	Calephelis arizonensis	Arizona metalmark	G3	
Mammal	Sciurus arizonensis	Arizona tree squirrel	G4	
	Ursus americanus	Black bear	G5	
Reptile	Cnemidophorus burti	Giant spotted whiptail	G3	
Vascular plant	Agave schottii var treleasei	Trelease agave	G1	
	Allium gooddingii	Goodding onion	G4	
	Hedeoma dentatum	Mock pennyroyal	G3	
	Hermannia pauciflora	Sparseleaf hermannia	G2	
	Notholaena lemmonii	Lemmon cloak fern	G3	
	Penstemon discolor	Catalina beardtongue	G2	
	Thelypteris puberula var. sonorensis	Aravaipa wood fern	G3	

Conservation Area	51 Langfo	rd Mounta	lins	Total Conservation Targets	1
Site size (hectares):	8,500	(acres):	21,004		
Taxonomic Scient Group	ific Name		Common Name	Global Rank	-
Ecological System			Chihuahuan Desert Scrub	GU	

Conservation Area
Site size (hectares):52 Peloncillo Mountains/ Lordsburg Playas and ValleyTotal Conservation Targets773,500(acres):181,619

Taxonomic Group	Scientific Name	Common Name	Global ESA Rank Status
Ecological System		Apachean Grassland and Savanna Condition Class A	GU
		Apachean Grassland and Savanna Condition Class B	GU
		Chihuahuan Desert Scrub	GU
		Playa	GU
Bird	Athene cunicularia hypugaea	Western burrowing owl	G4
Reptile	Phrynosoma cornutum	Texas horned lizard	G4
Vascular plant	Atriplex griffithsii	Griffith saltbush	G2

Conservation Area53 Winchester Mountains/ Allen Flat/ Willcox PlayaTotal Conservation Targets53Site size (hectares):203,500(acres):502,849

Taxonomic Group	Scientific Name	Common Name	Global Rank	I ESA Status
Ecological S	System	Apachean Grassland and Savanna Condition Class A	GU	
Ũ		Apachean Grassland and Savanna Condition Class B	GU	
		Apachean Grassland and Savanna Condition Class C	GU	
		Apachean Grassland and Savanna Condition Class D	GU	
		Apachean Shrubland	GU	
		Chihuahuan Desert Scrub	GU	
		Desert Riparian Woodland and Shrubland	GU	
		Desert Wash	GU	
		Interior Chaparral	GU	
		Madrean Encinal	GU	
		Madrean Oak-Pine Woodland	GU	
		Montane Mixed-Conifer Forest	GU	
		Montane Riparian Woodland and Shrubland	GU	
		Playa	GU	
		Sonoran Paloverde-Mixed Cacti Desert Scrub	GU	
Amphibian	Rana blairi	Plains leopard frog	G5	
•	Rana chiricahuensis	Chiricahua leopard frog	G3	LT

	Rana yavapaiensis	Lowland leopard frog	G4	
Bird	Accipiter gentilis	Northern goshawk	G5	
	Aimophila carpalis	Rufous-winged sparrow	G4	
	Asturina nitida maxima	Northern gray hawk	G3	
	Athene cunicularia hypugaea	Western burrowing owl	G4	
	Buteo albonotatus	Zone-tailed hawk	G4	
	Buteogallus anthracinus	Common black-hawk	G4	
	Callipepla squamata	Scaled quail	G5	
	Coccyzus americanus occidentalis	Western yellow-billed cuckoo	G3	С
	Falco peregrinus anatum	American peregrine falcon	G3	
	Grus canadensis	Sandhill crane	G5	
	Strix occidentalis lucida	Mexican spotted owl	G3	LT
Fish	Agosia chrysogaster	Longfin dace	G4	
	Catostomus clarki	Desert sucker	G3	
	Catostomus insignis	Sonora sucker	G3	
	Gila intermedia	Gila chub	G2	С
	Rhinichthys osculus	Speckled dace	G5	
	Tiaroga cobitis	Loach minnow	G2	LT
Insect	Abedus herberti	Giant water bug	GU	
Mammal	Antilocapra americana	Pronghorn	G5	
	Eumops perotis californicus	Greater western mastiff bat	G4	
	Leptonycteris curasoae	Lesser long-nosed bat	G3	LE
	Myotis velifer	Cave myotis	G5	
	Sciurus arizonensis	Arizona tree squirrel	G4	
	Sigmodon ochrognathus	Yellow-nosed cotton rat	G4	
	Ursus americanus	Black bear	G5	
Reptile	Cnemidophorus burti	Giant spotted whiptail	G3	
	Phrynosoma cornutum	Texas horned lizard	G4	
Vascular plant	Atriplex griffithsii	Griffith saltbush	G2	
	Carex ultra	Arizona giant sedge	G3	
	Echinomastus erectocentrus var	Needle-spined pineapple cactus	G3	
	erectocentrus			
	Hedeoma dentatum	Mock pennyroyal	G3	
	Lupinus lemmonii	Lemmon's lupine	G1	
	Penstemon discolor	Catalina beardtongue	G2	
	Salvia amissa	Aravaipa sage	G2	
	Samolus vagans	Chiricahua mountain brookweed	G2	

Conservation	Area	54 Tanque	Verde Rid	ge Total C	Conservation Targets 18
Site size (hecta	ares):	11,500	(acres):	28,417	
Taxonomic	Scient	tific Name		Common Name	Global ESA
Group					Rank Statu
Ecological Sys	stem			Apachean Shrubland	GU
				Desert Riparian Woodland and Shrubland	GU
				Interior Chaparral	GU
				Madrean Encinal	GU
				Madrean Oak-Pine Woodland	GU
				Montane Mixed-Conifer Forest	GU
				Sonoran Paloverde-Mixed Cacti Desert Scrub	GU
Amphibian		yavapaiensis		Lowland leopard frog	G4
Bird		idium brasilian		Cactus ferruginous pygmy-owl	G3 LE
Mammal		nycteris curasc	ae	Lesser long-nosed bat	G3 LE
		s velifer		Cave myotis	G5
		us arizonensis		Arizona tree squirrel	G4
		americanus		Black bear	G5
Reptile		nidophorus burt		Giant spotted whiptail	G3
Vascular plant		omastus erecto ocentrus	ocentrus var	Needle-spined pineapple cactus	G3
	Grapt	opetalum bartra	amii	Bartram stonecrop	G3
	Hedeo	oma dentatum		Mock pennyroyal	G3
	Nothc	olaena lemmoni	ï	Lemmon cloak fern	G3

Conservation Site size (hecta	Area 55 Comob ares): 7,500		Total Conse 18,533	ervation Targets	s 3
Taxonomic Group Ecological Sys	Scientific Name		Common Name Apachean Shrubland Interior Chaparral Sonoran Paloverde-Mixed Cacti Desert Scrub	Global Rank GU GU GU	
Conservation Site size (hecta			ittle Dragoon Mountains Total Conse 33,359	ervation Targets	5 8
Taxonomic Group Ecological Sys Ecological Sys Bird Vascular plant		centrus var	Common Name Apachean Grassland and Savanna Condition Class Apachean Shrubland Chihuahuan Desert Scrub Desert Riparian Woodland and Shrubland Madrean Encinal Madrean Oak-Pine Woodland Scaled quail Needle-spined pineapple cactus	Global Rank B GU GU GU GU GU G5 G3	
Conservation Site size (hecta	Area 57 Helmet ares): 2.000	Peak (acres):	4.942 Total Conse	ervation Targets	s 6
Taxonomic Group Ecological Sys Bird Mammal Mollusk	Callipepla squamata Macrotus californicus Myotis velifer Sonorella eremita		Common Name Apachean Shrubland Scaled quail California leaf-nosed bat Cave myotis San Xavier talussnail na Pima pineapple cactus	Global Rank GU G5 G4 G5 G1 G2	ESA Status
	on Area 58 Chirica	ahua Moun		vation Targets	s 62
Taxonomic Group Ecological Sys	Rana blairi		Common Name Apachean Grassland and Savanna Condition Class Apachean Shrubland Chihuahuan Desert Scrub Cienega point Interior Chaparral Madrean Encinal Madrean Oak-Pine Woodland Montane Mixed-Conifer Forest Montane Riparian Woodland and Shrubland Pinyon-Juniper Woodland Plains leopard frog Chiricabua Jeopard frog	A GU A&D GU B GU C GU D GU GU GU GU GU GU GU GU GU GU GU GU GU	Statu
Bird	Rana chiricahuensis Accipiter gentilis Buteo albonotatus Callipepla squamata		Chiricahua leopard frog Northern goshawk Zone-tailed hawk Scaled quail	G3 G5 G4 G5	LT C
	Coccyzus americanu Falco peregrinus ana Strix occidentalis luci Trogon elegans	ntum	Western yellow-billed cuckoo American peregrine falcon Mexican spotted owl Elegant trogon	G3 G3 G3 G5	LT

Insect	Abedus herberti	Giant water bug	GU	
	Psephenus arizonensis	Arizona water penny beetle	G2	
Mammal	Idionycteris phyllotis	Allen's big-eared bat	G3	
	Leptonycteris curasoae	Lesser long-nosed bat	G3	LE
	Myotis ciliolabrum	Western small-footed myotis	G5	
	Myotis thysanodes	Fringed myotis	G4	
	Myotis velifer	Cave myotis	G5	
	Myotis volans	Long-legged myotis	G5	
	Nyctinomops macrotis	Big free-tailed bat	G5	
Mammal	Plecotus townsendii pallescens	Pale Townsend's big-eared bat	G4	
	Sciurus nayaritensis chiricahuae	Chiricahua fox squirrel	G1	
	Sorex arizonae	Arizona shrew	G3	
	Ursus americanus	Black bear	G5	
Reptile	Crotalus pricei	Twin-spotted rattlesnake	G5	
	Phrynosoma cornutum	Texas horned lizard	G4	
	Sceloporus slevini	Bunch grass lizard	G4	
	Sceloporus virgatus	Striped plateau lizard	G4	
Vascular plant	Apacheria chiricahuensis	Chiricahua rock flower	G2	
	Arabis tricornuta	Chiricahua rock cress	G1	
	Astragalus cobrensis var maguirei	Coppermine milk-vetch	G2	
	Carex ultra	Arizona giant sedge	G3	
	Draba standleyi	Standley whitlow-grass	G2	
	Erigeron arisolius	Erigeron arisolius	G2	
	Erigeron kuschei	Chiricahua fleabane	G1	
	Gentianella wislizeni	Wislizeni gentian	G2	
	Hedeoma dentatum	Mock pennyroyal	G3	
	Hexalectris warnockii	Texas purple spike	G2	
	Lilium parryi	Lemmon lily	G3	
	Lupinus lemmonii	Lemmon's lupine	G1	
	Perityle cochisensis	Chiricahua rock daisy	G1	
	Polemonium pauciflorum ssp hinckley	viHinckley's ladder	G2	
	Rumex orthoneurus	Blumer's dock	G3	
	Samolus vagans	Chiricahua mountain brookweed	G2	
	Senecio huachucanus	Huachuca groundsel	G2	
	Senecio neomexicanus var toumeyi	Toumey groundsel	G2	
	Stellaria porsildii	Porsild's starwort	G1	

Conservation Site size (hecta		ns Total Conservatio	on Targets	16
Taxonomic Group	Scientific Name	Common Name	Global E Rank S	ESA Status
Ecological Sys	stem	Apachean Grassland and Savanna Condition Class D Chihuahuan Desert Scrub Madrean Encinal Madrean Oak-Pine Woodland	GU GU GU GU	
Amphibian Bird	Rana chiricahuensis Callipepla squamata Falco peregrinus anatum	Chiricahua leopard frog Scaled quail American peregrine falcon		LT
Mammal	Leptonycteris curasoae Myotis thysanodes Plecotus townsendii pallescens Ursus americanus	Lesser long-nosed bat Fringed myotis Pale Townsend's big-eared bat Black bear		LE
Vascular plant		Arizona giant sedge Bartram stonecrop Mock pennyroyal Lemmon's lupine Catalina beardtongue	G3 G3 G3 G1 G2	

Conservation Area	60 Baboqu	uivari Mou	intains	Total Conservation Tar	gets	15
Site size (hectares):	27,500	(acres):	67,953			
Taxonomic Scient Group	ific Name		Comm			ESA Status
Ecological System			Apach	ean Grassland and Savanna Condition Class B	SU	
			Apach	ean Shrubland G	SU	
			Interio	Chaparral G	θU	
			Madre	an Encinal G	SU	

Ecological System		Madrean Oak-Pine Woodland	GU	
		Sonoran Paloverde-Mixed Cacti Desert Scrub	GU	
Bird	Glaucidium brasilianum cactorum	Cactus ferruginous pygmy-owl	G3	LE
Mammal	Panthera onca	Jaguar	G3	LE
Vascular plant	Abutilon thurberi	Thurber indian mallow	G2	
	Amsonia kearneyana	Kearney's blue star	G1	LE
	Dalea tentaculoides	Gentry indigo bush	G1	
	Graptopetalum bartramii	Bartram stonecrop	G3	
	Hedeoma dentatum	Mock pennyroyal	G3	
	Hexalectris revoluta	Chisos coral-root	G1	
	Metastelma mexicanum	Wiggins milkweed vine	G3	

Conservation	Area 61 Sier	rita Mountains/	Black Hills	Total Conservation	Targets	s 9
Site size (hecta	ares): 20,500) (acres):	50,656			
Taxonomic Group	Scientific Name		Common Name		Global Rank	ESA Status
Ecological Sys	tem		Apachean Grassland and Sava Apachean Grassland and Sava Apachean Shrubland Desert Riparian Woodland and Madrean Encinal	anna Condition Class B	GU GU GU GU GU	
Amphibian Bird	Rana chiricahue Callipepla squan	nata	Chiricahua leopard frog Scaled quail		G3 G5	LT
Vascular plant		ilianum cactorum neeri var robustispir	Cactus ferruginous pygmy-owl a Pima pineapple cactus		G3 G2	LE LE

Conservation	Area 62 San Pedro River/ Mu	ale Mountains Total Conservation	Total Conservation Target	
Site size (hecta	ares): 44,500 (acres): 10	99,960		
Taxonomic Group	Scientific Name	Common Name	Global Rank	-
Ecological Sys	stem	Apachean Grassland and Savanna Condition Class B	GU	
0,		Apachean Shrubland	GU	
		Chihuahuan Desert Scrub	GU	
		Cienega point	GU	
		Desert Riparian Woodland and Shrubland	GU	
		Playa	GU	
Amphibian	Rana chiricahuensis	Chiricahua leopard frog	G3	LT
	Rana yavapaiensis	Lowland leopard frog	G4	
Bird	Aimophila botterii	Botteri's sparrow	G4	
	Ammodramus bairdii	Baird's sparrow	G4	
	Asturina nitida maxima	Northern gray hawk	G3	
	Callipepla squamata	Scaled quail	G5	
	Chloroceryle americana	Green kingfisher	G5	
	Coccyzus americanus occidentalis	Western yellow-billed cuckoo	G3	С
	Empidonax traillii extimus	Southwestern willow flycatcher	G2	LE
Fish	Agosia chrysogaster	Longfin dace	G4	
	Catostomus clarki	Desert sucker	G3	
Mammal	Leptonycteris curasoae	Lesser long-nosed bat	G3	LE
	Myotis velifer	Cave myotis	G5	
Reptile	Phrynosoma cornutum	Texas horned lizard	G4	
	Thamnophis eques megalops	Mexican garter snake	G3	
Vascular plant	Asplenium dalhousiae	Asplenium dalhousiae	G3	
	Gentianella wislizeni	Wislizeni gentian	G2	
	Graptopetalum bartramii	Bartram stonecrop	G3	
	Lilaeopsis schaffneriana var recurva	Huachuca water umbel	G2	LE

Conservation Area	63 Altar V	alley		Total Conservation	n Targets	s 28
Site size (hectares):	56,500	(acres):	139,612			
Taxonomic Scient Group	ific Name		Common	Name	Global Rank	-
Ecological System			Apachear Apachear	a Grassland and Savanna Condition Class A&B a Grassland and Savanna Condition Class B a Grassland and Savanna Condition Class C a Shrubland point	GU GU GU GU GU	

		Cienega polygon	GU	
		Desert Riparian Woodland and Shrubland	GU	
		Interior Chaparral	GU	
		Madrean Encinal	GU	
		Sonoran Paloverde-Mixed Cacti Desert Scrub	GU	
Amphibian	Rana chiricahuensis	Chiricahua leopard frog	G3	LT
Bird	Aimophila botterii	Botteri's sparrow	G4	
	Ammodramus bairdii	Baird's sparrow	G4	
	Asturina nitida maxima	Northern gray hawk	G3	
	Callipepla squamata	Scaled quail	G5	
	Chloroceryle americana	Green kingfisher	G5	
	Coccyzus americanus occidentalis	Western yellow-billed cuckoo	G3	С
	Colinus virginianus ridgwayi	Masked bobwhite	G1	LE
	Glaucidium brasilianum cactorum	Cactus ferruginous pygmy-owl	G3	LE
Mammal	Antilocapra americana	Pronghorn	G5	
	Macrotus californicus	California leaf-nosed bat	G4	
	Myotis velifer	Cave myotis	G5	
	Plecotus townsendii pallescens	Pale Townsend's big-eared bat	G4	
	Sigmodon ochrognathus	Yellow-nosed cotton rat	G4	
Reptile	Thamnophis eques megalops	Mexican garter snake	G3	
Vascular plant	Agave parviflora ssp parviflora	Santa Cruz striped agave	G3	
	Coryphantha scheeri var robustispina	Pima pineapple cactus	G2	LE
	Heterotheca rutteri	Huachuca golden aster	G2	

Conservatio	on Area 64 Big Hatchet	Iountains	Total Conservation Targets 6
Site size (hec	etares): 10,500 (acr): 25,946	
Taxonomic Group	Scientific Name	Common Name	Global ESA Rank Status
Ecological Sy	ystem	Chihuahuan Desert Scrub	GU
		Interior Chaparral	GU
		Madrean Encinal	GU
		Madrean Oak-Pine Woodland	GU
Mollusk	Ashmunella hebardi	Hacheta Grande woodlandsnail	G1
	Radiocentrum hachetana	Hacheta mountainsnail	G1

Conservatio Site size (hec	n Area 65 Atascosa/ Pajarito M tares): 107,000 (acres): 26	IountainsTotal Conservation4,397	n Targets	5 53
Taxonomic Group	Scientific Name	Common Name	Global Rank	ESA Status
Ecological Sy	/stem	Apachean Grassland and Savanna Condition Class A&B	GU	
		Apachean Grassland and Savanna Condition Class B	GU	
		Apachean Shrubland	GU	
		Cienega point	GU	
		Desert Riparian Woodland and Shrubland	GU	
		Madrean Encinal	GU	
		Montane Riparian Woodland and Shrubland	GU	
		Sonoran Paloverde-Mixed Cacti Desert Scrub	GU	
Amphibian	Eleutherodactylus augusti	Western barking frog	G3	
Amphibian	Gastrophryne olivacea	Great Plains narrowmouth toad	G5	
	Rana chiricahuensis	Chiricahua leopard frog	G3	LT
5	Rana yavapaiensis	Lowland leopard frog	G4	
Bird	Aimophila botterii	Botteri's sparrow	G4	
	Aimophila carpalis	Rufous-winged sparrow	G4	
	Asturina nitida maxima	Northern gray hawk	G3	
	Buteo albonotatus	Zone-tailed hawk	G4	~
	Coccyzus americanus occidentalis	Western yellow-billed cuckoo	G3	C
	Empidonax traillii extimus	Southwestern willow flycatcher	G2	LE
	Falco peregrinus anatum	American peregrine falcon	G3	
	Glaucidium brasilianum cactorum	Cactus ferruginous pygmy-owl	G3	LE I T
	Strix occidentalis lucida	Mexican spotted owl	G3	LI
Fish	Trogon elegans	Elegant trogon	G5 G4	
FISH	Agosia chrysogaster	Longfin dace Sonora sucker	G4 G3	
	Catostomus insignis Gila ditaenia		G3 G2	LT
		Sonora chub	G2 G3	LI
Insect	Poeciliopsis occidentalis Abedus herberti	Gila topminnow Giant water bug	GU	LE

	Calephelis arizonensis	Arizona metalmark	G3	
Mammal	Antilocapra americana	Pronghorn	G5	
	Myotis velifer	Cave myotis	G5	
	Panthera onca	Jaguar	G3	LE
	Plecotus townsendii pallescens	Pale Townsend's big-eared bat	G4	
	Sigmodon ochrognathus	Yellow-nosed cotton rat	G4	
	Ursus americanus	Black bear	G5	
Reptile	Cnemidophorus burti	Giant spotted whiptail	G3	
	Eumeces callicephalus	Mountain skink	G5	
Vascular plant		Maguey	G3	
	Agave parviflora ssp parviflora	Santa Cruz striped agave	G3	
	Amsonia grandiflora	Large-flowered blue star	G2	
	Carex ultra	Arizona giant sedge	G3	
	Choisya mollis	Santa Cruz star leaf	G2	
	Coryphantha scheeri var robustispina	Pima pineapple cactus	G2	LE
	Dalea tentaculoides	Gentry indigo bush	G1	
	Erigeron arisolius	Erigeron arisolius	G2	
	Graptopetalum bartramii	Bartram stonecrop	G3	
	Hedeoma dentatum	Mock pennyroyal	G3	
	Macroptilium supinum	Supine bean	G2	
	Metastelma mexicanum	Wiggins milkweed vine	G3	
	Notholaena lemmonii	Lemmon cloak fern	G3	
	Pectis imberbis	Beardless chinch weed	G3	
	Penstemon discolor	Catalina beardtongue	G2	
	Penstemon superbus	Superb beardtongue	G2	
	Physalis latiphysa	Broad-leaf ground-cherry	G1	

Conservatio	on Area 66 Huachuca Mountain	s Grassland Valley Complex Total Conservation	n Targets	s 119
Site size (hec	etares): 569,000 (acres): 1,40)5,999		
Taxonomic Group	Scientific Name	Common Name	Global Rank	ESA Status
Ecological S	ystem	Apachean Grassland and Savanna Condition Class A	GU	
		Apachean Grassland and Savanna Condition Class A&B	GU	
		Apachean Grassland and Savanna Condition Class B	GU	
		Apachean Grassland and Savanna Condition Class C	GU	
		Apachean Grassland and Savanna Condition Class D	GU	
		Apachean Shrubland	GU	
		Chihuahuan Desert Scrub	GU	
		Cienega point	GU	
Ecological S	ystem	Cienega polygon	GU	
		Desert Riparian Woodland and Shrubland	GU	
		Desert Wash	GU	
		Interior Chaparral	GU	
		Madrean Encinal	GU	
		Madrean Oak-Pine Woodland	GU	
		Montane Mixed-Conifer Forest	GU	
		Montane Riparian Woodland and Shrubland	GU	
		Pinyon-Juniper Woodland	GU	
		Sonoran Paloverde-Mixed Cacti Desert Scrub	GU	
Amphibian	Ambystoma tigrinum stebbinsi	Sonoran tiger salamander	G1	LE
	Eleutherodactylus augusti	Western barking frog	G3	
	Hyla eximia	Mountain treefrog	G4	
	Rana chiricahuensis	Chiricahua leopard frog	G3	LT
	Rana pipiens	Northern leopard frog	G5	
	Rana subaquavocalis	Ramsey Canyon leopard frog	G1	
	Rana yavapaiensis	Lowland leopard frog	G4	
Bird	Accipiter gentilis	Northern goshawk	G5	
	Aimophila botterii	Botteri's sparrow	G4	
	Ammodramus bairdii	Baird's sparrow	G4	
	Asturina nitida maxima	Northern gray hawk	G3	
	Athene cunicularia hypugaea	Western burrowing owl	G4	
	Buteo albonotatus	Zone-tailed hawk	G4	
	Buteogallus anthracinus	Common black-hawk	G4	
	Callipepla squamata	Scaled quail	G5	
	Ceryle alcyon	Belted kingfisher	G5	
	Chloroceryle americana	Green kingfisher	G5	<u> </u>
	Coccyzus americanus occidentalis	Western yellow-billed cuckoo	G3 G4	С
	Cyrtonyx montezumae	Montezuma quail	64	

	Empidonax traillii extimus	Southwestern willow flycatcher	G2	LE
	Falco femoralis septentrionalis	Northern aplomado falcon	G2	LE
	Falco peregrinus anatum	American peregrine falcon	G3	
	Glaucidium brasilianum cactorum	Cactus ferruginous pygmy-owl	G3 G4	LE LT
	Haliaeetus leucocephalus Pipilo aberti	Bald eagle Abert's towhee	G4 G3	LI
	Strix occidentalis lucida	Mexican spotted owl	G3	LT
	Trogon elegans	Elegant trogon	G5	
Crustacean	Stygobromus arizonensis	Arizona cave amphipod	G2	
Fish	Agosia chrysogaster	Longfin dace	G4	
	Catostomus clarki	Desert sucker Sonora sucker	G3 G3	
	Catostomus insignis Catostomus wigginsii	Matalote opata	G3	
	Cyprinodon macularius	Desert pupfish	G1	LE
	Gila intermedia	Gila chub	G2	С
	Poeciliopsis occidentalis	Gila topminnow	G3	LE
	Rhinichthys osculus	Speckled dace	G5	
Insect	Abedus herberti	Giant water bug	GU	
	Agathymus evansi	Huachuca giant-skipper Arizona metalmark	G2 G3	
	Calephelis arizonensis Heterelmis stephani	Stephan's heterelmis riffle beetle	G2	С
Mammal	Antilocapra americana	Pronghorn	G5	0
	Cynomys Iudovicianus	Black-tailed prairie dog	G4	С
	Leptonycteris curasoae	Lesser long-nosed bat	G3	LE
	Macrotus californicus	California leaf-nosed bat	G4	
	Myotis ciliolabrum	Western small-footed myotis	G5	
	Myotis thysanodes	Fringed myotis	G4	
Mammal	Myotis velifer Panthera onca	Cave myotis Jaquar	G5 G3	LE
Martina	Plecotus townsendii pallescens	Pale Townsend's big-eared bat	G4	
	Sciurus arizonensis	Arizona tree squirrel	G4	
	Sigmodon ochrognathus	Yellow-nosed cotton rat	G4	
	Sorex arizonae	Arizona shrew	G3	
	Ursus americanus	Black bear	G5	•
Mollusk	Pyrgulopsis thompsoni	Huachuca springsnail	G2	С
Reptile	Cnemidophorus burti Cnemidophorus opatae	Giant spotted whiptail Huico de oputo	G3 G1	
	Crotalus pricei	Twin-spotted rattlesnake	G5	
	Crotalus willardi willardi	Arizona ridgenose rattlesnake	G3	
	Eumeces callicephalus	Mountain skink	G5	
	Phrynosoma cornutum	Texas horned lizard	G4	
	Sceloporus slevini	Bunch grass lizard	G4	
	Terrapene ornata luteola	Desert box turtle	G4	
Vacaular plant	Thamnophis eques megalops	Mexican garter snake	G3 G3	
vasculai plant	Agave parviflora ssp parviflora Amoreuxia gonzalezii	Santa Cruz striped agave Saiya	G3 G1	
	Amsonia grandiflora	Large-flowered blue star	G2	
	Arabis tricornuta	Chiricahua rock cress	G1	
	Asclepias uncialis	Greene milkweed	G3	
	Aster potosinus	Lemmon's aster	G2	
	Astragalus hypoxylus	Huachuca milk-vetch	G1	
	Browallia eludens	Elusive new browallia species	G2 G3	
	Carex ultra Coryphantha scheeri var robustispina	Arizona giant sedge Pima pineapple cactus	G3 G2	LE
	Dryopteris patula var rossii	Mexican shield fern	G1	
	Echinomastus erectocentrus var	Needle-spined pineapple cactus	G3	
	erectocentrus		<u></u>	
	Erigeron arisolius Erigoron Iommonii	Erigeron arisolius	G2 G1	С
	Erigeron lemmonii Erigeron pringlei	Lemmon fleabane Pringle's fleabane	G2	U
	Euphorbia macropus	Woodland spurge	G2 G4	
	Graptopetalum bartramii	Bartram stonecrop	G3	
	Hedeoma dentatum	Mock pennyroyal	G3	
	Heterotheca rutteri	Huachuca golden aster	G2	
	Hexalectris revoluta	Chisos coral-root	G1	
	Hexalectris warnockii Hiorocium pringloi	Texas purple spike	G2 G2	
	Hieracium pringlei Hieracium rusbyi	Pringle hawkweed Rusby hawkweed	G2 G2	
	Lilaeopsis schaffneriana var recurva	Huachuca water umbel	G2	LE

Lilium parryi	Lemmon lily	G3	
Lupinus huachucanus	Huachuca mountain lupine	G2	
Macroptilium supinum	Supine bean	G2	
Metastelma mexicanum	Wiggins milkweed vine	G3	
Muhlenbergia dubioides	Box Canyon muhly	G1	
Pectis imberbis	Beardless chinch weed	G3	
Penstemon superbus	Superb beardtongue	G2	
Psilactis gentryi	Mexican bare-ray-aster	G2	
Rumex orthoneurus	Blumer's dock	G3	
Samolus vagans	Chiricahua mountain brookweed	G2	
Senecio huachucanus	Huachuca groundsel	G2	
Spiranthes delitescens	Madrean ladies'-tresses	G1	LE
Talinum humile	Pinos Altos flame flower	G2	
Talinum marginatum	Tepic flame flower	G2	

Site size (hec	n Area 67 Sierra San Luis/ Pele tares): 757,500 (acres): 1,87		1 Targets	s 71
Taxonomic	Scientific Name	Common Name	Global	-
Group			Rank	Statu
Ecological Sy	/stem	Apachean Grassland and Savanna Condition Class A	GU	
		Apachean Grassland and Savanna Condition Class A&B	GU	
		Apachean Grassland and Savanna Condition Class B	GU	
		Apachean Grassland and Savanna Condition Class C	GU	
		Apachean Grassland and Savanna Condition Class D	GU	
		Apachean Shrubland	GU	
		Chihuahuan Desert Scrub	GU	
		Cienega point	GU	
		Desert Riparian Woodland and Shrubland	GU	
		Interior Chaparral	GU	
		Madrean Encinal	GU	
		Madrean Oak-Pine Woodland	GU	
		Montane Riparian Woodland and Shrubland	GU	
		Playa	GU	
		Ponderosa Pine Forest and Woodland	GU	
Amphibian	Rana blairi	Plains leopard frog	G5	
p.i.i.o.i.a.i	Rana chiricahuensis	Chiricahua leopard frog	G3	LT
	Rana yavapaiensis	Lowland leopard frog	G4	
Bird	Accipiter gentilis	Northern goshawk	G5	
Sind	Aimophila botterii	Botteri's sparrow	G4	
	Ammodramus bairdii	Baird's sparrow	G4	
	Asturina nitida maxima	Northern gray hawk	G3	
	Buteo albonotatus	Zone-tailed hawk	G4	
	Buteogallus anthracinus	Common black-hawk	G4	
	Callipepla squamata	Scaled quail	G5	
	Ceryle alcyon	Belted kingfisher	G5	
	Chloroceryle americana	Green kingfisher	G5	
	Coccyzus americanus occidentalis	Western yellow-billed cuckoo	G3	С
	Falco femoralis septentrionalis	Northern aplomado falcon	G2	LE
	Haliaeetus leucocephalus	Bald eagle	G4	LT
	Pipilo aberti	Abert's towhee	G4 G3	L1
	Strix occidentalis lucida	Mexican spotted owl	G3	LT
	Trogon elegans	Elegant trogon	G5	LI
Fish	5 5	Longfin dace	G5 G4	
-1511	Agosia chrysogaster	Mexican stoneroller	G4 G3	
	Campostoma ornatum		G3 G4	
	Catostomus bernardini	Yaqui sucker	-	1 T
	Cyprinella formosa	Beautiful shiner	G2 G2	LT C
	Gila intermedia	Gila chub	G2 G1	LE
	Gila purpurea	Yaqui chub Dava dail abub	-	LE
	Gila robusta	Roundtail chub	G2	. –
	Ictalurus pricei	Yaqui catfish	G2	LT
Vommel	Poeciliopsis occidentalis	Yaqui topminnow	G3	LE
Mammal	Antilocapra americana	Pronghorn Black tailed project dec	G5	~
	Cynomys Iudovicianus	Black-tailed prairie dog	G4	С
	Leptonycteris curasoae	Lesser long-nosed bat	G3	LE
	Lepus callotis	White-sided jack rabbit	G3	
	Myotis velifer	Cave myotis	G5	. –
	Panthera onca	Jaguar	G3	LE
	Sigmodon ochrognathus	Yellow-nosed cotton rat	G4	

		Sorex arizonae	Arizona shrew	G3	
		Thomomys umbrinus	Southern pocket gopher	G5	
		Ursus americanus	Black bear	G5	
Ν	lollusk	Ashmunella animasensis	Animas Peak woodlandsnail	G1	
		Pyrgulopsis bernardina	San Bernardino springsnail	G1	
		Sonorella animasensis	Animas talussnail	G1	
R	eptile	Crotalus willardi obscurus	New Mexico ridgenose rattlesnake	G1	LT
		Phrynosoma cornutum	Texas horned lizard	G4	
		Sceloporus slevini	Bunch grass lizard	G4	
		Sceloporus virgatus	Striped plateau lizard	G4	
		Sistrurus catenatus edwardsii	Desert massasauga	G3	
		Terrapene ornata luteola	Desert box turtle	G4	
		Thamnophis eques megalops	Mexican garter snake	G3	
V	ascular plant	Astragalus cobrensis var maguirei	Coppermine milk-vetch	G2	
		Carex ultra	Arizona giant sedge	G3	
		Cleome multicaulis	Playa spider plant	G2	
		Coryphantha robbinsorum	Cochise pincushion cactus	G1	LT
		Hymenoxys ambigens var ambigens	Pinaleno mountain plummera	G1	
		Lilaeopsis schaffneriana var recurva	Huachuca water umbel	G2	LE
		Penstemon superbus	Superb beardtongue	G2	
		Physalis latiphysa	Broad-leaf ground-cherry	G1	
		Vauquelinia californica ssp pauciflora	Limestone Arizona rosewood	G3	

 Conservation Area
 68 Patagonia Mountains
 Total Conservation Targets
 12

 Site size (hectares):
 5,500 (acres):
 13,591
 12

 Taxonomic
 Scientific Name
 Common Name
 Global ESA

Taxonomic Group	Scientific Name	Common Name	Rank Status	
Ecological Sys	stem	Madrean Encinal	GU	
Bird	Accipiter gentilis	Northern goshawk	G5	
	Buteo albonotatus	Zone-tailed hawk	G4	
	Falco peregrinus anatum	American peregrine falcon	G3	
	Strix occidentalis lucida	Mexican spotted owl	G3 LT	
Mammal	Sciurus arizonensis	Arizona tree squirrel	G4	
	Sigmodon ochrognathus	Yellow-nosed cotton rat	G4	
	Ursus americanus	Black bear	G5	
Reptile	Crotalus willardi willardi	Arizona ridgenose rattlesnake	G3	
Vascular plant	Astragalus hypoxylus	Huachuca milk-vetch	G1	
	Euphorbia macropus	Woodland spurge	G4	
	Pectis imberbis	Beardless chinch weed	G3	

Conservation	n Area 6	9 El Fres	nal Arroyo	Total Conse	ervation Targets	3
Site size (hecta	ares):	4,000	(acres):	9,884		
Taxonomic Group	Scientific	: Name		Common Name	Global I Rank	
Ecological Sys	stem			Apachean Shrubland	GU	
Bird	Callipepl	a squamata		Sonoran Paloverde-Mixed Cacti Desert Scrub Scaled quail	GU G5	

Conservation	on Area 70 Arroyo la Ciene	ega Total	Conservation Targets 7
Site size (he	ectares): 2,000 (acres):	4,942	
Taxonomic	Scientific Name	Common Name	Global ESA
Group			Rank Status
Ecological S	System	Apachean Shrubland	GU
-		Cienega point	GU
		Madrean Encinal	GU
		Sonoran Paloverde-Mixed Cacti Desert Scrut	b GU
Bird	Asturina nitida maxima	Northern gray hawk	G3
	Ceryle alcyon	Belted kingfisher	G5
	Cyrtonyx montezumae	Montezuma quail	G4

Conservation		71 Sierra		rra I	Pinito	Total Conservation	Targets	19
Site size (hect	ares):	45,500	(acres):	112,	431			
Taxonomic Group	Scient	ific Name		(Common Name		Global Rank	
Ecological Sys	etom				Apachean Shrubland		GU	Jiaiu
	Stern				Cienega point		GU	
					Madrean Encinal		GU	
					Madrean Oak-Pine Woodland		GU	
					Pinyon-Juniper Woodland		GU	
					Sonoran Paloverde-Mixed Cacti Dese	rt Scrub	GU	
Amphibian	Ambys	stoma rosaceu	ım	:	Salamandra		GU	
	Rana	pipiens		I	Northern leopard frog		G5	
	Rana	tarahumarae			Tarahumara frog		G3	
Bird	Aimop	hila carpalis			Rufous-winged sparrow		G4	
		na nitida maxin	na		Northern gray hawk		G3	
		albonotatus			Zone-tailed hawk		G4	
		gallus anthraci			Common black-hawk		G4	
		ceryle america			Green kingfisher		G5	•
		zus americanu			Western yellow-billed cuckoo		G3	С
	-	yx montezuma			Montezuma quail		G4	
		ccidentalis luc	ida		Mexican spotted owl		G3	LT
Pontilo		n elegans	magalana		Elegant trogon Mexican garter snake		G5 G3	
Reptile	Indini	nophis eques r	negalops	1	Mexicall galler shake		63	
Conservation	n Area	72 Sierra	Cibuta/ Pun	nta d	le Agua	Total Conservation	Targets	2
Site size (hect	ares):	7,000	(acres):	17,	297			
Taxonomic Group	Scient	ific Name		(Common Name		Global Rank	-
Ecological Sy	stem				Apachean Shrubland		GU	
							GU	
				I	Madrean Encinal		00	
<u> </u>	•					T (1 C)		0
Conservation				Arro	oyo los Azules Grassland	Total Conservation		9
Site size (hect	ares):	37,000	los Azules/ A (acres):	Arro 91,	byo los Azules Grassland 427	Total Conservation	Targets	
	ares):			Arro 91,	oyo los Azules Grassland	Total Conservation		ESA
Site size (hect Taxonomic Group	ares): Scient	37,000		Arro 91,	byo los Azules Grassland 427 Common Name		Targets Global	ESA
Site size (hect Taxonomic	ares): Scient	37,000		Arro 91,	byo los Azules Grassland 427 Common Name Apachean Grassland and Savanna Co		Targets Global Rank	ESA
Site size (hect Taxonomic Group	ares): Scient	37,000		Arro 91,	byo los Azules Grassland 427 Common Name		Targets Global Rank GU	ESA
Site size (hect Taxonomic Group	ares): Scient	37,000		Arro 91,	byo los Azules Grassland 427 Common Name Apachean Grassland and Savanna Co Apachean Shrubland		Targets Global Rank GU GU	ESA
Site size (hect Taxonomic Group	ares): Scient	37,000		Arro 91,	byo los Azules Grassland 427 Common Name Apachean Grassland and Savanna Co Apachean Shrubland Chihuahuan Desert Scrub		Targets Global Rank GU GU GU	ESA
Site size (hect Taxonomic Group	ares): Scient	37,000		Arro 91,	byo los Azules Grassland 427 Common Name Apachean Grassland and Savanna Co Apachean Shrubland Chihuahuan Desert Scrub Madrean Encinal		Global Rank GU GU GU GU GU	ESA
Site size (hect Taxonomic Group	ares): Scient	37,000	(acres):	Arro 91,	byo los Azules Grassland 427 Common Name Apachean Grassland and Savanna Co Apachean Shrubland Chihuahuan Desert Scrub Madrean Encinal Madrean Oak-Pine Woodland		Global Rank GU GU GU GU GU GU	ESA
Site size (hect Taxonomic Group Ecological Sy	ares): Scient stem Athene	37,000 ific Name	(acres):	Arro 91,	byo los Azules Grassland 427 Common Name Apachean Grassland and Savanna Co Apachean Shrubland Chihuahuan Desert Scrub Madrean Encinal Madrean Oak-Pine Woodland Playa		Targets Global Rank GU GU GU GU GU GU	ESA
Site size (hect Taxonomic Group Ecological Sy Bird	ares): Scient stem Athene Empid	37,000 ific Name e cunicularia h	(acres): ypugaea timus	Arro 91,	byo los Azules Grassland 427 Common Name Apachean Grassland and Savanna Co Apachean Shrubland Chihuahuan Desert Scrub Madrean Encinal Madrean Oak-Pine Woodland Playa Western burrowing owl		Global Rank GU GU GU GU GU GU GU GU GU G2	ESA Status
Site size (hect Taxonomic Group Ecological Sy Bird Mammal	ares): Scienti stem Athene Empid Cynon	37,000 ific Name e cunicularia h onax traillii ext nys ludoviciant	(acres): ypugaea timus us	Arro 91,	byo los Azules Grassland 427 Common Name Apachean Grassland and Savanna Co Apachean Shrubland Chihuahuan Desert Scrub Madrean Encinal Madrean Oak-Pine Woodland Playa Western burrowing owl Southwestern willow flycatcher Black-tailed prairie dog	ondition Class A	Targets Global Rank GU GU GU GU GU GU G4 G2 G4	ESA Status LE C
Site size (hect Taxonomic Group Ecological Sy Bird Mammal Conservation	ares): Scienti stem Athene Empid Cynon	37,000 ific Name e cunicularia h onax traillii exi nys ludoviciant 74 Cañon	(acres): ypugaea timus us el Pulpito	Arr cc 91,	byo los Azules Grassland 427 Common Name Apachean Grassland and Savanna Co Apachean Shrubland Chihuahuan Desert Scrub Madrean Encinal Madrean Oak-Pine Woodland Playa Western burrowing owl Southwestern willow flycatcher Black-tailed prairie dog		Targets Global Rank GU GU GU GU GU GU G4 G2 G4	ESA Status LE C
Site size (hect Taxonomic Group Ecological Sy Bird Mammal	ares): Scienti stem Athene Empid Cynon n Area ares):	37,000 ific Name e cunicularia h onax traillii ext nys ludoviciant	(acres): ypugaea timus us	Arro 91,, , ,	byo los Azules Grassland 427 Common Name Apachean Grassland and Savanna Co Apachean Shrubland Chihuahuan Desert Scrub Madrean Encinal Madrean Oak-Pine Woodland Playa Western burrowing owl Southwestern willow flycatcher Black-tailed prairie dog	ondition Class A	Targets Global Rank GU GU GU GU GU GU G4 G2 G4	LE C 5
Site size (hect Taxonomic Group Ecological Sy Bird Mammal Conservation Site size (hect	ares): Scienti stem Athene Empid Cynon n Area ares):	37,000 ific Name e cunicularia h onax traillii exi nys ludoviciand 74 Cañon 5,500	(acres): ypugaea timus us el Pulpito	Arro 91,, , ,	byo los Azules Grassland 427 Common Name Apachean Grassland and Savanna Co Apachean Shrubland Chihuahuan Desert Scrub Madrean Encinal Madrean Oak-Pine Woodland Playa Western burrowing owl Southwestern willow flycatcher Black-tailed prairie dog	ondition Class A	Targets Global Rank GU GU GU GU GU GU G4 G2 G4 Targets Global	LE C 5
Site size (hect Taxonomic Group Ecological Sy Bird Mammal Conservation Site size (hect Taxonomic Group	ares): Scienti stem Athene Empid Cynon n Area ares): Scienti	37,000 ific Name e cunicularia h onax traillii exi nys ludoviciand 74 Cañon 5,500	(acres): ypugaea timus us el Pulpito	Arro 91, 13,,	byo los Azules Grassland 427 Common Name Apachean Grassland and Savanna Co Apachean Shrubland Chihuahuan Desert Scrub Madrean Oak-Pine Woodland Playa Western burrowing owl Southwestern willow flycatcher Black-tailed prairie dog 591 Common Name	ondition Class A	Targets Global Rank GU GU GU GU GU GU G4 G2 G4 Targets Global	ESA Status
Site size (hect Taxonomic Group Ecological Sy Bird Mammal Conservation Site size (hect Taxonomic	ares): Scienti stem Athene Empid Cynon n Area ares): Scienti	37,000 ific Name e cunicularia h onax traillii exi nys ludoviciand 74 Cañon 5,500	(acres): ypugaea timus us el Pulpito	Arro 91, 91, 91, 91, 91, 91, 91, 91, 91, 91,	byo los Azules Grassland 427 Common Name Apachean Grassland and Savanna Co Apachean Shrubland Chihuahuan Desert Scrub Madrean Encinal Madrean Oak-Pine Woodland Playa Western burrowing owl Southwestern willow flycatcher Black-tailed prairie dog	ondition Class A	Targets Global Rank GU GU GU GU GU GU G4 G2 G4 Targets Global Rank	ESA Status
Site size (hect Taxonomic Group Ecological Sy Bird Mammal Conservation Site size (hect Taxonomic Group	ares): Scienti stem Athene Empid Cynon n Area ares): Scienti stem	37,000 ific Name e cunicularia h onax traillii exi nys ludoviciand 74 Cañon 5,500	(acres): ypugaea timus us el Pulpito	Arro 91,	byo los Azules Grassland 427 Common Name Apachean Grassland and Savanna Co Apachean Shrubland Chihuahuan Desert Scrub Madrean Oak-Pine Woodland Playa Western burrowing owl Southwestern willow flycatcher Black-tailed prairie dog 591 Common Name Apachean Shrubland	ondition Class A	Targets Global Rank GU GU GU GU GU GU G4 G2 G4 Targets Global Rank GU	ESA Status
Site size (hect Taxonomic Group Ecological Sy Bird Mammal Conservation Site size (hect Taxonomic Group Ecological Sy	ares): Scienti stem Athene Empid Cynon n Area ares): Scienti stem Rana a Buteog	37,000 ific Name e cunicularia h onax traillii exi nys ludovicianu 74 Cañon 5,500 ific Name tarahumarae gallus anthraci	(acres): ypugaea timus us el Pulpito (acres): inus	Arro 91, 13, 13,	byo los Azules Grassland 427 Common Name Apachean Grassland and Savanna Co Apachean Shrubland Chihuahuan Desert Scrub Madrean Encinal Madrean Oak-Pine Woodland Playa Western burrowing owl Southwestern willow flycatcher Black-tailed prairie dog 591 Common Name Apachean Shrubland Madrean Encinal Tarahumara frog Common black-hawk	ondition Class A	Targets Global Rank GU GU GU GU GU GU G4 G2 G4 Targets Global Rank GU GU G3 G4	ESA Status
Site size (hect Taxonomic Group Ecological Sy Bird Mammal Conservation Site size (hect Taxonomic Group Ecological Sy Amphibian	ares): Scienti stem Athene Empid Cynon n Area ares): Scienti stem Rana a Buteog	37,000 ific Name e cunicularia h onax traillii exi nys ludoviciant 74 Cañon 5,500 ific Name tarahumarae	(acres): ypugaea timus us el Pulpito (acres): inus	Arro 91, 13, 13,	byo los Azules Grassland 427 Common Name Apachean Grassland and Savanna Co Apachean Shrubland Chihuahuan Desert Scrub Madrean Encinal Madrean Oak-Pine Woodland Playa Western burrowing owl Southwestern willow flycatcher Black-tailed prairie dog 591 Common Name Apachean Shrubland Madrean Encinal Tarahumara frog	ondition Class A	Targets Global Rank GU GU GU GU GU G2 G4 Targets Global Rank GU GU G3	ESA Status
Site size (hect Taxonomic Group Ecological Sy Bird Mammal Conservation Site size (hect Taxonomic Group Ecological Sy Amphibian Bird Mammal	ares): Scienti stem Athene Empid Cynon n Area ares): Scienti stem Rana a Buteog Sciuru	37,000 ific Name e cunicularia h ionax traillii ext nys ludoviciant 74 Cañon 5,500 ific Name tarahumarae gallus anthraci s nayaritensis	(acres): ypugaea timus us el Pulpito (acres): inus chiricahuae	Arro 91,	byo los Azules Grassland 427 Common Name Apachean Grassland and Savanna Co Apachean Shrubland Chihuahuan Desert Scrub Madrean Encinal Madrean Oak-Pine Woodland Playa Western burrowing owl Southwestern willow flycatcher Black-tailed prairie dog 591 Common Name Apachean Shrubland Madrean Encinal Tarahumara frog Common black-hawk Chiricahua fox squirrel	Total Conservation	Targets Global Rank GU GU GU GU GU G4 G2 G4 Targets Global Rank GU GU G3 G4 G1	LE C Status
Site size (hect Taxonomic Group Ecological Sy Bird Mammal Conservation Site size (hect Taxonomic Group Ecological Sy Amphibian Bird Mammal Conservation	ares): Scienti stem Athene Empid Cynon n Area ares): Scienti stem Rana a Buteog Sciuru n Area	37,000 ific Name e cunicularia h ionax traillii ext nys ludoviciant 74 Cañon 5,500 ific Name tarahumarae gallus anthraci s nayaritensis 75 Arroyo	(acres): ypugaea timus us el Pulpito (acres): inus chiricahuae Bambuto/ I	Arro 91,	byo los Azules Grassland 427 Common Name Apachean Grassland and Savanna Co Apachean Shrubland Chihuahuan Desert Scrub Madrean Encinal Madrean Oak-Pine Woodland Playa Western burrowing owl Southwestern willow flycatcher Black-tailed prairie dog 591 Common Name Apachean Shrubland Madrean Encinal Tarahumara frog Common black-hawk Chiricahua fox squirrel	ondition Class A	Targets Global Rank GU GU GU GU GU G4 G2 G4 Targets Global Rank GU GU G3 G4 G1	LE C Status
Site size (hect Taxonomic Group Ecological Sy Bird Mammal Conservation Site size (hect Taxonomic Group Ecological Sy Amphibian Bird Mammal Conservation Site size (hect Taxonomic	ares): Scienti stem Athene Empid Cynon n Area ares): Scienti stem Rana a Buteo Sciuru n Area ares):	37,000 ific Name e cunicularia h ionax traillii ext nys ludoviciant 74 Cañon 5,500 ific Name tarahumarae gallus anthraci s nayaritensis	(acres): ypugaea timus us el Pulpito (acres): inus chiricahuae	Arro 91,	byo los Azules Grassland 427 Common Name Apachean Grassland and Savanna Co Apachean Shrubland Chihuahuan Desert Scrub Madrean Encinal Madrean Oak-Pine Woodland Playa Western burrowing owl Southwestern willow flycatcher Black-tailed prairie dog 591 Common Name Apachean Shrubland Madrean Encinal Tarahumara frog Common black-hawk Chiricahua fox squirrel	Total Conservation	Targets Global Rank GU GU GU GU GU G4 G2 G4 Targets Global Rank GU GU G3 G4 G1 Targets	ESA Status ESA Status
Site size (hect Taxonomic Group Ecological Sy Bird Mammal Conservation Site size (hect Taxonomic Group Ecological Sy Amphibian Bird Mammal Conservation Site size (hect Taxonomic Group	ares): Scienti stem Athene Empid Cynon n Area ares): Scienti Stem Rana & Buteo Sciuru n Area ares): Scienti	37,000 ific Name e cunicularia h onax traillii ext nys ludoviciant 74 Cañon 5,500 ific Name tarahumarae gallus anthraci s nayaritensis 75 Arroyo 9,500	(acres): ypugaea timus us el Pulpito (acres): inus chiricahuae Bambuto/ I	Arrc 91,	byo los Azules Grassland 427 Common Name Apachean Grassland and Savanna Co Apachean Shrubland Chihuahuan Desert Scrub Madrean Encinal Madrean Oak-Pine Woodland Playa Western burrowing owl Southwestern willow flycatcher Black-tailed prairie dog 591 Common Name Apachean Shrubland Madrean Encinal Tarahumara frog Common black-hawk Chiricahua fox squirrel Magdalena 475 Common Name	Total Conservation	Targets Global Rank GU GU GU GU GU G4 G2 G4 Targets Global Rank GU G1 Targets Global Rank	ESA Status ESA Status
Site size (hect Taxonomic Group Ecological Sy Bird Mammal Conservation Site size (hect Taxonomic Group Ecological Sy Amphibian Bird Mammal Conservation Site size (hect Taxonomic	ares): Scienti stem Athene Empid Cynon n Area ares): Scienti Stem Rana & Buteo Sciuru n Area ares): Scienti	37,000 ific Name e cunicularia h onax traillii ext nys ludoviciant 74 Cañon 5,500 ific Name tarahumarae gallus anthraci s nayaritensis 75 Arroyo 9,500	(acres): ypugaea timus us el Pulpito (acres): inus chiricahuae Bambuto/ I	Arrc 91,	byo los Azules Grassland 427 Common Name Apachean Grassland and Savanna Co Apachean Shrubland Chihuahuan Desert Scrub Madrean Encinal Madrean Oak-Pine Woodland Playa Western burrowing owl Southwestern willow flycatcher Black-tailed prairie dog 591 Common Name Apachean Shrubland Madrean Encinal Tarahumara frog Common black-hawk Chiricahua fox squirrel Magdalena 475	Total Conservation	Targets Global Rank GU GU GU GU GU G4 G2 G4 Targets Global Rank GU GU G3 G4 G1 Targets	ESA Status ESA Status

Bird	Coccyzus americanus occidentalis	Western yellow-billed cuckoo	G3	С
	Empidonax traillii extimus	Southwestern willow flycatcher	G2	LE
Fish	Gila ditaenia	Sonora chub	G2	LT
Reptile	Terrapene ornata luteola	Desert box turtle	G4	
	Thamnophis eques megalops	Mexican garter snake	G3	
Vascular plant	Abutilon thurberi	Thurber indian mallow	G2	
	Lilaeopsis schaffneriana var recurva	Huachuca water umbel	G2	LE

Conservation Area	76 Sierra	Buenos Air	es	Total Conservation Targets 4
Site size (hectares):	4,500	(acres):	11,120	
Taxonomic Scient Group	ific Name		Common Name	Global ESA Rank Status
Ecological System			Apachean Shrubland Cienega point Madrean Encinal Madrean Oak-Pine Woodland	GU GU GU GU

Conservation Site size (hecta	··· ··· ··· ··· ··· ··· ··· · · · · ·	oper Rio Sonora Total Conservatio 26,021	n Targets	20
Taxonomic Group	Scientific Name	Common Name	Global E Rank S	SA tatus
Ecological Sys	stem	Apachean Grassland and Savanna Condition Class B Apachean Shrubland Madrean Encinal Pinyon-Juniper Woodland	GU GU GU GU	
Bird	Aimophila botterii Aimophila carpalis Asturina nitida maxima Ceryle alcyon Chloroceryle americana Coccyzus americanus occidentalis Cyrtonyx montezumae	Botteri's sparrow Rufous-winged sparrow Northern gray hawk Belted kingfisher Green kingfisher Western yellow-billed cuckoo Montezuma guail	G4 G4 G3 G5 G5	C
Fish	Trogon elegans Agosia chrysogaster Campostoma ornatum Catostomus wigginsii Gila eremica	Elegant trogon Longfin dace Mexican stoneroller Matalote opata Desert chub	G5 G4 G3 G3 G4	
Reptile Vascular plant	Poeciliopsis occidentalis Phrynosoma ditmarsi Amsonia grandiflora Dalea tentaculoides	Yaqui topminnow Rock horned lizard Large-flowered blue star Gentry indigo bush	G3 L G1 G2 G1	-E

Conservation	n Area	78 Sierra	la Madera	Total Co	nservation Targets	s 5
Site size (hect	tares):	10,500	(acres):	25,946		
Taxonomic Group	Scient	ific Name		Common Name	Global Rank	ESA Status
Ecological Sy	vstem			Apachean Shrubland	GU	
				Madrean Encinal	GU	
				Sonoran Paloverde-Mixed Cacti Desert Scrub	GU	
Amphibian	Rana	tarahumarae		Tarahumara frog	G3	
Bird	Strix c	occidentalis luc	ida	Mexican spotted owl	G3	LT

Conservati	on Area	79 Sierra	Azul		Total Conservation Target	s 6
Site size (he	ectares):	32,500	(acres):	80,308		
Taxonomic	Scient	ific Name		Common Name	Globa	I ESA
Group					Rank	Status
Ecological S	System			Apachean Shrubland	GU	
-	-			Madrean Encinal	GU	
				Madrean Oak-Pine Woodland	GU	
				Pinyon-Juniper Woodland	GU	
Bird	Strix c	occidentalis lu	cida	Mexican spotted owl	G3	LT
Mammal	Ursus	americanus		Black bear	G5	

Conservatio	on Area 80 Mesa las Guacamay	vas/ Sierra el Palomo Total	Conservation Target	s 4
Site size (hec	etares): 18,500 (acres):	45,714		
Taxonomic	Scientific Name	Common Name	Globa	-
Group			Rank	Statu
Ecological Sy	ystem	Apachean Shrubland	GU	
		Interior Chaparral Madrean Encinal	GU GU	
		Madrean Oak-Pine Woodland	GU	
			60	
Conservatio	on Area 81 Cañon la Palma	Total	Conservation Target	s 4
Site size (hec	etares): 8,000 (acres):	19,768	U	
Taxonomic	Scientific Name	Common Name	Globa	-
Group			Rank	State
Ecological Sy	ystem	Apachean Shrubland	GU	
		Madrean Encinal Sonoran Paloverde-Mixed Cacti Desert Scru	GU b GU	
Vascular nlan	nt Brahea nitida	Palma lisa	G1	
			01	
Conservatio	on Area 82 Sierra el Tigre/ Rio	Bavispe Watershed Total	Conservation Target	s 57
Site size (hec	etares): 381,000 (acres): 9	41,451		
Taxonomic	Scientific Name	Common Name	Globa	
Group Ecological Sy	vistem	Apachean Shrubland	Rank GU	Stati
Ecological S	ystem	Cienega point	GU	
		Desert Riparian Woodland and Shrubland	GU	
		Interior Chaparral	GU	
		Madrean Encinal	GU	
		Madrean Oak-Pine Woodland	GU	
		Pinyon-Juniper Woodland	GU	
		Sinaloan Thornscrub	GU	
		Sonoran Paloverde-Mixed Cacti Desert Scru		
Amphihian	Amburgtomo roccocum	Sonoran Short Tree / Desert Scrub Salamandra	GU GU	
Amphibian	Ambystoma rosaceum Ambystoma tigrinum stebbinsi	Sonoran tiger salamander	G0 G1	LE
	Bufo microscaphus microscaphus	Arizona toad	G3	
	Gastrophryne olivacea	Great Plains narrowmouth toad	G5	
	Rana chiricahuensis	Chiricahua leopard frog	G3	LT
	Rana pipiens	Northern leopard frog	G5	
	Rana tarahumarae	Tarahumara frog	G3	
	Rana yavapaiensis	Lowland leopard frog	G4	
Bird	Accipiter gentilis	Northern goshawk	G5	
	Aimophila botterii	Botteri's sparrow	G4 G4	
	Aimophila carpalis Asturina nitida maxima	Rufous-winged sparrow Northern gray hawk	G4 G3	
	Buteo albonotatus	Zone-tailed hawk	G3 G4	
Bird	Buteogallus anthracinus	Common black-hawk	G4	
2.1.0	Callipepla squamata	Scaled quail	G5	
	Ceryle alcyon	Belted kingfisher	G5	
	Chloroceryle americana	Green kingfisher	G5	
	Coccyzus americanus occidentalis	Western yellow-billed cuckoo	G3	С
	Cyrtonyx montezumae	Montezuma quail	G4	. –
	Empidonax traillii extimus	Southwestern willow flycatcher	G2	LE
	Falco peregrinus anatum Haliaeetus leucocephalus	American peregrine falcon Bald eagle	G3 G4	LT
	Strix occidentalis lucida	Mexican spotted owl	G3	LT
	Trogon elegans	Elegant trogon	G5	- 1
Fish	Agosia chrysogaster	Longfin dace	G4	
-	Campostoma ornatum	Mexican stoneroller	G3	
	Catostomus bernardini	Yaqui sucker	G4	
	Cyprinella formosa	Beautiful shiner	G2	LT
	Gila eremica	Desert chub	G4	
	Gila robusta	Roundtail chub	G2	. –
	Ictalurus pricei	Yaqui catfish	G2	LT
Mammal	Poeciliopsis occidentalis	Yaqui topminnow Greater western mastiff bat	G3	LE
Mammal	Eumops perotis californicus	Greater western mastiff bat	G4	

	Macrotus californicus	California leaf-nosed bat	G4
	Myotis velifer	Cave myotis	G5
	Myotis yumanensis	Yuma myotis	G5
	Plecotus townsendii pallescens	Pale Townsend's big-eared bat	G4
	Ursus americanus	Black bear	G5
Reptile	Cnemidophorus burti	Giant spotted whiptail	G3
	Cnemidophorus opatae	Huico de oputo	G1
	Thamnophis eques megalops	Mexican garter snake	G3
Vascular plant	Agave parviflora ssp flexiflora	Maguey	G3
	Asplenium dalhousiae	Asplenium dalhousiae	G3
	Aster potosinus	Lemmon's aster	G2
	Bernardia myricaefolia	Bernardia myricaefolia	G2
	Carex ultra	Arizona giant sedge	G3
	Dalea tentaculoides	Gentry indigo bush	G1

Conservation Area 83 Rio Fronteras

Site size (hecta	ares): 123,500 (acres): 3	05,169		
Taxonomic Group	Scientific Name	Common Name	Global Rank	ESA Status
Ecological Sys	stem	Apachean Grassland and Savanna Condition Class B	GU	
		Apachean Shrubland	GU	
		Chihuahuan Desert Scrub	GU	
		Desert Riparian Woodland and Shrubland	GU	
		Madrean Encinal	GU	
		Madrean Oak-Pine Woodland	GU	
		Sonoran Paloverde-Mixed Cacti Desert Scrub	GU	
Amphibian	Rana pipiens	Northern leopard frog	G5	
Bird	Aimophila carpalis	Rufous-winged sparrow	G4	
	Asturina nitida maxima	Northern gray hawk	G3	
	Buteogallus anthracinus	Common black-hawk	G4	
	Ceryle alcyon	Belted kingfisher	G5	
	Coccyzus americanus occidentalis	Western yellow-billed cuckoo	G3	С
	Cyrtonyx montezumae	Montezuma quail	G4	
	Strix occidentalis lucida	Mexican spotted owl	G3	LT
Fish	Agosia chrysogaster	Longfin dace	G4	
	Campostoma ornatum	Mexican stoneroller	G3	
	Catostomus bernardini	Yaqui sucker	G4	
Fish	Cyprinella formosa	Beautiful shiner	G2	LT
	Poeciliopsis occidentalis	Yaqui topminnow	G3	LE
Reptile	Crotalus willardi willardi	Arizona ridgenose rattlesnake	G3	
	Phrynosoma cornutum	Texas horned lizard	G4	
Vascular plant	Agave parviflora ssp flexiflora	Maguey	G3	

Conservation Area84 Arroyo Agua Caliente/ Sierra JucaralSite size (hectares):55,000 (acres):135,905

Site size (hec	tares):	55,000	(acres):	135	5,905		
Taxonomic Group	Scientifi	ic Name			Common Name	Global Rank	-
Ecological Sy	Ecological System				Apachean Shrubland	GU	
					Desert Riparian Woodland and Shrubland	GU	
					Madrean Encinal	GU	
					Sinaloan Thornscrub	GU	
					Sonoran Paloverde-Mixed Cacti Desert Scrub	GU	
Amphibian	Rana pi	piens			Northern leopard frog	G5	
Bird	Aimoph	ila botterii			Botteri's sparrow	G4	
	Aimoph	ila carpalis			Rufous-winged sparrow	G4	
	Asturina	n nitida maxii	ma		Northern gray hawk	G3	
	Buteo a	lbonotatus			Zone-tailed hawk	G4	
	Buteoga	allus anthrac	inus		Common black-hawk	G4	
	Ceryle a	alcyon			Belted kingfisher	G5	
	Chloroc	eryle americ	ana		Green kingfisher	G5	
	Coccyzi	us americant	us occidenta	lis	Western yellow-billed cuckoo	G3	С
	Cyrtony	x montezum	ae		Montezuma quail	G4	
	Empido	nax traillii ex	timus		Southwestern willow flycatcher	G2	LE
	Falco pe	eregrinus an	atum		American peregrine falcon	G3	
	Trogon	elegans			Elegant trogon	G5	
Fish	Campos	stoma ornatu	ım		Mexican stoneroller	G3	

Total Conservation Targets 23

Total Conservation Targets 24

Reptile Vascular plant	Thamnophi	ornata lutec is eques me randiflora			Matalote opata Desert box turtle Mexican garter snake Large-flowered blue star Arizona giant sedge		G3 G4 G3 G2 G3	
Conservation Site size (hecta				61.	775	Total Conservation	Targets	s 2
Taxonomic	Scientific N	-	(Common Name		Global	ESA
Group							Rank	Statu
Ecological Sys	stem				Apachean Shrubland Madrean Encinal		GU GU	
Conservation	Area 86	Arroyo la	a Sauceda/	/ Ce	erro Caloso	Total Conservation	Targets	5 5
Site size (hecta		•			239		U	
Taxonomic	Scientific N	lame		(Common Name		Global	-
Group	4.0.00				Anashaan Chuchland		Rank	Statu
Ecological Sys	stem				Apachean Shrubland Madrean Encinal		GU GU	
Amphibian	Rana chiric	ahuensis			Chiricahua leopard frog		G3	LT
	Rana tarah				Tarahumara frog		G3	
	Rana yavaj	paiensis			Lowland leopard frog		G4	
Conservation	Area 87	Sierra la	Sandia/ Si	ierr	a la Madera	Total Conservation	Targets	s 4
Site size (hecta					949		1 41 8 4 4	· -
Taxonomic	Scientific N		· /	(Common Name		Global	ESA
Group							Rank	Statu
Ecological Sys	tem				Apachean Shrubland		GU	
Ecological Sys	tom				Madrean Encinal Madrean Oak-Pine Woodlan	d	GU GU	
Ecological Oys					Sinaloan Thornscrub	u	GU	
Conservation Site size (hecta		Cordon e 3,500	acres):	0	649	Total Conservation Targets	Targets	6
	· · · · · ·	-	(acres).					504
Taxonomic Group	Scientific N	ame		(Common Name		Global Rank	-
Ecological Sys	stem				Apachean Shrubland		GU	
0, 1					Sinaloan Thornscrub		GU	
Diad	A :				Sonoran Short Tree / Desert	Scrub	GU	
Bird	Aimophila o Buteo alboi				Rufous-winged sparrow Zone-tailed hawk		G4 G4	
			occidentalis		Western yellow-billed cuckoo	D		С
Conservation						Total Conservation Targets	Targets	5 5
Site size (hecta	· ·		(acres):	-	304			504
Taxonomic Group	Scientific N	ame		(Common Name		Global Rank	
Ecological Sys	tem				Apachean Shrubland		GU	olulu
0 ,					Madrean Encinal		GU	
A					Sinaloan Thornscrub		GU	
Amphibian Reptile	Rana pipiel Phrynosom				Northern leopard frog Rock horned lizard		G5 G1	
Conservation		Sierra Ac		01	407	Total Conservation	Targets	s 14
Site size (hecta	· ·		(acres):		427			
Taxonomic Group	Scientific N	lame		(Common Name		Global Rank	
Ecological Sys	stem				Apachean Shrubland		GU	
				I	Madrean Encinal		GU	
				:	Sinaloan Thornscrub		GU	

Amphibian	Ambystoma rosaceum	Salamandra	GU	
	Rana tarahumarae	Tarahumara frog	G3	
	Rana yavapaiensis	Lowland leopard frog	G4	
Bird	Aimophila carpalis	Rufous-winged sparrow	G4	
	Coccyzus americanus occidentalis	Western yellow-billed cuckoo	G3	С
	Cyrtonyx montezumae	Montezuma quail	G4	
	Strix occidentalis lucida	Mexican spotted owl	G3	LT
	Trogon elegans	Elegant trogon	G5	
Mammal	Ursus americanus	Black bear	G5	
Reptile	Cnemidophorus burti	Giant spotted whiptail	G3	
Vascular plant	Agave parviflora ssp flexiflora	Maguey	G3	

Conservati	on Area	01 Sierra	del Jaralito)	Total Conservation Targets 3
Site size (he	ectares):	4,500	(acres):	11,120	
Taxonomic Group	Scientifi	c Name		Common Name	Global ESA Rank Status
Ecological	System			Madrean Encinal Sinaloan Thornscrub	GU GU
Bird	Ceryle a	lcyon		Belted kingfisher	G5