## Rare Plant Survey of BLM Lands Gateway, Colorado



Prepared for Bureau of Land Management
Grand Junction Resource Area
and Gateway Canyons Resort
By Peggy Lyon
Colorado Natural Heritage Program
2007





## Acknowledgements

Thanks to Anna Lincoln and the Grand Junction Resource Area of the Bureau of Land Management for arranging this survey and for being proactive in protecting rare plants. Thanks to Gateway Canyons Resort for their financial contribution to the project, and more important, their interest in conserving the very special plants of the Gateway area. Thanks to Lorraine Yeatts, Denver Botanical Gardens and the Colorado Natural Areas Program for supplementing this survey with plant collections from The Palisade State Natural Area.

## **Contents**

Introduction		page 2
Methods		3
Results		3
Results		3
<b>Descriptions of Survey Areas and</b>	d species lists	5
<b>Dolores River Canyon</b>		5
The Palisade		11
Lumsden Canyon		17
Sinbad Valley		30
Profiles of Rare Plants (in order of	global imperilment rank)	35
Lygodesmia doloresensis	G1G2	35
Cryptantha gypsophila	G1G2	37
Astragalus piscator	G2G3	39
Astragalus equisolensis	G5T1	41
Cryptantha longiflora	G3	43
Eriogonum palmerianum	G3	45
Gilia haydenii	G3	47
Abronia nana	G4	49
Penstemon utahensis	G4	51
References		53
Appendix 1. Explanation of Natu	ural Heritage Ranking	55
Appendix 2. Combined species lis	st, Scientific and Common Names	60

## Rare Plant Survey of Gateway Area

**Introduction:** Increased development and recreational use of the Gateway area (Mesa County, Colorado) prompted the Grand Junction office of the Bureau of Land Management (BLM) and Gateway Canyons Resort to have CNHP survey the area for rare plants. Knowing the locations and condition of sensitive plant species is essential to management planning to reduce impacts on these species. Seven areas of concern were identified by BLM. Five of these were surveyed by the Colorado Natural Heritage Program in 2007 (Figure 1): Palisade (lower slopes); Lumsden Canyon; Sinbad Valley; and three sections along the Dolores River south of Gateway. Surveys of two more areas are planned for 2008: Lost Horse Basin and West Side Uncompanger Plateau.



Figure 1. New development in Gateway has increased recreational use.

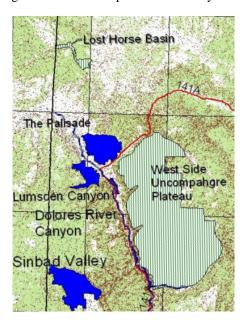


Figure 2. BLM rare plant survey areas. Blue are areas surveyed in 2007. Green are planned for 2008.

Methods: CNHP conducted preliminary research on rare plants and habitat requirements in the Gateway area. Species known or expected in the area at the beginning of the project were: Lygodesmia doloresensis, Astragalus piscator, Astragalus equisolensis, Cryptantha gypsophila, Cryptantha osterhoutii, Eriogonum palmerianum, Astragalus rafaelensis, Frasera paniculata, Penstemon utahensis, Epipactis gigantea, Pediomelum aromaticum, Adiantum capillis-veneris. Surveys were conducted during the flowering time of targeted species, beginning in late April and continuing through June, with additional visits in September and October. Species lists were made in each area surveyed. Special attention was given to areas where new trails are planned, including the flagged route of a proposed trail in Lumsden Canyon.

**Results**: Fourteen element occurrence records were prepared and entered into the CNHP data system (Table 1). Of these, two (*Lygodesmia doloresensis* and *Astragalus piscator*) were updates of known occurrences. *Lygodesmia doloresensis* was mapped more precisely and individuals were counted. Newly mapped areas fell within the known range of the species. *Astragalus piscator* was counted at the known locations along Road 4.2, and a large new area on BLM land north of the community center was added. The remainder of the occurrences were new to the CNHP database. Maps of rare plant locations are given under each survey area.

Species lists for each of the four main areas surveyed were prepared. This report contains descriptions and species lists for each of the areas surveyed, and profiles of each of the rare plants found. Major discoveries were the first Colorado records in the CNHP database for *Astragalus equisolensis* and *Abronia nana*; a significant increase in occupied habitat for *Astragalus piscator*; and documentation of *Cryptantha gypsophila* in Sinbad Valley.

Potential Conservation Areas in the CNHP database for Gateway and Dolores Canyon North will be revised to reflect results of the 2007 survey.

Table 1. Rare plant occurrences documented in 2007

Scientific Name	Global rank*	State rank *	EO rank*	Location
Abronia nana	G4	<b>S</b> 1	A	Sinbad Valley
Astragalus equisolensis	G5T1	<b>S</b> 1	C	Palisade
Astragalus piscator	G2G3	<b>S</b> 1	Α	Palisade
Cryptantha gypsophila (2	2) G1	<b>S</b> 1	В	Sinbad Valley
Cryptantha longiflora (2	2) G3	<b>S</b> 3	B,C	Sinbad Valley
Eriogonum palmerianum	n G4	<b>S</b> 1	C	Palisade
Gilia haydenii	G3	S2	C	Lumsden Canyon
Lygodesmia doloresensi	s G1	<b>S</b> 1	В	Palisade
Penstemon utahensis (4)	G4	S2	C	Palisade and Lumsden

<sup>\*</sup>See appendix I for information on CNHP ranking system

Six of the targeted species were not found within the sites surveyed. These were Cryptantha osterhoutii, Astragalus rafaelensis, Frasera paniculata, Epipactis gigantea, Pediomelum aromaticum and Adiantum capillis-veneris. There are 14 element occurrence records in the CNHP database for these species within five miles of the surveyed areas, but none of them are within the designated areas for the 2007 survey (Figure 3). Cryptantha osterhoutii is known from the west side of the Dolores River across from the Palisade and north of Lumsden Canyon. Astragalus rafaelensis is known from the west side of the Uncompangre Plateau, which will be surveyed in 2008. Frasera paniculata has been found on the west side of the Dolores River north of the Palisade. Pediomelum aromaticum is known from the west side of the Dolores River about six miles south of Gateway. Epipactis gigantea is known from Unaweep Seep and the spring on Hwy 141 at the Montrose/Mesa County line in the Uncompangre Resource Area. Adiantum capillis-veneris is also known from the spring, as well as the west side of the Uncompangre Plateau. We suggest that updating these records be added to the scope of work for 2008.

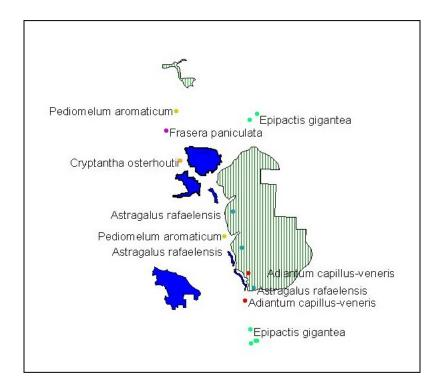


Figure 3. Locations of plants tracked by CNHP in Gateway area outside boundaries of 2007 survey.

# **Dolores River Canyon**




Figure 4. Looking north from the northern section of BLM land along the Dolores River south of Gateway, with rabbitbrush, big sagebrush, tamarisk and coyote willow (*Chrysothamnus nauseosus, C. linifolius, Artemisia tridentata* ssp. *tridentata, Tamarix ramosissima* and *Salix exigua*).

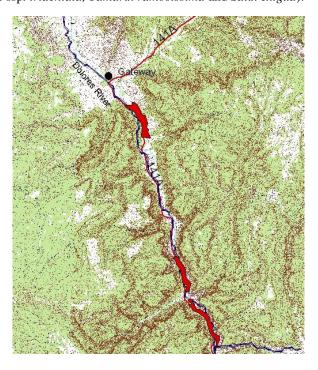


Figure 5. Three sections of BLM land surveyed along the Dolores River

Three stretches of BLM land were surveyed along the Dolores River south of Gateway. The three areas are separated by private land. They include the riparian zone along the river and a narrow strip of upland vegetation with Colorado pinyon, Utah juniper, rubber rabbitbrush and big sagebrush. From north to south, they are approximately 1.55, 1.45 and 2.36 miles in length. The three sections are similar, with riparian vegetation consisting of a mixture of tall shrubs that include skunkbrush (Rhus trilobata), wild privet (Forestiera pubescens), big sagebrush (Artemisia tridentata ssp. tridentata), rubber rabbitbrush (Chrysothamnus nauseosus), spearleaf rabbitbrush (Chrysothamnus linifolius), coyote willow (Salix exigua), greasewood (Sarcobatus vermiculatus) and tamarisk (Tamarix ramosissima). There is no clearly dominant species in the mix. Coyote willow forms a narrow band along the river's edge, except where it has been replaced by tamarisk. The drier areas away from the river are dominated by big sagebrush and rabbitbrush. Wild privet and skunkbrush form dense thickets throughout, in both the drier and wetter areas. There are a few scattered large trees, including plains cottonwood (Populus deltoides ssp. wislizenii), box elder (Acer negundo) and Chinese elm (*Ulmus pumila*). Although only the west side of the river was accessed, vegetation appears similar on the opposite bank.

All three sections have large stands of tamarisk. Alteration of the natural hydrology of the Dolores River by McPhee dam upstream has exacerbated the invasion of this exotic species.

The northern site has the least amount of tamarisk, but has been disturbed by grazing and garbage dumping. There are sizable patches of Russian knapweed (*Centaurea repens*). Other non-native species include cheatgrass (*Bromus tectorum*), Russian thistle (*Salsola australis*), reed canary grass (*Phalaris arundinacea*) and horehound (*Marrubium vulgare*).

The middle section has the most tamarisk of the three. Thickets of wild privet, skunkbrush and tamarisk occur in the narrow strip of land between the river and the highway. Some individual tamarisk plants are the size of small trees, with a trunk diameter of over 18 inches.

The southern section contains a previously documented occurrence of wild privet, which is a CNHP tracked community (*Forestiera pubescens* Shrubland, ranked G1G2 S1, or critically imperiled globally and in Colorado). The occurrence was ranked fair (C) in 2001. Although wild privet is present in the two northern sections, it is not dominant. This section is the only one with road access from Highway 141, and has been impacted by camping. There are fire rings, piles of trash, and Russian knapweed.

A small population of Utah Penstemon (*Penstemon utahensis*) was found on the west side of Highway 141 in the northern section. It is ranked fair (C). There is a historic (1985) record of a small population of Dolores skeleton plant (*Lygodesmia doloresensis*) on the west side of the highway at the southern end of the northernmost section. This population has not been found since that time. It was noted in 1985 that few plants were flowering and setting seed, apparently due to grazing pressure.

All three areas fall within the Dolores Canyon South Potential Conservation Area designated by CNHP in 1996. The PCA is ranked B2, or Very High Biodiversity Significance.

Table 2. Natural Heritage plant and community element occurrences at Dolores River Canyon BLM lands south of Gateway

River Carryon Berri rands south of Gateway					
Scientific Name	Common Name	Global	State	EO* Rank and date	
		Rank	Rank	documented	
Penstemon utahensis	<b>Utah Penstemon</b>	G4	S2	C	
				2007	
Lygodesmia doloresensis	Dolores skeleton	G1G2	S1	Н	
	plant			1985	
Forestiera pubescens	Wild privet	G1G2	S1	С	
shrublands	shrublands			2001, 2007	

<sup>\*</sup>Element occurrence rank



Figure 6. Native coyote willow lines river bank where it has not been replaced by tamarisk.

Figure 7. Drier sites on terraces of the flood plain have big sagebrush and rubber rabbitbrush dominant. Tamarisk is present, even in relatively dry areas.





Figure 8. Campfire rings in southern section. Other impacts of camping are piles of trash and invasion on Russian knapweed.

Figure 9. Dense thickets of tamarisk are nearly impenetrable.





Figure 10. Fall colors of wild privet contrast with the gray-green of big sagebrush.

## Species lists, combined for three sections

(Rare plants are in bold type; non-native species are in italics)

## **Upland**

#### **Trees**

Pinus edulis Juniperus osteosperma

#### Shrubs

Artemisia tridentata spp. tridentata Atriplex canescens Opuntia phaeacantha Opuntia polyacantha Purshia stansburiana Yucca harrimaniae

#### Grasses

Aristida purpurea
Achnatherum hymenoides
Bromus tectorum
Sporobolus aeroides
Sporobolus cryptandrus

#### **Forbs**

Astragalus sp.
Castilleja linariifolia
Centaurea repens (Acroptilon)
Gutierrezia sarothrae
Heterotheca villosa
Lepidium montanum
Machaeranthera bigelovii
Penstemon cyanocaulis
Penstemon utahensis
Salsola australis

Salsola australis
Sphaeralcea parviflora
Stanleya pinnata
Tetraneuris ivesiana

## **Riparian**

## Trees

Acer negundo *Ulmus pumila*Populus deltoides ssp. wislizenii *Tamarix ramosissima* 

#### **Shrubs**

Artemisia tridentata ssp. tridentata Chrysothamnus linifolius Chrysothamnus nauseosus Forestiera pubescens *Kochia sieversiana* Rhus trilobata Salix exigua Sarcobatus vermiculatus Suaeda moquinii

#### Grasses

Agrostis scabra Distichlis spicata *Phalaris arundinacea* Phragmites australis

#### **Forbs**

Clematis ligusticifolia Glycyrrhiza lepidota Marrubium vulgare

## The Palisade



Figure 11. Slopes of the Palisade, with scattered juniper and mixed shrubs, habitat of horseshoe milkvetch (*Astragalus equisolensis*).

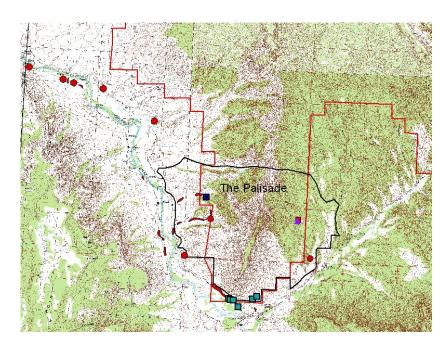


Figure 8. The Palisade: black outline is survey area, red outlined area is The Palisade ACEC. Red is *Lygodesmia doloresensis* locations, turquoise is *Astragalus piscator*, dark blue square is *Penstemon utahensis*, red square is *Astragalus equisolensis*, purple is *Eriogonum palmerianum*. Note that many of the rare plant locations are outside the ACEC boundaries.

The Palisade is a dramatic monolithic mountain with steep sandstone cliffs on all sides surrounding a flat top. Below the vertical cliffs are steep slopes, grading into more gently sloping terrain toward the bottom. Colorado pinyon pine and Utah juniper are dominant, becoming denser with increasing elevation. Lower slopes are more open, with widely scattered junipers and blackbrush (*Coleogyne ramosissima*). Sagebrush and rabbitbrush are common, along with cacti, Mormon tea (*Ephedra* sp.) and snakeweed (*Gutierrezia sarothrae*). Although the vegetation is sparse, it includes a high diversity of species, with 17 shrub and 40 forb species noted.

This survey was restricted to the lower slopes of the Palisade, below the vertical cliffs. We hiked through the accessible areas on all four sides of the mountain in late April, May and early June.

Two rare plant species, Dolores skeletonplant (*Lygodesmia doloresensis*) and Fisher milkvetch (*Astragalus piscator*), were already known from the area. Records for these species were updated, with counts of individuals in several areas.

New populations of three additional rare species were found: Utah Penstemon, horseshoe milkvetch and Palmer buckwheat (*Penstemon utahensis*, *Astragalus equisolensis* and *Eriogonum palmerianum*). See Rare Plant profiles section for more details on these species.

The site receives some protection as a BLM Area of Critical Environmental Concern (ACEC), formerly known as the Palisade Outstanding Natural Area (ONA). It is also listed as a Colorado State Natural Area. However, many of the rare plant locations fall outside the boundaries of these two designated areas (Figure 12). We suggest that the ACEC be enlarged to include these plants.



Figure 9. Scattered junipers with blackbrush (*Coleogyne ramosissima*) and mountain pepperweed (*Lepidium montanum*).


Table 3. Natural Heritage plant and community element occurrences at The Palisade

Scientific Name	Common Name	Global Rank	State Rank	EO* Rank and date documented
Lygodesmia doloresensis	Dolores skeleton plant	G1G2	S1	B 2007
Astragalus piscator	Fisher Towers milkvetch	G2G3	S1	A 2007
Penstemon utahensis	<b>Utah Penstemon</b>	G4	S2	C 2007
Astragalus equisolensis	Horseshoe milkvetch	G5T1	S1	C 2007
Eriogonum palmerianum	Palmer buckwheat	G3	S2	C 2007

<sup>\*</sup>Element occurrence rank







Figures 14 – 16. Some common species of the Palisade. Clockwise from upper left: closeup of blackbrush (*Coleogyne ramosissima*); yellow cat's-eye (*Cryptantha flava*), and crescent milkvetch (*Astragalus amphioxys*), a common species easily confused with *A. piscator*. (Note: more rounded leaflets and deeper flower color are good field characters)

## Species observed on lower slopes of The Palisade

(Rare plants are in bold type; non-native species are in italics)

#### Trees

Fraxinus anomala Juniperus osteosperma Pinus edulis

### Shrubs, sub-shrubs, cacti

Amelanchier utahensis

Artemisia bigelovii

Artemisia frigida

Artemisia tridentata ssp. tridentata

Atripex confertifolia

Atriplex canescens

Cercocarpus montanus

Chrysothamnus nauseosus

Chrysothamnus viscidiflorus

Coleogyne ramosissima

Echinocereus triglochidiatus

Ephedra torreyana

Ephedra viridis

Fendlera rupicola

Opuntia erinacea

Opuntia phaeacantha

Opuntia polyacantha

Purshia stansburiana

Purshia tridentata

Rhus trilobata

Salix exigua

Sarcobatus vermiculatus

Sclerocactus whipplei

Symphoricarpus oreophilus

Yucca harrimaniae

#### Grasses

Achnatherum hymenoides Bromus tectorum

Ereoneuron pilosum

Hesperostipa comata

Vulpia octoflora

#### **Forbs**

Androstephium breviflorum

Arabis pulchra

Arabis selbyi

Asclepias cryptoceras

Asclepias asperula

Astragalus amphioxys

## **Astragalus equisolensis**

Astragalus lonchocarpus

Astragalus mollissimus

Astragalus nuttallianus

## Astragalus piscator

Astragalus wingatanus

Brickellia microphylla

Brickellia oblongifolia

Calochortus nuttallii

Castilleja chromosa

Chaetopappa ericoides

Chamaesyce fendleri

Cirsium neomexicanum

Comandra umbellata

Cryptantha flava

Descurainia pinnata

Eremogone kingii

Eriogonum corymbosum

## Eriogonum palmerianum

Gaillardia pinnatifida

Gilia ophthalmoides

Gutierrezia sarothrae

Hedysarum boreale

Hymenopappus filifolius

Lappula redowskii

Lathyrus brachycalyx

Lepidium montanum

Lupinus sp.

## Lygodesmia doloresensis

Machaeranthera grindelioides

Oenothera caespitosa

Oxybaphus lineare

Oxytropis lambertii

Pediomelum megalanthum

Penstemon cyanocaulis

Penstemon moffattii

Penstemon strictus

Penstemon utahensis

Phacelia crenulata
Silene antirrhena
Sisymbrium altissimum
Sphaeralcea parvifolia
Streptanthus cordatus
Tetraneuris ivesiana
Townsendia incana

# **Lumsden Canyon**



Figure 17. Juniper/blackbrush community dominates level areas of Lumsden Canyon

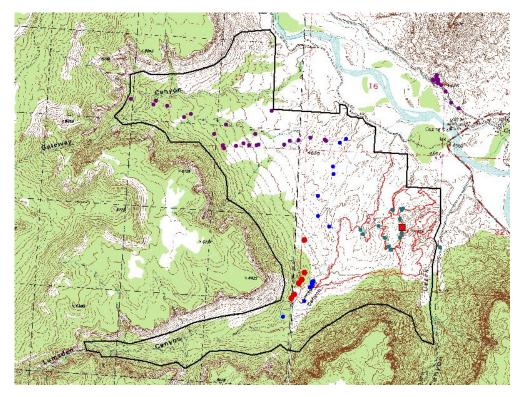


Figure 18. Lumsden Canyon with waypoints taken May 3, May 4, and May 19, 2007. Proposed new trail route in red, with waypoints along flagged route. Red circles are Utah Penstemon (*Penstemon utahensis*) locations; red square is San Juan Gilia (*Gilia haydeni*) location.

The Lumsden Canyon survey area comprises gentle slopes west of the Dolores River, leading up to steep sandstone cliffs. The site is dissected by many small washes running west to east, with infrequent ephemeral streams. The landscape is dominated by Colorado pinyon, Utah juniper, and blackbrush (Pinus edulis-Juniperus osteosperma/Coleogyne ramosissima). This community is ranked G3 S2 (globally vulnerable, imperiled in Colorado) by CNHP. It occurs extensively across the Colorado Plateau from southwestern Colorado through southern Utah into Arizona and probably also Nevada (NatureServe 2007). Soils are shallow and sandy, derived from sandstone, with some deeper alluvium at the lower elevations. Geology is mapped as Moenkopi formation (lower Triassic) and Cutler formation (lower Permian), consisting of red siltstone and sandstone, with Quaternary alluvium on the floodplain of the Dolores River. Vegetation is sparse, with much bare ground between shrubs. Common associated species are mountain pepperweed, galleta, blue grama, snakeweed, Mormon tea and yucca (Lepidium montanum, Pleuraphis jamesii, Bouteloua gracilis, Gutierrezia sarothrae, Ephedra torreyana and Yucca harrimaniae). Upper elevations are more steep and rocky, and blackbrush is replaced by mountain mahogany (Cercocarpus montanus). The community Pinus edulis/Cercocarpus montanus is ranked G5 S4. drainage in the far western part of the site has a narrow riparian area with a few cottonwoods (Figure 19). Several patches of grassland are scattered throughout the site. There is a good sized patch of sand dropseed (Sporobolus cryptandrus) at the eastern end of the site (Figure 20). Other areas that appeared from a distance to be lush meadows were disappointing, dominated by cactus, snakeweed and weedy species such as cranesbill, cheatgrass, sleepy silene, desert stickseed and small-flowered milkvetch (Erodium cicutarium, Bromus tectorum, Silene antirrhinum, Lappula redowskii and Astragalus nuttallianus) (Figure 21).

A priority for survey in this area was the route of a new trail. We walked the section of the trail that had been flagged, and listed all species encountered. Two plants that are rare in Colorado were found in Lumsden Canyon: Utah Penstemon (*Penstemon utahensis*, G4 S2) and San Juan Gilia (*Gilia haydenii*, G3 S2). (See plant species profiles for more information).



Figure 19. Cottonwoods (*Populus deltoides* ssp.wislizenii) in Lumsden Canyon

Table 4. Natural Heritage plant and community element occurrences at Lumsden Canyon

Canyon N	C N	CI I I	Gt t	EO* D. I. I
Scientific Name	Common Name	Global	State	EO* Rank and
		Rank	Rank	date documented
Gilia haydenii	San Juan Gilia	G3	S2	С
				2007
Penstemon utahensis	Utah Penstemon	G4	S2	С
				2007
Lygodesmia doloresensis**	Dolores skeleton	G1G2	S1	E
	plant			1990
Pinus edulis-Juniperus	Western slope	G4?	S3?	В
osteosperma/Coleogyne ramosissima	pinyon woodlands			1996

<sup>\*</sup>Element occurrence rank

<sup>\*\*</sup>Looked for but not found in 2007



Figure 20. Sand dropseed ( $Sporobolus\ cryptandrus$ ) grassland

Figure 21. Opening in shrubland, apparently disturbed, with weedy species.














Figure 22 – 26. Some of the common plants in Lumsden Canyon. Clockwise from upper left: claret cup cactus (*Echinocereus triglochidiatus*); cliff rose (*Purshia stansburiana*); Whipple's cactus (*Sclerocactus whipplei*); mock thrift goldenweed (*Stenotus armerioides*); intermountain peavine (*Lathyrus brachycalyx*)

## Species observed in Lumsden Canyon

(Rare plants are in bold type; non-native species are in italics)

#### Trees

Fraxinus anomala Juniperus osteosperma Pinus edulis Populus deltoides ssp. wislizenii

#### Shrubs, sub-shrubs, cacti

Amelanchier utahensis

Artemisia bigelovii

Artemisia frigida

Artemisia tridentata ssp. tridentata

Atriplex canescens

Brickellia microphylla

Cercocarpus montanus

Chryothamnus viscidflorus

Chrysothamnus nauseosus

Coleogyne ramosissima

Echinocereus triglochidiatus

Ephedra torreyana

Ephedra viridis

Fendlera rupicola

Opuntia phaeacantha

Opuntia polyacantha

Purshia stansburiana

Purshia tridentata

Rhus trilobata

Salix exigua

Sarcobatus vermiculatus

Sclerocactus whipplei

Symphoricarpus oreophilus

Typha latifolia

Yucca harrimaniae

#### Grasses

Aristida purpurea

Bouteloua gracilis

Bromus tectorum

Hesperostipa comata

Pleuraphis jamesii

Oryzopsis hymenoides

Poa fendleriana

Sporobolus cryptandrus

#### **Forbs**

Abronia elliptica

Arabis pulchra

Arabis selbyi

Artemisia ludoviciana

Asclepias cryptoceras

Astragalus amphioxys

Astragalus mollissimus

Astragalus nuttallianus

Astragalus wingatanus

Castilleja scabrida

Centaurea repens

Chaetopappa ericoides

Chamaesyce fendleri

Cryptantha flava

Cryptantha flavoculata

Cymopterus fendleri

Delphinium scaposum

Descurainia pinnata

Erigeron concinnus

Eriogonum inflatum

Erodium cicutarium

Gaillardia pinnatifida

Gilia ophthalmoides

Gutierrezia sarothrae Gymnosteris parvula

Hedysarum boreale

Heterotheca villosa

Hymenopappus filifolius

Lappula redowskii

Lathyrus brachycalyx

Lepidium lasiocarpum

Lepidium montanum

Lithospermum incisum

Machaeranthera grindelioides

Medicago officinale

Meysinium puberulum

Mirabilis multiflora

Oenothera caespitosa

Penstemon cyanocaulis

#### **Penstemon utahensis**

Phacelia crenulata

Physaria acutifolia

Plantago patagonica

Silene antirrhina

Sisymbrium altissimum Sphaeralcea parvifolia Stanleya pinnata Stenotus armerioides Streptanthus cordatus Tetraneuris ivesiana Townsendia incana Vulpia octoflora

## Lumsden Canyon, north section

#### Trees

Juniperus osteosperma Pinus edulis

Shrubs, sub-shrubs, cacti Amelanchier utahensis Artemisia bigelovii Artemisia tridentata ssp. tridentata Atriplex canescens Cercocarpus montanus Coleogyne ramosissima Echinocereus triglochidiatus Ephedra torreyana Ephedra viridis Fendlera rupicola Fraxinus anomala Opuntia phaeacantha Opuntia polyacantha Purshia stansburiana Sclerocactus parviflorus

Yucca harrimaniae

Sclerocactus whipplei Symphoricarpus oreophilus

#### Grasses

Aristida purpurea Bouteloua gracilis Bromus tectorum Erioneuron pilosum Hesperostipa comata Pleuraphis jamesii Oryzopsis hymenoides Poa fendleriana Vulpia octoflora

#### **Forbs**

Abronia elliptica

Arabis pulchra

Arabis selbyi

Artemisia ludoviciana

Stenotus armerioides

Astragalus amphioxys

Astragalus mollissimus

Astragalus nuttallianus

Astragalus wingatanus

Castilleja chromosa

Chaetopappa ericoides

Chamaesyce fendleri

Cryptantha flava

Cryptantha flavoculata

Cymopterus fendleri

Delphinium scaposum

Descurainia pinnata

Draba cuneifolia

#### **Penstemon utahensis**

Erigeron concinnus

Eriogonum inflatum

Eriogonum lonchophyllum

Erodium cicutarium

Gilia ophthalmoides

Gutierrezia sarothrae

Hedysarum boreale

Heterotheca villosa

Hymenopappus filifolius

Lappula redowskii

Lathyrus brachycalyx, wp 35

Lepidium lasiocarpum

Lepidium montanum

Lesquerella rectipes

Lithospermum incisum

Machaeranthera grindelioides

Mirabilis multiflora

Oenothera albicaulis

Oenothera cespitosa

Penstemon moffattii

Phacelia crenulata

Phlox longifolia

Physaria acutifolia

Plantago patagonica

Platyschkuhria integrifolia Senecio multilobatus Silene antirrhenum Sisymbrium altissimum Sphaeralcea parvifolia Stenotus armerioides Streptanthella longirostis Streptanthus cordatus Tetraneuris ivesiana Townsendia incana

#### New trail route, Lumsden Canyon

#### Trees

Fraxinus anomala Juniperus osteosperma Pinus edulis

#### **Shrubs**

Artemisia tridentata ssp. tridentata Atriplex canescens Coleogyne ramosissima Ephedra viridis Opuntia phaeacantha Opuntia polyacantha Purshia stansburiana Yucca harrimaniae

#### Grasses

Achnatherum hymenoides Aristida purpurea Bouteloua gracilis Bromus tectorum Elymus elymoides Erioneuron pilosum Hesperostipa comata Pleuraphis jamesii Vulpia octoflora

#### **Forbs**

Abronia elliptica Arabis lignifera Astragalus amphioxys Astragalus nuttallianus Astragalus wingatanus Castilleja scabrida Chaetopappa ericoides

Chamaesyce fendleri

Cryptantha flava

Cymopterus fendleri

Descurainia pinnata

## Gilia haydenii

Eriastrum diffusum

Erodium cicutarium

Gaillardia pinnatifida

Gilia ophthalmoides

Gutierrezia sarothrae

Hedysarum boreale

Heterotheca villosa

Hymenopappus filifolius

Lepidium montanum

Macheranthera grindelioides

Meysineum puberulum

Oenothera cespitosa

Penstemon moffattii

Phacelia crenulata

Phlox hoodii

Physaria acutifolia

Plantago patagonica

Silene antirrhena

Sphaeralcea coccinea

Sphaeralcea parviflora

Stanleya pinnata

Stenotus armerioides

Tetraneuris ivesiana

Townsendia incana

## Lumsden Canyon species lists combined

#### Trees

Fraxinus anomala

Juniperus osteosperma

Pinus edulis

Populus deltoides ssp. wislizenii

#### Shrubs, sub-shrubs, cacti

Amelanchier utahensis

Artemisia bigelovii

Artemisia frigida

Artemisia tridentata ssp. tridentata

Atriplex canescens

Brickellia microphylla Cercocarpus montanus Chryothamnus viscidflorus Chrysothamnus nauseosus Coleogyne ramosissima

Echinocereus triglochidiatus

Ephedra torreyana

Ephedra viridis

Fendlera rupicola

Opuntia phaeacantha

Opuntia polyacantha

Purshia stansburiana

Purshia tridentata

Rhus trilobata

Salix exigua

Sarcobatus vermiculatus

Sclerocactus parviflorus

Sclerocactus whipplei

Symphoricarpus oreophilus

Typha latifolia

Yucca harrimaniae

#### Grasses

Achnatherum hymenoides

Aristida purpurea

Bouteloua gracilis

Bromus tectorum

Elymus elymoides

Erioneuron pilosum

Hesperostipa comata

Pleuraphis jamesii

Poa fendleriana

Sporobolus cryptandrus

Vulpia octoflora

#### **Forbs**

Abronia elliptica

Arabis pulchra

Arabis selbyi

Arabis sp. cf. lignifera

Artemisia ludoviciana

Asclepias cryptoceras

Astragalus amphioxys

Astragalus molissimus

Astragalus nuttallianus

Astragalus wingatanus

Castilleja chromosa

Castilleja scabrida

Centaurea repens

Chaetopappa ericoides

Chamaesyce fendleri

Cryptantha flava

Cryptantha flavoculata

Cymopterus fendleri

Delphinium scaposum

Descurainia pinnata

Draba cuneifolia

Eriastrum diffusum

Erigeron concinnus

Eriogonum inflatum

Eriogonum lonchophyllum

Erodium cicutarium

Gaillardia pinnatifida

## Gilia haydenii

Gilia ophthalmoides

Gutierrezia sarothrae

Gymnosteris parvula

Hedysarum boreale

Heterotheca villosa

Hymenopappus filifolius

Lappula redowskii

Lathyrus brachycalyx

Lepidium lasiocarpum

Lepidium montanum

Lesquerella rectipes

Lithospermum incisum

Macheranthera grindelioides

Medicago officinale

Meysinium puberulum

Mirabilis multiflora

Oenothera albicaulis

Oenothera cespitosa

Penstemon cyanocaulis

Penstemon moffattii

#### Penstemon utahensis

Phacelia crenulata

Phlox hoodii

Phlox longifolia

Physaria acutifolia

Plantago patagonica

Platyschkuhria integrifolia

Senecio multilobatus

Silene antirrhena
Sisymbrium altissimum
Sphaeralcea coccinea
Sphaeralcea parviflora
Stanleya pinnata
Stenotus armerioides
Streptanthella longirostis
Streptanthus cordatus
Tetraneuris ivesiana
Townsendia incana
Vulpia octoflora

## **Sinbad Valley**



Figure 27. Sinbad Valley, with gypsum outcrops in background.

Sinbad Valley is one of several parallel northwest-southeast trending valleys that were formed by the collapse of ancient salt domes. Others in western Colorado are Paradox Valley, Dry Creek Basin, Big Gypsum Valley and Disappointment Valley to the south. The valley was formed by a large sea embayment separated from the remaining sea that covered this area in the Pennsylvanian age. Upon evaporation of this sea, its salts became concentrated in domes overlain with sedimentary rock. Once these sedimentary rocks were breached by erosion, the domes, comprised of soluble salt and gypsum, were washed away and the flanking structures collapsed, leaving broad valleys.

Sinbad Valley contains the headwaters of Salt Creek, a tributary of the Dolores River. Geology of the western part of the site is mapped as the Hermosa Formation, consisting of arkosic sandstone, conglomerate, shale, and limestone. The Paradox member of this formation, containing gypsum and salt, forms low, barren hills which support two rare plant species, Gypsum Valley cat's-eye (*Cryptantha gypsophila*) and dwarf sand-verbena (*Abronia nana*). The flood plain of the north branch of Salt Creek is mapped as Eolian deposits, and east of that, a strip of higher elevation land is mapped as Cutler and Moenkopi formations.

The valley bottom is dominated by Wyoming sagebrush (*Artemisia tridentata* ssp. *wyomingensis*), surrounded by pinyon-juniper woodlands. Barren hills of gypsum outcrop along the north side of the valley.

In addition to the rare plants found on the gypsum outcrops, canyon bog orchid (*Limnorchis ensifolius*) was documented along upper Salt Creek in 1994, and two populations of long-flower cat's-eye (*Cryptantha longiflora*) occur in the pinyon-juniper woodland. A state-rare plant community, alkali bulrush marsh (*Schoenplectus maritimus* herbaceous vegetation), an emergent wetland ranked G4 S2, was documented along Salt Creek on the east side of the valley.

There are abundant lichens that have yet to be identified growing with the *Cryptantha* on the gypsum soils (Figure 28). Three rare lichen species were found in similar habitat in Big Gypsum Valley (St. Clair 2005), and may occur in Sinbad Valley as well.

The valley appears to be popular for off-road vehicles, and tracks were observed in the rare plant populations in spite of signing limiting use to established roads and trails (Figures 30, 31). When these were reported to BLM, they responded rapidly by posting signs at the base of one of the hills.

Table 5. Natural Heritage element occurrences at Sinbad Valley

Scientific Name	Common Name	Global Rank	State Rank	EO* Rank and date documented
Cryptantha gypsophila	Gypsum Valley cat's-eye	G1	S1	B, 2007
Cryptantha gypsophila	Gypsum Valley cat's-eye	G1	S1	B, 2007
Abronia nana	Dwarf sand- verbena	G4	S1	A, 2007
Cryptantha longiflora	Long-flower cat's- eye	G3	S3	B, 2007
Cryptantha longiflora	Long-flower cat's- eye	G3	S3	B, 2007
Phacelia constancei	Constance's Phacelia	G4	S1	C, 1988
Limnorchis sparsiflora	Canyon bog orchid	G4G5T4?	S3	E, 1994
Schoenplectus maritimus herbaceous vegetation	Alkali bulrush marsh	G4	S2	C, 2001

<sup>\*</sup>Element occurrence rank



Figure 28. Gypsum knoll with lichens and *Cryptantha gypsophila* 

Figure 29. Wilderness Study Area supports a population of *Cryptantha gypsophila* on light colored gypsum hill.







Figures 30, 31. In spite of designation as a limited use area, left, off road vehicles have damaged rare plant habitat, right. BLM has now installed signs at the base of this hill to limit use.

## Species observed in Sinbad Valley

(Rare plants are in bold type; non-native species are in italics)

#### **Trees**

Juniperus osteosperma Pinus edulis

#### Shrubs

Artemisia nova
Artemisia tridentata ssp. tridentata
Artemisia tridentata ssp. wyomingensis
Chrysothamnus nauseosus
Fendlera rupicola,
Opuntia phaeacantha
Opuntia polyacantha
Pediocactus simpsonii
Purshia stansburiana
Purshia tridentata

#### Grasses

Aristida purpureus Bouteloua gracilis *Bromus tectorum* Pleuraphis jamesii Oryzopsis hymenoides

Sarcobatus vermiculatus Tamarix ramosissima

#### **Forbs**

Astragalus amphioxys
Astragalus wingatanus
Collomia linearis
Cryptantha flavoculata.
Cryptantha gypsophila
Cryptantha longiflora

Cymopterus fendleri
Delphinium scaposum
Descurainia pinnata
Eriastrum diffusum
Eriogonum lonchophyllum
Erodium cicutarium
Gutierrezia sarothrae
Hedysarum boreale
Hymenopappus filifolius
Lappula redowskii

Lepidium montanum Lithospermum incisum Oenothera albicaulis Phlox longifolia Physaria acutifolia Senecio multilobatus Sphaeralcea parvifolia Stanleya pinnata Stenotus armerioides Tetraneuris ivesiana Townsendia incana

## Lygodesmia doloresensis Tomb. (Dolores skeleton plant)

#### **Taxonomy**

Class: Dicotyledoneae Order: Asterales Family: Asteraceae

#### **Taxonomic Comments:**

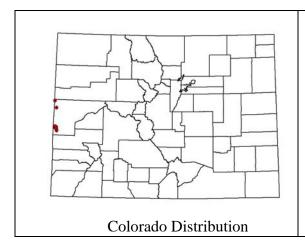
First described in 1970. Type locality is 6.4 miles south of Gateway.

Legitimacy of this taxon as a species has been questioned. Some scientists consider it to be a variety of the more common Lygodesmia grandiflora. It is included in the Flora of North America (2007) as L. grandiflora var doloresensis (Tomb) S. L. Welsh.



## CNHP Ranking: G1G2 S1 (Critically imperiled to imperiled globally)

## State/Federal Status: BLM sensitive species list June 2000



**Description** and Phenology: Lygodesmia doloresensis is a pink flowered, broomy plant with reduced leaves, appearing to be nearly all stem. Like other members of its tribe, it has milky juice. Each head has (usually) five ray flowers, which distinguish it from the closely related L. grandiflora with 8 or more rays. It is similar to L. grandiflora var. dianthopsis, which is distinguished by being less branched and by having broader leaves (FNA 2007). Plants begin flowering in late May and early June.

Habitat Comments: Sandy soils in the desert shrub and pinyon-juniper zone, on benches in the valley. Many of the known occurrences are along roads, and there are fewer plants away from disturbed roadsides.

Global Range: United States, Colorado and Utah in the Dolores River Valley. Ranked S1 (imperiled) in Utah.

**State Range:** Mesa County, Dolores River Valley. The Gateway area has the largest number of individuals known. Two other occurrences have been documented to the north, in Rabbit Valley and the Baxter Pass area. Another new occurrence (or possibly new information on one of the existing occurrences) was found in Rabbit Valley, Mesa County, in 2007 (Anna Lincoln, pers. comm.), and will be surveyed further in 2008. A

single record from San Miguel County is questionable and is therefore not shown on the distribution map. Utah occurrences are restricted to the Dolores River north of Gateway.

**Distribution/Abundance:** There were 12 occurrences documented in the CNHP database at the beginning of this project. However, six of these have been combined into a single occurrence due to their close proximity, leaving a total of seven occurrences. Additional surveys of a new population in Rabbit Valley may add to the number of occurrences known. The Gateway area has several thousand individuals. The single occurrence near Baxter Pass had only a few scattered individuals and is not considered viable. Plants located in 2007 were within the known range of the species.

Known Threats and Management Issues: Cattle grazing, recreation, road building and maintenance are potential threats. The majority of the plants in the Gateway area are along roadsides, and may be threatened by road improvements and maintenance. The fact that more plants are growing under cacti and other shrubs, rather than in the open, suggests that the plants are affected by grazing (probably trampling more than herbivory).



Figure 32. Habitat of *Lygodesmia doloresensis* at base of The Palisade. Flags mark plants counted.

Cryptantha gypsophila (Gypsum Valley cat-eve)

## **Taxonomy**

Class: Dicotyledoneae Order: Lamiales

Family: Boraginaceae

#### **Taxonomic Comments:**

In 2004, Cryptantha gypsophila was described as a new species (Reveal 2004). It is similar to the more common C. paradoxa, and several herbarium specimens previously identified as C. paradoxa have been annotated to C. gypsophila.




Photo CNHP by Peggy Lyon

## CNHP Ranking: G1G2 S1S2 (Critically imperiled globally)

State/Federal Status: None



Colorado Distribution

Description and Phenology: Cryptantha gypsophila plants are low, densely tufted herbaceous perennials, 0.3-2.5 dm high, 0.5-4 dm across, with a highly branched, woody caudex system arising from a deeplyseated taproot. Leaves are glabrous on top and have appressed pustulate-based bristles on lower surface. Basal leaves are tufted, narrowly oblanceolate to narrowly spatulate, 1-2.5 (3) cm long, 1.5-3 mm wide. Cauline leaves are scattered, oblanceolate to spatulate, 1-4 cm long, 2-4 (5) mm wide. Stems are erect and softly hairy. The calyx is turbinate, with segments narrowly lanceolate, 4-6 mm long in anthesis, (4) 6-9 mm long in fruit. The corolla is white with yellow fornices, about 10-12 mm long, prominently exserted from the calyx. Usually all 4 nutlets mature, and are rugose-tuberculate on both surfaces. Styles surpass the nutlet by 4-7 mm (Reveal 2004). Similar to the more common Cryptantha paradoxa, C. gypsophila can be distinguished in the field by its glabrous upper leaf surfaces. Plants in Sinbad Valley flowered in late April, 2007.

**Habitat Comments**: Cryptantha gypsophila is often the dominant vascular plant on the grayish, near-barren gypsum hills of the Paradox Member of the Hermosa Formation in western Colorado (Reveal 2004). It is also found on other barren shale substrates in the area. In some sites, the dominant species is a whitish gray cryptobiotic lichen. In a 2005 survey of associated lichens, over 20 lichen species were identified, including three that are globally rare (St. Clair 2005). Cryptantha gypsophila is found on light gray soils, and is absent from the adjacent more reddish-brown soils. Associated vascular plant species at Sinbad Valley include big sagebrush, blue grama, galleta, Townsend's Easter daisy, and spearleaf buckwheat (*Artemisia tridentata* ssp. *tridentata*, *Bouteloua gracilis*, *Pleuraphis jamesii*, *Townsendia incana*, *and Eriogonum lonchophyllum*). A potential pollinator, a fly-like bee with a long proboscis, was observed visiting *C. gypsophila* in Sinbad Valley.

Global Range: Endemic to western Colorado.

**State Range**: Mesa, San Miguel and Montrose counties, primarily in Sinbad Valley, Big Gypsum Valley and Disappointment Valley. Populations are known from Sinbad Valley in southwestern Mesa Co., Big Gypsum Valley and adjacent Little Gypsum Valley in northwestern San Miguel Co. and extreme southwestern Montrose Co., and from Disappointment Valley (San Miguel Co). It was recently also found in Spring Creek Basin, north of Disappointment Valley (Lyon 2005). The area within which all but one site are located is approximately 22 X 7 miles. The occurrence in Sinbad Valley is about 24 miles north of the nearest southern site.

**Distribution/Abundance:** Currently, the species is known from only eleven locations in western Colorado, in Mesa, Montrose, San Miguel and Dolores counties. However, further survey work is expected to add more locations. The species has probably been overlooked in the past, due to its close resemblance to *C. paradoxa*. Although the species is locally common, with thousands of individuals at a site, it is very restricted as to habitat and geographic range.

**Known Threats and Management Issues**: ATV off-road use may threaten some populations. Invasion of exotic species such as cheatgrass (*Bromus tectorum*) may be a threat. No plants have been observed in areas dominated by cheatgrass (Lyon 2005). It does not grow in naturally moist or irrigated areas.



Habitat of *Cryptantha gypsophila* in Sinbad Valley

Astragalus piscator Barneby & Welsh (Fisher Towers milkvetch)

#### **Taxonomy**

Class: Dicotyledoneae Order: Fabales

Family: Fabaceae

#### **Taxonomic Comments:**

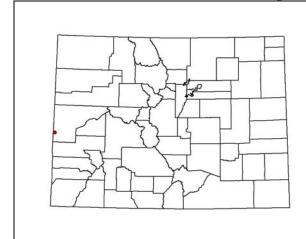
First described in 1986 (Barneby 1986) . A. piscator is related to A. musiniensis, A. amphioxys and A. chamaeleuce.



Photo CNHP by Peggy Lyon

CNHP Ranking: G2G3 S1 (Globally imperiled, very rare in Colorado)

State/Federal Status: BLM sensitive species list June 2000



**Description and Phenology:** Astragalus piscator is a short-lived perennial, with three to ten pink "pea type" flowers on leafless stems. Stems are erect when in flower, and often spread out at the base of the leaves when in fruit. The foliage is covered with appressed hairs and is yellowish-green on top and gray-green below. Astragalus piscator is similar to A. amphioxys, which is common in the Gateway area. It can be distinguished in the field by its narrower, more pointed leaflets and lighter flower color. Plants flower in April, and by April 30, 2007, many were already in fruit.

**Habitat Comments**: Astragalus piscator grows on sandy soils of valley benches and in gullied foothills. In Gateway it is found on slightly gravelly soils with mixed red and white particles (see photo above). At Gateway, it was often found on the sides of dry gullies.

**Global Range**: United States: in Utah (San Juan, Grand and Wayne counties) and http://www.swcoloradowildflowers.com/Colorado (Mesa County). Reported from Arizona. Ranked S2 (imperiled) in Utah.

State Range: Mesa County, Gateway area only.

**Distribution/Abundance:** Abundance in Utah is not known. There are estimated to be more than 2000 individuals in the Gateway area.

**Results of 2007 rare plant survey:** The existing record for the species along CR 4.2 was updated, and plants counted. A new sub-population was found farther east, behind the shooting range and community center, on BLM land. For future monitoring, the following counts were made along Road 4.2, beginning at (NAD 83, zone 12) 4283867.4N; 675482.4E at a pullout on the north side of the road, and continuing at 3 more pullouts, ending at 4284917.5N; 675339.8E:

Pullout 1: 140 individuals

Pullout 2: 538 Pullout 3: 428 Pullout 4: ca. 300

About 1000 plants were counted at the new area behind the community center, but this does not represent the entire population.

**Known Threats and Management Issues**: Road maintenance and off-road vehicle use threaten the population along 4.2 Road. Off-road vehicles also threaten the new population found on the south side of the Palisade.



Figure 34. Habitat of Astragalus piscator on lower slopes of The Palisade at Road 4.2.

# Astragalus equisolensis Barneby (Horseshoe milkvetch)

(Astragalus desperatus M. E. Jones var. neeseae Barneby)

# **Taxonomy**

Class: Dicotyledoneae

Order: Fabales Family: Fabaceae

**Taxonomic Comments**: Also known as

Astragalus desperatus M.E. Jones

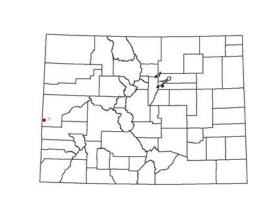
var. neeseae Barneby.



Photo by S. Welsh, from Utah Rare Plant field Guide

**CNHP Ranking**: G5T1 S1 Astragalus desperatus is globally secure as a species (G5), but variety neeseae is critically imperiled globally (T1). A rank of T1 (for taxon) is considered equivalent to a rank of G2.

**State/Federal Status:** Formerly a candidate for listing under the Endangered Species Act, the species was removed from consideration by the U. S. Fish and Wildlife Service. The agency based its decision on the population numbers in Utah, which do not appear to be declining, and the discovery of the species in Colorado (Federal Register 9-12-2006).



Colorado distribution

**Description and Phenology:** Astragalus equisolensis is a perennial plant with leafless flower stems and typical pea flowers The wings and keel are purple, while the banner (large top petal) is bicolored – purple with white stripes.

It was in flower on May 20, 2007.

Habitat Comments: A. equisolensis is associated with mixed desert and salt desert shrub vegetation communities that are generally dominated by sagebrush, shadscale and horsebrush. The population on The Palisade was in an open pinyon-juniper/blackbrush community at 5150 ft. Associated species were Eriogonum palmerianum, Gilia opthalmoides, Hesperostipa neomexicana and Brickellia longifolia.

Global Range: United States: Utah and Colorado

State Range: Mesa County, Dolores River Valley only.

**Distribution/Abundance:** Surveys in 1992 estimated the population at 10,000 in Utah and there is no recent information indicating it has declined (USFWS); the Colorado population is a recent discovery, and its abundance is not known.

**Known Threats and Management Issues**: Potential energy production and recreational impacts. More survey is needed to determine abundance in Colorado.

# Cryptantha longiflora (A.Nelson) Payson (Long-flower cat's-eye)

### **Taxonomy**

Class: Dicotyledoneae Order: Lamiales Family: Boraginaceae

**Taxonomic Comments**: First described in 1899. The type locality is in Mesa County. Weber (2006) has placed this and all perennial species of Cryptantha in

the genus *Oreocarya*.



CNHP Ranking: G3 S3 (Vulnerable globally and in Colorado)

State/Federal Status:.None



## **Description and Phenology:**

Cryptantha longiflora is a short-lived perennial, oe possibly biennial, 0.8 to 3 (5) dm tall, with one to several stems. It is one of the most stiffly pubescent of the Cryptanthas in Colorado. It has pustulate hairs on both leaf surfaces. Flowers are white with yellow fornices, with a tubular section 12 to 14 mm long.

**Habitat Comments**: It is found in salt desert shrub and pinyon-juniper communities. Associated species in Sinbad Valley and Salt Creek include Fendlera rupicola, Lepidium montanum, Penstemon strictus, Townsendia incana, Cryptantha flava, Erigeron concinnus, Hedysarum boreale, Sphaeralcea parvifolia, Schoencrambe linifolia, Cryptantha flavoculata and Astragalus wingatanus.

Global Range: Colorado and Utah (Emery and Grand counties). Ranked S2 (imperiled) in Utah.

State Range: Mesa, Delta and Montrose counties.

**Distribution/Abundance:** There are 40 occurrences in the CNHP database, not including the two documented in 2007. Some occurrences have thousands of individuals.

**Known Threats and Management Issues**: trampling, off road vehicles, and weed invasion are potential threats.




Figure 35. Habitat of *Cryptantha longiflora* in Salt Creek Canyon (downstream from Sinbad Valley).

# Eriogonum palmerianum Reveal (Palmer buckwheat)

### Taxonomy

Class: Dicotyledoneae Order: Polygonales Family: Polygonaceae

#### **Taxonomic Comments:**

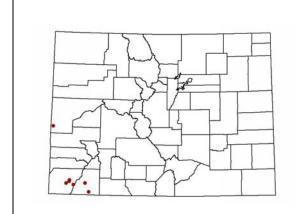
Eriogonum palmerianum Reveal published in P. A. Munz, Suppl. Calif. Fl. 58. 1968. Palmer's wild buckwheat.



Photo by Michael L Charters, Fall Blooming Plants of the Mojave, online at http://www.calflora.net/eastmojave

# CNHP Ranking: G3 S2 (Globally vulnerable, rare in Colorado)

#### State/Federal Status: None



Colorado Distribution

# **Description and Phenology:**

Plants are low spreading to erect annuals (0.5-) 1-3 dm, mostly floccose to tomentose. Leaves are a basal rosette. Leaf blades are suborbicular to cordate, 0.5-1.5 X 0.5-2 cm, densely white to grayish tomentose abaxially, less so to glabrate and often greenish adaxially; petioles 1-4 cm, floccose. Flowering stems mostly erect, 3-8 cm. Inflorescence forming open crowns of few branches, 0.5-2.5 dm with tips curved outwardly; bracts 3, scalelike, 0.5-3 mm. Peduncles lacking. Involucres campanulate, 1.5-2 X 1.5-2 mm. teeth 5, 0.2-0.2 mm. flowers white to pink or rarely pale yellowish, 1.5-2 mm, glabrous. Flowers from spring to fall.

**Habitat comments:** Sandy to gravelly washes, flats and slopes in saltbush, greasewood, creosote bush, blackbrush and sagebrush communities, and in pinyon-juniper woodlands, from 2000 to 7500 ft (Welsh 1993).

**Global Range:** *Eriogonum palmerianum* occurs in six western states: Arizona, New Mexico, California, Nevada, Utah and Colorado. It is unranked in all but Colorado.

State Range: Mesa and Montezuma counties.

**Distribution/Abundance:** There are currently three occurrences in the CNHP database, not including the new occurrence found on the east side of the Palisade in 2007.

**Known Threats and Management Issues**: Weed invasion and recreational impacts are potential threats.

# Gilia haydenii Gray (San Juan Gilia)

## **Taxonomy**

Class: Dicotyledoneae Order: Solanales

Family: Polemoniaceae

#### **Taxonomic Comments:**

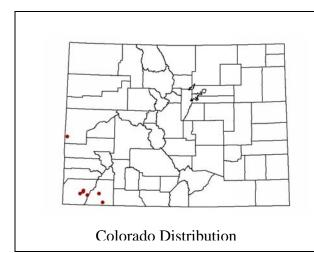
Townshend Brandegee made the discovery of *Gilia haydenii* on the Hayden Survey of 1874 in Colorado. In Brandegee's "Flora of Southwestern Colorado" report in the Hayden Survey report of 1876, he said of the plant, "[It is] a handsome species common upon the mesas of the Mancos [River]...." (Schneider 2007)



Photo courtesy of Al Schneider, Copyrighted 2001 - 2007 by Al and Betty Schneider.

# CNHP Ranking: G3 S2 (Globally vulnerable, rare in Colorado)

State/Federal Status: None



**Description and Phenology:** Flowers are quite small in an open spray at the top of a swaying 8 to 15 inch slender stalk. Notice the typical Gilia scalloped, basal rosette of leaves at the bottom of the flower stalks and behind the ruler. (Schneider 2007)

Habitat comments: Dry places, often on clay knolls or shaley sandstone outcrops, from desert shrub to ponderosa pine communities, often in pinyon-juniper (Cronquist 1984).

**Global Range**: Western Colorado, eastern Utah and northwestern New Mexico. Ranked S1 in Utah, and apparently uncommon in New Mexico.

**State Range**: Mesa, Montezuma and La Plata counties. The 2007 record from Gateway is the first from Mesa County.

**Distribution/Abundance:** There are now seven records of the species in the CNHP data system, including the new one found in Lumsden Canyon in 2007. The population in Lumsden Canyon was small, with about 30 plants, and was ranked C (Fair).

**Known Threats and Management Issues**: Recreational use may impact the Mesa County population. The Lumsden Canyon population occurred along the route planned for a new trail. Gateway Canyons management was informed, and the trail can be rerouted slightly uphill to avoid the plants, as well as a dangerous steep hillside.



Figure 36. Habitat of Gilia haydenii in Lumsden Canyon.

# Abronia nana S. Wats. (Dwarf sand-verbena)

## Taxonomy

Class:Dicotyledoneae Order: Caryophyllales Family: Nyctaginaceae

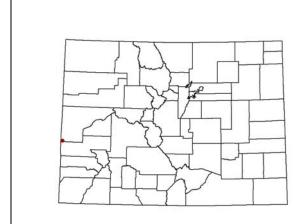
**Taxonomic Comments**: There are three varieties of *Abronia nana*. Ours is var. *nana*. Others are var. *covillei* in California and Nevada and var. *harrisii* in Utah.



Photo CNHP by Peggy Lyon

## CNHP Ranking: G4 S1. (Apparently secure globally but very rare in Colorado)

#### State/Federal Status: None



Colorado Distribution

#### **Description and Phenology:**

A dwarf version of the more common *Abronia elliptica*, *Abronia nana* is scapose, from 5 to 16 cm tall. Leaves are glandular. Rose to white flowers are arranged in a head.

Habitat Comments: Salt desert shrub and pinyon-juniper communities. In Sinbad Valley, growing with *Cryptantha gypsophila* on barren hills of the Paradox member of the Hermosa Formation. Other associated species were Wyoming sagebrush, winterfat and globe mallow (*Artemisia tridentata* ssp. *wyomingensis, Krascheninnikovia lanata*, and *Sphaeralcea parviflora*).

**Global Range**: *Abronia nana* is known from California, Nevada, Arizona, Utah and Colorado. It is ranked S3 (vulnerable) in Utah, and not ranked in California, Nevada or Arizona.

**State Range**: *Abronia nana* is known in Colorado only from Sinbad Valley. There are three specimens in the CU herbarium, collected from the same area in 1987, 1988 and 1995. However, the occurrence documented in 2007 is the first for the CNHP database.

**Distribution/Abundance:** Abundance outside Colorado is not known. The population in Sinbad Valley is estimated at over 500 individuals.

**Known Threats and Management Issues**: The same threats that apply to *Cryptantha gypsophila*, namely off road vehicle use, apply to this species. Invasion of exotic species such as cheatgrass (*Bromus tectorum*) may be a threat. No plants have been observed in areas dominated by cheatgrass (Lyon 2005). It does not grow in naturally moist or irrigated areas.



Figure 37. Habitat of Abronia nana in Sinbad Valley.

# Penstemon utahensis Eastwood (Utah penstemon)

### Taxonomy

Class: Dicotyledoneae Order: Scrophulariales Family: Scrophulariaceae

**Taxonomic Comments**: originally described by Alice Eastwood, added to the Colorado Flora in

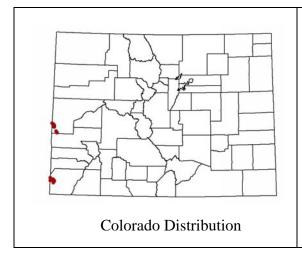
1979 (Weber et al 1979).

.



CNHP Ranking: G4 S2 (Apparently secure globally, rare in Colorado)

State/Federal Status: None



**Description** Phenology: This and spectacular bright red to magenta Penstemon has widely flaring corolla lobes and glaucous leaves. It is one of only four red *Penstemons* found in western Colorado. The widely spreading lower lip is unusual in red Penstemons, and provides a landing platform for pollinators (Nold 1999). Plants bloom from April to June.

**Habitat Comments**: Sandy soils, rocky slopes in the pinyon-juniper zone.

**Global Range**: United States. Colorado, California, Utah, Nevada and Arizona. Ranked S2 (imperiled) in Colorado and California. Not ranked in Utah, Nevada or Arizona.

State Range: Peripheral from Utah in Mesa and Montezuma counties.

**Distribution/Abundance:** In the Gateway area, we found *P. utahensis* to be frequent, but widely scattered and never in great abundance. Groups of 5 to 10 plants were common.

For comparison, the largest known Colorado population, in Montezuma County, has over 200 individuals.

**Known Threats and Management Issues**: Recreation impacts from hiking, collecting and off-road vehicles are potential threats to this and all rare species in the area.



Figure 38. Habitat of *Penstemon utahensis* in Lumsden Canyon

#### References

- Barneby, R. C. and S. Welsh. 1986. A new species of *Astragalus (A. piscator)* from southeastern Utah. Great Basin Naturalist 45.551-552.
- Colorado Natural Heritage Program. 2007. Biotics database, element occurrence records. Data from field surveys. Colorado Natural Heritage Program, Colorado State University, Fort Collins, CO.
- Cronquist, A., A. H. Holmgren, N. H. Holmgren, J. L. Reveal, and P. K. Holmgren. 1984. Intermountain Flora: Vascular Plants of the Intermountain West, U. S. A., Vol. 4, Subclass Asteridae (except Asteraceae). N.Y. Botanical Garden, Bronx. 573 pp.
- Flora of North America Vol. 5 [online] http://www.efloras.org/florataxon.aspx?flora\_id=1&taxon\_id=250033128

Flora of North America. 2007. Vol. 19 [online] http://www.efloras.org/florataxon.aspx?flora\_id=1&taxon\_id=250068579

- Harrington, H. 1957. Manual of the Plants of Colorado: For The Identification Of The Ferns And Flowering Plants Of The State. Sage Books. Denver.
- Higgins, L. C. 1971. A revision of *Cryptantha* subgenus *Oreocarya*. Brigham Young Univ. Sci. Bull. Biol. Ser. 13(4): 1-63.
- Higgins, L. C. 2003. Boraginaceae, pp. 46-69. In: S. L. Welsh, N. D. Atwood, S. Goodrich & L. C. Higgins, eds., A Utah flora. Provo, Utah: Print Services, Brigham Young University.
- Hultén, E. 1968. Flora of Alaska and Neighboring Territories: A Manual of the Vascular Plants. Stanford University Press, CA.
- Kartesz, J. T. 1994. A Synonymized Checklist of the Vascular Flora of the United States, Canada and Greenland. 2<sup>nd</sup> ed. 2 vol. Timber Press, Portland OR.
- Lyon, M. J. 2005. Colorado Natural Heritage Program. Rare Plant Survey of San Juan Public Lands.
- NatureServe. 2007. NatureServe Explorer: An online encyclopedia of life [web application]. Version 6.1. NatureServe, Arlington, Virginia. Available http://www.natureserve.org/explorer.
- Neese, E., and S.L. Welsh. 1981. *Astragalus Section Desperati (Leguminosae)* and a New Species from the Uinta Basin of Utah. Rhodora 83:455-460.
- Nold, Robert. 1999. Penstemons. 259 pp. Timber Press, Portland OR.
- Payson, E. B. 1927. A monograph of the section *Oreocarya* of *Cryptantha*. Ann. Missouri Bot. Gard. 14: 211-358.
- Reveal, James A. 2004. An Array of Botanical Images. *Cryptantha gypsophila*, sp. nov. Available online at http://www.life.umd.edu/emeritus/reveal/pbio/RevealSlides/boracrygyp.html
- Schneider, Al. 2007. Southwest Colorado Wildflowers. Online at http://www.swcoloradowildflowers.com/
- St. Clair, Larry. 2005. Lichen Communities of Selected Gypsiferous Sites in Big Gypsum Valley, San Miguel County, Colorado. Report to CNHP and BLM. Brigham Young University, Provo UT.

- USDA, NRCS. 2007. The PLANTS Database (http://plants.usda.gov, 11 January 2007). National Plant Data Center, Baton Rouge, LA 70874-4490 USA.
- Weber, W. A., B. C. Johnston, & D. Wilkin. Additions to the flora of Colorado, VI. Phytologia 41:486-500.
- Weber, W. and R.Wittman. 2001. Colorado Flora Western Slope. Third edition. Colorado Associated University Press.
- Weber, William A. and R.C. Wittmann. Catalog of the Colorado Flora: A Biodiversity Baseline. University Press of Colorado, Niwot, CO
- Welsh, S. L., N. D. Atwood, S. Goodrich, L. C. Higgins. 1993. A Utah Flora. Brigham Young University, Provo UT.

# Appendix I

# The Natural Heritage Ranking System

Key to the functioning of Natural Heritage Programs is the concept of setting priorities for gathering information and conducting inventories. The number of possible facts and observations that can be gathered about the natural world is essentially limitless. The financial and human resources available to gather such information are not. Because biological inventories tend to be under-funded, there is a premium on devising systems that are both effective in providing information that meets users' needs and efficient in gathering that information. The cornerstone of Natural Heritage inventories is the use of a ranking system to achieve these twin objectives of effectiveness and efficiency.

Ranking species and ecological communities according to their imperilment status provides guidance for where Natural Heritage Programs should focus their information-gathering activities. For species deemed secure, only general information needs to be maintained by Natural Heritage Programs. Fortunately, the more common and secure species constitute the majority of most groups of organisms. On the other hand, for those species that are by their nature rare, more detailed information is needed. Because of these species' rarity, gathering comprehensive and detailed population data can be less daunting than gathering similarly comprehensive information on more abundant species.

To determine the status of species within Colorado, CNHP gathers information on plants, animals, and plant communities. Each of these elements of natural diversity is assigned a rank that indicates its relative degree of imperilment on a five-point scale (for example, 1 = extremely rare/imperiled, 5 = abundant/secure). The primary criterion for ranking elements is the number of occurrences (in other words, the number of known distinct localities or populations). This factor is weighted more heavily than other factors because an element found in one place is more imperiled than something found in twenty-one places. Also of importance are the size of the geographic range, the number of individuals, the trends in both population and distribution, identifiable threats, and the number of protected occurrences.

Element imperilment ranks are assigned both in terms of the element's degree of imperilment within Colorado (its State-rank or S-rank) and the element's imperilment over its entire range (its Global-rank or G-rank). Taken together, these two ranks indicate the degree of imperilment of an element. For example, the lynx, which is thought to be secure in northern North America but is known from less than five current locations in Colorado, is ranked G5 S1 (globally-secure, but critically imperiled in this state). The Rocky Mountain Columbine, which is known only in Colorado from about 30 locations, is ranked a G3 S3 (vulnerable both in the state and globally, since it only occurs in Colorado and then in small numbers). Further, a tiger beetle that is only known from one location in the world at the Great Sand Dunes National Monument is ranked G1 S1 (critically imperiled both in the state and globally, because it exists in a single location). CNHP actively collects, maps, and electronically processes specific occurrence

information for animal and plant species considered extremely imperiled to vulnerable in the state (S1 - S3). Several factors, such as rarity, evolutionary distinctiveness, and endemism (specificity of habitat requirements), contribute to the conservation priority of each species. Certain species are "watchlisted," meaning that specific occurrence data are collected and periodically analyzed to determine whether more active tracking is warranted. A complete description of each of the Natural Heritage ranks is provided in Table 1.

This single rank system works readily for all species except those that are migratory. Those animals that migrate may spend only a portion of their life cycles within the state. In these cases, it is necessary to distinguish between breeding, non-breeding, and resident species. As noted in Table 1, ranks followed by a "B," for example S1B, indicate that the rank applies only to the status of breeding occurrences. Similarly, ranks followed by an "N," for example S4N, refer to non-breeding status, typically during migration and winter. Elements without this notation are believed to be year-round residents within the state.

Table 1.	Definition	of Natural	Heritage	Imperilment	Ranks

(	<b>G/S1</b>	Critically imperiled globally/state because of rarity (5 or fewer occurrences in the
		world/state; or 1,000 or fewer individuals), or because some factor of its biology
	makes it especially vulnerable to extinction.	

- **G/S2** Imperiled globally/state because of rarity (6 to 20 occurrences, or 1,000 to 3,000 individuals), or because other factors demonstrably make it very vulnerable to extinction throughout its range.
- **G/S3** Vulnerable through its range or found locally in a restricted range (21 to 100 occurrences, or 3,000 to 10,000 individuals).
- **G/S4** Apparently secure globally/state, though it may be quite rare in parts of its range, especially at the periphery. Usually more than 100 occurrences and 10,000 individuals.
- G/S5 Demonstrably secure globally/state, though it may be quite rare in parts of its range, especially at the periphery.
- **G/SX** Presumed extinct globally, or extirpated within the state.
- **G#?** Indicates uncertainty about an assigned global rank.
- **G/SU** Unable to assign rank due to lack of available information.
- **GQ** Indicates uncertainty about taxonomic status.
- **G/SH** Historically known, but usually not verified for an extended period of time.
- **G#T#** Trinomial rank (T) is used for subspecies or varieties. These taxa are ranked on the same criteria as G1-G5.
- **S#B** Refers to the breeding season imperilment of elements that are not residents.
- **S#N** Refers to the non-breeding season imperilment of elements that are not permanent residents. Where no consistent location can be discerned for migrants or non-breeding populations, a rank of SZN is used.
- **SZ** Migrant whose occurrences are too irregular, transitory, and/or dispersed to be reliably identified, mapped, and protected.
- **SA** Accidental in the state.
- **SR** Reported to occur in the state but unverified.
- **S?** Unranked. Some evidence that species may be imperiled, but awaiting formal rarity ranking.

Note: Where two numbers appear in a state or global rank (for example, S2S3), the actual rank of the element is uncertain, but falls within the stated range.

# Legal Designations for Rare Species

Natural Heritage imperilment ranks should not be interpreted as legal designations. Although most species protected under state or federal endangered species laws are extremely rare, not all rare species receive legal protection. Legal status is designated by either the U.S. Fish and Wildlife Service under the Endangered Species Act or by the Colorado Division of Wildlife under Colorado Statutes 33-2-105 Article 2. In addition, the U.S. Forest Service recognizes some species as "Sensitive," as does the Bureau of Land Management. Table 2 defines the special status assigned by these agencies and provides a key to abbreviations used by CNHP.

Table 2. Federal and State Agency Special Designations for Rare Species

#### **Federal Status:**

# 1. U.S. Fish and Wildlife Service (58 Federal Register 51147, 1993) and (61 Federal Register 7598, 1996)

- LE Listed Endangered: defined as a species, subspecies, or variety in danger of extinction throughout all or a significant portion of its range.
- LT Listed Threatened: defined as a species, subspecies, or variety likely to become endangered in the foreseeable future throughout all or a significant portion of its range.
- P Proposed: taxa formally proposed for listing as Endangered or Threatened (a proposal has been published in the Federal Register, but not a final rule).
- C Candidate: taxa for which substantial biological information exists on file to support proposals to list them as endangered or threatened, but no proposal has been published yet in the Federal Register.
- PDL Proposed for delisting.
- XN Nonessential experimental population.

## 2. U.S. Forest Service (Forest Service Manual 2670.5) (noted by the Forest Service as S")

- FS Sensitive: those plant and animal species identified by the Regional Forester for which population viability is a concern as evidenced by:
  Significant current or predicted downward trends in population numbers or density.
  Significant current or predicted downward trends in habitat capability that would reduce a species' existing distribution.
- 3. Bureau of Land Management (BLM Manual 6840.06D) (noted by BLM as "S")
- BLM Sensitive: those species found on public lands designated by a State Director that could easily become endangered or extinct in a state. The protection provided for sensitive species is the same as that provided for C (candidate) species.

#### 4. State Status:

The Colorado Division of Wildlife has developed categories of imperilment for non-game species (refer to the Colorado Division of Wildlife's Chapter 10 – Nongame Wildlife of the Wildlife Commission's regulations). The categories being used and the associated CNHP codes are provided below.

- E Endangered: those species or subspecies of native wildlife whose prospects for survival or recruitment within this state are in jeopardy, as determined by the Commission.
- T Threatened: those species or subspecies of native wildlife which, as determined by

the Commission, are not in immediate jeopardy of extinction but are vulnerable because they exist in such small numbers, are so extremely restricted in their range, or are experiencing such low recruitment or survival that they may become extinct.

SC Special Concern: those species or subspecies of native wildlife that have been removed from the state threatened or endangered list within the last five years; are proposed for federal listing (or are a federal listing "candidate species") and are not already state listed; have experienced, based on the best available data, a downward trend in numbers or distribution lasting at least five years that may lead to an endangered or threatened status; or are otherwise determined to be vulnerable in Colorado.

# Appendix 2. Combined Species List, Scientific and Common Names

(Rare plants are in bold type; non-native species are in italics)

Note: Many plants are uncommon enough that they have no real common name. When a common name is not known to us, we have used those given by the USDA PLANTS database, although some are admittedly and embarrassingly contrived.

## **Scientific Names**

### **Common names**

Belefitifie 1 tallies		
Trees		
Acer negundo	Box elder	
Fraxinus anomala	Single leaf ash	
Juniperus osteosperma	Utah juniper	
Pinus edulis	Colorado pinyon	
Populus deltoides ssp. wislizenii	Plains cottonwood	
Tamarix ramosissima	Tamarisk	
Ulmus pumila	Chinese elm	
Shrubs		
Amelanchier utahensis	Utah serviceberry	
Artemisia bigelovii	Bigelow's sagebrush	
Artemisia frigida	Fringed sagebrush	
Artemisia nova	Black sagebrush	
Artemisia tridentata ssp. tridentata	Basin big sagebrush	
Artemisia tridentata ssp. wyomingensis	Wyoming big sagebrush	
Atriplex canescens	Four-wing saltbush	
Atripex confertifolia	Shadscale	
Cercocarpus montanus	Mountain mahogany	
Chrysothamnus linifolius	Spearleaf rabbitbrush	
Chrysothamnus nauseosus	Rubber rabbitbrush	
Chrysothamnus viscidiflorus	Sticky flowered rabbitbrush	
Coleogyne ramosissima	Blackbrush	
Echinocereus triglochidiatus	Claret cup cactus	
Ephedra torreyana	Mormon tea	
Ephedra viridis	Mormon tea	
Fendlera rupicola	Fendlerbush	
Forestiera pubescens	Wild privet	
Kochia sieversiana	Kochia	
Opuntia erinacea	Grizzly bear prickly pear	
Opuntia phaeacantha	Tulip prickly pear	
Opuntia polyacantha	Plains prickly pear	
Pediocactus simpsonii	Simpson hedgehog cactus	
Purshia stansburiana	Cliff rose	
Purshia tridentata	Bitterbrush	

Rhus trilobata	Skunkbrush
Salix exigua	Coyote willow
Sarcobatus vermiculatus	Greasewood
Sclerocactus parviflorus	Fish hook cactus
Sclerocactus whipplei	Whipple's fish hook cactus
Suaeda moquinii	Mojave seablight
Symphoricarpus oreophilus	Snowberry
Tamarix ramosissima	Tamarisk
Typha latifolia	Cattails
Yucca harrimaniae	Yucca
Grasses	
Achnatherum hymenoides	Indian ricegrass
Agrostis scabra	Rough bentgrass
Aristida purpurea	Three awn
Bouteloua gracilis	Blue grama
Bromus tectorum	Cheatgrass
Distichlis spicata	Inland saltgrass
Elymus elymoides	Squirreltail
Erioneuron pilosum	Hairy woolygrass
Hesperostipa comata	Needle and thread
Phalaris arundinacea	Reed canary grass
Phragmites australis	Giant reed
Pleuraphis jamesii	Galleta
Poa fendleriana	Muttongrass
Sporobolus aeroides	Alkali sacaton
Sporobolus cryptandrus	Sand dropseed
Vulpia octoflora	Six weeks fescue
Forbs	
Abronia elliptica	Sand verbena
Androstephium breviflorum	Pink funnel lily
Arabis pulchra	Beauty rockcress
Arabis selbyi	Selby's rockcress
Arabis sp. cf. lignifera	Desert rockcress
Artemisia ludoviciana	Louisiana sagewort
Asclepias asperula	Spider milkweed
Asclepias cryptoceras	Pallid milkweed
Astragalus amphioxys	Crescent milkvetch
Astragalus equisolensis	Horseshoe milkvetch
Astragalus lonchocarpus	Rushy milkvetch
Astragalus mollissimus	Wooly milkvetch
Astragalus nuttallianus	Nuttall's milkvetch
Astragalus piscator	Fisher milkvetch
Astragalus wingatanus	Fort Wingate milkvetch

Brickellia microphylla	Little leaf brickelbush
Brickellia oblongifolia	Mojave brickelbush
Calochortus nuttallii	Sego lily
Castilleja chromosa	Wavyleaf Indian paintbrush
Castilleja linariifolia	Wyoming Indian paintbrush
Castilleja scabrida	Rough Indian paintbrush
Centaurea repens	Russian knapweed
Chaetopappa ericoides	Rose heath
Chamaesyce fendleri	Fendler's sandmat
Cirsium neomexicanum	New Mexico thistle
Clematis ligusticifolia	Virgin's bower
Collomia linearis	Narrowleaf mountain trumpet
Comandra umbellata	Bastard toadflax
Cryptantha flava	Yellow cat's-eye
Cryptantha flavoculata	Roughseed cat's-eye
Cryptantha gypsophila	Gypsum Valley cat's-eye
Cryptantha longiflora	Longflower cat's-eye
Cymopterus fendleri	Fendler's spring parsley
Delphinium scaposum	Tall mountain larkspur
Descurainia pinnata	Western tansy mustard
Draba cuneifolia	Wedgeleaf whitlowgrass
Eremogone kingii	King's sandwort
Eriastrum diffusum	Miniature woolstar
Erigeron concinnus	Navajo fleabane
Eriogonum corymbosum	Crispleaf buckwheat
Eriogonum inflatum	Native American pipeweed
Eriogonum lonchophyllum	Spearleaf buckwheat
Eriogonum palmerianum	Palmer buckwheat
Erodium cicutarium	Crane's bill
Gaillardia ninnatifida	D1 1 ( C)
Gaillardia pinnatifida	Blanket flower
Gilia haydenii	San Juan Gilia
Gilia haydenii	San Juan Gilia
Gilia haydenii Gilia ophthalmoides	San Juan Gilia Eyed Gilia
Gilia haydenii Gilia ophthalmoides Glycyrrhiza lepidota	San Juan Gilia Eyed Gilia American licorice
Gilia haydenii Gilia ophthalmoides Glycyrrhiza lepidota Gutierrezia sarothrae	San Juan Gilia Eyed Gilia American licorice Snakeweed Gymnosteris Chainpod
Gilia haydenii Gilia ophthalmoides Glycyrrhiza lepidota Gutierrezia sarothrae Gymnosteris parvula	San Juan Gilia Eyed Gilia American licorice Snakeweed Gymnosteris
Gilia haydenii Gilia ophthalmoides Glycyrrhiza lepidota Gutierrezia sarothrae Gymnosteris parvula Hedysarum boreale Heterotheca villosa Hymenopappus filifolius	San Juan Gilia Eyed Gilia American licorice Snakeweed Gymnosteris Chainpod Hairy golden aster Fineleaf Hymenopappus
Gilia haydenii Gilia ophthalmoides Glycyrrhiza lepidota Gutierrezia sarothrae Gymnosteris parvula Hedysarum boreale Heterotheca villosa Hymenopappus filifolius Lappula redowskii	San Juan Gilia Eyed Gilia American licorice Snakeweed Gymnosteris Chainpod Hairy golden aster Fineleaf Hymenopappus Flatspine stickseed
Gilia haydenii Gilia ophthalmoides Glycyrrhiza lepidota Gutierrezia sarothrae Gymnosteris parvula Hedysarum boreale Heterotheca villosa Hymenopappus filifolius Lappula redowskii Lathyrus brachycalyx	San Juan Gilia  Eyed Gilia American licorice Snakeweed Gymnosteris Chainpod Hairy golden aster Fineleaf Hymenopappus Flatspine stickseed Bonneville peavine
Gilia haydenii Gilia ophthalmoides Glycyrrhiza lepidota Gutierrezia sarothrae Gymnosteris parvula Hedysarum boreale Heterotheca villosa Hymenopappus filifolius Lappula redowskii	San Juan Gilia  Eyed Gilia American licorice Snakeweed Gymnosteris Chainpod Hairy golden aster Fineleaf Hymenopappus Flatspine stickseed Bonneville peavine Shaggyfruit pepperweed
Gilia haydenii Gilia ophthalmoides Glycyrrhiza lepidota Gutierrezia sarothrae Gymnosteris parvula Hedysarum boreale Heterotheca villosa Hymenopappus filifolius Lappula redowskii Lathyrus brachycalyx Lepidium lasiocarpum Lepidium montanum	San Juan Gilia  Eyed Gilia American licorice Snakeweed Gymnosteris Chainpod Hairy golden aster Fineleaf Hymenopappus Flatspine stickseed Bonneville peavine Shaggyfruit pepperweed Mountain pepperweed
Gilia haydenii Gilia ophthalmoides Glycyrrhiza lepidota Gutierrezia sarothrae Gymnosteris parvula Hedysarum boreale Heterotheca villosa Hymenopappus filifolius Lappula redowskii Lathyrus brachycalyx Lepidium lasiocarpum Lepidium montanum Lesquerella rectipes	San Juan Gilia  Eyed Gilia American licorice Snakeweed Gymnosteris Chainpod Hairy golden aster Fineleaf Hymenopappus Flatspine stickseed Bonneville peavine Shaggyfruit pepperweed Mountain pepperweed Straight bladderpod
Gilia haydenii Gilia ophthalmoides Glycyrrhiza lepidota Gutierrezia sarothrae Gymnosteris parvula Hedysarum boreale Heterotheca villosa Hymenopappus filifolius Lappula redowskii Lathyrus brachycalyx Lepidium lasiocarpum Lepidium montanum	San Juan Gilia  Eyed Gilia American licorice Snakeweed Gymnosteris Chainpod Hairy golden aster Fineleaf Hymenopappus Flatspine stickseed Bonneville peavine Shaggyfruit pepperweed Mountain pepperweed

Lygodesmia doloresensis	Dolores skeleton plant
Machaeranthera bigelovii	Bigelow's tansy aster
Machaeranthera grindelioides	Rayless aster
Marrubium vulgare	Horehound
Medicago officinale	Alfalfa
Meysinium puberulum	Plains flax
Mirabilis multiflora	Four o'clock
Oenothera albicaulis	White evening primrose
Oenothera cespitosa	Tufted evening primrose
Oxybaphus linearis	Narrowleaf four o'clock
Oxytropis lambertii	Lambert's crazyweed
Pediomelum megalanthum	Indian breadroot
Penstemon cyanocaulis	Bluestem beardtongue
Penstemon moffattii	Moffat's beardtongue
Penstemon strictus	Rocky Mountain Penstemon
Penstemon utahensis	<b>Utah Penstemon</b>
Phacelia crenulata	Wild heliotrope
Phlox hoodii	Hood's phlox
Phlox longifolia	Longleaf phlox
Physaria acutifolia	Sharpleaf twinpod
Plantago patagonica	Wooly plantain
Platyschkuhria integrifolia	Bahia
Salsola australis	Russian thistle
Senecio multilobatus	Lobeleaf groundsel
Silene antirrhena	Sleepy silene
Sisymbrium altissimum	Jim Hill mustard
Sphaeralcea coccinea	Scarlet globemallow
Sphaeralcea parviflora	Smallflower globemallow
Stanleya pinnata	Prince's plume
Stenotus armerioides	Thrift mock goldenweed
Streptanthella longirostis	Longbeak streptanthella
Streptanthus cordatus	Heartleaf twistflower
Tetraneuris ivesiana	Ives' four-nerved daisy
Townsendia incana	Townsend's Easter daisy