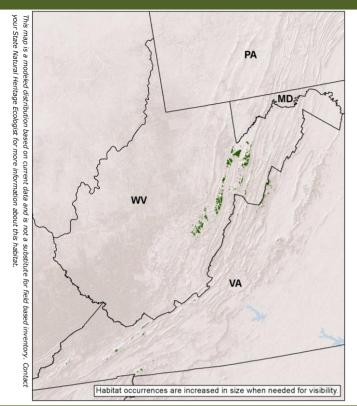
# **Central and Southern Appalachian Spruce-Fir Forest**



# Macrogroup: Boreal Upland Forest



### State Distribution: VA, WV

#### Total Habitat Acreage: 64,954

Percent	Conserved:	87 5%

State	State Habitat %	State Acreage	GAP 1&2 (acres)	GAP 3 (acres)	Unsecured (acres)
WV	90%	58,553	16,660	35,088	6,805
VA	10%	6,401	3,626	1,452	1,323

#### **Crosswalk to State Name Examples:**

Central Appalachian Red Spruce Forest (VA), Red Spruce Forests (WV)



© Elizabeth Byers (West Virginia Division of Natural Resources)

### **Description:**

A high elevation conifer forest dominated by red spruce and either Fraser fir (in very southwestern Virginia) or balsam fir (to the north). Mountain ash, yellow birch, hemlock, and red oak are locally common. Mosses, ferns, and forbs make up a typically lush ground cover; in many examples a dense shrub layer develops in which hobblebush and mountain cranberry, and occasionally evergreen rhododendrons, are prevalent. This is the characteristic forest of the cold, wet, windy highest peaks in the central and southern Appalachians. Some very large patches of this system remain, but unnatural fires fueled by logging slash turned large expanses of it into grass-shrub-hardwood scrub that has not recovered to conifer dominance after 90 years.

#### **Ecological Setting and Natural Processes:**

Found in rocky soils on exposed high elevation landforms, from 3200 feet at the northern end of its range to over 5500 feet. Strong winds, rime ice, severe cold, and other weather extremes are important natural disturbances, fire less so. Human-caused stresses have also had major effects on this habitat type: an introduced pest has killed all the mature Fraser firs, and air pollutants and climate change pose existential threats.

# Similar Habitat Types:

Similar to the spruce-fir system of the northern Appalachians, but has less frequent natural fire, a more moderate climate, and flora and fauna of a more southern character, though some species are shared. There is a gradual transition to southern and central Appalachian northern hardwood forests below. Balds and outcrops may occur within larger examples.

#### **Crosswalk to State Wildlife Action Plans:**

Forest Habitat - Coniferous Forest (VA), Red Spruce Forests (WV)

Appalachian Trail Corridor | VA George Washington and Jefferson National Forest | VA Dolly Sods Wilderness | WV Monongahela National Forest | WV Otter Creek Wilderness | WV

#### Associated Species: Appendix lists scientific names

BIRDS: blackburnian warbler, black-capped chickadee, blackthroated green warbler, canada warbler, dark-eyed junco, golden-crowned kinglet, hermit thrush, magnolia warbler, purple finch, red-breasted nuthatch, swainson's thrush, winter wren

PLANTS: canada mayflower (Maianthemum canadense), catawba rhododendron (Rhododendron catawbiense), great laurel (Rhododendron maximum), hobblebush (Viburnum lantanoides), lowbush blueberry (Vaccinium angustifolium), mountain wood-fern (Dryopteris campyloptera), mountain woodsorrel (Oxalis montana), shining clubmoss (Huperzia lucidula), southern mountain-cranberry (Vaccinium erythrocarpum), staghorn clubmoss (Lycopodium clavatum)

#### Species of Concern (G1-G4): Appendix lists scientific names

BIRDS: yellow-bellied sapsucker

MAMMALS: allegheny woodrat, appalachian cottontail, carolina northern flying squirrel, long-tailed shrew, southern pygmy shrew, southern rock vole, southern water shrew, virginia northern flying squirrel

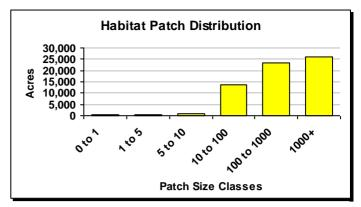
HERPTILES: cheat mountain salamander, pygmy salamander, weller's salamander, white-spotted salamander

INSECTS: pink-edged sulphur, spruce-fir moss spider

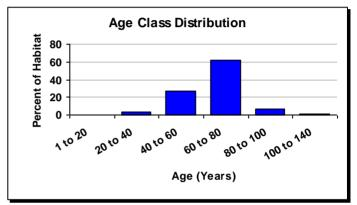
PLANTS: beaked dodder (Cuscuta rostrata), carolina saxifrage (Saxifraga caroliniana), fraser fir (Abies fraseri), gray's lily (Lilium grayi), large cranberry (Vaccinium macrocarpon), large-leaved phlox (Phlox amplifolia), long-stalked holly (Ilex collina), silverling (Paronychia argyrocoma), small mountain bittercress (Cardamine clematitis), white alumroot (Heuchera alba)

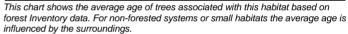


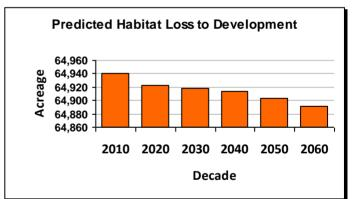
© Elizabeth Byers (West Virginia Division of Natural Resources)



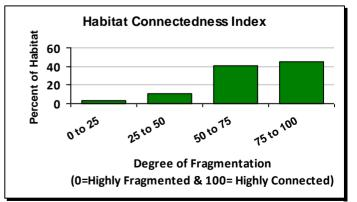
The average patch size for this habitat is 34 acres and the largest single patch is 6,790 acres. This chart shows the proportion of the habitat that is in each patch-size class.







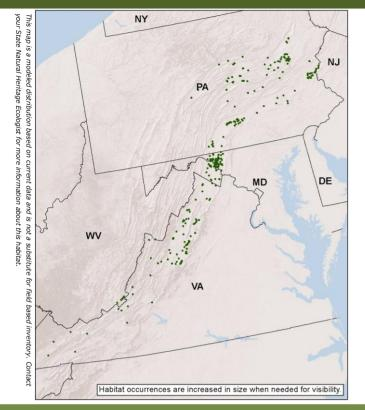
This chart shows the predicted loss of habitat over the next five decades (49 acres) if loss continues at the same rate as 1990-2000. The average rate of loss is 1 acres per year.



# Central Interior Highlands and Appalachian Sinkhole and Depression Pond



Macrogroup: Central Hardwood Swamp



State Distribution: MD, NJ, PA, VA, WV

# Total Habitat Acreage: 1,458

Percent Conser	ved: 7.9%
----------------	-----------

State	State Habitat %	State Acreage	GAP 1&2 (acres)	GAP 3 (acres)	Unsecured (acres)
PA	45%	653	9	23	621
VA	28%	415	54	11	350
MD	16%	232	5	8	219
WV	10%	150	5	0	145
NJ	1%	8	0	0	8

# Crosswalk to State Name Examples:

Upland Depression Swamps (MD), Shenandoah Valley Sinkhole Pond (Typic Type) (VA)



© Elizabeth Byers (West Virginia Division of Natural Resources)

# **Description:**

A small pond and wetland habitat with variable vegetation found in basins of sinkholes or other isolated depressions on uplands from the Ozarks east to the northern Piedmont. Water depth may vary greatly on a seasonal basis and may be a meter deep or more in the winter. Some examples become dry in the summer. Structure varies from open water to herb-dominated to shrub-dominated, where buttonbush is a typical component. Tree-dominated examples typically contain oaks, sycamore, green ash, silver maple, and/or black gum. Many of these ponds have their geologic origin as a more-or-less complete karst collapse feature.

# **Ecological Setting and Natural Processes:**

Soils are very poorly drained, and surface water may be present for extended periods of time, occasionally becoming dry. Soils may be deep (1 meter or more), consisting of peat or muck, with parent material of peat, muck or alluvium.

# Similar Habitat Types:

Core distribution for this system is in the Ozarks and the hilly plateaus of western Kentucky and Tennessee. Because of their association with limestone geology, these ponds often sit in a fragmented agricultural landscape.

# Crosswalk to State Wildlife Action Plans:

Upland Depression Swamps (MD), Wetlands - Forested Wetlands and Bogs (PA), Wetland Habitat - Forested (VA), Floodplain Forests and Swamps (WV)

C & O Canal National Historical Park | MD George Washington and Jefferson National Forest | VA

#### Associated Species: Appendix lists scientific names

BIRDS: belted kingfisher, eastern kingbird, green heron, redshouldered hawk, willow flycatcher, wood duck

PLANTS: blackfoot quillwort (Isoetes melanopoda), dwarf burrhead (Echinodorus tenellus), northern st. john's-wort (Hypericum boreale), pretty dodder (Cuscuta indecora), sevenangle pipewort (Eriocaulon aquaticum)

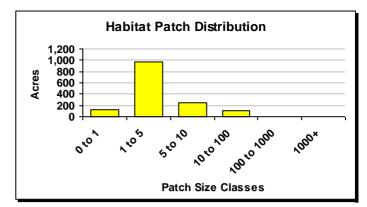


INSECTS: Nannaria ericacea (a millipede)

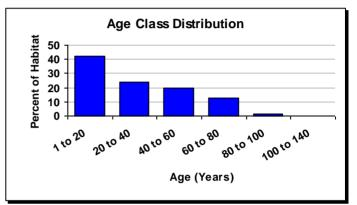
PLANTS: northeastern Bulrush (Scirpus ancistrochaetus), Virginia Sneezeweed (Helenium virginicum)



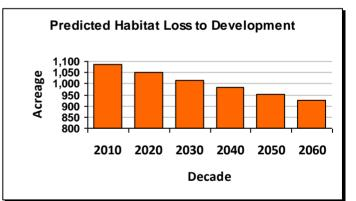
© Elizabeth Byers (West Virginia Division of Natural Resources)



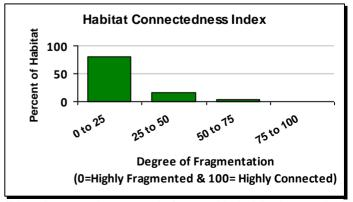
The average patch size for this habitat is 2 acres and the largest single patch is 15 acres. This chart shows the proportion of the habitat that is in each patch-size class.



This chart shows the average age of trees associated with this habitat based on forest Inventory data. For non-forested systems or small habitats the average age is influenced by the surroundings.



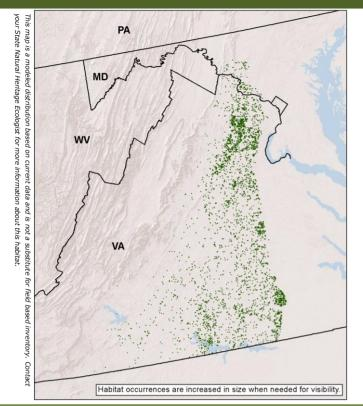
This chart shows the predicted loss of habitat over the next five decades (159 acres) if loss continues at the same rate as 1990-2000. The average rate of loss is 3 acres per year.



# **Piedmont Upland Depression Swamp**



# Macrogroup: Central Hardwood Swamp



#### State Distribution: MD, VA

# Total Habitat Acreage: 21,559

Percent	Conserved:	4.7%
	00110011001	1.1 /0

State	State Habitat %	State Acreage	GAP 1&2 (acres)	GAP 3 (acres)	Unsecured (acres)
VA	98%	21,055	36	900	20,118
MD	2%	505	1	76	427

# Crosswalk to State Name Examples:

Upland Depression Swamps (MD), Piedmont Upland Depression Swamp (VA)



© Gary P. Fleming (Virginia Department of Conservation & Recreation Natural Heritage Program)

# **Description:**

A forested swamp of wetland oaks occurring in small, shallow basins in upland settings where water pools due to limited soil drainage. Most examples are isolated seasonallyflooded wetlands dominated by wetland oaks (pin oak, swamp white oak, laurel oak, willow oak, overcup oak), but a few are treeless or open-canopied ponds. Vegetation is zoned with an outer ring of trees, a more interior ring of shrubs (buttonbush, heaths, greenbrier), vines, and wetland graminoids and ferns, and a central area with or without standing water year round depending on precipitation. Sphagnum moss is sometimes extensive in parts of the pools.

# **Ecological Setting and Natural Processes:**

Occurs on nearly level Piedmont uplands with clay hardpans and shallow seasonal flooding. Most known examples are on mafic bedrock. Flooding depth is typically shallow (< 25 cm). Soils are typically loamy clays. There is substantial variation among the pools, related to substrate, basin morphology, and geographic location.

#### Similar Habitat Types:

Piedmont Hardpan Woodland & Forest is closely related by the importance of an impermeable clay hardpan and the preference for mafic bedrock, and some intermediate gradations occur. Shares some flora with coastal plain depressional wetlands like Central Appalachian Coastal Plain Non-Riverine Swamp and Wet Hardwood Forest.

#### **Crosswalk to State Wildlife Action Plans:**

Upland Depression Swamps (MD), Wetland Habitat - Forested (VA)

Cumberland State Forest | VA Great Falls Park National Park | VA Pocahontas State Park | VA Powhatan State Park | VA

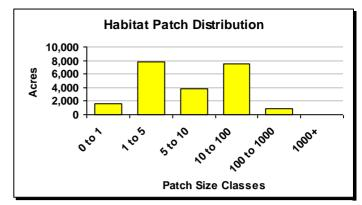
#### Associated Species: Appendix lists scientific names

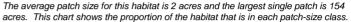
PLANTS: common greenbrier (Smilax rotundifolia), mannagrasses (Glyceria spp.), marsh hedge-nettle (Stachys pilosa var. arenicola), overcup oak (Quercus lyrata), rushes (Juncus spp), Sphagnum mosses (Sphagnum spp.), Virginia cut grass (Leersia virginica), Wood reed grass (Cinna arundinacea), woolly sedge (Carex pellita), yellow pitcherplant (Sarracenia flava)

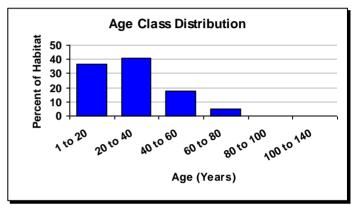
**Species of Concern (G1-G4):** Appendix lists scientific names PLANTS: Small's purslane (Portulaca smallii), Virginia quillwort (Isoetes virginica)




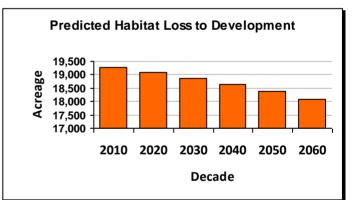
© Gary P. Fleming (Virginia Department of Conservation & Recreation Natural Heritage Program)



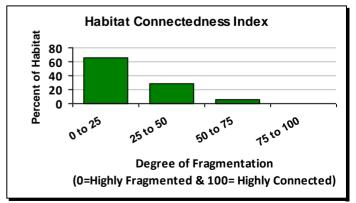








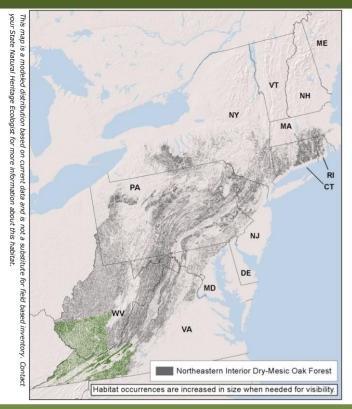
This chart shows the predicted loss of habitat over the next five decades (1,205 acres) if loss continues at the same rate as 1990-2000. The average rate of loss is 24 acres per year.



# **Southern Appalachian Oak Forest**



# Macrogroup: Central Oak-Pine



# State Distribution: VA, WV

# Total Habitat Acreage: 2,869,246

Percent	Conserved:	13.4%

State	State Habitat %	State Acreage	GAP 1&2 (acres)	GAP 3 (acres)	Unsecured (acres)
WV	50%	1,438,548	29,185	76,587	1,332,776
VA	50%	1,430,698	32,298	245,038	1,153,363

# Crosswalk to State Name Examples:

Southern Appalachian Montane Mixed Oak Forest (VA), Oak/Heath And Oak/White Pine Forests (WV)



© Brian Streets (West Virginia Division of Natural Resources)

# **Description:**

An oak forest of low to mid-elevations and low to moderate moisture dominated by white, red, black, chestnut, and scarlet oaks, with varying amounts of hickory, black gum, and red maple. Centered in the Southern Blue Ridge, it is found only in the very southwestern part of our region. Chestnut was commonly a dominant or codominant until its elimination in the early 1900s. Some areas have dense evergreen heath shrubs of mountain laurel or great rhododendron; others have deciduous heath layers of blueberry and/or huckleberry. Successional communities with heavy tuliptree, pine, and black locust are also included in this system. Oaks can be long-lived with typical age of mortality ranging from 200 to 400 years for most species. White oaks can live as long as 600 years

# **Ecological Setting and Natural Processes:**

Vegetation varies with substrate types, which can range from acidic to circumneutral or basic, and consist of deep residual soils that are often rocky. This system is naturally dominated by stable, uneven-aged forests, with gap-phase regeneration driving canopy dynamics.

# Similar Habitat Types:

Similar to Northeastern Interior Dry-Mesic Oak Forests, and separated from that system along purely geographic lines, in lieu of more natural ecological or floristic distinctions. The Allegheny-Cumberland Dry Oak Forest and Woodland system is often mapped above, the South-Central Interior Mesophytic Forest or Southern and Central Appalachian Cove Forest system below.

# **Crosswalk to State Wildlife Action Plans:**

Forest Habitat - Deciduous Forest (VA), Oak/Heath and Oak/White Pine Forests (WV)

Blue Ridge Parkway National Park | VA George Washington and Jefferson National Forest | VA Cabwaylingo State Forest | WV Monongahela National Forest | WV New River Gorge National River | WV

#### Associated Species: Appendix lists scientific names

BIRDS: cerulean warbler, louisiana waterthrush, ovenbird, redbellied woodpecker, scarlet tanager, summer tanager, wood thrush, yellow-throated vireo

MAMMALS: golden mouse, meadow jumping mouse, southern bog lemming

HERPTILES: blanchard's cricket frog, cave salamander, common black-bellied salamander, midland mud salamander, mudpuppy, red salamander, upland chorus frog, upland chorus frog

PLANTS: celandine poppy (Stylophorum diphyllum), curtiss' milkwort (Polygala curtissii), field sedge (Carex conoidea), loesel's twayblade (Liparis loeselii), mcdowell's sunflower (Helianthus occidentalis), narrow melicgrass (Melica mutica), rusty blackhaw (Viburnum rufidulum), large-flower heartleaf (Hexastylis shuttleworthii), dwarf rattlesnake plantain (Goodyera repens)

#### Species of Concern (G1-G4): Appendix lists scientific names

MAMMALS: allegheny woodrat, eastern small-footed myotis, indiana myotis, long-tailed shrew, Rafinesque's big-eared bat, southern pygmy shrew, virginia big-eared bat

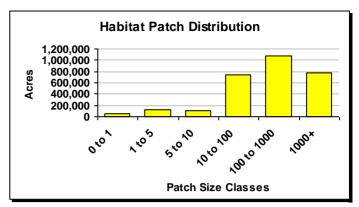
HERPTILES: bog turtle, timber rattlesnake

INSECTS: Appalachian grizzled skipper, diana fritillary, frosted elfin, green-faced clubtail, persius dusky wing, regal fritillary

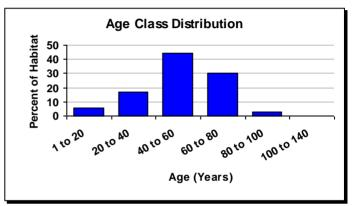
PLANTS: Addison's leatherflower (Clematis addisonii), smooth hedge-nettle (Stachys tenuifolia), smooth hedge-nettle (Stachys tenuifolia), small anthered-bittercress (Cardamine micranthera), canby's mountain-lover (Paxistima canbyi), carolina saxifrage (Saxifraga caroliniana), smooth coneflower (Echinacea laevigata), sword-leaved phlox (Phlox buckleyi), virginia spiraea (Spiraea virginiana)

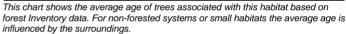


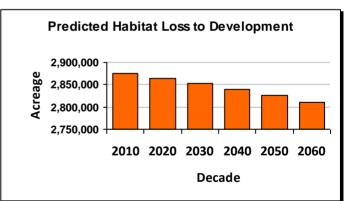
© Jim Vanderhorst (West Virginia Division of Natural Resources)



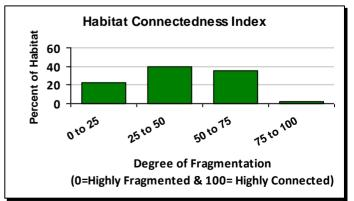
The average patch size for this habitat is 10 acres and the largest single patch is 9,777 acres. This chart shows the proportion of the habitat that is in each patch-size class.







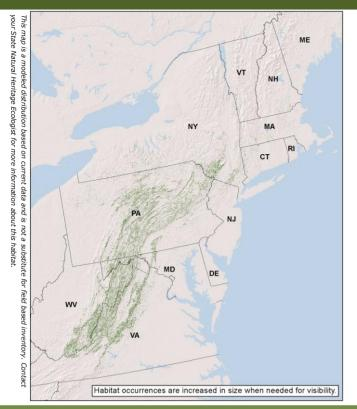
This chart shows the predicted loss of habitat over the next five decades (65,652 acres) if loss continues at the same rate as 1990-2000. The average rate of loss is 1,313 acres per year.



# **Central Appalachian Dry Oak-Pine Forest**



# Macrogroup: Central Oak-Pine



State Distribution: CT, DC, DE, MA, MD, ME, NH, NJ, NY, PA, RI, VA, VT, WV

#### Total Habitat Acreage: 3,845,317

#### Percent Conserved: 34.1%

State	State Habitat %	State Acreage	GAP 1&2 (acres)	GAP 3 (acres)	Unsecured (acres)
PA	39%	1,496,364	72,782	473,996	949,587
VA	26%	982,148	193,537	237,912	550,699
WV	20%	777,259	19,512	163,916	593,831
NY	8%	316,571	14,301	42,043	260,226
MD	3%	127,564	18,158	29,060	80,346
MA	1%	48,100	2,590	14,475	31,035
СТ	1%	27,933	3,177	5,067	19,688
VT	1%	25,031	874	1,934	22,223
NJ	1%	23,303	9,633	3,516	10,154
NH	0%	15,155	270	2,413	12,472
ME	0%	4,783	156	398	4,229
RI	0%	938	16	124	799
DE	0%	164	2	33	129
DC	0%	4	0	0	4

#### Crosswalk to State Name Examples:

Dry Acidic Oak Forest On Stratified Sand And Gravel (CT), Central Appalachian/Northern Piedmont Chestnut Oak Forest (DE), Mixed Oak Forest (MA), Mixed Oak - Heath Forest (MD), Oak - Pine Forest (ME), Dry Red Oak - White Pine Forest (NH), Upland Forests - Mixed Deciduous-Coniferous Forest (NJ), Allegheny Oak Forest (NY), Dry Oak - Heath Woodland (PA), Deciduous Forests - Deciduous Forest Oak/Heath (RI), Central Appalachian / Piedmont White Pine - Xeric Oak Forest (VA), Dry Oak Forest (VT), Oak/Heath And Oak/White Pine Forests (WV)



Elizabeth Thompson (Vermont Land Trust)

# **Description:**

An oak or oak-pine forest of dry sites, characterized by a variable mixture of drought tolerant oaks (chestnut oak, white oak, red oak, black oak, scarlet oak) and pines (pitch, white, Virginia). It occurs broadly in the Central Appalachians and northern Piedmont ecoregions, most commonly as a large (to very large) patch habitat. It has a much more limited range in New England, where hickories may be present. Community structure ranges from open woodlands to closed forest. Heath shrubs are common in the understory; the herb layer is often sparse and lacks diversity. In the absence of fire this system may tend to succeed to hemlock and locally common hardwoods.

# **Ecological Setting and Natural Processes:**

A habitat of dry rolling hills, high sunny slopes and ridgetops, where soils are often thin, well-drained, and nutrient-poor. Bedrock substrates are variable, and can influence herb diversity. Disturbance agents include fire, windthrow, and ice damage, and gypsy moths can wreak havoc in the oak overstory periodically.

# Similar Habitat Types:

Drier than, and often found upslope from the Northeast Interior Dry-Mesic Oak Forest system. Drier and more oaky, and again upslope from the Appalachian (Hemlock-)Northern Hardwood system. A more moderate and less exposed habitat than Central Appalachian Pine-Oak Rocky Woodland, which most often occurs as a small patch within it.

#### **Crosswalk to State Wildlife Action Plans:**

Upland Forest - Dry Oak Forests (CT), Hardwood Forest -Chestnut oak forests (DC), Upland Forest (MA), Dry Oak-Pine Forests (MD), Deciduous and Mixed Forest (ME), Appalachian Oak Pine Forest (NH), Upland forests - mixed deciduous-coniferous forest (NJ), Oak-Pine Forest (NY), Deciduous/Mixed Forest (upland) (PA), Deciduous Forests -Deciduous Forest Oak/Heath (RI), Forest Habitat - Mixed Forest (VA), Oak-Pine-Northern Hardwood Forest - Dry Oak Forest (VT), Oak/Heath and Oak/White Pine Forests (WV)

Savage River State Forest | MD Delaware Water Gap | NJ Bald Eagle State Forest | PA George Washington and Jefferson National Forest | VA Monongahela National Forest | WV

#### Associated Species: Appendix lists scientific names

BIRDS: black-and-white warbler, eastern wood-pewee, ovenbird, pine warbler, prairie warbler, scarlet tanager, summer tanager (south), eastern whip-poor-will, worm-eating warbler

MAMMALS: black bear, red-backed vole, short-tailed shrew, southern flying squirrel, white footed mouse

HERPTILES: black racer, northern redback salamander, redbelly snake, ringneck snake, ring-neck snake, spotted salamander

PLANTS: allegheny crowfoot (Ranunculus allegheniensis), chestnut oak (Quercus prinus), deerberry (Vaccinium stamineum), downy arrowwood (Viburnum rafinesquianum), hound's tongue (Cynoglossum boreale), mountain laurel (Kalmia latifolia), rattlesnake-weed (Hieracium venosum), scarlet oak (Quercus coccinea), spotted wintergreen (Chimaphila maculate)

#### Species of Concern (G1-G4): Appendix lists scientific names

BIRDS: cerulean warbler, golden-winged warbler

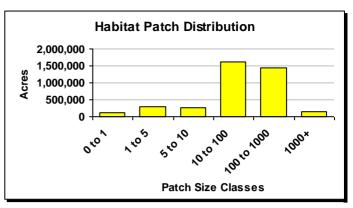
HERPTILES: black rat snake, five-lined skink, timber rattlesnake

INSECTS: New Jersey tea inchworm, orange sallow mothredwinged sallow moth, early hairstreak, red-winged sallow

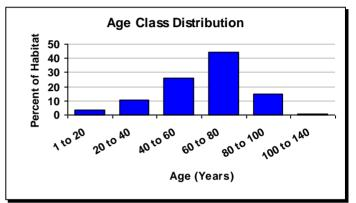
PLANTS: Kate's mountain clover (Trifolium virginicum), white alumroot (Heuchera alba), sword-leaved phlox (Phlox buckleyi), mountain parsley (Taenidia montana), climbing fumitory (Adlumia fungosa)

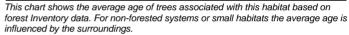


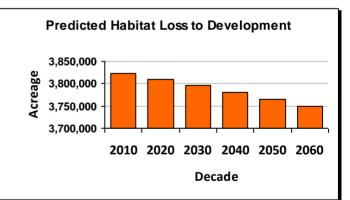
© Eric Sorenson (Vermont Fish & Wildlife)



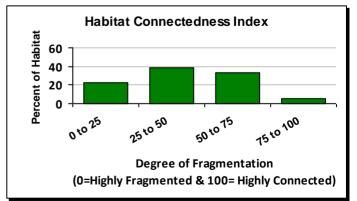
The average patch size for this habitat is 7 acres and the largest single patch is 4,519 acres. This chart shows the proportion of the habitat that is in each patch-size class.







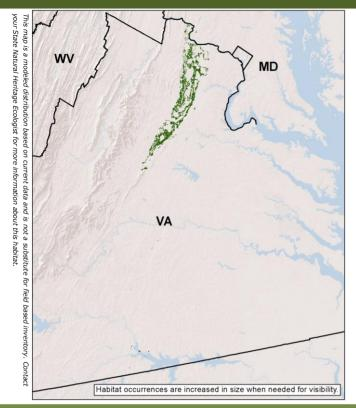
This chart shows the predicted loss of habitat over the next five decades (74,813 acres) if loss continues at the same rate as 1990-2000. The average rate of loss is 1,496 acres per year.



# **Piedmont Hardpan Woodland and Forest**



# Macrogroup: Central Oak-Pine



# State Distribution: MD, VA

# Total Habitat Acreage: 49,430

<b>Percent Conserved:</b> 2.4%
--------------------------------

			/0		
	State	State	GAP 1&2	GAP 3	Unsecured
State	Habitat %	Acreage	(acres)	(acres)	(acres)
VA	100%	49,216	78	1,023	48,115
MD	0%	214	47	31	136

# Crosswalk to State Name Examples:

Dry Oak-Pine Forests (MD), Southern Piedmont Hardpan Forest (VA)



© Gary P. Fleming (Virginia Department of Conservation & Recreation Natural Heritage Program)

### **Description:**

A hardwood woodland that occurs where a particularly dense clay hardpan has developed over a range of mafic rocks (igneous rocks rich in iron and magnesium), creating dry conditions for plants despite the presence of deep soil. Open woodlands and more limited areas of shallow glade-like vegetation are the usual cover. Typical canopy trees include white oak, post oak, pignut hickory, and white ash. The open canopy leads to a better developed herb layer than in most Piedmont forests, one that is usually grassy. Some sites may have once supported open prairies or prairie savannas when they burned more frequently.

# **Ecological Setting and Natural Processes:**

A system of the Virginia and Maryland Piedmont and southward. It is usually on flatter uplands, sometimes on narrow ridges. Most soils that formed on the mafic bedrock are circumneutral to basic. Fire was probably once the most important natural disturbance, but the elimination of fire in the Piedmont makes this difficult to observe on most of the modern landscape. In our region, occurs as small to large patches in a largely agricultural landscape.

#### Similar Habitat Types:

This system is distinguished from others in the Piedmont by distinctive occurrence on hardpan soils in particular geologic settings. Usually adjacent to Northeast Interior Dry-Mesic Oak Forest or Southern Piedmont Mesic Forest.

# **Crosswalk to State Wildlife Action Plans:**

Dry Oak-Pine Forests (MD), Forest Habitat - Deciduous Forest (VA)

C & O Canal National Historical Park | MD Bull Run Mountains State Natural Area Preserve | VA Conway Robinson Memorial State Forest | VA Cumberland State Forest | VA

#### Associated Species: Appendix lists scientific names

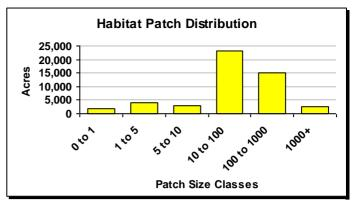
PLANTS: bluehearts (Buchnera americana), grove sandwort (Moehringia lateriflora), old-field milkvine (Matelea decipiens), prairies bold goldenrod (Oligoneuron rigidum var. rigidum), purple milkweed (Asclepias purpurascens), southern shagbark hickory (Carya carolinae-septentrionalis), spoon-shape barbara's-buttons (Marshallia obovata var. obovata), susquehanna cherry (Prunus pumila var. susquehanae), tall dropseed (Sporobolus compositus var. compositus), wingedloosestrife (Lythrum alatum)

#### Species of Concern (G1-G4): Appendix lists scientific names

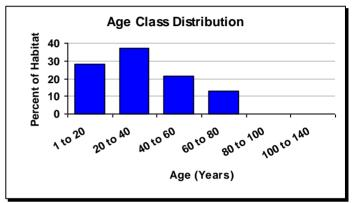
PLANTS: buffalo clover (Trifolium reflexum), Torrey's mountainmint (Pycnanthemum torrei), winter quillwort (Isoetes hyemalis)



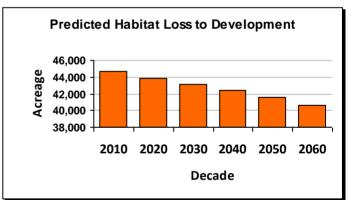
© Gary P. Fleming (Virginia Department of Conservation & Recreation Natural Heritage Program)



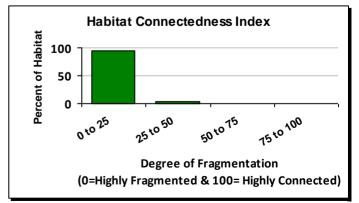
The average patch size for this habitat is 6 acres and the largest single patch is 1,239 acres. This chart shows the proportion of the habitat that is in each patch-size class.



This chart shows the average age of trees associated with this habitat based on forest Inventory data. For non-forested systems or small habitats the average age is influenced by the surroundings.



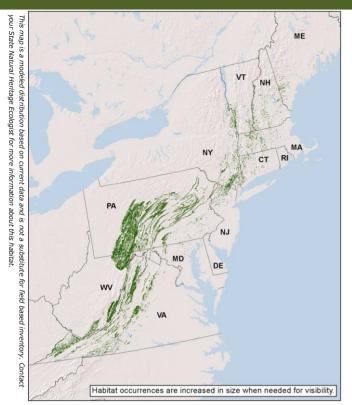
This chart shows the predicted loss of habitat over the next five decades (3,984 acres) if loss continues at the same rate as 1990-2000. The average rate of loss is 80 acres per year.



# **Central Appalachian Pine-Oak Rocky Woodland**



# Macrogroup: Central Oak-Pine



State Distribution: CT, DC, DE, MA, MD, ME, NH, NJ, NY, PA, RI, VA, VT, WV

#### Total Habitat Acreage: 566,276

#### **Percent Conserved:** 38.4%

State	State Habitat %	State Acreage	GAP 1&2 (acres)	GAP 3 (acres)	Unsecured (acres)
PA	55%	310,493	14,587	101,740	194,166
VA	17%	93,666	25,531	25,815	42,321
WV	12%	70,182	3,064	17,481	49,637
MD	5%	28,081	1,416	6,178	20,488
NY	4%	24,145	2,574	6,526	15,045
MA	2%	8,545	463	2,840	5,241
NJ	1%	8,243	3,245	1,440	3,558
NH	1%	7,739	286	1,353	6,099
VT	1%	6,188	192	377	5,619
СТ	1%	4,918	653	957	3,309
ME	1%	4,009	321	233	3,455
RI	0%	38	0	5	33
DE	0%	24	1	10	14
DC	0%	4	0	0	4

#### Crosswalk to State Name Examples:

Subacidic Rocky Summit/Outcrop (CT), Ridgetop Pitch Pine/Scrub Oak (MA), Montane Pine - Oak Woodland (MD), Oak - Pine Woodland (ME), Appalachian Oak - Pine Rocky Ridge (NH), Ridgetop Pitch Pine-Scrub Oak Forest (NJ), Pitch Pine-Oak-Heath Rocky Summit (NY), Pitch Pine - Scrub Oak Woodland (PA), Central Appalachian Xeric Chestnut Oak -Virginia Pine Woodland (VA), Pitch Pine-Oak-Heath Rocky Summit (VT), Dry Rocky Pine/Oak Forests And Woodlands (WV)



© Elizabeth Thompson (Vermont Land Trust)

# **Description:**

A mixed forest or woodland of pitch pine and/or Virginia pine mixed with dry-site oaks (primarily scrub oak, scarlet oak, and chestnut oak). Red pine and shortleaf pine may also occur. Some areas have a fairly well-developed heath shrub layer; a graminoid herb layer dominated by Pennsylvania sedge, poverty grass, and common hairgrass may be more prominent in others. The vegetation is patchy, with woodland as well as open portions, or even sparse cover on dry rocky hilltops and outcrops.

# **Ecological Setting and Natural Processes:**

This forest occurs as relatively small patches on exposed ridgetops, hilltops and outcrops, at elevations ranging up to about 4000 feet. The substrate rock is granitic or other acidic lithology, including traprock in New England. Conditions are dry, and soils are thin and nutrient-poor. This system experiences moderately intense fires naturally every 5 to 25 years; fire history largely determines the vegetation character of individual occurrences.

# Similar Habitat Types:

Patches of this habitat are most often on exposed sites within larger occurrences of Central Appalachian Dry Oak-Pine Forest. Overlaps with Northern Appalachian-Acadian Rocky Heath Outcrop at the northern end of its range, but lacks spruce and some other northern species. Oakier than Southern Appalachian Montane Pine Forest and Woodland, and without table mountain pine.

# **Crosswalk to State Wildlife Action Plans:**

Unique and Man-Made - Traprock Ridges (CT), Rocky Cliffs, Ridgetops, Talus Slopes, and Other Similar Habitats (MA), Early Successional Forests - Shrub-dominated natural communities (MD), Dry Woodlands and Barrens (ME), Talus Slopes and Rocky Ridges - Rocky Ridges (NH), Upland forests - mixed deciduous-coniferous forest (NJ), Oak-Pine Forest (NY), Deciduous/Mixed Forest (upland) (PA), Thicket/Shrub Habitats - Naturally occurring barrens (PA), Forest Habitat - Mixed Forest (VA), Oak-Pine-Northern Hardwood Forest - Pitch Pine-Oak-Heath Rocky Summit (VT), Dry Rocky Pine/Oak Forests and Woodlands (WV)

Savage River State Forest | MD Harriman State Park | NY Bald Eagle State Forest | PA George Washington and Jefferson National Forest | VA Monongahela National Forest | WV

#### Associated Species: Appendix lists scientific names

BIRDS: black-and-white warbler, broad-winged hawk, ovenbird, pine warbler, prairie warbler, scarlet tanager, summer tanager (south), wood thrush, worm-eating warbler

#### MAMMALS: bobcat

HERPTILES: blue-spotted salamander, coal skink, black-bellied salamander, eastern box turtle, eastern hog-nosed snake, eastern rat snake, fence lizard, five-lined skink, four-toed salamander, marbled salamander, northern copperhead

PLANTS: ledge spike-moss (Selaginella rupestris), mountain laurel (Kalmia latifolia), mountain sandwort (Minuartia groenlandica), new jersey tea (Ceanothus americanus), northern blazingstar (Liatris scariosa), purple clematis (Clematis occidentalis), scarlet oak (Quercus coccinea, scrub oak (Quercus ilicifolia), yellow false foxglove (Aureolaria pedicularia)

#### Species of Concern (G1-G4): Appendix lists scientific names

BIRDS: cerulean warbler, peregrine falcon, eastern whip-poor-will

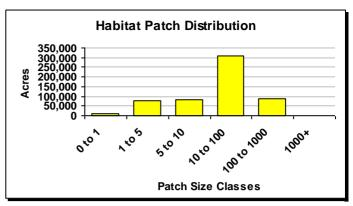
MAMMALS: allegheny woodrat, appalachian cottontail, eastern small-footed myotis, kittatiny red-backed vole, long-tailed shrew, northern myotis, southern flying squirrel

HERPTILES: big levels salamander, green salamander, jefferson salamander, timber rattlesnake, white-spotted salamander

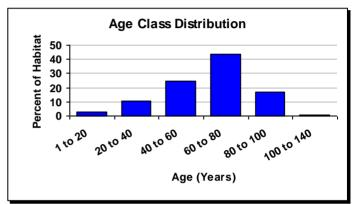
INSECTS: aureolaria seed borer, barrens chaetaglaea, barrens itame, barrens xylotype, blueberry sallow, edward's hairstreak, Gerhard's underwing moth, northern barrens tiger beetle, oblique zale, pine-devil moth, pink sallow, red-winged sallow, similar underwing, sleepy duskywing, southern pine sphinx, the buckmoth

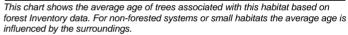


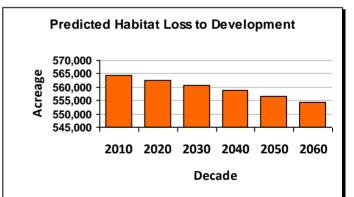
© Maine Natural Areas Program



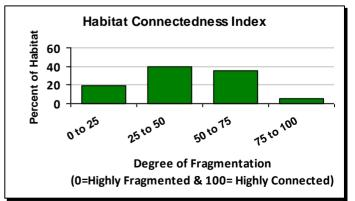
The average patch size for this habitat is 7 acres and the largest single patch is 1,202 acres. This chart shows the proportion of the habitat that is in each patch-size class.







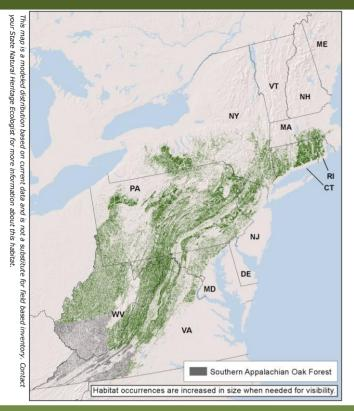
This chart shows the predicted loss of habitat over the next five decades (9,984 acres) if loss continues at the same rate as 1990-2000. The average rate of loss is 200 acres per year.



# Northeastern Interior Dry-Mesic Oak Forest



# Macrogroup: Central Oak-Pine



State Distribution: CT, DC, DE, MA, MD, NJ, NY, PA, RI, VA, WV

# Total Habitat Acreage: 17,032,701

#### Percent Conserved: 19.1%

State	State Habitat %	State Acreage	GAP 1&2 (acres)	GAP 3 (acres)	Unsecured (acres)
PA	37%	6,264,459	220,896	1,188,152	4,855,411
WV	22%	3,732,111	40,981	289,214	3,401,916
VA	15%	2,588,383	299,870	452,215	1,836,298
NY	11%	1,811,589	19,982	155,854	1,635,753
СТ	6%	965,419	38,892	123,495	803,032
MD	4%	678,802	60,757	111,810	506,235
NJ	3%	559,819	117,260	47,837	394,722
MA	1%	242,876	5,771	34,365	202,741
RI	1%	179,468	8,231	29,188	142,049
DE	0%	8,229	59	2,573	5,596
DC	0%	1,546	0	0	1,546

#### Crosswalk to State Name Examples:

Dry Subacidic Forest (CT), Central Appalachian Dry-Mesic Chestnut Oak-Northern Red Oak Forest (DE), Dry, Rich Acidic Oak Forest (MA), Acidic Oak - Hickory Forest (MD), Dry-Mesic Inland Mixed Oak Forest (NJ), Appalachian Oak-Hickory Forest (NY), Dry Oak-Heath Forest (PA), Black Oak-Scarlet Oak/Heath Forest (RI), Central Appalachian Dry-Mesic Chestnut Oak -Northern Red Oak Forest (VA), Oak/Hickory And Dry/Mesic Oak Forest (WV)



© Gary P. Fleming (Virginia Department of Conservation & Recreation Natural Heritage Program)

### **Description:**

An oak-dominated, mostly closed canopy forest that occurs as a matrix (dominant) type through the central part of our region. Oak species characteristic of dry to mesic conditions (e.g., red, white, black, and scarlet oak) and hickories are dominant in mature stands. Chestnut oak may be present but is generally less important than other oak species. Red maple, black birch, and yellow birch may be common associates. Heath shrubs are often present but not well developed. Local areas of limy bedrock, or colluvial pockets, may support forests that reflect the richer soils. With a long history of human habitation, many of the forests are midsuccessional, in which pines (typically Virginia or white) or tuliptree may be codominant or dominant.

# **Ecological Setting and Natural Processes:**

Moderate moisture and heat loading are characteristic for this oaky system. It occurs at low to mid elevations, where the topography is flat to gently rolling, occasionally steep. Substrate bedrock and soils are commonly but not always acidic. Chestnut was formerly a prominent tree in these forests.

# Similar Habitat Types:

Drier oak-pine systems (Central Appalachian Dry Oak-Pine Forest, CA Pine-Oak Rocky Woodland) are often upslope; mesic covey or wetland systems may be embedded in low landscape positions. A split along purely geographic lines separates this system from similar Southern Appalachian Oak Forests in southern WV, in lieu of more natural ecological or floristic distinctions.

#### **Crosswalk to State Wildlife Action Plans:**

Hardwood Forest - Mixed oak-beech forests (DC), Mesic Deciduous Forests (MD), Upland forests - deciduous forest (NJ), Oak Forest (NY), Deciduous/Mixed Forest (upland) (PA), Forest Habitat - Deciduous Forest (VA), Oak/Hickory and Dry/Mesic Oak Forest (WV)

Green Ridge State Forest | MD Delaware Water Gap | NJ Sproul State Forest | PA George Washington and Jefferson National Forest | VA Monongahela National Forest | WV

#### Associated Species: Appendix lists scientific names

BIRDS: black-and-white warbler, broad-winged hawk, cerulean warbler, eastern wood-pewee, great crested flycatcher, louisiana waterthrush, ovenbird, red-bellied woodpecker, scarlet tanager, summer tanager (south), eastern whip-poor-will, wood thrush, veery, worm-eating warbler

MAMMALS: black bear, red-backed vole, short-tailed shrew, white footed mouse

HERPTILES: northern redback salamander, ringneck snake, redbelly snake, spotted salamander

PLANTS: American wintergreen (Pyrola americana), basil beebalm (Monarda clinopodia), blunt-lobe woodsia (Woodsia obtusa), bottlebrush grass (Elymus hystrix), common alexanders (Zizia aurea), early buttercup (Ranunculus fascicularis), shinleaf (Pyrola elliptica), sicklepod (Arabis canadensis)

#### Species of Concern (G1-G4): Appendix lists scientific names

BIRDS: golden-winged warbler

MAMMALS: eastern small-footed myotis, kittatiny red-backed vole, virginia big-eared bat

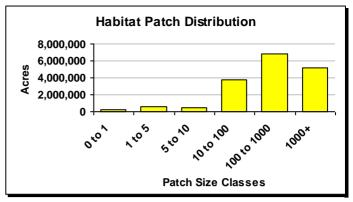
HERPTILES: big levels salamander, milk snake, peaks of otter salamander

INSECTS: American snout, Appalachian grizzled skipper, underwing moth (Catocala retecta), clouded underwing, dark stoneroot borer moth, flypoison borer moth, habilis underwing, northern metalmark, mournful underwing, yellow stoneroot borer moth

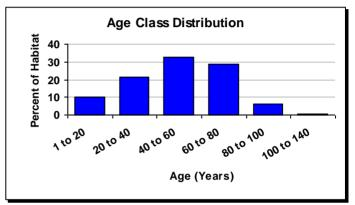
PLANTS: climbing fern (Lygodium palmatum), goldenseal (Hydrastis canadensis),small whorled pogonia (Isotria medeoloides)



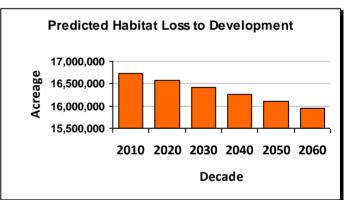
© Gary P. Fleming (Virginia Department of Conservation & Recreation Natural Heritage Program)



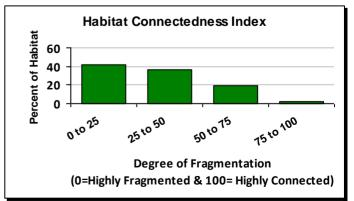
The average patch size for this habitat is 13 acres and the largest single patch is 20,946 acres. This chart shows the proportion of the habitat that is in each patchsize class.







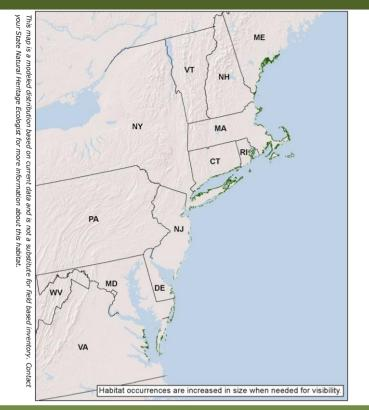
This chart shows the predicted loss of habitat over the next five decades (783,733 acres) if loss continues at the same rate as 1990-2000. The average rate of loss is 15,675 acres per year.



# North Atlantic Coastal Plain Maritime Forest



# Macrogroup: Central Oak-Pine



# State Distribution: CT, DE, MA, MD, ME, NH, NJ, NY, RI, VA

#### Total Habitat Acreage: 127,121

#### Percent Conserved: 20.3%

State	State Habitat %	State Acreage	GAP 1&2 (acres)	GAP 3 (acres)	Unsecured (acres)
MA	26%	32,935	5,273	4,733	22,930
ME	25%	32,256	1,977	1,198	29,081
NY	24%	29,958	2,755	2,259	24,944
VA	11%	14,061	1,532	663	11,867
RI	6%	7,968	602	1,453	5,913
СТ	4%	5,511	990	394	4,127
NJ	1%	1,266	479	85	703
DE	1%	1,233	18	495	721
MD	1%	1,157	593	116	447
NH	1%	774	5	161	608

#### Crosswalk to State Name Examples:

Upland Woodland And Shrub - Coastal Shrublands (CT), Maritime Red Cedar Woodland (DE), Maritime Oak-Holly Forest/Woodland (MA), Maritime Forest (MD), Maritime Wooded Dune (NH), Coastal Dune Woodland (NJ), Maritime Holly Forest (NY), Maritime Woodland (RI), Maritime Loblolly Pine Forest (VA)



© Robert Coxe (Delaware Species Conservation & Research Program

# **Description:**

A forest-shrubland mosaic encompassing a range of woody vegetation on barrier islands, near-coastal strands, and bluffs at the outer edge of the coastal plain. Defined by its proximity to maritime environments, and usually species-poor, the vegetation includes narrow bands of forests or woodlands, often featuring stunted trees with contorted branches and dense vine layers. A range of trees may be present depending upon location and degree of protection from most extreme maritime influences. They may include some combination of pines (like pitch, Virginia, loblolly, and shortleaf pine) and oaks (scarlet, black, scrub, post) as well as eastern red cedar, black cherry, American holly, sassafras, and red maple. The shrub layer may be dense; the herb layer is often sparse.

# **Ecological Setting and Natural Processes:**

Soils are generally fine to coarse sand with some organic material mixed into the top layers; there is sometimes a thick duff layer. Groundwater levels vary, and have a strong influence on vegetation composition and structure. This habitat type encompasses both upland and embedded wetland environments. Maritime forest vegetation is subject to stresses like salt spray, high winds, dune deposition, sand shifting and blasting, and occasional overwash.

# Similar Habitat Types:

Maritime forests very often border and interfinger with dune, swale and sandy beach habitats. A similar system with more southern tree, shrub, and herb species has been described for the Central Atlantic Coastal Plain; it ranges south from southeast Virginia.

# **Crosswalk to State Wildlife Action Plans:**

Upland Woodland and Shrub - Coastal Shrublands (CT), Beach and Dune Habitats (DE), Upland Forest (MA), Maritime Forests and Shrublands (MD), Coastal Hardwoods (NY), Forest Habitat - Mixed Forest (VA)

Bluff Point State Park | CT Cape Cod National Seashore | MA Assateague Island National Seashore | MD Mashomack Preserve | NY Chincoteague National Wildlife Refuge | VA

#### Associated Species: Appendix lists scientific names

BIRDS: black-and-white warbler, blue-winged warbler, carolina wren, common yellowthroat, eastern towhee, gray catbird, ovenbird, prairie warbler, white-eyed vireo (south), yellow-breasted chat (south)

MAMMALS: eastern mole, gray squirrel, long-tailed weasel, meadow vole, white-footed mice

HERPTILES: eastern hognose snake

PLANTS: Northern Blazingstar (Liatris scariosa var. novaeangliae), Lion's-foot (Prenanthes serpentaria), Sundial Lupine (Lupinus perennis), Butterfly Milkweed (Asclepias tuberosa), Eggleaf Rosette Grass (Dichanthelium ovale var. ovale), Eastern Silvery Aster (Symphyotrichum concolor), Small White Leek (Allium tricoccum), Coastal Plain Blue-eyed-grass (Sisyrinchium fuscatum), Yellow Thistle (Cirsium horridulum var. horridulum)

#### Species of Concern (G1-G4): Appendix lists scientific names

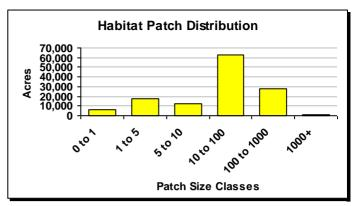
HERPTILES: copperhead, eastern box turtle

INSECTS: coastal heathland cutworm, Delaware skipper, graphic moth, little glassywing, southern broken dash, the pink streak

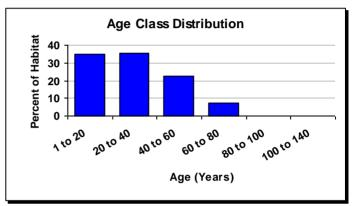
PLANTS: Bushy Rockrose (Helianthemum dumosum), Broom Crowberry (Corema conradii), Nantucket Shadbush (Amelanchier nantucketensis), Slender Blue Flag (Iris prismatica)



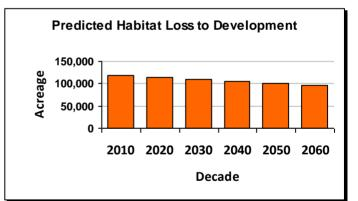
Robert Coxe (Delaware Species Conservation & Research Program)



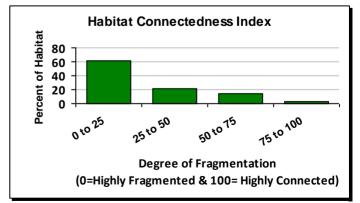
The average patch size for this habitat is 4 acres and the largest single patch is 385 acres. This chart shows the proportion of the habitat that is in each patch-size class.







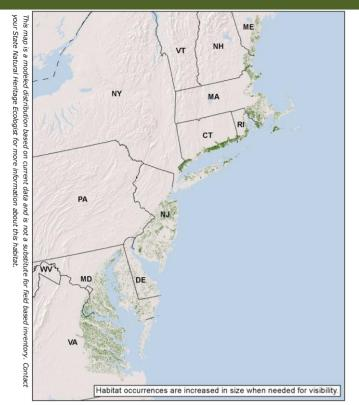
This chart shows the predicted loss of habitat over the next five decades (23,614 acres) if loss continues at the same rate as 1990-2000. The average rate of loss is 472 acres per year.



# North Atlantic Coastal Plain Hardwood Forest



# Macrogroup: Central Oak-Pine



State Distribution: CT, DC, DE, MA, MD, ME, NH, NJ, NY, PA, RI, VA

#### Total Habitat Acreage: 2,145,627

#### Percent Conserved: 16.1%

State	State Habitat %	State Acreage	GAP 1&2 (acres)	GAP 3 (acres)	Unsecured (acres)
VA	30%	640,887	6,989	58,455	575,442
MD	18%	390,546	15,217	63,378	311,950
NJ	14%	307,871	33,545	21,502	252,824
MA	12%	263,921	7,480	56,949	199,492
СТ	9%	193,794	10,721	15,363	167,709
NY	4%	87,825	4,814	9,065	73,946
ME	4%	76,298	1,516	4,818	69,964
DE	3%	72,016	2,951	10,883	58,182
RI	3%	65,305	5,315	6,166	53,825
NH	2%	35,847	2,181	5,113	28,553
PA	0%	10,632	478	1,637	8,517
DC	0%	687	0	2	684

#### Crosswalk to State Name Examples:

Upland Forest - Dry Oak Forests (CT), North Atlantic Coastal Oak-Holly Forest (DE), Coastal Forest/Woodland (MA), Mesic Mixed Hardwood Forest (MD), Deciduous And Mixed Forest (ME), Appalachian Oak Pine Forest (NH), Mesic Coastal Plain Mixed Oak Forest (NJ), Coastal Oak-Beech Forest (NY), Sweet Gum - Oak Coastal Plain Forest (PA), Mixed Oak – American Holly Forest (RI), Coastal Plain Mixed Oak / Heath Forest (VA)



© Robert Coxe (Delaware Species Conservation & Research Program

# **Description:**

A hardwood forest largely dominated by oaks, often mixed with pine. White, red, chestnut, black, and scarlet oaks are typical, and american holly is sometimes present. Sassafras, birch, aspen, and hazelnut are common associates in earliersuccessional areas. In the northern half of the range, conditions can grade to dry-mesic, reflected in the local abundance of beech. A heath shrub layer is common; the herbaceous layer is sparse. In southern-more occurrences in Maryland or Virginia, pines (shortleaf, Virginia, and particularly loblolly) may be important, even strongly dominant canopy trees. The pine component is usually an indication of past human disturbance.

# **Ecological Setting and Natural Processes:**

These forests occur on sandy to gravelly glacial deposits and outwash from Long Island north, and on deep, acidic, coarsetextured soils on the flat to rolling landscapes of the coastal plain to the south. A thick duff layer and dry conditions make this system subject to periodic fires, which in turn encourage oak regeneration.

# Similar Habitat Types:

In the northern 2/3 of its range, this system shares dry sandy coastal plain landscapes with Pitch Pine Barrens. From southern New Jersey south, it forms a mosaic with Southern Atlantic Coastal Plain Mesic Hardwood Forest, which occupies lower, moister positions in a stream-dissected landscape.

#### **Crosswalk to State Wildlife Action Plans:**

Upland Forest - Dry Oak Forests (CT), Hardwood Forest -Chestnut oak forests (DC), Coastal Plain Upland Forests (DE), Upland Forest (MA), Loblolly Pine – Oak Forests (MD), Deciduous and Mixed Forest (ME), Appalachian Oak Pine Forest (NH), Upland forests - deciduous forest (NJ), Coastal Hardwoods (NY), Deciduous/Mixed Forest (upland) (PA), Deciduous Forests - Deciduous Forest Oak/Holly (RI), Forest Habitat - Deciduous Forest (VA)

Nehantic State Forest | CT Redden State Forest | DE Great Bay National Wildlife Refuge | NH Connetquot River State Park Preserve | NY James River National Wildlife Refuge | VA

#### Associated Species: Appendix lists scientific names

BIRDS: barred owl, brown-headed nuthatch (south), black-andwhite warbler, carolina wren, eastern towhee, great crested flycatcher, ovenbird, pine warbler, prairie warbler, scarlet tanager, veery (north), wood thrush

MAMMALS: masked shrew, meadow vole, red-backed vole, southern flying squirrel, white footed mice, woodland jumping mouse

HERPTILES: mole salamander, spotted turtle

PLANTS: Lion's-foot (Prenanthes serpentaria), Northern Blazingstar (Liatris scariosa), Redtop Panicgrass (Panicum rigidulum), Few-flower Nutrush (Scleria pauciflora), Eastern Silvery Aster (Symphyotrichum concolor), Purple Needlegrass (Aristida purpurascens), Post Oak (Quercus stellata), Pale Green Orchid (Platanthera flava), Large Whorled Pogonia (Isotria verticillata)

#### Species of Concern (G1-G4): Appendix lists scientific names

BIRDS: yellow-throated warbler

MAMMALS: delmarva fox squirrel

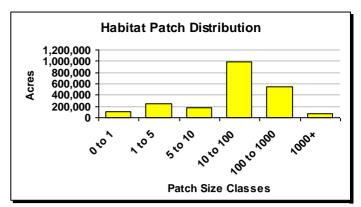
HERPTILES: eastern box turtle, green snake, marbled salamander

#### **INSECTS:** frosted elfin

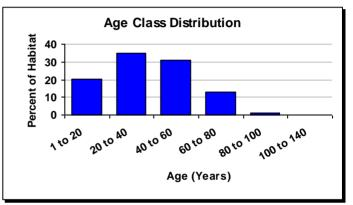
PLANTS: Featherfoil (Hottonia inflata), Sandplain Flax (Linum intercursum), Bushy Rockrose (Helianthemum dumosum), Swamp-pink (Helonias bullata), Rose Coreopsis (Coreopsis rosea), Cranefly Orchid (Tipularia discolor), Allegheny Mountains Crowfoot (Ranunculus allegheniensis), Small Whorled Pogonia (Isotria medeoloides), Creeping St. John's-wort (Hypericum adpressum), Long-beaked Baldrush (Rhynchospora scirpoides), Tall Bushclover (Lespedeza stuevei)



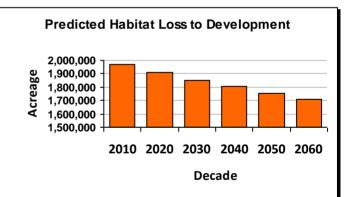
Robert Coxe (Delaware Species Conservation & Research Program)



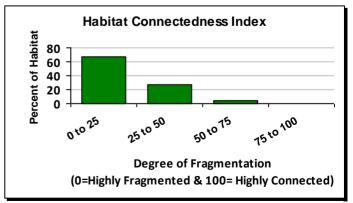
The average patch size for this habitat is 4 acres and the largest single patch is 3,742 acres. This chart shows the proportion of the habitat that is in each patch-size class.



This chart shows the average age of trees associated with this habitat based on forest Inventory data. For non-forested systems or small habitats the average age is influenced by the surroundings.



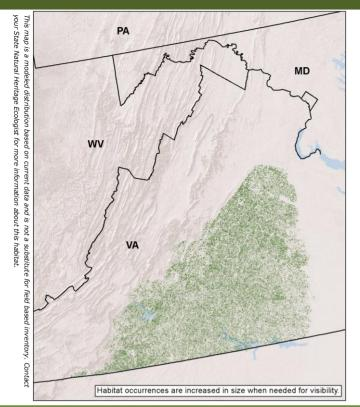
This chart shows the predicted loss of habitat over the next five decades (261,920 acres) if loss continues at the same rate as 1990-2000. The average rate of loss is 5,238 acres per year.



# **Southern Piedmont Dry Oak-Pine Forest**



# Macrogroup: Central Oak-Pine



#### State Distribution: VA

#### Total Habitat Acreage: 1,796,901

Deve evet		0.00/
Percent	Conserved:	3.0%

		<b></b> 0.0	/0		
State	State Habitat %	State Acreage	GAP 1&2 (acres)	GAP 3 (acres)	Unsecured (acres)
VA	100%	1,796,901	409	53,229	1,743,264

#### Crosswalk to State Name Examples:

Piedmont / Central Appalachian Mixed Oak / Heath Forest (VA)



© Gary P. Fleming (Virginia Department of Conservation & Recreation Natural Heritage Program)

#### **Description:**

A hardwood or mixed forest of rocky ridges and upper slopes in the Southern Piedmont. Upland oaks dominate, sometimes with pine as a significant component. Once the dominant matrix-forming forest of the Piedmont, much of it is now composed of large patches of post-clearing successional forests in which pines (shortleaf, Virginia, loblolly) often dominate for a number of decades. Understory and shrub layers are generally well developed, and herb layers may be sparse to moderate. Species vary with soil chemistry. This forest occurs in a variety of dry to dry-mesic habitats, but historic and remnant high quality examples are rare. An unusual expression of this in Virginia consists of old loblolly pine savanna that has developed after frequent burns on military lands.

#### **Ecological Setting and Natural Processes:**

Occurs on upland ridges and mid to upper slopes, occupying most of the uplands where soils are not rocky or otherwise extreme. This system may occur on any kind of rock type; rock chemistry is an important determinant of variation. Regular low intensity fire helped maintain the oak-pine balance historically.

#### Similar Habitat Types:

Central Appalachian Dry Oak-Pine Forests are to the west and north of this system, and tend to be more exposed and drier. Most commonly associated with Southern Piedmont Mesic Forest, which occupies adjacent lower landscape positions.

# **Crosswalk to State Wildlife Action Plans:**

Forest Habitat - Mixed Forest (VA)

Appomattox-Buckingham State Forest | VA Cumberland State Forest | VA Occoneechee State Park | VA Pocahontas State Park | VA Prince Edward-Gallion State Forest | VA

#### Associated Species: Appendix lists scientific names

BIRDS: brown-headed nuthatch, chuck-will's-widow, carolina wren, great-crested flycatcher, pine warbler, prairie warbler, red-headed woodpecker, summer tanager, yellow-throated warbler

#### INSECTS: barrens dagger moth

PLANTS: black huckleberry (Gaylussacia baccata), Catawba rhododendron (Rhododendron catawbiense), dwarf iris (Iris verna), flame azalea (Rhododendron calendulaceum), galax (Galax urceolata), gay-wing milkwort (Polygala paucifolia), goat's-rue (Tephrosia virginiana), Great laurel (Rododendron maximum), large whorled pogonia (Isotria verticillata), mountainlaurel (Kalmia latifolia), pink lady's-slipper (Cypripedium acaule), trailing arbutus (Epigaea repens), wintergreen (Gaultheria procumbens), yellow wild-indigo (Baptisia tinctoria)

#### Species of Concern (G1-G4): Appendix lists scientific names

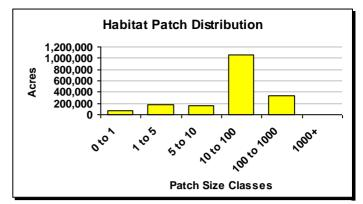
BIRDS: Bachman's sparrow

HERPTILES: southeastern crowned snake

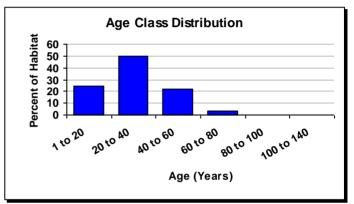
PLANTS: Elliott's sida (Sida elliottii), Michaux's sumac (Rhus michauxii), nestronia (Nestronia umbellula)



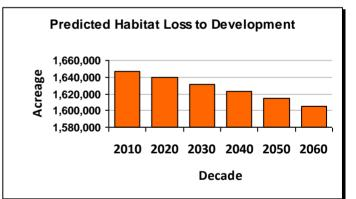
© Gary P. Fleming (Virginia Department of Conservation & Recreation Natural Heritage Program)



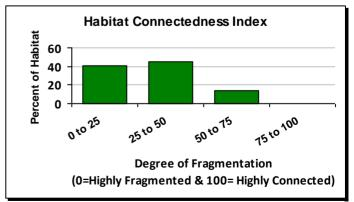
The average patch size for this habitat is 5 acres and the largest single patch is 493 acres. This chart shows the proportion of the habitat that is in each patch-size class.



This chart shows the average age of trees associated with this habitat based on forest Inventory data. For non-forested systems or small habitats the average age is influenced by the surroundings.



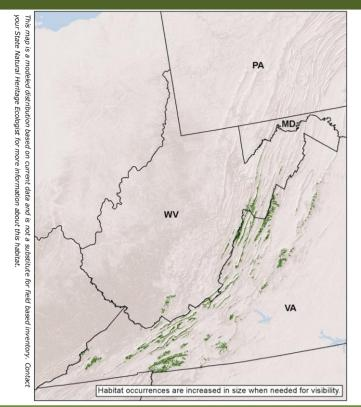
This chart shows the predicted loss of habitat over the next five decades (42,381 acres) if loss continues at the same rate as 1990-2000. The average rate of loss is 848 acres per year.



# **Central and Southern Appalachian Montane Oak Forest**



# Macrogroup: Central Oak-Pine



#### State Distribution: VA, WV

#### Total Habitat Acreage: 147,890

Percent	Conserved:	63.7%
	Ouliseiveu.	00.1 /0

State	State Habitat %	State Acreage	GAP 1&2 (acres)	GAP 3 (acres)	Unsecured (acres)
VA	86%	126,521	31,074	52,139	43,307
WV	14%	21,369	714	10,296	10,359

#### Crosswalk to State Name Examples:

Southern Appalachian Montane Mixed Oak Forest (VA), Oak/Heath And Oak/White Pine Forests (WV)



© West Virginia Division of Natural Resources

# **Description:**

A high elevation hardwood forest dominated by red oak and white oak, with the individuals often stunted or wind-flagged. Chestnut oak and xeric hickories are also sometimes present. Chestnut trees were important in this system historically, but are now found only as stumps and sprouts. Early azalea and other heath shrubs, along with mountain holly, are common in understory vegetation, though graminoid species and ferns dominate in some examples. At the northern end of its range in our region, patches of this habitat type are often less than 10 acres, but can be much larger on very long or broadly convex ridges.

# **Ecological Setting and Natural Processes:**

This forest mostly occurs on exposed, inhospitable sites from about 3000 to 4500 feet. The weathered soils are thin, nutrient-poor, low in organic matter, and acidic. High winds and ice storms are commonplace, which probably explains the stunted appearance of many of these communities. Lightning-caused fires may suppress heath shrub development in the understory.

# Similar Habitat Types:

This system grades upslope (or around slope to less exposed areas) into Southern Appalachian Northern Hardwoods or Appalachian (Hemlock-)Northern Hardwoods. At lower elevation it most often grades into Central Appalachian Dry Oak-Pine Forest or Allegheny Cumberland Dry Oak Forest and Woodland, depending on location.

#### **Crosswalk to State Wildlife Action Plans:**

Forest Habitat - Deciduous Forest (VA), Oak/Heath and Oak/White Pine Forests (WV)

Appalachian Trail Corridor | VA Blue Ridge Parkway National Park | VA George Washington and Jefferson National Forest | VA George Washington National Forest | WV Monongahela National Forest | WV

#### Associated Species: Appendix lists scientific names

BIRDS: black-and-white warbler, eastern towhee, eastern woodpewee, ovenbird, summer tanager

MAMMALS: eastern spotted skunk, southern pygmy shrew

PLANTS: old-pasture Bluegrass (Poa saltuensis), Porter's reedgrass (Calamagrostis porteri), purple clematis (Clematis occidentalis), three-toothed cinquefoil (Sibbaldiopsis tridentata)



BIRDS: magnolia warbler, peregrine falcon, northern saw-whet owl, yellow-bellied sapsucker

MAMMALS: allegheny woodrat

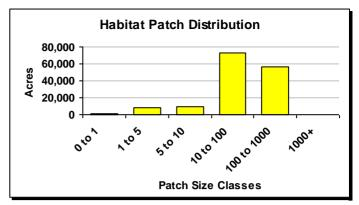
HERPTILES: big levels salamander, peaks of otter salamander, shovelnose salamander, timber rattlesnake, white-spotted salamander, wood turtle

INSECTS: black-tipped darner, boreal fan moth, currant spanworm, jefferson's short-nosed scorpionfly, northern pygmy clubtail

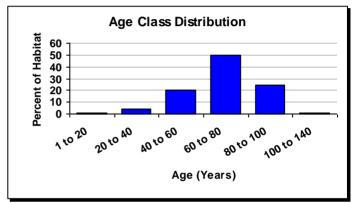
PLANTS: carolina lily (Lilium michauxii), creeping aster (Eurybia surculosa), eastern turkeybeard (Xerophyllum asphodeloides), large-leaved phlox (Phlox amplifolia), mountain fetterbush (Pieris floribunda), northern spleenwort (Asplenium septentrionale), ovate catchfly (Silene ovata)




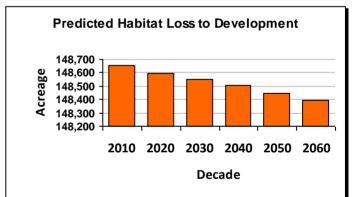
© Gary P. Fleming (Virginia Department of Conservation & Recreation Natural Heritage Program)



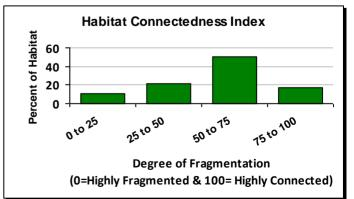
The average patch size for this habitat is 12 acres and the largest single patch is 902 acres. This chart shows the proportion of the habitat that is in each patch-size class.







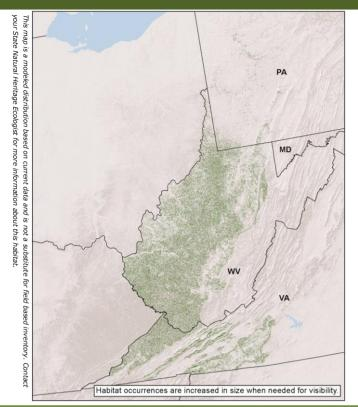
This chart shows the predicted loss of habitat over the next five decades (262 acres) if loss continues at the same rate as 1990-2000. The average rate of loss is 5 acres per year.



# Allegheny-Cumberland Dry Oak Forest and Woodland



# Macrogroup: Central Oak-Pine



#### State Distribution: PA, VA, WV

#### Total Habitat Acreage: 2,261,249

Percent	Conserved:	8.4%

State	State Habitat %	State Acreage	GAP 1&2 (acres)	GAP 3 (acres)	Unsecured (acres)
WV	75%	1,699,961	17,370	56,536	1,626,054
VA	22%	500,416	13,318	93,888	393,209
PA	3%	60,873	1,615	6,190	53,067

#### Crosswalk to State Name Examples:

Deciduous/Mixed Forest (Upland) (PA), Forest Habitat -Deciduous Forest (VA), Hill Country Deciduous Forests (WV)



© Jim Vanderhorst (West Virginia Division of Natural Resources)

# **Description:**

A dry hardwood forest dominated by white oak, southern red oak, chestnut oak, scarlet oak, and black oak, with lesser amounts of red maple, pignut hickory, mockernut hickory, and sometimes sprouts of American chestnut. Scattered and small inclusions of shortleaf or Virginia pine may occur, particularly along to escarpments or following fire. Pitch pine and table mountain pine are also sometimes present, particularly in West Virginia. In the absence of fire, white pine may become established. Heath shrub layers are common. Chestnut was also common in these forests before chestnut blight eradicated it from the canopy.

# **Ecological Setting and Natural Processes:**

Occurs as small to large patches at higher topographic positions on mostly acidic substrates in the Allegheny and Cumberland plateaus, and acidic ridges in southwestern Virginia. Soils are dry and nutrient-poor. Fire has been the most ecologically significant disturbance historically.

#### Similar Habitat Types:

Similar in range and expression to Southern Appalachian Oak Forest and might be thought of as a subtype of that type on more exposed acidic ridges and plateaus. Also often found above Northeastern Interior Dry-Mesic Oak Forests in the northern part of its range. The similar Central Appalachian Dry Oak-Pine system is mapped in forests to the east.

#### **Crosswalk to State Wildlife Action Plans:**

Deciduous/Mixed Forest (upland) (PA), Forest Habitat -Deciduous Forest (VA), Hill Country Deciduous Forests (WV)

Forbes State Forest | PA Clinch Mountain Wildlife Management Area | VA George Washington and Jefferson National Forest | VA Monongahela National Forest | WV New River Gorge National River | WV

#### Associated Species: Appendix lists scientific names

BIRDS: cerulean warbler, eastern whip-poor-will, ovenbird, kentucky warbler, louisiana waterthrush, summer tanager, willow flycatcher, yellow-throated warbler

MAMMALS: prairie vole, silver-haired bat, southern bog lemming, virginia big-eared bat

HERPTILES: eastern hog-nosed snake, northern coal skink, red salamander, smallmouth salamander

PLANTS: maryland senna (Senna marilandica), nodding trillium (Trillium flexipes), southern adder's-tongue (Ophioglossum vulgatum), spring coralroot (Corallorhiza wisteriana)

#### Species of Concern (G1-G4): Appendix lists scientific names

BIRDS: cerulean warbler, golden-winged warbler

MAMMALS: allegheny woodrat, eastern small-footed myotis, indiana myotis, long-tailed shrew, northern myotis

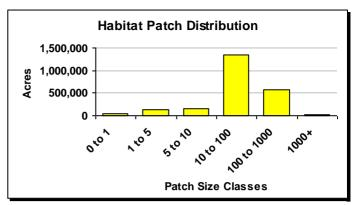
HERPTILES: black mountain salamander, bog turtle, green salamander, hellbender, shovelnose salamander, timber rattlesnake

INSECTS: a cave springtail, common roadside-skipper, deceptive cave beetle, diana fritillary, elusive clubtail, gemmed satyr, gold-banded skipper, long-headed cave beetle, mottled duskywing, northern barrens tiger beetle

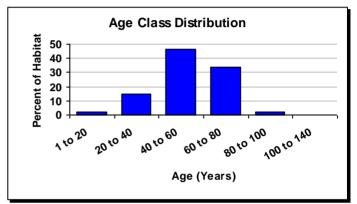
PLANTS: roundleaf catchfly (Silene rotundifolia), running buffalo clover (Trifolium stoloniferum), spreading pogonia (Cleistes bifaria), yellow-flowered leafcup (Smallanthus uvedalius), virginia mallow (Sida hermaphrodita)




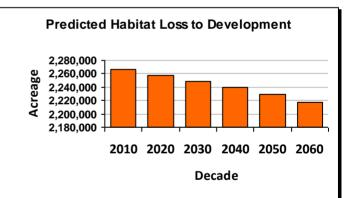
Jim Vanderhorst (West Virginia Division of Natural Resources)



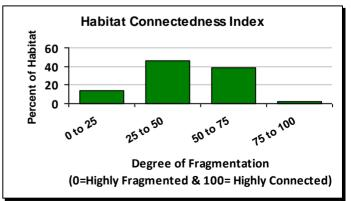
The average patch size for this habitat is 9 acres and the largest single patch is 2,688 acres. This chart shows the proportion of the habitat that is in each patch-size class.







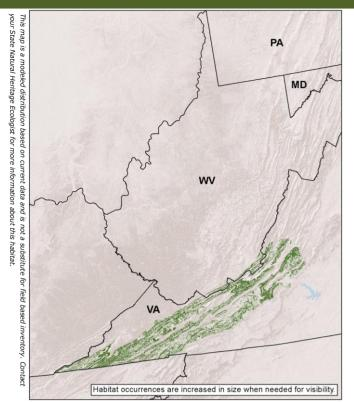
This chart shows the predicted loss of habitat over the next five decades (47,983 acres) if loss continues at the same rate as 1990-2000. The average rate of loss is 960 acres per year.



# Southern Ridge and Valley / Cumberland Dry Calcareous Forest



# Macrogroup: Central Oak-Pine



#### State Distribution: VA, WV

#### Total Habitat Acreage: 914,360

Percent	Conserved:	9.5%

State	State Habitat %	State Acreage	GAP 1&2 (acres)	GAP 3 (acres)	Unsecured (acres)
VA	97%	882,509	11,153	70,795	800,561
WV	3%	31,851	267	4,659	26,925

#### **Crosswalk to State Name Examples:**

Appalachian Sugar Maple - Chinkapin Oak Dry Calcareous Forest (VA), Calcareous Forests And Woodlands (WV)



© Gary P. Fleming (Virginia Department of Conservation & Recreation Natural Heritage Program)

# **Description:**

A hardwood forest of dry to dry-mesic calcareous substrates dominated by combinations of oaks (white, red, black, post, chinkapin), hickories, sugar maple, black maple, white ash, and sometimes pine and/or red-cedar. Tulip poplar and black locust are common trees in logged stands. Understory and herb layers vary from lush to sparse. These forests are the matrix vegetation type under natural conditions. Much of this system is currently composed of successional forests that have arisen after repeated cutting, clearing, and cultivation of the original forests. Endemic to the southern part of the Ridge and Valley province, it reaches only into the southwestern part of our region.

# **Ecological Setting and Natural Processes:**

Occurs on a variety of landscape positions including ridgetops and upper and midslopes, but on deeper soils than glade systems in the same area. Its range is primarily underlain by circumneutral substrates (limestone, dolomite, calcareous sandstones and shales), which influence the vegetation composition. Fire frequency and intensity are factors determining the relative mixture of hardwood and evergreen trees in this system.

#### Similar Habitat Types:

Southern Ridge and Valley Calcareous Glade and Woodland is a similar and overlapping system, but occurs as small patches of low canopy cover, on shallower soils at lower land positions. Allegheny-Cumberland Dry Oak Forest and Woodland is often on more acidic ridges upslope; Southern Appalachian Oak Forest and Southern and Central Appalachian Cove Forest are often below.

#### **Crosswalk to State Wildlife Action Plans:**

Forest Habitat - Deciduous Forest (VA), Calcareous Forests and Woodlands (WV)

Blue Ridge Parkway National Park | VA Falls Ridge Preserve | VA George Washington and Jefferson National Forest | VA Natural Tunnel State Park | VA

#### Associated Species: Appendix lists scientific names

BIRDS: cerulean warbler, ovenbird, red-bellied woodpecker, scarlet tanager, summer tanager

HERPTILES: black kingsnake, coal skink, common map turtle, loggerhead musk turtle, spiny softshell

PLANTS: chinkapin oak (Quercus muhlenbergii), common eastern shooting-star (Dodecatheon meadia), hoary puccoon (Lithospermum canescens), mountain death-camas (Zigadenus elegans), northern leatherflower (Clematis viorna), purple sedge (Carex purpurifera, robin's-plantain (Erigeron pulchellus), roundleaved ragwort (Senecio obovatus), slender muhly (Muhlenbergia tenuiflora), small-headed sunflower (Helianthus microcephalus), stiff-haired sunflower (Helianthus hirsutus)

#### Species of Concern (G1-G4): Appendix lists scientific names

BIRDS: appalachian Bewick's wren, black vulture

MAMMALS: allegheny woodrat, eastern small-footed myotis, gray myotis, indiana myotis, virginia big-eared bat

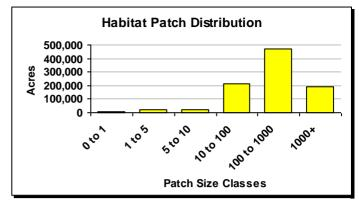
HERPTILES: hellbender, pinesnake, southern zigzag salamander

INSECTS: over 75 species of rare cave invertebrates, northern metalmark, cherokee clubtail

PLANTS: Addison's leatherflower (Clematis addisonii), appalachian bugbane (Actaea rubifolia), blue ridge ragwort (Packera millefolia), butternut (Juglans cinerea), Canby's mountain-lover (Paxistima canbyi), carey's saxifrage (Saxifraga careyana), carolina saxifrage (Saxifraga caroliniana), cedar sedge (Carex juniperorum), Cooper's milk-vetch (Astragalus neglectus), flat-stemmed spikerush (Eleocharis compressa)



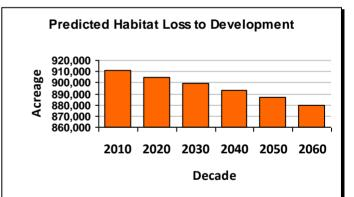
© Gary P. Fleming (Virginia Department of Conservation & Recreation Natural Heritage Program)



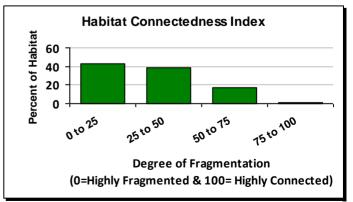
The average patch size for this habitat is 22 acres and the largest single patch is 4,828 acres. This chart shows the proportion of the habitat that is in each patch-size class.





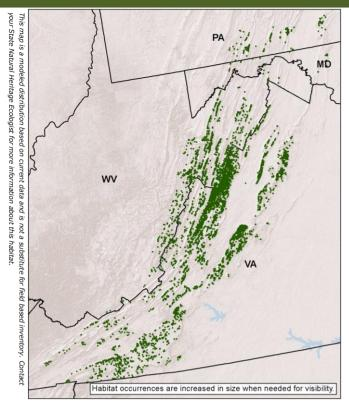


This chart shows the predicted loss of habitat over the next five decades (31,219 acres) if loss continues at the same rate as 1990-2000. The average rate of loss is 624 acres per year.





# Macrogroup: Central Oak-Pine



State Distribution: MD, PA, VA, WV

# Total Habitat Acreage: 33,532

Percent	Conserved:	69.8%
		00.070

	State	State	GAP 1&2	GAP 3	Unsecured
State	Habitat %	Acreage	(acres)	(acres)	(acres)
VA	75%	25,281	12,297	6,698	6,286
WV	21%	7,014	230	3,390	3,394
PA	3%	1,079	161	511	407
MD	0%	159	48	67	43

# Crosswalk to State Name Examples:

Dry Oak-Pine Forests (MD), Coniferous Forest (Upland) (PA), Carolina Hemlock Forest (VA), Dry Rocky Pine/Oak Forests And Woodlands (WV)



© Gary P. Fleming (Virginia Department of Conservation & Recreation Natural Heritage Program)

# **Description:**

A conifer forest of slopes and ridges at high elevations in the Southern Appalachians. Table mountain pine is typical and often dominant, occurring with pitch pine, Virginia pine, or Carolina hemlock. Chestnut oak, scarlet oak, and scrub oak are usually present and are sometimes abundant in examples that have not burned recently. A dense heath shrub layer is typical; herbs are usually sparse but may be more abundant and shrubs less dense when fires occurred more frequently. Periodic fire presumably also maintained a more open woodland canopy structure in these communities. In some areas pines may be able to maintain dominance due to edaphic conditions, such as very shallow soil or extreme exposure, but most sites appear eventually to succeed to oak in the absence of fire.

# **Ecological Setting and Natural Processes:**

This system occurs on the most extreme of convex landforms-- sharp ridges and adjacent upper slopes. At the northern end of its range in the central Appalachians, it is found from elevations of about 1750 to 4000 feet. Underlying rocks are acidic and soils are infertile, shallow and droughty. A thick duff layer and volatile heath shrubs create a strongly fire-prone habitat. Disturbance from southern pine beetle outbreaks can be system-changing.

# Similar Habitat Types:

Settings are similar to those for Central Appalachian Pine-Oak Rocky Woodland and Central and Southern Appalachian Montane Oak Forest, and if the pines are lost, the distinction between those systems (and other adjacent oak or oak-pine systems) and the current one becomes blurred.

# Crosswalk to State Wildlife Action Plans:

Dry Oak-Pine Forests (MD), Coniferous Forest (upland) (PA), Forest Habitat - Coniferous Forest (VA), Dry Rocky Pine/Oak Forests and Woodlands (WV)

Rocky Gap State Park | MD Buchanan State Forest | PA Michaux State Forest | PA George Washington and Jefferson National Forest | VA Monongahela National Forest | WV

#### Associated Species: Appendix lists scientific names

BIRDS: golden-crowned kinglet, red-breasted nuthatch

PLANTS: bristly sarsaparilla (Aralia hispida), canada frostweed (Helianthemum canadense), fragile fern (Cystopteris fragilis), green alder (Alnus viridis), heart-leaved paper birch (Betula papyrifera var. cordifolia), roundleaf dogwood (Cornus rugosa), sharp-scaled mannagrass (Glyceria acutiflora), virginia least trillium (Trillium pusillum var. virginianum), yellow nodding ladies'-tresses (Spiranthes ochroleuca)

**Species of Concern (G1-G4):** Appendix lists scientific names BIRDS: black vulture, peregrine falcon

BINDO. black vulture, peregrine faicon

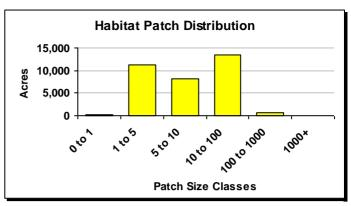
HERPTILES: big levels salamander, white-spotted salamander

INSECTS: boreal fan moth

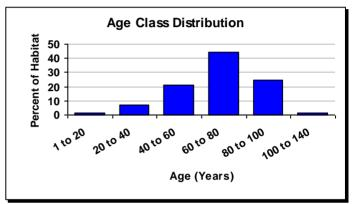
PLANTS: silverling (Paronychia argyrocoma)




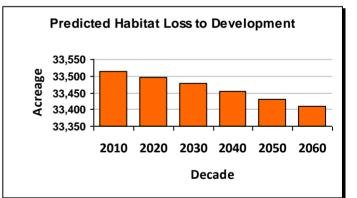
© Gary P. Fleming (Virginia Department of Conservation & Recreation Natural Heritage Program)



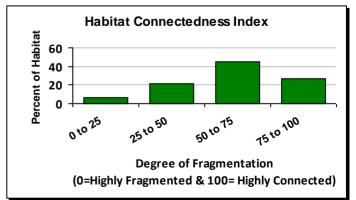
The average patch size for this habitat is 5 acres and the largest single patch is 228 acres. This chart shows the proportion of the habitat that is in each patch-size class.







This chart shows the predicted loss of habitat over the next five decades (107 acres) if loss continues at the same rate as 1990-2000. The average rate of loss is 2 acres per year.



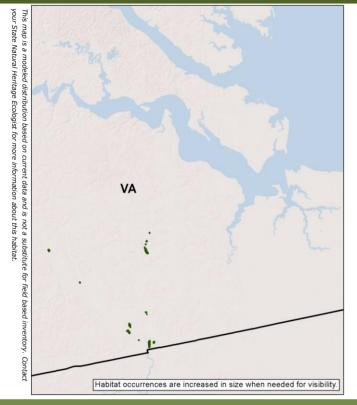
This metric measures how connected or fragmented the land directly surrounding (18 square miles) the habitat is, this the chart shows the proportion of the habitat in each connectedness class.

Southern Appalachian Montane Pine Forest and Woodland

# Southern Atlantic Coastal Plain Upland Longleaf Pine Woodland



Macrogroup: Central Oak-Pine/Longleaf Pine



#### State Distribution: VA

#### Total Habitat Acreage: 579

Percent Conserved: 28.4%						
State	State Habitat %	State Acreage	GAP 1&2 (acres)	GAP 3 (acres)	Unsecured (acres)	
VA	100%	579	164	0	415	

#### Crosswalk to State Name Examples: Longleaf Pine / Scrub Oak Sandhill Woodland (VA)



© Gary P. Fleming (Virginia Department of Conservation & Recreation Natural Heritage Program)

# **Description:**

A conifer or hardwood woodland of dry to dry-mesic sandy sites on the southern coastal plain down to Georgia. Oaks (southern red, post, blackjack, turkey) dominate in areas somewhat protected from natural fires by steeper topography, isolation from fire spread, or limited flammability. When fire is more frequent, the vegetation is replaced by more fire-tolerant southern pines, especially longleaf pine. An understory of scrub oaks and/or a well-developed heath shrub layer may be present. The herb layer is often sparse, and may be almost eliminated by canopy closure and accumulations of thick leaf litter. Once perhaps the most extensive system on the outer coastal plain, it is now confined in our region to a few sites in southeastern Virginia.

# **Ecological Setting and Natural Processes:**

Upper to mid slopes on bluffs, occasionally on broader uplands or the highest parts of river terraces, on a variety of well- to excessively-drained soils. Extant examples have been altered by heavy cutting and decades of fire exclusion, and longleaf pine woodlands have been almost entirely replaced by more closed canopy loblolly pine stands. Remaining occurrences are in critical need of protection and restoration.

#### Similar Habitat Types:

The Southern Atlantic Coastal Plain Dry and Dry-Mesic Oak Forest and Atlantic Coastal Plain Upland Longleaf Pine Woodland systems were combined for mapping purposes. They occur in close proximity to one another are tightly related ecologically. Southern Atlantic Coastal Plain Mesic Hardwood Forest is most often the adjacent downslope wooded system.

#### **Crosswalk to State Wildlife Action Plans:**

Forest Habitat - Coniferous Forest (VA)

Chub Sandhill State Natural Area Preserve | VA

#### Associated Species: Appendix lists scientific names

BIRDS: brown-headed nuthatch, pine warbler, summer tanager

HERPTILES: southeastern crowned snake

INSECTS: eastern pinebarrens tiger beetle, robust baskettail, southeastern myotis bat fly

PLANTS: blood witchgrass (Dichanthelium consanguineum), blue jack oak (Quercus incana), cottony golden-aster (Chrysopsis gossypina), darlington's oak (Quercus hemisphaerica), Eustis lake beardtongue (Penstemon australis), grass-like roselings (Callisia graminea), large-flowered camas (Zigadenus glaberrimus), longleaf pine (Pinus palustris), purple pitcherplant (Sarracenia purpurea), southern purple pitcherplant (Sarracenia purpurea ssp. venosa), Well's pixie-moss (Pyxidanthera barbulata)

#### Species of Concern (G1-G4): Appendix lists scientific names

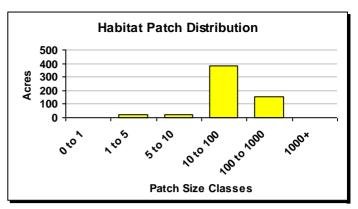
MAMMALS: southeastern myotis

INSECTS: eastern pinebarrens tiger beetle, robust baskettail, southeastern myotis bat fly

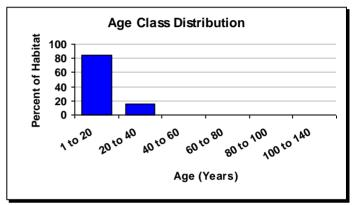
PLANTS: creeping blueberry (Vaccinium crassifolium), dixie broomspurge (Chamaesyce bombensis), flowering pixie-moss (Pyxidanthera barbulata), hoary scurfpea (Pediomelum canescens), october-flower (Polygonella polygama), pale grasspink (Calopogon pallidus), pineland tick-trefoil (Desmodium strictum), sandy woods chaffhead (Carphephorus bellidifolius), white-fringe orchis (Platanthera blephariglottis), woolly chaffhead (Carphephorus tomentosus)



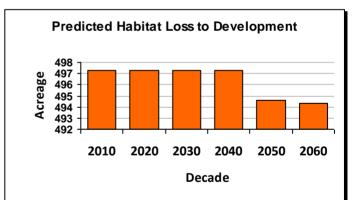
🛛 Sandra Y. Erdle



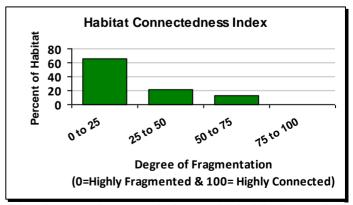
The average patch size for this habitat is 17 acres and the largest single patch is 153 acres. This chart shows the proportion of the habitat that is in each patch-size class.



This chart shows the average age of trees associated with this habitat based on forest Inventory data. For non-forested systems or small habitats the average age is influenced by the surroundings.



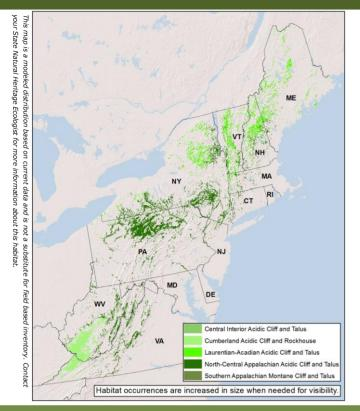
This chart shows the predicted loss of habitat over the next five decades (3 acres) if loss continues at the same rate as 1990-2000. The average rate of loss is acres per year.



# **Acidic Cliff and Talus**



# Macrogroup: Cliff and Talus



# State Distribution: CT, DC, DE, MA, MD, ME, NH, NJ, NY, PA, RI, VA, VT, WV

#### Total Habitat Acreage: 561,802

#### **Percent Conserved:** 48.2%

State	State Habitat %	State Acreage	GAP 1&2 (acres)	GAP 3 (acres)	Unsecured (acres)	
PA	36%	204,775	28,707	101,430	74,638	
NY	19%	107,441	35,533	15,398	56,510	
WV	16%	90,419	3,952	8,344	78,122	
VA	8%	43,020	6,885	7,542	28,592	
NH	6%	35,115	17,793	7,648	9,674	
ME	6%	35,028	14,019	4,641	16,368	
VT	6%	34,675	6,169	7,047	21,459	
MA	1%	6,149	1,715	1,313	3,121	
NJ	0%	2,675	1,324	531	820	
СТ	0%	2,061	300	457	1,303	
MD	0%	437	72	180	185	
DE	0%	4	0	0	4	
RI	0%	3	0	0	3	
DC	0%	1	0	0	1	

#### Crosswalk to State Name Examples:

Acidic Cliffs/Talus (CT), Acidic Rock Cliff Community (MA), Acidic Cliff And Bluff (MD), Acidic Cliff - Gorge/Spruce Talus Woodland (ME), Boreal/Temperate Acidic Cliff (NH), Silicaceous Rock Outcrop Community (NJ), Cliff Community/Acidic Talus Woodland (NY), Birch (Black-Gum) Rocky Slope Woodland (PA), Central Appalachian / Piedmont Acidic Cliff (VA), Boreal/Temperate Acidic Cliff (VT), Rock Outcrops/Cliffs/Talus (WV)



© Eric Sorenson (Vermont Fish & Wildlife)

# **Description:**

A sparsely vegetated cliff or talus slope formed on granitic, sandstone, or other acidic bedrock. The lack of soil, highly acidic bedrock, and constant erosion, limits the vegetation to mosses, lichens, and herbs growing on bare rock or crevices, and to sparse trees and shrubs rooted in deeper soil pockets. Lichen cover may be extensive. In the Central Appalachians, red-cedar trees, poison ivy vines and rock polypody ferns are characteristic. Birch or spruce replaces red cedar in the north, where a shrubland of heaths and reindeer lichen may develop where cold air accumulates at the sheltered bottom of slopes. Areas of concentrated seepage are sometimes present. In the Cumberland region, a mosaic of cavelike "rockhouses" and associated sandstone box canyons are typical.

# **Ecological Setting and Natural Processes:**

Landforms in this system are associated with steeper mountains and hills, river bluffs, and gorges. In some cases this system may take the form of upper-slope boulderfields without adjacent cliffs, where talus forms from freeze/thaw action on the bedrock. This system is prone to harsh climatic conditions; frequent disturbances include drought stress and wind and storm damage. Mass movement of rocks can also reset the ecological clock.

# Similar Habitat Types:

Cliff and talus systems have also been modeled for those steep landforms on other (calcareous and circumneutral) lithologies.

# **Crosswalk to State Wildlife Action Plans:**

Unique and Man-Made - Traprock Ridges (CT), Rocky Cliffs, Ridgetops, Talus Slopes, and Other Similar Habitats (MA), Rock Outcrops and Cliffs (MD), Cliff Face and Rocky Outcrops (ME), Cliffs (NH), Cliff and Talus (NY), Cliff and Talus (NY), Rock Habitats (PA), Barren Habitat - Balds (VA), Cliffs and Talus Slopes - Boreal Acidic Cliff (VT), Cliffs and Talus Slopes - Open Talus (VT), Cliffs and Talus Slopes -Temperate Acidic Cliff (VT), Rock Outcrops/Cliffs/Talus (WV)

Baxter State Park | ME White Mountain National Forest | NH Slide Mountain | NY Elk State Forest | PA Monongahela National Forest | WV

#### Associated Species: Appendix lists scientific names

BIRDS: golden eagle, common raven, turkey vulture

MAMMALS: bobcat, eastern pipistrelle, porcupine

HERPTILES: broad-headed skink, eastern wormsnake, fence lizard, five-lined skink

PLANTS: boreal stitchwort (minuartia rubella), Carolina leafflower (phyllanthus caroliniensis), common butterwort (pinguicula vulgaris), fragrant cliff woodfern (dryopteris fragrans), Goldie's woodfern (dryopteris goldiana) hoary draba (draba cana), robbins' milkvetch (astragalus robbinsii var. minor), rock sandwort (minuartia stricta), small-flower bittercress (cardamine parviflora), smooth yellow false foxglove (aureolaria flava), summer grape (vitis aestivalis var. bicolor), white mountain saxifrage (saxifraga paniculata)

### Species of Concern (G1-G4): Appendix lists scientific names

BIRDS: peregrine falcon

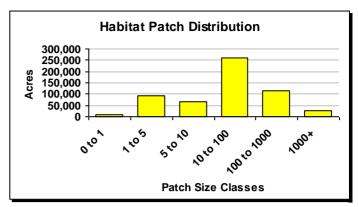
MAMMALS: alleghenny woodrat, rock vole

HERPTILES: northern coppperhead, timber rattlesnake

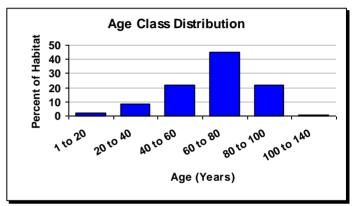
PLANTS: green spleenwort (Asplenium trichomanes-ramosum), Alabama lipfern (Cheilanthes alabamensis), silverling (Paronychia argyrocoma)



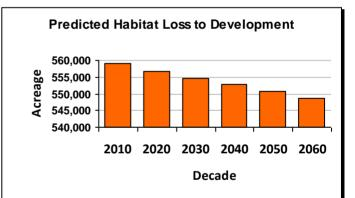
© Maine Natural Areas Program



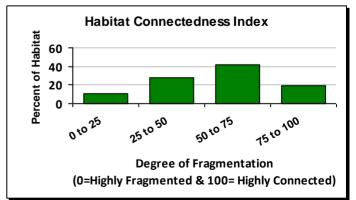
The average patch size for this habitat is 7 acres and the largest single patch is 2,038 acres. This chart shows the proportion of the habitat that is in each patch-size class.



This chart shows the average age of trees associated with this habitat based on forest Inventory data. For non-forested systems or small habitats the average age is influenced by the surroundings.



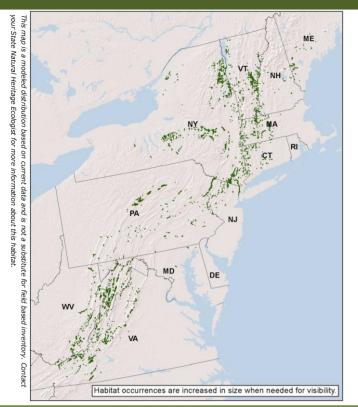
This chart shows the predicted loss of habitat over the next five decades (10,430 acres) if loss continues at the same rate as 1990-2000. The average rate of loss is 209 acres per year.



# **Circumneutral Cliff and Talus**



# Macrogroup: Cliff and Talus



State Distribution: CT, MA, MD, ME, NH, NJ, NY, PA, VA, VT, WV

#### Total Habitat Acreage: 56,454

#### Percent Conserved: 35.7%

State Habitat %	State Acreage	GAP 1&2 (acres)	GAP 3 (acres)	Unsecured (acres)	
27%	15,195	3,598	2,068	9,528	
17%	9,864	512	4,339	5,013	
15%	8,404	301	1,969	6,133	
13%	7,441	1,501	1,187	4,752	
11%	6,359	206	565	5,589	
7%	3,683	470	1,276	1,937	
3%	1,842	296	233	1,313	
2%	1,389	740	129	520	
2%	1,010	58	263	689	
2%	858	246	49	563	
1%	409	150	6	252	
	Habitat % 27% 17% 15% 13% 11% 7% 3% 2% 2% 2%	Habitat %Acreage27%15,19517%9,86415%8,40413%7,44111%6,3597%3,6833%1,8422%1,3892%1,0102%858	Habitat %Acreage(acres)27%15,1953,59817%9,86451215%8,40430113%7,4411,50111%6,3592067%3,6834703%1,8422962%1,3897402%1,010582%858246	Habitat %Acreage(acres)(acres)27%15,1953,5982,06817%9,8645124,33915%8,4043011,96913%7,4411,5011,18711%6,3592065657%3,6834701,2763%1,8422962332%1,3897401292%1,010582632%85824649	

#### Crosswalk to State Name Examples:

Circumneutral Cliffs (CT), Circumneutral Rock Cliff Community (MA), Basic Cliff (MD), Cliffs (NH), Traprock Glade/Rock Outcrop Community (NJ), Talus Cave Community (NY), Calcareous Opening/Cliff (PA), Northern White-Cedar Cliff Woodland (VA), Cliffs And Talus Slopes - Temperate Calcareous Cliff (VT), Rock Outcrops/Cliffs/Talus (WV)



© West Virginia Division of Natural Resources

# **Description:**

A sparsely vegetated cliff or steep talus slope formed on calcareous sandstone or shale or other moderately calcareous bedrock. The vegetation varies from sparse to patchy as the lack of soil and constant erosion restricts vegetation growth to rock crevices or soil pockets. Trees are typically present and may form woodland or even forest vegetation. Basswood, ash, and bladdernut are woody indicators of the enriched setting; northern white cedar is sometimes present. The herb layer is typically not extensive but includes at least some species that are indicators of high nutrient conditions.

# **Ecological Setting and Natural Processes:**

Vertical or near-vertical cliffs and steep talus slopes where weathering and/or bedrock lithology produce circumneutral to calcareous pH and heightened nutrient availability. Substrates include calcareous sandstone, calcareous shale, or other sedimentary mixtures containing limestone or dolomite. This system occurs at low to mid elevations from central New England south to Virginia and West Virginia.

# Similar Habitat Types:

Cliff and talus systems have also been modeled for those steep landforms on other (calcareous and acidic) lithologies.

# **Crosswalk to State Wildlife Action Plans:**

Rocky Cliffs, Ridgetops, Talus Slopes, and Other Similar Habitats (MA), Rock Outcrops and Cliffs (MD), Cliffs (NH), Cliff and Talus (NY), Rock Habitats (PA), Forest Habitat -Mixed Forest (VA), Cliffs and Talus Slopes - Temperate Calcareous Cliff (VT), Rock Outcrops/Cliffs/Talus (WV)

Kaaterskill Forest| NY Sproul State Forest | PA George Washington and Jefferson National Forest | VA Bald Mountain Natural Area | VT Monongahela National Forest | WV

#### Associated Species: Appendix lists scientific names

BIRDS: bank swallow, eastern phoebe, raven, turkey vulture

MAMMALS: bobcat, porcupine, red-backed vole, rock vole, short-tailed shrew

HERPTILES: black rat snake, copperhead, fence lizard, fivelined skink, timber rattlesnake

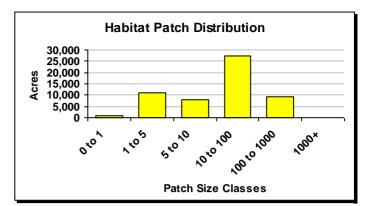
PLANTS: cliff muhly (Muhlenbergia sobolifera), climbing fumitory (Adlumia fungosa), downy arrow-wood (Viburnum rafinesquianum), glade fern (Diplazium pycnocarpon), ledge spike-moss (Selaginella rupestris), linear-leaved milkweed (Asclepias verticillata), michaux's stitchwort (Minuartia michauxii), narrowleaf vervain (Verbena simplex), northern stickseed (Hackelia deflexa), purple clematis (Clematis occidentalis), rock crowfoot (Ranunculus micranthus), upland boneset (Eupatorium sessilifolium), wallrue spleenwort (Asplenium ruta-muraria)

#### Species of Concern (G1-G4): Appendix lists scientific names

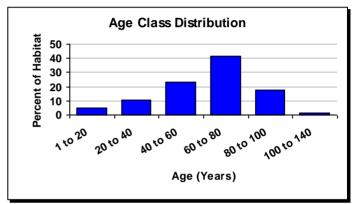
PLANTS: back's sedge (Carex backii), black maple (Acer nigrum), goldie's wood fern (Dryopteris goldiana)



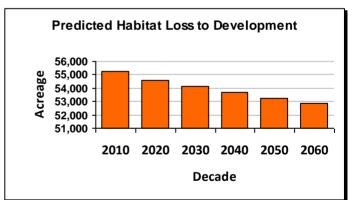
© West Virginia Division of Natural Resources



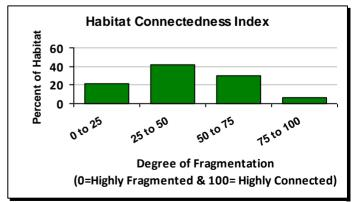
The average patch size for this habitat is 6 acres and the largest single patch is 408 acres. This chart shows the proportion of the habitat that is in each patch-size class.



This chart shows the average age of trees associated with this habitat based on forest Inventory data. For non-forested systems or small habitats the average age is influenced by the surroundings.



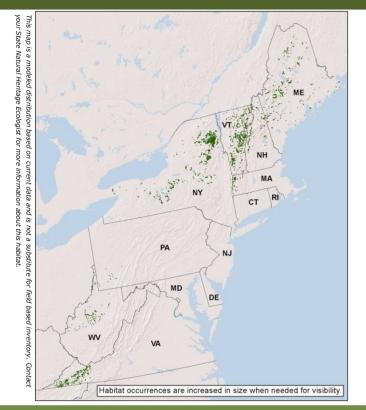
This chart shows the predicted loss of habitat over the next five decades (2,372 acres) if loss continues at the same rate as 1990-2000. The average rate of loss is 47 acres per year.



# **Calcareous Cliff and Talus**



# Macrogroup: Cliff and Talus



State Distribution: MA, ME, NH, NY, PA, VA, VT, WV

# Total Habitat Acreage: 56,251

<b>Percent Conserved:</b>	48.2%
---------------------------	-------

State	State Habitat %	State Acreage	GAP 1&2 (acres)	GAP 3 (acres)	Unsecured (acres)
NY	39%	21,973	14,474	2,291	5,208
VT	28%	15,736	1,169	3,588	10,979
ME	14%	7,886	1,108	1,286	5,492
VA	7%	3,892	272	380	3,240
NH	7%	3,757	748	586	2,423
MA	3%	1,868	895	267	706
WV	2%	1,020	6	1	1,013
PA	0%	118	7	8	103

# Crosswalk to State Name Examples:

Calcareous Rock Cliff Community (MA), Cliff Face And Rocky Outcrops (ME), Montane - Subalpine Circumneutral Cliff (NH), Calcareous Cliff Community (NY), Rock Habitats (PA), Appalachian Xeric Calcareous Cliff (VA), Boreal/Temperate Calcareous Cliff (VT)



© Elizabeth Thompson (Vermont Land Trust)

# **Description:**

A sparsely vegetated cliff or talus slope formed on limestone, dolomite, dolostone, or other calcareous bedrock. The high alkalinity (pH>7) increases nutrient availability, but the lack of soil, constant erosion, and harsh edaphic conditions limits vegetation to herbs, ferns, and sparse trees growing in rock crevices or soil pockets. Northern white cedar is characteristic and may dominate on some cliffs, sometimes reaching ages upwards of 800-1000 years. Ash and basswood and bladdernut are other woody indicators of the enriched setting, as are ferns like spleenwort and cliffbrake, and wiry herbs such as rock whiltow grass. This system includes the narrow zone of vegetation at the horizontal clifftop where growing conditions are harsh and often gladelike or grassy.

# **Ecological Setting and Natural Processes:**

Near-vertical cliffs and talus slopes occurring on limestone or other calcareous rock, associated with steep hill slopes, bluffs, and river gorges. Wind and water erosion, mass movement, and fire are primary system dynamics. Harsh edaphic conditions limit the vegetation cover. Occurs widely with distinct variants in the Appalachians, Ridge and Valley Province and adjacent Cumberland Plateau, and the northcentral interior west of the Appalachians.

# Similar Habitat Types:

Cliff and talus systems have also been modeled for those steep landforms on other (acidic and circumneutral) lithologies.

# **Crosswalk to State Wildlife Action Plans:**

Cliff Face and Rocky Outcrops (ME), Cliffs (NH), Cliff and Talus (NY), Rock Habitats (PA), Barren Habitat - Balds (VA), Cliffs and Talus Slopes - Boreal Calcareous Cliff (VT)

Mount Greylock State Reservation | MA White Mountain National Forest | NH Dix/Giant Mountain Wilderness | NY High Peaks Wilderness Area | NY Green Mountain National Forest | VT

### Associated Species: Appendix lists scientific names

BIRDS: eastern phoebe, golden eagle, raven, turkey vulture

PLANTS: birds-eye primrose (Primula mistassinica), blake's milk-vetch (Astragalus robbinsii var. minor), braya (Braya humilis), bulrush sedge (Carex scirpoidea), butterwort (Pinguicula vulgaris), few-flowered spikerush (Eleocharis pauciflora), fragile rock-brake (Cryptogramma stelleri), fragrant cliff woodfern (Dryopteris fragrans), hyssop-leaved fleabane (Erigeron hyssopifolius), lyre-leaved rock-cress (Arabis lyrata), roseroot (Sedum rosea), smooth cliff brake (Pellaea glabella), smooth rock-cress (Arabis laevigata), smooth woodsia (Woodsia glabella), supple panic grass (Panicum flexile), wall-rue (Asplenium rutamuraria), yellow mountain saxifrage (Saxifraga aizoides)

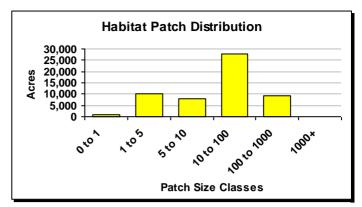
# Species of Concern (G1-G4): Appendix lists scientific names

BIRDS: pergrine falcon

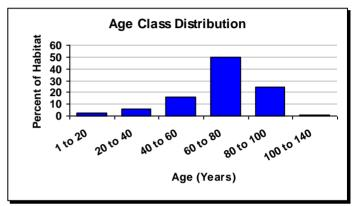
PLANTS: Drummond's rock-cress (Arabis drummondii), green spleenwort (Asplenium trichomanes ramosum), purple mountain saxifrage (Saxifraga oppositifolia), rock whitlow-grass (Draba arabisans)




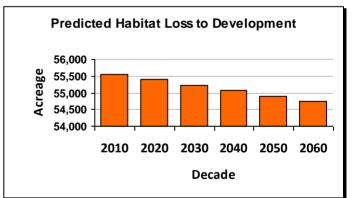
© Eric Sorenson (Vermont Fish & Wildlife)



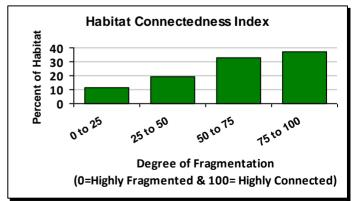
The average patch size for this habitat is 6 acres and the largest single patch is 612 acres. This chart shows the proportion of the habitat that is in each patch-size class.







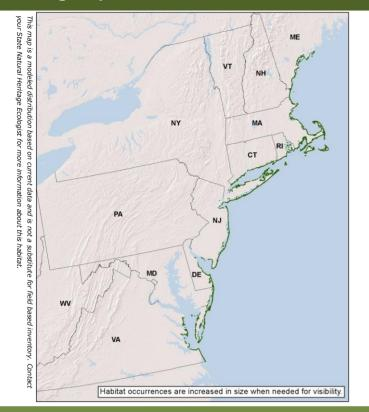
This chart shows the predicted loss of habitat over the next five decades (824 acres) if loss continues at the same rate as 1990-2000. The average rate of loss is 16 acres per year.



# **Atlantic Coastal Plain Beach and Dune**



# Macrogroup: Coastal Grassland & Shrubland



State Distribution: CT, DE, MA, MD, ME, NH, NJ, NY, RI, VA

### Total Habitat Acreage: 96,690

#### Percent Conserved: 37.5%

State	State Habitat %	State Acreage	GAP 1&2 (acres)	GAP 3 (acres)	Unsecured (acres)	
MA	37%	35,602	9,686	4,776	21,140	
NY	22%	20,888	2,172	3,313	15,403	
VA	11%	10,964	4,785	1,702	4,477	
NJ	10%	9,985	3,128	57	6,800	
ME	5%	4,443	355	109	3,979	
DE	4%	4,074	170	1,848	2,056	
RI	4%	3,762	357	179	3,226	
MD	3%	3,183	2,334	282	567	
СТ	3%	2,905	349	376	2,180	
NH	1%	882	8	243	631	

### Crosswalk to State Name Examples:

Coastal Sand Dunes/Intertidal Beaches And Shores (CT), Beach And Dune Habitats (DE), Maritime Dune Community (MA), Maritime Dune Grassland/Woodland (MD), Dune Grassland (ME), Coastal Interdunal Marsh/Swale (NH), Coastal Dune Shrubland/Grass Community (NJ), Maritime Dunes (NY), Maritime Herbaceous Dune (RI), North Atlantic Mixed Dune Grassland (VA)



© Kathleen Strakosch Walz (New Jersey Natural Heritage Program)

# **Description:**

A sparsely vegetated beach, dune, or barrier island on unconsolidated sand and shell sediments on the Atlantic coast. A range of plant communities may be present, but trees and shrubs are restricted to sheltered areas. Constantly shifted by winds and floods, the dynamic disturbance regimes largely limit vegetation to pioneering, salt-tolerant, succulent annuals. Sea-rocket and Russian thistle are usually most numerous and characteristic. Areas that are permanently or semipermanently flooded with freshwater support pond or marsh-like vegetation, and are affected by salt spray or overwash during periodic storm events. Both upland and non-flooded wetland vegetation are included in this system and it is broadly defined in terms of floristic composition.

### **Ecological Setting and Natural Processes:**

Extensive, exposed, sandy coastlines range from North Carolina to southern Maine (rocky coasts replace these). Dominant ecological processes include frequent salt spray, saltwater overwash, and sand movement. Although sand beaches extend landward above mean high tide, they are constantly impacted by waves and may be flooded by high spring tides and storm surges. Constant salt spray and rainwater maintain moist conditions.

### Similar Habitat Types:

Difficulties modeling 2 maritime systems separately (Northern Atlantic Coastal Plain Dune and Swale, and Northern Atlantic Coastal Plain Sandy Beach) resulted in combining them into this one for mapping purposes.

# **Crosswalk to State Wildlife Action Plans:**

Upland Herbaceous - Coastal Dune (CT), Tidal Wetland -Intertidal Beaches and Shores (CT), Beach and Dune Habitats (DE), Interdunal Wetlands (DE), Coastal Dunes, Beaches, and Small Islands - Maritime Beach Strand/ Dune Communities (MA), Coastal Beaches, Dunes, and Mudflats (MD), Unconsolidated Shore (Beaches and Mudflats) (ME), Coastal Sand Dunes (NH), Beaches (NJ), Dunes (NJ), Maritime Dunes (NY), Maritime Dunes (NY), Sparsely Vegetated Habitats - Beach Grass Dune (RI), Intertidal -Estuarine Beaches Unspecified (RI), Barren Habitat - Beach (VA)

Cape Henlopen State Park | DE Cape Cod National Seashore | MA Assateague Island National Seashore | MD Fire Island National Seashore | NY Chincoteague National Wildlife Refuge | VA

### Associated Species: Appendix lists scientific names

BIRDS: american oystercatcher, arctic tern, barn owl, black skimmer, caspian tern, chuck-will's-widow, common tern, gadwall, horned lark, ipswich sparrow, laughing gull, least tern, northern harrier, red knot, roseate tern, roseate tern, royal tern, vesper sparrow, willet

MAMMALS: eastern mole, long-tailed weasels, red fox

HERPTILES: american toad, eastern hognose snake, fowler's toad

PLANTS: American beachgrass (Ammophila breviligulata, coast-blite goosefoot (Chenopodium rubrum), oysterleaf (Mertensia maritima), saltmarsh aster (Symphyotrichum subulatum), sea lyme-grass (Leymus mollis ssp mollis), seabeach amaranth (Amaranthus pumilus), seabeach knotweed (Polygonum glaucum), seabeach needlegrass (Aristida tuberculosa), slender sea purslane (Sesuvium maritimum)

### Species of Concern (G1-G4): Appendix lists scientific names

BIRDS: least tern, piping plover, red knot, roseate tern

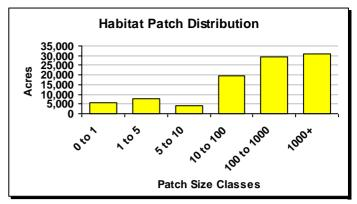
HERPTILES: diamondback terrapin, eastern spadefoot

INSECTS: beach tiger beetle (Cicindela hirticollis), bethany beach firefly (Photuris bethaniensis)

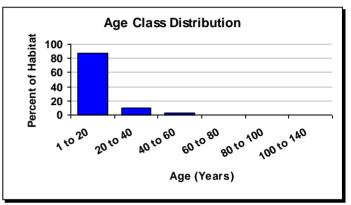
PLANTS: beach plum (Prunus maritima), sand-heather (Hudsonia tomentosa)




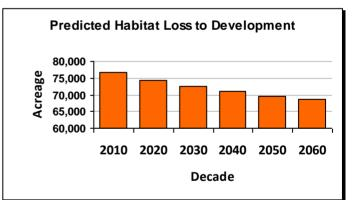
© Robert Coxe (Delaware Species Conservation & Research Program



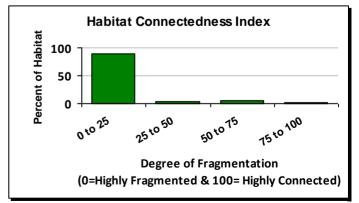
The average patch size for this habitat is 3 acres and the largest single patch is 5,945 acres. This chart shows the proportion of the habitat that is in each patch-size class.







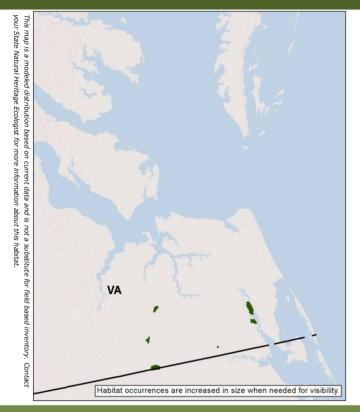
This chart shows the predicted loss of habitat over the next five decades (8,263 acres) if loss continues at the same rate as 1990-2000. The average rate of loss is 165 acres per year.



# **Atlantic Coastal Plain Peatland Pocosin and Canebrake**



# Macrogroup: Coastal Plain Peatland



### State Distribution: VA

### Total Habitat Acreage: 2,274

Perc	Percent Conserved: 99.1%						
State	State Habitat %	State Acreage	GAP 1&2 (acres)	GAP 3 (acres)	Unsecured (acres)		
VA	100%	2,274	2,254	0	20		

### Crosswalk to State Name Examples: Pond Pine Woodland / Pocosin (VA)



© Tom Rawinski (Virginia Department of Conservation & Recreation Natural Heritage Program)

### **Description:**

A shrub-dominated wetland on the outer terraces of the Mid Atlantic coastal plain, occurring in small to large basins and swales, and only in the very southeast corner of our region. Characteristically, a suite of evergreen shrubs, greenbriars, and pond pine dominates, forming dense scrublands or shrubby open woodlands (pocosins). Shrubs include inkberry, fetterbush, staggerbush, littleleaf titi, big gallberry, honeycups, and laurel greenbrier. Pond pine is the characteristic tree, along with loblolly-bay, sweetbay, and swamp bay. Herbs are scarce and largely limited to small open patches. Soil saturation, sheet flow, and peat depth create a distinct zonation, with the highest stature woody vegetation on the edges and the lowest in the center.

### **Ecological Setting and Natural Processes:**

Substrates range from muck over wet mineral soils to peats several meters deep. Nutrient levels are low. Catastrophic fires of moderate frequency maintain this habitat, killing large patches of above-ground vegetation, which re-sprouts rapidly. Many pocosin communities are of low viability due to fragmentation and fire suppression. Fire is believed to have been more frequent historically, and extensive stands of switch cane would have been more common.

### Similar Habitat Types:

Floristically similar to Central Atlantic Coastal Plain Nonriverine Swamp and Wet Hardwood Forest. They differ from the former in overstory dominance, greater shrub density, and association with peatlands that formerly were subject to much shorter fire return intervals.

### **Crosswalk to State Wildlife Action Plans:**

Wetland Habitat - Emergent (VA), Wetland Habitat - Forested (VA)

Great Dismal Swamp | VA North Landing River Preserve | VA

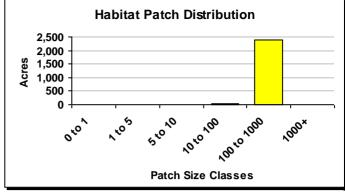
#### Associated Species: Appendix lists scientific names

BIRDS: prairie warbler, prothonotary warbler, red-headed woodpecker, red-shouldered hawk, swainson's warbler, whiteeyed vireo, wood duck, yellow-breasted chat

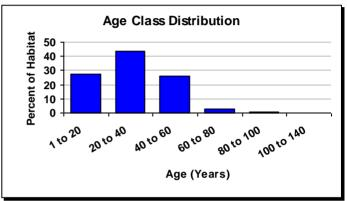
**Species of Concern (G1-G4):** Appendix lists scientific names PLANTS: sheep laurel (Kalmia angustifolia), spreading pogonia (Cleistes divaricata)



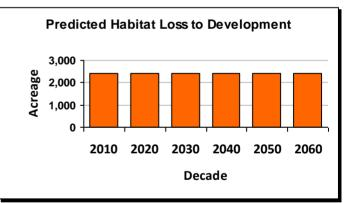
© Caren Caljouw (Virginia Department of Conservation & Recreation Natura Heritage Program)



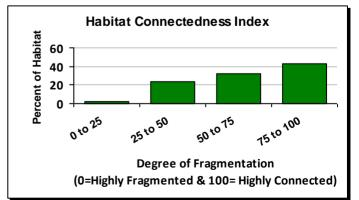
The average patch size for this habitat is 401 acres and the largest single patch is 895 acres. This chart shows the proportion of the habitat that is in each patch-size class.



This chart shows the average age of trees associated with this habitat based on forest Inventory data. For non-forested systems or small habitats the average age is influenced by the surroundings.



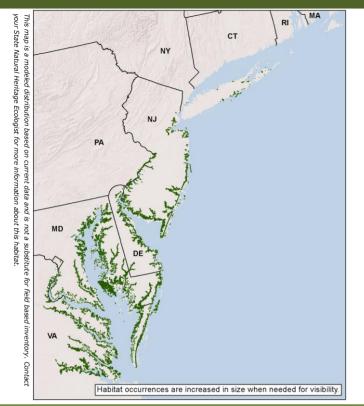
This chart shows the predicted loss of habitat over the next five decades ( acres) if loss continues at the same rate as 1990-2000. The average rate of loss is acres per year.



# North Atlantic Coastal Plain Tidal Swamp



# Macrogroup: Coastal Plain Swamp



### State Distribution: DC, DE, MA, MD, NJ, NY, PA, VA

# Total Habitat Acreage: 196,233

Percent	Conserved:	30.0%
		00.070

State	State Habitat %	State Acreage	GAP 1&2 (acres)	GAP 3 (acres)	Unsecured (acres)
MD	43%	84,026	13,139	16,589	54,299
VA	29%	56,049	2,686	6,496	46,867
NJ	21%	41,724	13,129	2,827	25,768
DE	6%	11,564	807	2,514	8,243
NY	1%	1,507	384	104	1,020
PA	1%	1,278	221	8	1,050
DC	0%	83	0	3	79
MA	0%	2	0	0	2

### Crosswalk to State Name Examples:

Wind-Tidal Cypress-Gum Swamp (DE), Tidal Hardwood Swamp (MD), Freshwater Tidal Swamp (NJ), Freshwater Tidal Swamp (NY), Northern Coastal Plain Tidal Bald Cypress Forest (VA)



© Gary P. Fleming (Virginia Department of Conservation & Recreation Natural Heritage Program)

### **Description:**

A tidally flooded hardwood forest and shrubland in lower river floodplains and estuaries of the North Atlantic Coastal Plain. Deciduous hardwood species predominate, especially ash (green or pumpkin), black gum, or water tupelo, along with red maple, American elm, and black willow. Alder and silky dogwood are common shrubs. Lianas and vines are common: poison ivy, greenbrier, and Virginia creeper. Species richness in the herbaceous layer is exceptionally high due to microtopographic features. Regularly flooded hollows primarily support flood-tolerant swamp species such as orange jewelweed, arrow arum, and various smartweeds. Water hemlock, and smallspike false nettle are typical of elevated hummocks.

### **Ecological Setting and Natural Processes:**

Occurs as small patches in the uppermost portions of tidal rivers that have sufficiently fresh water and short enough flooding to support trees. Stands form distinct pockets and fringes on poorly-drained, slightly acidic tidal muck with high silt and clay content. Most common in the Chesapeake Bay region, but reaching as far up as the lower Hudson River.

### Similar Habitat Types:

In Chesapeake and Delaware Bays, found usually at the upper limit of brackish or fresh and oligohaline tidal marshes. Southern Atlantic Coastal Plain Tidal Wooded Swamp is similar, with a different (but overlapping) suite of species due to biogeographic differences.

### **Crosswalk to State Wildlife Action Plans:**

Cape Henlopen State Park | DE Blackwater Wildlife Refuge | MD Cape May National Wildlife Refuge | NJ Edwin B. Forsythe National Wildlife Refuge | NJ Chincoteague National Wildlife Refuge | VA

### Associated Species: Appendix lists scientific names

BIRDS: barred owl, chuck-will's widow, prothonotary warbler, red-shouldered hawk, white-eyed vireo, willow flycatcher, wood duck

HERPTILES: eastern narrow-mouthed toad

INSECTS: bar-winged skimmer, blue-faced meadowhawk, brown spiketail, fine-lined emerald, golden-winged skimmer, sparkling jewelwing

PLANTS: bayonet rush (Juncus militaris), maidencane (Panicum hemitomon), seaside alder (Alnus maritima), southern bladderwort (Utricularia juncea), catchfly-grass (Leersia lenticularis), clustered beakrush (Rhynchospora glomerata), cuckoo-flower (Cardamine pratensis), erect coinleaf (Centella erecta), gibbous panic-grass (Sacciolepis striata), red bay (Persea palustris), showy tick-trefoil (Desmodium canadense), star duckweed (Lemna trisulca)

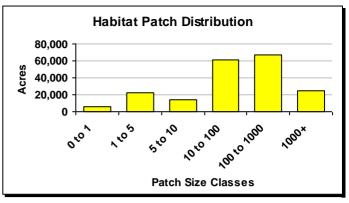
### Species of Concern (G1-G4): Appendix lists scientific names

INSECTS: Bethany beach firefly, blackwater bluet, Lemmer's noctuid moth, palamedes swallowtail

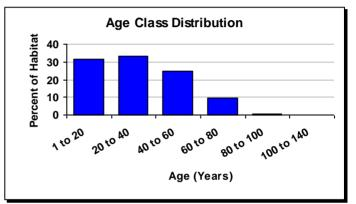
PLANTS: American frog's-bit (Limnobium spongia), american waterwort (Elatine americana), awned mountainmint (Pycnanthemum setosum), giant peatmoss (Sphagnum torreyanum), marsh rattlesnake master (Eryngium aquaticum), Nuttall's lobelia (Lobelia nuttallii), pale false foxglove (Agalinis skinneriana), reniform sedge (Carex reniformis), shoreline sedge (Carex hyalinolepis), sweet pinesap (Monotropsis odorata), tropical water-hyssop (Bacopa innominata), watermeal (Wolffia papulifera)



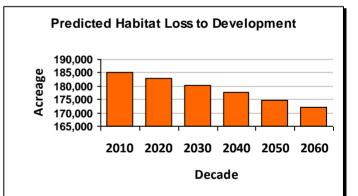
© Gary P. Fleming (Virginia Department of Conservation & Recreation Natural Heritage Program)



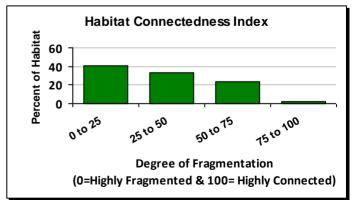
The average patch size for this habitat is 6 acres and the largest single patch is 3,555 acres. This chart shows the proportion of the habitat that is in each patch-size class.



This chart shows the average age of trees associated with this habitat based on forest Inventory data. For non-forested systems or small habitats the average age is influenced by the surroundings.



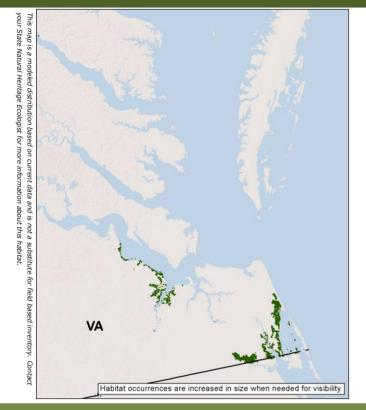
This chart shows the predicted loss of habitat over the next five decades (13,082 acres) if loss continues at the same rate as 1990-2000. The average rate of loss is 262 acres per year.



# Southern Atlantic Coastal Plain Tidal Wooded Swamp



# Macrogroup: Coastal Plain Swamp



### State Distribution: VA

### Total Habitat Acreage: 12,564

Percent	Conserved:	32 0%
Percent	Conserveu.	32.970

		1000. 02.	570		
State	State Habitat %	State Acreage	GAP 1&2 (acres)	GAP 3 (acres)	Unsecured (acres)
VA	100%	12,564	3,713	424	8,426

Crosswalk to State Name Examples: Wind-Tidal Bald Cypress - Tupelo Swamp (VA)



© Gary P. Fleming (Virginia Department of Conservation & Recreation Natural Heritage Program)

### **Description:**

A tidal swamp of the central and southeastern coastal plain, occurring only in southeastern Virginia in our region. Bald cypress, several species of tupelo, or green ash generally dominate. Swamps may be either regularly flooded by lunar tides or irregularly flooded by wind tides. Water salinity levels are often relatively low due to distance from the ocean and substantial freshwater inputs. Lower strata of vegetation are typically more diverse than inland swamps, containing species from those systems as well as a variety of shrubs and herbs shared with freshwater marshes.

### **Ecological Setting and Natural Processes:**

Occurs in the tidally flooded areas in lower river floodplains and edges of estuaries that have sufficiently fresh water and short enough flooding to support tree canopies. Stands form distinct pockets and fringes in organic soils or in poorlydrained slightly acidic tidal muck with high silt and clay content.

### Similar Habitat Types:

This system appears to be in a shifting relationship with tidal freshwater marshes of the same region, and with more inland swamps. Rising sea level appears to be driving these system shifts.

# Crosswalk to State Wildlife Action Plans:

Wetland Habitat - Forested (VA)

Back Bay National Wildlife Refuge | VA North Landing River Preserve | VA Ragged Island Wildlife Management Area | VA

#### Associated Species: Appendix lists scientific names

INSECTS: two-striped forceptail (Aphylla williamsoni)

PLANTS: Bald cypress (Taxodium distichum), marsh rattlesnake-master (Eryngium aquaticum), red bay (Persea palustris), Royal fern(Osmunda regalis), shoreline sedge (Carex hyalinolepis), silvery sedge (Carex canescens), southern bayberry (Myrica cerifera), Spanish-moss (Tillandsia usneoides), spikerush (Eleocharis rostellata), swamp tupelo (Nyssa biflora), Sweetbay (Magnolia virginiana), wild rice (Zizania aquatica)

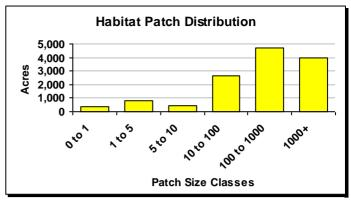
#### Species of Concern (G1-G4): Appendix lists scientific names

HERPTILES: canebrake rattlesnake (Crotalus horridus atricaudatus)

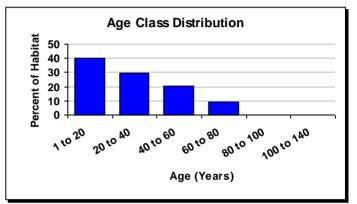
PLANTS: awned Mountainmint (Pycnanthemum setosum), Carolina Lilaeopsis (Lilaeopsis carolinensis), cypress-knee Sedge (Carex decomposita), gritty Hedge-nettle (Stachys aspera)



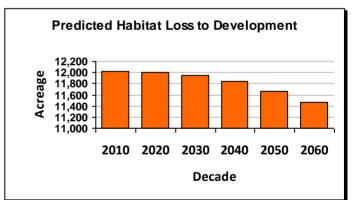
© Gary P. Fleming (Virginia Department of Conservation & Recreation Natural Heritage Program)



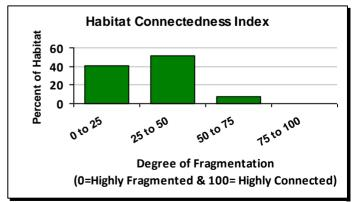
The average patch size for this habitat is 8 acres and the largest single patch is 1,140 acres. This chart shows the proportion of the habitat that is in each patch-size class.



This chart shows the average age of trees associated with this habitat based on forest Inventory data. For non-forested systems or small habitats the average age is influenced by the surroundings.



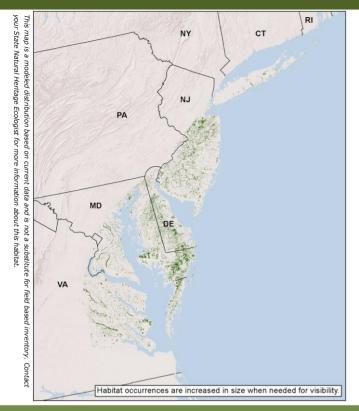
This chart shows the predicted loss of habitat over the next five decades (548 acres) if loss continues at the same rate as 1990-2000. The average rate of loss is 11 acres per year.



# North Atlantic Coastal Plain Basin Swamp and Wet Hardwood Forest



Macrogroup: Coastal Plain Swamp



State Distribution: DC, DE, MD, NJ, NY, PA, RI, VA

# Total Habitat Acreage: 974,772

Percent	Conserved:	18.9%
	00110011001	10.070

State	State Habitat %	State Acreage	GAP 1&2 (acres)	GAP 3 (acres)	Unsecured (acres)
MD	33%	322,976	18,978	56,526	247,473
NJ	27%	266,253	37,988	21,214	207,052
VA	22%	210,232	4,141	11,220	194,871
DE	16%	151,221	8,741	19,630	122,850
NY	2%	18,245	1,319	3,284	13,642
PA	1%	5,123	326	510	4,288
RI	0%	640	139	26	476
DC	0%	81	0	0	81

### Crosswalk to State Name Examples:

Northeastern Pin Oak-Swamp White Oak Forest (DE), Coastal Plain - Piedmont Acidic Seepage Swamp (MD), Cape May Lowland Swamp (NJ), Red Maple-Sweetgum Swamp (NY), Wetlands - Forested Wetlands And Bogs (PA), Outer Piedmont / Inner Coastal Plain Upland Depression Swamp (VA)



© Robert Coxe (Delaware Species Conservation & Research Program

# **Description:**

A basin hardwood swamp of seasonally flooded coastal plain habitats from Long Island south to Virginia. Characteristic tree species include red maple, sweet gum, black gum, willow oak, and green ash. Loblolly pine is not uncommon south of Delaware Bay. Although supporting some seepage indicators, it is also affected by overland flow.

# **Ecological Setting and Natural Processes:**

These swamps of poorly drained, relatively shallow depressions are often groundwater-influenced, but are also often configured in large patches along streams and rivers, especially in headwater settings. They occur on mineral soils overlain by a variable organic but non-peaty layer.

# Similar Habitat Types:

Basins that support Northern Atlantic Coastal Plain Basin Peat Swamps are usually more hydrologically isolated than these often active river area-connected swamps, which also lack Atlantic white cedar.

# **Crosswalk to State Wildlife Action Plans:**

Coastal Plain Forested Floodplains and Riparian Swamps (DE), Forested Seepage Wetlands (MD), Forested wetlands - hardwood swamps (NJ), Coastal Red Maple-Black Gum Swamp (NY), Wetlands - Forested Wetlands and Bogs (PA), Wetland Habitat - Forested (VA)

Bombay Hook National Wildlife Refuge | DE Pocomoke River State Forest | MD Wharton State Forest | NJ Chincoteague National Wildlife Refuge | VA Presquile National Wildlife Refuge | VA

### Associated Species: Appendix lists scientific names

BIRDS: american black duck, hooded warbler, prothonotary warbler, red-shouldered hawk, wood duck

MAMMALS: river otter, mink

HERPTILES: barking treefrog, carpenter frog, cope's gray treefrog, new jersey chorus frog, southern leopard frog, tiger salamander

INSECTS: bar-winged skimmer, golden-winged skimmer, mantled baskettail, southern sprite, sparkling jewelwing, sphagnum sprite

PLANTS: american lotus (Nelumbo lutea), awned meadowbeauty (Rhexia aristosa), awned mountainmint (Pycnanthemum setosum), big-head rush (Juncus megacephalus), blue maidencane (Amphicarpum purshii), canby's lobelia (Lobelia canbyi),new jersey rush (Juncus caesariensis), nuttall's lobelia (Lobelia nuttallii), pale false foxglove (Agalinis skinneriana), red turtlehead (Chelone obliqua)

### Species of Concern (G1-G4): Appendix lists scientific names

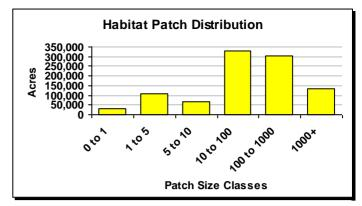
HERPTILES: Mabee's salamander

INSECTS: Bethany beach firefly, A slug moth, banner clubtail, checkered white, eastern pinebarrens tiger beetle, elfin skimmer, Franck's sphinx, golden aster flower moth, great purple hairstreak, Hessel's hairstreak, Laura's clubtail, Martha's pennant, pale bluet, sable clubtail, selys' sundragon, treetop emerald, violet dart, Virginia piedmont water boatman

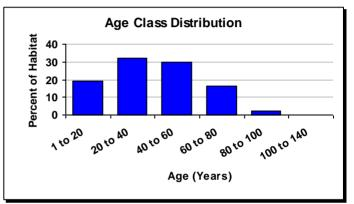
PLANTS: cypress swamp sedge (Carex joorii), rose coreopsis (Coreopsis rosea)



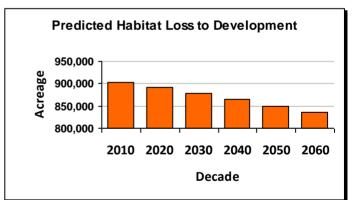
Robert Coxe (Delaware Species Conservation & Research Program,



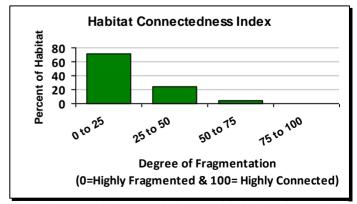
The average patch size for this habitat is 6 acres and the largest single patch is 3,190 acres. This chart shows the proportion of the habitat that is in each patch-size class.







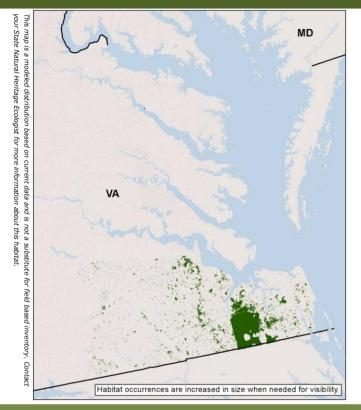
This chart shows the predicted loss of habitat over the next five decades (67,635 acres) if loss continues at the same rate as 1990-2000. The average rate of loss is 1,353 acres per year.



# Central Atlantic Coastal Plain Non-riverine Swamp and Wet Hardwood Forest



Macrogroup: Coastal Plain Swamp



### State Distribution: VA

### Total Habitat Acreage: 187,688

	<u> </u>	47 00/
Percent	Conserved:	47.2%

			<b>~</b> /0		
State	State Habitat %	State Acreage	GAP 1&2 (acres)	GAP 3 (acres)	Unsecured (acres)
VA	100%	187,688	81,042	7,545	99,101

### Crosswalk to State Name Examples:

Non-Riverine Wet Hardwood Forest (Southern Coastal Plain Type) (VA)



© Gary P. Fleming (Virginia Department of Conservation & Recreation Natural Heritage Program)

# **Description:**

A hardwood or mixed forested swamp on poorly drained soils of the outer Atlantic Coastal Plain that occurs in our region only in southeastern Virginia. Some ecologists identify 2 subgroups within this system: wetter examples that are dominated by bald cypress or tupelo, and drier ones with a significant component of bottomland oaks. Stands with a high cover of Atlantic white cedar formerly occupied much of the acreage of this system. Today this phase is present only in high-quality examples. A mostly nonriverine, non-seepage, non-tidal hydrology is a distinguishing factor for swamps in this system, which is the dominant habitat type in the Great Dismal Swamp in Virginia.

# **Ecological Setting and Natural Processes:**

Occurs on poorly drained, organic or mineral soil flats. Largest examples are on broad interfluvial flats. These areas are saturated by rainfall and seasonal high water tables with only secondary influence of river or tidal flooding. Fire is generally infrequent but may be important locally. Sea-level rise will have system-changing impact on near-coastal examples.

# Similar Habitat Types:

The combination of hardwood canopy dominants and nonriverine, non-seepage hydrology distinguishes this system from other Coastal Plain habitats. Vegetation in patches of pocosin embedded within the largest examples is more flammable, and that system experiences a higher fire frequency.

# Crosswalk to State Wildlife Action Plans:

Wetland Habitat - Forested (VA)

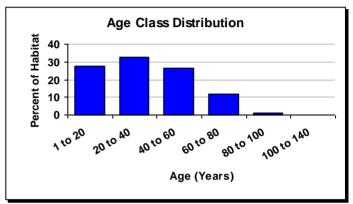
Big Woods State Forest | VA Great Dismal Swamp | VA North Landing River Preserve | VA

#### Associated Species: Appendix lists scientific names

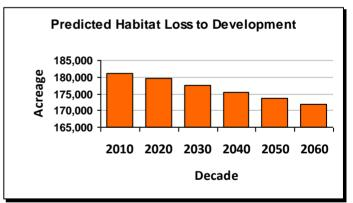
PLANTS: American holly (Ilex opaca), coastal dog-hobble (Leucothoe axillaris), giant cane (Arundinaria gigantea), highbush blueberries (Vaccinium spp.), netted chain fern (Woodwardia areolata)

Habitat Patch Distribution Habitat Patch Distribution 120,000 100,000 60,000 40,000 20,000  $0^{10}$  100,000 40,000  $0^{10}$  100,000100

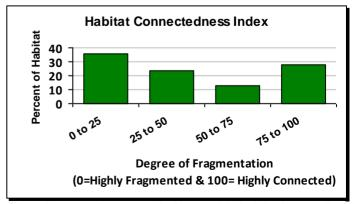
The average patch size for this habitat is 11 acres and the largest single patch is 78,723 acres. This chart shows the proportion of the habitat that is in each patchsize class.



This chart shows the average age of trees associated with this habitat based on forest Inventory data. For non-forested systems or small habitats the average age is influenced by the surroundings.



This chart shows the predicted loss of habitat over the next five decades (9,367 acres) if loss continues at the same rate as 1990-2000. The average rate of loss is 187 acres per year.



This metric measures how connected or fragmented the land directly surrounding (18 square miles) the habitat is, this the chart shows the proportion of the habitat in each connectedness class.



MAMMALS: dismal swamp southeastern shrew

HERPTILES: canebrake rattlesnake

PLANTS: Barratt's sedge (Carex barrattii), Raven's seedbox (Ludwigia ravenii), Virginia least trillium (Trillium pusillum var. virginianum)

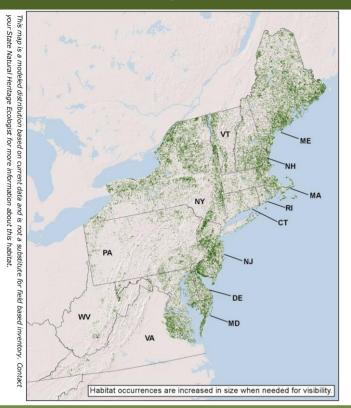


© Gary P. Fleming (Virginia Department of Conservation & Recreation Natural Heritage Program)

# Laurentian-Acadian Freshwater Marsh



# Macrogroup: Emergent Marsh



State Distribution: CT, DC, DE, MA, MD, ME, NH, NJ, NY, PA, RI, VA, VT, WV

### Total Habitat Acreage: 906,723

#### Percent Conserved: 21.6%

State	State Habitat %	State Acreage	GAP 1&2 (acres)	GAP 3 (acres)	Unsecured (acres)
ME	25%	225,999	13,432	26,406	186,161
NY	25%	224,007	25,309	27,887	170,811
NJ	11%	98,802	17,497	9,039	72,265
VA	7%	61,229	1,285	3,949	55,995
MA	6%	57,011	4,217	12,825	39,969
MD	6%	52,867	2,802	10,177	39,888
PA	5%	48,783	3,585	4,395	40,802
NH	5%	48,642	2,373	10,747	35,523
VT	4%	39,373	2,385	5,542	31,445
DE	2%	21,773	1,518	3,960	16,294
СТ	2%	16,321	1,506	2,964	11,851
WV	1%	6,766	156	244	6,366
RI	1%	5,089	413	1,010	3,666
DC	0%	61	0	0	61

### Crosswalk to State Name Examples:

Herbaceous Inland Wetland - Freshwater Marshes (CT), Bulrush Deepwater Marsh (DE), Deep Emergent Marsh (MA), Cattail Marsh (ME), Emergent Marsh (NH), Robust Emergent Marsh (NJ), Deep Emergent Marsh/Backwater Slough (NY), Cat-Tail Marsh (PA), Emergent Marsh (RI), American Lotus Aquatic Bed (VA), Cattail Marsh (VT), Emergent Marsh (MD)



© Maine Natural Areas Program

# **Description:**

A freshwater emergent or submergent marsh dominated by herbaceous vegetation and associated with isolated basins, edges of streamways, and seepage slopes. Typical plants include cattails, marsh fern, touch-me-not, pondweeds, water lilies, pickerelweed, and tall rushes, species that tolerate sustained inundations and do not persist through the winter. Scattered shrubs are often present and usually total less than 25% cover. Trees are generally absent and, if present, are scattered. Zonation within a marsh is associated with water depth and length of inundation. This is a very broadly defined system, with many variants distributed widely in the Northeast.

# **Ecological Setting and Natural Processes:**

Freshwater marshes are associated with lakes, ponds, headwater basins and slow-moving streams, impoundments, ditches, or any low lying basin that collects water. Such basins are often flat-bottomed and shallow, or marsh vegetation forms a ring around the edge of deeper basins. They typically occur on muck over mineral soil, and as part of a larger wetland complex that may include forested or shrubby swamps, peatlands, and/or open water.

# Similar Habitat Types:

Very often occurs with Laurentian-Acadian Wet Meadow-Shrub Swamp, acidic or circumneutral forested swamps, peatlands, and floodplain vegetation in large, diverse complexes.

# **Crosswalk to State Wildlife Action Plans:**

Herbaceous Inland Wetland - Freshwater Marshes (CT), Marshes and Wet Meadows - Deep Emergent Marsh (MA), Emergent Marsh and Wet Meadows (ME), Marsh and Shrub Wetlands (NH), Freshwater Marsh (NY), Wetlands -Emergent Freshwater (PA), Emergent Wetlands -Freshwater Wetland Unspecified (RI), Marshes and Sedge Meadows - Cattail Marsh (VT)

Moosehorn National Wildlife Refuge | ME Wharton State Forest | NJ Five Ponds Wilderness Area | NY Green Mountain National Forest | VT Canaan Valley National Wildlife Refuge | WV

### Associated Species: Appendix lists scientific names

BIRDS: american bittern, american black duck, blue-winged teal, common gallinule, great blue heron, least bittern, marsh wren, pied-billed grebe, sora, swamp sparrow, virginia rail, wood duck

MAMMALS: eastern cottontail, meadow jumping mouse, mink, moose, muskrat, raccoon, southern bog lemming, virginia possum, water shrew

HERPTILES: blue-spotted salamander, northern leopard frog, northern spring peeper, red-spotted newt, spotted turtle

INSECTS: bar-winged Skimmer, ringed emerald, spatterdock darner

PLANTS: autumnal water-starwort (Callitriche hermaphroditica), floating pennywort (Hydrocotyle ranunculoides), hardstem bulrush (Schoenoplectus acutus), marsh felwort (Lomatogonium rotatum), marsh hedge-nettle (Stachys pilosa),whorled pennywort (Hydrocotyle verticillata)

### Species of Concern (G1-G4): Appendix lists scientific names

BIRDS: black tern, king rail, northern harrier

MAMMALS: water shrew

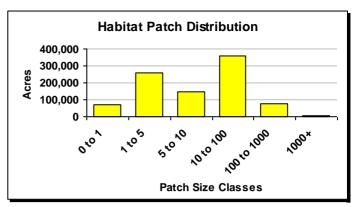
HERPTILES: wood turtle, blanding's turtle

INSECTS: bogbean buckmoth, broadtailed shadowdragon, eyed brown, granitosa fern moth, little bluet, Martha's pennant, scarlet bluet, spatterdock darner, two-spotted skipper

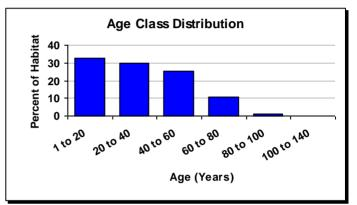
PLANTS: blue maiden-cane (Amphicarpum purshii), fly-poison (Amianthium muscitoxicum), northeastern bladderwort (Utricularia resupinata), ohio goldenrod (Oligoneuron ohioense), Robbins' spikerush (Eleocharis robbinsii), sago pondweed (Potamogeton pectinatus), Sartwell's sedge (Carex sartwellii), slender arrowhead (Sagittaria teres), Walter's sedge (Carex striata), watermeal (Wolffia papulifera)

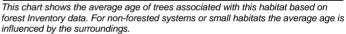


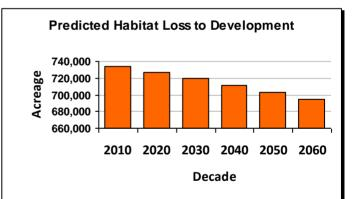
Maine Natural Areas Program



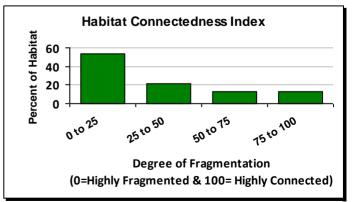
The average patch size for this habitat is 3 acres and the largest single patch is 1,258 acres. This chart shows the proportion of the habitat that is in each patch-size class.







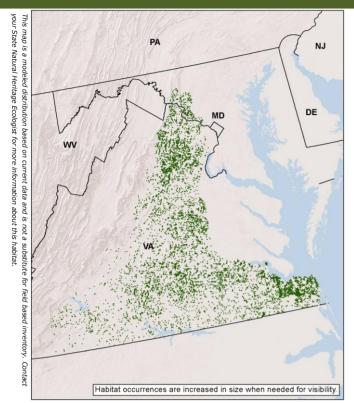
This chart shows the predicted loss of habitat over the next five decades (39,208 acres) if loss continues at the same rate as 1990-2000. The average rate of loss is 784 acres per year.



# **Piedmont-Coastal Plain Freshwater Marsh**



# Macrogroup: Emergent Marsh



### State Distribution: MD, VA

### Total Habitat Acreage: 45,739

Percent (	Conserved:	6 4%
	JUIIJEI VEU.	0.7/0

State	State Habitat %	State Acreage	GAP 1&2 (acres)	GAP 3 (acres)	Unsecured (acres)
VA	98%	44,788	610	2,143	42,035
MD	2%	951	20	135	796

Crosswalk to State Name Examples: Emergent Marsh (MD)



© Irvine Wilson (Virginia Department of Conservation & Recreation Natural Heritage Program)

### **Description:**

An herbaceous wetland that occurs in small basins and alluvial environments in the Piedmont and coastal plain of Virginia. Vegetation is zoned according to water depth, length of inundation, and substrate; submergent plants in the deepest water like pondweeds and water lilies give way to emergents like cattails and bulrushes, then shallower water species like arrow-arum and American bur-reed, and finally to species of periodically flooded shorelines like marsh St. John's-wort and various sedges. Most examples are seminatural, a result of clearing and impoundments by humans and beavers in settings that would normally be swamps. It can fill with sediments over time, allowing woody shrub vegetation to get established, and is often associated with shrub swamps and wet meadows.

### **Ecological Setting and Natural Processes:**

Occurs most commonly in alluvial settings, at margins of streamways, but also in headwater basins and in small, permanently flooded isolated basins and non-alluvial springheads. Substrates are generally muck over mineral soil; water chemistry and available nutrients vary. These systems are dynamic and highly variable; unpredictable perturbations to them can operate on short time scales, like flooding and draining from beaver or human activity.

# Similar Habitat Types:

Similar to Laurentian-Acadian Freshwater Marshes in their hydrologic characteristics and their intimate association with shrub swamps and other wetland types. Difference in biogeography leads to some regionally distinct vegetation. A higher proportion of these marshes are alluvial, and their semi-natural character may make them less stable over time.

### **Crosswalk to State Wildlife Action Plans:**

Seneca Creek State Park | MD Great Dismal Swamp | VA North Landing River | VA

#### Associated Species: Appendix lists scientific names

HERPTILES: oak toad (Bufo quercicus), lesser siren (Siren intermedia)

PLANTS: beakrushes (Rhynchospora spp.), bushy bluestem (Andropogon glomeratus), crossleaf milkwort (Polygala cruciata), hairy umbrella-sedge (Fuirena squarrosa), highbush blueberries (Vaccinium corymbosum), large white fringed orchid (Platanthera blephariglottis), large-flowered camas (Zigadenus glaberrimus), manna-grasses (Glyceria spp.), Meadow beauties (Rhexia nashii, R. petiolata, R. mariana), Nuttall's reed-grass (Calamagrostis coarctata), overcup oak (Quercus lyrata), panic grasses (Dichanthelium dichotomum)

#### Species of Concern (G1-G4): Appendix lists scientific names

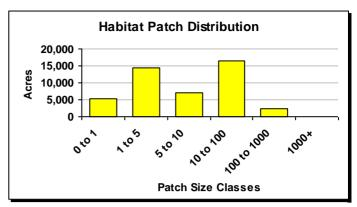
MAMMALS: dismal swamp southeastern shrew (Sorex longirostris fisheri)

INSECTS: Dukes' skipper (Euphyes dukesi)

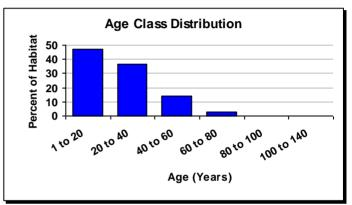
PLANTS: Cuthbert's turtlehead (Chelone cuthbertii), Hairy seedbox (Ludwigia pilosa), Walter's paspalum (Paspalum dissectum)



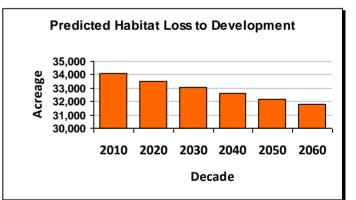
© Irvine Wilson (Virginia Department of Conservation & Recreation Natural Heritage Program)



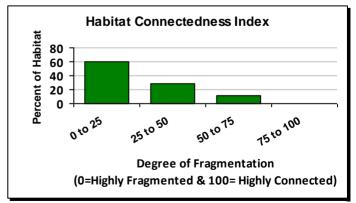
The average patch size for this habitat is 2 acres and the largest single patch is 735 acres. This chart shows the proportion of the habitat that is in each patch-size class.



This chart shows the average age of trees associated with this habitat based on forest Inventory data. For non-forested systems or small habitats the average age is influenced by the surroundings.

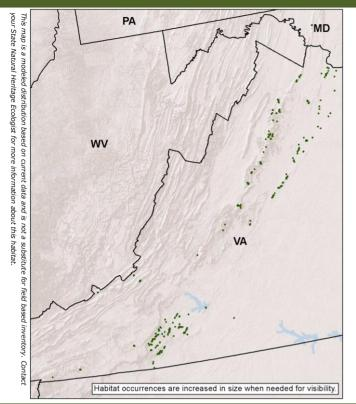


This chart shows the predicted loss of habitat over the next five decades (2,319 acres) if loss continues at the same rate as 1990-2000. The average rate of loss is 46 acres per year.





# Macrogroup: Glade, Barren and Savanna



# State Distribution: MD, VA

# Total Habitat Acreage: 1,456

Percent Conserved: 40.2%							
State	State Habitat %	State Acreage	GAP 1&2 (acres)	GAP 3 (acres)	Unsecured (acres)		
VA	97%	1,409	484	66	860		
MD	3%	47	36	0	11		

# Crosswalk to State Name Examples:

Montane - Piedmont Basic Woodland (MD), Southern Blue Ridge High-Elevation Mafic Barren (VA)



© Gary P. Fleming (Virginia Department of Conservation & Recreation Natural Heritage Program)

# **Description:**

A mosaic of open woodland, short-shrub or grassy herbaceous vegetation, and rock outcrops, on shallow soils over predominantly mafic bedrock (igneous rocks rich in iron and magnesium). It generally occurs as a small patch system of a few acres. Vegetation varies according to soil chemistry. Stunted and sparsely distributed tree species include white ash, eastern red cedar, chestnut oak, and dry site hickories. Sumac and ninebark are common species in a shrub layer that may be thick. An herb layer dominated by graminoid species can be fairly dense away from bare rock; some typical forbs are nodding onion, slender knotweed, and woodland sunflower. Bedrock substrates include a variety of igneous and metamorphic rock types such as amphibolite, gabbro, and metabasalt (greenstone).

# **Ecological Setting and Natural Processes:**

Shallow soils on upper to mid (occasionally steep) slopes are unable to support a closed tree canopy. Examples on amphibolite have a distinctive basic flora, while those on the more acidic substrates have a more acid-loving and depauperate flora. Intermediate examples are more common that either of these extremes. Fire may be an important determinant of vegetation structure; periodic drought and wind storms may also limit canopy density and stature.

# Similar Habitat Types:

Other glades and barrens in this part of the region, similar in form and ecological character but occurring on different bedrock substrates, are Appalachian Shale Barrens, Central Appalachian Alkaline Glade and Woodland, and Southern Piedmont Glade and Barrens. Adjacent habitats are usually more closed canopy dry to dry-mesic oak-dominated forests.

# Crosswalk to State Wildlife Action Plans:


Early Successional Forests - Shrub-dominated natural communities (MD), Forest Habitat - Mixed Forest (VA)

C & O Canal National Historical Park | MD Appalachian National Scenic Trail | VA Buffalo Mountain State Natural Area Preserve | VA George Washington and Jefferson National Forest | VA

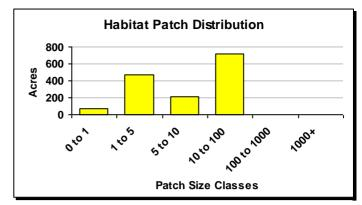
### Associated Species: Appendix lists scientific names

PLANTS: American alumroot (Heuchera americana), Appalachian phacelia (Phacelia dubia), aromatic sumac (Rhus aromatica), blue waxweed (Cuphea viscosissima), dwarf skullcap (Scutellaria parvula), dwarf-dandeolion (Krigia virginica), false pennyroyal (Isanthus brachiatus), hairy lipfern (Cheilanthes lanosa), hoary mountain-mint (Pycnanthemum incanum), hoptree (Ptelea trifoliata), little bluestem (Schizachyrium scoparium), ninebark (Physocarpus opulifolius), nodding onion (Allium cernuum), Pennsylvania sedge (Carex pensylvanica),pink corydalis (Corydalis sempervirens), rusty woodsia (Woodsia ilvensis), staghorn sumac (Rhus typhina), whorled milkweed (Asclepias verticillata), woodland sunflower (Helianthus divaricatus)

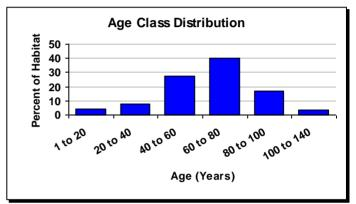




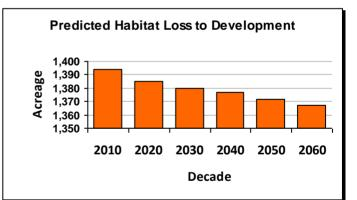
© Gary P. Fleming (Virginia Department of Conservation & Recreation Natural Heritage Program)



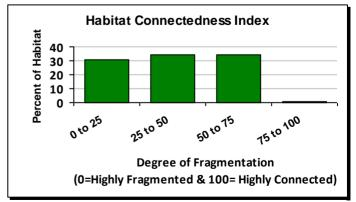
The average patch size for this habitat is 3 acres and the largest single patch is 85 acres. This chart shows the proportion of the habitat that is in each patch-size class.



This chart shows the average age of trees associated with this habitat based on forest Inventory data. For non-forested systems or small habitats the average age is influenced by the surroundings.



This chart shows the predicted loss of habitat over the next five decades (27 acres) if loss continues at the same rate as 1990-2000. The average rate of loss is 1 acres per year.



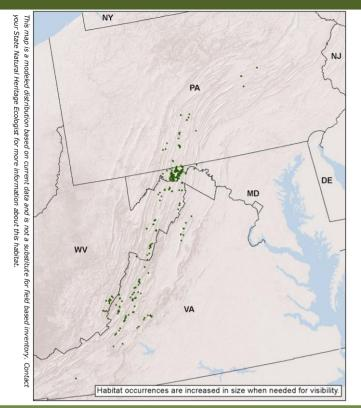
This metric measures how connected or fragmented the land directly surrounding (18 square miles) the habitat is, this the chart shows the proportion of the habitat in each connectedness class.

Southern and Central Appalachian Mafic Glade and Barrens

# **Appalachian Shale Barrens**



# Macrogroup: Glade, Barren and Savanna



State Distribution: MD, PA, VA, WV

# Total Habitat Acreage: 5,169

Percent Conserved: 6	51.5%
----------------------	-------

State	State Habitat %	State Acreage	GAP 1&2 (acres)	GAP 3 (acres)	Unsecured (acres)
MD	42%	2,163	375	1,200	588
VA	33%	1,728	874	469	385
WV	17%	871	64	132	674
PA	8%	407	40	23	345

### Crosswalk to State Name Examples:

Shale Barren (MD), Virginia Pine - Mixed Hardwood Shale Woodland (PA), Central Appalachian Shale Barren (Northern Type) (VA), Shale Barrens (WV)



© West Virginia Division of Natural Resources

# **Description:**

A mosaic of woodlands, shrublands, and large open areas of sparse vegetation formed on dry, exposed, steep slopes of unstable shale scree. Dominant trees are primarily stunted red and chestnut oak, scrub oak, pignut hickory, and Virginia pine; on higher-pH substrates the common trees include redcedar and white ash. Many of these may occur as shrubs, along with prickly pear and various heaths. Shale barren endemics such as shale barren rockcress, shale barren evening primrose and Kate's mountain clover, are diagnostic in the herb layer. This is the distinctive shale barrens of the central Appalachians.

# **Ecological Setting and Natural Processes:**

Occurs at low to mid elevations (about 800 to 2500 feet) on dry, rocky, steep slopes of fissile shale or solid rock. Slopes are often above steeply cut stream or river beds, commonly with south to west aspects. The lack of soil creates extreme conditions for plant growth. Introduced weeds and quarrying pose the most serious threats to this system.

### Similar Habitat Types:

Similar in form and structure to this system, though lacking its many endemics and near endemics, are barrens and talus systems to the west and south, such as Southern Appalachian Montane Cliff and Talus, Central Interior Highlands Dry Acidic Glade and Barrens, and Southern and Central Appalachian Mafic Glade and Barrens.

### **Crosswalk to State Wildlife Action Plans:**

Barrens and Dry Glades (MD), Rock Habitats (PA), Forest Habitat - Mixed Forest (VA), Shale Barrens (WV)

C & O Canal National Historical Park | MD Green Ridge State Forest | MD Shawnee State Park | PA George Washington and Jefferson National Forest | VA Monongahela National Forest | WV

### Associated Species: Appendix lists scientific names

BIRDS: eastern whip-poor-will, pine warbler, prairie warbler, worm-eating warbler

INSECTS: barrens moth, lead colored lichen moth, Packard's lichen moth, silvery blue, yellow-headed lichen moth

PLANTS: bigseed dodder (Cuscuta indecora), bluntleaf spurge (Euphorbia obtusata), eaton's lipfern (Cheilanthes eatonii), goose-foot corn-salad (Valerianella chenopodiifolia), michaux's stitchwort (Minuartia michauxii), narrowleaf bluecurls (Trichostema setaceum), ozark milk-vetch (Astragalus distortus), ozark milk-vetch (Astragalus distortus), prairie violet (Viola pedatifida), slender goldenrod (Solidago erecta), virginia mountainmint (Pycnanthemum virginianum), white meadowsweet (Spiraea betulifolia), woodland agrimony (Agrimonia rostellata)

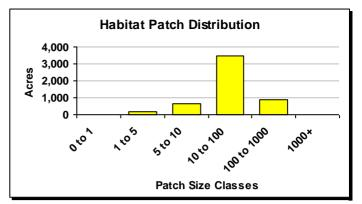
#### Species of Concern (G1-G4): Appendix lists scientific names

INSECTS: Allegheny river cruiser, Appalachian grizzled skipper, northern oak hairstreak, Olympia marble

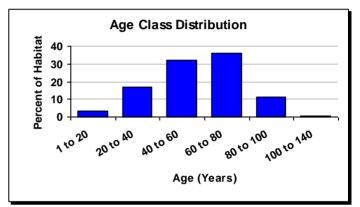
PLANTS: alleghany plum (Prunus alleghaniensis), allegheny stonecrop (Sedum telephioides), appalachian woodsia (Woodsia appalachiana), kate's mountain clover (Trifolium virginicum), moss phlox (Phlox subulata), shale barren bindweed (Calystegia spithamaea), shale barren evening-primrose (Oenothera argillicola), shale barren rockcress (Arabis serotina), shalebarren goldenrod (Solidago arguta), shale-barren skullcap (Scutellaria parvula), shalebarren wild buckwheat (Eriogonum allenii), whitehair leatherflower (Clematis albicoma), yellow nailwort (Paronychia virginica)




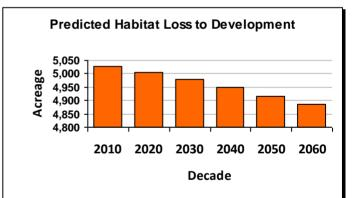
Jim Vanderhorst (West Virginia Division of Natural Resources)



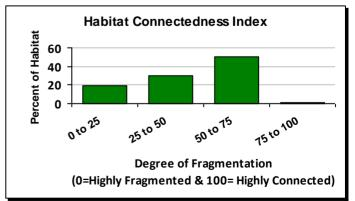
The average patch size for this habitat is 14 acres and the largest single patch is 296 acres. This chart shows the proportion of the habitat that is in each patch-size class.







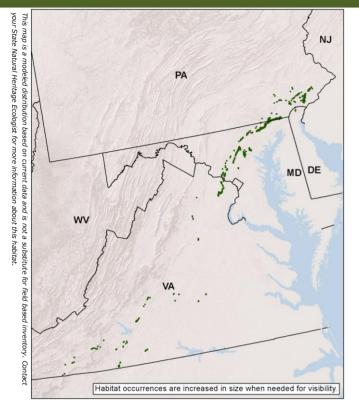
This chart shows the predicted loss of habitat over the next five decades (141 acres) if loss continues at the same rate as 1990-2000. The average rate of loss is 3 acres per year.



# **Eastern Serpentine Woodland**



# Macrogroup: Glade, Barren and Savanna



# State Distribution: DE, MD, PA, VA

# Total Habitat Acreage: 11,954

Percent Conserved: 19.7%
--------------------------

State	State Habitat %	State Acreage	GAP 1&2 (acres)	GAP 3 (acres)	Unsecured (acres)
MD	50%	6,031	1,184	330	4,516
PA	33%	3,985	339	490	3,155
VA	16%	1,929	5	1	1,923
DE	0%	10	0	4	6

# Crosswalk to State Name Examples:

Serpentine Barren (MD), Serpentine Virginia Pine - Oak Forest (PA), Southern Blue Ridge Ultramafic Woodland (VA)



I om Rawinski (Virginia Department of Conservation & Recreation Natural Heritage Program)

# **Description:**

An open woodland of distinct vegetation associated with serpentinite, soapstone, dunite, and other ultramafic rock substrates in Maryland, southern Pennsylvania, and Virginia. The open, stunted canopy, often less than 5 meters high, is composed of pitch pine, Virginia pine, white oak, post oak, and/or blackjack oak. Fire suppression probably leads to stronger dominance by pines. Extreme edaphic conditions lead to xerophytic (extremely dry) growing environments, resulting in relatively open structure and a ground cover dominated by prairie grasses and a variety of forbs. Endemics such as serpentine aster and roundleaf fameflower are diagnostic.

# **Ecological Setting and Natural Processes:**

The unusual and extreme soil chemistry determines the distinctive flora of the type, but fire frequency determines the physiognomy of particular examples over time, and many have succeeded to forest cover as a result of fire suppression. This, along with a history of intense habitat fragmentation and quarrying, have left most remnant patches small and in degraded condition.

# Similar Habitat Types:

Similar systems are ones that are distinct because of their association with particular bedrock lithologies and atypical moisture regimes: Appalachian Shale Barrens, Southern Ridge and Valley Calcareous Glade and Woodland, and Great Lakes Alvar, among others. Generally set in a landscape of dry to dry-mesic oak or oak-pine forest patches.

# Crosswalk to State Wildlife Action Plans:

Barrens and Dry Glades (MD), Grassland Habitats -Naturally occurring barrens (PA), Forest Habitat - Mixed Forest (VA)

Patapsco Valley State Park | MD Soldiers Delight Natural Environment Area | MD Goat Hill Serpentine Barrens | PA Ridley Creek State Park | PA Valley Forge State Forest | PA

### Associated Species: Appendix lists scientific names

BIRDS: blue-winged warbler, eastern whip-poor-will, northern bobwhite, prairie warbler, white-eyed vireo, yellow-breasted chat

INSECTS: black-waved flannel moth, juniper hairstreak, Packard's lichen moth, southern variable dart moth

PLANTS: bluehearts (Buchnera americana), maryland goldenaster (Chrysopsis mariana), plains frostweed (Helianthemum bicknellii), marsh blazingstar (Liatris spicata), grooved yellow flax (Linum sulcatum), staggerbush (Lyonia mariana), small's ragwort (Packera anonyma), pink milkwort (Polygala incarnata), sand blackberry (Rubus cuneifolius), pink wild bean (Strophostyles umbellata), bushy aster (Symphyotrichum dumosum), porcupine sedge (Carex hystericina), tufted hairgrass (Deschampsia cespitosa)

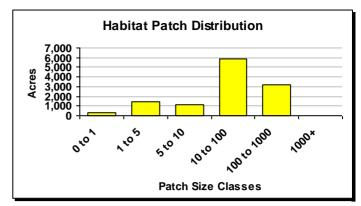
#### Species of Concern (G1-G4): Appendix lists scientific names

INSECTS: Broad-lined catopyrrha, Eastern sedge barrens leafhopper, Falcate orangetip, Joyful holomelina moth, Mottled duskywing, Pure lichen moth, Small tolype

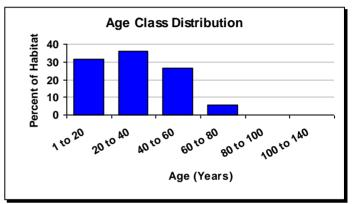
PLANTS: broadleaf beardgrass (Gymnopogon ambiguus), dwarf prairie willow (Salix humilis var. tristis), prostrate blue violet (Viola walteri), richardson's sedge (Carex richardsonii), roundleaf fameflower (Talinum teretifolium), serpentine aster (Aster depauperatus), striped gentian (Gentiana villosa)



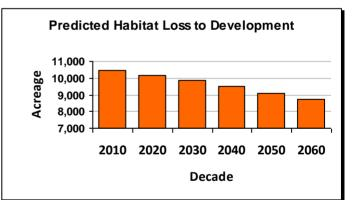
© Tom Rawinski (Virginia Department of Conservation & Recreation Natura, Heritage Program)



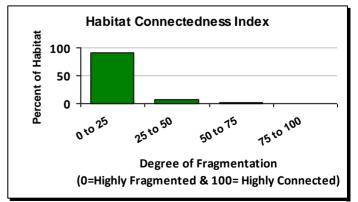
The average patch size for this habitat is 5 acres and the largest single patch is 209 acres. This chart shows the proportion of the habitat that is in each patch-size class.







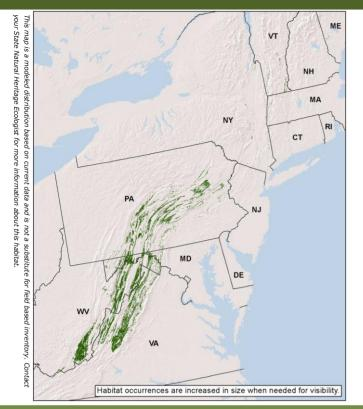
This chart shows the predicted loss of habitat over the next five decades (1,722 acres) if loss continues at the same rate as 1990-2000. The average rate of loss is 34 acres per year.



# **Central Appalachian Alkaline Glade and Woodland**



# Macrogroup: Glade, Barren and Savanna



State Distribution: CT, MA, MD, ME, NH, NJ, NY, PA, VA, VT, WV

### Total Habitat Acreage: 413,498

#### Percent Conserved: 11.6%

State	State Habitat %	State Acreage	GAP 1&2 (acres)	GAP 3 (acres)	Unsecured (acres)	
WV	37%	154,340	2,525	9,145	142,669	
PA	29%	118,776	1,377	7,485	109,914	
VA	27%	110,933	6,795	15,842	88,296	
MD	6%	25,052	2,341	1,489	21,222	
VT	1%	2,464	221	214	2,029	
NY	0%	1,297	107	157	1,033	
MA	0%	202	57	0	145	
ME	0%	183	1	28	154	
NJ	0%	144	28	0	115	
СТ	0%	92	1	0	91	
NH	0%	15	2	2	12	

### Crosswalk to State Name Examples:

Upland Woodland And Shrub - Red Cedar Glades (CT), Yellow Oak Dry Calcareous Forest (MA), Montane Dry Calcareous Forest And Woodland (MD), Limestone Glade (NJ), Limestone Woodland/Red Cedar Rocky Summit (NY), Yellow Oak -Redbud Woodland (PA), Ridge And Valley Dolomite Woodland (VA), Limestone Barrens And Glades (WV)



© West Virginia Division of Natural Resources

# **Description:**

A mosaic of woodlands and open glades on thin soils over limestone, dolostone or similar calcareous rock with its core distribution in the Central Appalachians, but extending well up into New England. In some cases, the woodlands grade into closed-canopy forests. Eastern red-cedar is a common tree, filling in in the absence of fire, and chinquapin oak is indicative of the limestone substrate. In the northern part of its range, northern white cedar may replace red cedar. Other locally occurring trees and shrubs are sugar maple, red and white oak, pignut hickory, eastern redbud, and hackberry. Prairie grasses are often dominant in the herb layer, and forb richness is often high, supporting species such as tall larkspur, american harebell, columbine, and four-leafed milkweed.

### **Ecological Setting and Natural Processes:**

A moderately dry patch community that forms in shallow soils at high landscape positions (upper slopes, ridgetops), at elevations up to about 2500 feet. It is known widely through the region. Fire is sometimes an important natural disturbance vector, but open physiognomies may also be maintained by drought and landslides. Lower elevation examples are often in highly fragmented agricultural landscapes.

### Similar Habitat Types:

Similar to Southern Ridge and Valley Calcareous Glade and Woodland, but on higher and more convex landforms, and farther north. As conditions become less dry, soil deepens, and the canopy closes, this system usually grades into Northeast Interior Dry-Mesic Oak Forest, or Appalachian or (farthest north) Laurentian-Acadian Northern Hardwoods.

### **Crosswalk to State Wildlife Action Plans:**

Upland Forest - Calcareous Forests (CT), Upland Woodland and Shrub - Red Cedar Glades (CT), Rocky Cliffs, Ridgetops, Talus Slopes, and Other Similar Habitats (MA), Barrens and Dry Glades (MD), Grassland Habitats -Naturally occurring barrens (PA), Forest Habitat - Mixed Forest (VA), Calcareous Forests and Woodlands (WV), Limestone Barrens and Glades (WV)

Green Ridge State Forest | MD Nescopeck State Park | PA George Washington and Jefferson National Forest | VA George Washington National Forest | WV Monongahela National Forest | WV

### Associated Species: Appendix lists scientific names

BIRDS: cerulean warbler, eastern whip-poor-will, golden-winged warbler, prairie warbler, yellow-breasted chat

INSECTS: compton tortoiseshell

PLANTS: barren strawberry (Waldsteinia fragarioides), downy arrow-wood (Viburnum rafinesquianum), chinquapin oak (Quercus muehlenbergii), glade flax (Linum sulcatum var. sulcatum), hairy beardtongue (Penstemon hirsutus), hairy pinweed (Lechea mucronata), orange-grass st. john's-wort (Hypericum gentianoides), prairie ragwort (Packera plattensis), running serviceberry (Amelanchier humilis), smoke hole bergamot (Monarda fistulosa ssp. 1), violet bushclover (Lespedeza violacea), western hairy rockcress (Arabis hirsuta), western wallflower (Erysimum capitatum)

### Species of Concern (G1-G4): Appendix lists scientific names

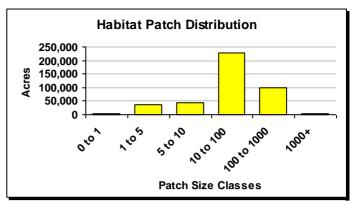
HERPTILES: Wehrle's salamander, west virginia spring salamander

INSECTS: Carolyn's cave springtail, cavern sheet-web Spider, Hubbard's cave beetle, Maddens cave beetle, natural bridge cave beetle, Seneca cave beetle, and many other cave beetle, mites, springtails and spiders

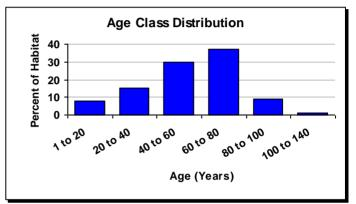
PLANTS: cliff stonecrop (Sedum glaucophyllum), hidden spikemoss (Selaginella eclipes), tall larkspur (Delphinium exaltatum), three-lobed violet (Viola triloba)



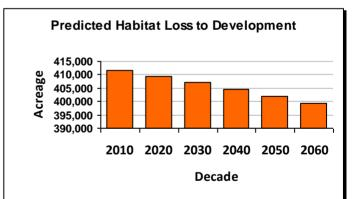
© Gary P. Fleming (Virginia Department of Conservation & Recreation Natural Heritage Program)



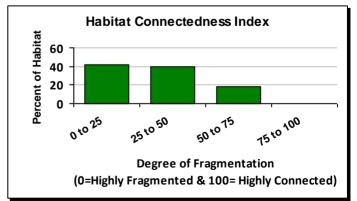
The average patch size for this habitat is 9 acres and the largest single patch is 1,190 acres. This chart shows the proportion of the habitat that is in each patch-size class.



This chart shows the average age of trees associated with this habitat based on forest Inventory data. For non-forested systems or small habitats the average age is influenced by the surroundings.

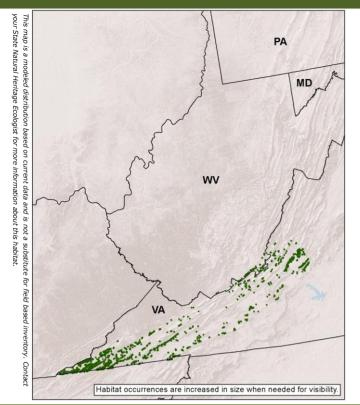


This chart shows the predicted loss of habitat over the next five decades (12,363 acres) if loss continues at the same rate as 1990-2000. The average rate of loss is 247 acres per year.





# Macrogroup: Glade, Barren and Savanna



### State Distribution: VA, WV

### Total Habitat Acreage: 9,418

Percent	Conserved:	9.8%

			/0		
State	State Habitat %	State Acreage	GAP 1&2 (acres)	GAP 3 (acres)	Unsecured (acres)
VA	98%	9,195	513	388	8,294
WV	2%	224	1	19	204

# Crosswalk to State Name Examples:

Southern Ridge And Valley Dry Calcareous Forest (VA)



© Chris Ludwig (Virginia Department of Conservation & Recreation Natural Heritage Program)

# **Description:**

A mosaic of open glades and woodlands occurring on shallow, high pH, limestone soils of the Ridge and Valley region from Virginia southward. Chinquapin oak is typical where there is canopy. The flat to rolling terrain and dry soils may have been especially susceptible to periodic fires that helped maintain the prairie-like openings and savanna-like woodlands. Today, much of the system is currently more closed and brushy, suggesting fire suppression.

# **Ecological Setting and Natural Processes:**

These glades occur in broad valley bottoms, rolling basins, and adjacent lower slopes where soils are shallow over flatlying limestone strata. Patches often border remnant calcareous forests in primarily agricultural zones.

### Similar Habitat Types:

Other calcareous glades of the same region (Central Appalachian Alkaline Glade and Woodland, lower canopy openings in Southern Ridge and Valley/Cumberland Dry Calcareous Forest) occur on hillslopes. They are subject to different erosional processes, zonal vegetation patterns, and generally different ecological dynamics.

# Crosswalk to State Wildlife Action Plans:

Forest Habitat - Mixed Forest (VA)

George Washington and Jefferson National Forest | VA Jefferson National Forest | WV

#### Associated Species: Appendix lists scientific names

PLANTS: Big bluestem (Andropogon gerardii), Canada bluets (Houstonia canadensis), eastern indian-paintbrush (Castilleja coccinea), ebony sedge (Carex eburnea), false aloe (Manfreda virginica), false boneset (Brickellia eupatorioides), hairy wildpetunia (Ruellia humilis), indian grass (Sorghastrum nutans), little bluestem (Schizachyrium scoparium), Pitcher's stitchwort (Minuartia patula var. patula), rough dropseed (Sporobolus clandestinus), sheathed dropseed (Sporobolus vaginiflorus), side-oats grama (Bouteloua curtipendula), stiff goldenrod (Solidago rigida), tall gay-feather (Liatris aspera), western silky aster (Aster pratensis), white blue-eyed-grass (Sisyrinchium albidum)

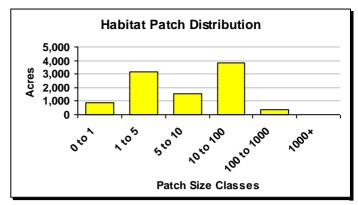
### Species of Concern (G1-G4): Appendix lists scientific names

INSECTS: Cherokee Clubtail (Gomphus consanguis)

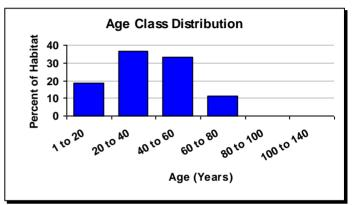
PLANTS: Wild Hyacinth (Camassia scilloides)



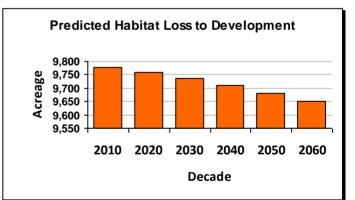
© Chris Ludwig (Virginia Department of Conservation & Recreation Natural Heritage Program)



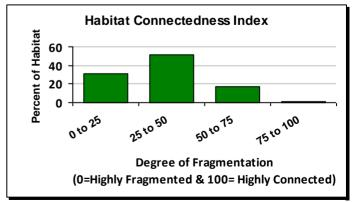
The average patch size for this habitat is 2 acres and the largest single patch is 183 acres. This chart shows the proportion of the habitat that is in each patch-size class.



This chart shows the average age of trees associated with this habitat based on forest Inventory data. For non-forested systems or small habitats the average age is influenced by the surroundings.



This chart shows the predicted loss of habitat over the next five decades (127 acres) if loss continues at the same rate as 1990-2000. The average rate of loss is 3 acres per year.



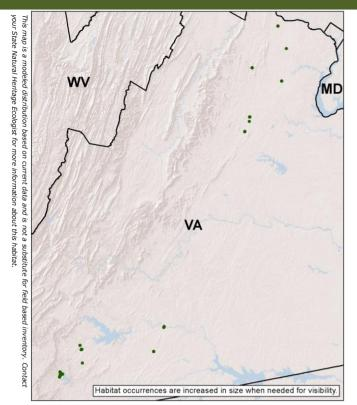
This metric measures how connected or fragmented the land directly surrounding (18 square miles) the habitat is, this the chart shows the proportion of the habitat in each connectedness class.

Southern Ridge and Valley Calcareous Glade and Woodland

# **Southern Piedmont Glade and Barrens**



# Macrogroup: Glade, Barren and Savanna



### State Distribution: VA

### Total Habitat Acreage: 107

Perc	ent Conse:	<b>rved:</b> 0.0°	%		
State	State Habitat %	State Acreage	GAP 1&2 (acres)	GAP 3 (acres)	Unsecured (acres)
VA	100%	107	0	0	107

### **Crosswalk to State Name Examples:** Southern Piedmont Mafic / Calcareous Barren (VA)



© Gary P. Fleming (Virginia Department of Conservation & Recreation Natural Heritage Program)

# **Description:**

A mosaic of open woodland, shrubland, and herbaceous vegetation occurring on thin soils over igneous or metamorphic bedrock. Vegetation includes a significant woody component, including species such as eastern red cedar and various oaks and pines that are tolerant of dry, shallow soils in the canopy, and white ash, winged elm, and eastern redbud in less acidic areas. Shrubs may be dense, with species determined by soil chemistry. The herb layer is usually fairly dense and dominated by grasses or a mix of grasses and forbs, both in treeless areas and beneath open canopy. This system is structurally intermediate between nonforested rock outcrops and forests, and may occur as a fine mosaic of different structural characteristics. It extends from Virginia down to Alabama.

# **Ecological Setting and Natural Processes:**

Found on dry, shallow soils on moderate slopes and flats on a variety of igneous and metamorphic bedrock types, including diabase and shale. Micro-scale soil depth on an irregular rock surface and presence of seepage, along with rock and soil chemistry, are important factors in determining vegetation pattern and type. Prone to periodic drought, windstorms, and low intensity fire, which may in the long run help maintain an open vegetation structure.

### Similar Habitat Types:

This system of the eastern and central Piedmont is analogous to Southern and Central Appalachian Mafic Glade and Barrens, but distinguished by climate, flora, and landscape setting from that system, which occurs in the hilly upper Piedmont. Surrounded by forest systems on deeper soils less influenced by bedrock, most typically Southern Piedmont Dry Oak-(Pine) Forest.

### **Crosswalk to State Wildlife Action Plans:**

Forest Habitat - Mixed Forest (VA)

N/A

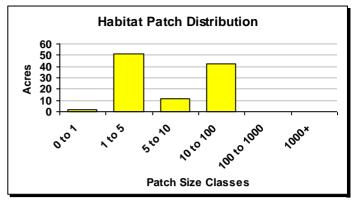
### Associated Species: Appendix lists scientific names

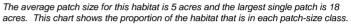
PLANTS: American alumroot (Heuchera americana), Appalachian phacelia (Phacelia dubia), aromatic sumac (Rhus aromatic), eastern prickly-pear (Opuntia humifusa), eastern red cedar (Juniperus virginiana), hairy lipfern (Cheilanthes lanosa), hoary mountain-mint (Pycnanthemum incanum), ninebark (Physocarpus opulifolius), nodding onion (Allium cernuum), Pennsylvania sedge (Carex pensylvanica), rusty woodsia (Woodsia ilvensis), slender knotweed (Polygonum tenue), staghorn sumac (Rhus typhina), tiny lovegrass (Eragrostis capillaris), white ash (Fraxinus americana)

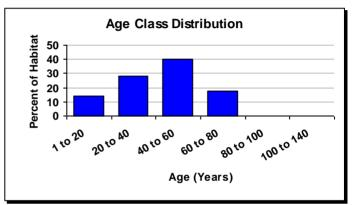
Species of Concern (G1-G4): Appendix lists scientific names



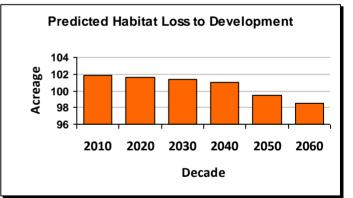
© Gary P. Fleming (Virginia Department of Conservation & Recreation Natura Heritage Program)



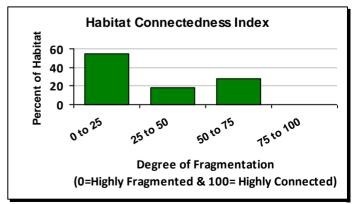




This chart shows the average age of trees associated with this habitat based on forest Inventory data. For non-forested systems or small habitats the average age is influenced by the surroundings.



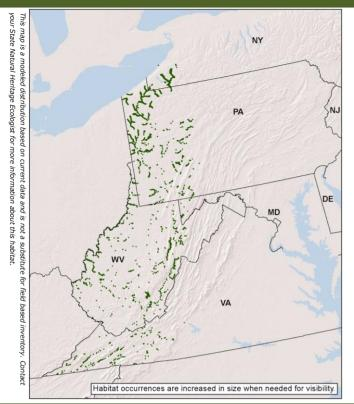
This chart shows the predicted loss of habitat over the next five decades (3 acres) if loss continues at the same rate as 1990-2000. The average rate of loss is acres per year.



# North-Central Interior Large River Floodplain



# Macrogroup: Large River Floodplain



State Distribution: MD, NY, PA, VA, WV

# Total Habitat Acreage: 70,068

Percent	Conserved:	15.6%

State	State Habitat %	State Acreage	GAP 1&2 (acres)	GAP 3 (acres)	Unsecured (acres)	
PA	54%	37,533	1,842	6,623	29,068	
NY	29%	20,643	8	951	19,685	
WV	14%	9,906	90	1,294	8,522	
VA	2%	1,672	44	110	1,518	
MD	0%	314	4	0	310	

# Crosswalk to State Name Examples:

Montane - Piedmont Bottomland Forest (MD), Riparian Thickets/Forests (PA), Piedmont / Central Appalachian River Birch - Sycamore Forest (VA), Floodplain Forests And Swamps (WV)



© Gary P. Fleming (Virginia Department of Conservation & Recreation Natural Heritage Program)

# **Description:**

A complex of wetland and upland vegetation on floodplains of medium to large rivers in the Ohio River drainages. Vegetation is variable, dominants often include silver maple, sycamore, green ash, American elm, sweet gum, pin oak, and swamp white oak. Understory species are mixed, but include sedges and shrubs such as buttonbush. A single occurrence may extend from river's edge across the outermost extent of the floodplain or to where it meets a wet meadow or upland system. Examples may contain welldrained levees, terraces and stabilized bars, herbaceous sloughs and shrub wetlands. Most areas are inundated at some point each spring; microtopography determines how long the various habitats are inundated.

# **Ecological Setting and Natural Processes:**

Occurs along large rivers or streams where topography and alluvial processes have resulted in a well-developed floodplain. Soils range from very well-drained sandy substrates to very dense clays. Occasional severe floods can alter the system; exotic shrubs and herbs are a greater threat to floodplain communities than to other terrestrial habitats.

# Similar Habitat Types:

Natural processes are similar to those of other large river floodplain systems. Vegetation may be most similar to Central Appalachian Large River Floodplains. Only a small northeastern portion of the large geographic extent of this system is in our region.

# **Crosswalk to State Wildlife Action Plans:**

Riparian Thickets/Forests (PA), Wetland Habitat - Forested (VA), Floodplain Forests and Swamps (WV)

Conewango Swamp Wildlife Management Area | NY Hartson Swamp Wildlife Management Area | NY Erie National Wildlife Refuge - Seneca Division | PA Meadow River Wildlife Management Area | WV Monongahela National Forest | WV

### Associated Species: Appendix lists scientific names

BIRDS: american bittern, bald eagle, cerulean warbler, green heron, prothonotary warbler, virginia rail, warbling vireo, willow flycatcher

HERPTILES: eastern hog-nosed snake, eastern massasauga, eastern ribbonsnake, northern leopard frog, red-eared slider, spiny softshell, upland chorus frog

INSECTS: blue-faced meadowhawk, broad-winged skipper

PLANTS: greater bladderwort (Utricularia macrorhiza), green arrow-arum (Peltandra virginica), hairy swamp loosestrife (Decodon verticillatus), harbinger-of-spring (Erigenia bulbosa), northern water-plantain (Alisma triviale), poison-sumac (Toxicodendron vernix), purple-rocket (Iodanthus pinnatifidus), river seedbox (Ludwigia leptocarpa), shootingstar (Dodecatheon meadia), sword bogmat (Wolffiella gladiata)

### Species of Concern (G1-G4): Appendix lists scientific names

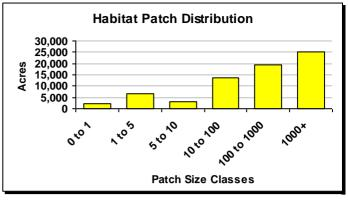
HERPTILES: green salamander, hellbender, jefferson salamander

INSECTS: eyed brown, two-spotted skippper

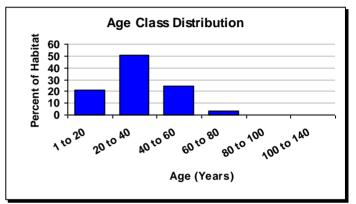
PLANTS: Appalachian sedge (Carex appalachica), hardstemmed bulrush (Schoenoplectus acutus), large marsh St. John's-wort (Triadenum tubulosum), nodding rattlesnake-root (Prenanthes crepidinea), stout smartweed (Polygonum robustius)




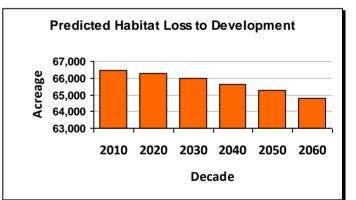
© Gary P. Fleming (Virginia Department of Conservation & Recreation Natural Heritage Program)



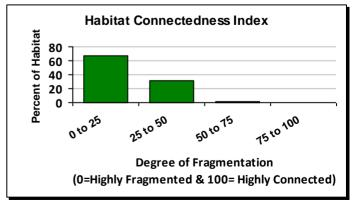
The average patch size for this habitat is 7 acres and the largest single patch is 2,249 acres. This chart shows the proportion of the habitat that is in each patch-size class.







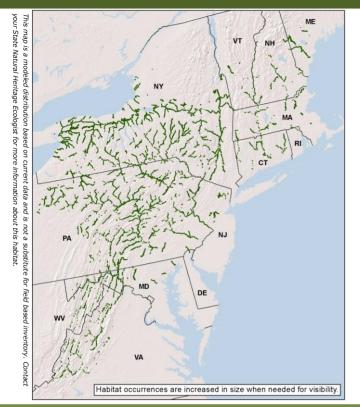
This chart shows the predicted loss of habitat over the next five decades (1,659 acres) if loss continues at the same rate as 1990-2000. The average rate of loss is 33 acres per year.



# North-Central Appalachian Large River Floodplain



# Macrogroup: Large River Floodplain



State Distribution: CT, DC, DE, MA, MD, ME, NH, NJ, NY, PA, RI, VA, VT, WV

# Total Habitat Acreage: 254,862

### Percent Conserved: 19.8%

State	State Habitat %	State Acreage	GAP 1&2 (acres)	GAP 3 (acres)	Unsecured (acres)
NY	56%	142,677	10,582	15,936	116,158
PA	24%	59,967	2,733	5,826	51,409
ME	4%	11,047	479	2,413	8,155
MA	4%	10,054	1,693	2,251	6,110
NJ	4%	9,846	4,177	520	5,149
NH	2%	4,646	131	778	3,737
СТ	2%	4,024	251	980	2,793
MD	1%	3,708	708	298	2,702
VT	1%	3,430	199	324	2,906
VA	1%	3,290	56	131	3,103
WV	1%	1,982	9	70	1,903
DC	0%	90	1	0	89
DE	0%	82	10	30	42
RI	0%	19	0	2	17

### Crosswalk to State Name Examples:

Floodplain Forest (CT), Silver Maple-Elm Floodplain Forest (DE), Major-River Floodplain Forest (MA), Montane - Piedmont Bottomland Forest (MD), Silver maple-wood nettle-ostrich fern floodplain forest (NH), Floodplain Forest (NJ), Floodplain Forest (NY), Silver Maple Floodplain Forest (PA), Silver

Maple/Sycamore Floodplain Forest (RI), Piedmont / Central Appalachian Floodplain Swamp (VA), Silver Maple-Ostrich Fern Riverine Floodplain Forest (VT), Floodplain Forests And Swamps (WV)



© Bruce A. Sorrie (Massachusetts Division of Fisheries & Wildlife/Natural Heritage & Endangered Species Program)

# **Description:**

A complex of wetland and upland vegetation on floodplains of medium to large rivers in Atlantic drainages. They are typical of larger rivers but they can occur on smaller rivers where the stream gradient is low and a broad floodplain develops. The vegetation complex includes floodplain forests in which silver maple, sycamore, box elder, and cottonwood are characteristic, as well as herbaceous sloughs, shrub wetlands, ice scours, riverside prairies, and woodlands. Most areas are underwater each spring; microtopography determining how long the various habitats are inundated. Depositional and erosional features may both be present depending on the particular floodplain.

# **Ecological Setting and Natural Processes:**

Floodplains form on land adjacent to a stream or river that experiences periodic flooding when the river overflows its banks. A variety of microtopographic features form as a result of annual river activity. This broadly-defined system includes vegetation on deep alluvial deposits, on depositional levees and bars, in backwater sloughs, and (rarely) on bedrock where rivers cut through resistant geology.

# Similar Habitat Types:

Shares dynamic processes with all other large river floodplain systems. Most similar to the silver mapledominated Northern Appalachian-Acadian Large River type. Human impacts on this and other floodplain habitats regionally have made large, high quality occurrences rare.

# **Crosswalk to State Wildlife Action Plans:**

Forested Inland Wetland - Floodplain Forests (CT), Floodplains (DC), Riparian Forests (MA), Floodplain Forests (MD), Floodplains - Major river silver maple floodplains (NH), Floodplains (NJ), Floodplain Forests (NY), Riparian Thickets/Forests (PA), Wetland Habitat - Forested (VA), Floodplain Forests - Silver Maple-Sensitive Fern Riverine Floodplain Forest (VT), Floodplain Forests and Swamps (WV)

Rachel Carson National Wildlife Refuge | ME Iroquois National Wildlife Refuge | NY Allegheny National Forest Non-Reserved | PA George Washington and Jefferson National Forest | VA Bald Mountain Natural Area | VT

### Associated Species: Appendix lists scientific names

BIRDS: alder flycatcher, bald eagle, cerulean warbler, northern waterthrush, red-shouldered hawk, veery, warbling vireo, willow flycatcher, wood duck, yellow warbler, yellow-throated vireo

MAMMALS: big brown bat, eastern pipistrelle, little brown myotis, long-tailed weasel, mink, moose, northern long-eared bat, northern short-tailed shrew, raccoon, red bat, river otter, silver-haired bat, virginia possum

HERPTILES: copperhead, leopard frog, northern water snake, marbled salamander, mole salamander, pickerel frog

INSECTS: brook snaketail, lake emerald, riffle snaketail, riverine clubtail

PLANTS: basil beebalm (Monarda clinopodia), green dragon (Arisaema dracontium), canada moonseed (Menispermum canadense), nodding trillium (Trillium flexipes), smooth burmarigold (Bidens laevis)

### Species of Concern (G1-G4): Appendix lists scientific names

BIRDS: american bittern, prothonotary warbler

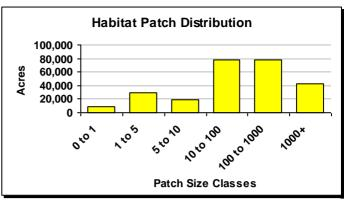
HERPTILES: blandings turtle, jefferson salamander, wood turtle

INSECTS: cobblestone tiger beetle, Newman's brocade, A ground beetle, little bluet, Maine snaketail, riverine clubtail

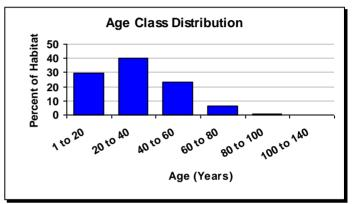
PLANTS: american lotus (Nelumbo lutea), coast violet (Viola brittoniana), eastern prairie white-fringed orchid (Platanthera leucophaea), heartleaf plantain (Plantago cordata), limestone wild petunia (Ruellia strepens), long's bulrush (Scirpus longii), maryland bur-marigold (Bidens bidentoides), navel-shape cornsalad (Valerianella umbilicata), stalked bulrush (Scirpus pedicellatus), tidal spikerush (Eleocharis aestuum)




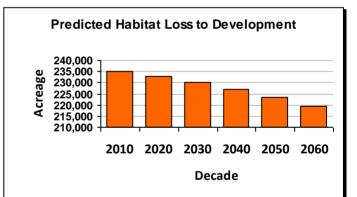
© Michael Batcher



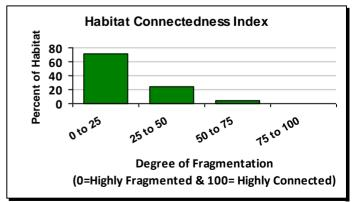
The average patch size for this habitat is 5 acres and the largest single patch is 3,512 acres. This chart shows the proportion of the habitat that is in each patch-size class.







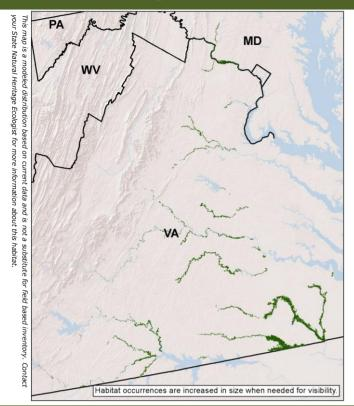
This chart shows the predicted loss of habitat over the next five decades (15,637 acres) if loss continues at the same rate as 1990-2000. The average rate of loss is 313 acres per year.



# **Piedmont-Coastal Plain Large River Floodplain**



# Macrogroup: Large River Floodplain



### State Distribution: MD, VA

# Total Habitat Acreage: 131,403

Percent	Conserved:	9.3%

State	State Habitat %	State Acreage	GAP 1&2 (acres)	GAP 3 (acres)	Unsecured (acres)
VA	97%	127,421	1,320	8,163	117,938
MD	3%	3,982	1,350	1,346	1,287

### **Crosswalk to State Name Examples:**

Coastal Plain - Piedmont Bottomland Forest (MD), Coastal Plain / Piedmont Floodplain Swamp (VA)



© Gary P. Fleming (Virginia Department of Conservation & Recreation Natural Heritage Program)

### **Description:**

A complex of wetland and upland vegetation on floodplains along larger rivers, where temporary to seasonal flooding affects vegetation composition and dynamics. Vegetation includes both non-forested bar and scour communities and a diverse group of more extensive forests. Microtopographic heterogeneity is high, and forests tend to be differentiated by depositional landforms such as levees, sloughs, terraces, and abandoned channels. Better drained soils may support wet site oaks, shagbark hickory, and sweetgum. Wettest swamps are often dominated by green ash and red maple. Bald cypress may occur, but does not dominate. Understories are generally open, with sedges and grasses or moisture-loving forbs in the herb layer.

### **Ecological Setting and Natural Processes:**

Occurs along large rivers or streams where topography and alluvial processes have resulted in a well-developed floodplain. River gradients tend to be a bit higher in the Piedmont than on the blackwater and brownwater rivers in the coastal plain. The alluvial soils are variable in texture. High-energy flooding can rework bar and bank communities, while windthrow dominates canopy dynamics.

### Similar Habitat Types:

Like other floodplain types in the Northeast, long linear examples of this habitat in good condition are rare because of their rich alluvial soils, settings favorable to agriculture, and vulnerability to invasive plants. Similar in structure to floodplains in higher valleys to the west, but with a somewhat different suite of bottomland species.

### **Crosswalk to State Wildlife Action Plans:**

Wetland Habitat - Forested (VA)

C & O Canal National Historical Park | MD Mckee Beshers Wildlife Management Area | MD Chub Sandhill State Natural Area Preserve | VA Cumberland State Forest | VA Powhatan State Park | VA

### Associated Species: Appendix lists scientific names

HERPTILES: dwarf waterdog (Necturus punctatus)

PLANTS: American elm (Ulmus americana), black walnut (Juglans nigra), boxelder, Canada waterleaf (Hydrophyllum canadense), clear-weed (Pilea pumila), hackberry (Celtis occidentalis), large solomon's-seal (Polygonatum biflorum), miami-mist (Phacelia purshii), paw-paw (Asimina triloba), ravenfoot sedge (carex crus-corvi) spicebush (Lindera benzoin), striped violet (Viola striata), sweet-shrub (calycanthus floridus), sycamore (Platanus occidentalis), Virginia bluebells (Mertensia virginica), white snakeroot (Ageratina altissima), wild blue phlox (Phlox divaricata), wild ginger (Asarum canadense), wood-nettle (Laportea canadensis), yellow trout-lily (Erythronium americanum)

### Species of Concern (G1-G4): Appendix lists scientific names

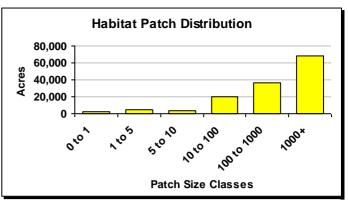
HERPTILES: dwarf waterdog (Necturus punctatus)

INSECTS: numerous rare mussels: atlantic pigtoe (fusconaia masoni), roanoke slabshell (elliptio roanokensis), spine-crowned clubtail (gomphus abbreviatus), yellow lampmussel (lampsilis cariosa), yellow lance (elliptio lanceolata)

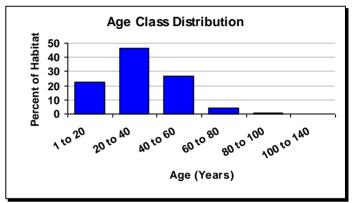
PLANTS: Baldwin's spikerush (Eleocharis baldwinii), bog rush (Juncus elliottii), large marsh st. john's-wort (Triadenum tubulosum), reclining bulrush (Scirpus flaccidifolius)

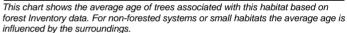


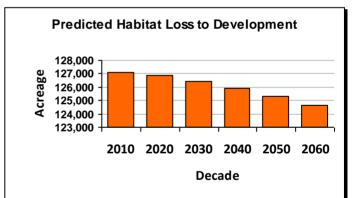
© Katharine Derge (Virginia Department of Conservation & Recreation Natural Heritage Program)



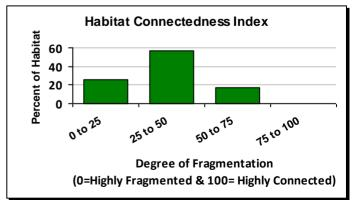
The average patch size for this habitat is 14 acres and the largest single patch is 12,142 acres. This chart shows the proportion of the habitat that is in each patchsize class.







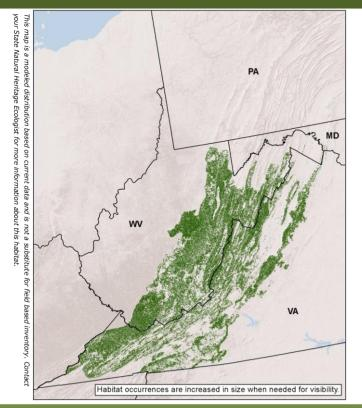
This chart shows the predicted loss of habitat over the next five decades (2,517 acres) if loss continues at the same rate as 1990-2000. The average rate of loss is 50 acres per year.



# **Southern and Central Appalachian Cove Forest**



# Macrogroup: Northern Hardwood & Conifer



#### State Distribution: MD, VA, WV

# Total Habitat Acreage: 1,014,832

Percent Conserved:	33.0%
	00.070

State	State Habitat %	State Acreage	GAP 1&2 (acres)	GAP 3 (acres)	Unsecured (acres)
WV	56%	571,349	25,693	118,872	426,784
VA	44%	443,212	84,241	105,502	253,469
MD	0%	271	47	47	177



# Crosswalk to State Name Examples:

Mesic Deciduous Forests (MD), Appalachian Rich Cove Forest (VA), Mixed Mesophytic Forest (WV)



© Brian Streets (West Virginia Division of Natural Resources)

# **Description:**

A hardwood or mixed forest with a high diversity of mesophytic (moisture loving but non-wetland) trees. Canopy species commonly include yellow buckeye, sugar maple, white ash, basswood, tuliptree, cucumber tree, and American beech, sometimes in a single stand. Hemlock is sometimes present, mostly in acidic coves. Shrub and herb layers are similarly rich, and calcium-bearing and circumneutral bedrock tends to support the richest examples. This forest is typical of sheltered, shady places in the Blue Ridge and central Appalachian Mountains, forming large patches (tens to hundreds of acres) on concave slopes that accumulate nutrients and moisture. These are communities of high diversity and often great structural complexity.

# **Ecological Setting and Natural Processes:**

Found on sheltered coves and concave slopes. Soils are often rocky and may be coarse or fine-textured, and may be residual, alluvial, or colluvial. Single tree gap-phase regeneration drives stand dynamics; occasional more extreme wind or ice disturbance may operate at a larger scale. Fire is probably not often a significant factor.

# Similar Habitat Types:

The South-Central Interior Mesophytic Forest system is similar to this one but occurs west of the Allegheny Mountains. Dry-mesic forests like Appalachian (Hemlock-)Northern Hardwood and Southern Appalachian Oak tend to occur immediately above, and riparian or floodplain systems just below cove landforms.

# **Crosswalk to State Wildlife Action Plans:**

Mesic Deciduous Forests (MD), Forest Habitat - Deciduous Forest (VA), Mixed Mesophytic Forest (WV)

Blue Ridge Parkway National Park | VA George Washington and Jefferson National Forest | VA Holly River State Park | WV Kumbrabow State Forest | WV Monongahela National Forest | WV

#### Associated Species: Appendix lists scientific names

BIRDS: acadian flycatcher, black-throated blue warbler, cerulean warbler, hooded warbler, louisiana waterthrush, scarlet tanager, blue-headed vireo, swainson's warbler, wood thrush, worm-eating warbler, yellow-throated vireo

MAMMALS: allegheny woodrat, appalachian cottontail, eastern small-footed myotis, indiana myotis, long-tailed shrew, southern pygmy shrew, southern rock vole, virginia big-eared bat, virginia northern flying squirrel

HERPTILES: common map turtle, eastern hog-nosed snake, eastern ribbonsnake, eastern wormsnake, mountain earth snake, northern coal skink, spiny softshell

PLANTS: Loesel's Twayblade (Liparis loeselii), Ostrich Fern (Matteuccia struthiopteris), Herb-Robert (Geranium robertianum), Linear-leaved Willowherb (Epilobium leptophyllum)

#### Species of Concern (G1-G4): Appendix lists scientific names

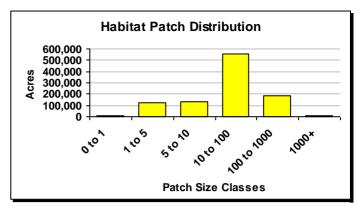
HERPTILES: big levels salamander, black mountain salamander, blue ridge two-lined salamander, bog turtle, cheat mountain salamander, common black-bellied salamander, green salamander, midland mud salamander, northern pygmy salamander, peaks of otter salamander, red salamander, shenandoah salamander, shovelnose salamander, upland chorus frog, white-spotted salamander

INSECTS: American emerald, northern spreadwing

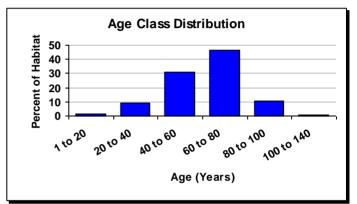
PLANTS: appalachian blue violet (Viola appalachiensis), appalachian gentian (Gentiana austromontana), blue ridge bittercress (Cardamine flagellifera), blue wild indigo (Baptisia australis), fire-pink (Silene virginica) running buffalo clover (Trifolium stoloniferum), smoke hole bergamot (Monarda fistulosa)

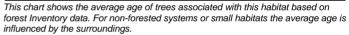


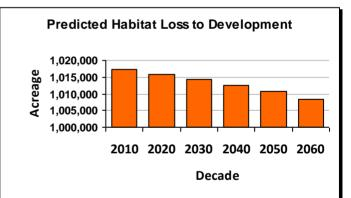
Jim Vanderhorst (West Virginia Division of Natural Resources)



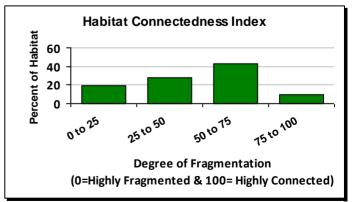
The average patch size for this habitat is 7 acres and the largest single patch is 1,905 acres. This chart shows the proportion of the habitat that is in each patch-size class.







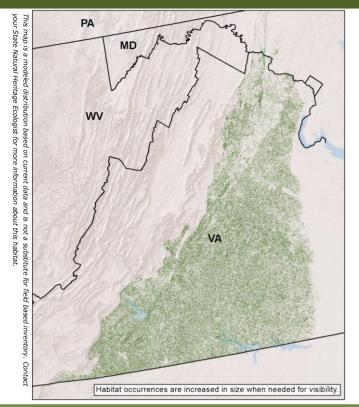
This chart shows the predicted loss of habitat over the next five decades (8,843 acres) if loss continues at the same rate as 1990-2000. The average rate of loss is 177 acres per year.



# **Southern Piedmont Mesic Forest**



# Macrogroup: Northern Hardwood & Conifer



## State Distribution: MD, VA

# Total Habitat Acreage: 2,438,858

Percent	Conserved:	3.4%
	00110011001	0.170

	State	State	GAP 1&2	GAP 3	Unsecured
State	Habitat %	Acreage	(acres)	(acres)	(acres)
VA	100%	2,433,644	3,579	78,717	2,351,347
MD	0%	5,214	921	454	3,839

**Crosswalk to State Name Examples:** Southern Piedmont Basic Mesic Forest (VA)



© Gary P. Fleming (Virginia Department of Conservation & Recreation Natural Heritage Program)

# **Description:**

A hardwood forest of moist low or north-facing slopes in the Piedmont. Vegetation is dominated by trees that favor conditions of moderate moisture (sweetgum, white oak, red oak, tuliptree, basswood), with American beech most prominent. Conifers are occasionally abundant. A few places support dense heath shrubs; otherwise shrubs layers tend to be sparse to moderate. Rock chemistry is an important determinant of variation, with denser and more diverse herb layers on richer examples. This system is a prominent part of the ecological mosaic of the Piedmont down to Alabama and Georgia, and only the northernmost part of its range is in our region. It often follows along slopes in stream-dissected areas. Most examples are large patches of tens to hundreds of acres.

# **Ecological Setting and Natural Processes:**

Occurring on mesic sites in the Piedmont from Virginia southward. Most examples occur on lower or north-facing slopes where topography creates moister and cooler conditions. Fire is naturally infrequent in this system, due to the slopes and moist conditions. If fire does penetrate, it is likely to be low in intensity and may not have significant ecological effects.

# Similar Habitat Types:

Related to Southern Atlantic Coastal Plain Mesic Hardwood Forest, and to the cove forest system of the central and southern Appalachians, but lacks a number of species of those regions. Many occurrences interfinger with Southern Piedmont Dry Oak-(Pine) Forests, on lower, more sheltered sites, and with more mesophytic, less drought-tolerant tree species.

# **Crosswalk to State Wildlife Action Plans:**

Forest Habitat - Deciduous Forest (VA)

Appomattox-Buckingham State Forest | VA Cumberland State Forest | VA Fairy Stone State Park | VA Pocahontas State Park | VA Prince Edward-Gallion State Forest | VA

#### Associated Species: Appendix lists scientific names

BIRDS: acadian flycatcher, blue-gray gnatcatcher, chuck-will'swidow, carolina wren, great-crested flycatcher, prairie warbler, red-bellied woodpecker, red-headed woodpecker, summer tanager

PLANTS: American holly (Ilex opaca), American strawberrybush (Euonymus americanus), big-leaf snowbell (Styrax grandifolius), Christmas fern (Polystichum acrostichoides), downy rattlesnake-plantain (Goodyera pubescens), flowering dogwood (Cornus florida), New York fern (Thelypteris noveboracensis), partridge-berry (Mitchella repens), silky camellia (Stewartia malacodendron), Virginia heartleaf (Hexastylis virginica), white wood aster (Aster divaricatus)

#### Species of Concern (G1-G4): Appendix lists scientific names

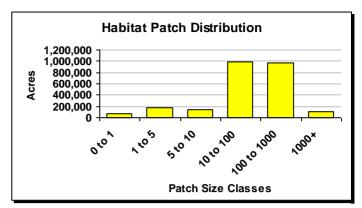
HERPTILES: dwarf waterdog, mole salamander, wood turtle

INSECTS: Appalachian jewelwing, gray petaltail, Laura's clubtail, mottled duskywing, piedmont clubtail, rapids clubtail, regal fritillary, Selys' sundragon, virginia piedmont water boatman

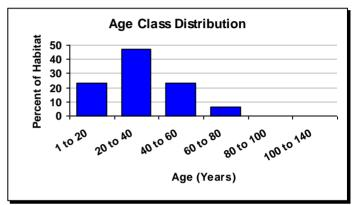
PLANTS: small anthered-bittercress (Cardamine micranthera)



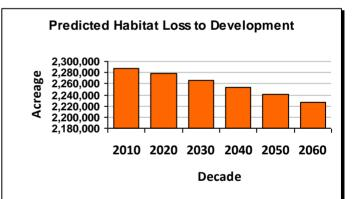
© Gary P. Fleming (Virginia Department of Conservation & Recreation Natural Heritage Program)



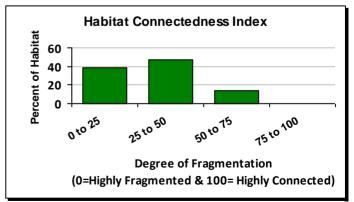
The average patch size for this habitat is 7 acres and the largest single patch is 2,780 acres. This chart shows the proportion of the habitat that is in each patch-size class.



This chart shows the average age of trees associated with this habitat based on forest Inventory data. For non-forested systems or small habitats the average age is influenced by the surroundings.



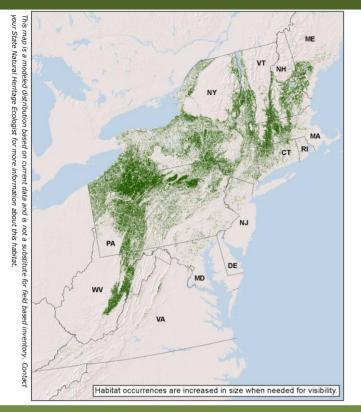
This chart shows the predicted loss of habitat over the next five decades (61,818 acres) if loss continues at the same rate as 1990-2000. The average rate of loss is 1,236 acres per year.



# **Appalachian (Hemlock)-Northern Hardwood Forest**



# Macrogroup: Northern Hardwood & Conifer



State Distribution: CT, DC, DE, MA, MD, ME, NH, NJ, NY, PA, RI, VA, VT, WV

#### Total Habitat Acreage: 20,995,362

#### Percent Conserved: 20.1%

State	State Habitat %	State Acreage	GAP 1&2 (acres)	GAP 3 (acres)	Unsecured (acres)
PA	39%	8,222,612	277,012	1,806,913	6,138,687
NY	34%	7,076,972	152,324	658,583	6,266,065
NH	6%	1,198,529	27,144	159,115	1,012,270
MA	5%	1,146,700	28,973	293,801	823,926
WV	5%	1,124,973	87,413	350,843	686,717
VT	3%	618,372	11,962	31,754	574,655
СТ	3%	584,654	33,138	82,288	469,229
ME	2%	458,159	4,591	19,974	433,594
MD	1%	282,180	22,613	51,901	207,666
VA	1%	137,971	46,141	23,812	68,018
NJ	1%	127,379	35,274	8,106	84,000
RI	0%	11,945	435	4,496	7,014
DE	0%	3,633	40	1,308	2,285
DC	0%	1,283	0	0	1,283

#### Crosswalk to State Name Examples:

Cove Forest (CT), Northern Hardwoods-Hemlock-White Pine Forest (MA), Eastern Hemlock - Hardwood Forest (MD), Hemlock Forest (ME), Hemlock - Oak - Northern Hardwood Forest (NH), Mesic Hemlock-Hardwood Forest (NJ), Hemlock-Northern Hardwood Forest (NY), Hemlock (White Pine) -Northern Hardwood Forest (PA), Appalachian Hemlock -Northern Hardwood Forest (VA), Northern Hardwood Forest -Hemlock-Northern Hardwood Forest (VT), Hemlock Forests (WV)



© Maine Natural Areas Program

# **Description:**

A hardwood forest of sugar maple, american beech, and yellow birch, sometimes mixed with, and sometimes dominated by, eastern hemlock. Northern red oak and white oak occur commonly, but do not dominate. Black cherry, black birch, white pine, and tuliptree are typical on nutrient rich or historically disturbed sites. This forest system is broadly defined, and is the only one to occur in at least parts of all 13 states of the Northeast and Mid-Atlantic. It is the dominant forest type in the central and northern part of its range (Allegheny Mountains northward through central New England), and occurs as smaller patches in more protected locations to the south.

# **Ecological Setting and Natural Processes:**

This habitat type is an ecological generalist in much of its range, occupying low to mid-elevations on a variety of landforms and bedrock types. Drier, typic, and moist/cool variants occur along a gradient from higher, more exposed sites to lower, more protected ones. To the south, the hemlock wooly adelgid and a warming climate may push this system to more closely resemble Southern Appalachian Oak Forests.

## Similar Habitat Types:

The hardwood mix in this system has a more Appalachian character than those found in cooler Laurentian-Acadian Northern Hardwood Forests. The L-A Pine-Hemlock-Hardwood Forest is similar to this system, but also favors cooler settings. Northeastern Coastal and Interior Pine-Oak Forest replaces it in lower relief areas on the coastal plain, and is more pine-rich.

## **Crosswalk to State Wildlife Action Plans:**

Upland Forest - Coniferous Forests (CT), Upland Forest (MA), Northern Conifer – Hardwood Forests (MD), Deciduous and Mixed Forest (ME), Hemlock Hardwood Pine Forests (NH), Upland forests - mixed deciduous-coniferous forest (NJ), Mixed Northern Hardwoods (NY),

Deciduous/Mixed Forest (upland) (PA), Deciduous Forests -Deciduous Forest Beech-Maple (RI), Forest Habitat - Mixed Forest (VA), Northern Hardwood Forest - Hemlock-Northern Hardwood Forest (VT), Hemlock forests (WV)

Tunxis State Forest | CT Savage River State Forest | MD Allegany State Park | NY Allegheny National Forest Non-Reserved | PA Monongahela National Forest | WV

#### Associated Species: Appendix lists scientific names

BIRDS: barred owl, blackburnian warbler, black-throated blue warbler, black-throated green warbler, chesnut-sided warbler, eastern wood-pewee, hermit thrush, louisiana waterthrush, ovenbird, ruffed grouse, scarlet tanager, wood thrush

MAMMALS: black bear, fisher, gray fox, northern flying squirrel, porcupine, smoky shrew, southern flying squirrel, white-footed mouse, woodland jumping mouse

HERPTILES: northern redbelly snake

PLANTS: broad beech fern (Thelypteris hexagonoptera), flowering dogwood (Cornus florida), four-leaved milkweed (Asclepias quadrifolia), perfoliate bellwort (Uvularia perfoliata), round-leaved tick trefoil (Desmodium rotundifolium), spicebush (Lindera benzoin), squawroot (Conopholis americana), pinedrops (Pterospora andromedea)

#### Species of Concern (G1-G4): Appendix lists scientific names

BIRDS: brown creeper, canada warbler, northern goshawk

MAMMALS: allegheny woodrat, indiana myotis, southern rock vole, southern water shrew, virginia northern flying squirrel

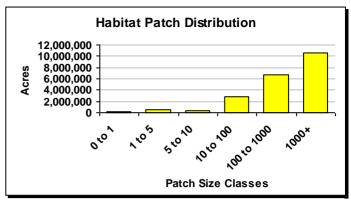
HERPTILES: cheat mountain salamander, eastern massasauga, green salamander, mountain earth snake, northern spring salamander

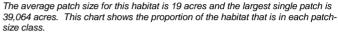
INSECTS: early hairstreak butterfly, spicebush swallowtail butterfly, west virginia white

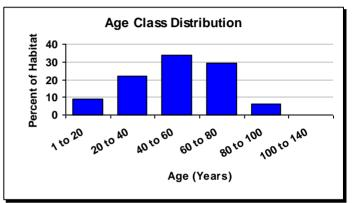
PLANTS: American ginseng (Panax quinquefolius), appalachian blue violet (Viola appalachiensis), black bugbane (Actaea racemosa), Case's ladies'-tresses (Spiranthes casei), hairy beardtongue (Penstemon hirsutus), laurentian bladder fern (Cystopteris laurentiana), mountain bugbane (Actaea podocarpa), small skullcap (Scutellaria parvula)

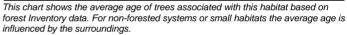


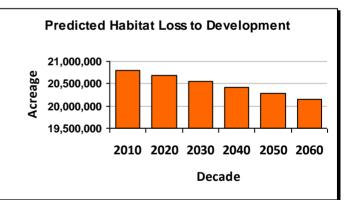
© Maine Natural Areas Program



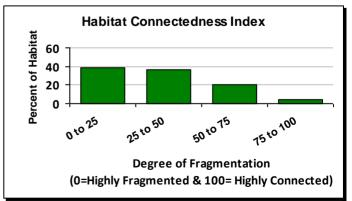






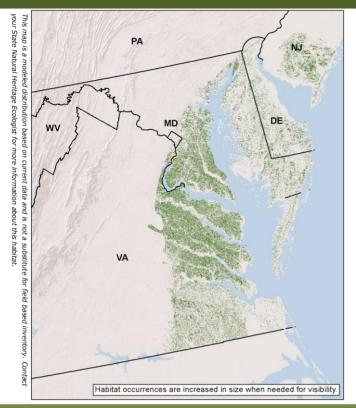


This chart shows the predicted loss of habitat over the next five decades (667,316 acres) if loss continues at the same rate as 1990-2000. The average rate of loss is 13,346 acres per year.





# Macrogroup: Northern Hardwood & Conifer



State Distribution: DC, DE, MD, NJ, PA, VA

## Total Habitat Acreage: 1,932,352

Percent	Conserved:	12 1%

State	State Habitat %	State Acreage	GAP 1&2 (acres)	GAP 3 (acres)	Unsecured (acres)
VA	58%	1,116,922	11,491	76,722	1,028,709
MD	29%	568,784	22,712	73,354	472,719
NJ	7%	137,699	23,430	8,031	106,238
DE	6%	107,687	3,634	14,012	90,041
DC	0%	1,122	0	11	1,111
PA	0%	139	0	0	139

## Crosswalk to State Name Examples:

Coastal Plain Oak - Beech Forest (MD), Southern Coastal Plain Mesic Mixed Hardwood Forest (VA)



© Robert Coxe (Delaware Species Conservation & Research Program

# **Description:**

A hardwood forest of the coastal plain with a significant component of mesophytic (moist but non-wetland) species, such as American beech or southern sugar maple. Upland and bottomland oaks at the mid range of moisture tolerance are usually also present, particularly white oak, but sometimes also southern red oak, cherrybark oak, or Shumard oak. Loblolly pine is sometimes present, but it is unclear if it is a natural component or has entered only as a result of past cutting. Understories are usually welldeveloped. Shrub and herb layers may be sparse or moderately dense. Ranging south from New Jersey to Georgia, these mostly large patch coastal plain forests occupy a variety of moist sites that are naturally sheltered from frequent fire.

## **Ecological Setting and Natural Processes:**

Found on lower slopes, along streams and rivers, on mesic flats between drier pine-dominated uplands and floodplains, and on local raised areas within bottomland terraces or wet flats. Soils are variable in texture and pH, excluding only the coarsest sands. Fire is not an important disturbance in this system.

# Similar Habitat Types:

Often adjacent to North Atlantic Coastal Plain Hardwood Forests (in lower landscape position). Differences from mesic forests of the Piedmont are sometimes fairly subtle; substantial floristic differences, however, can exist between examples of this system on acidic and basic substrates.

# **Crosswalk to State Wildlife Action Plans:**

Hardwood Forest - Mixed oak-beech forests (DC), Coastal Plain Upland Forests - Tuliptree Rich Wood (Coastal Plain variant) (DE), Mesic Deciduous Forests (MD), Forest Habitat - Deciduous Forest (VA)

Blackbird State Forest | DE Redden State Forest | DE Patuxent Wildlife Research Refuge | MD Belleplain State Forest | NJ Caledon State Park | VA

#### Associated Species: Appendix lists scientific names

PLANTS: American holly (Ilex opaca), American hornbeam (Carpinus caroliniana), American strawberry-bush (Euonymus americanus), big-leaf snowbell (Styrax grandifolius), Christmas fern (Polystichum acrostichoides), downy rattlesnake-plantain (Goodyera pubescens), flowering dogwood (Cornus florida), New York fern (Thelypteris noveboracensis), silky camellia (Stewartia malacodendron), Virginia heartleaf (Hexastylis virginica), Small-flower Baby-blue-eyes (Nemophila aphylla), Yellow-eyed Grass (Xyris difformis), Broad-leaved Beardgrass (Gymnopogon brevifolius), Evergreen Bayberry (Morella caroliniensis), Black Snakeroot (Zigadenus densus), Capitate Beakrush (Rhynchospora cephalantha), Seymeria (Seymeria cassioides), Wand-like Three-awn Grass (Aristida purpurascens)

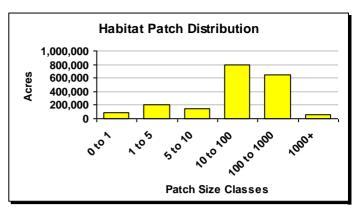
#### Species of Concern (G1-G4): Appendix lists scientific names

INSECTS: seth forest water scavenger beetle (hydrochus spangleri)

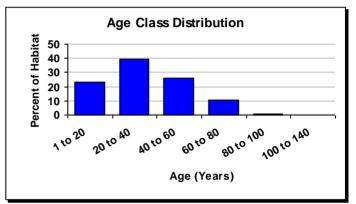
PLANTS: Canby's bulrush (Schoenoplectus etuberculatus), Canby's lobelia (Lobelia canbyi), early paspalum (Paspalum praecox), spiked hoary-pea (Tephrosia spicata), virginia heartleaf (Hexastylis virginica)



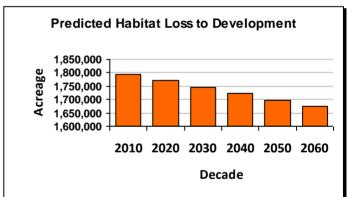
© Robert Coxe (Delaware Species Conservation & Research Program,



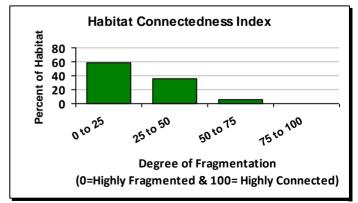
The average patch size for this habitat is 4 acres and the largest single patch is 1,277 acres. This chart shows the proportion of the habitat that is in each patch-size class.



This chart shows the average age of trees associated with this habitat based on forest Inventory data. For non-forested systems or small habitats the average age is influenced by the surroundings.



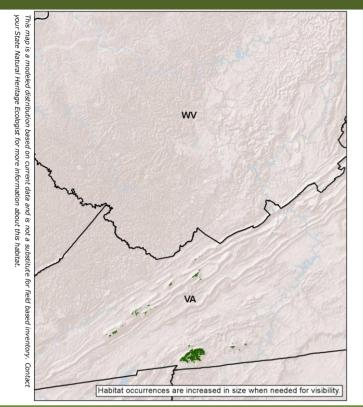
This chart shows the predicted loss of habitat over the next five decades (120,282 acres) if loss continues at the same rate as 1990-2000. The average rate of loss is 2,406 acres per year.



# Southern Appalachian Northern Hardwood Forest



# Macrogroup: Northern Hardwood & Conifer



#### State Distribution: VA

#### Total Habitat Acreage: 12,752

Percent	Conserved:	90.9%

	i ci cent conscived. 30.376				
State	State Habitat %	State Acreage	GAP 1&2 (acres)	GAP 3 (acres)	Unsecured (acres)
VA	100%	12,752	3,916	7,676	1,160

# **Crosswalk to State Name Examples:**

Southern Appalachian Northern Hardwood Forest (VA)



© Gary P. Fleming (Virginia Natural Heritage Program)

#### **Description:**

A hardwood forest of high elevations in the southern Appalachians, dominated by various combinations of mesophytic northern hardwoods such as sugar maple. vellow birch, beech, and vellow buckeve. It is generally found above 4500 feet elevation, where cool and wet conditions are the most important ecological factor. Red oak-dominated stands in the same elevation zone are also included in this system. A dense herb layer is typical, as is a well-developed shrub layer. With its core distribution in the southern Appalachians, it occurs only on the highest peaks and ridges in the very southwestern part in our region, with the largest occurrence centered on Mount Rogers in Virginia. Included in this system are limited areas locally known as "beech gaps" and "boulderfields."

#### **Ecological Setting and Natural Processes:**

Most commonly on convex landforms, though it occurs on most of the landforms that are present in its elevational range, from exposed peaks and ridges to sheltered coves. Any type of bedrock can be present. Strong winds, icing, and extreme cold are occasional. Fire is probably more important in oaky examples of this system, which are generally on warmer exposures.

#### Similar Habitat Types:

Has a more montane setting than Appalachian (Hemlock-)Northern Hardwoods, and differs from Laurentian-Acadian Northern Hardwoods in having a more moderate mountain climate, no history of glaciation, and a flora and fauna that has many southern Appalachian endemics. Transition to oakier systems below and spruce fir above involves a gradual shift in species dominance.

#### Crosswalk to State Wildlife Action Plans:

Forest Habitat - Deciduous Forest (VA)

George Washington and Jefferson National Forest | VA Grayson Highlands State Park | VA Lewis Fork NF Wilderness Area | VA

#### Associated Species: Appendix lists scientific names

BIRDS: black-capped chickadee, black-throated blue warbler, blue-headed vireo, dark-eyed junco, rose-breasted grosbeak, ruffed grouse, veery

PLANTS: lance-leaf grape-fern (Botrychium lanceolatum var. angustiseg), linear-leaved willowherb (Epilobium leptophyllum), narrowleaf peatmoss (Sphagnum angustifolium), pale sedge (Carex pallescens), red peatmoss (Sphagnum rubellum), threetoothed cinquefoil (Sibbaldiopsis tridentata)

#### Species of Concern (G1-G4): Appendix lists scientific names

BIRDS: hermit thrush, magnolia warbler, northern saw-whet owl, red-breasted nuthatch, yellow-bellied sapsucker

MAMMALS: carolina northern flying squirrel

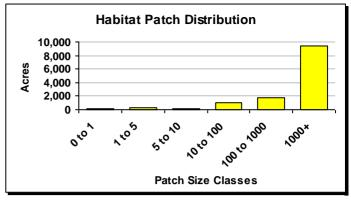
HERPTILES: blue ridge two-lined salamander, northern pygmy salamander, weller's salamander

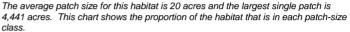
**INSECTS:** smokies needlefly

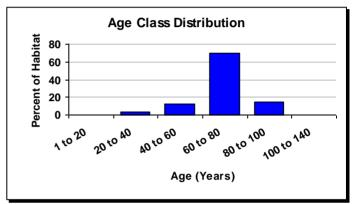
PLANTS: Appalachian fir-clubmoss (Huperzia appalachiana), beaked dodder (Cuscuta rostrata), fringed scorpion-weed (Phacelia fimbriata), great indian-plantain (Arnoglossum muehlenbergii), long-stalked holly (Ilex collina), small mountain bittercress (Cardamine clematitis)



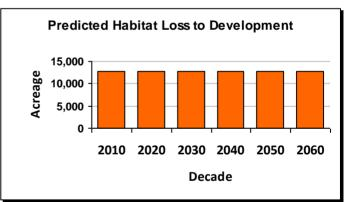
© Gary P. Fleming (Virginia Department of Conservation & Recreation Natural Heritage Program)



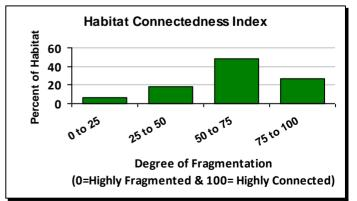








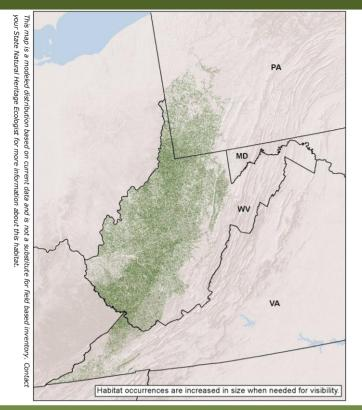
This chart shows the predicted loss of habitat over the next five decades ( acres) if loss continues at the same rate as 1990-2000. The average rate of loss is acres per year.



# **South-Central Interior Mesophytic Forest**



# Macrogroup: Northern Hardwood & Conifer



#### State Distribution: PA, VA, WV

#### Total Habitat Acreage: 3,543,609

Percent	Conserve	-	1 4%
			<b>T.T</b> /U

State	State Habitat %	State Acreage	GAP 1&2 (acres)	GAP 3 (acres)	Unsecured (acres)
WV	78%	2,777,629	25,263	91,525	2,660,841
PA	15%	533,048	7,033	23,375	502,640
VA	7%	232,931	2,499	7,084	223,348

#### Crosswalk to State Name Examples:

Mixed Mesophytic Forest (PA), Dry-Mesic Calcareous Forest (Southern Ridge And Valley / Cumberlands Type) (VA), Mixed Mesophytic Forest (WV)



© Brian Streets (West Virginia Division of Natural Resources)

## **Description:**

A high-diversity, predominately hardwood forests that occurs on deep and enriched lowland soils or in somewhat protected landscape positions such as coves or lower slopes. Dominant species include sugar maple, beech, tuliptree, basswood, red oak, cucumber tree, and black walnut. Hemlock may be a component of some stands. Trees may grow very large in undisturbed areas. The herb layer is rich, often with abundant spring ephemerals. The core distribution of this system lies in the unglaciated Cumberland and Allegheny plateaus-- it occurs in our region only in the western and southern part.

#### **Ecological Setting and Natural Processes:**

A non-montane system widespread in western West Virginia that most often occurs as large patches on enriched soils in depositional settings (coves and other concave landforms). Corresponds to Lucy Braun's "Mixed Mesophytic Forest."

#### Similar Habitat Types:

Northeastern Interior Dry-Mesic Oak Forests or Southern Appalachian Oak Forests usually occupy the slopes above this habitat. Two similar systems are Southern and Central Appalachian Cove Forests and North-Central Interior Beech-Maple Forests; the first occurs from the Allegheny Mountains eastward, and the second is found to the north.

#### **Crosswalk to State Wildlife Action Plans:**

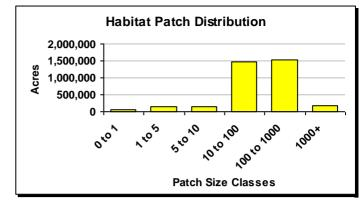
Deciduous/Mixed Forest (upland) (PA), Forest Habitat -Deciduous Forest (VA), Mixed Mesophytic Forest (WV)

Raccoon Creek State Park | PA George Washington and Jefferson National Forest | VA Kanawha State Forest | WV Monongahela National Forest | WV New River Gorge National River | WV

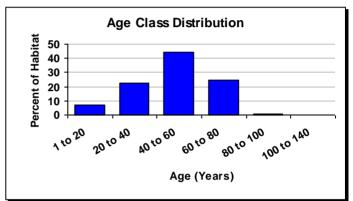
#### Associated Species: Appendix lists scientific names

BIRDS: acadian flycatcher, barred owl, blue-gray gnatcatcher, eastern wood-pewee, hooded warbler, kentucky warbler, louisiana waterthrush, scarlet tanager, summer tanager, wood thrush, yellow-throated vireo

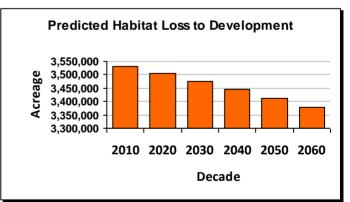
PLANTS: sweet pepper-bush (Clethra alnifolia), Walter's Sedge (Carex striata)



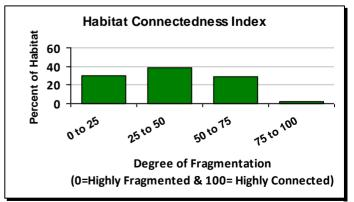
The average patch size for this habitat is 10 acres and the largest single patch is 5,040 acres. This chart shows the proportion of the habitat that is in each patch-size class.



This chart shows the average age of trees associated with this habitat based on forest Inventory data. For non-forested systems or small habitats the average age is influenced by the surroundings.



This chart shows the predicted loss of habitat over the next five decades (152,322 acres) if loss continues at the same rate as 1990-2000. The average rate of loss is 3,046 acres per year.



This metric measures how connected or fragmented the land directly surrounding (18 square miles) the habitat is, this the chart shows the proportion of the habitat in each connectedness class.

# Species of Concern (G1-G4): Appendix lists scientific names

BIRDS: Bachman's sparrow

MAMMALS: Rafinesque's big-eared bat

HERPTILES: green salamander, Kirtland's snake

INSECTS: Cave spider (Nesticus holsingeri ) cave springtail (Arrhopalites pavo), cherokee clubtail, ground beetle, (Brachoria cedar), silken cave beetle, Thomas' cave beetle

PLANTS: snow trillium (Trillium nivale), American gromwell (Lithospermum latifolium), blue monkshood (Aconitum uncinatum), rock skullcap (Scutellaria saxatilis), running buffalo Clover (Trifolium stoloniferum), eastern featherbells (Stenanthium gramineum)

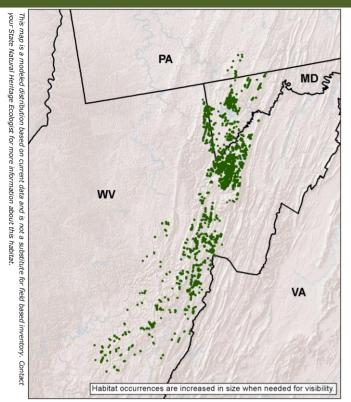


© Gary P. Fleming (Virginia Department of Conservation & Recreation Natural Heritage Program)

# **High Allegheny Headwater Wetland**



# Macrogroup: Northern Swamp



State Distribution: MD, PA, VA, WV

# Total Habitat Acreage: 27,695

Percent	Conserved:	52.0%
		02.070

	State	State	GAP 1&2	GAP 3	Unsecured
State	Habitat %	Acreage	(acres)	(acres)	(acres)
WV	85%	23,437	11,076	2,253	10,109
MD	15%	4,143	959	118	3,066
PA	0%	112	0	4	108
VA	0%	3	3	0	0

# Crosswalk to State Name Examples:

Bog And Fen Wetland Complexes (MD), Mixed Forb – Graminoid Wet Meadow (PA), Central Appalachian / High Allegheny Seepage Bog (VA), High Allegheny Bogs And Fens (WV)



© Elizabeth Byers (West Virginia Division of Natural Resources)

## **Description:**

A wetland complex of forested swamps, shrub swamps, wet meadows and open marshes occurring at high elevations (2400 to 5000 feet) along the high plateau of the Allegheny Mountains. They are mostly in West Virginia, and range in size from a few hectares to about 6000 hectares. Forested swamps are dominated by red spruce, with red maple, hemlock, and yellow birch. Where calcareous bedrock influences seepage water, balsam fir and black ash are typical. Common shrubs are nannyberry, great rhododendron, alder, blueberry, bushy St. Johnswort, winterberry, and black chokeberry. Peat mosses and haircap mosses form a well-developed bryophyte layer. Bogs may occur in undisturbed portions of larger wetlands.

# **Ecological Setting and Natural Processes:**

These wetlands form where drainage is impounded in high, flat-lying basins by natural dams of resistant sandstone. They are maintained by a mix of seepage, low-energy flooding, beaver activity, and plentiful rainfall. The poorlydrained soils, typically peat-based and acidic to circumneutral, are drained by low-gradient, meandering, headwater streams. Cold air frost pockets are common.

## Similar Habitat Types:

The colder climates of high elevations, and the distinct environmental setting, drive the structure and composition of these wetlands and distinguish them from others in the region.

# **Crosswalk to State Wildlife Action Plans:**

Bog and Fen Wetland Complexes (MD), High Allegheny Bogs and Fens (WV), High Allegheny Swamp (WV)

Canaan Valley State Park | WV Canaan Valley National Wildlife Refuge | WV

#### Associated Species: Appendix lists scientific names

BIRDS: alder flycatcher, american woodcock, blackburnian warbler, black-throated green warbler, red-shouldered hawk, wilson's snipe

#### MAMMALS: snowshoe hare

PLANTS: retrorse sedge (Carex retrorsa), creeping snowberry (Gaultheria hispidula), cyperus-like sedge (Carex pseudocyperus), downy willowherb (Epilobium strictum), dwarf mistletoe (Arceuthobium pusillum), hoary sedge (Carex canescens), purple fringeless orchid (Platanthera peramoena), rough-leaved aster (Eurybia radula), twinflower (Linnaea borealis)

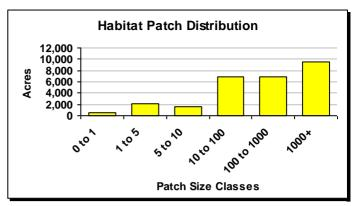
# Species of Concern (G1-G4): Appendix lists scientific names

BIRDS: american bittern

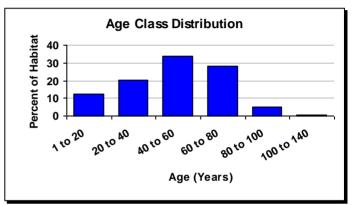
HERPTILES: bog turtle



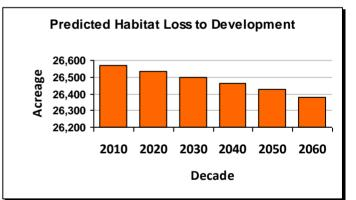
© Elizabeth Byers (West Virginia Division of Natural Resources)



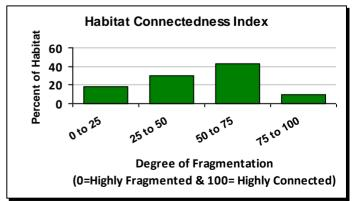
The average patch size for this habitat is 9 acres and the largest single patch is 6,345 acres. This chart shows the proportion of the habitat that is in each patch-size class.



This chart shows the average age of trees associated with this habitat based on forest Inventory data. For non-forested systems or small habitats the average age is influenced by the surroundings.



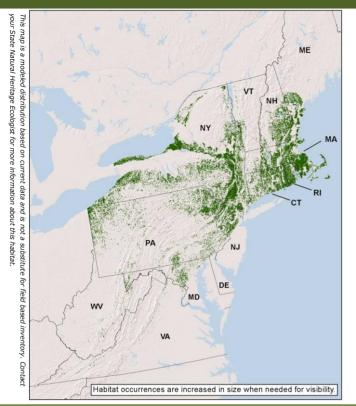
This chart shows the predicted loss of habitat over the next five decades (194 acres) if loss continues at the same rate as 1990-2000. The average rate of loss is 4 acres per year.



# North-Central Appalachian Acidic Swamp



# Macrogroup: Northern Swamp



State Distribution: CT, DC, DE, MA, MD, ME, NH, NJ, NY, PA, RI, VA, VT, WV

#### Total Habitat Acreage: 1,505,822

#### Percent Conserved: 19.1%

State	State Habitat %	State Acreage	GAP 1&2 (acres)	GAP 3 (acres)	Unsecured (acres)
NY	38%	573,190	12,114	41,979	519,097
MA	18%	272,643	13,012	62,775	196,856
PA	14%	213,320	15,593	42,685	155,042
СТ	7%	112,088	6,555	17,448	88,085
NJ	6%	86,025	18,977	6,977	60,071
NH	6%	85,981	3,020	15,884	67,078
RI	4%	67,734	6,254	13,470	48,010
ME	4%	61,849	1,027	4,633	56,189
MD	1%	15,080	424	2,666	11,991
VT	1%	10,235	149	544	9,542
VA	0%	4,111	113	498	3,500
WV	0%	3,060	22	180	2,857
DE	0%	358	6	137	215
DC	0%	147	0	0	147

#### Crosswalk to State Name Examples:

Acidic Red Maple-Ericaceous Basin Swamp (CT), Red Maple/Tussock Sedge Wooded Marsh (DE), Hemlock/Inland Atlantic White Cedar Swamp (MA), Montane - Piedmont Acidic Seepage Swamp (MD), Red Maple - Skunk Cabbage Swamp (NH), Inland Red Maple Swamp (NJ), Red Maple-Hardwood Swamp (NY), Red Maple - Mixed Shrub Palustrine Woodland (PA), Hemlock/Hardwood Swamp (RI), Central Appalachian Low-Elevation Acidic Seepage Swamp (VA), Red Maple-White Pine-Huckleberry Swamp (VT)



© Shane Gebauer (New York Natural Heritage Program

# **Description:**

A conifer or mixed conifer-hardwood swamp of poorly drained acidic substrates throughout central New England and the Central Appalachians, encompassing a broad range of basin, seepage, and stream-associated wetland communities. Hemlock is usually present and may be dominant. It is often mixed with deciduous wetland trees such as red maple or black gum. Spruce is rarely present. Basin swamps tend to be more nutrient-poor than seepage swamps; in some settings, the two occur adjacent to each other with the basin swamp vegetation surrounded by seepage swamp vegetation on its upland periphery.

## **Ecological Setting and Natural Processes:**

Occurs at low to mid elevations (generally <2000 feet) in poorly drained depressions that may be in proximity to a stream. The acidic substrate is mineral soil, often with a component of organic muck; if peat is present, it usually forms a thin layer over the mineral soil rather than a true peat substrate.

## Similar Habitat Types:

Similar to the Northern Appalachian-Acadian Conifer-Hardwood Acidic Swamp system, but with vegetation characteristic of a warmer climate. North-Central Interior and Appalachian Rich Swamps occur in the same region, but in more enriched hydrologic settings. Small patch poor fens may be embedded within larger wetland complexes of this type.

## **Crosswalk to State Wildlife Action Plans:**

Forested Inland Wetland - Red/Black Spruce Swamps (CT), Forested Swamps (MA), Upland Depression Swamps (MD), Forested wetlands - hardwood swamps (NJ), Mixed Hardwood Swamp (NY), Wetlands - Forested Wetlands and Bogs (PA), Forested Wetlands - Forested Deciduous Wetland Unspecified (RI), Wetland Habitat - Forested (VA), Softwood Swamps - Hemlock Swamp (VT)

Pachaug State Forest | CT Douglas State Forest | MA Great Swamp National Wildlife Refuge | NJ Stewart State Forest | NY Delaware State Forest | PA

#### Associated Species: Appendix lists scientific names

BIRDS: blue-headed vireo, great-crested flycatcher, green heron, green-winged teal, northern waterthrush, veery, wood duck, yellow-bellied flycatcher

MAMMALS: black bear, golden mouse, northern flying squirrel, snowshoe hare

HERPTILES: spotted turtle

INSECTS: arctic skipper, belted whiteface, boreal bluet, common sanddragon, emerald spreadwing, great blue skimmer, harlequin darner

PLANTS: bog rosemary (Andromeda polifolia), boreal bog sedge (Carex magellanica), bushy cinquefoil (Potentilla paradoxa), canada lily (Lilium canadense), common labrador tea (Ledum groenlandicum), creeping snowberry (Gaultheria hispidula), hairy hedge-nettle (Stachys pilosa), smooth gooseberry (Ribes hirtellum), swamp dock (Rumex verticillatus), sweet bayberry (Myrica gale)

#### Species of Concern (G1-G4): Appendix lists scientific names

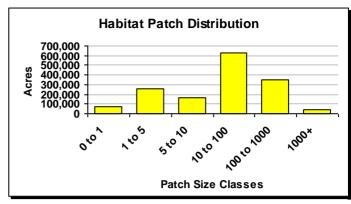
BIRDS: loggerhead shrike, olive-sided flycatcher

INSECTS: Amber-winged spreadwing, attenuated bluet, bog elfin, bog oligia, broad-lined catopyrrha, chain fern corer moth, macrochilo louisiana, northern brocade moth, white corporal

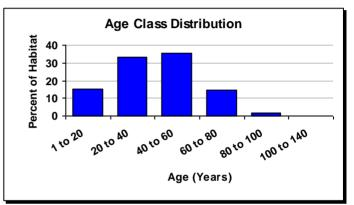
PLANTS: Collins' sedge (Carex collinsii), dwarf azalea (Rhododendron atlanticum), golden puccoon (Lithospermum caroliniense), incurved umbrella-sedge (Cyperus aristatus), many-fruit false-loosestrife (Ludwigia polycarpa), mitchell's sedge (Carex mitchelliana), tall beakrush (Rhynchospora macrostachya), tall bentgrass (Agrostis altissima)



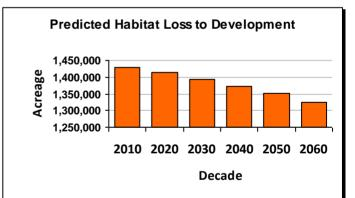
© Hal Malde



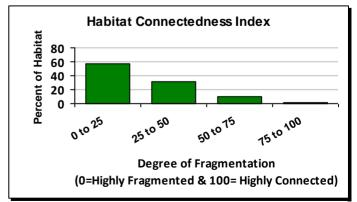
The average patch size for this habitat is 4 acres and the largest single patch is 2,811 acres. This chart shows the proportion of the habitat that is in each patch-size class.







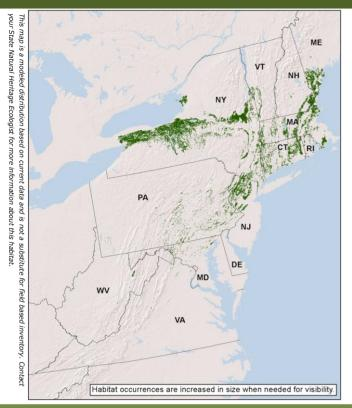
This chart shows the predicted loss of habitat over the next five decades (104,239 acres) if loss continues at the same rate as 1990-2000. The average rate of loss is 2,085 acres per year.



# **North-Central Interior and Appalachian Rich Swamp**



# Macrogroup: Northern Swamp



# State Distribution: CT, DC, DE, MA, MD, ME, NH, NJ, NY, PA, RI, VA, VT, WV

#### Total Habitat Acreage: 830,818

#### Percent Conserved: 12.0%

State	State Habitat %	State Acreage	GAP 1&2 (acres)	GAP 3 (acres)	Unsecured (acres)		
NY	57%	477,197	8,788	23,091	445,318		
MA	12%	97,085	3,219	20,942	72,924		
NJ	8%	65,853	14,570	3,360	47,923		
СТ	7%	61,367	3,321	7,547	50,499		
ME	6%	50,962	1,159	2,184	47,618		
NH	3%	28,320	1,780	4,476	22,064		
PA	3%	28,125	1,271	1,786	25,068		
VT	1%	8,935	118	649	8,167		
RI	1%	5,679	255	737	4,687		
MD	1%	4,219	298	270	3,651		
VA	0%	1,932	79	49	1,804		
WV	0%	1,096	46	45	1,006		
DE	0%	28	0	4	25		
DC	0%	19	0	0	19		

#### Crosswalk to State Name Examples:

Circumneutral Maple/Ash Basin Swamp (CT), Central Appalachian Basic Seepage Swamp (DE), Red Maple-Black Ash Swamp (MA), Montane Basic Seepage Swamp (MD), Red Maple - Black Ash Swamp (NH), Calcareous Seepage Swamp (NJ), Red Maple-Tamarack Peat Swamp (NY), Red Maple -Black Ash Palustrine Forest (PA), Red Maple/Ash Swamp (RI), Central Appalachian Basic Seepage Swamp (VA), Hardwood Swamps - Calcareous Red Maple-Tamarack Swamp (VT), Wetlands - Scrub/Shrub Swamps (PA)



© Elizabeth Thompson (Vermont Land Trust)

# **Description:**

A hardwood or occasionally mixed swamp of alkaline wetlands associated with limestone or other calcareous substrate in the southern portion of the region. Red maple and black ash are the dominant deciduous trees in most examples. Conifers may include larch, but typically not northern white cedar, which is characteristic of more northern wetlands. The canopy can be variable, as there may be shrubby or herbaceous openings within the swamp. A diverse ground cover is made up of some combination of herbs indicative of nutrient-rich conditions, ferns, and bryophytes characteristic of fens.

# **Ecological Setting and Natural Processes:**

This forested wetland occurs at low to mid elevations. They are found in poorly drained depressions or at the margins of stream valley bottoms, where higher pH and/or nutrient levels are associated with a rich flora. The substrate is primarily mineral soil, but there may be some peat development. Basin settings may still be hydrologically connected to nearby streams.

# Similar Habitat Types:

Similar to Laurentian-Acadian Alkaline Conifer-Hardwood Swamp, but with vegetation characteristic of a warmer climate. North-Central Appalachian Acidic Swamps include mixed swamps in the same part of the Northeast, but in less enriched settings, with different tree dominance and a less rich flora. Small patch rich fens may be embedded within the larger swamp complex.

## **Crosswalk to State Wildlife Action Plans:**

Forested Inland Wetland - unspecified (CT), Forested Swamps (MA), Forested Seepage Wetlands (MD), Mixed Hardwood Swamp (NY), Wetlands - Forested Wetlands and Bogs (PA), Wetlands - Scrub/Shrub Swamps (PA), Forested Wetlands - Forested Deciduous Wetland Unspecified (RI), Hardwood Swamps - Calcareous Red Maple-Tamarack Swamp (VT)

Salmon River State Forest | CT Willowdale State Forest | MA Wallkill River National Wildlife Refuge | NJ Montezuma National Wildlife Refuge | NY Canaan Valley National Wildlife Refuge | WV

#### Associated Species: Appendix lists scientific names

BIRDS: alder flycatcher, american black duck, blue-winged teal, least flycatcher, northern waterthrush, red-shouldered hawk, swamp sparrow, willow flycatcher, wood duck

MAMMALS: beaver

HERPTILES: four-toed salamander, longtail salamander, northern cricket frog, red-eyed slider, southern leopard frog, spotted salamander

INSECTS: Acadian hairstreak, bog tiger moth, frosted whiteface, Kennedy's emerald

PLANTS: big shellbark hickory (Carya laciniosa), bitternut hickory (Carya cordiformis), dwarf dogwood (Cornus canadensis), four-flower loosestrife (Lysimachia quadriflora), naked bishop's-cap (Mitella nuda), pumpkin ash (Fraxinus profunda), purple avens (Geum rivale), roundleaf goldenrod (Solidago patula), showy lady's-slipper (Cypripedium reginae), yellow sedge (Carex flava)

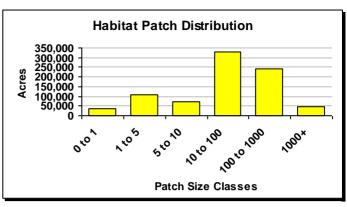
#### Species of Concern (G1-G4): Appendix lists scientific names

INSECTS: sable clubtail (Gomphus rogersii)

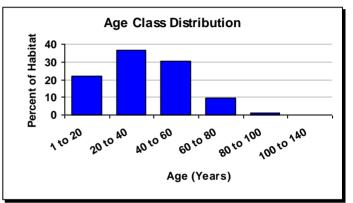
PLANTS: autumn willow (Salix serissima), Engelmann's spikerush (Eleocharis engelmannii), Hill's pondweed (Potamogeton hillii), many-headed sedge (Carex sychnocephala), prairie straw sedge (Carex suberecta), shortfruit rush (Juncus brachycarpus), spreading globeflower (Trollius laxus), weak stellate sedge (Carex seorsa)



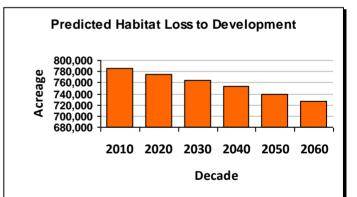
© Elizabeth Thompson (Vermont Land Trust)



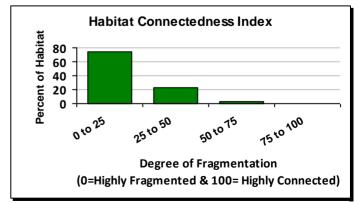
The average patch size for this habitat is 5 acres and the largest single patch is 3,380 acres. This chart shows the proportion of the habitat that is in each patch-size class.



This chart shows the average age of trees associated with this habitat based on forest Inventory data. For non-forested systems or small habitats the average age is influenced by the surroundings.



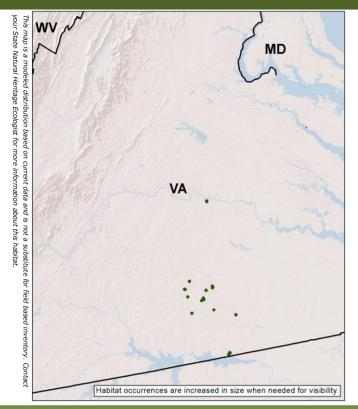
This chart shows the predicted loss of habitat over the next five decades (58,581 acres) if loss continues at the same rate as 1990-2000. The average rate of loss is 1,172 acres per year.



# **Southern Piedmont Granite Flatrock and Outcrop**



# Macrogroup: Outcrop & Summit Scrub



#### State Distribution: VA

#### Total Habitat Acreage: 83

Perc	ent Conse	<b>rved:</b> 28.0	0%		
State	State Habitat %	State Acreage	GAP 1&2 (acres)	GAP 3 (acres)	Unsecured (acres)
VA	100%	83	10	13	60

#### Crosswalk to State Name Examples: Granitic Flatrock (VA)



© Irvine Wilson (Virginia Department of Conservation & Recreation Natural Heritage Program)

## **Description:**

A sparsely vegetated smooth outcrop of massive granite and related rocks in the south central Piedmont of Virginia. The vegetation is a complex of different species and structure occupying different microhabitats present on the outcrops (thin soil mats, seasonal pools, bare rock), ranging from moss and lichens to herbs to shrubs and a few trees. Occurring most commonly near streams where erosion has left smooth rock and small gravelly depressions, in some areas these microhabitats include solution pits or depressions that retain water and form a distinctive wetland community. Examples of this small patch system are from one to a few acres

## **Ecological Setting and Natural Processes:**

Occurs on outcrops of massive granite and related rocks such as granitic gneisses and granodiorites. Elevations in Virginia range from 230'-320'. Peripheral to this region, it is probably best represented in Georgia.

#### Similar Habitat Types:

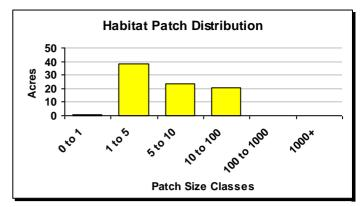
Closely related to Southern Appalachian Granitic Dome, with which it shares the distinctive structure and vegetation mat dynamics of exfoliated outcrops. Pools are more important in the flatrock system, and climatic and biogeographic differences lead to floristic differences between the two. Less soil development than Southern Piedmont Glade and Barrens.

## **Crosswalk to State Wildlife Action Plans:**

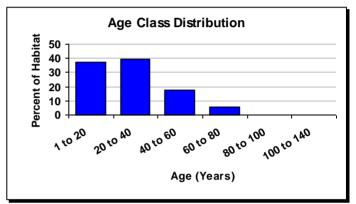
Open Vegetated Habitat - Open Vegetated (VA)

N/A

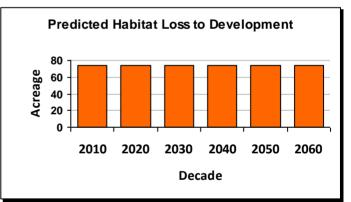
#### Associated Species: Appendix lists scientific names



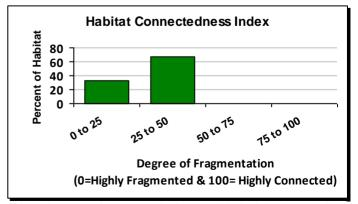
The average patch size for this habitat is 3 acres and the largest single patch is 20 acres. This chart shows the proportion of the habitat that is in each patch-size class.



This chart shows the average age of trees associated with this habitat based on forest Inventory data. For non-forested systems or small habitats the average age is influenced by the surroundings.



This chart shows the predicted loss of habitat over the next five decades ( acres) if loss continues at the same rate as 1990-2000. The average rate of loss is acres per year.



This metric measures how connected or fragmented the land directly surrounding (18 square miles) the habitat is, this the chart shows the proportion of the habitat in each connectedness class.

#### Species of Concern (G1-G4): Appendix lists scientific names

INSECTS: Selys' sundragon (Helocordulia selysii), Septima's clubtail (Gomphus septima)

PLANTS: granite-loving flatsedge (cyperus granitophilus), Small's purslane (portulaca smallii)

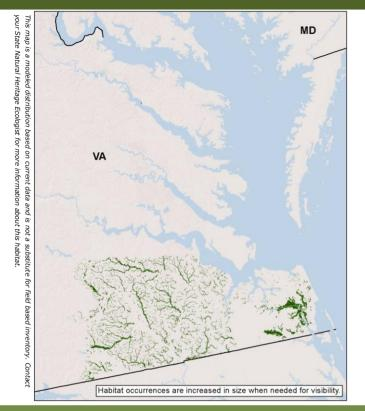


© Gary P. Fleming (Virginia Department of Conservation & Recreation Natural Heritage Program)

# Atlantic Coastal Plain Blackwater/Brownwater Stream Floodplain Forest



Macrogroup: Southern Bottomland Forest



#### State Distribution: VA

#### Total Habitat Acreage: 163,607

<b>D</b> 1	<b>^</b>	0.00/
Percent	Conserved:	6.2%

			/0		
State	State Habitat %	State Acreage	GAP 1&2 (acres)	GAP 3 (acres)	Unsecured (acres)
VA	100%	163,607	8,510	1,556	153,541

# Crosswalk to State Name Examples:

Bald Cypress - Water Tupelo Brownwater Swamp (VA)



© Gary P. Fleming (Virginia Department of Conservation & Recreation Natural Heritage Program)

## **Description:**

A complex of wetland and upland vegetation on floodplains of coastal plain streams south of the James river in southeast Virginia. These are narrow but sometimes long dendritic patches of wetland forest dominated by bald cypress and tupelo with oaks and other bottomland hardwoods found in drier areas. Small shrubby sloughs may be present, and shrub and herb layers are generally welldeveloped. Two variants are recognized. "Blackwater" floodplains originate in sandy soils; their waters are strongly stained by tannins and carry little suspended clay sediment. Depositional landforms are limited. Streams in more nutrientrich and diverse "brownwater" floodplains carry substantial amounts of silt and clay. Natural levees are often distinctly present.

#### **Ecological Setting and Natural Processes:**

Soils in blackwater systems tend to be strongly acidic; finer textured brownwater soils are generally more fertile. Flooding period is more variable than for larger rivers, ranging from short duration to semipermanent, and vegetation is more uniform and less landform-differentiated. Wind throw is the primary disturbance agent; fire less important. Often in very human-altered landscapes.

## Similar Habitat Types:

Blackwater and brownwater streams are smaller and usually slower-moving than waterways in Piedmont-Coastal Plain Large River Floodplains, and wet bottomland forests in these floodplains are more commonly dominated by bald cypress and water tupelo than in floodplain systems to the west and north.

## **Crosswalk to State Wildlife Action Plans:**

Wetland Habitat - Forested (VA)

Back Bay National Wildlife Refuge | VA Big Woods State Forest | VA Great Dismal Swamp National Wildlife Refuge | VA North Landing River Preserve | VA Piney Grove Preserve | VA

#### Associated Species: Appendix lists scientific names

BIRDS: acadian flycatcher, bald eagle, prothonotary warbler, swainson's warbler, wood duck, yellow-throated warbler

MAMMALS: rafinesque's big-eared bat

HERPTILES: canebrake rattlesnake

INSECTS: burgundy bluet, fine-lined emerald, southern sprite

PLANTS: bay-gail holly (llex coriacea), bog-buttons (Lachnocaulon anceps), hairy seedbox (Ludwigia pilosa), maidencane (Panicum hemitomon), mississippi buttercup (Ranunculus laxicaulis), miterwort (Mitreola petiolata), plukenet's cyperus (Cyperus plukenetii), ravenfoot sedge (Carex cruscorvi), shaded mudflower (Micranthemum umbrosum), smallflower throughwort (Eupatorium glaucescens), tall yellow-eyegrass (Xyris platylepis), water-purslane (Didiplis diandra), yellow pitcherplant (Sarracenia flava)

#### Species of Concern (G1-G4): Appendix lists scientific names

BIRDS: red-cockaded woodpecker

MAMMALS: dismal swamp southeastern shrew

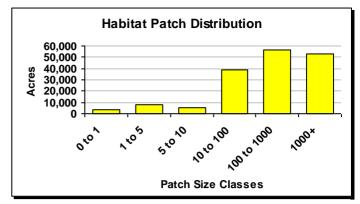
HERPTILES: dwarf waterdog, timber rattlesnake - coastal plain population

INSECTS: Chowanoke crayfish, Dukes' skipper, swamp forestfly, sweetbay silkmoth, southeastern cane borer moth

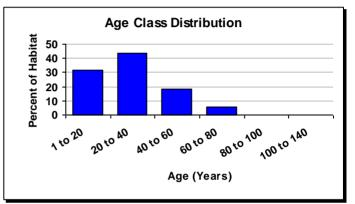
PLANTS: chapman's beakrush (Rhynchospora stenophylla), creeping blueberry (Vaccinium crassifolium), dusty zenobia (Zenobia pulverulenta), flowering pixie-moss (Pyxidanthera barbulata), giant peatmoss (Sphagnum torreyanum), hairy st. john's-wort (Hypericum setosum), longleaf wedgescale (Sphenopholis filiformis), pinebarren rush (Juncus abortivus), slender rattlesnake-root (Prenanthes autumnalis), winter quillwort (Isoetes hyemalis)




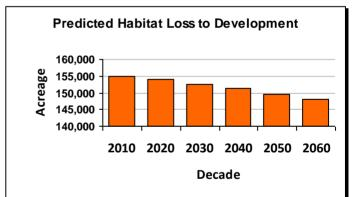
© Gary P. Fleming (Virginia Department of Conservation & Recreation Natural Heritage Program)



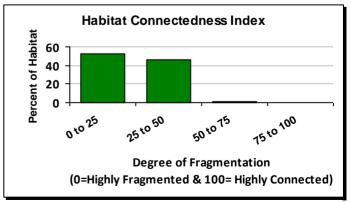
The average patch size for this habitat is 9 acres and the largest single patch is 3,841 acres. This chart shows the proportion of the habitat that is in each patch-size class.







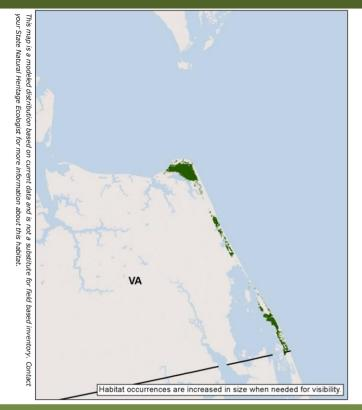
This chart shows the predicted loss of habitat over the next five decades (7,137 acres) if loss continues at the same rate as 1990-2000. The average rate of loss is 143 acres per year.



# **Central Atlantic Coastal Plain Maritime Forest**



# Macrogroup: Southern Oak-Pine



#### State Distribution: VA

## Total Habitat Acreage: 6,295

State	State Habitat %	State Acreage	GAP 1&2 (acres)	GAP 3 (acres)	Unsecured (acres)
VA	100%	6,295	525	5,059	711

Crosswalk to State Name Examples: Maritime Mixed Deciduous Forest (VA)



© Gary P. Fleming (Virginia Department of Conservation & Recreation Natural Heritage Program)

#### **Description:**

A mosaic of forests and shrublands of Atlantic Coast barrier islands and similar coastal strands, from Virginia Beach to central South Carolina. Seldom more than 2 miles from the ocean, areas are influenced by salt spray, extreme disturbance events, and the distinctive climate of the immediate coast. Salt-tolerant evergreen tree species are most common, particularly live oak, wax-myrtle, and loblolly pine. Also included are embedded freshwater depressional wetlands dominated by shrubs or small trees, such as red maple, swamp tupelo, stiff dogwood, or swamp bay. The ocean's moderation of climate may be a significant factor in the character of this system; a number of plant species extend much farther north in the maritime forests than they do even a few miles inland.

## **Ecological Setting and Natural Processes:**

This system requires some shelter from the ocean (high dunes or extensive sand flats) to develop. It may occur from the top of interior dunes to wet swales. Soils are sandy, except for mucks in the wettest swamps, and range from excessively drained to permanently saturated. The destruction of dunes by storms or slow movement of dunes may quickly or slowly destroy the environment this system needs. Fire is probably not an important disturbance.

## Similar Habitat Types:

The prominence of evergreen trees distinguished this system from Northern Atlantic Coastal Plain Maritime Forest. There is a zone where both evergreen and deciduous forests occur (from approximately Nags Head, North Carolina, to Virginia Beach, Virginia), making the geographic boundary between the two systems somewhat unclear.

## **Crosswalk to State Wildlife Action Plans:**

Forest Habitat - Coniferous Forest (VA)

Back Bay National Wildlife Refuge | VA False Cape State Park | VA First Landing State Park | VA

#### Associated Species: Appendix lists scientific names

BIRDS: boat-tailed grackle, carolina wren, eastern towhee, fish crow, fox sparrow, great crested flycatcher, northern cardinal, northern parula, ruby-crowned kinglets, solitary vireo, yellow throated warbler, yellow-rumped warblers

MAMMALS: barking tree frog

HERPTILES: chicken turtle

# Species of Concern (G1-G4): Appendix lists scientific names

BIRDS: bald eagle

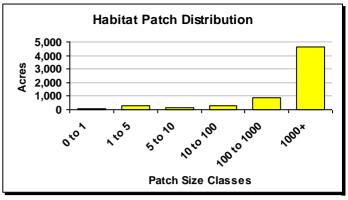
MAMMALS: Rafinesque's big-eared bat

INSECTS: a gnaphosid spider (Drassylus louisianus)

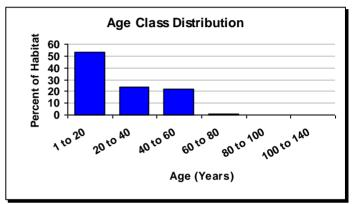
PLANTS: baldwin's spikerush (Eleocharis baldwinii), big-head rush (Juncus megacephalus), branching bur-reed (Sparganium androcladum), dixie broomspurge (Chamaesyce bombensis), Eaton's ladies'-tresses (Spiranthes eatonii), elliott's aster (Symphyotrichum elliotii), fasciculate beakrush (Rhynchospora fascicularis), fibrous bladderwort (Utricularia fibrosa), long beach seedbox (Ludwigia brevipes), long-beaked baldrush (Rhynchospora scirpoides), pineland tick-trefoil (Desmodium strictum), saltmarsh spikerush (Eleocharis halophila)



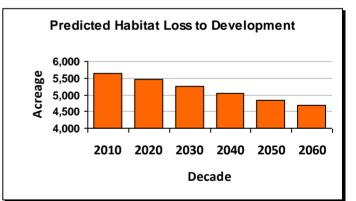
© Gary P. Fleming (Virginia Department of Conservation & Recreation Natural Heritage Program)



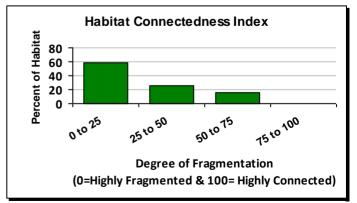
The average patch size for this habitat is 12 acres and the largest single patch is 2,447 acres. This chart shows the proportion of the habitat that is in each patch-size class.







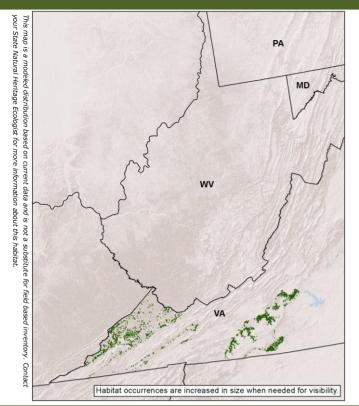
This chart shows the predicted loss of habitat over the next five decades (933 acres) if loss continues at the same rate as 1990-2000. The average rate of loss is 19 acres per year.



# **Southern Appalachian Low Elevation Pine Forest**



# Macrogroup: Southern Oak-Pine



#### State Distribution: VA, WV

#### Total Habitat Acreage: 22,261

Percent Conserved: 7.1%						
State	State Habitat %	State Acreage	GAP 1&2 (acres)	GAP 3 (acres)	Unsecured (acres)	
VA	100%	22,257	282	1,303	20,672	
WV	0%	4	0	0	4	
Croc	sowalk to	State Nar	no Evamr			

# Crosswalk to State Name Examples:

Cumberland Mountains Shortleaf Pine Woodland (VA)



© Mike Schafale (North Carolina Natural Heritage Program)

## **Description:**

An open forest or woodland of acidic substrates at low elevations in southwest Virginia. Vegetation is dominated by Virginia and shortleaf pine; occasionally with pitch pine. Hardwoods may be abundant, especially dry-site oaks such as southern red oak, chestnut oak, and scarlet oak, but also pignut hickory, red maple, and others. A heath shrub layer may be well developed. Herbs are usually sparse, though communities of this system may have been grassy when fires were more frequent. The ecological character and natural distribution of this system has been obscured over the years by human settlement, universal logging, pine beetle outbreaks, and fire suppression. Pine-dominated forests have been both created and destroyed in different places by these disturbances.

## **Ecological Setting and Natural Processes:**

Occurs on a variety of acidic bedrock types and a variety of landforms, mostly below about 2300 feet. Frequent, lowintensity fires coupled with severe fires may have been solely responsible for maintaining this system under natural conditions. Occurrences may have covered thousands of acres in the past, but most relatively intact remnants are probably small patches. Peripheral to our region, in southwestern Virginia only.

## Similar Habitat Types:

Usually intermixed with Southern Appalachian Oak Forest. Southern and Central Appalachian Cove Forest may be present in more mesic areas. Allegheny-Cumberland Dry Oak Forest and Woodland is often on ridges above. Where the range of this system overlaps with that of Southern Appalachian Montane Pine Forest and Woodland, the latter may occur at higher elevations above it.

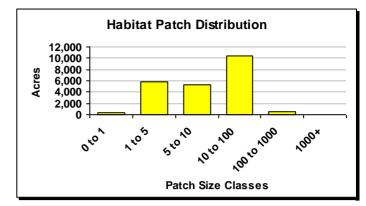
## **Crosswalk to State Wildlife Action Plans:**

Forest Habitat - Coniferous Forest (VA)

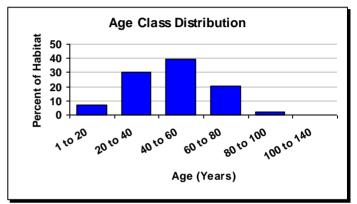
Blue Ridge Parkway National Park | VA George Washington and Jefferson National Forest | VA New River Trail State Park | VA

#### Associated Species: Appendix lists scientific names

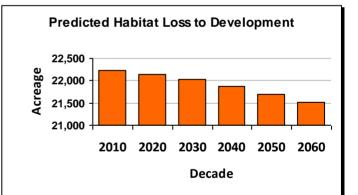
BIRDS: alder flycatcher, swainson's warbler



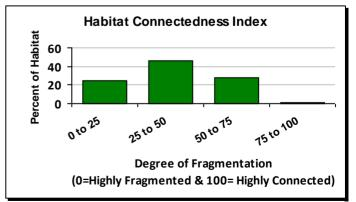
The average patch size for this habitat is 5 acres and the largest single patch is 110 acres. This chart shows the proportion of the habitat that is in each patch-size class.



This chart shows the average age of trees associated with this habitat based on forest Inventory data. For non-forested systems or small habitats the average age is influenced by the surroundings.



This chart shows the predicted loss of habitat over the next five decades (719 acres) if loss continues at the same rate as 1990-2000. The average rate of loss is 14 acres per year.



This metric measures how connected or fragmented the land directly surrounding (18 square miles) the habitat is, this the chart shows the proportion of the habitat in each connectedness class.

**Species of Concern (G1-G4):** Appendix lists scientific names PLANTS: Piratebush (Buckleya distichophylla)

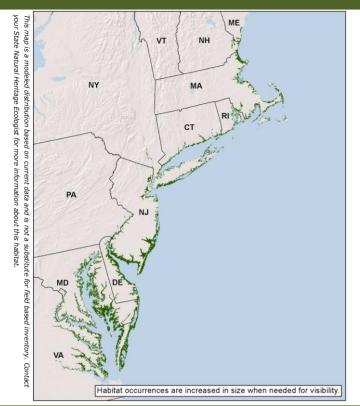


© Mike Schafale (North Carolina Natural Heritage Program)

# North Atlantic Coastal Plain Tidal Salt Marsh



# Macrogroup: Tidal Marsh



# State Distribution: CT, DC, DE, MA, MD, ME, NH, NJ, NY, PA, RI, VA

#### Total Habitat Acreage: 920,107

#### Percent Conserved: 45.2%

State	State Habitat %	State Acreage	GAP 1&2 (acres)	GAP 3 (acres)	Unsecured (acres)
MD	27%	245,840	39,574	66,003	140,264
NJ	25%	228,298	126,237	3,886	98,175
VA	22%	204,148	32,632	55,758	115,758
DE	9%	85,398	16,761	25,547	43,090
MA	7%	67,163	11,057	16,240	39,867
NY	5%	49,268	6,189	3,152	39,927
СТ	2%	18,538	2,751	4,088	11,699
RI	1%	8,583	1,213	1,116	6,254
NH	1%	7,214	601	1,155	5,458
ME	0%	3,901	1,600	82	2,219
PA	0%	1,636	516	58	1,062
DC	0%	120	0	3	117

#### Crosswalk to State Name Examples:

Salt/Brackish Intertidal Marsh (CT), North Atlantic High/Low Salt Marsh (DE), Estuarine Intertidal: Salt Marsh (MA), Tidal Mesohaline Marsh (MD), Spartina Saltmarsh (ME), Salt Marshes (NH), Salt Marsh Complex (NJ), High/Low Salt Marsh (NY), Freshwater Tidal Mixed High Marsh (PA), Salt Marsh (RI), High/Low Salt Marsh (VA), Intertidal Flat (NH)



© Kathleen Strakosch Walz (New Jersey Natural Heritage Program)

## **Description:**

A complex of tidally influenced marshes from the coastal shore on up the tidal rivers of the Northern Atlantic Coastal Plain. This habitat includes salt marsh, brackish marsh, and freshwater tidal marsh. A salt marsh profile features a low regularly flooded marsh dominated by salt marsh cordgrass; a higher irregularly flooded marsh dominated by saltmeadow cordgrass and saltgrass; low hypersaline pannes characterized by saltwort; and a salt scrub ecotone characterized by marsh elder, groundsel-tree, and switchgrass. Brackish areas support salt marsh cordgrass, giant cordgrass, narrowleaf cattail, and bulrush. Freshwater tidal areas include wild rice marshes, and forbs such as water hemp, and rosemallow.

## **Ecological Setting and Natural Processes:**

The salt/brackish/oligohaline-freshwater gradient tracks the degree to which intertidal flats are removed from the open ocean. Brackish marshes can occur along upper edges of salt marshes and along tidal rivers. Freshwater tidal marshes occur on the upper reaches of large rivers influenced by tidal flooding beyond the reach of the salt wedge. Marshes of lower salinity levels are best developed in Chesapeake and Delaware Bays.

## Similar Habitat Types:

These marshes are generally more extensive than those along the coast north of the coastal plain (Acadian Coastal Salt Marsh). They experience lunar tides, as opposed to the irregular wind-driven tides of the Atlantic Coastal Plain Embayed Region Freshwater and Brackish Marshes of southeast Virginia, and tend to be more productive than marshes there.

#### **Crosswalk to State Wildlife Action Plans:**

Tidal Wetland - Tidal Wetlands (CT), Emergent Tidal Wetlands (DC), Freshwater Tidal Forested and Scrub-Shrub Wetlands (DE), Freshwater Tidal Marshes (DE), Estuaries (MA), Tidal Marshes (MD), Estuarine Emergent Saltmarsh (ME), Salt Marshes (NH), Tidal salt marsh (NJ), Salt Marsh (NY), Wetlands - Emergent Estuarine (PA), Intertidal -Estuarine Intertidal Emergent Brackish Marsh (RI), Wetland Habitat - Emergent (VA)

Bombay Hook National Wildlife Refuge | DE Assateague Island National Seashore | MD Edwin B. Forsythe National Wildlife Refuge | NJ Fire Island National Seashore | NY Chincoteague National Wildlife Refuge | VA

#### Associated Species: Appendix lists scientific names

BIRDS: american oystercatcher, arctic tern, black skimmer, black-crowned night-heron, clapper rail, common tern, forster's tern, glossy ibis, great egret, gull-billed tern, little blue heron, marsh wren, northern harrier, osprey, royal tern, tricolored heron, willet, yellow-crowned night-heron

MAMMALS: north american least shrew

INSECTS: big bluet, Needham's skimmer, salt marsh skipper

PLANTS: american sea-blite (Suaeda calceoliformis), dwarf glasswort (Salicornia bigelovii), large marsh pink (Sabatia dodecandra), salt reedgrass (Spartina cynosuroides), saltmarsh bulrush (Schoenoplectus maritimus), saltmarsh false foxglove (Agalinis maritima), sea pink (Sabatia stellaris), seacoast angelica (Angelica lucida), seaside heliotrope (Heliotropium curassavicum)

#### Species of Concern (G1-G4): Appendix lists scientific names

BIRDS: black rail, king rail, least tern, red knot, roseate tern, saltmarsh sparrow, seaside sparrow

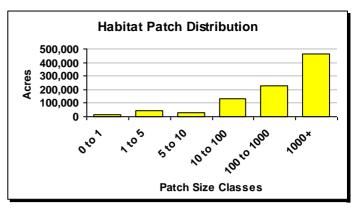
HERPTILES: diamondback terrapin, loggerhead, rainbow snake

INSECTS: checkered white, maritime sunflower borer moth, seaside goldenrod borer moth, spartina borer moth

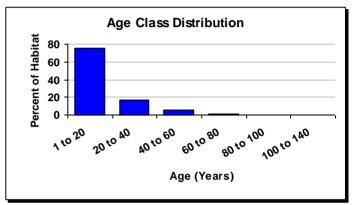
PLANTS: large salt marsh aster (Aster tenuifolius), Parker's pipewort (Eriocaulon parkeri), roland's sea-blite (Suaeda rolandii), salt marsh goosegrass (Puccinellia fasciculata), saltmarsh fleabane (Pluchea odorata), salt-marsh sedge (Carex recta), saltmarsh spikerush (Eleocharis halophila), seabeach dock (Rumex pallidus), seabeach knotweed (Polygonum glaucum), sea-chickweed (Honckenya peploides), seaside alder (Alnus maritima)



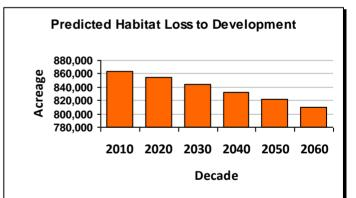
© Martin Rapp (New Jersey Natural Lands Trust)



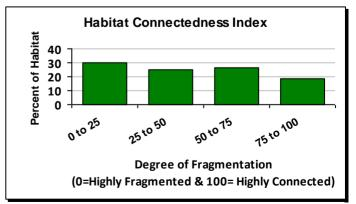
The average patch size for this habitat is 11 acres and the largest single patch is 19,464 acres. This chart shows the proportion of the habitat that is in each patchsize class.







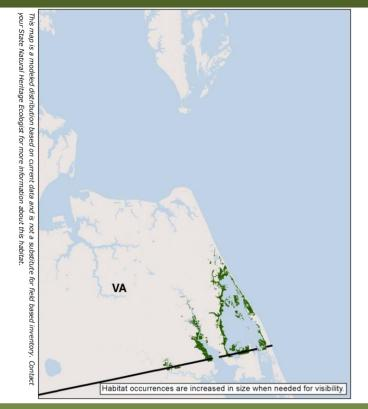
This chart shows the predicted loss of habitat over the next five decades (54,284 acres) if loss continues at the same rate as 1990-2000. The average rate of loss is 1,086 acres per year.



# Atlantic Coastal Plain Embayed Region Tidal Freshwater/Brackish Marsh

Macrogroup: Tidal Marsh





#### State Distribution: VA

#### Total Habitat Acreage: 13,051

Percent Conserved: 6	69.1%
----------------------	-------

		<b>VCU</b> . 000.	170		
State	State Habitat %	State Acreage	GAP 1&2 (acres)	GAP 3 (acres)	Unsecured (acres)
VA	100%	13,051	6,992	2,030	4,029

**Crosswalk to State Name Examples:** Oligohaline Tidal Shrub Swamp (VA)



© Gary P. Fleming (Virginia Department of Conservation & Recreation Natural Heritage Program)

## **Description:**

A emergent marsh of the embayed region of southeastern Virginia and adjacent North Carolina. The water is fresh to slightly brackish (oligohaline) over most of the tidal areas, with brackish and saltwater only near the coast and near barrier island inlets. Oligohaline marshes, predominant in the drowned creeks and inland estuary shores, typically occur as complexes dominated by large graminoids such as salt hay, bulrushes, cattails, and rushes, sometimes with species-rich associations of shorter graminoids, forbs, and floating or submerged aquatics. Brackish marshes tend to be low diversity, sometimes a single plant species, found on intertidal flats cut off from direct oceanic influence by protective barrier islands. Embedded within the matrix of marshes are smaller salt pannes.

## **Ecological Setting and Natural Processes:**

These wetlands are associated with the extensive brackish water and wind tidal flooding characteristic of the region. They are driven by irregular wind tides, with minimal lunar tidal influence. Irregular flooding, variations in salinity, fire, and sea-level rise are important drivers of ecosystem dynamics.

## Similar Habitat Types:

Most of these marshes give way to tidal swamps inland and upstream, but some occur on islands. The irregular wind tidal flooding, with periodic shallow flooding for days at a time at all times of the year, make for lower sediment transport and lower productivity, and distinguish this system from other tidal marshes in the region.

## **Crosswalk to State Wildlife Action Plans:**

Wetland Habitat - Emergent (VA)

Back Bay National Wildlife Refuge | VA False Cape State Park | VA Mackay Island National Wildlife Refuge | VA North Landing River Preserve | VA

#### Associated Species: Appendix lists scientific names

BIRDS: black skimmer, black-crowned night-heron, clapper rail, forster's tern, glossy ibis, king rail, least bittern, least tern, marsh wren, royal tern, snowy egret, tri-colored heron, yellow-crowned night-heron

PLANTS: american lipocarpha (Lipocarpha maculata), american waterwort (Elatine americana), common frog-fruit (Phyla nodiflora), creeping seedbox (Ludwigia repens), long-stalked crowfoot (Ranunculus hederaceus), low nutrush (Scleria verticillata), river bulrush (Schoenoplectus fluviatilis), rooted spikerush (Eleocharis radicans), sandpaper vervain (Verbena scabra), seaside heliotrope (Heliotropium curassavicum), tuberous grass-pink (Calopogon tuberosus), white-top fleabane (Erigeron vernus), eastern wild rice (Zizania aquatica)

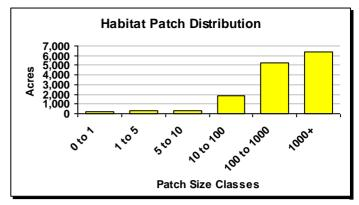
# Species of Concern (G1-G4): Appendix lists scientific names

INSECTS: Dukes' skipper

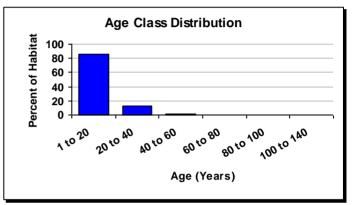
PLANTS: bog rush (Juncus elliottii), carolina lilaeopsis (Lilaeopsis carolinensis), cypress-knee sedge (Carex decomposita), elliott's aster (Symphyotrichum elliotii), wideleaved yellow-eyed grass (Xyris laxifolia var. iridifolia), winged seedbox (Ludwigia alata)



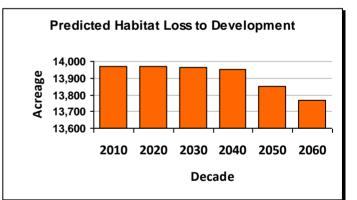
© Gary P. Fleming (Virginia Department of Conservation & Recreation Natural Heritage Program)



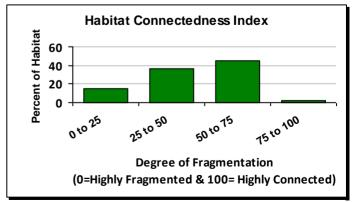
The average patch size for this habitat is 20 acres and the largest single patch is 1,916 acres. This chart shows the proportion of the habitat that is in each patch-size class.



This chart shows the average age of trees associated with this habitat based on forest Inventory data. For non-forested systems or small habitats the average age is influenced by the surroundings.



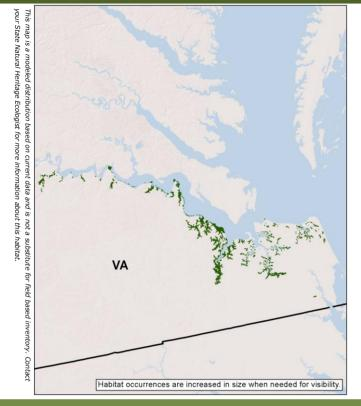
This chart shows the predicted loss of habitat over the next five decades (198 acres) if loss continues at the same rate as 1990-2000. The average rate of loss is 4 acres per year.



# North Atlantic Coastal Plain Brackish/Fresh & Oligohaline Tidal Marsh



Macrogroup: Tidal Marsh



#### State Distribution: VA

Total Habitat Acreage: 17,021									
Percent Conserved: 14.6%									
State	State Habitat %	State Acreage	GAP 1&2 (acres)	GAP 3 (acres)	Unsecured (acres)				
VA	100%	17,021	240	2,252	14,529				
Crosswalk to State Name Examples:									



© Gary P. Fleming (Virginia Department of Conservation & Recreation Natural Heritage Program)

## **Description:**

A graminoid-dominated wetland of fresh to slightly brackish zones along tidal rivers in very southeast Virginia and the southern shores of the James River. Water salinity varies from nearly fresh (oligohaline) in the drowned creeks and inland estuaries to saltier brackish water near the coast and on or near barrier island inlets. These marshes typically occur as complexes dominated by large graminoids such as salt hay, bulrushes, cattails, and rushes, sometimes with species-rich associations of shorter graminoids, forbs, and floating or submerged aquatics. Brackish marshes tend to be low diversity communities of intertidal flats cut off from direct oceanic influence by protective barrier islands.

## **Ecological Setting and Natural Processes:**

These marshes are associated with extensive brackish water and both lunar and wind tidal flooding. The tidal freshwater marshes are driven by irregular wind tides, with minimal lunar tidal influence. Irregular flooding, fire, and sealevel rise are important drivers of ecological change.

## Similar Habitat Types:

This system is mapped in extreme southeastern Virginia only, while the North Atlantic Coastal Plain Tidal Salt Marsh system is mapped from Chesapeake Bay north to southern Maine. In addition, it represents only brackish and fresh marshes; all salinity levels, salt, brackish, and oligohaline/fresh, are lumped together and mapped in the northern salt marsh system.

#### **Crosswalk to State Wildlife Action Plans:**

Chippokes Plantation State Park | VA First Landing State Park | VA Nansemond National Wildlife Refuge | VA Ragged Island Wildlife Management Area | VA

#### Associated Species: Appendix lists scientific names

BIRDS: american goldfinch, common yellowthroat, least bittern, marsh wren, red-winged blackbird, song sparrow, swamp sparrow, virginia rail, willow flycatcher, yellow warbler

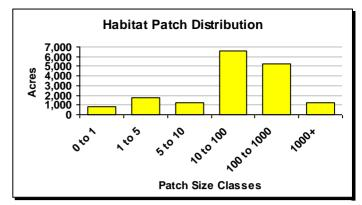
MAMMALS: big brown bat, eastern pipistrelle, little brown myotis, northern long-eared bat, red bat, silver-haired bat

PLANTS: Sandpaper Vervain (Verbena scabra)

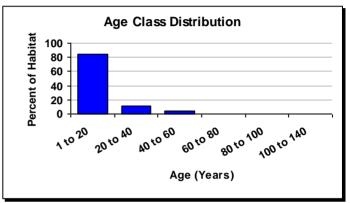
**Species of Concern (G1-G4):** Appendix lists scientific names INSECTS: rare skipper



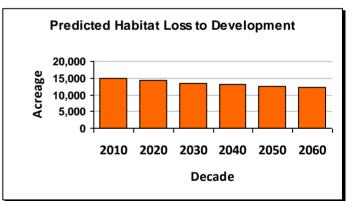
© Gary P. Fleming (Virginia Department of Conservation & Recreation Natural Heritage Program)



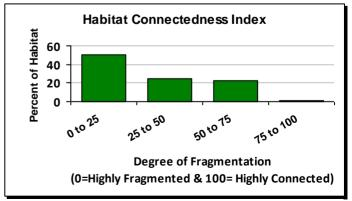
The average patch size for this habitat is 5 acres and the largest single patch is 1,237 acres. This chart shows the proportion of the habitat that is in each patch-size class.



This chart shows the average age of trees associated with this habitat based on forest Inventory data. For non-forested systems or small habitats the average age is influenced by the surroundings.



This chart shows the predicted loss of habitat over the next five decades (2,700 acres) if loss continues at the same rate as 1990-2000. The average rate of loss is 54 acres per year.



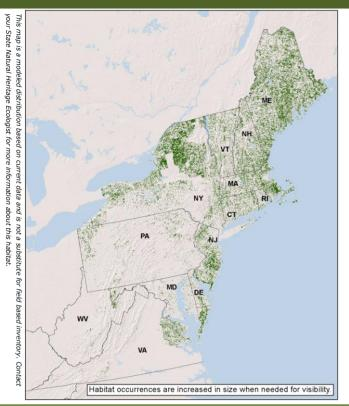
This metric measures how connected or fragmented the land directly surrounding (18 square miles) the habitat is, this the chart shows the proportion of the habitat in each connectedness class.

North Atlantic Coastal Plain Brackish/Fresh & Oligohaline Tidal Marsh

# Laurentian-Acadian Wet Meadow-Shrub Swamp



# Macrogroup: Wet Meadow / Shrub Marsh



State Distribution: CT, DE, MA, MD, ME, NH, NJ, NY, PA, RI, VA, VT, WV

# Total Habitat Acreage: 990,077

## Percent Conserved: 25.5%

State	State Habitat %	State Acreage	GAP 1&2 (acres)	GAP 3 (acres)	Unsecured (acres)			
ME	30%	297,075	11,928	39,478	245,668			
NY	30%	293,979	59,329	38,332	196,318			
MA	8%	76,718	4,358	17,980	54,380			
NJ	7%	68,351	16,148	9,221	42,983			
NH	6%	59,721	3,582	12,416	43,723			
VT	4%	42,135	989	5,797	35,350			
VA	4%	40,237	574	2,543	37,121			
PA	4%	39,797	2,410	4,691	32,696			
MD	3%	29,043	1,395	10,655	16,993			
СТ	2%	23,347	1,741	3,387	18,219			
DE	1%	11,617	1,182	2,441	7,994			
RI	1%	5,130	497	1,390	3,244			
WV	0%	2,928	29	320	2,579			

# Crosswalk to State Name Examples:

Shrub Inland Wetland - Shrub Thickets (CT), Eastern Tussock Sedge Meadow (DE), Shrub Swamp (MA), Shrub Swamp (MD), Mixed Graminoid - Shrub Marsh (ME), Mixed Tall Graminoid -Scrub-Shrub Marsh (NH), Streamside/Lakeside Shrub Swamp (NJ), Sedge Meadow/Shrub Swamp (NY), Tussock Sedge Marsh (PA), Shrub Swamp (RI), Ridge And Valley Calcareous Spring Marsh (VA), Sedge Meadow (VT)



© Maine Natural Areas Program

# **Description:**

A shrub-dominated swamp or wet meadow on mineral soils characteristic of the glaciated Northeast and scattered areas southward. Examples often occur in association with lakes and ponds or streams, and can be small and solitary pockets or, more often, part of a larger wetland complex. The habitat can have a patchwork of shrub and herb dominance. Typical species include willow, red-osier dogwood, alder, buttonbush, meadowsweet, bluejoint grass, tall sedges, and rushes. Trees are generally absent or thinly scattered.

# **Ecological Setting and Natural Processes:**

Shrub swamps and wet meadows are associated with lakes and ponds and along headwater and larger streams where the water level does not fluctuate greatly. They are commonly flooded for part of the growing season but generally do not have standing water throughout the season. This is a dynamic system that may return to marsh in beaverimpounded areas or succeed to wooded swamp with sediment accumulation or water subsidence.

# Similar Habitat Types:

Most often occurs with Laurentian-Acadian Freshwater Marsh, acidic or circumneutral forested swamps, peatlands, and floodplain vegetation in large, diverse complexes.

# Crosswalk to State Wildlife Action Plans:

Shrub Inland Wetland - Shrub Thickets (CT), Marshes and Wet Meadows - Wet Meadow (MA), Emergent Marsh and Wet Meadows (ME), Marsh and Shrub Wetlands (NH), Forested wetlands - scrub-shrub (NJ), Wet Meadow/Shrub Swamp (NY), Wetlands - Scrub/Shrub Swamps (PA), Emergent Wetlands - Emergent Marsh Shallow/ Wet Meadow (RI), Marshes and Sedge Meadows - Sedge Meadow (VT)

Redden State Forest | DE Chesapeake Forest Lands | MD Wharton State Forest | NJ Debar Mountain Wild Forest | NY Canaan Valley National Wildlife Refuge | WV

#### Associated Species: Appendix lists scientific names

BIRDS: alder flycatcher, american woodcock, common yellowthroat, least bittern, nashville warbler, northern waterthrush, ruddy duck, sedge wren, swamp sparrow, tennessee warbler, veery, wilson's warbler, wilson's snipe, yellow warbler

MAMMALS: eastern cottontail, meadow jumping mouse, new england cottontail, northern bog lemming, northern short-tailed shrew, raccoon, smoky shrew, snowshoe hare, southern bog lemming, star-nosed mole, virginia possum, water shrew

HERPTILES: blue-spotted salamander, northern leopard frog, ribbon snake, spotted turtle

PLANTS: northern adder's-tongue (Ophioglossum pusillum), auricled twayblade (Listera auriculata), greater marsh-bellflower (Campanula uliginosa), swamp birch (Betula pumila), swamp lousewort (Pedicularis lanceolata)

#### Species of Concern (G1-G4): Appendix lists scientific names

BIRDS: american bittern, black tern, rusty blackbird, three-toed woodpecker

#### MAMMALS: southern bog lemming

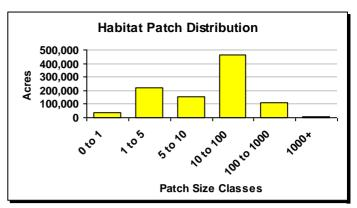
HERPTILES: Blanding's turtle, bog turtle, jefferson salamander, pine barrens treefrog, wood turtle

INSECTS: Clayton's copper butterfly, comet darner, don skipper, ebony boghaunter, elderberry long-horned beetle, helicta satyr, incurvate emerald, mottled darner, mulberry wing, tomah mayfly

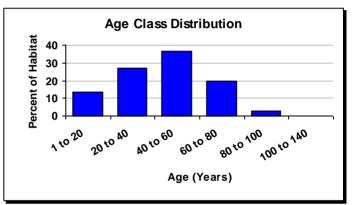
PLANTS: bead pinweed (Lechea pulchella), branching bur-reed (Sparganium androcladum), Long's bulrush (Scirpus longii), Ogden's pondweed (Potamogeton ogdenii), Pursh's goldenrod (Solidago uliginosa), stout smartweed (Polygonum robustius), Walter's paspalum (Paspalum dissectum)



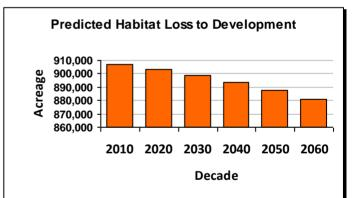
© Maine Natural Areas Program



The average patch size for this habitat is 4 acres and the largest single patch is 1,460 acres. This chart shows the proportion of the habitat that is in each patch-size class.







This chart shows the predicted loss of habitat over the next five decades (26,569 acres) if loss continues at the same rate as 1990-2000. The average rate of loss is 531 acres per year.

