Upper West Gulf Coastal Plain Ecoregional Plan



June 2002 Final Implementation Draft

Prepared by Dave Gosse, Russell McDowell, Rob Evans and the UWGCP Technical and Planning Teams



Table of Contents

LIST OF APPENDICES	III
EXECUTIVE SUMMARY	1
INTRODUCTION	3
OVERVIEW AND GENERAL DESCRIPTION OF THE UPPER WEST GULF COASTAL PLAIN	5
PHYSIOGRAPHIC AND GEOLOGIC FEATURES.	5
SETTLEMENT USE HISTORY AND CURRENT HUMAN INTERACTION/DEMOGRAPHICS	6
SYSTEMS	8
TERRESTRIAL SYSTEMS	
CONSERVATION GOALS AND ROLLOUT DATA	16
ROLLOUT INFORMATION	16
STRESSES AND SOURCES OF STRESS IN THE UWGCP	20
PRIORITIZING SITES	21
ECOREGIONAL PLAN IMPLEMENTATION	23
Multi-Site Strategies	
FORESTRY	
AGRICULTUREFIRE	
ROADS AND R-O-WS/ROAD CONSTRUCTION	
Dams/Reservoirs	
RESIDENTIAL/COMMERCIAL DEVELOPMENT	
INVASIVE SPECIES	
Data Gaps	32
MULTI-SITE STRATEGIES REFERENCE AND COMPARISON TABLE	34
ECOREGIONAL BOUNDARY AND MANAGEMENT DECISIONS	42
CONSERVATION GOALS: METHODOLOGY ISSUES	43
LIST OF REFERENCES	45

This iteration of the Upper West Gulf Coastal Plain Ecoregional Plan is published as the final draft implementation version. This version incorporates the results of peer review of previous draft and results of the UWGCP Implementation meeting in March, 2002. All information contained in this draft should be considered Business Confidential.



Acknowledgements

Like any other ecoregional plan, the UWGCP plan production has been a group effort. Critical to the completion of this iteration was not only team member's expertise, but their energy, enthusiasm, and proactive approach to ecoregional conservation management efforts. Many team members devoted large amounts of their time and resources to completing this plan; though Russell McDowell, Lance Peacock, Rob Evans, and Doug Zollner stand out in this category—without their efforts the plan would still be conceptual.

Thanks to Russell for expert data management, including countless hours of manipulation and proto-EO record creation. Thanks to Bob Doran, Mark Gallyoun, Steve Gilbert, and Mark Swan for data management, data hounding, and support. The ecoregional planning and data management experience of Amalie Couvillion, Renee Mullen, and Kim Wheaton was indispensable for sounding boards and direction. Thanks to Cindy Osborne, Ian Butler, Jill Kelly, and Debbie Benesh for their Heritage support. Thanks to Charles Becker, who sponsored the DoD Legacy version of this plan.

Thanks to Rob, Lance, Russell, Amalie, and Dan Weber for their work on the Core Team. Thanks to Rob Evans, Tom Foti, Latimore Smith, Rick Turner and Doug Zollner for their tireless efforts, great zeal, and support on the terrestrial community ecology team. Thanks to Rick Turner also for providing a well-written plan for the Lower West Gulf Coastal Plain with which to coordinate conservation efforts. Thanks to Tom Foti for ecoregional support and ecological expertise. Thanks to Rob Evans for ecological community support, endless explanations (or persuasions), and for writing the terrestrial ecological community section of this plan.

Thanks to Troy Ettel, John Harris, Bill Holiman, Rich Martin, Steve Shively, Caryn Vaughn, and Paul Wagner (wherever he is), for their hard work on the zoology and aquatics teams; to Bill Carr, Tom Foti, Latimore Smith, Theo Whitsel, and Doug Zollner on the botany team; and to Carl Frentiss. Rickey Maxey, Jim Neal (USFWS), and Craig Rudolf for their additional technical assistance and threats analyses. Finally thanks to David Certain, Jonathan Dearbone, Nancy Delamar, Stephen Forsythe, Joe Fox, Mike Fuhr, Keith Ouchley, Robert Potts, Diane Schenke, Scott Simon, Jim Sulentich, and Dan Weber on the implementation team for taking the plan to the next step.

Apologies to whomever I am forgetting, but your help was great! Finally thanks to the Arkansas, Louisiana and Texas Field Offices for their hospitality displayed at our many meetings.



List of Appendices

Appendix 1: Rollout Reports

Appendix 2: Maps

Appendix 3: Methodology and Data Management Plan

Appendix 4: Data Gaps

Appendix 5: Species target and goal lists Appendix 6: Ranking System Explanation Appendix 7: Partnerships and Contacts

Appendix 8: Target Management Crossover Opportunities with Other Ecoregions

Appendix 9: Target Additions for Next Iteration

Appendix 10: UWGCP Technical Teams, Budget, and Timeline

Appendix 11: List of Implementation Reference Material

Appendix 12: Explanation of Occurrences not Selected as Targets



UWGCP Ecoregional Plan

UWGCP Ecoregional Management Plan

Executive Summary

In 1996 The Nature Conservancy developed an ecoregional approach to conservation, outlined in *Conservation by Design: A Framework for Mission Success*, stating that biodiversity conservation requires working at larger scales and along ecological instead of geopolitical lines. Ecoregions, large units of land and water delineated by characteristic biotic and abiotic factors, provide a better geographic basis than states for organizing our conservation priorities and actions. Strategic planning on an ecoregional scale encourages review of many species and ecological communities at once, providing a structure for capturing genetic and ecological variability within species or communities.

The major products of an ecoregional plan include: 1) identification of a portfolio of sites that, if protected, collectively conserve the biodiversity of the ecoregion, 2) an implementation strategy to protect the sites, including strategies and conservation partners, and 3) identification of data gaps to improve the quality of future conservation decision-making and ensure ecoregional plan updates capture relevant and useful data. A critical element of the conservation portfolio sites is the data captured through the plan, which not only provides a science-based foundation for ecoregional planning but also provides a starting point for site conservation planning in the implementation phase.

The Upper West Gulf Coastal Plain (UWGCP) is an area of approximately 26,250,000 acres or 40,970 square miles, covering parts of Arkansas, Louisiana, Oklahoma, and Texas. The ecoregion extends south approximately from Little Rock, Arkansas to south of Shreveport, Louisiana, southwest to Houston and northwest to outside the Dallas/Fort Worth area. Physiographically the UWGCP is bordered by the Lower West Gulf Coast Plain to the south, the Gulf Coast Prairies and Marshes to the southeast, the Crosstimbers and Southern Tallgrass Prairie to the West, the Ouachita Mountains to the north, and the Mississippi River Alluvial Plain to the East. The delineation between the Lower West Gulf Coastal Plain and the UWGCP is the northern limit of the natural range of longleaf pine.

Terrestrial systems in the UWGCP include both mesic bottomland and upland dry-mesic and hydric areas. Bottomlands are dominated by hardwood communities, primarily oak species, and more deeply flooded areas frequently have cypress and cypress-tupelo swamp vegetation. Upland areas have shortleaf and loblolly pines, mixed pine-hardwood communities, glades, and woodlands. Prairies occur on blackland sites, depending on fire history and soil depth. Barrens and woodlands occur on saline soil flats. Ancient volcanic intrusions form bauxite deposits that are home to globally rare and endemic nepheline syenite communities. Aquatic systems are low-slope, medium- to high-order streams and riverine systems. Streams are sheet-, surface- and groundwater fed. Slower, larger rivers that originate in other ecoregions flow through the UWGCP and are home to diverse mussel and fish communities. Rivers are the predominant aquatic system in the UWGCP, and contain a diverse assembly of mussels and fish. Substrates range from gravel, sand-gravel, to mud and silt. Natural lakes are few, and are remnants of river reaches; the most prominent is Caddo Lake on the Texas/Louisiana border. It is the remnant of a



pre-settlement "Great Raft," an expansive natural logiam on the Red River that created a series of wetlands and lake areas that covered thousands of acres.

The UWGCP is home to 15 endemic species and 59 species with limited ranges. Six federally listed endangered species and two listed threatened species occur in the ecoregion. Many of the endemic species are crayfishes and mussels. There are 13 terrestrial community groups endemic to the ecoregion, and several endemic community associations.

Fire is the most pervasive natural terrestrial process in the UWGCP. Almost all terrestrial communities in the ecoregion benefit from seasonal burning; many plant species require burning to germinate. Fire also helps prevent invasive species from overrunning endemic natural areas. Wind action is another major natural process in the ecoregion. Tornadoes are frequent and high winds are regular occurrences. Seasonal and ephemeral flooding is similarly a common natural aquatic process for river systems in the UWGCP.

Though the UWGCP is 51% forested, most of that area is under commercial management. Additional uses include grazing and agriculture. Habitat fragmentation caused by urban growth and suburban sprawl occur throughout the region. Following the national trend, urban and suburban land uses are increasing though not as intensely as in other ecoregions (US Dept of Census, 2000).

In this iteration of the ecoregional plan, the portfolio conservation areas cover a total of 4,193,851 acres, or 16% of the ecoregion. Currently 1,697,294 acres or 40% of those portfolio conservation areas are being managed for biodiversity. Of the portfolio conservation areas that are managed for biodiversity, 1,447,496 acres or 85 % are federally owned; 234,095 acres or 14% are state or locally owned; and 15,704 acres or 1% are privately owned.

Terrestrial ecosystems in the UWGCP are stressed by habitat destruction or conversion, habitat fragmentation, and alteration of natural fire regimes. These stresses have improper forestry practices, development, conversion and agriculture, and fire suppression as their source. Aquatic systems are stressed by incompatible land use practices leading to sedimentation and runoff, and nonpoint source pollution. Fragmentation and loss most often occurs in the form of conversion. Conversion includes grazing and agriculture. Habitat alteration and incompatible land use include incompatible agricultural and commercial use as well as development. Invasive species include exotics such as lespedeza, cedars, and kudzu, and invasive fire-intolerant species in fire-suppressed landscapes.

The portfolio conservation areas depicted in this iteration of the UWGCP ecoregional plan are intended as a prioritization management tool for conservation action and resources. This plan also contains the supporting data for each portfolio conservation area, as well as an ecoregional management strategy applicable to the portfolio management areas. Portfolio management action areas are prioritized by biodiversity, threats, complementarity, and leverage. Results and data from this ecoregional planning process should be used to create working site conservation plans as part of the initial implementation phase of the plan.



Introduction

The mission of The Nature Conservancy is to preserve the plants, animals, and natural communities that represent the diversity of life on Earth by protecting the lands and waters they need to survive (TNC, 2001). The Nature Conservancy has worked to fulfill this mission for over 50 years through land acquisition and management, creating partnerships and involving stakeholders and communities in the conservation process. As the threats to biodiversity and their corresponding immediacy increase, TNC has been growing and changing to better fulfill its mission; one key change has been the movement from opportunistic towards strategic conservation management. Strategic conservation is represented here in the ecoregional plan. *Conservation by Design* (TNC, 1996) defined the framework on which this ecoregional plan is based by planning for biodiversity at the landscape scale. Ecoregional plans are aligned with the mission of The Nature Conservancy.

An ecoregion is generally defined as relatively large areas containing geographically distinct assemblages of natural communities, where communities share a large majority of their species, dynamics, and environmental conditions, and the communities also function together as a conservation unit at large scales (Ricketts, et al. 1999). TNC based initial ecoregion design on the efforts of the US forest Service (Bailey, 1995) and further refined to sub-ecoregions (Keys, et al., 1995). The Upper West Gulf Coastal Plain (UWGCP) ecoregion boundary is based on Bailey, though the need to modify some boundaries became apparent during the planning process.

Ecoregional plans endeavor to set the groundwork for regional, state, local, and community based conservation through strategic, long-term priorities and strategies. An ecoregional plan should

- Prioritize TNC resources and management action
- Provide a scientific basis for community based conservation action by delineating geographic areas that should be managed for conservation and biodiversity,
- Provide a general conservation strategy for those sites.
- Clearly illustrate data gaps discovered during the planning and implementation process, and provide a roadmap for reconciling those gaps.

A complete ecoregional plan contains not only the sites, but tools for the conservation planners and implementers:

- Data to support those sites and priorities,
- Strategy to implement the plan,
- A mechanism to review, update and measure the success of a plan.

The portfolio conservation areas, supporting data, and the applicable management and conservation strategies are based on the best available science, and therefore provide a roadmap for the best use of TNC and partner resources. An ecoregional plan is also useful as a data bank and data gap analysis. As such, it is a living document that requires review and updates as necessary.



Note that while the goal of an ecoregional planning effort is to delineate the minimum or priority area necessary to conserve an ecoregion's biodiversity, different portfolio sites represent different goals and not all sites represent functional landscapes. Plan users should carefully review each site description and strategy to ensure plan success (Appendix 1).

Within ecoregions, portfolio conservation areas are designed to conserve biodiversity by managing viable native community, zoology and botany targets identified during the planning process. Protection of high quality sites that conserve multiple, unprotected or nontarget occurrences are preferred conservation strategies. To best fulfill the conservation goals of the plan, implementers need to restore and maintain ecosystem patterns and processes that species and communities need to survive (Turner, 2000).

This document represents the initial ecoregional conservation planning effort for the Upper West Gulf Coastal Plain. The plan will provide a portfolio of conservation areas, including priority or action areas, the data compiled and created during this planning effort, methodology, the data gaps identified, and a strategies for plan implementation. It is hoped that conservation planners, site-based conservation staff, and TNC partners use this plan to effectively manage the biodiversity of the ecoregion. Successful use, however, will require a commitment of cooperation, resources and time, as well as the sharing of responsibility and effort.



Overview and General Description of The Upper West Gulf Coastal Plain

The Upper West Gulf Coastal Plain ecoregion is approximately 26,500,000 acres or 41,400 square miles and encompasses parts of four states, Arkansas, Oklahoma, Texas, and Louisiana. The UWGCP extends south approximately from Little Rock, Arkansas to Shreveport, Louisiana, southwest to Houston and Northwest to outside the Dallas/Fort Worth area. Physiographically it is bordered by the Lower West Gulf Coast Plain to the south, the Gulf Coast Prairies and Marshes to the southeast, the Crosstimbers and Southern Tallgrass Prairie to the West, the Ouachita Mountains to the north, and the Mississippi River Alluvial Plain to the East. The delineation between the Lower West Gulf Coastal Plain and the UWGCP is the northern limit of the longleaf pine terrestrial community.

Physiographic and Geologic Features

Following is a general description of the physiographic and geologic features of the UWGCP. More detail on the physiographic and geologic features of each portfolio conservation area will be discussed at the site conservation level of planning.

The Upper West Gulf Coastal Plain is composed largely of clays, sands, marl, gravels, bedded gravels and clays, and marine sediments associated with the Cretaceous period, approximately 50 million years ago (Shepherd, 1984). Recent geologic formations include Quaternary age Pleistocene deposits and Holocene alluvial deposits (McInnis, 1995). Further south in the gulf coastal plain, Cretaceous deposits are overlain with Tertiary Pliocene and Claiborne Eocene deposits (Bernard & LeBlanc, 1965).

This late Cretaceous marine geology in the Upper West Gulf Coastal Plain is represented by the Trinity Group, Goodland Limestone, Kiamichi, Woodbine, Tokio, Brownstown, Ozan, Annona, Saratoga Chalk, and Nacatoch sand formations. Marginally marine depositional groups from the Tertiary period include the Midway and the Jackson group. Non-marine sands, silty sands, clays, gravels, and quartzite and lignite deposits from the tertiary period are represented in the Wilson and Claiborne, groups. (Bernard & LeBlanc, 1965).

Marine, marginally marine, and nonmarine deposits are found throughout the ecoregion in Arkansas, Louisiana, Oklahoma, and Texas (McFarland, 1998). Sands underlie large parts of the UWGCP, and alkaline Lafe soils are present as well (Shepherd, 1984). There are some igneous intrusions in the ecoregion as evidenced by the bauxite and nepheline syenite formations in south central Arkansas (McFarland, 1998).

The UWGCP is bordered by the Mississippi River Alluvial Plain to the east, the Ouachita Mountains to the North, the Crosstimbers and Southern Prairies to the West, and the Lower West Gulf Coastal Plain to the south. The division between the lower and upper west gulf coastal plains is the northern extent of the Southern Longleaf Pine community.



Topography ranges generally from flat to rolling hills, with occasional ravines and erosional bluffs. Elevation ranges from 850 to less than 10 feet above sea level. A series of depositional plains make up the ecoregion; the Willis plain is the highest, to 200 feet, then the Bentley from 200 –100, the Montgomery from 125 to 70, and the Beaumont from 100 to 10 feet above sea level. Most of the UWGCP lies between 150-300 feet above sea level (Bernard & LeBlanc, 1965).

The UWGCP has microtopographic natural hillocks or "pimple mounds," approximately 3 feet high and 50 feet in diameter, and are most evident in Wrightsville soils. They are found on Tertiary and Quaternary deposits in Louisiana, Arkansas, Texas, Missouri, and Kansas, but have not been reported east of the Mississippi River. The pimple mounds support islands of upland vegetation on otherwise wetland forests or savannas. No single theory significantly explains the origin of these mounds (Bernard & LeBlanc, 1965).

All Quaternary gulf coastal plains are depositional. Each progressively older Pleistocene coastal plain passes under the deposits forming the next younger plain; each successively younger plain slopes seaward at progressively smaller rates, varying in different areas along the coast because of different initial depositional slopes and differential coastal warping (Bernard & LeBlanc, 1965).

Settlement Use History and Current Human Interaction/Demographics

It is believed that nomadic hunter-gatherers first occupied the Upper West Gulf Coastal Plain at the end of the last glacial advance, approximately 14,000 to 10,000 years ago. Approximately 2,500 years ago Native Americans began to transition from a gathering to an agricultural lifestyle (Peter, et. al., 1990). European visitors to the Upper West Gulf Coastal Plain in the early 1800s reported Native Americans were engaged in limited farming, as well as hunting and gathering. It is believed that the Caddo tribe augmented the natural fire process in the ecoregion to clear areas, enhance crops, and flush game. Though there was a European presence in the area since the 17th century, the 1820s are considered the real beginning of settlement in the ecoregion (Shepherd, 1984).

Most Native Americans were relocated from the Upper West Gulf Coastal Plain by the 1840s. Relocation coincided with increasing western settlement aided by Federal land grant programs (McInnis, 1995). Agriculture became one of the primary land uses in the UWGCP with the rise of several large plantations in the 30 years before the civil war, with cotton and corn the dominant crops (Peter, et. al., 1990). The civil war curbed large-scale agricultural development. After the civil war property was sold off in smaller tracts so that by 1900 numerous smaller farms and tenants occupied the area. Cattle grazing also became popular in the ecoregion after the civil war (McInnis, 1995).

Cotton farming grew as more lands were cleared from timber harvesting, to the point were cotton farming was attempted in nearly every terrestrial system in the ecoregion. Many of the smaller farms that were abandoned during the Great Depression in the 1920s and 1930s were purchased



by the Federal Government and became elements of Kisatchie, Davy Crockett, and Sabine National Forests (Turner, 2001).

Timber production has been the other primary land use in the ecoregion. Railroad construction through the UWGCP in the early 1800 facilitated traffic and development into the ecoregion, expanding timber and agriculture markets. Lumber mills followed rail lines into the ecoregion. The timber industry reached its peak in the UWGCP in the 1880s, and by the 1920s most of the ecoregion had been logged and cut over at least once. By 1925 almost all virgin pine had been cut over. After a decrease in large-scale timber harvesting, the timber industry moved to managed plantation harvesting. Timber harvesting for both sawmill and pulpwood continues to be a major land use in the Upper West Gulf Coastal Plain.

Mineral extraction in the UWGCP began in the late 1800s and included coal, lignite, clays, sand, gravel and metals. Many of these resources continue to be extracted from the ecoregion. Oil and gas extraction began in the 1920s following the decrease of timber production (McInnis, 1995). The Nepheline Syenite formations in the northern part of the ecoregion were mined extensively beginning in the 1930s for bauxite for the aluminum industry. In addition to creating a huge demand for aluminum, World War II was also responsible for the number of munitions plants, depots and military bases in the ecoregion (Shepherd, 1984). As munitions plants and depots were constructed in remote areas with plenty of surrounding land, they provide excellent conservation opportunities owing to their scale and use patterns.

Natural resource-based industries in the Upper West Gulf Coastal Plain have expanded this century to include recreation and tourism, though much of the local economy is still based on forestry, agriculture, and traditional resource extraction. Suburban sprawl and development of natural lands continues to increase (Shepherd, 1984; U.S. Dept. Census, 1998).

Generally land use in the UWGCP has resulted in disturbance of various types and levels throughout the ecoregion. Many areas of biodiversity have experienced some kind of past disturbance including clearing for timber, agriculture, grazing, or mineral extraction. However, some of these areas have been or are in the process of being returned to a level of pre-settlement state. Following the first round of timber extraction, many cleared areas were converted to pasture or cotton fields. Cleared areas that have failed to grow cotton may have been abandoned to return to a wooded state, and areas that were clearcut for the first time in the 1920s or 1930s are now showing older-growth forest; similarly, areas that have proven unsuccessful at hosting commercial forest are being restored to their natural state. Unfortunately suppression of the natural fire regime has resulted in stressed or ecologically incomplete landscapes (Foti and Zollner, pers. comm, 2001).

Climatology

The climate of the UWGCP is considered transitional, between subtropical humid areas of the south and gulf, and the continental climates of the great plains and midwest. Generally south or southwesterly winds contribute to hot, humid summers and mild winters. Spring and fall are usually mild. Winter temperatures average In the winter temperatures range from an average of $50^{\circ} - 63^{\circ}$ F in the afternoons and $39^{\circ} - 50^{\circ}$ F in the early mornings; there are approximately 30 - 40 days of freezing temperatures in the winter. In warmer months the temperature varies less,



with afternoon temperatures averaging between $85^{\circ} - 95^{\circ}$ F and morning temperatures averaging $68^{\circ} - 75^{\circ}$ F (NOAA, 2001a).

Precipitation occurs throughout the year, though most rainfall occurs in the spring and fall. Thunderstorms and extreme weather can occur throughout the year, though they are more prevalent in the spring and fall in the northern part of the ecoregion, and in the spring and summer in the southern part of the ecoregion. The UWGCP receives approximately 46 - 50 inches of precipitation a year with approximately 100 days receiving measurable rainfall (NOAA, 2001b).

Extreme weather includes convective thunderstorms, which may have historically been the source of lightning-ignited low-intensity fires. Tornadoes, straight-line winds, and hailstorms also occur and have historically affected natural communities as periodic disturbances. More common in the southern section of the ecoregion, hurricanes and tropical storms from the Gulf of Mexico also affect climatology and natural communities.

Systems

Terrestrial Systems

The UWGCP terrestrial community targets were chosen at the complex level (see attached Data Management Plan for a full description and methodology, Appendix 3). Summaries for each complex as it is represented in the UWGCP follow. Terrestrial system names have been generalized to conform to the Southern Resource Office's and Association for Biodiversity Information's database. Though complex names may be used across ecoregions, the composition of each complex as it occurs in the ecoregion is unique and endemic to the ecoregion. Further, community associations as they are described for this ecoregion that belong to a terrestrial community complex are endemic to the UWGCP; therefore even though some groups are noted for not containing localized endemic or rare species, the associations themselves may be rare or endemic. For a breakdown of the complexes and descriptions of each association, see Appendix 5.

Gulf Coastal Plain Xeric Sandhill Forests and Woodlands (CEGR030510)

This "sandhills" ecological system occurs in isolated large patches across the region on uplands underlain by deep, coarse sandy soils. These sites are typified by low fertility and low moisture retention which contribute to open tree canopies, usually <60% canopy closure. Sparse understory vegetation and abundant patches of bare soil are typical. Vegetation indicators are species tolerant of droughty sites, especially Bluejack Oak (*Quercus incana*) and Arkansas Oak (*Quercus arkansana*). This system may support the largest concentration of endemic vascular plant species in the WGCP (*MacRoberts, Sorrie, Evans in prep*). In addition to these endemics and near endemics are a number of species essentially restricted to such habitats in the region. Elsewhere in the southeastern United States, including most of the adjacent ecoregion (Lower West Gulf Coastal Plain, 41), these sandhills sites are closely associated with longleaf pine.



Gulf Coastal Plain Upland Pine & Pine-Hardwood Forests (CEGR030550) & (CEGR030560)

This ecological system was the historical matrix type for the ecoregion, and was present on nearly all uplands except on the most edaphically limited sites (droughty sands, calcareous clays, and shallow soil barrens/rock outcrops). These sites are underlain by loamy to fine textured soils of variable depths. These are upland sites on ridge tops and adjacent sideslopes, with moderate fertility and moisture retention. Vegetation indicators are shortleaf pine (*Pinus echinata*) and to a lesser extent Loblolly pine (*Pinus taeda*). Both may occur in combination with a host of dry to dry-mesic site hardwood species. There are no known herbaceous species restricted to the habitat, and overall this system may have supported relatively low levels of vascular plant species diversity. This system is not currently known to support any local endemic or globally rare plant species. This system has undergone major transformations since European settlement of the region.

Gulf Coastal Plain Mesic Acid Upland Hardwood Forests (CEGR031010)

This ecological system is found in limited upland areas (especially sideslopes and narrow ridgetops) which were topographically isolated from historically fire prone, pine dominated uplands. Soils can be quite variable ranging from coarse to loamy in surface texture, although all are acid in surface reactions. These areas have moderate to high fertility and moisture retention. Sites are often found along slopes above perennial streams in the region. Vegetation indicators are mesic hardwoods such as American Beech (*Fagus grandifolia*), White Oak (*Quercus alba*), and American Holly (*Ilex opaca*), although scattered, large diameter pines are also often present. Spring blooming herbaceous species are typical in the understory of most examples. This system is not known to support any localized endemic or globally rare plant species.

Gulf Coastal Plain Hardwood and Pine-Hardwood Flatwoods Forests (CEGR033040)

These "flatwoods" are usually found on non-riverine, Pleistocene high terraces. Soils are fine textured and may be saturated for lengthy periods of the year. Saturation occurs not from overbank flooding, but typically whenever precipiation events occur and especially when evapotranspiration is low (primarily late fall through early spring). This ecological system occurs in a complex of ridge and swale topography. Ridges support loblolly pine, White oak, and other mesic species such as Sweetleaf (*Symplocus tinctoria*), and Viburnum (*Viburnum dentatum*). Swales are heavily oak dominated with species tolerant of some inundation such as Willow Oak (*Quercus phellos*) Laurel Oak (*Quercus laurifolia*) with sparse coverage of wetland herbs such as *Carex glaucescens*. This system is not known to support any localized endemic or globally rare plant species.

Southeastern Coastal Plain Upland Longleaf Pinelands (320 series)

This system is exceedingly rare in the ecoregion, and is not found naturally in Louisiana, Arkansas, or Oklahoma portions of the ecoregion. While Longleaf pine (*Pinus palustris*) was the dominant vegetation type throughout most of the southeastern United States coastal plain, it reached the western limits of natural distribution in portions of eastern Texas in the Upper West Gulf. This type is found only in limited, relictual areas. The unifying feature of this system is the presence of longleaf pine. Other vegetation can be quite variable, and much like that of other



ecological systems (notably Pine and Pine – Hardwood Forests, and Xeric Sandhills). Most known sites occur on loamy uplands but the type also occurred historically on some deep, xeric sandhills in the region. This system is not known to support any localized endemic or globally rare plant species in this ecoregion.

Gulf Coastal Plain Circumneutral Upland Mesic Mixed Hardwood Forests (CEGR031020)

This system is analagous to "Mesic Acid Hardwood Forests" and is found in related topographic settings. However, this system is found on soils which exhibit somewhat higher surface soil pH reactions. Consequently, the vegetation may include Chalk Maple (*Acer leucoderme*), Southern Sugar Maple (*Acer barbatum*), Carolina basswood (*Tilia americana va. caroliniana*), Hop hornbeam (*Ostrya virginiana*) and other indicators with calciphilic tendencies. These indicators have essentially eastern distributions (as opposed to species typical of CEGR037530, which are more midwestern). A rich understory of herbaceous species may also be present, but this system is not known to support any localized endemic or globally rare plant species.

Gulf Coastal Plain Open Ponds and Emergent Marshes (CEGR048010)

This ecological system includes upland ponds which retain water for long periods of year, at sufficient depth and duration to allow presence of truly aquatic species. In well developed examples, this system tends to develop zonal vegetation patterns with emergent vegetation zones forming around the periphery of deeper waters, which in turn tend to support various floating leaved and submersed aquatic vegetation such as Floating Hearts (*Nymphoides aquatica*, *Nymphaea odorata*), Watershield (*Braseni schreberi*), Coontail, (*Ceratophyllum spp.*), Duck Weed (*Lemna spp.*), Duckmeat (*Spirodela spp.*). Emergent zone plants may include Smart Weed (*Polygonum spp.*), Maidencane (*Panicum hemitomon*), Plumegrass (*Saccharum spp.*) and a variety of other species. In most of the region, natural ponds are exceedingly rare and invariably occur as small patches on the landscape. Most "natural" examples form as a result of beaver activity or other natural impoundments of flowing waters. A wide variety of successional environments have been created which appear to be floristically similar to natural examples. This system is not known to support any localized endemic or globally rare plant species.

Gulf Coastal Plain Upland Depression Forested Ponds (CEGR034010)

This ecological system occurs in upland depressions on poorly drained, often fine textured soils. Much like swales in "flatwoods", these areas typically receive moisture from precipitation instead of overbank flooding. These areas retain water for shorter duration than do open ponds and emergent marshes and consequently develop woody vegetation layers. These areas can range in appearance from fairly open aspects with widely scattered trees to quite densely stocked with small diameter saplings and small trees. Typical woody species include Willow Oak (*Quercus phellos*), Bottomland Post Oak (*Quercus similis*), Pop Ash (*Fraxinus caroliniana*), and Mayhaws (*Crataegus spp*). This system is not known to support any localized endemic or globally rare plant species.

Gulf Coastal Plain Herbaceous Seepage Bogs (CEGR034710)



This small patch ecological system consists of herbaceous dominated seepage fed wetlands. This system may occur in settings similar to "Gulf Coast Baygalls and Bayheads", and differs primarily in lacking a substantial woody vegetation layer. It is unclear whether or not a key ecological process difference separates the two systems, although fire frequency is often presumed to be of importance. In some areas, herbaceous seepages may be rapidly encroached by vegetation in the absence of fire. In addition, most examples of this ecological system co-occur spatially with either the "shrubby" or densely wooded phase of Baygalls and Bayheads. Plant communities of this system range from bogs in which pitcher plants (*Sarracenia alata*) are potentially present (primarily Texas and Louisiana portions of the region), to those occurring outside the native range of pitcher plants. So called "muck bogs" of Texas, with a host of regionally rare species, and the local endemic Rough-stemmed Aster (*Aster puniceus var. scabricaulis*) are also found in this system.

Gulf Coastal Plain Carbonate Glades and Barrens (CEGR035010)

This system is found only on shallow carbonate soil exposures in the region. These areas are derived from chalky or glauconitic geology such as the Weches formation of eastern Texas. These areas are often sparsely vegetated, at least relative to surrounding areas. Overstory trees are often absent or represented by occasional stems of cedar (*Juniperus viginiana*, *Juniperus ashei*). This system provide habitat for at least 2 rare, locally endemic plant species; White Bladderpod (*Lesquerella pallida*), and Texas Glade Cress (*Leavenworthia texana*).

Gulf Coastal Plain Acidic Glades and Barrens (CEGR035010)

This system is exceedingly rare in the ecoregion, found only in association with the Catahoula geologic formation in eastern Texas. These areas support exposed sandstone or mudstone with sparse vegetation, surrounded by slightly deeper soils with prairie-like vegetation, and pockets or "mottes" of post oak (*Quercus stellata*). This system provides habitat for at least one rare, locally endemic plant; Branched Gayfeather (*Liatris cymosa*).

Gulf Coastal Plain Salt Glades and Barrens (CEGR035030)

This system occurs in association with the inland salt domes. Soils are highly saline (Natraqualfs) with predominately silty textures. Subsoils are often essentially cemented into an impervious hardpan by calcium. This condition contributes to alternate phases of extremely dry and extremely wet conditions (sometimes described as "xerohydric"). As with most glades and barrens, these areas are locally variable or zonal in appearance. An interior zone with patchy vegetation and abundant bare soil openings or "slicks" is usually present. Vegetation in this zone consists of mostly low growing forbs, many of them annuals, and many with "weedy" habits. Low, wet, shrubby zones may be present in some areas, while on the edges of sites, where the soil is deeper. This community may grade into hardwood or pine - hardwood forest, depending on the specific location. This system provides habitat for at least one rare, locally endemic plant; Geocarpon (Geocarpon minimum).

Gulf Coastal Plain Nepheline Syenite Glades and Barrens (CGER035040)



This small patch ecological system is only present on distinctive, massive outcrops of igneous substrate ("nepheline syenite") in Saline and Pulaski counties, Arkansas. Vegetation in these areas exhibits some degree of zonality. The outcrops themselves are relatively extreme environments for plant growth due to mild alkalinity, exfoliation of rock surfaces, and surface moisture and temperature fluctuations. They are sparsely vegetated with low-growing forbs, mosses, and lichens. Around the periphery on somewhat deeper, better developed soils vegetation cover is greater. Perennial grass cover and a diverse herbaceous layer is typical, along with a scattered, often stunted canopy of trees. This system provides habitat for at least one rare, locally endemic plant; Small-headed Pipewort (*Eriocaulon kornickianum*).

Gulf Coastal Plain Baygalls and Bayheads (CEGR036010)

This ecological system consists of densely wooded, seepage fed wetlands and adjacent (often shrubby) seepage slopes. These wetlands may occur in depressions, poorly developed upland drainages, toe-slopes, and small headwaters stream bottoms. These environments are prone to long duration standing water, and tend to occur on highly acidic, nutrient-poor soils. In most cases, these wetlands are embedded in uplands with deep sandy soils. When these communities are associated with streams, they tend to be low gradient, with narrow, often braided channels and diffuse drainage patterns. Due to excessive wetness, these habitats are normally protected from fire except those which occur during droughty periods. This system is not known to support any localized endemic or globally rare plant species.

Southeastern Coastal Plain Small Stream Forests (365 series)

This ecological system occurs in fairly small, mostly linear patches across the ecoregion, wherever small to intermediate sized perennial streams bisect the landscape. These areas have minor floodplains and valleys associated with well-developed channels. Flooding is infrequent and of shorter duration than larger rivers although available soil moisture and nutrient availability is usually high. Small areas of groundwater seepage supporting obligate wetland plants may occur, but overall, vegetation will closely resemble that of Pine and Pine-Hardwood Forests (CEGR030560). Characteristic trees include white oak (*Quercus alba*), Sweetgum (*Liquidambar styraciflua*), and loblolly pine (*Pinus taeda*). Well developed examples may exhibit a great degree of similarity to Mesic Acid Upland Hardwood Forests (CEGR031010) with species such American holly (*Ilex opaca*), American beech (*Fagus grandifolia*), and others.

Gulf Coastal Plain Patch Prairies (CEGR037520)

This system is characterized by naturally herb-dominated vegetation occurring over deep soils (as opposed to "glades and barrens"), with almost exclusively circumneutral surface soil pH. This system tends to occur in a matrix of acid soils, and forested vegetation although in some instances examples may co-occur spatially with other circumneutral communities locally (see CEGR037530, CEGR037540). Distinguished from related prairies to west (see CEGR051010) which occur in much larger patches across the landscape (at least historically), maintenance by somewhat more extreme disturbance regimes, and consequently support more typically midwestern species composition. The largest examples of this system are found in Southwestern Arkansas and known as blackland prairies. They include much more isolated and smaller patches



present primarily on the Fleming Formation of Texas and Louisiana. Nearly all examples are naturally isolated from one another due to large intervening areas of unsuitable habitat.

<u>Gulf Coastal Plain Circumneutral/Calcareous Praire-Associated Upland and Slope Forests and Woodlands (CEGR037530)</u>

This system consists of forests or woodlands on circumneutral, deep upland soils adjoining calcareous prairies characterized by a more extreme, basic pH than "Gulf Coastal Plain Circumneutral Upland Mesic Mixed Hardwood Forests." Such a characterization results in species composition more typical of Midwestern Prairie regions and less so of eastern deciduous forests. This system is also assumed to be more fire prone due to proximity to prairies. Edaphic and fire factors maintain fairly open canopies (typically < 60%). Typical woody species include; Durand Oak (*Quercus sinuata var. sinuata*), Shumard Oak, Chinkapin Oak, and Hawthorn (*Crataegus spp.*).

<u>Gulf Coastal Plain Patch Circumneutral/Calcareous Praire-Associated Riparian Woodlands and Forests (CEGR037540)</u>

This system consists of small stream/riparian influenced forests and woodlands on circumneutral soils. In all cases, these forests or woodlands adjoin calcareous prairies and/or calcareous forest (Compare with group small stream acid forests). These areas were likely subjected to frequent fires originating in adjacent calcareous prairies, thus in natural condition may have been more open and woodland in structure than closed forest. Vegetation indicators, such as Hackberry (*Celtis laevigata*), Shumard Oak (*Quercus shumardii*), Chinkapin Oak (*Quercus muehlenbergii*), Osage Orange (*Maclura pomifera*), and Soapberry (*Sapindus saponaria var. drummondii*) are indicative of calacareous conditions. This system is not known to support any localized endemic or globally rare plant species.

Gulf Coastal Plain Backswamp/Slough Floodplain Forests (CEGR038510)

This system type may occur in floodplain depressions of major rivers throughout the ecoregion, and the entire southeastern Coastal Plain. These areas tend to occur in oxbows and/or abandoned river channels where they receive overbank flooding. Soils are most often fine-textured and are very poorly drained (often flooded for long periods of the year). Soil color is usually gray as a result of continual anoxia. Characteristic vegetation of this system includes trees that are tolerant of inundation, such as water elm (*Planera aquatica*), baldcypress (*Taxodium distichum*), and water tupelo (*Nyssa aquatica*). Herbaceous ground cover and shrub layers tend to be sparse or patchy. This system is not known to support any localized endemic or globally rare plant species.

Gulf Coastal Plain Bottomland Hardwood Forests (CEGR038520)

Bottomland hardwood forests are found within the active floodplains of large and small rivers of the ecoregion. Regular flooding occurs in the winter and spring. Local microtopography and location within the floodplain greatly influence the amount and duration of standing water as well as the amount of scour and alluvial deposition. Soils are locally variable as well. Deciduous hardwood species, often attaining large sizes, characterize forests in this system, with oak species being most characteristic. Characteristic species include water oak (*Quercus nigra*), willow oak (*Quercus phellos*), laurel oak (*Quercus laurifolia*), swamp chestnut oak (*Quercus michauxii*),



and overcup oak (*Quercus lyrata*) are commonly encountered. This system is not known to support any localized endemic or globally rare plant species.

Cross Timbers Upland Oak Forests and Woodlands (CEGR051010)

This system is dominated by upland oak vegetation found in the Post Oak Savanna and Cross Timbers natural regions, largely outside the native range of pine (excluding the "Lost Pines" area of Bastrop, TX). This system is the presumed historical matrix vegetation type along the western boundary of the ecoregion grading into the Cross Timbers ecoregion. Characteristic trees are Post Ok (*Quercus stellata*) and Blackjack Oak (*Quercus marilandica*). This system is broadly defined across site types, and could occur on nearly any upland soils except those which support prairies or other similar vegetation. This system is not known to support any localized endemic or globally rare plant species.

Crosstimbers Tallgrass Clay Prairies (CEGR052010)

This system represents upland prairies found in the Post Oak Savanna and Cross Timbers natural regions. As opposed to "patch prairies" listed previously, these prairies occupy large portions of the landscape (at least historically), and are typified by species composition more midwestern. In this ecoregion, Cross Timbers Prairies are present only in a narrow strip in eastern Texas often called the "Post Oak Savanna" natural region. This system is not known to support any localized endemic or globally rare plant species.

Aquatic Systems

Though all aquatic systems in upper west gulf coastal plain do not drain into the Mississippi River basin, all are zoogeographically classified in the Mississippi province (Moyle and Cech, 1998), and as such, contain the richest assemblage of fish and mussel species in the Nearctic region. Further, the lower Mississippi River basin is considered a glacial age species refuge, allowing for historic reoccupation and evolution throughout the range. Aquatic systems represented in the UWGCP include lacustrine systems as natural lakes, riverine systems as high-order/big rivers, and low-order/small streams, and seeps, and palustrine systems as sloughs and swamps. The majority of aquatic systems in the UWGCP are fluvial, and natural lakes are uncommon. Man-made lakes and impoundments are not included in this summary.

Low-order/small streams and rivers

Small streams originate in the ecoregion through surface and sheetflow-fed seeps and through sheetflow, groundflow, and surface flow drainage from adjacent ecoregions. Reaches of low-order streams and rivers originating in adjacent ecoregions (e.g., Ouachita Highlands) are considered more typical upland cold low-order streams. Low-order riverine systems begin the lowland fish faunal group, and offer the most diverse fish communities in the ecoregion. Substrates can be composed of sand, gravel, or cobble; and some form from decay of bedrock uplifts at ecoregional boundaries. Pool/riffle systems are a common feature of these systems. Water is commonly clear, and cool with medium gradients. These systems will flow into higher-order/big rivers directly and contribute to slough/swamp systems as well. These systems provide critical habitat for mussel communities and beds, many of which are species targets. Fish target



species found in low-order streams include suckers, chubs, shiners (e.g., taillight and blacknose shiners), redhorses, all target darters (Robison, 1988, Smith, 1992).

High-order/large rivers

Small streams feed into high-order larger rivers in the ecoregion, which in turn contribute to slough/swamp systems. Larger rivers are part of the Red, Mississippi, Sabine, or Trinity drainage systems. Transitioning from low-order streams, Gravel and cobble give way to sand and mud stubstrates. Upstream reaches of large rivers contain significant mussel communities. Sandbars on the main channels of large rivers, (.e.g., the Red River) are habitat for the endangered Least Interior Tern. Large river fish include some chubs and shiners, alligator gar, shovelnose sturgeon, and the paddlefish. Ecological processes in most, if not all large-order rivers in the UWGCP have been affected by locks, dams, dredging, or channelization.

Sloughs and Swamps

Sloughs and swamps occur throughout the ecoregion, in connection with both higher- and lowerorder riverine systems. Wetlands occur with varying levels of saturation in the UWGCP, though the typical aquatic system considered here is a permanently-flooded cypress-tupelo swamp or shrub swamp. Attributes for consideration of terrestrial management of these systems is described and through terrestrial community planning. Fish communities are similar to those found in large-river and natural lake communities.

Natural Lakes

Most natural lakes in the UWGCP originated through riverine action, either as high-order cutoffs or meanders (i.e., oxbow lakes), however some formed from riverine systems that were naturally jammed from presettlement events. Caddo Lake is the largest natural lake in the ecoregion and is the remainder of the "Great Raft," in large series of log jams, lakes, and sloughs formed on the Red River. US Army Corps of Engineers cleared the Great Raft in the mid-1800s in an effort to open the Red River to navigation (McInnis, 1995). Natural lakes in the ecoregion are generally shallow with mud, sand or silt substrates. Common fish species include most gamefish; target species found at natural lakes include the alligator snapping turtle and the alligator gar. The dominant community complex surrounding natural lakes is the gulf coastal plain Plain Backswamp/Slough Floodplain Forest.



Conservation Goals and Rollout Data

Following is the rollout data for the UWGCP ecoregional plan first iteration; attached to this plan are more detailed reports of the rollout data, including a viable target occurrences captured by conservation areas, occurrence goal fulfillment status, and target breakdown by Global rank and type.

Rollout Information

Planning teams identified 78 portfolio conservation areas necessary to preserve the biodiversity in the UWGCP. Of the 130 targets, 20% or 26 met their established goals; 54% of the targets that met their goals did so by inclusion of expert recommendation/non-heritage occurrences. Of the 26 targets that met their goals, 35% were communities, 23% were plants, and 42% were animals.

72% made progress some progress towards their goals, that is, a portion of the occurrences necessary to complete a goal were met. The remaining 36, or 28% are not represented in the portfolio. Of the unrepresented targets, 6% were terrestrial communities; 55% were zoology targets, and 39% were botany targets.

Of the species that met their conservation goals 4% are ranked as G1. 12% are listed endangered or threatened, and 8% are ranked as G2. 7% of all G1 and G2 targets met their goals. 16% of the zoology targets, 30% of the community targets, and 17% of the plant targets met their goals.

The total approximate acreage of the portfolio conservation areas is 4,193,851. These sites compose approximately 16% of the ecoregion. It should be noted that this is a dynamic plan, influenced by the addition of new or missing data; and implementation at the site level; therefore this percentage or acreage should be considered an approximate minimum necessary to conserve biodiversity in the UWGCP.

Many, though not all conservation areas in the UWGCP contain areas that are already managed for conservation or protected by a state, federal, TNC, or other privately entity. However, rarely do these management areas encompass the entirety or even a majority of the individual portfolio sites. There are approximately 1,697,295 acres or 40% already under some kind of conservation or wildlife management within the ecoregion. 48 of the 78 have some protection component, while only 4 sites can be considered 100% protected. An additional 12 sites could be considered more than 50% protected. Of the areas in the portfolio conservation sites that are already managed for biodiversity, 1,447,496 acres or 85% is under federal management; 234,095 acres or 14% is under some form of state management; 15,704 acres or 1% is under TNC or other private conservation management. Table 1 provides a breakdown of protected areas within the portfolio.

Table 1: Basic Conservation Portfolio Breakdown	
Total square miles protected in the UWGCP portfolio	2,652
Total acres protected in the UWGCP portfolio	1,697,294
Total square miles of existing conservation areas	6,553



Total acres of existing conservation areas	4,193,851
Total square miles of landscape scale (> 20,000 acres) in UWGCP	6,144
Total acres of landscape scale conservation areas in UWGCP	3,932,196
Total square miles of federally managed lands in portfolio	2,262
Total acres of federally managed lands in portfolio	1,447,496
Total square miles of state managed lands in portfolio	366
Total acres of state managed lands in portfolio	234,095
Total square miles managed by TNC in UWGCP portfolio	25
Total acres managed by TNC in UWGCP portfolio	15,704

Table 2 provides a breakdown of species conservation targets by G-rank:

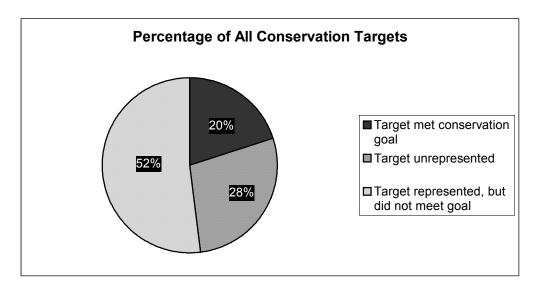
Target Type	G1	G2	G3	G4	G5	NA	Total
Animals	13	13	15	18	8	0	67
Plants	3	10	18	4	1	0	36
Terrestrial Communities	0	0	0	0	0	27	27
Total	16	26	33	22	9	27	130

Table 3 provides a geographic distribution of conservation targets:

Geographic Distribution	Terrestrial Communities	Animals	Plants	Total	Percentage of all targets
Endemic	13	9	6	28	22%
Limited	10	38	21	69	53%
Peripheral	1	2	0	3	2%
Widespread	3	18	9	30	23%
Disjunct	0	0	0	0	0%
Total	27	67	36	130	100%



Figure 1 illustrates the percentage of all conservation targets that met their goal, percentage of targets that did not meet their goal, and percentage of unrepresented targets in the portfolio.



Terrestrial Communities

The community team determined a total of 27 community targets; of those they found 13 endemic community targets, and 10 limited targets. Nine of the 27 community targets, or 30% met their goals. Three of the group targets are considered matrix communities, representing 2.3% of all targets for the UWGCP. 11 are considered large patch, and 13 are considered small patch communities. 33% of all terrestrial communities met their goal. 25 out of 27 terrestrial ecological systems are represented in the community targets. The community team set conservation goals based on groups due in part to significant data gaps for accurate association-level or alliance goal setting across the ecoregion; as such a transition to association-level management will be possible when the level and quality of data across the ecoregion is standardized.

Table 5 illustrates community targets met:

Spatial Pattern	Goals met / Total targets	Percent of targets meeting goals
Matrix	0 / 3	0%
Large Patch	4 / 11	36%
Small Patch	5 / 13	38%
Total	8 / 27	30%

Zoology and Botany Targets

Botany team determined that there were 36 plant targets. The botany team found 6 endemic targets, and 21 limited targets. 6 out of 36 or 17% of the plant targets met their goals.



Zoology team members determined that there were 67 animal targets. The zoology team found 9 endemic animal targets and 38 limited targets. 11 of the 67 animal targets, or 16% met their goal.

Table 4 lists the zoology and botany targets met by taxonomic group:

Taxonomic Group	Goals met / Total targets	Percent of targets meeting goals
Amphibians	1 / 3	33%
Birds	2 / 6	33%
Fishes	4 / 15	27%
Mammals	0 / 5	0%
Reptiles	2 / 2	100%
Crustaceans	0 / 13	0%
Insects	0 / 5	0%
Mollusks	2 / 18	11%
Total	11 / 67	16%

Aquatic Communities

62 sites, or 79% of the sites are considered aquatic sites or contain significant aquatic elements. 16 or 21% of the sites are primarily terrestrial sites. All aquatic sites should be considered as having a 10-acre buffer component. Since many terrestrial and aquatic sites are interdependent, many terrestrial sites and aquatic have been merged, making site conservation management efforts more efficient, coordinated, and holistic.



Stresses and Sources of Stress in the UWGCP

UWGCP technical expert teams participated in a Stresses and Sources of Stress assessment to determine and prioritize stresses on the ecological systems and portfolio conservation sites and to address their sources through implementation strategies. Stresses on systems and portfolio sites directly impact the ecoregional plan implementation and site conservation action plans. Results from this analysis were used along with priority ranking criteria to determine the ecoregion's action sites.

In order based on count, the three leading stresses for sites in the UWGCP are:

- habitat destruction or conversion;
- habitat fragmentation; and
- alteration of natural fire regimes.

Other stresses include:

- Altered composition/structure
- Altered hydrologic regime (flow, quantity, etc.)
- Excessive herbivory Habitat disturbance
- Nutrient loading
- Poor water quality (pollution, turbidity, etc.)
- Soil erosion
- Sedimentation
- Toxins/contaminants

The top three sources of stress by count are fire suppression, agriculture, and forestry/improper silvicultural practices. The top three combinations of stress and sources of stress are: fires suppression and alteration of natural fire regimes; forestry—improper silvicultural practices and altered composition/structure; and forestry—conversion and habitat destruction/conversion. Additional stressors in the UWGCP include:

- Biological (exotic species, disease, woody suppression)
- Commercial development
- Dams/reservoirs
- Dredging/diversions
- Forestry/conversion
- Improper management (e.g., managed for incompatible species)
- Industrialized livestock production
- Livestock grazing
- Recreation (includes off-road vehicle use, road/trail construction, trampling/overuse)
- Residential development
- Resource extraction mining
- Resource extraction oil and gas exploration and development
- Roads/construction
- Water pollution: non-point source
- Water pollution: point-source



Prioritizing Sites

Expert technical team members completed an action site evaluation matrix to arrive at the ecoregional action sites (included on data CD). The Number and Diversity of Targets field was derived from the data supporting the portfolio; Complementarity and Leverage fields were derived from data but were subject to adjustment by evaluation participants. Urgency/Degree of Threat and Feasibility/Opportunity to Abate Treat fields were similarly subject to change upon review; Biodiversity Health of Targets was the only completely subjective field to be completed by evaluation participants.

After the first round of action site review, there were 12 action sites in the UWGCP. An additional 18 sites scored highly enough to be considered secondary action sites.

Action Sites	Secondary Action Sites
Lorance Creek / Big Lake	Terre Noire
Nepheline Syenite Glades	Little Missouri and Lower Antoine Rivers
Pine Bluff Arsenal	Ross Foundation
Little River from Glover River to Millwood Lake	Nacatoch Ravines
Poison Springs	Palmetto Flats
Miller County Sandhills	Kingsland Prairie, Warren Prairie & Saline River, Ouachita River Terraces / Bastrop Ridge
Bayou Bartholomew	Sulfur River Wildlife Management Area
Caddo Lake Complex	Bayou Dorcheat
Tonkawa Sandhills/Naconiche Creek	Daingerfield State Park
Northern Sabine National Forest	Caney District, Corney Unit - Kisatchie National Forest
Davy Crockett National Forest	Caney District, Caney Unit - Kisatchie National Forest
Lower Trinity River	Bodcau
	Mill Creek Ranch
	Barksdale & Ammo Plant
	Bistineau Calcareous Forest, Bossier Point / Loggy Bayou
	Burkitt Foundation, Gus Engling Wildlife Management Area
	Camp Bette Perot
	Upper Neches River

The Action Site evaluation matrix was reviewed and adjusted at the implementation meeting. This review stemmed from an effort to move away from the yes/maybe/no categorization towards a level of prioritization to reflect the concept that all sites are action sites yet recognize some priority should be given to sites with the highest combination of diversity, health, and threats. Complementarity prioritization was performed according to Geography of Hope (TNC, 2000) as modified by participants who had performed similar prioritization evaluations for the Lower West Gulf Coastal Plain (Turner, 2001).

Sites where conservation will achieve the highest level of Complementarity

- Pine Bluff Arsenal
- Little River from Glover R. to Millwood Lake
- Nacatoch Ravines



- Kingsland Prairie, Warren Prairie & Saline River, Ouachita River Terraces / Bastrop Ridge
- Bodcau
- Caddo Lake Complex
- Barksdale and Ammo Plant
- Camp Bette Perot
- Davy Crockett National Forest

Sites where conservation will achieve the next highest level of Complementarity:

- Nepheline Syenite Glades
- Palmetto Flats
- Bayou Bartholomew
- Red River Macrosite
- Upper Sabine River Complex
- Tonkawa Sandhills/Naconiche Creek
- Mud Creek
- Northern Sabine National Forest

Prioritization of sites should not exclude conservation action at other sites identified in this planning process; especially when connectivity, functional landscapes and multi-site threats and strategies are considered. Note that most multi-site strategies will be most effective when implemented initially at sites with higher complementarity then at remaining applicable sites.



UWGCP Ecoregional Plan

Ecoregional Plan Implementation

This section is provided to summarize the results of the UWGCP ecoregional plan implementation meeting and provide a starting point for implementation strategies throughout the ecoregion. These implementation strategies are designed to fulfill the mission of The Nature Conservancy of ensuring the survivability of biodiversity within the ecoregion by protecting the lands and waters the elements of biodiversity need to survive. Initial implementation will address multi-site strategies and multi-site threat abatement at action and other portfolio sites within the ecoregion.

Multi-Site Strategies

Multi-site strategies were developed to enable implementation of the ecoregional plan through clear, prioritized, cohesive measurable action. Participants in the multi-site strategy were asked to review literature and guidance pertaining to multi-site strategies, including relevant *Geography of Hope* chapters, implementation sections from other ecoregional plans, and the results of multi-site strategy meetings from other ecoregions. Initial activities were to review the major systems in the ecoregion, then review stresses and threats to determine multi-site stresses and their sources. The stresses/sources of stress assessment relied on the Geography of Hope definitions of a stress, source of stress, and threats¹. For the purposes of this chapter and activity these definitions have been truncated: "stress" is defined as an ecological or biological element, i.e., sediments; "sources" are defined as anthropogenic, i.e., fragmentation or development; "threats" can be any combination of sources or stresses.

Ecoregional planning is translated to implementation through conservation action at individual sites and through implementation of multi-site strategies. Note that many multi-site strategies also address or link several threats. Multi-Site Strategies were developed through an iterative process of review and expert input/workshops. Major terrestrial and aquatic systems in the ecoregion were reviewed, then multi-site threats and top sources of stresses were developed and listed. Experts then identified multi-site strategies and developed each under a specific threat. Action items were identified for each strategy, and objectives were developed for each action item.

The following are system threats identified in the implementation experts meeting. Terminology was structured from the initial Geography of Hope based stresses/sources of stress analyses. *Terrestrial system threats:*

- Conversion: Silviculture, Agriculture
- Agricultural conversion (present/historic)
- Incompatible Forestry
- Altered Fire Regime
- Conversion/destruction from commercial and residential development
- Roads and right-of-way construction

Aquatics system threats:

¹ Stress: something that impairs or degrades the size, condition, or landscape context of a conservation target, resulting in reduced viability; Source: a human or biological factor that infringes upon a conservation target that results in stress; Threat: the combined concept of stresses to a target and the sources of that stress to that target.



1

- Hydrologic alteration: dams/reservoirs, dredging, channelization, levees, Thermal pollution/alteration.
- Agriculture,
- Silviculture/incompatible forestry,
- Roads and right-of-way construction
- Extraction/mining, (mineral as well as water extraction)
- Non-point Source and Point-Source discharge
- Invasive species

The implementation team decided on the following as the top sources of stress:

Fire Suppression/Altered Fire Regime

Agriculture

Roads/Construction of Roads

Dams/Reservoirs

Residential and Commercial Development

Invasive Species

Forestry

The goal of the forestry multi-site strategy is to manage all applicable viable portfolio sites under a compatible program towards a targeted structure/composition within a functional landscape relative to TNC's portfolio conservation areas. The Forestry multi-site strategy addresses the following stresses:

- Altered composition/structure
- Habitat destruction/conversion
- Habitat fragmentation
- Nutrient loading
- Sedimentation

Compatible Forestry Strategy

The most efficient method of addressing these stresses is a compatible forestry strategy implemented across the ecoregion in conjunction with other compatible forest strategies in adjacent ecoregions. The concept behind the compatible forest initiative is that by becoming an active partner in forestry management, TNC can provide meaningful input to all partners, and build defensible data for targeted audiences demonstrating the economic and conservation feasibility of compatible forestry. TNC has identified three groups of forestry professionals to for initiative coordination: industrial foresters, public lands foresters, and private non-industrial forest landowners (PNIFLOs). It was determined that each group represents sectors of ownership for applicable portfolio conservation areas (PCAs), and successful implementation of the multisite strategy requires a customized approach to each group. As the initiative matures, the program manager should consider compatible forestry demonstration areas for each of the three groups. Clearly defined demonstration area projects and monitoring will provide practical data targeted to group members, thus enabling buy-in to the concept, and therefore build capacity for outreach within each group.

The short-term objectives of the compatible forestry strategy initiative are



- Identify appropriate landholders within eligible PCAs
- ID appropriate national level programs at state-level implementation (e.g., forest legacy) to foster working cooperation.
- Develop relations with extension services

Further, as the initiative will be working on multiple levels with multiple entities, TNC resources should address the following program needs:

- Design and monitor demonstration areas to produce data useful to partners
- Support or introduce tax incentives and other opportunistic regulatory incentives to make the initiative more attractive
- Actively incorporate the initiative into public lands management and planning, especially through forestry plan revisions (USFS)
- Develop or partner with existing economic compatibility study to demonstrate effectiveness and connectivity in an effort to build a national and even
- Assist landowners, particularly PNIFLOs, in classifying their lands through SFI

The compatible forestry initiative should create working demonstration areas in each landowner group to build capacity towards the long-term goal of the initiative, which is to implement compatible forestry with all applicable landowners within portfolio conservation areas. In order to accomplish this goal, the initiative requires action on several levels to many audiences. An immediate need is to design and begin gathering useful data so that partner buy-in and cooperation is established; partners must be presented with data that shows in their terms that compatible forestry is economically as well as environmentally feasible. This assessment should include an appropriate risk analysis. External relations activities should address tax incentives, and identify and actively support other regulatory measures designed to make compatible forestry more attractive to partners.

Critical to the compatible forestry initiative and the demonstration activities in particular is quality information and data dissemination. As targeted towards PNIFLOs, information dissemination should include:

- Success stories
- Workshops
- Consultant/professional organization education
- Mitigation funds tie-in

Further, the initiative should make use of existing systems to disseminate data and promote the initiative. Initiative managers should also investigate the applicability of mitigation funds coordination.

Certification through professional organizations such as American Forest and Paper Association's Sustainable Forestry Initiative (SFI) and Forest Stewardship Council's (FSC) certification towards ISO 9000 standards, and any American Forestry Association standards should be addressed. Professional organizations should be provided the opportunity to use TNC's Compatible Forestry Initiative as a vehicle for their SFI and ISO 9000 certification programs. An opportunity also exists for TNC to review partners and certification standards, and pursue adjustment of those standards if necessary. The initiative will be most efficient if it is able



to reach the entirety of its intended audience; an effort should be made to identify and involve nonparticipating entities as well as non-certified landowners.

The scope of Compatible Forestry Initiative objectives may be best explored through each group's specific need. An overarching need is to identify lead staff within TNC and initiate compatible forestry action; if a full-time manager is to be used, then a job description and terms of reference should be created from this text; further, interim measures should be identified and initiated.

PNIFLOs

- ID owners/partners in PCAs. Some already identified are Winrock, Ross Foundation.
- Develop landowner incentives: private lands strategy
 - --tax credits for practices, PNI certification process
 - -- state forestry and consultant training
- Involvement in state forestry councils/committees
- Develop relations with extension service
- Demonstration sites, field reps
- Identify "niche" partners, markets
- Involvement in government programs

Industrial Forestry Interests

- Develop regional support structure
- Identify certification and professional organization contacts.
- Determine / develop regional and national support and organizational implications
- Explore FWI levels of expertise model and public forest model for long-term organization structure
- Develop and perfect forestry management model in this ecoregion that can be exported to other ecoregions

Public Lands

- Review agency operations guidelines
- Build "unified front" towards agency credibility
- Initiate public lands liaison activities; include state forestry commissions and farm bureaus as well as federal partners
- Align and coordinate with regional FWS offices and management plan
- Assist public lands in filling their data gaps, especially inventory
- Align Compatible Forestry Initiative with USFS forest management plans; incorporate Compatible Forestry Initiative into USFS forest management plans
- Coordinate and initiate government-relations interaction for forest management plan alignment and generation of necessary MOUs
- Review and develop strategy and policy that addresses inholdings
- Gain input to / align with State/federal acquisitions policy and strategies—relates directly to inholdings



Agriculture

The goal of the agriculture multi-site strategy is threefold: successfully prevent excessive sediments and contaminants from entering targeted aquatic communities; successfully prevent incompatible agricultural practices or conversion, and to restore or reforest agricultural lands where applicable. It was generally agreed that agricultural activities have the greatest impacts on bottomland hardwood forest and aquatic systems; though it was also noted that agriculture-related stresses related to upland systems warranted review. The agriculture multi-site strategy addresses the following threats:

- Habitat destruction/conversion
- Habitat fragmentation
- Nutrient loading
- Sedimentation
- Altered Hydrologic Regime
- Non-point source pollution (i.e., FIFRA-related runoff)

The agriculture multi-site strategy addresses stresses emanating from three general types of agriculture. Each general type may require specific or custom approaches:

- Combined Animal Feeding Operation (CAFOs)
- Row Crops
- Pasture

Strategic action can be considered in terms of restoration and prevention activities. Prevention activities concern runoff prevention. Both restoration and prevention activities invite crosscutting partnerships with neotropical and game migrants, invasive species, fragmentation abatement, and compatible forestry incentives.

Multi-site strategies involving prevention action include:

- Identifying runoff areas in targeted watersheds
- Developing a sediment budget for targeted watersheds
- Develop TNC's roll as a source of credible information to relevant state and federal government sources; e.g., federal EPA, state DEQs, Soil and water agencies, and farm bureaus.
- Use roll as credible information source to initiate conversion disincentives at local, state, and federal regulatory and government levels.
- Link external relations and outreach activities with Compatible Forestry Initiative incentives

Multi-site strategies for agricultural restoration areas

- Identifying and partnering with existing programs, including but not limited to WRP, CRP, FWS, LWCF, Gulf Wings, DU, RC&D, NRCS
- Identifying restoration areas and best management practices (BMPs) for partnership involvement
- Promoting or supporting funds acquisition for FWS to restore agricultural lands
- Pursuing carbon sequestration on restoration/reforestation areas with conservation-centered carbon sequestration guidelines:



Action Items:

- Direct state and federal incentive programs towards PCA success; assess and ID strategic reforestation through existing programs.
- Pursue and direct disincentives to address conversion
- Actively participate in carbon sequestration implementation as well as rules and regulations.
- --coordinate runoff prevention items program w/ NRCS, state agencies

Fire

The Goal of the fire multi-site strategy is to restore the range of appropriate fire regimes where fire is a natural process at portfolio areas. The major stress addressed is alteration or removal of a natural fire regime, or inadequate or incorrect application of a prescribed fire practice. The greatest barrier to threat abatement is a misunderstanding on many levels of alteration of natural fire regime, as evident through the following sources:

- Lack of historic background or data of natural fire regimes
- Risk and liability issues/fear of loss of life, property, and wildland aesthetics
- Continuation of suppression-oriented management and policy

Restoration of a natural fire regime will occur in the public and private arenas. The multi-site fire restoration strategy should initiate fire restoration demonstration sites in both arenas; to do so, TNC must continue to build capacity for fire restoration, promote fire policy towards ecological restoration, educate policy makes as well as landowners and land managers. Additional external relations should promote contract burns for private landowners and investigate costshare efforts for burning. The multi-site strategy for this ecoregion will mirror the strategy and action of the national TNC fire restoration strategy, including adoption of modified measures of success:

- ID appropriate federal, state and local fire managers and ensure their education on the role of fire in maintaining biodiversity at those sites
- Restore fire to 25% of applicable portfolio conservation areas considered moderately to severely altered
- Participate in fire restoration demonstration projects at appropriate sites according to national plan.
- Promote fire restoration literature as an education tool for land managers and land owners.
- Incorporate standardized fire restoration and adaptive management protocols to appropriate portfolio conservation areas.

Roads and R-O-Ws/Road Construction

The goal of the roads/right of way (ROW) multi-site strategy is to prevent stresses caused by road/ROW construction by reducing road/ROW construction in targeted areas, and ensure roads/ROWs that are built and maintained in targeted areas are done so with the least impact possible. Stresses from road/ROW construction include:

- Habitat destruction
- Habitat fragmentation
- Sedimentation
- Altered Hydrologic Regime



• Non-point source pollution

Note that ROWs include all rights of way for transportation, utilities, and mineral extraction activities. The roads/ROW multi-site strategy is focuses on preventing additional road/ROW building in portfolio sites or applicable adjacent areas, and ensuring that roads/ROWs that are constructed with those areas minimally impact conservation targets. Much of the road/ROW strategy uses education and external affairs activities.

Prevention and minimal impact assurance will use

- Promotion and discussion of the ecoregional plan to identified partners, including
 - federal and state highway authorities.
 - state and local planning authorities,
 - heritage programs,
 - utilities entities
 - mineral extraction companies.
- Coordination with the compatible forestry initiative towards instituting best management practices (BMPs) when roadbuilding for forestry activities
- Use of access restrictions, where appropriate
- Establishment of TNC as reliable, science-based environmental data source to above audiences

There is opportunity for crossover of management responsibility here to the compatible forestry multi-site strategy and the fire multi-site strategy. Fire implementers will incorporate the roads/ROW strategy when working with stakeholders to educate and develop procedures for burning around utility and extraction ROWs. Compatible forestry initiative implementers will incorporate compatible road building and maintenance BMPS when working with public, private, and forest partners. There is further opportunity for crossover with the freshwater aquatics multi-site strategy in working with road/ROW stream crossings to ensure their accessibility in ephemeral, high-order, or headwater streams.

An immediate need for implementation of this multi-site strategy was realized in the planning for the I-69 corridor, which will run through the ecoregion. Strategy implementers will attempt to ensure I-69 impacts UWGCP portfolio sites minimally if at all, through preventative planning. Implementers will share the ecoregional plan's areas of significant biodiversity with all levels of appropriate planning entities and agencies.

Road Construction/ROW Action Items:

- Develop federal partnerships—esp. SENRLG
- Develop TNC's information lobbying capacity at the division and state level to all relevant partners. Develop MOUs for early preventative planning.
- Share PCAs with state heritage and DOTs,

Dams/Reservoirs

The goal of the Dams/Reservoirs multi-site strategy is to ensure no new dams, reservoirs, or impoundments are constructed in the ecoregion, and to promote a conservation regime at existing altered systems. The threats addressed through this multi-site strategy are:



- Altered Hydrologic Regime
- Habitat destruction/conversion
- Habitat fragmentation
- Thermal pollution

Prevention and compatible use of existing structure are again the two directions of action for this multi-site strategy. As a preventative measure, again a major element of this strategy is the establishment of TNC as a data source, and the use or preventative planning through promotion/sharing of the areas of significant biodiversity to all appropriate entities, including

- Levee boards,
- River and water authorities
- Drainage districts
- Regional planning groups

Plan implementers should first prioritize areas where new construction will be most damaging—i.e., where a new dam or reservoir would constitute a "killer threat." MOUs could be created for eligible priority areas to be purchased and transferred to federal entities to discourage new construction, currently a provision in federal regulations. A crossover to agricultural BLM action items exists here, in that BLH areas to be acquired and transferred to federal entities should be prioritized in an effort to discourage new reservoir sites. External relations should build cooperation with FWS towards this action item.

As an external relations activity, promotion of the economic benefits of alternative water use regimes should be initiated.

Additional crossover activity exists with the Roads/ROW Construction Multi-Site Strategy, in the promotion of TNC Areas of Significant Biodiversity and availability of TNC as an impartial reliable science-based information source. Preventative planning can be occur through involvement with the Southeast Natural Resource Leaders Group (SENRLG).

Working with existing structures should involve the identification of impoundments affecting priority areas of significant biodiversity, determining natural range and variation of instream flow, and finally working with impoundment authorities towards a flow restoration program.

Action items under the dams and reservoirs multi-site strategy include:

- Work with water/reservoir authority to restore natural range and variation of instream flows
- ID and manage for conservation areas slated for impoundment; prioritize PCAs for this planning.
- Investigate and determine water policy for each state; develop information lobbying capacity here as well

Residential/Commercial Development

The goal of the residential/commercial development multi-site strategy is to promote sustainable development throughout the ecoregion. The threats addressed by this strategy are:

Habitat destruction/conversion



- Habitat fragmentation
- Sedimentation
- Non-point source pollution
- Point-source pollution (sewage)

The success of this multi-site strategy lies primarily in preventative measures. As such, a number of partnership opportunities are available towards implementation.

- Tax incentives
- Forest Legacy Programs
- Zoning board influence
- Wildlife exemptions
- External relations and highest/best use category avoidance
- Local land trust development

Crossover exists in this strategy again with the external relations work done under the sustainable forestry strategy towards state-level development of forest legacy programs. Crossover also exists in preventative planning for Roads/ROWs that provide development access to priority areas. External relations are primarily focused on local, county and regional outreach: reclassification of property tax/assessment and zoning use of highest/best use formats; revising state, county or local tax incentives away from sprawl and towards urban redevelopment; property tax wildlife exemptions; and work with state agencies towards focused wildlife exemption incentives. Opportunities with local land trusts, in fostering or partnering, exist; assistance may also be available from state DEQ outreach offices, such as the Arkansas Watershed Advisory Group. In certain areas, it may be beneficial to promote TNC-friendly individuals towards zoning board seats.

Action items include

- Develop state forest legacy programs towards PCAs
- Address tax incentives/disincentives and additional opportunities for informational lobbying
- Identify existing local land trusts and watershed groups as well as areas where local land trusts or watershed groups would be beneficial.
- Identify areas where TNC members or partners can provide tangible benefits by sitting on zoning boards to tax boards.

Invasive Species

The goal of the invasive species multi-site strategy is prevent damage or conversion to native species and communities by minimizing invasive species' spread and exposure. Invasive species strategy addresses the following threats:

- Altered composition/structure
- Excessive Herbivory
- Altered Hydrologic Regime
- Altered Fire Regime



Multi-site management of invasive species will again take the form of both a preventative and active stewardship strategy. The species and their corresponding damage or potential damage from invasive species needs to be identified at areas of significant biodiversity; buffer areas may be required as well. The invasive species workgroup will identify these species and prioritize the conservation areas for action. At sites invasive species control measures will be instituted if the have not already. There exists an opportunity for strategic crossover again between the invasives and the fire restoration multi-site strategy. Preventative actions may also include external relations towards providing information to state agriculture, wildlife, and trade authorities on preventing certain invasive species from entering a state, and focused education of industry and wildlife professionals towards the use, release, or control of invasive species.

Action Items:

- Identify "bad exotics" i.e., those altering community structure
- Identify portfolio conservation areas at risk from identified invasive species
- Determine distribution of invasives concerned
- Establish partners towards removal/prevention of invasives at PCAs
- Work with other multi-site strategies that address invasives

Data Gaps

Identification and conclusion of data gaps were determined to be a multi-site strategy by the implementation group as the lack of data in certain areas was seen as an impediment for action items under other strategies. The goal of the data gaps multi-site strategy is to identify and fill data gaps preventing the full or accurate execution of other multi-site strategies. The following data gaps were raised during the implementation meeting:

- Aquatic community type and flow requirements for small and large rivers
- Determine role of ground water and aquifer action in surface water related action items: specifically as it relates to agriculture and forestry to include withdrawal as well as point source/non-point source contribution factors. Determine effects of groundwater depletion on terrestrial and aquatic communities
- Identify invasives to be managed, determine extent and potential damage, distribution.
- Identify industrial forestry landholders in portfolio conservation areas
- Identify agricultural uplands composition, location, historic context; determine multi-site strategic implications, if any.
- Determine composition, saturation, application, structure, longevity of FIFRA—related runoff (i.e., any chemical regulated by FIFRA) and its effects on targeted species and communities. Determine Best Management Practices as necessary.
- Identify and fill data gaps that TNC's partners may have on sensitive areas as well as potential mitigation areas (i.e., provide federal, state and local transportation authorities science based data on TNC-identified areas of significant biodiversity towards prevention of fragmentation as well as reception of mitigation efforts).
- Inventory targets not meeting goals from ecoregional plan– primarily crayfish, mussels, and xeric sandhill plants. CBC staff and multi-site strategy leads should review plan and determine applicable targets.



- Determine extent of migratory bird data gaps and partner with relevant agencies/entities to address. Continue partnership with Lower Mississippi River Valley Joint Venture Group (LMRVJVG) Habitat evaluation/Landscape Analysis
- Fill data gaps ecoregion-wide that were identified in the planning process, including targets and viability. Seek additional funding or partnerships as necessary. Though important, this data gap should not prevent multi-site strategies from moving towards implementation.
- Identify additional partners towards multi-site strategy implementation including academic and local county, state, regional, and federal partners.
- As measures of success at portfolio sites will incorporate biodiversity health, threat abatement, and program capacity, determine data gaps for each three areas per site that are not filled by a multi-site strategy and work towards their conclusion.



UWGCP Ecoregional Plan June 2002 page 33

Multi-Site Strategies Reference and Comparison Table

Multi-Site Strategy Compatible Forestry Initiative	Goal: Manage all applicable viable portfolio sites through compatible forestry towards a targeted structure/composition within a functional landscape Establish TNC credibility as a forestry stakeholder / player through data, meaningful forest product, and conservation results	Short-Term Objective: Begin initiative; identify partners, choose demonstration sites and begin management actions; design monitoring protocol for results meaningful to partners.	Long-Term Objective: Use demonstration sites in PNFLO, industrial, public lands to show compatible forestry is economically and ecologically feasible.
	Threats addressed: Altered composition/structure Habitat destruction/conversion Habitat fragmentation Nutrient loading Sedimentation Overall Action Items: Certification Compatible forestry Public lands management (fire, roads, forestry practices, liaison (MOUs), Demonstration sites	 Year 1 Action Items: ID and categorize landholders in PCAs ID appropriate national level programs at state-level implementation and state-level program eligibility (i.e., forest legacy); initiate activities towards making compatible forestry economically attractive to private and industrial partners Develop relations with extension services ID criteria and monitoring protocol for meaningful data gathering and economic assessment input; initialize monitoring at demo site Begin development of compatible forestry initiative at 1 PCA; write business plan Initialize focused/useful economic assessment 	 Year 3 Action Items Attain functional compatible forestry initiative site representing each landowner group; public, industrial, PNIFLOs Implement tax/government incentives so that compatible forestry is more attractive to landowners Provide results of national-level cooperation in initiative Develop relationships with regional partners Have compiled initial 2 years of monitoring data towards economic assessment

page 34



Multi-Site Strategy: Compatible Agriculture	Goal Prevent soils and contaminants from entering water system. Prevent incompatible conversion. Pursue restoration/reforestation of agricultural lands.	 Short-Term Objective Develop specific agriculture action strategies (see below) and link initiative with compatible forest and aquatic strategies. Establish compatible agriculture as desirable agricultural management option to identified partners; grow support for TNC as an agriculture partner/friend. 	Long-Term Objective Establish TNC as credible carbon sequestration entity for BLH restoration/ reforestation Lead carbon sequestration efforts for conservation Establish TNC as agricultural runoff / conversion solution source	Overall Action Items Direct state and federal incentive programs towards PCA success; Assess and ID strategic reforestation through existing programs. Pursue and direct disincentives to address conversion and
	Threats Addressed Habitat destruction/conversion Habitat fragmentation Nutrient loading Sedimentation Altered Hydrologic Regime Non-point source pollution (FIFRA-related runoff)	 Year 1 Action Items Develop runoff prevention strategy; ID runoff prevention areas Develop bottomland hardwood (BLH) restoration and reforestation (R&R) strategy; identify agencies and partners Develop link to compatible forestry Develop feasible carbon sequestration action plan and biodiversity parameters/ considerations Ensure exported biodiversity specifications used in carbon sequestration policy ID external affairs functions: strategic watershed review Determine sediment budget and link information with appropriate partners, agencies Export runoff prevention and BLH R&R strategies to appropriate partners, stakeholders ID of preventative and R&R watersheds with sediment and nutrient budget and restoration characterization goals ID of partners and business plan for approach 	 Year 3 Action Items Show positive ecological influence in carbon sequestration guidelines Establish working agreements or MOUs with local, state and federal agencies involved with BLH R&R efforts Develop BLH R&R pilot sites in Identified areas with carbon sequestration elements. Successful reduction in sedimentation and nutrification by amount determined in year 1 at target sites. Have developed conversion strategy with active partnerships 	fragmentation • Actively participate in carbon sequestration implementation as well as regulations and standards-making.



Multi-Site Strategy Fire Restoration Program	Goal Restore range of appropriate fire regimes where fire is a natural process to all applicable areas	Short-Term Objective Build capacity for fire restoration Reduce number of moderately to severely altered sites Begin education and policy actions Initiate cooperative programs	 Long-Term Objective Eliminate site status of moderately to severely altered Show progress in education and policy arenas through MOUs, education attendance; show cooperative burn partners 	Overall Action Items Promote fire policy towards ecological restoration Educate policy makers, landowners, land managers Promote contract burns
	 Threats Addressed Alteration or removal of natural fire regime (habitat alteration) Inadequate or incorrect application of a prescribed fire practice 	 Year 1 Action Items Restore fire regime to 25% applicable portfolio sites considered moderately to severely altered Enroll at least 3 participants from each private, public landowner representation in cooperative burning or education programs s 	 Year 3 Action Items Restore fire to 50% of applicable portfolio sites considered moderately to severely altered; by 5th year, to 100% of same. Show MOUs or contracts 	Promote costshare efforts



Multi-Site Strategy Roads/R-O-W Construction	Goal Reduce road/ROW-based stresses through reduction in targeted areas, ensure road/ROWs that are built are maintained compatibly Threats Addressed Habitat destruction Habitat fragmentation Sedimentation Nonpoint source pollution	Short-Term Objective Develop TNC's role as science-based info provider to targeted sources; ensure PCAs not damaged by Road/ROW construction Year 1 Action Items Develop presence as science-based resource/partner to state DOTs and federal partners Ensure TNC listed as concerned party for all ROW/road EISs near PCAs Participate in federal joint preventive planning/mitigation effort Establish MOUs w/ state DOTs towards receipt of mitigation consideration for other new roads/ROWs Review procedure and enforcement of ecologically compatible BMPs concerning runoff by state; determine additional action as necessary ID all stream crossing that inhibit fish movement	Long-Term Objective Divert any new road/ROW from PCAs; ensure existing roads/ROWs in PCAs are maintained compatibly Year 3 Action Items Management agreements with owners of all ROWs in PCAs Establish TNC science to state DOTs, MOUs for recognition of PCAs Crossover action with compatible forestry In appropriate PCAs, ensure accessibility for large wide- ranging targets in preparation of reintroduction Identify existing stream crossings that inhibit fish migration and retrofit Work with DOT, federal partners to ensure new stream crossings are compatible	 Overall Action Items Develop TNC's role in I-69 planning and mitigation Develop relationship with state DOTs Comment on any proposed roads/ROWs affecting PCAs Work with compatible forestry initiative to ensure logging roads and public roads in state/national forests are constructed maintained compatibly Work with fire initiative to determine BMPs for prescribed burning around utility / extraction ROWs



Multi-Site Strategy Dams / Reservoirs	Goal Promote conservation regime in altered systems affecting PCAs Ensure no new impoundments	Short-Term Objective Bring ecological management regime to existing impoundments	Long-Term Objective Bring all existing PCA-related impoundments under ecological management Prevent any new impoundments to	Overall Action Items ID PCAs where new impoundments would be "killer threats" ID PCAs where current impoundments cause thermal
	Threats Addressed Altered hydrologic regime Habitat destruction Habitat fragmentation Thermal pollution	Year 1 Action Items Identify impoundments that could affect PCAs Identify areas where impoundments are being considered that could affect PCAs Develop ecological management MOUs for half of existing impoundments Continue Development of TNC's role as science source and mediator in impoundment issues	Year 3 Action Items All ecological management MOUs developed Use monitoring from ecologically-managed impoundments to promote further activity as necessary Continue TNC's role as science-based info source/mediator; promote alternative water management regimes	pollution and flow issues Develop and execute MOUs for PCA-related impoundments;



Promote sustainable development throughout the development throughout the ecoregion. Prevent development from threatening PCAs					
Non-point source pollution Point-source pollution (sewage) Non-point source pollution (sewage) Nok LA through (propress towards eliminating (highest/best use" concept (sexablish 1 additional state watershed advisory group or equivalent Non-point source pollution (sewage) Nok LA through (propress towards eliminating (highest/best use" concept (sexablish 1 additional state watershed advisory group or equivalent Non-point source pollution (sewage) Nok LA through (propress towards eliminating (highest/best use" concept (sexablish 1 additional state watershed advisory group or equivalent Non-point source pollution (sewage) Nok LA through (propress towards eliminating (highest/best use" concept (sexablish 1 additional state watershed advisory group or equivalent Non-point source pollution (sewage) Nossist in placing partners or representatives on local zoning boards; establish influence on zoning boards in areas where PCAs are most at risk of incompatible development. Involve national external affairs to raise awareness of issue and begin partnership/education at	esidential/ ommercial evelopment	Promote sustainable development throughout the ecoregion. Prevent development from threatening PCAs Threats Addressed Habitat destruction/conversion Habitat fragmentation Sedimentation Non-point source pollution Point-source pollution	Establish sustainable development as a priority for TNC; establish TNC as credible partner in topic Year 1 Action Items Identify potential partners at all scales Identify tax and zoning opportunities Show influence to state forest legacy programs in AR, TX, OK, LA through compatible/sustainable measures Identify tax incentive/disincentive opportunities and contacts in states; develop state/local/regional incentive/disincentive strategy Identify existing local land trusts and watershed groups near/in all PCAs; begin/strengthen relationships Assist in establishing new land trusts/watershed alliances where needed	Show measurable influence in planning, education fields concerning sustainable development Year 3 Action Items Establish partnerships with land trusts and watershed alliances at related to half of all PCAs Reduce tax unsustainable incentives; enhance sustainable development incentives; show progress towards eliminating "highest/best use" concept Export watershed advisory group to other state governments; establish 1 additional state watershed advisory group or equivalent Assist in placing partners or representatives on local zoning boards; establish influence on zoning boards in areas where PCAs are most at risk of incompatible development. Involve national external affairs to raise awareness of issue and	legacy programs towards PCAs Address tax incentives/disincentives an additional opportunities for local lobbying Identify existing local land trusts and watershed groups; also areas where such entities would be beneficial.



Multi-Site Strategy Invasive Species	Goal Prevent damage or conversion to native species and communities by minimizing invasives' spread and eliminating invasives at PCAs Threats Addressed Altered composition/structure Excessive herbivory Altered hydrologic regime Altered fire regime	Short-Term Objective Identify and begin elimination of invasives at all PCAs Year 1 Action Items Identify type and extent of invasives and damage at PCAs Initialize activity at all PCAs not already active in invasives control Establish ecological methods as preferred control where necessary Identify and propagate local partnerships in invasives control (e.g., LA's hogs)	Long-Term Objective Develop partnerships/programs to ensure exposure to invasives is minimized at all PCAs. Year 3 Action Items Positively influence state governments in invasive species control measures (e.g., TX parks and wildlife) Secure funding from state agencies towards control	Overall Action Items Identify "bad exotics" Identify PCAs at risk Determine distribution, extent of damage from exotics Establish partners towards removal/prevention of invasives at PCAs Work with other multi-site strategies that address issue
Multi-site Strategy Data Gaps	Goal Identify and conclude data gaps	Short-Term Objective Address data gaps identified in this iteration of ecoregional plan for UWGCP	Long-Term Objective Show significant progress, if not conclusion, to all data gaps listed in this iteration of plan	Overall Action Items See list in section in ecoregional plan
The Mature Conservancy.	UWGCP Ecoregional Plan	June 2002	page 40	

Threats Addressed Conservation inaction at PCAs where data gaps occur	 Year 1 Action Items Fully describe aquatic communities Identify invasives to be managed Identify industrial forestry landowners, PNIFLOs in PCAs Characterize uplands agriculture Characterize/complete data gaps on sensitive areas for partners; include potential mitigation areas Inventory targets not meeting goals from ecoregional plan; primarily crayfish, mussels, xeric sandhill plants Characterize target crayfish habitat and life ecology Determine level/extent migratory bird gaps and partner with relevant agencies Fill data gaps relating to target Identify partners on all levels as called for in above multi-site strategies 	 Vear 3 Action Items Determine role of groundwater and aquifer action in surface water related action items, specifically related to agriculture and forestry Determine effects of GW depletion on terrestrial and aquatic communities Determine composition, saturation, application, structure, longevity of FIFRA related runoff and BMPs 	



Ecoregional Boundary and Management Decisions

The management regime of certain areas of the UWGCP will be changed due to various terrestrial and aquatic community requirements, which are described below. Graphic representations of these agreements appear in Appendix 2.

<u>Bayou Bartholomew</u>. Previously the Bayou Bartholomew watershed was divided by the ecoregional boundary between the UWGCP and the Mississippi River Alluvial Plain (MSRAP). Until this boundary is officially changed, UWGCP will be considering the entire Bayou Bartholomew watershed as defined by EPA Hydrologic Unit Catalog number 8040205 under its management strategy. UWGCP conservation planning in this watershed will be coordinated with management efforts in MSRAP.

Longleaf Pine. An 420-square-mile piece of longleaf pine community in Bienville Parish, Louisiana, was previously included in the UWGCP. This area contains viable longleaf pine, xeric woodland, baygalls and bayhead communities, and Louisiana Pine Snake, Yellow Brachycercus mayfly, Red-Cockaded Woodpecker, Soxman's milk-vetch, and Mohlenbrock's Umbrella-sedge occurrences. As the defining physiographic feature between upper and lower gulf coastal plains, it was determined that this longleaf pine community should be managed under the Lower West Gulf Coastal Plain's conservation strategies.

Red River West. The Red River and its drainage within HUCs 11140101, 11140103, 11140102, and 11140105 will not be managed under this ecoregional plan. This area of the Red River is more closely aligned with the higher stream reaches upriver and the communities are more aligned with the neighboring ecoregion. Aquatic occurrences in this reach are more representative of upstream communities and are not typical of the Red River in the UWGCP.

In an effort to promote management consistency across ecoregional lines, and recognizing that some communities and portfolio conservation areas are shared by ecoregions, UWGCP planners have made an effort to delineate those areas and work with surrounding ecoregions to jointly form and implement conservation strategies. Those areas include:

WGCP Central Sabine National Forest Weches Glades Angelina River Bottoms, West Long King Creek

Davy Crockett National Forest (RCW cluster)
Sabine National Forest (RCW cluster)
Jackson/Bienville Wildlife Management Area



Conservation Goals: Methodology Issues

<u>Use of EOs.</u> Expert teams used lists of state tracked, State ranked, federally listed, and globally ranked species to create target lists, the results of which were used to query state heritage data for element occurrences (EOs). The ecoregional planning conceptual process required the results of these EO requests to be analyzed for viability, and expert teams would then use viable EOs as the foundation from which to build conservation portfolio sites. Please see Appendix 3, Data Management Plan/Methodology for a detailed explanation of the process. Please see Appendix 10 for a list of expert teams.

Significant EO-related data gaps related to state heritage program data were recognized during the viability process. Common data gaps encountered included data missing on individual elements or occurrences, tracking inconsistencies between participating states, or the obsolescence of EOs (i.e., last observation over 20 years). Please see Appendix 4, Data Gaps and implications section for a full discussion.

Overall all planning teams attempted to set quantitative conservation goals. Target goals that defaulted to "all viable" were then given a minimum amount of 5 for nonendemic and 10 for endemic elements. In the rollout data, any conservation targets retaining an "all viable" goal were changed to the actual number of viable goals found.

When creating the portfolio conservation areas for the UWGCP, EOs were used as a threshold for consideration and as a measurement of the site. The primary selection factor for portfolio conservation areas was the ability to capture an ecological function, not simply a cluster of viable EOs. However, monitoring of the EOs at these ecologically functional sites will provide a measure of success for plan and site conservation implementation.

Due to the age and accuracy of heritage EO data, approximately 800 proto-EOs were generated based on technical team experience at a certain portfolio conservation area or citing from relevant literature. Initial proto-EOs were created for obsolete EOs where technical experts could vouch for their viability. Additional proto-EOs were built throughout the site selection process as the question "what other elements occur at this site?" was posed. Proto-EOs were generated during the initial site selection meeting and refined during both portfolio conservation area reviews following that session.

Species distribution during target selection, and goal setting was derived from initial state heritage EO reports or ABI Natureserve data. Some distribution data was weighted according to an occurrence's global rank, as distribution data may not accurately reflect the abundance of a species; for example, though Red Cockaded Woodpeckers are considered widespread in distribution, they are either very rare and local throughout its range, or found locally (G3). Further, the Woodpecker is federally listed as endangered, yet its distribution is ranked as widespread.

Many of the portfolio sites, if properly managed, will provide habitat for species currently extirpated at those sites and possibly in the region. Such management occurs at the site



conservation plan level, but effort should be made in future iterations of this plan to identify, discuss, and manage for those extirpated elements. Further, some sites or parts of sites were created as "placeholder" sites if: insufficient data for habitats or species existed; an element occurrence was non-viable or unverified, yet experts knew of adjacent viable habitat for that element not yet recorded; or if habitat or type locality indicated restoration possibilities for elements. The identity and extent of permanence of these sites will become evident during each site conservation planning event.



UWGCP Ecoregional Plan

List of References

Anderson, Mark; Pat Comer; Dennis Grossman, Craig Groves; Karen Poiani; Marion Ried; Rick Schneider; Barbara Vickery; Alan Weakley. 1999. *Guidelines for Representing Ecological Communities in Ecoregional Plans*. The Nature Conservancy, Arlington, VA.

Bailey, R.G., P.E. Avers, T. King, and W.H. McNab (editors), 1994. *Ecoregions and subregions of the United States*. Map and metadata (scale 1:7,500,000). U.S. Department of Agriculture, Forest Service.

Becker, Charles M., 1998. *Pine Bluff Arsenal Integrated Natural Resources Five Year Management Plan*. Pine Bluff Arsenal, Pine Bluff, AR.

Bernard, Hugh A., and Rufus J. LeBlanc. 1965. "Resume of the Quaternary Geology of the Northwestern Gulf of Mexico Province." In *Quaternary of the United States*, Princeton University Press, 1965, Princeton, NJ.

Buchanan, Thomas M. 1999. Occurrence and Distribution of Juvenile Alabama Shad, Alosa alabamae, in the Ouachita and Little Missouri Rivers of Arkansas in 1999. Final Report to the U.S. Department of Agriculture Forest Service, Ouachita National Forest, Hot Springs, AR.

Burget, Mark, Betsy Neely, et al., 1998. *Central Shortgrass Prairie Ecoregional Plan*. The Nature Conservancy, Colorado Field Office. Boulder, CO.

Brown, Stephen; Catherine Hickey; Brian Harrington; eds., 2000. *United States Shorebird Conservation Plan*. Manomet Center for Conservation Sciences. Manomet, MA.

Campbell, Julian C.; Lance S. Peacock; Stephen A. Walker; 1997. *Pine Bluff Arsenal Survey of Threatened and Endangered Plants, Vegetation, and Natural Areas.* The Nature Conservancy, Arkansas Field Office, Little Rock, AR.

Clark, Tim W., 1994. "Restoration of the Endangered Black-Footed Ferret: a 20-Year Overview." in *Restoration of Endangered Species: Conceptual Issues, Planning, and Implementation*. Bowles, Marlin L., Whelan, Christopher J., eds. Cambridge University Press, Cambridge, UK.

Davidson, Christopher L., 1997. *Analysis of Mussel Beds in the Little Missouri and Saline Rivers, Blue Mountain, Ozark and Dardanelle Lakes, Arkansas*. Graduate Thesis. Arkansas State University, Jonesboro, AR.

DeLay, Linda; Roslyn O'Conner; Joe Ryan, 1993. *U.S. Fish and Wildlife Service Recovery Plan, Lindera melissifolia*. U.S. Fish and Wildlife Service, Atlanta, GA.

Groves, Craig; Laura Valutis; Diane Vosick; Betsy Neely; Kimberly Wheaton; Jerry Touval; Bruce Runnels; 2000. *Geography of Hope: Second Edition*. The Nature Conservancy, Arlington, VA.



Foti, Thomas L., 1990. *The Vegetation of Saratoga Landing Blackland Prairie*, Proceedings Arkansas Academy of Science, Vol. 44, Fayetteville, AR.

Foti, Thomas L.; Gerald Hanson, 1992. *Arkansas and the Land*. The University of Arkansas Press, Fayetteville, AR.

Hamel, Paul B., *The Land Manager's Guide to the Birds of the South*. U.S. Forest Service, Southern Region, Atlanta, GA, and The Nature Conservancy, Southeastern Resource Office, and Chapel Hill, NC.

Harris, John L., 1987. "Distribution and Status of Rare and Endangered Mussels in Arkansas," in *Proceedings of the Arkansas Academy of Science*, Vol. 41. Fayetteville, AR.

Harris, John L.; Mark E. Gordon, (no date). *Arkansas Mussels*. Arkansas Game and Fish Commission, Little Rock, AR

Haygood, John L., 1997. *Integrated Natural Resources Management Plan, Barksdale Air Force Base, Louisiana*. 2nd Civil Engineer Squadron, Barksdale Air Force Base, LA.

Howells, Robert G., 2000. *Declining Freshwater Mussels: Rare in Texas*. Paper for the Texas Parks and Wildlife Department, Hart of the Hills Research Station, Ingram, TX.

Hunter, William C., 1998. *Identifying Priority Bird Species for Conservation Attention Within the Southeastern U.S., Puerto Rico, and Virgin Islands as identified through the Partners in Flight (PIF) Prioritization Process.* U.S. Fish & Wildlife Service, Atlanta, GA.

Hood, Ron., 1995. *Natural Resource Management Plan for Naval Space Surveillance Field Station, Lewisville, AR.* U.S. Naval Space Command, Dahlgren, VA.

Jordan, Dennis; Tom Logan; Suzette Kimball; Jim Stevenson, 1995. *U.S. Fish and Wildlife Service Recovery Plan, Felis concolor coryi*. U.S. Fish and Wildlife Service, Atlanta, GA.

Jordan, Robert A., Kimberly S. Wheaton, Wendy M. Wieiher, 1995. *Assessment of the Potential Effects of Army-Wide Management Guidelines for the Red-Cockaded Woodpecker on Associated Endangered, Threatened, and Candidate Species*. The Nature Conservancy, Chapel Hill, NC, 1995.

Keys, J.E. Jr., C.A. Carpenter, S.L. Hooks, F.G. Koeneg, W.H. McNab, W.E. Russell, and M.L. Smith. 1995. *Ecological units of the eastern United States--first approximation*. Technical Publication R8-TP 21. Map (scale 1:3,500,000), U.S. Department of Agriculture, Forest Service, Atlanta, GA.

Lennartz, M. R., 1985. U.S. Fish and Wildlife Service Recovery Plan, Picoides borealis. U.S. Fish and Wildlife Service, Atlanta, GA.



Leslie, M.; G.K. Meffe; J.L Hardesty; D.L. Adams; 1996. *Conserving Biodiversity on Military Lands: a Handbook for Natural Resources Managers*. The Nature Conservancy, Arlington, VA.

MacPherson, James A. 2000. Sikes Act Cooperative Agreement on the Integrated Natural Resource Management Plan for the Longhorn Army Ammunition Plant. Longhorn Army Ammunition Plant, Karnack, TX.

McEachern, Katheryn A.; Marlin L. Bowles; Noel B. Pavlovic, 1994. "A Metapopulation Approach to Pitcher's Thistle Recovery in Southern Lake Michigan Dunes" in *Restoration of Endangered Species: Conceptual Issues, Planning, and Implementation*. Bowles, Marlin L., Whelan, Christopher J., eds. Cambridge University Press, Cambridge, UK.

McFarland, J.D., 1998. AGC Information Circular no. 36: *Stratigraphic Summary of Arkansas*. Arkansas Geologic Commission, Little Rock, AR.

McInnis, N.C., et al. 1995. Louisiana Army Ammunition Plant Threatened and Endangered Species Natural Areas Survey Final Report. The Nature Conservancy, Louisiana Field Office, Baton Rouge, LA.

McInnis, N.C., et al. 1997. Barksdale Air Force Base Threatened and Endangered Species Natural Areas Survey Final Report. The Nature Conservancy, Louisiana Field Office, Baton Rouge, LA.

Morris, William; Daniel Doak; et. al.,1999. *A Practical Handbook for Population Viability Analysis*. The Nature Conservancy, Arlington, VA.

NatureServe: An online encyclopedia of life [web application]. 2001. Version 1.5. Arlington, Virginia, USA: Association for Biodiversity Information. Available: http://www.natureserve.org/

Northern Tallgrass Prairie Ecoregional Planning Team, 1998. *Ecoregional planning in the Northern Tallgrass Prairie ecoregion*. The Nature Conservancy, Midwest Regional Office, Minneapolis, MN.

National Oceanic and Atmospheric Administration (NOAA), 2001a. National Weather Service Climactic Data Summary, Shreveport Weather Station data WebPages: http://www.srh.noaa.gov/shv/climate/

National Oceanic and Atmospheric Administration (NOAA), 2001b. National Weather Service Climactic Data Summary, Southern Region Climactic Data WebPages: http://www.srh.noaa.gov/data/new/clm/newclmshv.1.txt

Orzell, Steve L. and David D. Diamond, 1992. *U.S. Fish and Wildlife Service Recovery Plan, Lesquerella pallida*. U.S. Fish and Wildlife Service, Albuquerque, NM.

Pashley, David N.; Carol J. Beardmore; et al., 1999. *Partners in Flight. Conservation of Land Birds of the United States*. The American Bird Conservancy. The Plains, VA.



Patterson, Pat; East Gulf Coastal Plain Core Team, et. al., 1999. East Gulf Coastal Plain Ecoregional Plan. The Nature Conservancy, Mississippi Field Office, Jackson, MS.

Pittman A.B., 1993. U.S. Fish and Wildlife Service Recovery Plan, Geocarpon Minimum. U.S. Fish and Wildlife Service, Jackson, MS.

Posey, William R. 1997. Location, Species Composition and Community Estimates for Mussel Beds in the St. Francis and Ouachita Rivers in Arkansas. Graduate Thesis, Arkansas State University, Jonesboro, AR.

Pyne, S.L., 1982. Fire in America: A Cultural History of Wildland and Rural Fire. Princeton Univ. Press. Princeton, NJ.

Raithel, Christopher, 1993. U.S. Fish and Wildlife Service Recovery Plan, Nicrophorus americanus. U.S. Fish and Wildlife Service, Concord, NH.

Ricketts, T. H., E. Dinerstein, D. M. Olson, and C. J. Loucks. 1999. *Terrestrial ecoregions of North America: A conservation assessment*. World Wildlife Fund, Washington, DC.

Robison, Henry W., 1997. An Inventory of the Crayfishes of Pine Bluff Arsenal, Jefferson County, Arkansas. The Nature Conservancy, Little Rock, AR.

Robison, Henry W., 2000a. *Arkansas Fish Database* (CD-ROM). South Arkansas University, Monticello, AR.

Robison, Henry W., 2000b. *An Inventory of the Fishes of the Pine Bluff Arsenal, Jefferson County, Arkansas*. The Nature Conservancy, Arkansas Field Office, Little Rock, AR.

Robison, Henry W., Robert T. Allen, 1995. *Only in Arkansas*. University of Arkansas Press, Fayetteville, AR

Robison, Henry W., Thomas M. Buchanan, 1988. *Fishes of Arkansas*. University of Arkansas Press, Fayetteville, AR.

Shepherd, William, ed. 1984. *Arkansas Natural Heritage*. August House Publishing, Little Rock, AR.

Sidle, John G., 1990. *U.S. Fish and Wildlife Service Recovery Plan, Sterna Antillarum*. U.S. Fish and Wildlife Service, Grand Island, NE.

Taulman, James F.; William Vermillion; Robert D. Ford, 1998. *Partners In Flight: The West Gulf Coastal Plain Bird Conservation Plan*. The American Bird Conservancy. The Plains, VA.

Turner, Rick, 2000. West Gulf Coast Plain Ecoregional Plan. The Nature Conservancy, Texas Field Office, San Antonio, TX.



- U.S. Census Bureau, 1999. *USA Counties 1998: Statistical Abstract Supplement*. (CD-ROM) U.S. Department of Commerce, Washington, DC.
- U.S. Environmental Protection Agency, 1998. *Better Assessment Science Integrating Point and Nonpoint Sources* (BASINS version 2.0 CD-ROM and User's Manual). U.S. Environmental Protection Agency, Office of Water, Washington, DC.
- U.S. Geological Service, 1998. *A Gap Analysis of Arkansas*. (CD-ROM). U.S. Department of the Interior, Washington, DC.

Vidrine, Malcolm F., 1993. *The Historical Distributions of Freshwater Mussels in Louisiana*. Gail Q. Vidrine, Eunice, LA.

Wilson, Lawrence A., 1995. *Land Manager's Guide to the Amphibians and Reptiles of the South*. U.S. Forest Service, Southern Region, Atlanta, GA, and The Nature Conservancy, Southeastern Resource Office, and Chapel Hill, NC.

Weakley, A. S., R. E. Evans, et al., 2000. *International Classification of Ecological Communities: Terrestrial Vegetation of the Southeastern United States. Ecoregion 40 Review Subset.* Report from Biological Conservation Datasystem and Working Draft of September 2000. Association for Biodiversity Information/The Nature Conservancy, Southern Resource Office, Community Ecology Group, Durham, NC.

Weaver, J. E. 1968. *Prairie plants and their environment. A fifty year study in the Midwest.* University of Nebraska Press. Lincoln. 276 pp.

Secondary Sources

Peter, L., et al., 1990. *Louisiana Army Ammunition Plant Cultural Resource Management Plan*. U.S. Army Corps of Engineers, Fort Worth District, Fort Worth TX., in McInnis, et. al., 1995.



Data Sources and reference Internet links:

The Nature Conservancy, Arkansas Field Office (http://nature.org/states/arkansas/)

The Nature Conservancy, Louisiana Field Office http://nature.org/states/louisiana/)

The Nature Conservancy, Texas Field Office (http://www.texasnature.org/)

Association for Biodiversity Information (http://www.natureserve.org/)

Arkansas Natural Heritage Commission (http://naturalheritage.com/)

Texas Natural Heritage Inventory (http://www.texasnature.org/)

Oklahoma Biological Survey (http://www.biosurvey.ou.edu/)

Louisiana Natural Heritage Program (http://www.heritage.tnc.org/nhp/us/la/)

Oak Ridge National Laboratories (http://research.esd.ornl.gov/)

EPA enviromapper (http://www.epa.gov/enviro/html/em/index.html)

University of Arkansas at Monticello (http://www.uamont.edu/)

Arkansas Highway Department (http://www.ahtd.state.ar.us/)

Center for Advanced Spatial Technologies (http://www.cast.uark.edu/)

Microsoft Network Terraserver (http://terraserver.homeadvisor.msn.com)

Freshwater Initiative (http://www.freshwaters.org/ccwp/home.html)

Arkansas Game & Fish Commission (http://www.agfc.state.ar.us/)

Texas Natural Resource Conservation Commission (http://www.tnrcc.state.tx.us/)

Partners in Flight (http://www.partnersinflight.org/)

US Forest Service (http://www.fs.fed.us/land/pubs/ecoregions/)

USGS Generalized Geology of the Conterminous US: (http://geologic/usgeomet8.html)



List of Appendices

Appendix 1: Rollout Reports

Appendix 2: Maps

Appendix 3: Methodology and Data Management Plan

Appendix 4: Data Gaps

Appendix 5: Species target and goal lists Appendix 6: Ranking System Explanation Appendix 7: Partnerships and Contacts

Appendix 8: Target Management Crossover Opportunities with Other Ecoregions

Appendix 9: Target Additions for Next Iteration

Appendix 10: UWGCP Technical Teams, Budget, and Timeline

Appendix 11: List of Implementation Reference Material

Appendix 12: Explanation of Occurrences not Selected as Targets



UWGCP Ecoregional Plan

Appendix 1

Rollout Reports

Viable Conservation Target Occurrences - Goals (Summary)

Conservation Target Portfolio Occurrences by Taxa Type

Viable Target Occurrences captured by Conservation Areas

Viable Target Occurrences

Conservation Targets and Conservation Areas – Unknown Viability

Target Occurrences: Unknown Viability and Goals

Stresses and Sources of Stress by Site



UWGCP Viable Conservation Target Occurrences - Progress Toward Goals

Element Code	Scientific Name	Common Name	Global Rank	Goal	# of Viable Occurrences in Portfolio	# of Unknown Occurrences	# of Non- heritage Occurrences
ICMAL15180	Fallicambarus petilicarpus	CRAYFISH	G1	10			
ICMAL15190	Fallicambarus gilpini	CRAYFISH	G1	10			
ICMAL16010	Bouchardina robisoni	CRAYFISH	G1	5			
IMBIV07010	Arkansia wheeleri	OUACHITA ROCK-POCKETBOOK	G1	5	2	3	1
IMBIV24020	Leptodea leptodon	SCALESHELL MUSSEL	G1	5		1	
IMBIV37020	Potamilus amphichaenus	TEXAS HEELSPLITTER	G1	5	1		1
IMBIV39050	Quadrula fragosa	WINGED MAPLELEAF	G1	5	2		2
PDBRA1N1W0	Lesquerella pallida	WHITE BLADDERPOD	G1	5	5	1	1
PDMAL0H0E0	Hibiscus dasycalyx	NECHES RIVER MALLOW	G1	5	3	1	2
ICMAL15040	Fallicambarus strawni	CRAYFISH	G1G2	10			
IILEYC0310	Papaipema eryngii	RATTLESNAKE-MASTER BORER MOTH	G1G2	5	1		1
IMBIV31010	Obovaria jacksoniana	SOUTHERN HICKORYNUT	G1G2	10	4	5	4
IMBIV21150	Lampsilis powellii	ARKANSAS FATMUCKET	G1G2	5	2		2
IMBIV35270	Pleurobema riddellii	LOUISIANA PIGTOE	G1G2	5	1		1
ICMAL51020	Faxonella blairi	CRAYFISH	G2	5			
ICMAL11710	Orconectes maletae	CRAYFISH	G2	5			
ICMAL51040	Faxonella creaseri	CRAYFISH	G2	8			
ICMAL15020	Fallicambarus jeanae	CRAYFISH	G2	5			

Element Code	Scientific Name	Common Name	Global Rank	Goal	# of Viable Occurrences in Portfolio	# of Unknown Occurrences	# of Non- heritage Occurrences
IIPLE0B180	Leuctra paleo	ARKANSAS NEEDLEFLY	G2	10			
IIODO32160	Somatochlora margarita	TEXAS EMERALD DRAGONFLY	G2	8		6	
IMBIV47020	Villosa arkansasensis	OUACHITA CREEKSHELL	G2	5	2	12	2
IMBIV21110	Lampsilis abrupta	PINK MUCKET	G2	5	13		3
IMBIV10010	Cyprogenia aberti	WESTERN FANSHELL	G2	5	4		3
IMBIV35250	Pleurobema rubrum	PYRAMID PIGTOE	G2	8	39		2
PDBRA1L020	Leavenworthia aurea	GOLDEN GLADE CRESS	G2	12		41	
PDAST5X070	Liatris cymosa	BRANCHED GAY-FEATHER	G2	8	3		0
PMERI01040	Eriocaulon koernickianum	SMALL HEADED PIPEWORT	G2	5	4	1	
PDCAR15010	Geocarpon minimum	GEOCARPON	G2	5	2	31	
PDGEN01020	Bartonia texana	TEXAS SCREWSTEM	G2	5	2	1	1
PDLAU07020	Lindera melissifolia	PONDBERRY	G2	5		1	
ICMAL14E90	Procambarus regalis	CRAYFISH	G2G3	10			
IICOL42010	Nicrophorus americanus	AMERICAN BURYING BEETLE	G2G3	5	1	49	
IMBIV08010	Cumberlandia monodonta	SPECTACLECASE	G2G3	5	1		1
PMLIL200X0	Trillium texanum	TEXAS TRILLIUM / WAKEROBIN	G2G3	12	2	7	1
AAAAD12320	Plethodon kisatchie	LOUISIANA SLIMY SALAMANDER	G2G3	6		3	
PDRAN0M020	Thalictrum arkansanum	MEADOWRUE	G2Q	12	6	13	
PDROS0H5G0	Crataegus warneri	WARNER'S HAWTHORNE	G2Q	8		9	

Element Code	Scientific Name	Common Name	Global Rank	Goal	# of Viable Occurrences in Portfolio	# of Unknown Occurrences	# of Non- heritage Occurrences
PDBRA1L080	Leavenworthia texana	TEXAS GOLDEN GLADE CRESS	G2T1	5	1		1
ABNYF07060	Picoides borealis	RED COCKADED WOODPECKER	G3	5	13	107	4
ABPBX91050	Aimophila aestivalis	BACHMAN'S SPARROW	G3	5	3	2	2
AFCQC01010	Crystallaria asprella	CRYSTAL DARTER	G3	8	10	8	10
AFCJB28540	Notropis hubbsi	BLACKNOSE SHINER	G3	10	4		4
AFCQC01040	Ammocrypta clara	WESTERN SAND DARTER	G3	6	1	1	
IMBIV39040	Quadrula cylindrica	RABBITSFOOT	G3	5	1	14	
IMBIV35090	Pleurobema cordatum	OHIO PIGTOE	G3	5	1	9	1
PDSCR01130	Agalinis auriculata	EARLEAF FALSE FOXGLOVE	G3	5	1	1	
PMLIL1S030	Schoenolirion wrightii	SUNNYBELL	G3	5	13	5	
PMXYR01070	Xyris drummondii	DRUMMOND'S YELLOW-EYED GRASS	G3	5			
PDROS03040	Agrimonia incisa	INCISED AGRIMONY	G3	5		1	
PDMAL0A020	Callirhoe bushii	BUSH'S POPPY MALLOW	G3	5		3	
PDFAG05040	Quercus arkansana	ARKANSAS OAK	G3	5	13	21	
PMORC0Q0F0	Cypripedium kentuckiense	SOUTHERN LADY'S SLIPPER	G3	10	4	12	
PDFAB0F8C0	Astragalus soxmaniorum	SOXMAN MILK-VETCH	G3	5	9	26	5
PDFAB08080	Amorpha laevigata	SMOOTH INDIGOBUSH	G3	5			
PDBRA2G0R0	Streptanthus maculatus	CLASPING JEWELFLOWER	G3	10			
PDBRA1N020	Lesquerella angustifolia	THREE-LEAVED BLADDERPOD	G3	10		36	

Element Code	Scientific Name	Common Name	Global Rank	Goal	# of Viable Occurrences in Portfolio	# of Unknown Occurrences	# of Non- heritage Occurrences
PDAST7K060	Prenanthes barbata	BARBED RATTLESNAKE ROOT	G3	8	4	8	1
PDAST5X0X0	Liatris tenuis	SLENDER GAY-FEATHER	G3	5		2	
PDAST2L0E0	Coreopsis intermedia	GOLDEN WAVE TICKSEED	G3	5	5	10	
PMCYP061G0	Cyperus grayioides	ILLINOIS FLATSEDGE	G3	5	13	13	
PMCYP033K0	Carex decomposita	CYPRESSKNEE SEDGE	G3	5	1	3	1
PDCAR0U1V0	Silene subciliata	LOUISIANA CATCHFLY	G3	5		4	
PDFAB080C0	Amorpha paniculata	PANICLED INDIGOBUSH	G3?	5	1	8	1
ICMAL14560	Procambarus geminus	CRAYFISH	G3G4	6		2	
AFCJC04010	Cycleptus elongatus	BLUE SUCKER	G3G4	8	5	5	3
AFCBA01050	Atractosteus spatula	ALLIGATOR GAR	G3G4	5	1		1
AFCJB53010	Macrhybopsis aestivalis	SPECKLED CHUB	G3G4	5	3		3
AMACC08020	Corynorhinus rafinesquii	SOUTHEASTERN BIG-EARED BAT	G3G4	5	3	2	3
AMACC01030	Myotis austroriparius	SOUTHEASTERN MYOTIS BAT	G3G4	5		9	
IMBIV38040	Ptychobranchus occidentalis	OUACHITA KIDNEYSHELL	G3G4	5		18	
PDSAX0P060	Parnassia grandifolia	GRASS-OF-PARNASSUS	G3G4	5			
ARAAB02010	Macrochelys temminckii	ALLIGATOR SNAPPING TURTLE	G3G4	5	11	16	11
IMBIV39041	Quadrula cylindrica cylindrica	RABBITSFOOT	G3T3	5	4		
AAABH01010	Rana areolata	CRAWFISH FROG	G4	5	4	4	4
ABPBXA0030	Ammodramus henslowii	HENSLOW'S SPARROW	G4	5	2		2

Element Code	Scientific Name	Common Name	Global Rank	Goal	# of Viable Occurrences in Portfolio	# of Unknown Occurrences	# of Non- heritage Occurrences
ABPBX09010	Limnothlypis swainsonii	SWAINSON'S WARBLER	G4	5	7		7
ICMAL14500	Procambarus elegans	CRAYFISH	G4	5	2	2	
ICMAL51010	Faxonella beyeri	CRAYFISH	G4	5	1	3	
ICMAL15090	Fallicambarus caesius	CRAYFISH	G4	10			
AFCNB04270	Fundulus blairae	WESTERN STARHEAD TOPMINNOW	G4	5	3	10	3
AFCKA02040	Noturus eleutherus	MOUNTAIN MADTOM	G4	5	2	6	2
AFCJB28160	Notropis bairdi	RED RIVER SHINER	G4	5	1		1
AFCFA01020	Alosa alabamae	ALABAMA SHAD	G4	4	11		2
AFCAB01010	Polyodon spathula	PADDLEFISH	G4	5	5	9	5
AFCAA02020	Scaphirhynchus platorynchus	SHOVELNOSE STURGEON	G4	5	3	5	3
AFCJB28140	Notropis atrocaudalis	BLACKSPOT SHINER	G4	5	4	10	4
IIEPH09010	Brachycercus flavus	YELLOW BRACHYCERCUS MAYFLY	G4	5			
AMALE1010	Bos bison	AMERICAN BISON	G4	2			
IMBIV13010	Ellipsaria lineolata	BUTTERFLY	G4	5	1	8	
PDVAL04050	Valerianella florifera	CORNSALAD	G4	5		1	
PDAST96020	Tetragonotheca ludoviciana	LOUISIANA SQUARE-HEAD	G4	5	4		1
PDSAX0P010	Parnassia asarifolia	KIDNEYLEAF GRASS-OF-PARNASSUS	G4	5	1		1
ARADE02040	Crotalus horridus	TIMBER RATTLESNAKE	G4	5	12	1	12
PDCUC0A080	Cucurbita texana	TEXAS GOURD	G4?	5			

Element Code	Scientific Name	Common Name	Global Rank	Goal	# of Viable Occurrences in Portfolio	# of Unknown Occurrences	# of Non- heritage Occurrences
ABNNM08102	Sterna antillarum athalassos	INTERIOR LEAST TERN	G4T2	5	1	15	1
AAABC02030	Hyla avivoca	BIRD-VOICED TREEFROG	G5	5	10	3	7
ABNKC04010	Elanoides forficatus	SWALLOW-TAILED KITE	G5	5			
AFCJB28870	Notropis shumardi	SILVERBAND SHINER	G5	2	1	1	1
AFCJB28650	Notropis maculatus	TAILLIGHT SHINER	G5	2	3	3	3
AMAJF05010	Spilogale putorius	EASTERN SPOTTED SKUNK	G5	5	1		1
AMAJB01010	Ursus americanus	AMERICAN BLACK BEAR	G5	4	1		1
IMBIV14100	Elliptio dilatata	SPIKE/LADYFINGER	G5	5	3	6	
PDAST0T2L4	Aster puniceus var. scabricaulis	ROUGH-STEMMED ASTER	G5T2	8	2	8	0
CEGR030550	Coastal plain upland pine and pine-hardwood forests	COASTAL PLAIN UPLAND PINE AND PINE- HARDWOOD FORESTS	NA	42	41	1	39
CEGR038535	Southeastern coastal plain circumneutral/calcareous bottomland hardwood forests	SOUTHEASTERN COASTAL PLAIN CIRCUMNEUTRAL/CALCAREOUS BOTTOMLAN HARDWOOD FORESTS	NA ID	5	2		1
CEGR048010	Eastern wide ranging open marshes and ponds	EASTERN WIDE RANGING OPEN MARSHES AN PONDS	D NA	15	11		10
CEGR051010	Cross timbers oak forests and woodlands	CROSS TIMBERS OAK FORESTS AND WOODLANDS	NA	10	4		3
CEGR052010	Crosstimbers tallgrass clay prairies	CROSSTIMBERS TALLGRASS CLAY PRAIRIES	NA	10		1	
CEGR058010	Great plains herbaceous aquatics	GREAT PLAINS MARSHES AND OPEN PONDS	NA	6			
CEGR082010	Eastern wide-ranging shrub swamps	EASTERN WIDE-RANGING SHRUB SWAMPS	NA	4	15		15
CEGR031020	Southeastern coastal plain upland calcareous mixed hardwood forests	SOUTHEASTERN COASTAL PLAIN UPLAND CALCAREOUS MIXED HARDWOOD FORESTS	NA	70	24	4	21

Element Code	Scientific Name	Common Name	Global Rank	Goal	# of Viable Occurrences in Portfolio	# of Unknown Occurrences	# of Non- heritage Occurrences
CEGR038510	Southeastern coastal plain backswamp / slough floodplain forests	SOUTHEASTERN COASTAL PLAIN BACKSWAMP/SLOUGH FLOODPLAIN FORESTS	NA	23	61	10	42
CEGR030560	Southeastern coastal plain dry-mesic loblolly pine / hardwood forests	SOUTHEASTERN COASTAL PLAIN DRY-MESIC LOBLOLLY PINE / HARDWOOD FORESTS	NA	54	52	5	50
320 series	Southeastern coastal plain upland longleaf pinelands	SOUTHEASTERN COASTAL PLAIN ZERIC LONGLEAF PINE SANDHILL PINELANDS AND DRY-MESIC AND MESIC LONGLEAF PINE CLAYHILL, FLAT, AND SWALE PINELANDS	NA	6	3	1	2
365 series	Small stream forests	SMALL STREAM FORESTS	NA	75	80	11	69
CEGR033040	Southeastern coastal plain wet hardwood flatwoods	SOUTHEASTERN COASTAL PLAIN WET HARDWOOD FLATWOODS	NA	55	38	6	37
CEGR038520	Southeastern coastal plain bottomland hardwood forests	SOUTHEASTERN COASTAL PLAIN BOTTOMLAI HARDWOOD FORESTS	ND NA	23	72	31	35
CEGR034710	Southeastern coastal plain herbaceous seepage bogs	SOUTHEASTERN COASTAL PLAIN HERBACEOU SEEPAGE BOGS	JS NA	22	22	1	18
CEGR030510	Southeastern coastal plain xeric sandhill woodlands and forests	SOUTHEASTERN COASTAL PLAIN XERIC SANDHILL WOODLANDS AND FORESTS	NA	50	57	1	45
CEGR034010	Southeastern coastal plain upland depression forested ponds	SOUTHEASTERN COASTAL PLAIN UPLAND DEPRESSION FORESTED PONDS	NA	20	2		2
CEGR031010	Southeastern coastal plain upland mesic/acidic mixed hardwood forests and hammocks	SOUTHEASTERN COASTAL PLAIN UPLAND MESIC/ACIDIC MIXED HARDWOOD FORESTS AND HAMMOCKS	NA	70	42	8	38
CEGR037540	Southeastern coastal plain patch circumneutral / basic ravine and riparian woodlands and forests	SOUTHEASTERN COASTAL PLAIN PATCH CIRCUMNEUTRAL /BASIC RAVINE AND RIPARIAN WOODLANDS AND FORESTS	NA	35	15		14
CEGR037530	Southeastern coastal plain circumneutral/calcareous prairie-associated upland and slope forests and woodlands	SOUTHEASTERN COASTAL PLAIN CIRCUMNEUTRAL/CALCAREOUS PRAIRIE- ASSOCIATED UPLAND AND SLOPE FORESTS AT WOODLANDS	NA ND	15	15		13

Element Code	Scientific Name	Common Name	Global Rank	Goal	# of Viable Occurrences in Portfolio	# of Unknown Occurrences	# of Non- heritage Occurrences
CEGR037520	Southeastern coastal plain calcareous patch prairies	SOUTHEASTERN COASTAL PLAIN CALCAREOU PATCH PRAIRIES	US NA	52	21	18	3
CEGR036010	Southeastern coastal plain baygalls and bayheads	SOUTHEASTERN COASTAL PLAIN BAYGALLS AND BAYHEADS	NA	60	50	8	44
CEGR035730	Southeastern coastal plain circumneutral/basic upland forests and woodlands	SOUTHEASTERN COASTAL PLAIN CIRCUMNEUTRAL/BASIC UPLAND FORESTS AI WOODLANDS	NA ND	52	2		2
CEGR035040	Southeastern coastal plain nepheline syenite glades and barrens	NEPHELINE SYENITE HERBACEOUS GLADES	NA	2	2		2
CEGR035030	Southeastern coastal plain salt glades and barrens	SOUTHEASTERN COASTAL PLAIN SALT GLADI AND BARRENS	ES NA	14	11		4
CEGR035010	Southeastern coastal plain carbonate glades and barrens	SOUTHEASTERN COASTAL PLAIN CARBONATI GLADES AND BARRENS	E NA	20	15		11
CEGR038530	Southeastern coastal plain riverfront and levee bottomland forests	SOUTHEASTERN COASTAL PLAIN RIVERFRON AND LEVEE BOTTOMLAND FORESTS	T NA	40	66		66

Conservation Target P	Portfolio Occurrences
------------------------------	-----------------------

Scientific Name Conservation Area	Common Name	Viable Occurrences
Amphibian		
Hyla avivoca	BIRD-VOICED TREEFROG	
2 Lorance Creek / Big Lake		2
17 Poison Springs		1
23 Kingsland Prairie, Warren Pr	airie & Saline River, Ouachita River Terraces / Bastrop Ridge	1
27 Bayou Dorcheat		1
37 Bodcau		1
49 Barksdale & Ammo Plant		2
56 Bistineau Calcareous Forest,	Bossier Point / Loggy Bayou	1
58 Canisnia Lake / Bayou Pierre		1
Rana areolata	CRAWFISH FROG	
4 Pine Bluff Arsenal		1
23 Kingsland Prairie, Warren Pr	airie & Saline River, Ouachita River Terraces / Bastrop Ridge	1
35 Caney District, Caney Unit -	Kisatchie National Forest	1
49 Barksdale & Ammo Plant		1
Bird		
Aimophila aestivalis	BACHMAN'S SPARROW	
23 Kingsland Prairie, Warren Pr	airie & Saline River, Ouachita River Terraces / Bastrop Ridge	2
35 Caney District, Caney Unit -	Kisatchie National Forest	1
Ammodramus henslowii	HENSLOW'S SPARROW	
23 Kingsland Prairie, Warren Pr	airie & Saline River, Ouachita River Terraces / Bastrop Ridge	2
Limnothlypis swainsonii	SWAINSON'S WARBLER	
2 Lorance Creek / Big Lake		1
23 Kingsland Prairie, Warren Pr	airie & Saline River, Ouachita River Terraces / Bastrop Ridge	1

Scientific Name	Common Name	Viable
Conservation Area		Occurrences
35 Caney District, Caney Unit - Kisatchie National Forest		1
37 Bodcau		1
49 Barksdale & Ammo Plant		2
56 Bistineau Calcareous Forest, Bossier Point / Loggy Bayon	1	1
Picoides borealis	RED COCKADED WOODPECKER	
12 Ross Foundation		2
22 Seven Devils		1
23 Kingsland Prairie, Warren Prairie & Saline River, Ouachi	ta River Terraces / Bastrop Ridge	2
37 Bodcau		1
49 Barksdale & Ammo Plant		3
70 Northern Sabine National Forest		1
75 Davy Crockett National Forest		1
77 Sam Houston National Forest		2
Sterna antillarum athalassos	INTERIOR LEAST TERN	
45 Red River Macrosite, North Highlands, Gilliam-1		1
Community		
Arundinaria gigantea ssp. Gigantea shrubland	GIANT CANE SHRUBLAND	
4 Pine Bluff Arsenal		1
10 Little River from Glover River to Millwood Lake		1
16 Nacatoch Ravines		1
Coastal plain upland pine and pine-hardwood forests	COASTAL PLAIN UPLAND PINE AND PINE-HARDWOOD FORESTS	
1 Granite Mountain / Gillam Park		1
2 Lorance Creek / Big Lake		1
3 Nepheline Syenite Glades		1
4 Pine Bluff Arsenal		1
5 Saline River		1

Scientific Name	Common Name	Viable
Conservation Area		Occurrences
7 Terre Noire		1
8 DeQueen / Dierks Glade Systems		1
10 Little River from Glover River to Millwood Lake		1
12 Ross Foundation		1
13 White Cliffs Natural Area		1
14 Saratoga / Columbus / Washington Blackland Prairies		1
16 Nacatoch Ravines		1
17 Poison Springs		1
18 Palmetto Flats		1
20 Lower Ouachita		1
22 Seven Devils		1
23 Kingsland Prairie, Warren Prairie & Saline River, Ouachita R	iver Terraces / Bastrop Ridge	1
25 Atlanta State Recreation Area		1
26 Sulfur River Wildlife Management Area		1
27 Bayou Dorcheat		1
28 Miller County Sandhills		1
30 Daingerfield State Park		1
31 Bayou Bartholomew		1
33 Union Wildlife Management Area		1
34 Caney District, Corney Unit - Kisatchie National Forest		1
35 Caney District, Caney Unit - Kisatchie National Forest		1
37 Bodcau		1
38 Caddo Lake Complex		2
40 Mill Creek Ranch		1
49 Barksdale & Ammo Plant		1
50 Tyler State Park		1
56 Bistineau Calcareous Forest, Bossier Point / Loggy Bayou		1
57 Lake Athens Bogs		1
61 Ham Creek - Mt. Enterprise		1

Scientific Name	Common Name	Viable
Conservation Area		Occurrences
62 Fosterville Forest		1
64 Camp Bette Perot		2
69 Crystal Lake Tract		1
70 Northern Sabine National Forest		1
75 Davy Crockett National Forest		1
Cross timbers oak forests and woodlands	CROSS TIMBERS OAK FORESTS AND WOODLANDS	
54 Purtis Creek State Recreation Area		1
60 Tolar Ranch		1
63 Burkitt Foundation, Gus Engling Wildlife Management Area		1
64 Camp Bette Perot		1
Eastern wide ranging open marshes and ponds	EASTERN WIDE RANGING OPEN MARSHES AND PONDS	
2 Lorance Creek / Big Lake		1
10 Little River from Glover River to Millwood Lake		1
16 Nacatoch Ravines		1
17 Poison Springs		1
20 Lower Ouachita		1
22 Seven Devils		1
23 Kingsland Prairie, Warren Prairie & Saline River, Ouachita Riv	er Terraces / Bastrop Ridge	1
26 Sulfur River Wildlife Management Area		1
27 Bayou Dorcheat		2
40 Mill Creek Ranch		1
Eastern wide-ranging shrub swamps	EASTERN WIDE-RANGING SHRUB SWAMPS	
5 Saline River		4
16 Nacatoch Ravines		1
17 Poison Springs		5

Scientific Name	Common Name	Viable
Conservation Area		Occurrences
22 Seven Devils		1
23 Kingsland Prairie, Warren Prairie & Saline River, Ouachita Rive	er Terraces / Bastrop Ridge	1
26 Sulfur River Wildlife Management Area		1
27 Bayou Dorcheat		1
28 Miller County Sandhills		1
Juniperus ashei dry chalk outcrop woodland	ASHE'S JUNIPER DRY CHALK OUTCROP WOODLAND	
13 White Cliffs Natural Area		1
Quercus muehlenbergii - schizachyrium scoparium dry calcareous woodland	CHINQUAPIN OAK - DURAND OAK / FRAGRANT SUMAC / ROUGH BLAZINGSTAR - MEADOW GARLIC - LITTLE BLUESTEM WOODLAND	
13 White Cliffs Natural Area		1
Small stream forests	SMALL STREAM FORESTS	
1 Granite Mountain / Gillam Park		1
3 Nepheline Syenite Glades		1
4 Pine Bluff Arsenal		5
5 Saline River		2
10 Little River from Glover River to Millwood Lake		2
12 Ross Foundation		1
15 Weyerhaeuser Tiak Land Swap		1
16 Nacatoch Ravines		1
17 Poison Springs		1
19 Bois D'Arc		1
20 Lower Ouachita		4
23 Kingsland Prairie, Warren Prairie & Saline River, Ouachita River	er Terraces / Bastrop Ridge	34
25 Atlanta State Recreation Area		1
26 Sulfur River Wildlife Management Area		1

Scientific Name	Common Name	Viable
Conservation Area		Occurrences
27 Bayou Dorcheat		1
29 Cornie Creek Bottoms		1
31 Bayou Bartholomew		2
33 Union Wildlife Management Area		1
34 Caney District, Corney Unit - Kisatchie National Forest		3
35 Caney District, Caney Unit - Kisatchie National Forest		1
37 Bodcau		2
43 Minden Unit of Kisatchie National Forest		5
49 Barksdale & Ammo Plant		1
50 Tyler State Park		1
55 Kickapoo Creek Riparian Forest		1
57 Lake Athens Bogs		1
63 Burkitt Foundation, Gus Engling Wildlife Management Area		1
67 Tonkawa Sandhills/Naconiche Creek		1
70 Northern Sabine National Forest		1
75 Davy Crockett National Forest		1
Southeastern coastal plain backswamp / slough floodplain forests	SOUTHEASTERN COASTAL PLAIN BACKSWAMP/SLOUGH FLOODPLAIN FORESTS	
2 Lorance Creek / Big Lake		1
4 Pine Bluff Arsenal		4
5 Saline River		1
9 Western Saline		1
10 Little River from Glover River to Millwood Lake		13
16 Nacatoch Ravines		2
18 Palmetto Flats		1
19 Bois D'Arc		1
20 Lower Ouachita		1
22 Seven Devils		1

Scientific Name	Common Name	Viable
Conservation Area		Occurrences
23 Kingsland Prairie, Warren Prai	rie & Saline River, Ouachita River Terraces / Bastrop Ridge	5
26 Sulfur River Wildlife Manager	nent Area	3
27 Bayou Dorcheat		1
34 Caney District, Corney Unit - l	Kisatchie National Forest	1
35 Caney District, Caney Unit - K	isatchie National Forest	1
36 Bayou DeLoutre		1
37 Bodcau		4
38 Caddo Lake Complex		5
44 Upper Big Sandy Creek		2
48 Upper Sabine River Complex		3
49 Barksdale & Ammo Plant		1
56 Bistineau Calcareous Forest, B	ossier Point / Loggy Bayou	1
57 Lake Athens Bogs		1
58 Canisnia Lake / Bayou Pierre		1
59 Black Lake Bayou & Red Rive	r Salines	1
70 Northern Sabine National Fore	st	1
75 Davy Crockett National Forest		1
78 Lower Trinity River		2
Southeastern coastal plain baygalls and bo	syheads SOUTHEASTERN COASTAL PLAIN BAYGALLS AND BAYHEADS	Ī
2 Lorance Creek / Big Lake		1
4 Pine Bluff Arsenal		5
5 Saline River		2
12 Ross Foundation		11
17 Poison Springs		11
20 Lower Ouachita		2
23 Kingsland Prairie, Warren Prai	rie & Saline River, Ouachita River Terraces / Bastrop Ridge	3
27 Bayou Dorcheat		1

Scientific Name	Common Name	Viable
Conservation Area		Occurrences
28 Miller County Sandhills		1
30 Daingerfield State Park		1
31 Bayou Bartholomew		1
37 Bodcau		1
38 Caddo Lake Complex		3
51 Schoolhouse Springs		1
61 Ham Creek - Mt. Enterprise		1
67 Tonkawa Sandhills/Naconiche Creek		1
70 Northern Sabine National Forest		3
77 Sam Houston National Forest		1
Southeastern coastal plain bottomland hardwood forests	SOUTHEASTERN COASTAL PLAIN BOTTOMLAND HARDWOOD FORESTS	
2 Lorance Creek / Big Lake		1
4 Pine Bluff Arsenal		1
5 Saline River		1
9 Western Saline		1
10 Little River from Glover River to Millwood Lake		1
15 Weyerhaeuser Tiak Land Swap		2
16 Nacatoch Ravines		3
18 Palmetto Flats		1
19 Bois D'Arc		1
20 Lower Ouachita		2
22 Seven Devils		1
23 Kingsland Prairie, Warren Prairie & Saline River, Ouachita River Terraces / Bastrop Ridge		1
24 White Oak Creek		2
26 Sulfur River Wildlife Management Area		1
27 Bayou Dorcheat		2
28 Miller County Sandhills		1

Scientific Name	Common Name	Viable
Conservation Area		Occurrences
29 Cornie Creek Bottoms		1
30 Daingerfield State Park		1
31 Bayou Bartholomew		1
34 Caney District, Corney Unit - Kisatchie National Forest		1
35 Caney District, Caney Unit - Kisatchie National Forest		1
37 Bodcau		5
38 Caddo Lake Complex		4
44 Upper Big Sandy Creek		2
45 Red River Macrosite, North Highlands, Gilliam-1		1
48 Upper Sabine River Complex		7
49 Barksdale & Ammo Plant		1
56 Bistineau Calcareous Forest, Bossier Point / Loggy Bayou		1
58 Canisnia Lake / Bayou Pierre		1
59 Black Lake Bayou & Red River Salines		1
60 Tolar Ranch		2
65 Striker Creek		2
68 Mud Creek		1
70 Northern Sabine National Forest		2
71 Upper Neches River		2
72 Attoyac River		1
75 Davy Crockett National Forest		1
77 Sam Houston National Forest		5
78 Lower Trinity River		6
outheastern coastal plain calcareous patch prairies	SOUTHEASTERN COASTAL PLAIN CALCAREOUS PATCH PRAIRIES	
7 Terre Noire		2
13 White Cliffs Natural Area		2
14 Saratoga / Columbus / Washington Blackland Prairies		3

Scientific Name	Common Name	Viable
Conservation Area		Occurrences
23 Kingsland Prairie, Warren Prairie & Saline River, Ouachita Rive	er Terraces / Bastrop Ridge	7
37 Bodcau		2
49 Barksdale & Ammo Plant		1
52 Sligo 3/4		1
56 Bistineau Calcareous Forest, Bossier Point / Loggy Bayou		1
76 Riverside Catahoula Barrens		1
77 Sam Houston National Forest		1
Southeastern coastal plain carbonate glades and barrens	SOUTHEASTERN COASTAL PLAIN CARBONATE GLADES AND BARRENS	
3 Nepheline Syenite Glades		1
5 Saline River		1
8 DeQueen / Dierks Glade Systems		1
10 Little River from Glover River to Millwood Lake		1
13 White Cliffs Natural Area		1
14 Saratoga / Columbus / Washington Blackland Prairies		6
20 Lower Ouachita		1
74 Weches Glades		1
76 Riverside Catahoula Barrens		2
Southeastern coastal plain circumneutral/basic upland forests and woodlands	SOUTHEASTERN COASTAL PLAIN CIRCUMNEUTRAL/BASIC UPLAND FORESTS AND WOODLANDS	
16 Nacatoch Ravines		1
22 Seven Devils		1
Southeastern coastal plain circumneutral/calcareous bottomland pardwood forests	SOUTHEASTERN COASTAL PLAIN CIRCUMNEUTRAL/CALCAREOUS BOTTOMLAND HARDWOOD FORESTS	
24 White Oak Creek		1
78 Lower Trinity River		1

Scientific Name Conservation Area	Common Name	Viable Occurrences
Southeastern coastal plain circumneutral/calcareous prairie- associated upland and slope forests and woodlands	SOUTHEASTERN COASTAL PLAIN CIRCUMNEUTRAL/CALCAREOUS PRAIRIE-ASSOCIATED UPLAND AND SLOPE FORESTS AND WOODLANDS	Occurrences
8 DeQueen / Dierks Glade Systems		1
13 White Cliffs Natural Area		4
14 Saratoga / Columbus / Washington Blackland Prairies		4
16 Nacatoch Ravines		1
37 Bodcau		1
38 Caddo Lake Complex		1
49 Barksdale & Ammo Plant		1
76 Riverside Catahoula Barrens		1
78 Lower Trinity River		1
Southeastern coastal plain dry-mesic loblolly pine / hardwood forests	SOUTHEASTERN COASTAL PLAIN DRY-MESIC LOBLOLLY PINE / HARDWOOD FORESTS	
1 Granite Mountain / Gillam Park		1
2 Lorance Creek / Big Lake		1
3 Nepheline Syenite Glades		1
4 Pine Bluff Arsenal		4
5 Saline River		2
7 Terre Noire		1
8 DeQueen / Dierks Glade Systems		1
10 Little River from Glover River to Millwood Lake		1
12 Ross Foundation		2
13 White Cliffs Natural Area		1
14 Saratoga / Columbus / Washington Blackland Prairies		1
15 Weyerhaeuser Tiak Land Swap		2
16 Nacatoch Ravines		1

Scientific Name	Common Name	Viable
Conservation Area		Occurrences
17 Poison Springs		2
20 Lower Ouachita		2
22 Seven Devils		2
23 Kingsland Prairie, Warren Prairie & Saline I	River, Ouachita River Terraces / Bastrop Ridge	2
26 Sulfur River Wildlife Management Area		1
27 Bayou Dorcheat		1
29 Cornie Creek Bottoms		1
31 Bayou Bartholomew		2
33 Union Wildlife Management Area		1
34 Caney District, Corney Unit - Kisatchie Nati	ional Forest	2
35 Caney District, Caney Unit - Kisatchie Natio	onal Forest	1
36 Bayou DeLoutre		1
37 Bodcau		2
38 Caddo Lake Complex		2
40 Mill Creek Ranch		1
49 Barksdale & Ammo Plant		1
52 Sligo 3/4		1
56 Bistineau Calcareous Forest, Bossier Point /	Loggy Bayou	1
70 Northern Sabine National Forest		4
75 Davy Crockett National Forest		1
77 Sam Houston National Forest		1
78 Lower Trinity River		1
Southeastern coastal plain herbaceous seepage bogs	SOUTHEASTERN COASTAL PLAIN HERBACEOUS SEEPAGE BOGS	
2 Lorance Creek / Big Lake		1
4 Pine Bluff Arsenal		1
5 Saline River		1
12 Ross Foundation		6

Scientific Name	Common Name	Viable
Conservation Area		Occurrences
17 Poison Springs		6
20 Lower Ouachita		1
23 Kingsland Prairie, Warren Prairie & Saline River, Ouachita River	er Terraces / Bastrop Ridge	1
28 Miller County Sandhills		1
40 Mill Creek Ranch		1
63 Burkitt Foundation, Gus Engling Wildlife Management Area		2
64 Camp Bette Perot		1
Southeastern coastal plain nepheline syenite glades and barrens	NEPHELINE SYENITE HERBACEOUS GLADES	
1 Granite Mountain / Gillam Park		1
3 Nepheline Syenite Glades		1
Southeastern coastal plain patch circumneutral / basic ravine and riparian woodlands and forests	SOUTHEASTERN COASTAL PLAIN PATCH CIRCUMNEUTRAL /BASIC RAVINE AND RIPARIAN WOODLANDS AND FORESTS	
7 Terre Noire		1
10 Little River from Glover River to Millwood Lake		1
13 White Cliffs Natural Area		2
14 Saratoga / Columbus / Washington Blackland Prairies		3
16 Nacatoch Ravines		1
22 Seven Devils		1
24 White Oak Creek		1
26 Sulfur River Wildlife Management Area		1
32 Delaney Mt.		1
37 Bodcau		1
38 Caddo Lake Complex		1
78 Lower Trinity River		1

Scientific Name	Common Name	Viable
Conservation Area		Occurrences
Southeastern coastal plain riverfront and levee bottomland forests	SOUTHEASTERN COASTAL PLAIN RIVERFRONT AND LEVEE BOTTOMLAND FORESTS	
2 Lorance Creek / Big Lake		1
4 Pine Bluff Arsenal		4
5 Saline River		11
9 Western Saline		1
10 Little River from Glover River to Millwood Lake		6
16 Nacatoch Ravines		1
18 Palmetto Flats		1
19 Bois D'Arc		1
20 Lower Ouachita		14
22 Seven Devils		1
23 Kingsland Prairie, Warren Prairie & Saline River, Ouachita Riv	er Terraces / Bastrop Ridge	13
26 Sulfur River Wildlife Management Area		1
27 Bayou Dorcheat		1
30 Daingerfield State Park		1
31 Bayou Bartholomew		1
37 Bodcau		1
38 Caddo Lake Complex		3
43 Minden Unit of Kisatchie National Forest		1
48 Upper Sabine River Complex		1
49 Barksdale & Ammo Plant		1
58 Canisnia Lake / Bayou Pierre		1
Southeastern coastal plain salt glades and barrens	SOUTHEASTERN COASTAL PLAIN SALT GLADES AND BARRENS	
23 Kingsland Prairie, Warren Prairie & Saline River, Ouachita Riv	er Terraces / Bastrop Ridge	7
59 Black Lake Bayou & Red River Salines		3
75 Davy Crockett National Forest		1

Scientific Name Conservation Area	Common Name	Viable Occurrences
Southeastern coastal plain upland calcareous mixed hardwood forests	SOUTHEASTERN COASTAL PLAIN UPLAND CALCAREOUS MIXED HARDWOOD FORESTS	
2 Lorance Creek / Big Lake		1
7 Terre Noire		1
8 DeQueen / Dierks Glade Systems		1
13 White Cliffs Natural Area		2
14 Saratoga / Columbus / Washington Blackland Prairies		6
16 Nacatoch Ravines		1
32 Delaney Mt.		1
37 Bodcau		1
42 Stow Creek Woods		1
45 Red River Macrosite, North Highlands, Gilliam-1		1
48 Upper Sabine River Complex		1
49 Barksdale & Ammo Plant		1
56 Bistineau Calcareous Forest, Bossier Point / Loggy Bayou		2
70 Northern Sabine National Forest		3
78 Lower Trinity River		1
Southeastern coastal plain upland depression forested ponds	SOUTHEASTERN COASTAL PLAIN UPLAND DEPRESSION FORESTED PONDS	
70 Northern Sabine National Forest		1
75 Davy Crockett National Forest		1
Southeastern coastal plain upland longleaf pinelands	SOUTHEASTERN COASTAL PLAIN ZERIC LONGLEAF PINE SANDHILL PINELANDS AND DRY-MESIC AND MESIC LONGLEAF PINE CLAYHILL, FLAT, AND SWALE PINELANDS	
70 Northern Sabine National Forest	,	2

Scientific Name	Common Name	Viable
Conservation Area		Occurrences
75 Davy Crockett National Forest		1
Southeastern coastal plain upland mesic/acidic mixed hardwood forests and hammocks	SOUTHEASTERN COASTAL PLAIN UPLAND MESIC/ACIDIC MIXED HARDWOOD FORESTS AND HAMMOCKS	
4 Pine Bluff Arsenal		2
5 Saline River		2
12 Ross Foundation		6
15 Weyerhaeuser Tiak Land Swap		1
16 Nacatoch Ravines		1
17 Poison Springs		6
20 Lower Ouachita		2
22 Seven Devils		1
23 Kingsland Prairie, Warren Prairie & Saline River, Ouachita Ri	ver Terraces / Bastrop Ridge	3
27 Bayou Dorcheat		1
29 Cornie Creek Bottoms		1
31 Bayou Bartholomew		2
34 Caney District, Corney Unit - Kisatchie National Forest		1
35 Caney District, Caney Unit - Kisatchie National Forest		1
37 Bodcau		2
38 Caddo Lake Complex		1
41 Burma Road		1
49 Barksdale & Ammo Plant		1
51 Schoolhouse Springs		1
61 Ham Creek - Mt. Enterprise		1
70 Northern Sabine National Forest		2
75 Davy Crockett National Forest		1
77 Sam Houston National Forest		1
78 Lower Trinity River		1

Scientific Name	Common Name	Viable
Conservation Area		Occurrences
Southeastern coastal plain wet hardwood flatwoods	SOUTHEASTERN COASTAL PLAIN WET HARDWOOD FLATWOODS	
4 Pine Bluff Arsenal		3
16 Nacatoch Ravines		1
18 Palmetto Flats		1
19 Bois D'Arc		1
22 Seven Devils		1
23 Kingsland Prairie, Warren Prairie & Saline River, Ouachita Riv	ver Terraces / Bastrop Ridge	21
26 Sulfur River Wildlife Management Area		1
27 Bayou Dorcheat		2
49 Barksdale & Ammo Plant		1
52 Sligo 3/4		1
56 Bistineau Calcareous Forest, Bossier Point / Loggy Bayou		1
70 Northern Sabine National Forest		1
75 Davy Crockett National Forest		1
77 Sam Houston National Forest		1
78 Lower Trinity River		1
Southeastern coastal plain xeric sandhill woodlands and forests	SOUTHEASTERN COASTAL PLAIN XERIC SANDHILL WOODLANDS AND FORESTS	
1 Granite Mountain / Gillam Park		1
8 DeQueen / Dierks Glade Systems		1
10 Little River from Glover River to Millwood Lake		1
12 Ross Foundation		16
13 White Cliffs Natural Area		1
17 Poison Springs		18
28 Miller County Sandhills		1
37 Bodcau		1
38 Caddo Lake Complex		4

Scientific Name	Common Name	Viable
Conservation Area		Occurrences
39 Gulf Stream Sandhill		2
50 Tyler State Park		2
60 Tolar Ranch		1
62 Fosterville Forest		1
63 Burkitt Foundation, Gus Engling Wildlife Manag	gement Area	1
64 Camp Bette Perot		1
69 Crystal Lake Tract		1
70 Northern Sabine National Forest		2
75 Davy Crockett National Forest		1
77 Sam Houston National Forest		1
Crustacean		
Faxonella beyeri	CRAYFISH	
66 Gum Pond		1
Procambarus elegans	CRAYFISH	
23 Kingsland Prairie, Warren Prairie & Saline River	r, Ouachita River Terraces / Bastrop Ridge	1
34 Caney District, Corney Unit - Kisatchie National	Forest	1
Fish		
Alosa alabamae	ALABAMA SHAD	
11 Little Missouri and Lower Antoine Rivers		3
17 Poison Springs		1
20 Lower Ouachita		7
Ammocrypta clara	WESTERN SAND DARTER	
23 Kingsland Prairie, Warren Prairie & Saline River	r, Ouachita River Terraces / Bastrop Ridge	1
Atractosteus spatula	ALLIGATOR GAR	
45 Red River Macrosite, North Highlands, Gilliam-	1	1
Crystallaria asprella	CRYSTAL DARTER	

Scientific Name	Common Name	Viable
Conservation Area		Occurrences
5 Saline River		1
10 Little River from Glover River to Millwood Lake		1
20 Lower Ouachita		3
23 Kingsland Prairie, Warren Prairie & Saline River,	, Ouachita River Terraces / Bastrop Ridge	5
Cycleptus elongatus	BLUE SUCKER	
23 Kingsland Prairie, Warren Prairie & Saline River,	Ouachita River Terraces / Bastrop Ridge	1
31 Bayou Bartholomew		2
58 Canisnia Lake / Bayou Pierre		1
71 Upper Neches River		1
Fundulus blairae	WESTERN STARHEAD TOPMINNOW	
5 Saline River		1
20 Lower Ouachita		1
45 Red River Macrosite, North Highlands, Gilliam-1		1
Macrhybopsis aestivalis	SPECKLED CHUB	
5 Saline River		1
23 Kingsland Prairie, Warren Prairie & Saline River,	Ouachita River Terraces / Bastrop Ridge	1
45 Red River Macrosite, North Highlands, Gilliam-1		1
Notropis atrocaudalis	BLACKSPOT SHINER	
9 Western Saline		2
10 Little River from Glover River to Millwood Lake		2
Notropis bairdi	RED RIVER SHINER	
45 Red River Macrosite, North Highlands, Gilliam-1		1
Notropis hubbsi	BLACKNOSE SHINER	
45 Red River Macrosite, North Highlands, Gilliam-1		4
Notropis maculatus	TAILLIGHT SHINER	
20 Lower Ouachita		2
45 Red River Macrosite, North Highlands, Gilliam-1		1

Scientific Name	Common Name	Viable
Conservation Area		Occurrences
Notropis shumardi	SILVERBAND SHINER	
45 Red River Macrosite, North Highlands, Gilliam-1		1
Noturus eleutherus	MOUNTAIN MADTOM	
5 Saline River		1
20 Lower Ouachita		1
Polyodon spathula	PADDLEFISH	
36 Bayou DeLoutre		1
38 Caddo Lake Complex		1
45 Red River Macrosite, North Highlands, Gilliam-1		1
46 Bayou D'arbonne		1
71 Upper Neches River		1
Scaphirhynchus platorynchus	SHOVELNOSE STURGEON	
23 Kingsland Prairie, Warren Prairie & Saline River,		1
45 Red River Macrosite, North Highlands, Gilliam-1		1
58 Canisnia Lake / Bayou Pierre		1
Insect		
Nicrophorus americanus	AMERICAN BURYING BEETLE	
15 Weyerhaeuser Tiak Land Swap		1
Papaipema eryngii	RATTLESNAKE-MASTER BORER MOTH	
4 Pine Bluff Arsenal		1
Mammal		
Corynorhinus rafinesquii	SOUTHEASTERN BIG-EARED BAT	
10 Little River from Glover River to Millwood Lake		2
23 Kingsland Prairie, Warren Prairie & Saline River,	Ouachita River Terraces / Bastrop Ridge	1
Spilogale putorius	EASTERN SPOTTED SKUNK	
10 Little River from Glover River to Millwood Lake		1

Scientific Name	Common Name	Viable
Conservation Area		Occurrences
Ursus americanus	AMERICAN BLACK BEAR	
23 Kingsland Prairie, Warren Prairie & Saline River, Ouachi	ta River Terraces / Bastrop Ridge	1
Mussel		
Arkansia wheeleri	OUACHITA ROCK-POCKETBOOK	
20 Lower Ouachita		2
Cumberlandia monodonta	SPECTACLECASE	
20 Lower Ouachita		1
Cyprogenia aberti	WESTERN FANSHELL	
5 Saline River		1
20 Lower Ouachita		2
31 Bayou Bartholomew		1
Ellipsaria lineolata	BUTTERFLY	
31 Bayou Bartholomew		1
Elliptio dilatata	SPIKE/LADYFINGER	
31 Bayou Bartholomew		3
Lampsilis abrupta	PINK MUCKET	
9 Western Saline	1 11 121 1120 01121 1	1
10 Little River from Glover River to Millwood Lake		1
20 Lower Ouachita		9
31 Bayou Bartholomew		1
45 Red River Macrosite, North Highlands, Gilliam-1		1
Lampsilis powellii	ARKANSAS FATMUCKET	
5 Saline River		1
20 Lower Ouachita		1
Obovaria jacksoniana	SOUTHERN HICKORYNUT	
10 Little River from Glover River to Millwood Lake		1

Scientific Name	Common Name	Viable
Conservation Area		Occurrences
20 Lower Ouachita		2
34 Caney District, Corney Unit - Kisatchie National I	Forest	1
Pleurobema cordatum	OHIO PIGTOE	
5 Saline River		1
Pleurobema riddellii	LOUISIANA PIGTOE	
46 Bayou D'arbonne		1
Pleurobema rubrum	PYRAMID PIGTOE	
5 Saline River		1
20 Lower Ouachita		24
23 Kingsland Prairie, Warren Prairie & Saline River,	Ouachita River Terraces / Bastrop Ridge	12
27 Bayou Dorcheat		1
31 Bayou Bartholomew		1
Potamilus amphichaenus	TEXAS HEELSPLITTER	
48 Upper Sabine River Complex		1
Quadrula cylindrica	RABBITSFOOT	
31 Bayou Bartholomew		1
Quadrula cylindrica cylindrica	RABBITSFOOT	
10 Little River from Glover River to Millwood Lake		2
20 Lower Ouachita		2
Quadrula fragosa	WINGED MAPLELEAF	
20 Lower Ouachita		2
Villosa arkansasensis	OUACHITA CREEKSHELL	
20 Lower Ouachita		2
Plant		
Agalinis auriculata	EARLEAF FALSE FOXGLOVE	
14 Saratoga / Columbus / Washington Blackland Prair	ries	1

Scientific Name	Common Name	Viable
Conservation Area		Occurrences
Amorpha paniculata	PANICLED INDIGOBUSH	
16 Nacatoch Ravines		1
Aster puniceus var. scabricaulis	ROUGH-STEMMED ASTER	
63 Burkitt Foundation, Gus Engling Wildlife Management Area		1
69 Crystal Lake Tract		1
Astragalus soxmaniorum	SOXMAN MILK-VETCH	
17 Poison Springs		7
28 Miller County Sandhills		1
38 Caddo Lake Complex		1
Bartonia texana	TEXAS SCREWSTEM	
67 Tonkawa Sandhills/Naconiche Creek		1
77 Sam Houston National Forest		1
Carex decomposita	CYPRESSKNEE SEDGE	
26 Sulfur River Wildlife Management Area		1
Coreopsis intermedia	GOLDEN WAVE TICKSEED	
38 Caddo Lake Complex		1
63 Burkitt Foundation, Gus Engling Wildlife Management Area		3
64 Camp Bette Perot		1
Cyperus grayioides	ILLINOIS FLATSEDGE	
17 Poison Springs		5
63 Burkitt Foundation, Gus Engling Wildlife Management Area		3
67 Tonkawa Sandhills/Naconiche Creek		3
70 Northern Sabine National Forest		2
Cypripedium kentuckiense	SOUTHERN LADY'S SLIPPER	
11 Little Missouri and Lower Antoine Rivers		1
16 Nacatoch Ravines		3
Echinacea purpurea	PURPLE CONEFLOWER	

Scientific Name	Common Name	Viable
Conservation Area		Occurrences
1 Granite Mountain / Gillam Park		1
Eriocaulon koernickianum	SMALL HEADED PIPEWORT	
1 Granite Mountain / Gillam Park		1
3 Nepheline Syenite Glades		2
63 Burkitt Foundation, Gus Engling Wildlife Manag	gement Area	1
Geocarpon minimum	GEOCARPON	
23 Kingsland Prairie, Warren Prairie & Saline River	r, Ouachita River Terraces / Bastrop Ridge	2
Hibiscus dasycalyx	NECHES RIVER MALLOW	
68 Mud Creek		1
71 Upper Neches River		1
75 Davy Crockett National Forest		1
Leavenworthia texana	TEXAS GOLDEN GLADE CRESS	
74 Weches Glades		1
Lesquerella pallida	WHITE BLADDERPOD	
74 Weches Glades		5
Liatris cymosa	BRANCHED GAY-FEATHER	
76 Riverside Catahoula Barrens		3
Parnassia asarifolia	KIDNEYLEAF GRASS-OF-PARNASSUS	
67 Tonkawa Sandhills/Naconiche Creek		1
Prenanthes barbata	BARBED RATTLESNAKE ROOT	
21 Prenanthes Barbata Site	2	1
43 Minden Unit of Kisatchie National Forest		1
68 Mud Creek		1
70 Northern Sabine National Forest		1
Quercus arkansana	ARKANSAS OAK	
16 Nacatoch Ravines		1
17 Poison Springs		6

Scientific Name	Common Name	Viable
Conservation Area		Occurrences
37 Bodcau		5
38 Caddo Lake Complex		1
Schoenolirion wrightii	SUNNYBELL	
23 Kingsland Prairie, Warren Prairie & Saline River, Ouachita Ri	ver Terraces / Bastrop Ridge	11
59 Black Lake Bayou & Red River Salines		2
Tetragonotheca ludoviciana	LOUISIANA SQUARE-HEAD	
67 Tonkawa Sandhills/Naconiche Creek		1
70 Northern Sabine National Forest		2
75 Davy Crockett National Forest		1
Thalictrum arkansanum	MEADOWRUE	
10 Little River from Glover River to Millwood Lake		6
Trillium texanum	TEXAS TRILLIUM / WAKEROBIN	
10 Little River from Glover River to Millwood Lake		1
67 Tonkawa Sandhills/Naconiche Creek		1
Reptile		
Crotalus horridus	TIMBER RATTLESNAKE	
4 Pine Bluff Arsenal		1
5 Saline River		1
10 Little River from Glover River to Millwood Lake		2
12 Ross Foundation		2
20 Lower Ouachita		1
35 Caney District, Caney Unit - Kisatchie National Forest		1
37 Bodcau		1
49 Barksdale & Ammo Plant		1
56 Bistineau Calcareous Forest, Bossier Point / Loggy Bayou		1
68 Mud Creek		1
Macrochelys temminckii	ALLIGATOR SNAPPING TURTLE	

Scientific Name	Common Name	Viable
Conservation Area		Occurrences
4 Pine Bluff Arsenal		1
27 Bayou Dorcheat		1
31 Bayou Bartholomew		1
37 Bodcau		1
38 Caddo Lake Complex		1
43 Minden Unit of Kisatchie National Forest		1
45 Red River Macrosite, North Highlands, Gilliam-1		1
48 Upper Sabine River Complex		1
68 Mud Creek		1
75 Davy Crockett National Forest		1
78 Lower Trinity River		1

UWGCP - Viable Target Occurrences Captured by Conservation Areas

1 Granit	e Mountain / Gillam Park			Number of
Element Code	Scientific Name	Common Name	Global Rank	Occurrence
365 series	Small stream forests	SMALL STREAM FORESTS	NA	1
CEGR030510	Southeastern coastal plain xeric sandhill woodlands and forests	SOUTHEASTERN COASTAL PLAIN XERIC SANDHILL WOODLANDS AND FORESTS	NA	1
CEGR030550	Coastal plain upland pine and pine-hardwood forests	COASTAL PLAIN UPLAND PINE AND PINE- HARDWOOD FORESTS	NA	1
CEGR030560	Southeastern coastal plain dry-mesic loblolly pine / hardwood forests	SOUTHEASTERN COASTAL PLAIN DRY- MESIC LOBLOLLY PINE / HARDWOOD FORESTS	NA	1
CEGR035040	Southeastern coastal plain nepheline syenite glades and barrens	NEPHELINE SYENITE HERBACEOUS GLADES	NA	1
PMERI01040	Eriocaulon koernickianum	SMALL HEADED PIPEWORT	G2	1
2 Loran	ce Creek / Big Lake			Number of
Element Code	Scientific Name	Common Name	Global Rank	Occurrence
AAABC02030	Hyla avivoca	BIRD-VOICED TREEFROG	G5	2
ABPBX09010	Limnothlypis swainsonii	SWAINSON'S WARBLER	G4	1
CEGR030550	Coastal plain upland pine and pine-hardwood forests	COASTAL PLAIN UPLAND PINE AND PINE- HARDWOOD FORESTS	NA	1
CEGR030560	Southeastern coastal plain dry-mesic loblolly pine / hardwood forests	SOUTHEASTERN COASTAL PLAIN DRY- MESIC LOBLOLLY PINE / HARDWOOD FORESTS	NA	1
CEGR031020	Southeastern coastal plain upland calcareous mixed hardwood forests	SOUTHEASTERN COASTAL PLAIN UPLAND CALCAREOUS MIXED HARDWOOD FORESTS	NA	1

	luff Arsenal Scientific Name	Common Name	Global Rank	Number of Occurrence
PMERI01040	Eriocaulon koernickianum	SMALL HEADED PIPEWORT	G2	2
CEGR035040	Southeastern coastal plain nepheline syenite glades and barrens	NEPHELINE SYENITE HERBACEOUS GLADES	NA NA	1
CEGR035010	Southeastern coastal plain carbonate glades and barrens	SOUTHEASTERN COASTAL PLAIN CARBONATE GLADES AND BARRENS	NA	1
CEGR030560	Southeastern coastal plain dry-mesic loblolly pine / hardwood forests	SOUTHEASTERN COASTAL PLAIN DRY- MESIC LOBLOLLY PINE / HARDWOOD FORESTS	NA	1
CEGR030550	Coastal plain upland pine and pine-hardwood forests	COASTAL PLAIN UPLAND PINE AND PINE- HARDWOOD FORESTS	NA	1
365 series	Small stream forests	SMALL STREAM FORESTS	NA	1
-	line Syenite Glades Scientific Name	Common Name	Global Rank	Number of Occurrence
CEGR048010	Eastern wide ranging open marshes and ponds	EASTERN WIDE RANGING OPEN MARSHES AND PONDS	NA	1
CEGR038530	Southeastern coastal plain riverfront and levee bottomland forests	SOUTHEASTERN COASTAL PLAIN RIVERFRONT AND LEVEE BOTTOMLAND FORESTS	NA	1
CEGR038520	Southeastern coastal plain bottomland hardwood forests	SOUTHEASTERN COASTAL PLAIN BOTTOMLAND HARDWOOD FORESTS	NA	1
CEGR038510	Southeastern coastal plain backswamp / slough floodplain forests	SOUTHEASTERN COASTAL PLAIN BACKSWAMP/SLOUGH FLOODPLAIN FORES	NA ΓS	1
CEGR036010	Southeastern coastal plain baygalls and bayheads	SOUTHEASTERN COASTAL PLAIN BAYGALL AND BAYHEADS	S NA	1
CEGR034710	Southeastern coastal plain herbaceous seepage bogs	SOUTHEASTERN COASTAL PLAIN HERBACEOUS SEEPAGE BOGS	NA	1

365 series	Small stream forests	SMALL STREAM FORESTS	NA	5
AAABH01010	Rana areolata	CRAWFISH FROG	G4	1
ARAAB02010	Macrochelys temminckii	ALLIGATOR SNAPPING TURTLE	G3G4	1
ARADE02040	Crotalus horridus	TIMBER RATTLESNAKE	G4]
CEGR030550	Coastal plain upland pine and pine-hardwood forests	COASTAL PLAIN UPLAND PINE AND PINE- HARDWOOD FORESTS	NA]
CEGR030560	Southeastern coastal plain dry-mesic loblolly pine / hardwood forests	SOUTHEASTERN COASTAL PLAIN DRY- MESIC LOBLOLLY PINE / HARDWOOD FORESTS	NA	
CEGR031010	Southeastern coastal plain upland mesic/acidic mixed hardwood forests and hammocks	SOUTHEASTERN COASTAL PLAIN UPLAND MESIC/ACIDIC MIXED HARDWOOD FORESTS AND HAMMOCKS	NA	<u> </u>
CEGR033040	Southeastern coastal plain wet hardwood flatwoods	SOUTHEASTERN COASTAL PLAIN WET HARDWOOD FLATWOODS	NA	3
CEGR034710	Southeastern coastal plain herbaceous seepage bogs	SOUTHEASTERN COASTAL PLAIN HERBACEOUS SEEPAGE BOGS	NA	1
CEGR036010	Southeastern coastal plain baygalls and bayheads	SOUTHEASTERN COASTAL PLAIN BAYGALLS AND BAYHEADS	NA	4
CEGR038510	Southeastern coastal plain backswamp / slough floodplain forests	SOUTHEASTERN COASTAL PLAIN BACKSWAMP/SLOUGH FLOODPLAIN FORESTS	NA	4
CEGR038520	Southeastern coastal plain bottomland hardwood forests	SOUTHEASTERN COASTAL PLAIN BOTTOMLAND HARDWOOD FORESTS	NA	
CEGR038530	Southeastern coastal plain riverfront and levee bottomland forests	SOUTHEASTERN COASTAL PLAIN RIVERFRONT AND LEVEE BOTTOMLAND FORESTS	NA	4
IILEYC0310	Papaipema eryngii	RATTLESNAKE-MASTER BORER MOTH	G1G2	

5 Saline River

Element Code Scientific Name Common Name Global Rank Occurrences

365 series	Small stream forests	SMALL STREAM FORESTS	NA	2
AFCJB53010	Macrhybopsis aestivalis	SPECKLED CHUB	G3G4	1
AFCKA02040	Noturus eleutherus	MOUNTAIN MADTOM	G4	1
AFCNB04270	Fundulus blairae	WESTERN STARHEAD TOPMINNOW	G4	1
AFCQC01010	Crystallaria asprella	CRYSTAL DARTER	G3	1
ARADE02040	Crotalus horridus	TIMBER RATTLESNAKE	G4	1
CEGR030550	Coastal plain upland pine and pine-hardwood forests	COASTAL PLAIN UPLAND PINE AND PINE- HARDWOOD FORESTS	NA	1
CEGR030560	Southeastern coastal plain dry-mesic loblolly pine / hardwood forests	SOUTHEASTERN COASTAL PLAIN DRY- MESIC LOBLOLLY PINE / HARDWOOD FORESTS	NA	2
CEGR031010	Southeastern coastal plain upland mesic/acidic mixed hardwood forests and hammocks	SOUTHEASTERN COASTAL PLAIN UPLAND MESIC/ACIDIC MIXED HARDWOOD FORESTS AND HAMMOCKS	NA	2
CEGR034710	Southeastern coastal plain herbaceous seepage bogs	SOUTHEASTERN COASTAL PLAIN HERBACEOUS SEEPAGE BOGS	NA	1
CEGR035010	Southeastern coastal plain carbonate glades and barrens	SOUTHEASTERN COASTAL PLAIN CARBONATE GLADES AND BARRENS	NA	1
CEGR036010	Southeastern coastal plain baygalls and bayheads	SOUTHEASTERN COASTAL PLAIN BAYGALLS AND BAYHEADS	NA	2
CEGR038510	Southeastern coastal plain backswamp / slough floodplain forests	SOUTHEASTERN COASTAL PLAIN BACKSWAMP/SLOUGH FLOODPLAIN FORESTS	NA	1
CEGR038520	Southeastern coastal plain bottomland hardwood forests	SOUTHEASTERN COASTAL PLAIN BOTTOMLAND HARDWOOD FORESTS	NA	1
CEGR038530	Southeastern coastal plain riverfront and levee bottomland forests	SOUTHEASTERN COASTAL PLAIN RIVERFRONT AND LEVEE BOTTOMLAND FORESTS	NA	11
CEGR082010	Eastern wide-ranging shrub swamps	EASTERN WIDE-RANGING SHRUB SWAMPS	NA	4

G2 G1G2 G3 G2	1 1 1
G3	1 1
	1
G2	1
	Number of
Blobal Rank	
	0
	Number of
Blobal Rank	Occurrence
NA	1
NA	1
NA	1
NA	2
NA	1
	Number of
Blobal Rank	Occurrence
NA	1
NA	1
	NA NA NA NA Obal Rank NA

CEGR030560	Southeastern coastal plain dry-mesic loblolly pine / hardwood forests	SOUTHEASTERN COASTAL PLAIN DRY- MESIC LOBLOLLY PINE / HARDWOOD FORESTS	NA	1
CEGR031020	Southeastern coastal plain upland calcareous mixed hardwood forests	SOUTHEASTERN COASTAL PLAIN UPLAND CALCAREOUS MIXED HARDWOOD FORESTS	NA S	1
CEGR035010	Southeastern coastal plain carbonate glades and barrens	SOUTHEASTERN COASTAL PLAIN CARBONATE GLADES AND BARRENS	NA	1
CEGR037530	Southeastern coastal plain circumneutral/calcareous prairie- associated upland and slope forests and woodlands	SOUTHEASTERN COASTAL PLAIN CIRCUMNEUTRAL/CALCAREOUS PRAIRIE- ASSOCIATED UPLAND AND SLOPE FORESTS AND WOODLANDS	NA	1
9 Wester	rn Saline			Number of
Element Code	Scientific Name	Common Name	Global Rank	Occurrences
AFCJB28140	Notropis atrocaudalis	BLACKSPOT SHINER	G4	2
CEGR038510	Southeastern coastal plain backswamp / slough floodplain forests	SOUTHEASTERN COASTAL PLAIN BACKSWAMP/SLOUGH FLOODPLAIN FORES'	NA TS	1
CEGR038520	Southeastern coastal plain bottomland hardwood forests	SOUTHEASTERN COASTAL PLAIN BOTTOMLAND HARDWOOD FORESTS	NA	1
CEGR038530	Southeastern coastal plain riverfront and levee bottomland forests	SOUTHEASTERN COASTAL PLAIN RIVERFRONT AND LEVEE BOTTOMLAND FORESTS	NA	1
IMBIV21110	Lampsilis abrupta	PINK MUCKET	G2	1
10 Little l	River from Glover River to Millwood Lake			Number of
Element Code	Scientific Name	Common Name	Global Rank	Occurrence
365 series	Small stream forests	SMALL STREAM FORESTS	NA	2
AFCJB28140	Notropis atrocaudalis	BLACKSPOT SHINER	G4	2
AFCQC01010	Crystallaria asprella	CRYSTAL DARTER	G3	1

AMACC0802	Corynorhinus rafinesquii	SOUTHEASTERN BIG-EARED BAT	G3G4	2
AMAJF05010	Spilogale putorius	EASTERN SPOTTED SKUNK	G5	1
ARADE02040	Crotalus horridus	TIMBER RATTLESNAKE	G4	2
CEGR030510	Southeastern coastal plain xeric sandhill woodlands and forests	SOUTHEASTERN COASTAL PLAIN XERIC SANDHILL WOODLANDS AND FORESTS	NA	1
CEGR030550	Coastal plain upland pine and pine-hardwood forests	COASTAL PLAIN UPLAND PINE AND PINE- HARDWOOD FORESTS	NA	1
CEGR030560	Southeastern coastal plain dry-mesic loblolly pine / hardwood forests	SOUTHEASTERN COASTAL PLAIN DRY- MESIC LOBLOLLY PINE / HARDWOOD FORESTS	NA	1
CEGR035010	Southeastern coastal plain carbonate glades and barrens	SOUTHEASTERN COASTAL PLAIN CARBONATE GLADES AND BARRENS	NA	1
CEGR037540	Southeastern coastal plain patch circumneutral / basic ravine and riparian woodlands and forests	SOUTHEASTERN COASTAL PLAIN PATCH CIRCUMNEUTRAL /BASIC RAVINE AND RIPARIAN WOODLANDS AND FORESTS	NA	1
CEGR038510	Southeastern coastal plain backswamp / slough floodplain forests	SOUTHEASTERN COASTAL PLAIN BACKSWAMP/SLOUGH FLOODPLAIN FORESTS	NA	13
CEGR038520	Southeastern coastal plain bottomland hardwood forests	SOUTHEASTERN COASTAL PLAIN BOTTOMLAND HARDWOOD FORESTS	NA	1
CEGR038530	Southeastern coastal plain riverfront and levee bottomland forests	SOUTHEASTERN COASTAL PLAIN RIVERFRONT AND LEVEE BOTTOMLAND FORESTS	NA	6
CEGR048010	Eastern wide ranging open marshes and ponds	EASTERN WIDE RANGING OPEN MARSHES AND PONDS	NA	1
IMBIV21110	Lampsilis abrupta	PINK MUCKET	G2	1
IMBIV31010	Obovaria jacksoniana	SOUTHERN HICKORYNUT	G1G2	1
IMBIV39041	Quadrula cylindrica cylindrica	RABBITSFOOT	G3T3	2
PDRAN0M02	Thalictrum arkansanum	MEADOWRUE	G2Q	6

ri and Lower Antoine Rivers fic Name abamae fium kentuckiense fion fic Name ream forests borealis horridus	ALABAMA SHAD SOUTHERN LADY'S SLIPPER	Global Rank G4 G3 Global Rank NA	3 1 Number of
ion ic Name ream forests borealis	Common Name SMALL STREAM FORESTS	G3 Global Rank NA	1 Number of
ion fic Name ream forests borealis	Common Name SMALL STREAM FORESTS	Global Rank NA	
ream forests borealis	SMALL STREAM FORESTS	NA	_
eam forests borealis	SMALL STREAM FORESTS	NA	_
borealis			1
	RED COCKADED WOODPECKER		
horridus		G3	2
	TIMBER RATTLESNAKE	G4	2
stern coastal plain xeric sandhill woodlands and	SOUTHEASTERN COASTAL PLAIN XERIC SANDHILL WOODLANDS AND FORESTS	NA	16
plain upland pine and pine-hardwood forests	COASTAL PLAIN UPLAND PINE AND PINE- HARDWOOD FORESTS	NA	1
stern coastal plain dry-mesic loblolly pine / hardwood	SOUTHEASTERN COASTAL PLAIN DRY- MESIC LOBLOLLY PINE / HARDWOOD FORESTS	NA	2
stern coastal plain upland mesic/acidic mixed ad forests and hammocks	SOUTHEASTERN COASTAL PLAIN UPLAND MESIC/ACIDIC MIXED HARDWOOD FORESTS AND HAMMOCKS	NA	6
stern coastal plain herbaceous seepage bogs	SOUTHEASTERN COASTAL PLAIN HERBACEOUS SEEPAGE BOGS	NA	6
stern coastal plain baygalls and bayheads	SOUTHEASTERN COASTAL PLAIN BAYGALLS AND BAYHEADS	S NA	11
-	tern coastal plain herbaceous seepage bogs	AND HAMMOCKS tern coastal plain herbaceous seepage bogs SOUTHEASTERN COASTAL PLAIN HERBACEOUS SEEPAGE BOGS tern coastal plain baygalls and bayheads SOUTHEASTERN COASTAL PLAIN BAYGALLS AND BAYHEADS atural Area	AND HAMMOCKS tern coastal plain herbaceous seepage bogs SOUTHEASTERN COASTAL PLAIN HERBACEOUS SEEPAGE BOGS tern coastal plain baygalls and bayheads SOUTHEASTERN COASTAL PLAIN BAYGALLS NA AND BAYHEADS

CEGR030510	Southeastern coastal plain xeric sandhill woodlands and forests	SOUTHEASTERN COASTAL PLAIN XERIC SANDHILL WOODLANDS AND FORESTS	NA	1
CEGR030550	Coastal plain upland pine and pine-hardwood forests	COASTAL PLAIN UPLAND PINE AND PINE- HARDWOOD FORESTS	NA	1
CEGR030560	Southeastern coastal plain dry-mesic loblolly pine / hardwood forests	SOUTHEASTERN COASTAL PLAIN DRY- MESIC LOBLOLLY PINE / HARDWOOD FORESTS	NA	1
CEGR031020	Southeastern coastal plain upland calcareous mixed hardwood forests	SOUTHEASTERN COASTAL PLAIN UPLAND CALCAREOUS MIXED HARDWOOD FORESTS	NA	2
CEGR035010	Southeastern coastal plain carbonate glades and barrens	SOUTHEASTERN COASTAL PLAIN CARBONATE GLADES AND BARRENS	NA	1
CEGR037520	Southeastern coastal plain calcareous patch prairies	SOUTHEASTERN COASTAL PLAIN CALCAREOUS PATCH PRAIRIES	NA	2
CEGR037530	Southeastern coastal plain circumneutral/calcareous prairie- associated upland and slope forests and woodlands	SOUTHEASTERN COASTAL PLAIN CIRCUMNEUTRAL/CALCAREOUS PRAIRIE- ASSOCIATED UPLAND AND SLOPE FORESTS AND WOODLANDS	NA	4
CEGR037540	Southeastern coastal plain patch circumneutral / basic ravine and riparian woodlands and forests	SOUTHEASTERN COASTAL PLAIN PATCH CIRCUMNEUTRAL /BASIC RAVINE AND RIPARIAN WOODLANDS AND FORESTS	NA	2
4 Sarato	ga / Columbus / Washington Blackland Prairie	es		Number of
Element Code	Scientific Name	Common Name	Global Rank	Occurrence
CEGR030550	Coastal plain upland pine and pine-hardwood forests	COASTAL PLAIN UPLAND PINE AND PINE- HARDWOOD FORESTS	NA	1
CEGR030560	Southeastern coastal plain dry-mesic loblolly pine / hardwood forests	SOUTHEASTERN COASTAL PLAIN DRY- MESIC LOBLOLLY PINE / HARDWOOD FORESTS	NA	1
CEGR031020	Cough agatam and adain unland and again and a	SOUTHEASTERN COASTAL PLAIN UPLAND	NA	6
	Southeastern coastal plain upland calcareous mixed hardwood forests	CALCAREOUS MIXED HARDWOOD FORESTS		Ü

CEGR037520	Southeastern coastal plain calcareous patch prairies	SOUTHEASTERN COASTAL PLAIN CALCAREOUS PATCH PRAIRIES	NA	3
CEGR037530	Southeastern coastal plain circumneutral/calcareous prairie- associated upland and slope forests and woodlands	SOUTHEASTERN COASTAL PLAIN CIRCUMNEUTRAL/CALCAREOUS PRAIRIE- ASSOCIATED UPLAND AND SLOPE FORESTS AND WOODLANDS	NA	4
CEGR037540	Southeastern coastal plain patch circumneutral / basic ravine and riparian woodlands and forests	SOUTHEASTERN COASTAL PLAIN PATCH CIRCUMNEUTRAL /BASIC RAVINE AND RIPARIAN WOODLANDS AND FORESTS	NA	3
PDSCR01130	Agalinis auriculata	EARLEAF FALSE FOXGLOVE	G3	1
5 Weyer	haeuser Tiak Land Swap			Number of
Element Code	Scientific Name	Common Name	Global Rank	Occurrences
365 series	Small stream forests	SMALL STREAM FORESTS	NA	1
CEGR030560	Southeastern coastal plain dry-mesic loblolly pine / hardwood forests	SOUTHEASTERN COASTAL PLAIN DRY- MESIC LOBLOLLY PINE / HARDWOOD FORESTS	NA	2
CEGR031010	Southeastern coastal plain upland mesic/acidic mixed hardwood forests and hammocks	SOUTHEASTERN COASTAL PLAIN UPLAND MESIC/ACIDIC MIXED HARDWOOD FORESTS AND HAMMOCKS	NA S	1
CEGR038520	Southeastern coastal plain bottomland hardwood forests	SOUTHEASTERN COASTAL PLAIN BOTTOMLAND HARDWOOD FORESTS	NA	2
IICOL42010	Nicrophorus americanus	AMERICAN BURYING BEETLE	G2G3	1
6 Nacato	och Ravines			Number of
Element Code	Scientific Name	Common Name	Global Rank	Occurrences
365 series	Small stream forests	SMALL STREAM FORESTS	NA	1
CEGR030550	Coastal plain upland pine and pine-hardwood forests	COASTAL PLAIN UPLAND PINE AND PINE- HARDWOOD FORESTS	NA	1

CEGR030560	Southeastern coastal plain dry-mesic loblolly pine / hardwood forests	SOUTHEASTERN COASTAL PLAIN DRY- MESIC LOBLOLLY PINE / HARDWOOD FORESTS	NA	1
CEGR031010	Southeastern coastal plain upland mesic/acidic mixed hardwood forests and hammocks	SOUTHEASTERN COASTAL PLAIN UPLAND MESIC/ACIDIC MIXED HARDWOOD FORESTS AND HAMMOCKS	NA	1
CEGR031020	Southeastern coastal plain upland calcareous mixed hardwood forests	SOUTHEASTERN COASTAL PLAIN UPLAND CALCAREOUS MIXED HARDWOOD FORESTS	NA	1
CEGR033040	Southeastern coastal plain wet hardwood flatwoods	SOUTHEASTERN COASTAL PLAIN WET HARDWOOD FLATWOODS	NA	1
CEGR035730	Southeastern coastal plain circumneutral/basic upland forests and woodlands	SOUTHEASTERN COASTAL PLAIN CIRCUMNEUTRAL/BASIC UPLAND FORESTS AND WOODLANDS	NA	1
CEGR037530	Southeastern coastal plain circumneutral/calcareous prairie- associated upland and slope forests and woodlands	SOUTHEASTERN COASTAL PLAIN CIRCUMNEUTRAL/CALCAREOUS PRAIRIE- ASSOCIATED UPLAND AND SLOPE FORESTS AND WOODLANDS	NA	1
CEGR037540	Southeastern coastal plain patch circumneutral / basic ravine and riparian woodlands and forests	SOUTHEASTERN COASTAL PLAIN PATCH CIRCUMNEUTRAL /BASIC RAVINE AND RIPARIAN WOODLANDS AND FORESTS	NA	1
CEGR038510	Southeastern coastal plain backswamp / slough floodplain forests	SOUTHEASTERN COASTAL PLAIN BACKSWAMP/SLOUGH FLOODPLAIN FORESTS	NA	2
CEGR038520	Southeastern coastal plain bottomland hardwood forests	SOUTHEASTERN COASTAL PLAIN BOTTOMLAND HARDWOOD FORESTS	NA	3
CEGR038530	Southeastern coastal plain riverfront and levee bottomland forests	SOUTHEASTERN COASTAL PLAIN RIVERFRONT AND LEVEE BOTTOMLAND FORESTS	NA	1
CEGR048010	Eastern wide ranging open marshes and ponds	EASTERN WIDE RANGING OPEN MARSHES AND PONDS	NA	1
CEGR082010	Eastern wide-ranging shrub swamps	EASTERN WIDE-RANGING SHRUB SWAMPS	NA	1
PDFAB080C0	Amorpha paniculata	PANICLED INDIGOBUSH	G3?	1

PDFAG05040	Quercus arkansana	ARKANSAS OAK	G3	1
PMORC0Q0F	Cypripedium kentuckiense	SOUTHERN LADY'S SLIPPER	G3	3
17 Poise	on Springs			Number of
Element Cod	le Scientific Name	Common Name	Global Rank	
365 series	Small stream forests	SMALL STREAM FORESTS	NA	1
AAABC02030	Hyla avivoca	BIRD-VOICED TREEFROG	G5	1
AFCFA01020	Alosa alabamae	ALABAMA SHAD	G4	1
CEGR030510	Southeastern coastal plain xeric sandhill woodlands and forests	SOUTHEASTERN COASTAL PLAIN XERIC SANDHILL WOODLANDS AND FORESTS	NA	18
CEGR030550	Coastal plain upland pine and pine-hardwood forests	COASTAL PLAIN UPLAND PINE AND PINE- HARDWOOD FORESTS	NA	1
CEGR030560	Southeastern coastal plain dry-mesic loblolly pine / hardwood forests	SOUTHEASTERN COASTAL PLAIN DRY- MESIC LOBLOLLY PINE / HARDWOOD FORESTS	NA	2
CEGR031010	Southeastern coastal plain upland mesic/acidic mixed hardwood forests and hammocks	SOUTHEASTERN COASTAL PLAIN UPLAND MESIC/ACIDIC MIXED HARDWOOD FORESTS AND HAMMOCKS	NA	6
CEGR034710	Southeastern coastal plain herbaceous seepage bogs	SOUTHEASTERN COASTAL PLAIN HERBACEOUS SEEPAGE BOGS	NA	6
CEGR036010	Southeastern coastal plain baygalls and bayheads	SOUTHEASTERN COASTAL PLAIN BAYGALLS AND BAYHEADS	S NA	11
CEGR048010	Eastern wide ranging open marshes and ponds	EASTERN WIDE RANGING OPEN MARSHES AND PONDS	NA	1
CEGR082010	Eastern wide-ranging shrub swamps	EASTERN WIDE-RANGING SHRUB SWAMPS	NA	5
PDFAB0F8C0	Astragalus soxmaniorum	SOXMAN MILK-VETCH	G3	7
PDFAG05040	Quercus arkansana	ARKANSAS OAK	G3	6

PMCYP061G	Cyperus grayioides	ILLINOIS FLATSEDGE	G3	5
8 Palme	tto Flats			Number of
Element Code	Scientific Name	Common Name	Global Rank	
CEGR030550	Coastal plain upland pine and pine-hardwood forests	COASTAL PLAIN UPLAND PINE AND PINE- HARDWOOD FORESTS	NA	1
CEGR033040	Southeastern coastal plain wet hardwood flatwoods	SOUTHEASTERN COASTAL PLAIN WET HARDWOOD FLATWOODS	NA	1
CEGR038510	Southeastern coastal plain backswamp / slough floodplain forests	SOUTHEASTERN COASTAL PLAIN BACKSWAMP/SLOUGH FLOODPLAIN FORE	NA STS	1
CEGR038520	Southeastern coastal plain bottomland hardwood forests	SOUTHEASTERN COASTAL PLAIN BOTTOMLAND HARDWOOD FORESTS	NA	1
CEGR038530	Southeastern coastal plain riverfront and levee bottomland forests	SOUTHEASTERN COASTAL PLAIN RIVERFRONT AND LEVEE BOTTOMLAND	NA	1
		FORESTS		
9 Bois I	D'Arc	FORESTS		Number of
	O'Arc Scientific Name	FORESTS Common Name	Global Rank	_
	Scientific Name Small stream forests	Common Name SMALL STREAM FORESTS	Global Rank NA	_
Element Code	Scientific Name	Common Name SMALL STREAM FORESTS		_
Element Code 365 series	Scientific Name Small stream forests	Common Name SMALL STREAM FORESTS SOUTHEASTERN COASTAL PLAIN WET	NA NA NA	_
Element Code 365 series CEGR033040	Scientific Name Small stream forests Southeastern coastal plain wet hardwood flatwoods Southeastern coastal plain backswamp / slough floodplain	Common Name SMALL STREAM FORESTS SOUTHEASTERN COASTAL PLAIN WET HARDWOOD FLATWOODS SOUTHEASTERN COASTAL PLAIN	NA NA NA	_
Element Code 365 series CEGR033040 CEGR038510	Scientific Name Small stream forests Southeastern coastal plain wet hardwood flatwoods Southeastern coastal plain backswamp / slough floodplain forests	Common Name SMALL STREAM FORESTS SOUTHEASTERN COASTAL PLAIN WET HARDWOOD FLATWOODS SOUTHEASTERN COASTAL PLAIN BACKSWAMP/SLOUGH FLOODPLAIN FORESOUTHEASTERN COASTAL PLAIN	NA NA NA STS	_
Element Code 365 series CEGR033040 CEGR038510 CEGR038520 CEGR038530	Scientific Name Small stream forests Southeastern coastal plain wet hardwood flatwoods Southeastern coastal plain backswamp / slough floodplain forests Southeastern coastal plain bottomland hardwood forests Southeastern coastal plain riverfront and levee bottomland	Common Name SMALL STREAM FORESTS SOUTHEASTERN COASTAL PLAIN WET HARDWOOD FLATWOODS SOUTHEASTERN COASTAL PLAIN BACKSWAMP/SLOUGH FLOODPLAIN FORE SOUTHEASTERN COASTAL PLAIN BOTTOMLAND HARDWOOD FORESTS SOUTHEASTERN COASTAL PLAIN RIVERFRONT AND LEVEE BOTTOMLAND	NA NA NA STS	_

365 series	Small stream forests	SMALL STREAM FORESTS	NA	4
AFCFA01020	Alosa alabamae	ALABAMA SHAD	G4	7
AFCJB28650	Notropis maculatus	TAILLIGHT SHINER	G5	2
AFCKA02040	Noturus eleutherus	MOUNTAIN MADTOM	G4	1
AFCNB04270	Fundulus blairae	WESTERN STARHEAD TOPMINNOW	G4	1
AFCQC01010	Crystallaria asprella	CRYSTAL DARTER	G3	3
ARADE02040	Crotalus horridus	TIMBER RATTLESNAKE	G4	1
CEGR030550	Coastal plain upland pine and pine-hardwood forests	COASTAL PLAIN UPLAND PINE AND PINE- HARDWOOD FORESTS	NA	1
CEGR030560	Southeastern coastal plain dry-mesic loblolly pine / hardwood forests	SOUTHEASTERN COASTAL PLAIN DRY- MESIC LOBLOLLY PINE / HARDWOOD FORESTS	NA	2
CEGR031010	Southeastern coastal plain upland mesic/acidic mixed hardwood forests and hammocks	SOUTHEASTERN COASTAL PLAIN UPLAND MESIC/ACIDIC MIXED HARDWOOD FORESTS AND HAMMOCKS	NA	2
CEGR034710	Southeastern coastal plain herbaceous seepage bogs	SOUTHEASTERN COASTAL PLAIN HERBACEOUS SEEPAGE BOGS	NA	1
CEGR035010	Southeastern coastal plain carbonate glades and barrens	SOUTHEASTERN COASTAL PLAIN CARBONATE GLADES AND BARRENS	NA	1
CEGR036010	Southeastern coastal plain baygalls and bayheads	SOUTHEASTERN COASTAL PLAIN BAYGALLS AND BAYHEADS	NA	2
CEGR038510	Southeastern coastal plain backswamp / slough floodplain forests	SOUTHEASTERN COASTAL PLAIN BACKSWAMP/SLOUGH FLOODPLAIN FORESTS	NA	1
CEGR038520	Southeastern coastal plain bottomland hardwood forests	SOUTHEASTERN COASTAL PLAIN BOTTOMLAND HARDWOOD FORESTS	NA	2
CEGR038530	Southeastern coastal plain riverfront and levee bottomland forests	SOUTHEASTERN COASTAL PLAIN RIVERFRONT AND LEVEE BOTTOMLAND FORESTS	NA	14

	CEGR048010	Eastern wide ranging open marshes and ponds	EASTERN WIDE RANGING OPEN MARSHES AND PONDS	NA	1
	IMBIV07010	Arkansia wheeleri	OUACHITA ROCK-POCKETBOOK	G1	2
	IMBIV08010	Cumberlandia monodonta	SPECTACLECASE	G2G3	1
	IMBIV10010	Cyprogenia aberti	WESTERN FANSHELL	G2	2
	IMBIV21110	Lampsilis abrupta	PINK MUCKET	G2	9
	IMBIV21150	Lampsilis powellii	ARKANSAS FATMUCKET	G1G2	1
	IMBIV31010	Obovaria jacksoniana	SOUTHERN HICKORYNUT	G1G2	2
	IMBIV35250	Pleurobema rubrum	PYRAMID PIGTOE	G2	24
	IMBIV39041	Quadrula cylindrica cylindrica	RABBITSFOOT	G3T3	2
	IMBIV39050	Quadrula fragosa	WINGED MAPLELEAF	G1	2
	IMBIV47020	Villosa arkansasensis	OUACHITA CREEKSHELL	G2	2
21	Prenar	nthes Barbata Site			Number of
	Element Code	Scientific Name	Common Name	Global Rank	_
	PDAST7K060	Prenanthes barbata	BARBED RATTLESNAKE ROOT	G3	1
22	Seven	Devils			Number of
	Element Code	Scientific Name	Common Name	Global Rank	Occurrences
	ABNYF07060	Picoides borealis	RED COCKADED WOODPECKER	G3	1
	CEGR030550	Coastal plain upland pine and pine-hardwood forests	COASTAL PLAIN UPLAND PINE AND PINE- HARDWOOD FORESTS	NA	1
	CEGR030560	Southeastern coastal plain dry-mesic loblolly pine / hardwood forests	SOUTHEASTERN COASTAL PLAIN DRY- MESIC LOBLOLLY PINE / HARDWOOD FORESTS	NA	2

	CEGR031010	Southeastern coastal plain upland mesic/acidic mixed hardwood forests and hammocks	SOUTHEASTERN COASTAL PLAIN UPLAND MESIC/ACIDIC MIXED HARDWOOD FORESTS AND HAMMOCKS	NA	1
	CEGR033040	Southeastern coastal plain wet hardwood flatwoods	SOUTHEASTERN COASTAL PLAIN WET HARDWOOD FLATWOODS	NA	1
	CEGR035730	Southeastern coastal plain circumneutral/basic upland forests and woodlands	SOUTHEASTERN COASTAL PLAIN CIRCUMNEUTRAL/BASIC UPLAND FORESTS AND WOODLANDS	NA	1
	CEGR037540	Southeastern coastal plain patch circumneutral / basic ravine and riparian woodlands and forests	SOUTHEASTERN COASTAL PLAIN PATCH CIRCUMNEUTRAL /BASIC RAVINE AND RIPARIAN WOODLANDS AND FORESTS	NA	1
	CEGR038510	Southeastern coastal plain backswamp / slough floodplain forests	SOUTHEASTERN COASTAL PLAIN BACKSWAMP/SLOUGH FLOODPLAIN FOREST	NA S	1
	CEGR038520	Southeastern coastal plain bottomland hardwood forests	SOUTHEASTERN COASTAL PLAIN BOTTOMLAND HARDWOOD FORESTS	NA	1
	CEGR038530	Southeastern coastal plain riverfront and levee bottomland forests	SOUTHEASTERN COASTAL PLAIN RIVERFRONT AND LEVEE BOTTOMLAND FORESTS	NA	1
	CEGR048010	Eastern wide ranging open marshes and ponds	EASTERN WIDE RANGING OPEN MARSHES AND PONDS	NA	1
	CEGR082010	Eastern wide-ranging shrub swamps	EASTERN WIDE-RANGING SHRUB SWAMPS	NA	1
23	Kingsl	and Prairie, Warren Prairie & Saline River, O	uachita River Terraces / Bastrop Ridge	,	Number of
	Element Code	Scientific Name	Common Name	Global Rank	Occurrence
	365 series	Small stream forests	SMALL STREAM FORESTS	NA	34
	AAABC02030	Hyla avivoca	BIRD-VOICED TREEFROG	G5	1
	AAABH01010	Rana areolata	CRAWFISH FROG	G4	1
	ABNYF07060	Picoides borealis	RED COCKADED WOODPECKER	G3	2
	ABPBX09010	Limnothlypis swainsonii	SWAINSON'S WARBLER	G4	1

ABPBX91050	Aimophila aestivalis	BACHMAN'S SPARROW	G3	2
ABPBXA0030	Ammodramus henslowii	HENSLOW'S SPARROW	G4	2
AFCAA02020	Scaphirhynchus platorynchus	SHOVELNOSE STURGEON	G4	1
AFCJB53010	Macrhybopsis aestivalis	SPECKLED CHUB	G3G4	1
AFCJC04010	Cycleptus elongatus	BLUE SUCKER	G3G4	1
AFCQC01010	Crystallaria asprella	CRYSTAL DARTER	G3	5
AFCQC01040	Ammocrypta clara	WESTERN SAND DARTER	G3	1
AMACC0802	Corynorhinus rafinesquii	SOUTHEASTERN BIG-EARED BAT	G3G4	1
AMAJB01010	Ursus americanus	AMERICAN BLACK BEAR	G5	1
CEGR030550	Coastal plain upland pine and pine-hardwood forests	COASTAL PLAIN UPLAND PINE AND PINE- HARDWOOD FORESTS	NA	1
CEGR030560	Southeastern coastal plain dry-mesic loblolly pine / hardwood forests	SOUTHEASTERN COASTAL PLAIN DRY- MESIC LOBLOLLY PINE / HARDWOOD FORESTS	NA	2
CEGR031010	Southeastern coastal plain upland mesic/acidic mixed hardwood forests and hammocks	SOUTHEASTERN COASTAL PLAIN UPLAND MESIC/ACIDIC MIXED HARDWOOD FORESTS AND HAMMOCKS	NA	3
CEGR033040	Southeastern coastal plain wet hardwood flatwoods	SOUTHEASTERN COASTAL PLAIN WET HARDWOOD FLATWOODS	NA	21
CEGR034710	Southeastern coastal plain herbaceous seepage bogs	SOUTHEASTERN COASTAL PLAIN HERBACEOUS SEEPAGE BOGS	NA	1
CEGR035030	Southeastern coastal plain salt glades and barrens	SOUTHEASTERN COASTAL PLAIN SALT GLADES AND BARRENS	NA	7
CEGR036010	Southeastern coastal plain baygalls and bayheads	SOUTHEASTERN COASTAL PLAIN BAYGALLS AND BAYHEADS	NA	3
CEGR037520	Southeastern coastal plain calcareous patch prairies	SOUTHEASTERN COASTAL PLAIN CALCAREOUS PATCH PRAIRIES	NA	7

365 series	Small stream forests	SMALL STREAM FORESTS	NA	1
Element Code	Scientific Name	Common Name	Global Rank	Occurrenc
25 Atlant	a State Recreation Area			Number o
CEGR038535	Southeastern coastal plain circumneutral/calcareous bottomland hardwood forests	SOUTHEASTERN COASTAL PLAIN CIRCUMNEUTRAL/CALCAREOUS BOTTOMLAND HARDWOOD FORESTS	NA	1
CEGR038520	Southeastern coastal plain bottomland hardwood forests	SOUTHEASTERN COASTAL PLAIN BOTTOMLAND HARDWOOD FORESTS	NA	2
CEGR037540	Southeastern coastal plain patch circumneutral / basic ravine and riparian woodlands and forests	SOUTHEASTERN COASTAL PLAIN PATCH CIRCUMNEUTRAL /BASIC RAVINE AND RIPARIAN WOODLANDS AND FORESTS	NA	1
Element Code	Scientific Name	Common Name	Global Rank	Number o Occurrence
	Oak Creek	5611112222		
PMLIL1S030	Schoenolirion wrightii	SUNNYBELL	G3	11
PDCAR15010	Geocarpon minimum	GEOCARPON	G2	2
IMBIV35250	Pleurobema rubrum	PYRAMID PIGTOE	G2	12
ICMAL14500	Procambarus elegans	CRAYFISH	G4	1
CEGR082010	Eastern wide-ranging shrub swamps	EASTERN WIDE-RANGING SHRUB SWAMPS	NA	1
CEGR048010	Eastern wide ranging open marshes and ponds	EASTERN WIDE RANGING OPEN MARSHES AND PONDS	NA	1
CEGR038530	Southeastern coastal plain riverfront and levee bottomland forests	SOUTHEASTERN COASTAL PLAIN RIVERFRONT AND LEVEE BOTTOMLAND FORESTS	NA	13
CEGR038520	Southeastern coastal plain bottomland hardwood forests	SOUTHEASTERN COASTAL PLAIN BOTTOMLAND HARDWOOD FORESTS	NA	1
CEGR038510	Southeastern coastal plain backswamp / slough floodplain forests	SOUTHEASTERN COASTAL PLAIN BACKSWAMP/SLOUGH FLOODPLAIN FOREST	NA S	5

CEGR030550	Coastal plain upland pine and pine-hardwood forests	COASTAL PLAIN UPLAND PINE AND PINE- HARDWOOD FORESTS	NA	1
6 Sulfur	River Wildlife Management Area			Number of
Element Code	Scientific Name	Common Name	Global Rank	
365 series	Small stream forests	SMALL STREAM FORESTS	NA	1
CEGR030550	Coastal plain upland pine and pine-hardwood forests	COASTAL PLAIN UPLAND PINE AND PINE- HARDWOOD FORESTS	NA	1
CEGR030560	Southeastern coastal plain dry-mesic loblolly pine / hardwood forests	SOUTHEASTERN COASTAL PLAIN DRY- MESIC LOBLOLLY PINE / HARDWOOD FORESTS	NA	1
CEGR033040	Southeastern coastal plain wet hardwood flatwoods	SOUTHEASTERN COASTAL PLAIN WET HARDWOOD FLATWOODS	NA	1
CEGR037540	Southeastern coastal plain patch circumneutral / basic ravine and riparian woodlands and forests	SOUTHEASTERN COASTAL PLAIN PATCH CIRCUMNEUTRAL /BASIC RAVINE AND RIPARIAN WOODLANDS AND FORESTS	NA	1
CEGR038510	Southeastern coastal plain backswamp / slough floodplain forests	SOUTHEASTERN COASTAL PLAIN BACKSWAMP/SLOUGH FLOODPLAIN FOREST	NA TS	3
CEGR038520	Southeastern coastal plain bottomland hardwood forests	SOUTHEASTERN COASTAL PLAIN BOTTOMLAND HARDWOOD FORESTS	NA	1
CEGR038530	Southeastern coastal plain riverfront and levee bottomland forests	SOUTHEASTERN COASTAL PLAIN RIVERFRONT AND LEVEE BOTTOMLAND FORESTS	NA	1
CEGR048010	Eastern wide ranging open marshes and ponds	EASTERN WIDE RANGING OPEN MARSHES AND PONDS	NA	1
CEGR082010	Eastern wide-ranging shrub swamps	EASTERN WIDE-RANGING SHRUB SWAMPS	NA	1
PMCYP033K0	Carex decomposita	CYPRESSKNEE SEDGE	G3	1
•	Dorcheat Scientific Name	Common Name	Global Rank	Number of Occurrences

365 series	Small stream forests	SMALL STREAM FORESTS	NA	1
AAABC02030	Hyla avivoca	BIRD-VOICED TREEFROG	G5	1
ARAAB02010	Macrochelys temminckii	ALLIGATOR SNAPPING TURTLE	G3G4	1
CEGR030550	Coastal plain upland pine and pine-hardwood forests	COASTAL PLAIN UPLAND PINE AND PINE- HARDWOOD FORESTS	NA	1
CEGR030560	Southeastern coastal plain dry-mesic loblolly pine / hardwood forests	SOUTHEASTERN COASTAL PLAIN DRY- MESIC LOBLOLLY PINE / HARDWOOD FORESTS	NA	1
CEGR031010	Southeastern coastal plain upland mesic/acidic mixed hardwood forests and hammocks	SOUTHEASTERN COASTAL PLAIN UPLAND MESIC/ACIDIC MIXED HARDWOOD FORESTS AND HAMMOCKS	NA	1
CEGR033040	Southeastern coastal plain wet hardwood flatwoods	SOUTHEASTERN COASTAL PLAIN WET HARDWOOD FLATWOODS	NA	2
CEGR036010	Southeastern coastal plain baygalls and bayheads	SOUTHEASTERN COASTAL PLAIN BAYGALLS AND BAYHEADS	NA	1
CEGR038510	Southeastern coastal plain backswamp / slough floodplain forests	SOUTHEASTERN COASTAL PLAIN BACKSWAMP/SLOUGH FLOODPLAIN FORESTS	NA	1
CEGR038520	Southeastern coastal plain bottomland hardwood forests	SOUTHEASTERN COASTAL PLAIN BOTTOMLAND HARDWOOD FORESTS	NA	2
CEGR038530	Southeastern coastal plain riverfront and levee bottomland forests	SOUTHEASTERN COASTAL PLAIN RIVERFRONT AND LEVEE BOTTOMLAND FORESTS	NA	1
CEGR048010	Eastern wide ranging open marshes and ponds	EASTERN WIDE RANGING OPEN MARSHES AND PONDS	NA	2
CEGR082010	Eastern wide-ranging shrub swamps	EASTERN WIDE-RANGING SHRUB SWAMPS	NA	1
IMBIV35250	Pleurobema rubrum	PYRAMID PIGTOE	G2	1

28 Miller County Sandhills

Element Code Scientific Name Common Name Global Rank Occurrences

	CEGR030550	Coastal plain upland pine and pine-hardwood forests	COASTAL PLAIN UPLAND PINE AND PINE-	NA	1
30		erfield State Park Scientific Name	Common Name	Global Rank	Number of
(CEGR038520	Southeastern coastal plain bottomland hardwood forests	SOUTHEASTERN COASTAL PLAIN BOTTOMLAND HARDWOOD FORESTS	NA	1
(CEGR031010	Southeastern coastal plain upland mesic/acidic mixed hardwood forests and hammocks	SOUTHEASTERN COASTAL PLAIN UPLAND MESIC/ACIDIC MIXED HARDWOOD FORESTS AND HAMMOCKS	NA	1
(CEGR030560	Southeastern coastal plain dry-mesic loblolly pine / hardwood forests	SOUTHEASTERN COASTAL PLAIN DRY- MESIC LOBLOLLY PINE / HARDWOOD FORESTS	NA	1
3	365 series	Small stream forests	SMALL STREAM FORESTS	NA	1
29 I		Creek Bottoms Scientific Name	Common Name	Global Rank	Number o
]	PDFAB0F8C0	Astragalus soxmaniorum	SOXMAN MILK-VETCH	G3	1
(CEGR082010	Eastern wide-ranging shrub swamps	EASTERN WIDE-RANGING SHRUB SWAMPS	NA	1
(CEGR038520	Southeastern coastal plain bottomland hardwood forests	SOUTHEASTERN COASTAL PLAIN BOTTOMLAND HARDWOOD FORESTS	NA	1
(CEGR036010	Southeastern coastal plain baygalls and bayheads	SOUTHEASTERN COASTAL PLAIN BAYGALLS AND BAYHEADS	S NA	1
(CEGR034710	Southeastern coastal plain herbaceous seepage bogs	SOUTHEASTERN COASTAL PLAIN HERBACEOUS SEEPAGE BOGS	NA	1
(CEGR030550	Coastal plain upland pine and pine-hardwood forests	COASTAL PLAIN UPLAND PINE AND PINE- HARDWOOD FORESTS	NA	1
		Southeastern coastal plain xeric sandhill woodlands and forests	SOUTHEASTERN COASTAL PLAIN XERIC SANDHILL WOODLANDS AND FORESTS	NA	-

CEGR036010	Southeastern coastal plain baygalls and bayheads	SOUTHEASTERN COASTAL PLAIN BAYGALLS AND BAYHEADS	S NA	1
CEGR038520	Southeastern coastal plain bottomland hardwood forests	SOUTHEASTERN COASTAL PLAIN BOTTOMLAND HARDWOOD FORESTS	NA	1
CEGR038530	Southeastern coastal plain riverfront and levee bottomland forests	SOUTHEASTERN COASTAL PLAIN RIVERFRONT AND LEVEE BOTTOMLAND FORESTS	NA	1
31 Bayou	Bartholomew			Number of
Element Code	Scientific Name	Common Name	Global Rank	Occurrences
365 series	Small stream forests	SMALL STREAM FORESTS	NA	2
AFCJC04010	Cycleptus elongatus	BLUE SUCKER	G3G4	2
ARAAB02010	Macrochelys temminckii	ALLIGATOR SNAPPING TURTLE	G3G4	1
CEGR030550	Coastal plain upland pine and pine-hardwood forests	COASTAL PLAIN UPLAND PINE AND PINE- HARDWOOD FORESTS	NA	1
CEGR030560	Southeastern coastal plain dry-mesic loblolly pine / hardwood forests	SOUTHEASTERN COASTAL PLAIN DRY- MESIC LOBLOLLY PINE / HARDWOOD FORESTS	NA	2
CEGR031010	Southeastern coastal plain upland mesic/acidic mixed hardwood forests and hammocks	SOUTHEASTERN COASTAL PLAIN UPLAND MESIC/ACIDIC MIXED HARDWOOD FORESTS AND HAMMOCKS	NA	2
CEGR036010	Southeastern coastal plain baygalls and bayheads	SOUTHEASTERN COASTAL PLAIN BAYGALLS AND BAYHEADS	S NA	1
CEGR038520	Southeastern coastal plain bottomland hardwood forests	SOUTHEASTERN COASTAL PLAIN BOTTOMLAND HARDWOOD FORESTS	NA	1
CEGR038530	Southeastern coastal plain riverfront and levee bottomland forests	SOUTHEASTERN COASTAL PLAIN RIVERFRONT AND LEVEE BOTTOMLAND FORESTS	NA	1
IMBIV10010	Cyprogenia aberti	WESTERN FANSHELL	G2	1

IMBIV13010	Ellipsaria lineolata	BUTTERFLY	G4	1
IMBIV14100	Elliptio dilatata	SPIKE/LADYFINGER	G5	3
IMBIV21110	Lampsilis abrupta	PINK MUCKET	G2	1
IMBIV35250	Pleurobema rubrum	PYRAMID PIGTOE	G2	1
IMBIV39040	Quadrula cylindrica	RABBITSFOOT	G3	1
32 Delan	ey Mt.			Number of
Element Code	Scientific Name	Common Name	Global Rank	Occurrences
CEGR031020	Southeastern coastal plain upland calcareous mixed hardwood forests	SOUTHEASTERN COASTAL PLAIN UPLAND CALCAREOUS MIXED HARDWOOD FORESTS	NA	1
CEGR037540	Southeastern coastal plain patch circumneutral / basic ravine and riparian woodlands and forests	SOUTHEASTERN COASTAL PLAIN PATCH CIRCUMNEUTRAL /BASIC RAVINE AND RIPARIAN WOODLANDS AND FORESTS	NA	1
33 Union	Wildlife Management Area			Number of
Element Code	Scientific Name	Common Name	Global Rank	Occurrences
365 series	Small stream forests	SMALL STREAM FORESTS	NA	1
CEGR030550	Coastal plain upland pine and pine-hardwood forests	COASTAL PLAIN UPLAND PINE AND PINE- HARDWOOD FORESTS	NA	1
CEGR030550 CEGR030560	Coastal plain upland pine and pine-hardwood forests Southeastern coastal plain dry-mesic loblolly pine / hardwood forests			1
CEGR030560	Southeastern coastal plain dry-mesic loblolly pine / hardwood	HARDWOOD FORESTS SOUTHEASTERN COASTAL PLAIN DRY- MESIC LOBLOLLY PINE / HARDWOOD FORESTS	NA	1 1
CEGR030560 34 Caney	Southeastern coastal plain dry-mesic loblolly pine / hardwood forests	HARDWOOD FORESTS SOUTHEASTERN COASTAL PLAIN DRY- MESIC LOBLOLLY PINE / HARDWOOD FORESTS	NA	1 1 Number of Occurrences
CEGR030560 34 Caney	Southeastern coastal plain dry-mesic loblolly pine / hardwood forests District, Corney Unit - Kisatchie National Fore	HARDWOOD FORESTS SOUTHEASTERN COASTAL PLAIN DRY- MESIC LOBLOLLY PINE / HARDWOOD FORESTS est	NA NA	1 Number of Occurrences

CEGR030560	Southeastern coastal plain dry-mesic loblolly pine / hardwood forests	SOUTHEASTERN COASTAL PLAIN DRY- MESIC LOBLOLLY PINE / HARDWOOD FORESTS	NA	2
CEGR031010	Southeastern coastal plain upland mesic/acidic mixed hardwood forests and hammocks	SOUTHEASTERN COASTAL PLAIN UPLAND MESIC/ACIDIC MIXED HARDWOOD FORESTS AND HAMMOCKS	NA	1
CEGR038510	Southeastern coastal plain backswamp / slough floodplain forests	SOUTHEASTERN COASTAL PLAIN BACKSWAMP/SLOUGH FLOODPLAIN FOREST	NA 'S	1
CEGR038520	Southeastern coastal plain bottomland hardwood forests	SOUTHEASTERN COASTAL PLAIN BOTTOMLAND HARDWOOD FORESTS	NA	1
ICMAL14500	Procambarus elegans	CRAYFISH	G4	1
IMBIV31010	Obovaria jacksoniana	SOUTHERN HICKORYNUT	G1G2	1
•	District, Caney Unit - Kisatchie National Fores		Olahal Davis	Number of
Element Code	Scientific Name	Common Name (Global Rank	Occurrence
365 series	Small stream forests	SMALL STREAM FORESTS	NA	1
AAABH01010				
	Rana areolata	CRAWFISH FROG	G4	1
ABPBX09010	Rana areolata Limnothlypis swainsonii	CRAWFISH FROG SWAINSON'S WARBLER	G4 G4	1
ABPBX99010 ABPBX91050				1 1 1
	Limnothlypis swainsonii	SWAINSON'S WARBLER	G4	1 1 1
ABPBX91050	Limnothlypis swainsonii Aimophila aestivalis	SWAINSON'S WARBLER BACHMAN'S SPARROW	G4 G3	1 1 1 1
ABPBX91050 ARADE02040	Limnothlypis swainsonii Aimophila aestivalis Crotalus horridus	SWAINSON'S WARBLER BACHMAN'S SPARROW TIMBER RATTLESNAKE COASTAL PLAIN UPLAND PINE AND PINE-	G4 G3 G4	1 1 1 1

CI	EGR038510	Southeastern coastal plain backswamp / slough floodplain forests	SOUTHEASTERN COASTAL PLAIN BACKSWAMP/SLOUGH FLOODPLAIN FORES'	NA TS	1
CI	EGR038520	Southeastern coastal plain bottomland hardwood forests	SOUTHEASTERN COASTAL PLAIN BOTTOMLAND HARDWOOD FORESTS	NA	1
36	Bayou	DeLoutre			Number of
EI	lement Code	Scientific Name	Common Name	Global Rank	Occurrences
Al	FCAB01010	Polyodon spathula	PADDLEFISH	G4	1
CI	EGR030560	Southeastern coastal plain dry-mesic loblolly pine / hardwood forests	SOUTHEASTERN COASTAL PLAIN DRY- MESIC LOBLOLLY PINE / HARDWOOD FORESTS	NA	1
CI	EGR038510	Southeastern coastal plain backswamp / slough floodplain forests	SOUTHEASTERN COASTAL PLAIN BACKSWAMP/SLOUGH FLOODPLAIN FORES'	NA TS	1
37	Bodcaı	1			
EI	lement Code	Scientific Name	Common Name	Global Rank	Number of Occurrences
36	55 series	Small stream forests	SMALL STREAM FORESTS	NA	2
A	AABC02030	Hyla avivoca	BIRD-VOICED TREEFROG	G5	1
Al	BNYF07060	Picoides borealis	RED COCKADED WOODPECKER	G3	1
Al	BPBX09010	Limnothlypis swainsonii	SWAINSON'S WARBLER	G4	1
Al	RAAB02010	Macrochelys temminckii	ALLIGATOR SNAPPING TURTLE	G3G4	1
Al	RADE02040	Crotalus horridus	TIMBER RATTLESNAKE	G4	1
CI	EGR030510	Southeastern coastal plain xeric sandhill woodlands and forests	SOUTHEASTERN COASTAL PLAIN XERIC SANDHILL WOODLANDS AND FORESTS	NA	1
CI	EGR030550	Coastal plain upland pine and pine-hardwood forests	COASTAL PLAIN UPLAND PINE AND PINE- HARDWOOD FORESTS	NA	1

AFCAB01010	Polyodon spathula	PADDLEFISH	G4	1
Element Code	Lake Complex Scientific Name	Common Name (Global Rank	Number of Occurrence
PDFAG05040 Caddo	Quercus arkansana	ARKANSAS OAK	G3	5
CEGR038530	Southeastern coastal plain riverfront and levee bottomland forests	SOUTHEASTERN COASTAL PLAIN RIVERFRONT AND LEVEE BOTTOMLAND FORESTS	NA	1
CEGR038520	Southeastern coastal plain bottomland hardwood forests	SOUTHEASTERN COASTAL PLAIN BOTTOMLAND HARDWOOD FORESTS	NA	5
CEGR038510	Southeastern coastal plain backswamp / slough floodplain forests	SOUTHEASTERN COASTAL PLAIN BACKSWAMP/SLOUGH FLOODPLAIN FOREST	NA S	4
CEGR037540	Southeastern coastal plain patch circumneutral / basic ravine and riparian woodlands and forests	SOUTHEASTERN COASTAL PLAIN PATCH CIRCUMNEUTRAL /BASIC RAVINE AND RIPARIAN WOODLANDS AND FORESTS	NA	1
CEGR037530	Southeastern coastal plain circumneutral/calcareous prairie- associated upland and slope forests and woodlands	SOUTHEASTERN COASTAL PLAIN CIRCUMNEUTRAL/CALCAREOUS PRAIRIE- ASSOCIATED UPLAND AND SLOPE FORESTS AND WOODLANDS	NA	1
CEGR037520	Southeastern coastal plain calcareous patch prairies	SOUTHEASTERN COASTAL PLAIN CALCAREOUS PATCH PRAIRIES	NA	2
CEGR036010	Southeastern coastal plain baygalls and bayheads	SOUTHEASTERN COASTAL PLAIN BAYGALLS AND BAYHEADS	NA	1
CEGR031020	Southeastern coastal plain upland calcareous mixed hardwood forests	SOUTHEASTERN COASTAL PLAIN UPLAND CALCAREOUS MIXED HARDWOOD FORESTS	NA	1
CEGR031010	Southeastern coastal plain upland mesic/acidic mixed hardwood forests and hammocks	SOUTHEASTERN COASTAL PLAIN UPLAND MESIC/ACIDIC MIXED HARDWOOD FORESTS AND HAMMOCKS	NA	2
CEGR030560	Southeastern coastal plain dry-mesic loblolly pine / hardwood forests	SOUTHEASTERN COASTAL PLAIN DRY- MESIC LOBLOLLY PINE / HARDWOOD FORESTS	NA	2

ARAAB02010	Macrochelys temminckii	ALLIGATOR SNAPPING TURTLE	G3G4	1
CEGR030510	Southeastern coastal plain xeric sandhill woodlands and forests	SOUTHEASTERN COASTAL PLAIN XERIC SANDHILL WOODLANDS AND FORESTS	NA	4
CEGR030550	Coastal plain upland pine and pine-hardwood forests	COASTAL PLAIN UPLAND PINE AND PINE- HARDWOOD FORESTS	NA	2
CEGR030560	Southeastern coastal plain dry-mesic loblolly pine / hardwood forests	SOUTHEASTERN COASTAL PLAIN DRY- MESIC LOBLOLLY PINE / HARDWOOD FORESTS	NA	2
CEGR031010	Southeastern coastal plain upland mesic/acidic mixed hardwood forests and hammocks	SOUTHEASTERN COASTAL PLAIN UPLAND MESIC/ACIDIC MIXED HARDWOOD FORESTS AND HAMMOCKS	NA	1
CEGR036010	Southeastern coastal plain baygalls and bayheads	SOUTHEASTERN COASTAL PLAIN BAYGALLS AND BAYHEADS	NA	3
CEGR037530	Southeastern coastal plain circumneutral/calcareous prairie- associated upland and slope forests and woodlands	SOUTHEASTERN COASTAL PLAIN CIRCUMNEUTRAL/CALCAREOUS PRAIRIE- ASSOCIATED UPLAND AND SLOPE FORESTS AND WOODLANDS	NA	1
CEGR037540	Southeastern coastal plain patch circumneutral / basic ravine and riparian woodlands and forests	SOUTHEASTERN COASTAL PLAIN PATCH CIRCUMNEUTRAL /BASIC RAVINE AND RIPARIAN WOODLANDS AND FORESTS	NA	1
CEGR038510	Southeastern coastal plain backswamp / slough floodplain forests	SOUTHEASTERN COASTAL PLAIN BACKSWAMP/SLOUGH FLOODPLAIN FORESTS	NA	5
CEGR038520	Southeastern coastal plain bottomland hardwood forests	SOUTHEASTERN COASTAL PLAIN BOTTOMLAND HARDWOOD FORESTS	NA	4
CEGR038530	Southeastern coastal plain riverfront and levee bottomland forests	SOUTHEASTERN COASTAL PLAIN RIVERFRONT AND LEVEE BOTTOMLAND FORESTS	NA	3
PDAST2L0E0	Coreopsis intermedia	GOLDEN WAVE TICKSEED	G3	1
PDFAB0F8C0	Astragalus soxmaniorum	SOXMAN MILK-VETCH	G3	1
PDFAG05040	Quercus arkansana	ARKANSAS OAK	G3	1

39	Gulf S	tream Sandhill			Number of
	Element Code	Scientific Name	Common Name	Global Rank	Occurrences
	CEGR030510	Southeastern coastal plain xeric sandhill woodlands and forests	SOUTHEASTERN COASTAL PLAIN XERIC SANDHILL WOODLANDS AND FORESTS	NA	2
40	Mill C	reek Ranch			Number of
	Element Code	Scientific Name	Common Name	Global Rank	Occurrences
	CEGR030550	Coastal plain upland pine and pine-hardwood forests	COASTAL PLAIN UPLAND PINE AND PINE- HARDWOOD FORESTS	NA	1
	CEGR030560	Southeastern coastal plain dry-mesic loblolly pine / hardwood forests	SOUTHEASTERN COASTAL PLAIN DRY- MESIC LOBLOLLY PINE / HARDWOOD FORESTS	NA	1
	CEGR034710	Southeastern coastal plain herbaceous seepage bogs	SOUTHEASTERN COASTAL PLAIN HERBACEOUS SEEPAGE BOGS	NA	1
	CEGR048010	Eastern wide ranging open marshes and ponds	EASTERN WIDE RANGING OPEN MARSHES AND PONDS	NA	1
41	Burma	Road			Number of
	Element Code	Scientific Name	Common Name	Global Rank	Occurrences
	CEGR031010	Southeastern coastal plain upland mesic/acidic mixed hardwood forests and hammocks	SOUTHEASTERN COASTAL PLAIN UPLAND MESIC/ACIDIC MIXED HARDWOOD FORESTS AND HAMMOCKS	NA S	1
42	Stow C	Creek Woods			Number of
	Element Code	Scientific Name	Common Name	Global Rank	Occurrences
	CEGR031020	Southeastern coastal plain upland calcareous mixed hardwood forests	SOUTHEASTERN COASTAL PLAIN UPLAND CALCAREOUS MIXED HARDWOOD FORESTS	NA	1
43	Minde	n Unit of Kisatchie National Forest			Number of
	Element Code	Scientific Name	Common Name	Global Rank	Occurrences
	365 series	Small stream forests	SMALL STREAM FORESTS	NA	5

ARAAB02010	Macrochelys temminckii	ALLIGATOR SNAPPING TURTLE	G3G4	1
CEGR038530	Southeastern coastal plain riverfront and levee bottomland forests	SOUTHEASTERN COASTAL PLAIN RIVERFRONT AND LEVEE BOTTOMLAND FORESTS	NA	1
PDAST7K060	Prenanthes barbata	BARBED RATTLESNAKE ROOT	G3	1
44 Upper	r Big Sandy Creek			Number of
Element Code	Scientific Name	Common Name	Global Rank	Occurrences
CEGR038510	Southeastern coastal plain backswamp / slough floodplain forests	SOUTHEASTERN COASTAL PLAIN BACKSWAMP/SLOUGH FLOODPLAIN FORE:	NA STS	2
CEGR038520	Southeastern coastal plain bottomland hardwood forests	SOUTHEASTERN COASTAL PLAIN BOTTOMLAND HARDWOOD FORESTS	NA	2
45 Red F	River Macrosite, North Highlands, Gilliam-1			Number of
Element Code	Scientific Name	Common Name	Global Rank	
ABNNM0810	Sterna antillarum athalassos	INTERIOR LEAST TERN	G4T2Q	1
AFCAA02020	Scaphirhynchus platorynchus	SHOVELNOSE STURGEON	G4	1
AFCAB01010	Polyodon spathula	PADDLEFISH	G4	1
AFCBA01050	Atractosteus spatula	ALLIGATOR GAR	G3G4	1
AFCJB28160	Notropis bairdi	RED RIVER SHINER	G4	1
AFCJB28540	Notropis hubbsi	BLACKNOSE SHINER	G3	4
AFCJB28650	Notropis maculatus	TAILLIGHT SHINER	G5	1
AFCJB28870	Notropis shumardi	SILVERBAND SHINER	G5	1
AFCJB53010	Macrhybopsis aestivalis	SPECKLED CHUB	G3G4	1
AFCNB04270	Fundulus blairae	WESTERN STARHEAD TOPMINNOW	G4	1
ARAAB02010	Macrochelys temminckii	ALLIGATOR SNAPPING TURTLE	G3G4	1

CEGR031020	Southeastern coastal plain upland calcareous mixed hardwood forests	SOUTHEASTERN COASTAL PLAIN UPLAND CALCAREOUS MIXED HARDWOOD FORESTS	NA	1
CEGR038520	Southeastern coastal plain bottomland hardwood forests	SOUTHEASTERN COASTAL PLAIN BOTTOMLAND HARDWOOD FORESTS	NA	1
IMBIV21110	Lampsilis abrupta	PINK MUCKET	G2	1
46 Bayou	D'arbonne			Number of
Element Code	Scientific Name	Common Name	Global Rank	Occurrences
AFCAB01010	Polyodon spathula	PADDLEFISH	G4	1
IMBIV35270	Pleurobema riddellii	LOUISIANA PIGTOE	G1G2	1
	I Saline Marsh Scientific Name	Common Name	Global Rank	Number of Occurrences
				0
48 Upper	Sabine River Complex			Number of
Element Code	Scientific Name	Common Name	Global Rank	Occurrences
ARAAB02010	Macrochelys temminckii	ALLIGATOR SNAPPING TURTLE	G3G4	1
CEGR031020	Southeastern coastal plain upland calcareous mixed hardwood forests	SOUTHEASTERN COASTAL PLAIN UPLAND CALCAREOUS MIXED HARDWOOD FORESTS	NA	1
CEGR038510	Southeastern coastal plain backswamp / slough floodplain	SOUTHEASTERN COASTAL PLAIN BACKSWAMP/SLOUGH FLOODPLAIN FOREST	NA	3
	forests	DACKS WAIMF/SLOUGH FLOODFLAIN FORES	13	
CEGR038520	forests Southeastern coastal plain bottomland hardwood forests	SOUTHEASTERN COASTAL PLAIN BOTTOMLAND HARDWOOD FORESTS	NA	7
CEGR038520 CEGR038530		SOUTHEASTERN COASTAL PLAIN		7

49 Barkso	lale & Ammo Plant			Number of
Element Code	Scientific Name	Common Name	Global Rank	_
365 series	Small stream forests	SMALL STREAM FORESTS	NA	1
AAABC02030	Hyla avivoca	BIRD-VOICED TREEFROG	G5	2
AAABH01010	Rana areolata	CRAWFISH FROG	G4	1
ABNYF07060	Picoides borealis	RED COCKADED WOODPECKER	G3	3
ABPBX09010	Limnothlypis swainsonii	SWAINSON'S WARBLER	G4	2
ARADE02040	Crotalus horridus	TIMBER RATTLESNAKE	G4	1
CEGR030550	Coastal plain upland pine and pine-hardwood forests	COASTAL PLAIN UPLAND PINE AND PINE- HARDWOOD FORESTS	NA	1
CEGR030560	Southeastern coastal plain dry-mesic loblolly pine / hardwood forests	SOUTHEASTERN COASTAL PLAIN DRY- MESIC LOBLOLLY PINE / HARDWOOD FORESTS	NA	1
CEGR031010	Southeastern coastal plain upland mesic/acidic mixed hardwood forests and hammocks	SOUTHEASTERN COASTAL PLAIN UPLAND MESIC/ACIDIC MIXED HARDWOOD FORESTS AND HAMMOCKS	NA	1
CEGR031020	Southeastern coastal plain upland calcareous mixed hardwood forests	SOUTHEASTERN COASTAL PLAIN UPLAND CALCAREOUS MIXED HARDWOOD FORESTS	NA	1
CEGR033040	Southeastern coastal plain wet hardwood flatwoods	SOUTHEASTERN COASTAL PLAIN WET HARDWOOD FLATWOODS	NA	1
CEGR037520	Southeastern coastal plain calcareous patch prairies	SOUTHEASTERN COASTAL PLAIN CALCAREOUS PATCH PRAIRIES	NA	1
CEGR037530	Southeastern coastal plain circumneutral/calcareous prairie- associated upland and slope forests and woodlands	SOUTHEASTERN COASTAL PLAIN CIRCUMNEUTRAL/CALCAREOUS PRAIRIE- ASSOCIATED UPLAND AND SLOPE FORESTS AND WOODLANDS	NA	1
CEGR038510	Southeastern coastal plain backswamp / slough floodplain forests	SOUTHEASTERN COASTAL PLAIN BACKSWAMP/SLOUGH FLOODPLAIN FOREST	NA S	1

	CEGR038520	Southeastern coastal plain bottomland hardwood forests	SOUTHEASTERN COASTAL PLAIN BOTTOMLAND HARDWOOD FORESTS	NA	1
	CEGR038530	Southeastern coastal plain riverfront and levee bottomland forests	SOUTHEASTERN COASTAL PLAIN RIVERFRONT AND LEVEE BOTTOMLAND FORESTS	NA	1
50	Tyler S	State Park			Number of
	Element Code	Scientific Name	Common Name	Global Rank	Occurrences
	365 series	Small stream forests	SMALL STREAM FORESTS	NA	1
	CEGR030510	Southeastern coastal plain xeric sandhill woodlands and forests	SOUTHEASTERN COASTAL PLAIN XERIC SANDHILL WOODLANDS AND FORESTS	NA	2
	CEGR030550	Coastal plain upland pine and pine-hardwood forests	COASTAL PLAIN UPLAND PINE AND PINE- HARDWOOD FORESTS	NA	1
51	School	house Springs			Number of
	Element Code	Scientific Name	Common Name	Global Rank	Occurrences
	CEGR031010	Southeastern coastal plain upland mesic/acidic mixed hardwood forests and hammocks	SOUTHEASTERN COASTAL PLAIN UPLAND MESIC/ACIDIC MIXED HARDWOOD FORESTS AND HAMMOCKS	NA	1
	CEGR036010	Southeastern coastal plain baygalls and bayheads	SOUTHEASTERN COASTAL PLAIN BAYGALL: AND BAYHEADS	S NA	1
52	Sligo 3	/4			Number of
	Element Code	Scientific Name	Common Name	Global Rank	Occurrences
	CEGR030560	Southeastern coastal plain dry-mesic loblolly pine / hardwood forests	SOUTHEASTERN COASTAL PLAIN DRY- MESIC LOBLOLLY PINE / HARDWOOD FORESTS	NA	1
	CEGR033040	Southeastern coastal plain wet hardwood flatwoods	SOUTHEASTERN COASTAL PLAIN WET HARDWOOD FLATWOODS	NA	1
	CEGR037520	Southeastern coastal plain calcareous patch prairies	SOUTHEASTERN COASTAL PLAIN CALCAREOUS PATCH PRAIRIES	NA	1

53	Jackso	n / Bienville WMA			Number of
	Element Code	Scientific Name	Common Name	Global Rank	Occurrences
					0
54		Creek State Recreation Area Scientific Name	Common Name	Global Rank	Number of Occurrences
	CEGR051010	Cross timbers oak forests and woodlands	CROSS TIMBERS OAK FORESTS AND WOODLANDS	NA	1
55	Kickap	ooo Creek Riparian Forest			Number of
	Element Code	Scientific Name	Common Name	Global Rank	
	365 series	Small stream forests	SMALL STREAM FORESTS	NA	1
56	Bistine	eau Calcareous Forest, Bossier Point / Loggy B	ayou		Number of
	Element Code	Scientific Name	Common Name	Global Rank	Occurrences
	AAABC02030	Hyla avivoca	BIRD-VOICED TREEFROG	G5	1
	ABPBX09010	Limnothlypis swainsonii	SWAINSON'S WARBLER	G4	1
	ARADE02040	Crotalus horridus	TIMBER RATTLESNAKE	G4	1
	CEGR030550	Coastal plain upland pine and pine-hardwood forests	COASTAL PLAIN UPLAND PINE AND PINE- HARDWOOD FORESTS	NA	1
	CEGR030560	Southeastern coastal plain dry-mesic loblolly pine / hardwood forests	SOUTHEASTERN COASTAL PLAIN DRY- MESIC LOBLOLLY PINE / HARDWOOD FORESTS	NA	1
	CEGR031020	Southeastern coastal plain upland calcareous mixed hardwood forests	SOUTHEASTERN COASTAL PLAIN UPLAND CALCAREOUS MIXED HARDWOOD FORESTS	NA S	2
	CEGR033040	Southeastern coastal plain wet hardwood flatwoods	SOUTHEASTERN COASTAL PLAIN WET HARDWOOD FLATWOODS	NA	1
	CEGR037520	Southeastern coastal plain calcareous patch prairies	SOUTHEASTERN COASTAL PLAIN CALCAREOUS PATCH PRAIRIES	NA	1

C	CEGR038510	Southeastern coastal plain backswamp / slough floodplain forests	SOUTHEASTERN COASTAL PLAIN BACKSWAMP/SLOUGH FLOODPLAIN FOREST	NA TS	1
C	CEGR038520	Southeastern coastal plain bottomland hardwood forests	SOUTHEASTERN COASTAL PLAIN BOTTOMLAND HARDWOOD FORESTS	NA	1
57	Lake A	Athens Bogs			Number of
Е	Element Code	Scientific Name	Common Name	Global Rank	Number of Occurrence
3	365 series	Small stream forests	SMALL STREAM FORESTS	NA	1
C	CEGR030550	Coastal plain upland pine and pine-hardwood forests	COASTAL PLAIN UPLAND PINE AND PINE- HARDWOOD FORESTS	NA	1
C	CEGR038510	Southeastern coastal plain backswamp / slough floodplain forests	SOUTHEASTERN COASTAL PLAIN BACKSWAMP/SLOUGH FLOODPLAIN FOREST	NA TS	1
58	Canisn	ia Lake / Bayou Pierre			Number of
Е	Element Code	Scientific Name	Common Name	Global Rank	Occurrence
A	AAABC02030	Hyla avivoca	BIRD-VOICED TREEFROG	G5	1
A	AFCAA02020	Scaphirhynchus platorynchus	SHOVELNOSE STURGEON	G4	1
Α	AFCJC04010	Cycleptus elongatus	BLUE SUCKER	G3G4	1
C	CEGR038510	Southeastern coastal plain backswamp / slough floodplain forests	SOUTHEASTERN COASTAL PLAIN BACKSWAMP/SLOUGH FLOODPLAIN FOREST	NA TS	1
C	CEGR038520	Southeastern coastal plain bottomland hardwood forests	SOUTHEASTERN COASTAL PLAIN BOTTOMLAND HARDWOOD FORESTS	NA	1
C	CEGR038530	Southeastern coastal plain riverfront and levee bottomland forests	SOUTHEASTERN COASTAL PLAIN RIVERFRONT AND LEVEE BOTTOMLAND FORESTS	NA	1
59	Black 1	Lake Bayou & Red River Salines			Number of
E	Element Code	Scientific Name	Common Name	Global Rank	_
C	CEGR035030	Southeastern coastal plain salt glades and barrens	SOUTHEASTERN COASTAL PLAIN SALT GLADES AND BARRENS	NA	3

CEGR038510	Southeastern coastal plain backswamp / slough floodplain forests	SOUTHEASTERN COASTAL PLAIN BACKSWAMP/SLOUGH FLOODPLAIN FOREST	NA 'S	1
CEGR038520	Southeastern coastal plain bottomland hardwood forests	SOUTHEASTERN COASTAL PLAIN BOTTOMLAND HARDWOOD FORESTS	NA	1
PMLIL1S030	Schoenolirion wrightii	SUNNYBELL	G3	2
	Ranch			Number of
Element Code	Scientific Name	Common Name	Global Rank	Occurrence
CEGR030510	Southeastern coastal plain xeric sandhill woodlands and forests	SOUTHEASTERN COASTAL PLAIN XERIC SANDHILL WOODLANDS AND FORESTS	NA	1
CEGR038520	Southeastern coastal plain bottomland hardwood forests	SOUTHEASTERN COASTAL PLAIN BOTTOMLAND HARDWOOD FORESTS	NA	2
CEGR051010	Cross timbers oak forests and woodlands	CROSS TIMBERS OAK FORESTS AND WOODLANDS	NA	1
61 Ham (Creek - Mt. Enterprise			Number of
Element Code	Scientific Name	Common Name	Global Rank	Occurrence
CEGR030550	Coastal plain upland pine and pine-hardwood forests	COASTAL PLAIN UPLAND PINE AND PINE- HARDWOOD FORESTS	NA	1
CEGR031010	Southeastern coastal plain upland mesic/acidic mixed hardwood forests and hammocks	SOUTHEASTERN COASTAL PLAIN UPLAND MESIC/ACIDIC MIXED HARDWOOD FORESTS AND HAMMOCKS	NA	1
CEGR036010	Southeastern coastal plain baygalls and bayheads	SOUTHEASTERN COASTAL PLAIN BAYGALLS AND BAYHEADS	S NA	1
62 Foster	ville Forest			Number of
Element Code	Scientific Name	Common Name	Global Rank	Occurrence
CEGR030510	Southeastern coastal plain xeric sandhill woodlands and forests	SOUTHEASTERN COASTAL PLAIN XERIC SANDHILL WOODLANDS AND FORESTS	NA	1
CEGR030550				

	t Foundation, Gus Engling Wildlife Manager Scientific Name	Common Name	Global Rank	Number of Occurrences
365 series	Small stream forests	SMALL STREAM FORESTS	NA	1
CEGR030510	Southeastern coastal plain xeric sandhill woodlands and forests	SOUTHEASTERN COASTAL PLAIN XERIC SANDHILL WOODLANDS AND FORESTS	NA	1
CEGR034710	Southeastern coastal plain herbaceous seepage bogs	SOUTHEASTERN COASTAL PLAIN HERBACEOUS SEEPAGE BOGS	NA	2
CEGR051010	Cross timbers oak forests and woodlands	CROSS TIMBERS OAK FORESTS AND WOODLANDS	NA	1
PDAST0T2L4	Aster puniceus var. scabricaulis	ROUGH-STEMMED ASTER	G5T2	1
PDAST2L0E0	Coreopsis intermedia	GOLDEN WAVE TICKSEED	G3	3
PMCYP061G	Cyperus grayioides	ILLINOIS FLATSEDGE	G3	3
PMERI01040	Eriocaulon koernickianum	SMALL HEADED PIPEWORT	G2	1
4 Camp	Bette Perot			Number of
Element Code	Scientific Name	Common Name	Global Rank	
CEGR030510	Southeastern coastal plain xeric sandhill woodlands and forests	SOUTHEASTERN COASTAL PLAIN XERIC SANDHILL WOODLANDS AND FORESTS	NA	1
CEGR030550	Coastal plain upland pine and pine-hardwood forests	COASTAL PLAIN UPLAND PINE AND PINE- HARDWOOD FORESTS	NA	2
CEGR034710	Southeastern coastal plain herbaceous seepage bogs	SOUTHEASTERN COASTAL PLAIN HERBACEOUS SEEPAGE BOGS	NA	1
CEGR051010	Cross timbers oak forests and woodlands	CROSS TIMBERS OAK FORESTS AND WOODLANDS	NA	1
PDAST2L0E0	Coreopsis intermedia	GOLDEN WAVE TICKSEED	G3	1
5 Strike	· Creek			Number of
	Scientific Name	Common Name	Global Rank	

	CEGR038520	Southeastern coastal plain bottomland hardwood forests	SOUTHEASTERN COASTAL PLAIN BOTTOMLAND HARDWOOD FORESTS	NA	2
66	Gum P	ond			Number of
	Element Code	Scientific Name	Common Name	Global Rank	Occurrences
	ICMAL51010	Faxonella beyeri	CRAYFISH	G4	1
67	Tonka	wa Sandhills/Naconiche Creek			Number of
	Element Code	Scientific Name	Common Name	Global Rank	
	365 series	Small stream forests	SMALL STREAM FORESTS	NA	1
	CEGR036010	Southeastern coastal plain baygalls and bayheads	SOUTHEASTERN COASTAL PLAIN BAYGALL AND BAYHEADS	S NA	1
	PDAST96020	Tetragonotheca ludoviciana	LOUISIANA SQUARE-HEAD	G4	1
	PDGEN01020	Bartonia texana	TEXAS SCREWSTEM	G2	1
	PDSAX0P010	Parnassia asarifolia	KIDNEYLEAF GRASS-OF-PARNASSUS	G4	1
	PMCYP061G	Cyperus grayioides	ILLINOIS FLATSEDGE	G3	3
	PMLIL200X0	Trillium texanum	TEXAS TRILLIUM / WAKEROBIN	G2G3	1
68	Mud C	Creek			Number of
	Element Code	Scientific Name	Common Name	Global Rank	Occurrences
	ARAAB02010	Macrochelys temminckii	ALLIGATOR SNAPPING TURTLE	G3G4	1
	ARADE02040	Crotalus horridus	TIMBER RATTLESNAKE	G4	1
	CEGR038520	Southeastern coastal plain bottomland hardwood forests	SOUTHEASTERN COASTAL PLAIN BOTTOMLAND HARDWOOD FORESTS	NA	1
	PDAST7K060	Prenanthes barbata	BARBED RATTLESNAKE ROOT	G3	1
	PDMAL0H0E	Hibiscus dasycalyx	NECHES RIVER MALLOW	G1	1

69 Crysta	al Lake Tract			Number of
Element Code	Scientific Name	Common Name	Global Rank	Occurrences
CEGR030510	Southeastern coastal plain xeric sandhill woodlands and forests	SOUTHEASTERN COASTAL PLAIN XERIC SANDHILL WOODLANDS AND FORESTS	NA	1
CEGR030550	Coastal plain upland pine and pine-hardwood forests	COASTAL PLAIN UPLAND PINE AND PINE- HARDWOOD FORESTS	NA	1
PDAST0T2L4	Aster puniceus var. scabricaulis	ROUGH-STEMMED ASTER	G5T2	1
70 North	ern Sabine National Forest			Number of
Element Code	Scientific Name	Common Name	Global Rank	_
320 series	Southeastern coastal plain upland longleaf pinelands	SOUTHEASTERN COASTAL PLAIN ZERIC LONGLEAF PINE SANDHILL PINELANDS AND DRY-MESIC AND MESIC LONGLEAF PINE CLAYHILL, FLAT, AND SWALE PINELANDS	NA)	2
365 series	Small stream forests	SMALL STREAM FORESTS	NA	1
ABNYF07060	Picoides borealis	RED COCKADED WOODPECKER	G3	1
CEGR030510	Southeastern coastal plain xeric sandhill woodlands and forests	SOUTHEASTERN COASTAL PLAIN XERIC SANDHILL WOODLANDS AND FORESTS	NA	2
CEGR030550	Coastal plain upland pine and pine-hardwood forests	COASTAL PLAIN UPLAND PINE AND PINE- HARDWOOD FORESTS	NA	1
CEGR030560	Southeastern coastal plain dry-mesic loblolly pine / hardwood forests	SOUTHEASTERN COASTAL PLAIN DRY- MESIC LOBLOLLY PINE / HARDWOOD FORESTS	NA	4
CEGR031010	Southeastern coastal plain upland mesic/acidic mixed hardwood forests and hammocks	SOUTHEASTERN COASTAL PLAIN UPLAND MESIC/ACIDIC MIXED HARDWOOD FORESTS AND HAMMOCKS	NA S	2
CEGR031020	Southeastern coastal plain upland calcareous mixed hardwood forests	SOUTHEASTERN COASTAL PLAIN UPLAND CALCAREOUS MIXED HARDWOOD FORESTS	NA	3
CEGR033040	Southeastern coastal plain wet hardwood flatwoods	SOUTHEASTERN COASTAL PLAIN WET HARDWOOD FLATWOODS	NA	1

	Element Code	Scientific Name	Common Name	Global Rank	Occurrences
73		dro Creek			Number of
	CEGR038520	Southeastern coastal plain bottomland hardwood forests	SOUTHEASTERN COASTAL PLAIN BOTTOMLAND HARDWOOD FORESTS	NA	1
	Element Code	Scientific Name	Common Name	Global Rank	Occurrences
72	Attoya	c River			Number of
	PDMAL0H0E	Hibiscus dasycalyx	NECHES RIVER MALLOW	G1	1
	CEGR038520	Southeastern coastal plain bottomland hardwood forests	SOUTHEASTERN COASTAL PLAIN BOTTOMLAND HARDWOOD FORESTS	NA	2
	AFCJC04010	Cycleptus elongatus	BLUE SUCKER	G3G4	1
	AFCAB01010	Polyodon spathula	PADDLEFISH	G4	1
	Element Code	Scientific Name	Common Name	Global Rank	Occurrences
71	Upper	Neches River			Number of
	PMCYP061G	Cyperus grayioides	ILLINOIS FLATSEDGE	G3	2
	PDAST96020	Tetragonotheca ludoviciana	LOUISIANA SQUARE-HEAD	G4	2
	PDAST7K060	Prenanthes barbata	BARBED RATTLESNAKE ROOT	G3	1
	CEGR038520	Southeastern coastal plain bottomland hardwood forests	SOUTHEASTERN COASTAL PLAIN BOTTOMLAND HARDWOOD FORESTS	NA	2
	CEGR038510	Southeastern coastal plain backswamp / slough floodplain forests	SOUTHEASTERN COASTAL PLAIN BACKSWAMP/SLOUGH FLOODPLAIN FOREST	NA S	1
	CEGR036010	Southeastern coastal plain baygalls and bayheads	SOUTHEASTERN COASTAL PLAIN BAYGALLS AND BAYHEADS	NA	3
	CEGR034010	Southeastern coastal plain upland depression forested ponds	SOUTHEASTERN COASTAL PLAIN UPLAND DEPRESSION FORESTED PONDS	NA	1

74 Wech	es Glades			Number of
Element Code	Scientific Name	Common Name	Global Rank	Occurrences
CEGR035010	Southeastern coastal plain carbonate glades and barrens	SOUTHEASTERN COASTAL PLAIN CARBONATE GLADES AND BARRENS	NA	1
PDBRA1L080	Leavenworthia texana	TEXAS GOLDEN GLADE CRESS	G2T1	1
PDBRA1N1W	Lesquerella pallida	WHITE BLADDERPOD	G1	5
75 Davy	Crockett National Forest			Number of
Element Code	Scientific Name	Common Name	Global Rank	
320 series	Southeastern coastal plain upland longleaf pinelands	SOUTHEASTERN COASTAL PLAIN ZERIC LONGLEAF PINE SANDHILL PINELANDS AND DRY-MESIC AND MESIC LONGLEAF PINE CLAYHILL, FLAT, AND SWALE PINELANDS	NA)	1
365 series	Small stream forests	SMALL STREAM FORESTS	NA	1
ABNYF07060	Picoides borealis	RED COCKADED WOODPECKER	G3	1
ARAAB02010	Macrochelys temminckii	ALLIGATOR SNAPPING TURTLE	G3G4	1
CEGR030510	Southeastern coastal plain xeric sandhill woodlands and forests	SOUTHEASTERN COASTAL PLAIN XERIC SANDHILL WOODLANDS AND FORESTS	NA	1
CEGR030550	Coastal plain upland pine and pine-hardwood forests	COASTAL PLAIN UPLAND PINE AND PINE- HARDWOOD FORESTS	NA	1
CEGR030560	Southeastern coastal plain dry-mesic loblolly pine / hardwood forests	SOUTHEASTERN COASTAL PLAIN DRY- MESIC LOBLOLLY PINE / HARDWOOD FORESTS	NA	1
CEGR031010	Southeastern coastal plain upland mesic/acidic mixed hardwood forests and hammocks	SOUTHEASTERN COASTAL PLAIN UPLAND MESIC/ACIDIC MIXED HARDWOOD FORESTS AND HAMMOCKS	NA	1
CEGR033040	Southeastern coastal plain wet hardwood flatwoods	SOUTHEASTERN COASTAL PLAIN WET HARDWOOD FLATWOODS	NA	1

CEGR034010	Southeastern coastal plain upland depression forested ponds	SOUTHEASTERN COASTAL PLAIN UPLAND DEPRESSION FORESTED PONDS	NA	1
CEGR035030	Southeastern coastal plain salt glades and barrens	SOUTHEASTERN COASTAL PLAIN SALT GLADES AND BARRENS	NA	1
CEGR038510	Southeastern coastal plain backswamp / slough floodplain forests	SOUTHEASTERN COASTAL PLAIN BACKSWAMP/SLOUGH FLOODPLAIN FORES'	NA ΓS	1
CEGR038520	Southeastern coastal plain bottomland hardwood forests	SOUTHEASTERN COASTAL PLAIN BOTTOMLAND HARDWOOD FORESTS	NA	1
PDAST96020	Tetragonotheca ludoviciana	LOUISIANA SQUARE-HEAD	G4	1
PDMAL0H0E	Hibiscus dasycalyx	NECHES RIVER MALLOW	G1	1
76 Rivers	side Catahoula Barrens			Number of
Element Code	Scientific Name	Common Name	Global Rank	Occurrence
CEGR035010	Southeastern coastal plain carbonate glades and barrens	SOUTHEASTERN COASTAL PLAIN CARBONATE GLADES AND BARRENS	NA	2
CEGR037520	Southeastern coastal plain calcareous patch prairies	SOUTHEASTERN COASTAL PLAIN CALCAREOUS PATCH PRAIRIES	NA	1
CEGR037530	Southeastern coastal plain circumneutral/calcareous prairie- associated upland and slope forests and woodlands	SOUTHEASTERN COASTAL PLAIN CIRCUMNEUTRAL/CALCAREOUS PRAIRIE- ASSOCIATED UPLAND AND SLOPE FORESTS AND WOODLANDS	NA	1
PDAST5X070	Liatris cymosa	BRANCHED GAY-FEATHER	G2	3
77 Sam H	Iouston National Forest			Number of
Element Code	Scientific Name	Common Name	Global Rank	Occurrence
ABNYF07060	Picoides borealis	RED COCKADED WOODPECKER	G3	2
CEGR030510	Southeastern coastal plain xeric sandhill woodlands and forests	SOUTHEASTERN COASTAL PLAIN XERIC SANDHILL WOODLANDS AND FORESTS	NA	1

CEGR030560	Southeastern coastal plain dry-mesic loblolly pine / hardwood forests	SOUTHEASTERN COASTAL PLAIN DRY- MESIC LOBLOLLY PINE / HARDWOOD FORESTS	NA	1
CEGR031010	Southeastern coastal plain upland mesic/acidic mixed hardwood forests and hammocks	SOUTHEASTERN COASTAL PLAIN UPLAND MESIC/ACIDIC MIXED HARDWOOD FORESTS AND HAMMOCKS	NA	1
CEGR033040	Southeastern coastal plain wet hardwood flatwoods	SOUTHEASTERN COASTAL PLAIN WET HARDWOOD FLATWOODS	NA	1
CEGR036010	Southeastern coastal plain baygalls and bayheads	SOUTHEASTERN COASTAL PLAIN BAYGALLS AND BAYHEADS	S NA	1
CEGR037520	Southeastern coastal plain calcareous patch prairies	SOUTHEASTERN COASTAL PLAIN CALCAREOUS PATCH PRAIRIES	NA	1
CEGR038520	Southeastern coastal plain bottomland hardwood forests	SOUTHEASTERN COASTAL PLAIN BOTTOMLAND HARDWOOD FORESTS	NA	5
PDGEN01020	Bartonia texana	TEXAS SCREWSTEM	G2	1
	Bartonia texana Trinity River	TEXAS SCREWSTEM	G2	1 Number of
	Trinity River		G2 Global Rank	Number of Occurrence
8 Lower	Trinity River			_
8 Lower Element Code	Trinity River Scientific Name	Common Name	Global Rank	Occurrence
8 Lower Element Code ARAAB02010	Trinity River Scientific Name Macrochelys temminckii Southeastern coastal plain dry-mesic loblolly pine / hardwood	Common Name ALLIGATOR SNAPPING TURTLE SOUTHEASTERN COASTAL PLAIN DRY- MESIC LOBLOLLY PINE / HARDWOOD	Global Rank G3G4 NA NA	Occurrence 1
Element Code ARAAB02010 CEGR030560	Trinity River Scientific Name Macrochelys temminckii Southeastern coastal plain dry-mesic loblolly pine / hardwood forests Southeastern coastal plain upland mesic/acidic mixed	Common Name ALLIGATOR SNAPPING TURTLE SOUTHEASTERN COASTAL PLAIN DRY- MESIC LOBLOLLY PINE / HARDWOOD FORESTS SOUTHEASTERN COASTAL PLAIN UPLAND MESIC/ACIDIC MIXED HARDWOOD FORESTS	Global Rank G3G4 NA NA	Occurrence 1

CEG	GR037530	Southeastern coastal plain circumneutral/calcareous prairie- associated upland and slope forests and woodlands	SOUTHEASTERN COASTAL PLAIN CIRCUMNEUTRAL/CALCAREOUS PRAIRIE- ASSOCIATED UPLAND AND SLOPE FORESTS AND WOODLANDS	NA	1
CEG	GR037540	Southeastern coastal plain patch circumneutral / basic ravine and riparian woodlands and forests	SOUTHEASTERN COASTAL PLAIN PATCH CIRCUMNEUTRAL /BASIC RAVINE AND RIPARIAN WOODLANDS AND FORESTS	NA	1
CEG	GR038510	Southeastern coastal plain backswamp / slough floodplain forests	SOUTHEASTERN COASTAL PLAIN BACKSWAMP/SLOUGH FLOODPLAIN FORESTS	NA	2
CEG	GR038520	Southeastern coastal plain bottomland hardwood forests	SOUTHEASTERN COASTAL PLAIN BOTTOMLAND HARDWOOD FORESTS	NA	6
CEG	GR038535	Southeastern coastal plain circumneutral/calcareous bottomland hardwood forests	SOUTHEASTERN COASTAL PLAIN CIRCUMNEUTRAL/CALCAREOUS BOTTOMLAND HARDWOOD FORESTS	NA	1

UWGCP - Viable Target Occurrences

Element Code	Scientific Name	Common Name	Goal
		Viable	
Amphibian			
AAABC02030	Hyla avivoca	BIRD-VOICED TREEFROG	5
2	Lorance Creek / Big Lake	2	
17	Poison Springs	1	
23	Kingsland Prairie, Warren Prairie & Saline R	River, Ouachita River Terraces / Bastrop Ridge 1	
27	Bayou Dorcheat	1	
37	⁷ Bodcau	1	
49	Barksdale & Ammo Plant	2	
56	6 Bistineau Calcareous Forest, Bossier Point / I	Loggy Bayou 1	
58	3 Canisnia Lake / Bayou Pierre	1	
AAABH01010	Rana areolata	CRAWFISH FROG	5
4	Pine Bluff Arsenal	1	
23	Kingsland Prairie, Warren Prairie & Saline R	River, Ouachita River Terraces / Bastrop Ridge 1	
35	Caney District, Caney Unit - Kisatchie Natio	nal Forest 1	
49	Barksdale & Ammo Plant	1	
Bird			
ABNNM08102	Sterna antillarum athalassos	INTERIOR LEAST TERN	5
45	Red River Macrosite, North Highlands, Gillia	am-1 1	
ABNYF07060	Picoides borealis	RED COCKADED WOODPECKER	5

Element Code	Scientific Name	Common Name		Goal
			Viable	
12	Ross Foundation		2	
22	Seven Devils		1	
23	Kingsland Prairie, Warren Prairie & Saline River, Ouach	ita River Terraces / Bastrop Ridge	2	
37	Bodcau		1	
49	Barksdale & Ammo Plant		3	
70	Northern Sabine National Forest		1	
75	Davy Crockett National Forest		1	
77	Sam Houston National Forest		2	
ABPBX09010	Limnothlypis swainsonii	SWAINSON'S WARBLER		5
2	Lorance Creek / Big Lake		1	
23	Kingsland Prairie, Warren Prairie & Saline River, Ouach	ita River Terraces / Bastrop Ridge	1	
35	Caney District, Caney Unit - Kisatchie National Forest		1	
37	Bodcau		1	
49	Barksdale & Ammo Plant		2	
56	Bistineau Calcareous Forest, Bossier Point / Loggy Bayo	u	1	
ABPBX91050	Aimophila aestivalis	BACHMAN'S SPARROW		5
23	Kingsland Prairie, Warren Prairie & Saline River, Ouach	ita River Terraces / Bastrop Ridge	2	
35	Caney District, Caney Unit - Kisatchie National Forest		1	
ABPBXA0030	Ammodramus henslowii	HENSLOW'S SPARROW		5
23	Kingsland Prairie, Warren Prairie & Saline River, Ouach	ita River Terraces / Bastrop Ridge	2	

Element Code	Scientific Name	Common Name	Goal
		Viable	
Community			
320 series	Southeastern coastal plain upland longleaf pinelands	SOUTHEASTERN COASTAL PLAIN ZERIC LONGLEAF PINE SANDHILL PINELANDS AND DRY-MESIC AND MESIC LONGLEAF PINE CLAYHILL, FLAT, AND SWALE PINELANDS	6
70	Northern Sabine National Forest	2	
75	Davy Crockett National Forest	1	
365 series	Small stream forests	SMALL STREAM FORESTS	75
1	Granite Mountain / Gillam Park	1	
3	Nepheline Syenite Glades	1	
4	Pine Bluff Arsenal	5	
5	Saline River	2	
10	Little River from Glover River to Millwood Lake	2	
12	Ross Foundation	1	
15	Weyerhaeuser Tiak Land Swap	1	
16	Nacatoch Ravines	1	
17	Poison Springs	1	
19	Bois D'Arc	1	
20	Lower Ouachita	4	
23	Kingsland Prairie, Warren Prairie & Saline River, Ouachita River	Terraces / Bastrop Ridge 34	
25	Atlanta State Recreation Area	1	

Element Code	Scientific Name	Common Name	Goal
		Viable	
26	Sulfur River Wildlife Management Area	1	
27	Bayou Dorcheat	1	
29	Cornie Creek Bottoms	1	
31	Bayou Bartholomew	2	
33	Union Wildlife Management Area	1	
34	Caney District, Corney Unit - Kisatchie National Forest	3	
35	Caney District, Caney Unit - Kisatchie National Forest	1	
37	Bodcau	2	
43	Minden Unit of Kisatchie National Forest	5	
49	Barksdale & Ammo Plant	1	
50	Tyler State Park	1	
55	Kickapoo Creek Riparian Forest	1	
57	Lake Athens Bogs	1	
63	Burkitt Foundation, Gus Engling Wildlife Management Area	1	
67	Tonkawa Sandhills/Naconiche Creek	1	
70	Northern Sabine National Forest	1	
75	Davy Crockett National Forest	1	
CEGR030510	Southeastern coastal plain xeric sandhill woodlands and forests	SOUTHEASTERN COASTAL PLAIN XERIC SANDHILL WOODLANDS AND FORESTS	50
1	Granite Mountain / Gillam Park	1	

Element Code	Scientific Name	Common Name Goo	al
		Viable	
8	DeQueen / Dierks Glade Systems	1	
10	Little River from Glover River to Millwood Lake	1	
12	Ross Foundation	16	
13	White Cliffs Natural Area	1	
17	Poison Springs	18	
28	Miller County Sandhills	1	
37	Bodcau	1	
38	Caddo Lake Complex	4	
39	Gulf Stream Sandhill	2	
50	Tyler State Park	2	
60	Tolar Ranch	1	
62	Fosterville Forest	1	
63	Burkitt Foundation, Gus Engling Wildlife Management Area	1	
64	Camp Bette Perot	1	
69	Crystal Lake Tract	1	
70	Northern Sabine National Forest	2	
75	Davy Crockett National Forest	1	
77	Sam Houston National Forest	1	
CEGR030550	Coastal plain upland pine and pine-hardwood forests	COASTAL PLAIN UPLAND PINE AND PINE- HARDWOOD FORESTS 42	

Element Code	Scientific Name	Common Name	Goal
		Viabl	е
1	Granite Mountain / Gillam Park	1	
2	Lorance Creek / Big Lake	1	
3	Nepheline Syenite Glades	1	
4	Pine Bluff Arsenal	1	
5	Saline River	1	
7	Terre Noire	1	
8	DeQueen / Dierks Glade Systems	1	
10	Little River from Glover River to Millwood Lake	1	
12	Ross Foundation	1	
13	White Cliffs Natural Area	1	
14	Saratoga / Columbus / Washington Blackland Prairies	1	
16	Nacatoch Ravines	1	
17	Poison Springs	1	
18	Palmetto Flats	1	
20	Lower Ouachita	1	
22	Seven Devils	1	
23	Kingsland Prairie, Warren Prairie & Saline River, Ouachita River T	erraces / Bastrop Ridge 1	
25	Atlanta State Recreation Area	1	
26	Sulfur River Wildlife Management Area	1	

Element Code	Scientific Name	Common Name	Goal
		Viable	
27	Bayou Dorcheat	1	
28	Miller County Sandhills	1	
30	Daingerfield State Park	1	
31	Bayou Bartholomew	1	
33	Union Wildlife Management Area	1	
34	Caney District, Corney Unit - Kisatchie National Forest	1	
35	Caney District, Caney Unit - Kisatchie National Forest	1	
37	Bodcau	1	
38	Caddo Lake Complex	2	
40	Mill Creek Ranch	1	
49	Barksdale & Ammo Plant	1	
50	Tyler State Park	1	
56	Bistineau Calcareous Forest, Bossier Point / Loggy Bayou	1	
57	Lake Athens Bogs	1	
61	Ham Creek - Mt. Enterprise	1	
62	Fosterville Forest	1	
64	Camp Bette Perot	2	
69	Crystal Lake Tract	1	
70	Northern Sabine National Forest	1	

Element Code	Scientific Name	Common Name	Goal
		Viable	
75	Davy Crockett National Forest	1	
CEGR030560	Southeastern coastal plain dry-mesic loblolly pine / hardwood forests	SOUTHEASTERN COASTAL PLAIN DRY-MESIC LOBLOLLY PINE / HARDWOOD FORESTS	54
1	Granite Mountain / Gillam Park	1	
2	Lorance Creek / Big Lake	1	
3	Nepheline Syenite Glades	1	
4	Pine Bluff Arsenal	4	
5	Saline River	2	
7	Terre Noire	1	
8	DeQueen / Dierks Glade Systems	1	
10	Little River from Glover River to Millwood Lake	1	
12	Ross Foundation	2	
13	White Cliffs Natural Area	1	
14	Saratoga / Columbus / Washington Blackland Prairies	1	
15	Weyerhaeuser Tiak Land Swap	2	
16	Nacatoch Ravines	1	
17	Poison Springs	2	
20	Lower Ouachita	2	
22	Seven Devils	2	
23	Kingsland Prairie, Warren Prairie & Saline River, Ouachita River	Terraces / Bastrop Ridge 2	

Element Code	Scientific Name	Common Name	Goal
		Viable	
26	Sulfur River Wildlife Management Area	1	
27	Bayou Dorcheat	1	
29	Cornie Creek Bottoms	1	
31	Bayou Bartholomew	2	
33	Union Wildlife Management Area	1	
34	Caney District, Corney Unit - Kisatchie National Forest	2	
35	Caney District, Caney Unit - Kisatchie National Forest	1	
36	Bayou DeLoutre	1	
37	Bodcau	2	
38	Caddo Lake Complex	2	
40	Mill Creek Ranch	1	
49	Barksdale & Ammo Plant	1	
52	Sligo 3/4	1	
56	Bistineau Calcareous Forest, Bossier Point / Loggy Bayou	1	
70	Northern Sabine National Forest	4	
75	Davy Crockett National Forest	1	
77	Sam Houston National Forest	1	
78	Lower Trinity River	1	

Element Code	Scientific Name	Common Name	Goal
		Viable	
CEGR031010	Southeastern coastal plain upland mesic/acidic mixed hardwood forests and hammocks	SOUTHEASTERN COASTAL PLAIN UPLAND MESIC/ACIDIC MIXED HARDWOOD FORESTS AND HAMMOCKS	70
4	Pine Bluff Arsenal	2	
5	Saline River	2	
12	Ross Foundation	6	
15	Weyerhaeuser Tiak Land Swap	1	
16	Nacatoch Ravines	1	
17	Poison Springs	6	
20	Lower Ouachita	2	
22	Seven Devils	1	
23	Kingsland Prairie, Warren Prairie & Saline River, Ouachita River	Terraces / Bastrop Ridge 3	
27	Bayou Dorcheat	1	
29	Cornie Creek Bottoms	1	
31	Bayou Bartholomew	2	
34	Caney District, Corney Unit - Kisatchie National Forest	1	
35	Caney District, Caney Unit - Kisatchie National Forest	1	
37	Bodcau	2	
38	Caddo Lake Complex	1	
41	Burma Road	1	

Element Code	Scientific Name	Common Name	Goal
		Viable	
49	Barksdale & Ammo Plant	1	
51	Schoolhouse Springs	1	
61	Ham Creek - Mt. Enterprise	1	
70	Northern Sabine National Forest	2	
75	Davy Crockett National Forest	1	
77	Sam Houston National Forest	1	
78	Lower Trinity River	1	
CEGR031020	Southeastern coastal plain upland calcareous mixed hardwood forests	SOUTHEASTERN COASTAL PLAIN UPLAND CALCAREOUS MIXED HARDWOOD FORESTS	70
2	Lorance Creek / Big Lake	1	
7	Terre Noire	1	
8	DeQueen / Dierks Glade Systems	1	
13	White Cliffs Natural Area	2	
14	Saratoga / Columbus / Washington Blackland Prairies	6	
16	Nacatoch Ravines	1	
32	Delaney Mt.	1	
37	Bodcau	1	
42	Stow Creek Woods	1	
45	Red River Macrosite, North Highlands, Gilliam-1	1	

Element Code	Scientific Name	Common Name	Goal
		Viable	
49	Barksdale & Ammo Plant	1	
56	Bistineau Calcareous Forest, Bossier Point / Loggy Bayou	2	
70	Northern Sabine National Forest	3	
78	Lower Trinity River	1	
CEGR033040	Southeastern coastal plain wet hardwood flatwoods	SOUTHEASTERN COASTAL PLAIN WET HARDWOOD FLATWOODS	55
4	Pine Bluff Arsenal	3	
16	Nacatoch Ravines	1	
18	Palmetto Flats	1	
19	Bois D'Arc	1	
22	Seven Devils	1	
23	Kingsland Prairie, Warren Prairie & Saline River, Ouachita River	r Terraces / Bastrop Ridge 21	
26	Sulfur River Wildlife Management Area	1	
27	Bayou Dorcheat	2	
49	Barksdale & Ammo Plant	1	
52	Sligo 3/4	1	
56	Bistineau Calcareous Forest, Bossier Point / Loggy Bayou	1	
70	Northern Sabine National Forest	1	
75	Davy Crockett National Forest	1	
77	Sam Houston National Forest	1	

Element Code	Scientific Name	Common Name	Goal
		Viable	
78	Lower Trinity River	1	
CEGR034010	Southeastern coastal plain upland depression forested ponds	SOUTHEASTERN COASTAL PLAIN UPLAND DEPRESSION FORESTED PONDS	20
70	Northern Sabine National Forest	1	
75	Davy Crockett National Forest	1	
CEGR034710	Southeastern coastal plain herbaceous seepage bogs	SOUTHEASTERN COASTAL PLAIN HERBACEOUS SEEPAGE BOGS	22
2	Lorance Creek / Big Lake	1	
4	Pine Bluff Arsenal	1	
5	Saline River	1	
12	Ross Foundation	6	
17	Poison Springs	6	
20	Lower Ouachita	1	
23	Kingsland Prairie, Warren Prairie & Saline River, Ouachita River	Terraces / Bastrop Ridge 1	
28	Miller County Sandhills	1	
40	Mill Creek Ranch	1	
63	Burkitt Foundation, Gus Engling Wildlife Management Area	2	
64	Camp Bette Perot	1	
CEGR035010	Southeastern coastal plain carbonate glades and barrens	SOUTHEASTERN COASTAL PLAIN CARBONATE GLADES AND BARRENS	20
3	Nepheline Syenite Glades	1	

Element Code	Scientific Name	Common Name	Goal
		Viable	
5	Saline River	1	
8	DeQueen / Dierks Glade Systems	1	
10	Little River from Glover River to Millwood Lake	1	
13	White Cliffs Natural Area	1	
14	Saratoga / Columbus / Washington Blackland Prairies	6	
20	Lower Ouachita	1	
74	Weches Glades	1	
76	Riverside Catahoula Barrens	2	
CEGR035030	Southeastern coastal plain salt glades and barrens	SOUTHEASTERN COASTAL PLAIN SALT GLADES AND BARRENS	14
23	Kingsland Prairie, Warren Prairie & Saline River, Ouachita River	Terraces / Bastrop Ridge 7	
59	Black Lake Bayou & Red River Salines	3	
75	Davy Crockett National Forest	1	
CEGR035040	Southeastern coastal plain nepheline syenite glades and barrens	NEPHELINE SYENITE HERBACEOUS GLADES	2
1	Granite Mountain / Gillam Park	1	
3	Nepheline Syenite Glades	1	
CEGR035730	Southeastern coastal plain circumneutral/basic upland forests and woodlands	SOUTHEASTERN COASTAL PLAIN CIRCUMNEUTRAL/BASIC UPLAND FORESTS AND WOODLANDS	52
16	Nacatoch Ravines	1	
		1	

Element Code	Scientific Name	Common Name	Goal
		Viable	
CEGR036010	Southeastern coastal plain baygalls and bayheads	SOUTHEASTERN COASTAL PLAIN BAYGALLS AND BAYHEADS	60
2	Lorance Creek / Big Lake	1	
4	Pine Bluff Arsenal	5	
5	Saline River	2	
12	Ross Foundation	11	
17	Poison Springs	11	
20	Lower Ouachita	2	
23	Kingsland Prairie, Warren Prairie & Saline River, Ouachita River	Terraces / Bastrop Ridge 3	
27	Bayou Dorcheat	1	
28	Miller County Sandhills	1	
30	Daingerfield State Park	1	
31	Bayou Bartholomew	1	
37	Bodcau	1	
38	Caddo Lake Complex	3	
51	Schoolhouse Springs	1	
61	Ham Creek - Mt. Enterprise	1	
67	Tonkawa Sandhills/Naconiche Creek	1	
70	Northern Sabine National Forest	3	
77	Sam Houston National Forest	1	

CEGR037520 Southeastern coastal plain calcareous patch prairies SOUTHEASTERN COASTAL PLAIN CALCAREOUS 52 7 Terre Noire 2 13 White Cliffs Natural Area 2 14 Saratoga / Columbus / Washington Blackland Prairies 3 23 Kingsland Prairie, Warren Prairie & Saline River, Ouachita River Terraces / Bastrop Ridge 7 37 Bodcau 2 49 Barksdale & Ammo Plant 1 52 Sligo 3/4 1 56 Bistineau Calcareous Forest, Bossier Point / Loggy Bayou 1 76 Riverside Catahoula Barrens 1		Common Name	Scientific Name	Element Code
PATCH PRAIRES		Viable		
13 White Cliffs Natural Area 2 14 Saratoga / Columbus / Washington Blackland Prairies 3 23 Kingsland Prairie, Warren Prairie & Saline River, Ouachita River Terraces / Bastrop Ridge 7 37 Bodcau 2 49 Barksdale & Ammo Plant 1 52 Sligo 3/4 1 56 Bistineau Calcareous Forest, Bossier Point / Loggy Bayou 1 76 Riverside Catahoula Barrens			Southeastern coastal plain calcareous patch prairies	CEGR037520
14 Saratoga / Columbus / Washington Blackland Prairies 3 23 Kingsland Prairie, Warren Prairie & Saline River, Ouachita River Terraces / Bastrop Ridge 7 37 Bodcau 2 49 Barksdale & Ammo Plant 1 52 Sligo 3/4 1 56 Bistineau Calcareous Forest, Bossier Point / Loggy Bayou 1 76 Riverside Catahoula Barrens 1		2	Terre Noire	7
23 Kingsland Prairie, Warren Prairie & Saline River, Ouachita River Terraces / Bastrop Ridge 7 37 Bodcau 2 49 Barksdale & Ammo Plant 1 52 Sligo 3/4 1 56 Bistineau Calcareous Forest, Bossier Point / Loggy Bayou 1 76 Riverside Catahoula Barrens 1		2	White Cliffs Natural Area	13
37 Bodcau 2 49 Barksdale & Ammo Plant 1 52 Sligo 3/4 1 56 Bistineau Calcareous Forest, Bossier Point / Loggy Bayou 1 76 Riverside Catahoula Barrens 1		3	Saratoga / Columbus / Washington Blackland Prairies	14
49 Barksdale & Ammo Plant 52 Sligo 3/4 1 56 Bistineau Calcareous Forest, Bossier Point / Loggy Bayou 1 76 Riverside Catahoula Barrens 1		Terraces / Bastrop Ridge 7	Kingsland Prairie, Warren Prairie & Saline River, Ouachita River	23
52 Sligo 3/4 56 Bistineau Calcareous Forest, Bossier Point / Loggy Bayou 1 76 Riverside Catahoula Barrens 1		2	Bodcau	37
56 Bistineau Calcareous Forest, Bossier Point / Loggy Bayou 1 76 Riverside Catahoula Barrens 1		1	Barksdale & Ammo Plant	49
76 Riverside Catahoula Barrens 1		1	Sligo 3/4	52
	-	1	Bistineau Calcareous Forest, Bossier Point / Loggy Bayou	56
		1	Riverside Catahoula Barrens	76
// Sam Houston National Forest 1		1	Sam Houston National Forest	77
CEGR037530 Southeastern coastal plain circumneutral/calcareous prairie-associated upland and slope forests and woodlands SOUTHEASTERN COASTAL PLAIN 15 CIRCUMNEUTRAL/CALCAREOUS PRAIRIE-ASSOCIATED UPLAND AND SLOPE FORESTS AND WOODLANDS		CIRCUMNEUTRAL/CALCAREOUS PRAIRIE- ASSOCIATED UPLAND AND SLOPE FORESTS AND	prairie-associated upland and slope forests and	CEGR037530
8 DeQueen / Dierks Glade Systems 1		1	DeQueen / Dierks Glade Systems	8
13 White Cliffs Natural Area 4		4	White Cliffs Natural Area	13
14 Saratoga / Columbus / Washington Blackland Prairies 4		4	Saratoga / Columbus / Washington Blackland Prairies	14
16 Nacatoch Ravines 1		1	Nacatoch Ravines	16
37 Bodcau 1		1	Bodcau	37
38 Caddo Lake Complex 1		1	Caddo Lake Complex	38

Element Code	Scientific Name	Common Name	Goal
		Viable	
49	Barksdale & Ammo Plant	1	
76	Riverside Catahoula Barrens	1	
78	Lower Trinity River	1	
CEGR037540	Southeastern coastal plain patch circumneutral / basic ravine and riparian woodlands and forests	SOUTHEASTERN COASTAL PLAIN PATCH CIRCUMNEUTRAL /BASIC RAVINE AND RIPARIAN WOODLANDS AND FORESTS	35
7	Terre Noire	1	
10	Little River from Glover River to Millwood Lake	1	
13	White Cliffs Natural Area	2	
14	Saratoga / Columbus / Washington Blackland Prairies	3	
16	Nacatoch Ravines	1	
22	Seven Devils	1	
24	White Oak Creek	1	
26	Sulfur River Wildlife Management Area	1	
32	Delaney Mt.	1	
37	Bodcau	1	
38	Caddo Lake Complex	1	
78	Lower Trinity River	1	
CEGR038510	Southeastern coastal plain backswamp / slough floodplain forests	SOUTHEASTERN COASTAL PLAIN BACKSWAMP/SLOUGH FLOODPLAIN FORESTS	23
2	Lorance Creek / Big Lake	1	

Element Code	Scientific Name	Common Name	Goal
		Viable	
4	Pine Bluff Arsenal	4	
5	Saline River	1	
9	Western Saline	1	
10	Little River from Glover River to Millwood Lake	13	
16	Nacatoch Ravines	2	
18	Palmetto Flats	1	
19	Bois D'Arc	1	
20	Lower Ouachita	1	
22	Seven Devils	1	
23	Kingsland Prairie, Warren Prairie & Saline River, Ouachita River	er Terraces / Bastrop Ridge 5	
26	Sulfur River Wildlife Management Area	3	
27	Bayou Dorcheat	1	
34	Caney District, Corney Unit - Kisatchie National Forest	1	
35	Caney District, Caney Unit - Kisatchie National Forest	1	
36	Bayou DeLoutre	1	
37	Bodcau	4	
38	Caddo Lake Complex	5	
44	Upper Big Sandy Creek	2	
48	Upper Sabine River Complex	3	
	•		

Element Code	Scientific Name	Common Name	Goal
		Viable	
49	Barksdale & Ammo Plant	1	
56	Bistineau Calcareous Forest, Bossier Point / Loggy Bayou	1	
57	Lake Athens Bogs	1	
58	Canisnia Lake / Bayou Pierre	1	
59	Black Lake Bayou & Red River Salines	1	
70	Northern Sabine National Forest	1	
75	Davy Crockett National Forest	1	
78	Lower Trinity River	2	
CEGR038520	Southeastern coastal plain bottomland hardwood forests	SOUTHEASTERN COASTAL PLAIN BOTTOMLAND HARDWOOD FORESTS	23
2	Lorance Creek / Big Lake	1	
4	Pine Bluff Arsenal	1	
5	Saline River	1	
9	Western Saline	1	
10	Little River from Glover River to Millwood Lake	1	
15	Weyerhaeuser Tiak Land Swap	2	
16	Nacatoch Ravines	3	
18	Palmetto Flats	1	
19	Bois D'Arc	1	
20	Lower Ouachita	2	

Element Code	Scientific Name	Common Name	Goal
		Viable	
22	Seven Devils	1	
23	Kingsland Prairie, Warren Prairie & Saline River, Ouachita River T	erraces / Bastrop Ridge 1	
24	White Oak Creek	2	
26	Sulfur River Wildlife Management Area	1	
27	Bayou Dorcheat	2	
28	Miller County Sandhills	1	
29	Cornie Creek Bottoms	1	
30	Daingerfield State Park	1	
31	Bayou Bartholomew	1	
34	Caney District, Corney Unit - Kisatchie National Forest	1	
35	Caney District, Caney Unit - Kisatchie National Forest	1	
37	Bodcau	5	
38	Caddo Lake Complex	4	
44	Upper Big Sandy Creek	2	
45	Red River Macrosite, North Highlands, Gilliam-1	1	
48	Upper Sabine River Complex	7	
49	Barksdale & Ammo Plant	1	
56	Bistineau Calcareous Forest, Bossier Point / Loggy Bayou	1	
58	Canisnia Lake / Bayou Pierre	1	

Element Code	Scientific Name	Common Name Goal
		Viable
59	Black Lake Bayou & Red River Salines	1
60	Tolar Ranch	2
65	Striker Creek	2
68	Mud Creek	1
70	Northern Sabine National Forest	2
71	Upper Neches River	2
72	Attoyac River	1
75	Davy Crockett National Forest	1
77	Sam Houston National Forest	5
78	Lower Trinity River	6
CEGR038530	Southeastern coastal plain riverfront and levee bottomland forests	SOUTHEASTERN COASTAL PLAIN RIVERFRONT 40 AND LEVEE BOTTOMLAND FORESTS
2	Lorance Creek / Big Lake	1
4	Pine Bluff Arsenal	4
5	Saline River	11
9	Western Saline	1
10	Little River from Glover River to Millwood Lake	6
16	Nacatoch Ravines	1
18	Palmetto Flats	1

Element Code	Scientific Name	Common Name	Goal
		Viable	
20	Lower Ouachita	14	
22	Seven Devils	1	
23	Kingsland Prairie, Warren Prairie & Saline River, Ouachita River	Terraces / Bastrop Ridge 13	
26	Sulfur River Wildlife Management Area	1	
27	Bayou Dorcheat	1	
30	Daingerfield State Park	1	
31	Bayou Bartholomew	1	
37	Bodcau	1	
38	Caddo Lake Complex	3	
43	Minden Unit of Kisatchie National Forest	1	
48	Upper Sabine River Complex	1	
49	Barksdale & Ammo Plant	1	
58	Canisnia Lake / Bayou Pierre	1	
CEGR038535	Southeastern coastal plain circumneutral/calcareous bottomland hardwood forests	SOUTHEASTERN COASTAL PLAIN CIRCUMNEUTRAL/CALCAREOUS BOTTOMLAND HARDWOOD FORESTS	5
24	White Oak Creek	1	
78	Lower Trinity River	1	
CEGR048010	Eastern wide ranging open marshes and ponds	EASTERN WIDE RANGING OPEN MARSHES AND PONDS	15
2.	Lorance Creek / Big Lake	1	

Element Code	Scientific Name	Common Name	Goal
		Viable	
10	Little River from Glover River to Millwood Lake	1	
16	Nacatoch Ravines	1	
17	Poison Springs	1	
20	Lower Ouachita	1	
22	Seven Devils	1	
23	Kingsland Prairie, Warren Prairie & Saline River, Ouachita River	er Terraces / Bastrop Ridge 1	
26	Sulfur River Wildlife Management Area	1	
27	Bayou Dorcheat	2	
40	Mill Creek Ranch	1	
CEGR051010	Cross timbers oak forests and woodlands	CROSS TIMBERS OAK FORESTS AND WOODLANDS	10
54	Purtis Creek State Recreation Area	1	
60	Tolar Ranch	1	
63	Burkitt Foundation, Gus Engling Wildlife Management Area	1	
64	Camp Bette Perot	1	
CEGR082010	Eastern wide-ranging shrub swamps	EASTERN WIDE-RANGING SHRUB SWAMPS	4
5	Saline River	4	
16	Nacatoch Ravines	1	
17	Poison Springs	5	

Element Code	Scientific Name	Common Name		Goal
			Viable	
23	Kingsland Prairie, Warren Prairie & Saline River, Ouachita R	iver Terraces / Bastrop Ridge	1	
26	Sulfur River Wildlife Management Area		1	
27	Bayou Dorcheat		1	
28	Miller County Sandhills		1	
ustacean				
ICMAL14500	Procambarus elegans	CRAYFISH		5
23	Kingsland Prairie, Warren Prairie & Saline River, Ouachita R	iver Terraces / Bastrop Ridge	1	
34	Caney District, Corney Unit - Kisatchie National Forest		1	
ICMAL51010	Faxonella beyeri	CRAYFISH		5
66	Gum Pond		1	
sh				
AFCAA02020	Scaphirhynchus platorynchus	SHOVELNOSE STURGEON		5
23	Kingsland Prairie, Warren Prairie & Saline River, Ouachita R	iver Terraces / Bastrop Ridge	1	
45	Red River Macrosite, North Highlands, Gilliam-1		1	
58	Canisnia Lake / Bayou Pierre		1	
AFCAB01010	Polyodon spathula	PADDLEFISH		5
36	Bayou DeLoutre		1	
38	Caddo Lake Complex		1	
45	Red River Macrosite, North Highlands, Gilliam-1		1	

Element Code	Scientific Name	Common Name	Goal
		Vial	ole
71	Upper Neches River		1
AFCBA01050	Atractosteus spatula	ALLIGATOR GAR	5
45	Red River Macrosite, North Highlands, Gilliam-1		1
AFCFA01020	Alosa alabamae	ALABAMA SHAD	4
11	Little Missouri and Lower Antoine Rivers		3
17	Poison Springs		1
20	Lower Ouachita		7
AFCJB28140	Notropis atrocaudalis	BLACKSPOT SHINER	5
9	Western Saline		2
10	Little River from Glover River to Millwood Lake		2
AFCJB28160	Notropis bairdi	RED RIVER SHINER	5
45	Red River Macrosite, North Highlands, Gilliam-1		1
AFCJB28540	Notropis hubbsi	BLACKNOSE SHINER	10
45	Red River Macrosite, North Highlands, Gilliam-1		4
AFCJB28650	Notropis maculatus	TAILLIGHT SHINER	2
20	Lower Ouachita		2
45	Red River Macrosite, North Highlands, Gilliam-1		1
AFCJB28870	Notropis shumardi	SILVERBAND SHINER	2
45	Red River Macrosite, North Highlands, Gilliam-1		1
AFCJB53010	Macrhybopsis aestivalis	SPECKLED CHUB	5

Element Code	Scientific Name	Common Name	Goal
		Viable	
5	Saline River	1	
23	Kingsland Prairie, Warren Prairie & Saline River,	Ouachita River Terraces / Bastrop Ridge 1	
45	Red River Macrosite, North Highlands, Gilliam-1	1	
AFCJC04010	Cycleptus elongatus	BLUE SUCKER	8
23	Kingsland Prairie, Warren Prairie & Saline River,	Ouachita River Terraces / Bastrop Ridge 1	
31	Bayou Bartholomew	2	
58	Canisnia Lake / Bayou Pierre	1	
71	Upper Neches River	1	
AFCKA02040	Noturus eleutherus	MOUNTAIN MADTOM	5
5	Saline River	1	
20	Lower Ouachita	1	
AFCNB04270	Fundulus blairae	WESTERN STARHEAD TOPMINNOW	5
5	Saline River	1	
20	Lower Ouachita	1	
45	Red River Macrosite, North Highlands, Gilliam-1	1	
AFCQC01010	Crystallaria asprella	CRYSTAL DARTER	8
5	Saline River	1	
10	Little River from Glover River to Millwood Lake	1	
20	Lower Ouachita	3	
	Kingsland Prairie, Warren Prairie & Saline River,	Ouachita River Terraces / Bastrop Ridge 5	

Element Code	Scientific Name	Common Name	Goal
		Viable	
AFCQC01040	Ammocrypta clara	WESTERN SAND DARTER	6
23	Kingsland Prairie, Warren Prairie & Saline River, Ou	achita River Terraces / Bastrop Ridge 1	
Insect			
IICOL42010	Nicrophorus americanus	AMERICAN BURYING BEETLE	5
15	Weyerhaeuser Tiak Land Swap	1	
IILEYC0310	Papaipema eryngii	RATTLESNAKE-MASTER BORER MOTH	5
	Pine Bluff Arsenal	1	
Mammal			
AMACC08020	Corynorhinus rafinesquii	SOUTHEASTERN BIG-EARED BAT	5
10	Little River from Glover River to Millwood Lake	2	
23	Kingsland Prairie, Warren Prairie & Saline River, Ou	achita River Terraces / Bastrop Ridge 1	
AMAJB01010	Ursus americanus	AMERICAN BLACK BEAR	4
23	Kingsland Prairie, Warren Prairie & Saline River, Ou	achita River Terraces / Bastrop Ridge 1	
AMAJF05010	Spilogale putorius	EASTERN SPOTTED SKUNK	5
10	Little River from Glover River to Millwood Lake	1	
Mussel			
IMBIV07010	Arkansia wheeleri	OUACHITA ROCK-POCKETBOOK	5
20	Lower Ouachita	2	
IMBIV08010	Cumberlandia monodonta	SPECTACLECASE	5
20	Lower Ouachita	1	
IMBIV10010	Cyprogenia aberti	WESTERN FANSHELL	5

Element Code	Scientific Name	Common Name	Goal
		Vi	able
5	Saline River		1
20	Lower Ouachita		2
31	Bayou Bartholomew		1
IMBIV13010	Ellipsaria lineolata	BUTTERFLY	5
31	Bayou Bartholomew		1
IMBIV14100	Elliptio dilatata	SPIKE/LADYFINGER	5
31	Bayou Bartholomew		3
IMBIV21110	Lampsilis abrupta	PINK MUCKET	5
9	Western Saline		1
10	Little River from Glover River to Millwood Lake		1
20	Lower Ouachita		9
31	Bayou Bartholomew		1
45	Red River Macrosite, North Highlands, Gilliam-1		1
IMBIV21150	Lampsilis powellii	ARKANSAS FATMUCKET	5
5	Saline River		1
20	Lower Ouachita		1
IMBIV31010	Obovaria jacksoniana	SOUTHERN HICKORYNUT	10
10	Little River from Glover River to Millwood Lake		1
20	Lower Ouachita		2
34	Caney District, Corney Unit - Kisatchie National Forest		1

Element Code	Scientific Name	Common Name	Goal
		Viable	e
IMBIV35090	Pleurobema cordatum	OHIO PIGTOE	5
5	Saline River	1	
IMBIV35250	Pleurobema rubrum	PYRAMID PIGTOE	8
5	Saline River	1	
20	Lower Ouachita	24	
23	Kingsland Prairie, Warren Prairie & Saline River, Ouacl	hita River Terraces / Bastrop Ridge 12	
27	Bayou Dorcheat	1	
31	Bayou Bartholomew	1	
IMBIV35270	Pleurobema riddellii	LOUISIANA PIGTOE	5
46	Bayou D'arbonne	1	
IMBIV37020	Potamilus amphichaenus	TEXAS HEELSPLITTER	5
48	Upper Sabine River Complex	1	
IMBIV39040	Quadrula cylindrica	RABBITSFOOT	5
31	Bayou Bartholomew	1	
IMBIV39041	Quadrula cylindrica cylindrica	RABBITSFOOT	5
10	Little River from Glover River to Millwood Lake	2	
20	Lower Ouachita	2	
IMBIV39050	Quadrula fragosa	WINGED MAPLELEAF	5
20	Lower Ouachita	2	
IMBIV47020	Villosa arkansasensis	OUACHITA CREEKSHELL	5

Element Code	Scientific Name	Common Name	Goal
		Viable	
20	Lower Ouachita	2	
ant			
PDAST0T2L4	Aster puniceus var. scabricaulis	ROUGH-STEMMED ASTER	8
63	Burkitt Foundation, Gus Engling Wildlife Management Area	1	
69	Crystal Lake Tract	1	
PDAST2L0E0	Coreopsis intermedia	GOLDEN WAVE TICKSEED	5
38	Caddo Lake Complex	1	
63	Burkitt Foundation, Gus Engling Wildlife Management Area	3	
64	Camp Bette Perot	1	
PDAST5X070	Liatris cymosa	BRANCHED GAY-FEATHER	8
76	Riverside Catahoula Barrens	3	
PDAST7K060	Prenanthes barbata	BARBED RATTLESNAKE ROOT	8
21	Prenanthes Barbata Site	1	
43	Minden Unit of Kisatchie National Forest	1	
68	Mud Creek	1	
70	Northern Sabine National Forest	1	
PDAST96020	Tetragonotheca ludoviciana	LOUISIANA SQUARE-HEAD	5
67	Tonkawa Sandhills/Naconiche Creek	Ï	
70	Northern Sabine National Forest	2	
75	Davy Crockett National Forest	1	

Element Code	Scientific Name	Common Name	Goal
		Viable	
PDBRA1L080	Leavenworthia texana	TEXAS GOLDEN GLADE CRESS	5
74	Weches Glades	1	
PDBRA1N1W0	Lesquerella pallida	WHITE BLADDERPOD	5
74	Weches Glades	5	
PDCAR15010	Geocarpon minimum	GEOCARPON	5
23	Kingsland Prairie, Warren Prairie & Saline River, Ouachita F	River Terraces / Bastrop Ridge 2	
PDFAB080C0	Amorpha paniculata	PANICLED INDIGOBUSH	5
16	Nacatoch Ravines	1	
PDFAB0F8C0	Astragalus soxmaniorum	SOXMAN MILK-VETCH	5
17	Poison Springs	7	
28	Miller County Sandhills	1	
38	Caddo Lake Complex	1	
PDFAG05040	Quercus arkansana	ARKANSAS OAK	5
16	Nacatoch Ravines	1	
17	Poison Springs	6	
37	Bodcau	5	
38	Caddo Lake Complex	1	
PDGEN01020	Bartonia texana	TEXAS SCREWSTEM	5
67	Tonkawa Sandhills/Naconiche Creek	1	
77	Sam Houston National Forest	1	
77	Sam Houston National Forest	1	

Element Code	Scientific Name	Common Name	Goal
		Viable	
PDMAL0H0E0	Hibiscus dasycalyx	NECHES RIVER MALLOW	5
68	Mud Creek	1	
71	Upper Neches River	1	
75	Davy Crockett National Forest	1	
PDRAN0M020	Thalictrum arkansanum	MEADOWRUE	12
10	Little River from Glover River to Millwood Lake	6	
PDSAX0P010	Parnassia asarifolia	KIDNEYLEAF GRASS-OF-PARNASSUS	5
67	Tonkawa Sandhills/Naconiche Creek	1	
PDSCR01130	Agalinis auriculata	EARLEAF FALSE FOXGLOVE	5
14	Saratoga / Columbus / Washington Blackland Prairies	1	
PMCYP033K0	Carex decomposita	CYPRESSKNEE SEDGE	5
26	Sulfur River Wildlife Management Area	1	
PMCYP061G0	Cyperus grayioides	ILLINOIS FLATSEDGE	5
17	Poison Springs	5	
63	Burkitt Foundation, Gus Engling Wildlife Management Area	3	
67	Tonkawa Sandhills/Naconiche Creek	3	
70	Northern Sabine National Forest	2	
PMERI01040	Eriocaulon koernickianum	SMALL HEADED PIPEWORT	5
1	Granite Mountain / Gillam Park	1	
3	Nepheline Syenite Glades	2	

Element Code	Scientific Name	Common Name	Goal
		Viable	
63	Burkitt Foundation, Gus Engling Wildlife Management Area	1	
PMLIL1S030	Schoenolirion wrightii	SUNNYBELL	5
23	Kingsland Prairie, Warren Prairie & Saline River, Ouachita River	er Terraces / Bastrop Ridge 11	
59	Black Lake Bayou & Red River Salines	2	
PMLIL200X0	Trillium texanum	TEXAS TRILLIUM / WAKEROBIN	12
10	Little River from Glover River to Millwood Lake	1	
67	Tonkawa Sandhills/Naconiche Creek	1	
PMORC0Q0F0	Cypripedium kentuckiense	SOUTHERN LADY'S SLIPPER	10
11	Little Missouri and Lower Antoine Rivers	1	
16	Nacatoch Ravines	3	
Reptile			
ARAAB02010	Macrochelys temminckii	ALLIGATOR SNAPPING TURTLE	5
4	Pine Bluff Arsenal	1	
27	Bayou Dorcheat	1	
31	Bayou Bartholomew	1	
37	Bodcau	1	
38	Caddo Lake Complex	1	
43	Minden Unit of Kisatchie National Forest	1	
45	Red River Macrosite, North Highlands, Gilliam-1	1	
48	Upper Sabine River Complex	1	

Element Code	Scientific Name	Common Name	Goal
			Viable
68	Mud Creek		1
75	Davy Crockett National Forest		1
78	Lower Trinity River		1
ARADE02040	Crotalus horridus	TIMBER RATTLESNAKE	5
4	Pine Bluff Arsenal		1
5	Saline River		1
10	Little River from Glover River to Millwood Lake		2
12	Ross Foundation		2
20	Lower Ouachita		1
35	Caney District, Caney Unit - Kisatchie National Forest		1
37	Bodcau		1
49	Barksdale & Ammo Plant		1
56	Bistineau Calcareous Forest, Bossier Point / Loggy Bayou		1
68	Mud Creek		1

Scientific Name Common Name

Map ID Conservation Area

Amphibian

Hyla avivoca BIRD-VOICED TREEFROG

10 Little River from Glover River to Millwood Lake

Bird

Aimophila aestivalis BACHMAN'S SPARROW

10 Little River from Glover River to Millwood Lake

49 Barksdale & Ammo Plant

Picoides borealis RED COCKADED WOODPECKER

23 Kingsland Prairie, Warren Prairie & Saline River, Ouachita River Terraces / Bastrop Ridge

77 Sam Houston National Forest

Sterna antillarum athalassos

45 Red River Macrosite, North Highlands, Gilliam-1

58 Canisnia Lake / Bayou Pierre

Community

Arundinaria gigantea ssp. Gigantea shrubland

GIANT CANE SHRUBLAND

INTERIOR LEAST TERN

23 Kingsland Prairie, Warren Prairie & Saline River, Ouachita River Terraces / Bastrop Ridge

Coastal plain upland pine and pine-hardwood forests

COASTAL PLAIN UPLAND PINE AND PINE-HARDWOOD

FORESTS

38 Caddo Lake Complex

Small stream forests

SMALL STREAM FORESTS

15 Weyerhaeuser Tiak Land Swap

52 Sligo 3/4

Scientific Name		Common Name
Map ID	Conservation Area	
Southeaster	rn coastal plain backswamp / slough floodplain forests	SOUTHEASTERN COASTAL PLAIN BACKSWAMP/SLOUGH FLOODPLAIN FORESTS
	10 Little River from Glover River to Millwood Lake	
	37 Bodcau	
Southeaster	rn coastal plain baygalls and bayheads	SOUTHEASTERN COASTAL PLAIN BAYGALLS AND BAYHEADS
	38 Caddo Lake Complex	
Southeaster	rn coastal plain bottomland hardwood forests	SOUTHEASTERN COASTAL PLAIN BOTTOMLAND HARDWOOD FORESTS
	6 McCurtain Co	
	10 Little River from Glover River to Millwood Lake	
	15 Weyerhaeuser Tiak Land Swap	
	23 Kingsland Prairie, Warren Prairie & Saline River, Ouachita River	Terraces / Bastrop Ridge
	37 Bodcau	
	45 Red River Macrosite, North Highlands, Gilliam-1	
	70 Northern Sabine National Forest	
Southeaster	rn coastal plain calcareous patch prairies	SOUTHEASTERN COASTAL PLAIN CALCAREOUS PATCH PRAIRIES
	37 Bodcau	
	56 Bistineau Calcareous Forest, Bossier Point / Loggy Bayou	
	77 Sam Houston National Forest	
Southeaster	rn coastal plain dry-mesic loblolly pine / hardwood forests	SOUTHEASTERN COASTAL PLAIN DRY-MESIC LOBLOLLY PINE / HARDWOOD FORESTS
	15 Weyerhaeuser Tiak Land Swap	
	23 Kingsland Prairie, Warren Prairie & Saline River, Ouachita River	Terraces / Bastrop Ridge
	38 Caddo Lake Complex	
	56 Bistineau Calcareous Forest, Bossier Point / Loggy Bayou	
	70 Northern Sabine National Forest	

Scientific N	lame	Common Name
Map ID	Conservation Area	
Southeaster	n coastal plain upland calcareous mixed hardwood	SOUTHEASTERN COASTAL PLAIN UPLAND
forests		CALCAREOUS MIXED HARDWOOD FORESTS
	37 Bodcau	
	56 Bistineau Calcareous Forest, Bossier Point / Loggy Bayou	
	78 Lower Trinity River	
Southeaster	n coastal plain upland longleaf pinelands	SOUTHEASTERN COASTAL PLAIN ZERIC LONGLEAF PINE SANDHILL PINELANDS AND DRY-MESIC AND MESIC LONGLEAF PINE CLAYHILL, FLAT, AND SWALF PINELANDS
	70 Northern Sabine National Forest	
Southeastern coastal plain upland mesic/acidic mixed hardwood forests and hammocks		SOUTHEASTERN COASTAL PLAIN UPLAND MESIC/ACIDIC MIXED HARDWOOD FORESTS AND HAMMOCKS
	37 Bodcau	
	41 Burma Road	
	42 Stow Creek Woods	
	70 Northern Sabine National Forest	
Southeaster	n coastal plain wet hardwood flatwoods	SOUTHEASTERN COASTAL PLAIN WET HARDWOOD FLATWOODS
	23 Kingsland Prairie, Warren Prairie & Saline River, Ouachita River	er Terraces / Bastrop Ridge
	38 Caddo Lake Complex	
	56 Bistineau Calcareous Forest, Bossier Point / Loggy Bayou	
Crusta	cean	
Procambari	9	CRAYFISH
	36 Bayou DeLoutre	
Procambari	us geminus	CRAYFISH

27 Bayou Dorcheat

Scientific I	Name	Common Name
Map ID	Conservation Area	
Fish		
Crystallario	a asprella	CRYSTAL DARTER
	10 Little River from Glover River to Millwood Lake	
	23 Kingsland Prairie, Warren Prairie & Saline River, Ouachita	River Terraces / Bastrop Ridge
	31 Bayou Bartholomew	
Cycleptus e	elongatus	BLUE SUCKER
	15 Weyerhaeuser Tiak Land Swap	
	23 Kingsland Prairie, Warren Prairie & Saline River, Ouachita	River Terraces / Bastrop Ridge
	58 Canisnia Lake / Bayou Pierre	
Fundulus b	blairae	WESTERN STARHEAD TOPMINNOW
	6 McCurtain Co	
	10 Little River from Glover River to Millwood Lake	
Notropis at	rocaudalis	BLACKSPOT SHINER
	6 McCurtain Co	
	10 Little River from Glover River to Millwood Lake	
	15 Weyerhaeuser Tiak Land Swap	
Notropis m	aculatus	TAILLIGHT SHINER
-	10 Little River from Glover River to Millwood Lake	
Notropis sh	numardi	SILVERBAND SHINER
-	15 Weyerhaeuser Tiak Land Swap	
Noturus ele	eutherus	MOUNTAIN MADTOM
	6 McCurtain Co	
	10 Little River from Glover River to Millwood Lake	
Polyodon s	pathula	PADDLEFISH
	15 Weyerhaeuser Tiak Land Swap	
	36 Bayou DeLoutre	
	38 Caddo Lake Complex	

Scientific N	Name	Common Name
Map ID	Conservation Area	
	46 Bayou D'arbonne	
Scaphirhyn	chus platorynchus	SHOVELNOSE STURGEON
	15 Weyerhaeuser Tiak Land Swap	
Insect		
Nicrophoru	us americanus	AMERICAN BURYING BEETLE
•	15 Weyerhaeuser Tiak Land Swap	
Somatochlo	ora margarita	TEXAS EMERALD DRAGONFLY
	75 Davy Crockett National Forest	
	77 Sam Houston National Forest	
Mamma	al	
Corynorhinus rafinesquii		SOUTHEASTERN BIG-EARED BAT
	10 Little River from Glover River to Millwood Lake	
	78 Lower Trinity River	
Myotis aust	troriparius	SOUTHEASTERN MYOTIS BAT
	4 Pine Bluff Arsenal	
	23 Kingsland Prairie, Warren Prairie & Saline River, Ouachita	River Terraces / Bastrop Ridge
Mussel	I	
Arkansia w	heeleri	OUACHITA ROCK-POCKETBOOK
	10 Little River from Glover River to Millwood Lake	
Ellipsaria li	ineolata	BUTTERFLY
_	10 Little River from Glover River to Millwood Lake	
	31 Bayou Bartholomew	
Elliptio dila	ntata	SPIKE/LADYFINGER
-	31 Bayou Bartholomew	
Leptodea le	ptodon	SCALESHELL MUSSEL
r	1	- 1-1-

Scientific Name		Common Name	
Map ID	Conservation Area		
	20 Lower Ouachita		
Obovaria ja	cksoniana	SOUTHERN HICKORYNUT	
	6 McCurtain Co		
	10 Little River from Glover River to Millwood Lake		
Pleurobema	a cordatum	OHIO PIGTOE	
	10 Little River from Glover River to Millwood Lake		
	20 Lower Ouachita		
Ptychobran	chus occidentalis	OUACHITA KIDNEYSHELL	
	6 McCurtain Co		
	10 Little River from Glover River to Millwood Lake		
	31 Bayou Bartholomew		
Quadrula c	ylindrica	RABBITSFOOT	
	10 Little River from Glover River to Millwood Lake		
	31 Bayou Bartholomew		
Villosa arka	unsasensis	OUACHITA CREEKSHELL	
	6 McCurtain Co		
	10 Little River from Glover River to Millwood Lake		
Plant			
Amorpha po	aniculata	PANICLED INDIGOBUSH	
	15 Weyerhaeuser Tiak Land Swap		
Astragalus :	soxmaniorum	SOXMAN MILK-VETCH	
	38 Caddo Lake Complex		
Callirhoe b	ushii	BUSH'S POPPY MALLOW	
	10 Little River from Glover River to Millwood Lake		
Carex deco	mposita	CYPRESSKNEE SEDGE	
	38 Caddo Lake Complex		
Coreopsis in	ntermedia	GOLDEN WAVE TICKSEED	

Scientific Nar	ne	Common Name
Map ID	Conservation Area	
	38 Caddo Lake Complex	
Crataegus war	rneri	WARNER'S HAWTHORNE
	30 Daingerfield State Park	
	48 Upper Sabine River Complex	
	77 Sam Houston National Forest	
Cyperus grayi	oides	ILLINOIS FLATSEDGE
	17 Poison Springs	
	39 Gulf Stream Sandhill	
Cypripedium k	kentuckiense	SOUTHERN LADY'S SLIPPER
	38 Caddo Lake Complex	
Geocarpon mi	nimum	GEOCARPON
	23 Kingsland Prairie, Warren Prairie & Saline River, Ouachita R	iver Terraces / Bastrop Ridge
Leavenworthic	a aurea	GOLDEN GLADE CRESS
	10 Little River from Glover River to Millwood Lake	
Lesquerella ai	ngustifolia	THREE-LEAVED BLADDERPOD
	10 Little River from Glover River to Millwood Lake	
Lesquerella po	ıllida	WHITE BLADDERPOD
	74 Weches Glades	
Lindera melis	sifolia	PONDBERRY
	10 Little River from Glover River to Millwood Lake	
Quercus arkai	nsana	ARKANSAS OAK
	14 Saratoga / Columbus / Washington Blackland Prairies	
	16 Nacatoch Ravines	
	17 Poison Springs	
	36 Bayou DeLoutre	
	38 Caddo Lake Complex	
Schoenolirion	wrightii	SUNNYBELL
	23 Kingsland Prairie, Warren Prairie & Saline River, Ouachita R	iver Terraces / Bastrop Ridge
Trillium texan	num	TEXAS TRILLIUM / WAKEROBIN

Scientific N	ame	Common Name
Map ID	Conservation Area	
	38 Caddo Lake Complex	
	67 Tonkawa Sandhills/Naconiche Creek	
Reptile		
Crotalus horridus		TIMBER RATTLESNAKE
	75 Davy Crockett National Forest	
Macrochelys	s temminckii	ALLIGATOR SNAPPING TURTLE
	6 McCurtain Co	
	10 Little River from Glover River to Millwood Lake	
	38 Caddo Lake Complex	
	63 Burkitt Foundation, Gus Engling Wildlife Management Area	

UWGCP - Target Occurrences of Unknown Viability

	Element Code	Scientific Name	Common Name	Goal	Unknowr
Amphi	bian				
I	AAABC02030	Hyla avivoca	BIRD-VOICED TREEFROG	5	
	10	Little River from Glover River to Millwood Lake			3
Bird					
I	ABNNM08102	Sterna antillarum athalassos	INTERIOR LEAST TERN	5	
	45	Red River Macrosite, North Highlands, Gilliam-1			12
	58	Canisnia Lake / Bayou Pierre			3
I	ABNYF07060	Picoides borealis	RED COCKADED WOODPECKER	5	
	23	Kingsland Prairie, Warren Prairie & Saline River, Ouachita River	Terraces / Bastrop Ridge		106
	77 .	Sam Houston National Forest			1
I	ABPBX91050	Aimophila aestivalis	BACHMAN'S SPARROW	5	
	10	Little River from Glover River to Millwood Lake			1
	49]	Barksdale & Ammo Plant			1
Comm	unity				
	320 series	Southeastern coastal plain upland longleaf pinelands	SOUTHEASTERN COASTAL PLAIN ZERIC LONGLEAF PINE SANDHILL PINELANDS AND DRY- MESIC AND MESIC LONGLEAF PINE CLAYHILL, FLAT, AND SWALE PINELANDS	6	
	70	Northern Sabine National Forest			1
3	365 series	Small stream forests	SMALL STREAM FORESTS	75	
	15	Weyerhaeuser Tiak Land Swap			3
	52	Sligo 3/4			1

Element Code	Scientific Name	Common Name	Goal	
			U	nknown
CEGL003836	Arundinaria gigantea ssp. Gigantea shrubland	GIANT CANE SHRUBLAND	9	
23 1	Kingsland Prairie, Warren Prairie & Saline River, Ouachita River	Terraces / Bastrop Ridge		3
CEGR030550	Coastal plain upland pine and pine-hardwood forests	COASTAL PLAIN UPLAND PINE AND PINE- HARDWOOD FORESTS	42	
38 (Caddo Lake Complex			1
CEGR030560	Southeastern coastal plain dry-mesic loblolly pine / hardwood forests	SOUTHEASTERN COASTAL PLAIN DRY-MESIC LOBLOLLY PINE / HARDWOOD FORESTS	54	
15 '	Weyerhaeuser Tiak Land Swap			1
23 1	Kingsland Prairie, Warren Prairie & Saline River, Ouachita River	Terraces / Bastrop Ridge		1
38 (Caddo Lake Complex			1
56 1	Bistineau Calcareous Forest, Bossier Point / Loggy Bayou			1
70 1	Northern Sabine National Forest			1
CEGR031010	Southeastern coastal plain upland mesic/acidic mixed hardwood forests and hammocks	SOUTHEASTERN COASTAL PLAIN UPLAND MESIC/ACIDIC MIXED HARDWOOD FORESTS AND HAMMOCKS	70	
37 1	Bodcau			2
41 1	Burma Road			1
42 \$	Stow Creek Woods			1
70 1	Northern Sabine National Forest			1
CEGR031020	Southeastern coastal plain upland calcareous mixed hardwood forests	SOUTHEASTERN COASTAL PLAIN UPLAND CALCAREOUS MIXED HARDWOOD FORESTS	70	
37 1	Bodcau			1
56 1	Bistineau Calcareous Forest, Bossier Point / Loggy Bayou			1
78 1	Lower Trinity River			2

Element Code	Scientific Name	Common Name	Goal	
				Unknown
CEGR033040	Southeastern coastal plain wet hardwood flatwoods	SOUTHEASTERN COASTAL PLAIN WET HARDWOOD FLATWOODS	55	
23	Kingsland Prairie, Warren Prairie & Saline River, Ouachita Rive	r Terraces / Bastrop Ridge		1
38	Caddo Lake Complex			1
56	Bistineau Calcareous Forest, Bossier Point / Loggy Bayou			2
CEGR036010	Southeastern coastal plain baygalls and bayheads	SOUTHEASTERN COASTAL PLAIN BAYGALLS AND BAYHEADS	60	
38	Caddo Lake Complex			1
CEGR037520	Southeastern coastal plain calcareous patch prairies	SOUTHEASTERN COASTAL PLAIN CALCAREOUS PATCH PRAIRIES	52	
37	Bodcau			1
56	Bistineau Calcareous Forest, Bossier Point / Loggy Bayou			2
77	Sam Houston National Forest			13
CEGR038510	Southeastern coastal plain backswamp / slough floodplain forests	SOUTHEASTERN COASTAL PLAIN BACKSWAMP/SLOUGH FLOODPLAIN FORESTS	23	
10	Little River from Glover River to Millwood Lake			3
37	Bodcau			2
CEGR038520	Southeastern coastal plain bottomland hardwood forests	SOUTHEASTERN COASTAL PLAIN BOTTOMLAND HARDWOOD FORESTS	23	
6	McCurtain Co			1
10	Little River from Glover River to Millwood Lake			12
15	Weyerhaeuser Tiak Land Swap			4
23	Kingsland Prairie, Warren Prairie & Saline River, Ouachita River	r Terraces / Bastrop Ridge		2
37	Bodcau			2
45	Red River Macrosite, North Highlands, Gilliam-1			1

Element Code	Scientific Name	Common Name	Goal
			Unknow
70	Northern Sabine National Forest		1
Crustacean			
ICMAL14500	Procambarus elegans	CRAYFISH	5
36	Bayou DeLoutre		1
ICMAL14560	Procambarus geminus	CRAYFISH	6
27	Bayou Dorcheat		1
Fish			
AFCAA02020	Scaphirhynchus platorynchus	SHOVELNOSE STURGEON	5
15	Weyerhaeuser Tiak Land Swap		2
AFCAB01010	Polyodon spathula	PADDLEFISH	5
15	Weyerhaeuser Tiak Land Swap		1
36	Bayou DeLoutre		2
38	Caddo Lake Complex		1
46	Bayou D'arbonne		1
AFCJB28140	Notropis atrocaudalis	BLACKSPOT SHINER	5
6	McCurtain Co		1
10	Little River from Glover River to Millwood Lake		1
15	Weyerhaeuser Tiak Land Swap		4
AFCJB28650	Notropis maculatus	TAILLIGHT SHINER	2
10	Little River from Glover River to Millwood Lake		1
AFCJB28870	Notropis shumardi	SILVERBAND SHINER	2
15	Weyerhaeuser Tiak Land Swap		1
AFCJC04010	Cycleptus elongatus	BLUE SUCKER	8

Element Code	Scientific Name	Common Name	Goal	
			ι	Jnknown
15	Weyerhaeuser Tiak Land Swap			1
23	Kingsland Prairie, Warren Prairie & Saline River, O	uachita River Terraces / Bastrop Ridge		1
58	Canisnia Lake / Bayou Pierre			1
AFCKA02040	Noturus eleutherus	MOUNTAIN MADTOM	5	
6	McCurtain Co			1
10	Little River from Glover River to Millwood Lake			5
AFCNB04270	Fundulus blairae	WESTERN STARHEAD TOPMINNOW	5	
6	McCurtain Co			1
10	Little River from Glover River to Millwood Lake			6
AFCQC01010	Crystallaria asprella	CRYSTAL DARTER	8	
10	Little River from Glover River to Millwood Lake			4
23	Kingsland Prairie, Warren Prairie & Saline River, O	uachita River Terraces / Bastrop Ridge		1
31	Bayou Bartholomew			1
Insect				
IICOL42010	Nicrophorus americanus	AMERICAN BURYING BEETLE	5	
15	Weyerhaeuser Tiak Land Swap			48
IIODO32160	Somatochlora margarita	TEXAS EMERALD DRAGONFLY	8	
75	Davy Crockett National Forest			4
77	Sam Houston National Forest			1
Mammal				
AMACC01030	Myotis austroriparius	SOUTHEASTERN MYOTIS BAT	5	
4	Pine Bluff Arsenal			1
23	Kingsland Prairie, Warren Prairie & Saline River, On	uachita River Terraces / Bastrop Ridge		1

Element Code	Scientific Name	Common Name	Goal	
			U	nknown
AMACC08020	Corynorhinus rafinesquii	SOUTHEASTERN BIG-EARED BAT	5	
10	Little River from Glover River to Millwood Lake			1
78	Lower Trinity River			1
Mussel				
IMBIV07010	Arkansia wheeleri	OUACHITA ROCK-POCKETBOOK	5	
10	Little River from Glover River to Millwood Lake			3
IMBIV13010	Ellipsaria lineolata	BUTTERFLY	5	
10	Little River from Glover River to Millwood Lake			6
31	Bayou Bartholomew			2
IMBIV14100	Elliptio dilatata	SPIKE/LADYFINGER	5	
31	Bayou Bartholomew			6
IMBIV24020	Leptodea leptodon	SCALESHELL MUSSEL	5	
20	Lower Ouachita			1
IMBIV31010	Obovaria jacksoniana	SOUTHERN HICKORYNUT	10	
6	McCurtain Co			1
10	Little River from Glover River to Millwood Lake			4
IMBIV35090	Pleurobema cordatum	OHIO PIGTOE	5	
10	Little River from Glover River to Millwood Lake			8
20	Lower Ouachita			1
IMBIV38040	Ptychobranchus occidentalis	OUACHITA KIDNEYSHELL	5	
6	McCurtain Co			1
10	Little River from Glover River to Millwood Lake			13
31	Bayou Bartholomew			2

Element Code	Scientific Name	Common Name	Goal	
			U	nknown
IMBIV39040	Quadrula cylindrica	RABBITSFOOT	5	
10	Little River from Glover River to Millwood Lake			13
31	Bayou Bartholomew			1
IMBIV47020	Villosa arkansasensis	OUACHITA CREEKSHELL	5	
6	McCurtain Co			1
10	Little River from Glover River to Millwood Lake			7
Plant				
PDAST2L0E0	Coreopsis intermedia	GOLDEN WAVE TICKSEED	5	
38	Caddo Lake Complex			6
PDBRA1L020	Leavenworthia aurea	GOLDEN GLADE CRESS	12	
10	Little River from Glover River to Millwood Lake			8
PDBRA1N020	Lesquerella angustifolia	THREE-LEAVED BLADDERPOD	10	
10	Little River from Glover River to Millwood Lake			3
PDBRA1N1W0	Lesquerella pallida	WHITE BLADDERPOD	5	
74	Weches Glades			1
PDCAR15010	Geocarpon minimum	GEOCARPON	5	
23	Kingsland Prairie, Warren Prairie & Saline River, Ouachi	ita River Terraces / Bastrop Ridge		31
PDFAB080C0	Amorpha paniculata	PANICLED INDIGOBUSH	5	
15	Weyerhaeuser Tiak Land Swap			1
PDFAB0F8C0	Astragalus soxmaniorum	SOXMAN MILK-VETCH	5	
38	Caddo Lake Complex			1
PDFAG05040	Quercus arkansana	ARKANSAS OAK	5	
14	Saratoga / Columbus / Washington Blackland Prairies			1

Element Code	Scientific Name	Common Name	Goal	
			U	nknown
16	Nacatoch Ravines			1
17	Poison Springs			2
36	Bayou DeLoutre			1
38	Caddo Lake Complex			1
PDLAU07020	Lindera melissifolia	PONDBERRY	5	
10	Little River from Glover River to Millwood Lake			1
PDMAL0A020	Callirhoe bushii	BUSH'S POPPY MALLOW	5	
10	Little River from Glover River to Millwood Lake			2
PDROS0H5G0	Crataegus warneri	WARNER'S HAWTHORNE	8	
30	Daingerfield State Park			1
48	Upper Sabine River Complex			1
77	Sam Houston National Forest			1
PMCYP033K0	Carex decomposita	CYPRESSKNEE SEDGE	5	
38	Caddo Lake Complex			1
PMCYP061G0	Cyperus grayioides	ILLINOIS FLATSEDGE	5	
17	Poison Springs			1
39	Gulf Stream Sandhill			1
PMLIL1S030	Schoenolirion wrightii	SUNNYBELL	5	
23	Kingsland Prairie, Warren Prairie & Saline River, Ouachit	a River Terraces / Bastrop Ridge		5
PMLIL200X0	Trillium texanum	TEXAS TRILLIUM / WAKEROBIN	12	
38	Caddo Lake Complex			2
67	Tonkawa Sandhills/Naconiche Creek			1
PMORC0Q0F0	Cypripedium kentuckiense	SOUTHERN LADY'S SLIPPER	10	

Element Code	Scientific Name	Common Name	Goal	
			Ur	known
38	Caddo Lake Complex			1
Reptile				
ARAAB02010	Macrochelys temminckii	ALLIGATOR SNAPPING TURTLE	5	
6	McCurtain Co			1
10	Little River from Glover River to Millwood Lake			3
38	Caddo Lake Complex			1
63	Burkitt Foundation, Gus Engling Wildlife Management Area			1
ARADE02040	Crotalus horridus	TIMBER RATTLESNAKE	5	
75	Davy Crockett National Forest			1

Stresses and Sources of Stress By Site

	Source	Stress
1	Granite Mountain / Gillam Park	
	Development commercial	Habitat destruction or conversion
	Development residential	Habitat destruction or conversion
	Fire suppression	Alteration of natural fire regimes
	Resource extraction mining	Habitat destruction or conversion
2	Lorance Creek / Big Lake	
	Development residential	Habitat destruction or conversion
	Water pollution: non-point source	Poor water quality (pollution, turbidity, etc.)
3	Nepheline Syenite Glades	
	Development commercial	Habitat destruction or conversion
	Development residential	Habitat destruction or conversion
	Fire suppression	Alteration of natural fire regimes
	Resource extraction mining	Habitat destruction or conversion
4	Pine Bluff Arsenal	
	Development commercial	Habitat destruction or conversion
	Fire suppression	Alteration of natural fire regimes
	Forestry conversion	Habitat destruction or conversion
5	Saline River	
	Water pollution: non-point source	Poor water quality (pollution, turbidity, etc.)
6	McCurtain Co	

	Source	Stress
7	Terre Noire	
	Development residential	Habitat destruction or conversion
	Fire suppression	Alteration of natural fire regimes
	Livestock grazing	Altered composition/structure
8	DeQueen / Dierks Glade Systems	
	Fire suppression	Alteration of natural fire regimes
	Forestry conversion	Habitat destruction or conversion
	Forestry improper silvicultural practices	Altered composition/structure
	Resource extraction mining	Habitat destruction or conversion
9	Western Saline	
	Dams / reservoirs	Habitat fragmentation
	Industrialized livestock production	Nutrient loading
	Resource extraction mining	Habitat destruction or conversion
10	Little River from Glover River to Millwood Lake	
	Agriculture	Nutrient loading
	Dams / reservoirs	Altered hydrological regime (flow, quantity, etc.)
	Dams / reservoirs	Habitat fragmentation
11	Little Missouri and Lower Antoine Rivers	
	Dams / reservoirs	Altered hydrological regime (flow, quantity, etc.)
	Industrialized livestock production	Nutrient loading
	Livestock grazing	Nutrient loading
10	D E 14	

12 Ross Foundation

	Source	Stress
	Fire suppression	Alteration of natural fire regimes
	Forestry conversion	Habitat destruction or conversion
	Forestry improper silvicultural practices	Altered composition/structure
13	White Cliffs Natural Area	
	Fire suppression	Alteration of natural fire regimes
	Livestock grazing	Habitat destruction or conversion
	Livestock grazing	Habitat fragmentation
14	Saratoga / Columbus / Washington Blackland Prair	ries
	Fire suppression	Alteration of natural fire regimes
	Livestock grazing	Habitat destruction or conversion
	Livestock grazing	Habitat fragmentation
15	Weyerhaeuser Tiak Land Swap	
16	Nacatoch Ravines	
	Dams / reservoirs	Altered hydrological regime (flow, quantity, etc.)
	Fire suppression	Alteration of natural fire regimes
	Forestry conversion	Habitat destruction or conversion
17	Poison Springs	
	Fire suppression	Alteration of natural fire regimes
	Forestry conversion	Habitat destruction or conversion
	Forestry improper silvicultural practices	Altered composition/structure
10	Dalmatta Flats	

18 Palmetto Flats

	Source	Stress
	Fire suppression	Alteration of natural fire regimes
	Forestry conversion	Habitat destruction or conversion
	Roads / road construction	Altered hydrological regime (flow, quantity, etc.)
19	Bois D'Arc	
	Fire suppression	Alteration of natural fire regimes
	Forestry conversion	Habitat destruction or conversion
20	Lower Ouachita	
	Industrialized livestock production	Nutrient loading
	Resource extraction oil & gas exploration and development	Toxins/contaminants
	Water pollution: non-point source	Poor water quality (pollution, turbidity, etc.)
21	Prenanthes Barbata Site	
	Forestry improper silvicultural practices	Habitat destruction or conversion
22	Seven Devils	
	Fire suppression	Alteration of natural fire regimes
	Forestry conversion	Habitat destruction or conversion
23	Kingsland Prairie, Warren Prairie & Saline River, Ou	nachita River Terraces / Bastrop Ridge
		Habitat destruction or conversion
	Dams / reservoirs	Habitat fragmentation
	Development residential	Altered composition/structure
	Fire suppression	Habitat fragmentation
	Fire suppression	Alteration of natural fire regimes
	Forestry conversion	Habitat destruction or conversion
	Forestry improper silvicultural practices	Alteration of natural fire regimes

Page 4 of 18

	Source	Stress
	Forestry improper silvicultural practices	Altered composition/structure
	Resource extraction oil & gas exploration and development	Toxins/contaminants
	Water pollution: non-point source	Poor water quality (pollution, turbidity, etc.)
24	White Oak Creek	
	Agriculture	Altered composition/structure
	Agriculture	Habitat destruction or conversion
	Agriculture	Habitat fragmentation
	Agriculture	Habitat disturbance
	Agriculture	Soil erosion
	Agriculture	Sedimentation
	Agriculture	Toxins/contaminants
	Dams / reservoirs	Habitat destruction or conversion
	Forestry conversion	Habitat fragmentation
25	Atlanta State Recreation Area	
	Dams / reservoirs	Altered hydrological regime (flow, quantity, etc.)
	Fire suppression	Alteration of natural fire regimes
	Other	Altered composition/structure
	Recreation (incl. ORV use, road/trail construction, trampling/overuse)	Habitat disturbance
26	Sulfur River Wildlife Management Area	
	Dams / reservoirs	Altered hydrological regime (flow, quantity, etc.)
27	Bayou Dorcheat	
		Habitat fragmentation
	Forestry conversion	Habitat destruction or conversion

Page 5 of 18

	Source	Stress
	Forestry improper silvicultural practices	Altered composition/structure
	Forestry improper silvicultural practices	Altered composition/structure
	Resource extraction oil & gas exploration and development	Toxins/contaminants
28	Miller County Sandhills	
	Development residential	Habitat destruction or conversion
	Fire suppression	Alteration of natural fire regimes
	Forestry improper silvicultural practices	Habitat destruction or conversion
29	Cornie Creek Bottoms	
	Forestry conversion	Altered composition/structure
	Forestry improper silvicultural practices	Habitat destruction or conversion
30	Daingerfield State Park	
	Biological (incl. exotic species, disease, woody suppression)	Excessive herbivory
	Fire suppression	Alteration of natural fire regimes
	Improper management (e.g. managed for incompatible species / communi	Altered composition/structure
	Recreation (incl. ORV use, road/trail construction, trampling/overuse)	Habitat disturbance
31	Bayou Bartholomew	
	Fire suppression	Alteration of natural fire regimes
	Forestry conversion	Habitat destruction or conversion
32	Delaney Mt.	
		Habitat fragmentation
	Fire suppression	Alteration of natural fire regimes
	Forestry improper silvicultural practices	Altered composition/structure

	Source	Stress
33	Union Wildlife Management Area	
		Habitat fragmentation
	Fire suppression	Alteration of natural fire regimes
	Forestry improper silvicultural practices	Altered composition/structure
34	Caney District, Corney Unit - Kisatchie National Forest	
		Habitat fragmentation
	Fire suppression	Alteration of natural fire regimes
	Forestry improper silvicultural practices	Altered composition/structure
35	Caney District, Caney Unit - Kisatchie National Forest	
		Habitat fragmentation
	Fire suppression	Alteration of natural fire regimes
	Forestry improper silvicultural practices	Altered composition/structure
36	Bayou DeLoutre	
		Habitat fragmentation
	Forestry improper silvicultural practices	Altered composition/structure
37	Bodcau	
		Habitat fragmentation
	Fire suppression	Alteration of natural fire regimes
	Forestry improper silvicultural practices	Altered composition/structure
38	Caddo Lake Complex	
		Toxins/contaminants
		Habitat destruction or conversion

Source	Stress
Fire suppression	Alteration of natural fire regimes
Forestry improper silvicultural practices	Altered composition/structure
Resource extraction oil & gas exploration and development	Habitat fragmentation
Gulf Stream Sandhill	
Agriculture	Habitat destruction or conversion
Agriculture	Altered composition/structure
Development residential	Habitat destruction or conversion
Development residential	Habitat fragmentation
Fire suppression	Alteration of natural fire regimes
Recreation (incl. ORV use, road/trail construction, trampling/overuse)	Habitat disturbance
Roads / road construction	Habitat fragmentation
Mill Creek Ranch	
	Habitat fragmentation
Biological (incl. exotic species, disease, woody suppression)	Excessive herbivory
Dams / reservoirs	Altered hydrological regime (flow, quantity, etc.)
Dams / reservoirs	Modification of water levels or flow pattern
Development commercial	Habitat destruction or conversion
Development commercial	Habitat fragmentation
Development residential	Habitat fragmentation
Development residential	Habitat destruction or conversion
Dredging	Modification of water levels or flow pattern
	Alternation of material for marines
Fire suppression	Alteration of natural fire regimes
	Fire suppression Forestry improper silvicultural practices Resource extraction oil & gas exploration and development Gulf Stream Sandhill Agriculture Agriculture Development residential Development residential Fire suppression Recreation (incl. ORV use, road/trail construction, trampling/overuse) Roads / road construction Mill Creek Ranch Biological (incl. exotic species, disease, woody suppression) Dams / reservoirs Dams / reservoirs Development commercial Development residential Development residential Development residential Development residential Dredging

Page 8 of 18

	Source	Stress
	Forestry conversion	Habitat fragmentation
	Forestry improper silvicultural practices	Altered composition/structure
	Forestry improper silvicultural practices	Altered composition/structure
	Resource extraction oil & gas exploration and development	Toxins/contaminants
	Water pollution: non-point source	Nutrient loading
	Water pollution: point source	Nutrient loading
	Water pollution: point source	Toxins/contaminants
41	Burma Road	
		Habitat fragmentation
	Fire suppression	Alteration of natural fire regimes
	Forestry improper silvicultural practices	Altered composition/structure
42	Stow Creek Woods	
	Dams / reservoirs	Habitat destruction or conversion
	Development residential	Habitat fragmentation
	Development residential	Habitat destruction or conversion
	Roads / road construction	Habitat fragmentation
43	Minden Unit of Kisatchie National Forest	
	Fire suppression	Alteration of natural fire regimes
	Forestry improper silvicultural practices	Habitat fragmentation
44	Upper Big Sandy Creek	
	Fire suppression	Alteration of natural fire regimes
	Forestry improper silvicultural practices	Habitat fragmentation
4=	Ded Diver Magnesite North Highlands Cillian 1	

45 Red River Macrosite, North Highlands, Gilliam-1

	Source	Stress
46	Bayou D'arbonne	
47	Grand Saline Marsh	
• ,	Agriculture	Soil erosion
	Agriculture	Habitat destruction or conversion
	Dams / reservoirs	Altered hydrological regime (flow, quantity, etc.)
	Dams / reservoirs	Habitat destruction or conversion
	Development residential	Habitat destruction or conversion
	Forestry conversion	Habitat destruction or conversion
	Roads / road construction	Habitat fragmentation
	Roads / road construction	Soil erosion
48	Upper Sabine River Complex	
	Dams / reservoirs	Altered hydrological regime (flow, quantity, etc.)
	Diversions	Altered hydrological regime (flow, quantity, etc.)
	Roads / road construction	Habitat fragmentation
49	Barksdale & Ammo Plant	
	Biological (incl. exotic species, disease, woody suppression)	Excessive herbivory
	Fire suppression	Alteration of natural fire regimes
	Improper management (e.g. managed for incompatible species / communi	Altered composition/structure
	Recreation (incl. ORV use, road/trail construction, trampling/overuse)	Habitat disturbance
	Roads / road construction	Habitat fragmentation

50 Tyler State Park

	Source	Stress
		Habitat fragmentation
	Forestry improper silvicultural practices	Altered composition/structure
51	Schoolhouse Springs	
52	Sligo 3/4	
		Habitat fragmentation
	Fire suppression	Alteration of natural fire regimes
	Forestry improper silvicultural practices	Altered composition/structure
53	Jackson / Bienville WMA	
	Agriculture	Habitat destruction or conversion
	Roads / road construction	Habitat fragmentation
	Roads / road construction	Habitat destruction or conversion
54	Purtis Creek State Recreation Area	
	Agriculture	Altered composition/structure
	Agriculture	Poor water quality (pollution, turbidity, etc.)
	Agriculture	Soil erosion
	Agriculture	Habitat destruction or conversion
	Biological (incl. exotic species, disease, woody suppression)	Excessive herbivory
	Dams / reservoirs	Altered hydrological regime (flow, quantity, etc.)
	Fire suppression	Altered composition/structure
	Fire suppression	Alteration of natural fire regimes
	Roads / road construction	Habitat fragmentation

55 Kickapoo Creek Riparian Forest

Page 11 of 18

	Source	Stress
		Habitat fragmentation
	Fire suppression	Alteration of natural fire regimes
	Forestry improper silvicultural practices	Altered composition/structure
56	Bistineau Calcareous Forest, Bossier Point / Loggy Bayou	ı
	Development residential	Habitat destruction or conversion
	Fire suppression	Altered composition/structure
	Fire suppression	Alteration of natural fire regimes
57	Lake Athens Bogs	
	Agriculture	Nutrient loading
	Agriculture	Sedimentation
	Agriculture	Altered hydrological regime (flow, quantity, etc.)
	Agriculture	Habitat destruction or conversion
	Livestock grazing	Excessive herbivory
	Resource extraction oil & gas exploration and development	Toxins/contaminants
	Resource extraction oil & gas exploration and development	Toxins/contaminants
	Resource extraction oil & gas exploration and development	Habitat destruction or conversion
58	Canisnia Lake / Bayou Pierre	
		Habitat fragmentation
	Fire suppression	Alteration of natural fire regimes
	Forestry improper silvicultural practices	Altered composition/structure
59	Black Lake Bayou & Red River Salines	
	Development residential	Habitat destruction or conversion
	Forestry conversion	Habitat destruction or conversion

Page 12 of 18

	Source	Stress
	Resource extraction groundwater withdrawl	Groundwater depletion
	Roads / road construction	Habitat fragmentation
60	Tolar Ranch	
	Biological (incl. exotic species, disease, woody suppression)	Altered composition/structure
	Biological (incl. exotic species, disease, woody suppression)	Excessive herbivory
	Dams / reservoirs	Altered hydrological regime (flow, quantity, etc.)
	Fire suppression	Alteration of natural fire regimes
	Forestry conversion	Habitat destruction or conversion
	Improper management (e.g. managed for incompatible species / communi	Habitat destruction or conversion
61	Ham Creek - Mt. Enterprise	
	Dams / reservoirs	Altered hydrological regime (flow, quantity, etc.)
	Fire suppression	Alteration of natural fire regimes
62	Fosterville Forest	
	Agriculture	Habitat destruction or conversion
	Development residential	Habitat fragmentation
	Development residential	Habitat destruction or conversion
	Fire suppression	Alteration of natural fire regimes
	Forestry improper silvicultural practices	Habitat destruction or conversion
	Forestry improper silvicultural practices	Soil erosion
	Forestry improper silvicultural practices	Altered composition/structure
	Improper management (e.g. managed for incompatible species / communi	Altered composition/structure

63 Burkitt Foundation, Gus Engling Wildlife Management Area

	Source	Stress
64	Camp Bette Perot	
	Biological (incl. exotic species, disease, woody suppression)	Excessive herbivory
	Fire suppression	Alteration of natural fire regimes
65	Striker Creek	
	Dams / reservoirs	Habitat destruction or conversion
	Dams / reservoirs	Altered hydrological regime (flow, quantity, etc.)
	Forestry conversion	Habitat destruction or conversion
	Roads / road construction	Habitat fragmentation
	Water pollution: point source	Thermal alteration
66	Gum Pond	
66	Gum Pond	
66 67	Gum Pond Tonkawa Sandhills/Naconiche Creek	
		Altered hydrological regime (flow, quantity, etc.)
	Tonkawa Sandhills/Naconiche Creek	Altered hydrological regime (flow, quantity, etc.) Habitat destruction or conversion
	Tonkawa Sandhills/Naconiche Creek Dams / reservoirs	
	Tonkawa Sandhills/Naconiche Creek Dams / reservoirs Dams / reservoirs	Habitat destruction or conversion
	Tonkawa Sandhills/Naconiche Creek Dams / reservoirs Dams / reservoirs Fire suppression	Habitat destruction or conversion Alteration of natural fire regimes
	Tonkawa Sandhills/Naconiche Creek Dams / reservoirs Dams / reservoirs Fire suppression Forestry conversion	Habitat destruction or conversion Alteration of natural fire regimes Habitat destruction or conversion
	Tonkawa Sandhills/Naconiche Creek Dams / reservoirs Dams / reservoirs Fire suppression Forestry conversion Forestry conversion	Habitat destruction or conversion Alteration of natural fire regimes Habitat destruction or conversion Habitat fragmentation
	Tonkawa Sandhills/Naconiche Creek Dams / reservoirs Dams / reservoirs Fire suppression Forestry conversion Forestry conversion Recreation (incl. ORV use, road/trail construction, trampling/overuse)	Habitat destruction or conversion Alteration of natural fire regimes Habitat destruction or conversion Habitat fragmentation Soil erosion
67	Tonkawa Sandhills/Naconiche Creek Dams / reservoirs Dams / reservoirs Fire suppression Forestry conversion Forestry conversion Recreation (incl. ORV use, road/trail construction, trampling/overuse) Resource extraction groundwater withdrawl	Habitat destruction or conversion Alteration of natural fire regimes Habitat destruction or conversion Habitat fragmentation Soil erosion
67	Tonkawa Sandhills/Naconiche Creek Dams / reservoirs Dams / reservoirs Fire suppression Forestry conversion Forestry conversion Recreation (incl. ORV use, road/trail construction, trampling/overuse) Resource extraction groundwater withdrawl Mud Creek	Habitat destruction or conversion Alteration of natural fire regimes Habitat destruction or conversion Habitat fragmentation Soil erosion Groundwater depletion

Page 14 of 18

	Source	Stress
	Forestry conversion	Habitat destruction or conversion
	Roads / road construction	Sedimentation
	Roads / road construction	Habitat fragmentation
69	Crystal Lake Tract	
	Biological (incl. exotic species, disease, woody suppression)	Excessive herbivory
	Fire suppression	Alteration of natural fire regimes
70	Northern Sabine National Forest	
	Agriculture	Habitat destruction or conversion
	Agriculture	Habitat destruction or conversion
	Fire suppression	Alteration of natural fire regimes
	Forestry conversion	Habitat fragmentation
	Forestry improper silvicultural practices	Extraordinary predation/parasitism/disease
	Forestry improper silvicultural practices	Altered composition/structure
	Recreation (incl. ORV use, road/trail construction, trampling/overuse)	Habitat disturbance
	Roads / road construction	Modification of water levels or flow pattern
	Roads / road construction	Sedimentation
	Roads / road construction	Habitat fragmentation
71	Upper Neches River	
	Agriculture	Habitat destruction or conversion
	Dams / reservoirs	Altered hydrological regime (flow, quantity, etc.)
	Fire suppression	Alteration of natural fire regimes
	Forestry conversion	Habitat destruction or conversion
	Forestry improper silvicultural practices	Altered composition/structure

Page 15 of 18

	Source	Stress
	Roads / road construction	Habitat fragmentation
72	Attoyac River	
	Agriculture	Nutrient loading
	Agriculture	Sedimentation
	Agriculture	Habitat destruction or conversion
	Forestry conversion	Habitat destruction or conversion
	Roads / road construction	Habitat fragmentation
73	San Pedro Creek	
	Agriculture	Sedimentation
	Agriculture	Habitat destruction or conversion
	Biological (incl. exotic species, disease, woody suppression)	Altered composition/structure
	Livestock grazing	Altered composition/structure
	Roads / road construction	Sedimentation
	Roads / road construction	Habitat fragmentation
74	Weches Glades	
	Agriculture	Toxins/contaminants
	Agriculture	Habitat destruction or conversion
	Biological (incl. exotic species, disease, woody suppression)	Altered composition/structure
	Development residential	Habitat destruction or conversion
	Fire suppression	Alteration of natural fire regimes
	Forestry conversion	Habitat fragmentation
	Livestock grazing	Excessive herbivory
	Recreation (incl. ORV use, road/trail construction, trampling/overuse)	Habitat disturbance

Page 16 of 18

	Source	Stress
	Resource extraction mining	Habitat destruction or conversion
	Roads / road construction	Toxins/contaminants
75	Davy Crockett National Forest	
	Agriculture	Habitat destruction or conversion
	Development residential	Habitat destruction or conversion
	Fire suppression	Alteration of natural fire regimes
	Forestry conversion	Habitat destruction or conversion
	Forestry conversion	Habitat fragmentation
	Forestry improper silvicultural practices	Extraordinary predation/parasitism/disease
	Forestry improper silvicultural practices	Altered composition/structure
	Improper management (e.g. managed for incompatible species / communi	Altered composition/structure
	Recreation (incl. ORV use, road/trail construction, trampling/overuse)	Habitat disturbance
	Resource extraction oil & gas exploration and development	Toxins/contaminants
	Roads / road construction	Modification of water levels or flow pattern
	Roads / road construction	Sedimentation
	Roads / road construction	Habitat fragmentation
	Water pollution: non-point source	Poor water quality (pollution, turbidity, etc.)
	Water pollution: non-point source	Nutrient loading
76	Riverside Catahoula Barrens	
77	Sam Houston National Forest	
	Agriculture	Habitat destruction or conversion

Habitat destruction or conversion

Development -- commercial

	Source	Stress
	Development residential	Habitat destruction or conversion
	Fire suppression	Alteration of natural fire regimes
	Forestry conversion	Habitat destruction or conversion
	Forestry conversion	Habitat fragmentation
	Forestry improper silvicultural practices	Extraordinary predation/parasitism/disease
	Forestry improper silvicultural practices	Altered composition/structure
	Improper management (e.g. managed for incompatible species / communi	Altered composition/structure
	Recreation (incl. ORV use, road/trail construction, trampling/overuse)	Habitat disturbance
	Resource extraction oil & gas exploration and development	Toxins/contaminants
	Roads / road construction	Modification of water levels or flow pattern
	Roads / road construction	Sedimentation
	Roads / road construction	Habitat fragmentation
	Water pollution: non-point source	Nutrient loading
	Water pollution: non-point source	Poor water quality (pollution, turbidity, etc.)
78	Lower Trinity River	
	Agriculture	Habitat destruction or conversion
	Dams / reservoirs	Altered hydrological regime (flow, quantity, etc.)
	Fire suppression	Alteration of natural fire regimes
	Forestry conversion	Habitat destruction or conversion
	Livestock grazing	Excessive herbivory
	Roads / road construction	Habitat fragmentation

Appendix 2

Maps

UWGCP Placement Map

Portfolio Conservation Areas in the Upper West Gulf Coastal Plain

Current Management Status in the UWGCP

Geology of the UWGCP

Soils of the UWGCP

HUCs in the UWGCP:

Accounting Units

Catalog Units

Digital Elevation Model

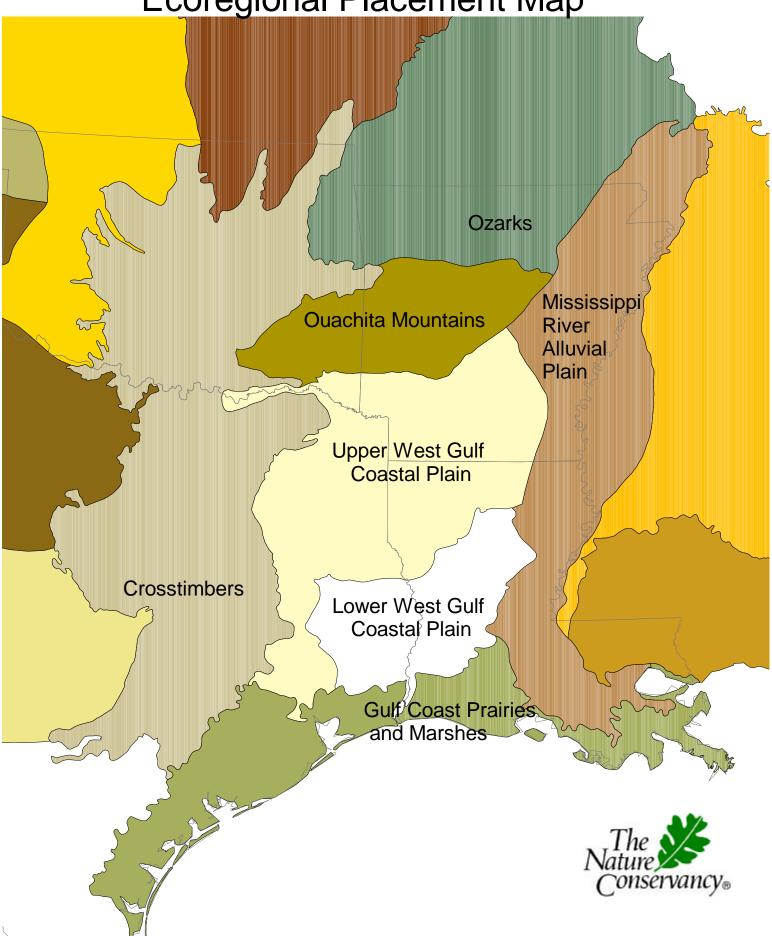
Population, Counties, and Urban Areas

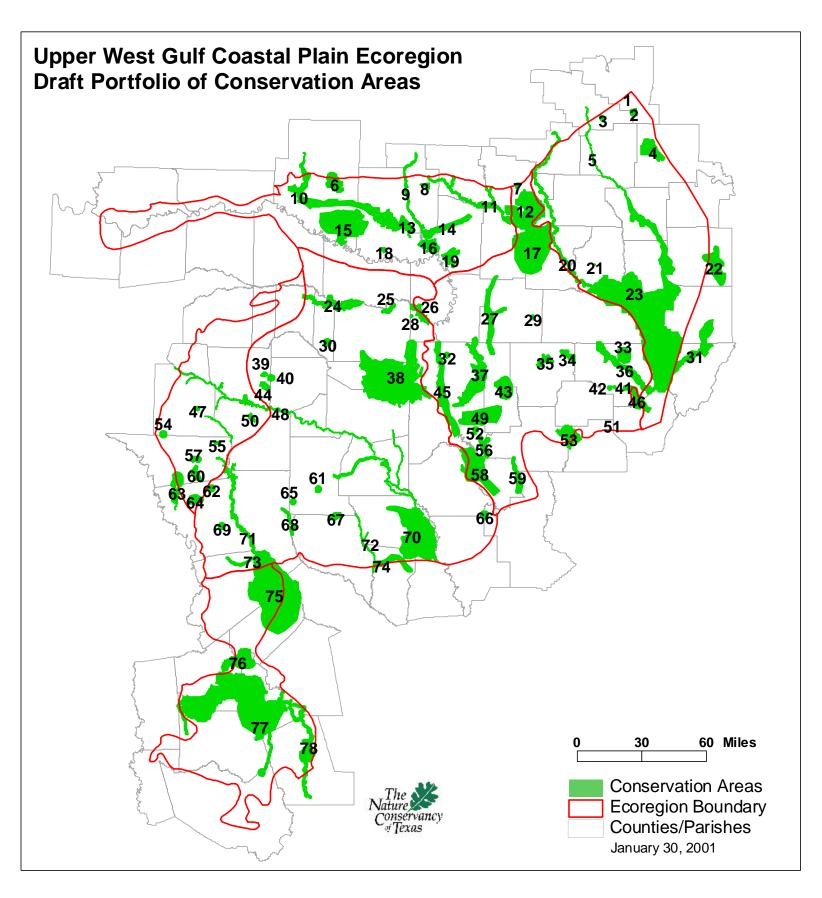
Stream Reaches (east, west, and southern views)

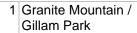
Graphical Representation of Boundary Management Decisions



Upper West Gulf Coastal Plain Ecoregional Placement Map







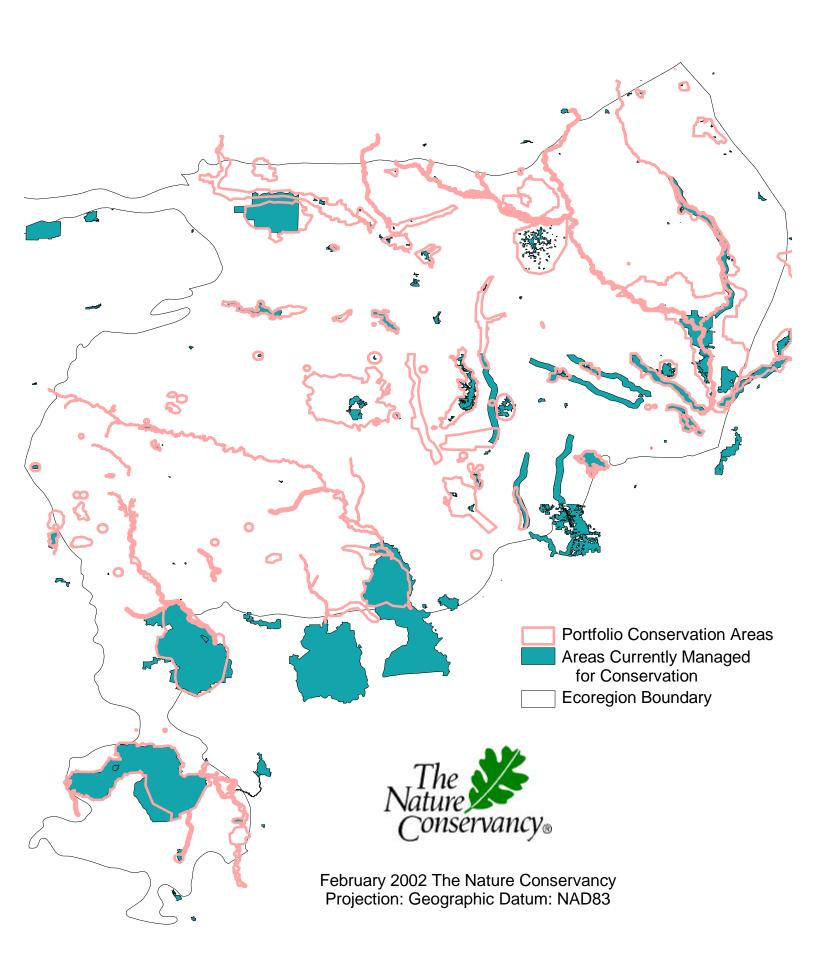
- 2 Lorance Creek / Big Lake
- 3 Nepheline Syenite Glades
- 4 Pine Bluff Arsenal
- 5 Saline River
- 6 McCurtain Co
- 7 Terre Noire
- 8 DeQueen / Dierks Glade Systems
- 9 Western Saline
- 10 Little River from Glover River to Millwood Lake
- 11 Little Missouri and Lower Antoine Rivers
- 12 Ross Foundation
- 13 White Cliffs Natural Area
- 14 Saratoga / Columbus / Washington Blackland Prairies
- 15 Weyerhaeuser Tiak Land Swap
- 16 Nacatoch Ravines
- 17 Poison Springs
- 18 Palmetto Flats
- 19 Bois D'Arc
- 20 Lower Ouachita
- 21 Prenanthes Barbata Site
- 22 Seven Devils

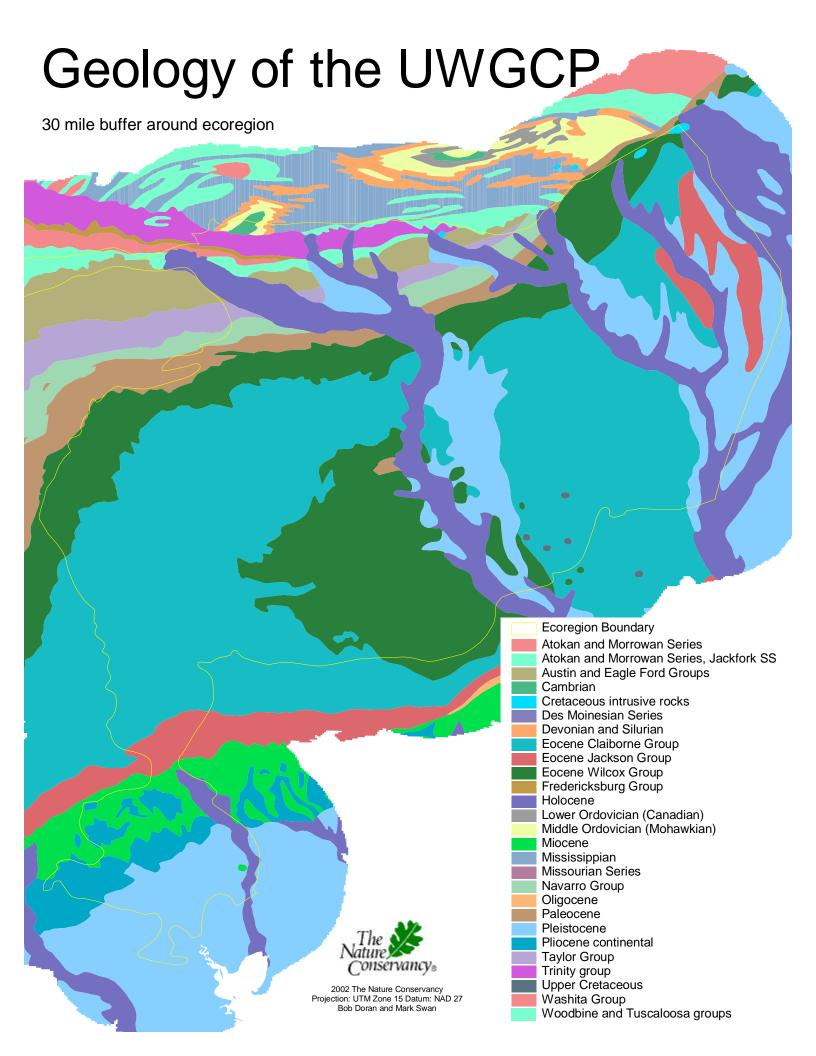
- 23 Kingsland Prairie, Warren Prairie & Saline River, Ouachita River Terraces / Bastrop Ridge
- 24 White Oak Creek
- 25 Atlanta State Recreation Area
- 26 Sulfur River Wildlife Management Area
- 27 Bayou Dorcheat
- 28 Miller County Sandhills
- 29 Cornie Creek Bottoms
- 30 Daingerfield State Park
- 31 Bayou Bartholomew
- 32 Delaney Mt.
- 33 Union Wildlife Management Area
- 34 Caney District, Corney Unit - Kisatchie National Forest
- 35 Caney District, Caney Unit - Kisatchie National Forest
- 36 Bayou DeLoutre
- 37 Bodcau
- 38 Caddo Lake Complex
- 39 Gulf Stream Sandhill
- 40 Mill Creek Ranch
- 41 Burma Road
- 42 Stow Creek Woods

- 43 Minden Unit of Kisatchie National Forest
- 44 Upper Big Sandy Creek
- 45 Red River Macrosite, North Highlands, Gilliam-1
- 46 Bayou D'arbonne
- 47 Grand Saline Marsh
- 48 Upper Sabine River Complex
- 49 Barksdale & Ammo Plant
- 50 Tyler State Park
- 51 Schoolhouse Springs
- 52 Sligo 3/4
- 53 Jackson / Bienville WMA
- 54 Purtis Creek State Recreation Area
- 55 Kickapoo Creek Riparian Forest
- 56 Bistineau Calcareous Forest, Bossier Point / Loggy Bayou
- 57 Lake Athens Bogs
- 58 Canisnia Lake / Bayou Pierre
- 59 Black Lake Bayou & Red River Salines
- 60 Tolar Ranch
- 61 Ham Creek Mt. Enterprise

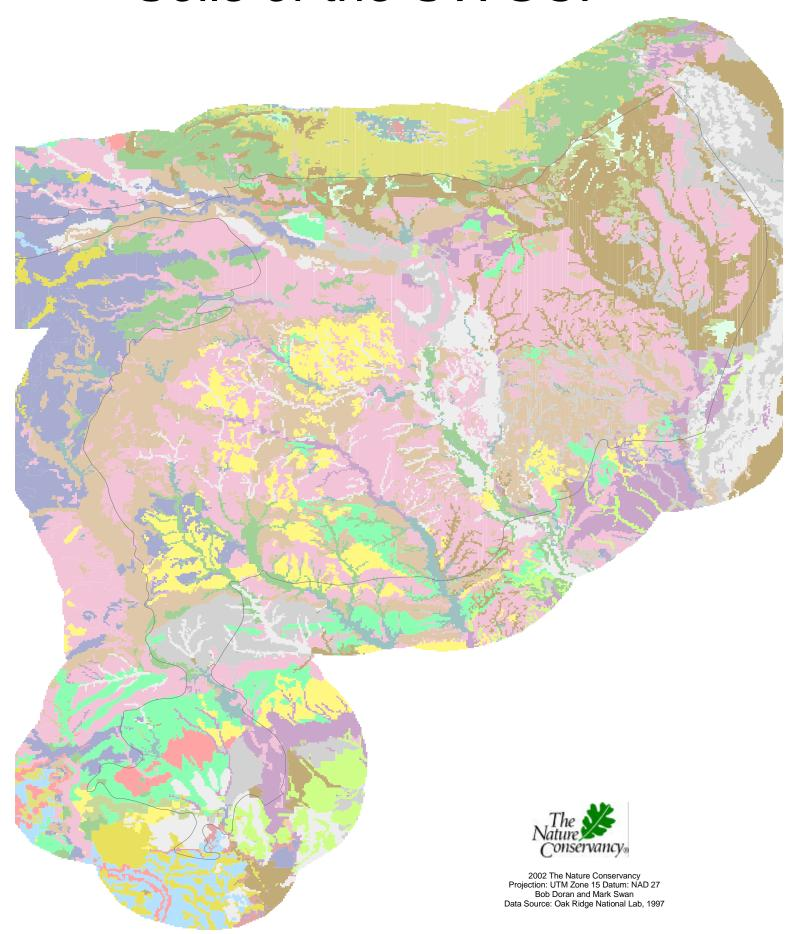
- 62 Fosterville Forest
- 63 Burkitt Foundation, Gus Engling Wildlife Management Area
- 64 Camp Bette Perot
- 65 Striker Creek
- 66 Gum Pond
- 67 Tonkawa Sandhills/Naconiche Creek
- 68 Mud Creek
- 69 Crystal Lake Tract
- 70 Northern Sabine National Forest
- 71 Upper Neches River
- 72 Attoyac River
- 73 San Pedro Creek
- 74 Weches Glades
- 75 Davy Crockett National Forest
- 76 Riverside Catahoula Barrens
- 77 Sam Houston National Forest
- 78 Lower Trinity River

UWGCP Current Status of Conservation Areas

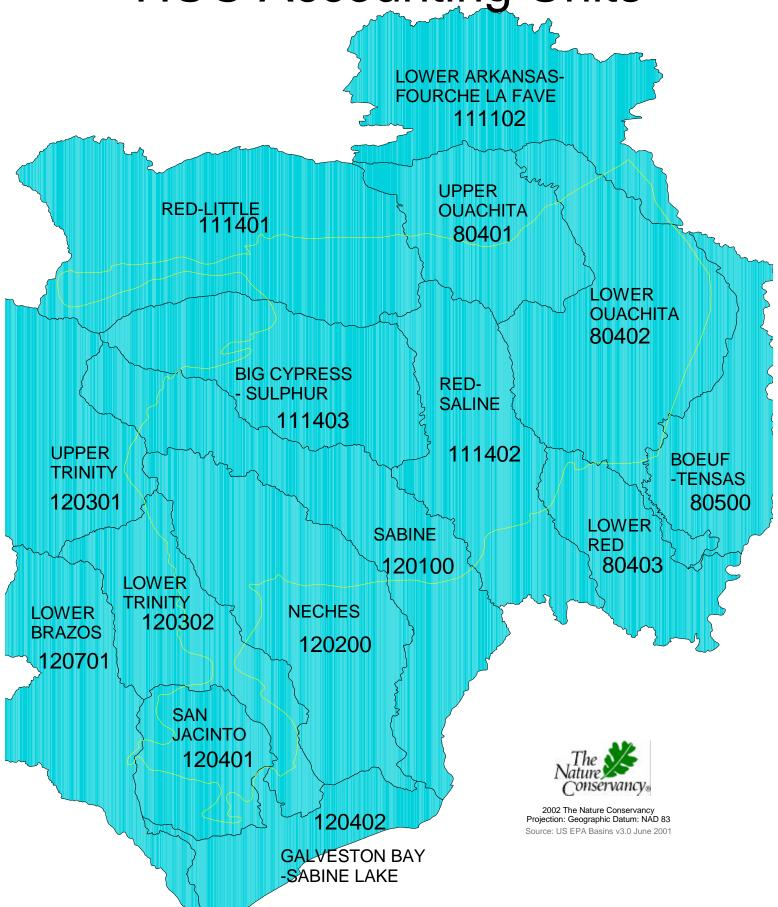




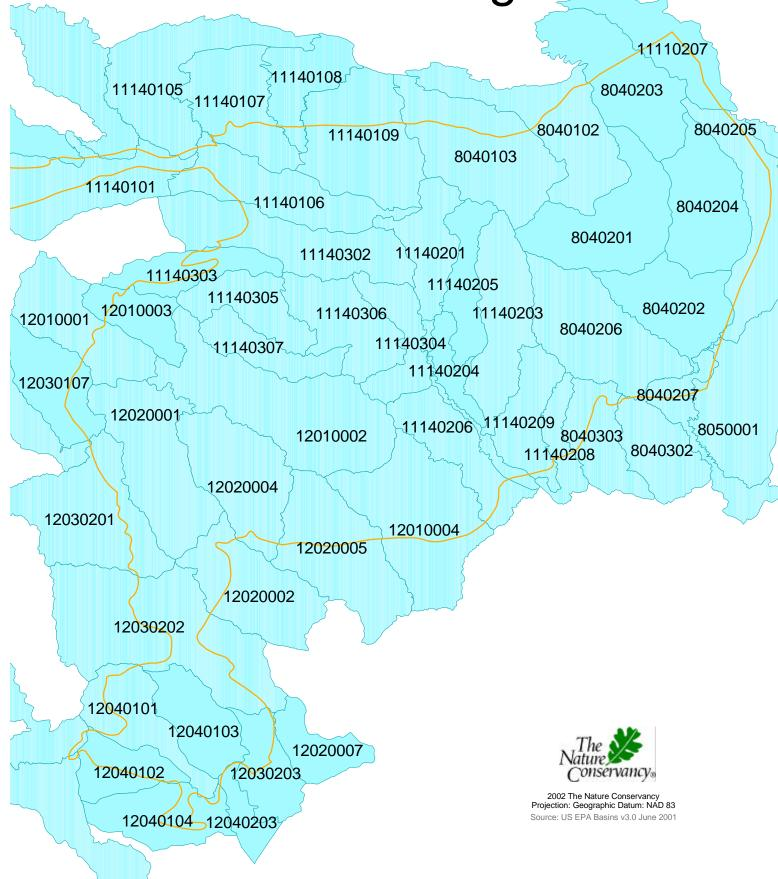
Soils of the UWGCP

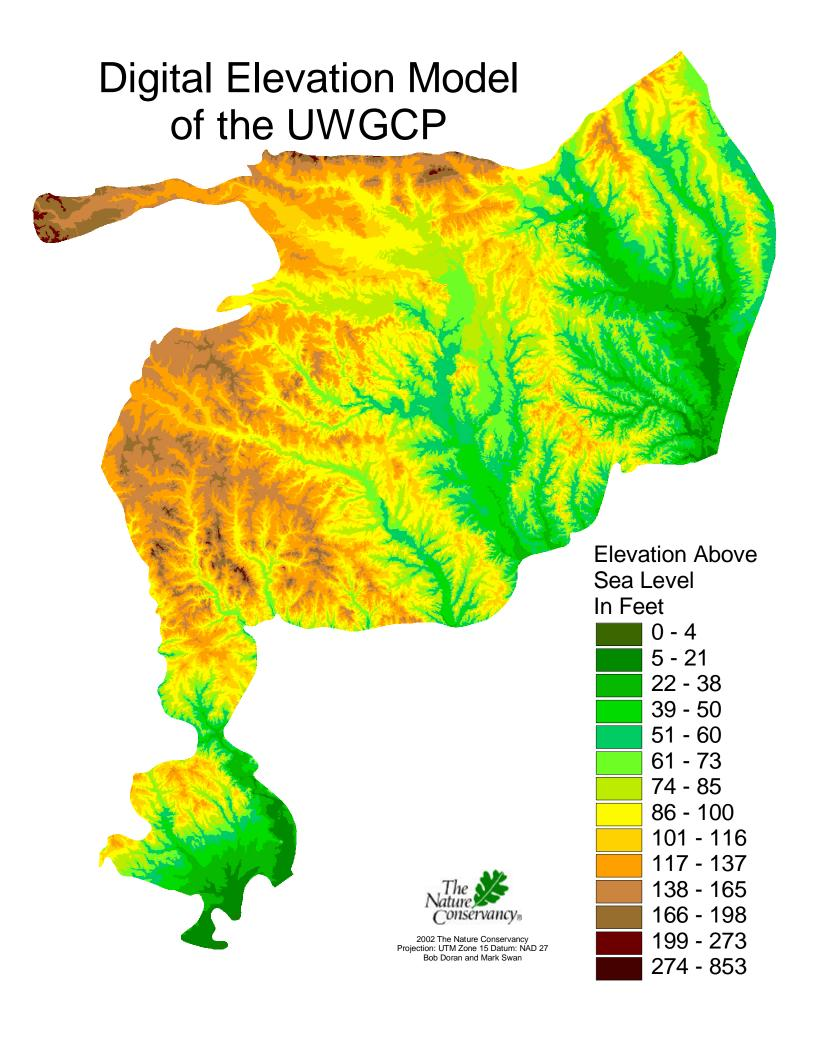


UWGCP HUC Accounting Units

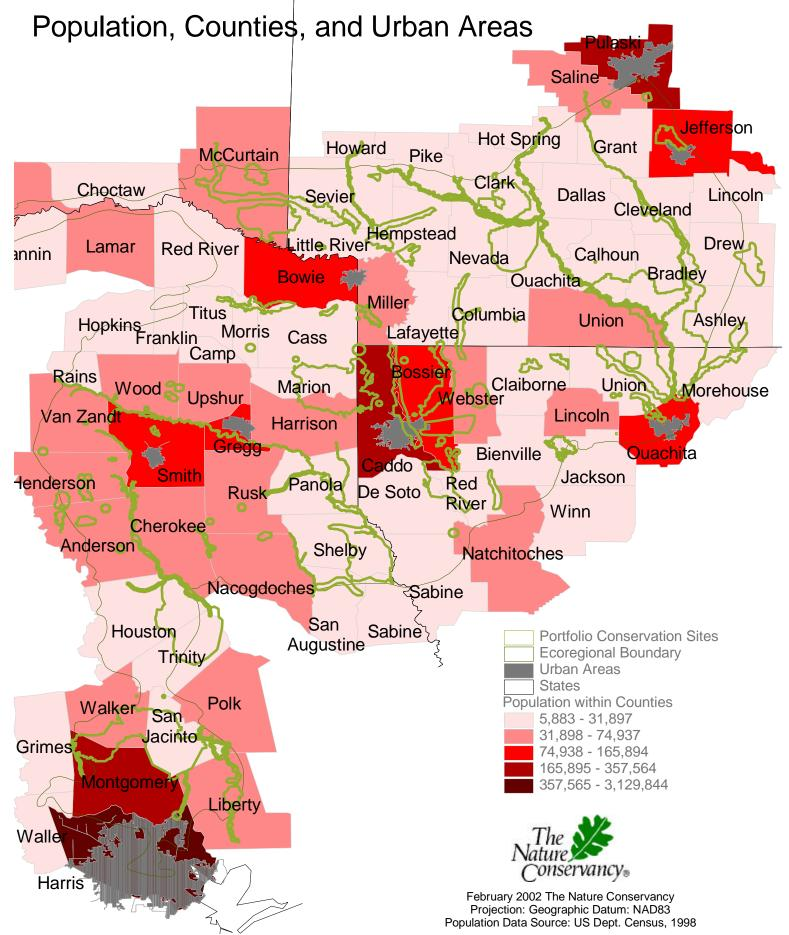


UWGCP HUC Accounting Units

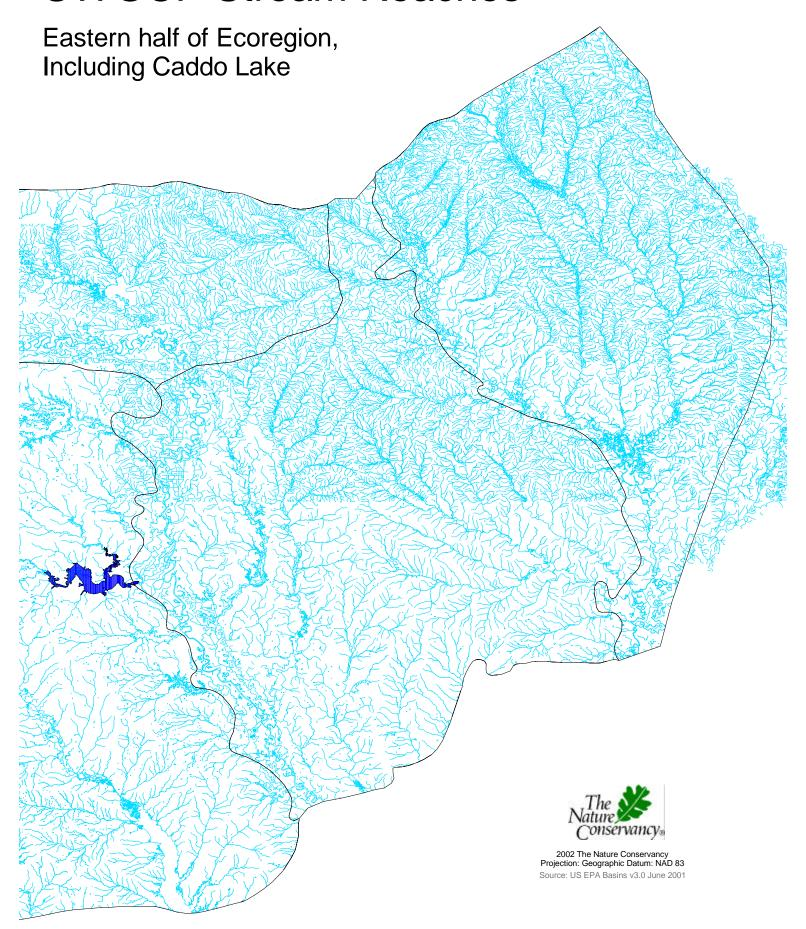




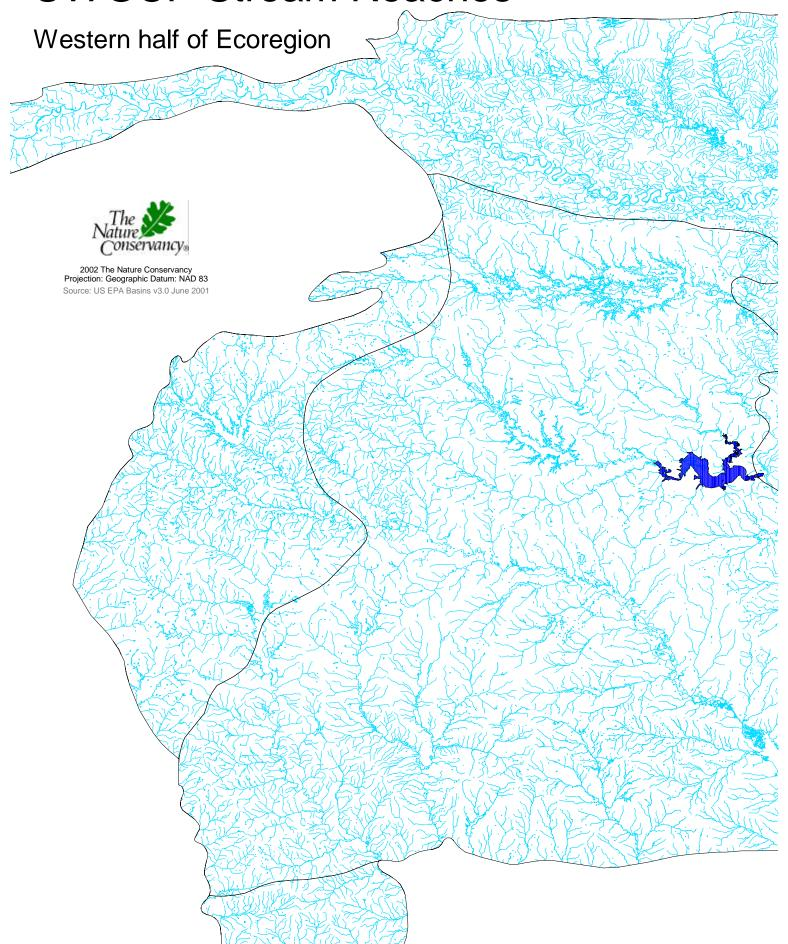


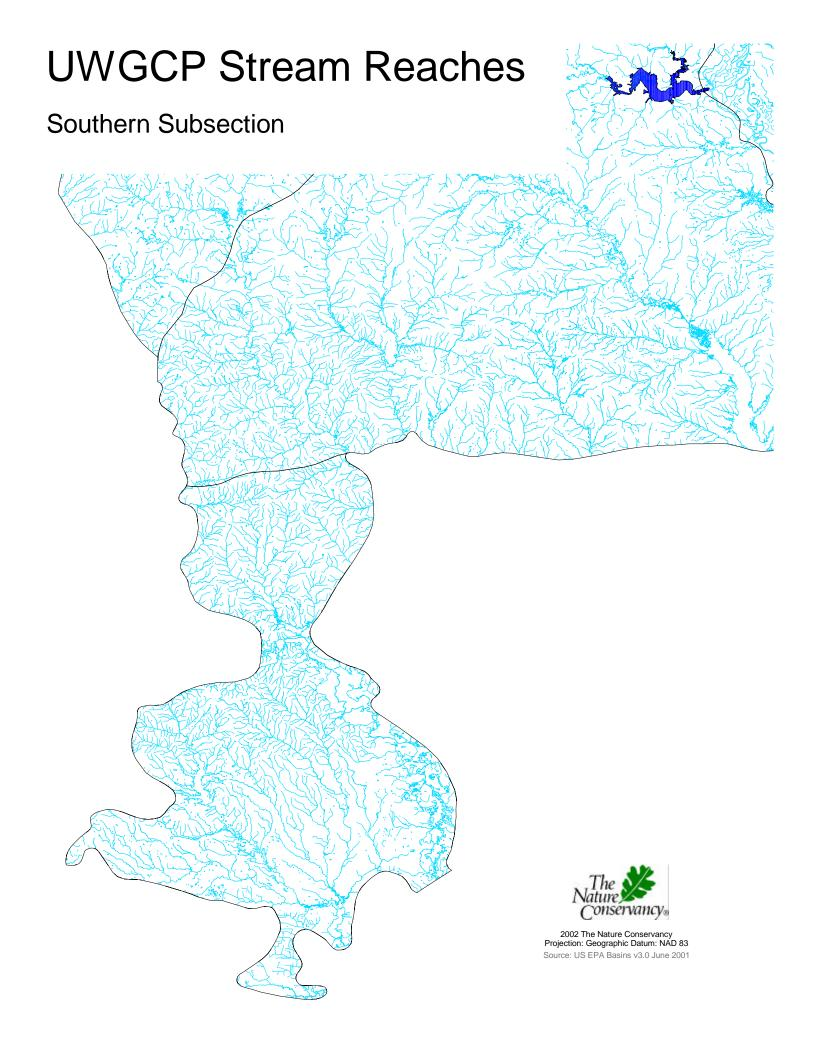


UWGCP Stream Reaches

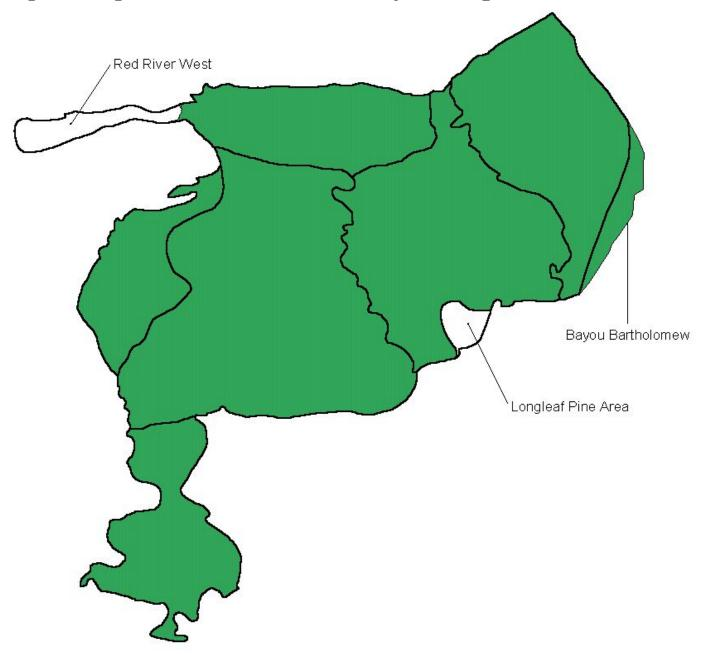


UWGCP Stream Reaches

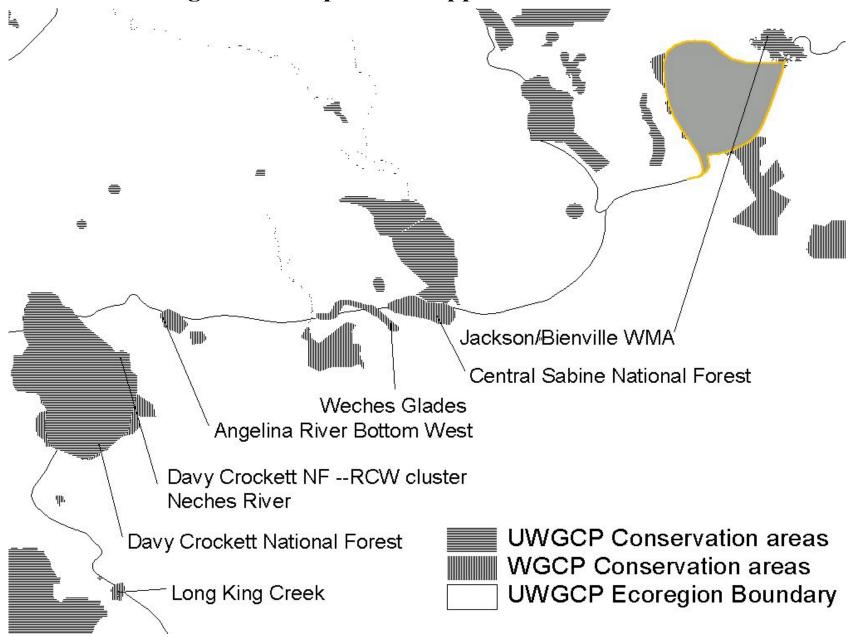




Graphic Representation of Boundary Management Decisions



Management Cooperation Opportunities with WGCP



Appendix 3 UWGCP Data Management Plan and Process Methodology

Methodology

The Data Management Plan (DMP) for UWGCP Ecoregion planning references the data management guidance outlined in *Geography of Hope* (Groves, et al., 2000). This DMP was built as needed to facilitate data management, various data and technical operating styles within certain teams, and primarily to provide methodology for the UWGCP plan. It should be used as a reference point throughout plan implementation, and primarily as a starting point for data gathering and planning for the next iteration.

<u>Initial concurrent activities: target species selection and community selection.</u>

Botany/Zoology target selection.

Heritage Data Management for UWGCP Ecoregional planning processes: Target identification and selection.

- Begin with BCD data from states (AR, LA, OK, TX) and compiled at SRO to send to zoology and botany teams. SRO distributes community, botany, and zoology databases for all tracked species within ecoregion for review by technical teams.
- Technical team review and input towards target selection. First round of inputs are selection of target/not target/unknown only. Note: no rows (species/element codes) are removed from SROcreated databases; targeted species are marked and comments given as to their selection. Nontargets are hidden but still available for review.

Some species were added to the lists, they were latter cross-referenced with appropriate element codes.

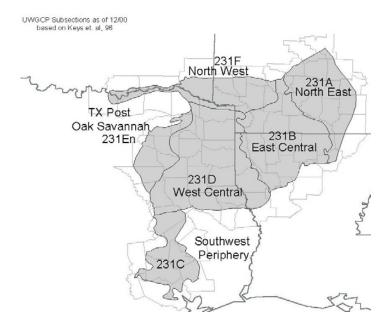
- SRO compiles lists from all members of technical teams to tally target status line.
- Outside data incorporated according to technical team comment. See references for details.
- Held series of conference calls for both zoology and botany teams to
 - 1) Establish final target list; resolve outstanding/questionable species
 - 2) Identify key or indicator species for ecological systems
 - 3) Establish overall conservation goals and rationale for those goals, and
 - 4) Establish goals by subsection or stratification as needed.

Note that for some aquatic species, occurrences are defined as linear sections of a riverine system (example: Interior Least Tern). Final target lists are returned to SRO for element occurrence coordination. See uwgzoocc1.xls and uwgbotcc1.xls for detailed comments/rationale on each target. SRO compiles new target list based on technical team selections, incorporates additions/deletions to BCD, provides final list for target selection.

GIS initial Phases

Bailey's subsections for the UWGCP were simplified as per Rob Evans/SRO data provided to five subsections (Bailey, et. al. 1994). all target goals were divided to these subsections. The subsections were changed again in January 2001 at the request of community team member Tom Foti, who pointed out that the blackland and calcareous soils systems of the northwest area should have their own subsection. The result is the followings; this version of the stratification units or subsections was used to determine the community team goals.





Community target selection

- --SRO/ Rob Evans queries BCD for community list and description.
- --Community team reviews SRO community lists and comments. SRO/Rob incorporates reviews. The completion of this step was subject to conflicting ecological community concepts and lack of association-level data in Oklahoma, Louisiana, and Texas.
- --Community team revises stratifications/subsections for ecoregion from 15 to 5; see above.
- --Community team reviews and finalized changes to the community assignments. *Guidelines for Representing Ecological Communities in Ecoregional Conservation Plans* (TNC, 1999, p.25) was used to set community conservation goals for UWGCP.

Goals and viability are set by the community team through a series of conference calls and database adjustments.

--community team set goals and removed non-applicable associations. Result was removal of many associations sourced from the CSC list. During the course of goal setting for associations, TX and LA team members stated many associations could exist in theory in their areas (given appropriate ELUs) though they have not been seen or documented. Given these two factors, Rob Evans suggested moving to a group level goal setting. Groups here differ from alliances in that every association in an alliance must be present at a given occurrence, while associations under a group may be present in any combination, given ELUs and landscape factors. The community team agreed to set conservation goals by group. Community team members are confident that the group goals will capture all appropriate associations. Numerous conference calls were required to work through the community group list, and the final list was compiled by Dave Gosse and sent to Rob Evans for adjustments to the CSC database and to Mark Gallyoun for inclusion in the EOR compilation, which in turn will be used towards viability analysis.

Viability Analysis

A modified pass/fail method for viability analysis was set during core team calls and meetings during November and December, 2000. Data Manager Mark Gallyoun compiled the EOR returns for occurrences from TX, OK, LA, and AR for animals, plants, and plant communities. Expert opinion in the form of zoology, botany, and community technical teams was used to chose viable EO occurrences. Maps and spreadsheets for EO data were generated for zoology, botany and community teams



containing all element occurrences for their group. Using the conservation goals for each element, team members ranked occurrences. The end result was a prioritized list of element occurrences for each target for viable, unknown, and not viable. Targets with unknown viability were considered candidates for proto-EOs if necessary.

Technical team members were also given the opportunity to complete a viability worksheet prior to the first round of viability analyses. The preliminary viability analysis would greatly accelerate our progress and reduce or possibly obviate the need for facilitated viability analysis; as such many team members have requested that they begin analysis by reviewing the EO viability spreadsheet. The modified pass/fail viability analysis weeds out old EOs and guides EO focus effort. For example, if 20 occurrences of a species are noted and the species' conservation goal is 10, which 10 occurrences have the best chance, are the most important, or are the most viable? It was determined that with two rounds of viability analyses, technical teams would have the chance to compare and weight occurrences. The final UWGCP element occurrence data set was used as a basis for the preliminary worksheet as well as for first and second round viability analyses. It incorporated EOs for all target species and communities, sorted by state/county, then by major group. A copy of the datasets, target spreadsheets, viability worksheets, and cluster analyses will be available upon request.

The modified pass-fail criteria was defined as:

Unknown: unknown or no data
Not Viable: EO is not viable
Viable: EO is viable

Priority Viable: EO is viable and is either an outstanding example or is irreplaceable

Technical teams were urged to consider landscape condition, size, and context in their analysis. If teams were not familiar with the landscape condition, size, and context on a certain EO, teams reviewed it with GIS tools including enhanced satellite coverage and MRLC land use coverage.

Teams added their viability ranks to the dataset. All pre 1980 records were labeled "U" for unknown listing, as they were considered unverifiable and in need of updating. Team members did not review geologic features, fish or mussel communities, or rookeries, though data on those elements were available as a decision-making tool.

Records that fell outside the ecoregion boundary, but within a ten mile buffer were still available for analysis but marked as "buffer." All other stratification units are marked according to the stratification units described in the preliminary GIS phase. Targets were divided into groups; i.e., Amphibians, Birds, Communities (terrestrial), Crustaceans, Fish, Fish Communities, Insects, Mammals, Mussels, Mussel Communities, Nesting Sites, Plants, Reptiles, and Rookeries.

As mentioned previously, many proto-EOs were created during the viability assessment and again in the data rollout review. Technical team members were urged to create a proto-EO wherever there is an indication of a target or multiple targets not represented at an EO or if the only listed EO is outdated. Technical team members annotated each Proto-EO so that it could be used in the future to update the ecoregional plan, and to provide state heritage programs with a starting point for further field verification and therefore, fieldwork funding justification.

As viability analyses were completed, they were returned to Phase II Data Manager Russell McDowell for compilation and standardization. Once finished, the dataset with viability rankings and proto-EOs added was crosswalked. A proto-EO analysis was performed by Rob Evans at SRO by:



1) Reviewing community EOs, and if there are any indication of multiple targets present at that EO, Rob inserted the appropriate number of corresponding EOs. For example, if a viable EO existed for a patch prairie savanna, proto-EOs were created for patch prairie and woodlands. A standard protocol was designed for creating and annotating proto-EOs.

Viability Assessment Process

Community team members, followed by botany and zoology team members went through the entire lists of applicable EOs for their state and after reviewing all available information, ranked as either Priority Viable (PV) (irreplaceable or of outstanding quality), Viable (V), Non-viable (NV), or Unknown (U). Some team members were more conservative when ranking viability, and ranked many EOs that they had not recently visited (or never visited) as unknown. Others were familiar with an area or knew of an EOs condition even if the last observation date made it nonviable, though all EOs with a LASTOBS last observation date of more than 20 years ago were considered nonviable, they were left on the datasheet and ranked by experts. the reasons were that in some states viable EOs have not been updated for a long time and though viable, had a last observation date of over 20 years ago. Also, all EOs forced experts to review the areas labeled as RCW clusters as dynamic areas. In all cases RCW EOs were discounted and proto-EOs centered in the area were used.

Similarly, if an EO for a certain target was outdated and the expert could verify its existence at the site or knew of the target's existence elsewhere, proto-EOs were created. in all cases EOs were annotated. All EO points were plotted in an Arcview project file divided into pre-and post 1980 EOs. Pre-1980s EOs were saved for experts' reference. Experts were also given 1999 LANSAT enhanced satellite coverage maps with geology, managed areas, and state/county boundaries for reference. Experts were given hardcopy of the viability spreadsheet so that they could see all data for a particular EO at once. After viability was determined, the viability rank was added to the spreadsheet, which was converted to a .dbf file for Arcview use in cluster analysis and portfolio selection. The viability spreadsheet was sent to the data manager for compilation, error-checking, and cluster analysis in preparation for site selection. Aquatic communities and sites received a viability analysis as part of the aquatic site selection process performed at the Freshwater Initiative meeting in November, 2000.

Cluster Analysis and Site Selection

Site selection would begin around seed areas created from cluster analysis. Cluster analysis was performed by assigning buffers to PV- and V- ranked EO points according to their type. EOs were assigned buffers accordingly and clusters of buffers were used as starting points/seeds of site selection areas. A running tally was kept of each site and all EO points captured in the site.

- Matrix Communities: 10,000 5,000 acres
- Large Patch Communities: 500 200 acres
- Small patch communities: 50 20 acres
- Zoology targets: amphibians and fish: 1 mile radius; birds, reptiles, and mammals: 2 mile radius; crustaceans and mollusks: .75 mile radius; insects: .5 mile radius.
- Botany targets: 50 acres
- Aquatic targets: as initially specified by the aquatics group. stream and river reaches receive a 2.5 mile/side buffer. Stream reach sites were further defined during the site management planning process: aquatic clusters (stream reaches) were refined to 10 acres. Buffers were created for 330 feet per side of a stream reach.

Note that aquatic target viability analyses were performed separately at a Freshwater Initiative Conference in November 2000. In the portfolio conservation selection, some rivers received more than the standard radius; these areas were digitized from a standardized wild and scenic river GIS shapefile



and were modified according to ecologically important features of each river's alluvial plain. Many became part of macrosites and were, in fact, expanded.

Exceptions to the standard target buffers include:

- Swainson's warbler: at least 2,000 acres
- Big-eared Bat: 100 acres of cypress-tupelo within a forested matrix landscape of at least 5,000 acres.
- RCW: 100-140 acres per breeding pair, 50 breeding pairs per population. based on federal restoration plan and coordinated with LWGCP.
- Swallow-tailed kite: 75,000 acres (large bird guild species representative)
- LA black bear: >10,000 acres (Natureserve, 2001)
- Bison: next ecoregional plan update in 5 years
- Florida Panther: 100,000 acres (Jordan, 1995 for AR, LA areas, and Natureserve, 2001).
- Timber rattler: 500 acres (2.5 mi. radius around each den). (medium guild spp. representative in absence of suitable bird spp).

Clusters were overlaid on the 1999 LANSAT projection with managed areas, Phase 1 sites, ELUs and geology to help experts further refine portfolio site boundaries. All coverages were shown in an Arcview projectfile, which was projected on a dry-erase board.

Portfolio sites were drawn and refined as polygons on the dry-erase board and then later digitized. Data was recorded for each site electronically on a Microsoft Access database designed by the Data Manager ("Rustyform v. 1.0") and a worksheet was completed listing targets captured at site; the threats, feasibility, complentarity, conservation value, and leverage were ranked by experts. Results of the rankings would be compiled into Greg Low's tier Scoring for conservation value to help determine action sites.

Rollout Data Review

Once initial portfolio sites were selected, the Data Manager queried the EOs using the portfolio polygons to produce the first draft rollout data. Rollout data was presented in various forms for technical team expert review. Most useful were the reports Viable Target Occurrences by Site, Viable Target Occurrences by Element Code, and the Portfolio of Conservation Areas map. Data gathered through technical team input and review was incorporated in the portfolio database and returned as the first and second data rollouts. Rollout reviews were very useful, as technical teams redefined sites and added Proto-EOs where they weren't apparent during earlier rounds and corrected or refined previously collected data.

Stress/Sources of Stress analysis and Feasibility

Technical team members were provided with MS Access database Rustyform v1.0 containing all data collected for each portfolio site. Team members completed a sheet in the database for stresses and sources of stress by choosing selections from *Geography of Hope* from a pull down menu for each site. Data collected during this phase were used to in consideration of action sites.

Action Site Evaluation

Expert technical team members completed Greg Low's action site evaluation matrix to arrive at the ecoregional action sites. The evaluation matrix was reviewed and adjusted at the implementation meeting. The Number and Diversity of Targets field was derived from the data supporting the portfolio;



Complementarity and Leverage fields were derived from data but were subject to adjustment by evaluation participants. Urgency/Degree of Threat and Feasibility/Opportunity to Abate Treat fields were similarly subject to change upon review; Biodiversity Health of Targets was the only completely subjective field to be completed by evaluation participants. Action sites were reviewed at the implementation meeting in an effort to move away from the yes/no categorization towards a prioritization to reflect the concept that all sites are action sites. The Action Site Worksheet is included in this plan's data CD.

Publication Review

Rollout Data was circulated to all technical teams 4 times including final draft review. The text body of the ecoregional plan was circulated internally at TNC ARFO in December 2001. Changes were incorporated and the Final Draft was circulated for the UWGCP Implementation Meeting in March, 2002. Results of the Implementation Meeting were incorporated and the 2002 Iteration copy. Sections of the ecoregional plan were published in fulfillment of a TNC/DoD Multi-Site Management Agreement.



Metadata

Enhanced Satellite Imagery for Viability and Cluster Analyses, and Portfolio Area Site Selection

Created and Compiled by Mark Swan, TNC LAFO

Note that all metadata for coverages used in the UWGCP ecoregional plan are truncated from original metadata which complies with the standards set forth by the Federal Geographic Data Committee (FGDC).

Identification Information:

Citation Information: Originator: Mark Swan

Publication Date: 19991201

Title: Color-enhanced 1992 Landsat TM Satellite Images Geospatial Data Presentation Form: remote-sensing image

Publication Information:

Publication Place: Baton Rouge, Louisiana

Publisher: The Nature Conservancy

Online Linkage: http://www.mapthedelta.org>

Description:
Abstract:

30-m rasters consisting of brightened and sharpened 1992 Landsat TM Satellite images (peripheral files, each 2-35 Mb for a total of 50 Mb)

Purpose:

The Nature Conservancy makes no representations about the suitability of the information delivered from this server or any documents that are referenced by or linked to this server for any purpose. *Supplemental Information:*

This metadata record pertains to eight (8) spatial coverages or layers. Each file spans one (1) degree of latitude, between the 30-minute lines, e.g., 3130 to 3030 (8 rasters, each 20-28 Mb, 20 Mb zipped together).

West_Bounding_Coordinate: -92.499000 East_Bounding_Coordinate: -88.684000 North_Bounding_Coordinate: +37.498000 South Bounding Coordinate: +29.365000

Access Constraints:

The Nature Conservancy places no restrictions on interaction with this server, including downloading of documents and related graphics.

Use Constraints:

WAIVER OF CONDITIONS: Funding for developing the documents and graphics provided by this server was contingent upon The Nature Conservancy waiving the following conditions normally expected in return for permission to use, copy and distribute documents: (1) Presentation of copyright notice and permission notice on all copies; (2) Limitation of use of all documents to informational purposes, rather than commercial purposes; (3) Prohibition of modification of the documents; (4) Agreement that no graphics can be used, copied or distributed separate from the accompanying text. PROTECTION OF TRADEMARK: Access or use of the documents and graphics provided by this server shall not be construed as conferring by implication, estroppel, or otherwise any license or right under any trademark of The Nature Conservancy. No trademark owned by The Nature Conservancy may be used in advertising or promotion pertaining to the distribution of documents delivered from this server without written advance permission from The Nature Conservancy. Access or use of the



documents and graphics provided by this server shall not be construed as conferring any license or right under any Nature Conservancy copyright.

Point_of_Contact: Contact_Person: Mark Swan Contact_Organization: The Nature Conservancy

Contact Position: GIS Coordinator

Address: PO Box 4125 City: Baton Rouge State_or_Province: LA Postal_Code: 70821

Contact Voice Telephone: 225-338-1040

Contact Electronic Mail Address: mswan@tnc.org

Data Set Credit:

Sponsors for the development and translation of data served by this Clearinghouse Node included Freeport-McMoran, Inc., U.S. Fish & Wildlife Service, Louisiana Department of Environmental Ouality, U.S. Geological surveys Biological Services Division, the Brown Foundation, and the National Spatial Data Infrastructure. Special thanks to Jim Bob Moffitt (Freeport-McMoRan), Inc.), former Senator Bennett Johnston and Mary Catalo, David Pashley (American Bird Conservancy), Jan Boydston (LDEQ), Fred Limp (Arkansas CAST), Tom Foti (AR Heritage Commission), and Virginia Burkett (USGS). Funding for developing the Mississippi River Alluvial Plain Clearinghouse Node serving these data was provided by the National Spatial Data Infrastructure to The Nature Conservancy during late 1998 and 1999. The GIS Office (Paul Zundel, Director) of the Louisiana Department of Environmental Quality and the Lower Mississippi Valley GIS Committee (Jack Hill, Coordinator) served as Partners in the development of the Clearinghouse Node. The Nature Conservancy assembled these data for Ecoregional Planning for the Mississippi River Alluvial Plain Program (MSRAP). MSRAP funded GIS projects at the Louisiana Office of the Conservancy from 1992 to 1999. Nancy Jo Craig and her successor Lisa Creasman were Louisiana State Directors during those years. Lisa Creasman and her successor Cindy Brown headed MSRAP during the same period. Seven state offices (AR, KY, LA, MS, MO, TN) and regional offices of the Conservancy participated in MSRAP ecoregional planning. Native Data Set Environment:

MicroImages Inc. TNTmips v. 6.2 on Microsoft Windows NT v. 4 at Louisiana Office of The Nature Conservancy; see Supplemental Information for data size in megabytes (Mb).

Data_Quality_Information:

Attribute Accuracy:

Attribute Accuracy Report:

Independent assessments were not available for this edition of metadata.

Logical Consistency Report:

The datasets were created and/or translated by MicroImages Inc. TNTmips v. 6.2 software and tested on ESRI ArcView 3.1 software. Raster files described by this metadata document share geographical extents, pixel dimension, and spatial resolution.

Completeness Report:

This layer covers the Lower Mississippi River Basin in AR, IL, KY, LA, MO, MS, and TN; cloud cover and smoke obscures small area; missing areas in central Arkansas and southeastern Louisiana are covered by supplementary files of different quality from AR CAST, LA DEQ, and LA DNR. *Horizontal Positional Accuracy Report:*

These spatial data were compared to 30m-resolution Landsat TM imagery and/or USGS Public Land Survey section lines.

Originator:

The Nature Conservancy, supported by a grant from National Biological Survey, now the Biological Resources Division of USGS



Publication Date: 199606

Title: The Delta, Lower Mississippi Valley, Natural Resources Partnership: Geospatial Data Collection

Geospatial_Data_Presentation_Form: atlas
Online Linkage: http://www.mapthedelta.org>

Source Contribution: These images were brightened and reprojected from Albers.

Process Description:

The Nature Conservancy created these files to serve as a photographic backdrop for visualizing the Delta. Only 6 of the 8 images were published on The Delta CD-ROM. The Nature Conservancy used ERDAS at DNR to parse 10 Landsat TM images into 7.5-minute quadrangles. TNC used Adobe Photoshop to contrast-stretch and unsharp mask the separate images. TNC used Photoshop to stitch the files into larger files spanning a degree of latitude. TNC used MicroImages TNTmips to apply georeference information to the files. After the images were first published, TNC applied gamma curves in Adobe Photoshop to lighten them for viewing on Windows-based computers. TNC also reprojected the data to UTM-15, NAD83.

Source Used Citation Abbreviation: TNC

Process Date: 199604

Source Produced Citation Abbreviation: TNC

Spatial Data Organization Information:

Indirect Spatial Reference:

The region of coverage comprises the states encompassing the Mississippi River Alluvial Plain, i.e,

Arkansas, Illinois, Kentucky, Louisiana, Mississippi, Missouri, and Tennessee

Direct Spatial Reference Method: Raster

Raster_Object_Type: Pixel Spatial_Reference_Information:

Grid Coordinate System Name: Universal Transverse Mercator

UTM Zone Number: 15

Scale_Factor_at_Central_Meridian: 0.9996 Longitude_of_Central_Meridian: -96.0 Latitude_of_Projection_Origin: 0.0

False Easting: 500000.0

Planar Coordinate Encoding Method: row and column

Abscissa_Resolution: 30
Ordinate_Resolution: 30
Planar Distance Units: meters

Horizontal Datum Name: North American Datum of 1983

Ellipsoid_Name: Clarke 1980 Semi-major Axis: 6378137

Denominator of Flattening Ratio: 298.257

Entity_Type_Label: land cover Attribute_Label: pixel z-value Enumerated Domain Value: 0-255



Metadata for Geology coverage

From: http://geology.cr.usgs.gov/pub/National-Atlas/geologic/usgeomet8.html

Identification Information:

Originator: John C. Reed, Jr. Originator: Charles A. Bush Publication_Date: 2001

Title: Generalized Geologic Map of the Conterminous United States

Edition: 1.0

Purpose:

Geospatial Data Presentation Form: map

Publication_Place: Denver, CO Publisher: U.S. Geological Survey

Online Linkage: http://geology.cr.usgs.gov/pub/National-Atlas/

Description: Abstract:

This data set contains boundaries and tags for major geologic units in the conterminous United States. In addition to the polygons representing the areal extent of geologic units, it identifies boundaries of metamorphic provinces, major faults, calderas, impact structures, and the limits of continental glaciation. The data depict the geology of the bedrock that lies at or near the land surface, but not the distribution of surficial materials such as soils, alluvium, and glacial deposits. The data are generalized from a compilation prepared for use in the Geologic Map of North America, to be published in hard copy by the Geological Society of America and released as a digital file by the U.S. Geological Survey.

These data have been prepared with a degree of detail appropriate for viewing at a scale of 1:7,500,000. Because of the degree of generalization required (generalization based on compilation scale), the data are intended primarily for display and for regional and national analysis, rather than for more detailed analysis in specific areas. No responsibility is assumed by the U.S. Geological Survey in the use of these data.

Supplemental_Information:

The data set for the Geologic Map of the Conterminous United States consists of 9 data layers. The data layers for faults and glacial limit lines are included in two different versions. The data are available as shapefiles, SDTS files, or Arc/INFO Export files. The data layers are distributed and should be used together. All the data layers were created as ARC/INFO coverages and converted to other formats for distribution purposes. The following files are included:

Calderl075 – Outlines of major calderas and impact structures

Faultgl075 – Fault lines, with line decorations*
Faultl075 – Fault lines, without line decorations**

Geolgym075 – Geologic units, as polygons

Geotxtl075 – Graphic representation of geologic unit text* Glacagl075 – Glacial limit lines, with line decorations* Glacal075 – Glacial limit lines, without line decorations**

Impactx075 - Impact structure locations, as points

Metfacp075 - Areas and facies types of metamorphism, as polygons

- * these files are not 'true' Arc/INFO coverages; they are graphic representations of symbols and text used on the geologic map. These files should be used to produce appropriately symbolized graphics. The decorations and text only appear correctly in Lambert Azimuthal Equal Area projection.
- ** these files are the same as the files marked with * but do not include the line decorations. They are the 'true' fault and glacial limit line Arc/INFO coverages. These files should be used for data analysis.

Any use of trade, product, or firm names is for descriptive purposes only and does not imply endorsement by the U.S. Government Although this Federal Geographic Data Committee-compliant metadata file is intended to document the data set in nonproprietary form, some Arc/INFO-specific terminology is included for clarity and expediency.

Time_Period_of_Content: Time_Period_Information: Range_of_Dates/Times: Beginning_Date: 19980301 Ending_Date: 19990601

Currentness Reference: Compilation date

Status:

Progress: Complete

Maintenance_and_Update_Frequency: As needed



Spatial_Domain:

Bounding_Coordinates:

West_Bounding_Coordinate: -124.73301687 East_Bounding_Coordinate: -66.95458457 North_Bounding_Coordinate: 50.00006074 South_Bounding_Coordinate: 24.51789429

Keywords: Theme:

Theme Keyword Thesaurus:

American Geological Institute (AGI) Glossary of Geology

Point_of_Contact:

Contact_Person: John C. Reed, Jr.

Contact_Organization: U.S. Geological Survey

Contact_Address: Address_Type: Mailing

Address: Mail Stop 913, Box 25046

City: Lakewood State_or_Province: CO Postal_Code: 80225 Country: USA

Contact_Voice_Telephone: 303-236-1276 Contact_Facsimile_Telephone: 303-236-0214 Contact_Electronic_Mail_Address: <u>jreed@usgs.gov</u>

Browse Graphic:

Browse Graphic File Name:

Data Set Credit:

Nancy Shock, Digital Cartographer, U.S. Geological Survey, assisted

in the digital compilation of this map. Native Data Set Environment: SunOS, 5.6, sun4m UNIX

ArcNFO version 7.1.2

Data_Quality_Information:

Attribute_Accuracy:

Attribute Accuracy Report:

The line attributes were manually checked by assigning unique line types to the values and then plotting the data. The plots were then compared to the source. The polygon attributes were checked by visually comparing the final colored plots to maps at various larger scales.

Logical Consistency Report:

Polygon and node topology are present. All polygons are labeled and were tested by using the Arc/INFO command LABELERRORS. All polygons were checked for closure, node errors, overshoots, undershoots, dangles and intersections using Arc/INFO routines. The Arc/INFO commands BUILD and CLEAN were run to ensure the topological consistency of the data set.

Completeness Report:

This data set contains map unit boundaries and codes for the 48 conterminous States. Boundaries and codes are included for geologic units, metamorphic facies, limits of glacial advance, impact structures, caldera boundaries, and major faults.

Originator: Bally, A.W. (ed.) Originator: Palmer, A.R. (ed.) Publication Date: 1989

Title: The Geology of North America; an Overview

Series Information:

Series Name: The Geology of North America

Issue Identification: v. A, 619 p.

Publication Information:

Publication_Place: Boulder, Colorado Publisher: Geological Society of America

Type_of_Source_Media: Paper Source_Time_Period_of_Content:

Time Period Information:



Single_Date/Time: Calendar Date: 1989

Source_Currentness_Reference: publication date Source_Citation_Abbreviation: DNAG-A Source_Contribution: Line work and attributes.

Source_Citation: Citation Information:

Originator: Hatcher, R.D. (ed.) Originator: Viele, G.W. (ed.) Originator: Thomas, W.A., (ed.)

Publication_Date: 1989

Title: Appalachian-Ouachita Orogen in the United States

Series Information:

Series_Name: The Geology of North America

Issue_Identification: v. F-2, 767 p.

Geospatial_Data_Presentation_Form: map

Publication Information:

Publication_Place: Boulder, Colorado Publisher: Geological Society of America Source_Scale_Denominator: 5,000,000

Type_of_Source_Media: Paper Source_Time_Period_of_Content:

Time_Period_Information:

Single_Date/Time: Calendar_Date: 1989 Citation_Information: Originator: King, P.B. Originator: Beikman H.M. Publication_Date: 1974

Title

Geologic map of the United States (exclusive of Alaska and Hawaii)

Geospatial_Data_Presentation_Form: map

Publication Information:

Publication_Place: Reston, Virginia Publisher: U.S. Geological Survey Source_Scale_Denominator: 2,500,000

Type_of_Source_Media: Paper Source_Time_Period_of_Content:

Time Period Information:

Single_Date/Time: Calendar_Date: 1974 Citation_Information:

Originator: Reed, J.C., Jr. (ed.) Originator: Bickford, M.E. (ed.) Originator: Houston, R.S. (ed.) Originator: Link, P.K. (ed.) Originator: Rankin, D.W. (ed.) Originator: Sims, P.K. (ed.)

Originator: Van Schmus, W.R. (ed.)

Publication Date: 1993

Title: Precambrian: Conterminous U.S.

Series Information:

Series_Name: The Geology of North America

Issue Identification: v. C-2, 657 p.

Geospatial Data Presentation Form: map

Publication Information:

Publication_Place: Boulder, Colorado Publisher: Geological Society of America



Source Scale Denominator: 5,000,000

Type_of_Source_Media: Paper Source Time Period of Content:

Time_Period_Information:

Single_Date/Time: Calendar_Date: 1993

The geologic unit polygons (geolgym075), faults (faultl075), glacial limit lines (glacal075), boundaries of metamorphic provinces (metfacp075), calderas (calderl075), and impact structures (impactx075) were created using the following procedures: Data were compiled on scale-stable clear film at various scales. The lines and points were then digitized and georeferenced using the computer program GSMCAD, written by Van S. Williams, USGS. The program is available at no charge at http://geology.cr.usgs.gov/maps/software.html>. Polygons, lines, and point features were attributed in GSMCAD.

Process_Description:

The data were exported from GSMCAD into Arc/INFO Generate format, and were imported into Arc/INFO coverages using AML routines provided with GSMCAD.

Process_Date: 1999 Process_Description:

Errors in polygon labeling were checked using the LABELERROR routine in ARCPLOT. Node errors were checked using ARCEDIT routines. Colored plots were made to make final checks of the overall coverages.

Process Date: 1999

Contact Person: Charles A. Bush

Contact_Organization: U.S. Geological Survey

Process Description:

Supplementary graphical coverages were created for the faults (faultgl075) and glacial limit lines (glacagl075). These are the same as faultl075 and glacal075 except decoration lines have been added for display purposes. Another coverage was created containing arcs that represent text labels for the polygons (geotxtl075). This is also for display purposes.

Process_Date: 1999

Process Contact: Charles A. Bush

Contact_Organization: U.S. Geological Survey

Horizontal_Coordinate_System_Definition: Geographic:

Latitude_Resolution: 0.0000094433083 Longitude_Resolution: 0.0000094433083 Geographic Coordinate Units: Decimal degrees

Horizontal Datum Name: North American Datum of 1983

Ellipsoid_Name: GRS1980 Semi-major Axis: 6378137.0

Denominator of Flattening Ratio: 298.257222

Line attribute Definitions (truncated):

A fault is a fracture or fracture zone in the Earth's crust along which one side moves with respect to the other. This data set includes both the faults and the line decorations. A fault is a fracture or fracture zone in the Earth's crust along which one side moves with respect to the other. A thrust fault is a gently inclined fault (less than 45 degrees) along which the principal movement has been more nearly horizontal than vertical. A normal fault is a steeply inclined fault (more than 45 degrees) where rocks above the fault have moved down relative to those below the fault. A large, shallowly-inclined normal fault formed during extension of the Earth's crust. A fault that is assumed to be at the specified location. A fault is a fracture or fracture zone in the Earth's crust along which one side moves with respect to the other. 1-dimensional element that may or may not surround a 2-dimensional

element. A fault is a fracture or fracture zone in the earth's crust along which one side moves with respect to the other. A thrust fault is a gently inclined fault (less then 45 degrees) along which the principal movement has been more nearly horizontal than vertical. A normal fault is a steeply inclined fault (more than 45 degrees) where rocks above the fault have moved down relative to those below the fault. A large, shallowly-inclined normal fault formed during extension of the Earth's crust. A fault that is assumed to be at the specified location. Glacial limit line, with line decorations (described by glacagl075.aat or glacagl075.dbf) A line showing the southern limit of Late Wisconsin and pre-Late Wisconsin glaciation in the United States. For display purposes, tics are included along the line for line decorations. Values representing the limits of glacial advance at two selected times. A line showing the southern limit of Late Wisconsin and pre-Late Wisconsin glaciation in the United States.

Enumerated Domain Value: Amphibolite Facies Metamorphism

Enumerated Domain Value Definition:

A metamorphic mineral assemblage formed under medium temperature and medium to high pressure.

Attribute Definition Source: U.S. Geological Survey



Attribute Domain Values:

Unrepresentable Domain: There is no predefined set of remarks.

Entity Type Label:

Geologic unit (described by geolgym075.pat or geolgyp075.dbf)

Entity Type Definition:

Rock and material that lies at or near the land surface, but not surficial materials such as soils, alluvium, and glacial deposits. The units are defined by sedimentary, volcanic, plutonic, or metamorphic rock types and by their geologic age. The Text attribute is included to provide a method for generating the appropriate map symbols for display and publication purposes.

MAPUNIT SY TEXT GEOLOGY-----

Q Quaternary deposits

NT nT Neogene sedimentary rocks PgT pgT Paleogene sedimentary rocks

KT KT Cretaceous and Tertiary sedimentary rocks

Mz %217 Mesozoic sedimentary rocks

LMz 1%217 Lower Mesozoic (Triassic and Jurassic) sedimentary rocks UPz u%216 Upper Paleozoic (Pennsylvanian and Permian) sedimentary rocks

PzMz %216%217 Paleozoic and Mesozoic sedimentary rocks

mPz m%216 Middle Paleozoic (Silurian, Devonian, and Mississippian) sedimentary rocks

Pz %216 Paleozoic sedimentary rocks

IPz l%216 Lower Paleozoic (Cambrian and Ordovician) sedimentary rocks
 ZPz Z%216 Upper Proterozoic and Lower Paleozoic sedimentary rocks

Z Upper Proterozoic sedimentary rocks
 Y Middle Proterozoic sedimentary rocks
 P_ %215 Proterozoic sedimentary rocks
 X Lower Proterozoic sedimentary rocks

A A Archean sedimentary rocks
K K Cretaceous sedimentary rocks
Qv Qv Quaternary volcanic rocks
nTv neogene volcanic rocks
pgTv Paleogene volcanic rocks
Kv Kv Cretaceous volcanic rocks
Mzv %217v Mesozoic volcanic rocks

lMzv 1%217v Lower Mesozoic (Triassic and Jurassic) volcanic rocks

PzMzv %216%217v Paleozoic and Mesozoic volcanic rocks

mPzv m%216v Middle Paleozoic volcanic rocks 1Pzv 1%216v Lower Paleozoic volcanic rocks

ZPzv Z%216v Upper Proterozoic and Lower Paleozoic volcanic rocks

Zv Zv Upper Proterozoic volcanic rocks
Yv Middle Proterozoic volcanic rocks
Xv Xv Lower Proterozoic volcanic rocks
pgTg pgTg Paleogene granitic rocks
pgTi Paleogene intermediate rocks
pgTm pgTm Paleogene mafic rocks

KTg Cretaceous and Tertiary granitic rocks

Kg Kg Cretaceous granitic rocks Mzg %217g Mesozoic granitic rocks 1%217g Early Mesozoic granitic rocks lMzg 1%217m Early Mesozoic mafic rocks lMzm lMzu 1%217u Early Mesozoic ultramafic rocks u%216g Late Paleozoic granitic rocks uPzg m%216g Middle Paleozoic granitic rocks mPzg m%216m Middle Paleozoic mafic rocks mPzm 1%216g Early Paleozoic granitic rocks lPzg

ZPzg Z%216g Late Proterozoic and Early Paleozoic granitic rocks ZPzm Z%216m Late Proterozoic and Early Paleozoic mafic rocks

P_g %215g Proterozoic granitic rocks Yg Yg Middle Proterozoic granitic rocks



Ym Ym Middle Proterozoic mafic rocks
Ya Ya Middle Proterozoic anorthositic rocks
Xg Early Proterozoic granitic rocks
Xm Early Proterozoic mafic rocks

Ag Archean granitic rocks

Zg Zg Late Proterozoic granitic rocks

n n Gneiss, age uncertain

ZPzn Z%216n Late Proterozoic and Early Paleozoic gneiss

Yn Yn Middle Proterozoic gneiss Xn Xn Early Proterozoic gneiss

An An Archean gneiss

PzMzm %216%217m Paleozoic and Mesozoic mafic rocks

Tv Tv Tertiary volcanic rocks nTg Neogene granitic rocks

H2o H2o Water body

Distribution Liability:

Although these data have been processed successfully on a computer system at the U.S. Geological Survey, no warranty expressed or implied is made by the U.S. Geological Survey regarding the utility of the data on any other system, nor shall the act of distribution constitute any such warranty. No responsibility is assumed by the U.S. Geological Survey in the use of these data.



Methodology for ELU creation: from A New High-Resolution National Map of Vegetation Ecoregions Produced Empirically Using Multivariate Spatial Clustering. <u>William W. Hargrove</u> and <u>Robert J. Luxmoore</u>. Methodology describes weights and factors contributing to ELUs. Data was downloaded and rectified to location. By Mark Swan

Abstract

A parallel supercomputer was used to divide the conterminous 48 states of the United States into 1000, 2000, 3000, 5000, and 7000 ecoregions with relatively homogeneous values of elevation, edaphic, and climatic variables using an iterative multivariate clustering technique. Resolution of the clustered maps is 1 square kilometer; each national map has over 7.7 million cells. Each cell has nine variables from maps with values for elevation, soil nitrogen, soil organic matter, soil water capacity, depth to water table, mean precipitation, solar irradiance, degree-day heat sum, and degree-day cold sum.

The resultant national maps objectively capture the ecological patterns of spatial variance in physical, edaphic, and climatic factors relevant for the distribution and growth of plants and animals. Assignment of red, green, and blue colors according to the principal component scores associated with the ranges of the nine variables defining each cluster results in a map where the ecological similarity of adjacent cluster regions is readily apparent. Maps with this gradually-changing color spectrum illustrate ecological relationships for plant growth derived from soil factors, physiognomy, and climate across the 48 states at user-defined resolutions. The clustering technique is being used as a way to spatially extend the results of simulation models by reducing the number of runs needed to obtain output over a larger area.

Introduction

Ecoregions have proven to be a useful concept to ecologists, and many variants of ecoregions have been developed. were based on perceived patterns of land use, land surface form, potential natural vegetation, and soils. Although delineated for national-level studies of water resources, Omernick's 76 national ecoregions have been borrowed for many other kinds of ecological studies. Bailey (1995, 1996) delineated 52 ecoregions at the finest province level, increased from 30 in his original Bailey (1983) version. The **Forest Service ECOMAP** effort is currently striving to break Bailey's divisions into finer-scale pieces. Other, different ecoregions, based on other criteria and for other purposes, have been specified by Kuchler, Holdridge (1947), Walter and Box, Thornwaite, Koppen, and many others. Because the delineation is based on subjective criteria, there are as many sets of ecoregions as there are experts.

An alternative to maps based on expert opinion is the use of more empirical and repeatable data analysis techniques for defining ecoregions. Yet obviously no single set of division criteria or scale of divisions will suffice for all ecological uses. Such a technique would encourage a proliferation of ecoregion divisions, each customized for a particular purpose. Image classification is a well-known form of custom grouping, based on reflection characteristics, which results in the delineation of similar areas within an image. The ArcInfo function ISOCLUSTER uses a clustering technique on sampled subsets of cells to develop reflectance signatures for subsequent image analysis and classification. However, the technique has rarely been applied to primary, non-spectral data outside traditional image classification. Omi et al. (1979) used multivariate map clustering on primary variables including steepness, drainage, precipitation, and fault density to demarcate fire management planning zones in the Angeles National Forest in California.

Our objective is to create custom geographic ecoregions which are homogeneous with regard to the growth of woody vegetation. Our ecoregions are based on multivariate geographic clustering of 9 variables important to tree growth in 3 groups - elevation, soil or edaphic factors, and climatic factors. Within soil factors, we have maps of plant-available water capacity, soil organic matter, total Kjeldahl soil nitrogen, and depth to seasonally-high water table. The climatic maps include mean precipitation during the growing season, mean solar insolation during the growing season, degree-day heat sum during the growing season, and degree-day cold sum during the non-growing season. The growing season is defined by the frost-free period between mean day of first and last frost each year.

The Multivariate Geographic Clustering Technique

Maps of each of the nine input variables were generated for the continental United States, each containing 7.7 million cells at 1 km resolution. The geographic multivariate clustering process begins in geographic map space with the nine input maps, then enters statistical data space for the multivariate analysis, and emerges back from data space into geographic space when the final map is re-assembled.



The stack of 9 co-registered maps is disassembled into its component 1-km cells, while retaining the x,y position information for later re-assembly. Each cell, along with its 9 variable values, now becomes an observation in the multivariate statistical analysis. Although we use **GRASS** (1993), **ArcInfo** GRID, Spatial Analyst, or any other raster-based GIS may be used. The nine values are used as coordinates to specify a particular location for each of the 7.7 million sq km cells in a 9-dimensional data space (only 3 dimensions can be shown here). Then, using an iterative convergent procedure running on a **parallel supercomputer**, we divide groups of nearby, similar cells into a selected number of ``clouds" until each of the 1 sq km cells has a cluster assignment. Cells are separated into as many discrete clouds of pixels with similar combinations of values of the 9 initial variables as the user has requested. If more clusters are requested, the variance within each cluster decreases. Finally, the pixels, with their cluster assignments, are re-integrated and assembled back into the map, color-coded by cluster number. Because cells with similar suites of variables that are nearby in data space are also likely to be near each other in geographic space, clusters often form contiguous groups of cells in the final map.

A principal component analysis is performed on the nine variable values associated with each pixel to remove correlations among the input variables, to standardize the mean and variance, and to reduce the dimensionality of the nine original variables to three principal component factors. The k-means clustering algorithm (MacQueen 1967) iteratively changes the cluster assignment of cells until a convergence criterion is met, and then the map is rebuilt.

Data Layers for the National Map of Vegetation Ecoregions Available Soil Water Capacity

This is the map of plant-available soil water capacity, which is the difference between field capacity and wilting point. These data are from the national STATSGO database, developed by the Natural Resources Conservation Service. Soil water data are mapped by integrating downward through all soil horizons in each pedon, and then doing a weighted spatial average over each area component of each soil association polygon. There are over 10 thousand soil polygons in the entire map. Soils in the midwest (centered in Iowa) and in the south have the greatest soil water capacities.

Soil Organic Matter Content

A national map of total organic matter in soil was also developed from the <u>STATSGO database</u>. The color scale ranges from gray sandy soils to dark brown loamy organic peats. Again the midwest stands out, and so does the Okefenokee swamp in south Georgia and the Everglades of Florida.

Total Kjeldahl Soil Nitrogen

A national soil nitrogen map at 1-km resolution was developed from the May 1994 <u>National Soil Characterization</u> <u>Database</u>, linked back to the spatial information in <u>STATSGO</u> using soil taxonomic relationships. Soil nitrogen is high in the deep Mollisols of the midwest and in the Pacific Northwest.

Orographically-Corrected Mean Precipitation During the Growing Season

Orographically-corrected monthly mean precipitation from Chris Daly's PRISM model gives monthly rainfall equivalent at 4x4 km resolution which has been corrected for elevation effects. Monthly values of corrected precipitation are averaged over the days in the growing season for each cell in the map, so that southern cells are averaged over more months than northern cells, for example. The growing season is defined by the frost-free period, and months are linearly prorated for days when the month is not completely frost-free. Rainfall during the active growing season may be most important to growth of vegetation.

Mean Solar Irradiance at the Ground During the Growing Season

This is mean solar irradiance at the ground, from 2 data sources. The first source is NASA GISS data from the ISCCP satellite over 7 years, which includes interception by cloud cover and water vapor; the Pacific Northwest, for example, has relatively low irradiance. This source predicts solar energy interception by a flat plane oriented perpendicularly to latitude. This 1x1 degree map was splined to 20x20 km resolution before use. The second source is the Swift (1976) solar F algorithm, which uses the latitude, slope, and aspect at each cell in the map to calculate the ratio of flat plane solar interception to that of a surface oriented at the actual aspect of the cell. Aspect and slope are calculated from the North American portion of the GTOPO30 global elevation data set. This input map layer is also a weighted mean over the duration of the frost-free growing season at each cell in the map, assuming that it is the solar energy available to vegetation during the growing season that is important to plant growth.

Degree-Day Heat Sum During the Growing Season

This map is a degree-day heat sum above a threshold temperature of 5.55 degrees C, summed only over the growing season at each location - a seasonally-weighted degree-day map.



A series of 12 monthly national mean temperature maps are initially produced at 1-km resolution to generate the degree-day maps. A <u>parallel supercomputer</u> running a <u>regularized spline with tension and smoothing</u> produced one national monthly mean temperature map at each of 12 nodes. Monthly maximum and minimum temperature maps were also generated. The <u>U.S. National 1961 - 1991 Climate Normals</u>, measured at 4,761 National Climatic Data Center meteorological stations, are the <u>initial source of data for the monthly temperature maps</u>. To account for elevation effects on temperature, the adiabatic lapse rate, along with the station elevation from <u>GTOPO30</u>, is used to ``correct" the temperatures measured at the station to an equivalent value for a weather station at mean sea level.

Because the adiabatic lapse rate depends on the amount of moisture in the air, the <u>mean monthly afternoon relative</u> <u>humidity</u> at a number of <u>weather stations</u> is interpolated to generate monthly maps of average relative humidity across the nation. Adiabatic lapse rates are then spatially and temporally (monthly) customized for the sea level adjustments at each location according to the elevation and appropriate humidity conditions at each cell.

National monthly maps are interpolated on these ``sea-level" temperatures, and then temperatures at each cell in the maps are once again ``corrected" back to the appropriate elevation from GTOPO30 using spatially and temporally customized adiabatic lapse rates. A weighted-average of monthly mean temperatures over the frost-free growing season are calculated at each cell in the map to produce the degree-day maps.

Degree-Day Cold Sum During the Non-Growing Season

This map of degree-day cold sum below a 5.55 degree C threshold temperature is the converse of the last one, yet the two variables contain distinct information. Unlike the heat sum map, the cold sum map is averaged over the non-growing season. Plants are affected by temperature while they are growing, but also by how cold it gets while they are dormant.

Statistical Analysis

Principal component analysis on these nine input variables shows that 3 principal component factors explain more than 98% of the variance, and the variables load nicely on each factor, making them interpretable. Factor 1 is mostly associated with solar and elevation, with some influence of precipitation and water table depth - a sort of physiographic axis. Notice that precipitation is inversely related to depth to water table. Factor 2 loads with soil water, organic matter, and nitrogen, making Factor 2 essentially a soil resource axis. Factor 3 is heat and cold sums, inversely loading to create a thermal axis.

This is how the United States appears when clustered in ecological 3-space defined by the three principal component axes collapsed from the nine input variables. Each spot in this data space represents a mean centroid for one of 3000 clusters, and, in this visualization, the size and color of each of the centroids relates to how many of the 1-km cells are members of this cluster. The largest cluster is 22 thousand square kilometers, and the size distribution of clusters is a negative exponential. The largest cluster ``galaxies" are close to the center of the data ``universe". We have repeated this national clustering 5 times, requesting 7000, 5000, 3000, 2000, and 1000 output cluster ecoregions - much finer spatial divisions than provided by classical ecoregion maps.

Multivariate Vegetation Ecoregion Output Maps

This is how the United States appears divided into 3000 ecoregions based on elevation, soil, and climate. This many homogeneous ecoregions are somewhat overwhelming at this scale. Clusters tend to be larger in the central U.S. than other places. Examination of these 3000 ecoregions at smaller scales makes them much more interpretable. Still, we may wish for a way to color clusters not just randomly, but so that each of the colors reflect the values of the input variables within each cluster.

We have 3 principal component factors, and 3 color guns. If we map the 3 factor coordinates at the centroid of each cluster to each color gun, we can create a unique RGB color for each cluster ecoregion which reflects the principal component contributions of variable values within it. Now the map will show the relative importance of each of the 3 suites of variables at each cluster.

Based on the principal component factor loadings, the redder a cluster appears in this map, the higher solar input and elevation, and the drier. Greener areas are lower in soil organic matter, nitrogen, and water-holding capacity. Bluer areas are decreased heat sum, increased cold sum, i.e., colder. So red is hot and dry, green is poorer soil, and blue is cold.

This is the way that the national map of multivariate vegetation patterns appears under the new RGB color scheme. The individual clusters essentially merge with neighbors, and the map changes into a spectrum of color gradients which reflect the dominant suites of variables affecting vegetation growth in each region of the country. The red Southwest is dominated by physiographic factors. The blue Northeast is dominated by thermal factors. The green Southeast has rather poor soils, on the



whole. The upper midwest is very light blue because of the cold continental winter. The Pacific Northwest and the Central California valley are light green - fairly favorable conditions for plants.

If we start to zoom in on the Southeast, we can see the Fall line/Atlantic flatwoods, the Coastal Plain, the Piedmont, the Arkansas Blacklands, and the Ozarks. If we continue to zoom on Tennessee, the whole state appears as shades of green, but we can still see (from east to west) the Appalachians, the Ridge and Valley province, the colder (bluer) Cumberland plateau, the Nashville Basin, the Highland Rim/Pennyroyal plain, the Mississippi uplands, and the fertile light green alluvium of the Mississippi valley.

If we switch back to a random color scheme, we are looking at the same polygons as the last Tennessee map, just colored differently. We're still not close to the full 1-km resolution. There are many clusters in eastern Tennessee, due partly to the elevation gradients present there.

Now what does the United States look like if we **drop** the climate variables and **only** consider elevation and soil factors? Quite different; now spots in Southern Louisiana, Wisconsin, and Maine are all the same color - the same elevation and soil characteristics - but when we included climatic factors, all of these spots diverged radically.

To see any of the cluster maps in more detail, go to http://www.esd.ornl.gov/projects/clustering/.

Comparison with Existing Ecoregion Maps at Finer Scales

The Wisconsin Department of Natural Resources has assembled detailed maps of <u>4 alternative versions of ecoregions for the state of Wisconsin</u>: Omernick's (1987) ecoregions, Albert's (1995) Regional Landscape Units, Bailey's (1984) ecoregions, and Hole and Germain's (1984) Natural Divisions. Wisconsin was clipped from our national map clustered on the nine factors into 1000 pieces; the coarsest clustering we performed. The four existing alternative ecoregion maps for Wisconsin were overlain as vector lines on top of our randomly-colored cluster ecoregions. Although more finely divided than any of the extant ecoregion schemes, many of the borders of the multivariate vegetation clusters are shared with Albert's, Bailey's, and Hole and Germain's ecoregions. Only Omernick's divisions are a poor fit.

Final Comments

Interestingly, when the RGB color scheme is applied to **any** of the cluster maps (i.e., the 7000, the 5000, the 3000 cluster results, etc.), the resultant maps are visually indistinguishable. The national color pattern is the same, even though the underlying ecoregion polygons are completely different. All maps converge on a single picture of the ecological relationships among the variables. This suggests that, after the United States is divided into more than 1000 ecoregions, we have captured most of the national-scale spatial variance in vegetation patterns.

Multivariate geographic clustering can be used as a way to spatially extend the results of simulation models by reducing the number of runs needed to obtain output over a larger area. Simulation models can be run on each relatively homogeneous cluster rather than on each individual cell. The clustered map can be populated with simulated results cluster by cluster, like a paint-by-number picture. This cluster fill-in simulation technique will be used by the Integrated Modeling Project to assess the health and productivity of southeastern forests.

This multivariate geographic clustering technique has several advantages. Clustering is data-driven and empirical. One obtains the same result every time, given the same data and a request for the same number of clusters, in contrast to regions drawn by expert opinion. Users control what data are included for consideration in the clustering process based on what is appropriate for their purposes. Users are also able to select how many homogeneous regions are produced in the final clustered map. Finally, any eclectic combination of continuous variables can be combined to form homogeneous areas on a map.

Acknowledgments

The US Forest Service, Southern Global Change Program supported this work through the Integrated Modeling Project. W.
Mac Post
Was instrumental in the development of the soil nitrogen layer. John Laedlein developed and provided the coverages of the four alternative ecoregion divisions for Wisconsin. Andrew Schultz encoded the parallel clustering algorithm.
Forrest Hoffman
Cooker Loss
W.
Mac Post
W.
Mac Post
West">Mac Post
Mac Post
<a hre

Literature Cited

Albert, D.A. 1995. Regional Landscape Ecosystems of Michigan, Minnesota, and Wisconsin: A Working Classification, United States Department of Agriculture, Forest Service, North Central Forest Experiment Station. St. Paul, Minnesota, 1995. General Technical Report NC-178.

Bailey, R.G. 1983. Delineation of ecosystem regions. Environmental Management 7:365-373.



Bailey, R.G., Avers, P.E., T. King, W.H. McNab, eds. 1994. Ecoregions and subregions of the United States (map). Washington, DC: U.S. Geological Survey. Scale 1: 7,500,000; colored. Accompanied by a supplementary table of map unit descriptions compiled and edited by McNab, W.H., and R.G. Bailey. Prepared for the U.S. Department of Agriculture, Forest Service.

Bailey, R.G. 1995. Description of the ecoregions of the United States. (2nd ed., 1st ed. 1980). Misc. Publ. No. 1391,

Washington, D.C. U.S. Forest Service. 108 pgs with separate map at 1:7,500,000.

Bailey, R.G. 1996. Ecosystem Geography. Springer-Verlag. 216 pgs.

Daly, C., R.P. Nielson, and D.L. Phillips. 1994. A statistical-topographic model for mapping climatological precipitation over mountainous terrain. Journal of Applied Meteorology 33:140-158.

GRASS 4.1 Reference Manual. 1993. U. S. Army Corps of Engineers, Construction Engineering Laboratories, Champaign, Illinois, p. 422-425.

Holdridge, L.R. 1947. Determination of world plant formations from simple climatic data. Science 105:367-368.

Hole, F.D., and C.E. Germain. 1994. "Natural divisions of Wisconsin." Map. Madison, WI: Wisconsin Department of Natural Resources.

MacQueen, J.B. 1967. Some methods for the classification and analysis of multivariate observations. Proceedings of the Fifth Berkeley Symposium on Mathematical Statistics and Probability 1:281-297.

Omi, P.N., L.C. Wensel, and J.L. Murphy. 1979. An application of multivariate statistics to land-use planning: classifying land units into homogeneous zones. Forest Sci. 25(3):399-414.

Swift, L.W., Jr. 1976. Algorithm for solar radiation on mountain slopes. Water Resources Research 12(1):108-112.

Author Contact information:

William W. Hargrove

University of Tennessee
Oak Ridge National Laboratory
GIS and Spatial Technologies Group
Computational Physics and Engineering Division
P.O. Box 2008, M.S. 6274
Oak Ridge, TN 37831-6274
hnw@fire.esd.ornl.gov

Robert J. Luxmoore

Oak Ridge National Laboratory Environmental Sciences Division P.O. Box 2008, M.S. 6038 Oak Ridge, TN 37831-6038 rjl@ornl.gov

Research sponsored by United States Forest Service, Southern Global Change Program under interagency agreement with U.S. DOE. Research conducted at Oak Ridge National Laboratory, managed by Lockheed Martin Energy Corp. under contract DE-AC05-96OR22464 with U.S. DOE.

"The submitted manuscript has been authored by a contractor of the U.S. Government under contract No. DE-AC05-96OR22464. Accordingly, the U.S. Government retains a nonexclusive, royalty-free license to publish or reproduce the published form of this contribution, or allow others to do so, for U.S. Government purposes." For additional information contact:

William W. Hargrove (423) 241-2748 (423) 241-3870 fax hnw@fire.esd.ornl.gov

William W. Hargrove (hnw@fire.esd.ornl.gov)

Last Modified: Wed Apr 1 16:22:29 EST 1998



LEGEND.TXT

.

LEGEND FOR UWGCP WORKING MAPS

Mark Swan 225-3~8-1040

The Nature Conservancy

FEATURES: OVERLYING ONES LISTED FIRST

ELEMENT OCCURRENCE RECO~~S

- * identify by a black streak
- * narrow end is at geographic origin of record
- * direction of thick end identifies major group:

NNE = amphibian

NE = bird

ENE = CCMMUNITY

E = crustacean (crawfish)

ESE = fish

SE = fish "community"

SSE = insect

S = mammal

SSW = mussel

SW = mussel " community"

WSW = nesting site

W = plant

WNW = reptile

NW = rookery

NNW = (no majorgroup)

MAJOR ROADS

* dashed red (over MRLC) or black line (TM)

STATES

* thick black line

COUNTIES

- * thick black text
- * medium black line

RIVERS

* dull blue line (only over MRLC)

PARKS (refuges, WMAs, parks, preserves)

- * some are named
- * narrow black line

SOIL ASSOCIATIONS (state soils)

- * name of most common soil of an association
- * narrow red-brown (over MRLC) or yellow line

GEOLOGY

- * codes (see list below)
- * medium red-brown line
- C Cambrian
- DS Devonian and Silurian
- Ki Cretaceous intrusive rocks
- IKI Trinity group
- 1K2 Fredericksburg Group
- 1K3 Washita Group
- M Mississippian
- 01 Lower Ordovician (Canadian)
- PPl Atokan and Morrowan Series
- Ppla Atokan and Morrowan Series, Jackfork SS
- PP2 Des Moinesian Series
- PP3 Missourian Series
- Oh Holocene
- Op Pleistocene
- Tel Eocene Wilcox Group



- Te2 Eocene Claiborne Group
- Te3 Eocene Jackson Group
- Tm Miocene To Oligocene
- Tpc Pliocene continental
- Tx Paleocene
- uK Upper Cretaceous
- uKl Woodbine and Tuscaloosa groupsuK2 Austin and Eagle Ford Groups
- uK3 Taylor Group uK4 Navarro Group

ECOREGION

* thick white line

UWGCP SUBSECTIONS

* thick pink line

1992 MRLC CLASSIFIED IV~-GERY (green is dominant color)

* Water

11 Open Water -Dark (DULL) BLUE

Developed -DARK BROWN

- 21 Low Density Residential
- 22 High Density Residential -RED
- 23 Commercial/Industrial/Transportation -RED

Barren- - DULL WHITE

- 31 Bare Rock/Sand/Clay
- 32 Quarries/Strip Mines/Gravel Pits
- 33 Transitional

Forested Upland

- 41 Deciduous Forest -LIGHT GREEN
- 42 Evergreen Forest -DARK GREEN
- 43 Mixed Forest MEDIUM GREEN

Shrubland

51 Shrubland

Non-natural Woody

61 Orchards/Vineyards/Other

Herbaceous Upland -YELLOW

71 Grasslands/Herbaceous

Herbaceous Planted/Cultivated -YELLOW

- 81 pasture/Hay
- 82 Row Crops
- 83 Small grains
- 84 Fallow
- 85 Urban recreational Grasses

Wetlands

- 91 Woody wetlands -LIGHT BLUE
- 92 Emerging Herbaceous Wetlands

1999 Landsat IM IMAGERY (red-brown is dominant color)



Appendix 4: Data Gaps, Implications, and Solutions

This appendix should be used as a watch list and tracking tool to identify and address the data gaps encountered during the first iteration of the UWGCP Ecoregional Plan. This section is divided into two main areas, process data gaps and individual/EO data gaps.

Process Data Gaps

Data Gap/cause	Result	Plan Solution	Long-term Solution
Inconsistency in state tracked	Target species may not be	Get expert opinion on spp;	Now that plan has identified
elements	represented by heritage data in	create proto-EOs for element	certain species as targets, strive
	particular state, no EOs may	or population as necessary.	for consistency in tracking
	give misrepresentation that		targets where they occur.
	target is extirpated, outside of		
	range, or is not viable.		
Existing EO records obsolete	Viability status of element	Interview experts on each EO;	Annotate historic records;
	misrepresented; experts may be	provide data to heritage	update viable records in
	forced to note status of element	programs	heritage database; transfer
	not based on recorded data.		proto-records to heritage
			database.
Existing EO records obsolete	On paper these EOs appear to	Gain expert opinion/review on	Move data from a carbon- to a
but occurrence reported as	be historic and may lead to the	each EO as part of viability	more accessible silicon- based
viable upon expert query	conclusion that the target is	process	storage and retrieval system.
	diminishing. When queried,		Use data gap as leverage for
	experts maintain EO is viable.		heritage to ground-truth and
			update EO's in question.
Elements not attributed to	Element appears more viable	Define or adopt population	Add population definitions or
populations; populations not	than it is because of the	specifications for elements and	attribute data to element
defined	accumulated number of EOs,	apply to EOs with expert	records. Update historic
	most of which are historic or in	opinion.	populations and EOs.
	need of updating; e.g., RCWs		
Lack of current data for certain	Large number of elements	Use remote sensing to provide	Additional inventory and
elements	considered unknown for certain	additional data towards expert	updates necessary in NW
	geographic areas; some	decisionmaking.	Louisiana, E Texas,
	elements considered possible		Crosstimbers
	but not confirmed		



Data Gap/cause	Result	Plan Solution	Long-term Solution
Lack of habitat data for certain	Unable to make management	Treat elements as unknown/not	Gather additional habitat data
elements	decisions for elements	viable	on these elements.
Lack of community description to association level; described communities known from geographic areas; no consensus on association-level composition	Inconsistent tracking of community elements across state lines; unable to track or manage for fine-filter communities	Tracking and managing for communities at the group level; begin building association-level community descriptions and status.	Arrive at consensus on association-level communities; describe association-level communities throughout ecoregion.
Need to identify sites for their habitat or target viability potential	Expert review focus on current conditions at site, not historic or potential condition with stewardship program.	Decrease emphasis on updated remote sensing imagery	Attempt longer-range or ideal world view.
Lack of EO specifications and separation data	Inconsistency in EO definitions, understanding and meaning.	Review of all EOs; create standardized proto-EOs	Update heritage database, EO records, strive for consensus within states.
Frequent reclassification of community types and composition elements at all scales.	Confusion over community group, association, or target composition; Community EO disregarded based on obsolete data	Attempted to standardize community group and association makeup at the group level, update compositions when necessary.	Standardize community elements and types; update only on predetermined timeframe, i.e., ever 2 years.

Implications of Process Data Gaps

the long-term solution to solving many of these data gaps call for additional funds provided to heritage programs to complete inventory and to work across state lines—within ecoregions—to track and inventory identified species.

The ecoregional necessity to set community target goals at the group level instead of the association level effected a loss of data at the ecoregional level for states managing communities at the association level. The group goals set for the ecoregion were of little use in Arkansas, where communities were already inventoried and managed at the association level. In fact, the summary of communities to a group level represented a loss of data, though statistics for the ecoregion indicate goals were met for most related groups.



Individual/EO Data Gaps

Data Gap/cause	Result	Plan Solution	Long-term Solution
Lack of EOs and habitat data	Unable to properly manage for	Either use type locality to	Seek data to support
on Fallicambarus jeanae.	species.	create proto-EO or reserve	management regime.
		management specifications	
		until data gap is filled.	
Lack of EOs and habitat data	Unable to properly manage for	Either use type locality to	Seek data to support
on Fallicambarus strawnii.	species.	create proto-EO or reserve	management regime.
		management specifications	
		until data gap is filled.	
Lack of EOs and habitat data	Unable to properly manage for	Either use type locality to	Seek data to support
on Bouchardina Robisoni.	species.	create proto-EO or reserve	management regime.
		management specifications	
		until data gap is filled.	
No data on <i>Hoperius Planatus</i> .	Unable to properly manage for	Either use type locality to	Seek data to support
	species.	create proto-EO or reserve	management regime.
		management specifications	
		until data gap is filled.	
Procambarus regalis only	Unable to properly manage for	Either use type locality to	Seek data to support
known from plowed fields;	species	create proto-EO or reserve	management regime.
best/natural habitat unknown		management specifications	
		until data gap is filled.	
Fallicambarus gilpini habitat	Unable to properly manage for	Either use type locality to	Seek data to support
unknown outside of roadside	species.	create proto-EO or reserve	management regime.
ditches.		management specifications	
		until data gap is filled.	
Fallicambarus caesius habitat	Unable to properly manage for	Either use type locality to	Seek data to support
unknown outside of roadside	species.	create proto-EO or reserve	management regime.
ditches.		management specifications	
		until data gap is filled.	
Antoine River only river in	Elements suspected but not	Use type locality to create	Complete inventory of site.
portfolio that originates in	confirmed.	proto-EOs.	
ecoregion, yet few viable EOs.			
Bell's Vireo.	Last minute addition—not	Last minute addition—not	Add as target for next iteration.
	enough data to list	enough data to list.	



Appendix 5

Ecoregional Targets

Botany Targets

Community Targets

Zoology Targets



Scientific Name	Common name	Fed Status	Current Grank	AR Srank	LA Srank	OK Srank	TX Srank	Final target Status	final distribution	Overall Goal	231A	231B	231C	231D	231E	Rationale	Comments
ASTER PUNICEUS VAR SCABRICAULIS	Rough-Stemmed Aster		G5T 2Q				S2	Т	L	8						taxanomic Qs have been resolved, just a question of how to recognis	no stratification: most occurances in UWCCP; mostly in E. TX & 1parish in LA.
COREOPSIS INTERMEDIA	Golden Wave Tickseed		G3		S2		S3	Т	L	5				3	2	stratify between D&E	
ECHINACEA PURPUREA	Purple Coneflower		G3 G4		S1S2			T	L	5						DZ says important in prairies.	In prairies, woodland edges, openings. more important in xtimbers?
LIATRIS CYMOSA	Gay-Feather	3C	G2				S2		L	8							prairies, sandy/rocky soils
LIATRIS TENUIS	Slender Gay-feather	C2	G3		S1		S2S	Т	L	5							no stratification
PRENANTHES BARBATA	Rattlesnake Root		G2 G3	S1	S1		S2	Т	W	8	3	2		3		more LWGCP; keep as periferal	savanahs, wet woodlands
LEAVENWORTHIA AUREA	Golden Glade Cress	(PS)	G2			S 2		Т	L	12		12				only 3 in AR glades.	well represented in ecoregion should keep; check after Eos
LEAVENWORTHIA TEXANA	Golden Glade Cress	C2	G 1				S1	Т	L	5						no stratification: protect both taxa (leavenworthia) regardless of their names	Pasture seepage areas on ironstone rock in shallow soil from eroding calcareous formations; wf Maher, 1987.
LESQUERELLA ANGUSTIFOLIA	Three-leaved bladderpod		G3			S3		Т	L	10						no stratification	change Srank in OK to S1
LESQUERELLA PALLIDA	White bladderpod	LE	G1				S1	Т	E	5					same habitat as leavenworthia aurea; 2 populations currently exist		alkaline soils; can occur on edge of shrubs, on eocene-age weches formation outrcops in shaded thickets surrounding open glades
STREPTANTHUS MACULATUS	Clasping jewelflower		G3				S2	Т	L	10		2		8		in TX and Ok in sandy soils	on boarder w/ pineytreat as endemic

1	•		-			•				_	_		•				
Scientific Name	Common name	Fed Status	Current Grank	AR Srank	LA Srank	OK Srank	TX Srank	Final target Status	final distribution	Overall Goal	231A	231B	231C	231D	231E	ationale	Comments
STREPTANTHUS SQUAMIFORMIS	Pine-oak jewelflower		G2			S1		Т	L	8		8				rimarily in ouachitas & UWGCP in slopes of pine ak forest; rocky soils	periferal, should still target; should probably be G1, state threatened in AR and OK
SILENE SUBCILIATA	Catchfly	C2	G3		S1		S3	Т	L	5					dr	ry/mesic prairies, open oak savannahs	nonendemic, no stratification
GEOCARPON MINIMUM	(NCN)	LT	G2	S2	S1			Т	L	5					bu	o stratification: a lot of patches at warren prairie ut they're all in 1 location. Some good habitat; ses saline prairies.	saline-alkali soils at edges of highly localized surficial concentrations of sodium and magnesium salts; scattered across savannah-like formations / saline soil prairies: occurs with hypericum gentianoides, plantago pusilla; saxifraga texana; selenia aurea
AMORPHA PANICULATA	panicled indigobush	ו	G3	S1		S1		Т	L	5		2		3	1 S1	1, 1 historical 1 recent record,	2 parishes in LA, doesn't show fidelity to any habitat in particular
ASTRAGALUS SOXMANIORUM	a vetch		G3	S2	S2			Т	L	5		2		2	1 or	nly in 2 ecoregions	D&E in TX, B in B&D in LA; in miller county sandhills in AR
QUERCUS ARKANSANA	Arkansas Oak		G3	S3	S2			Т	L	5		2		3	er	ndemic to ecoregion	
LINDERA MELISSIFOLIA	Pondberry	LE	G2	S2				Т	L	5					ju		seasonally flooded wetlands; sandy sinks,calciferous soils, pond margins, swampy depressions. Perched water tables and in association with other bottomland hardwood vegetation.
CALLIRHOE BUSHII	Bush's poppy mallow		G3			S3		Т	L	5					nonendemic; Grows in open rocky woodlands, edges of glades, and railroad right-of-ways, mostly t		no stratification: better populated in Xtimbers; is definitely in ecoregion though; pretty well distributed in W. OK; is S3 now in OK, going towards S2; unless its common in TX
HIBISCUS DASYCALYX	Neches River mallow	C2	G1				S1	Т	Е	5							no stratification:
THALICTRUM ARKANSANUM	meadowrue	C2	G2 Q	S2		S1	S1	Т	E	12					or	nly in eco in TX, AR in eco +1 in MSRAP	no stratification: 5 counties all in Ecoregion; 1-2 populations

-	•				-		_			-			-	-			-
Scientific Name	Common name	Fed Status	Current Grank	AR Srank	LA Srank	OK Srank	TX Srank	Final target Status	final distribution	Overall Goal	231A	231B	231C	231D	231E	Rationale	Comments
CRATAEGUS WARNERI	Warner's Hawthorne	C2	G2 Q				S2	Т	L	8							no stratification: a lot of hybridization
PARNASSIA GRANDIFOLIA	Grass-of-parnassus		G3 G4			S1	U.E.	Т	L								
AGALINIS AURICULATA	Earleaf false foxglove		G3	S1		S1		Т	L	5						1 occurance 2 individuals+ what's at grandview (whole population)	no stratification: collected from 1 county in ecoregion.
CAREX DECOMPOSITA	Cypressknee sedge		G3		S1			Т	W	5						ephitic, undercollected. on cypress knees. EOs will be captured when capturing cypress communities.	no stratification: only known from 4 counties, 3 definitely in ecoregion; some at grassy lake.
CYPERUS GRAYIOIDES	Illinois flatsedge	C2	G3	S1	S2		S3	Т	W	5						no stratification: 6 O in 2 counties, true range in AR not known, tons in TX	in AR at poison springs and AR Oaks; good represenative species
ERIOCAULON KOERNICKIANUM	small headed pipewort	C2	G2	S2		S1	S1	Т	L	5						no stratification; hope to get 8	ARgot funding to do studies on species; ecology studies; only known in 1 county in this ecoregion, possibly disjunct; 1 popupation all subject to same envr. Stress
SCHOENOLIRION WRIGHTII	Sunnybell		G3	S2S:	3S1			Т	W	5	3	1	1			more in AR than other states in eco	likes saline soils; 5 counties. AR in A, TX in B, LA in B, some in C. more in xtimbers and piney
TRILLIUM TEXANUM	Texas trillium / wakerobin	C2	G2 G3		S1		S2S	(⊤	E	12						close to being an ecoregional endemic, mostly in NE TX	no stratification
CYPRIPEDIUM KENTUCKIENSE	southern lady's slipper	C2	G3	S3	S1	S1	S1	Т	w	10	3	4		3		nonendemic, widespread. D and B but mostly historic; A and B in AR.	gets hammered by collectors; keep in mind as target for adjacent ecoregion; check pineywoods; good populations at natatoch.
XYRIS DRUMMONDII	Drummond's yellow- eyed grass		G3		S3			Т	W	5						DZ wants in for seeps	
Tetragonotheca ludoviciana	Louisiana Square head		G4	S1	S2		S3	Т	L	5						last minute addition	
Talinum rugospermum	Prairie Flame flower		G3 G4	S?	S?		S3	Т	L	5						last minute addition	
Texas proposed species AGRIMONIA INCISA	incised agrimony		G3					Т	W	5					+	nonendemic	no stratification

Scientific Name	Common name	Fed Status	Current Grank	AR Srank	LA Srank	OK Srank	TX Srank	Final target Status	final distribution	Overall Goal	231A	231B	231C	231D	231E	Rationale	Comments
AMORPHA LAEVIGATA CUCURBITA TEXANA VALERIANELLA	smooth indigobush Texas gourd		G3 G3					T T	W	10 5		3		4	3	not in OK, AR, BC not sure where else it would be captured. no stratification	narrowly endemic according to Cortez. D&E in TX, Ok, LA. In OK more in xtimbers. Raised goal to ID data gap. grows on floodplain detritus
FLORIFERA Arkansas Proposed Specie	Cornsalad		G3					T	L	5						no stratification	
Papepema Eringii			G1					Т	L	5							
Parnassia Asarifolia	Kidneyleaf grass-of- parnassus	-	??					Т	L	5							
Calapogon Oklahomensis	Oklahoma grasspink		??					N	L	5							

Element Code	Scientific Name	Gcomname	Element Code in CEGR (group) *this field applies to CEGR only	Classif Code	Distribution	Pattern	Target Stat	Rationale	Comments	Default Conservation Goal	Final Conservation Goal	Final Goal Rationale	Final Comments
320 series	Southeastern Coastal Plain Upland Longleaf Pinelands	Southeastern Coastal Plain Zeric Longleaf Pine Sandhill Pinelands AND Dry-mesic and mesic longleaf pine clayhill, flat, and swale pinelands	7907	320-10, 320-20	periphera I	small patch	Υ	assoc. currently being defined	as	s need	6		EOs are xeric in 231D
365 series	Small Stream Forests	small stream forests	4911, 7976, 7320, 7903, 7980, 7369, 7953, 7900	365-10, 365-20	limited	small patch	Υ	group	lose 7984, 7985, 7407 when moved from group to series; add 7900	91	75		these are big enough in AR to qualify as a matrix. For 365 as a series, approaching large patch size, actually more of a small patch limited.
CEGL002149	Quercus stellata - Quercus marilandica - Quercus velutina - Carya texana / Schizachyrium scoparium Woodland			II.B.2.N. a.25	limited	small patch			changed from endemic to limited	18	0	none in OK = BH	DZ= same as 7900
CEGL003559	Pinus echinata / Quercus incana / Selaginella arenicola ssp. riddellii Woodland	Shortleaf Pine / Bluejack Oak / Riddell's Spikemoss Woodland		II.C.3.N. a.8	limited	large patch	Υ	G2?	not in OK	9	9		DG= 1 goal in 231B is expected for Keys et al 231Ek (subsumed into 231EaM)
CEGL003571	Pinus palustris / Schizachyrium scoparium - Liatris pycnostachya Woodland	Longleaf Pine / Little Bluestem - Cattail Gayfeather Woodland		II.A.4.N. a.22	periphera I	large patch	Υ	G2G3	RT/LS = peripheral to 40; LS = caddo,	18	6	1-200 tops	occurs in transitional zone between longleaf and loblolly. Defined by temperature.
CEGL003693	Quercus arkansana - Quercus incana / Selaginella arenicola ssp. riddellii Woodland	Arkansas Oak - Bluejack Oak / Riddell's Spikemoss Woodland		II.B.2.N. a.15	endemic	large patch	Υ		bossier, more Ige patch	18	18		LS = historic large patch; now fragmented, dependent on soil type
CEGL003836	Arundinaria gigantea ssp. gigantea Shrubland	Giant Cane Shrubland		.g.1	widespre ad	small patch	Υ		using instead of 820-10	9	9		
	Crataegus spathulata - Cornus drummondii - Berchemia scandens Shrubland Baccharis halimifolia - Crataegus berberifolia /	Groundsel-tree - Barberry-leaf Haw / Spikerush		III.B.2.N .a.7	NA		N	LS = not in ecoregion	possible but not described	0	0		keefer praire; possible but not seen yet
	Eleocharis sp Tridens strictus - Euthamia leptocephala Shrubland	species - Spike Triodia - Bushy Goldentop Shrubland		III.B.2.N .g.2	limited	small patch	Υ	G1	changed from endemic to limited	13	13		
CEGL004021	Schizachyrium scoparium - Panicum flexile - Carex cherokeensis Herbaceous Vegetation Schizachyrium scoparium - Marshallia				endemic	small patch	N	ecoregion	possible but not described morris red clay	0	0		keefer praire; possible but not seen yet more in UW but some in WC. In bodcau
CEGL004022	caespitosa - Nemastylis geminiflora Herbaceous Vegetation	Little Bluestem - Puffballs - Celestial-lily Herbaceous Vegetation		V.A.5.N. a.8	limited	small patch	Υ	G1G2	prairies; on old red river deps.	13	13		bayou. BH= not a standalone community in OK. Nemastolis does better there. TF = AR EO is a salt spring; in Saline Parish
	Houstonia rosea / Cladonia spp. Herbaceous	Spikerush species - Narrowleaf Marsh-elder - Saltgrass Herbaceous Vegetation Nuttall's Rayless-goldenrod - Forktip Three-awn - Rose Bluet / Reindeer Lichen species Herbaceous Vegetation		V.B.2.N.	endemic	small patch small patch			TF = 231B or D dry phase saline; treating as limited (see distr)	25 13	15 13		downslope from dry saline prairie; geologically limited

Element Code	Scientific Name	Gcomname	Element Code in CEGR (group) *this field applies to CEGR only	Classif Code	Distribution	Pattern	Target Stat	Rationale	Comments	Default Conservation Goal	Final Conservation Goal	Final Goal Rationale	Final Comments
	-	Chinquapin Oak - Shumard Oak - Nutmeg Hickory		I.B.2.N.		large	V	0000		depe nds on size	40		
CEGL004414	Carya myristiciformis Forest	Forest		a.101 V.B.2.N.	endemic	patch small		G2G3 rank info needed from	TF = Ige patch	type	18		
	Thalia dealbata Herbaceous Vegetation Panicum virgatum - Tripsacum dactyloides			e.9	limited	patch	Υ	OK	not in eco in OK	13	13		none in OK
CEGL004624	Grand Prairie/Big Barrens Herbaceous Vegetation Quercus shumardii - Fraxinus americana -	Switchgrass - Eastern Gammagrass Grand Prairie/Big Barrens Herbaceous Vegetation		V.A.5.N. a.4	limited	small patch	Υ	G2?	changed from endemic to limited	5	5		doubt this type occurs in ecoregion
	Carya myristiciformis / Viburnum dentatum / Carex cherokeensis Forest			I.B.2.N. a.40	endemic		N		possible but not described	0	0		cooke mtn. Calcareous forest; not in ecoregion; possible but not described.
CEGL007272	Quercus shumardii - Quercus pagoda - Fraxinus americana / Ostrya virginiana - Cornus florida / Trillium Iudovicianum Forest Celtis laevigata - Gleditsia triacanthos -	Shumard Oak - Cherrybark Oak - White Ash / Eastern Hop-hornbeam - Flowering Dogwood / Louisiana Trillium Forest		I.B.2.N. a.40	limited	large patch	Υ	G1	LS = changed from endemic to limited	13	5		
	Sapindus saponaria var. drummondii / Lithospermum tuberosum - Carex willdenowii Forest			I.B.2.N. d.8	limited	small patch	N		not in ecoregion; in copenhagen in E central.	0	0	unsure until more data on eco is found out.	
	Crataegus opaca - Crataegus viridis Forest	Western Mayhaw - Green Hawthorn Forest			limited	small patch	Y		RT = typical mayhaw pond	13	5		RT =on upland landscapes w/ depressions, old stream channels & oxbows, windblown depressions wet in dry/mesic areas.
	Pinus taeda - (Pinus echinata) - Quercus alba - Carya alba / Acer leucoderme Forest	Loblolly Pine - (Shortleaf Pine) - White Oak - Mockernut Hickory / Chalk Maple Forest		I.C.3.N. a.24	limited	large patch	Υ	G2G3	LS =not in LA; more in LWGCP most likely limited;	18	9		DG changed from endemic to limited based on subsect
CEGL007549	Quercus lyrata - Quercus phellos - Ulmus americana / Rhynchospora spp. Forest Schizachyrium scoparium - Sporobolus	Overcup Oak - Willow Oak - American Elm / Beaksedge species Forest		I.B.2.N. e.15	endemic	small patch	Υ		composed of general	13	9		
	puberula Wooded Herbaceous Vegetation	Little Bluestem - Tall Dropseed - Hairy Fimbry Wooded Herbaceous Vegetation		V.A.6.N. q.101	endemic	small patch	Υ	G1G2	RE 370-30 not in assoc list from 9/15	25	25		klimer prairie dominant in Xtimbers.
	Schizachyrium scoparium - Sorghastrum nutans - Echinacea pallida - Dalea purpurea Herbaceous Vegetation	Little Bluestem - Yellow Indiangrass - Pale Purple Coneflower - Purple Prairie-clover Herbaceous Vegetation		V.A.5.N. a.8	endemic	large patch	Y			depe nds on size type	13		could be there in OK but hasn't been seen yet.
	Sorghastrum nutans - Andropogon glomeratus - Silphium laciniatum Herbaceous Vegetation	Yellow Indiangrass - Bushy Broomsedge - Compass Plant Herbaceous Vegetation		V.A.5.N. a.8	endemic	small patch	Y	G1?		depe nds on size type	25		

Element Code	Scientific Name	Gcomname	Element Code in CEGR (group) *this field applies to CEGR only	Classif Code	Distribution	Pattern	Target Stat	Rationale	Comments	Default Conservation Goal	Final Conservation Goal	Final Goal Rationale	Final Comments
CEGL007775	(Quercus muehlenbergii) / Carex cherokeensis -	Shumard Oak - Nutmeg Hickory - (Chinquapin Oak) / Cherokee Sedge - Yellow Indiangrass Woodland		II.B.2.N. a.21	endemic	small patch	Υ	G1	RT = unknown toTX border around blacklands?; LS = unsure of in LA	depe nds on size type	25		ould exist in theory; not seen though possible in OK.
CEGL007777	Schizachyrium scoparium Woodland	Post Oak / Longleaf Spikegrass - Little Bluestem Woodland		II.B.2.N. a.25	endemic	small patch	Υ	G2?		depe nds on size type	25		
CEGL007778	Celtis laevigata / Glyceria striata - (Carex cherokeensis) Riparian Blackland Woodland Maclura pomifera - Diospyros virginiana / Glyceria striata - (Carex cherokeensis)	American Elm - Green Ash - Sugarberry / Fowl Mannagrass - (Cherokee Sedge) Riparian Blackland Woodland Osage-orange - Eastern Persimmon / Fowl		II.B.2.N.	endemic			G1?	TF. DZ confirm?	25	15		
CEGL007779 CEGL007797	Sedum pulchellum - Calamintha arkansana - Sporobolus vaginiflorus Herbaceous Vegetation	Mannagrass - (Cherokee Sedge) Woodland Widow's-cross - Low Calamint - Poverty Dropseed Herbaceous Vegetation			endemic periphera I	small? small patch		G2? G1	TF. DZ confirm? on boundary.	2525	15 10	RT = 7 known total	RT = formation its on straddles WGC
CEGL007798		Shortleaf Pine - Loblolly Pine - Post Oak / Eastern Red-cedar / Roughleaf Dogwood Forest		I.C.3.N. a.13	limited	small patch	Υ	G1Q	RT = glade openings border; more like G2	25	9	changed from	may not all be pristine but there's a lot. Treat as G2
CEGL007800	stellata - Carya texana Woodland Juniperus virginiana - Maclura pomifera /	Shortleaf Pine - Southern Red Oak - Post Oak - Black Hickory Woodland		II.C.3.N. a.11	limited	large patch	Υ	G1	Historic condition of shortleaf	18	18	endemic to limited based on Ecoreg conf	LS = historic woodland; don't know if any are left out there; will be a restoration effort
CEGL007812	Senecio tampicanus Wooded Herbaceous	Eastern Red-cedar - Osage-orange / Sideoats Grama - Stiff Greenthread - Great Plains Groundsel Wooded Herbaceous Vegetation		V.A.6.N. q.101		small patch	Υ	G1?		25	25	TF	BH = not a natural community in OK; something like that exists, but more as an old field in process of conversion.
												western moist lower slope forest adjust other baygall assoc. upwards to	
CEGL007874	Viburnum nudum var. nudum - Myrica cerifera - Smilax laurifolia Shrubland Fraxinus americana - Celtis laevigata - Nyssa	Southern Wild Raisin - Wax-myrtle - Blaspheme- vine Shrubland		III.A.2.N .i.3	endemic	small patch	N	G1?	RT = depauperate baygall? RT/LS =can't be endemic if in 40/41;	0	0	•	rare community or depauperate example of baygall?
CEGL007897 CEGL007900	sylvatica - Quercus shumardii - Ulmus	White Ash - Sugarberry - Blackgum - Shumard Oak - American Elm Forest		I.B.2.N. a.40 I.B.2.N. a.41	limited	large patch		G2G3 LS = not in ecoregion	general calcarous forest possible but not described	18	9	based on Ecoreg conf	LS = W. LA; mesic calcarous clays defined from copenhagen, not seen in 40 though possible

			Element Code in		uo		at			Default Conservation Goal	servation Goal		
Element Code	Scientific Name	Gcomname	CEGR (group) *this field applies to CEGR only	Classif Code	Distribution	Pattern	Target Stat	Rationale	Comments	Default C	Final Conser	Final Goal Rationale	Final Comments
CEGL007907	(Pinus palustris) - Quercus stellata - Quercus marilandica - Carya texana / Tragia urens Woodland			II.B.2.N. a.25	endemic	small patch		LS = definitely not.	consider using grp; RT = no need to go to group	0	0		RT = oak dominated dry ridgetops not to far outside of UW but there, ie sandhills in sabine NF
CEGL007950	rubra) / Carex digitalis - Geum canadense Silty Bottomlands Forest	Cedar Elm - Sugarberry - (Slippery Elm) / Slender Wood Sedge - Canada Avens Silty Bottomlands Forest Cherrybark Oak - Sweetgum / Cedar Elm -		I.B.2.N. d.8	endemic	large patch	Υ	G2G3?	RE derived from	18	18		
	Ulmus crassifolia - Celtis laevigata - Carex	Sugarberry - Cherokee Sedge West Gulf Coastal Plain Transition Bottomland Forest		I.B.2.N. d.16	limited	large patch	N	G2G3?	RT data? Descr. From 1 plot. run-of-the-mill stuff,	18	0		RT = similar to 7950; small stream bottoms
CEGL007955	virginiana - Sabal minor Calcareous Sideslope Forest	Loblolly Pine - (Water Oak, Oak species) / Eastern Hop-hornbeam - Dwarf Palmetto Calcareous West Gulf Coastal Plain Transition Sideslope Forest		I.C.3.N. a.24	endemic	small patch	N	G2G3	nothing special; RT says take off. (maybe add to group)	25	add to grp.		
CEGL007956		Post Oak - Cedar Elm - Black Hickory / Cherokee Sedge - Sharp-scale Sedge Calcareous Woodland		II.C.3.N. a.12	limited	small patch	N	G1	RE = not as a G1; not in TX	0	0		not in ecoregion. Changed from endemic to limited based on subsectconf
	lanceolatus Wet-Mesic Blackland Prairie	Winged Loosestrife - Beaked Panicgrass - Swamp Aster Wet-Mesic Blackland Prairie Temporarily Flooded Herbaceous Vegetation		V.A.5.N. a.4	endemic	small patch	Υ	GHG1?		25	25		
CEGL007963	integrifolium - Panicum anceps - (Carex cherokeensis, Festuca arundinacea) Mesic Blackland Savanna	Southern Red Oak - Pecan / Prairie Rosinweed - Beaked Panicgrass - (Cherokee Sedge, Tall Fescue) Mesic Wooded Herbaceous Vegetation Cherrybark Oak - (Pecan) / Possum-haw /		V.A.5.N. a.8	endemic	large patch	Υ	G1	TF reviewed	18	18		
CEGL007964	decidua / Carex cherokeensis - Leersia virginica Mesic Blackland Woodland	Cherokee Sedge - White Cutgrass Mesic Blackland Woodland Durand Oak / Eared Goldenrod - Nuttall's			endemic	large patch small -	Υ	G1?	possible but not described in OK	18	18		possibly in OK, not actually seen/documented
CEGL007966	Ravine Woodland	Deathcamas Mixed Herb Dry-mesic Blackland Ravine Woodland Ashe's Juniper Dry Chalk Outcrop Woodland		II.A.4.N.	endemic endemic	large patch small		G1? G1	TF. DZ confirm?	25 25	15 25		
	Quercus muehlenbergii - Schizachyrium	Asine's Jumper Dry Chank Outdrop Woodland Chinquapin Oak - Durand Oak / Fragrant Sumac / Rough Blazingstar - Meadow Garlic - Little Bluestem Woodland		II.B.2.N.	endemic	small		G2	TF reviewed	25	25		
	Schizachyrium scoparium Limestone Glade	Upper West Gulf Coastal Plain Limestone Glade Little Bluestem - Big-head Pygmy-cudweed Gravel		V.A.6.N.		small patch small	Υ	G2	note: "OC" type	25	25		TF
	Quercus alba - Carya alba - Fraxinus	Glade White Oak - Northern Red Oak - White Ash / Eastern Hop-hornbeam / Giant Cane / Wild			endemic		Y	G1?	note: "OC" type	25	25		
CEGL007971	kentuckiense Mesic Ravine Forest Quercus incana - Quercus margarettiae -	Comfrey - Green Dragon - Southern Yellow Lady's- slipper Mesic Calcareous Ravine Forest Bluejack Oak - Sand Post Oak - (Shortleaf Pine,		I.B.2.N. a.26	endemic	large patch	Υ	G2	LS = not a lot of	18	18		TF set final goals.
	Schizachyrium scoparium Dry Sandhill	Bruejack Oak - Sand Post Oak - (Snortlear Pine, Arkansas Oak) - Little Bluestem Dry Sandhill Woodland		II.B.2.N. a.15	endemic	large patch	Υ	G2?	difference between this and 3693	18	18		RT =dry on edge of post-oak savannah

			Element Code in CEGR (group) *this		Distribution	ərn	et Stat	Rationale		Default Conservation Goal	Conservation Goal		
Element Code	Scientific Name	Gcomname	field applies to CEGR only	Classif Code	Distr	atte	Target	Ratic	Comments)efa	Final	Final Goal Rationale	Final Comments
	Aristida (longispica, purpurascens, oligantha) -	Geomianie	CEGIK OIIIy	Code			_	L.	Comments			Nationale	Tillal Collinetts
	Krigia occidentalis - Ambrosia artemisiifolia					small							
	Xero-Hydric Saline Soil Prairie CAREX LURIDA - ANDROPOGON				endemic	patch	Υ	G1G2		25	25		
	GLOMERATUS - SARRACENIA ALATA -												
	SYMPHYOTRICHUM PUNICEUS VAR.												
		Sallow Sedge - Bushy Broomsedge - Trumpet							RT = cross-timbers				
		Pitcherplant - Purple-stem American-aster -		V.A.5.N.	periphera		.,	0.4	description; treat as	0.5	_		
CEGL008417	VEGETATION	Southern Whitetop Herbaceous Vegetation		m	l	patch	Υ	G1	peripheral	25	3		
	ARISTIDA LONGESPICA - SCHIZACHYRIUM								may only be AR;				
		Slimspike Three-awn - Little Bluestem - Rough		V.A.6.N.		small			4274 c/b LA				
		Buttonweed Saline Herbaceous Vegetation		q	limited	patch	Υ	G1G2	version	13	7		
	SPOROBOLUS CLANDESTINUS -												
	CALAMINTHA ARKANSANA - CAMASSIA SCILLOIDES - SABATIA CAMPESTRIS -												
	TALINUM CALYCINUM - LICHENS	Secret Dropseed - Low Calamint - Atlantic Camas											
	NEPHELINE SYENITE HERBACEOUS	Texas-star - Limestone Fameflower - Lichens		V.D.2.N.		small							
CEGL008421	VEGETATION	Nepheline Syenite Herbaceous Vegetation		d	endemic	patch	Υ	G1		25	25		
	DELPHINIUM CAROLINIANUM NEPHELINE SYENITE WOODED HERBACEOUS	(Post Oak) / Little Bluestem - Eastern Speargrass - Arrowfeather Three-awn - Prairie Larkspur Nepheline Syenite Wooded Herbaceous Vegetation		V.A.6.N.		small patch	Y	G1		25	25		
	Southeastern Coastal Plain Xeric Sandhill	Southeastern Coastal Plain Xeric Sandhill	7973; 3693; 7972;	Ч	Criderino	small	•	01		20	20	xeric sandhill	
	Woodlands and Forests	Woodlands and Forests	3559	305-10	endemic	patch	Υ	group	sandhill community	100	50	communities	treating as small-patch
		Southeastern Coastal Plain Dry-mesic Oak	4540 0444 0445			large				- 4			
	Forests and Woodlands Southeastern Coastal Plain Xeric Shortleaf	Forests and Woodlands Southeastern Coastal Plain Xeric Shortleaf Pine /	4543, 8414, 8415	305-20	endemic	patch large	N	group	oak dominated	54	50		common oak community.
	Pine / Hardwood Forests and Woodlands	Hardwood Forests and Woodlands	0	305-40	endemic	patch	N			0	0		
			4713, 7947, 4444,			-							
	•	Southeastern Coastal Plain Dry-mesic Shortleaf	7525, 7499, 7800,		l	large				0.0			at 1,000 acres we don't need that many, need
	Pine / Hardwood Forests and Woodlands Southeastern Coastal Plain Dry-mesic Loblolly	Pine / Hardwood Forests and Woodlands	7957	305-50	endemic	patch	Y	group	combined w/ 305-	90	42		multiple viable examples more.
	,	Pine / Hardwood Forests	7948, 7957, 7528	305-60	endemic	large - matrix	Υ	305-50	50	54			
	Southeastern Coastal Plain Upland				3					`			
	Mesic/Acidic Mixed Hardwood Forests and	Southeastern Coastal Plain Upland Mesic/Acidic				large							
CEGR031010	Hammocks	Mixed Hardwood Forests and Hammocks	7208, 7959	310-10	endemic	patch	Υ	group		72	70	1	weighted 231D.
	Southeastern Coastal Plain Upland Calcareous	Southeastern Coastal Plain Unland Calcaroous	7207; 7971, 7897;			small						not necessarily	7897 = not bottomland; more upland. 7524 =
	•	Mixed Hardwood Forests		310-20	endemic		Υ	group		90	70	less fire	upslope from 7207
			,					Jr					.,,
													in AR on terraces along Ouachita (also falcon
		Southeastern Coastal Plain Wet Hardwood	7974 7064	220.40	ande	motri:-	\ <u>'</u>	aroun		20			bottomsin stream floodplain; in LA at LAAP
CEGR033040	Southeastern Coastal Plain Upland Depression	Flatwoods Southeastern Coastal Plain Unland Depression	7371, 7961	330-40	endemic	matrix small	Ϋ́	group	changed from	20	55	D	broader open woodland flatwood.
	·	Forested Ponds	7386, 7363	340-10	limited	patch	Υ	group	endemic to limited	50	20		
13-500-0.10			130, . 000	15.5.0		1-2.511		13. Jak					

Element Code	Scientific Name	Gcomname	Element Code in CEGR (group) *this field applies to CEGR only	Classif Code	Distribution	Pattern	Target Stat	Rationale	Comments	Default Conservation Goal	Final Conservation Goal	Final Goal Rationale	Final Comments
	Southeastern Coastal Plain Emergent Ponds and Marshes	Southeastern Coastal Plain Emergent Ponds and Marshes	4139	345-30	endemic	small patch		covered by 385-10	default too large	25	0	if we cover bottomlands we will cover this in 385-10	0447 each as consists from weeded occu
CEGR034710	Southeastern Coastal Plain Herbaceous Seepage Bogs	Southeastern Coastal Plain Herbaceous Seepage Bogs	7974; 8417; 4916	347-10	endemic	small patch	Υ	group	saline prairie	75	22	8417 endemic to 231E	8417 seen as separate from wooded seep. 4916 not in LA7974 present in AR as Traskwood seep
CEGR035010	and Barrens	Southeastern Coastal Plain Carbonate Glades and Barrens Southeastern Coastal Plain Salt Glades and	7967, 7812, 7969, 7970 7979, 8419, 3904,	350-10	endemic	small patch large &	Υ	group	7970 added from 350-20 large in AR, small	100	20		these become more bare rock further west. Weches should definitely be in there.
CEGR035030	Barrens	Barrens	4274, 4171, 8418	350-30	limited	small	Υ	group	in LA	78	14		
CEGR035040	Southeastern Coastal Plain Nepheline Syenite Glades and Barrens Southeastern Coastal Plain	Nepheline Syenite Herbaceous Glades	8422, 8421 3879, 7798, 8420,	350-40	endemic	small	Υ	group/assoc		50	2		only 2 in existance
CEGR035730	Circumneutral/Basic Upland Forests and Woodlands Southeastern Coastal Plain Baygalls and	Southeastern Coastal Plain Circumneutral/Basic Upland Forests and Woodlands Southeastern Coastal Plain Baygalls and	7963, 4414, 7968, 7964, 7956, 7775, 7982, 7474, 3530,	375-30	limited	small to matrix small	Υ	group	set goals same as 375-20		52	mix of size types	A, B,C= small patch; F=matrix. D = 5 for LA, 15 for TX need largest blocks for highest quality. Ross
CEGR036010		Bayheads		360-10	endemic	patch	Υ	group		150	60	made one 365	foundation (AR) has 1~ 40acres
CEGR036510	Hardwood Small Stream Forests	Southeastern Coastal Plain Loblolly Pine – Hardwood Small Stream Forests	7910, 4911, 7990 7407, 7369, 7985,	365-10	endemic	large patch	N	in 365 series		36	0	series.	added 7990 from 340-50
CEGR036520	Southeastern Coastal Plain Mixed Hardwood Small Stream Forests	Southeastern Coastal Plain Mixed Hardwood Small Stream Forests	7984, 7903, 7320, 7980, 7953, 7976 8420, 7962, 4624,	365-20	endemic	large patch	N	in 365 series		162	0		
CEGR037520	Southeastern Coastal Plain Calcareous Patch Prairies	Southeastern Coastal Plain Calcareous Patch Prairies	4022, 4021, 7769,	375-20	limited	small to matrix	Υ	group	V	ery hiç	52	mix of size types	A, B,C= small patch; F=matrix. 7774, 7768, 7769 blacklands. D = 5 for LA, 15 for TX
CEGR037530	Southeastern Coastal Plain Circumneutral/Calcareous Prairie-Associated Upland and Slope Forests and Woodlands Southeastern Coastal Plain Patch	Southeastern Coastal Plain Circumneutral/Calcareous Prairie-Associated Upland and Slope Forests and Woodlands Southeastern Coastal Plain Patch Circumneutral		375-30		lamell .	Υ						
CEGR037540	Woodlands and Forests	Forests	8444, 7318, 7779, 7780, 7778	375-40	endemic	small patch matrix/	Υ	group		25	35	mix of size types	C, D = large patch F, B = small patch
CEGR038510	Southeastern Coastal Plain Backswamp/Slough Floodplain Forests	Floodplain Forests	7429, 2419, 7434, 7422, 2420 7426, 7989, 7988, 7981, 7921, 7370, 4619, 2424, 7142,	385-10	endemic	large patch	Y	group	such a broad group need Igr goals		23		river corridorstill need unit of measurement
		Southeastern Coastal Plain Bottomland Hardwood Forests Southeastern Coastal Plain Circumneutral/Calcareous Bottomland Hardwood Forests	7952, 7869, 7921,	385-20 385-35	limited	matrix/ large patch	Y	group			23		
CEGR038530		Southeastern Coastal Plain Riverfront and Levee	2431, 7983, 7987, 4618, 7841, 7335,		endemic	matrix/ large patch	Υ	group	many types never resolved in classification		40		TF=riverfront communities not as common as in MSRAP; incorporate into bottomlands; use 8 in each associaton w/ matrix-forming bottoms

Element Code	Scientific Name	Gcomname	Element Code in CEGR (group) *this field applies to CEGR only	Classif Code	Distribution	Pattern	Target Stat	Rationale	Comments	Default Conservation Goal	Final Conservation Goal	Final Goal Rationale	Final Comments
	Eastern Wide Ranging Open Marshes and		4527, 7835, 4323,		widespre								
CEGR048010		Eastern Wide Ranging Open Marshes and Ponds		480-10		matrix		group		70	15		covers beaver ponds and sloughs
CEGR051010	Cross Timbers Oak Forests and Woodlands	Cross Timbers Oak Forests and Woodlands	4938, 2324, 2147	510-10		matrix	Y	group		72	10		
CE C D C E CO 4 O	Connetical and Tallers of Class Braining	Connection have Tallemann Clay Desiring	2047	500.40		small					40		
CEGR052010	Crosstimbers Tallgrass Clay Prairies	Crosstimbers Tallgrass Clay Prairies	2217	520-10		patch	Y	group	treat as peripheral	50	10		
CEGP059010	Great Plains Herbaceous Aquatics	Great Plains Marshes and Open Ponds	4529, 2281		widespre ad	patch		group			6		
	Miscellaneous Wide-ranging Aquatic Shrub	Great Flains Marshes and Open Folius	4023, 2201		widespre	•	'	group			v		
CEGR082010		Eastern Wide-ranging Shrub Swamps	3836	820-10		patch	Υ	group			15		

Scientific Name	Comon name	Fed Status	Current Grank	AR Srank	LA Srank	OK Srank	TX Srank	AR Eco Dist	LA Eco Dist	OK Eco Dist	TX Eco Dist	Final Eco Dist	Final Targ Stat	Final Comments	Overall Conservation Goal	Rationale & Data Gaps
PLETHODON KISATCHIE	Louisiana Slimy Salamander		G2 G3 Q		S1S2	<u>)</u>			L			L	Т	should stay as target. Habitat: southern temperate evergreen/hardwood forests protected from fire, high humidity, confined to ravines or hillsides w/ leaf cover.	6	4 viable targets total; 6 would be applicable; mostly Louisiana, 2-3 records, unsure of managed area status.
HYLA AVIVOCA	Bird-Voiced Treefrog		G 5	S2?		S2		L	P	L		L	Т	Found mostly in high qual cypress byous, fragmented west of MS. 1 Population around Lorance creek, 1 in southern 1/2 of McCurtain county, also along Little River. Found at Little River, 231eb, Ai, EaM, El, Ec.	5	protecting G5 that's periferal but is indicator of good habitat.
RANA AREOLATA	Crawfish Frog		G4				S3		W	W		W	Т	Some widespread declines in LA/piney; Known from Warren Prairie in AR; In prairies, woodlands, brushy fields in hardpan clay soils in low wet areas.	5	Consider as non-endemic G3
ELANOIDES FORFICATUS	Swallow-Tailed Kite		G 5		S1S2	SH	S2B					L	Т	LA has Ige nesting population. known from Pond Creek Bottoms & Sulfur River.	5	guild species for large EOs100,000 acres or more
STERNA ANTILLARUM ATHALASSOS	Interior Least Tern	PS: LE		S2B	S1B		S1		W	L		L	Т	beaches, sandbars, sandy areas along rivers; FWS calls for 150 nesting adults along AR R., 300 along Red R.; essential breeding habitat = riverine sandbars, river channel envir100% dependent for food and nesting.	all viable	may be just 1 population; conserving this species means dealing w/ USACE; however it is protected. by stream; restoration will call for more than 1
PICOIDES BOREALIS	Red Cockaded		G3				S2B			W		L	Т	units. Needs some restoration sites in AR, possibly in TX. Nonendemic G3; substantially declining in BBS; will give us need to protect mature pine woodlands. 1 in bellsenthal; population to N that potlatch is working on,	all	60 populations?
LIMNOTHLYPIS SWAINSONII	Swainson's Warbler		G4	S3B	S4B	S1B	S3B	L	P	L	L	L	Т	3 in AR; Warren, Kingsland, & Grandview Prairie. 2ndary growth, dense swamps; like canebrakes; damp bottomland hardwoods or dense understory w/ little herbaceous ground cover.	5	Keep as guild bird for oak/gum/cypress, also highy priority for PIF
AIMOPHILA AESTIVALIS	Bachman's Sparrow		G3	S3B	S3	S2?			P	L		W	Т	Should occur w/ RCW but not in old trees like RCW. dropping out in BBS trends, substantial declines; picked up in LRWR.	5	OK w/ younger trees open forest w/ clearcut. pine savannahs, undergrowth; mature open pine forests w/ dense grasses & forbs
AMMODRAMUS HENSLOWII	Henslow's Sparrow		G4	S1B,	S3N		S2S3	N	Р			L	Т	wintering bird; esp s. of ecoregion; WH reports it S of Texarkana.	5	wet weedy fields, drier grassy areas

Scientific Name	Comon name	Fed Status	Current Grank	AR Srank	LA Srank	OK Srank	TX Srank	AR Eco Dist	LA Eco Dist	OK Eco Dist	TX Eco Dist	Final Eco Dist	Final Targ Stat	Final Comments	Overall Conservation Goal	Rationale & Data Gaps
					_									most likely only in Red R. Red White, AR rivers: a large		difficulties in aquatics is they're only going
SCAPHIRHYNCHUS														river fish; threats include damming. Likes strong		to be found in sections anywaystreams
PLATORYNCHUS	Shovelnose Sturgeon		G4	S3?	S4	S1	S4	L	W	L	L	L	Т	current over gravel/sand, high turbidity tolerant.	5	broken up. 5 segments of 1 EO
POLYODON SPATHULA	Paddlefish		G4	S2?	S3	S1S	2 S3		W			L	Т	large, low-gradient rivers; strongly migratory, likes gravel substrate. Red, Ouachita, AR, Saline	5	
LEPISOSTEUS	Southwest Alligator		0.5										_	and the Prooffice and a state of the latest Proof 1997 at 1997		
ALOSA ALABAMAE	Gar Alabama Shad	С	G5 G4	S2	S4S5	S2	S4		W			W	Т	no indication species still breeding, hit/miss? Only tracked anadromous fish in ecoregionbig river fish; distribution transverse across AR, couple for upper ouachita.	5 4	Possibly only western population remaining is in Ouachita R. above Rimmel damneeds management plan.
														essentially endemic; habitat Runs and pools of creeks		
NOTROPIS														and small to medium, shallow flowing rivers with		
ATROCAUDALIS	Blackspot shiner		G4	S3	S3S4			L	L	L	L	L	Т	bottom ranging from sand, gravel, and mud to rubble	5	
NOTROPIS BAIRDI	Red River shiner		G3	SH			S3		L	L	L	L	T	populations, looks like main stem; 5 sections of the main stem	5	
NOTROPIS HUBBSI NOTROPIS MACULATUS	Blacknose Shiner Taillight Shiner		G3 G5		S2	S1 S1	S1		E W			W	Т	almost regional endemic; 10 populations common in ouachita and red drainage; mostly a tributary fish? Not really a mainstem fish, intolerant of silt?historically mainstream now confined to tributaries	2	
NOTROPIS SHUMARDI	Silverband shiner		G5			S2			W			W	Т	split between 2; good reps in different parts of eco. Shumardi only in red while maculatus only in ouachita	2	
HYBOPSIS AESTIVALIS australis	Speckled Chub											L	Т	australis is only ssp. In ecoregion, in Red R.	5	
CYCLEPTUS ELONGATUS	Blue Sucker		G4	S2	S2S3	S3			W			W	Т	big river fish guild	8	
NOTURUS ELEUTHERUS	Mountain Madtom		G4 G3			S2			W			W	Т	disjunct on OK/AR otherwise not out of MS; prefers large streams, fast/clear sections, possibly get 5 separate streams.	5	
	Western Starhead Topminnow		G3 G4 Q			S2			Р			Р	Т	still part of the guild, slow-moving water, large river	5	
CRYSTALLARIA ASPRELLA p5-zootarglist	Crystal Darter		G3	S2?		S1			W			L 2/7/0	Т	indicative of large clear streams, clean sand/gravel	8	2of 5

		10	ank					st	st	st	st	Dist	Stat		Conservation	
Scientific Name	Comon name	Fed Status	Current Grank	AR Srank	LA Srank	OK Srank	TX Srank	AR Eco Dist	LA Eco Dist	OK Eco Dist	TX Eco Dist	Final Eco	Final Targ	Final Comments	Overall Co Goal	Rationale & Data Gaps
AMMOCRYPTA CLARA	Western Sand Darter		G3	S2?	S2	S2?			W			W	Т	tributary of Ouachita	6	
MYOTIS AUSTRORIPARIUS		C2		S2?		S1	S3			L		L	Т	in Pond Creek bottoms	5	
CORYNORHINUS RAFINESQUII	Southeastern Big- Eared Bat		G3 G4	S2		S1	S3		W	Р		W	Т	at LAAP	5	
URSUS AMERICANUS	American Black Bear	(PS)	G5			S1				W		W	Т	indicator/large mammal/potential for reintroduction	4	
SPILOGALE PUTORIUS	Eastern Spotted Skunk		G5		S2	0.4			W	Р		W	Т		5	
FELIS CONCOLOR	Mountain Lion	(PS)	G5			S1			W				N			
FELIS CONCOLOR CORYI	Florida Panther		G5T 1		SH								N	maybe for extirpated list; need to reintroduce on large landscape		hardwood bottomlands, mixed hardwood/pine, oak/pine, wet prairie; large acreage range
MACROCLEMYS TEMMINCKII	Alligator Snapping Turtle		G3 G4		S3	S2	S3		W	ı		W	Т		5	
PITUOPHIS MELANOLEUCUS RUTHVENI	Pine Snake		G4T		S2S3		S2		P	_		P		only 4 viable exant populations known.		populations in area that will be managed as part of LWGCP.
ORCONECTES MALETAE	Crayfish		G2		S2		02		•			L	Т	LA species; listed as G2, not necessarily AR endemic. Almost all LA endemic; mostly in in lower gulf. One record from Upshur county TX.	all viable	
PROCAMBARUS ELEGANS	Crayfish		G4		S2				E			Е	Т	mostl likely endemic, stream species	5	
PROCAMBARUS GEMINUS	Crayfish		G3 G4		S2S3	3			E			Е	Т	could be endemic; sluggish backwater/standing water	6	
FALLICAMBARUS JEANAE	Crayfish		G2	S2					E			Е	Т	ecoregional endemic	all viable	
FALLICAMBARUS STRAWNI	Crayfish		G1 G2	S1?					E			Е	Т	ecoregional endemic	all viable	
BOUCHARDINA ROBISONI	Crayfish		G1	S1?					E			Е		ecoregional endemic	all viable	,
FAXONELLA BEYERI	Crayfish		G4		S1S2)			E			Е		ditch crawfishpossibly endemic to ecoregion in LA and TX, may reach LWGCP.	all viable	
FAXONELLA BLAIRI FAXONELLA	Crayfish		G2						Е			Е	Т	SE OK and SW AR	all viable	
CREASERI	Crayfish		G2		S2				L			L	Т	G2 nonendemic	8	

P	•	•	•											•			•
Scientific Name HOPERIUS PLANATUS	Comon name Predacious water	Fed Status	S Current Grank		LA Srank	OK Srank	TX Srank	AR Eco Dist	LA Eco Dist	OK Eco Dist	TX Eco Dist	Final Eco Dist	Final Targ Stat	p e	Final Comments predacious water beetle, G? seems to be east coast critter, ephemeral wetlands; need more info about range, Grank, state ank., occurances.	Overall Conservation Goal	Rationale & Data Gaps may end up taking outneed to see EORs. Any info on this spp. Would be helpful!
	beetle		G?	5!									!!				be rieipiui:
NICROPHORUS	American burying	. –	04	00		0.4						107	_		ourying beetle; AR, OK. oak/hickory forests, forest/savannah, open		
AMERICANUS	beetle	LE	G1	S?		S1			W	L		W	Т	p	prairie; 500 adults per population	all viab	le
BRACHYCERCUS	yellow mayfly, no												_				
FLAVUS	common name		GH		S1?							L	- 1	У	vellow mayfly; known from 1 collection; bayou d'arbonne	all viab	le
GOMPHUS																	
OZARKENSIS			G4	S2?								L	N	1			
SOMATOCHLORA																	
MARGARITA	dragonfly	C2	G2				S2					L	Т	is	s this extinct? nonendemic G2? We need more info	8	
ARKANSIA	Ouachita rock-													О	only in 2 streams; pools, backwaters, side channels of rivers and		
WHEELERI	pocketbook mussel	LE	G1	S1		S1			Е			L	Т	- la	arge creeks; stable substrates w/ gravel, sand.	all viab	le
															ound in Oauchita R, 2 sites above Camden. in		
															ecoregion?seems to be a fairly widespread and EOs		
															N. of AR in MO, TN, IL, etc. Suspect presence in eco		
CLIMPEDI ANDIA			C2												s peripheral. Usually in clear fast streams, ie not		
CUMBERLANDIA			G2	04									_			_	JLH found
MONODONTA	spectaclecase		G3	51								ᆫ	Т		Jwgcp.	5	JLH IOUIIG
CYPROGENIA				_									_		ound in ouchita and saline river guilds from JLH; taxa		
ABERTI			G2	S2?					E?			L	Т	S	study indicating 2 separate species currently	5	in 4 states
ELLIPSARIA LINEOLATA			G4		S1	S2		,	W			W	Т	- v	widespread, nationally a species of special concern	5	contracting range nationally; manage before listing is necessary. Good to monitor.
	Spike/Ladyfinger																
ELLIPTIO DILATATA	mussel		G5		S2S3	S1		1	W			W	Т			5	
	pink mucket/pearly																1 occurrence = 1,000 linear meters
LAMPSILIS ABRUPTA	mussel	LE	G2	S2	S1			,	W			W	Т	iı	n the red and the upper ouachita	all viab	le w/ no barriers
LAMPSILIS POWELLII			G1 G2	S2?								L	Т		s in saline in upper part of ecoregion. Part of saline iver guild.	5	
LEPTODEA LEPTODON	Scaleshell mussel	PE	G1 G2	S?		S1						L	Т	-		all viab	le
OBOVARIA	Southern Hickorynut		G1														
JACKSONIANA	mussel		G2			S2						L	Т			10	
PLEUROBEMA CORDATUM	Ohio Pigtoe mussel		G3			S2						L	Т	-		5	
PLEUROBEMA RUBRUM			G2		S2							L	Т	- J	JLH confirms presence in ecoreion	8	in Saline river guild. Not in heritage Db

•	•												•			
Scientific Name	Comon name	Fed Status	Current Grank	AR Srank	LA Srank	OK Srank	TX Srank	AR Eco Dist	LA Eco Dist	OK Eco Dist	TX Eco Dist	Final Eco Dist	Final Targ Stat	Final Comments	Overall Conservation Goal	Rationale & Data Gaps
PLEUROBEMA	Louisana Pigtoe		G1													-
RIDDELLII	mussel		G2		S1S2	2			L			L	Т		all viable	2
POTAMILUS AMPHICHAENUS	Texas Heelsplitter		G1			S1			Р			Р	т		all viable	
PTYCHOBRANCHUS OCCIDENTALIS	Ouachita Kidneyshell mussel		G3 G4		S1	S2			L			L	Т		5	as nonendemic
QUADRULA CYLINDRICA	Rabbitsfoot	(PS)	G3		S1	S1			W			L	т		5	in Spring and black river drainage
QUADRULA CYLINDRICA CYLINDRICA			G3T 3	S?								L	Т		5	lump/roll into Q. cylindrica
QUADRULA FRAGOSA	winged mapleleaf	LE	G1	S1		S1						L	Т		5	found in Quachita below camden and in Little missouri
VILLOSA ARKANSASENSIS Addition:			G2			S1S2	2					E	Т	found in MTN fork, little river, OK AR	5	endemic to AR butmore in the ouachitas; most likely a ouachitanian species. Is also in OK (JLH. Vaughn, 2000)
crotellus artis	Timber Rattlesnake						LT					W	Т	middle guild bird representative	all viable	good large habitat patch critter; viability in trouble. May be in Linux woods, some in IP areas that are not roadless but fairly secure.
	crayfish											E	Ť	Tridate gand bird representative	10	AR eco endemic
fallicambarus petillicarpus	Crayfish											L	Т		10	AR eco endemic
fallicambarus gilpini	Crayfish											L	Т		10	AR eco endemic
procambarus regalis	Crayfish											L	Т		10	AR eco endemic

App5-zootarglist 2/7/02 version 5of 5

UWGCP Systems Targets

Elcode	Gname	Gcomname	Grank	Distribution	Goal
320 series	Southeastern coastal plain upland longleaf pinelands	SOUTHEASTERN COASTAL PLAIN ZERIC LONGLEAF PINE SANDHILL PINELANDS AND DRY-MESIC AND MESIC LONGLEAF PINE CLAYHILL, FLAT, AND SWALE PINELANDS	NA	peripheral	6
365 series	Small stream forests	SMALL STREAM FORESTS	NA	limited	75
CEGR030510	Southeastern coastal plain xeric sandhill woodlands and forests	SOUTHEASTERN COASTAL PLAIN XERIC SANDHILL WOODLANDS AND FORESTS	NA	endemic	50
CEGR030550	Coastal plain upland pine and pine-hardwood forests	COASTAL PLAIN UPLAND PINE AND PINE- HARDWOOD FORESTS	NA	endemic	42
CEGR030560	Southeastern coastal plain dry-mesic loblolly pine / hardwood forests	SOUTHEASTERN COASTAL PLAIN DRY-MESIC LOBLOLLY PINE / HARDWOOD FORESTS	NA	endemic	54
CEGR031010	Southeastern coastal plain upland mesic/acidic mixed hardwood forests and hammocks	SOUTHEASTERN COASTAL PLAIN UPLAND MESIC/ACIDIC MIXED HARDWOOD FORESTS AND HAMMOCKS	NA	endemic	70
CEGR031020	Southeastern coastal plain upland calcareous mixed hardwood forests	SOUTHEASTERN COASTAL PLAIN UPLAND CALCAREOUS MIXED HARDWOOD FORESTS	NA	endemic	70
CEGR033040	Southeastern coastal plain wet hardwood flatwoods	SOUTHEASTERN COASTAL PLAIN WET HARDWOOD FLATWOODS	NA	endemic	55
CEGR034010	Southeastern coastal plain upland depression forested ponds	SOUTHEASTERN COASTAL PLAIN UPLAND DEPRESSION FORESTED PONDS	NA	limited	20
CEGR034710	Southeastern coastal plain herbaceous seepage bogs	SOUTHEASTERN COASTAL PLAIN HERBACEOUS SEEPAGE BOGS	NA	endemic	22
CEGR035010	Southeastern coastal plain carbonate glades and barrens	SOUTHEASTERN COASTAL PLAIN CARBONATE GLADES AND BARRENS	NA	endemic	20
CEGR035030	Southeastern coastal plain salt glades and barrens	SOUTHEASTERN COASTAL PLAIN SALT GLADES AND BARRENS	NA	limited	14
CEGR035040	Southeastern coastal plain nepheline syenite glades and barrens	NEPHELINE SYENITE HERBACEOUS GLADES	NA	endemic	2

Thursday, June 27, 2002 Page 1 of 2

Elcode	Gname	Gcomname	Grank	Distribution	Goal
CEGR035730	Southeastern coastal plain circumneutral/basic upland forests and woodlands	SOUTHEASTERN COASTAL PLAIN CIRCUMNEUTRAL/BASIC UPLAND FORESTS AND WOODLANDS	NA	limited	52
CEGR036010	Southeastern coastal plain baygalls and bayheads	SOUTHEASTERN COASTAL PLAIN BAYGALLS AND BAYHEADS	NA	endemic	60
CEGR037520	Southeastern coastal plain calcareous patch prairies	SOUTHEASTERN COASTAL PLAIN CALCAREOUS PATCH PRAIRIES	NA	limited	52
CEGR037530	Southeastern coastal plain circumneutral/calcareous prairie-associated upland and slope forests and woodlands	SOUTHEASTERN COASTAL PLAIN CIRCUMNEUTRAL/CALCAREOUS PRAIRIE- ASSOCIATED UPLAND AND SLOPE FORESTS AND WOODLANDS	NA	limited	15
CEGR037540	Southeastern coastal plain patch circumneutral / basic ravine and riparian woodlands and forests	SOUTHEASTERN COASTAL PLAIN PATCH CIRCUMNEUTRAL /BASIC RAVINE AND RIPARIAN WOODLANDS AND FORESTS	NA	endemic	35
CEGR038510	Southeastern coastal plain backswamp / slough floodplain forests	SOUTHEASTERN COASTAL PLAIN BACKSWAMP/SLOUGH FLOODPLAIN FORESTS	NA	endemic	23
CEGR038520	Southeastern coastal plain bottomland hardwood forests	SOUTHEASTERN COASTAL PLAIN BOTTOMLAND HARDWOOD FORESTS	NA	limited	23
CEGR038530	Southeastern coastal plain riverfront and levee bottomland forests	SOUTHEASTERN COASTAL PLAIN RIVERFRONT AND LEVEE BOTTOMLAND FORESTS	NA	endemic	40
CEGR038535	Southeastern coastal plain circumneutral/calcareous bottomland hardwood forests	SOUTHEASTERN COASTAL PLAIN CIRCUMNEUTRAL/CALCAREOUS BOTTOMLAND HARDWOOD FORESTS	NA	limited	5
CEGR048010	Eastern wide ranging open marshes and ponds	EASTERN WIDE RANGING OPEN MARSHES AND PONDS	NA	widespread	15
CEGR051010	Cross timbers oak forests and woodlands	CROSS TIMBERS OAK FORESTS AND WOODLANDS	NA	limited	10
CEGR052010	Crosstimbers tallgrass clay prairies	CROSSTIMBERS TALLGRASS CLAY PRAIRIES	NA	limited	10
CEGR058010	Great plains herbaceous aquatics	GREAT PLAINS MARSHES AND OPEN PONDS	NA	widespread	6
CEGR082010	Eastern wide-ranging shrub swamps	EASTERN WIDE-RANGING SHRUB SWAMPS	NA	widespread	4

Thursday, June 27, 2002 Page 2 of 2

Appendices 6 – 12

Appendix 6: Heritage Ranking Explanation

Appendix 7: Partners and Contacts

Appendix 8: Ecoregionally Shared Targets

Appendix 9: Target Inclusions for Next Iteration

Appendix 10: Plan Administration Data

Appendix 11: Support Data included on CD

Appendix 12: Explanation of Non-Targeted Elements

Explanation of Heritage Element Ranking

Each species and natural community is given two ranks, a global (G) rank reflecting its rarity throughout the world, and, a state (S) rank reflecting its rarity at the state level.

Global Rank

- G1-Critically imperiled globally because of extreme rarity (5 or fewer occurrences or very few remaining individuals or acres) or because of some factor of its biology making it especially vulnerable to extinction.
- G2-Imperiled globally because of rarity (6-20 occurrences for few remaining individuals or acres) or because of other factors demonstrably making it very vulnerable to extinction throughout its range.
- G3-Either very rare and local throughout its range, or found locally (even abundantly at some of its locations) in a restricted range, or because of other factors making it vulnerable to extinction throughout its range; in the range of 21-100 occurrences.
- G4-Apparently secure globally, though it may be quite rare in parts of its range, especially at the periphery.
- G5-Demonstrably secure globally, though it may be quite rare imparts of its range, especially at the periphery.
 - GH-Historically known, with the expectation that it may be rediscovered.
 - GX-Believed to be extinct.
 - GU-Not yet ranked.
 - ?-There is a question about the given rank.
 - Q-There are taxonomic questions concerning a species.
- T-Associated with global rank, indicating a global rarity for a particular subspecific taxon.

State ranks (S) are the same, substitute the name of the state for globally.



Explanation of Federal and State Status Abbreviations.

<u>Federal</u>

LE-Listed Endangered.

PE-Proposed for listing as Endangered.

LT-Listed Threatened.

PT-Proposed for listing as threatened.

LELT-Listed Endangered in some USFWS regions and Threatened in others.

C1-Category 1 species for listing. Species determined to be in need of protection by listing as Endangered or Threatened.

C2-Category 2 species for listing. Species needs additional study to determine whether it should be listed as endangered or threatened.

3C-Category 3 species. Currently, the species is not recommended for listing as Endangered or Threatened.

State-Arkansas does not give status to animals.

SE-Endangered in State

ST-Threatened in State

SS-species of special concern.

SS1-A species that current evidence indicates is especially vulnerable to extirpation because of limited range, low population or other factors.

SS2-A species identified by technical experts as possible threatened or vulnerable to extirpation but for which additional information is needed.



Ecoregional Plan Partnership Members and Contact List

Federal Partners

U.S. Department of Agriculture, Natural Resources Conservation Service

U.S. Department of Defense

Office of the Deputy Under Secretary of Defense for Environmental Security

Pine Bluff Arsenal

Louisiana Army Ammunition Plant

Barksdale Air Force Base

Naval Space Command, Lewisville, Arkansas

Red River Army Depot

Lone Star Army Ammunition Plant

U.S. Environmental Protection Agency, Region 6

U.S. Fish and Wildlife Service

U.S. Forest Service

State Partners

Arkansas Game and Fish Commission

Arkansas Department of Environmental Quality

ARDEQ Watershed Advisory Group

Arkansas Forestry Commission

Arkansas Natural Heritage Commission

Arkansas Soil and Water Commission

Arkansas State Highway and Transportation Department

Oklahoma Biological Survey

Louisiana Natural Heritage Program

Texas Natural Resources Conservation Commission

Texas Parks and Wildlife Division

Corporate Partners

Aluminum Company of America

International Paper

Potlatch Corporation

Weyerhauser, Inc.

National and Regional Nonprofit Partners

Association for Biodiversity Information

The Audubon Society

The Freshwater Initiative

Mississippi Valley Regional Joint Venture Program

National Fish and Wildlife Foundation

Partners in Flight

Wildlife Management Institute

Local Nonprofit Partners

Bayou Bartholomew Alliance

Caddo Lake Institute

Olds Foundation

Ross Foundation



UWGCP Ecoregional Plan June 2002

Contact List

Federal Contacts

Peter Boice
Conservation Director, Office of the Deputy Under
Secretary of Defense for Environmental Security
Department of Defense
1225 Old Jefferson Davis Highway
Suite 1500
Arlington, VA, 22202
(703) 604-0524
boicepl@acq.osd.mil

Charles Becker
U.S. Army
Natural Resource Specialist
Pine Bluff Arsenal ATTN: SMCPB-EMC
10020 Kabrich Circle
Pine Bluff AR 71602-9500
(870) 540-2834
charles.becker@pba.army.mil

Randy Becker
USACE MW MO District Forester
Little Rock District USACE
Natural Resource Management Section Room 6112
P.O. Box 867
Little Rock AR 72203-0867
(501) 324-5675
Randall.J.Becker@swl02.usace.army.mil

Ms. Alison Dalsimer
DoD Legacy Coordinator
1225 Old Jefferson Davis Highway
Suite 1500
Arlington, VA, 22202
(703) 604-1774
Alison.Dalsimer@osd.mil

Ron Hood Safety & Environment Officer US Naval Space Command Burnt Bridge Rd. Lewisville, AR 71845 (870) 921-4248 Bruce Holland
Forester
Barksdale AFB
6141 Range Rd.
Barksdale, LA 71110
Voice: (318) 456-3353
Fax: (318) 925-1267
Bruce.Holland@Barksdale.AF.mil

Carl Thompson Chief Warrant Officer Louisana Army National Guard 158 Battaan Ave. Minden, LA 71055-7794 Voice: (318) 641-5772 Fax: (318) 641-5767

<u>ThompsonC@LAARNGenvironmental.com</u>

Bennie Murray
Dir. Engineering/Housing
Red River Army Depot/Lone Star Ammunition
Depot
Texarkana, TX 75507-5000
(903) 334-2379
(903) 334-3324

Jack Hill
EPA/Forest Service Liaison Hydrologist
U.S. Environmental Protection Agency, Region 6
1445 Ross Avenue, Suite 1200
Dallas, Texas 75202
Voice 1: (214) 665-6497
Hill.jack@epa.gov
http://www.epa.gov/region6

Charles Baxter
U.S. Fish & Wildlife Service
Lower Mississippi Joint Venture Coordinator
2524 S. Frontage Rd., Suite C
Vicksburg, MS 39180
Voice: (601) 636-9541
Fax: (601) 634-1708
charles_baxter@fws.gov



UWGCP Ecoregional Plan June 2002

Kelly Bibb Listing Ecologist U.S. Fish & Wildlife Service Route 2, Box 3330 Folkston, GA 31537 Voice: (912) 496-7366 Fax: (912) 496-3332

Kelly Bibb@fws.gov

John W. Kasbohm, Ph. D. Fish & Wildlife Biologist U.S. Fish & Wildlife Service Route 2, Box 3330 Folkston, GA 31537 Voice: (912) 496-7366 ext. 228

Fax: (912) 496-3332 john kasbohm@fws.gov

Allan J. Mueller USFWS Arkansas Field Office Field Supervisor 1500 Museum Rd., Suite 105 Conway, AR 72032 (501) 513-4475 Wk (501) 513-4480 Fax Allan Mueller@fws.gov

Jim Neal U.S. Fish & Wildlife Service Wildlife Biologist PO Box 4655 SFA Station Nacogdoches, Texas 75962 Voice: (936) 569-6129 Fax: (936) 560-1486

Fax: (936) 560-1486 Jim_Neal@fws.gov

Jody Pagan
Biologist/State WRP Coordinator
USDA Natural Resources Conservation Service
700 W. Capito, Rm. 5404
Little Rock, AR 72201
(501) 301-3114
jody.pagan@ar.usda.gov

Susan Rogers
Mollusks Group Coordinator
U.S. Fish & Wildlife Service
1500 Museum Rd., Suite 105
Conway, AR 72032
(501) 513-4481
Susan Rogers@fws.gov

Ken Clough Felsenthal National Wildlife Refuge P.O. Box 1157 Crossett, AR 71635 Voice: 870-364-3167 Ken Clough@fws.gov



State-Level Contacts

Liz Bergey Aquatic Zoologist Oklahoma Biological Survey 111 East Chesapeake Street Norman, OK, 73019, USA (405) 325-7071 lbergey@ou.edu

Ken Brazil

Arkansas Soil and Water Conservation Commission 101 East Capitol, Suite 350

Little Rock, AR 72201 Voice: (501)682-1611

http://www.state.ar.us/aswcc/

Ms. Sandi Formica

Arkansas Department of Environmental Quality Manager, Watershed and Technical Support Section Environmental Preservation Division

P.O. Box 8913

Little Rock, AR 72219-8913

(501)682-0744

(501) 682-0020

formica@adeq.state.ar.us http://www.adeq.state.ar.us/

Tom Foti Chief Ecologist Arkansas Natural Heritage Commission 1500 Tower Building 323 Center St.

Little Rock, AR (501) 324-9761

tom@arkansasheritage.org

John Harris

Environmental Section Head -- Special Studies

Arkansas State Highway Dept.

10324 Interstate 30

PO Box 2261

Little Rock, AR 72203

Voice: (501) 569-2281 Fax: (501) 569-2009

JLHD170@AHTD.state.ar.us

Bruce Hoagland

Coordinator/Plant Community Ecologist

Oklahoma Biological Survey 2727 East 21st Street, Suite 102

Tulsa, OK, 74114 Voice 1: (405) 325-7702 Voice 2: (405) 325-0562 Fax: (405) 325-1985

bhoagland@ou.edu

Bill Holimon

Grants Coordinator/Zoologist

Arkansas Natural Heritage Commission 1500 Tower Building, 323 Center Street

Little Rock, AR 72201 Voice: (501) 324-9636 Fax: (501) 324-9618

BillH@arkansasheritage.org

Robert G. Howells

Fisheries Scientist--Aquatic Ecologist

Texas Parks and Wildlife

Heart of the Hills Research Station, HC 07, Box 62

Ingram, TX 78025 Voice: (830) 866-3356 Fax: (830) 866-3549 rhowells@ktc.com

Rickey W. Maxey

Wildlife Diversity Biologist Texas Parks and Wildlife P.O. Box 4655, SFA Station Nacogdoches, TX 75962 (936) 564-0234 Wk (936) 560-1486 Fax rmaxey@sfasu.edu

Laurel Moore

Non-game Migratory Bird PIF Coordinator Arkansas Game and Fish Commission

#2 Natural Resources Drive Little Rock, AR 72205 Voice: (501) 219-4147 Fax: (501) 219-4149

LAMoore@agfc.state.ar.us



UWGCP Ecoregional Plan

June 2002

Bill Posey Malacologist Arkansas Game and Fish Commission 915 E. Sevier St. Benton, AR 72015

Voice: (877) 847-2690 ext. 17

Fax: (877) 847-2690

Steve Shively Zoologist Louisiana Natural Heritage Program P.O. Box 98000 Baton Rouge, LA, 70898-9000 Voice: (225) 765-2820

Fax: (225) 765-2818 shively_sh@wlf.state.la.us

Caryn C. Vaughn
Director & Associate Professor
Oklahoma Biological Survey
111 E. Chesapeake Street
Norman, OK 73019
(405) 325-4034
cvaughn@ou.edu

Stephen Walker Cossatot State Park 900 Highway 4 E. Wickes, AR 71973 (870) 385-2201

Theo Whitsel
Botanist
Arkansas Natural Heritage Commission
1500 Tower Building
323 Center St.
Little Rock, AR
(501) 324-9615
theo@arkansasheritage.org

Corporate Contacts

Jarvis Harper
Remediation Project Manager
Aluminum Company of America (Alcoa)
P.O. Box 290
Bauxite, AR 72011-0290
Voice: (501) 776-4701
Mobile: (501) 776-5047
Fax: (501) 776-4688
jarvis.harper@alcoa.com

Morgan Richardson International Paper P.O. Box 278 Sheridan, AR 72150 (870) 942-2738\ morgan.richardson@ipaper.com

Jim Newberry Potlatch Corporation P.O. Box 390 Warren, AR 71671 (870) 226-1207

Kit Hart
Manager Environmental Affairs - South
Plum Creek Timber Company
112 Autumn Ridge Place
Brandon, MS 39047
601-992-7355 (office)
601-992-7955 (fax)
601-209-3923 (cell)
kit.hart@timbercompany.com

June 2002



UWGCP Ecoregional Plan

National and Regional Nonprofit Contacts

Becky Abel Wings of Americas Conservation Planner 633 W. Main St Madison , WI 53703 (608) 251-8140 babel@tnc.org

Nancy Benton Research Botanist Natureserve/ABI 1101 Wilson Boulevard, 15th Floor Arlington, VA 22209 Voice: (703) 908-1800 FAX 703-908-1917 nancy benton@natureserve.org

Cindy Brown
MSRAP Program Manager
TNC LAFO
P.O. Box 4125
Baton Rouge, LA 70821
(225) 338-1040
cbrown@tnc.org

Bill Carr Botanist, TNC TXFO 711 Navarro, Suite 410 San Antonio, TX 78295 (210) 224-8774 (512) 459-5326 bcarr@tnc.org

mkclark@ncdial.net

Dr. Mary Kay Clark Curator of Mammals North Carolina State Museum of Natural Sciences 11 W. Jones St. Raleigh, NC 27601 Voice: (919) 715-2614 Fax: (919) 715-2599 Rob Evans
Ecologist
The Nature Conservancy
Southern Resource Office
6114 Fayetteville Rd, Suite 109
Durham, NC 27713
(919) 484-7857 x-131
revans@tnc.org

Dave Gosse Conservation Planner TNC ARFO 601 N. University Ave. Little Rock, AR 72207 Voice: (501) 614-5086 Fax: (501) 663-8332 dgosse@tnc.org

Jonathan Higgins
Senior Aquatic Ecologist
Freshwater Initiative
8 S. Michigan Ave, Suite 2301
Chicago, IL 60603-3318
Voice: (312) 759-8017 x13
Fax: (312) 759-8409
jhiggins@tnc.org
http://www.freshwaters.org

Richard Martin
Director Conservation Programs
TNC LAFO
201 St. Charles St.
Baton Rouge, LA 70821
(225) 338-1040
rmartin@tnc.org

Russell McDowell
Data Manager, Phase 2
TNC TXFO
711 Navarro, Suite 410
San Antonio, TX 78295
Voice: (210) 224-8774 x234
Fax: (210) 228-9805
rmcdowell@tnc.org



UWGCP Ecoregional Plan June 2002

Don McKenzie Southeast Representative Wildlife Management Institute 2396 Cocklebur Road Ward, AR 72176

Voice: (501) 941-7994 Fax: (501) 941-7995 wmidm@ipa.net

http://www.wildlifemanagementinstitute.org

Renee Mullen Conservation Planner TNC Conservation Planning Programs Office 2404 Bank Dr., Ste. 314 Boise, ID 83705 Voice: (208) 343-8892

Lance Peacock
Director of Science
TNC ARFO
601 N. University Ave.
Little Rock, AR, 72205
Voice: (501) 614-5078
Fax: (501) 663-8332
lpeacock@TNC.ORG

Fax: (208) 343-8826

Diane Schenke
East Texas Program Manager
TNC Texas City Office
4702 Hwy 146 N.
Texas City, TX 77590
Voice: (409) 941-9114
Fax: (409) 943-5056
dschenke@tnc.org

Ken Smith
Executive Director & Vice President
Audubon Arkansas
201 E.Markham St., Ste. 450

Little Rock, AR 72201 (501)244-2229

kensmith@audubon.org www.audubon.org Latimore Smith
Director of Science & Stewardship
TNC LAFO Northshore Office
109 Northpark Blvd.
Covington, LA 70434
Voice 1: (985) 809-1414
Voice 2: (985) 507-0822
latimore smith@tnc.org

Mark Swan
GIS Coordinator
TNC LAFO
201 St. Charles St.
Baton Rouge, LA 70821
(225) 338-1040
mswan@tnc.org

Rick Turner
Conservation Ecologist
TNC E. Texas/Nacadoches Office
c/o USFS Experiment Station
506 Hayter Street, Room 111
Nacogdoches, TX 75961
Voice: (936) 559-1516
Fax: (936) 559-1518
rturner@tnc.org

Dan Weber NW LA Program Manager PO Box 72419 Bossier City, LA 71172 Voice: (318) 549-2686 Mobile: (318) 773-3077 dweber@tnc.org

Randy Wilson
Science Coordinator
Lower Mississippi Valley Joint Venture
North American Waterfowl Management Plan
2524 S. Frontage Rd. Ste. C
Vicksburg, MS 39180-5269
(601) 629-6626
randy wilson@fws.gov



UWGCP Ecoregional Plan

June 2002

Stephen Forsythe Dir. Conservation Programs Oklahoma Field Office 2727 East 21st Street, Suite 102 Tulsa, OK 74114 Voice: (918) 293-2917

Fax: (918) 585-2383 Sforsythe@tnc.org

Local Nonprofit Contacts

Millard Aud Director The Olds Foundation P. O. Box 114 Amity, AR 71921 Voice: (870) 342-5191

Mark Karnes
Executive Director
Ross Foundation
P.O. Box 335
Arkadelphia, AR 71923
(870) 246-9881
mark@hsu.edu

William Layher, PhD Bayou Bartholomew Alliance 7233 Camden Cutoff Rd. Pine Bluff, AR 71603 (870) 879-4808

Dwight Shellman Caddo Lake Institute Route 2 Box 24B Karnack, TX 75661 (903) 789-3247 http://www.caddolakeinstitute.org/

Other Technical Assistance Contacts

Joseph Bergmann Malacologist 110 Scottie Dr. Boerne, TX 78006 bergmann@stic.net

Sharon Knight Jasper, PhD

Aquatic Ecology and Entomology
University of Texas at Austin
Patterson 141
Austin, TX 78712
Voice: (512) 471-2397
Fax: (512) 471-5858
sjasper@mail.utexas.edu
http://www.zo.utexas.edu/faculty/sjasper/beetles/ind
ex.htm

Malcom Vidrine Malacologist LSU Eunice Route 2 Box 489-J Eunice, LA 70535 (318) 457-4497



UWGCP Ecoregional Plan June 2002

Crossover Elements with Neighboring Ecoregions

Scientific name	Common name	Grank	Target in what other ecoregions? (goal) (viable)
Leavanworthia Texana	Golden glade cress	G1	Lower West Gulf Coastal Plain (12)(2)
Lesquerella Padilla	White bladderpod	G1/LE	Lower West Gulf Coastal Plain (12)(4)
Straptanthus Maculatus	Clasping jewelflower	G3	Lower West Gulf Coastal Plain (5)(1)
Streptanthus squamiformis	Pine-oak jewelflower	G2	Ouachita Highlands
Silene subciliata	Catchfly	G3	Lower West Gulf Coastal Plain (10)(20)
Geocarpon minimum	Geocarpon	G2/LT	Lower West Gulf Coastal Plain (8)(2)
Amorpha paniculata	Panicled indigobush	G3	Lower West Gulf Coastal Plain (5)
Quercus arkansana	Arkansas oak	G3	Lower West Gulf Coastal Plain (5)
Lindera melissifolia	Pondberry	G2/LE	Mississippi River Alluvial Plain (5)
Callirhoe Bushii	Bush's poppy mallow	G3	Ouachita Highlands
Hibiscus dasycalyx	Neches River mallow	G1	Lower West Gulf Coastal Plain (8)(1)
Thalictrum arkansanum	Meadowrue	G2Q	Ouachita Highlands
Parnassia Grandifolia	Grass-of-Parnassus	G3G4	Ouachita Highlands
Carex decomposita	Cypress-knee sedge	G3	Lower West Gulf Coastal Plain (5)
•			Mississippi River Alluvial Plain (5)
Cyperus crayiodes	Illinois flatsedge	G3	Lower West Gulf Coastal Plain (5)(14)
Eriocaulan koernickianum	Small-headed pipewort	G2	Ouachita Highlands
Schoenolirion wrightii	Sunnybell	G3	Lower West Gulf Coastal Plain (5)
Trillium texanum	Texas trillium / wakerobin	G2G3	Lower West Gulf Coastal Plain (8)
			Ouachita Highlands
Cypridium Kentuckiense	Southern lady's slipper	G3	Lower West Gulf Coastal Plain (5)(7)
	, , , ,		Ouachita Highlands
Xyris drummondii	Drummond's yellow-eyed grass	G3	Lower West Gulf Coastal Plain (5)(40)
Agrimonia incisa	Incised agrimony	G3	Lower West Gulf Coastal Plain (1)(2)
Cucurbita texana	Texas gourd	G3	Lower West Gulf Coastal Plain(5)
Plethadon Kisatchie	Louisiana slimy salamander	G2G3	Lower West Gulf Coastal Plain (10)
Elanoides forficatus	Swallow-tail kite	G5	Lower West Gulf Coastal Plain(1)
Sterna antillarum athalassos	Interior least tern	G4T2	Mississippi River Alluvial Plain (8)
Picoides borealis	Red cockaded woodpecker	G3/LE	Lower West Gulf Coastal Plain (5)
Limnothlypis swainsonii	Swainsons's warbler	G4	Ouachita Highlands
Aimophila aestivalis	Bachman's sparrow	G3	Lower West Gulf Coastal Plain(5)
1	1		Ouachita Highlands
Ammodramus henslowii	Henslow's sparrow	G4	Ouachita Highlands
	1		Lower West Gulf Coastal Plain(5)
Scaphirhynchus	Shovelnose sturgeon	G4	Ouachita Highlands
platorynchus			
Polydon Spathula	Paddlefish	G4	Ouachita Highlands
Lepisosteus spatula	SW alligator gar	G5	Ouachita Highlands
Notropis Bairdi	Red River shiner	G3	Ouachita Highlands
Notropis Hubbsi	Blacknose shiner	G3	Mississippi River Allival Plain (10)
Notropis maculatus	Taillight shiner	G5	Ouachita Highlands
Cycleptus Elongatus	Blue Sucker	G3G4	Ouachita Highlands



UWGCP Ecoregional Plan

Target List additions for Next Iteration of UWGCP Ecoregional Plan

Planning technical expert teams should consider the addition of the following targets. Also note that all targets should be reviewed upon initiation of next plan iteration.

Mussels

IMBIV17010 Fusconaia askewi Texas Pigtoe

Thought not to be in ecoregion, during initial target selection. Now, "Known from the western Gulf drainages of Texas and Louisiana. Most of the Texas records are from the Neches and Sabine rivers (Howells et al. 1997); possibly occurs in the southern portion of the Mississippi Interior Basin drainage (Vidrine 1993). A report from Oklahoma (Valentine and Stansberry 1971) is the only record of it north of the Sabine River and the taxonomic status of fusconaids from Big Cypress Bayou in Texas remains to be resolved."—Natureserve

IMBIV17060 *Fusconaia ebena* Ebonyshell G4G5 Alabama (S5), Arkansas (S3S4), Georgia (S?), Illinois (S2), Indiana (S4), Iowa (SU), Kentucky (S4S5), Louisiana (S3), Minnesota (S1), Mississippi (S4), Missouri (S1?), Ohio (S1), Oklahoma (S1), Tennessee (S4S5), West Virginia (S1), Wisconsin (S1)

ABPBW01110 *Vireo bellii* Bell's vireo G5 S3 (TX), S1 (LA), S3 (AR) Breeding populations have steadily declined across its range in the last several decades. Threats include fragmentation and loss of riparian habitat, and brood parasitism by cowbirds.

Fish:

AFCJC05010 *Erimyzon oblongus* Creek chubsucker G5 S2S3 (TX) On the TX state threatened list, declining due to siltation of stream habitat. (removed in 1st iteration).

Plants:

PDSCR1L1F0 Penstemon cobaea v. purpurea PDSCR1L1F0 COBAEA BEARDTONGUE G4 S3 (AR) patch prairie/barrens indicator

PDAST96020 *Tetragonotheca ludoviciana* Louisiana squarehead G4 S1(AR), S2(LA), S3(TX) A West Gulf Coastal Plain endemic, threatened by fire suppression, plantation forestry.

PDPOR080G0 *Talinum rugospermum* Prairie flame-flower G3G4 S2(TX), S?(LA) Rare within its range, restricted habitat.

Insects

IIPLE0B200 *Leuctra szczytkoi* Schoolhouse Springs Leuctran Stonefly G2 S2 (LA). The name pretty much says it all, this stonefly is a posterchild for restricted endemism. Its



elusive nature allowed it to slip past target review, but should be managed for at the TNC preserve and portfolio site.

IITRI03020 *Chimarra holzenthali* a Caddisfly C2 G1 S1(LA) Another rare and endemic found at Schoolhouse Springs in Louisiana.

IITRI22060 *Cheumatopsyche morsei* a Common Net-Spinning Caddisfly G1 S1 (LA) This globally rare caddisfly is endemic to Louisiana and Texas and is found at the Schoolhouse Springs portfolio site in Louisiana. The SCP for Schoolhouse Springs should take these three insects into consideration.



List of Expert Teams

UWGCP Timeline

Budget



UWGCP Ecoregional Plan

UWGCP List of Expert Teams

Teams were created in August, 2000 at the UWGCP kick-off meeting. Present at the meeting were Dave Gosse, Lance Peacock, Mark Gallyoun, Amalie Couvillion, Paul Wagner, Troy Ettel, Lane Patterson, and Rob Evans (via telephone).

Core Team:

Dave Gosse, Lance Peacock, Rob Evans, Dan Weber, Amalie Couvillion/Rick Turner, Mark Gallyoun.

Terrestrial Community Team:

Rob Evans, Latimore Smith, Tom Foti, Rick Turner, Doug Zollner, Bruce Hoagland, Lance Peacock, Dave Gosse.

Botany Team:

Bill Carr, Paul Kores/Bruce Hoagland, Theo Whitsel, Scott Simon, Latimore Smith, Dave Gosse

Zoology Team:

Troy Ettel, Mark Lomolino, Doug Zollner, Rich Martin, Paul Wagner, Steve Shively, Bill Holimon, Dave Gosse.

Aquatics Team:

Paul Wagner, Amalie Couvillion, Mark Gallyoun, Russell McDowell, John Harris, Paul Robison, Malcom Vidrine.

Data Management Team:

Russell McDowell, Mark Gallyoun, Steve Gilbert, Shannon Woolfe, Mark Swan, Bob Doran.

Implementation Team:

Dave Gosse, Lance Peacock, Dan Weber, Diane Schenke, Nancy DeLamar, Keith Ouchley, Stephen Forsythe, Robert Potts, Jim Sulentich, Chris Wilson, Jonathan Dearbone, Chris Hise.



requirement	TNC step	Date due	Date complete	GIS Component	GIS needed by	who is involved?	Status
	Summarize/understand ecoregion basics, review Phase I data	July 1, 2000	July 1, 2000			DG	done
	contact TX, LA FOs	July 1, 2000	July 1, 2000			AR, TX, LA FO	done
	contact all TNC ecoregional team members	July 1, 2000	July 1, 2000			AR, TX, LA, OK FO	done
	Share data sources; assess stakeholders & partners	August 1, 2000	August 1, 2000	actablish working		AR, TX, LA FO; expteams	done
	Core planning team establishment			establish working relationship w/ TX, LA GIS experts	TX done, LA next week.	begin w/ TX trip	done
	preliminary demographic/ socioeconomic factor			•			done: LDP to TX for
	assessment	July 15, 2000	July 15, 2000			DG/LaP	additional data rev.
	Identify terrestrial ecological systems					zoo, bot, core, data team	done: systems identified under review; final by 11
	Identify aquatic communities and ecological systems				by 11/10	zoo, bot, core, data team	
	ID viable imperiled, threatened, endangered species					zoo, bot, core, data team	done
	select representative subset of declining, endemic, disjunct, vulnerable, focal (keystone/wide-ranging) species					core team	done
	select species aggregations, groups, hot spots		(May 2001)			core team, state sci. reps	done during site selection
	Identify species targets	August 30, 2000	September 20, 2000	Subregions GIS map	08/11/00	core, zoo, bot, teams	done
	identity species targets	7 tagaot 00, 2000	Coptombor 20, 2000				done
	identify species targets	, tagast 50, 2000		DoD/USACE lands map	822/00		done
		Adgast 60, 2000			822/00	core, data, zoo, bot	
	list all conservation targets	7 tagast 50, 2000	December 1, 2000		822/00	teams; sci staff	done
		7 tagast 50, 2000	December 1, 2000		822/00		
	list all conservation targets	710300000, 2000			822/00	teams; sci staff core, SRO ecologists,	done done: final review by
	list all conservation targets	continuous	December 1, 2000	DoD/USACE lands map	822/00 end of aug.	teams; sci staff core, SRO ecologists,	done done: final review by
	list all conservation targets ID community ecogroups targets		December 1, 2000 December 1, 2000	DoD/USACE lands map get data/access to data		teams; sci staff core, SRO ecologists, sci staff	done done: final review by 2/4/01
	list all conservation targets ID community ecogroups targets develop centralized ecoregional geospatial database analyze data & record geospatial methodology develop centralized ecoregional Heritage technical	continuous	December 1, 2000 December 1, 2000 continuous	DoD/USACE lands map get data/access to data from LA, AR, TX, OK develop data		teams; sci staff core, SRO ecologists, sci staff Data team	done done: final review by 2/4/01 in TX w/ asst. from LA continued throughout pla
	list all conservation targets ID community ecogroups targets develop centralized ecoregional geospatial database analyze data & record geospatial methodology	continuous	December 1, 2000 December 1, 2000 continuous	DoD/USACE lands map get data/access to data from LA, AR, TX, OK		teams; sci staff core, SRO ecologists, sci staff Data team	done done: final review by 2/4/01 in TX w/ asst. from LA continued throughout pla
	list all conservation targets ID community ecogroups targets develop centralized ecoregional geospatial database analyze data & record geospatial methodology develop centralized ecoregional Heritage technical	continuous	December 1, 2000 December 1, 2000 continuous continuous	DoD/USACE lands map get data/access to data from LA, AR, TX, OK develop data		teams; sci staff core, SRO ecologists, sci staff Data team Data team	done done: final review by 2/4/01 in TX w/ asst. from LA
	list all conservation targets ID community ecogroups targets develop centralized ecoregional geospatial database analyze data & record geospatial methodology develop centralized ecoregional Heritage technical database analyze data & record heritage technical methodology Assign attributes of scale/pattern and range/distribution for each	continuous continuous continuous	December 1, 2000 December 1, 2000 continuous continuous continuous continuous	DoD/USACE lands map get data/access to data from LA, AR, TX, OK develop data		teams; sci staff core, SRO ecologists, sci staff Data team Data team Data team Data team zoo, bot, com, teams, SRO	done done: final review by 2/4/01 in TX w/ asst. from LA continued throughout pl continued throughout pl continued throughout pl
	list all conservation targets ID community ecogroups targets develop centralized ecoregional geospatial database analyze data & record geospatial methodology develop centralized ecoregional Heritage technical database analyze data & record heritage technical methodology	continuous continuous continuous	December 1, 2000 December 1, 2000 continuous continuous continuous	DoD/USACE lands map get data/access to data from LA, AR, TX, OK develop data		teams; sci staff core, SRO ecologists, sci staff Data team Data team Data team Data team	done done: final review by 2/4/01 in TX w/ asst. from LA continued throughout pl.

OOD Legacy equirement	TNC step	Date due	Date complete	GIS Component	GIS needed by	who is involved?	Status
				incorporate any changes to			
				community distributions to			
				community maps; keep for			
	get sci. staff input/OK on goals		January 30, 2001	final rept.	by 11/15	core, bot, zoo, data teams	done
				incorporate target and			
	Determine goals for ecological communities and			community data to GIS		core, bot, zoo, data	
	systems	August 31, 2000	January 30, 2001	maps	by 11/15	teams	done
	categorize species by rangewide distribution for each					core, bot, zoo, data	
	target	August 31, 2000	February 10, 2001			teams	done
	review against gov/default/fed recovery plans and					core, bot, zoo, data	
	population viability analyses	August 31, 2000	February 10, 2001			teams, sci staff	done
	Set baseline conservation goals for species	August 31, 2000	March 1, 2001			core team	done
	develop baseline quantitative goals for each target					core, data teams,	
	species in terms of #s of population and distribution		March 1, 2001			state sci staff	done
	· · · · · · · · · · · · · · · · · · ·		*				
						core, data teams,	
						Partners in flight, other	•
	set goals for wide-ranging species		March 1, 2001			applicable outside orgs	
	data acquisition status meeting	August 14, 2000	ongoing			core, data	ongoing
	develop ranking specifications for ecological systems; assign	7 tagast 1 1, 2000	ongoing			00.0, 44.4	ongonig
	ranks for size, condition, and landscape	out by 9/1/00	out by 9/1/00	map ranks	mid-sept	core, com, data teams	done
				map of EOR s for final			
	use element occurrence ranks for community targets		January 10, 2001	target species	end-sept	core team, sci staff	done
	use pass/fail for viability: combine methodologies as per Rob		·		·		
	Evans' recommendations	used modified pass/fail	used modified pass/fail	map viable targets		core team, bot, zoo teams	done
	use GIS as needed	ongoing	ongoing	see above		data team	
						core, zoo, bot, teams;	
						implementation team	
	Assess viability of ecological communities and systems	September 22, 2000	March 20, 2001			as needed	done
				any specialized aquatic		core, zoo, bot, teams;	
		out by 9/1/00; back by	out by 9/1/00; back by	populations, mussel pools,	,	implementation team	
	assess viability of aquatic systems	9/22/00	9/22/00	etc.		as needed	done
						core, zoo, bot, teams;	
		out by 9/1/00; back by	out by 9/1/00; back by	•		implementation team	
	Assess viability of species populations	9/22/00	9/22/00			as needed	done
y status report	1 Parties and	September 30, 2000	September 30, 2000				done
,			.,				
	identify additional sources of funding for ecoregional					core, FO development	
	plan implementation		ongoing			members	
	pian imponionation		ongoing				
	map targets			map ecoregional targets	mid-oct	core, implemenation teams	done
				· · · · · ·		<u> </u>	
	assess ownership					core, implemenation teams	done

UWGCP timetable page2 of 3

DOD Legacy							
requirement	TNC step	Date due	Date complete	GIS Component	GIS needed by	who is involved?	Status
	select sites, alternatives			adjust map	end-oct	core, implemenation teams	done
						core, implementation teams,	
	design and evaluate portfolio			adjust map	end-oct	FO sci staff members as needed	done
	design and evaluate portiono			incorporate round 1	ena-oct	needed	done
	Assemble site portfolios Round 1	week of 10/23-27/00	week of 10/23-27/00	results	end-oct	core team	done
	Accomple one portioned Neural	WCCK 01 10/20 21/00	WCCK 01 10/20 21/00	incorporate round 2	Crid Cot	oore team	done
	Assemble site portfolios Round 2	week of 12/4-8/00	week of 12/4-8/00	results	end-Nov.	core team	
				provide map of			
				DoD/USACE holdings in			
Meet w/ DoD contacts		December 31, 2000	December 31, 2000	ecoregion	end-Nov.	DG, LP	done
	gathering data; for this we'll need location, topo,						
	geology (?), target species, communities, occurances,						
Complete GIS analysis	gaps, PIF data, any others		April 1, 2001	GIS for DoD	early march	DG, LaP	done
		January 1, 2001					
	select action sites	February 15, 2001	February 15, 2001	map action sites	early Feb	core team	done May 2001
	de Anomario e de Cara de Cara de Maio.	Manala 4 0004	Manala 4 0004			core, implementation	da Mari 0004
	determine site responsibility	March 1 2001	March 1 2001			teams	done May 2001
	determine site assumation/management strategy	March 21, 2001	March 21 2001			core, implementation	dana May 2001
	determine site acquisition/ management strategy	March 31, 2001	March 31, 2001			teams	done May 2001
						core, zoo, bot,	
	site threat assessment		February 1, 2001			implementation teams	done May 2001
		March 31, 2001					
				adjust TNC GIS products	3		
	complete draft ecoregional plan for TNC review	April 1, 2001	April 1, 2001	as needed	mid march	core team	
	evaluate/incorporate peer review comments	May 20, 2001	May 20, 2001			core team	
				incorporate changes to			
	Final Draft Ecoregional Plan	July 1, 2001	July 1, 2001	GIS as needed	end of may	core team	
	Plan at Ecoregional Roundtable	September 1, 2001	September 1, 2001			core team	
iterature review &		, , , , , , , , , , , , , , , , , , ,	, , , , , , , , , , , , , , , , , , , ,				
oibliography		September 30, 2001	September 30, 2001				started literature review
Quarterly status report		September 30, 2001	September 30, 2001				
	begin plan implementation/ portfolio					core, implementation	
	building/ecoregional scale site management					teams	
Quarterly status report		January 1, 2002	January 1, 2002				
dentify critical				additional maps as			
conservation areas		March 1, 2002	March 1, 2002	needed	mid-march	DG, LP, DZ,	
Major stresses analysis		March 1, 2002	March 1, 2002	010 : (1		DG, LP, DZ	
Gap analysis/tech suppt		March 1, 2002	March 1, 2002	GIS input to gap analysis	mid-march	DG, LP, DZ, BD	
Multi-site Management	Pian Delivery	March 1, 2002	March 1, 2002	adjustments to evictive		DG, LP	
Einal Managamant Plan		March 24 2002	March 24 2002	adjustments to existing	mid march	DC LD	
Final Management Plan Quarterly status reportfi		March 31, 2002	March 31, 2002	map products as needed	mid-march	DG, LP DG	
Quarterry Status report	inal for contract	April 1, 2002	April 1, 2002			DG	

UWGCP timetable page3 of 3

UWGCP Budget FY2001 breakdown by team member	time		percent of time	broken do	wn hy nr	oces/acti	vitv				
% time	hours est.		A B	C			E F	G	Н		check
Proj. Manager 10		\$47,000	8%	8%	8%	12%	7%	9%	8%	40%	100%
, ,	0 594	\$10,000				25%	. , ,	25%	25%	25%	100%
	0 714	\$15,000	5%	1%	3%	11%	10%	10%	10%	50%	100%
SRO IS manager 2	0 400	\$6,640	30%	10%	30%	30%					100%
	0 400	\$8,000	40%		30%	30%					100%
TXFO Data manage 2	0 400	\$9,500	20%		20%	25%	15%	10%		10%	100%
TXFO GIS 1	5 300	\$6,200			5%	25%		15%	15%	40%	100%
TXFO sci. 1	5 300	\$25,000	10%	5%	15%	15%	10%	15%	15%	15%	100%
LAFO sci	7 140	\$3,168	5%	5%	15%	25%	10%	15%	15%	10%	100%
LAFO GIS 4	0 300	\$10,000			25%	50%		15%	5%	5%	100%
LAFO Minden 1	0 100	\$2,046			5%	15%		10%	40%	30%	100%
OKFO sci. 1	0 200	\$4,092	5%	5%	15%	25%	10%	15%	15%	10%	100%
all travel		\$5,000	25%			25%				50%	100%
total		\$151,646									
breakdown by process/activit	y										
identify target species and co	mmunities (A	.)					т	otal time:	ch	neck	
identify target species and co	mmunities (A	•	staff time hrea	akdown: S	RO·	280		otal time:		neck 800	
staff time*	ommunities (A	\$14,465	staff time brea			280 203.7	S	RO	800	800	
staff time* travel	·	\$14,465 \$1,500	staff time brea	Α	RFO	203.7	S A	RO RFO	800 3408	800 3408	
staff time* travel conference calls/upd	·	\$14,465 \$1,500 \$664	staff time brea	A T	RFO XFO	203.7 110	S A T	RO RFO XFO	800 3408 1000	800 3408 1015	
staff time* travel	·	\$14,465 \$1,500 \$664 \$1,000		A Ti Li	RFO XFO AFO	203.7 110 7	S A T: L	RO RFO XFO AFO	800 3408 1000 540	800 3408 1015 540	
staff time* travel conference calls/upd expert conf. calls.	·	\$14,465 \$1,500 \$664	staff time brea	A Ti Li	RFO XFO	203.7 110	S A T	RO RFO XFO AFO	800 3408 1000	800 3408 1015	
staff time* travel conference calls/upd expert conf. calls. set conservation goals (B)	·	\$14,465 \$1,500 \$664 \$1,000 subtotal	\$17,629	A T: L: O	RFO XFO AFO KFO	203.7 110 7 10	S A T: L	RO RFO XFO AFO	800 3408 1000 540	800 3408 1015 540	
staff time* travel conference calls/upd expert conf. calls.	·	\$14,465 \$1,500 \$664 \$1,000 subtotal		A T: L: O akdown: S	RFO XFO AFO KFO RO:	203.7 110 7 10	S A T: L	RO RFO XFO AFO	800 3408 1000 540	800 3408 1015 540	
staff time* travel conference calls/upd expert conf. calls. set conservation goals (B) staff time travel	ates	\$14,465 \$1,500 \$664 \$1,000 subtotal \$6,187 \$0	\$17,629	A T: L: O akdown: S A	RFO XFO AFO VKFO RO: RFO	203.7 110 7 10 40 175.14	S A T: L	RO RFO XFO AFO	800 3408 1000 540	800 3408 1015 540	
staff time* travel conference calls/upd expert conf. calls. set conservation goals (B) staff time travel conference calls/upd	ates	\$14,465 \$1,500 \$664 \$1,000 subtotal \$6,187 \$0 \$250	\$17,629	A T: L: O akdown: S A T:	RFO XFO AFO KFO RO: RFO XFO	203.7 110 7 10	S A T: L	RO RFO XFO AFO	800 3408 1000 540	800 3408 1015 540	
staff time* travel conference calls/upd expert conf. calls. set conservation goals (B) staff time travel	ates	\$14,465 \$1,500 \$664 \$1,000 subtotal \$6,187 \$0 \$250 \$500	\$17,629 staff time brea	A T: C akdown: S A T: L	RFO XFO AFO KFO RO: RFO XFO AFO	203.7 110 7 10 40 175.14 30	S A T: L/ 610.7 O	RO RFO XFO AFO	800 3408 1000 540	800 3408 1015 540	
staff time* travel conference calls/upd expert conf. calls. set conservation goals (B) staff time travel conference calls/upd expert conf. calls/me	ates	\$14,465 \$1,500 \$664 \$1,000 subtotal \$6,187 \$0 \$250	\$17,629	A T: C akdown: S A T: L	RFO XFO AFO KFO RO: RFO XFO	203.7 110 7 10 40 175.14 30 7	S A T: L	RO RFO XFO AFO	800 3408 1000 540	800 3408 1015 540	
staff time* travel conference calls/upd expert conf. calls. set conservation goals (B) staff time travel conference calls/upd	ates	\$14,465 \$1,500 \$664 \$1,000 subtotal \$6,187 \$0 \$250 \$500 subtotal	\$17,629 staff time brea	A T: C A A T: C	RFO XFO AFO KFO RO: RFO XFO AFO KFO	203.7 110 7 10 40 175.14 30 7	S A T: L/ 610.7 O	RO RFO XFO AFO	800 3408 1000 540	800 3408 1015 540	
staff time* travel conference calls/upd expert conf. calls. set conservation goals (B) staff time travel conference calls/upd expert conf. calls/me viability assessments (C)	ates	\$14,465 \$1,500 \$664 \$1,000 subtotal \$6,187 \$0 \$250 \$500 subtotal \$18,253	\$17,629 staff time brea \$6,937	A T: C akdown: S A T: L/ O akdown: S	RFO XFO AFO KFO RO: RFO XFO AFO KFO RO:	203.7 110 7 10 40 175.14 30 7	S A T: L/ 610.7 O	RO RFO XFO AFO	800 3408 1000 540	800 3408 1015 540	
staff time* travel conference calls/upd expert conf. calls. set conservation goals (B) staff time travel conference calls/upd expert conf. calls/me viability assessments (C) staff time travel	ates ates etings	\$14,465 \$1,500 \$664 \$1,000 subtotal \$6,187 \$0 \$250 \$500 subtotal \$18,253 \$500	\$17,629 staff time brea \$6,937	A T: L: O akdown: S A C: O akdown: S A	RFO XFO AFO KFO RO: RFO XFO AFO KFO	203.7 110 7 10 40 175.14 30 7 10	S A T: L/ 610.7 O	RO RFO XFO AFO	800 3408 1000 540	800 3408 1015 540	
staff time* travel conference calls/upd expert conf. calls. set conservation goals (B) staff time travel conference calls/upd expert conf. calls/me viability assessments (C) staff time	ates ates etings	\$14,465 \$1,500 \$664 \$1,000 subtotal \$6,187 \$0 \$250 \$500 subtotal \$18,253	\$17,629 staff time brea \$6,937	A T: L: O akdown: S C akdown: S A T:	RFO XFO AFO KFO RO: RFO XFO AFO KFO RO: RFO	203.7 110 7 10 40 175.14 30 7 10 240 189.42	S A T: L/ 610.7 O	RO RFO XFO AFO	800 3408 1000 540	800 3408 1015 540	
staff time* travel conference calls/upd expert conf. calls. set conservation goals (B) staff time travel conference calls/upd expert conf. calls/me viability assessments (C) staff time travel conference calls/upd	ates ates etings	\$14,465 \$1,500 \$664 \$1,000 subtotal \$6,187 \$0 \$250 \$500 subtotal \$18,253 \$500 \$250	\$17,629 staff time brea \$6,937	A T: L: O akdown: S A C: Akdown: S A T: L:	RFO XFO AFO KFO RO: RFO XFO AFO KFO RO: RFO XFO	203.7 110 7 10 40 175.14 30 7 10 240 189.42 140	S A T: L/ 610.7 O	RO RFO XFO AFO	800 3408 1000 540	800 3408 1015 540	
staff time* travel conference calls/upd expert conf. calls. set conservation goals (B) staff time travel conference calls/upd expert conf. calls/me viability assessments (C) staff time travel conference calls/upd	ates ates etings	\$14,465 \$1,500 \$664 \$1,000 subtotal \$6,187 \$0 \$250 \$500 subtotal \$18,253 \$500 \$250 \$500	\$17,629 staff time brea \$6,937 staff time brea	A T: L: O akdown: S A C: Akdown: S A T: L:	RFO XFO AFO KFO RO: RFO XFO AFO RFO XFO AFO	203.7 110 7 10 40 175.14 30 7 10 240 189.42 140 101	S A T. L. 610.7 O	RO RFO XFO AFO	800 3408 1000 540	800 3408 1015 540	
staff time* travel conference calls/upd expert conf. calls. set conservation goals (B) staff time travel conference calls/upd expert conf. calls/me viability assessments (C) staff time travel conference calls/upd expert conf. calls.	ates ates etings	\$14,465 \$1,500 \$664 \$1,000 subtotal \$6,187 \$0 \$250 \$500 subtotal \$18,253 \$500 \$250 \$500	\$17,629 staff time brea \$6,937 staff time brea	A T: L: O akdown: S A T: A T: C	RFO XFO AFO KFO RO: RFO XFO RO: RFO XFO AFO KFO	203.7 110 7 10 40 175.14 30 7 10 240 189.42 140 101	S A T. L. 610.7 O	RO RFO XFO AFO	800 3408 1000 540	800 3408 1015 540	

conference calls/meetings round conference calls/meetings round		\$30,979	ARFO TXFO LAFO OKFO	479.04 220 200 50	1189.04
threat assessment (E)		staff time breakdown:		0	
staff time	\$9,441.00		ARFO	218.4	
conference calls	\$400		TXFO	90	
	subtotal	\$9,841.00	LAFO	14	
			OKFO	20	342.4
action site assessment (F)		staff time breakdown:	SRO:	0	
staff time	\$16,653.60		ARFO	408.9	
conference calls	\$500		TXFO	130	
	subtotal	\$17,153.60	LAFO	76	
			OKFO	30	644.9
site acquisition/management strategy (G))	staff time breakdown:	SRO:	0	
staff time	\$14,847.40		ARFO	387.9	
conference calls	\$500		TXFO	90	
	subtotal	\$15,347.40	LAFO	76	
		<u> </u>	OKFO	30	583.9
write draft, incorporate comments, final p	lan (H)	staff time breakdown:	SRO:	0	
staff time	\$37,319.80		ARFO	1345.5	
conference calls	\$500		TXFO	205	
comoroneo cano	subtotal	\$37,820	LAFO	59	
	oubtota.	Ψ01,020	OKFO	20	1629.5
			5.4. 5	20	.020.0
Project To	otal:	\$155,210			5963
		, , , , , , , ,			

^{*} staff time includes email generation and response and conference calls.

Conference call cost includes only administrative cost of setting up call.

List of Implementation Reference Material

This material is included in the UWGCP CD and can be used during the implementation phase as well as reference material for the next plan iteration.

- Botany, Community, Zoology target spreadsheets (Microsoft Excel files)
- Community Descriptions (Microsoft Word file)
- Access database containing all supporting tabular data for plan and all data used in generating rollout reports (Microsoft Access 97 Database)
- Arcview Shapefiles, including ecoregion definition, digital elevation model, satellite imagery, element occurrences, landcover, hydrology, managed areas, and portofolio conservation areas (ESRI Arcview 3.2 shapefiles)
- TNC internal Guidance for Ecoregional and Site Conservation Planning
- USFWS species recovery plans for federally listed species (Adobe Acrobat files)



Appendix 12: Explanation of Elements Not Targeted in the UWGCP

Element Code	Scientific Name	Common name	Elcode or Fed Rank	Rank	Rationale	Comments	Data Gaps
CEGR036510	Southeastern Coastal Plain Loblolly Pine Hardwood Small Stream Forests	Southeastern Coastal Plain Loblolly Pine Hardwood Small Stream Forests	365-10		contained in 365 series: added 7990 from 340-50	Endemic LP;	
CEGR036520	Southeastern Coastal Plain Mixed Hardwood Small Stream Forests	Southeastern Coastal Plain Mixed Hardwood Small Stream Forests	365-20		contained in 365 series.	Endemic LP;	
CEGR030540	Southeastern Coastal Plain Xeric Shortleaf Pine / Hardwood Forests and Woodlands	Southeastern Coastal Plain Xeric Shortleaf Pine / Hardwood Forests and Woodlands	305-40			Endemic LP;	
CEGL007318	Celtis laevigata - Gleditsia triacanthos Sapindus saponaria var. drummondii / Lithospermum tuberosum - Carex willdenowii Forest			G1	not in ecoregion; in copenhagen in E central.	RT = oak dominated dry	possible but not described
CEGL007907	(Pinus palustris) - Quercus stellata - Quercus marilandica - Carya texana / Tragia urens Woodland		320-10	G2	consider using grp; RT = no need to go to group	ridgetops not to far outside of UW but there, ie sandhills in sabine NF	possible but not described
CEGL004021	Schizachyrium scoparium - Panicum flexile - Carex cherokeensis Herbaceous Vegetation		375-20	G1	LS =not in ecoregion	keefer praire; possible but not seen yet	possible but not described
CEGL007194	Quercus shumardii - Fraxinus americana - Carya myristiciformis / Viburnum dentatum / Carex cherokeensis Forest		375-30	G1Q	LS = not in ecoregion	cooke mtn. Calcareous forest; not in ecoregion; possible but not described.	possible but not described
CEGL003879	Crataegus spathulata - Cornus drummondii - Berchemia scandens Shrubland Quercus stellata - Quercus		375-30	G2Q	LS = not in ecoregion	keefer praire; possible but not seen yet	possible but not described
CEGL007900	marilandica - Pinus taeda Jackson Acidic Clay Forest	Factors Wide require Church	390-10	G2?Q	LS = not in ecoregion	defined from copenhagen, not seen in 40 though possible	possible but not described
CEGR82010	Eastern Wide-ranging Shrub Swamps	Eastern Wide-ranging Shrub Swamps	820-10	NA	3836 is a better representation.		
CEGL007955	Pinus taeda - Quercus (nigra, spp.) / Ostrya virginiana - Sabal minor Calcareous Sideslope Forest	Loblolly Pine - (Water Oak, Oak species) / Eastern Hop-hornbeam - Dwarf Palmetto Calcareous West Gulf Coastal Plain Transition Sideslope Forest	310-20	G2G3	Add to group.	run-of-the-mill stuff, nothing special; RT says take off. 2 existing bayalls: 1 w/ ilex coryacea and 1 without.all forested seeps came up	aberta macrifolium, magnolia grandiflora, not
CEGL007874	Viburnum nudum var. nudum - Myrica cerifera - Smilax laurifolia Shrubland	Southern Wild Raisin - Wax-myrtle - Blaspheme-vine Shrubland	360-10	G1?	sounds like a depauperate baygall.	without. Don't see a reason to keep it.	sure whether this is really a separate group

Element Code	Scientific Name	Common name	Fed Rank	Rank	Rationale	Comments	Data Gaps
CEGL007952 CEGR030540	Quercus pagoda - Liquidambar styraciflua / Ulmus crassifolia - Celtis laevigata - Carex cherokeensis Forest Southeastern Coastal Plain Xeric Shortleaf Pine / Hardwood Forests and Woodlands	Cherrybark Oak - Sweetgum / Cedar Elm - Sugarberry - Cherokee Sedge West Gulf Coastal Plain Transition Bottomland Forest Southeastern Coastal Plain Xeric Shortleaf Pine / Hardwood Forests and Woodlands	385-20 305-40	G2G3?	Seems to be derived from RT's data, described from 1 plot.	RT = similar to 7950; small stream bottoms, described elsewhere.	
CEGR034530 CEGR036510	Southeastern Coastal Plain Emergent Ponds and Marshes Southeastern Coastal Plain Loblolly Pine – Hardwood Small Stream Forests	Southeastern Coastal Plain Emergent Ponds and Marshes Southeastern Coastal Plain Loblolly Pine – Hardwood Small Stream Forests	345-30 365-10		covered by 385-10		
CEGR036520	Southeastern Coastal Plain Mixed Hardwood Small Stream Forests	Southeastern Coastal Plain Mixed Hardwood Small Stream Forests	365-20		covered by 365 series		
AMAJH01020	FELIS CONCOLOR	Mountain Lion	(PS)	G5; TX, AR, LA = S1; OK = S2	need to reintroduce on larger landscape when available.	increased sitings and habitat restoration call for management consideration next iteration. Will facilitate Florida panther reintroduction	
AMAJH01021 IIODO08170	FELIS CONCOLOR CORYI GOMPHUS OZARKENSIS	Florida Panther Ozark clubtail	LE S2	G5T1 G4	western extent original range; need to reintroduce on larger landscape when available. more likely ozark spp	consider extirpated for this iteration.	
AMALE01010	BOS BISON	American Bison	N4 , SX	G4	on target list, but realistic reintroduction is at least 1 iteration away	range and needs require planning and habitat restoration now for eventual reintroduction	

Elcode or