# Alabama Register Property Information

RECEIVED

MAY 19 1997



Ala. Historical Commission

1. Name EDWAR	RDSVILLE CEMETERY		
historic Yes,	more than one hundres	years old	
and/or common			
2. Location 0.	3 miles from U. S. Hw	y. 78	
street & number Cemete	ery Street		
city. town Edwardsville,	Alabama vicinity of		
state Alabama	county	Cleburne	
3. Classification	n		
Category Ownership  district public building(s) x private structure both x site Public Acquisit object in process being consider	yes: restricted	Present Use agriculture commercial educational entertainment government industrial military	museum park private residence religious scientific transportation x other:
4. Owner of Pro	perty		
name Edwardsville (	Cemetery Care, Inc.		
street & number Cemetery	Street		THE PARTY OF THE P
citv. town Edwardsville	vicinity of	state	Alabama
5. Please use space bel	ow to sketch floor plan/s	ite plan.	

Please see the attached description sheet.

Condition

- excellent \_\_deteriorated \_\_unsitered \_\_worlding site \_\_worlding site \_\_moved date \_

Describe the present and original (if known) physical appearance

### 7. Significance

Period prehistoric 1400–1499 1500–1599 1600–1699 1700–1799 1800–1899 1900–	Areas of Significance—C  — archeology-prehistoric — archeology-historic — agriculture — architecture — art — commerce — communications		Iandscape architecture Iaw Iliterature Ili	religion science sculpture social/ humanitarian theater transportation cother (specify)
Specific dates		Builder/Architect		

Statement of Significance (in one paragraph)

The Edwardsville Cemetery is at the outer perimeter of the Talledega National Forest. The owner of the property was Mr. James Baber, born February 14, 1815 and died November 19, 1892. He died before he could donate the land to the Town of Edwardsville so his family did this after his death. The first recored burial there is for James Baber born June 2, 1762 and died July 17, 1836. The Cemetery was deeded to the Edwardsville Cemetery Care, Inc. on November 25, 1991 for the purpose of perpetual care.

8.	Maio	Bibliogra	phical	References

9.	Geo	gra	phi	cal	Data
~.	460	91 64			-

Acreage of nominated property 3.14

Quadrangle name \_\_\_\_\_

Quadrangle scale \_\_\_\_\_

Verbal boundary description and justification

## 10. Form Prepared By

name/title	Howard H. Entrekin, President	Howard H. Entrekin
organization	Edwardsville Cemetery Care, Inc.	date May 15, 1997
street & number	2766 Cottonwood Dr.	telephone 770-422-3392
city or town	Marietta	state Ga. 30066

11. Please submit color slides of the property with this form.

12. Please return ALABAMA REGISTER form to:

ALABAMA REGISTER COORDINATOR
ALABAMA HISTORICAL COMMISSION
468 SOUTH PERRY STREET
MONTGOMERY ALABAMA 36130-0900

# Desipton : of Edwardswell

SVILLE CEMETERY

AL 36264 0000-8389

> CL EX MC SD ACRES PREC. YEAR CURR. YEAR 8.G.E. CURR. USE ASSESSED APPR. VALUE APPR. VALUE

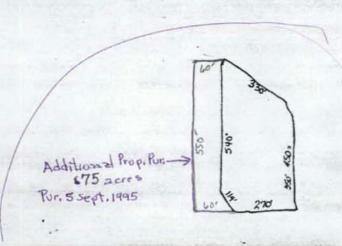
VALUE

VALUE VALUE

29-0-001-028.000 S20-T15-R11 - EDWARDSVILLE PP 1670'(S) & 775' E OF NW COR OF NW1/4 TH:


316 239

'(S); SE 114'; E 270' TO CEN ST; N 450'(S); TO TO POB; DB 1-T PS 66 PT OF SW1/4 OF NW1/4



Total: 2,39 old prop (Exesting Cometery) 175 New prop. 3.14 Acres HH Enhakin

ESSED	VALUE	TOT ST AND	STATE	EXEMPT	COUNTY	EXEMPT	NET	57 &	SCHL.	TAX	MUNIC	TAX	FOREST	TAX	ASSR	TOTAL
STE	PER PROP	CC TAX	VAL	TAX	VAL	TAX	CC	TAX	08	TAX	CD	TAX	ACRES	TAX	FEE	
0	0	0.00	- 0	0.00	0	9.00		0.00	1		2		0.0	0.00	0.00	0.00
		0.00						0.00	2		3 .					
										1	4					



Alabama Historical Commission P.O. Box 300900 Montgomery, Alabama 36130-0900 Contact: Sally Moore 334-242-3184 For Immediate Release

November 17, 1997

#### Edwardsville Cemetery Added to Alabama Register

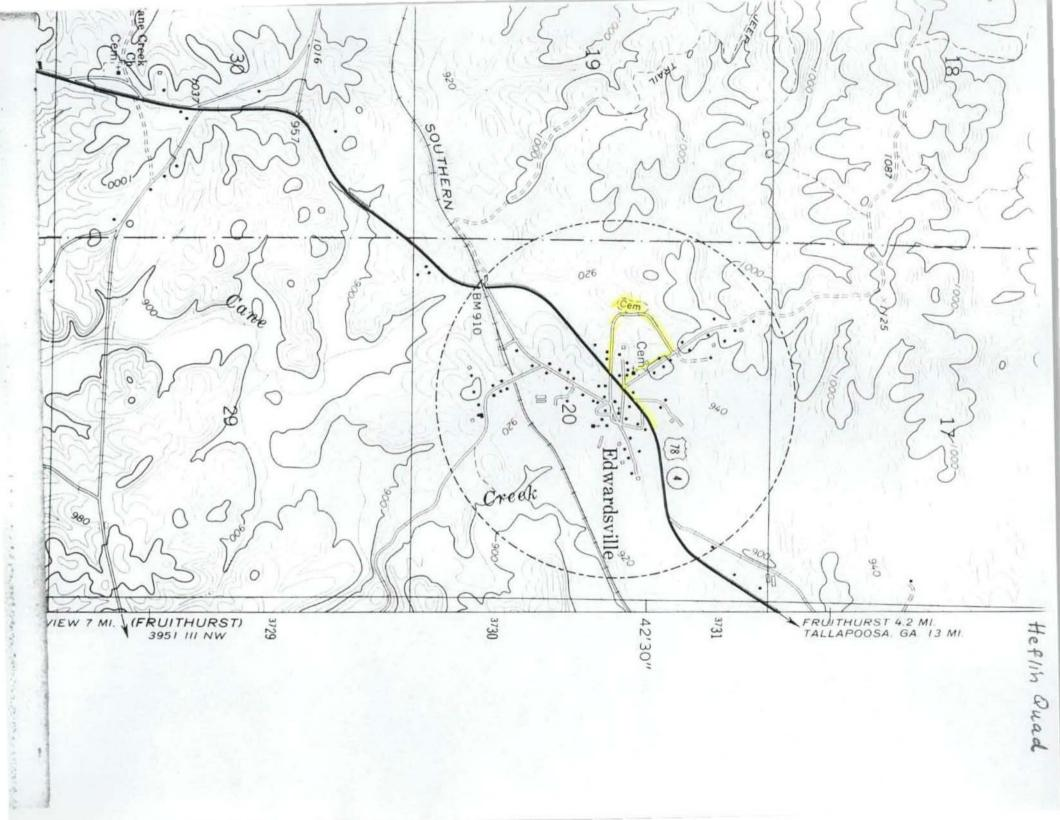
The Edwardsville Cemetery, located northwest of Edwardsville, Cleburne County, has recently been added to the Alabama Register of Landmarks and Heritage.

The cemetery dates from a year after five Edwards brothers settled the area. The cemetery originated as the burial ground of the Baber family. It evolved into a community burial ground after the family of Judge James Baber donated it to the Town of Edwardsville in 1893. Among the 387 burials are the graves of the community's most prominent citizens, veterans of wars from the Revolution to Vietnam, slaves, Indians, and a gypsy girl.

The cemetery possesses a number of notable markers, including an obelisk, several Victorian period post and arch type monuments, and a brick-based with wood baluster monument. Among those buried are Judge James Baber, one of the first judges of Benton County (now Cleburne) and W.A. Burgess. Burgess was said to have owned the presumably first car in Cleburne Co. and the second in Alabama (also believed to have been involved in the first reported car-train accident in the world).

The cemetery is in good condition and is maintained by the Edwardsville Cemetery Care, Inc., which was organized in 1991 as a non-profit group with the sole purpose of maintaining the property.

The Alabama Register is a prestigious statewide listing of buildings, structures, objects, and districts that possess architectural and historical significance. It is administered by the Alabama Historical Commission, the official state agency responsible for helping Alabamians preserve their historic resources.



# EDWARDSVILLE CEMETERY CEMETERY STREET EDWARDSVILLE, ALABAMA 36261

Contact:

Howard H. Entrekin 2766 Cottonwood Dr. Marietta, Georgia 30066

#### SUMMARY:

The Edwardsville Cemetery is located 0.3 miles north of US Highway 78 in the town of Edwardsville, Alabama. It is situated on 3.14 acres of land and contains approximately 387 graves with 297 marked and 90 unmarked. These graves are of some prominent citizens as well as veterans of wars from Revolutionary to Viet Nam. It also contains graves of African-American slaves, American Indians, and one small Gypsy girl.

#### DESCRIPTION:

Edwardsville cemetery is located among the rolling hills of the outer edge of the Talledega National forest. It is 0.3 miles from Highway 78 which runs through the center of town. The cemetery is on a hillside overlooking mostly pine trees with some hardwoods. It has a road leading around the entire cemetery. Some additional land was purchased in 1995 and is being readied for graves in the future.

#### STATEMENT OF SIGNIFICANCE:

The Edwardsville cemetery is eligible for listing in the Alabama Register of Landmarks under Criterion A for context of settlement and Criterion C for the context of funeary art. It is the burial ground of Judge James Baber who donated the land in 1893. Some prominent people buried there are: Judge James Baber, one of the first judges of Benton County, (now Cleburne), Judge T. J. Burton, lawyer, judge, writer, Mason, church orginazer, War Between the States veteran; W. A. Burgess, who owned the first car in Cleburne County and the second in Alabama. This car was involved in the first car-train accident in the world. Mr. John Hilton was killed in this accident and is buried in the cemetery. Larry G. Pilgrim, the first district judge in Cleburne county and probably the youngest as he died at age 39, is buried there. The graves date from 1836 to 1995.

#### HISTORICAL SUMMARY:

The Town of Edwardsville was settled in 1835 by five brothers named Edwards. The brothers moved into the settlement when Americian Indians were there, and of course named it Edwardsville. The town became quite a busy town with almost any business you could name. In 1867 the County of Cleburne was organized with Edwardsville being the county seat. The county seat was moved to Heflin, Alabama in 1905. After that the town began to wind down with business and schools moving to Heflin. Today Edwardsville has 1 grocery store, 1 used-car lot, a post office, three churches. It has a Mayor and Council. It also has city water, street lights telephone service and cable TV. The cemetery was maintained by the town of Edwardsville until 1991 when the Edwardsville Cemetery Care, Inc. was organized. The town deeded the cemetery to the corporation on August 29, 1992. This is a non-profit organization and funded by donations.



# STATE OF ALABAMA ALABAMA HISTORICAL COMMISSION

725 MONROE STREET

MONTGOMERY, ALABAMA 36130-5101



#### ALABAMA REGISTER OF LANDMARKS AND HERITAGE

#### CEMETERIES-INFORMATION TO INCLUDE ON

When nominating a cemetery, please include the following information

#### NOMINATION FORM

the history of the cemetery, including who was responsible for the design, if known;

a brief description of the cemetery and its surroundings;

a brief overview highlighting the prominent people buried there;

a sketch map showing the layout of the cemetery;

a map (-city, county or U.S.G.S.-) showing the location of the cemetery.

Please include a few color slides of the markers as well as the overall layout of the cemetery.

# ALABAMA REGISTER OF LANDMARKS AND HERITAGE

Nomination Form		10 (10 (10 (10 (10 (10 (10 (10 (10 (10 (	
	Ad	lded to Alabam	A Register 10-1-9
1. Name historic Edwardsville Cemetery and/or common			
2. Location 0.3 miles from U.S street & number Cemetery Street			
city, town Edwardsville state Alabama	county Cleburne		
3. Classification			
Category Ownership districtpublicbuilding(s) _x_privatestructurebothx_site	Status _x_occupiedunoccupiedwork in progress Accessibleyes: restrictedyes: unrestrictedno	Present Useagriculturecommercialeducationalentertainmentgovernmentindustrialmilitary	museumparkprivate residencereligiousscientifictransportation _x_other: cemetery
4. Owner of Property  name Edwardsville Cemeter street & number Cemetery Street city, town Edwardsville	ry Care, Inc.		

5. Floor plan & site plan. Use space below to sketch floor plan and site plan or attach additional sheet.

Condition		Check one	Check one
excellent	deteriorated	unaltered	_x_original site
_x_good	ruins	altered	moved date:
fair	unexposed		

Describe the present and original (if known) physical appearance.

The Edwardsville Cemetery is located 0.3 miles northwest of the center of the town of Edwardsville, a rural community in central Cleburne County. Edwardsville is located on U.S. Highway 78 approximately 6 miles northeast of Heflin at the eastern edge of the Talladega National Forest. The cemetery is situated on 3.14 acres of land and contains approximately 387 graves, consisting of 297 marked and 90 unmarked burials. The graves date from 1836 to 1995 and signify the burials of prominent local citizens, veterans of wars from the Revolution to Viet Nam, slaves, Indians, and one small gypsy girl. Notable markers include an obelisk, several Victorian period post and arch type monuments, and a brick-based with wood baluster monument. The cemetery is situated on a hillside and planted with pine and a few hardwood trees. A circular paved road leads from Cemetery Street around the original 2.39 acres. In 1995, 0.75 acres of land adjoining the cemetery on the west was purchased for future burials. The nominated property includes only the original acreage. The cemetery is in good condition and is maintained by the Edwardsville Cemetery Care, Inc., which was organized in 1991 as a non-profit group with the sole purpose of maintaining the property.

#### 7. Significance (See attached instructions for specific guidelines.)

prehistoric	archeology-prehistoric	community planning	landscape architectur	ereligion
1400-1499	archeology-historic	conservation	law	science
1500-1599	agriculture	economics	literature	sculpture
1600-1799	architecture	education	military s	ocial/
1700-1799	art	engineering	music	humanitarian
x 1800-1899	commerce	x_exploration/settlement	philosophy	theater
1900-	communications	industry	politics/government	other (specify

Statement of Significance (in one paragraph).

The Edwardsville Cemetery is eligible for listing on the Alabama Register of Landmarks and Heritage under Criterion A in the area of settlement. The cemetery contains graves dating from 1836, just a year after the settlement of area by five Edwards brothers. It evolved into a community burial ground, and finally was donated to the Town of Edwardsville by Judge James Baber in 1893. Among the 387 burials are the graves of the community's most prominent citizens, veterans of wars from the Revolution to Viet Nam, slaves, Indians, and a gypsy girl. The cemetery is also potentially eligible for listing under Criteria C and D in the area of funerary art

gypsy girl. The cemetery is also potentially eligible for listing under Criteria C and D in the area of funerary art and information potential, but additional descriptive information on the appearance of the historic markers would be needed to establish a case.

Historical Summary:

The land which was to become the Town of Edwardsville was first settled in 1835 by five brothers named Edwards. The community evolved into a thriving settlement known as Edwardsville, and by 1867 it was named the seat of the newly created Cleburne County. The cemetery originated as the burial ground of the Baber family, with the earliest grave being that of James Baber (born June 2, 1762-died July 17, 1836). In 1893, the family of Judge James Baber (born Feb 17, 1815-died Nov 19, 1892) donated the cemetery to the city in his memory. Among those buried are Judge James Baber, one of the first judges of Benton County (now Cleburne); Judge T.J. Burton, lawyer, writer, judge, Mason, church organizer, Civil War veteran; W.A. Burgess, owner of what was believed by local historians to have been the first car in Cleburne County and the second in Alabama (it was also believed to be have been involved in the first reported car-train accident in the world); John Hilton (who was killed in this accident); Larry G. Pilgrim, the first district judge in Cleburne county and perhaps the youngest (he died at age 39).

It remained a thriving community for nearly forty years, until Heflin was named county seat in 1905. Upon losing its governmental status, Edwardsville's economy declined, with businesses and schools moving to Heflin. Today Edwardsville has a grocery store, a used car lot, a post office, and three churches. It is governed by a Mayor/Council city government and offers city water, street lights, telephone service, and cable TV. The city also maintained the cemetery until 1991, when the Edwardsville Cemetery Care, Inc. was organized for that sole purpose. The town deeded the cemetery to the corporation on August 29, 1992. It is a non-profit organization that is funded by donations.

8. Major Bibliographical References Entrekin, Howard H. Draft nomination.		
Farris, Nathan. Site visit during brief county survey, Sprin	g, 1997.	
9. Geographical Data		
Acreage of nominated property2.39 acres Quadrangle name		
Enclose map showing location of property. (city or county Attached.	map, state highway depa	rtment map, or USGS map
10. Form Prepared By Sally Moore (AHC) and	d	
name/title Howard H. Entrekin, President		
organization Edwardsville Cemetery Care, Inc.		ober 1, 1997
street & number 2766 Cottonwood Drive		770-422-3392
city or town Marietta	state GA	zip 30066
11. Please submit color slides of the propert	y with this form.	
Color slides are essential to the review process.		
12. Please return ALABAMA REGISTER 1		

Alabama Register Coordinator Alabama Historical Commission 468 South Perry Street Montgomery, Alabama 36130-0900