

Recent Applications of

NOAA's Observing System Architecture Analysis Capabilities

Presented to the
13th Symposium on
Societal Applications: Policy, Research and Practice
(Abstract 9.4)

David Helms, M.Yapur, L. Cantrell, J. Goldstein, B. Priest, and A. Pratt, R. Reining, V. Ries

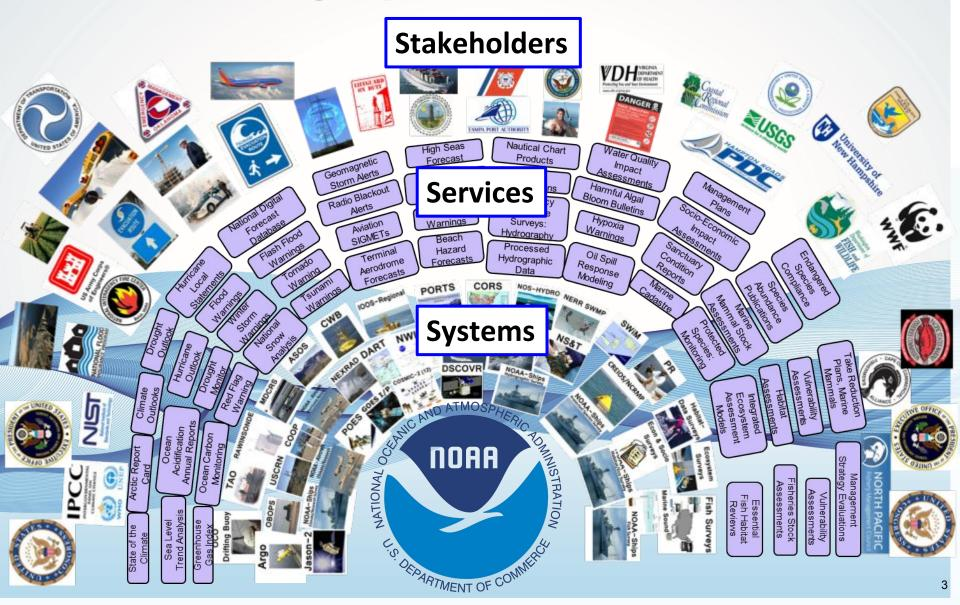
98th Annual Meeting American Meteorological Society Austin, Texas



Overview

- NOAA's Portfolio Management Responsibility
- NOAA's Value Tree, Tools and Results

Understanding, Managing, and Realizing Observing System Intrinsic Value



NOAA's Observing System Architecture Policy



NAO 212-16: POLICY ON NOAA OBSERVING SYSTEMS PORTFOLIO MANAGEMENT

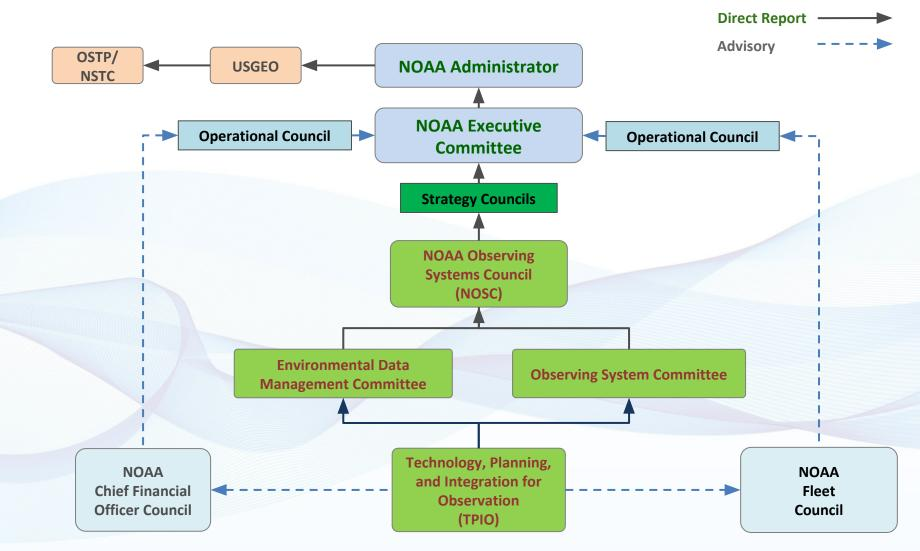
Issued 10/15/2016; Effective 11/1/2016; Last Reviewed: 11/1/2016

NAO 212-16: POLICY ON NOAA OBSERVING SYSTEMS PORTFOLIO MANAGEMENT PDF 🔊

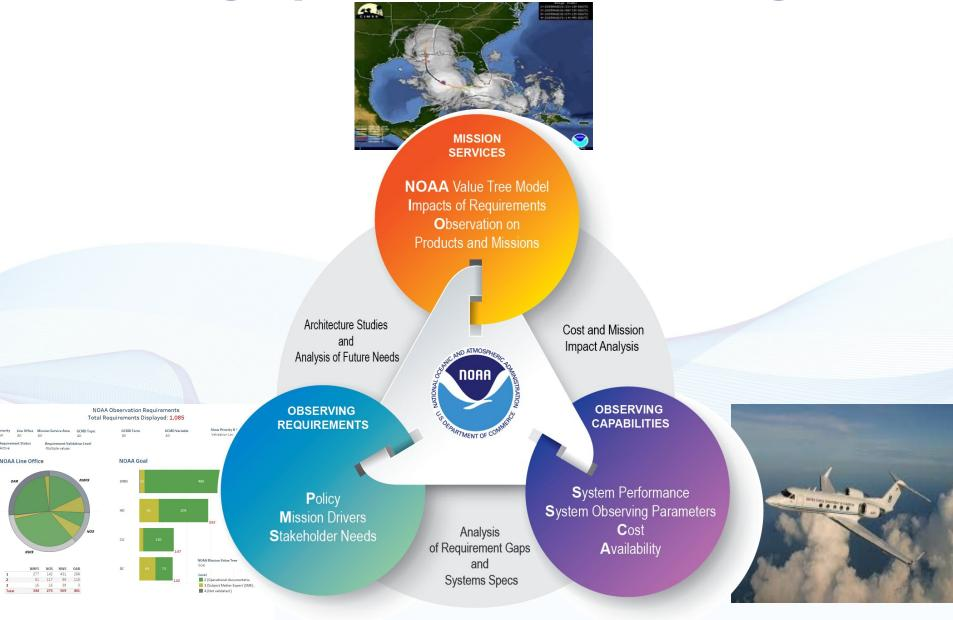


Establishes policies, responsibilities, and requirements that relate to managing NOAA's portfolio of observing systems.

Policy Execution Through NOAA's Strategic Councils



Observing System Portfolio Management



NOAA's Services Value Tree



NATION READY WEATHER

1. Aviation Weather and Volcanic Ash

- 2. Fire Weather
- 3. Hydrology and **Water Resources**
- 4. Marine Weather and **Coastal Events**
- 5. Hurricane/Tropical Storms
- 6. Routine Weather
- 7. Severe Weather
- 8. Space Weather
- 9. Tsunami
- 10.Winter Weather
- 11.*Environmental **Modeling Prediction**
- 12. Science, Services and Stewardship



- 1. Ecosystem **OCEANS** Monitoring, Assessment and Forecast
- 2. Fisheries HEALTHY Monitoring, Assessment and Forecast
 - 3. Habitat **Monitoring and** Assessment
 - 4. Protected Species **Monitoring**
 - 5. Science, Services and Stewardship



- 1. Coastal Water COASTS Quality
 - 2. Marine **Transportation**
 - 3. Planning and Management
 - 4. Resilience to **Coastal Hazards** and Climate Change
 - 5. Science, Services and Stewardship



- Assessments of CLIMATE **Climate Changes** and Its Impacts
 - 2. Climate Mitigation and Adaptation **Strategies**
 - 3. Climate Science and **Improved Understanding**
 - 4. Climate Prediction and Projections

National Weather Service

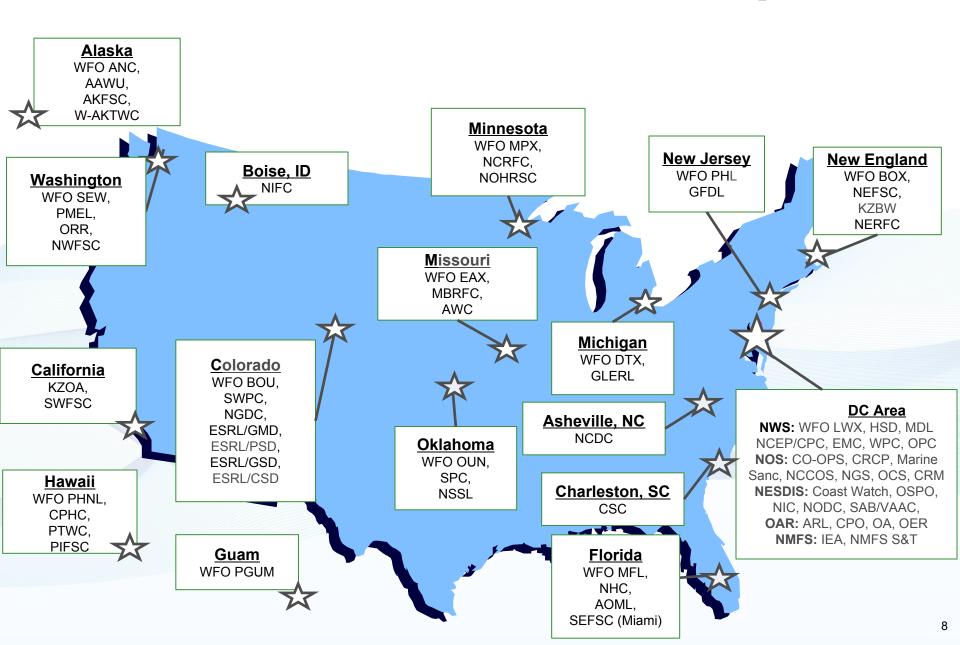
National Marine Fisheries Service **National Ocean** Service

Office of Oceanic and **Atmospheric Research**

National Environmental Satellite, Data, and Information Service (NESDIS) Office of Marine and Aviation Operations (OMAO)

RESILIENT

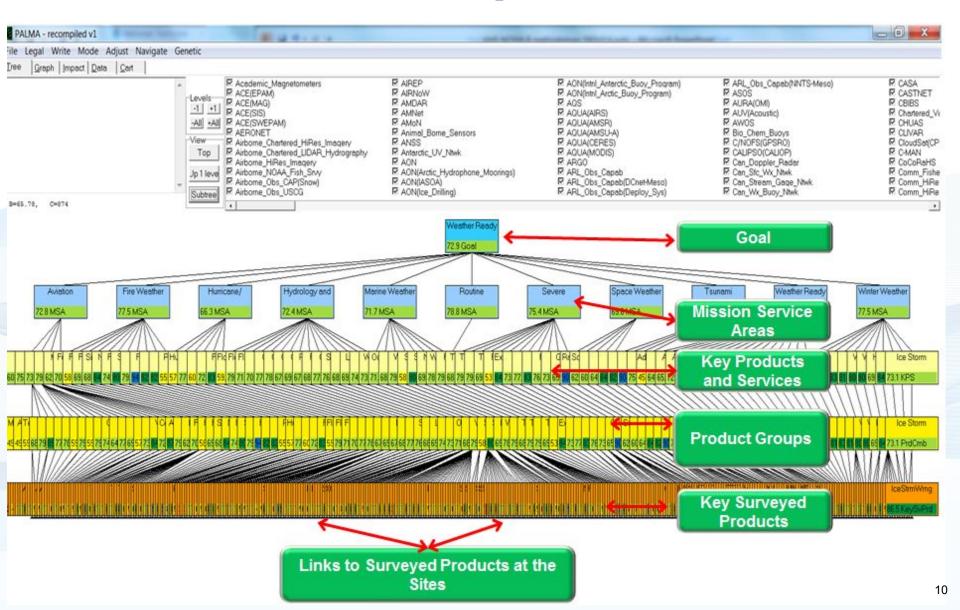
NOAA Business Units Surveyed




NOAA Value Tree Hierarchy Vertical Slice



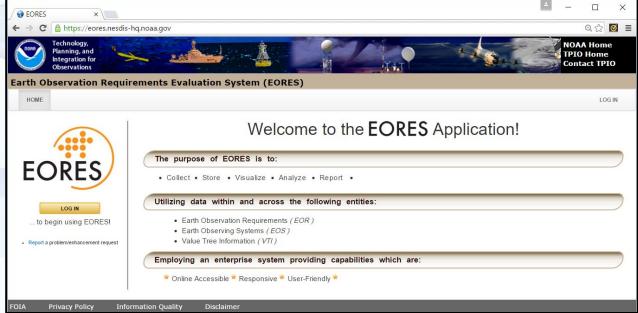
NOAA Value Tree Hierarchy Weather Ready Nation Tree



Portfolio Analysis Tools

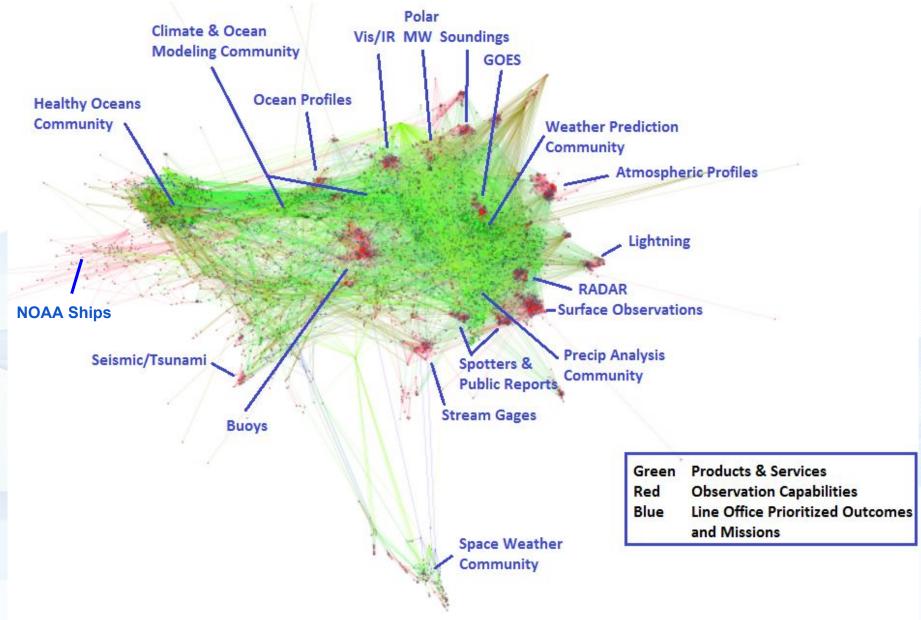




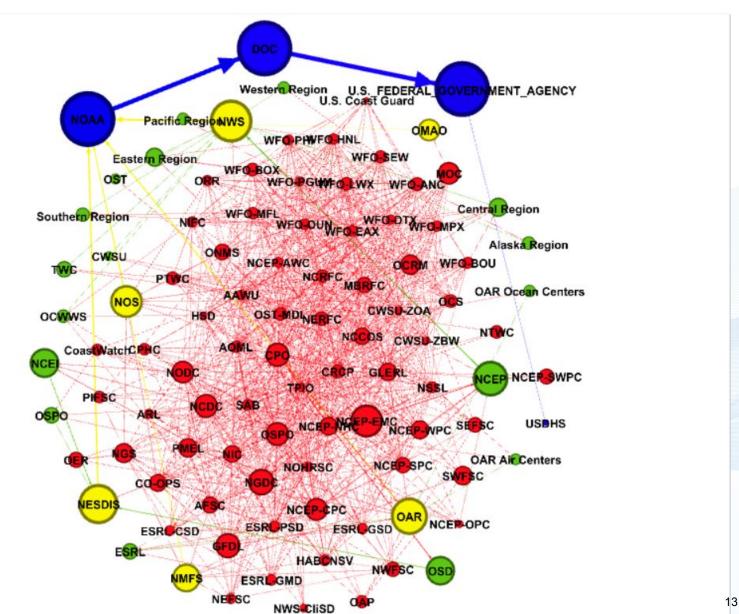




Value Tree Node Graph



NOAA Business Unit Interdependence



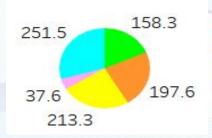
Top 20 Observations Programs

	NOAA							
	Observation Program	Impact Category						
1	International Joint Polar System	Very High						
2	NOAA Ships	Very High						
3	Geostationary Operational Environmental Satellite 12-15	Very High						
4	Next Generation Weather Radar	Very High						
5	National Water Level Observation Network	High						
6	Jason Ocean Surface Topography Mission (2, 3 & CS)	High						
7	NOAA Aircraft	High						
8	Commercial Fisheries Dependent Data Surveys	High						
9	Global Argo Profiling Floats	High						
10	Upper-air Rawinsonde Network Program	High						
11	Fisheries Science Center Observing and Lab Capabilities	High						
12	National Observer Program	High						
13	ASOS/AWOS/SAWRS Group	High						
14	University-National Oceanographic Laboratory System	High						
15	AQUA	High						
16	Habitat Assessment	High						
17	National Estuarine Research Reserve System-Wide Monitoring Program	High						
18	Coral Reef Ecosystem Integrated Observing System/National Coral Reef Monitoring Plan	Moderate						
19	Global Drifter Program	Moderate						
20	Animal Borne Tagging and Bar Coding System	Moderate						

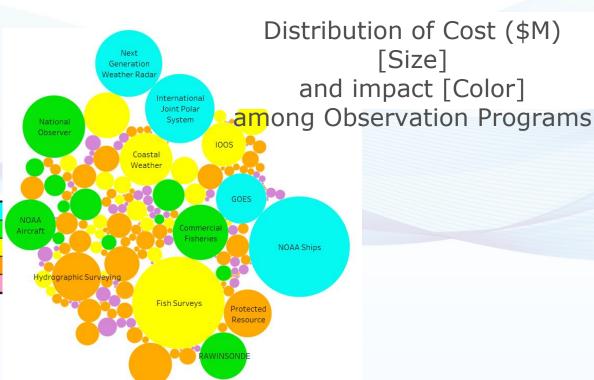
NOAA's Observing System Portfolio

Observing	Space		Land		Air		Marine		Total	
Systems	NOAA	Other	NOAA	Other	NOAA	Other	NOAA	Other	NOAA	Other
# in Operations	6	35	37	27	12	9	42	6	97	77
# in Development	3	5	1	1	2	0	2	0	8	6
# in Research	0	0	4	0	2	0	4	0	10	0
Measurement Domain			Land, Air		Land, Air, Marine		Air, M	larine		
Platforms Include (but not limited to)	Polar Satellites Geo Satellites Alt Satellites		Radars Towers Surface Systems		Aircraft Balloons UAVs		Ships Buoys Other Vessels			

Distribution of Cost (\$M) among Impact Categories



Very High Moderate Supplemental



[Size]

Earth Observation Assessment



2016 NATIONAL EARTH OBSERVATION ASSESSMENT

2017 NATIONAL PLAN FOR CIVIL EARTH OBSERVATIONS

The second *National Plan for Civil Earth Observations* is pending, it will be released by the Office of Science and Technology Policy (OSTP), Executive Office of the President (EOP)

NOAA Technical Report NESDIS

doi:10.7289/V52V2D1H



NOAA Observing System Integrated Analysis (NOSIA-II) Methodology Report

Washington, D.C. December 2015



