Army and Air Force Exchange Service

REVISED FINAL ENVIRONMENTAL REVIEW FOR THE CONSTRUCTION OF A NEW BASE EXCHANGE

KADENA AIR BASE, OKINAWA, JAPAN



MAY 2007

	Report Docume			Form Approved 1B No. 0704-0188		
maintaining the data needed, and c including suggestions for reducing	lection of information is estimated to completing and reviewing the collect this burden, to Washington Headqu uld be aware that notwithstanding ar DMB control number.	ion of information. Send comments arters Services, Directorate for Info	regarding this burden estimate rmation Operations and Reports	or any other aspect of the 1215 Jefferson Davis	is collection of information, Highway, Suite 1204, Arlington	
1. REPORT DATE MAY 2007	2 DEDORT TYPE				3. DATES COVERED 00-00-2007 to 00-00-2007	
4. TITLE AND SUBTITLE			5a. CONTRACT	NUMBER		
	ronmental Review f	5b. GRANT NUM	/BER			
Exchange at Kadei	na Air Base, Okinav	va, Japan		5c. PROGRAM E	LEMENT NUMBER	
6. AUTHOR(S)				5d. PROJECT NU	JMBER	
				5e. TASK NUMBER		
				5f. WORK UNIT NUMBER		
7. PERFORMING ORGANIZATION NAME(S) AND ADDRESS(ES) Departments of the Army and Air Force, Army and Air Force Exchange Service, 3911 South Walton Blvd, Dallas, TX, 75236-1598			8. PERFORMING ORGANIZATION REPORT NUMBER			
9. SPONSORING/MONITO	RING AGENCY NAME(S) A	AND ADDRESS(ES)		10. SPONSOR/MONITOR'S ACRONYM(S)		
				11. SPONSOR/MONITOR'S REPORT NUMBER(S)		
12. DISTRIBUTION/AVAII Approved for publ	LABILITY STATEMENT ic release; distributi	ion unlimited				
13. SUPPLEMENTARY NO	DTES					
14. ABSTRACT						
15. SUBJECT TERMS						
16. SECURITY CLASSIFICATION OF:		17. LIMITATION OF	18. NUMBER	19a. NAME OF		
a. REPORT unclassified	b. ABSTRACT unclassified	c. THIS PAGE unclassified	ABSTRACT Same as Report (SAR)	e as 92		

Standard Form 298 (Rev. 8-98) Prescribed by ANSI Std Z39-18

REVISED FINAL ENVIRONMENTAL REVIEW FOR THE CONSTRUCTION OF A NEW BASE EXCHANGE

KADENA AIR BASE, OKINAWA, JAPAN

Submitted to:

Army and Air Force Exchange Service (AAFES)

MAY 2007



PRINTED ON RECYCLED PAPER

			Page
LIS	T OF	TABLES	ii
LIS	T OF	FIGURES	ii
LIS	T OF	ACRONYMS, ABBREVIATIONS, AND SYMBOLS	iii
1.	PUR	POSE FOR THE ACTION	
	1.1	Proposed Action	1-1
	1.2	Purpose and Need of the Proposed Action	
	1.3	Environmental Review Framework	
	1.4	Scope of the Environmental Review	1-2
		1.4.1 Environmental Issues Eliminated Through Preliminary Impact Analyses of the	
		Proposed Action and Alternatives	
		1.4.2 Issues Associated with the Proposed Action	1-5
2.	PRO	POSED ACTION DESCRIPTION	2-1
	2.1	Proposed Action (Preferred Alternative)	
		2.1.1 Construction and Repair	
	2.2	No Action Alternative	
3.	AFF	ECTED ENVIRONMENT	
	3.1	Air Quality	
		3.1.1 Air Quality Standards	
	3.2	Water Resources	
		3.2.1 Surface Waters	
		3.2.2 Stormwater	
		3.2.3 Water Quality	
	3.3	Soils and Geology	
	3.4	Cultural Resources	
	3.5	Biological Resources	
		3.5.1 Vegetation	
		3.5.2 Wildlife	
		3.5.3 Protected Species	
4.		IRONMENTAL CONSEQUENCES	
	4.1	Air Quality	
		4.1.1 Significance Criteria	
		4.1.2 Overview of Impacts	
		4.1.3 Proposed Action	
	4.2	4.1.4 No Action Alternative	
	4.2	Water Resources 4.2.1 Significance Criteria	
		4.2.1 Significance Criteria	
		4.2.3 Proposed Action	
		4.2.4 No Action Alternative	
	4.3	Geology and Soils	
		4.3.1 Significance Criteria	
		4.3.2 Overview of Impacts	
		4.3.3 Proposed Action	
		4.3.4 No Action Alternative	
	4.4	Cultural Resources	
		4.4.1 Significance Criteria	
		4.4.2 Overview of Impacts	

TABLE OF CONTENTS

TABLE OF CONTENTS CONT'D

Page

		4.4.3	Proposed Action	4-5
		4.4.4	No Action Alternative	
	4.5	Biolog	ical Resources	4-6
		4.5.1	Significance Criteria	
		4.5.2	Overview of Impacts	
		4.5.3	Proposed Action	4-6
		4.5.4	No Action Alternative	4-6
5.	CUM	IULATI	VE IMPACTS AND IRREVERSIBLE AND IRRETRIEVABLE COMMITMENT OF	
	RES		S	
	5.1		nd Present Actions Relevant to the Proposed Action and Alternatives	
	5.2	Reason	hably Foreseeable Future Actions that Interact with the Proposed Action	5-1
	5.3	Analys	sis of Cumulative Impacts	5-2
		5.3.1	Air Quality	5-2
		5.3.2	Water Resources	5-2
		5.3.3	Geology and Soils	5-2
		5.3.4	Cultural Resources	
		5.3.5	Biological Resources	5-3
6.	MAN	NAGEM	ENT REQUIREMENTS	6-1
	6.1	Air Qu	ıality	6-1
	6.2	Water	Resources	6-1
	6.3		esources	
	6.4	Constr	uction-Related Management Requirements	6-1
	6.5	Cultura	al Resources	6-2
	6.6	Biolog	ical Resources	6-3
7.	REF	ERENC	ES	7-1
AP	PEND	DIX A A	ir Quality	A-1
			iological and Cultural Resources Mitigation Plan	
			ed Data Book Animal Species for Okinawa	
			equest for Environmental Impact Analysis	
			atural Resources Survey	

LIST OF TABLES

Page

Table 2-1.	Summary of Asset Construction and Demolition	2-1
	Criteria Pollutant Emissions from Mobile and Stationary Sources	
Table 3-2.	Identified Structures Within Project Area	3-6
Table 3-3.	Known Archaeological Sites Within One-Quarter Mile of the Project Area	3-6
Table 4-1.	KAB Emissions in Comparison to Proposed Activities	4-1

LIST OF FIGURES

Page

Figure 1-1.	Regional Setting of the Proposed Action	. 1-3
	Proposed BX Building Location	
-	Site Construction Plan	
Figure 3-1.	Stormwater System Within the Project Area	. 3-3
Figure 3-2.	Previously Identified Archaeological Sites Within One-quarter Mile of Project Area	. 3-7
Figure 3-3.	Plant Communities Within the Proposed Project Area	. 3-9

LIST OF ACRONYMS, ABBREVIATIONS, AND SYMBOLS

μ/m^3	Micrograms per Cubic Meter
III MEF	III Marine Expeditionary Force
18 AMDS/SGPG	18 th Civil Engineer Squadron, Bioenvironmental Engineering Flight
718 CES/CEV	718 th Civil Engineer Squadron, Environmental Flight
AAFES	Army and Air Force Exchange Service
AB	Air Base
ACAM	Air Conformity Applicability Model
AEI	Air Emissions Inventory
AFI	Air Force Instruction
AICUZ	Air Installation Compatible Use Zone
AOC	Area of Concern
APZ	Accident Potential Zone
bgs	Below Ground Surface
Bld.	Building Dest Menocement Desting
BMP	Best Management Practice
BX	Base Exchange
CATM CFR	Combat Arms Training Range Code of Federal Regulations
CIP	Capital Improvement Projects
CO	Carbon Monoxide
CU CY	Calendar Year
dB	Decibel(s)
DoD	Department of Defense
EIAP	Environmental Impact Analysis Process
EO	Executive Order
EOD	Explosive Ordnance
ER	Environmental Review
ESQD	Explosive Safety Quantity Distance
FGS	Final Governing Standards
ft	Foot/Feet
ft ²	Square Feet
FY	Fiscal Year
gal	Gallon
GIS	Geographic Information System
HWMP	Hazardous Waste Management Program
HWPM	Hazardous Waste Program Manager
HWSA ICRMP	Hazardous Waste Storage Area
JEGS	Integrated Cultural Resources Management Plan Japan Environmental Governing Standards
KAB	Kadena Air Base
km	Kilometer(s)
km ²	Square Kilometer(s)
lbs	Pound(s)
m	Meter(s)
MEB	Marine Expeditionary Brigade
mi ²	Square Mile(s)
MILCON	Military Construction
N/A	Not Applicable
NEPA	National Environmental Policy Act
NO _x	Nitrogen Oxides
NRMU	Natural Resources Management Unit
ODS	Ozone Depleting Substance
OHS	Oil and Hazardous Substance
OPG	Okinawa Prefectural Government
OPRDB DM	Okinawa Prefecture Red Data Book
PM ₁₀	Particulate Matter with a Diameter Less than or Equal to 10 Microns

LIST OF ACRONYMS, ABBREVIATIONS, AND SYMBOLS CONT'D

Parts per Million Red Data Book (Japanese) Region of Influence Sulfur Dioxide Status of Forces Agreement Sulfur Oxides Spill Prevention Control and Countermeasures Spill Prevention and Response Plan Stormwater Pollution Prevention Plan United States U.S. Army Corps of Engineers U.S. Air Forces, Pacific Command U.S. Pacific Command
U.S. Pacific Command Unexploded Ordnance
Volatile Organic Compound

1. PURPOSE FOR THE ACTION

1.1 PROPOSED ACTION

Army and Air Force Exchange Service (AAFES) proposes to construct a new Base Exchange (BX) at Kadena Air Base (KAB) in Okinawa Japan. The new BX would provide a 330,438-square-foot, two-story shopping complex. The facility is designed to provide a one-stop shopping experience for base personnel, their families, and retired military in the region. The new BX would contain the main store, two food courts, and a concession mall along with other amenities.

The action would require that the AAFES construct new facilities and demolish two existing buildings on the main base. Associated with this action would be parking lot construction and associated infrastructure such as utility hook-ups to the new buildings. The new facility would not increase the number of military personnel at Kadena Air Base, as it is a replacement for an already existing facility. The facility would begin construction in Fiscal Year (FY) 2008. The regional setting of this Proposed Action is shown in Figure 1-1.

1.2 PURPOSE AND NEED OF THE PROPOSED ACTION

The purpose of the BX construction is to provide a more updated and expanded shopping experience on base for current and retired personnel living on and around KAB. The Kadena main store is fragmented and is of insufficient size to meet current base needs for both sales and storage. Additionally, AAFES considers the current facilities for parking and food concessions as inadequate.

1.3 ENVIRONMENTAL REVIEW FRAMEWORK

This environmental review is conducted in accordance with the following:

- Department of Defense (DoD) Japan Environmental Governing Standards. Headquarters, U.S. Forces, Japan. August 2004.
- Executive Order (EO) 12114. Environmental Effects Abroad of Major Federal Actions.
- DoD Directive 6057.2 and 32 Code of Federal Regulations (CFR) Part 187. Environmental Effects Abroad of Major Department of Defense Actions.
- 32 CFR 989. Environmental Impact Analysis Process (EIAP).

The Japan Environmental Governing Standards (JEGS) provide specific policies, procedures, and environmental compliance criteria for ensuring that DoD activities and installations in the host nation protect human health and the natural environment. The DoD consolidated the JEGS working with all service components and installations within the host nation, the American embassy and the host nation governmental agencies. The JEGS are the Final Governing Standards (FGS) created for the host nation based on United States (U.S.) overseas requirements, Japanese environmental laws, base rights and the Status of Forces Agreement (SOFA) and other

international agreements. The JEGS is the sole source document of environmental compliance and requirements, and the primary source document of environmental guidance and standards for service components in Japan.

EO 12114 directs federal agencies to consider environmental impacts in making decisions regarding actions of the federal government. DoD Directive 6057.2, which is codified in 32 CFR Part 187, provides policies, definitions, and procedures to implement EO 12114 for the DoD agencies. This directive requires environmental impact analysis for certain major federal actions that have significant effects on the environment outside of the geographical borders of the United States, its territories, and possessions. DoD Directive 6057.2 limits the requirement to conduct environmental impact analysis to only those major federal actions that affect the global commons, ecological resources of global importance, or the environment of a foreign nation, or that provide a toxic or radioactive emission or effluent to a foreign nation. An Environmental Review (ER), as described under Enclosure 2 of DoD Directive 6057.2, is a survey of the important environmental issues involved in a proposed major federal action. It does not include all possible environmental issues and it does not include the detailed evaluation required in an environmental impact statement. The review must include a description of the Proposed Action, an identification of the important environmental issues, aspects of the Proposed Action that ameliorate or minimize the impact on the environment, and any actions taken or planned by a participating foreign government that will affect environmental considerations.

The Air Force's EIAP (32 CFR 989) provides procedures for environmental impact analysis both within the United States and abroad. Parts 37 and 38 of 32 CFR 989 address the procedures and requirements for analysis abroad, and refer to 32 CFR 989, Part 187, *Environmental Effects Abroad of Major Department of Defense Actions*, for implementation.

AAFES will circulate the ER for review and comment by the U.S. Air Forces, Pacific Command (USPACAF) host installation. Based on the results of the impact analysis, the USPACAF host installation commander will issue a Determination of Impacts.

1.4 SCOPE OF THE ENVIRONMENTAL REVIEW

AAFES prepared this document in accordance with the regulations outlined for DoD installations overseas (Section 1.3) and the JEGS developed for the host nation. Due to the Proposed Action being located overseas and the sole source of requirements being the JEGS, the U.S. National Environmental Protection Agency (NEPA) requirements are not applied. Therefore in this ER, a "NEPA-like" impact analysis and review of issues is applied using the JEGS developed for the host nation, with consideration of other environmental issues that are pertinent to the Region of Influence (ROI). Therefore, this section identifies those issues that are eliminated from this review and those issues that will be carried forward in the review.



Figure 1-1. Regional Setting of the Proposed Action

1.4.1 Environmental Issues Eliminated Through Preliminary Impact Analyses of the Proposed Action and Alternatives

Preliminary impact analysis has eliminated airspace, utilities, land use, floodplains, wetlands, socioeconomic issues, noise, transportation, and safety as issues for detailed analysis.

Impacts to airspace have been eliminated as an issue. The Proposed Action would not affect current use of airspace.

Floodplain, groundwater and wetland impacts have been eliminated as issues. The Proposed Action does not impact groundwater sources or occur within or adjacent to an existing floodplain or wetland.

Socioeconomic factors are not an issue with this project. Local residents would be involved in the construction of facilities, roads, and utilities. There would be no appreciable increase in permanent personnel to affect the local economy. More employment opportunities may be possible on Kadena AB owing to the operation of the new facility. It is assumed that currently available local personnel would fill any new positions above those offered by the current BX operation.

Noise is not an issue with the Proposed Action. The project is not located within any recognized high noise (65 decibels [dB] or above) zones. Ground clearing, grading, and construction would produce noise from heavy machinery but these effects would be noticed primarily during daylight hours and would be temporary.

Impacts to traffic and utilities have been eliminated as an issue. Kadena AB personnel are confident that the present infrastructure of the base will support the BX facility with no added major infrastructure improvements save for surface parking and new access points into the facility. The proposed action will not result in the closure of a major public (i.e., non-military) thoroughfare or increase traffic in measurable volume such as the capacity ratio of local roads (Stocker, 2007).

Impacts to safety have also been eliminated as an issue. The project is not located near any Accident Potential Zones (APZs). APZs are geographic areas around the airfield where historical data have shown where most aircraft accidents occur. In addition, the project area is not located near any explosive safety quantity-distance (ESQD) clearance zones that provide safe setback areas around explosive-handling facilities. Standard and accepted safety practices will be used by AAFES during the construction and demolition of facilities.

Land use on KAB is generally compatible with mission requirements with few conflicts. The Proposed Action was screened for potential overlap of proposed BX use with existing land use types. The building construction and facility use components of the Proposed Action occurring on main base would be compatible with actions occurring there now. Components of the Proposed Action associated with the operation sites occur within areas designated for community commerce and open usage. The physical locations of the operation site are therefore compatible with existing land use.

Impacts resulting from hazardous materials have been eliminated from detailed analysis. The Proposed Action would not significantly increase hazardous wastes flow or hazardous materials. As the proper handling, use, and disposal of hazardous materials and waste are routine at KAB, personnel will adhere to the present JEGS tracking and reporting requirements as well as the KAB spill prevention and response plan (SPRP) developed in February 2003 and most recently reviewed in July 2005. All generated solid waste will be transported off base through a permitted contractor for disposal in an off-base landfill. Solid waste associated with demolition and construction activities would be recycled and thus have little or no impact. Solid waste management would be implemented within the JEGS requirements and the SPRP being executed at KAB. Management requirements for the proper handling of these wastes during construction are presented in Chapter 6.

1.4.2 Issues Associated with the Proposed Action

Potential impacts resulting from the Proposed Action are associated with the following resource categories:

Air Quality

Construction has the potential to generate combustive emissions and dust, temporarily reducing air quality on and off base. In addition, the potential usage of on-site generators and boilers is also examined.

Water Resources

Construction of facilities and parking lots would increase impervious surface area. This has the potential to increase the amount of stormwater and associated pollutants potentially transported into nearby surface waters.

Construction or modification of stormwater box culverts and engineered stream banks will also need to be discussed as they relate to maintaining water quality and handling stormwater.

Soil Resources

Ground clearing and grading from construction would potentially increase wind and waterborne soil erosion. The proposed location is adjacent to a steeply banked creek that would increase the risk of erosion. Erosion of reddish soil into water bodies is currently an issue for some areas of Okinawa.

Cultural Resources

Ground clearing, grading activities, and building construction would potentially affect cultural resources.

Biological Resources

The Proposed Action would potentially require tree and shrub removal, which may harm protected species or their habitat.

This page is intentionally blank.

2. PROPOSED ACTION DESCRIPTION

2.1 PROPOSED ACTION (PREFERRED ALTERNATIVE)

AAFES proposes to construct a new BX on Kadena AB (Figure 2-1). This new facility would replace the existing BX located directly northeast of the proposed construction (Figure 2-2). To support the mission of current and future personnel on Kadena AB, AAFES would provide and operate upgraded and enlarged BX facilities, expanded parking, limited infrastructure improvements, and would demolish the currently existing outmoded facility. For the purposes of analysis, elements of the Proposed Action include facility construction and subsequent operation, and existing facility demolition.

A mitigation plan can be found in Appendix B of this document. AAFES will comply with recommended mitigations concerning the Proposed Action to avoid potential harm to identified significant resources.

2.1.1 Construction and Repair

Figure 2-1 depicts the locations of assets (e.g., buildings, parking, fencing) AAFES needs to construct or demolish. Table 2-1 lists each asset, proposed function, square footage, and the action to be undertaken in reference to these structures. In summary, AAFES would construct a new BX totaling 330,438 square feet (ft²), and subsequently demolish 154,014 ft² of existing structures that would then be replaced by additional surface parking. The land proposed for this action is primarily cleared, covered with grass and small shrubs and trees, paved, or currently developed. Following the construction of the new BX, the existing BX would be demolished and the underlying property would be paved and used for surface parking.

Proposed Function	Asset	Action	Area (ft ²)
Current BX	Bld. 413	Demolish	126,616
Current DA	Bld. 409	Demolish	ish 126,616 ish 27,398 act 330,438
Proposed BX	New Bld. on cleared land SW of current BX Facility	Construct	330,438
Parking	where Bld.413 currently sits	Construct	N/A

 Table 2-1. Summary of Asset Construction and Demolition

Bld. = building; N/A = not applicable; SW = Southwest

2.2 NO ACTION ALTERNATIVE

The No Action Alternative would be for AAFES not to construct the proposed BX on Kadena AB. Personnel at Kadena AB would continue to use existing BX facilities and would not benefit from newer and more expansive AAFES services.

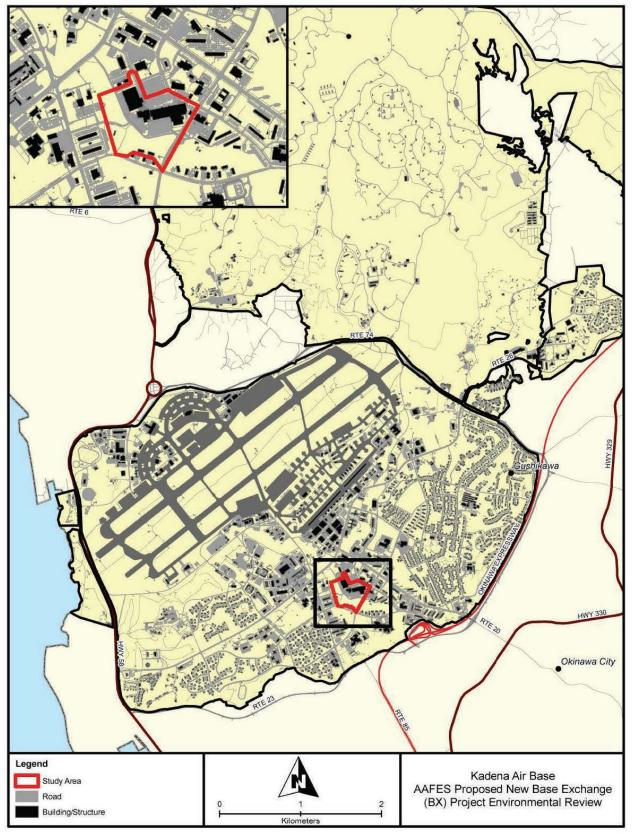


Figure 2-1. Proposed BX Building Location

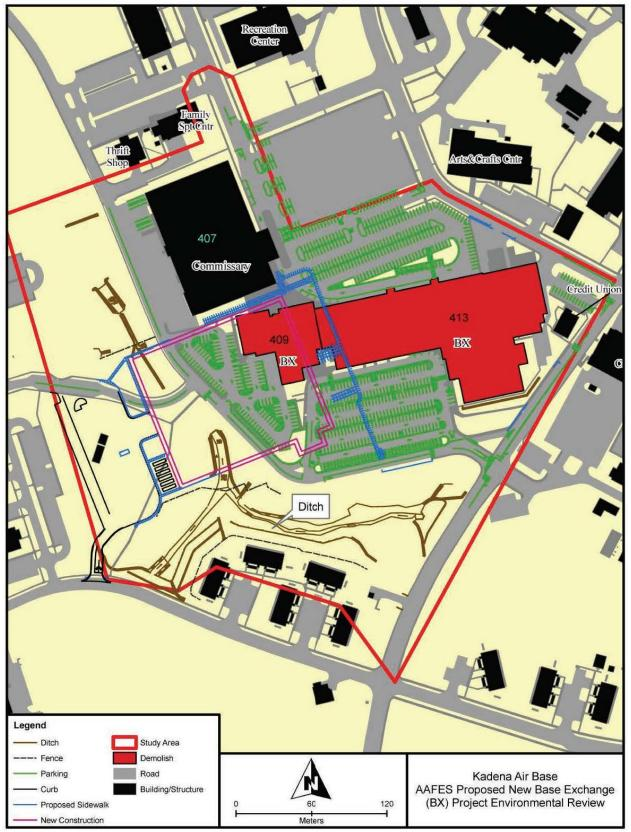


Figure 2-2. Site Construction Plan

This page is intentionally blank.

3. AFFECTED ENVIRONMENT

3.1 AIR QUALITY

Air quality is determined by the type and amount of pollutants emitted into the atmosphere, the size and topography of the air basin, and the prevailing meteorological conditions. The levels of pollutants are generally expressed on a concentration basis in units of part per million (ppm) or micrograms per cubic meter (μ/m^3). Although there is an air monitoring network similar to the site-specific volumetric analyzers used in the United States to determine compliance with the U.S. National Ambient Air Quality Standards, data results from the Japanese air monitoring network were not available for the specific prefectures where the proposed activities would occur. In situations where air monitoring data is unavailable, emissions inventory data is used as a baseline and compared to the emissions associated with the proposed activity.

Despite the fact that air monitoring network data and stationary source emissions inventory data were not available for KAB, mobile source emissions data for Calendar Year (CY) 2004 was available and Table 3-1 provides a summary.

Emissions* Type	NO _x	СО	VOC	PM ₁₀	SO _x
Mobile**	411.78	1,064.96	197.17	172.75	60.62
Stationary***	57.46	28.53	150.41	17.98	33.50
Totals	469.24	1,093.49	347.58	190.73	94.12

Table 3-1.	Criteria Pollutan	t Emissions from	n Mobile and Stationa	ry Sources
	•			

 NO_x = Nitrogen Oxides; CO = Carbon Monoxide; VOC = Volatile Organic Compounds; SO_x = Sulfur Oxides

*Emissions are represented in tons per year

** Mobile emissions data as represented in 2002 Air Emissions Inventory (AEI)

*** Stationary emissions data as represented in 2004 AEI

3.1.1 Air Quality Standards

Air quality standards are governed under the JEGS. The JEGS provide specific equipment standards and reporting requirements for the following equipment: steam and hot water generating units, incinerators, chromium electroplating and chromium anodizing tanks, halogenated solvent cleaning machines, units containing ozone-depleting substances (ODS), and motor vehicles. Additionally, the JEGS address open burning (U.S. Forces, Japan, 2006). Appendix A contains detailed requirements for specific types of equipment identified in the JEGS.

3.2 WATER RESOURCES

This section provides information on surface waters, ground water, wetlands, and stormwater drainage patterns within the project area.

3.2.1 Surface Waters

There are no natural lakes or rivers on KAB, though several natural streams are present and receive water from the base stormwater system (U.S. Air Force, 2004a). An intermittent stream is adjacent to the proposed construction site, and a small perennial river lies approximately 110 meters (m) to the south. There are no other natural surface water bodies near the proposed construction site (Figure 3-1).

3.2.2 Stormwater

As mandated in the JEGS, KAB manages stormwater runoff within the guidelines of a Stormwater Pollution Prevention Plan (SWPPP). Stormwater discharge from KAB is diverted into the installation's stormwater conveyance systems and natural ravines (Figure 3-1). The natural streams on KAB are utilized as part of the network of stormwater discharge. All stormwater generated on KAB either discharge at the East China Sea or into the Hija River which also drains into the East China Sea. The Hija River also serves as one of the water sources for the Chatan WTP (Kuniyoshi, 2007). The western half of the main base airfield drains into the East China Sea through a series of drainage ditches. The eastern half of the airfield collects in drainage ditches that discharge into the Hija River (U.S. Air Force, 2004a).

Soil erosion due to stormwater runoff is an issue of concern on Kadena AFB. Soils in the area are very prone to erosion. Under normal rainfall conditions on undisturbed lands, the vegetative cover and its associated root layer protects the soil from direct rainfall impact and helps hold the soil in place. During heavy precipitation events (e.g., typhoons), the unconsolidated soils become saturated with water and entire hillsides can slump or slide downhill. The soil with its water load becomes so heavy that a plastic flow develops along the interface where the saturated zone meets either a drier, unsaturated soil or bedrock. Under these circumstances, even a dense vegetation cover will not protect the soil, and the vegetation will slide with the soil (U.S. Air Force, 2004). When dealing with areas that have been cleared of their natural vegetation, these conditions are amplified.

Activities associated with construction, such as using heavy equipment on wet soil and vegetation removal increase erosion and facilitate in sediment transport to base stormwater infrastructure systems. Low-lying areas on base tend to flood due to sediment-clogged storm sewers, collection boxes, and drainage ditches (U.S. Air Force, 2004).

3.2.3 Water Quality

Surface water and groundwater quality within the project area is expected to be good based on sample results and implementation of protective measures. The 18th Civil Engineer Squadron, Bioenvironmental Engineering Flight (18 AMDS/SGPG), and the OPG, monitor streams, stormwater outfalls, and shoreline locations for water quality within and outside KAB. Monitoring results have not indicated the presence of pollutants or water quality parameters that exceed benchmark concentrations (Kuniyoshi, 2007).

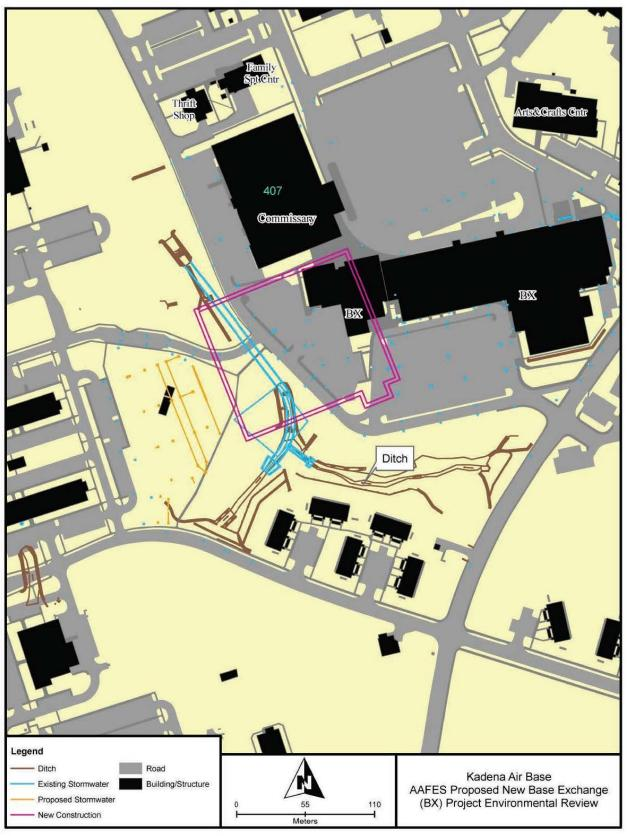


Figure 3-1. Stormwater System Within the Project Area

The 718th Civil Engineer Squadron, Environmental Flight (718 CES/CEV) administers the SPRP, the SWPPP and best management practices (BMPs) for erosion control to protect surface and ground water quality. The SPRP incorporates a Spill Prevention Control and Countermeasures (SPCC) Plan and the Oil and Hazardous Substance (OHS) Pollution Contingency Plan. The 18 AMDS/SGPG regularly monitors groundwater sampled from base wells (U.S. Army, 2005). The 718 CES/CEV reviews each construction project specification document on KAB for erosion control requirements to protect water quality. The BMPs to prevent pollutant loading into receiving water bodies during construction activities include the use of sediment barriers, grading controls, and measures to prevent vehicle tracking of sediment. The 718 CES/CEV can inspect construction sites for implementation of erosion control BMPs, however, this is not a routine requirement for construction projects.

3.3 SOILS AND GEOLOGY

This section discusses soil types within the proposed project area described in Chapter 2. Depending on their properties and the topography in which they occur, soils have varying degrees of susceptibility to erosion. This section will discuss the potential that soils underlying the KAB proposed project site have for erosion. This section will also consider regional geology and potential hazards resulting from regional geology.

The Ryukyu Islands are the emergent parts of a geotectonic arc that extends from the island of Kyushu, Japan to the northeast coast of Taiwan (U.S. Air Force, 2004). The location of Okinawa along the Philippine/Eurasian plate subduction zone makes this one of the most geologically active regions in the world. Always present environmental hazards around KAB include typhoons, earthquakes, and volcanic eruptions. The area averages one magnitude 5 or greater earthquake every year (USGS, 2006). An additional hazard to the area is that regional seismic activity under specific circumstances may generate tidal wave activity.

Southern Okinawa is located within a formation known as the Shimajiri Belt. Layers of upper Tertiary clay, silt, sand, gravel, and limestone characterize this feature. The bedrock beneath KAB is a coral limestone formation that occurs as surface outcrops in areas within the base and also ranges in depth from 20 to 30 ft below the surface (U.S. Air Force, 2004).

The physiographic makeup of KAB consists of a limestone-bedded terrain consistent with other areas of the southern provinces. The southern portion of the island is characterized by low-lying rolling terrain with coastal plains ascending to dissected uplands in the interior (U.S. Air Force, 2004). Like the soil characteristics described below, topography and surface drainage features, specifically, are potential erosion factors to consider when undertaking construction-related activities.

Soil orders within KAB are listed as Alfisols, and Ultisols (U.S. Air Force, 2004). Alfilsols at KAB are formed from moderately weathered materials of subtropical regions. These soils have high clay content with erosive episodes during high rainfall. At KAB, the representative alfisol is Shimajiri Mahji soils. This is a neutral, limestone-based soil (Rhodualts) that is typically silty

to silty clay with coral limestone bedrock as the bedrock material (U.S. Air Force, 2004). Ultisols occur in areas that experience high precipitation over geologically mature landscapes. Specifically, ultisols at KAB consist of Kumigami Mahji soils that are diluvial unconsolidated sediments (Hapuldults). These soils are typically red-yellow, acidic soils with little organic content. Because of the small amount of organic content present in the soil, trees are considered necessary for biocycling nutrients through the soil. When deforestation occurs in these soil zones, soil fertility often rapidly degrades (U.S. Air Force, 2004).

In general, the soils within the project area are moderately susceptible to water erosion under natural conditions, though nearly all silty soils have a high susceptibility to erosion if exposed. The proposed site was previously developed and landscaped and would potentially require additional grading as part of any new construction activity.

3.4 CULTURAL RESOURCES

Regulations that govern U.S. Air Force activities overseas and that relate to potential impacts on cultural resources include the host nation's Environmental Governing Standards (U.S. Forces, Japan, 2004); they provide specific policies and environmental compliance criteria for ensuring that DoD activities and installations do not damage the host nation's environment. EO 12114, "Environmental Effects Abroad of Major Federal Actions," in conjunction with Air Force Instruction (AFI) 32-7006, "Environmental Program In Foreign Countries," and AFI 32-7061, "Environmental Impact Analysis Process," set guidelines within which federal agencies abroad must work, and stipulate coordination with host nations to consider and study potential environmental impacts resulting from those agencies' actions. These standards will be used to determine if there is significant harm to cultural resources due to the Proposed Action. Cultural Resource site review prior to construction and repair work is covered under Section 12-3.8a of the JEGS and Sections 4.1.2 and 4.1.3 of the Base Integrated Cultural Resources Management Plan (ICRMP) (U.S. Air Force, 2004c).

A wide variety of cultural resources spanning at least 30,000 years is known to be present on Okinawa (U.S. Air Force, 2004c). On KAB there are identified sites from the Shellmound Era (8,000 B.C. to 1,000 A.D.) to the modern historic period. There is also a possibility of earlier Late Paleolithic sites (30,000 B.C. to 8,000 B.C.) being present on KAB due to their presence on other parts of the island (Pearson, 1969).

Kadena AB has completed a Cultural Assets Survey (Haun, 1993) that includes large-scale maps depicting the locations of known cultural resource sites. The Cultural Assets Survey, geographical information system (GIS) layers and the ICRMP (U.S. Air Force, 2004c) were reviewed in detail to determine whether any sensitive cultural resources are known to be present in the vicinity of the project sites. Graphics depicting the location of cultural resource sites identified during this review or during field surveys are not provided in this report because of AFI 32-7065, which seeks to protect the resources from potential vandalism.

Almost 900 structures on KAB are 50 years old or older with an additional 1000 or more structures considered to be Cold War period structures (1946–1989). Under Air Force guidelines

and JEGS, any structures 50 years old or older or associated with significant periods or events (e.g., the Cold War) must be considered as potential historic structures and afforded consideration. There are two known historic structures in the footprint of the proposed facility, buildings 409 and 413 (Table 3-2).

Building #	Building Description	Status	Built
409	AAFES Exchange Sales Store	Demolition	1953
413	AAFES Exchange Sales Store	Demolition	1955

Table 3-2. Identified Structures Within Project Area

Both of these pillar and block concrete structures have been evaluated and have been determined to be not historically significant. Both structures have been extensively modified in the 1950s, 1960s, and 1970s (Komine, 2007).

Five archaeological resources (O-04-10-022, O-24-10-007, Site 277, tombs within project area, and O-04-10-020) are within a quarter-mile radius of the proposed project area. Of these, three sites are known tombs or tomb complexes; one site contains functional components to previous village locations; two provide evidence of shrine usage; and one is a historic bridge. Figure 3-2 shows previously identified archaeological sites outside of the project area within ¹/₄ mile and Table 3-3 lists these resources with a brief description and condition assessment of each.

Site Number	Name	Site Description	Condition	
O-24-10-007	Meenukaa	Tomb complex, well	Good	
O-04-10-022	Bijuru No Hi	Tomb complex, shrine?	Good	
O-04-10-020	Unknown	Natural Prayer Site	Not stated	
277	Ukumagai Bridge	Bridge	Good	
N/A	Tomb Complex Adjacent to Project Area (currently being analyzed)	Tomb complex	Good	

 Table 3-3.
 Known Archaeological Sites Within One-Quarter Mile of the Project Area

Source: adapted from U.S. Air Force, 2004c

Cultural Resource Sites O-24-10-007 and O-04-10-022, Meenukaa and Bijuru No Hi Tomb Complexes and Tomb Complex within Project Area

Okinawan tombs are considered the most numerous and visually obvious of all cultural resources located at KAB. These tomb complexes are but two groups among the 64 tomb sites documented throughout Kadena AB. These sites have been documented to contain from 1 to 138 individual interments (U.S. Air Force, 2004c). Traditional host nation tomb sites are familial based in origin and are used for the purposes of ancestor remembrance and family ceremonies. Three different types of tombs are present at KAB, known as *aji-baka, fuso*, and *hafu* or *kamekobaka*. These are lineage founder tombs, cave-based tombs, and masonry tombs with walled courtyards, respectively. Locations overlooking running water and away from arable land seem to be preferred tomb locations, as is the case with the tombs within the project area, O-24-10-007 and O-04-10-022. Additional details on the *kamekobaka* tomb complex within the project area will be provided when the survey of this resource has been completed.

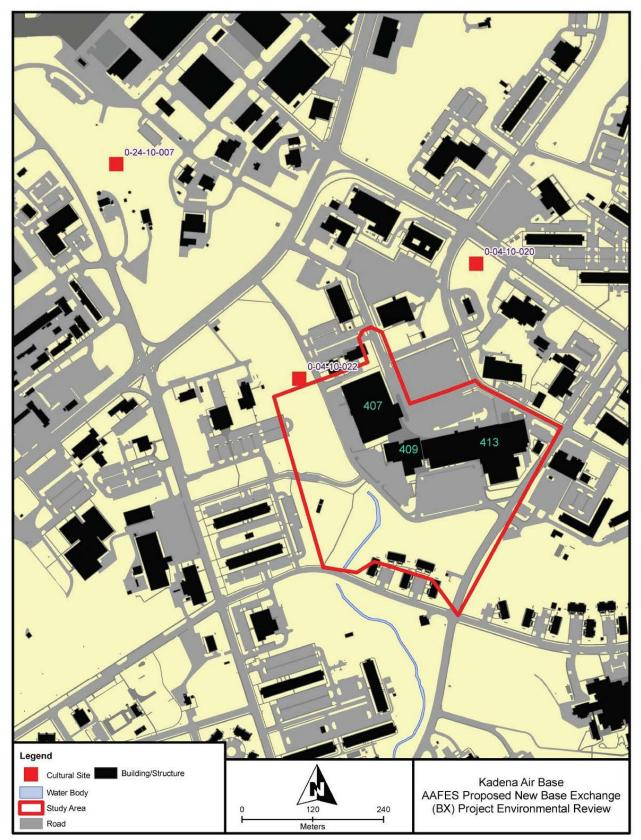


Figure 3-2. Previously Identified Archaeological Sites Within One-quarter Mile of Project Area

Cultural Resource Site 277, Ukumagai Bridge

Ukumagai Bridge is a concrete bridge constructed in 1930. Previously in this location, a stone bridge was constructed in 1923 that had replaced a previously existing wooden bridge. This bridge is about 20 feet from the Libaru Gumi Bijuru shrine.

Cultural Resource Site O-24-10-007, Meenukaa Well

Features such as wells, architectural elements and pathways may identify former village sites on KAB (U.S. Air Force, 2004c). There is a well associated with an adjacent tomb complex.

Cultural Resource Sites O-04-10-020, no number assigned, and O-04-10-022, Unknown Natural Prayer Site, Libaru Gumi Bijuru and Bijuru No Hi Shrines

These three shrines are among the 19 identified shrine sites located throughout Kadena AB. Shrines may consist of any place of ritual worship, although generally these sites are dedicated either to public communal rituals (*kami ashagi*), sacred tree groves (*utaki*), or sites honoring the village founder (*niiyaa*) (U.S. Air Force, 2004c). Many of these sites can be found in secluded locations or on hilltops, while some mark the former location of a specific village.

3.5 BIOLOGICAL RESOURCES

This section provides a description of the vegetation and wildlife within the project area. The potential occurrences of endangered, threatened or otherwise protected species are identified for this location. Additional information and species locations are provided in a separate document entitled *Natural Resource Survey of the Kadena Base Exchange Expansion Project Area*, developed to examine the Proposed Action (Minton, 2007).

3.5.1 Vegetation

Much of the native vegetation on Okinawa was eradicated during World War II. Today KAB is largely developed with grassy areas; ornamental landscaping and some isolated forested areas. Forty varieties of ornamental shrubs, trees, and grasses planted for base landscaping were inventoried in the 1970s and 1980s (Figure 3-3; U.S. Air Force, 2004). In addition to being a natural resource, certain species have cultural resource significance. Native residents place cultural significance on the Taiwan cherry (*Prunus campanulata*), diego (*Erythrina orientalis*), and banyan tree (*Ficus microcarpa* and *Ficus retusa*) (U.S. Air Force, 2003). Special consideration should be given to preserve species such as diego, due to its recognized status as a prefecture flower.

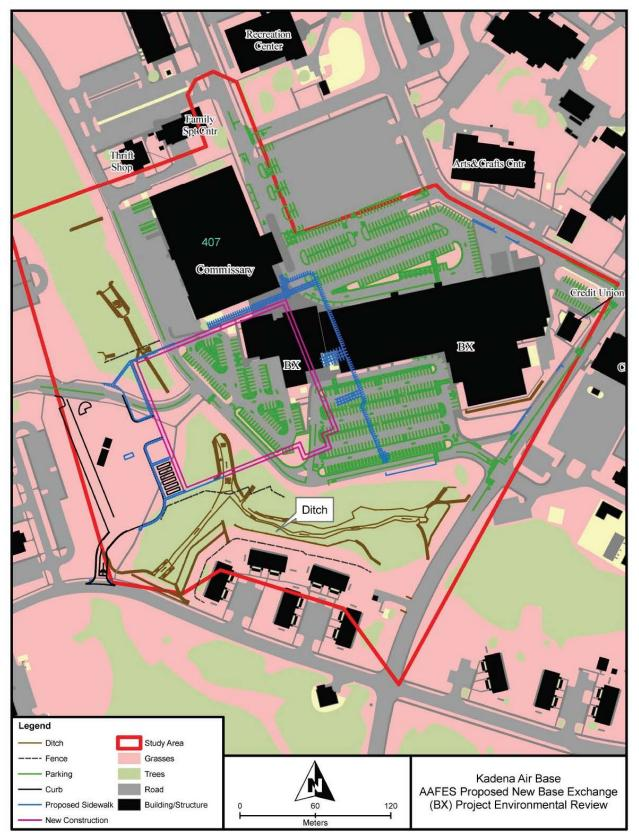


Figure 3-3. Plant Communities Within the Proposed Project Area

3.5.2 Wildlife

With the exception of birds, wildlife is unlikely to occur within the Proposed Action construction location on main base. There are isolated natural habitats at other areas within the main base expected to support wildlife. A survey of the human-managed areas and natural habitats of the main base cantonment areas recorded 51 bird species (U.S. Air Force, 2004).

Several other types of wildlife species occur in natural habitats found on the main base, including within or adjacent to proposed operations sites. In addition to birds, small mammals, reptiles and amphibians are documented to occur on the main base in forested ravines, which are characterized by streams, caves and lush vegetation. The ravines, which the Air Force declared off-limits, have been relatively undisturbed for almost 50 years. These areas provide a variety of moist vegetated habitats and climates for numerous species.

Results of a 1998 survey of the main base reported in the INRMP listed 18 species of birds, two mammal species, six reptile and three amphibian species (U.S. Air Force, 2004). Additionally, four species of fish, two species of snails, two genera (the classification level above species level) of spiders and 47 insect species were listed in the 1998 report. Two of the reptile species [the Okinawa tree lizard (*Japalura polygonata*) and the green grass lizard (*Takydromus smaragdinus*)], native to Okinawa are declining (U.S. Air Force, 2004). One of the mammals, Orii's flying fox (*Pteropus dasymallus inopinatua*) is a protected species of bat and the Java mongoose, is an invasive species that has adversely harmed native species and ecosystems (U.S. Air Force, 2004).

3.5.3 Protected Species

This section identifies protected species or their habitat that may occur within proposed project areas. To document the presence of threatened or endangered plants and animals, the project areas was surveyed for protected species prior to any ground clearing activity.

Protected species are those plants or animals considered to be at risk of extinction, and that are protected by U.S. law, Japan law, or a treaty signed by the United States (U.S. Forces, Japan, 2004). The JEGS state, "installations shall take reasonable steps to protect and enhance known endangered or threatened species and host nation protected species and their habitat" (U.S. Forces, Japan, 2004). Additionally, the Japanese government lists protected species in the Japan RDB and the Okinawa Prefecture Red Data Book (OPRDB). The RDB is published by the World Conservation Union, formerly the International Union for the Conservation of Nature and Natural Resources (ICUN, 2006). The Japan RDB lists 693 animal species and 102 plant species, while the OPRDB lists 313 animal species and 644 species of plants (U.S. Air Force, 2004). Several species listed in the RDB and OPRDB have been documented to occur on the main base. Appendix B lists RDB animal species that occur on Okinawa.

The installation is currently completing a biodiversity survey and inventory by habitat type for all areas of the main base. The survey will list protected species by habitat type, as required in the JEGS (U.S. Air Force, 2004). Surveys have been conducted in the Natural Resource

Management Units (NRMUs) on the main base and have documented the occurrence of several species that are listed as protected species in the RDB or the OPRDB.

The recent Natural Resources Survey completed in support of this ER (Minton, 2007) made relatively few wildlife observations within the project area. *Bishofia javanica* was noted in six locations in and around the project area. One special status bird, the gray-faced buzzard eagle (*Butastur indicus*) and one special status arachnid, a colony of the Okinawan Kimura's trap door spiders (*Ryuthela nishihirai*) were also noted in the general area. Both of these species have a "vulnerable" status; however, the gray-faced buzzard eagle is a winter migratory species not annually present within this area, and the Okinawan Kimura's trap door spiders were documented outside of the project area (Minton, 2007).

This page is intentionally blank.

4. ENVIRONMENTAL CONSEQUENCES

4.1 AIR QUALITY

Section 3-1 provides background information regarding the current emissions levels at KAB based on data provided for stationary and mobile sources. This section discusses the potential harm to air quality because of the Proposed Action, Alternative Action, and No Action Alternative. For the analysis of the various Proposed Actions, thresholds on a pollutant-by-pollutant basis were established.

4.1.1 Significance Criteria

In order to evaluate the air emissions and their impact to the area of concern (AOC), the emissions associated with the project activities were compared to the total base emissions on a pollutant-by-pollutant basis, as reflected in the Stationary and Mobile Source Emissions Inventories. Potential impacts to air quality are identified as the total emissions of any pollutant that equals 100 percent or more of the base's emissions for that specific pollutant. The 100 percent criterion approach is used as an indicator for impact analysis.

A DoD-developed model, the Air Conformity Applicability Model (ACAM), the U.S. Air Force uses for conformity evaluations, was utilized to provide a level of consistency with respect to emissions factors and calculations. Air emissions estimated using ACAM are compared to the established 100 percent criterion for KAB as represented in the KAB Stationary and Mobile Source Emissions Inventories. Emissions associated with combustion and construction activities are the main issues the Proposed Action generates and were the focus of the air analysis.

4.1.2 Overview of Impacts

Based on the established significance criteria, an air quality analysis was performed for the alternatives and No Action Alternative. None of the alternatives will harm air quality significantly based on the criterion established for this ER.

4.1.3 Proposed Action

Based on the air quality analysis and significance criteria established, the Proposed Action would not influence air quality significantly based on the criterion established for this ER. Table 4-1 below illustrates the emissions associated with the Proposed Action in comparison to the established baseline.

Emissions Type	NO _x	СО	VOC	PM ₁₀	SO _x
Mobile	411.78	1,064.96	197.17	172.75	60.62
Stationary	57.46	28.53	150.41	17.98	33.50
Proposed Action	25.54	63.10	4.68	24.05	1.29
Percentage of Proposed Action to Base Totals	5%	6%	1%	13%	1%

 Table 4-1. KAB Emissions in Comparison to Proposed Activities

*Emissions are expressed in tons per year

4.1.4 No Action Alternative

The No Action Alternative will not increase emissions and therefore will not influence air quality significantly based on the criterion established for this ER.

4.2 WATER RESOURCES

Water resources include surface waters, wetlands, and groundwater. Harm can result from direct physical alteration, or indirectly from sediment runoff or introduction of contaminants.

4.2.1 Significance Criteria

The Proposed Action would have significant harm if project construction directly altered water flow or water levels in surface waters or wetlands or reduced water quality in these systems and groundwater. Sediment from construction sites can be carried by stormwater into adjacent surface waters and wetlands, affecting water clarity, oxygen content, and ultimately the survival of aquatic plants and animals.

The JEGS provide criteria for managing wastewater effluent and the quality of drinking water but do not specifically list water quality criteria for natural systems. General guidance for water resources is as follows:

JEGS 13-5.1 states, "where feasible, wetlands, floodplains and drainage ways should not be used for facilities development but should be used for open space and recreation" (U.S. Forces, Japan, 2004).

JEGS 13-5.2 states that to prevent the transport and discharge of silt into surface waters, installations should implement erosion and sediment control measures, to include use of vegetative cover, diversion drains, grading management, filter strips, and sediment basins.

The base SWPPP states "stormwater should not be intentionally routed to natural wetlands without pre-treatment due to the potentially damaging effects runoff can have on natural wetland systems. In addition, natural wetlands that receive stormwater should be evaluated to determine if the runoff is causing degradation of the wetland, and if so, measures should be taken to protect the wetland from further degradation and to repair any damage that has been done."

4.2.2 Overview of Impacts

There are several potential means whereby the Proposed Action could pose significant harm to water resources. Stormwater runoff, perhaps the major issue, is water transported off of impervious (not penetrated by water) surfaces during rain events. As this water flows over cleared land, paved areas, and rooftops, it can pick up sediment, debris, nutrients, and contaminants, such as oil and grease. These pollutants are then transported into nearby water bodies where they can degrade the quality of the water body. Site preparation, including clearing of vegetation, leveling, paving, demolition, and building construction have the potential to

increase the rate and volume of stormwater runoff. Construction activities may result in accidental spills/leaks of oils, fuels, or solvents. These materials may potentially soak into the soil and migrate into groundwater.

4.2.3 Proposed Action

Surface Waters

No surface waters would be directly harmed at the Proposed Action construction and demolition area. Activities at the project area (building construction/demolition, use of existing facilities, etc.) fall within the oversight of the existing base SWPPP, and no change to the status quo with the amount of stormwater transported into surface waters is expected. The increase in impervious surface area because of the buildings and parking area is minimal in comparison to the total impervious surface area of the main base. Thus, no appreciable increase in stormwater runoff would occur. In order to prevent indirect significant harm due to erosion and sedimentation to surface waters downstream from this area, construction and stormwater management BMPs would need to be strictly utilized and maintained. The construction of a new BX facility and parking area would not result in significant harm to surface waters if construction and stormwater management BMPs are strictly utilized and maintained.

BMPs listed in Chapter 6 are required to prevent the degradation of surface water bodies.

4.2.4 No Action Alternative

The No Action Alternative would not result in harm to water resources. The action would not be implemented.

4.3 GEOLOGY AND SOILS

4.3.1 Significance Criteria

Significance criteria for soils are discussed in Chapter 13 of the JEGS (U.S. Forces, Japan, 2004) and the KAB INRMP (U.S. Air Force, 2004). These criteria include guidelines for the prevention of soil erosion and implementation of proper sediment control practices for construction and vegetation removal activities for projects occurring on KAB. Action Item number 7 of the INRMP and JEGS Chapter 13 (Sections 3.9 and 5.2) require that standard soil erosion/sediment control practices be utilized to reduce dust emissions to the atmosphere, and to reduce sediment runoff to surface water resources. AAFES considers a project to have an adverse effect on soils if erosion were to occur due to a lack of proper erosion control measures.

4.3.2 Overview of Impacts

Areas mission activities potentially harm are surveyed or evaluated as part of the Air Force EIAP (AFI 72-7061). Mitigative measures are developed to avoid or minimize any potential harm. Defining these potential impacts aids project planners and managers in decision-making for relocation of a project site and help avoid delays necessitated by additional investigation and/or consultation. Section 13-3.9 of the JEGS recommends that, "Installations shall utilize protective

vegetative cover or other standard soil erosion/sediment control practices to control dust, stabilize sites and avoid silting of streams" (U.S. Forces, Japan, 2004).

AAFES does not consider this project as causing harm to soils if proper erosion control measures are put in place prior to the initiation of construction or earth moving activities. Proper measures include the use of silt screens, hay bales, vegetative cover over previously cleared earth, etc.

4.3.3 Proposed Action

The Proposed Action includes facility construction, demolition, and daily BX operations. Buildings 409 and 413 would be demolished and a new BX structure would be built southwest of these structures.

Construction of the proposed BX and vehicle parking area has the potential to harm soil stability through increased wind- and water-caused soil erosion affecting air and water quality. Should guidelines and management practices set forth in the JEGS and INRMP be followed during construction and project implementation, AAFES does not anticipate any harm to soil stability within the project area.

4.3.4 No Action Alternative

The No Action Alternative is included as a baseline. Under this alternative, the Proposed Action would not take place and AAFES would not construct the proposed BX. Under the No Action Alternative, AAFES does not expect any harm to geology and soils.

4.4 CULTURAL RESOURCES

4.4.1 Significance Criteria

Significance criteria for cultural resources are discussed in Chapter 12 of the JEGS (U.S. Forces, Japan, 2004) and the KAB ICRMP (U.S. Air Force, 2004c). These criteria include guidelines for the protection and systematic investigation of cultural resources located on KAB. AAFES considers a project to have an adverse effect on cultural resources if it were to: affect structures at KAB of potential historic significance that are over 50 years in age, and younger Cold War structures considered exceptionally important; affect any property listed on the World Heritage List or on the applicable country's equivalent of the National Register of Historic Places; or involve action where personnel excavate disturb, harm, possess, sell, trade, or remove historic or cultural resources (including human remains) without permission of the host nation and installation commander. If not previously inventoried resources are discovered in the course of a DoD action, the newly-discovered items would be preserved and protected pending a decision on final disposition by the installation commander after coordination with the appropriate Japanese government officials.

4.4.2 Overview of Impacts

There would be no significant harm to known cultural resources. Construction plans will be designed to avoid known cultural resources if practicable. A mitigation plan can be found in Appendix B of this document. AAFES would comply with recommended mitigations to avoid potential harm to identified significant cultural resources.

4.4.3 Proposed Action

AAFES does not anticipate any harm to historic structures as a result of the Proposed Action. None of the structures identified for demolition are considered significant.

Construction activities at the proposed construction and demolition site have the potential to harm existing tomb sites through direct or indirect impacts. As a result, the Air Force conducted surveys to identify cultural resources and together with AAFES developed a mitigation plan to minimize significant harm to these resources. Specifically, in accordance with Section 12-3.8 of the JEGS, a cultural resources site review must be conducted prior to any construction activities. This site review includes the creation of a site plan displaying the proposed footprint of activities and proposed work needed to identify and evaluate any cultural resources illustrating the limit of construction and/or work required. Until a complete survey of operation sites has been accomplished, risk of direct physical harm to unknown cultural resources exists. Adherence to the mitigation plan (Appendix B) and to management practices set forth in the JEGS, ICRMP, and Chapter 6 of this ER will minimize and eliminate the risk of significant harm to cultural resources.

Following the completion of this survey and mitigation work, the subsequent discovery of undocumented cultural resources would force work on the Proposed Action to cease and the appropriate actions described in the Base ICRMP and JEGS would be followed. Inadvertent discoveries of cultural resources are covered under Section 12-3.9 of the JEGS and Sections 4.2.1, 4.2.2, 4.2.4, and 3.4 of the Base ICRMP (U.S. Forces, Japan, 2004) and are discussed in Chapter 6 of this document.

Particular tree species are considered culturally significant to the Okinawan people. These species include the banyan (*Ficus microcarpa* and *Ficus retusa*). Two banyan specimens are located near the boundaries of the proposed action. If avoidance is not practicable, relocation and replanting of these trees will occur if the Proposed Action would potentially harm them. During tree removal operations in the BX construction area, actions as outlined in the JEGS (U.S. Forces, Japan, 2004) will be used to avoid and minimize harm to these cultural resources.

4.4.4 No Action Alternative

The No Action Alternative is included as a baseline and means that the Proposed Action would not take place and that AAFES would not construct the new BX facility. Under the No Action Alternative no harm to cultural resources is expected.

4.5 BIOLOGICAL RESOURCES

4.5.1 Significance Criteria

Significance criteria are presented for wildlife and vegetation, and for those species designated at risk for extinction by the prefecture RDB or Japan RDB. The JEGS provides guidance on significance criteria.

JEGS 13-5.6 states trees and forestry plantings should not be "carelessly destroyed" and that woodland management should consider a balance of needs between natural resources, military and recreational uses (U.S. Forces, Japan, 2004).

JEGS 13-3.1 states "Installations shall take reasonable steps to protect and enhance known or endangered or threatened species and host nation protected species and their habitat."

For the purposes of analysis, harming, killing, or displacing an RDB listed species is considered significant. Mitigations would be required for these situations.

4.5.2 Overview of Impacts

Impact from the proposed action are expected to be minimal should recommended mitigation be followed. AAFES has developed a companion mitigation plan (Appendix B) for biological resources within the project areas and would comply with recommended mitigations concerning the Proposed Action to avoid potential harm to identified biological resources.

4.5.3 Proposed Action

The Proposed Action encompasses a total of 31.53 acres, of which the majority of acres (greater than 75 percent) is open space or disturbed. The remainder of the project area is within a heavily vegetated gully.

In order to make an accurate determination of significant harm resulting from the Proposed Action, AAFES conducted a natural resources survey of the project site prior to any construction. As a result of this survey, it is suggested that construction of the new BX facility would potentially impact two specimens of *Bishofia javanica*. As a general reference, trees that measure 150 cm in diameter at chest height should be recommended for preservation and protection to maintain the natural environment and beautify the area (Komine, 2007a). Both of the specimens of *Bishofia javanica* within the project area are less than 150 cm in diameter. As per the findings of the Mitigation plan, AAFES does not anticipate any significant harm and does not expect protected species of sufficient size to be affected by the proposed action.

4.5.4 No Action Alternative

The No Action Alternative would not result in significant harm to plants or wildlife, including protected species.

5. CUMULATIVE IMPACTS AND IRREVERSIBLE AND IRRETRIEVABLE COMMITMENT OF RESOURCES

5.1 PAST AND PRESENT ACTIONS RELEVANT TO THE PROPOSED ACTION AND ALTERNATIVES

The General Plan for the installation outlines Capital Improvement Projects (CIPs) and land use allocations for projected new developments and redevelopment of facilities. The General Plan addresses land use and an evaluation of facilities in the North and South Ramp Areas. The North Ramp Area contains the majority of airfield pavement on the installation and is primarily used to house wide bodied aircraft. The General Plan addresses the need to maintain the capability in the North Ramp Area of housing and maintaining wide bodied aircraft.

The base has long-term plans to develop a Fuel Cell Hangar, Corrosion Control Hangar, Two-Bay Maintenance Dock, and Helicopter Hangar Rescue Facility in the North Ramp Area. Also planned in the North Ramp Area is the conversion of all asphalt to concrete on the airfield paved areas. The installation has long-term future plans to consolidate facilities in the South Ramp Area to conduct operational, command and administrative functions. The consolidation of command and control facilities in the South ramp area will allow the clearing of space for more airfield pavements in the North Ramp Area to accommodate a surge of aircraft.

In addition to the described activities in the General Plan, there are potential military construction (MILCON) projects which include the construction of a Mobility Center and Weapons Readiness Materiel Storage Facility on KAB property, the replacement of the Chapel center from an already existing structure and the construction of a fully contained Combat Arms Training Range (CATM Range).

5.2 REASONABLY FORESEEABLE FUTURE ACTIONS THAT INTERACT WITH THE PROPOSED ACTION

Reasonably foreseeable future actions include the withdrawal of U.S. Marines from Okinawa.

The headquarters of the III Marine Expeditionary Force (III MEF) will be relocated to Guam and other locations and the remaining Marine units in Okinawa will be realigned and reduced into a Marine Expeditionary Brigade (MEB). This realignment in Okinawa will include the transfer of approximately 7,000 Marine officers and enlisted personnel, plus dependents out of Okinawa. These transferred personnel will come from units in each of the elements of Marine capability (air, ground, logistics, and command), including portions of the Marine Air Wing, the Force Service Support Group, and the 3d Marine Division. (U.S. Department of State, 2005).

5.3 ANALYSIS OF CUMULATIVE IMPACTS

The following resources were evaluated for potential cumulative harm.

5.3.1 Air Quality

The Air Force anticipates that the General Plan and MILCON activities will require construction and some demolition efforts. The construction and demolition efforts will increase air emissions but these increases will be short term in duration and the Air Force does not anticipate a significant impact on air quality.

A classified project will increase air emissions but these increases will not exceed the threshold criteria established by the ER.

The realignment of the III MEF to Guam will reduce a significant amount of emissions from the area and would improve air quality based on the reduction of emissions sources.

5.3.2 Water Resources

Cumulative impacts on water resources within the project area are related to surface water susceptible to stormwater runoff from soil disturbance. Multiple construction projects will require erosion control measures to limit the amount of construction site sediment, debris and contaminants that can be transported into surface waters. Prevention of significant cumulative impacts would require implementation of and strict adherence to BMPs.

5.3.3 Geology and Soils

Several future projects involve the conversion of all airfield paved areas from asphalt to concrete. Due to the existing paved conditions of the soil, such a conversion is not expected to harm soils in the North Ramp area. Other plans such as development of a Fuel Cell Hangar, Corrosion Control Hangar, Two-Bay Maintenance Dock, Helicopter Hangar Rescue Facility, and clearing of space for more airfield pavements all in the North Ramp Area may involve actions such as construction, excavation, and land clearing.

Ground disturbance from these projects as well as the proposed action have the potential to affect soil stability and to increase soil runoff into local streams, drainages and water bodies. If BMPs are followed, regarding soil stabilization and subsequent planting of vegetation, AAFES would not expect any potential contribution to cumulative impacts of soil erosion.

5.3.4 Cultural Resources

Potential MILCON construction projects include the construction of a Mobility Center and Weapons Readiness Materiel Storage Facility on KAB property, the replacement of the Chapel center from an already existing structure and the construction of the CATM Range. As with the proposed action and any construction, the surrounding area must be tested and evaluated for any significant cultural resources. Until a complete survey of the area has been completed, the danger of direct physical harm to unknown cultural resources is a possibility.

5.3.5 Biological Resources

MILCON projects and the Proposed Action could result in a net loss of forested or vegetated habitats but in different areas. Listed MILCON projects and the Proposed Action occur within existing main base areas. AAFES will comply with recommended mitigations concerning the Proposed Action to avoid potential harm and avoid a cumulative harm to biological resources. The addition of proposed MILCON projects retains the potential to present cumulative harm to biological resources.

This page is intentionally blank.

6. MANAGEMENT REQUIREMENTS

6.1 AIR QUALITY

• Dust suppression activities should be implemented during the demolition and construction activities.

6.2 WATER RESOURCES

- Entrenched silt fencing and staked hay bales or sediment dams would be installed and maintained along the perimeter of the construction site prior to any ground-disturbing activities as per the JEGS (Table 4-6).
- Entrenched silt fencing or staked hay bales would be installed and maintained along the perimeter of demolition debris stockpile areas.
- Demolition debris stockpiles would be removed in a timely manner.
- Waste receptacles, including dumpsters, would be covered to prevent rainwater from entering as per the JEGS (Table 4-6).
- Drinking water and wastewater collection/transmission lines would be properly abandoned during demolition of existing facilities.
- The aforementioned BMPs would be inspected and maintained to ensure effectiveness.
- Wetlands should be avoided and a 100-foot minimum vegetative buffer should be left in between cleared areas and wetland areas.

6.3 SOIL RESOURCES

Section 13-3.9 of the JEGS recommends that, "Installations shall utilize protective vegetative cover or other standard soil erosion/sediment control practices to control dust, stabilize sites and avoid silting of streams" (U.S. Forces, Japan, 2004).

- Silt fencing, staked hay bales, or sediment dams would be inspected on a weekly basis and after rain events. It would be replaced as needed.
- Cleared areas would be vegetated or treated with other erosion control techniques once final grade has been established.

6.4 CONSTRUCTION-RELATED MANAGEMENT REQUIREMENTS

• Contact 718 CES/CEV Hazardous Waste Program Manager (HWPM) about all hazardous materials used in construction projects. All paints, solvents and adhesives must be approved, documented, and tracked. 718 CES/CEV manages the base hazardous waste management program (HWMP) and ensures compliance with JEGS and applicable AFIs that apply to wastes base activities generate. In addition, the HWPM ensures that

contracted services comply with environmental standards and instructions. This is discussed in Section 2.7.3 of the HWMP 544 (U.S. Air Force, 2004).

- Adhere to management requirements and guidelines outlined within the JEGS Chapters 5, 6, and 7. Also follow associated regulations and KAB's HWMP 544 (U.S. Air Force, 2004).
- Contact 718 CES/CEV HWPM if unusual soil coloration and/or odors are detected and if small arms debris is found in these construction locations.
- When renovating or demolishing structures, fluorescent light bulbs should be handled according to the HWMP 544, Section 2.7.3.1 (U.S. Air Force, 2004). The responsible party for waste materials in buildings to be demolished would transport the fluorescent bulbs to the Hazardous Waste Storage Area (HWSA) bulb crusher in a way that would assure no leakage to the environment and would follow the listed procedures for crushing the bulbs.
- If aerosol cans are to be discarded, place the can into an area labeled "Waiting turn-in to HazMart." The user then must contact HazMart for proper turn-in procedures. Details for this process can be found in Section 2.7.3.2 of the HWMP 544 (U.S. Air Force, 2004).
- Contact Explosive Ordnance Disposal (EOD) immediately upon discovery of any Unexploded Ordnance (UXO) or suspected UXO items while digging.
- Where applicable, existing community labor force and local contractors would be used for construction elements of the Proposed Action.

6.5 CULTURAL RESOURCES

- Known cultural resources are to be avoided when practicable. In accordance with Section 12-3.8 of the JEGS; analysis, survey, mitigation, or other appropriate treatment must be afforded to areas that major construction activity could potentially affect. A mitigation plan can be found in Appendix B of this document. AAFES will comply with recommended mitigations concerning the Proposed Action to avoid potential harm to identified significant resources.
- Shrines, tombs, or other such family-oriented sites would be mitigated/ evaluated in close consultation with project subject matter expert, cultural resource manager and any consanguine relations that can be located/contacted in the area.
- Prefecture protected tree and flower species such as the Taiwan cherry (*Prunus campanulata*), diego (*Erythrina orientalis*), and banyan (*Ficus microcarpa* and *Ficus retusa*) are considered culturally significant and should be afforded proper treatment. Relocation and replanting of these species may be required if the proposed actions threaten these resources.
- Inadvertent discoveries of cultural resources are covered under Section 12-3.9 of the JEGS and Sections 4.2.1, 4.2.2, 4.2.4, and 3.4 of the Base ICRMP. Under these regulations, should an unintended discovery of cultural resources occur, all construction shall cease, the cultural resource manager shall be informed immediately of the discovery and the general area be secured from further disturbance. If human remains are

discovered during the course of implementing the Proposed Action, Table 12.2 of the JEGS recommends the same course of actions.

6.6 BIOLOGICAL RESOURCES

- Plant species suitable for landscaping should be salvaged from operation sites and relocated to a temporary nursery for later use.
- AAFES would transplant existing Banyan Trees if practicable from the proposed construction sites to appropriate new areas.
- AAFES would consult the Biological and Cultural Resources Mitigation Plan (Appendix B) for this ER to identify specific locations of protected species within the construction area. AAFES would first consider avoidance of protected species and their habitat as a mitigation strategy. Mitigation strategies to be utilized include alteration of site footprint to create the least disruptive alignments. If species cannot be avoided, AAFES would consider relocation of the species.
- Where takes of protected species are unavoidable, AAFES and the Air Force would coordinate as required with the appropriate host nation agency.

This page is intentionally blank.

7. REFERENCES

32 CFR 989, Environmental Impact Analysis Process (EIAP).

- 32 CFR Part 187, Environmental Effects Abroad of Major Department of Defense Actions.
- Air Force Institute for Operational Health, 2004. 2002 Air Emissions Inventory for Kadena Air Base, Japan.

_____, 2005. CY2004 Mobile Source Air Emissions Inventory for Kadena Air Base, Japan.

Air Force Instruction (AFI) 32-7006. Environmental Program in Foreign Countries, 29 April 1994.

- Air Force Instruction (AFI) 32-7042. Solid and Hazardous Waste Compliance.
- Air Force Instruction (AFI) 32-7061. The Environmental Impact Analysis Process, 24 January 1995.
- Air Force Instruction (AFI) 32-7065. Cultural Resource Management, 1 June 2004.
- Cowardin, L. M., V. Carter, F. C. Golet, and E. T. LaRoe, 1979. Classification of Wetlands and Deepwater Habitats of the United States. U.S. Department of the Interior, Fish and Wildlife Service, Biological Services Program. FWS/OBS-79/31. December 1979.
- Department of Defense (DoD) Directive 6057.2.
- Engineering-Science, Inc. (ESI), 1994. KAB Subsurface Investigation Report, Okinawa, Japan. Prepared by Engineering-Science, Inc., Honolulu, HI. February.
- Executive Order (EO) 12114. Environmental Effects Abroad of Major Federal Actions. 44 FR 1957, 3 CFR 1979, p.356. January 4, 1979.
- Haun, A.E. 1993. Cultural Assets Survey, Kadena Air Base, Okinawa, Japan. PHRI Report 1315-021193. Prepared for Kadena Air Base, Okinawa Prefecture, Japan. Paul H.Rosendahl, Ph.D. Inc., Hilo, Hawaii.
- International Union for the Conservation of Nature and Natural Resources (ICUN), 2004. The 2004 ICUN Red List of Threatened Species.
- International Union for the Conservation of Nature and Natural Resources (ICUN), 2006. The World Conservation Union Home Page. http://www.iucn.org/en/about/index.htm. Accessed April 7, 2006.
- Komine, George, 2007. Personal Communication (E-mail) on March 14, 2007 between George Komine (718 CES) and Jason Koralewski (SAIC) regarding status of historic structures within project area.
- Komine, George, 2007a. Personal Communication (E-mail) on April 27, 2007 between George Komine (718 CES) and Jason Koralewski (SAIC) regarding prefecture ordinance on tree diameters.
- Kuniyoshi, Shingi, 2007. Personal communication (e-mail) from Mr. Shingi Kuniyoshi, 718 CES/CEVP to Jason M. Koralewski, SAIC regarding geology, editorial and water issues at Kadena AB.Levenson, J.B., 2003. Avian Survey of Kadena Air Base and Kadena Marina, Okinawa, Japan. Prepared by the Environmental Assessment Division, Argonne National Laboratory for the 718 Civil Engineer Squadron, Kadena Air Base, Okinawa, Japan. October 2003.
- Minton, Jason, 2007. Natural Resource Survey of the Kadena Base Exchange Expansion Project Area Kadena Air Base, Okinawa Prefecture, Japan. Prepared For Scientific Applications International Corporation, Shalimar, Florida. Prepared By Garcia and Associates, 1512 Franklin Street, Suite 100, Oakland, California 94612.
- Mitsch, 2000. Wetlands 2nd Edition. Van Nostrand Reinhold Co., New York.
- Pearson, Richard J., 1969, Archaeology of the Ryukyu Islands: A Regional Chronology from 3000 B.C. to the Historic Period, University of Hawaii Press, Honolulu.
- Stocker, Kenneth, 2007. Personal Communication (in-person) on February 27th, 2007 between Kenneth Stocker (718 CES) and Jason Koralewski (SAIC) regarding infrastructure issues within the project area.

Title 42 CFR, Section 300h-7.

5/30/2007

U.S. Air Force, 2003, U.S. Air Force Air Conformity Applicability Model Technical Documentation, Air Force Center for Environmental Excellence, May.

_____, 2004. Integrated Natural Resources Management Plan 2004 – 2008 for Kadena Air Base, Okinawa, Japan. Environmental Flight 718th Civil Engineer Squadron Kadena Air Base, Okinawa, Japan.

_____, 2004a. KAB Stormwater Pollution Prevention Plan. Environmental Flight 718 CES/CEV. September.

_____, 2004b, Hazardous Waste Management Plan, Administrative Plan 544. Kadena Air Base Okinawa, Japan. January 2004. 718 CES/CEV Environmental Flight.

____, 2004c. Integrated Cultural Resources Management Plan 2003 – 2007 For Kadena Air Base. Prepared for the 718th Civil Engineer Squadron Kadena Air Base, Japan. Prepared by Bruce T. Verhaaren, Environmental Assessment Division, Argonne National Laboratory, Argonne, Ill.

______, 2006. Personal communication between 718 CES/CEV, KAB and Jamie McKee, Science Applications International Corporation regarding surface and groundwater, and protected species. March 27.

- U.S. Army, 2005. Wellhead Protection Plan, KAB, Okinawa, Japan. U.S. Army Engineer District, Japan. November 9.
- U.S. Army Corps of Engineers (USACE), 1987. Corps of Engineers Wetland Delineation Manual. Technical Report V-87-1, U.S. Army Engineer Waterways Experimental Station, Vicksburg, Mississippi, MS.
- U.S. Department of State, 2005. Security Consultative Committee Document. U.S.-Japan Alliance: Transformation and Realignment for the Future. October 29, 2005, Secretary of State Rice, Secretary of Defense Rumsfeld, Minister of Foreign Affairs Machimura, Minister of State for Defense Ohno.
- U.S. Forces, Japan, 2004. Department of Defense, Japan Environmental Governing Standards, issued by Headquarters United States Forces Japan, Tokyo, Japan.

__, 2006. Geologic Hazards, Earthquake Density Map. http://earthquake.usgs.gov/regional/world/Japan/.

APPENDIX A

AIR QUALITY

AIR QUALITY

This appendix presents an overview of the emission factor development and calculations including assumptions employed in the air quality analyses.

Project Calculations

Construction Emissions

Construction emissions calculations were completed using the calculation methodologies described in the U.S. Air Force Air Conformity Applicability Model (ACAM). The ACAM evaluates the individual emissions from different sources associated with the construction phases. These sources include grading activities, asphalt paving, construction worker trips, stationary equipment (e.g. saws and generators), non-residential architectural coatings and mobile equipment emissions (U.S. Air Force, 2003).

Grading Activities

Grading activities are divided into grading equipment emissions and grading operation emissions. Grading equipment calculations are combustive emissions from equipment engines and are ascertained in the following manner:

 $VOC = .22 (lbs/acre/day) * Acres * DPY_{1} / 2000$ $NO_{x} = 2.07 (lbs/acre/day) * Acres * DPY_{1} / 2000$ $PM_{10} = .17 (lbs/acre/day) * Acres * DPY_{1} / 2000$ $CO = .55 (lbs/acre/day) * Acres * DPY_{1} / 2000$ $SO_{2} = .21 (lbs/acre/day) * Acres * DPY_{1} / 2000$

Where:

Acres = Number of gross acres to be graded during Phase I construction.

 $DPY_1 =$ Number of days per year during Phase I construction which are used for grading.

2000 =Conversion factor from pounds to tons.

All emissions are represented as tons per year.

Grading operations are calculated using a similar equation from the Sacramento Air Quality Management District and the South Coast Air Quality Management Districts (U.S. Air Force, 2003). These calculations include grading and truck hauling emissions.

 PM_{10} (tons/yr) =60.7 (lbs/acre/day) * Acres * $DPY_1 / 2000$

Where:

Acres = Number of gross acres to be graded during Phase1 construction.

 $DPY_1 =$ Number of days per year during Phase I construction which are used for grading.

2000 = Conversion factor from pounds to tons.

Calculations used in the ER assumed that there were no controls used to reduce fugitive emissions. Emissions factors were derived from the Sacramento Air Quality Management District and the South Coast Air Quality Management District (U.S. Air Force, 2003).

Architectural Coatings

Non-residential architectural coating emissions are released through the evaporation of solvents that are contained in paints, varnishes, primers and other surface coatings.

 VOC_{SF} (lbs/yr) = (SQR_GRSQF * 1.63)/2000

Where:

 $SQR_GRSQF = Square root of gross square feet of non-residential building space to be constructed in the given year of construction.$

1.63 =Emissions factor.

2000 =Conversion factor from pounds to tons.

Emissions factors were derived from the Sacramento Air Quality Management District and the South Coast Air Quality Management District (U.S. Air Force, 2003.

<u>Asphalt Paving</u>

VOC emissions are released during asphalt paving and are calculated using the following methodology:

 VOC_{PT} (tons/yr) = (2.62 lbs/acre) * Acres Paved / 2000.

Acres Paved = Total number of acres to be paved at the site.

2000 = Conversion factor from pounds to tons.

The specific emissions factors used in the calculations were available through Sacramento Air Quality Management and the South Coast Air Quality Management Districts (U.S. Air Force, 2003).

Construction Worker Trips

Construction worker trips during the construction phases of the project are calculated and represent a function of the square feet of commercial construction.

Trips (trips/day) = .42 (trip/unit/day) * Area of training facilities.

Total daily trips are then applied to the following factors depending on the corresponding years.

Year 2005 through 2009:

 $VOC_E = .016 * Trips$ $NOx_E = .015 * Trips$ $PM10_E = .0022 * Trips$ $CO_E = .262 * Trips$

Year 2010 and beyond:

 $VOC_E = .012 * Trips$ $NOx_E = .013 * Trips$ $PM10_E = .0022 * Trips$ $CO_E = .262 * Trips$

To convert from pounds per day to tons per year:

VOC (tons/yr) = $VOC_E * DPY_{II}/2000$ No_x (tons/yr) = $NOx_E * DPY_{II}/2000$ $PM_{10}(tons/yr) = PM10_E * DPY_{II}/2000$ CO (tons/yr) = $CO_E * DPY_{II}/2000$

Where:

Commercial construction = Total square footage of commercial aviation park to be constructed in the given year of construction.

2000 = Conversion factor from pounds to tons.

 DPY_{II} = Number of days per year during Phase II construction activities.

It was assumed that the total square footage of construction was estimated to be 302,730 square feet. Emissions factors were derived from the Sacramento Air Quality Management District and the South Coast Air Quality Management District (U.S. Air Force, 2003).

Stationary Equipment

Emissions from stationary equipment occur when gasoline powered equipment (e.g. saws, generators, etc.) is used at the construction site.

 $VOC = .198 * (GRSQFT) * DPY_{II} / 2000$ $NO_x = .137 * (GRSQFT) * DPY_{II} / 2000$ $PM_{10} = .004 * (GRSQFT) * DPY_{II} / 2000$ $CO = 5.29 * (GRSQFT) * DPY_{II} / 2000$ $SO_2 = .007 * (GRSQFT) * DPY_{II} / 2000$

Where:

GRSQF = Gross square feet of commercial buildings to be constructed during Phase II.

 $DPY_{II} =$ Number of days per year during Phase II construction.

2000 = Conversion factor from pounds to tons.

Emissions factors were derived from the Sacramento Air Quality Management District and the South Coast Air Quality Management District (U.S. Air Force, 2003).

<u>Mobile Equipment</u>

Mobile equipment emissions include pollutant releases associated with forklifts, dump trucks, etc., used during Phase II construction.

 $VOC = .17 * (GRSQFT) * DPY_{II} / 2000$ $NO_x = 1.86 * (GRSQFT) * DPY_{II} / 2000$ $PM_{10} = .15 * (GRSQFT) * DPY_{II} / 2000$ $CO = .78 * (GRSQFT) * DPY_{II} / 2000$ $SO_2 = .23 * (GRSQFT) * DPY_{II} / 2000$

Where:

GRSQF = Gross square feet of training area to be constructed during Phase II.

 $DPY_{II} =$ Number of days per year during Phase II construction.

2000 = Conversion factor from pounds to tons.

Emissions factors were derived from the Sacramento Air Quality Management District and the South Coast Air Quality Management District (U.S. Air Force, 2003).

APPENDIX B

BIOLOGICAL AND CULTURAL RESOURCES MITIGATION PLAN

TABLE OF CONTENTS

Page

B .1.	INTRODUCTION	
	B.1.1 Cultural Resource Summary	B-1
	B.1.1.1 Findings	
	B.1.2 Threatened and Endangered Species Summary	B-4
	B.1.2.1 Findings	B-4
B.2.	MITIGATIONS	
	B.2.1 Base Exchange Project Area	B-6
	B.2.1.1 Cultural Resources	B-6
	B.2.1.2 Mitigation Actions for Cultural Resources	B-6
	B.2.1.3 Natural Resources	B-7
	B.2.1.4 Mitigation Actions for Natural Resources	B-7
B.3.	REFERENCES	B-8

LIST OF FIGURES

Page

Figure B-1.	Proposed Project Area	B-2
	Proposed Action Area Resources	
Figure B-3.	Cultural Resource Survey Work	. B- 4
Figure B-4.	Work on Tomb Site During Cultural Resource Survey (Looking West)	.B-5
Figure B-5.	Work on Tomb Site During Cultural Resource Survey (Looking South)	.B-5

LIST OF ACRONYMS

AAFES	Army and	Air Force Exchan	nge Service
-------	----------	------------------	-------------

- AB Air Base
- **BX** Base Exchange
- JEGS Japan Environmental Governing Standards
- KAB Kadena Air Base

This page is intentionally blank.

B.1 INTRODUCTION

In support of the construction of the new Base Exchange (BX), at Kadena Air Base (KAB), Okinawa, Japan, the Army and Air Force Exchange Service (AAFES) authorized a threatened and endangered species survey, and the Air Force (Kadena AB Environmental Flight) concurrently authorized a cultural resources survey of the project area (Figure B-1). The surveys were conducted in support of an Environmental Review for the construction of new BX (Figure B-2) to mitigate potential impacts to threatened and endangered species and cultural resources. Construction actions at the BX project area would entail potential tree and stump removal and replanting as wells as potential burying or avoidance of existing cultural features. The total area under consideration for development is 31.53 acres.

Garcia and Associates, Kailua, Hawaii, under direction from Science Applications International Corporation, conducted the biological reconnaissance survey on 26–27 February 2007. The survey team was composed of four biological species experts from the Institute of Tropical Plants and Environment, Ga-Show Consulting, and Garcia and Associates (Minton, 2007). A concurrent cultural resource survey is being conducted by host nation contractors at the direction of the Air Force (Kadena AB Environmental Flight).

The surveys comply with Japan Environmental Governmental Standards (JEGS) Criterion 12-3.8 that requires installations to conduct analysis of proposed project sites to determine the presence or absence of significant cultural resources and to document these resources (U.S. Forces, Japan, 2006). The biological survey was conducted to document any threatened and endangered species identified in JEGS Chapter 13 (U.S. Forces, Japan, 2006) and in the *Integrated Natural Resources Management Plan* for KAB (U.S. Air Force, 2004). Detailed results of the biological and cultural surveys can be found in Chapters 3, 4, and Appendix E of the associated Environmental Review document.

This document briefly summarizes the findings and presents recommended mitigations and/or AAFES project revisions resulting from the surveys.

B.1.1 CULTURAL RESOURCE SUMMARY

The cultural resource survey is currently in progress and is expected to be completed by the end of June 2007. This work is being closely monitored by Kadena's Environmental Office and the local Board of Education. The cultural resource work in the project area included a pedestrian inspection of the gully spaced with limited subsurface testing to examine for the presence of cultural features and tomb complexes (Figures B-3 through B-5). Cultural sites, when recorded, were analyzed and photographed, and feature and artifact locations were noted in detail.

B.1.1.1 Findings

The cultural resource survey identified two archaeological tomb sites. At the time of the site visit, all overburden had been cleared away from the tombs, and artifacts had been flagged and documented in their original location. Relatives associated with these family tombs were contacted and consultations with these families had progressed. These efforts are currently being monitored by the base Environmental Office and the local Board of Education.

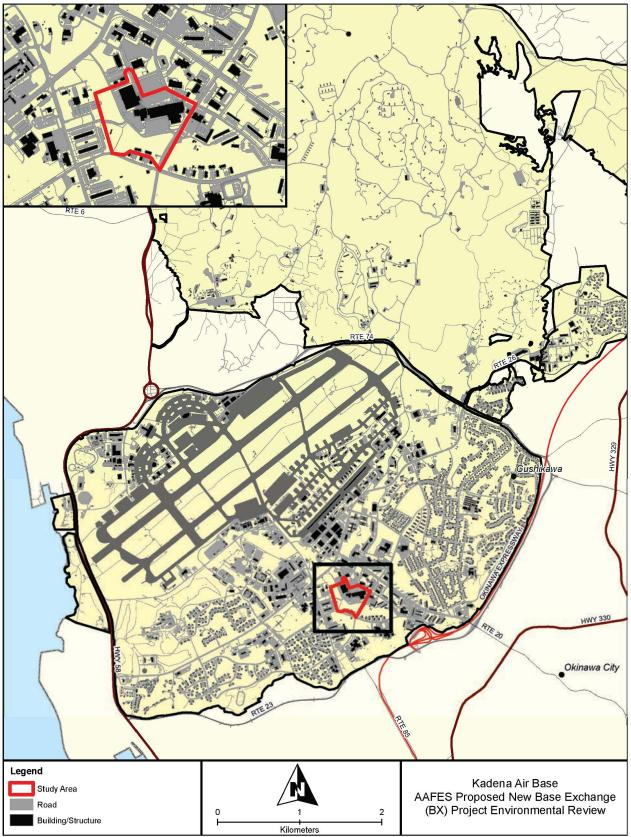


Figure B-1. Proposed Project Area

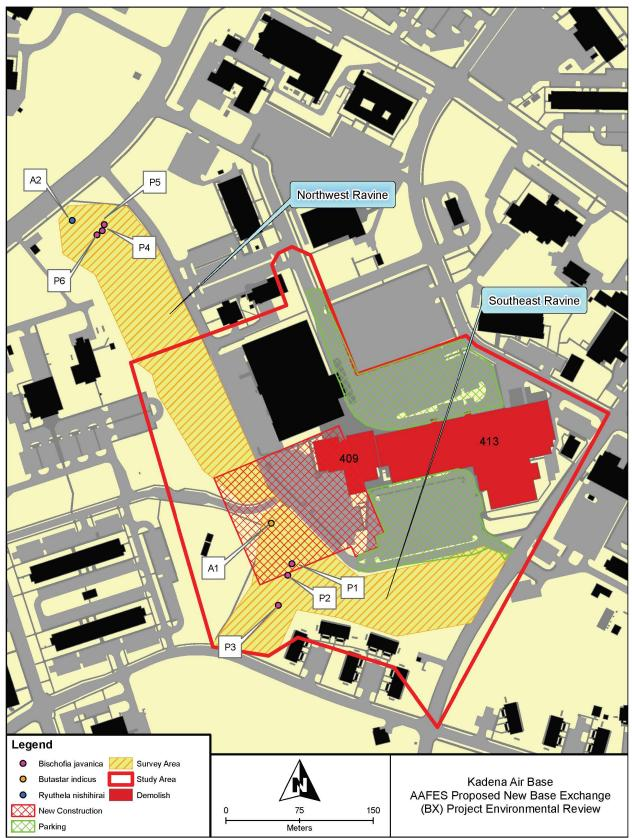


Figure B-2. Proposed Action Area Resources

These tomb sites are recommended as significant cultural resources. At present, they have the potential to yield information regarding traditional interment methods on Okinawa and hold cultural significance to the local populace. The current field effort is in progress and is expected to be completed by the end of June 2007.

B.1.2 THREATENED AND ENDANGERED SPECIES SUMMARY

Wildlife and botanical surveys were conducted to confirm the presence of special status species within the survey sites as required under JEGS and the *Integrated Natural Resource Management Plan* for KAB. The field surveys were guided by examination of regional literature and aerial photography of the study areas to determine the most probable habitats for species of concern. As a result, two sections of wooded ravine located west of Sebille Avenue were examined as suitable habitat. Surveyors conducted a walking survey of these sections of the ravine (Minton, 2007).

B.1.2.1 Findings

Relatively few wildlife observations were made within this survey area. One tree species, *Bishofia javanica*, was noted in six locations. One special status bird, the gray-faced buzzard eagle (*Butastur indicus*), and one special status arachnid, a colony of the Okinawan Kimura's trap door spiders (*Ryuthela nishihirai*), were also noted in the survey area. Both of these species are considered vulnerable; however, the gray-faced buzzard eagle is a winter migratory species that does not annually inhabit this area, and the Okinawan Kimura's trap door spiders and three of the *Bishofia javanica* were documented outside of the project area (Minton, 2007).



Figure B-3. Cultural Resource Survey Work (looking southwest; note Banyan trees in foreground and background)



Figure B-4. Work on Tomb Site During Cultural Resource Survey (Looking West)



Figure B-5. Work on Tomb Site During Cultural Resource Survey (Looking South)

B.2 MITIGATIONS

This chapter identifies the project area and discusses whether the Proposed Action may cause a significant impact to the environment. Also identified are the mitigating actions required of the proponent (AAFES) to reduce or eliminate such adverse impacts to threatened or endangered species and cultural resources. In the case of subsequent inadvertent discoveries, the construction contractor will cease work and immediately contact the Base Conservation Manager, 718 CES/CEV (634-2132).

B.2.1 BASE EXCHANGE PROJECT AREA

The BX project area is located within the main cantonment area of KAB (Figure B-1). The area has been extensively developed in the past and consists of housing areas and the existing BX complex and associated shopping and service areas. The portion of the project area located west of Sebille Avenue contains a wooded ravine and active watercourse (Figure B-2).

B.2.1.1 Cultural Resources

Two existing tombs are situated near the far southern edge of the new construction footprint. The tomb complex, a recommended significant resource, is located near the boundaries of the Proposed Action area. Because of the potential for direct and indirect impacts due to the proposed development, mitigative actions will be required to protect these resources. It is the preferred course of action that these tombs be preserved in place.

B.2.1.2 Mitigation Actions for Cultural Resources

- AAFES will preserve the ravine area along the southern and western boundary of the project area as much as practicable during design, construction, and subsequent operation activities.
- AAFES and/or the designated construction contractor will preserve in place the tomb complex on the eastern edge of the project area during the course of construction activities.
- Construction site runoff will be diverted through best management practices to prevent sediments from entering the ravine areas and indirectly affecting cultural resources.
- AAFES will provide for an on-site archaeologist to periodically monitor the construction site for adherence to management plans, new discoveries, etc.
- Any changes in the current design that may cause impacts to cultural resources will require additional archaeological survey.
- The two Banyan trees that are superimposed over the tomb complex (Figure B-3) are considered culturally significant resources to the communities around Kadena AB. As such, they will be considered for removal and transplant to another site should they be threatened with impact from construction activity. Moving the trees during flowering and fruiting season should be avoided.

B.2.1.3 Natural Resources

The wildlife surveys identified two species with special status in the survey area: the gray-faced buzzard eagle (*Butastur indicus*) and a colony of the Okinawan Kimura's trap door spiders (*Ryuthela nishihirai*). *Butastur indicus* is a migratory species and, as such, no mitigations are required. *Ryuthela nishihirai* was noted outside of the current construction footprint and is not expected to be disturbed by construction or demolition activities. No mitigation activity is required for the *Ryuthela nishihirai* colony.

Bishofia javanica trees were noted in six locations, two of which were within project construction boundaries and four of which were located well outside the proposed construction area (Minton, 2007). As a general reference, trees that measure 150 cm in diameter at chest height should be recommended for preservation and protection to maintain the natural environment and to beautify the area. Both of the specimens within the project area are less than 150 cm in diameter. As a result of their smaller size, the two *Bishofia javanica* located within the construction footprint (labeled P1 and P2 on Figure B-2) will not require any specific mitigation.

B.2.1.4 Mitigation Actions for Natural Resources

- AAFES will preserve the ravine area along the southern and western boundary of the project area as much as practicable during construction and subsequent operation activities. This includes avoidance activities in vegetated portions of the ravine such as:
 - 1. No staging or storage of construction equipment or building materials in this area.
 - 2. No entry into this area of vehicles or heavy equipment except for those directly involved in the construction.
 - 3. No work conducted in the area of special status species prior to any removal or replanting.

B.3 REFERENCES

- Minton, J., 2007. Natural Resource Survey of the Kadena Base Exchange Expansion Project Area Kadena Air Base, Okinawa Prefecture, Japan. Prepared for Scientific Applications International Corporation, Shalimar, Florida. Prepared by Garcia and Associates, 1512 Franklin Street, Suite 100, Oakland, California 94612.
- U.S. Air Force, 2004. Integrated Natural Resources Management Plan, 2004–2008, Kadena Air Base, Okinawa, Japan. Prepared for the 718th Civil Engineering Squadron, Kadena Air Base, Okinawa, Japan. Environmental Assessment Division, Argonne National Laboratory, Argonne, Illinois.
- U.S. Forces, Japan, 2006. Japan Environmental Governing Standards. Department of Defense. Issued by Headquarters, U.S. Forces, Japan.

APPENDIX C

RED DATA BOOK ANIMAL SPECIES FOR OKINAWA

RED DATA BOOK ANIMAL SPECIES FOR OKINAWA

Status	Japanese Name	Scientific Name	English Name
MAMMALS			
EX	Okinawa Ookoumori	Pteropus loochoensis	Okinawa flying fox
CR		Tokudaia osimsnsis muenninki	Okinawa spinous country -rat
NT	Watasejinezumi	Crocidura horsfieldi watasei	Watase's shrew
NT	Hiwamizuramogura	Euroscaptor mizura hiwaensis	N/A
BIRDS			
CR	Noguchigera	Sapheopipo noguchii	Pryer's woodpecker
CR	Usuakahige	Erithacus komadori subrufus	Ryukyu robin
EN	Kinbato	Chalcophaps indica yamashinai	Emerald dove
EN	Mosukemisosazai	Troglodytes troglodytes mosukei	N/A
VU	Aotsurakatsuodori	Sula dactylatra personata	N/A
VU	Ryukyutsumi	Accipiter gularis iwasakii	N/A
VU	Ookuina	Rallina eurizonoides sepiaria	Banded crake
VU	Ryukyu Ookonohazuku	Otus bakkamoena pryeri	N/A
VU	Hontou Akahige	Erithacus komadori namiyei	Ryukyu robin
NT	Beniajisashi	Sterna dougallii bangsi	N/A
NT	Karasubato	Columba janthina janthina	Japanese wood pigeon
VU	Hontou Akahige	Erithacus komadori namiyei	Ryukyu robin
NT	Beniajisashi	Sterna dougallii bangsi	N/A
NT	Karasubato	Columba janthina janthina	Japanese wood pigeon
REPTILES			
CR	Iheyatokagemodoki	Goniurosaurus kuroiwae toyamai	Toyama's ground gecko
CR	Kikuzatosawahebi	Opisthotropis kikuzatoi	Kikuzato's brook- snake
EN	Madaratokagemodoki	Goniurosaurus kuroiwae orientalis	Spotted ground gecko
EN	Yamashina	Goniurosaurus kuroiwae	Yamashina's
	Tokagemodoki	Yamashinae	Ground gecko
VU	Ryukyuyama Game	Geoemyda spengleri japonica	Yanbarugame
VU	Kurokwatokagemodoki	Eublepharis kuroiwae	Kuroiwa's ground gecko
VU	Kinobori Tokage	Japalura polysonata polygonata	Okinawan tree lizard
VU	Baabaa Tokage	Eumeces barbouri	Barbour's blue-tailed skink
VU	Miyako Tokage	Emoia atrocostata atrocostata	Coastal skink
VU	Miyako Hibaa	Amphiesma concelarum	Miyako keelback snake
VU	Yonaguni Syuuda	Elaphe carinata yonaguniensis	Yonaguni musk snake
VU	Miyara Himehebi	Calamaria pavimentata miyarai	Miyara's dwarf snake
NT	Hyan	Calliophis japonicus	Japanese coral snake
NT	Hai	Hemibungarus japonicus boettgeri	Okinawan coral snake
DD	Suppon	Trionyx sinensis wiegmann	Chinese soft-shelled turtle
AMPHIBIANS			
EN	Ishikawagaeru	Rana ishikawae	Ishikawa's frog
VU	Iboimori	Tylototriton andersoni	Anderson's
			Alligator newt
VU	Hanasaki Gaeru	Rana narina	Ryukyu tip-nosed Frog

 Table C-1. Red Data Book Animal Species Potentially Occurring on Okinawa

Status	Japanese Name	Scientific Name	English Name
VU	Namiegaeru	Rana namiyei	Namiye's frog
VU	Horusutogaeru	Babina holsti	Holst's frog
NT	Shiriken Imori	Cynops ensicauda	Sword-tailed newt
FISH			
CR	Taiwankingyo	Macropodus opercularis	N/A
LP	Taunagi	Monopterus albus	N/A
LP	Masago Haze	Pseudogobius masago	N/A
LP	Tobihaze	Periophthalmus modestus	N/A

Table C-1. Red Data Book Animal Species Potentially Occurring on Okinawa Cont'd

CR = Critically Endangered; DD = Data Deficient; EN = Endangered; LP = Local Population; N/A = Not Available; NT = Near Threatened; VU = Threatened Vulnerable

APPENDIX D

REQUEST FOR ENVIRONMENTAL IMPACT ANALYSIS

REQUEST FOR ENVIRONMENTAL IMPACT ANALYSIS RCS: 35-			ontrol Symbol			
NSTRUCTIONS: Section I to be completed by Proponent; Secti as Necessary, Reference appropriate item nur	ons II and III to be completed by Environmental Planning Function. mbers.	Continue on se	barate sh	eets		
SECTION I - PROPONENT INFORMATION						
1. TO (Environmental Planning Function) 718 CES/CEV Attn: George Komine Kadena AB, Japan	8 CES/CEV Attn: George Komine HQ AAFES (RE-E)			28. TELEPHONE NO. DSN967-2109 (214)312-2109		
3. TITLE OF PROPOSED ACTION Construct New Shopping Center Corr	nplex PN # 6445-03-000015					
I. PURPOSE AND NEED FOR ACTION (Identity decision to be m The Kadena Main Store is fragmented, has ina nadequate to serve the military community and	dequate size for sales and storage. Parking an I retired personel.		ession	s are	al	
5. DESCRIPTION OF PROPOSED ACTION AND ALTERNATIVE To construct a new 330,438 SF two story shop and the Concession Mall to provide for one-sto bld # 409 & 413 on previously developed land	ping Center Complex to encompass the Main S p shopping. The proposed Complex is to be loo between Sebille Ave & Rickonbaker Rd.	Store, two Fo	existin			
5. PROPONENT APPROVAL (Name and Grade) JAMES E. HUBBARD, Lt Col, USAF Chief, Environmental Division	PROPONENT APPROVAL (Name and Grade) AMES E. HUBBARD, Lt Col, USAF			66. DATE 24 Feb ФСр		
	(EY. (Check appropriate box and describe potential environmental; $O = no$ effect; $- = adverse effect; U = unknown effect)$	al effects +	0	-	1	
7. AIR INSTALLATION COMPATIBLE USE ZONE/LAND USE (A	loise, accident potential encroachmeni, etc.)				1	
. AIR QUALITY (Emission, attainment status, state implementati	ion plan, etc.)				Γ	
. WATER RESOURCES (Quality, quantity, source, etc.)					T	
0. SAFETY AND OCCUPATIONAL HEALTH (Asbestos/radiatio	n/chemical exposure, explosives safety quantity-distance, elc.)		1		Ť	
1. HAZARDOUS MATERIALS/WASTE (Use/storage/generation	n, solid waste, eic.)		1		1	
2. BIOLOGICAL RESOURCES (Wetlands/floodplains, flora, fau	na, etc.				T	
13. CULTURAL RESOURCES (Native American burial sites, archeological, historical, etc.)				X	T	
14. GEOLOGY AND SOILS (Topography, minerals, geothermal,	Installation Restoration Program, seismicity, etc.)				Γ	
15. SOCIDECONOMIC (Employment/population projections, sch	ool and local fiscal impacts, etc.)				T	
16. OTHER (Potential impacts not addressed above.)					T	
SECTION III - ENVIRONMENTAL ANALYSIS DETERMI	NATION	ngana sana Prinsa ang Prinsa ang Prins	ayaanda Ofersonaa	and the second state	alana	
17. PROPOSED ACTION QUALIFIES FOR CATEGORIC PROPOSED ACTION DOES NOT QUALIFY FOR A C 18. REMARKS	AL EXCLUSION (CATEX) #;	DR				
19. ENVIRONMENTAL PLANNING FUNCTION CERTIFICATION	19a. SIGNATURE	. 19	D. DATE			
(Name and Grade) NEPA Program Manager George Komine, BW ^T -1=7	thorge Komin	2	6 Ju	ne	0	

This page is intentionally blank.

APPENDIX E

NATURAL RESOURCES SURVEY

Natural Resource Survey of the Kadena Base Exchange Expansion Project Area

Kadena Air Base, Okinawa Prefecture, Japan

Prepared For: Scientific Applications International Corporation 1130 Eglin Parkway Shalimar, Florida 32579



Sub-Contract No. 4400141642

GANDA Job Number. J9001

Prepared By: Jason Minton, MSc

Garcia and Associates 1512 Franklin Street, Suite 100 Oakland, California 94612



May 23, 2007

Table of Contents

1. Introduction 1
2. Personnel and Project Schedule
3. Project Location and Description1
4. Methods
5. Results and Discussion
5.1. General Observations
5.2. Plant Survey Results
5.3. Wildlife Survey Results
5.3.1. Gray-faced Buzzard Eagle (Butastur indicus)
5.3.2. Okinawan Kimura's trap door spider (Ryuthela nishihirai)
6. Conclusion
7. References
Appendix A. List of incidental wildlife species observed 1
Appendix B. List of incidental plant species observed
Appendix C. Photographs of Bischofia javanica

Figures

Figure 1. Proposed project area of the Kadena Base Exchange expansion project, the	
survey area located west of Sebille Avenue, and the locations of trees and wildlife	
identified during the surveys	5

Tables

	Observations of large trees located within the survey area.	0 1	
provided	in Appendix C		ſ
Table 2.	Observations of special status wildlife species within the su	1	;

Kadena BX Natural Resources Survey SAIC

Garcia and Associates May 2007

i

1. Introduction

At the request of Science Application International Corporation (SAIC), Garcia and Associates has completed reconnaissance-level surveys for natural resources and threatened and endangered species at the project area of the proposed Base Exchange expansion at Kadena Air Base (KAB), Okinawa, Japan. These surveys are required by KAB to support environmental analysis in compliance with United States Department of Defense Japanese Environmental Governmental Standards (JEGS) Criterion "13-3.6 Natural Resources Site Review."

Biological surveys are conducted in order to locate and document threatened and endangered species as identified in: JEGS Chapter 13, the Integrated Natural Resource Management Plan for KAB, the Threatened Wildlife of Japan (Environment Agency 2000a,b,c; Ministry of Environment 2002, 2006), and the Threatened Wildlife of Okinawa (Okinawa Prefecture 1996, 2005).

The goal of this investigation was to locate threatened and endangered plants and animals or their nests or burrows.

2. Personnel and Project Schedule

Natural resource surveys for wildlife and plants were conducted on February 26, 2007. All personnel employed for the field surveys on this project have experience and expertise in their field of study within Okinawa Prefecture, Japan.

Natural resources personnel included Mr. Yoshio Suzuki, botanist (Institute of Tropical Plants and Environment), Mr. Masaaki Kimura, wildlife biologist/entomologist (Ga-Show Consulting), and Mrs. Yoshiko Kimura, assistant entomologist (Ga-Show Consulting).

Project Manager Jason Minton, MSc, provided overall project management and report compilation and production. Carole Garcia, MA, provided technical editing and QA/QC. Cassidy DeBaker provided Geographic Information Systems (GIS) support.

3. Project Location and Description

The proposed project area is located near Kuter Avenue, at the current site of the Kadena Base Exchange (BX). A majority of the proposed project area has been previously developed as the current Base Exchange and its associated parking facilities. A portion of the project area located west of Sebille Avenue is composed of a wooded ravine and a watercourse.

The topography of the ravine includes areas with steep slopes and cliffs, some areas of exposed limestone, and flat creek bottoms at the base of the ravines. Several areas of exposed limestone were located in the ravine. A road berm interrupts the natural topography of the ravine, resulting in a division between two portions. For ease of

1

Kadena BX Natural Resources Survey SAIC

reference in this report, the portions of the ravine are referred to as the "northwest" and the "southeast" sections (Figure 1).

4. Methods

Reconnaissance-level wildlife and botanical surveys were conducted to confirm the presence of special status species within the survey sites as required under JEGS Chapter 13 and in the Integrated Natural Resource Management Plan (INRMP) for KAB. Prior to initiation of site surveys, aerial photos were evaluated to determine the most suitable areas of habitat to survey at each site. Developed areas within the project area were excluded from the survey.

Suitable habitat was identified in two sections of wooded ravine located west of Sebille Avenue. The survey area for natural resources was confined to this natural area. The survey area was extended outside the proposed project area limits in the northwest section of the ravine due to the continuous habitat existing along the watercourse. Surveyors did not follow delineated transects, but did complete a comprehensive walking survey of the two sections of the ravine.

The status of species identified was reviewed from several different sources, including the KAB INRMP, lists available in the 1st and 2nd Editions of the Threatened Wildlife of Okinawa (Okinawa 1996, 2005), lists available in the Threatened Wildlife of Japan - Red Data Books (Environment Agency 2000a,b,c; Ministry of Environment 2002, 2006), and the searchable website based on the national Red Data Books (www.biodic.go.jp/english/rdb/rdb do e.html). The regulatory status of species identified during the surveys is located in the results section of this report.

5. Results and Discussion

5.1. General Observations

The survey resulted in relatively few wildlife observations relative to what could be expected under optimum habitat conditions in central Okinawa. A comprehensive list of animal species observed is provided in Appendix A. The relatively few wildlife observations may be attributed to the small area size of the habitat fragment represented by the ravine, the homogeneity of the vegetation, and the fact that the survey was not conducted during the prime season for wildlife observations. The weather conditions during the survey were optimum, given the season, and the effectiveness of the survey was satisfactory.

The survey area was predominantly vegetated with a depauperate broadleaf evergreen forest community. A comprehensive list of plant species observed is provided in Appendix B. Areas of steep slopes and cliffs were predominantly vegetated with *Macaranga tanarius*, *Psychotria manillensis*, and *Cinnamomum japonicum*. This community is likely to have replaced a plant community dominated by *Machilus thunbergii*, which would be the natural climax community for this type of topographic

Kadena BX Natural Resources Survey SAIC

Garcia and Associates May 2007

area in Okinawa. *Machilus thunbergii* is a valuable timber tree, and was likely to have been harvested from this area in the past.

The predominant vegetation of the flat creek bottoms was *Bischofia javanica*, which is a typical climax forest type along watercourses and other low lying wooded areas on Okinawa Island.

Forest edge habitat, where it interfaced with ornamental vegetation and other development, was dominated by *Elaeocarpus sylvestris*, *Rhus succedanea*, *Ficus microcarpa* and *Asplenium nidua*.

5.2. Plant Survey Results

The botanical survey identified no special status plant species. A comprehensive list of plant species identified during the survey is included in Appendix B.

The locations of six *Bischofia javanica* trees were noted due to the large size of each individual specimen (Figure 1, Table 1). There is no protective status granted to these trees by any regulatory agency.

Photographs of the trees identified during the survey are located in Appendix C of this report. Three of those *B. javanica* trees were located within the project area along the creek channel at the bottom of the southeast portion of the ravine. Three additional *B. javanica* of large diameter were located immediately outside the project area boundary, at the north end of the northwest portion of the ravine.

 Table 1. Observations of large trees located within the survey area. Photographs are provided in Appendix C.

Scientific Name	Japanese Name	Status	Trunk Circumference (cm)	DBH (cm)	Height (m)	Map Point (Fig. 1)
Bischofia javanica	アカギ	Large diameter	420	134	12	P1
Bischofia javanica	アカギ	Large diameter	360	115	11	P2
Bischofia javanica	アカギ	Large diameter	310	99	11	P3
Bischofia javanica	アカギ	Large diameter	300	96	12	P4
Bischofia javanica	アカギ	Large diameter	270	86	12	P5
Bischofia javanica	アカギ	Large diameter	290	92	11	P6

The trees identified as P1 and P2 are the largest, and therefore the oldest, specimens encountered during the surveys. These trees could be considered for removal and transplantation to another site, because the species is resilient to severe pruning. Moving the trees during the flowering and fruiting season should be avoided. The most appropriate time to transplant the trees would be between February and June.

3

Kadena BX Natural Resources Survey SAIC

Bischofia javanica is a typical Okinawan tree in streamside habitats, and can quickly grow to large size in natural areas. However, it is a very useful tree for timber and other uses, and large specimens are not often found in urban or suburban areas. For example, there is a *B. javanica* tree in Naha City that has been nationally designated as a landmark, and another specimen in Urasoe City of Okinawa which has been locally designated. The trees identified as P1 and P2 are of lesser diameter than those landmarks, but the occurrence of such large specimens in an urbanized area is unusual. The trees may also be associated with nearby cemetery areas, as they have historically been nurtured near such sites for a variety of purposes.

Transplantation of the trees is not required by regulation. If the trees were to be transplanted, it would be in consideration of the age, large diameter, and the possible cultural association with nearby potential cemetery sites.

Kadena BX Natural Resources Survey SAIC

Garcia and Associates May 2007

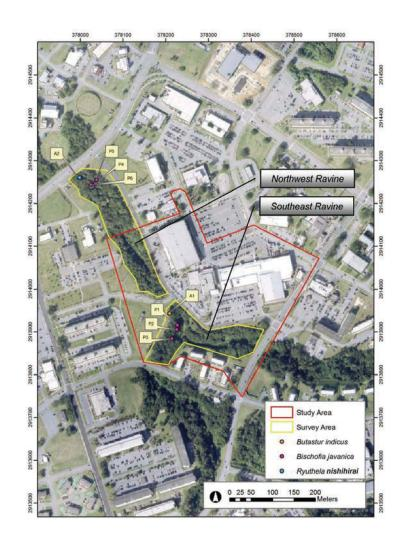


Figure 1. Proposed project area of the Kadena Base Exchange expansion project, the survey area located west of Sebille Avenue, and the locations of trees and wildlife identified during the surveys.

5

Kadena BX Natural Resources Survey SAIC

5.3. Wildlife Survey Results

The wildlife survey resulted in two observations of special status wildlife species within the survey area (Figure 1, Table 2). A single gray-faced buzzard eagle (*Butastur indicus*) was observed within the project area, and a colony of Okinawan Kimura's trap door spiders (*Ryuthela nishihirai*) was observed outside the northwest boundary of the project area.

 Table 2. Observations of special status wildlife species within the survey area.

Scientific Name	Japanese Name	Status	Map Point (Fig. 1)
Butastur indicus	サシバ	Vulnerable	A1
Ryuthela nishihirai	オキナワキムラグモ	Vulnerable	A2

5.3.1. Gray-faced Buzzard Eagle (Butastur indicus)

A single observation of a wintering or migratory gray-faced buzzard eagle (*Butastur indicus*) was confirmed within the project area, in the southeast section of the ravine (Figure 1, Table 2). The bird was perched in a tree near the top of the ravine adjacent to the meadow that lies to the west.

Okinawa is within the wintering range of the gray-faced buzzard eagle. That range extends from the Ryukyu Islands through Southeast Asia to Indonesia. Individuals may winter in Okinawa, or they may be observed during migration. The species is not recognized as a breeding species in Okinawa Prefecture. The species typically breeds on the main islands of Japan, from Kyushu through Honshu, and on the Asian mainland. The species is listed as vulnerable in the revised Threatened Wildlife of Japan (Ministry of Environment 2006).

Due to the status of the gray-faced buzzard eagle as a winter visitor and migrant in Okinawa Prefecture, we do not see the necessity to recommend any avoidance, minimization or mitigation measures for the proposed construction project.

5.3.2. Okinawan Kimura's trap door spider (Ryuthela nishihirai)

The Okinawan Kimura's trap door spider is listed as vulnerable in the Threatened Wildlife of Japan (Ministry of Environment 2002). This species of small trap door spider inhabits vertical embankments, where it lives semi-colonially and constructs its tunnels from which to ambush prey (Figure 2). The species was confirmed at one location within the northwest portion of the ravine, but outside the designated project area (Figure 1).

Due to the location of the colony, no disturbance is expected from construction, and no further recommendations are proposed.

6

Kadena BX Natural Resources Survey SAIC




Figure 2. A typical entrance of an Okinawan Kimura's trap door spider tunnel.

6. Conclusion

The botanical and wildlife surveys confirmed the presence of a colony of Okinawan Kimura's trap door spiders located at the northern end of the ravine outside the project area (Figure 1). A wintering or migratory gray-faced buzzard eagle was observed within the project area along the western edge of the ravine.

The two special status wildlife species identified during the survey do not require additional consideration in the project planning process. The gray-faced buzzard eagle is a wintering or migratory individual that will not be significantly impacted by the proposed project's activities. The colony of Okinawan Kimura's trap door spiders is not likely to be disturbed because it is outside the proposed project boundaries.

One limiting factor of the results should be noted: due to the project schedule, surveys were not conducted during the optimal season for identifying wildlife or plants. Considering the generally depauperate condition of the vegetation community, however, the results of the survey are considered to satisfactorily represent the actual conditions at the site.

Kadena BX Natural Resources Survey SAIC

Garcia and Associates May 2007

7. References

Okinawa Prefecture. 1996. Threatened Wildlife in Okinawa (RDB), 1st Edition. Okinawa Prefectural Government.

Okinawa Prefecture. 2005. Threatened Wildlife in Okinawa (RDB), 2nd Edition. Okinawa Prefectural Government.

Ministry of the Environment. 2006. Threatened Wildlife of Japan –Red Data Book 3rd ed. Japan Wildlife Research Center, Tokyo, Japan.

Ministry of the Environment (formerly Environment Agency). 2002. Threatened Wildlife of Japan –Red Data Book 2nd ed.- Volume 2, Aves. Japan Wildlife Research Center, Tokyo, Japan.

Environment Agency of Japan. 2000a. Threatened Wildlife of Japan - Red Data Book. 2nd ed. Reptilia/Amphibia. (in Japanese with English summary). Japan Wildlife Research Center, Tokyo, Japan.

Environment Agency of Japan. 2000b. Threatened Wildlife of Japan -Red Data Book, 2nd ed.- Volume 8, Vascular Plants. Japan Wildlife Research Center, Tokyo, Japan.

Environment Agency of Japan. 2000c. Threatened Wildlife of Japan -Red Data Book, Invertebrate. Japan Wildlife Research Center, Tokyo, Japan.

Kadena BX Natural Resources Survey SAIC

Garcia and Associates May 2007

<i>Excerpted from field surv</i> Japanese name	Order	Family	Scientific name
MAMMALS	Order	ramiy	Scientific name
	0.1 DU 10 D 1		
ジャワマングース	CARNIVORA	Herpestidae	Herpestes
			javanicus
BIRDS			
ササゴイ	CICONIIFORMES	Ardeidae	Butorides striatus
サシバ	FALCONIFORMES	Accipitridae	Butastur indicus
キジバト	COLUMBIFORMES	Columbidae	Streptopelia orientalis
リュウキュウツバメ	PASSERIFORMES	Hirundinidae	Hirundo tahitica
ヒヨドリ	PASSERIFORMES	Pycnonotidae	Hypsipetes amaurotis
シロハラ	PASSERIFORMES	Muscicapidae	Turdus pallidus
ウグイス	PASSERIFORMES	Muscicapidae	Cettia diphone
シジュウカラ	PASSERIFORMES	Paridae	Parus major
メジロ	PASSERIFORMES	Zosteropidae	Zosterops
			japonica
REPTILES			
ミナミヤモリ	SQUAMATA	Gekkonidae	Gekko hokouensi
AMPHIBIANS			
リュウキュウカジカガエル	SALIENTIA	Rhacophoridae	Buergeria
			japonica
			_ /
オガサワラゴキブリ	BLATTARIA	Pycnoscelidae	Pycnoscelus
			surinamensis
ハラビロカマキリ	MANTODEA	Mantidae	Hierodula
			patellifera
オキナワヤマトシロアリ	ISOPTERA	Rhinotermitidae	Reticulitermes
い マ ベ い 共 こ / さ		Autority	okinawanus
ハマベハサミムシ	DERMAPTERA	Anisolabididae	Anisolabis
++ブ++11 >		Ormalist	maritima
ホオズキカメムシ	HETEROPTERA	Coreidae	Acanthocoris
マカマシッコナギッチ・ディ		C a all'ida a	sordidus
アカアシハラナガツチバチ	HYMENOPTERA	Scoliidae	Megacampsomeri mojiensis
アシジロヒラフシアリ	HYMENOPTERA	Formicidae	Technomyrmex albipes
コガタスズメバチ	HYMENOPTERA	Vespoidae	Vespa analis
セイヨウミツバチ	HYMENOPTERA	Apidae	Apis mellifera

Appendix A. List of incidental wildlife species observed.

Kadena BX Natural Resources Survey SAIC

Garcia and Associates May 2007

A-1

Japanese name	Order	Family	Scientific name
ホソヒラタアブ	DIPTERA	Syrphidae	Episyrphus
			balteatus
イヌビワオオハマキモドキ	LEPIDOPTERA	Choreutidae	Saptha divitiosa
シロオビアゲハ	LEPIDOPTERA	Papilionidae	Papilio polytes
ナミエシロチョウ	LEPIDOPTERA	Pieridae	Appias paulina
モンシロチョウ	LEPIDOPTERA	Pieridae	Artogeia rapae
アマミウラナミシジミ	LEPIDOPTERA	Lycaenidae	Nacaduba kurava
ヤマトシジミ	LEPIDOPTERA	Lycaenidae	Pseudozizeeria
			maha
イシガケチョウ	LEPIDOPTERA	Nymphalidae	Cyrestis
			thyodamas
ルリタテハ	LEPIDOPTERA	Nymphalidae	Kaniska canace
ウスイロコノマチョウ	LEPIDOPTERA	Satyridae	Melanitis leda
オオトモエ	LEPIDOPTERA	Noctuidae	Erebus
			ephesperis
SPIDERS			
オキナワキムラグモ	ARANEAE	Liphistiidae	Ryuthela nishihir
LAND SNAILS			
オキナワヤマタニシ	MESOGASTROPODA	Cyclophoridae	Cyclophorus
			turgidus turgidus
アフリカマイマイ	STYLOMMATOPHORA	Achatinidae	Achatina fulica
オオカサマイマイ	STYLOMMATOPHORA	Zonitidae	Videnoida
			horiomphala
シュリマイマイ	STYLOMMATOPHORA	Camaenidae	Satsuma
			mercatoria
オキナワウスカワマイマイ	STYLOMMATOPHORA	Bradybaenidae	Acusta despecta

Garcia and Associates May 2007

A-2

Appendix B. List of incidental plant species observed (Excerpted from field survey report)

Japanese name	Family	Scientific name
ナガバカニクサ	Schizaeaceae	Lygodium japonicum
コシダ	Gleicheniaceae	Dicranoptteris linearis
マツザカシダ	Pteridaceae	Pteris cretica var.albolineata
ヤンバルタマシダ	Davillaceae	Nephrolepis hirsutula
タマシダ	Davillaceae	Nephrolepis auriculata
オニヤブソテツ	Aspidiaceae	Cyrtomium falcatum
ヘラシダ	Aspidiaceae	Diplazium subsinuatum
ホザキカナワラビ	Aspidiaceae	Arachnides dimorphophylla
イヌタマシダ	Aspidiaceae	Dryopteris hayatae
ケホシダ	Aspidiaceae	Thelypteris parasitica
ヒリュウシダ	Blechnaceae	Blechnum orientale
シマオオタニワタリ	Aspleniaceae	Asplenium nidua
オオタニワタリ	Aspleniaceae	Asplenium antiquum
イヌマキ	Podocarpaceae	Podocarpus macrophyllus
ススキ	Gramneae	Miscanthus sinensis
イヌシバ	Gramineae	Stenotaphrum secundatum
エダウチチヂミザサ	Gramneae	Oplismenus compositus
コウライシバ	Gramneae	Zoysia matrella
イヌコウジュ	Gramneae	Mosla punctulata
ハチジョウススキ	Gramneae	Miscanthus Condensatus
ダンチク	Gramineae	Arundo donax L. var.donax
マダケ	Gramineae	Phyllostachys bambusoides
シュロガヤツリ	Cyperaceae	Cyperus alternifolius L.
		var.obtusangulus
シンノウヤシ	Palmae	Phoenix roebelenii
トックリヤシモドキ	Palmae	Mascarena verschaffeltii
ダイオウヤシ	Palmae	Roystonea regia
クロツグ	Palmae	Arenga engleri
クジャクヤシ	Palmae	Caryota urens
クワズイモ	Araceae	Alocasia odora
オウゴンカズラ	Araceae	Epipremnum aureum
ヤバネイモ	Areceae	Xanthosoma sagittifolium
トウツルモドキ	Flagellariaceae	Flagellaria indica
キキョウラン	Liliaceae	Dianella ensifolia
サツマサンキライ	Liliaceae	Smilax bracteata
オキナワサルトリイバラ	Liliaceae	Smilax china
センネンボク	Agavaceae	Dracaena surculosa
シマバナナ	Musaceae	Musa X paradisiana
ゲットウ	Zingiberaceae	Alpinia speciosa
アオノクマタケラン	Zingiberaceae	Alpinia intermedia

Kadena BX Natural Resources Survey SAIC

Japanese name	Family	Scientific name
トキワギョリュウ	Casuarinaceae	Casuarina equisetifolia
フウトウカズラ	Piperaceae	Piper kadzura
リュウキュウエノキ	Ulmaceae	Celtis bonienesis
シマグワ	Moraceae	Morus australis
オオバイヌビワ	Moraceae	Ficus septica
イタビカズラ	Moraceae	Ficus sarmentosa
オオイタビカズラ	Moraceae	Ficus pumira
ガジュマル	Moraceae	Ficus microcarpa
イヌビワ	Moraceae	Ficus erecta
ノカラムシ	Urticaeae	Boehmeria nivea L.
		Gaudich.f.viriduta
ハルタデ	Polygonaceae	Polygonum persicaria
スイバ	Polygonaceae	Rumex acetosa
ギシギシ	Polygonaceae	Rumex japonicus
リュウキュウボタンヅル	Ranunculaceae	Clematis grata var.ryukiuensis
アオツヅラフジ	Menispermaceae	Cocculus trilobus
ビナンカズラ	Magnoliaceae	Kadsura japonica
シキミ	Illiciaceae	Illicium anisatum L.
		var.anisatum
タブノキ	Lauraceae	Machilus thunbergii
シロダモ	Lauraceae	Neolitsea sericea
シバニッケイ	Lauraceae	Cinnamomum doederleinii
ヤブニッケイ	Lauraceae	Cinnamomum japonicum
ホソバタブ	Lauraceae	Machilus japonica
トベラ	Pittosporaceae	Pittosporum tobira
ホウロクイチゴ	Rosaceae	Rubus sieboldii
ヘビイチゴ	Rosaceae	Duchesnea indica
ホソバシャリンバイ	Rosaceae	Rhaphiolepis umbellata thunb.
		Makino var. liukiensis
ギンネム	Leguminosae	Leucaena leucocephala
ソウシジュ	Leguminosae	Acacia confusa
ミヤコグサ	Leguminosae	Lotus cornikulatus
		L.var.japonicus
シロツメクサ	Leguminosae	Trifolium repens
ヤエヤマシタン	Leguminosae	Pterocarpus indicus
アメリカフウロ	Geraniaceae	Geranium caroliniarum
カタバミ	Oxalidaceae	Oxalis corniculata
ゲッキツ	Rutaceae	Murraya paniculata
ヒラミレモン	Rutaceae	Citrus depressa
オオバギ	Euphorbiaceae	Macaranga tanarius
アカギ	Euphorbiaceae	Bischofia javanica
カキバカンコノキ	Euphorbiaceae	Glochidion zeylanicum
アカメガシワ	Euphorbiaceae	Mallotus japonicus
クスノハガシワ	Euphorbiaceae	Mallotus philippensis

Garcia and Associates May 2007

B-2

Japanese name	Family	Scientific name
オキナワツゲ	Buxaceae	Buxus liukiuensis
ハゼノキ	Anacardiaceae	Rhus succedanea
ツルウメモドキ	Celastraceae	Celastrus punctatus
マサキ	Celastraceae	Euonymus japonicus
アマミヅタ	Vitaceae	Parthenocissus heterophylla
エビヅル	Vitaceae	Vitis ficifolia
ノブドウ	Vitaceae	Ampelopsis brevipedunculata
ホルトノキ	Elaeocarpaceae	Elaeocarpus sylvestris
キンゴジカ	Malvaceae	Sida rhombifolia
		subsp.rhombifolia
ヒサカキ	Theaceae	Eurya japonica
フクギ	Guttiferae	Garcinia subelliptica
リュウキュウコスミレ	Violaceae	Viola pseudojaponica
マルバグミ	Elaeagnaceae	Elaeagnus macrophylla
ツルグミ	Elaeagnaceae	Elaeagnus glabla
テンニンカ	Myrtaceae	Rhodomyrtus tomentosa
ノボタン	Melastomataceae	Melastoma candidum
フカノキ	Araliaceae	Schefflera octophylla
ウド	Araliaceae	Aralia cordata
チドメグサ	Umbelliferae	Hydrocotyle sibthorpioides
ツボクサ	Umbelliferae	Centella asiatica
ギーマ	Ericaceae	Vaccinium wrightii
シマイズセンリョウ	Myrsinaceae	Maesa tenera
タイミンタチバナ	Myrsinaceae	Mrysine seguinii
ルリハコベ	Primulaceae	Anagallis arvensis L. f.caerulea
リュウキュウテイカカズラ	Apocynaceae	Trachelospermum foetidum
サカキカズラ	Apocynaceae	Anodendron affine
ダイコンドラ	Convolvulaceae	Dichondra micrantha
ベニバナクサギ	Verbenaceae	Clerodendrum bungei
ヤブチョロギ	Labiatea	Stachys arvensis
ヒメセンナリホウズキ	Solanaceae	Physalis minima
ヤナギバルイラソウ	Acanthaceae	Ruellia brittoniana
シラタマカズラ	Rubiaceae	Psychotris serpens
ナガミボチョウジ	Rubiaceae	Psychotria manillensis
ボチョウジ	Rubiaceae	Psychotria rubra
マルバルリミノキ	Rubiaceae	Lasianthus wallichii
オオバルリミノキ	Rubiaceae	Lasianthus trichophlebus
ヤエムグラ	Rubiaceae	Galium aparine
サンダンカ	Rubiaceae	Ixora chinensis
サンゴジュ	Caprifoliaceae	Viburnum awabuki
リュウキュウスズメウリ	Cucurbitaceae	Trichosanthes miyagii
シロノセンダングサ	Compositae	Bidens pilosa var.radiata
オニノゲシ	Compositae	Sonchus asper
コケセンボンギクモドキ	Compositae	Lagenophora sp.

Japanese name	Family	Scientific name
ウスベニニガナ	Compositae	Emilia sonchifolia
セイヨウタンポポ	Compositae	Taraxacum officinale
ベニバナボロギク	Compositae	Crassocephalum crepidioides

Garcia and Associates May 2007

B-4

Appendix C. Photographs of Bischofia javanica



Bischofia javanica labeled P1.



Bischofia javanica labeled P2.



Bischofia javanica labeled P3.

Kadena BX Natural Resources Survey SAIC

Garcia and Associates May 2007

C-1



Bischofia javanica labeled P4.



Bischofia javanica labeled P5.



Bischofia javanica labeled P6.

Garcia and Associates May 2007

C-2