
320.3 Central Intelligence Agency



Nineteen Hundred and Eighty-Five



oniversity of introes

This publication is prepared for the use of US Government officials, and the format, coverage, and content are designed to meet their specific requirements. US Government officials may obtain additional copies of this document directly or through liaison channels from the Central Intelligence Agency.

Requesters outside the US Government may obtain subscriptions to CIA publications similar to this one by addressing inquiries to:

Document Expediting (DOCEX) Project Exchange and Gift Division Library of Congress Washington, D.C. 20540

or: National Technical Information Service 5285 Port Royal Road Springfield, VA 22161

Requesters outside the US Government not interested in subscription service may purchase specific publications either in paper copy or microform from:

Photoduplication Service Library of Congress Washington, D.C. 20540

or: National Technical Information Service 5285 Port Royal Road Springfield, VA 22161 To expedite service call the NTIS Order Desk (703) 487-4650

This publication may also be purchased from:

Superintendent of Documents US Government Printing Office Washington, D.C. 20402 (Stock Number 041-015-00159-2)



The World Factbook

Nineteen Hundred and Eighty-Five

The World Factbook is produced annually by the Directorate of Intelligence of the Central Intelligence Agency. The data are provided by various components of the Central Intelligence Agency, the Defense Intelligence Agency, the Bureau of the Census, and the US Department of State. In general, information available as of 1 January 1985 was used in the preparation of this edition, with the following exceptions:

- Population figures are projected estimates for 1 July 1985; the average annual growth rates listed are projected estimates for the period mid-1984 to mid-1985.
- Military manpower estimates are as of 1 January 1985, except the numbers of males reaching military age, which are projected averages for the five-year period 1985-89.
- Major political developments through 22 April 1985 have been included.

Comments and queries are welcome and may be addressed to:

Central Intelligence Agency Attn: Public Affairs Washington, D.C. 20505 (703) 351-2053

Publications are not available to the public from the Central Intelligence Agency. For information on how to obtain additional copies, see the inside of the front cover.

Supersedes the 1984 edition of *The World Factbook*.


CENTRAL CIRCULATION AND BOOKSTACKS

The person borrowing this material is responsible for its renewal or return before the Latest Date stamped below. You may be charged a minimum fee of \$75.00 for each non-returned or lost item.

Theft, mutilation, or defacement of library materials can be causes for student disciplinary action. All materials owned by the University of Illinois Library are the property of the State of Illinois and are protected by Article 16B of Illinois Criminal Law and Procedure.

TO RENEW, CALL (217) 333-8400. University of Illinois Library at Urbana-Champaign

When renewing by phone, write new due date below previous due date. L162



Contents

		Page
	Definitions, Abbreviations, and Explanatory Notes	ix
A	Abu Dhabi (see United Arab Emirates)	
	Afghanistan	1
	Ajman (see United Arab Emirates)	
	Albania	2
	Algeria	3
	Andorra	5
	Angola	6
	Anguilla (formerly St. Christopher-Nevis-Anguilla)	7
	Antigua and Barbuda	8
	Årgentina	9
	Australia	11
	Austria	13
	Azores (see Portugal)	
В	Bahamas, The	14
	Bahrain	16
	Balearic Islands (see Spain)	
	Bangladesh	17
	Barbados	18
	Belgian Congo (see Zaire)	
	Belgium	20
	Belize (formerly British Honduras)	21
	Benin (formerly Dahomey)	23
	Bermuda	24
	Bhutan	25
	Bioko (see Equatorial Guinea)	
	Bolivia	26
	Bophuthatswana (see South Africa)	
	Botswana	27
	Brazil	29
	British Honduras (see Belize)	
	British Solomon Islands (see Solomon Islands)	
	Brunei	30
	Bulgaria	32
	Burkina Faso (formerly Upper Volta)	33
	Burma	34
	Burundi	36
C	Cabinda (see Angola)	
	Cambodia (formerly Kampuchea)	37
	Cameroon	38
	Canada	40
	Canary Islands (see Spain)	
	Cape Verde	41

		Page
	Central African Republic	42
	Ceylon (see Sri Lanka)	
	Chad	44
	Chile	45
	China (Taiwan listed at end of table)	47
	Colombia	48
	Comoros	50
	Congo	51
	Cook Islands	52
	Costa Rica	53
	Cuba	55
	Cyprus	56
	Czechoslovakia	58
D	Dahomey (see Benin)	
	Denmark	59
	Djibouti (formerly French Territory of the Afars and Issas)	61
	Dominica	62
	Dominican Republic	63
	Dubai (see United Arab Emirates)	
E	Ecuador	64
	Egypt	66
	Ellice Islands (see Tuvalu)	
	El Salvador	67
	Equatorial Guinea	69
	Ethiopia	70
F	Falkland Islands (Islas Malvinas)	72
	Faroe Islands	73
	Fernando Po (see Equatorial Guinea)	
	Fiji	74
	Finland	75
	France	77
	French Guiana	78
	French Polynesia	80
	French Territory of the Afars and Issas (see Djibouti)	
	Fujayrah, al (see United Arab Emirates)	
G	Gabon	81
	Gambia, The	82
	Gaza Strip (see West Bank and Gaza Strip, listed at end of table)	
	German Democratic Republic	83
	Germany, Federal Republic of	85
	Ghana	87
	Gibraltar	88
	Gilbert Islands (see Kiribati)	

			Page
		Greece	89
		Greenland	91
		Grenada	92
		Guadeloupe	93
		Guatemala	94
		Guinea	96
		Guinea-Bissau (formerly Portuguese Guinea)	97
		Guyana	99
	Н	Haiti	100
		Honduras	101
		Hong Kong	103
		Hungary	104
	I	Iceland	106
		India	107
		Indonesia	109
		Iran	110
		Iraq	112
		Ireland	113
		Israel (West Bank and Gaza Strip listed at end of table)	114
		Italy	116
		Ivory Coast	118
	J	Jamaica	119
		Japan	121
		Jordan (West Bank and Gaza Strip listed at end of table)	122
	K	Kampuchea (see Cambodia)	
	K	Kenya	124
		Kiribati (formerly Gilbert Islands)	125
		Korea, North	126
T		Korea, South	127
		Kuwait	129
	L	Laos	130
	~	Lebanon	132
		Lesotho	133
		Liberia	135
		Libya	136
		Liechtenstein	137
		Luxembourg	139
	M	Macau	140
	141	Madagascar	141
		Madeira Islands (see Portugal)	171
		Malagasy Republic (see Madagascar)	
		Malawi	143
		Malaysia	144
		ivialaysia	144

		rage
	Maldives	147
	Mali	148
	Malta	149
(X)	Martinique	150
	Mauritania	152
	Mauritius	153
	Mexico	154
	Monaco	156
	Mongolia	157
	Morocco	158
	Mozambique	160
N	Namibia (South-West Africa)	161
	Nauru	162
	Nepal	163
	Netherlands	165
	Netherlands Antilles	166
	New Caledonia	168
	New Hebrides (see Vanuatu)	
	New Zealand	169
	Nicaragua	170
	Niger	172
	Nigeria	173
	Northern Rhodesia (see Zambia)	
	Norway	175
0	Oman	176
P	Pakistan	178
	Panama	179
	Papua New Guinea	181
	Paraguay	182
	Pemba (see Tanzania)	
	Peru	184
	Philippines	185
	Poland	186
	Portugal	188
	Portuguese Guinea (see Guinea-Bissau)	
	Portuguese Timor (see Indonesia)	
Q	Qatar	189
R	Ra's al-Khaymah (see United Arab Emirates)	
	Reunion	190
	Rhodesia (see Zimbabwe)	
	Rio Muni (see Equatorial Guinea)	
	Romania	192
	Rwanda	193

Page

C	Ch. Christopher and N. of Mary 1, Ch.	Page
S	St. Christopher and Nevis (formerly St. Christopher-Nevis-Anguilla)	194
	St. Lucia	195
	St. Vincent and the Grenadines	196
	San Marino	197
	Sao Tome and Principe	199
	Saudi Arabia	200
	Senegal	201
	Seychelles	202
	Sharjah (see United Arab Emirates)	CASS
	Sierra Leone	204
	Singapore	205
	Solomon Islands (formerly British Solomon Islands)	206
	Somalia	207
	South Africa	209
	Southern Rhodesia (see Zimbabwe)	
	South-West Africa (see Namibia)	
	Soviet Union	210
	Spain	212
	Spanish Sahara (see Western Sahara)	
	Sri Lanka (formerly Ceylon)	214
	Sudan	216
	Suriname	217
	Swaziland	218
	Sweden	220
	Switzerland	221
	Syria	223
T	Tanganyika (see Tanzania)	
	Tanzania	224
	Tasmania (see Australia)	
	Thailand	226
	Togo	227
	Tonga	228
	Transkei (see South Africa)	
	Trinidad and Tobago	229
	Tunisia	231
	Turkey	232
	Turks and Caicos Islands	233
	Tuvalu (formerly Ellice Islands)	234
U	Uganda	235
-74	Umm al-Qaywayn (see United Arab Emirates)	100000
	United Arab Emirates (Abu Dhabi, Ajman, Dubai, al Fujayrah, Ra's al-Khaymah, Sharjah, Umm al-Qaywayn)	237
	United Arab Republic (see Egypt)	

		Page
	United Kingdom	238
	United States	240
	Upper Volta (see Burkina Faso)	
(*)	Uruguay	241
V	Vanuatu (formerly New Hebrides)	243
	Vatican City	244
	Venezuela	245
	Vietnam	246
W	Wallis and Futuna	247
	Walvis Bay (see South Africa)	
	Western Sahara (formerly Spanish Sahara)	248
	Western Samoa	249
Y	Yemen Arab Republic (North Yemen)	250
	Yemen, People's Democratic Republic of (South Yemen)	251
	Yugoslavia	252
Z	Zaire	254
	Zambia (formerly Northern Rhodesia)	255
	Zanzibar (see Tanzanīā)	
	Zimbabwe (formerly Southern Rhodesia)	257
	Taiwan (China listed alphabetically)	258
	West Bank and Gaza Strip	260
	Appendixes	
	A. The United Nations System	262
	B. Selected UN Organizations	263
	C. Selected International Organizations	264
	D. Country Membership in Selected Organizations	266
	E. Conversion Table	274
	Maps	
	I. The World (Guide to Regional Maps II-XIII)	
	II. North America	
	III. Central America and the Caribbean	
	IV. South America	
	V. Europe	
	VI. Middle East	
	VII. Africa	
	VIII. Soviet Union, East and South Asia	
	IX. Southeast Asia	
	X. Oceania	
	XI. Arctic Region	
	XII. Antarctic Region	
	XIII. Standard Time Zones of the World	

Definitions, Abbreviations, and Explanatory Notes

Fiscal Year: The abbreviation FY stands for fiscal year; all years are calendar years unless otherwise indicated.

GDP and GNP: GDP is the total market value of all goods and services produced within the domestic borders of a country over a particular time period, normally a year. GNP equals GDP plus the income accruing to domestic residents arising from investment abroad less income earned in the domestic market accruing to foreigners abroad.

Imports, Exports, and Aid: Standard abbreviations used in individual entries throughout this factbook are c.i.f. (cost, insurance, and freight), f.o.b. (free on board), ODA (official development assistance), and OOF (other official flows).


Land Utilization: Most of the land utilization percentages are rough estimates. Figures for "arable" land in some cases reflect the area under cultivation rather than the total cultivable area.

Maritime Zones: Fishing and economic zones claimed by coastal states are included only when they differ from territorial sea limits. Maritime claims do not necessarily represent the position of the United States Government.

Money: All money figures are in contemporaneous US dollars unless otherwise indicated.

Oil Terms: Barrel (bbl) and barrels per day (b/d) are used to express volume of crude oil and refined products; a barrel equals 42.00 gallons, 158.99 liters, 5.61 cubic feet, or 0.16 cubic meters.

Note: Some of the countries and governments included in this publication are not fully independent, and others are not officially recognized by the United States Government.





Land

647,497 km²; about the size of Texas; 75% desert, waste, or urban; 22% arable (12% cultivated, 10% pasture); 3% forest

Land boundaries: 5,510 km

People

Population: 14,792,000 (July 1985), average annual growth rate 1.7%; these estimates include an adjustment for emigration to Pakistan during recent years, but they do not take into account other demographic consequences of the Soviet intervention in Afghanistan

Nationality: noun—Afghan(s); adjective—Afghan

Ethnic divisions: 50% Pashtun, 25% Tajik, 9% Uzbek, 9% Hazara; minor ethnic groups include Chahar Aimaks, Turkmen, Baluchi, and others

Religion: 74% Sunni Muslim, 25% Shi'a Muslim, 1% other

Language: 50% Pashtu, 35% Afghan Persian (Dari), 11% Turkic languages (primarily Uzbek and Turkmen), 10% thirty minor languages (primarily Baluchi and Pashai); much bilingualism

Literacy: 12%

Labor force: 4.98 million (1980 est.); 67.8% agriculture and animal husbandry, 10.2% industry, 6.3% construction, 5.0% commerce, 7.7% services and other; current figures unavailable because of fighting (1984)

Organized labor: government-controlled unions are being established

Government

Official name: Democratic Republic of Afghanistan

Type: Communist regime backed by multidivisional Soviet force

Capital: Kabul

Political subdivisions: 29 provinces with centrally appointed governors

Legal system: not established; legal education at Kabul University; has not accepted compulsory ICJ jurisdiction

Branches: Revolutionary Council acts as legislature and final court of appeal; President of Council acts as chief of state; Cabinet and judiciary responsible to Council; Presidium chosen by Council has full authority when Council not in session; Loya Jirga (Grand National Assembly) supposed to convene eventually and approve permanent constitution

Government leaders: BABRAK Karmal, President of the Revolutionary Council and head of the People's Democratic Party of Afghanistan (since December 1979); Soltan Ali KESHTMAND, Prime Minister (since June 1981)

Suffrage: universal from age 18

Political parties and leaders: the People's Democratic Party of Afghanistan (PDPA) is the sole legal political party; has two factions; the Parchami faction has been in power since December 1979; members of the deposed Khalqi faction continue to hold some important posts; the Sholaye-Jaweid is a much smaller pro-Beijing group

Communists: the PDPA claims 120,000 members

Other political or pressure groups: the military and other branches of internal security are being rebuilt by the Soviets; insurgency continues throughout the country; widespread opposition on religious grounds; widespread anti-Soviet sentiment

Member of: ADB, Colombo Plan, FAO, G77, IAEA, IBRD, ICAO, IDA, IDB—Islamic Development Bank, IFAD, IFC, ILO, IMF, INTELSAT, ITU, NAM, UN, UNESCO, UPU, WFTU, WHO, WMO, WTO, WSG; suspended from OIC in January 1980

Economy

GNP: \$2.8 billion (FY79), \$163 per capita (1984); real growth rate 2.5% (1975-79); current figures not available (1984)

Agriculture: subsistence farming and animal husbandry; main crops—wheat, fruits, nuts, karakul pelts, wool, mutton

Major industries: small-scale production of textiles, soap, furniture, shoes, fertilizer, and cement for domestic use; handwoven carpets for export

Electric power: 465,000 kW capacity (1984); 1.3 billion kWh produced (1984), 96 kWh per capita

Exports: \$680 million (f.o.b., 1984); mostly fruits and nuts, natural gas, and carpets

Imports: \$940 million (c.i.f., 1984); mostly food supplies and petroleum products

Major trade partners: exports—mostly USSR and other Eastern bloc countries; imports—mostly USSR and other Eastern bloc countries

Budget: current expenditure Af22.7 billion, capital expenditure Af10.9 billion for FY82 (est.)

Monetary conversion rate: 50.6 afghanis=US\$1 (official, February 1984)

Fiscal year: 21 March-20 March

Afghanistan (continued)

Albania

Communications

Railroads: 9.6 km (single track) 1.524-meter gauge, spur of Soviet line from Kushka (USSR) to Towraghondi and from Termez (USSR) to Kheyrabad Transhipment Point (15 km) on south bank Amu Darya (government owned)

Highways: 18,752 km total (1978); 2,846 km hard surface, 14,035 km gravel and improved earth and unimproved earth and tracks

Inland waterways: total navigability 1,200 km; chiefly Amu Darya, which handles steamers up to about 500 metric tons

Pipelines: natural gas, 180 km; crude oil, 68 km

Ports: 3 minor river ports; largest Sher Khan

Civil air: 6 major transport aircraft

Airfields: 41 total, 35 usable; 12 with permanent-surface runways; 8 with runways 2,440-3,659 m, 17 with runways 1,220-2,439 m

Telecommunications: limited telephone, telegraph, and radiobroadcast services; television introduced in 1980; telephones 31,200 (0.2 per 100 popl.); 5 AM and no FM stations, 1 TV station, 1 earth satellite station

Defense Forces

Branches: Armed Forces, Air and Defense Forces, border guard forces, Defense of the Revolution Force, National Police Force, Government Information Service, People's Militia

Military manpower: males 15-49, about 3,507,000; 1,947,000 fit for military service; about 143,000 reach military age (22) annually

Supply: dependent on foreign sources, almost exclusively the USSR

Military budget: for fiscal year ending 20 March 1984, \$210 million, about 63% of central government budget



Land

28,748 km²; slightly larger than Maryland; 43% forest and wood; 21% arable; 19% meadows and pasture; 5% permanent crop; 5% inland water; 7% other

Land boundaries: 716 km

Water

Limits of territorial waters (claimed): 15 nm

Coastline: 418 km (including Sazan Island)

People

Population: 2,968,000 (July 1985), average annual growth rate 2.2%

Nationality: noun—Albanian(s); adjective—Albanian

Ethnic divisions: 96% Albanian; remaining 4% are Greeks, Vlachs, Gypsies, and Bulgarians

Religion: Albania claims to be the world's first atheist state; prewar est. 70% Muslim, 20% Albanian Orthodox, 10% Roman Catholic; observances prohibited

Language: Albanian (Tosk is official dialect), Greek

Literacy: 75%

Labor force: 584,000 (1978); about 22% agriculture, 40% industry and commerce, 38% other (1978)

Government

Official name: People's Socialist Republic of Albania

Tupe: Communist state

Capital: Tiranë

Political subdivisions: 26 rrethet (districts)

Legal system: based on constitution adopted in 1976; judicial review of legislative acts only in the Presidium of the People's Assembly, which is not a true court; legal education at University of Tiranë; has not accepted compulsory ICJ jurisdiction

National holiday: Liberation Day, 29 November

Branches: legislature (People's Assembly), Council of Ministers, judiciary

Government leaders: Ramiz ALIA, Chairman, Presidium of the People's Assembly (chief of state; since November 1982); Adil ÇARÇANI, Chairman, Council of Ministers (Premier; since November 1982)

Suffrage: universal and compulsory over age 18

Elections: national elections held every four years; last elections 12 November 1982; 100% of electorate voted (with one dissenting vote)

Political parties and leaders: Albanian Workers Party only; First Secretary, Ramiz Alia (since April 1985)

Communists: 122,600 party members (November 1981); 4.5% of population

Member of: CEMA, FAO, IAEA, IPU, ITU, UN, UNESCO, UPU, WFTU, WHO, WMO; has not participated in CEMA since rift with USSR in 1961; officially withdrew from Warsaw Pact 13 September 1968

Economy

GNP: \$2.15 billion (1979); \$820 per capita (1981)

Algeria

Agriculture: food deficit area; main crops—corn, wheat, potatoes, tobacco, sugar beets, cotton

Major industries: agricultural products and processing, textiles and clothing, lumber, and extractive industries (chrome and oil)

Shortages: spare parts, machinery and equipment, wheat

Electric power: 1,390,000 kW capacity (1984); 4.635 billion kWh produced (1984), 1,600 kWh per capita

Exports: \$151 million (1978); asphalt, bitumen, and petroleum products; metals and metallic ores; agricultural products, including vegetables, fruits, and tobacco

Imports: \$137 million from OECD countries (1982); machinery, machine tools, iron and steel products, textiles, chemicals, pharmaceuticals

Major trade partners: exports—Yugoslavia, Czechoslovakia, Romania, Italy, Poland, Austria; imports—Yugoslavia, Czechoslovakia, FRG, Poland, Italy, Greece

Budget: (1982 prov.) revenue \$1.30 billion, expenditure \$1.29 billion; state investment \$677.3 billion (1984 planned)

Monetary conversion rate: 7.1328 leks=US\$1 (February 1984)

Fiscal year: same as calendar year; economic data reported for calendar year

Communications

Railroads: 228 km 1.435-meter standard gauge, single track, government owned (1980 est.); claims over 400 km (1983)

Highways: 4,989 km total; 1,287 km paved, 1,609 km crushed stone and/or gravel, 2,093 km improved or unimproved earth (1975)

Inland waterways: 43 km plus Albanian sections of Lake Shkoder, Lake Ohrid, and Lake Prespa (1979)

Pipelines: crude oil, 117 km; refined products, 65 km; natural gas, 64 km

Freight carried: rail—2.8 million metric tons, 180 million metric ton/km (1971); highways 39 million metric tons, 900 million metric ton/km (1971)

Ports: 1 major (Durres), 3 minor (1979)

Civil air: no civil airline

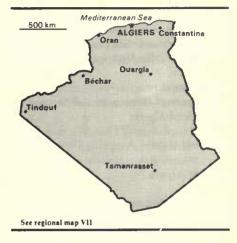
Defense Forces

Branches: Albanian People's Army, Frontier Troops, Interior Troops, Albanian Coastal Defense Command, Air and Air Defense Force

Military manpower: males 15-49, 786,000; 669,000 fit for military service; 32,000 reach military age (19) annually

Ships: 4 submarines, 2 mine warfare ships, 54 coastal patrol-river/roadstead craft, 6 mine warfare craft, 2 underway replenishment ships, 1 other auxiliary

Military budget: announced for fiscal year ending 31 December 1984, 1 billion leks; 11% of total budget



Land

2,381,471 km²; more than three times the size of Texas; 80% desert, waste, or urban; 16% pasture and meadows; 3% cultivated; 1% forest

Land boundaries: 6,260 km

Water

Limits of territorial waters (claimed): 12 nm

Coastline: 1,183 km

People

Population: 22,025,000 (July 1985), average annual growth rate 3.1%

Nationality: noun—Algerian(s); adjective—Algerian

Ethnic divisions: 99% Arab-Berbers, less than 1% Europeans

Religion: 99% Sunni Muslim (state religion); 1% Christian and Jewish

Language: Arabic (official), French, Berber dialects

Literacy: 46%

Labor force: 3.7 million (1984); 40% industry and commerce, 30% agriculture, 17% government, 10% services; at least 11% of urban labor unemployed

Algeria (continued)

Organized labor: 16-19% of labor force claimed; General Union of Algerian Workers (UGTA) is the only labor organization and is subordinate to the National Liberation Front

Government

Official name: Democratic and Popular Republic of Algeria

Type: republic

Capital: Algiers

Political subdivisions: 48 wilayas (departments or provinces); 160 dairat (administrative districts); 691 communes

Legal system: based on French and Islamic law, with socialist principles; new constitution adopted by referendum November 1976; judicial review of legislative acts in ad hoc Constitutional Council composed of various public officials, including several Supreme Court justices; Supreme Court divided into four chambers; legal education at Universities of Algiers, Oran, and Constantine; has not accepted compulsory ICJ jurisdiction

National holiday: Revolution Day, 1 November

Branches: executive; unicameral legislature (National People's Assembly); judiciary

Government leaders: Col. Chadli BENDJEDID, President (since February 1979); Abdelhanio BRAHIM, Prime Minister (since January 1984)

Suffrage: universal over age 19

Elections (latest): presidential 12 January 1984; departmental assemblies 2 June 1974; local assemblies 30 March 1975; legislative 5 March 1982

Political parties and leaders: National Liberation Front (FLN), secretary General Chadli Bendjedid

Communists: 400 (est.); Communist Party illegal (banned 1962)

Member of: AfDB, AIOEC, Arab League, ASSIMER, FAO, G-77, GATT (de facto), IAEA, IBRD, ICAO, IDA, IDB—Islamic Development Bank, IFAD, ILO, IMF, IMO, INTELSAT, International Lead and Zinc Study Group, INTERPOL, IOOC, ITU, NAM, OAPEC, OAU, OIC, OPEC, UN, UNESCO, UPU, WHO, WIPO, WMO

Economy

GDP: \$51.9 billion (1984 est.), \$2,430 per capita; 4.0% real growth in 1984

Agriculture: main crops—wheat, barley, oats, grapes, olives, citrus fruits, dates, vegetables, sheep, cattle, industrial crops

Major industries: petroleum, light industries, natural gas, mining, petrochemical, electrical, automotive plants (under construction), and food processing

Crude steel: 842,000 metric tons produced (1982)

Electric power: 3,113,000 kW capacity (1984); 12.546 billion kWh produced (1984), 587 kWh per capita

Exports: \$12.6 billion (f.o.b., 1984); major items—petroleum and gas 98.0%; US 39.0%, France 23.0% (1984)

Imports: \$10.0 billion (f.o.b., 1984); major items—capital goods 35.0%, semifinished goods 25.0%, foodstuffs 18.0%; France 25.7%, US 6.0%

Major trade partners: US, FRG, France, Italy, Belgium, Netherlands, Canada

Budget: \$20 billion revenue, \$20 billion expenditure (1984)

Monetary conversion rate: 5.01 Algerian dinars=US\$1 (August 1984)

Fiscal year: calendar year

Communications

Railroads: 3,908 km total; 2,659 km standard gauge (1.435 m), 1,129 km 1.055-meter gauge, 120 km 1.000-meter gauge; 302 km electrified; 193 km double track

Highways: 78,410 km total; 45,070 km concrete or bituminous, 33,340 km gravel, crushed stone, unimproved earth

Pipelines: crude oil, 6,612 km; refined products, 298 km; natural gas, 2,948 km

Ports: 6 major, 6 secondary, 10 minor

Civil air: 30 major transport aircraft

Atrfields: 161 total, 153 usable; 55 with permanent-surface runways; 28 with runways 2,440-3,659 m; 72 with runways 1,220-2,439 m

Defense Forces

Branches: Armed Forces, Army, Navy, Air Force, National Gendarmerie

Military manpower: males 15-49, 4,722,000; 2,919,000 fit for military service; 239,000 reach military age (19) annually

Andorra



Land

466 km2; half the size of New York City

Land boundaries: 105 km

People

Population: 47,000 (July 1985), average annual growth rate 5.4%

Nationality: noun—Andorran(s); adjective—Andorran

Ethnic divisions: Catalan stock; 61% Spanish, 30% Andorran, 6% French, 3% other

Religion: virtually all Roman Catholic

Language: Catalan (official); many also speak some French and Castilian

Literacy: 100%

Labor force: unorganized (unions prohibited); largely shepherds and farmers

Government

Official name: Principality of Andorra

Type: unique co-principality under formal sovereignty of President of France and Spanish Bishop of Seo de Urgel, who are represented locally by officials called verguers

Capital: Andorra la Vella

Political subdivisions: 7 districts

Legal system: based on French and Spanish civil codes; Plan of Reform adopted 1866 serves as constitution; no judicial review of legislative acts; has not accepted compulsory ICJ jurisdiction

Branches: legislative (General Council of the Valleys) consisting of 28 members; executive—syndic (manager) and a deputy subsyndic chosen by General Council; judiciary chosen by Co-princes who appoint two civil judges, a judge of appeals, and two batlles (court prosecutors); final appeal to the Supreme Court of Andorra at Perpignan, France, or to the Ecclesiastical Court of the Bishop of Seo de Urgel, Spain

Government leaders: head of state— François MITTERRAND (President of France; since 1981) and Juan Marti ALANIS (Bishop of Seo de Urgel, Spain; since 1971), Co-Princes; Syndic—Francesc CERQUEDA Pasquet (since 1982); Subsyndic—Josep Maria MAS Pons (since 1982); head of government—Oscar RIBAS Reig (Chief Executive; since 1982)

Suffrage: those of 21 or over who are third generation Andorrans vote for General Council members

Elections: General Council chosen every four years; last election December 1981

Political parties and leaders: political parties not yet legally recognized; traditionally no political parties but only partisans for particular independent candidates for the General Council, on the basis of competence, personality, and orientation toward Spain or France; various small pressure groups developed in 1972; first formal political party Andorran Democratic Association—formed in 1976, reorganized in 1979 as Andorran Democratic Party

Communists: negligible

Member of: UNESCO

Economy

Agriculture: sheep raising; small quantities of tobacco, rye, wheat, barley, oats, and some vegetables (less than 4% of land is arable)

Major industries: tourism (particularly skiing), sheep, timber, tobacco, and smuggling

Electric power: 35,000 kW capacity (1984); 140 million kWh produced (1984), 3,121 kWh per capita; power is mainly exported to Spain and France

Major trade partners: Spain, France

Monetary conversion rate: 9.375 French francs=US\$1 (October 1984); 169.96 Spanish pesetas=US\$1 (October 1984)

Communications

Railroads: none

Highways: about 96 km

Civil air: no major transport aircraft

Airfields: none

Telecommunications: international landline circuits to Spain and France; 1 AM station, 1 FM station, 1 TV station; about 12,800 telephones (43.5 per 100 popl.); about 7,000 radio receivers (1982)

Defense Forces

Andorra has no defense forces; Spain and France are responsible for protection as needed



Land

1,246,700 km²; larger than California and Texas combined; 44% forest; 22% meadow and pasture; 1% cultivated; 33% other (including fallow)

Land boundaries: 5.070 km

Water

Limits of territorial waters (claimed): 20 nm (fishing 200 nm)

Coastline: 1,600 km

People

Population: 7,953,000, including Cabinda (July 1985), average annual growth rate 2.7%; Cabinda, 129,000 (July 1985), average annual growth rate 3.2%

Nationality: noun—Angolan(s); adjective—Angolan

Ethnic divisions: 38% Ovimbundu, 23% Kimbundu, 13% Bakongo, 2% Mestiço, 1% European

Religion: 68% Roman Catholic, 20% Protestant, about 10% indigenous beliefs

Language: Portuguese (official); various Bantu dialects '

Literacy: 20%

Labor force: 1,865,000 economically active (mid-1980 est.); 60% agriculture, 15% industry

Organized labor: approx. 450,695 (1980)

Government

Official name: People's Republic of Angola

Type: people's republic

Capital: Luanda

Political subdivisions: 18 provinces including the coastal exclave of Cabinda

Legal system: formerly based on Portuguese civil law system and customary law; being modified along "socialist" model

National holiday: Independence Day, 11 November

Branches: the official party is the supreme political institution; legislative—National People's Assembly

Government leader: José Eduardo dos SANTOS, President (since September 1979)

Suffrage: to be determined

Elections: none held to date

Political parties and leaders: Popular Movement for the Liberation of Angola-Labor Party (MPLA-Labor Party), led by dos Santos, only legal party; National Union for the Total Independence of Angola (UNITA), defeated in civil war, carrying out insurgencies

Member of: AfDB, FAO, G-77, GATT (de facto), ICAO, IFAD, ILO, IMO, INTELSAT, ITU, NAM, OAU, SADCC, UN, UNESCO, UNICEF, UPU, WFTU, WHO, WMO

Economy

GDP: \$4.2 billion (1981 est.), \$550 per capita, 0.1% real growth (1981)

Agriculture: cash crops—coffee, sisal, corn, cotton, sugar, manioc, and tobacco; food crops—cassava, corn, vegetables, plantains, bananas, and other local foodstuffs; largely self-sufficient in food

Fishing: catch 112,000 metric tons (1982)

Major industries: mining (oil, diamonds), fish processing, brewing, tobacco, sugar processing, textiles, cement, food processing plants, building construction

Electric power: 630,000 kW capacity (1984); 1.650 billion kWh produced (1984), 212 kWh per capita

Exports: est. \$1.6 billion (f.o.b., 1983); oil, coffee, diamonds, sisal, fish and fish products, iron ore, timber, corn, and cotton

Imports: est. \$1.5 billion (f.o.b., 1983); capital equipment (machinery and electrical equipment), wines, bulk iron and ironwork, steel and metals, vehicles and spare parts, textiles and clothing, medicines; military deliveries partially offset drop in imports in 1975-77

Major trade partners: Cuba, USSR, Portugal, and US

Budget: (1981) est. reserve \$2.0 billion; est. total expenditures \$3.5 billion

Monetary conversion rate: 30.214 kwanza=US\$1 (December 1984)

Fiscal year: calendar year

Communications

Railroads: $3,189~\rm km$ total; $2,879~\rm km$ 1.067- meter gauge, $310~\rm km$ 0.600-meter gauge

Highways: 73,828 km total; 8,577 km bituminous-surface treatment, 29,350 km crushed stone, gravel, or improved earth, remainder unimproved earth

Inland waterways: 1,165 km navigable

Ports: 3 major (Luanda, Lobito, Namibe), 5 minor

Pipelines: crude oil, 179 km

Civil air: 22 major transport aircraft

Airfields: 354 total, 272 usable; 26 with permanent-surface runways; 1 with runways over 3,659 m, 11 with runways 2,440-3,659 m, 68 with runways 1,220-2,439 m

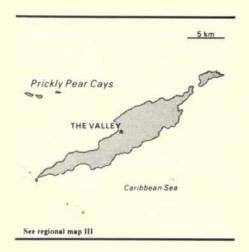
Anguilla

Telecommunications: fair system of wire, radio-relay and troposcatter routes; HF used extensively for military/Cuban links; 2 Atlantic Ocean satellite stations; 40,300 telephones (0.7 per 100 popl.); 16 AM, 13 FM, and 2 TV stations

Defense Forces

Branches: Army, Navy, Air Force/Air Defense; paramilitary forces—Peoples' Police Corps, Peoples' Defense Organization, Frontier Guard

Military manpower: males 15-49, 1,757,000; 885,000 fit for military service; 74,000 reach military age (20) annually



Land

Anguilla, 91 km²; about one-half the size of Washington, D.C.; Sombrero, 5 km²

People

Population: 7,000 (1982 est.)

Nationality: noun—Anguillan(s); adjective—Anguillan

Ethnic divisions: mainly of African Negro descent

Religion: Anglican and Methodist

Language: English (official)

Literacy: 80%

Labor force: 2,000 Anguillans living overseas send remittances home; high unemployment (40% in 1977)

Organized labor: none

Government

Official name: Anguilla

Type: British dependent territory

Capital: The Valley

Legal system: based on English common law; constitution came into effect on 1 April 1982 Branches: 11-member House of Assembly, seven-member Executive Council

Government leaders: Allistair BAILLE, Governor (since February 1984); Emile GUMBS, Chief Minister (since March 1984)

Suffrage: native born; resident before separation from St. Christopher-Nevis; 15 years residence for "belonger" status

Elections: general election, March 1984

Political parties and leaders: Anguilla National Alliance (ANA), Emile Gumbs; Anguillan People's Party (APP), Ronald Webster

Voting strength: ANA, 4 seats; APP, 2 seats; 1 independent

Communists: none

Member of: Commonwealth

Economy

GDP: unknown (January 1985)

Agriculture: pigeon peas, corn, sweet potatoes, sheep, goats, pigs, cattle, poultry

Fishing: inshore and reef fishing; catch unknown

Major industries: lobster exports, tourism, salt

Electric power: 1,500,000 kW capacity (1984); 2 million kWh produced (1984), 285 kWh per capita

Exports: lobsters

Budget: revenue, EC \$9,899,801 (1982); expenditure, EC \$10,759,868 (1982); grant-in-aid, EC \$1,081,000 (1982)

Monetary conversion rate: 2.70 East Caribbean dollars=\$US1 (February 1984)

Fiscal year: probably calendar

Anguilla (continued)

Communications

Railroads: none

Highways: approximately 60 km surfaced

Inland waterways: none

Ports: 1 major (Road Bay), 1 minor (Blowing

Point)

Civil air: no major transport aircraft

Airfield: 1 with permanent-surface runways of 1,100 m at Wallblake Airport

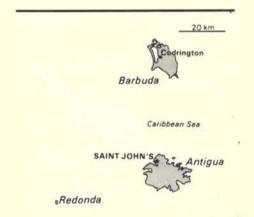
Telecommunications: modern internal telephone system (1,200 telephones est.); 1 radio broadcasting service

Defense Forces

Defense is responsibility of UK

Branches: Police

Antigua and Barbuda



Land

See regional map III

280 km²; less than two-thirds the size of New York City; 54% arable; 18% waste and built on; 14% forest; 9% unused but potentially productive; 5% pasture; the islands of Redonda (less than 2.6 km and uninhabited) and Barbuda (161 km) are dependencies

Water

Limits of territorial waters (claimed): 12 nm (200 nm economic zone)

Coastline: 153 km

People

Population: 80,000 (July 1985), average annual growth rate 0%

Nationality: noun—Antiguan(s); adjective—Antiguan

Ethnic divisions: almost entirely African Negro

Religion: Anglican (predominant), other Protestant sects, some Roman Catholic

Language: English

Literacy: about 88%

Organized labor: 18,000, 22-26% unemployment (1983 est.)

Government

Official name: Antigua and Barbuda

Type: independent state recognizing Elizabeth II as Chief of State

Capital: St. John's

Political subdivisions: 6 parishes, 2 dependencies (Barbuda, Redonda)

Legal system: based on English law; British Caribbean Court of Appeal has exclusive original jurisdiction and an appellate jurisdiction, consists of Chief Justice and five justices

Branches: bicameral legislative, 17-member popularly elected House of Representatives and 17-member Senate; executive, Prime Minister and Cabinet

Government leaders: Vere Cornwall BIRD, Sr., Prime Minister (since 1976); Lester BIRD, Deputy Prime Minister (since 1976); Sir Wilfred Ebenezer JACOBS, Governor General (since 1967)

Suffrage: universal suffrage age 18 and over

Elections: every five years; last general election 17 April 1984

Political parties and leaders: Antigua Labor Party (ALP), Vere C. Bird, Sr., Lester Bird; United People's Movement (UPM), George Herbert Walter; Progressive Labor Movement (PLM), Robert Hall

Voting strength: (1984 election) House of Representatives—ALP, 16 seats; independent, 1 seat

Communists: negligible

Other political or pressure groups: Antigua Caribbean Liberation Movement (ACLM), a small leftist nationalist group led by Leonard "Tim" Hector

Member of: CARICOM, Commonwealth, G-77, ICAO, ILO, IMF, ISO, OAS, UN, UNESCO

Argentina

Economy

GDP: \$129.5 million (1982), \$1,682 per capita

Agriculture: main crop, cotton

Major industries: tourism, cotton production

Electric power: 43,000 kW capacity (1984); 61 million kWh produced (1984), 756 kWh per capita

Exports: \$34.5 million (1985); clothing, rum, lobsters

Imports: \$138.1 million (c.i.f., 1982); fuel, food, machinery

Major trade partners: 30% UK, 25% US, 18% Commonwealth Caribbean countries (1975)

Aid: economic—bilateral commitments, ODA and OOF (1970-80) from Western (non-US) countries, \$20 million; no military aid

Budget: (current) revenues, \$107.5 million (1983); expenditures, \$124.5 million (1983)

Monetary conversion rate: 2.70 East Caribbean (EC) dollars=US\$1 (February 1984)

Fiscal year: 1 April-30 March

Communications

Railroads: 64 km 0.760-meter narrow gauge, 13 km 0.610-meter gauge, employed almost exclusively for handling cane

Highways: 240 km main

Ports: 1 major (St. Johns), 1 minor

Civil air: 10 major transport aircraft

Airfields: 2 total, 1 usable; 1 with permanentsurface runways; 1 with runways 2,440-3.659 m Telecommunications: automatic telephone system; 6,700 telephones (9.2 per 100 popl.); tropospheric scatter links with Saba and Guadeloupe; 5 AM and 2 FM stations; 1 TV station; 1 coaxial submarine cable; about 19,000 radio and 16,000 television receivers (1982)

Defense Forces

Branches: Antigua and Barbuda Defense Force, Royal Antigua and Barbuda Police Force

Major ground units: Defense Force

Aircraft: none



Land

2,766,889 km²; four times the size of Texas; 57% agricultural (46% natural meadow, 11% crop, improved pasture, and fallow); 25% forest; 18% mountain, urban, or waste

Land boundaries: 9.414 km

Water

Limits of territorial waters (claimed): 200 nm (continental shelf, including sovereignty over superiacent waters)

Coastline: 4,989 km

People

Population: 30,708,000 (July 1985), average annual growth rate 1.6%

Nationality: noun—Argentine(s); adjective—Argentine

Ethnic divisions: approximately 85% white, 15% mestizo, Indian, or other nonwhite groups

Religion: 90% nominally Roman Catholic (less than 20% practicing), 2% Protestant, 2% Jewish, 6% other

Language: Spanish (official), English, Italian, German, French

Literacy: 94%

Argentina (continued)

Labor force: 11.2 million (1982 est.); 19% agriculture, 25% manufacturing, 20% services, 11% commerce, 6% transport and communications, 19% other; 6% estimated unemployment (1982 est.)

Organized labor: 25% of labor force (est.)

Covernment

Official name: Argentine Republic

Type: republic; changed from military to civilian government in December 1983

Capital: Buenos Aires

Political subdivisions: 22 provinces, I district (Federal Capital), and I territory

Legal system: mixture of US and West European legal systems; constitution adopted 1853 is in effect; legal education at University of Buenos Aires and other public and private universities; has not accepted compulsory ICJ jurisdiction

National holiday: Independence Day, 25 May

Branches: executive (President, Vice President, Cabinet); legislative (National Congress—Senate, Chamber of Deputies); national judiciary

Government leaders: Raúl ALFONSIN, President (since December 1983); Víctor MARTINEZ, Vice President (since December 1983)

Elections: general elections held 30 October 1983; next congressional elections scheduled for 1985

Political parties: operate under statute passed in 1983 that sets out criteria for participation in national elections; Radical Civic Union (UCR)—moderately left of center; Justicialist Party (JP)—Peronist umbrella political organization; Movement for Industrial Development (MID); Intransigent Party (PI); several provincial parties

Communists: some 70,000. members in various party organizations, including a small nucleus of activists

Other political or pressure groups: Peronist-dominated labor movement, General Economic Confederation (Peronist-leaning association of small businessmen), Argentine Industrial Union (manufacturers' association), Argentine Rural Society (large landowners' association), business organizations, students, the Catholic Church

Member of: FAO, G-77, GATT, IADB, IAEA, IBRD, ICAC, ICAO, IDA, IDB—
Inter-American Development Bank, IFAD, IFC, IHO, ILO, IMF, IMO, INTELSAT, INTERPOL, IOOC, ISO, ITU, IWC—International Whaling Commission, IWC—
International Wheat Council, LAIA, NAM, OAS, PAHO, SELA, UN, UNESCO, UPU, WFTU, WHO, WMŌ, WTO, WSG

Economy

GNP: \$58.2 billion (1982), \$1,995 per capita; 80% consumption, 14% investment; 6% net exports; real GDP growth rate 1983, 3.1%

Agriculture: main products—cereals, oilseed, livestock products; major world exporter of temperate zone foodstuffs

Fishing: catch 475,770 metric tons (1982); exports \$177.3 million (1983 est.)

Major industries: food processing (especially meat packing), motor vehicles, consumer durables, textiles, chemicals, printing, and metallurgy

Crude steel: 1.8 thousand metric tons produced (1984)

Electric power: 13,661,000 kW capacity (1984); 39.5 billion kWh produced (1984), 1,312 kWh per capita

Exports: \$7.8 billion (f.o.b., 1983); meat, corn, wheat, wool, hides, oilseed

Imports: \$4.5 billion (c.i.f., 1983); machinery, lubricating oils, iron and steel, intermediate industrial products

Major trade partners: (1983) exports—20% USSR, 9% Brazil, 9% Netherlands, 9% US, 6% Italy, 6% FRG, 5% Japan, 2% Spain; imports—22% US, 10% Brazil, 10% FRG, 6% Japan, 6% Italy, 2% Chile

Budget: (1983) general government revenues \$15.8 billion; expenditures \$22.2 billion at average annual exchange rate

Monetary conversion rate: 104.2 pesos argentinos=US\$1 (October 1984); Argentina redenominated its currency 1 June 1983; 10,000 pesos=1 peso argentino

Fiscal year: calendar year

Communications

Railroads: 35,476 km total; 3,086 km 1.435-meter standard gauge, 22,788 km 1.676-meter broad gauge, 13,461 km 1.000-meter gauge, 403 km 0.750-meter gauge; of total in country, 116 km are electrified

Highways: 208,100 km total, of which 47,550 km paved, 39,500 km gravel, 101,000 km improved earth, 20,300 km unimproved earth

Inland waterways: 11,000 km navigable

Pipelines: 4,090 km crude oil; 2,200 km refined products; 9,918 km natural gas

Ports: 7 major, 30 minor

Civil air: 54 major transport aircraft

Airfields: 1,840 total, 1,694 usable; 125 with permanent-surface runways; 1 with runways over 3,695 m, 30 with runways 2,440-3,659 m, 324 with runways 1,220-2,439 m

Telecommunications: extensive modern system; telephone network has 3.23 million sets (10.3 per 100 popl.), radio relay widely used; 2 satellite stations with 3 Atlantic Ocean antennas; 154 AM, 45 FM, and 191 TV stations; 30 station network domestic satellite

Australia

Defense Forces

Branches: Argentine Army, Navy of the Argentine Republic, Argentine Air Force, National Gendarmerie, Argentine Naval Prefecture, National Aeronautical Police

Military manpower: males 15-49, 7,601,000; 6,168,000 fit for military service; 251,000 reach military age (20) annually

Military budget: proposed defense budget for fiscal year ending 31 December 1985, \$2.0 billion; 12.9% of central government budget



Land

7,686,848 km²; almost as large as the continential US; 58% pasture; 6% arable; 2% forest: 34% other

Water

Limits of territorial waters (claimed): 3 nm (fishing 200 nm; prawn and crayfish on continental shelf)

Coastline: about 25,760 km

People

Population: 15,658,000 (July 1985), average annual growth rate 1.3%

Nationality: noun—Australian(s); adjective—Australian

Ethnic divisions: 99% Caucasian, 1% Asian and aborigine

Religion: 27.7% Anglican, 25.7% Roman Catholic, 25.2% other Protestant

Language: English, native languages

Literacy: 98.5%

Labor force: 7.2 million (November 1984); 8.7% unemployment (December 1984)

Organized labor: 57% of total employees (December 1982)

Government

Official name: Commonwealth of Australia

Type: federal parliamentary state recognizing Elizabeth II as sovereign or head of state

Capital: Canberra

Political subdivisions: 6 states and 2 territories—Australian Capital Territory (Canberra) and Northern Territory

Legal system: based on English common law; constitution adopted 1900; High Court has jurisdiction over cases involving interpretation of the constitution; accepts compulsory ICJ jurisdiction, with reservations

National holiday: Australia Day, 26 January

Branches: bicameral legislature (Federal Parliament—Senate and House of Representatives); Prime Minister and Cabinet responsible to House; independent judiciary

Government leaders: Sir Ninian STEPHEN, Governor General (since July 1982); Robert HAWKE, Prime Minister (since March 1983)

Suffrage: universal and compulsory over age 18

Elections: held at three-year intervals or sooner if Parliament is dissolved by Prime Minister; last election 1 December 1984

Political parties and leaders: government— Australian Labor Party (Robert Hawke); opposition—Liberal Party (Andrew Peacock), National Party (Ian Sinclair), Australian Democratic Party (Donald L. Chipp), Nuclear Disarmament Party (Michael Denborough)

Voting strength: (1984 parliamentary election) House of Representatives—Labor Party 82 seats, Liberal-National coalition 66 seats; Senate—Labor Party 34 seats, Liberal-Country coalition 33 seats, Australian Democratic Party 7 seats, Nuclear Disarmament Party I seat, independents 1 seat

Communists: 4,000 members (est.)

Australia (continued)

Other political or pressure groups: Australian Democratic Labor Party (anti-Communist Labor Party splinter group)

Member of: ADB, AIOEC, ANZUS, CIPEC (associate), Colombo Plan, Commonwealth, DAC, ELDO, ESCAP, FAO, GATT, IAEA, IATP, IBA, IBRD, ICAC, ICAO, ICO, IDA, IEA, IFAD, IFC, IHO, ILO, International Lead and Zinc Study Group, IMF, IMO, INTELSAT, INTERPOL, IOOC, IPU, IRC, ISO, ITC, ITU, IWC—International Whaling Commission, IWC—International Wheat Council, OECD, UN, UNESCO, UPU, WHO, WIPO, WMO, WSG

Economy

GDP: \$144.1 billion (1983), \$9,440 per capita; 62% private consumption, 17.5% government expenditure, 21% investment; 2.2% real average annual growth (1976-82)

Agriculture: large areas devoted to grazing; 60% of area used for crops is planted in wheat; major products—wool, livestock, wheat, fruits, sugarcane; self-sufficient in food

Major industries: mining, industrial and transportation equipment, food processing, chemicals

 $\label{eq:crudesteel} Crude\,steel; 5.6\,million\,metric\,tons\,produced\,\,(1983)$

Electric power: 28,950,000 kW capacity (1984); 107.4 billion kWh produced (1984), 6,950 kWh per capita

Exports: \$20.7 billion (f.o.b., 1983); principal products—coal, wool, wheat, iron ore, beef

Imports: \$19.4 billion (f.o.b., 1983); principal products—manufactured raw materials, capital equipment, consumer goods

Major trade partners: (1982-83) exports—26% Japan, 12% US, 6% New Zealand, 4% North Korea, 4% Singapore, 3% USSR; imports—21% US, 21% Japan, 6% UK, 6% FRG, 4% New Zealand

Aid: donor—ODA and OOF economic aid commitments (1970-82), \$5.7 billion

Budget: (FY83-84) expenditures, A\$56.7 billion; receipts, A\$48.3 billion; deficit, A\$8.4 billion

Monetary conversion rate: 1.23 Australian dollar=US\$1 (1 January 1985)

Fiscal year: 1 July-30 June

Communications

Railroads: 42,855 km total (1980); 9,689 km 1.600-meter gauge, 15,783 km 1.435-meter standard gauge, 17,383 km 1.067-meter gauge; 900 km electrified (June 1979); government owned (except for a few hundred kilometers of privately owned track)

Highways: 837,872 km total (1980); 243,750 km paved, 228,396 km gravel, crushed stone, or stabilized soil surface, 365,726 km unimproved earth

Inland waterways: 8,368 km; mainly by small, shallow-draft craft

Pipelines: crude oil, 2,400 km; refined products, 500 km; natural gas, 5,600 km

Ports: 12 major, numerous minor

Civil air: around 150 major transport aircraft

Airfields: 1,067 total, 1,023 usable; 220 with permanent-surface runways, 2 with runways over 3,659 m; 18 with runways 2,440-3,659 m, 502 with runways 1,220-2,439 m

Telecommunications: very good international and domestic service; 7.4 million telephones (52 per 100 popl.); 223 AM, 5 FM, and 111 TV stations; 3 earth satellite stations; submarine cables to New Zealand, Papua New Guinea, Singapore, Malaysia, Hong Kong, and Guam

Defense Forces

Branches: Royal Australian Air Force, Royal Australian Navy, Australian Army Military manpower: males 15-49, 4,158,000; 3,542,000 fit for military service; 139,000 reach military age (17) annually

Military budget: for fiscal year ending 30 June 1985, \$5.3 billion; about 9.1% of total central government budget



Land

83,835 km²; slightly smaller than Maine; 38% forest; 26% meadow and pasture; 20% cultivated; 15% waste or urban; 1% inland water

Land boundaries: 2,582 km

People

Population: 7,540,000 (July 1985), average annual growth rate 0%

Nationality: noun—Austrian(s); adjective—Austrian

Ethnic divisions: 99.4% German, 0.3% Croatian, 0.2% Slovene, 0.1% other

Religion: 88% Roman Catholic, 6% Protestant, 6% none or other

Language: German

Literacy: 98%

Labor force: 2.9 million (1983); 41.1% industry and crafts, 57.55% services, I.35% agriculture and forestry; 4.1% unemployed (October 1984); an estimated 200,000 Austrians are employed in other European countries; foreign laborers in Austria number 142,030 (1984)

Organized labor: 61.4% of wage and salary workers (1983)

Government

Official name: Republic of Austria

Type: federal republic

Capital: Vienna

Political subdivisions: 9 states (länder) including the capital

Legal system: civil law system with Roman law origin; constitution adopted 1920, repromulgated 1945; judicial review of legislative acts by a Constitutional Court; separate administrative and civil/penal supreme courts; legal education at Universities of Vienna, Graz, Innsbruck, Salzburg, and Linz; has not accepted compulsory ICJ jurisdiction

National holiday: 26 October

Branches: bicameral legislature (Federal Assembly—Federal Council, National Council), directly elected President whose functions are largely representational, independent federal judiciary

Government leaders: Rudolf KIRCH-SCHLÄGER, President (since July 1974); Fred SINOWATZ, Chancellor (since May 1983), leads a Socialist/Freedom Party of Austria coalition

Suffrage: universal over age 19; compulsory for presidential elections

Elections: presidential, every six years (next 1986); parliamentary, every four years (next 1987)

Political parties and leaders: Socialist Party of Austria (SPÖ), Fred Sinowatz, chairman; Austrian People's Party (ÖVP), Alois Mock, chairman; Liberal Party (FPÖ), Norbert Steger, chairmao; Communist Party (KPÖ), Franz Muhri, chairman; Alternative List Austria (ALÖ), no leader; United Greens (VGÖ), Josef Buchner, leader

Voting strength: (1983 election, preliminary) parliamentary—SPÖ 47.65%, ÖVP 43.22%, FPÖ 4.98%, VGÖ 1.93%, ALÖ 1.26%, KPÖ 0.66%

Communists: membership 15,000 est.; activists 7,000-8,000

Other political or pressure groups: Federal Chamber of Commerce and Industry; Austrian Trade Union Federation (primarily Socialist); three composite leagues of the Austrian People's Party (ÖVP) representing business, labor, and farmers; the ÖVP-oriented League of Austrian Industrialists; Roman Catholic Church, including its chief lay organization. Catholic Action

Member of: ADB, Council of Europe, DAC, ECE, EFTA, EMA, ESRO (observer), FAO, GATT, IAEA, IDB—Inter-American Development Bank, IBRD, ICAC, ICAO, IDA, IEA, IFAD, IFC, ILO, International Lead and Zinc Study Group, IMF, IMO, fNTELSAT, INTERPOL, ITU, IWC—International Wheat Council, OECD, UN, UNESCO, UPU, WFTU, WHO, WIPO, WMO, WTO, WSG

Economy

GNP: \$67.24 billion (1983), \$8,904 per capita; 57% private consumption, 19% public consumption, 22% investment; 1983 real GNP growth rate, 1.9%

Agriculture: livestock, forest products, cereals, potatoes, sugar beets; 84% self-sufficient

Major industries: foods, iron and steel, machinery, textiles, chemicals, electrical, paper and pulp; beer sales, 7,682,150 hectoliters (1981)

Crude steel: 4.4 million metric tons produced (1983)

Electric power: 14,610,000 kW capacity (1984); 43.750 billion kWh produced (1984), 5,800 kWh per capita

Exports: \$15.43 billion (f.o.b., 1983); iron and steel products, machinery and equipment, lumber, textiles, paper products, chemicals

Imports: \$19.40 billion (c.i.f., 1983); machinery and equipment, chemicals, textiles and clothing, petroleum, foodstuffs, cars

Austria (continued)

Major trade partners: (1983) imports—41.5% FRG, 8.9% Italy, 6.2% East Europe (excluding USSR), 4.8% Switzerland, 4.3% USSR, 3.4% US, exports—30.8% FRG, 8.9% Italy, 8.2% East Europe (excluding USSR), 7.4% OPEC, 6.8% Switzerland

Aid: donor—bilateral economic aid commitments (ODA and OOF), \$1.1 billion (1970-82)

Budget: expenditures, \$24.31 billion; revenues, \$19.03 billion; deficit, \$5.28 billion (1984)

Monetary conversion rate: 17.96 schillings=US\$1 (1983 average); 20.50 shillings=US\$1 (third quarter 1984)

Fiscal year: calendar year

Communications

Railroads: 6,497 km total; 5.857 km government owned; 5,403 km 1.435-meter standard gauge of which 3,017 km electrified and 1,520 km double tracked; 454 km 0.760-meter narrow gauge of which 91 km electrified; 640 km privately owned 1.435- and 1.000-meter gauge

Highways: 95,412 km total; 34,612 km are the classified network (including 1,012 km of autobahn, 10,400 km of federal and 23,200 km of provincial roads); of this number, approximately 21,812 km are paved and 12,800 km are unpaved; additionally, there are 60,800 km of communal roads (mostly gravel, crushed stone, earth)

Inland waterways: 427 km

Ports: 2 major river (Vienna, Linz)

Pipelines: 554 km crude oil; 2,611 km natural gas; 171 km refined products

Civil air: 25 major transport aircraft

Airfields: 55 total, 53 usable; 17 with permanent-surface runways; 5 with runways 2,440-3,659 m, 5 with runways 1,220-2,439 m

The Bahamas

Telecommunications: highly developed and efficient; extensive TV and radiobroadcast systems with 160 AM, 536 FM, and 988 TV stations; 1 Atlantic Ocean 1NTELSAT station; 3.33 million telephones (44.1 per 100 popl.)

Defense Forces

Branches: Army, Flying Division

Military manpower: males 15-49, 1,944,000; 1,646,000 fit for military service; 65,000 reach military age (19) annually

Military budget: for fiscal year ending 31
December 1984, \$770 million; about 3.6% of the proposed federal budget



Land

13,934 km²; about the size of Connecticut; nation is made up an archipelago of some 700 islands and keys; 29% forest; 1% cultivated; 70% built on, wasteland, and other

Water

Limits of territorial waters (claimed): 3 nm (fishing 200 nm)

Coastline: 3,542 km (New Providence Island, 76 km)

People

Population: 232,000 (July 1985), average annual growth rate 2.0%

Nationality: noun—Bahamian(s); adjective—Bahamian

Ethnic divisions: 85% black, 15% white

Religion: Baptist 29%, Anglican 23%, Roman Catholic 22%, smaller groups of other Protestants. Greek Orthodox, and Jews

Language: English; some Creole among Haitian immigrants

Literacy: 89%

Labor force: 82,000 (1982); 30% government, 25% hotels and restaurants, 10% business services, 6% agriculture; 30% unemployment (1983)

Organized labor: 25% organized

Government

Official name: The Commonwealth of The Bahamas

Type: independent commonwealth recognizing Elizabeth II as Chief of State

Capital: Nassau (New Providence Island)

Legal system: based on English law

National holiday: Independence Day, 10 July

Branches: bicameral legislature (Parliament—apppointed Senate, elected House of Assembly); executive (Prime Minister and Cabinet); judiciary

Government leaders: Lynden Oscar PIND-LING, Prime Minister (since 1969); Sir Gerald C. CASH, Governor General (since 1979)

Suffrage: universal over age 18

Elections: House of Assembly (June 1982); next election due constitutionally in five years

Political parties and leaders: Progressive Liberal Party (PLP), predominantly black, Lynden O. Pindling; Free National Movement (FNM), Kendal Isaacs, Cecil Wallace-Whitfield

Voting strength: 73,309 registered voters (July 1977); (1982 election) House of Assembly—PLP (55%) 32 seats, FNM (45%) 11 seats, others (3%) 0 seats

Communists: none known

Other political or pressure group: Vanguard Nationalist and Socialist Party (VNSP), a small leftist party headed by John McCartney

Member of: CARICOM, CDB, Commonwealth, FAO, G-77, GATT (de facto), IBRD, ICAO, IDB—Inter-American Development Bank, ILO, IMF, IMO, INTERPOL, ITU, NAM, OAS, PAHO, UN, UNESCO, UPU, WHO, WIPO, WMO, WTO

Economy

GNP: \$1.4 billion (1982), \$6,581 per capita; real growth rate 2% (1982)

Agriculture: food importer; main crops fish, fruits, vegetables

Major industries: banking, tourism, cement, oil refining and transhipment, lumber, salt production, rum, aragonite, pharmaceuticals, spiral weld, and steel pipe

Electric power: 348,000 kW capacity (1984); 880 million kWh produced (1984), 3,860 kWh per capita

Exports: \$2.5 billion (f.o.b., 1983); pharmaceuticals, cement, rum, crayfish

Imports: \$3.0 billion (f.o.b., 1983); food stuffs, manufactured goods, mineral fuels

Major trade partners: exports—US 90%, UK 10%; imports—Iran 30%, Nigeria 20%, US 10%, EC 10%, Gabon 10% (1981)

Aid: economic—bilateral commitments, including Ex-Im (1970-82), from US, \$42 million; from other Western countries (1970-82), \$136 million; no military aid

Budget: (1982 actual) revenues, \$305 million; expenditures, \$369 million

Monetary conversion rate: 1 Bahamian dollar=US\$1 (February 1984)

Fiscal year: calendar year

Communications Railroads: none

Highways: 2,400 km total; 1,350 km paved, 1,050 km gravel

Ports: 2 major (Freeport, Nassau), 9 minor

Civil air: 9 major transport aircraft

Airfields: 61 total, 56 usable; 29 with permanent-surface runways; 3 with runways 2,440-3,659 m, 23 with runways 1,220-2,439 m

Telecommunications: telecom facilities highly developed, including 78,150 telephones (35 per 100 popl.) in totally automatic system; tropospheric scatter link with Florida; 3 AM and 2 FM stations; 1 TV station; 3 coaxial submarine cables

Defense Forces

Branches: Royal Bahamas Defense Force (a coast guard element only), Royal Bahamas Police Force

Military budget: for fiscal year ending 31 December 1982 \$28.7 million, about 7.7% of the total budget

Bahrain



Land

676 km² plus group of 32 smaller islands; smaller than New York City; 5% cultivated, negligible forest; remainder desert, waste, or urban

Water

Limits of territorial waters (claimed): 3 nm

Coastline: 161 km

People

Population: 427,000 (July 1985), average annual growth rate 3.8%

Nationality: noun—Bahraini(s); adjective—Bahraini

Ethnic divisions: 63% Bahraini, 13% Asian, 10% other Arab, 8% Iranian, 6% other

Religion: Muslim (60% Shi'a, 40% Sunni)

Language: Arabic (official); English also widely spoken; Farsi, Urdu

Literacy: 40%

Labor force: 140,000 (1982); 42% of labor force is Bahraini; 85% industry and commerce, 5% agriculture, 5% services, 3% government

Government

Official name: State of Bahrain

Type: traditional monarchy; independent since 1971

Capital: Manama

Legal system: based on Islamic law and English common law; constitution went into effect December 1973

National holiday: 16 December

Branches: Amir rules with help of a Cabinet led by Prime Minister; Amir dissolved the National Assembly in August 1975 and suspended the constitutional provision for election of the Assembly; independent judiciary

Government leader: Isa bin Sulman Al KHALIFA, Amir (since November 1961)

Suffrage: none

Political parties and pressure groups: political parties prohibited; several small, clandestine leftist and Shi'a fundamentalist groups are active

Communists: negligible

Member of: Arab League, FAO, G-77, GATT (de facto), GCC, IBRD, ICAO, IDB— Islamic Development Bank, ILO, IMF, IMO, INTERPOL, ITU, NAM, OAPEC, OIC, UN, UNESCO, UPU, WHO, WMO

Economy

GDP: \$4.0 billion at current prices (1982 est.), \$10,000 per capita; real growth rate 9% (1981)

Agriculture; not self-sufficient in food production; produces some fruit and vegetables; dairy and poultry farming; shrimping and fishing

Major industries: petroleum processing and refining, aluminum smelting, offshore banking, ship repairing

Electric power: 1,408,000 kW capacity (1984); 5.952 billion kWh produced (1984), 14,480 kWh per capita

Exports: \$3.2 billion (f.o.b., 1983); nonoil exports \$614 million (1983); oil exports \$2.6 billion (1983)

Imports: \$3.3 billion (c.i.f., 1983); nonoil imports \$1.9 billion (1983); oil imports \$1.4 billion (1983)

Majo<mark>r trade partners; Japan, UK, US, Saudi</mark> Arabia

Budget: (1983) \$843 million current expenditure, \$691 million capital

Monetary conversion rate: 0.376 Bahrain dinar=US\$1 (December 1984)

Fiscal year: calendar year

Communications

Railroads: none

Highways: 225 km bituminous surfaced; undetermined mileage of natural surface tracks; 25 km bridge-causeway to Saudi Arabia is under construction with completion scheduled for January 1986

Ports: 1 major (Bahrain), 1 minor, 1 petroleum, oil, and lubricant terminal

Pipelines: crude oil, 56 km²; refined products, 16 km; natural gas, 32 km

Civil air: 3 major transport aircraft

Airfields: 3 total, 2 usable; 2 with permanentsurface runways; 1 with runways over 3,659 m; 1 with runways 1,220-2,439 m

Telecommunications: excellent international telecommunications; adequate domestic services; 86,000 telephones (24.4 per 100 popl.); 2 AM, 1 FM, and 2 TV stations; 1 Atlantic Ocean, 1 Indian Ocean, and 1 Arab satellite station; tropospheric scatter and microwave to Qatar, United Arab Emirates, Saudi Arabia

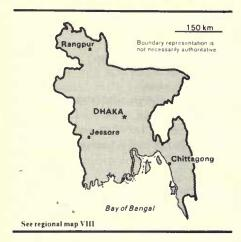
Bangladesh

Defense Forces

Branches: Army, Naval Wing, Air Wing

Military manpower: males 15-49, 121,000; 71,000 fit for military service

Supply: from several West European countries, especially France and UK



Land

143,998 km²; slightly smaller than Wisconsin; 66% arable (including cultivated and fallow); 18% uncultivated (not available); 16% forest

Land boundaries: 2,535 km

Water

Limits of territorial waters (claimed): 12 nm (economic including fishing 200 nm)

Coastline: 580 km

People

Population: 101,408,000 (July 1985), average annual growth rate 2.8%

Nationality: noun—Bangladeshi(s); adjective—Bangladesh

Ethnic divisions: 98% Bengali; 250,000 "Biharis" and fewer than one million tribals

Religion: 83% Muslim, about 16% Hindu, less than 1% Buddhist, Christian, and other

Language: Bangla (official), English widely used

Literacy: 25%

Labor force: 32.4 million (FY83); extensive export of labor to Saudi Arabia, UAE, Oman, and Kuwait; 74% of labor force is in agriculture, 15% services, 11% industry and commerce (FY81/82)

Government

Official name: People's Republic of Bangladesh

Type: republic; under martial law since 24 March 1982

Capital: Dhaka

Political subdivisions: 21 districts, to be revised to approximately 370 thanas (rural townships), consisting of 4,470 unions (village groupings)

Legal system: martial law currently prevails and civilian legal system suspended; traditionally based on English common law; constitution adopted December 1972; amended January 1975 to more authoritarian presidential system; changed by proclamation in April 1977 to reflect Islamic character of nation; further change, by proclamation in December 1978, to provide for the appointments of the Prime Minister and the Deputy Prime Minister, as well as other ministers of Cabinet rank, and to further define the powers of the President

National holiday: National Day, 26 March

Branches: constitution (currently suspended) provides for unicameral legislature (Parliament), strong President; independent judiciary; President has substantial control over the judiciary

Government leaders: Lt. Gen. Hussain Mohammad ERSHAD, President and Chief Martial Law Administrator (since March 1982)

Suffrage: universal over age 18

Elections: some local elections held in December 1983; higher local elections scheduled for December 1984 postponed; presidential and parliamentary elections may be held in 1985

Political parties and leaders: Bangladesh Nationalist Party, Begum Ziaur Rahman; Awami League, Sheikh Hasina Wazed; United People's Party, Kazi Zafar Ahmed;

Bangladesh (continued)

Democratic League, Khondakar Mushtaque Ahmed; Muslim League, Khan A. Sabur; Jatiya Samajtantrik Dal (National Socialist Party), M. A. Jalil; Bangladesh Communist Party (pro-Soviet), Mohammad Farhad; numerous small parties; political activity banned following March 1982 coup; ban lifted in March 1984

Communists: 2,500 members (est.)

Member of: ADB, Afro-Asian People's Solidarity Organization, Colombo Plan, Commonwealth, ESCAP, FAO, G-77, GATT, IAEA, IBRD, ICAO, IDA, IDB—Islamic Development Bank, IFAD, IFC, ILO, IMF, IMO, INTELSAT, INTERPOL, IOC, IRC, ITU, NAM, OIC, UN, UNCTAD, UNESCO, UPU, WHO, WFTU, WMO, WTO

Economy

GNP: \$11.6 billion (FY83, current prices), \$121 per capita; real growth, 5.1% (FY83)

Agriculture: large-scale subsistence farming, heavily dependent on monsoon rainfall; main crops are jute and rice; shortages grain, cotton, and oilseed

Fishing: catch 426,000 metric tons (1982)

Major industries: jute manufactures, food processing, and cotton textiles

Electric power: 1,025,000 kW capacity (1984); 3.86 billion kWh produced (1984), 39 kWh per capita

Exports: \$650 million (f.o.b., FY83); raw and manufactured jute, leather, tea

Imports: \$2.3 billion (c.i.f., FY83); foodgrains, fuels, raw cotton, fertilizer, manufactured products

Major trade partners: exports—US 10%, Mozambique 7%, Iran 6.1%, Pakistan 5%, Sudan 5%; imports—Western Europe 16%, Japan 12%, US 6% (FY83)

Budget: (FY83) current expenditures, \$800 million; capital expenditures, \$1.1 billion

Monetary conversion rate: 25.65 takas=US\$1 (October 1984)

Fiscal year: I July-30 June

Communications

Railroads: 4,085 km total (1980); 2,198 km 1.000-meter gauge, 1,852 km 1.676-meter broad gauge, 35 km 0.762-meter narrow gauge, 300 km double track; government owned

Highways: 45,633 km total; 4,076 km paved, 2,693 km gravel, 38,864 km earth

Inland waterways: 7,000 km; river steamers navigate main waterways

Ports: I major (Chittagong), 2 minor

Pipelines: 610 km natural gas

Civil air: 15 major transport aircraft

Airfields: 18 total, 13 usable; 14 with permanent-surface runways; 4 with runways 2,440-3,659 m, 7 with runways 1,220-2,439 m

Telecommunications; adequate international radio communications and landline service; fair domestic wire and microwave service; fair broadcast service; 100,000 (est.) telephones (0.1 per 100 popl.); 9 AM, 6 FM, 7 TV stations, and 1 ground satellite station

Defense Forces

Branches: Army, Navy, Air Force; paramilitary forces—Bangladesh Rifles, Bangladesh Ansars, Armed Police Reserve, Coastal Police

Military manpower: males 15-49, 23,961,000; 14,738,000 fit for military service

Military budget: for fiscal year ending 30 June 1985, \$279 million; about 10% of central government budget

Barbados



Land

430 km²; about half the size of New York City; 60% crop; 30% unused, built on, or waste; 10% meadow

Water

Limits of territorial waters (claimed): 12 nm (economic including fishing 200 nm)

Coastline: 97 km

People

Population: 252,000 (July 1985), average annual growth rate 0.3%

Nationality: noun—Barbadian(s); adjective—Barbadian

Ethnic divisions: 80% African, 16% mixed, 4% European

Religion: 70% Anglican, 9% Methodist, 4% Roman Catholic, 17% other, including Moravian

Language: English

Literacy: 99%

Labor force: 103,900 (1982); 65.6% services and government, 24.6% industry and commerce, 9.8% agriculture; 11% unemployment (1979)

Organized labor: 32%

Government

Official name: Barbados

Type: independent sovereign state within the Commonwealth recognizing Elizabeth II as Chief of State

Capital: Bridgetown

Political subdivisions: 11 parishes and city of Bridgetown

Legal system: English common law; constitution came into effect upon independence in 1966; no judicial review of legislative acts; has not accepted compulsory ICI jurisdiction

National holiday: Independence Day, 30 November

Branches: bicameral legislature (Parliament—21-member appointed Senate and 27-member elected House of Assembly); Cabinet headed by Prime Minister

Government leaders: Bernard St. John, Acting Prime Minister; Sir Hugh SPRINGER, Governor General (since 1984)

Suffrage: universal over age 18

Elections: House of Assembly members have terms no longer than five years; last general election held 18 June 1981

Political parties and leaders: Barbados Labor Party (BLP; leader not yet named [former leader was Prime Minister Tom Adams, who died in March 1985]); Democratic Labor Party (DLP), Errol Barrow

Voting strength: (1981 election) BLP, 52.4%; DLP, 46.8%; independent, negligible; House of Assembly seats—BLP 17, DLP 10

Communists: negligible

Other political or pressure groups: Movement for National Liberation (MONALI), Ricky Parris; People's Progressive Movement, Bobby Clarke; People's Pressure Movement, Eric Sealy

Member of: CARICOM, Commonwealth, FAO, G-77, GATT, 1ADB, 1BRD, ICAO, IDB—Inter-American Development Bank, IFAD, 1FC, ILO, IMF, 1MO, INTELSAT, INTERPOL, 1SO, 1TU, IWC—International Wheat Council, NAM, OAS, PAHO, SELA, UN, UNESCO, UPU, WHO, WMO

Economy

GDP: \$997.5 million (1982), \$3,977 per capita; real GDP growth rate -2.7% (1982)

Agriculture: main products—sugarcane, subsistence foods

Major industries: tourism, sugar milling, light manufacturing, component assembly for export

Electric power: 146,000 kW capacity (1984); 339 million kWh produced (1984), 1,345 kWh per capita

Exports: \$358.7 million (f.o.b., 1983); sugar and sugarcane byproducts, electrical parts, clothing

Imports: \$572 million (f.o.b., 1983); food stuffs, consumer durables, machinery, fuels

Major trade partners: exports—36% US, 27% CARICOM, UK; imports—34% US, 18% CARICOM, UK, Canada (1980)

Aid: economic—bilateral commitments, including Ex-Im (FY70-82), from US, \$10 million; ODA and OOF commitments from other Western countries (1970-82), \$84 million; no military aid

Budget: (1983) revenues, \$242 million; expenditures, \$247.3 million

Monetary conversion rate: 1.989 Barbados dollars=US\$1 (November 1984)

Fiscal year: 1 April-31 March

Communications
Railroads: none

Highways: 1,533 km total; 1,476 km paved, 7 km unpaved, 3 km four-lane highways under construction, 96 km gravel and earth

Ports: 1 major (Bridgetown), 2 minor

Civil air: 2 major transport aircraft

Airfields: 1 with permanent-surface runways 2,440-3,659 m

Telecommunications: islandwide automatic telephone system with 72,850 telephones (27.9 per 100 popl.); tropospheric scatter link to Trinidad and St. Lucia; UHF/VHF links to St. Vincent and St. Lucia; 2 AM stations, 1 FM station, 1 TV station; 1 Atlantic Ocean satellite station

Defense Forces

Branches: Barbados Defense Force, Royal Barbados Police Force

Major ground units: Defense Force

Military manpower: males 15-49, 67,000; 48,000 fit for military service; no conscription

Belgium



Land

30,540 km²; slightly larger than Maryland; 28% cultivated; 24% meadow and pasture; 20% forest; 28% waste, urban, or other

Land boundaries: 1.377 km

Water

Limits of territorial waters (claimed): 3 nm (fishing 200 nm)

Coastline: 64 km

People

Population: 9,856,000 (July 1985), average annual growth rate 0%

Nationality: noun—Belgian(s); adjective—Belgian

Ethnic divisions: 55% Fleming, 33% Walloon, 12% mixed or other

Religion: 75% Roman Catholic, remainder Protestant, none, or other

Language: 56% Flemish (Dutch), 32% French, 1% German; 11% legally bilingual; divided along ethnic lines

Literacy: 98%

Labor force: 4 million (1983); 36% transportation, 33% industry and commerce, 21% public services, 2.3% agriculture; 11% unemployed (1983) Organized labor: 70% of labor force

Government

Official name: Kingdom of Belgium

Type: constitutional monarchy

Capital: Brussels

Political subdivisions: nine provinces; as of 1 October 1980, Wallonia and Flanders have regional "subgovernments" with elected regional councils and executive officials; those regional authorities have limited powers over revenues and certain areas of economic, urban, environmental, and housing policy; the authority of the regional subgovernments will increase over a five-year period; Wallonia also has a separate Walloon Cultural Council

Legal system: civil law system influenced by English constitutional theory; constitution adopted 1831, since amended; judicial review of legislative acts; legal education at four law schools; accepts compulsory ICJ jurisdiction, with reservations

National holiday: National Day, 21 July

Branches: executive branch consists of King and Cabinet; Cabinet responsible to bicameral parliament (Senate and Chamber of Representatives); independent judiciary; coalition governments are usual

Government leaders: BAUDOUIN I, King (since August 1950); Wilfried MARTENS, Prime Minister (since 1981)

Suffrage: universal over age 18

Elections: held at least once every four years; last held 8 November 1981

Political parties and leaders: Flemish Social Christian (CVP), Fraok Swaelen, president; Walloon Social Christian (PSC), Gerard Deprez, president; Flemish Socialist (SP), Karel van Miert, president; Walloon Socialist (PS), Guy Spitaels, president; Flemish Liberal (PVV), Guy Verhofstadt, president; Walloon Liberal (PRL), Louis Michel, president; Francophone Democratic Front (FDF), Georges Clerfayt, president; Volksunie (VU), Vic Anciaux, president; Communist Party (PCB), Louis van Geyt, president; Walloon Rally (RW), Fernand Massart; Ecologist Party (ECOLO-AGALEV), loosely organized, has no president; Anti-Tax Party (UDRT-RAD), Robert Hendrick and Thomas Delahaye, presidents; Vlaams Blok (VB), president unknown

Voting strength: (1981 election) Chamber of Representatives—CVP 43 seats, PS 35 seats, PVV 28 seats, SP 26 seats, PRL 24 seats, VU 20 seats, PSC 18 seats, FDF and RW 7 seats, ECOLO-AGALEV 4 seats, UDRT-RAD 3 seats, PCB 2 seats, VB 1 seat

Communists: 10,000 members (est., October 1981)

Other political or pressure groups: Christian and Socialist Trade Unions; Federation of Belgian Industries; numerous other associations representing bankers, manufacturers, middle-class artisans, and the legal and medical professions; various organizations represent the cultural interests of Flanders and Wallonia; various peace groups such as Flemish Action Committee Against Nuclear Weapons and Pax Christi

Member of: ADB, Benelux, BLEU, Council of Europe, DAC, EC, ECE, ECOSOC, EIB, ELDO, EMS, ESRO, FAO, GATT, IAEA, IBRD, ICAC, ICAO, ICES, ICO, IDA, IDB—Inter-American Development Bank, IEA, IFAD, IFC, ILO, International Lead and Zinc Study Group, IMF, IMO, INTELSAT, INTERPOL, IOOC, IPU, ITC, ITU, NATO, OAS (observer), OECD, UN, UNESCO, UPU, WEU, WHO, WIPO, WMO, WSG

Economy

GNP: \$81.24 billion (1983), \$8,243 per capita; 66% consumption, 16% investment, 18% government consumption, 0.0% net foreign balance (1982); 0.3% real growth rate in 1983

Agriculture: livestock production predominates; main crops—grains, sugar beets, flax, potatoes, other vegetables, fruits

Belize (formerly British Honduras)

Fishing: catch 40,580 metric tons (1983); exports \$29,991 million, imports \$25,787 million

Major industries: engineering and metal products, processed food and beverages, chemicals, basic metals, textiles, glass, and petroleum

Crude steel: 17.9 million metric tons capacity (December 1981); 10 million metric tons produced, 1,015 kg per capita (1983)

Electric power: 14,941,000 kW capacity (1984); 54.198 billion kWh produced (1984), 5,490 kWh per capita

Exports: (Belgium-Luxembourg Economic Union) \$51.7 billion (f.o.b., 1983); iron and steel products (cars), petroleum products, precious stones

Imports: (Belgium-Luxembourg Economic Union) \$53.7 billion (c.i.f., 1983); motor vehicles, chemicals, foodstuffs

Major trade partners: (Belgium-Luxembourg Economic Union, 1983) exports—70% EC (21.3% FRG, 18.3% France, 14.3% Netherlands, 9.8% UK), 5.1% US, 2.6% Communist; imports—68% EC (21.1% FRG, 18.7% Netherlands, 14.5% France, 8.7% UK), 6.6% US, 3.1% Communist

Aid: donor—bilateral economic aid commitments (ODA and OOF), \$3.3 billion (1970-82)

Budget: (1983) revenues, \$24.5 billion; expenditures, \$35.7 billion; deficit, \$11.2 billion

Monetary conversion rate: 62.0 Belgian francs=US\$1 (December 1984)

Fiscal year: calendar year

Communications

Railroads: 4,111 km total; 3,920 km 1.435meter standard gauge, government owned; 2,563 km double track; 1,763 km electrified; 191 km 1.000-meter gauge, government owned, electrified Highways: 103,396 km total; approximately 1,317 km limited access, divided autoroute; 11,717 km national highway; 1,362 km provincial road; approximately 38,000 km other paved; approximately 51,000 km unpaved rural

Inland waterways: 2,043 km, of which 1,528 km are in regular use by commercial transport

Ports: 5 major, 1 minor

Pipeline's: refined products, 1,115 km; crude, 161 km; natural gas, 3,218 km

Civil air: 47 major transport aircraft

Airfields: 46 total, 45 usable; 25 with permanent-surface runways; 14 with runways 2,440-3,659 m, 3 with runways 1,220-2,439 m

Telecommunications; excellent domestic and international telephone and telegraph facilities; 3.96 million telephones (47.0 per 100 popl.); 6 AM, 36 FM, 32 TV stations; 5 submarine cables; 2 Atlantic Ocean INTELSAT stations

Defense Forces

Branches: Army, Navy, Air Force

Military manpower: males 15-49, 2,497,000; 2,112,000 fit for military service; 80,000 reach military age (19) annually

Military budget: for fiscal year ending 31 December 1983, \$2.7 billion; 8.0% of the central government budget



Land

22,963 km²; slightly larger than Massachusetts; 46% exploitable forest, 38% agricultural (5% cultivated); 16% urban, waste, water, offshore islands, or other

Land boundaries: 515 km

Water

Limits of territorial waters (claimed): 3 nm

Coastline: 386 km

People

Population: 161,000 (July 1985), average annual growth rate 2.3%

Nationality: noun—Belizean(s); adjective—Belizean

Ethnic divisions: 51% black, 22% mestizo, 19% Amerindian, 8% other

Religion: 50% Roman Catholic; Anglican, Seventh-Day Adventist, Methodist, Baptist, Jehovah's Witnesses, Mennonite

Language: English (official), Spanish Maya, Carib

Literacy: over 80%

Labor force: 51,500 (1984); 30% agriculture, 16% services, 15.4% government, 11.2% commerce, 10.3% manufacturing; shortage of skilled labor and all types of technical personnel; over 14% are unemployed

Belize (continued)

Organized labor: 15% of labor force

Government
Official name: Belize

Type: parliamentary; independent state; a member of the Commonwealth

Capital: Belmopan

Legal system: English law

Branches: bicameral legislature (National Assembly—electoral redistricting in October 1984 expanded House of Representatives from 18 to 28 seats; eight-member appointed Senate; either house may choose its speaker or president, respectively, from outside its membership); Cabinet; judiciary

Government leaders: Manuel ESQUIVEL, Prime Minister (since December 1984); Dr. Elmira Minita GORDON, Governor General (since December 1981)

Suffrage: universal adult at age 18

Elections: parliamentary elections held December 1984

Political parties and leaders: United Democratic Party (UDP), Manuel Esquivel, Curl Thompson, Dean Lindo; People's United Party (PUP), George Price

Voting strength: (December 1984) National Assembly—UDP 21 seats (25,785—54.1%), PUP 7 seats (20,971—44.0%); before redistricting, PUP held 13 seats, UDP 4 seats, and independents 1 seat

Communists: negligible

Other political or pressure groups: United Workers Union, which is connected with PUP

Member of: CARICOM, CDB, Commonwealth, GATT, IBRD, IDA, IFC, ILO, IMF, G-77, NAM, ISO, ITU, UN, UNESCO

Economy

GDP: \$176 million (1983), \$1,143 per capita (1983); real growth rate 2% (1983)

Agriculture: main products—sugarcane, citrus fruits, corn, molasses, rice, beans, bananas, livestock products, honey; net importer of food

Fishing: catch 1,349 metric tons (1980)

Major industries: sugar refining, garments, timber and forest products, furniture, rum, soap, beverages, cigarettes

Electric power: 23,000 kW capacity (1984); 57 million kWh produced (1984), 360 kWh per capita

Exports: \$78 million (f.o.b., 1983); sugar, garments, fish, molasses, citrus fruits, wood and wood products

Imports: \$113 million (c.i.f., 1983); machinery and transportation equipment, food, manufactured goods, fuels

Major trade partners: exports—US 36%, UK 22%, Trinidad and Tobago 11%, Canada 10%; imports—US 55%, UK 17%, Netherlands Antilles 8%, Mexico 7% (1983)

Aid: economic—authorized from US, including Ex-lm (FY70-83), \$25 million; bilateral ODA and OOF commitments from Western (non-US) countries (1970-82), \$110 million

Budget: revenues, \$50 million; expenditures, \$64 million (budget for April 1983 through March 1984)

Monetary conversion rate: 2 Belize dollars=US\$1 (19 January 1984)

Fiscal year: 1 April-31 March

Communications
Railroads: none

Highways: 2,575 km total; 340 km paved, 1,190 km gravel, 735 km improved earth and 310 km unimproved earth

Inland waterways: 825 km river network used by shallow-draft craft; seasonally navigable

Ports: 2 major (Belize City, Belize City Southwest), 5 minor

Civil air: no major transport aircraft

Airfields: 41 total, 37 usable; 4 with permanent-surface runways; 3 with runways 1,220-2,439 m

Telecommunications: 8,650 telephones; (4.5 per 100 popl.); above average system based on radio-relay; 5 AM stations and 1 FM station; 1 Atlantic Ocean INTELSAT station

Defense Forces

Branches: British Forces Belize, Belize Defense Force, Police Department

Military manpower: males 15-49, 39,000; 24,000 fit for military service; 1,700 reach military age (18) annually; the nucleus of the Belize Defense Force (BDF) is the former Special Force of the Belize Police, which was transferred intact to the new organization; the bulk of the early recruits were drawn from the Belize Volunteer Guard, a home guard force that had previously acted as a police reserve; currently, the BDF consists of full-time soldiers referred to as the "Regulars" and an essentially reserve group, which has maintained the "Volunteer Guard" name; recruitment is voluntary and the terms of service vary

Military budget: for fiscal year ending 31 March 1984, \$3.6 million; 7.1% of central government budget

Benin (formerly Dahomey)



Land

112,622 km²; slightly smaller than Pennsylvania; southern third of country is most fertile; 80% arable land (11% actually cultivated); 19% forest and game preserves; 1% nonarable

Land boundaries: 1,963 km

Water

Limits of territorial waters (claimed): 200 nm (100 nm mineral exploitation limit)

Coastline: 121 km

People

Population: 4,015,000 (July 1985), average annual growth rate 3.1%

Nationality: noun—Beninese (sing., pl.); adjective—Beninese

Ethnic divisions: 99% African (42 ethnic groups, most important being Fon, Adja, Yoruba, Bariba); 5,500 Europeans

Religion: 70% animist, 15% Muslim, 15% Christian

Language: French (official); Fon and Yoruba most common vernaculars in south; at least six major tribal languages in north

Literacy: 20%

Labor force: 1.5 million (1982); 70% of labor force employed in agriculture; less than 2% of the labor force work in the industrial sector, and the remainder are employed in transport, commerce, and public services

Organized labor: approximately 75% of wage earners, divided among two major and several minor unions

Government

Official name: People's Republic of Benin

Type: Soviet-modeled civilian government

Capital: Porto-Novo (official), Cotonou (de facto)

Political subdivisions: 6 provinces, 46 districts

Legal system: based on French civil law and customary law; legal education generally obtained in France; has not accepted compulsory ICI jurisdiction

National holiday: 30 November

Branches: Revolutionary National Assembly, National Executive Council

Government leader: Brig. Gen. Mathieu KEREKOU, President and Chief of State (since 1972)

Suffrage: universal adult

Elections: National Assembly elections were held in November 1979; Assembly then formally elected Kérékou President in February 1980

Political parties: People's Revolutionary Party of Benin (PRPB) is sole party

Communists: PRPB espouses Marxism-Leninism

Member of: AfDB, CEAO, EAMA, ECA, ECOWAS, Entente, FAO, G-77, GATT, IBRD, ICAO, ICO, IDA, IFAD, ILO, IMF,

IMO, INTERPOL, ITU, NAM, Niger River Commission, OAU, OCAM, UN, UNESCO, UPU, WFTU, WHO, WIPO, WMO, WTO

Economy

GNP: \$1.1 billion (1982), \$310 per capita (1982); 4.2% nominal growth during 1982

Agriculture: major cash crop is oil palms; peanuts, cotton, coffee, sheanuts, and to-bacco also produced commercially; main food crops—corn, cassava, yams, rice, sorghum, millet; livestock, fish

Fishing: catch 24,000 metric tons (1982 est.)

Major industries: palm oil and palm kernel oil processing, textiles, beverages

Electric power: 21,000 kW capacity (1984); 27 million kWh produced (1984), 7 kWh per capita

Exports: \$304.3 million (f.o.b., 1982); palm products, cotton, other agricultural products

Imports: \$590.3 million (f.o.b. 1982); thread, cloth, clothing and other consumer goods, construction materials, iron, steel, fuels, foodstuffs, machinery, and transport equipment

Major trade partners: France, EC, france zone; preferential tariffs to EC and france zone countries

Budget: (1982) revenues \$168.2 million; current expenditures, \$103.3 million; development expenditures, \$83.7 million

Monetary conversion rate: 397.45 Communauté Financière Africaine (CFA) francs=US\$1 (October 1983)

Fiscal year: calendar year

Communications

Railroads: 580 km, all 1.000-meter gauge

Highways: 8,550 km total; 828 km paved, 5,722 km improved earth

Benin (continued)

Inland waterways: small sections, only important locally

Ports: 1 major (Cotonou)

Civil air: 3 major transport aircraft

Airfields: 9 total, 8 usable; 1 with permanentsurface runways; 4 with runways 1,220-2,439

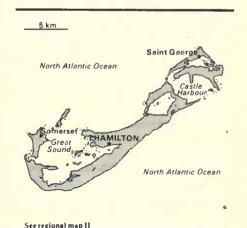
Telecommunications: fair system of open wire and radio relay; 16,200 telephones (0.5 per 100 popl.); 2 AM, 2 FM stations; 1 TV station; 1 Atlantic Ocean satellite ground station under construction

Defense Forces

Branches: Army, Navy, Air Force

Military manpower: eligible 15-49, 1,759,000; of the 867,000 males 15-49, 439,000 are fit for military service; of the 892,000 females 15-49, 451,000 are fit for military service; about 40,000 males and 41,000 females reach military age (18) annually; both sexes are liable for military service

Bermuda



Land

53.3 km²; about one-third the size of Washington, D.C.; consists of about 360 small coral islands; 60% forest; 21% built on, waste land, and other; 11% leased for air and naval bases; 8% arable

Water

Limits of territorial waters (claimed): 3 nm (fishing 200 nm)

Coastline: 103 km

People

Population: 58,000 (July 1985), average annual growth rate 0.5%

Nationality: noun—Bermudian(s); adjective—Bermudian

Ethnic divisions: 61% black, 39% white and other

Religion: 37% Anglican, 21% other Protestant, 28% Catholic, 28% Black Muslim and other

Language: English

Literacy: 98%

Labor force: 29,669 employed (1980); 25% clerical, 22% services, 22% laborers, 13% professional and technical, 9% administrative and managerial, 7% sales, 2% agriculture and fishing

Government

Official name: Bermuda

Type: British dependent territory

Capital: Hamilton

Political subdivisions: 9 parishes

Legal system: English law

Branches: Executive Council (cabinet) appointed by governor, led by government leader; bicameral legislature with an appointed Senate and a 40-member directly elected House of Assembly; Supreme Court

Government leaders: John W. DUNROSSIL, Governor (since 1983); John William David SWAN, Premier (since 1982)

Suffrage: universal adult over age 21

Elections: at least once every five years; last general election February 1983

Political parties and leaders: United Bermuda Party (UBP), John W. D. Swan; Progressive Labor Party (PLP), Lois Browne-Evans

Voting strength: 1983 elections—UBP 65.1%, PLP 35%; UBP holds 26 House of Assembly seats; PLP, 14

Communists: negligible

Other political or pressure groups: Bermuda Industrial Union (BIU), headed by Ottiwell Simmons

Member of: INTERPOL, WHO

Economy

GNP: \$810 million (FY81/82), \$12,400 per capita (FY81/82); real growth rate 4.4% (FY81/82)

Agriculture: main products—bananas, vegetables, Easter lilies, dairy products, citrus fruits

Major industries: tourism, finance, structural concrete products, paints, perfumes, furniture

Bhutan

Electric power: 110,000 kW capacity (1984); 350 million kWh produced (1984), 6,034 kWh per capita

Exports: \$17 million (1982); semitropical produce, light manufactures

Imports: \$348 million (1982); fuel, foodstuffs, machinery

Major trade partners: 54% US, 16% Caribbean countries, 10% UK, 6% Canada, 14% other; tourists, 90% US

Aid: economic—bilateral commitments, including Ex-Im (FY70-81), from US \$34 million; from Western (non-US) countries, ODA and OOF (1970-82), \$252 million; no military aid

Budget: revenues, \$159 million; expenditures, \$143 million (FY82/83)

Monetary conversion rate: 1 Bermuda dollar=US\$1 (February 1984)

Fiscal year: 1 April-31 March

Communications

Railroads: none

Highways: 209 km public roads, all paved (approximately 400 km of private roads)

Ports: 3 major (Hamilton, St. George, Free-port)

Civil air: 16 major transport aircraft

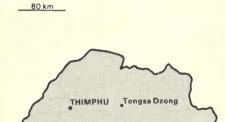
Airfields: 1 with permanent-surface runways 2,440-3,659 m

Telecommunications: modern telecom system, includes fully automatic telephone system with 46,290 sets (84.6 per 100 popl.); 4 AM, 2 FM, 2 TV stations; 3 submarine cables; 1 Atlantic Ocean satellite station

Defense Forces

External defense is the responsibility of United Kingdom

Branches: The Bermuda Regiment



See regional man VIII

Land

46,620 km²; the size of Vermont and New Hampshire combined; 70% forest; 15% agricultural; 15% desert, waste, urban

Land boundaries: about 870 km

People

Population: 1,417,000 (July 1985), average annual growth rate 2.1%

Nationality: noun—Bhutanese (sing., pl.); adjective—Bhutanese

Ethnic divisions: 60% Bhote, 25% ethnic Nepalese, 15% indigenous or migrant tribes

Religion: 75% Lamaistic Buddhism, 25% Buddhist-influenced Hinduism

Language: Bhotes speak various Tibetan dialects—most widely spoken dialect is Dzongkha (official); Nepalese speak various Nepalese dialects

Literacy: 5%

Labor force: 95% agriculture, 1% industry and commerce (1983); massive lack of skilled labor

Government

Official name: Kingdom of Bhutan

Type: monarchy; special treaty relationship with India

Capital: Thimphu

Political subdivisions: 4 regions (east, central, west, south), further divided into 17 districts

Legal system: based on Indian law and English common law; in 1964 the monarch assumed full power—no constitution existed beforehand; a Supreme Court hears appeals from district administrators; has not accepted compulsory ICI jurisdiction

National holiday: 17 December

Branches: appointed ministers and indirectly elected National Assembly consisting of village elders, monastic representatives, and all district and senior government administrators

Government leader: Jigme Singye WANGCHUCK, King (since 1972)

Suffrage: each family has one vote

Elections: popular elections on village level held every three years

Political parties: no legal parties

Communists: no overt Communist presence

Other political or pressure groups: Buddhist clergy, Indian merchant community, ethnic Nepalese organizations

Member of: ADB, Colombo Plan, FAO, G-77, IBRD, IDA, IFAD, IMF, NAM, UNESCO, UPU, UN, WHO

Economy

GDP: \$150 million (FY82/83), \$110 per capita; 1.4% real growth in FY82/83

Agriculture: rice, corn, barley, wheat, potatoes, fruit, spices

Major industries: cement, chemical products, mining, distilling, food processing, handicrafts

Electric power: $15,700\,\mathrm{kW}$ capacity (1984); 9 million kWh produced (1984), 6 kWh per capita

Bhutan (continued)

Exports: \$16.7 million (FY82/83); agricultural and forestry products, coal

Imports: total imports \$58.5 million (FY82/83); imports from India \$45.2 million (FY82/83); textiles, cereals, vehicles, fuels, machinery

Major trade partner: India

Budget: total receipts, \$53.6 million; expenditures, \$63.9 million (FY83/84 est.)

Monetary conversion rate: both ngultrums and Indian rupees are legal tender; 12.092 ngultrums=12.092 Indian rupees=US\$1 (October 1984)

Fiscal year: 1 April-31 March

Communications

Highways: 1,304 km total; 418 km surfaced, 515 km improved, 371 km unimproved earth

Freight carried: not available, very light traffic

Civil air: no major transport aircraft

Airfields: 2 total; 1 usable; 1 with permanentsurface runways 1,220-2,439 m

Telecommunications: facilities inadequate; 1,300 telephones (0.1 per 100 popl.); 11,000 est. radio sets; no TV sets; 20 AM stations; no TV stations

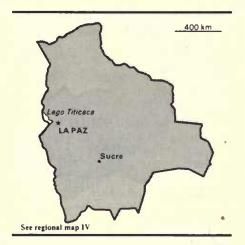
Defense Forces

Branches: Royal Bhutan Army

Military manpower: males 15-49, 350,000; 188,000 fit for military service; about 17,000 reach military age (18) annually

Supply: dependent on India

Bolivia



Land

1,098,581 km²; the size of Texas and California combined; 45% urban, desert, waste, or other; 40% forest; 11% pasture and meadow; 2% cultivated and fallow; 2% inland water

Land boundaries: 6,083 km

People

Population: 6,195,000 (July 1985), average annual growth rate 2.6%

Nationality: noun—Bolivian(s); adjective Bolivian

Ethnic divisions: 30% Quechua, 25% Aymara, 25-30% mixed, 5-15% European

Religion: 95% Roman Catholic; active Protestant minority, especially Methodist

Language: Spanish, Quechua, and Aymara (all official)

Literacy: est. 75%

Labor force: 1.7 million (1983); 47% agriculture, 23% services, 19% industry and commerce, 11% government

Organized labor: 150,000-200,000, concentrated in mining, industry, construction, and transportation

Government

Official name: Republic of Bolivia

Type: republic

Capital: La Paz (seat of government); Sucre (legal capital and seat of judiciary)

Political subdivisions: nine departments with limited autonomy

Legal system: based on Spanish law and Code Napoleon; constitution adopted 1967; constitution in force except where contrary to dispositions dictated by governments since 1969; legal education at University of San Andrés and several others; has not accepted compulsory ICJ jurisdiction

National holiday: Independence Day, 6 August

Branches: executive; bicameral legislature (National Congress—Senate and Chamber of Deputies); Congress began meeting again in October 1982; judiciary

Government leader: Hernán SILES Zuazo, President (since October 1982)

Suffrage: universal and compulsory at age 18 if married, 21 if single

Elections: presidential elections on 29 June 1980 were won by the UDP coalition candidate, Hernán Siles Zuazo; however, before the planned August inauguration, the government was overthrown by the military; a series of military leaders followed; in September 1982 the military moved to return the government to civilian rule; the 1980-elected congress met on 1 October and selected the winner of the 1980 presidential election, Hernán Siles Zuazo, to head the government; Siles was inaugurated on 10 October 1982

Political parties and leaders: all major parties have experienced problems with internal divisions but are now trying to prepare for the June 1985 elections. Nationalist Revolutionary Movement of the Left (MNRI), Hernán Siles Zuazo; Nationalist Revolutionary Movement (MNR), Víctor Paz Estenssoro; Movement of the Revolutionary Left (MIR), Jaime Paz Zamora; Bolivian

Botswana

Communist Revolutionary Party (PRIN), Juan Lechín Oquendo; National Democratic Action (ADN), Hugo Banzer Suárez; Bolivian Socialist Falange (FSB)

Voting strength: (1980 elections) UDP Democratic Popular Unity Front, a coalition of the MNRI, MIR, and PCB 38.5%; MNR 20.5%; ADN 16.8%

Member of: FAO, G-77, IADB, IAEA, IATP, IBRD, ICAO, ICO, IDA, IDB—Inter-American Development Bank, IFAD, IFC, ILO, IMF, INTELSAT, INTERPOL, ISO, ITC, ITU, IWC—International Wheat Council, LAIA and Andean Sub-Regional Group (created in May 1969 within LAIA, formerly LAFTA), NAM, OAS, PAHO, SELA, UN, UNESCO, UPU, WHO, WMO, WTO

Economy

GNP: \$4.9 billion (1983 est.), \$833 per capita; 80% private consumption, 12% public consumption, 8% gross domestic investment, -2.4% current account balance; 1983 est. growth, -12%

Agriculture: main crops—potatoes, corn, rice, sugarcane, coca, yucca, bananas, coffee; imports significant quantities of wheat

Major industries: mining, smelting, petroleum refining, food processing, textiles, and clothing

Electric power: 490,000 kW capacity (1984); 1.9 billion kWh produced (1984), 315 kWh per capita

Exports: \$778 million (f.o.b., 1983); natural gas, tin, silver, tungsten, zinc, antimony, lead, bismuth, gold, coffee, sugar, cotton

Imports: \$503 million (c.i.f., 1983); foodstuffs, chemicals, capital goods, pharmaceuticals, transportation

Major trade partners: exports—Argentina 48%, US 21%, EC 17%, Communist bloc 8%; imports—US 31%, EC 19%, Argentina 12%, Japan 11%, Brazil 10%, Communist bloc 10% (1983 prelim.)

Budget: \$284 million revenues, \$965 million expenditures (1983 est.)

Monetary conversion rate: 9,000 pesos=US\$1 (December 1983)

Fiscal year: calendar year

Communications

Railroads: 3,675 km total; 3,538 km meter gauge (1.000 m) and 32 km 0.760-meter gauge, all government owned, single track; 105 km meter gauge (1.000 m) privately owned

Highways: 38,830 km total; 1,300 km paved, 6,700 km gravel, 30,836 km improved and unimproved earth

Inland waterways: officially estimated to be 10,000 km of commercially navigable waterways

Pipelines: crude oil, 1,670 km; refined products, 1,495 km; natural gas, 580 km

Ports: none (Bolivian cargo moved through Arica and Antofagasta, Chile, and Matarani, Peru)

Civil air: 56 major transport aircraft

Airfields: 485 total, 427 usable; 9 with permanent-surface runways; 1 with runways over 3,659 m, 8 with runways 2,440-3,659 m, 119 with runways 1,220-2,439 m

Telecommunications: radio-relay system being expanded; improved international services; 144,300 telephones (2.6 per 100 popl.); 143 AM, 29 FM, 43 TV stations; 1 Atlantic Ocean INTELSAT station

Defense Forces

Branches: Bolivian Army, Bolivian Navy, Bolivian Air Force (literally, the Army of the Nation, the Navy of the Nation, the Air Force of the Nation)

Military manpower: males 15-49, 1,380,000; 903,000 fit for military service; 63,000 reach military age (19) annually

Military budget: estimated for fiscal year ending 31 December 1982, \$76.0 million; 12.3% of central government budget



Land

600,372 km²; slightly smaller than Texas; about 6% arable; less than 1% cultivated; mostly desert

Land boundaries: 3,774 km

People

Population: 1,068,000 (July 1985), average annual growth rate 3.3%

Nationality: noun—Motswana (sing.), Batswana (pl.); adjective—Botswana

Ethnic divisions: 94% Tswana, 5% Bushmen, 1% European

Religion: 40% indigenous beliefs, 15% Christian

Language: English (official), Setswana vernacular

Literacy: about 24% in English; about 35% in Tswana; less than 1% secondary school graduates

Labor force: about 400,000 total; 103,600 formal sector employees (1980-81); most others are engaged in cattle raising and subsistence agriculture; 40,000 formal sector employees spend at least six to nine months per year as wage earners in South Africa (1980); 12% unemployment (1983)

Organized labor: 16 trade unions organized

Botswana (continued)

Government

Official name: Republic of Botswana

Type: parliamentary republic; independent member of Commonwealth

Capital: Gaborone

Political subdivisions: 12 administrative districts

Legal system: based on Roman-Dutch law and local customary law; constitution came into effect 1966; judicial review limited to matters of interpretation; legal education at University of Botswana and Swaziland (two and one-half years) and University of Edinburgh (two years); has not accepted compulsory ICJ jurisdiction

National holiday: Independence Day, 30 September

Branches: executive—President appoints and presides over the Cabinet, which is responsible to National Assembly; bicameral legislature (National Assembly with 34 popularly elected members and four members elected by the 34 representatives; House of Chiefs with deliberative powers only); judicial—local courts administer customary law, High Court and subordinate courts have criminal jurisdiction over all residents, Court of Appeal has appellate jurisdiction

Government leader: Dr. Quett K. J. MASIRE, President (since July 1980)

Suffrage: universal adult at age 21

Elections: general elections held 8 September 1984

Political parties and leaders: Botswana Democratic Party (BDP), Quett Masire; Botswana National Front (BNF), Kenneth Koma; Botswana People's Party (BPP); Botswana Independence Party (BIP), Motsamai Mpho

Voting strength: (September 1984 election) Legislative Assembly—BDP, 28 seats; BNF, 5 seats; BPP, 1 seat Communists: no known Communist organization; Koma of BNF has long history of Communist contacts

Member of: AfDB, Commonwealth, FAO, G-77, GATT (de facto), IBRD, ICAO, IDA, IFAD, IFC, ILO, IMF, INTERPOL, ITU, NAM, OAU, SADCC, UN, UNESCO, UPU, WHO, WMO

Economy

GDP: \$722 million (1982); average annual real growth, 9.7% during 1976-82, 0% in FY81/82

Agriculture: principal crops are corn, sorghum, millet, cowpeas; livestock raised and exported; heavy dependence on imported food

Major industries: livestock processing; mining of diamonds, copper, nickel, coal, salt, soda ash, potash; tourism

Electric power: 105,000 kW capacity (1984); 651 million kWh produced (1984), 627 kWh per capita

Exports: \$640 million (f.o.b. 1983); diamonds, cattle, animal products, copper, nickel

Imports: \$740 million (c.i.f., 1983); foodstuffs, vehicles, textiles, petroleum products

Major trade partners: Switzerland, US, UK, other EC members of Southern African Customs Union

Budget: (FY83/84 est.) revenues \$420 million, expenditures \$460 million

Monetary conversion rate: 1.39 pula=US\$I (5 September 1984)

Fiscal year: 1 April-31 March

Communications

Railroads: 726 km I.067-meter gauge

Highways: 11,500 km total; 1,600 km paved; 1,700 km crushed stone or gravel; 5,177 km improved earth and 3,037 km unimproved earth

Civil air: 5 major transport aircraft

Airfields: 103 total, 95 usable; 9 with permanent-surface runways; 2 with runways 2,440-3,659 m, 24 with runways 1,220-2,439 m

Telecommunications: the small system is a combination of open-wire lines, radio-relay links, and a few radiocommunication stations; 16,700 telephones (I.8 per I00 popl.); 3 AM, 2 FM, 2 TV stations; 1 Indian Ocean satellite ground station

Defense Forces

Branches: Army, Air Wing, Botswana Police

Military manpower: males 15-49, 204,000; 108,000 fit for military service; 12,000 reach military age (18) annually

Military budget: for fiscal year ending 31 March 1982, \$26.6 million; 5% of central government budget

Brazil



Land

8,512,100 k2m; larger than contiguous US; 60% forest; 23% built-on area, waste, and other; 13% pasture; 4% cultivated

Land boundaries: 13,076 km

Water

Limits of territorial waters (claimed): 200 nm

Coastline: 7,491 km

People

Population: 137,502,000 (July 1985), average annual growth rate 2.3%

Nationality: noun—Brazilian(s); adjective— Brazilian

Ethnic divisions: Portuguese, Italian, German, Japanese, black, Amerindian; 55% white, 38% mixed, 6% black, 1% other

Religion: (1980) 89% Roman Catholic (nominal)

Language: Portuguese (official)

Literacy: 74%

Labor force: about 50 million in 1982, 29.9% agriculture, livestock, forestry, and fishing; 24.4% industry; 20.3% services, transportation, and communication; 9.4% commerce; 7.0% social activities; 4.1% public administration; 2.9% other; significant underemployment and unemployment

Organized labor: about 6 million (1982)

Government

Official name: Federative Republic of Brazil

Type: federal republic; military-backed presidential regime since April 1964

Capital: Brasilia

Political subdivisions: 23 states, 3 territories, federal district (Brasilia)

Legal system: based on Latin codes; dual system of courts, state and federal; constitution adopted 1967 and extensively amended in 1969; has not accepted compulsory ICJ jurisdiction

National holiday: Independence Day, 7 September

Branches: strong executive with very broad powers; bicameral legislature (National Congress—Senate, Chamber of Deputies; powers of the two bodies have been sharply reduced); 11-man Supreme Court

Government leader: José SARNEY, President (since April 1985)

Suffrage: compulsory over age 18, except illiterates; approximately 58,200,000 eligible to vote in 1982

Elections: Tancredo Neves indirectly elected by an electoral college composed of members of congress and delegates from the state legislatures, ending 20 years of military rule; died before assuming office

Political parties and leaders: progovernment before 15 March 1985 election—Democratic Social Party (PDS); Brazilian Democratic Movement Party (PMDB), Ulysses Guimaraes, president; four smaller parties are Workers Party (PT), Brazilian Labor Party (PTB), Democratic Labor Party (PDT), and Liberal Front Party (PFL)

Voting strength: (November 1982 federal and state elections) 37% then progovernment

PDS; 63% divided among four opposition parties (PMDB, PT, PTB, and PDT)

Communists: 6,000, less than 1,000 militants

Other political or pressure groups: liberal wing of the Catholic Church has been critical of military government's social and economic policies in recent years

Member of: FAO, G-77, GATT, IADB, IAEA, IBRD, ICAC, ICAO, ICO, IDA, IDB—Inter-American Development Bank, IFAD, IFC, IHO, ILO, IMF, IMO, INTELSAT, IPU, IRC, ISO, ITU, IWC—International Wheat Council, OAS, PAHO, SELA, UN, UNESCO, UPU, WHO, WIPO, WMO, WTO

Economy

GNP: \$211 billion, \$1,607 per capita (1983 est.); 15% gross investment, 83% consumption, 2% net foreign balance (1983 est.); real growth rate -3.3% (1983 est.)

Agriculture: main products—coffee, rice, corn, sugarcane, soybeans, cotton, manioc, oranges; nearly self-sufficient

Fishing: catch 828,656 metric tons (1981); exports, \$162 million (f.o.b., 1982); imports, \$80 million (f.o.b., 1982)

Major industries: textiles and other consumer goods, chemicals, cement, lumber, steel, motor vehicles, other metalworking industries, capital goods

Crude steel: 20.0 million metric tons capacity; 14.7 million metric tons produced (1983 est.)

Electric power: 41,300,000 kW capacity (1984); 160 billion kWh produced (1984), 1,191 kWh per capita

Exports: \$21.9 billion (f.o.b., 1983); soybeans, coffee, transport equipment, iron ore, steel products, chemicals, machinery, orange juice, shoes, sugar

Imports: \$15.4 billion (f.o.b., 1983); petroleum, machinery, chemicals, fertilizers, wheat, copper

Brazil (continued)

Major trade partners: exports—23% US, 7% Japan, 6% Netherlands, 5% FRG, 5% Italy, 4% France (1983 est.); imports—16% US, 14% Saudi Arabia, 13% Iraq, 5% Mexico, 5% FRG, 4% Venezuela, 4% Japan (1983)

Defense Forces

annually

Brazilian Air Force

Branches: Brazilian Army, Navy of Brazil,

Military budget: estimated for fiscal year ending 31 December 1985, \$3.5 billion; 8.5%

Military manpower: males 15-49, 34,539,000; 23,363,000 fit for military service: 1,465,000 reach military age (18)

of central government budget

Budget: (1983 est.) revenues, \$19.6 billion; expenditures, \$19.6 billion (Treasury budget only)

Monetary conversion rate: 2622 cruzeiros=US\$1 (31 October 1984)

Fiscal year: calendar year

Communications

Railroads: 24,600 km total; 22,450 km 1.000meter gauge, 1,750 km 1.600-meter gauge (890 km Carajas ore line to open in 1985), 200 km 1.435-meter standard gauge, 200 km 0.760-meter gauge; 879 km electrified

Highways: 1,399,440 km total; 83,965 km paved, 1,315,475 km gravel or earth

Inland waterways: 50,000 km navigable

Ports: 8 major, 23 significant minor

Pipelines: crude oil, 2,000 km; refined products, 465 km; natural gas, 257 km

Civil air: 176 major transport aircraft

Airfields: 3,975 total, 2,989 usable; 300 with permanent-surface runways; 1 with runways over 3,659 m; 22 with runways 2,440-3,659 m; 410 with runways 1,220-2,439 m

Telecommunications: good telecom system; extensive radio relay facilities; 2 Atlantic Ocean INTELSAT stations with total of 3 antennas; 60 domestic satellite stations; 8.54 million telephones (6.3 per 100 popl.); 1,485 AM, 150 FM, 200 TV stations; 3 coaxial submarine cables

Brunei



See regional map IX

Land

5,765 km²; slightly larger than Delaware; 75% forest; 22% industry, waste, urban, or other; 3% cultivable (of which only 10% is cultivated)

Land boundaries: 381 km

Water

Limits of territorial waters (claimed): 12 nm (200 nm fishing zone)

Coastline: 161 km

People

Population: 221,000 (July 1985), average annual growth rate 3.3%

Nationality: noun—Bruneian(s); adjective— Bruneian

Ethnic divisions: 70% Malay, 25% Chinese, 5% other

Religion: 60% Muslim (Islam official religion); 8% Christian; 32% other (Buddhist and animist)

Language: Malay official; English and Chinese

Literacy: 45%

Labor force: 68,128 (includes members of the Army); 63% trade and services; 23% manufacturing and construction; 11% agriculture, forestry, fishing, and mining (1981)

Organized labor: 2% of labor force

Government

Official name: State of Brunei Darussalam

Type: became independent 1 January 1984; constitutional sultanate

Capital: Bandar Seri Begawan

National holiday: National Day, 23 February

Political subdivisions: four administrative districts

Legal system: based on Islamic law; constitution promulgated by the Sultan in 1959

Branches: chief of state is Sultan (advised by appointed Privy Council), who appoints Executive Council and Legislative Council

Government leader: Sir HASSANAL Bolkiah, Sultan (since August 1968)

Suffrage: universal age 21 and over; threetiered system of indirect elections; popular vote cast for lowest level (district councilors)

Elections: last elections—March 1965; further elections postponed indefinitely

Political parties and leaders: antigovernment, exiled Brunei People's Party, A. M. N. Azahari, chairman

Communists: information not available (January 1985)

Member of: ASEAN, INTERPOL, OIC, UN

Economy

GDP: \$4.3 billion (1981 est.), \$21,625 per capita (1981)

Agriculture: main crops—rice, pepper; must import most food

Major industry: crude petroleum, liquefied natural gas, construction

Electric power: 153,000 kW capacity (1984); 470 million kWh produced (1984), 2,156 kWh per capita Exports: \$18.6 billion (f.o.b., 1981 est.); 95% crude oil, liquefied natural gas, and petroleum products

Imports: \$2.7 billion (c.i.f., 1981 est.); includes machinery and transport equipment, manufactured goods, food, chemicals, beverages and tobacco, mineral fuels and lubricants, rice and other agricultural goods

Major trade partners: exports of crude petroleum and liquefied natural gas to Japan; imports from Japan 30%, US 24%, UK 15%, Singapore 9%

Budget: (1979) revenues \$883 million, expenditures \$500 million, surplus \$383 million; 35% defense

Monetary conversion rate: 2.163 Brunei dollars=US\$ 1 (Setember 1984)

Fiscal year: calendar year

Communications

Railroads: 13 km 0.610-meter narrow gauge private line

Highways: 1,090 km total; 370 km paved (bituminous treated), with another 52 km under construction, 720 km gravel or unimproved

Inland waterways: 209 km; navigable by craft drawing less than 1.2 meters

Ports: 1 major (Muara), 4 minor

Pipelines: crude oil, 135 km; refined products, 418 km; natural gas, 920 km

Civil air: 3 major transport aircraft

Airfields: 2 total, 2 usable; 1 with permanentsurface runways; 1 with runways over 3,659 m; 1 with runways 1,220-2,439 m

Telecommunications: service throughout country is adequate for present needs; international service good to adjacent Sabah and Sarawak; radiobroadcast coverage good; 17,930 telephones (8.0 per 100 popl.); Radio Brunei broadcasts from 6 AM/FM stations and 1 TV station; 32,000 radio receivers; 1 satellite station

Defense Forces

Branches: Royal Brunei Armed Forces, including air wing, navy, and ground forces; British Gurkha Battalion; Royal Brunei Police; Gurkha Reserve Unit

Military manpower: males 15-49, 56,000; 34,000 fit for military service; about 3,000 reach military age (18) annually

Military budget: for fiscal year ending 31 December 1984, \$161 million; about 13.1% of central government budget

Bulgaria



Land

110,912 km²; slightly larger than Ohio; 41% arable; 33% forest; 15% other; 11% other agricultural

Land boundaries: 1,883 km

Water

Limits of territorial waters (claimed): 12 nm

Coastline: 354 km

People

Population: 8,980,000 (July 1985), average annual growth rate 0.2%

Nationality: noun—Bulgarian(s); adjective—Bulgarian

Ethnic divisions: 85.3% Bulgarian, 8.5% Turk, 2.6% Gypsy, 2.5% Macedonian, 0.3% Armenian, 0.2% Russian, 0.6% other

Religion: regime promotes atheism; religious background of population is 85% Bulgarian Orthodox, 13% Muslim, 0.8% Jewish, 0.7% Roman Catholic, 0.5% Protestant, Gregorian-Armenian and other

Language: Bulgarian; secondary languages closely correspond to ethnic breakdown

Literacy: 95% (est.)

Labor force: 3,997,615 (1983); 42.6% industry and commerce, 23.3% agriculture, 1.5% government, 32.6% other

Government

Official name: People's Republic of Bulgaria

Type: Communist state

Capital: Sofia

Political subdivisions: 27 okrugs (districts); capital city of Sofia has equivalent status

Legal system: based on civil law system, with Soviet law influence; new constitution adopted in 1971; judicial review of legislative acts in the State Council; legal education at University of Sofia; has accepted compulsory ICJ jurisdiction

National holiday: National Liberation Day, 9 September

Branches: legislative (National Assembly); judiciary, Supreme Court

Government leaders: Todor ZHIVKOV, Chairman, State Council (President and Chief of State; since July 1971); Georgi (Grisha) Stanchev FILIPOV, Chairman, Council of Ministers (Premier; since June 1981)

Suffrage: universal and compulsory over age 18

Elections: held every five years for National Assembly; last election held on 7 June 1981; 99.96% of the electorate voted

Political parties and leaders: Bulgarian Communist Party, Todor Zhivkov, General Secretary; Bulgarian National Agrarian Union, a puppet party, Petur Tanchev, secretary of Permanent Board

Communists: 825,811 party members (April 1981)

Mass organizations and front groups: Fatherland Front, Dimitrov Communist Youth Union, Central Council of Trade Unions, National Committee for Defense of Peace, Union of Fighters Against Fascism and Capitalism, Committee of Bulgarian Women, All-National Committee for Bulgarian-Soviet Friendship

Member of: CEMA, FAO, IAEA, ICAO, ILO, International Lead and Zinc Study Group, IMO, IPU, ITC, ITU, IWC—International Wheat Council, UN, UNESCO, UPU, WFTU, WHO, WIPO, WMO, WTO; Warsaw Pact, International Organization of Journalists, International Medical Association, International Radio and Television Organization

Economy

GNP: \$35.4 billion, 1983 (1981 dollars), \$3,977 per capita; 1983 real growth rate, 0.1%

Agriculture: mainly self-sufficient; main crops—grain, tobacco, fruits, vegetables, sheep, hogs, poultry, cheese, sunflower seeds

Fishing: catch 140,000 metric tons (1982)

Major industries: food processing, machine building, chemicals, metallurgical products, electronics, textiles and clothing

Shortages: some raw materials, metal prod-

Crude steel: 2.8 million metric tons produced (1983), 313 kg per capita

Electric power: 9,524,000 kW capacity (1984); 43.899 billion kWh produced (1984), 4,900 kWh per capita

Exports: \$11.9 billion (f.o.b., 1983); 48% machinery and equipment; 17% agricultural products; 11% fuels, mineral raw materials, and metals; 10% manufactured consumer goods; 14% other

Imports: \$11.9 billion (f.o.b., 1983); 46% fuels and minerals, 34% machinery and equipment, 5% chemicals, 4% manufactured consumer goods, 11% other (1982)

Major trade partners: \$23.3 billion in 1983; 57% with USSR, 21% with other Communist countries, 22% with non-Communist countries

Monetary conversion rate: 1.03 leva=US\$1 (June 1984)

Fiscal year: calendar year

Burkina Faso (formerly Upper Volta)

Communications

Railroads: 4,267 km total; all government owned (1980); about 4,022 km 1.435-meter standard gauge, 245 km narrow gauge; 654 km double track; 1,730 km electrified

Highways: 36,058 km total; 2,910 km trunk roads, 3,833 km class I concrete, asphalt, stone block; 5,910 km class II asphalt treated, gravel, crushed stone; 19,701 km class III earth; 3,704 km other (1983)

Inland waterways: 471 km (1981)

Pipelines: crude, 193 km; refined product, 418 km; natural gas, 1,120 km

Freight carried: rail—82.6 million metric tons, 18.1 billion metric ton/km (1983); highway—930 million metric tons, 16.0 billion metric ton/km (1983); waterway—4.8 million metric tons, 2.3 billion metric ton/km (excluding international transit traffic; 1983)

Ports: 3 major (Varna, Varna West, Burgas), 6 minor (1981); principal river ports are Ruse and Lom (1981)

Defense Forces

Branches: Bulgarian People's Army, Frontier Troops, Air and Air Defense Forces, Bulgarian Navy

Military manpower: males 15-49, 2,156,000; 1,809,000 fit for military service; 64,000 reach military age (19) annually

Ships: 2 submarines, 2 principal surface combatants, 3 patrol combatants, 2 mine warfare ships, 16 coastal patrol-river/roadstead craft, 25 amphibious warfare craft, 20 mine warfare craft, 1 underway replenishment ship, 1 fleet support ship, 2 other auxiliaries

Military budget: est. for fiscal year ending 31 December 1984, 1.1 billion leva; 6.2% of total budget



Land

240,200 km²; the size of Colorado; 50% pasture, 21% fallow, 10% cultivated, 9% forest and scrub, 10% waste and other

Land boundaries: 3,307 km

People

Population: 6,907,000 (July 1985), average annual growth rate 2.5%

Nationality: noun—Burkinabe; adjective— Burkinan

Ethnic divisions: more than 50 tribes; principal tribe is Mossi (about 2.5 million); other important groups are Gurunsi, Senufo, Lobi, Bobo, Mande, and Fulani

Religion: 65% indigenous beliefs, about 25% Muslim, 10% Christian (mainly Catholic)

Language: French (official); tribal languages belong to Sudanic family, spoken by 50% of the population

Literacy: 7%

Labor force: 90% agriculture; 10% industry, commerce, services, and government; about 30,000 are wage earners; about 20% of male labor force migrates annually to neighboring countries for seasonal employment

Organized labor: four principal trade union groups represent less than 1% of population

Government

Official name: Burkina Faso

Type: military; established by coup on 4 August 1983

Capital: Quagadougou

Political subdivisions: 30 provinces, 250 departments

Legal system: based on French civil law system and customary law

National holiday: Independence Day, 4 August

Branches: President is an army officer; military council of unknown number; 21-member military and civilian Cabinet; judiciary

Government leaders: Capt. Thomas SANKARA, President (since August 1983)

Suffrage: universal for adults

Elections: political process suspended; no talk of returning to constitutional rule

Political parties and leaders: all political parties banned following November 1980 coup

Communists: small Communist party front group; some sympathizers

Other political or pressure groups: committees for the defense of the revolution, watchdog/political action groups established by current regime throughout the country in both organizations and communities

Member of: AfDB, CEAO, EAMA, ECA, EIB (associate), Entente, FAO, GATT, G-77, IBRD, ICAO, IDA, IDB—Islamic Development Bank, IFAD, IFC, ILO, IMF, INTELSAT, INTERPOL, IPU, IRC, ITU, NAM, Niger River Commission, OAU, OCAM, OIC, UN, UNESCO, UPU, WCL, WFTU, WHO, WIPO, WMO, WTO

Economy

GDP: \$66 million (1984), \$157 per capita (1984); real growth, -1.3% (1983)

Burkina Faso (continued)

Agriculture: cash crops—peanuts, shea nuts, sesame, cotton; food crops—sorghum, millet, corn, rice; livestock; food deficiency

Fishing: catch 7,000 metric tons (1982 est.)

Major industries: agricultural processing plants, brewery, bottling, and brick plants; a few other light industries

Electric power: 55,000 kW capacity (1984); 134 million kWh produced (1984), 19 kWh per capita

Exports: \$110 million (f.o.b., 1983); livestock (on the hoof), peanuts, shea nut products, cotton, sesame

Imports: \$230 million (f.o.b., 1983); textiles, food, and other consumer goods, transport equipment, machinery, fuels

Major trade partners: Ivory Coast and Ghana; overseas trade mainly with France and other EC countries; preferential tariff to EC and franc zone countries

Aid: economic commitments—Western (non-US) countries, ODA and OOF (1970-82), \$1.5 billion; US authorized including Ex-Im (FY70-83) \$178 million; Communist countries (1970-83), \$54 million

Budget: (1983) revenue \$220 million, current expenditures \$148 million, development expenditures \$161 million

Monetary conversion rate: about 479.87 Communauté Financière Africaine (CFA) francs=US\$1 (December 1984)

Fiscal year: calendar year

Communications

Railroads: 1,173 km Ouagadougou to Abidjan (Ivory Coast line); 516 km meter gauge (1.00 m), single track in Burkina Faso

Highways: 16,500 km total; 967 km paved, 7,733 km improved, 7,800 km unimproved

Civil air: 1 major transport aircraft

Airfields: 54 total, 52 usable; 2 with permanent-surface runways; 2 with runways 2,440-3,659 m, 4 with runways 1,220-2,439 m

Telecommunications: all services only fair; radio relay, wire, radio communication stations in use; 8,600 telephones (under 0.14 per 100 popl.); 2 AM stations, 1 FM station, 1 TV station; 1 Atlantic Ocean INTELSAT station

Defense Forces

Branches: Army, Air Force

Military manpower: males 15-49, 1,540,000; 776,000 fit for military service; no conscription

Supply: mainly dependent on France, FRG, and UK

Military budget: for fiscal year ending 31 December 1984, \$26.9 million; about 18.1% of central government budget

Burma



Land

676,552 km²; nearly as large as Texas; 62% forest; 28% arable, of which 12% is cultivated: 10% urban and other

Land boundaries: 5,850 km

Water

Limits of territorial waters (claimed): 12 nm (24 nm security zone and 200 nm economic, including fishing, zone)

Coastline: 3,060 km

People

Population: 36,919,000 (July 1985), average annual growth rate 2.0%

Nationality: noun—Burmese; adjective—Burmese

Ethnic divisions: 72% Burman, 7% Karen, 6% Shan, 6% Indian, 3% Chinese, 2% Kachin, 2% Chin, 2% other

Religion: 85% Buddhist, 15% indigenous beliefs, Christian, or other

Language: Burmese; minority ethnic groups have their own languages

Literacy: 78%

Labor force: 14.19 million (1982/83); 63.6% agriculture, 12% government, 9.5% trade, 9.4% industry, 5.5% other

Organized labor: Workers' Asiayone or "association" (1.56 million members) and Peasants' Asiayone (7.83 million members) integrated into the country's sole political party

Government

Official name: Socialist Republic of the Union of Burma

Type: republic under 1974 constitution

Capital: Rangoon

Political subdivisions: seven divisions (predominantly Burman population) and seven states (based on ethnic minorities), subdivided into townships, village-tracts (rural), and wards (urban)

Legal system: People's Justice system and People's Courts instituted under 1974 constitution; legal education at Universities of Rangoon and Mandalay; has not accepted compulsory ICJ jurisdiction

National holiday: Independence Day, 4 January

Branches: Council of State rules through a Council of Ministers, National Assembly (Pyithu Hluttaw or People's Congress) has legislative power

Government leader: U SAN YU, President and Chairman of Council of State (since November 1981)

Suffrage: universal over age 18

Elections: National Assembly and local People's Councils elected in 1981

Political parties and leaders: governmentsponsored Burma Socialist Program Party only legal party; U Ne Win, party chairman

Communists: est. 15,000 (primarily as an insurgent group on the northeast frontier)

Other political or pressure groups: Kachin Independence Army; Karen Nationalist Union, several Shan factions (all insurgent groups)

Member of: ADB, Colombo Plan, FAO, G-77, GATT, IAEA, IBRD, ICAO, IDA, IFC, IHO, ILO, IMF, IMO, INTERPOL, IRC, ITU, UN, UNESCO, UPU, WHO, WMO

Economy

GDP: \$5.9 billion (1982/83, in current prices), \$166 per capita; real growth rate 6.5% (1982/83)

Agriculture: accounts for 64% of total employment and about 29% of GDP; main crops—paddy, pulses, sugarcane, beans, peanuts; almost 100% self-sufficient; most rice grown in deltaic land

Fishing: eatch 594,540 metric tons (1981)

Major industries: agricultural processing; textiles and footwear; wood and wood products; petroleum refining

Electric power: 818,000 kW capacity (1984); 1.7 billion kWh produced (1984), 47 kWh per capita

Exports: \$378.9 million (f.o.b., 1983); rice, teak, hardwoods, base metals, ores

Imports: \$735.5 million (f.o.b., 1983); machinery and transportation equipment, building materials, oil industry equipment

Major trade partners: exports—Singapore, Western Europe, China, UK, Japan; imports—Japan, Western Europe, Singapore, UK

Budget: (1982/83) \$4.7 billion est. revenues, \$5.3 billion expenditures, \$600 million deficit

Monetary conversion rate: 8.6052 kyats=US\$1 (September 1983)

Fiscal year: 1 April-31 March

Communications

Railroads: 4,353~km~total;~all~government~owned;~3,878~km~1.000-meter~gauge, 113~km~narrow-gauge~industrial~lines;~362~km~double~track

Highways: 27,000 km total; 3,200 km bituminous, 17,700 km improved earth or gravel, 6,100 km unimproved earth

Inland waterways: 12,800 km; 3,200 km navigable by large commercial vessels

Pipelines: crude, 530 km

Ports: 4 major, 6 minor

Civil air: about 17 major transport aircraft (including 3 helicopters)

Airfields: 89 total, 86 usable; 24 with permanent-surface runways; 2 with runways 2,440-3,659 m, 39 with runways 1,220-2,439 m

Telecommunications: provide minimum requirements for local and intercity service; international service is good; radiobroadcast coverage is limited to the most populous areas; 49,597 telephones (1982/83; 1 per 1,000 popl.); 1 AM station, no FM stations, 2 TV stations (December 1982); 1 ground satellite station

Defense Forces

Branches: Army, Navy, Air Force

Military manpower: eligible 15-49, 17,072,000; of the 8,515,000 males 15-49, 4,713,000 are fit for military service; of the 8,557,000 females 15-49, 4,722,000 are fit for military service; about 403,000 males and 393,000 females reach military age (18) annually; both sexes are liable for military service

Burundi



Land

27,834 km²; the size of Maryland; about 37% arable (about 66% cultivated); 23% pasture; 10% scrub and forest; 30% other

Land boundaries: 974 km

People

 $Population: 4,788,000 \ (July \ 1985), \ average \\ annual growth \ rate \ 2.6\%$

Nationality: noun—Burundian(s); adjective—Burundi

Ethnic divisions: Africans—85% Hutu (Bantu), 14% Tutsi (Hamitic), 1% Twa (Pygmy); other Africans include around 70,000 refugees, mostly Rwandans and Zairians; non-Africans include about 3,000 Europeans and 2,000 South Asians

Religion: about 67% Christian (62% Roman Catholic, 5% Protestant), 32% indigenous beliefs, about 1% Muslim

Language: Kirundi and French (official); Swahili (along Lake Tanganyika and in the Bujumbura area)

Literacy: 25%

Labor force: about 1.9 million (1983); 93% agriculture, 4% government, 1.5% industry and commerce, 1.5% services

Organized labor: sole group is the Union of Burundi Workers (UTB); by charter, membership is extended to all Burundi workers (informally); figures denoting "active membership" have been unobtainable

Government

Official name: Republic of Burundi

Type: republic; presidential system; previous military government overthrown in military coup in 1976

Capital: Bujumbura

Political subdivisions: 15 provinces, subdivided into arrondissements and communes according to a 1982 redistricting

Legal system: based on German and French civil codes and customary law; has not accepted compulsory ICJ jurisdiction

National holiday: Independence Day, I July

Branches: executive (President and Cabinet); judicial; legislature (National Assembly) reestablished in 1982

Government leader: Col. Jean-Baptiste BAGAZA, President and Head of State (since 1976)

Suffrage: universal adult

Elections: new constitution approved by national referendum in November 1981; election to National Assembly held in October 1982

Political parties and leaders: National Party of Unity and Progress (UPRONA), a Tutsi-led party, declared sole legitimate party in 1966; second national party congress held in 1984; Col. Jean-Baptiste Bagaza confirmed as party president for five-year term

Communists: no Communist party

Member of: Afdb, EAMA, ECA, FAO, G-77, GATT, IBRD, ICAO, ICO, IDA, IFAD, IFC, ILO, IMF, INTERPOL, ITU, NAM, OAU, UN, UNE SCO, UPU, WHO, WIPO, WMO, WTO

Economy

GDP: about \$1.12 billion (1983), \$247 per capita; 3% real growth rate (1983)

Agriculture: major cash crops—coffee, cotton, tea; main food crops—manioc, yams, peas, corn, sorghum, bananas, haricot beans

Major industries: light consumer goods such as blankets, shoes, soap; assembly of imports; public works construction; food processing

Electric power: 20,000 kW capacity (1984); 17 million kWh produced (1984), 3 kWh per capita

Exports: \$79 million (f.o.b., 1983); coffee (87%), tea, cotton, hides, skins

Imports: \$198 million (c.i.f., 1983); textiles, foodstuffs, transport equipment, petroleum products

Major trade partners: US, EC countries

Budget: (1983) revenue \$121.4 million, expenditure \$146.4 million

Monetary conversion rate: 120 Burundi francs=US\$ 1 (October 1984)

Fiscal year: calendar year

Communications

Railroads: none

 $Highways: 5,950 \ \mathrm{km}$ total; $2,500 \ \mathrm{km}$ gravel or laterite; $3,000 \ \mathrm{km}$ improved or unimproved earth

Inland waterways: Lake Tanganyika navigable for lake steamers and barges; 1 lake port at Bujumbura

Civil air: I major transport aircraft

Airfields: 8 total, 7 usable; 1 with permanentsurface runways; 1 with runways 2,440-3,659 m

Cambodia (formerly Kampuchea)

Telecommunications: sparse system of wire and low-capacity radio-relay links; about 6,000 telephones (0.1 per 100 popl.); 2 AM, 2 FM, no TV stations; 1 Indian Ocean satellite ground station

Defense Forces

Branches: Army (including naval and air units); paramilitary Gendarmerie

Military manpower: males 15-49, 1,091,000; 567,000 fit for military service; 53,000 reach military age (16) annually

Military budget: for fiscal year ending 31 December 1984, \$32.8 million; about 18.6% of central government budget



Land

181,035 km²; the size of Missouri; 74% forest; 16% cultivated; 10% built on, waste, and other

Land boundaries: 2,438 km

Water

Limits of territorial waters (claimed): 12 nm (economic, including fishing, 200 nm)

Coastline: about 443 km

People

Population: 6,249,000 (July 1985), average annual growth rate 2.1%

Nationality: noun—Cambodian(s); adjective—Cambodian

Ethnic divisions: 90% Khmer (Cambodian), 5% Chinese, 5% other minorities

Religion: 95% Theravada Buddhism, 5% other

Language: Khmer (official), French

Literacy: 48%

Government

Official name: Coalition Government of Democratic Cambodia (CGDK; composed of three resistance groups deployed along the Thai border); People's Republic of Cambodia (PRK; pro-Vietnamese, in Phnom Penh) Type: CGDK is nationalist coalition of one Communist and two non-Communist factions: PRK is Communist

Capital: Phnom Penh

Political subdivisions: 19 provinces

Legal system: Judicial Committee chosen by People's Representative Assembly in Democratic Cambodia; no information for PRK

National holiday: 17 April for both regimes

Branches: Cabinet, State Presidium, and some form of People's Representative Assembly in Democratic Cambodia; People's Revolutionary Council, various ministries, and a "National Congress" held in early 1979 and a second time in September 1979 in PRK

Government leaders: CGDK—Prince NORODOM SIHANOUK, President (since June 1982); SON SANN, Prime Minister; KHIEU SAMPHAN, Vice President (since December 1979); PRK—HENG SAMRIN, President (since January 1979); HUN SEN, Foreign Minister (since January 1979)

Suffrage: universal over age 18

Political parties and leaders: CGDK—Democratic Cambodia Khmer Communist Party dishanded December 1981, though chief political figure still former party chairman Pol Pot, Khmer People's National Liberation Front (KPNLF) under Son Sann, and National United Front for an Independent, Neutral, Peaceful, and Cooperative Cambodia under Prince Norodom Sihanouk; PRK—Cambodian Peoples Revolutionary Party, the Communist party installed by Vietnam in 1979, and Cambodian United Front for National Construction and Defense (KUFNCD)

Member of: ADB, Colombo Plan, ESCAP, FAO, G-77, GATT (de facto), IAEA, IBRD, ICAO, IDA, ILO, IMF, IMO, INTERPOL, IRC, ITU, Mekong Committee (inactive), NAM, UN, UNE SCO, UPU, WFTU, WHO, WMO, WTO for CGDK; none for PRK

Cambodia (continued)

Economy

GNP: no aggregate information available (January 1985)

Agriculture: mainly subsistence except for rubber plantations; main crops—rice, rubber, corn; food shortages—rice, meat, vegetables, dairy products, sugar, flour

Major industries: rice milling, fishing, wood and wood products

Shortages: fossil fuels

Electric power: 120,000 kW capacity (1984); 144 million kWh produced (1984), 23 kWh per capita

Exports: probably less than \$10 million est. (1983); natural rubber, rice, pepper, wood

Imports: probably less than \$30 million (1983); international food aid; Soviet bloc economic development aid—value unknown (post-1979)

Trade partners: Vietnam and USSR

Aid: economic commitments—US (FY70-82), \$709 million; other Western (1970-82), \$227 million; military (FY70-82)—US, \$1,260 million; Communist data not available

Budget: no budget data available since Communists took over government

Monetary conversion rate: 4 riels=US\$1 (1984)

Fiscal year: calendar year

Communications

Railroads: 612 km 1.000-meter gauge; government owned

Highways: 13,351 km total; 2,622 km bituminous, 7,105 km crushed stone, gravel, or improved earth; and 3,624 km unimproved earth; some roads in disrepair

Inland waterways: 3,700 km navigable all year to craft drawing 0.6 meters; 282 km navigable to craft drawing 1.8 meters

Ports: 2 major, 5 minor

Airfields: 34 total, 14 usable; 7 with permanent-surface runways; 2 with runways 2,440-3,659 m, 5 with runways 1,220-2,439 m

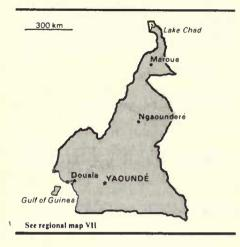
Telecommunications: service barely adequate for government requirements and virtually nonexistent for general public; international service limited to Vietnam and other adjacent countries; radiobroadcasts limited to 1 station; 1 TV station

Defense Forces

Branches: CGDK consists of National Armsy of Democratic Cambodia, Khmer Peoples National Liberation Front, and Sihanoukist National Army; PRK—People's Republic of Cambodia Armed Forces

Military manpower: males 15-49, 1,711,000; 919,000 fit for military service; about 80,000 reach military age (18) annually

Cameroon



Land

475,439 km²; somewhat larger than California; 50% forest; 18% meadow; 13% fallow; 4% cultivated; 15% other

Land boundaries: 4,554 km

Water

Limits of territorial waters (claimed): 50 nm

Coastline: 402 km

People

Population: 9,771,000 (July 1985), average annual growth rate 2.7%

Nationality: noun—Cameroonian(s); adjective—Cameroonian

Ethnic divisions: over 200 tribes of widely differing background; 31% Cameroon Highlanders, 19% Equatorial Bantu, 11% Kirdi, 10% Fulani, 8% Northwestern Bantu, 7% Eastern Nigritic, 13% other African, less than 1% non-African

Religion: over one-half indigenous beliefs, one-third Christian, one-sixth Muslim

Language: English and French (official), 24 major African language groups

Literacy: 65%

Labor force: (1983) 74.4% agriculture, 11.4% industry and transport, 9.7% other services

Organized labor: under 45% of wage labor force

Government

Official name: United Republic of Cameroon

Type: unitary republic; one-party presidential regime

Capital: Yaoundé

Political subdivisions: 10 provinces further divided into departments, arrondissements, districts

Legal system: based on French civil law system, with common law influence; unitary constitution adopted 1972; judicial review in Supreme Court, when a question of constitutionality is referred to it by the President of the Republic; has not accepted compulsory ICJ jurisdiction

National holiday: National Day, 20 May

Branches: executive (President), legislative (National Assembly), and judicial (Supreme Court)

Government leader: Paul BIYA, President (since November 1982)

Suffrage: universal over age 21

Elections: parliamentary elections held May 1983; presidential elections held January 1984

Political parties and leaders: single party, Cameroon National Union (UNC), instituted in 1966, Paul Biya, president

Communists: no Communist party or significant number of sympathizers

Other political or pressure groups: Cameroon People's Union (UPC), remains an illegal group with its factional leaders in exile

Member of: AfBD, EAMA, ECA, EIB (associate), FAO, G-77, GATT, IAEA, IBRD, ICAC, ICAO, ICO, IDA, IDB—Islamic

Development Bank, IFAD, IFC, ILO, IMF, IMO, INTELSAT, INTERPOL, IPU, ISO, ITU, Lake Chad Basin Commission, NAM, Niger River Commission, OAU, OIC, UDEAC, UN, UNESCO, UPU, WHO, WIPO, WMO, WTO

Economy

GDP: \$6.7 billion (1983), about \$724 per capita; real annual growth rate, 5.0% (1983)

Agriculture: commercial and food crops—coffee, cocoa, timber, cotton, rubber, bananas, peanuts, palm oil and palm kernels; root starches, livestock, millet, sorghum, and rice

Fishing: 23,000 metric tons (1982/83)

Major industries: crude oil; small aluminum plant, food processing, and light consumer goods industries; sawmills

Electric power: 569,000 kW capacity (1984); 1.793 billion kWh produced (1984), 188 kWh per capita

Exports: \$1.904 billion (f.o.b., 1983); crude oil, cocoa, coffee, timber, aluminum, cotton, natural rubber, bananas, peanuts, tobacco, and tea

Imports: \$1.100 billion (f.o.b., 1982); consumer goods, machinery, transport equipment, alumina for refining, petroleum products, food and beverages

Major trade partners: most trade with France, other EC countries, and the US

Budget: (1984 est.) revenues \$1,777 million, current expenditures \$1,696 million

Monetary conversion rate: 417.4 Communauté Financière Africaine francs=US\$1 (October 1983)

Fiscal year: 1 July-30 June

Communications

Railroads: 1,173 km total; 858 km I.000meter gauge, I45 km 0.600-meter gauge Highways: approximately 65,000 km total; including 2,500 km bituminous, 7,000 km gravel and earth, 7,400 km improved earth, 28,000 km unimproved

Inland waterways: 2,090 km; of decreasing importance

Ports: I major (Douala), 3 minor

Civil air: 6 major transport aircraft

Airfields: 58 total, 54 usable; 7 with permanent-surface runways; 4 with runways 2,440-3,659 m, 22 with runways 1,220-2,439 m

Telecommunications: good system of open wire and radio relay; 30,000 telephones (0.3 per 100 popl.); 10 AM, 1 FM, no TV stations; I Atlantic Ocean satellite station; planned TV network

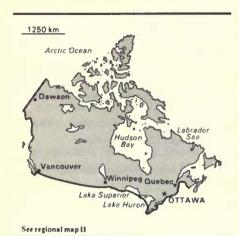
Defense Forces

Branches: Army, Navy, Air Force; paramilitary Gendarmerie

Military manpower: males 15-49, 2,170,000; 1,092,000 fit for military service; about 90,000 reach military age (18) annually

Military budget: for fiscal year ending 30 June 1984, \$85.4 million; 10.7% of central government budget

Canada



Land

9,976,139 km²; slightly larger than the US; 44% forest; 42% waste or urban; 8% inland water; 4% cultivated; 2% meadow and pasture

Land boundaries: 9,010 km

Water

Limits of territorial waters (claimed): 12 nm (fishing 200 nm)

Coastline: 90,908 km

People

Population: 25,399,000 (July 1985), average annual growth rate 1.0%

Nationality: noun—Canadian(s); adjective—Canadian

Ethnic divisions: 45% British Isles origin, 29% French origin, 23% other European, 1.5% indigenous Indian and Eskimo

Religion: 46% Roman Catholic, 18% United Church, 12% Anglican

Language: English and French official

Literacy: 99%

Labor force: 12.2 million (December 1983); 68% services (37% government, 23% trade and finance, 8% transportation), 18% manufacturing, 6% construction, 4% agriculture, 5% other; 11.9% unemployment (1983 average); II.1% unemployment (December 1983)

Organized labor: 33% of labor force

Government

Official name: Canada

Type: federal state recognizing Elizabeth II as sovereign

Capital: Ottawa

Political subdivisions: 10 provinces and 2 territories

Legal system: based on English common law, except in Quebec, where civil law system based on French law prevails; constitution as of 1982 (formerly British North America Act of 1867 and various amendments); accepts compulsory ICJ jurisdiction, with reservations

National holiday: Canada Day, 1 July

Branches: federal executive power vested in cabinet collectively responsible to House of Commons, and headed by Prime Minister; federal legislative authority resides in Parliament (282 seats) consisting of Queen represented by Governor General, Senate, and House of Commons; judges appointed by Governor General on the advice of the government; Supreme Court is highest tribunal

Government leaders: Brian MULRONEY, Prime Minister (since September 1984); Jeanne SAUVE, Governor General (since May 1984)

Suffrage: universal over age 18

Elections: legal limit of five years; but in practice usually held within four years; last election September 1984; voter turnout, 72%

Political parties and leaders: Liberal, John Turner; Progressive Conservative, Brian Mulroney; New Democratic, Edward Broadbent

Voting strength: (1984 election) Progressive Conservative, 50%; Liberal, 28%; New Democratic Party, 19%; parliamentary seats as of December 1984—Progressive Conservative (121), Liberal (40), New Democratic Party (30), independent (1) Communists: approx. 2,000

Member of: ADB, Colombo Plan, Commonwealth, DAC, FAO, GATT, IAEA, IBRD, ICAO, ICES, ICO, ICRC, IDA, IDB—Inter-American Development Bank, IEA, IFAD, IFC, IHO, ILO, International Lead and Zinc Study Group, IMF, IMO, INTELSAT, INTERPOL, IPU, ISO, ITC, ITU, IWC—International Whaling Commission, IWC—International Wheat Council, NATO, OAS (observer), OECD, PAHO, UN, UNCTAD, UNESCO, UPU, WHO, WIPO, WMO, WSG

Economy

GNP: \$313.6 billion (1983), \$12,592 per capita (1983); 58.7% consumption, 19.9% investment, 21.5% government, 0.2% net foreign trade; —.3% change in inventories; real growth rate 3.2% (1976-83)

Agriculture: main products—livestock, grains (principally wheat), dairy products, feedgrains, oilseeds, tobacco; food shortages—fresh fruits and vegetables

Fishing: catch 1.39 million metric tons (1982)

Major industries: processed and unprocessed minerals, food products, wood and paper products, transportation equipment, chemicals, fish products, petroleum and natural gas

Shortages: rubber, rolled steel, fruits, precision instruments

Crude steel: 12.7 million metric tons produced (1983)

Electric power: 92,725,000 kW capacity (1984); 419.118 billion kWh produced (1984), 16,670 kWh per capita

Exports: \$82.835 billion (f.o.b., 1983; principal items transportation equipment, wood and wood products including paper, ferrous and nonferrous ores, crude petroleum, wheat; Canada is a major food exporter

Imports: \$72.267 billion (f.o.b., 1983); principal items transportation equipment, machinery, crude petroleum, communication equipment, textiles, steel, fabricated metals, office machines, fruits and vegetables

Cape Verde

Major trade partners: imports—71.6% US, 5.9% Japan, 2.4% UK; exports—72.7% US, 5.0% Japan, 2.7% UK, 2.0% USSR (1983)

Aid: economic—(received US, \$1.8 billion Ex-Im Bank, FY70-81); Canada commitments to LDCs, bilateral ODA and OOF, \$14.2 billion (1970-82)

Budget: total revenues \$61.68 billion; current expenditures \$80.82 billion; budget deficit \$19.14 billion (1983)

Monetary conversion rate: 1.322 C\$=US\$1 (2 January 1985)

Fiscal year: 1 April-31 March

Communications

Railroads: 66,372 km total; 65,096 km 1.435-meter standard gauge, 63 km electrified; 1,131 km 1.067-meter gauge (in Newfoundland); 145 km 0.914-meter gauge

Highways: 884,272 km total; 712,936 km surfaced (250,023 km paved), 171,336 km earth

Inland waterways: 3,000 km

Pipelines: oil, 23,564 km total crude and refined; natural gas, 74,980 km

Ports: 13 major, numerous minor

Civil air: 636 major transport aircraft

Airfields: 1,557 total, 1,328 usable; 395 with permanent-surface runways; 4 with runways over 3,659 m, 30 with runways 2,440-3,659 m, 323 with runways 1,220-2,439 m

Telecommunications: excellent service provided by modern telecom media; 16.2 million telephones (67.1 per 100 popl.); countrywide AM, FM, and TV coverage, including 630 AM, 80 FM, 500 TV stations; 6 coaxial submarine cables; 3 satellite stations with total of 5 antennas and 100 domestic satellite stations

Defense Forces

Branches: Mobile Command, Maritime Command, Air Command, Communications Command, Canadian Forces Europe, Training Command

Military manpower: males 15-49, 7,028,000; 6,014,000 fit for military service; 197,000 reach military age (17) annually

Military budget: for fiscal year ending 31 March 1983 the defense budget was \$6.6 billion; about 9.7% of central government budget



Land

4,040 km², divided among 10 islands and several islets: slightly larger than Rhode Island

Water

Limits of territorial waters: 12 nm (economic, including fishing, 200 nm)

Coastline: 965 km

People

Population: 315,000 (July 1985), average annual growth rate 2.0%

Nationality: noun—Cape Verdean(s); adjective—Cape Verdean

Ethnic divisions: about 71% Creole (mulatto); 28% African; 1% European

Religion: Catholicism, fused with local superstitions

Language: Portuguese and Crioulo, a blend of Portuguese and West African words

Literacy: 37%

Labor force: bulk of population engaged in subsistence agriculture

Government

Official name: Republic of Cape Verde

Type: republic

Capital: Praia

Cape Verde (continued)

Political subdivisions: 10 islands

Legal system: based on constitution

National holiday: Independence Day, 5 July

Branches: National People's Assembly, 56 members; the official party is the supreme political institution

Government leaders: Aristides PEREIRA, President (since July 1975); Pedro PIRES, Prime Minister (since July 1975)

Suffrage: universal over age 15

Elections: National Assembly election held December 1980, the first since independence

Political parties and leaders: only legal party, African Party for Independence of Cape Verde (PAICV), led by Aristides Pereira, secretary general; PAICV established in January 1981 to replace the former ruling party in both Cape Verde and Guinea Bissau, the African Party for the Independence of Guinea-Bissau and Cape Verde (PAIGC), in protest of the November 1980 coup in Guinea-Bissau

Communists: a few Communists, some sympathizers

Member of: FAO, G-77, GATT (de facto), IBRD, ICAO, IDA, IFAD, ILO, IMF, IMO, INTELSAT, IPU, ITU, NAM, OAU, UN, UNESCO, UPU, WHO, WMO

Economy

GNP: \$106 million (1982 prov.); \$353 per capita GNP (1982); 0% growth rate (1978)

Agriculture: main crops—corn, beans, manioc, sweet potatoes; barely self-sufficient in food

Fishing: catch 10,381 metric tons (1982); largely undeveloped but provides major source of export earnings

Major industries: salt mining

Electric power: 14,000 kW capacity (1984); 15 million kWh produced (1984); 50 kWh per

Exports: \$1.6 million (f.o.b., 1983); fish, bananas, salt, flour

Imports: \$68.1 million (c.i.f., 1983); petroleum products, corn, rice, machinery, textiles

Major trade partners: Portugal, UK, Japan, African neighbors

Budget: \$20.4 million public revenue, \$26.7 million current expenditures (1984)

Monetary conversion rate: 89.27 escudos=US\$1 (November 1984)

Fiscal year: calendar year

Communications

Ports: 2 major (Mindelo and Praia), 2 minor

Civil air: 2 major transport aircraft

Airfields: 6 total, 6 usable; 4 with permanentsurface runways; 1 with runways 2,440-3,659 m, 4 with runways 1,220-2,439 m

Telecommunications: interisland radiorelay system, HF radio to mainland Portugal and Guinea-Bissau, about 1,740 telephones (0.6 per 100 popl.); 2 FM 2 AM stations; 1 small TV station; 2 coaxial submarine cables; 1 Atlantic Ocean satellite ground station

Defense Forces

Branches: People's Revolutionary Armed Forces (FARP); Army, Navy, and Air Force are separate components of FARP

Military manpower: males 15-49, 86,000; 50,000 fit for military service

Military budget: for fiscal year ending 31 December 1980, \$15 million; about 5% of central government budget

Central African Republic

Bouar Bangul See regional map VII

Land

622,984 km²; slightly smaller than Texas; 80-85% meadow, fallow, vacant arable land, urban, or waste; 10-15% cultivated; 5% dense forest

Land boundaries: 4,981 km

People

Population: 2,667,000 (July 1985), average annual growth rate 2.8%

Nationality: noun—Central African(s); adjective—Central African

Ethnic divisions: approximately 80 ethnic groups, the majority of which have related ethnic and linguistic characteristics; 34% Baya, 28% Banda, 10% Sara, 9% Mandjia, 9% Mboum, 7% M'Baka; 6,500 Europeans, of whom 3,600 are French

Religion: 25% Protestant, 25% Roman Catholic, 24% indigenous beliefs, 10% Muslim; animistic beliefs and practices strongly influence the Christian majority

Language: French (official); Sangho, lingua franca and national language

Literacy: est. 33%

Labor force: 1,320,000 (1983); 88% agriculture, 4% industry and commerce, 4% services, 4% government; approximately 64,000 salaried workers

Organized labor: 1% of labor force

Government

Official name: Central African Republic

Type: republic, under military rule since September 1981

Capital: Bangui

Political subdivisions: 14 prefectures, 47 subprefectures

Legal system: based on French law; constitution, which was approved in February 1981 referendum, was suspended after September 1981 military takeover; judiciary, Supreme Court, court of appeals, criminal court, and numerous lower courts

National holiday: Independence Day, 13 August; National Day, 1 December

Branches: Gen. André-Dieudonné Kolingba is Chief of State and President of the Military Committee for National Recovery, which replaced the Council of Ministers; no legislature; separate judiciary

Government leader: Gen. André-Dieudonné KOLINGBA, Chief of State and President of the Military Committee for National Recovery (since September 1981)

Suffrage: universal over age 21

Elections: none scheduled

Political parties and leaders: political parties were banned in September 1981

Communists: no Communist party; small number of Communist sympathizers

Member of: AfDB, Conference of East and Central African States, EAMA, ECA, FAO, G-77, GATT, IBRD, ICAO, ICO, IDA, IFAD, ILO, IMF, INTELSAT, INTERPOL, ITU, NAM, OAU, OCAM, UDEAC, UEAC, UN, UNESCO, UPU, WHO, WIPO, WMO

Economy

GDP: \$616 million (1983), \$244 per capita, -2.3% real growth (1983)

Agriculture: commercial—cotton, coffee, peanuts, sesame, wood; main food crops manioc, corn, peanuts, rice, potatoes

Major industries: sawmills, brewery, diamond mining and splitting

Electric power: 46,000 kW capacity (1984); 80 million kWh produced (1984), 30 kWh per capita

Exports: \$113.6 million (f.o.b., 1983); cotton, coffee, diamonds, timber

Imports: \$136.5 million (f.o.b., 1983 est.); textiles, petroleum products, machinery, electrical equipment, motor vehicles, chemicals, pharmaceuticals

Major trade partners: exports—France, Belgium, Japan, US; imports—France and other EC countries, Japan, Algeria, Yugoslavia

Budget: (1983) revenues \$95.3 million; current expenditures \$113.7 million; official foreign debt \$268.1 million (1983)

Monetary conversion rate: 422.25 Communauté Financière Africaine (CFA) francs=US\$1 (February 1984)

Fiscal uear: calendar year

Communications
Railroads: none

Highways: 20,560 km total; 454 km bituminous, 10,196 km improved earth, 12,690 km unimproved earth

Inland waterways: 7,000 km; traditional trade carried on by means of shallow-draft dugouts on the extensive system of rivers and streams

Civil air: 3 major transport aircraft

Airfields: 67 total, 59 usable; 4 with permanent-surface runways; 2 with runways 2,440-3,659 m, 21 with runways 1,220-2,439 m

Telecommunications: facilities are meager; network is composed of low-capacity, low-powered radiocommunication stations and

radio-relay links; 6,000 telephones (0.2 per 100 popl.); 1 AM station, 1 FM station, 1 TV station; 1 Atlantic Ocean satellite ground station

Defense Forces
Branches: Army, Air Force

Military manpower: males 15-49, 586,000; 303,000 fit for military service

Supply: mainly dependent on France, but has received equipment from Israel, Italy, USSR, FRG, South Korea, and PRC

Military budget: for fiscal year ending 31 December 1983; \$12.2 million; about 14.5% of central government budget



Land

1,284,000 km²; four-fifths the size of Alaska; 35% pasture; 17% arable; 2% forest and scrub; 46% other use and waste

Land boundaries: 5,987 km

People

Population: 5,246,000 (July 1985), average annual growth rate 2.5%

Nationality: noun—Chadian(s); adjective—Chadian

Ethnic divisions: some 200 distinct ethnic groups, including Muslims (Arabs, Toubou, Fulani, Kotoko, Hausa, Kanembou, Baguirmi, Boulala, and Maba) in the north and center and non-Muslims (Sara, Mayo-Kebbi, and Chari) in the south; some 150,000 nonindigenous, 3,000 of them French

Religion: 52% Muslim, 43% indigenous beliefs, 5% Christian

Language: French official; Chadian Arabic is lingua franca in north, Sara and Sangho in south; more than 100 different languages and dialects are spoken

Literacy: about 20%

Labor force: 85% agriculture (engaged in unpaid subsistence farming, herding, and fishing)

Organized labor: about 20% of wage labor force

Government

Official name: Republic of Chad

Type: republic

Capital: N'Djamena

Political subdivisions: 14 prefectures

Legal system: based on French civil law system and Chadian customary law; constitution adopted 1962; constitution suspended and National Assembly dissolved April 1975; Fundamental Act, a quasi-constitution decreed in October 1982, provides juridical framework whereby decrees are promulgated by the president; judicial review of legislative acts in theory a power of the Supreme Court; has not accepted compulsory ICJ jurisdiction

National holiday: 13 April

Branches: presidency; Council of Ministers; National Consultative Council

Government leaders: Hissein HABRE, President (since June 1982)

Suffrage: universal over age 18

Elections: none planned

Political parties and leaders: National Union for Independence and Revolution (UNIR) established June 1984 with Habré as president; numerous dissident groups

Communists: no front organizations or underground party; probably a few
Communists and some sympathizers

Other political or pressure groups: the development of a stable government continues to be hampered by prolonged tribal and regional antagonisms; ex-President Goukouni Weddeye heads a rebel government, with Libyan backing, that has driven Habré's forces out of the northern third of Chad

Member of: AfDB, CEAO, Conference of East and Central African States, EAMA, ECA, EEC (associate), FAO, G-77, GATT, IBRD, ICAC, ICAO, IDA, IDB—Islamic Development Bank, IFAD, ILO, IMF, INTELSAT, INTERPOL, ITU, Lake Chad Basin Commission, NAM, OAU, OCAM, OIC, UN, UNESCO, UPU, WHO, WIPO, WMO

Economy

During the last decade droughts and plagues of locusts have caused widespread food shortages, and years of civil war have devasted the economy; reliable current economic data are unavailable

GDP: \$500 million (1980), \$110 per capita (1980); estimated real annual growth rate 0.6% (1971-81)

Agriculture: commercial—cotton, gum arabic, livestock, peanuts, fish; food crops—millet, sorghum, rice, sweet potatoes, yams, cassava, dates; imports food

Fishing: catch 115,000 metric tons (1982 est.)

Major industries: agricultural and livestock processing plants (cotton textile mill, slaughterhouses, brewery), natron

Electric power: 25,000 kW capacity (1984); 43 million kWh produced (1984), 8 kWh per capita

Exports: \$45.8 million (1983); cotton 75%, meat, fish, animal products

Imports: \$84.0 million (1983); cement, petroleum, flour, sugar, tea, machinery, textiles, motor vehicles

Major trade partners: imports—50% Nigeria, 13% Netherlands Antilles, 8% France, 7% Cameroon, 5% Gabon; exports—37% Nigeria, 10% Portugal, 9% France, 8% FRG, 6% Cameroon

Budget: (1978 est.) public revenue \$67.4 million, current revenue \$89.0 million

Monetary conversion rate: 422.25 Communauté Financière Africaine (CFA) francs=US\$1 (February 1984)

Fiscal year: calendar year

Chile

Communications
Railroads: none

Highways: 27,505 km total; 242 km bituminous, 4,385 km gravel and laterite, and remainder unimproved

Inland waterways: approximately 2,000 km navigable

Civil air: 3 major transport aircraft

Airfields: 73 total, 66 usable; 5 with permanent-surface runways; 1 with runways 2,440-3,659 m, 30 with runways 1,220-2,439 m

Language: French (official); Sangho, lingua franca and national language

Telecommunications: fair system of radiocommunication stations for intercity links; satellite ground station; 5,000 telephones (0.1 per 100 popl.); 1 FM, 3 AM stations; many facilities inoperative

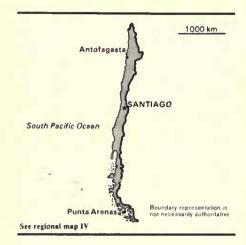
Defense Forces

Branches: Army, Air Force, paramilitary Gendarmerie, Presidential Guard

Military manpower: males 15-49, 1,197,000; 618,000 fit for military service; about 49,000 reach military age (20) annually

Supply: primarily dependent on France

Military budget: for fiscal year ending 31 December 1984, \$8.7 million; about 25% of total budget



Land

756,945 km²; larger than Texas; 47% barren mountain, desert, and urban; 29% forest; 15% permanent pasture, meadow; 7% other arable; 2% cultivated

Land boundaries: 6,325 km

Water

Limits of territorial waters (claimed): 3 nm (fishing 200 nm)

Coastline: 6,435 km

People

Population: 11,882,000 (July 1985), average annual growth rate 1.5%

Nationality: noun—Chilean(s); adjective—Chilean

Ethnic divisions: 95% European and European-Indian, 3% Indian, 2% other

Religion: 89% Roman Catholic, 11% Protestant

Language: Spanish

Literacy: 90% (1978)

Labor force: 3.0 million total employment (1982); 33% industry and commerce; 31% services; 9% agriculture, forestry, and fishing; 9% mining; 5% construction

Organized labor: 12% of labor force organized into labor unions (1982)

Government

Official name: Republic of Chile

Type: republic

Capital: Santiago

Political subdivisions: 12 regions plus one metropolitan district, 41 provincial subdivisions

Legal system: based on Code 1857 derived from Spanish law and subsequent codes influenced by French and Austrian law; current constitution came into effect in March 1981; the constitution provides for continued direct rule until 1989, with a phased return to full civilian rule by 1997; judicial review of legislative acts in the Supreme Court; legal education at University of Chile, Catholic University, and several others; has not accepted compulsory ICJ jurisdiction

National holiday: Independence Day, 18 September

Branches: four-man Military-Police Junta, which exercises constituent and legislative powers and has delegated executive powers to President of Junta; the President has announced a plan for transition from military to civilian rule by 1989; National Congress (Senate, House of Representatives) dissolved; civilian judiciary remains

Government leaders: Gen. Augusto PINO-CHET Ugarte, President (since September 1973); Adm. José Toribio MERINO Castro (since September 1973), Air Force Maj. Gen. Fernando MATTHEI Aubel (since July 1978), Carabinero Gen. César MENDOZA Durán (since September 1973), Army Lt. Gen. César BENAVIDES Escobar (since March 1981), Junta members

Suffrage: none

Elections: prohibited by decree; all electoral registers were destroyed in 1974

Chile (continued)

Political parties and leaders: all political parties are officially recessed or outlawed, but they have been allowed to function on a very limited basis since 1982; National Party (PN), Patricio Philips; Independent Democratic Union (UDI), Sergio Fernández: National Unity Movement (MUN), Andrés Allamand; Movement of National Action (MAN), Federico Willoughby: Radical Party (PR), Enrique Silva Cimma; Social Democratic Party (PSD), Luis Bossay; Christian Democratic Party (PDC), Gabriel Valdés; Republican Right, Hugo Zepeda; Socialist Party, Ramón Silva Ulloa and Julio Stuardo (the PR, PSD, PDC, Republican Right, and some elements of the Socialist Party form the Democratic Alliance [AD]); Movement of Unitary Popular Action (MAPU); Movement of Unitary Popular Action-Workers/ Peasants (MAPU-OC), Blas Tomic and Oscar Garretón Purcell: Christian Left (IC), Luis Maira; Communist Party of Chile (PCCh), Luis Corvalán Lepe (in exile); Socialist Party—Almeyda faction (PSCh/Alm), Clodomiro Almeyda (in exile); Socialist Party—Altamirano faction (PSCh/Alt), Carlos Altamirano (in exile); Movement of the Revolutionary Left (MIR), Andrés Pascal Allende (in exile); the MIR, PSCh/Alm, and PCCh form the leftist Popular Democratic Movement (MDP)

Voting strength: (1970 presidential election) 36.6% Popular Unity coalition, 35.3% conservative independent, 28.1% Christian Democrat; (1973 congressional election) 44% Popular Unity coalition, 56% Democratic Confederation (PDC and PN)

Communists: 248,000 when PCCh was legal in 1973; active militants now estimated at about 20,000

Other political or pressure groups: United Democratic Command (CUD), a social grouping of 300 labor organizations and other groups, dominated by the PCCh; labor—National Workers Command (CNT), includes trade unionists from the country's five largest labor confederations; Roman Catholic Church

Member of: CIPEC, ECOSOC, FAO, G-77, GATT, IADB, IAEA, IBRD, ICAO, IDA, IDB—Inter-American Development Bank, IFAD, IFC, IHO, ILO, IMF, IMO, INTELSAT, INTERPOL, IPU, ITU, LAIA, OAS, PAHO, SELA, UN, UNESCO, UPU, WHO, WIPO, WMO, WSG, WTO

Economy

GDP: \$23.6 billion (1982), \$2,178.1 per capita; 77% private consumption, 14.8% government consumption; 9.9% gross investment, 1.7% net foreign balance; real-growth rate 14.3% (1982)

Agriculture: main crops—wheat, potatoes, corn, sugar beets, onions, beans, fruits; net agricultural importer

Fishing: catch 4 million metric tons (1982); exports \$307.1 million (1983)

Major industries: copper, other minerals, foodstuffs, fish processing, iron and steel, pulp, paper, and forestry products

Crude steel: 765.0 billion metric tons capacity (1980); 715,600 metric tons produced (1980)

Electric power: 3,250,000 kW capacity (1984); 12.5 billion kWh produced (1984), 1,072 kWh per capita

Exports: \$3.7 billion (f.o.b., 1983); copper, molybdenum, iron ore, paper products, fishmeal, fruits, wood products

Imports: \$2.7 billion (f.o.b., 1983); petroleum, sugar, wheat, capital goods, vehicles

Major trade partners: exports—28% US, 13% FRG, 9% Japan, 5% UK, 4% Brazil (1983); imports—24% US, 6% Brazil, 6% FRG, 5% Japan, 2% Venezuela (1983)

Budget: revenues, \$4.1 billion; expenditures, \$4.4 billion (1982)

Monetary conversion rate: 128 pesos=US\$1 (January 1985)

Fiscal year: calendar year

Communications

Railroads: 8,478 km total; 4,257 km 1.676-meter gauge, 135 km 1.435-meter standard gauge, 4,221 km 1.000-meter gauge; electrification, 1,503 km, 1.676-meter gauge, 79 km 1.000-meter gauge

Highways: 78,025 km total; 9,365 km paved, 37,700 km gravel, 32,000 km improved and unimproved earth

Inland waterways: 725 km

Pipelines: crude oil, 755 km; refined products, 785 km; natural gas, 320 km

Ports: 10 major, 13 minor

Civil air: 22 major transport aircraft

Airfields: 359 total, 320 usable; 46 with permanent-surface runways; 13 with runways 2,440-3,659 m, 51 with runways 1,220-2,439 m

Telecommunications: modern telephone system based on extensive radio-relay facilities; 595,100 telephones (5.0 per 100 popl.); 2 Atlantic Ocean satellite stations; 2 domestic satellite stations; 151 AM, 81 FM, 122 TV stations

Defense Forces

Branches: Army of the Nation, National Navy, Air Force of the Nation, Carabineros of Chile

Military manpower: males 15-49, 3,149,000; 2,369,000 fit for military service; about 119,000 reach military age (19) annually

Military budget: for fiscal year ending 31 December 1985, \$776 million; 14.6% of central government budget

China (Taiwan listed at end of table)



Land

9.6 million km²; slightly larger than US; 74.3% desert, waste, or urban (32% of this area consists largely of denuded wasteland, plains, rolling hills, and basins from which about 3% could be reclaimed); 11% cultivated (sown area extended by multicropping); 12.7% forest and woodland; 2-3% inland water

Land boundaries: 24,000 km

Water

Limits of territorial waters (claimed): 12 nm

Coastline: 14,500 km

People

Population: 1,041,346,000 (July 1985), average annual growth rate 0.9%

Nationality: noun—Chinese (sing., pl.); adjective—Chinese

Ethnic divisions: 93.3% Han Chinese; 6.7% Zhuang, Uygur, Hui, Yi, Tibetan, Miao, Manchu, Mongol, Buyi, Korean, and numerous lesser nationalities

Religion: officially atheist; most people, even before 1949, have been pragmatic and eclectic, not seriously religious; most important elements of religion are Confucianism, Taoism, Buddhism, ancestor worship; about 2-3% Muslim, 1% Christian Language: Standard Chinese (Putonghua) or Mandarin (based on the Beijing dialect); also Yue (Cantonese), Wu (Shanghainese), Minbei (Fuzhou), Minnan (Hokkien-Taiwanese), Xiang, Gan, Hakka dialects, and minority languages (see ethnic divisions)

Literacy: over 75%

Labor force: est. 447.1 million (December 1983); 74.4% agriculture, 15% industry and commerce, 10.6% öther

Government

Official name: People's Republic of China

Type: Communist state; real authority lies with Communist Party's Polituro; the National People's Congress, in theory the highest organ of government, usually ratifies the party's programs; the State Council actually directs the government

Capital: Beijing (Peking)

Political subdivisions: 21 provinces, 3 centrally governed municipalities, 5 autonomous regions

Legal system: a complex amalgam of custom and statute, largely criminal; little ostensible development of uniform code of administrative and civil law; highest judicial organ is Supreme People's Court, which reviews lower court decisions; laws and legal procedure subordinate to priorities of party policy; regime has attempted to write civil and Communist codes; new legal codes in effect 1 January 1980; party and state constitutions revised in September and November 1982, respectively; continuing efforts are being made to improve civil and commercial law

National holiday: National Day, I October

Branches: control is exercised by Chinese Communist Party, through State Council, which supervises ministries, commissions, bureaus, etc., all technically under the Standing Committee of the National People's Congress

Government leaders: ZHAO Ziyang, Premier of State Council (since September 1980); LI Xiannian, President (since June 1983); PENG Zhen, Chairman of NPC Standing Committee (since June 1983)

Suffrage: universal over age 18

Elections: elections held for People's Congress representatives at county level

Political parties and leaders: Chinese Communist Party (CCP), headed by Hu Yaobang as General Secretary of Central Committee

Communists: about 39 million party members in 1981

Other political or pressure groups: such opposition as exists consists of loose coalitions that vary by issue rather than organized groups; the People's Liberation Army has conventionally been seen as a major force, but its political influence has been much reduced over the past few years

Member of: FAO, IAEA, IBRD, ICAO, IDA, IFAD, IFC, IHO, ILO, IMF, IMO, INTELSAT, ITU, Multifiber Arrangement, UN, UNESCO, UPU, WFTU, WHO, WIPO, WMO

Economy

GNP: \$309 billion (1984 est.), \$300 per capita

Agriculture: main crops—rice, wheat, other grains, oilseed, cotton; agriculture mainly subsistence; grain imports 12.7 million metric tons in 1983

Major industries: iron, steel, coal, machine building, armaments, textiles, petroleum

Shortages: complex machinery and equipment, highly skilled scientists and technicians, energy, and transport

Crude steel: 43.7 million metric tons produced, 42 kg per capita (1984)

Electric power: 79,200,000 kW capacity (1984); 360 billion kWh produced (1984), 346 kWh per capita

China (continued)

Exports: \$23.7 billion (f.o.b., 1983); manufactured goods, agricultural products, oil, minerals

Imports: \$18.3 billion (f.o.b., 1983); grain, chemical fertilizer, steel, industrial raw materials, machinery, equipment

Major trade partners: Japan, Hong Kong, US, FRG, Jordan, Canada, Brazil, Singapore (1983)

Monetary conversion rate: 2.64 renminbi yuan=US\$1 (31 October 1983)

Fiscal year: calendar year

Communications

Railroads: networks total about 52,500 route km common carrier lines; about 600 km 1.000-meter gauge; rest 1.435-meter standard gauge; all single track except approximately 9,500 km double track on standard gauge lines; approximately 3,000 km electrified; about 10,000 km industrial lines (gauges range from 0.762 to 1.067 meters)

Highways: about 1,001,000 km all types roads; about 260,000 km unimproved natural earth roads and tracks; about 581,000 km improved earth roads; about 190,000 km paved roads

Inland waterways: 138,600 km; about 108,900 km navigable

Pipelines: crude, 6,000 km; refined products, 1,100 km; natural gas, 3,600 km

Ports: 15 major, approximately 180 minor

Airfields: 322 total; 263 with permanent-surface runways; 13 with runways 3,500 m and over; 66 with runways 2,500 to 3,499 m; 221 with runways 1,200 to 2,499 m; 26 with runways less than 1,200 m; 2 seaplane stations; 7 heliports, 7 airfields under construction

Telecommunications: fair to good domestic and international services exist primarily for official purposes; unevenly distributed internal system serves principal cities, industrial centers, and most townships; 29,092 long-distance telephone exchange lines with direct. automatic service to 26 cities: 5.15 million direct line telephones (3-5 telephones per 100 popl. in large cities, 1 telephone per 200 popl. national average); local public nets are 65% automatic: 40,000 post and telegraph offices with about 700 main telegraph centers capable of general message service at the county level and above: subscriber teleprinter exchange (telex) and facsimile available in 14 main metropolitan areas; unknown number of data information transfer points; domestic audio radio broadcast coverage to 64.5% of . the population: 122 main AM and 630 transmitter and relay stations; unknown number of FM radio and wired rebroadcast stations with 215 million receivers; TV coverage to 60% of the population; 52 TV centers; about 400 local and network TV relay transmitter stations; 7,000 low-power recorder and redistribution facilities; 36 million monochrome and color TV receiver sets; 2 major international switching centers and 1 regional outlet, satellite communications and long-haul point-to-point radio circuits, regional cable and wire landlines, directional radio-relay, and sealed coaxial telephone cable (damaged) permit linkage with most countries; direct voice and message communications with 46 countries and regions: TV exchange to major cities on 5 continents through INTELSAT Pacific and Indian. Ocean earth satellite: AM radio broadcasts in 38 languages to 140 countries and regions

Defense Forces

Branches: Chinese People's Liberation Army (CPLA), CPLA Navy (including Marines), CPLA Air Force

Military manpower: males 15-49, 285,513,000; 159,299,000 fit for military service; 13,080,000 reach military age (18) annually

Colombia



Land

1,138,914 km²; about the size of Texas and New Mexico combined; 72% unsettled (mostly forest and savannah); 28% settled (consisting of 5% crop and fallow; 14% pasture, 6% forest, swamp, and water; 3% urban and other)

Land boundaries: 6,035 km

Water

Limits of territorial waters (claimed): 12 nm (economic, including fishing, 200 nm)

Coastline: 2,414 km

People

Population: 29,506,000 (July 1985), average annual growth rate 2.1%

Nationality: noun—Colombian(s); adjective—Colombian

Ethnic divisions: 58% mestizo, 20% Caucasian, 14% mulatto, 4% black, 3% mixed black-Indian, 1% Indian

Religion: 95% Roman Catholic

Language: Spanish

Literacy: 81%

Labor force: 9 million (1982); 53% services, 26% agriculture, 21% industry (1980); 14% official unemployment (1984)

Organized labor: 1,418,321 members (1982)

Government

Official name: Republic of Colombia

Type: republic; executive branch dominates government structure

Capital: Bogotá

Political subdivisions: 22 departments, 3 intendancies, 5 commissariats, Bogotá Special District

Legal system: based on Spanish law; religious courts regulate marriage and divorce; constitution decreed in 1886, amendments codified in 1946 and 1968; judicial review of legislative acts in the Supreme Court; accepts compulsory ICJ jurisdiction, with reservations

National holiday: Independence Day, 30 July

Branches: President, bicameral legislature (Parliament—Senate, House of Representatives), judiciary

Government leader: Belisario BETANCUR Cuartas, President (since August 1982)

Suffrage: age 18 and over

Elections: every fourth year; last presidential election held in May 1982; last congressional election March 1982; municipal and departmental elections every two years, last held in March 1984

Political parties and leaders: Liberal Party—leadership currently undergoing changes, with eight congressmen sharing plural leadership; main dissident faction is headed by Luis Carlos Galán; Conservative Party—Alvaro Gómez Hurtado and Misael Pastrana Borrero head the two principal wings united behind current President Belisario Betancur, who leads a small faction; Communist Party (PCC), Gilberto Vieira White; Communist Party/Marxist-Leninist (PCC/ML), Maoist orientation

Voting strength: (1982 presidential election) Belisario Betancur 46.8%, Alfonso Lopéz Michelsen 40.7%, Luis Carlos Galán 11.1%, Gerardo Molina 1.2%, other 1.2%; 49% abstention

Communists: 10,000-12,000 members est.

Member of: FAO, G-77, GATT, IADB, IAEA, IBRD, ICAC, ICAO, ICO, IDA, IDB—Inter-American Development Bank, IFAD, IFC, IHO, ILO, IMF, IMO, INTELSAT, INTERPOL, IRC, ISO, ITU, LAIA and Andean Sub-Regional Group, NAM, OAS, PAHO, SELA, UN, UNESCO, UPEB, UPU, WFTU, WHO, WIPO, WMO, WSG, WTO

Economy

GNP: \$48 billion (1984 est).; \$1,660 per capita (1984); 69% private consumption, 26% gross investment, 9% public consumption (1982); growth rate 1.5% (1984)

Agriculture: main crops—coffee, rice, corn, sugarcane, marijuana, coca, plantains, bananas, cotton, tobacco

Fishing: catch 71,381 metric tons 1982

Major industries: textiles, food processing, clothing and footwear, beverages, chemicals, metal products, and cement

Crude steel: 391,000 metric tons produced (1980/81 est.), 14 kg per capita

Electric power: 8,350,000 kW capacity (1984); 26 billion kWh produced (1984), 920 kWh per capita

Exports: \$3.0 billion (f.o.b., 1983); coffee, fuel oil, cotton, tobacco, sugar, textiles, cattle and hides, bananas, fresh cut flowers

Imports: \$5.0 billion (c.i.f., 1983); transportation equipment, machinery, industrial metals and raw materials, chemicals and pharmaceuticals, fuels, fertilizers, paper and paper products, foodstuffs and beverages Major trade partners: exports—29% US, 18% FRG, 7% Venezuela, 5% Italy, 4.5% Japan; imports—35% US, 11% Japan, 7% Venezuela, 6% FRG, 3% France, 2.5% Spain, 1% Ecuador (1983)

Budget: (1983) revenues, \$3.9 billion; expenditures, \$5.3 billion

Monetary conversion rate: 108.129 pesos=US\$1 (31 October 1984)

Fiscal year: calendar year

Communications

Railroads: 3,563 km, all 0.914-meter gauge, single track

Highways: 75,450 km total; 9,350 km paved, 66,100 km earth and gravel surfaces

Inland waterways: 14,300 km, navigable by river boats

Pipelines: crude oil, 3,585 km; refined products, 1,350 km; natural gas, 830 km; natural gas liquids, 125 km

Ports: 6 major (Barranquilla, Buenaventura, Cartagena, San Andrés, Santa Marta, Tumaco)

Civil air: 106 major transport aircraft

Airfields: 621 total, 608 usable; 61 with permanent-surface runways; 1 with runways over 3,660 m; 10 with runways 2,440-3,659 m, 91 with runways 1,220-2,439 m

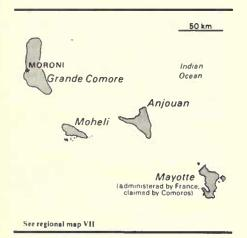
Telecommunications: nationwide radiorelay system; 1 Atlantic Ocean satellite station with 2 antennas and 8 domestic satellite stations; 1.75 million telephones (6.0 per 100 popl.); 375 AM, 130 FM, 85 TV stations

Defense Forces

Branches: Army of Colombia, Colombian Air Force, National Navy

Military manpower: males 15-49, 7,646,000; 5,421,000 fit for military service; about 356,000 reach military age (18) annually

Comoros



Land

2,171 km²; half the size of Delaware; 4 main islands; 48% cultivated, 29% uncultivated, 16% forest, 7% pasture

Water

Limits of territorial waters (claimed): 12 nm (economic, including fishing, 200 nm)

Coastline: 340 km

People

Population: 469,000 (July 1985), average annual growth rate 2.9%

Nationality: noun—Comoran(s); adjective—Comoran

Ethnic divisions: Antalote, Cafre, Makoa, Oimatsaha, Sakalava

Religion: 86% Sunni Muslim, 14% Roman Catholic

Language: Shaafi Islam (a Swahili dialect), Malagasy, French

Literacy: 15%

Labor force: 140,000 (1982); 87% agriculture, 3% government; significant unemployment

Government

Official name: Federal Islamic Republic of the Comoros

Type: three of the four islands compose an independent republic, following local

government's unilateral declaration of independence from France in July 1975; the other island, Mayotte, disallowed declaration and is now a French territorial community but is claimed by the Comoros

Capital: Moroni

Political subdivisions: the three islands are organized into seven regions

Legal system: French and Muslim law in a new consolidated code

Branches: presidency; 38-member legislature (Federal Assembly)

Government leader: Ahmed ABDALLAH ABDEREMANE, President (since October 1978)

Suffrage: universal adult

Elections: Abdallah Abderemane won 1984 presidential election with 99% majority; Federal Assembly elected in March 1982

Political party: sole legal political party is Comoran Union for Progress (UCP)

Voting strength: UCP holds 37 seats in the Federal Assembly

Communists: information not available

Member of: AfDB, FAO, G-77, IBRD, IDA, IDB—Islamic Development Bank, IFAD, ILO, IMF, ITU, NAM, OAU, OIC, UN, UNESCO, UPU, WHO, WMO

Economy

GNP: \$107 million (1982), about \$330 per capita

Agriculture: food crops—rice, manioc, maize, fruits, vegetables, coconuts, cinnamon, yams; export crops—essential oils for perfumes (mainly ylang-ylang), vanilla, copra, cloves

Major industry: perfume distillation

Electric power: 5,000 kW capacity (1984); 5 million kWh produced (1984), 10 kWh per capita

Exports: \$18 million (f.o.b., 1982); perfume oils, vanilla, copra, cloves

Imports: \$19 million (f.o.b., 1982); rice and other foodstuffs, cement, fuels, chemicals, textiles

Major trade partners: France, Madagascar, FRG

Budget: (1982) domestic revenue, \$6 million; foreign revenue, \$20 million; current expenditures, \$10 million; development expenditures, \$3 million; extrabudgetary expenditures, \$31 million

Monetary conversion rate: 468.75 Communauté Financière Africaine (CFA) francs=US\$1 (31 October 1984)

Communications

Railroads: none

Highways: 1,110 km total; approximately 406 km bituminous, remainder crushed stone or gravel

Ports: 1 major (Mutsamudu on Anjouan Island); 2 minor

Civil air: 4 major transport aircraft

Airfields: 4 total, 4 usable; 4 with permanentsurface runways; 1 with runways 2,440-3,659 m, 3 with runways 1,220-2,439 m

Telecommunications: sparse system of radio-relay and HF radio communication stations for interisland and external communications to Madagascar and Reunion; 1,800 telephones (0.4 per 100 popl.); 2 AM stations, 1 FM station, no TV station

Defense Forces

Branches: Army, Navy, Air Force

Military manpower: males 15-49, 104,000; 61,000 fit for military service

Ships: 1 landing craft

Military budget: for fiscal year ending 31 December 1981, \$2.9 million; about 16% of the central government budget

Congo



Land

342,000 km²; slightly smaller than Montana; 63% dense forest or wood, 31% meadow, 4% urban or waste, 2% cultivated (est.)

Land boundaries: 4,514 km

Water

Limits of territorial waters (claimed): 200 nm

Coastline: 169 km

People

Population: 1,798,000 (July 1985), average annual growth rate 3.0%

Nationality: noun—Congolese (sing., pl.); adjective—Congolese or Congo

Ethnic divisions: about 15 ethnic groups divided into some 75 tribes, almost all Bantu; most important ethnic groups are Kongo (48%) in south, Sangha (20%) and M'Bochi (12%) in north, Teke (17%) in center; about 8,500 Europeans, mostly French

Religion: 48% animist, 47% Christian, 2% Muslim

Language: French (official); many African languages with Lingala and Kikongo most widely used

Literacy: over 50%

Labor force: about 40% of population economically active (1983); 75% agriculture, 25% commerce, industry, government; 79,100 wage earners; 40,000-60,000 unemployed

Organized labor: 20% of total labor force (1979 est.)

Government

Official name: People's Republic of the Congo

Type: republic; military regime established September 1968

Capital: Brazzaville

Political subdivisions: nine regions divided into districts

Legal system: based on French civil law system and customary law; constitution adopted 1973

National holiday: National Day, 15 August

Branches: presidential executive, Council of State; judiciary; all policy made by Congolese Workers Party Central Committee and Politburo

Government leaders: Col. Denis SASSOU-NGUESSO, President (since 1979); Ange Edouard POUNGUI, Prime Minister (since July 1984)

Suffrage: universal over age 18

Elections: elections for local and regional organs and the National Assembly were held in July 1979—the first elections since June 1973

Political parties and leaders: Congolese Workers Party (PCT) is only legal party

Communists: unknown number of Communists and sympathizers

Other political or pressure groups: Union of Congolese Socialist Youth (UJSC), Congolese Trade Union Congress (CSC), Revolutionary Union of Congolese Women (URFC), General Union of Congolese Pupils and Students (UGEEC)

Member of: AfDB, Conference of East and Central African States, EAMA, ECA, EIB (associate), FAO, G-77, GATT, IBRD, ICAO, ICO, IDA, IFAD, IFC, ILO, IMF, IMO, INTELSAT, INTERPOL, ITU, NAM, OAU, UDEAC, UEAC, UN, UNESCO, UPU, WFTU, WHO, WIPO, WMO

Economy

GDP: about \$1.8 billion (1984 est.), \$1,332 per capita; real growth rate 3.1% per year (1984)

Agriculture: cash crops—sugarcane, wood, coffee, cocoa, palm kernels, peanuts, to-bacco; food crops—root crops, rice, corn, bananas, manioc, fish

Fishing: catch 18,934 metric tons (1982)

Major industries: crude oil, cement, saw-mills, brewery, cigarettes, sugar mill, soap

Electric power: 175,000 kW capacity (1984); 268 million kWh produced (1984), 153 kWh per capita

Exports: \$997.4 billion (f.o.b., 1983); oil, lumber, tobacco, veneer, plywood, coffee, cocoa

Imports: \$607.6 million (f.o.b., 1983); machinery, transport equipment, manufactured consumer goods, iron and steel, foodstuffs, chemical products, sugar

Major trade partners: France, other EC countries, US

Budget: (1983) revenues, \$717 million; current expenditures, \$477 million; development expenditures, \$420 million

Monetary conversion rate: 443.15 Communauté Financière Africaine (CFA) francs=US\$1 (August 1984)

Fiscal year: calendar year

Congo (continued)

Communications

Railroads: 727 km, 1.067-meter gauge, single track

Highways: 11,970 km total; 555 km bituminous surface treated; 848 km gravel, laterite, 5,347 km improved earth, and 5,220 km unimproved roads

Inland waterways: 6,485 km navigable

Pipelines: crude oil 25 km

Ports: 1 major (Pointe-Noire)

Civil air: 6 major transport aircraft

Airfields: 48 total, 43 usable; 5 with permanent-surface runways; 1 with runways 2,440-3,659 m, 20 with runways 1,220-2,439 m

Telecommunications: services adequate for government use; primary network is composed of radio-relay routes and coaxial cables; key centers are Brazzaville, Pointe-Noire, and Loubomo; 17,300 telephones (1.1 per 100 popl.); 3 AM stations, 1 FM station, 4 TV stations; 1 Atlantic Ocean satellite station

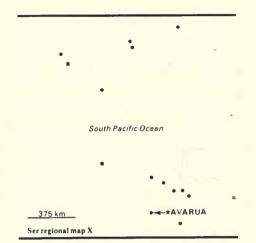
Defense Forces

Branches: Army, Navy, Air Force, paramilitary National People's Militia

Military manpower: males 15-49, 398,000; 200,000 fit for military service; about 18,000 reach military age (20) annually

Military budget: for fiscal year ending 31 December 1984, \$51.5 million; about 5% of central government budget

Cook Islands



Land

About 240 km²

Water

Limits of territorial waters: 3 nm

Coastline: about 120 km

People

Population: 17,000 (July 1985), average annual growth rate -0.7%

Nationality: noun—Cook Islander(s); adjective—Cook Islander

Ethnic divisions: 81.3% Polynesian (full blood), 7.7% Polynesian and European, 7.7% Polynesian and other, 2.4% European, 0.9% other

Religion: Christian, majority of populace members of Cook Islands Christian Church

Government

Official name: Cook Islands

Type: self-governing in "free association" with New Zealand; Cook Islands Government fully responsible for internal affairs and has right at any time to move to full independence by unilateral action; New Zealand retains responsibility for external affairs, in consultation with Cook Islands Government

Capital: Avarua, located on Rarotonga

Branches: New Zealand Governor General appoints Representative to Cook Islands, who represents the Queen and the New Zealand Government; Representative appoints the Prime Minister; Parliament of 24 members, popularly elected; House of Arikis (chiefs), 15 members, appointed by Representative, an advisory body only

Government leader: Sir Thomas DAVIS, Prime Minister (since July 1978)

Suffrage: universal adult

Elections: every five years, latest in November 1983

Political parties and leaders: Cook Islands Party, Geoffrey Henry; Democratic Party, Thomas Davis

Voting strength: (1983) Parliament—Cook Islands Party, 11 seats; Democratic Party, 13 seats

Member of: ADB, IDA, IFC, IMF

Economy

GDP: \$15.4 million (1977), \$860 per capita (1978)

Agriculture: export crops include copra, citrus fruits, pineapples, tomatoes, and bananas, with subsistence crops of yams and taro

Major industry: fruit processing

Electric power: 4,750 kW capacity (1984); 15 million kWh produced (1984), 880 kWh per capita

Exports: \$3.0 million (1977); copra, fresh and canned fruit

Imports: \$16.8 million (1977); foodstuffs, textiles, fuels

Major trade partners: (1970) exports—98% New Zealand; imports—76% New Zealand, 7% Japan

Aid: Australia (1980-83), \$2.0 million; Australia and New Zealand (1977), \$6.5 million

Costa Rica

Government budget: \$121 million (1977)

Monetary conversion rate: 1.533 New Zealand\$=US\$1 (February 1984)

Communications
Railroads: none

Highways: 187 km total (1980); 35 km paved, 35 km gravel, 84 km improved earth, 33 km unimproved earth

Inland waterways: none

Ports: 2 minor

Civil air: no major transport aircraft

Airfields: 6 total, 5 usable; 1 with permanentsurface runways; 2 with runways 1,220-2,439 m

Telecommunications: 6 AM, no FM, no TV stations; 7,000 radio receivers; 1,186 telephones (1.3 per 100 popl.)



Land

50,700 km²; smaller than West Virginia; 60% forest; 30% agricultural (22% meadow and pasture, 8% cultivated); 10% waste, urban, and other

Land boundaries: 670 km

Water

Limits of territorial waters (claimed): 12 nm (fishing 200 nm; specialized competence over living resources to 200 nm)

Coastline: 1.290 km

People

Population: 2,655,000 (July 1985), average annual growth rate 2.5%

Nationality: noun—Costa Rican(s); adjective—Costa Rican

Ethnic divisions: 96% white (including mestizo), 3% black, 1% Indian

Religion: 95% Roman Catholic

Language: Spanish (official), with Jamaican dialect of English spoken around Puerto Limón

Literacy: 93%

Labor force: 891,000 (1982 est.); 40.4% industry and commerce, 32.6% agriculture, 25%

government and services, 2% other; 9.5% unemployment (1984 official); 15% unemployment (1984 unofficial)

Organized labor: about 13.8% of labor force

Government

Official name: Republic of Costa Rica

Type: democratic republic

Capital: San José

Political subdivisions: 7 provinces divided into 80 cantons and districts

Legal system: based on Spanish civil law system; constitution adopted 1949; judicial review of legislative acts in the Supreme Court; legal education at University of Costa Rica; has not accepted compulsory ICJ jurisdiction

National holiday: Independence Day, 15 September

Branches: executive—President (head of government and chief of state), elected for a single four-year term; two vice presidents; legislative—57-delegate unicameral Legislative Assembly elected at four-year intervals; judiciary—Supreme Court of Justice (17 magistrates elected by Legislative Assembly at eight-year intervals)

Government leader: Luis Alberto MONGE Alvarez, President (since May 1982)

Suffrage: universal and compulsory age 18 and over

Elections: every four years; last, February 1982

Political parties and leaders: National Liberation Party (PLN), Luis Alberto Monge, Daniel Oduber, José "Pepe" Figueres; National Movement (MN), Mario Echandi; new United Social Christian Party (PUSC) comprised of the four Unity Coalition (UNIDAD) parties—Democratic Renovation Party (PRD), Oscar Aguilar Bulgarelli; Christian

Costa Rica (continued)

Democratic Party (PDC), Rafael Grillo Rivera; Republican Calderonista Party (PRC), Rafael Angel Calderón Fournier: Popular Union Party (PUP), Cristián Tallenbach Iglesias; three Marxist parties plus another nonregistered leftist party—Popular Vanguard Party (PVP), Humberto Vargas Carbonell; New Republic Movement (MNR), Sergio Erick Ardón; Socialist Party (PS), Alvaro Montero Mejía: Peoples' Party of Costa Rica (PPC), Manuel Mora Valverde; others-National Defense Party, J. Francisco Herrera Romero; National Republican Party, Ronaldo Rodríguez Varela; Radical Democratic Party (PRD), Juan José Echeverría Brealev

Voting strength: (1982 election) PLN, 33 seats; UNIDAD, 18 seats; PVP, 2 seats; PS, 1 seat; MNR, I seat; MN, I seat; other, I seat

Communists: 10,000 members and sympathizers

Other political or pressure groups: Costa Rican Confederation of Democratic Workers (CCTD; Liberation Party affiliate), Confederated Union of Workers (CUT; Communist Party affiliate), Chamber of Coffee Growers, National Association for Economic Development (ANFE), Free Costa Rica Movement (MCRL; rightwing militants), National Association of Educators (ANDE)

Member of: CACM, Central American Democratic Community, FAO, G-77, IADB, IAEA, IBRD, ICAO, ICO, IDA, IDB—Inter-American Development Bank, IFAD, IFC, ILO, IMF, IMO, INTELSAT, INTERPOL, IPU, ITU, IWC—International Wheat Council, NAMUCAR (Caribbean Multinational Shipping Line—Naviera Multinacional del Caribe), OAS, ODECA, PAHO, SELA, UN, UNESCO, UPEB, UPU, WHO, WMO, WTO

Economy

GDP: \$3.3 billion (1983 est.), \$1,308 per capita; 65% private consumption, 15% public consumption, 23% gross domestic investment, 4% net foreign balance (1981); 0% real growth rate (1983 est.)

Agriculture: main products—coffee, bananas, sugarcane, rice, corn, cocoa, livestock products

Fishing: catch 10,902 metric tons (1982)

Major industries: food processing, textiles and clothing, construction materials, fertilizer

Electric power: 820,000 kW capacity (1984); 2.7 billion kWh produced (1984), 1,040 kWh per capita

Exports: \$900 million (f.o.b., 1984 est.); coffee, bananas, beef, sugar, cacao

Imports: \$900 million (c.i.f., 1984 est.); manufactured products, machinery, transportation equipment, chemicals, fuels, foodstuffs, fertilizer

Major trade partners: exports—35% US, 27% CACM, 10% FRG; imports—36% US, 17% CACM, 12% Japan, 4% FRG (1980)

Aid: economic bilateral commitments—US authorized (FY70-83), including Ex-Im, \$430 million, other Western countries ODA and OOF (1970-82) \$241 million, Communist countries (1971-83) \$27 million; military commitments—US (FY70-83), \$12 million

Budget: (1983) \$321 million total revenues, \$321 million; total expenditures including debt amortization, \$544 million

Monetary conversion rate: 44.25 colones=US\$I (November 1984)

Fiscal year: calendar year

Communications

Railroads: 700 km total, all I.067-meter gauge; 243 km electrified

Highways: 15,400 km total; 7,030 km paved, 7,010 km gravel, 1,360 km unimproved earth

Inland waterways: about 730 km, seasonally navigable

Pipelines: refined products, 176 km

Ports: I major (Limón), 4 secondary (Caldera, Golfito, Moin, Puntarenas)

Civil air: 9 major transport aircraft

Airfields: 230 total, 224 usable; 27 with permanent-surface runways; 1 with runways 2,440-3,659 m; 10 with runways 1,220-2,439 m

Telecommunications: very good domestic telephone service; 265,900 telephones (11 per 100 popl.); connection into Central American microwave net; 55 AM, 46 FM, 14 TV stations; 1 Atlantic Ocean satellite station

Defense Forces

Branches: Civil Guard, Rural Assistance Guard

Military manpower: males 15-49, 711,000; 483,000 fit for military service; about 32,000 reach military age (18) annually

Supply: dependent on imports from US

Military budget: for fiscal year ending 31 December 1984, \$18.3 million for Ministry of Public Security, including the Civil Guard; about 2.8% of total central government budget; \$18.8 million for Ministry of Government; 2.9% of total central government budget



Land

114,471 km²; nearly as large as Pennsylvania; 35% cultivated; 30% meadow and pasture; 20% waste, urban, or other; 15% forest

Water

Limits of territorial waters (claimed): 12 nm (economic, including fishing, 200 nm)

Coastline: 3,735 km

People

Population: 10,105,000 (July 1985), average annual growth rate 1.1%

Nationality: noun—Cuban(s); adjective—Cuban

Ethnic divisions: 51% mulatto, 37% white, 11% black, 1% Chinese

Religion: at least 85% nominally Roman Catholic before Castro assumed power

Language: Spanish

Literacy: 96%

Labor force: 3.0 million in 1982; 28% services, 21% industry, 20% agriculture, 11% commerce, 9% construction, 7% transportation and communication, 4% other

Government

Official name: Republic of Cuba

Tupe: Communist state

Capital: Havana

Political subdivisions: 14 provinces and 169 municipalities

Legal system: based on Spanish and American law, with large elements of Communist legal theory; Fundamental Law of 1959 replaced constitution of 1940; a new constitution was approved at the Cuban Communist Party's First Party Congress in December 1975 and by a popular referendum, which took place on 15 February 1976; portions of the new constitution were put into effect on 24 February 1976, by means of a Constitutional Transition Law, and the entire constitution became effective on 2 December 1976; legal education at Universities of Havana, Oriente, and Las Villas; does not accept compulsory ICJ jurisdiction

National holiday: Anniversary of the Revolution, 1 January

Branches: executive; legislature (National Assembly of the People's Power); controlled judiciary

Government leader: Fidel CASTRO Ruz, President (since January 1959)

Suffrage: universal, but not compulsory, over age 16

Elections: National People's Assembly (indirect election) every five years; election held November 1981

Political parties and leaders: Cuban Communist Party (PCC), First Secretary Fidel Castro Ruz, Second Secretary Raúl Castro Ruz

Communists: approx. 400,000 party members

Member of: CEMA, ECLA, FAO, G-77, GATT, IADB (nonparticipant), IAEA, ICAO, IFAD, ICO, IIIO, ILO, IMO, IRC, ISO, ITU, IWC—International Wheat Council, NAM, NAMUCAR (Caribbean Multinational Shipping Line—Naviera Multinacional del Caribe), OAS (nonparticipant), PAHO, Permanent Court of Arbitration, Postal Union of

the Americas and Spain, SELA, UN, UNESCO, UNIDO, UPU, WFTU, WHO, WIPO, WMO, WSG, WTO

Economy

GNP: \$14.9 billion in 1974 dollars (1982 est.); \$1,534 per capita in 1974 dollars (1982 est.); real growth rate 1.4% (1982 est.)

Agriculture: main crops—sugar, tobacco, rice, potatoes, tubers, citrus fruits, coffee

Fishing: catch 195,000 metric tons (1982); exports \$122 million (1983 est.)

Major industries: sugar milling, petroleum refining, food and tobacco processing, textiles, chemicals, paper and wood products, metals, cement

Shortages: spare parts for transportation and industrial machinery, consumer goods

Crude steel: 363,700 metric tons produced (1983); 37 kg per capita

Electric power: 3,360,000 kW capacity (1984); 10.42 billion kWh produced (1984), 1,043 kWh per capita

Exports: \$6.4 billion (f.o.b., 1983); sugar, nickel, shellfish, tobacco, coffee

Imports: \$7.2 billion (c.i.f., 1983); capital goods, industrial raw materials, food, petroleum

Major trade partners: exports—70% USSR, 16% other Communist countries; imports 68% USSR, 19% other Communist countries (1983)

Aid: from US (FY46-61), \$41.5 million (loans \$37.5 million, grants \$4.0 million); economic aid (1960-78) from USSR, \$5.7 billion in economic credit and \$11.0 billion in subsidies; military assistance from the USSR (1959-78), \$1.6 billion

Budget: \$11.9 billion (1983)

Monetary conversion rate: 0.8772 peso=US\$1 (30 June 1984)

Cuba (continued)

Fiscal year: calendar year

Communications

Railroads: 14,925 km total; Cuba National Railways operates 5,295 km of 1.435-meter gauge track; 199 km electrified; 9,630 km of sugar plantation lines of 0.914-1.435-meter gauge

Highways: approximately 21,000 km total; 9,000 km paved, 12,000 km gravel and earth surfaced

Inland waterways: 240 km

Pipelines: natural gas, 80 km

Ports: 8 major (including US Naval Base at Guantanamo), 40 minor

Civil air: 47 major transport aircraft

Airfields: 204 total, 195 usable; 64 with permanent-surface runways; 2 with runways over 3,659 m, 10 with runways 2,440-3,659 m, 21 with runways 1,220-2,439 m

Defense Forces

Branches: Revolutionary Armed Forces, Ground Forces, Revolutionary Navy, Air and Air Defense Force, Ministry of Interior Special Troops, Border Guard Troops

Military manpower: eligible 15-49, 5,517,000; of the 2,765,000 males 15-49, 1,737,000 are fit for military service; of the 2,752,000 females 15-49, 1,705,000 are fit for military service; 117,000 males and 114,000 females reach military age (17) annually

Cyprus



Land

9,251 km²; smaller than Connecticut; 60% arable (including permanent crop); 25% waste, urban areas, and other; 15% forest pasture

Water

Limits of territorial waters (claimed): 12 nm

Coastline: approximately 648 km

People

Population: 670,000 (July 1985), average annual growth rate 1.3%

Nationality: noun—Cypriot(s); adjective—Cypriot

Ethnic divisions: 78% Greek; 18% Turkish; 4% Armenian, Maronite, and other

Religion: 78% Greek Orthodox; 18% Muslim; 4% Maronite, Armenian, Apostolic, and other

Language: Greek, Turkish, English

Literacy: about 89%

Greek Sector labor force: 240,900 (1982); 42% services, 33% industry, 22% agriculture; 3.1% unemployed

Government

Official name: Republic of Cyprus

Type: republic; a disaggregation of the two ethnic communities inhabiting the island began after the outbreak of communal strife in

1963; this separation was further solidified following the Turkish invasion of the island in July 1974, which gave the Turkish Cypriots de facto control over the northern 37 percent of the republic; Greek Cypriots control the only internationally recognized government; on 15 November 1983, Turkish Cypriot "President" Rauf Denktash declared independence and the formation of a "Turkish Republic of Northern Cyprus," which has been recognized only by Turkey; both sides publicly call for the resolution of intercommunal differences and creation of a new federal system of government

Capital: Nicosia

Political subdivisions: 6 administrative districts

Legal system: based on common law, with civil law modifications; negotiations to create the basis for a new or revised constitution to govern the island and relations between Greek and Turkish Cypriots have been held intermittently

National holiday: Independence Day, 1 October

Branches: currently the Government of Cyprus has effective authority over only the Greek Cypriot community; headed by President of the Republic and comprising Council of Ministers, House of Representatives, and Supreme Court; Turkish Cypriots declared their own "constitution" and governing bodies within the Turkish Federated State of Cyprus" in 1975; "state" renamed "Turkish Republic of Northern Cyprus" in 1983; the Turkish Cypriots are drafting a new constitution for the Turkish sector and preparing for elections for a new executive and legislature

Government leaders: Spyros KYPRIANOU, President (since August 1977); Turkish Sector—Rauf DENKTASH, "President" (since February 1975)

Suffrage: universal age 21 and over

Elections: officially every five years (last presidential election held in February 1983); parliamentary elections held in May 1981; Turkish sector "presidential" elections last held in June 1981; "Constituent Assembly" appointed in late 1983

Political parties and leaders: Greek Cypriot—Progressive Party of the Working People (AKEL; Communist Party), Ezekias Papaioannou; Democratic Rally (DESY), Glafkos Clerides; Democratic Party (DEKO), Spyros Kyprianou; United Democratic Union of the Center (EDEK), Vassos Lyssarides; Turkish sector—National Unity Party (NUP), Dervis Eroglu; Communal Liberation Party (CLP), Ismail Bozkurt; Republican Turkish Party (RTP), Ozker Ozgur; other minor parties

Voting strength: in the 1983 presidential election, incumbent Spyros Kyprianou retained his position by winning 56% of the vote; in the 1981 parliamentary election, the pro-Western Democratic Rally and Communist AKEL each received 12 of the 35 seats; Kyprianou's center-right Democratic Party received eight seats; and socialist EDEK won three seats; in 1981 "presidential" elections in the Turkish Cypriot sector, Rauf Denktash won with 52 percent of the vote

Communists: about 12,000

Other political or pressure groups: United Democratic Youth Organization (EDON; Communist controlled); Union of Cyprus Farmers (EKA; Communist controlled); Cyprus Farmers Union (PEK; pro-West); Pan-Cyprian Labor Federation (PEO; Communist controlled); Confederation of Cypriot Workers (SEK; pro-West); Federation of Turkish Cypriot Labor Unions (Turk-Sen); Confederation of Revolutionary Labor Unions (Dev-Is)

Member of: Commonwealth, Council of Europe, FAO, G-77, GATT, IAEA, IBRD, ICAO, ICO, IDA, IFAD, IFC, ILO, IMF, IMO, INTELSAT, INTERPOL, ITU, NAM, UN, UNESCO, UPU, WFTU, WHO, WMO, WTO; Turkish Federated State of Cyprus OIC (observer)

Economy

GDP: \$2.1 billion (1983), \$3,213 per capita; 1983 est. real growth rate 2.6%

Turkish Sector GDP: \$206.3 million (1982 est.), \$1,361 per capita

Agriculture: main crops—potatoes and other vegetables, grapes, citrus fruit, wheat, carob beans, olives

Major industries: mining (iron pyrites, gypsum, asbestos), manufactures principally for local consumption—beverages, footwear, clothing, cement

Electric power: 620,000 kW capacity (1984); 1.415 billion kWh produced (1984), 2,137 kWh per capita

Exports: \$495.4 million (f.o.b., 1983); principal items—food and beverages, including citrus, raisins, potatoes, wine; also cement and clothing

Turkish Sector exports: \$39.5 million (f.o.b., 1982); principal items—citrus fruits, potatoes, metal pipes, pyrites

Imports: \$1.221 billion (c.i.f., 1983); principal items manufactured goods, machinery and transport equipment, fuels, food

Turkish Sector imports: \$119.9 million (c.i.f., 1982); principal items—foodstuffs, raw materials, fuels, machinery

Major trade partners: imports (1983)— 13.6% UK, 10.9% Japan, 9.7% Italy, 8.1% FRG, 6.5% Iraq; exports (1983)—16.4% UK, 13.7% Saudi Arabia, 8.4% Syria, 5.3% Libya, 4.0% USSR

Turkish Sector major trade partners: imports (1982)—42% EC, 41% Turkey, 4% Japan, 1% US; exports (1982)—67% EC, 18% Turkey, 5% Syria, 3% UAE, 3% Saudi Arabia

Budget: (1983) revenues, \$491.3 million; expenditures, \$645.4 million; deficit, \$154.1 million

Turkish Sector budget: (1982) revenues, \$49.2 million; expenditures, \$63.9 million; deficit, \$14.7 million

Monetary conversion rate: .63 Cyprus pound=US\$1 (October 1984)

Turkish Sector monetary conversion rate: 225.46 Turkish liras=US\$1 (1983 average)

Fiscal year: calendar year

Communications Railroads: none

Highways: 10,778 km total; 5,169 km bituminous surface treated; 5,609 km gravel, crushed stone, and earth

Ports: 3 major (Famagusta, Larnaca, Limassol), 1 secondary (Vasilikos) under construction, 6 minor; Famagusta under Turkish Cypriot control

Civil air: 8 major transport aircraft

Airfields: 14 total, 13 usable; 9 with permanent-surface runways; 6 with runways 2,440-3,659 m; 2 with runways 1,220-2,439 m

Telecommunications: moderately good telecommunication system in both Greek Turkish sectors; 150,000 telephones (20 per 100 popl.); 10 AM, 6 FM, and 30 TV stations; tropospheric scatter circuits to Greece and Turkey; 3 submarine coaxial cables; 1 Atlantic Ocean satellite antenna and 1 Indian Ocean antenna

Defense Forces

Branches: Cyprus National Guard; Turkish sector—Turkish Cypriot Security Force

Military manpower: males 15-49, 181,000; 126,000 fit for military service; about 5,000 reach military age (18) annually

Military budget: for fiscal year ending 31 December 1984, \$66 million; about 10.4% of central government budget

Czechoslovakia



Land

127,870 km²; the size of New York; 60% arable, 35% forest, 14% other agricultural, 9% other

Land boundaries: 3,540 km

People

Population: 15,503,000 (July 1985), average annual growth rate 0.3%

Nationality: noun—Czechoslovak(s); adjective—Czechoslovak

Ethnic divisions: 64.3% Czech, 30.5% Slovak, 3.8% Hungarian, 0.4% German, 0.4% Polish, 0.3% Ukrainian, 0.1% Russian, 0.2% other (Jewish, Gypsy)

Religion: 77% Roman Catholic, 20% Protestant, 2% Orthodox, 1% other

Language: Czech and Slovak (official), Hungarian

Literacy: 99%

Labor force: 7.8 million; 38.1% industry; 12.5% agriculture; 49.4% construction, communications, and other (1982)

Government

Official name: Czechoslovak Socialist Republic (CSSR)

Tupe: Communist state

Capital: Prague

Political subdivisions: 2 ostensibly separate and nominally autonomous republics (Czech Socialist Republic and Slovak Socialist Republic); 7 regions (kraj) in Czech lands, 3 regions in Slovakia; republic capitals of Prague and Bratislava have regional status

Legal system: civil law system based on Austrian-Hungarian codes, modified by Communist legal theory; revised constitution adopted 1960, amended in 1968 and 1970; no judicial review of legislative acts; legal education at Charles University School of Law; has not accepted compulsory ICJ jurisdiction

National holiday: Liberation Day, 9 May

Branches: executive—President (elected by Federal Assembly), Cabinet (appointed by President); legislative (Federal Assembly; elected directly—House of Nations, House of the People), Czech and Slovak National Councils (also elected directly) legislate on limited area of regional matters; judiciary, Supreme Court (elected by Federal Assembly); entire governmental structure dominated by Communist Party

Government leaders: Gustáv HUSÁK, President (since 1975); Lubomír ŠTROUGAL, Premier (since 1970)

Suffrage: universal over age 18

Elections: governmental bodies and president every five years (last election June 1981)

Dominant political party and leader: Communist Party of Czechoslovakia (KSC), Gustáv Husák, General Secretary (since 1969); Communist Party of Slovakia (KSS) has status of "provincial KSC organization"

Voting strength: (1981 election) 99.96% for Communist-sponsored single slate

Communists: 1.6 million party members and candidate members (August 1984)

Other political groups: puppet parties— Czechoslovak Socialist Party, Czechoslovak People's Party, Slovak Freedom Party, Slovak Revival Party

Member of: CEMA, FAO, GATT, IAEA, ICAO, ICO, ILO, International Lead and Zinc Study Group, IMO, IPU, ISO, ITC, ITU, UN, UNESCO, UPU, Warsaw Pact, WFTU, WHO, WIPO, WMO, WSG, WTO

Economy

GNP: \$147.1 billion in 1982 (in 1982 dollars), \$9,550 per capita; 1982 real growth rate 0.5%

Agriculture: diversified agriculture; main crops—wheat, rye, oats, corn, barley, potatoes, sugar beets, hogs, cattle, horses; net food importer—meat, wheat, vegetable oils, fresh fruits and vegetables

Major industries: iron and steel, machinery and equipment, cement, sheet glass, motor vehicles, armaments, chemicals, ceramics, wood, paper products

Shortages: ores, crude oil

Crude steel: 15.0 million metric tons produced (1983), 974 kg per capita

Electric power: 19,800,000 kW capacity (1984); 78.578 billion kWh produced (1984), 5,080 kWh per capita

Exports: \$16.265 billion (f.o.b., 1982); 54% machinery, equipment; 17% manufactured consumer goods; 15% fuels, raw materials, metals; 7% foods, food products, live animals, forestry (1982)

Imports: \$16.219 billion (f.o.b., 1982); 39% fuels, raw materials, metals; 33% machinery, equipment; 14% foods, food products, live animals, forestry; 5% manufactured consumer goods (1980)

Major trade partners: USSR, GDR, Poland, Hungary, FRG, Yugoslavia, Austria, Bulgaria, Romania; \$32,484 million (1982); 71% with Communist countries, 29% with non-Communist countries (1982)

Denmark

Monetary conversion rate: 6.45 koronas=US\$1 (October 1983)

Fiscal year: calendar year

NOTE: foreign trade figures were converted at the rate of 6.9 koronas=US\$1 (January 1982)

Communications

Railroads: 13,142 km total; 12,883 km 1.435-meter standard gauge, 102 km 1.524-meter broad gauge, 157 km 0.750- and 0.760-meter narrow gauge; 2,866 km double track; 3,171 km electrified; government owned (1982)

Highways: 73,881 km total; 60,582 km concrete, asphalt, stone block; 13,299 km gravel, crushed stone (1982)

Inland waterways: 475 km (1982)

Pipelines: crude oil, 1,448 km; refined products, 1,500 km; natural gas, 7,000 km

Freight carried: rail—288.7 million metric tons, 71.6 billion metric ton/km (1982); highway 1,281.2 million metric tons, 20.9 billion metric ton/km (1982); waterway 11.4 million metric tons, 3.8 billion metric ton/km (excluding international transit traffic) (1982)

Ports: no maritime ports; outlets are Gdynia, Gdansk, and Szczecin in Poland; Rijeka and Koper in Yugoslavia; Hamburg, FRG; Rostock, GDR; principal river ports are Prague, Decin, Komarno, Bratislava (1979)

Defense Forces

Branches: Czechoslovak People's Army, Frontier Guard, Air and Air Defense Forces

Military manpower: males 15-49, 3,798,000; 2,924,000 fit for military service; 110,000 reach military age (18) annually

Military budget: announced for fiscal year ending 31 December 1984, 24.6 billion koronas, 7.6% of total budget



Land

43,076 km² (exclusive of Greenland and Faroe Islands); the size of Massachusetts and New Hampshire combined; 64% arable, 11% forest, 8% meadow and pasture, 17% other

Land boundaries: 68 km

Water

Limits of territorial waters (claimed): 3 nm (fishing 200 nm)

Coastline: 3,379 km

People

Population: 5,109,000 (July 1985), average annual growth rate -0.1%

Nationality: noun—Dane(s); adjective—Danish

Ethnic divisions: Scandinavian, Eskimo, Faroese, German

Religion: 97% Evangelical Lutheran, 2% other Protestant and Roman Catholic, 1% other

Language: Danish, Faroese, Greenlandic (an Eskimo dialect); small German-speaking minority

Literacy: 99%

Labor force: 2,700,000 (1983 average); 34.1% social services; 21% manufacturing; 13.3% commerce; 8.2% agriculture, forestry, and

fishing; 7.9% construction; 7.0% banking and business services; 6.8% transportation; 9.2% unemployment rate

Organized labor: 65% of labor force

Government

Official name: Kingdom of Denmark

Type: constitutional monarchy

Capital: Copenhagen

Political subdivisions: 14 counties, 277 communes, 88 towns

Legal system: civil law system; constitution adopted 1953; judicial review of legislative acts; legal education at Universities of Copenhagen and Århus; accepts compulsory ICJ jurisdiction, with reservations

National holiday: birthday of the Queen, 16 April

Branches: legislative authority rests jointly with Crown and parliament (Folketing); executive power vested in Crown but exercised by Cabinet responsible to parliament; Supreme Court, 2 superior courts, 106 lower courts

Government leaders: MARGRETHE II, Queen (since January 1972); Poul SCHLÜTER, Prime Minister (since September 1982)

Suffrage: universal over age 21

Elections: on call of prime minister but at least every four years (last election 10 January 1984)

Political parties and leaders: Social Democratic, Anker Jørgensen; Liberal, Uffe Ellemann-Jensen; Conservative, Poul Schlüter; Radical Liberal, Niels Helveg Petersen; Socialist People's, Gert Petersen; Communist, Jorgen Jensen; Left Socialist, Preben Wilnjelm; Center Democratic, Erhard Jakobsen; Christian People's, Christian Christensen; Justice, Poul Gerhard Kristiansen; Trade and Industry Party, Asger J. Lindinger; Progress Party also known now

Denmark (continued)

as Free Democratic Party, Mogens Glistrup); Socialist Workers Party, no chairman; Communist Workers' Party (KAP), Benito Scocozza

Voting strength: (1984 election) 31.6% Social Democratic, 23.4% Conservative, 12.1% Liberal, 11.5% Socialist People's, 5.5% Radical Liberal, 4.6% Center Democratic, 3.6% Progress, 2.7% Christian People's, 2.6% Left Socialist, 1.5% Justice, 0.7% Communist, 0.2% others

Member of: ADB, Council of Europe, DAC, EC, ELDO (observer), EMS, ESRO, FAO, GATT, IAEA, IBRD, ICAC, ICAO, ICES, ICO, IDA, IDB, Inter-American Development Bank, IEA, IFAD, IFC, IHO, ILO, International Lead and Zinc Study Group, IMF, IMO, INTELSAT, INTERPOL, IPU, ISO, ITC, ITU, IWC—International Wheat Council, NATO, Nordic Council, OECD, UN, UNESCO, UPU, WHO, WIPO, WMO, WSG

Economy

GNP: \$56.4 billion (1983), \$11,026 per capita; 56% private consumption, 12.4% private investment, 28% government consumption, 3% government investment; 0.6% net exports of goods and services; 1983 growth rate, 2.5%

Agriculture: highly intensive, specializes in dairying and animal husbandry; main crops—cereals, root crops; food imports—oilseed, grain, animal feedstuffs

Fishing: catch 1.93 million metric tons (1982), exports \$750 million, imports \$295 million (1981)

Major industries: food processing, machinery and equipment, textiles and clothing, chemical products, electronics, transport equipment, metal products, bricks and mortar, furniture and other wood products

Crude steel: 0.6 million metric tons produced (1981), 117 kg per capita

Electric power: 9,119,000 kW capacity (1984); 21.873 billion kWh produced (1984), 4,279 kWh per capita

Exports: \$16.0 billion (f.o.b., 1983); principal items—meat, dairy products, industrial machinery and equipment, textiles and clothing, chemical products, transport equipment, fish, furs, furniture

Imports: \$16.3 billion (c.i.f., 1983); principal items—industrial machinery, transport equipment, petroleum, textile fibers and yarns, iron and steel products, chemicals, grain and feedstuffs, wood and paper

Major trade partners: 1982 exports—47.7% EC, 17.4% FRG, 14.1% UK, 10.9% Sweden, 6.5% Norway, 6% US

Aid: donor—economic aid commitments (ODA and OOF) \$2.7 billion (1970-82)

Budget: (1984) expenditures, \$24.8 billion; revenues, \$18.5 billion

Monetary conversion rate: 10.8 kroner=US\$1 (November 1984 average)

Fiscal year: calendar year, beginning 1 January

Communications

Railroads: 2,770 km 1.435-meter standard gauge; Danish State Railways (DSB) operate 2,120 km (1,999 km rail line and 121 km rail ferry services); 97 km electrified, 730 km double tracked; 650 km of standard gauge lines are privately owned and operated

Highways: approximately 66,482 km total; 64,551 km concrete, bitumen, or stone block; 1,931 km gravel, crushed stone, improved earth

Inland waterways: 417 km

Pipelines: crude oil, 110 km; refined products, 418 km; natural gas, 421 km

Ports: 10 major, 50 minor

Civil air: 58 major transport aircraft

Airfields: 132 total, 117 usable; 24 with permanent-surface runways; 9 with runways 2,440-3,659 m, 7 with runways 1,220-2,439 m

Telecommunications: excellent telephone, telegraph, and broadcast services; 3.59 million telephones (70.6 per 100 popl.); 2 AM, 46 FM, 38 TV stations; 14 submarine coaxial cables; satellite earth station for domestic service

Defense Forces

Branches: Royal Danish Army, Royal Danish Navy, Royal Danish Air Force

Military manpower: males 15-49, 1,315,000; 1,108,000 fit for military service; 41,000 reach military age (20) annually

Military budget: for fiscal year ending 31 December 1984, \$1.4 billion; 6.8% of central government budget

Djibouti



Land

22,000 km²; about the size of New Hampshire; 89% desert waste, 10% permanent pasture, less than 1% cultivated

Land boundaries: 517 km

Water

Limits of territorial waters (claimed): 12 nm (economic, including fishing, 200 nm)

Coastline: 314 km (includes offshore islands)

People

Population: 297,000 (July 1985), average annual growth rate 2.6%

Nationality: noun—Djiboutian(s); adjective—Dijboutian

Ethnic divisions: 60% Somali (Issa); 35% Afar, 5% French, Arab, Ethiopian, and Italian

Religion: 94% Muslim, 6% Christian

Language: French (official), Somali and Afar widely used

Literacy: 20%

Labor force: a small number of semiskilled laborers at port

Organized labor: some 3,000 railway workers organized

Government

Official name: Republic of Djibouti

National holiday: 27 June

Type: republic

Capital: Diibouti

Political subdivisions: 5 cercles (districts)

Legal system: based on French civil law system, traditional practices, and Islamic law; partial constitution ratified January 1981 by National Assembly

Branches: legislative—65-member parliament (National Assembly), executive, judiciary

Government leader: HASSAN Gouled Aptidon, President (since June 1977)

Suffrage: universal adult

Elections: Parliament elected May 1982

Political parties and leaders: Peoples Progress Assembly (RPP), Hassan Gouled Aptidon

Communists: possibly a few sympathizers

Member of: AfDB, Arab League, FAO, G-77, IBRD, ICAO, IDA, IDB—Islamic Development Bank, IFAD, IFC, ILO, IMF, IMO, INTERPOL, ITU, NAM, OAU, OIC, UN, UPU, WFTU, WHO, WMO

Economy

GDP: \$369 million (1983); per capita income \$1,168 (1983)

Agriculture: livestock; limited commercial crops, including fruit and vegetables

Major industries: transit trade, port, railway, services; live cattle and sheep exports to Saudi Arabia; secondary services to French military

Electric power: 50,000 kW capacity (1984); 88 million kWh produced (1984), 304 kWh per capita

Exports: \$108 million (f.o.b., 1983); hides and skins and transit of coffee; a large portion consists of reexports to foreign residents of Djibouti

Imports: \$179 million (f.o.b., 1983); almost all domestically needed goods—foods, machinery, transport equipment

Budget: (1983) revenues, \$118 million; grants, \$27 million; current expenditures, \$120 million; development expenditures, \$32 million; extrabudgetary expenditures, \$21 million

Monetary conversion rate: 177.67 Djibouti francs=US\$1 (October 1984)

Fiscal year: calendar year

Communications

Railroads: the Ethiopian-Djibouti railroad extends for 97 km through Djibouti

Highways: 2,800 km total; 279 km bituminous surface, 229 km improved earth, 2,292 km unimproved earth

Ports: 1 major (Dijbouti)

Civil air: 1 major transport aircraft

Airfields: 12 total, 11 usable; 1 with permanent-surface runways; 1 with runways 2,440-3,659 m, 4 with runways 1,220-2,439 m

Telecommunications: fair system of urban facilities in Djibouti and radio-relay stations at outlying places; 6,400 telephones (1.8 per 100 popl.); 2 AM stations, 1 FM station, 1 TV station; 1 Indian Ocean satellite ground station

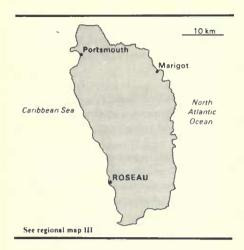
Defense Forces

Branches: Army, Navy, Air Force; paramilitary National Security Force

Military manpower: males 15-49, about 64,000; about 38,000 fit for military service

Military budget: for fiscal year ending 31 December 1984, \$27.8 million; about 22% of central government budget

Dominica



Land

752.7 km²; about one-fourth the size of Rhode Island; 67% forest; 24% arable; 2% pasture; 7% other

Water

Limits of territorial waters (claimed): 3 nm (200 nm fishing zone; 20 nm economic zone)

Coastline: 148 km

People

Population: 74,000 (July 1985), average annual growth rate -0.2%

Nationality: noun—Dominican(s); adjective—Dominican

Ethnic divisions: mostly black; some Carib-Indians

Religion: 80% Roman Catholic; Anglican, Methodist

Language: English (official); French patois widely spoken

Literacy: about 95%

Labor force: 23,000; 40% agriculture, 32% industry and commerce, 28% services; 15-20% unemployment

Organized labor: 25% of the labor force

Government

Official name: Commonwealth of Dominica

Type: independent state within Commonwealth recognizing Elizabeth II as Chief of State

Capital: Roseau

Political subdivisions: 10 parishes

Legal system: based on English common law; three local magistrate courts and the British Caribbean Court of Appeals

Branches: legislative, 11-member popularly elected unicameral House of Assembly; executive, Cabinet headed by Prime Minister; judicial, magistrate's courts and regional court of appeals

Government leader: (Mary) Eugenia CHARLES, Prime Minister (since July 1980); Clarence Augustus SEIGNORET, President (since December 1983)

Suffrage: universal adult suffrage at age 18

Elections: every five years; most recent 21 July 1980

Political parties and leaders: Labor Party of Dominica (LPD), Michael Douglas; Dominica Freedom Party (DFP), (Mary) Eugenia Charles

Voting strength: (1980 election) House of Assembly seats—DFP 17, LPD 2, independent 2

Communists: negligible

Other political or pressure groups: Dominica Liberation Movement (DLM), a small leftist group

Member of: CARICOM, Commonwealth, FAO, GATT (de facto), G-77, IBRD, IDA, IFAD, IFC, ILO, IMF, IMO, INTERPOL, OAS, UN, UNESCO, UPU, WHO, WMO

Economy

GNP: \$56.4 million (1983), \$762 per capita; 1981 real growth rate, 8%

Agriculture: bananas, citrus, coconuts, cocoa, essential oils

Major industries: agricultural processing, tourism, soap and other coconut-based products, cigars

Electric power: 7,000 kW capacity (1984); 16 million kWh produced (1984), 216 kWh per capita

Exports: \$24.7 million (1982); bananas, coconuts, lime juice and oil, cocoa, reexports

Imports: \$48.5 million (1982); machinery and equipment, foodstuffs, manufactured articles, cement

Major trade partners: exports—US, UK, other EC, other CARICOM countries

Aid: economic—bilateral ODA and OOF (1970-80), from Western (non-US) countries, \$22.6 million; no military aid

Budget: revenues, \$32 million; expenditures, \$40 million (1982)

Monetary conversion rate: 2.70 East Caribbean dollars=US\$1 (February 1984)

Fiscal year: 1 July-30 June

Communications
Railroads: none

Highways: 750 km total; 370 km paved, 380 km gravel and earth

Ports: 1 major (Roseau), I minor (Portsmouth)

Civil air: unknown number of major transport aircraft

Airfields: 2 total, 2 usable; 2 with permanentsurface runways; 1 with runways 1,220-2.439 m

Telecommunications: 4,600 telephones in fully automatic network (5.6 per 100 popl.); VHF and UHF link to St. Lucia; new SHF links to Martinique and Guadeloupe; 3 AM stations, 1 FM station, 1 TV station

Defense Forces

Branches: Royal Dominica Police Force

Dominican Republic



Land

48,734 km²; the size of New Hampshire and Vermont combined; 45% forest, 20% built on or waste, 17% meadow and pasture, 14% cultivated, 4% fallow

Land boundaries: 361 km

Water

Limits of territorial waters (claimed): 6 nm (economic, including fishing, 200 nm)

Coastline: 1,288 km

People

Population: 6,588,000 (July 1985), average annual growth rate 2.7%

Nationality: noun—Dominican(s); adjective—Dominican

Ethnic divisions: 73% mixed, 16% white, 11% black

Religion: 95% Roman Catholic

Language: Spanish

Literacy: 68%

Labor force: 1.2 million; 47% agriculture, 23% industry and commerce, 16% government, 14% services

Organized labor: 12% of labor force

Government

Official name: Dominican Republic

Type: republic

Capital: Santo Domingo

Political subdivisions: 26 provinces and the National District

Legal system: based on French civil codes; 1966 constitution

National holiday: Independence Day, 27 February

Branches: President popularly elected for a four-year term; bicameral legislature (National Congress—27-seat Senate and 120-seat Chamber of Deputies elected for four-year terms); Supreme Court

Government leader: Salvador JORGE Blanco, President (since May 1982)

Suffrage: universal and compulsory, over age 18 or married, except members of the armed forces and police, who cannot vote

Elections: last national election May 1982; next election May 1986

Political parties and leaders: Dominican Revolutionary Party (PRD), José Francisco Peña Gómez; Reformist Social Christian Party (PRSC), Joaquín Balaguer (formed in 1984 by merger of Reformist Party and Revolutionary Social Christian Party); Dominican Liberation Party (PLD), Juan Bosch; Democratic Quisqueyan Party (PQD), Elías Wessin y Wessin; Movement of National Conciliation (MCN), Jaime Manuel Fernández González; Antireelection Movement of Democratic Integration (MIDA), Francisco Augusto Lora; National Civic Union (UCN), Guillermo Delmonte Urraca; National Salvation Movement (MSN), Luis Julián Pérez; Popular Democratic Party (PDP), Luis Homero Lajara Burgos; Dominican Communist Party (PCD), Narciso Isa Conde, central committee, legalized in 1978; Dominican Popular Movement (MPD), illegal: 12th of January National Liberation Movement (ML-12E), Plinio Matos Moquete, illegal; Communist Party of the Dominican Republic (PACOREDO), Luis Montas González, illegal; Popular Socialist Party (PSP), illegal; Anti-Imperialist Patriotic Union (UPA), Iván Rodríguez; Democratic Union (UD), Ramón Antonio Flores; Revolutionary League of Workers (LRT), Claudio Tavárez; in 1983 several leftist parties, including the Communists, joined to form the Dominican Leftist Front (FID); however, they still retain individual party structures

Voting strength: (1982 election) 74% voter turnout; 46.76% PRD, 39.14% PR, 9.69% PLD; 4.41% minor parties

Communists: an estimated 7,000 to 9,000 members in several legal and illegal factions; effectiveness limited by ideological differences and organizational inadequacies

Member of: FAO, G-77, GATT, IADB, IAEA, IBA, IBRD, ICAO, ICO, IDA, IDB—Inter-American Development Bank, IFAD, IFC, IHO, ILO, IMF, IMO, INTELSAT, INTERPOL, 10OC, IRC, ISO, 1TU, OAS, PAHO, SELA, UN, UNESCO, UPU, WFTU, WHO, WMO, WTO

Economy

GNP: \$7.6 billion (1982), \$1,400 per capita; real GDP growth -1.0% (1982)

Agriculture: main crops—sugarcane, coffee, cocoa, tobacco, rice, corn

Major industries: tourism, sugar processing, nickel mining, gold mining, textiles, cement

Electric power: 1,360,000 kW capacity (1984); 3.1 billion kWh produced (1984), 483 kWh per capita

Exports: \$781.7 million (f.o.b., 1983); sugar, nickel, coffee, tobacco, cocoa

Imports: \$1.3 billion (f.o.b., 1983); foodstuffs, petroleum, industrial raw materials, capital equipment

Major trade partners: exports—46% US, including Puerto Rico (1980); imports—45% US, including Puerto Rico (1980)

Dominican Republic

(continued)

Aid: economic—bilateral commitments, including Ex-1m (FY70-83), from US, \$599 million; ODA and OOF from other Western countries (1970-82), \$210 million; military authorized from US (1970-83), \$33 million

Budget: revenues, \$1.1 billion; expenditures, \$1.0 million (1983)

Monetary conversion rate: 1 peso=US\$1 (December 1984)

Fiscal year: calendar year

Communications

Railroads: 375 km total of 1.435-meter gauge, privately owned

Highways: 12,000 km total; 5,800 km paved, 5,600 km gravel and improved earth, 600 km unimproved

Pipelines: refined products, 69 km

Ports: 4 major (Santo Domingo, Haina, San Pedro de Macorís, Puerto Plata), 17 minor

Civil air: 14 major transport aircraft

Airfields: 47 total, 34 usable; 14 with permanent-surface runways; 2 with runways 2,440-3,659 m, 9 with runways 1,220-2,439 m

Telecommunications: relatively efficient domestic system based on islandwide radio-relay network; 175,100 telephones (3 per 100 popl.); 122 AM, 62 FM, 37 TV stations; 1 co-axial submarine cable; 1 Atlantic Ocean satellite station

Defense Forces

Branches: Army, Navy, Air Force

Military manpower: males 15-49, 1,637,000; 1,080,000 fit for military service; 82,000 reach military age (18) annually

Ecuador



Land

283,561 km² (including Galapagos Islands); the size of Colorado; 55% forest; 11% cultivated, 8% meadow and pasture; 26% waste, urban, or other (excludes the Oriente and the Galapagos Islands, for which information is not available)

Land boundaries: 1,931 km

Water

Limits of territorial waters (claimed): 200 nm

Coastline: 2,237 km (includes Galapagos Islands)

People

Population: 8,884,000 (July 1985), average annual growth rate 2.7%

Nationality: noun—Ecuadorean(s); adjective—Ecuadorean

Ethnic divisions: 55% mestizo (mixed Indian and Spanish), 25% Indian, 10% Spanish, 10% black

Religion: 95% Roman Catholic (majority nonpracticing)

Language: Spanish (official); Indian dialects, especially Quechua

Literacy: 84%

Labor force: (1983) 2.8 million; 52% agriculture, 13% manufacturing, 7% commerce, 4% construction, 4% public administration, 16% other services and activities

Organized labor: less than 15% of labor force

Government

Official name: Republic of Ecuador

National holiday: Independence Day, 10 August

Type: republic

Capital: Quito

Political subdivisions: 20 provinces including Galapagos Islands

Legal system: based on civil law system; progressive new constitution passed in January 1978 referendum; came into effect following the installation of a new civilian government in August 1979; legal education at four state and two private universities; has not accepted compulsory ICJ jurisdiction

Branches: executive; unicameral legislature (Chamber of Representatives); independent judiciary

Government leader: León FEBRES-CORDERO Ribadeneyra, President (since August 1984)

Suffrage: universal over age 18; compulsory for literates

Elections: parliamentary and presidential elections held January 1984; second-stage presidential election held May 1984; government and legislature took office in August 1984; an amendment to the constitution in August 1983 changed the term of office for the president from 5 to 4 years; the 59 deputies elected by the provinces serve for 2 years; the 12 at-large deputies serve for 4 years

Political parties and leaders: Social Christian Party (PSC, the party of President León Febres-Cordero), center-right; Popular Democracy (DP), Osvaldo Hurtado; Christian Democratic, Julio César Trujillo; Democratic Left (ID); Social Democratic, Rodrigo Borja; Radical Alfarist Front (FRA), Cecilia Calderón de Castro, populist; Democratic Party (PD), Francisco Huerta, center-left; Radical Liberal Party, Blasco Peñaherrera, centerright; Conservative Party, José Terán, centerright; Concentration of Popular Forces (CFP), Averroes Bucaram, populist; People, Change, and Democracy (PCD), Aquiles Rigail, center-left; Ecuadorean Roldocist Party (PRE), Abdala Bucaram, populist: Democratic Popular Movement (MPD), Jaime Hurtado, Communist: Revolutionary Nationalist Party (PNR), Carlos Julio Arosemena, center-right; Democratic Institutionalist Coalition, Otto Arosemena. center-right; Broad Leftist Front (FADI), René Maugé, pro-Moscow Communist

Voting strength: results of May 1984 presidential runoff election—León Febres-Cordero of the Social Christian Party, who headed the coalition National Reconstruction Front, 52%; Rodrigo Borja of the Democratic Left, 48%

Communists: Communist Party of Ecuador (PCE, pro-Moscow, René Maugé—secretary general), 6,000 members; Communist Party of Ecuador/Marxist Leninist (PCMLE, independent), 6,000 members; Revolutionary Socialist Party of Ecuador (PSRE, pro-Cuba), 100 members plus an estimated 5,000 sympathizers

Member of: Andean Pact, ECOSOC, FAO, G-77, IADB, IAEA, IBRD, ICAO, ICO, IDA, IDB—Inter-American Development Bank, IFAD, IFC, IHO, ILO, IMF, IMO, INTELSAT, INTERPOL, IRC, ITU, LAIA, NAM, OAS, OPEC, PAHO, SELA, UN, UNESCO, UPEB, UPU, WFTU, WHO, WMO, WTO

Economy

GNP: \$11.3 billion (1983), \$1,343 per capita; 61% private consumption, 15% public consumption, 26% gross investment, 2% foreign (1982); growth rate -3.3% (1983)

Agriculture: main crops—bananas, coffee, cocoa, sugarcane, corn, potatoes, rice

Fishing: catch 636,532 metric tons (1982); exports \$210 million (1982), imports negligible

Major industries: food processing, textiles, chemicals, fishing, petroleum

Electric power: 1,716,000 kW capacity (1984); 3.4 billion kWh produced (1984), 390 kWh per capita

Exports: \$2,365 million (f.o.b., 1983); petroleum exports \$1,750 million; bananas, coffee, cocoa, fish products

Imports: \$1,408 million (c.i.f., 1983); agricultural and industrial machinery, industrial raw materials, building supplies, chemical products, transportation and communication equipment

Major trade partners: exports (1982)—52% US, 25% Latin America and Caribbean, 1% Japan, 1% Italy, 1% FRG; imports (1982) 45% US, 15% Latin America and Caribbean, 12% Japan (1982)

Aid: economic—other Western countries (1970-82), \$498 million; US (FY70-83), \$250; Communist countries (1970-83), \$46 million; military—US (FY70-83) \$57 million

Budget: (1982) revenues, \$1,424 million; expenditures, \$2,155 million

Monetary conversion rate: official, 67.18 sucres=US\$1; floating, 119.50 sucres=US\$1 (January 1984)

Fiscal year: calendar year

Communications

Railroads: 1,930 km total; all 1.067-meter gauge single track

Highways: 69,280 km total; 11,925 km paved, 24,400 km gravel, 32,955 km earth roads and tracks

Inland waterways: 1,500 km

Pipelines: crude oil, 800 km; refined products, 1,358 km

Ports: 3 major (Guayaquil, Manta, Puerto Bolívar, Esmeraldas), 6 minor

Civil air: 44 major transport aircraft

Airfields: 167 total, 166 usable; 23 with permanent-surface runways; 1 with runways over 3,659 m, 6 with runways 2,440-3,659 m, 22 with runways 1,220-2,439 m

Telecommunications: domestic facilities generally adequate; 1 Atlantic Ocean satellite station; 290,200 telephones (3.3 per 100 popl.); 260 AM, 38 FM, 23 TV stations

Defense Forces

Branches: Ecuadorean Army, Ecuadorean Air Force, Ecuadorean Navy

Military manpower: males 15-49, 2,029,000; 1,379,000 fit for military service; 93,000 reach military age (20) annually

Military budget: estimated for the fiscal year ending 31 December 1985, \$136.2 million; about 7.3% of the central government budget



Land

1,001,449 km²; the size of Texas and Oregon combined; 96.5% desert, waste, or urban; 2.8% cultivated (of which about 70% is multiple crop); 0.7% inland water

Land boundaries: approximately 2,580 km

Water

Limits of territorial waters (claimed): 12 nm (economic, including fishing, 200 nm)

Coastline: 2,450 km (1967)

People

Population: 48,305,000 (July 1985), average annual growth rate 2.6%

Nationality: noun—Egyptian(s); adjective— Egyptian or Arab Republic of Egypt

Ethnic divisions: 90% Eastern Hamitic stock; 10% Greek, Italian, Syro-Lebanese

Religion: (official estimate) 94% Muslim (mostly Sunni), 6% Coptic Christian and other

Language: Arabic (official); English and French widely understood by educated classes

Literacy: 40%

Labor force: 13.4 million; 45-50% agriculture, 13% industry, 11% trade and finance,

26% services and other; shortage of skilled labor; unemployment about 7%

Organized labor: I to 3 million

Government

Official name: Arab Republic of Egypt

Type: republic

Capital: Cairo

Political subdivisions: 26 governorates

Legal system: based on English common law, Islamic law, and Napoleonic codes; permanent constitution written in 1971; judicial review of limited nature in Supreme Court, also in Council of State, which oversees validity of administrative decisions; legal education at Cairo University; accepts compulsory ICJ jurisdiction, with reservations

National holiday: National Day, 23 July

Branches: executive power vested in President, who appoints Cabinet; People's Assembly is principal legislative body, with Shura Council having consultative role; independent judiciary administered by Minister of Justice

Government leaders: Mohammed Hosni MUBARAK, President (since 1981); Kamal Hasan 'ALI, Prime Minister (since 1984)

Suffrage: universal over age 18

Elections: regular elections to People's Assembly every five years (most recent May 1984); two-thirds of Shura Council is elected for six-year term (first elections were in September 1980) with remaining members appointed by President; presidential election every six years; last held October 1981

Political parties and leaders: formation of political parties must be approved by government; National Democratic Party, led by Mubarak, is the dominant party; legal opposition parties are Socialist Liberal Party, Kamal Murad; Socialist Labor Party, Ibrahim

Shukri; National Progressive Unionist Grouping, Khalid Muhyi-al-Din; Umma Party, Ahmad al-Sabahi; and New Wafd Party, Fu'ad Sirai al-Din

Communists: approximately 500 party members

Other political or pressure groups: Islamic groups are illegal, but the largest one, the Muslim Brotherhood, is tolerated by the government; trade unions and professional associations are officially sanctioned

Member of: AAPSO, AfDB, FAO, G-77, GATT, IAEA, IBRD, ICAC, ICAO, IDA, IDB—Islamic Development Bank, IFAD, IFC, IHO, ILO, IMF, IMO, INTELSAT, INTERPOL, IOOC, IPU, IRC, ITU, IWC—International Wheat Council, NAM, OAU, OIC, UN, UNESCO, UPU, WHO, WIPO, WMO, WPC, WSG, WTO; Egypt suspended from Arab League and OAPEC in April 1979

Economy

GNP: \$20.0 billion (1983; based on market exchange rate of 1.23 Egyptian pounds= US\$1), \$437 per capita; real growth of 6% in 1982

Agriculture: main cash crop—cotton; other crops—rice, onions, beans, citrus fruit, wheat, corn, barley; not self-sufficient in food

Major industries: textiles, food processing, chemicals, petroleum, construction, cement

Electric power: 6,836,000 kW capacity (1984); 35.931 billion kWh produced (1984), 763 kWh per capita

Exports: \$3.6 billion (f.o.b., 1984 est.); crude petroleum, raw cotton, cotton yarn and fabric

Imports: \$9.4 billion (c.i.f., 1984 est.); foodstuffs, machinery and equipment, fertilizers, woods

Major trade partners: US, EC countries

El Salvador

Monetary conversion rate: official rate 0.70 Egyptian pound=US\$1; official "incentive" rate 0.84 Egyptian pound=US\$1; parallel or "own" exchange market rate 1.23 Egyptian pounds=US\$1 (October 1983)

Fiscal year: July through June

Communications

Railroads: 4,857 km total; 951 km double track; 25 km electrified; 4,510 km 1,435-meter standard gauge, 347 km 0.750-meter gauge

Highways: 47,025 km total; 12,300 km paved, 2,500 km gravel and crushed stone, 14,200 km improved earth, 18,025 km unimproved earth

Inland waterways: 3,360 km; Suez Canal, 195 km long, used by oceangoing vessels drawing up to 16.1 meters of water; Alexandria-Cairo waterway navigable by barges of 550-metric ton capacity; Nile and large canals by barges of 420-metric-ton capacity; Ismailia Canal by barges of 200- to 300-metric-ton capacity; secondary canals by sailing craft of 10- to 70-metric-ton capacity

Freight carried: Suez Canal (1983) 257 million metric tons, of which 98 million metric tons were petroleums, oils, and lubricants

Pipelines: crude oil, 930 km; refined products, 596 km; natural gas, 460 km

Ports: 4 major (Alexandria, Port Said, Suez, Safaja); 15 minor; 8 petroleum, oil, and lubricant terminals

Civil air: 46 major transport aircraft

Airfields: 95 total, 77 usable; 63 with permanent-surface runways; 2 with runways over 3,659 m, 44 with runways 2,440-3,659 m, 21 with runways 1,220-2,439 m

Telecommunications: system is large but still inadequate for needs; principal centers are Alexandria, Cairo, Al Mansurah, Ismailia, and Tanta; intercity connections by coaxial cable and microwave; extensive upgrading in

progress; est. 600,000 telephones (1.3 per 100 popl.); 25 AM, 5 FM, 47 TV stations; 1 Atlantic Ocean satellite station; 1 Indian Ocean satellite station; 3 submarine coaxial cables; troposheric scatter to Sudan; radio-relay to Libya

Defense Forces

Branches: Army, Navy, Air Force, Air Defense Command

Military manpower: males 15-49, 12,035,000; 7,848,000 fit for military service; about 495,000 reach military age (20) annually



See regional map 111

Land

21,041 km²; the size of Massachusetts; 32% crop (9% corn, 7% coffee, 5% cotton, 11% other), 31% nonagricultural, 26% meadow and pasture, 11% forest

Land boundaries: 515 km

Water

Limits of territorial waters (claimed): 200 nm

Coastline: 307 km

People

Population: 5,072,000 (July 1985), average annual growth rate 2.8%

Nationality: noun—Salvadoran(s); adjective—Salvadoran

Ethnic divisions: 89% mestizo, 10% Indian, 1% white

Religion: predominantly Roman Catholic (probably 97-98%), with activity by Protestant groups throughout the country

Language: Spanish, Nahua (among some Indians)

Literacy: 65%

Labor force: 1.7 million (est. 1982); 25% agriculture, 16% manufacturing, 16% commerce, 13% government, 9% financial

services, 6% transportation, 15% other (1984 est.); shortage of skilled labor and large pool of unskilled labor, but manpower training programs improving situation; significant unemployment

Organized labor: 8% total labor force; 10% agricultural labor force; 7% urban labor force (1982)

Government

Official name: Republic of El Salvador

Type: republic

Capital: San Salvador

Political subdivisions: 14 departments

Legal system: based on Spanish law, with traces of common law; new constitution enacted in December 1983; judicial review of legislative acts in the Supreme Court; legal education at University of El Salvador; accepts compulsory ICJ jurisdiction, with reservations

National holiday: Independence Day, 15 September

Branches: Legislative Assembly (60 seats), Executive, Supreme Court

Government leaders: José Napoleón DUARTE, President (since June 1984); Rodolfo CASTILLO Claramount Vice President (since June 1984); Abraham RODRIGUEZ, First Presidential Designate (since September 1984); René FORTIN, Magaña, Second Presidential Designate (since September 1984)

Suffrage: universal over age 18

Elections: Legislative Assembly (formerly Constituent Assembly), 28 March 1982; presidential election, 25 March 1984; presidential runoff election, 6 May 1984 (next scheduled for 1989); Legislative Assembly election scheduled for 31 March 1985

Political parties and leaders: Christian Democratic Party (PDC), José Napoleón Duarte;

National Conciliation Party (PCN), Raúl Molina; Democratic Action (AD), René Fortín Magaña; Salvadoran Popular Party (PPS), Francisco Quiñónez; National Republican Alliance (ARENA), Maj. (Ret.) Roberto D'Aubuisson; Salvadoran Authentic Institutional Party (PAISA), Roberto Escobar García

Voting strength: Legislative Assembly— PDC, 24 seats; ARENA, 19 seats; PAISA, 9 seats; PCN, 5 seats; AD, 2 seats; PP\$, 1 seat

Other political or pressure groups: leftist revolutionary movement-Unified Revolutionary Directorate (DRU) and Farabundo Martí National Liberation Front (FMLN), leadership bodies of the insurgency; Popular Liberation Forces (FPL), Armed Forces of the National Resistance (FARN), People's Revolutionary Army (ERP), Salvadoran Communist Party/Armed Forces of Liberation (PCS/FAL), and Central American Workers' Revolutionary Party (PRTC)/ Popular Liberation Revolutionary Armed Forces (FARLP); militant front organizations— Revolutionary Coordinator of Masses (CRM; alliance of front groups), Popular Revolutionary Bloc (BPR), Unified Popular Action Front (FAPU), Popular Leagues of 28 February (LP-28), National Democratic Union (UDN), and Popular Liberation Movement (MLP); Revolutionary Democratic Front (FDR), coalition of CRM and Democratic Front (FD), controlled by DRU; FD consists of moderate leftist groups-Independent Movement of Professionals and Technicians of El Salvador (MIPTES), National Revolutionary Move ment (MNR), and Popular Social Christian Movement (MPSC); extreme rightist vigilante organizations or death squads—Secret Anti-Communist Army (ESA); Maximiliano Hernández Brigade; Organization for Liberation From Communism (OLC)

Labor organizations: Federation of Construction and Transport Workers Unions (FESINCONSTRANS), independent; Salvadoran Communal Union (UCS), peasant association; General Confederation of Trade Unions (CGS); United Confederation of Workers (CUT), leftist; Popular Democratic

Unity (UPD), moderate labor coalition which includes FESINCONSTRANS, UCS, and other democratic labor organizations

Business organizations: National Association of Private Enterprise (ANEP), conservative; Productive Alliance (AP), conservative; National Federation of Salvadoran Small Businessmen (FENAPES), conservative

Member of: FAO, G-77, IADB, IAEA, IBRD, ICAC, ICAO, ICO, IDA, IDB—Inter-American Development Bank, IFAD, IFC, ILO, IMF, IMO, INTELSAT, INTERPOL, ITU, IWC—International Wheat Council, OAS, ODECA, PAHO, SELA, UN, UNESCO, UPU, WFTU, WHO, WIPO, WMO, WTO

Economy

GDP: \$4.3 billion (1984 est.), \$872 per capita

Agriculture: main crops—coffee, cotton, corn, sugar, beans, rice

Fishing: catch 12,897 metric tons (1982)

Major industries: food processing, textiles, clothing, petroleum products

Electric power: 700,000 kW capacity (1984); 1.7 billion kWh produced (1984), 340 kWh per capita

Exports: \$737 million (f.o.b., 1983); coffee, cotton, sugar

Imports: \$892 million (c.i.f., 1983); machinery, intermediate goods, petroleum, construction materials, fertilizers, foodstuffs

Major trade partners: exports—33% US, 15% FRG, 12% Guatemala; imports—39% US, 18% Guatemala, 9% Mexico

Aid: economic—authorized from US, including Ex-Im (FY70-83), \$690 million; ODA and OOF committed by other Western countries (1970-82), \$95 million; military—from US (FY70-83), \$215 million

Budget: (1983) government revenues, \$502 million; expenditures, \$582 million

Equatorial Guinea

Monetary conversion rate: 2.5 colones=US\$1 (February 1984)

Fiscal year: calendar year

Communications

Railroads: 602 km 0.914-meter gauge, single track

Highways: 10,000 km total; 1,500 km paved, 4,100 km gravel, 4,400 km improved and unimproved earth

Inland waterways: Lempa River partially navigable

Ports: 2 major (Acajutla, La Unión), I minor

Civil air: 7 major transport aircraft

Airfields: 156 total, 128 usable; 5 with permanent-surface runways; 1 with runways 2,440-3,659 m; 7 with runways 1,220-2,439 m

Telecommunications: nationwide trunk radio-relay system; connection into Central American microwave net; 100,000 telephones (2 per 100 popl.); 76 AM, 9 FM, 9 TV stations; 1 Atlantic Ocean Satellite station

Defense Forces

Branches: Army, Navy, Air Force, National Guard, National Police, Treasury Police

Military manpower: males 15-49, 1,154,000; 733,000 fit for military service; 60,000 reach military age (18) annually

Military budget: estimated for fiscal year ending 31 December 1985, \$208 million; about 21.4% of the central government budget



Land

28,051 km²; the size of Maryland; Rio Muni, about 25,900 km², largely forest; Bioko (formerly known as Fernando Po), about 2,072 km

Land boundaries: 539 km

Water

Limits of territorial waters (claimed): 12 nm

Coastline: 296 km

People

Population: 282,000 (July 1985), average annual growth rate 2.5% Rio Muni—212,000 (July 1985), average annual growth rate 2.5%; Fernando Po—71,000 (July 1985), average annual growth rate 2.5%

Nationality: noun—Equatorial Guinean(s); adjective—Equatorial Guinean

Ethnic divisions: indigenous population of Bioko, primarily Bubi, some Fernandinos; of Rio Muni, primarily Fang; less than 1,000 Europeans, primarily Spanish

Religion: natives all nominally Christian and predominantly Roman Catholic; some pagan practices retained

Language: Spanish (official); pidgin English, Fang

Literacy: 55%

Labor force: most Equatorial Guineans involved in subsistence agriculture; labor shortages on plantations

Government

Official name: Republic of Equatorial Guinea

Type: republic

Capital: Malabo

Political subdivisions: 3 regions; 7 provinces with appointed governors

Legal system: in transition; constitution approved 15 August 1982 by popular referendum; in part based on Spanish civil law and custom

National holiday: 12 October

Branches: constitution provides for president with broad powers, prime minister, unicameral legislature (Chamber of Representatives of the People) and free judiciary

Government leader: Col. Teodoro OBIANG NGUEMA MBASOGO, President (since August 1979)

Suffrage: universal for adults

Elections: parliamentary elections held October 1983

Political parties and leaders: political parties suspended; before coup of 3 August 1979, National Unity Party of Workers (PUNT) was the sole legal party

Communists: no significant number of Communists but some sympathizers

Member of: AfDB, Conference of East and Central African States, ECA, FAO, G-77, GATT (de facto), IBRD, ICAO, IDA, IFAD, ILO, IMF, IMO, INTERPOL, ITU, NAM, OAU, UN, UNESCO, UPU, WHO

Economy

GNP: \$75 million (1983); \$417 per capita (Note: economy destroyed during regime of former President Masie Nguema)

Equatorial Guinea

(continued)

Agriculture: major cash crops-Rio Muni, timber, coffee; Bioko, cocoa; main food products-rice, yams, cassava, bananas, oil palm nuts, manioc, livestock

Major industries: fishing, sawmilling

Electric power: 10,000 kW capacity (1984); 17 million kWh produced (1984), 61 kWh per capita

Exports: \$16.9 million (1982 est.); cocoa, coffee, wood

Imports: \$41.5 million (1982 est.); foodstuffs, chemicals and chemical products, textiles

Major trade partner: Spain

Budget: (1976) receipts, \$2.8 million

Monetary conversion rate: ekuele replaced by Communauté Financière Africaine franc (CFA) in 1985; 479.875 CFA francs=US\$1 (December 1984)

Fiscal year: calendar year

Communications Railroads: none

Highways: Rio Muni-2,460 km, including approx. 185 km bituminous, remainder gravel and earth; Bioko-300 km, including 146 km bituminous, remainder gravel and earth

Inland waterways: no significant waterways

Ports: 1 major (Malabo), 3 minor

Civil air: 1 major transport aircraft

Airfields: 3 total, 2 usable; 2 with permanentsurface runways; 1 with runways 2,440-3,659 m. 1 with runways 1,220-2,439 m

Telecommunications: poor system with adequate government services; international communications from Bata and Malabo to African and European countries; 2,000 telephones (0.6 per 100 popl.); 2 AM stations, no FM stations, 1 TV station

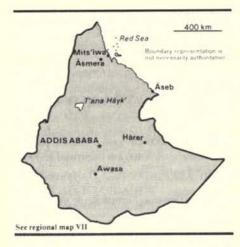
Defense Forces

Branches: Army, Navy

Military manpower: males 15-49, 62,000; 31,000 fit for military service

Military budget: for fiscal year ending 31 December 1981, \$6.2 million; 21% of central government budget

Ethiopia



Land

1.221.900 km2; four-fifths the size of Alaska; 55% meadow and natural pasture; 10% crop and orchard; 6% forest and wood; 29% wasteland, urban, or other

Land boundaries: 5,198 km

Limits of territorial waters (claimed): 12 nm; for sedentary fisheries, territorial sea extends to limit of fisheries

Coastline: 1.094 km (includes offshore islands)

People

Population: 42,289,000 (July 1985), average annual growth rate 0.7%

Nationality: noun-Ethiopian(s); adjective-Ethiopian

Ethnic divisions: 40% Oromo, 32% Amhara and Tigrean, 9% Sidamo, 6% Shankella, 6% Somali, 4% Afar, 2% Gurage, 1% other

Religion: 40-45% Muslim, 35-40% Ethiopian Orthodox, 15-20% animist, 5% other

Language: Amharic (official), Tigrinya, Orominga, Arabic, English (major foreign language taught in schools)

Literacy: about 15%

Labor force: 90% agriculture and animal husbandry; 10% government, military, and quasi-government

Organized labor: All Ethiopian Trade Union formed by the government in January 1977 to represent 273,000 registered trade union members

Government

Official name: Socialist Ethiopia

Type: under military rule since September 1974; monarchy abolished in March 1975, but republic not yet declared

Capital: Addis Ababa

Political subdivisions: 14 provinces (also referred to as regional administrations)

Legal system: complex structure with civil, Islamic, common, and customary law influences; constitution suspended September 1974; military leaders have promised a new constitution but established no time frame for its adoption; legal education at Addis Ababa University; has not accepted compulsory ICJ jurisdiction

National holiday: Popular Revolution Commemoration Day, 12 September

Branches: executive power exercised by the Provisional Military Administrative Council (PMAC), dominated by its chairman and small circle of associates; predominantly civilian Cabinet holds office at sufferance of military; legislature dissolved September 1974; judiciary at higher levels based on Western pattern, at lower levels on traditional pattern, without jury system in either

Government leader: Lt. Col. MENGISTU Haile-Mariam, Chairman of the Provisional Military Administrative Council (since February 1977)

Suffrage: universal over age 21

Elections: none (January 1985)

Political parties and leaders: Ethiopian Workers Party (WPE) founded in September 1984; headed by Mengistu Haile-Mariam

Communists: government is officially Marxist-Leninist

Other political or pressure groups: important dissident groups include Eritrean Liberation Front (ELF), Eritrean People's Liberation Front (EPLF), and Eritrean Liberation Front/Popular Liberation Forces in Eritrea; Tigrean People's Liberation Front (TPLF) in Tigray Province; Western Somali Liberation Front (WSLF) in the Ogaden region

Member of: AfDB, ECA, FAO, G-77, IAEA, IBRD, ICO, ICAO, IDA, IFAD, IFC, ILO, IMF, IMO, INTELSAT, INTERPOL, IPU, ITU, NAM, OAU, UN, UNESCO, UPU, WFTU, WHO, WMO, WTO

Economy

GDP: \$5.0 billion (1983/84 est.), \$119 per capita; real growth rate 3.7% (1983/84)

Agriculture: main crop—coffee; also grain

Major industries: cement, sugar refining, cotton textiles, food processing, oil refinery

Electric power: 412,000 kW capacity (1984); 902 million kWh produced (1984), 26 kWh per capita

Exports: \$403 million (f.o.b., 1983/84 est.); 61% coffee, 10% hides and skins

Imports: \$906 million (c.i.f., 1983/84)

Major trade partners: exports—US, FRG, Djibouti, Japan, Saudi Arabia, France, Italy; imports—USSR, Italy, FRG, Japan, UK, US

Budget: revenues and cash grants, \$1.1 billion; current expenditures, \$1.0 billion; development expenditures, \$467 million (1983/84)

External debt: \$1.0 billion, 1981/82; debt service payment, \$1.3 billion outstanding (1983/84); 11.0% of exports of goods and nonfactor services (1982/83)

Monetary conversion rate: 2.07 Ethiopian birr=US\$1 (31 October 1983)

Fiscal year: 8 July-7 July

Communications

Railroads: 1,089 km total; 782 km 1.000meter gauge, of which 97 km are in Djibouti; 307 km 0.950-meter gauge

Highways: 44,300 km total; 3,888 km bituminous, 8,344 km gravel, 2,456 km improved earth, 29,612 km unimproved earth

Ports: 2 major (Aseb, Massawa)

Civil air: 22 major transport aircraft

Atrfields: 170 total, 136 usable; 7 with permanent-surface runways; 1 with runways over 3,659 m, 8 with runways 2,440-3,659 m, 45 with runways 1,220-2,439 m

Defense Forces

Branches: Army, Navy, Air Force, Air Defense; paramilitary Emergency Strike Force Police

Military manpower: males 15-49, 9,580,000; 5,146,000 fit for military service; 489,000 reach military age (18) annually

Military budget: for fiscal year ending 7 July 1984, \$420.1 million; 25.1% of central government budget

Falkland Islands (Islas Malvinas)

55 km



NOTE: The possession of the Falkland Islands has been disputed by the UK and Argentina (which refers to them as the Islas Malvinas) since 1833.

Land

Colony—16,654 km²; about the size of Connecticut; area consists of some 200 small islands and two principal islands, East Falkland (6,680 km²) and West Falkland (5,276 km²); dependencies—South Sandwich Islands, South Georgia, and the Shag and Clerke Rocks

Water

Limits of territorial waters (claimed): 3 nm

Coastline: 1.288 km

People

Population: 2,000 (July 1985), average annual growth rate 0%

Nationality: noun—Falkland Islander(s); adjective—Falkland Island

Ethnic divisions: almost totally British

Religion: predominantly Anglican

Language: English

Literacy: compulsory education up to age 14

Labor force: 1,100 (est.); est. over 95% in agriculture, mostly sheepherding

Government

Official name: Colony of the Falkland Islands

Type: British dependent territory

Capital: Stanley

Political subdivisions: local government is confined to capital

Legal system: English common law

Branches: Civil Commissioner (replaced governors in post—Falklands war period); shares power with local garrison commander

Government leaders: Rex M. HUNT, Civil Commissioner (since June 1982); Maj. Peter DE LA BILLIERE, Military Commissioner and Commander in Chief Land Forces (since June 1984)

Suffrage: universal adult at age 18

Economy

Agriculture: predominantly sheep farming

Major industry: wool processing

Electric power: 1,250 kW capacity (1984); 2 million kWh produced (1984), 1,100 kWh per capita

Exports: to UK, \$5.2 million (1982); wool, hides and skins, and other

Imports: from UK, \$8.2 million (1982); food, clothing, fuels, and machinery

Major trade partners: nearly all exports to the UK, also some to the Netherlands and to Japan; imports from Curaçao, Japan, and the UK

Aid: economic commitments—(1970-79) Western (non-US) countries, ODA and OOF, \$24 million

Budget: revenues, \$5 million (1982); expenditures, \$4.8 million (1982)

Monetary conversion rate: .833 Falkland Island pound=.833 pounds sterling=US\$1 (December 1984)

Communications

Railroads: none

Highways: 510 km total; 30 km paved, 80 km gravel, and 400 km unimproved earth

Ports: 1 major (Port Stanley), 4 minor

Civil air: no major transport aircraft

Airfields: 5 total, 4 usable, 1 with permanentsurface runways; 1 with runways 1,200-2,439 m; 1 new airfield with permanent surface runway under construction

Telecommunications: government-operated radiotelephone networks providing effective service to almost all points on both islands; approximately 590 telephones (est. 30 per 100 popl.); 1 AM station; satellite station under construction

Defense Forces

Defense is the responsibility of the United Kingdom

Faroe Islands



Land

1,340 km²; slightly larger than Rhode Island; less than 5% arable, of which only a fraction cultivated; archipelago consisting of 18 inhabited islands and a few uninhabited islets

Water

Limits of territorial waters (claimed): 3 nm; fishing 200 nm

Coastline: 764 km

People

Population: 46,000 (July 1985), average annual growth rate 1.0%

Nationality: noun—Faroese (sing., pl.); adjective—Faroese

Ethnic divisions: homogeneous white population

Religion: Evangelical Lutheran

Language: Faroese (derived from Old Norse), Danish

Literacy: 99%

Labor force: 17,585; largely engaged in fishing, manufacturing, transportation, and commerce

Government

Official name: Faroe Islands

Type: self-governing province within the Kingdom of Denmark; 2 representatives in Danish parliament

Capital: Tórshavn on the island of Streymoy

Political subdivisions: 7 districts, 49 communes, 1 town

Legal system: based on Danish law; Home Rule Act enacted 1948

Branches: legislative authority rests jointly with Crown, acting through appointed High Commissioner, and 32-member provincial parliament (Lagting) in matters of strictly Faroese concern; executive power vested in Crown, acting through High Commissioner, but exercised by provincial cabinet responsible to provincial parliament

Government leaders: MARGRETHE II, Queen (since January 1972); Atli DAM, Lagmand, Prime Minister (since December 1984); Niels BENTSEN, Danish Governor (since 1981)

Suffrage: universal, but not compulsory, over age 21

Elections: held every four years; most recent, 8 November 1984

Political parties and leaders: four-party ruling coalition—Social Democratic, Atli Dam; Republican, Erlendur Patursson; Home Rule, Tobjørn Poulsen; Peoples, Jógvan Sundstein

Voting strength: (January 1985) four-party coalition—17 of 32 seats

Communists: insignificant number

Member of: Nordic Council

Economy

GDP: \$369.3 million (1980), about \$8,799 per capita

Agriculture: sheep and cattle grazing

Fishing: catch 248,705 metric tons (1982); exports, \$162.3 million (1980)

Major industry: fishing

Electric power: 66,600 kW capacity (1984); 205 million kWh produced (1984), 4,556 kWh per capita

Exports: \$178.7 million (f.o.b., 1980); mostly fish and fish products

Imports: \$222.1 million (c.i.f., 1980); machinery and transport equipment, petroleum and petroleum products, food products

Major trade partners: exports 21.3% Denmark, 13.4% UK, 12.4% FRG, 11.7% US (1980)

Budget: (FY81) expenditures, \$98.8 million, revenues, \$98.8 million

Monetary conversion rate: 10.80 Danish kroner=US\$1 (November 1984 average)

Fiscal year: calendar year

Communications

Railroads: none

Highways: 200 km

Ports: 2 major, 8 minor

Civil air: no major transport aircraft

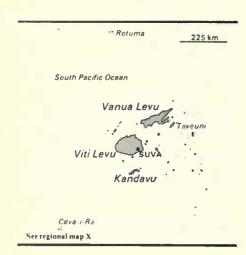
Airfields: 1 usable with permanent-surface runways 1,220-2,439 m

Telecommunications: good international communications; fair domestic facilities; 20,400 telephones (46.3 per 100 popl.); 1 AM, 3 FM stations; 3 coaxial submarine cables

Defense Forces

Defense is the responsibility of Denmark

Military manpower: males 15-49 included with Denmark



Land

18,376 km²; the size of Massachusetts; consists of more than 300 islands and many more coral atolls and cays; the larger islands—Viti Levu, Taveuni, and Kandavu—are mountainous and volcanic in origin, with peaks rising over 1,210 meters; land ownership—83.6% Fijians, 7.2% European, 6.4% government, 1.7% Indians, 1.1% other; about 30% of land area is suitable for farming

Water

Limits of territorial waters (claimed): 12 nm (economic, including fishing, 200 nm)

Coastline: 1,129 km

People

Population: 700,000 (July 1985), average annual growth rate 2.1%

Nationality: noun—Fijian(s); adjective—Fijian

Ethnic divisions: 50% Indian, 45% Fijian; 5% European, other Pacific Islanders, overseas Chinese, and others

Religion: Fijians are mainly Christian, Indians are Hindu with a Muslim minority

Language: English (official), Fijian, Hindustani spoken among Indians

Literacy: 80%

Labor force: 176,000 (1979); 43.8% agriculture, 15.6% industry

Organized labor: about 50% of labor force organized into about 60 unions; unions organized along lines of work and ethnic origin

Government

Official name: Fiji

Type: independent parliamentary state within Commonwealth; Elizabeth II recognized as chief of state

Capital: Suva, located on the south coast of the island of Viti Levu

Political subdivisions: 14 provinces

Legal system: based on British system

National holiday: Fiji Day, 10 October

Branches: executive—Prime Minister and Cabinet; legislative—52-member House of Representatives; 22-member appointed Senate; judicial—Supreme Court, Court of Appeal, Magistrate's Courts

Government leader: Ratu Sir Kamisese MARA, Prime Minister (since 1966 [as Chief Minister during preindependence days])

Suffrage: universal adult

Elections: every five years unless House dissolves earlier; last held July 1982

Political parties: Alliance, primarily Fijian, headed by Ratu Mara; National Federation, primarily Indian, headed by Siddiq Koya; Western United Front, Fijian, Ratu Osea Gauidi

Voting strength: (July 1982) House of Representatives—(Alliance Party 28 seats; National Federation Party/Western United Front coalition 24 seats

Communists: few, no figures available (January 1985)

Member of: ADB, Colombo Plan, Commonwealth, EC (associate), FAO, G-77, GATT (de facto), 1BRD, ICAO, IDA, IFAD, IFC, ILO, IMF, INTELSAT, INTERPOL, ISO, ITU, UN, UPU, WFTU, WHO, WIPO, WMO

Economy

GDP: \$1.85 billion (1982), \$1,852 per capita; annual growth rate, 0.5% (1979-82)

Agriculture: main crops—sugar, copra, ginger, rice; major deficiency, grains

Major industries: sugar refining, tourism, gold, lumber, small industries

Electric power: 210,000 kW capacity (1984); 223 million kWh produced (1984), 325 kWh per capita

Exports: \$280 million (f.o.b., 1981); 70% sugar; also copra

Imports: \$562 million (c.i.f., 1981); 24% manufactured goods, 20.0% machinery, 16.3% foodstuffs, 16% fuels

Major trade partners: Australia, New Zealand, Japan, UK, Singapore, US

Aid: economic commitments—Western (non-US) countries (1980-82), \$438 million

Budget: (1981 est.) revenues, \$259 million; expenditures, \$239 million

Monetary conversion rate: .9612 Fiji dollar=US\$1 (30 November 1983)

Fiscal year: calendar year

Communications

Railroads: 644 km 0.610-meter narrow gauge; owned by Fiji Sugar Corp., Ltd.

Highways: 2,960 km total (1981); 390 km paved, 2,150 km gravel, crushed stone, or stabilized soil surface; 420 km unimproved earth

Inland waterways: 203 km; 122 km navigable by motorized craft and 200-metric-ton barges

Finland

Ports: 1 major, 6 minor

Civil air: 1 DC-3 and 1 light aircraft

Airfields: 28 total, 27 usable; 3 with permanent-surface runways, 1 with runways 2,440-3,659 m, 2 with runways 1,220-2,439 m

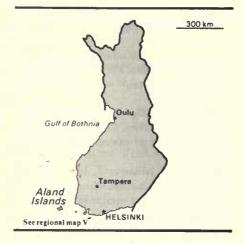
Telecommunications: modern local, interisland, and international (wire/radio integrated) public and special-purpose telephone, telegraph, and teleprinter facilities; regional radio center; important COMPAC cable link between US/Canada and New Zealand/Australia; 37,515 telephones (6.0 per 100 popl.); 7 AM, 2 FM, no TV stations; 1 ground satellite station

Defense Forces

Branches: integrated ground and naval forces

Military manpower: males 15-49, 183,000; 101,000 fit for military service; 7,000 reach military age (18) annually

Military budget: military budget for 1982, \$17.0 million; 5% of central government budget



Land

337,113 km²; slightly smaller than Montana; 58% forest, 34% other, 8% arable

Land boundaries: 2,534 km

Water

Limits of territorial waters (claimed): 4 nm; fishing 12 nm; Åland Islands, 3 nm

Coastline: 1,126 km (approx.) excludes islands and coastal indentations

People

Population: 4,894,000 (July 1985), average annual growth rate 0.4%

Nationality: noun—Finn(s); adjective—Finnish

Ethnic divisions: Finn, Swede, Lapp, Gypsy, Tatar

Religion: 97% Evangelical Lutheran, 1.2% Greek Orthodox, 1.8% other

Language: 93.5% Finnish, 6.3% Swedish (both official); small Lapp- and Russian-speaking minorities

Literacy: almost 100%

Labor force: 2.546 million; 23.8% mining and manufacturing; 25.4% services; 18.5% commerce; 11.9% agriculture, forestry, and

fishing; 7.2% construction; 7.0% transportation and communications; 6.1% unemployed (1983 average)

Organized labor: 80% of labor force

Government

Official name: Republic of Finland

Type: republic

Capital: Helsinki

Political subdivisions: 12 provinces, 443 communes, 78 towns

Legal system: civil law system based on Swedish law; constitution adopted 1919; Supreme Court may request legislation interpreting or modifying laws; legal education at Universities of Helsinki and Turku; accepts compulsory ICJ jurisdiction, with reservations

National holiday: Independence Day, 6 December

Branches: legislative authority rests jointly with President and unicameral legislature (Eduskunta); executive power vested in President and exercised through coalition Cabinet responsible to parliament; Supreme court, four superior courts, 193 lower courts

Government leaders: Dr. Mauno KOIVISTO, President (since January 1982); Kalevi SORSA, Prime Minister (since February 1982)

Suffrage: universal, 18 years and over; not compulsory

Elections: parliamentary, every four years (last in 1983); presidential, every six years

Political parties and leaders: Social Democratic Party, Kalevi Sorsa; Center Party, Paavo Väyrynen; People's Democratic League (Communist front), Kalevi Kivistö; Conservative Party, Illka Suominen; Liberal Party, Kyösti Lallukka; Swedish Peoples Party, Pär Stenbäck; Rural Party, Pekka Vennamo; Finnish Communist Party, Arvo

Finland (continued)

Aalto; Finnish Christian League, Esko Almgren; Constitutional People's Party, Georg Ehrnrooth; League for Citizen Power, Kaarlo Pitsinki

Voting strength: (1983 parliamentary election) 26% Social Democratic, 22.1% Conservative, 17.6% Center-Liberal, 14.0% People's Democratic League, 9.7% Rural, 4.9% Swedish Peoples, 3.0% Christian League, 1.5% Greens, 0.4% Constitutional People's, 0.1% League for Citizen Power

Communists: 28,000 registered members; an additional 45,000 persons belong to People's Democratic League

Member of: ADB, CEMA (special cooperation agreement), DAC, EC (free trade agreement), EFTA (associate), FAO, GATT, IAEA, IBRD, ICAC, ICAO, ICES, ICO, IDA, IDB—Inter-American Development Bank, IFAD, IFC, IHO, ILO, International Lead and Zinc Study Group, IMF, IMO, INTERPOL, IPU, ITU, IWC—International Wheat Council, Nordic Council, OECD, UN, UNESCO, UPU, WHO, WIPO, WMO, WSG

Economy

GNP: \$49.4 billion (1983), \$10,186 per capita; 54.2% consumption, 21.2% investment, 22.8% government; 0.4% net exports of goods and services; 1982 growth rate 2.9% (1980 prices)

Agriculture: animal husbandry, especially dairying, predominates; forestry important secondary occupation for rural population; main crops—cereals, sugar beets, potatoes; 85% self-sufficient; shortages—food and fodder grains

Fishing: catch 145,600 metric tons (1982)

Major industries: include metal manufacturing and shipbuilding, forestry and wood processing (pulp, paper), copper refining, foodstuffs, textiles and clothing

Shortages: fossil fuels; industrial raw materials, except wood, and iron ore

Crude steel: 2.4 million metric tons produced (1983), 496 kg per capita

Electric power: 11,859,000 kW capacity (1984); 43.390 billion kWh produced (1984), 8,905 kWh per capita

Exports: \$12.5 billion (f.o.b., 1983); timber, paper and pulp, ships, machinery, iron and steel, clothing and footwear

Imports: \$12.8 billion (c.i.f., 1983); foodstuffs, petroleum and petroleum products, chemicals, transport equipment, iron and steel, machinery, textile yarn and fabrics

Major trade partners: (1983) exports—35.4% EC (9.5% FRG; 10.2% UK), 26.1% USSR, 12.4% Sweden, 4.1% US

Aid: donor—bilateral economic aid commitments (ODA), \$652 million (1970-82)

Budget: (1983) expenditures, \$13.5 billion, revenues, \$11.9 billion

Monetary conversion rate: 6.6140 Finnmark (Fim)=US\$1 (2 January 1985)

Fiscal year: calendar year

Communications

Railroads: 6,071 km total; Finnish State Railways (VR) operate a total of 6,043 km 1.524-meter gauge, 477 km multiple track, and 608 km electrified; 22 km 0.750-meter gauge and 6 km 1.524-meter gauge are privately owned

Highways: about 74,960 km total in national classified network, including 31,000 km paved (bituminous, concrete, bituminous-treated surface) and 42,552 km unpaved (stabilized gravel, gravel, earth); additional 29,440 km of private (state subsidized) roads

Inland waterways: 6,675 km total (including Saimaa Canal); 3,700 km suitable for steamers

Pipelines: natural gas, 161 km

Ports: 11 major, 34 minor

Civil air: 39 major transport

Airfields: 163 total, 160 usable; 47 with permanent-surface runways; 20 with runways 2,440-3,659 m, 22 with runways 1,220-2,439 m

Telecommunications: good telecom service from cable and radio-relay network; 2.7 million telephones (53 per 100 popl.); 6 AM, 90 FM, 200 TV stations; 3 submarine cables

Defense Forces

Branches: Army, Navy, Air Force

Military manpower: males 15-49, 1,319,000; 1,014,000 fit for military service; 35,000 reach military age (17) annually

Military budget: proposed for fiscal year ending 31 December 1985, \$810 million; about 5.1% of proposed central government budget

France



Land

547,026 km²; four-fifths the size of Texas; 34% cultivated; 24% meadow and pasture; 27% forest; 15% waste, urban, or other

Land boundaries: 2,888 km

Water

Limits of territorial waters (claimed): 12 nm (economic, including fishing, 200 nm)

Coastline: 3,427 km (includes Corsica, 644 km)

People

Population: 55,094,000 (July 1985), average annual growth rate 0.4%

Nationality: noun—Frenchman (men); adjective—French

Ethnic divisions: Celtic and Latin with Teutonic, Slavic, North African, Indochinese, and Basque minorities

Religion: 90% Roman Catholic, 2% Protestant, 1% Jewish, 1% Muslim (North African workers), 6% unaffiliated

Language: French (100% of population); rapidly declining regional patois—Provençal, Breton, Germanic, Corsican, Catalan, Basque, Flemish

Literacy: 99%

Labor force: 23.4 million (1983); 54.5% services, 29.5% industry, 8.5% agriculture; 8.5% unemployed

Organized labor: approximately 20% of labor force

Government

Official name: French Republic

Type: republic, with President having wide powers

Capital: Paris

Political subdivisions: 22 regions with 96 metropolitan departments

Legal system: civil law system with indigenous concepts; new constitution adopted 1958, amended concerning election of President in 1962; judicial review of administrative but not legislative acts; legal education at over 25 schools of law

National holiday: National Day, 14 July

Branches: presidentially appointed Prime Minister heads Council of Ministers, which is formally responsible to National Assembly; bicameral legislature—National Assembly (491 members), Senate (304 members)—restricted to a delaying action; judiciary independent in principle

Government leader: François MITTERRAND, President (since May 1981)

Suffrage: universal over age 18; not compulsory

Elections: National Assembly—every five years, last election June 1981, direct universal suffrage, two ballots; Senate—indirect collegiate system for nine years, renewable by one-third every three years, last election September 1983; President, direct, universal suffrage every seven years, two ballots, last election May 1981

Political parties and leaders: majority coalition—Socialist Party (PS), Lionel Jospin; Communist Party (PCF), Georges Marchais; Left Radical Movement (MRG), François public (RPR, formerly UDR), Jacques Chirac; Union for French Democracy (federation of PR, CDS, and RAD), Jean Lecanuet; Republicans (PR), François Léotard; Center for Social Democrats (CDS), Pierre Méhaignerie; Radical (RAD), André Rossinot

Voting strength: (first ballot, 1981 election) diverse left, Socialist 36.12%; RPR, 20.8%; UDF, 19.2%; Communist, 16.17%; Left Radical, 1.39%; diverse right, 2.8%; diverse left, 2.05%; other 1.47%

Communists: 600,000 claimed; Communist voters, 4 million in 1981 elections

Other political or pressure groups: Communist-controlled labor union (Confédération Générale du Travail) nearly 2.4 million members (claimed); Socialist-leaning labor union (Confédération Française Démocratique du Travail—CFDT) about 800,000 members est.; independent labor union (Force Ouvrière) about 1,000,000 members est.; independent white collar union (Confédération Générale des Cadres) 340,000 members (claimed); National Council of French Employers (Conseil National du Patronat Français—CNPF or Patronat)

Member of: ADB, Council of Europe, DAC, EC, EIB, ELDO, EMA, EMS, ESRO, FAO, GATT, IAEA, IATP, IBRD, ICAC, ICAO, ICES, ICO, IDA, IDB—Inter-American Development Bank, IFAD, IFC, IHO, ILO, International Lead and Zinc Study Group, IMF, IMO, INTELSAT, INTERPOL, IOOC, IPU, IRC, ISO, ITC, ITU, IWC—International Whaling Commission, NATO (signatory), OAS (observer), OECD, South Pacific Commission, UN, UNESCO, UPU, WEU, WFTU, WHO, WIPO, WMO, WSG, WTO

Economy

GDP: \$518 billion (1983), \$9,478 per capita; 66% private consumption, 16.4% government consumption, 16% investment (including government); 1981 real growth rate, .7%; average annual growth rate (1973-83), 2.3%

Agriculture: Western Europe's foremost producer; main products—beef, dairy products,

France (continued)

cereals, sugar beets, potatoes, wine grapes; self-sufficient for most temperate zone food-stuffs; food shortages—fats and oils, tropical produce

Fishing: catch 713,530 metric tons (1982); exports (includes shellfish, etc.) \$316 million, imports \$1,045 million (1983)

Major industries: steel, machinery and equipment, textiles and clothing, chemicals, automobiles, food processing, metallurgy, aircraft, electronics

Shortages: crude oil, natural gas, textile fibers, most nonferrous ores, coking coal, fats and oils

Crude steel: 17.6 million metric tons produced (1983), 322 kg per capita

Electric power: 88,446,000 kW capacity (1984); 320.035 billion kWh produced (1984), 5,832 kWh per capita

Exports: \$89.9 billion (f.o.b., 1983); principal items—machinery and transportation equipment, foodstuffs, agricultural products, iron and steel products, textiles and clothing, chemicals

Imports: \$97.9 billion (f.o.b., 1983); principal items—crude petroleum, machinery and equipment, chemicals, iron and steel products, foodstuffs, agricultural products

Major trade partners: (1983) imports—49% EC, 13% petroleum exporting countries, 7.7% US, 2.7% USSR, 2.6% Japan, 1.6% other Communist countries; exports—50% EC, 25.3% petroleum exporting countries, 6.0% US, 2.4% USSR, 1.7% other Communist countries, 1% Japan

Aid: donor—bilateral economic aid commitments (ODA and OOF), \$29.7 billion (1970-82)

Budget: (proposed for 1985) expenditures, 995 billion francs; revenues, 857 billion francs; deficit, 138 billion francs

Monetary conversion rate: 8.40 French francs=US\$1 (4 January 1984)

Fiscal year: calendar year

Communications

Railroads: French National Railways (SNCF) operates 34,599 km 1.435-meter standard gauge; 10,660 km electrified, 15,132 km double or multiple track; 2,138 km of various gauges (1.000-meter to 1.440-meter), privately owned and operated

Highways: 1,533,940 km total; 33,400 km national highway; 347,000 km departmental highway; 421,000 km community roads; 750,000 km rural roads; 5,209 km of controlled-access divided "autoroutes"; approx. 803,000 km paved

Inland waterways: 14,932 km; 6,969 km heavily traveled

Pipelines: crude oil, 3,458 km; refined products, 4,344 km; natural gas, 24,746 km

Ports: 8 major, 16 secondary

Civil air: 355 major transport aircraft (1982)

Airfields: 465 total, 451 usable; 244 with permanent-surface runways; 3 with runways over 3,659 m, 34 with runways 2,440-3,659 m, 128 with runways 1,220-2,439 m

Telecommunications: highly developed system provides satisfactory telephone, telegraph, and radio and TV broadcast services; 29.37 million telephones (54.2 per 100 popl.); 58 AM, 323 FM, 396 TV stations; 21 submarine coaxial cables; 2 communication satellite ground stations with total of 7 antennas

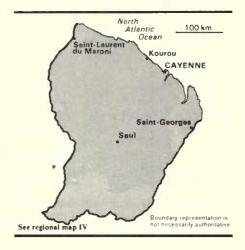
Defense Forces

Branches: Army of the Ground, Navy, Army of the Air, National Gendarmerie

Military manpower: males 15-49, 13,997,000; fit for military service 11,864,000; 430,000 reach military age (18) annually

Military budget: proposed for fiscal year ending 31 December 1984, \$20 billion; about 18.1% of proposed central government budget

French Guiana



Land

90,909 km²; slightly smaller than Maine; 90% forest; 10% waste, built on, inland water, and other, of which .05% is cultivated and pasture

Land boundaries: 1,183 km

Water

Limits of territorial waters (claimed): 12 nm (fishing 200 nm; economic zone 200 nm)

Coastline: 378 km

People

Population: 82,000 (July 1985), average annual growth rate 2.9%

Nationality: noun—French Guianese (sing., pl.); adjective—French Guiana

Ethnic divisions: 66% black or mulatto; 12% Caucasian; 12% East Indian, Chinese, Amerindian; 10% other

Religion: predominantly Roman Catholic

Language: French

Literacy: 73%

Labor force: 23,265 (1980); services, government, and commerce 60.6%; industry 21.2%; agriculture 18.2%; information on unemployment unavailable

Organized labor: 7% of labor force

Government

Official name: Department of French Gui-

Type: overseas department and region of France; represented by one deputy in French National Assembly and one senator in French Senate

Capital: Cayenne

Political subdivisions: 2 arrondissements, 19 communes each with a locally elected municipal council

Legal system: French legal system; highest court is Court of Appeals based in Martinique with jurisdiction over Martinique, Guadeloupe, and French Guiana

Branches: executive: Prefect appointed by Paris; legislative—popularly elected 16-member General Council and a Regional Council composed of members of the local General Council and of the locally elected deputy and senator to the French parliament; judicial, under jurisdiction of French judicial system

Government leader: Bernard COURTOIS, Prefect of the Republic (since 1984)

Suffrage: universal over age 18

Elections: General Council elections normally are held every five years; last election February 1983

Political parties and leaders: Guianese Socialist Party (PSG), Raymond Tarcy (senator), Léopold Helder; Union of the Guianese People (UPG), weak leftist party allied with, but also reported to have been absorbed by, the PSG; Rally for the Republic (RPR), Hector Rivierez

Communists: Communist party membership negligible

Member of: WFTU

Economy

GNP: \$120 million (1976), \$1,935 per capita

Agriculture: limited vegetables for local consumption; rice, corn, manioc, cocoa, bananas, sugar

Fishing: catch 1,450 metric tons (1982 est.)

Major industries: construction, shrimp processing, forestry products, rum, gold mining

Electric power: 31,000 kW capacity (1984); 138 million kWh produced (1984), 1,725 kWh per capita

Exports: \$35.4 million (1981); shrimp, timber, rum, rosewood essence

Imports: \$245.9 million (1981); food (grains, processed meat), other consumer goods, producer goods, and petroleum

Major trade partners: exports—54% US, 17% Japan, 15% France, 5% Martinique; imports—53% France, 15% Trinidad and Tobago, 10% US (1981)

Aid: economic—bilateral commitments, ODA and OOF (FY70-79), from Western (non-US) countries, \$700 million, no military aid

Budget: \$101 million (1982)

Monetary conversion rate: 9.65 French francs=US\$1 (January 1985)

Fiscal year: calendar year

Communications
Railroads: none

Highways: 680 km total; 510 km paved, 170 km improved and unimproved earth

Inland waterways: 460 km, navigable by small oceangoing vessels and river and coastal steamers; 3,300 km possibly navigable by native craft

Ports: 1 major (Cayenne), 7 minor

Civil air: no major transport aircraft

Airfields: 11 total, 11 usable; 5 with permanent-surface runways; 1 with runways 2,440-3,659 m, 1 with runways 1,220-2,439 in

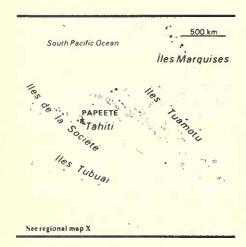
Telecommunications: fair open-wire and radio-relay system with about 18,100 telephones (25.9 per 100 popl.); 2 AM, 2 FM, 2 TV stations; 1 Atlantic Ocean satellite station

Defense Forces

Defense is the responsibility of France

Military manpower: males 15-49, 20,000; 14,000 fit for military service

French Polynesia



Land

About 4,000 km2; larger than Rhode Island

Water

Limits of territorial waters: 12 nm (fishing 200 nm; exclusive economic zone 200 nm)

Coastline: about 2,525 km

People

Population: 166,000 (July 1985), average annual growth rate 2.3%

Nationality: noun—French Polynesian(s); adjective—French Polynesian

Ethnic divisions: 78% Polynesian, 12% Chinese, 6% local French, 4% metropolitan French

Religion: mainly Christian; 55% Protestant, 32% Catholic

Government

Official name: Territory of French Polynesia

Type: overseas territory of France

Capital: Papeete

Political subdivisions: five districts

Legal system: based on French; lower and higher courts

Branches: 30-member Territorial Assembly, popularly elected; 5-member Council of Government, elected by Assembly; popular election of two deputies to National Assembly and one senator to Senate in Paris

Government leader: Alain OHREL, High Commissioner and President of the Council of Government (since 1983), appointed by French Government; Gaston FLOSSE, Vice President of the Council of Government (since May 1982; highest elected official in the territory)

Suffrage: universal adult

Elections: every five years, last in May 1982

Political parties and leaders: Tahoeraa Huiraatira (Gaullist), Gaston Flosse; Ai'a Api (New Country Party), Emile Vernaudon; Here Ai'a; Ia Mana (Socialist)

Voting strength: (1982 election) Tahoeraa Huiraatira, 13 seats; Ai'a Api, 3 seats; Here Ai'a, 6 seats; la Mana, 3 seats; Independents, 4 seats; Te E'a Api, 1 seat

Economy

GDP: A\$931.3 million (1980), US\$6,400 per capita (1980)

Agriculture: main crop—coconuts

Major industries: maintenance of French nuclear test base, tourism

Electric power: 71,000 kW capacity (1984); 263 million kWh produced (1984), 1,610 kWh per capita

Exports: \$21 million (1977); principal products—coconut products (79%), mother-of-pearl (14%), vanilla (1971)

Imports: \$419 million (1977); principal items—fuels, foodstuffs, equipment

Major trade partners: imports—59% France, 14% US; exports—86% France

Aid: France \$91 million (1978)

Budget: \$180 million in 1979; ODA and OOF commitments from Western (non-US countries)

Monetary conversion rate: 127.05 Colonial Francs Pacifique (CFP)=\$US1 (February 1984)

Communications
Highways: 3,700 km, all types

Ports: 1 major, 6 minor

Airfields: 38 total, 38 usable; 14 with permanent-surface runways, 2 with runways 2,440-3,659 m, 14 with runways 1,220-2,439 m

Civil air: about 6 major transport aircraft

Telecommunications: 17,302 telephones (12.9 per 100 popl.); 72,000 radio and 14,000 TV sets; 5 AM, 2 FM, 6 TV stations; 1 ground satellite station

Defense Forces
Defense is responsibility of France

Gabon



Land

267,667 km²; the size of Colorado; 75% forest, 15% savanna, 9% urban and waste, less than 1% cultivated

Land boundaries: 2,422 km

Water

Limits of territorial waters (claimed): 100 nm; fishing, 150 nm

Coastline: 885 km

People

Population: 988,000 (July 1985), average annual growth rate 3.1%

Nationality: noun—Gabonese (sing., pl.); adjective—Gabonese

Ethnic divisions: about 40 Bantu tribes, including 4 major tribal groupings (Fang, Eshira, Bapounou, Bateke); about 100,000 expatriate Africans and Europeans, including 35,000 French

Religion: 55-75% Christian, less than 1% Muslim, remainder animist

Language: French (official); Fang, Myene, Bateke

Literacy: 65%

Labor force: 120,000 salaried (1983); 65% agriculture, 30% industry and commerce, 2.5% services, 2.5% government

Organized labor: there are 38,000 members of the national trade union, the Gabonese Trade Union Confederation (COSYGA)

Government

Official name: Gabonese Republic

Type: republic; one-party presidential regime since 1964

Capital: Libreville

Political subdivisions: nine provinces subdivided into 36 prefectures

Legal system: based on French civil law system and customary law; constitution adopted 1961; judicial review of legislative acts in Constitutional Chamber of the Supreme Court; legal education at Center of Higher and Legal Studies at Libreville; compulsory ICJ jurisdiction not accepted

National holidays: Renovation Day, 12 March; Independence Day, 17 August; major Islamic and Christian holidays

Branches: power centralized in President, elected by universal suffrage for seven-year term; unicameral legislature (93-member National Assembly, including nine members chosen by Omar Bongo) has limited powers; constitution amended in 1979 so that Assembly deputies will serve five-year terms; independent judiciary

Government leader: El Hadj Omar BONGO, President (since December 1967)

Suffrage: universal over age 18

Elections: presidential election last held December 1979, next scheduled for 1986; parliamentary election last held February 1980, next scheduled for 1985; constitutional change separates dates for presidential and parliamentary elections

Political parties and leaders: Gabonese Democratic Party (PDG) led by President Bongo is only legal party

Communists: no organized party; probably some Communist sympathizers

Member of: AfDB, African Wood Organization, Conference of East and Central African States, BDECA (Central African Development Bank), EAMA, EIB (associate), FAO, G-77, GATT, IAEA, IBRD, ICAO, ICCO, ICO, IDA, IDB—Islamic Development Bank, IFAD, IFC, ILO, IMF, IMO, INTELSAT, INTERPOL, IPU, ITU, NAM, OAU, OIC, OPEC, UDEAC, UN, UNESCO, UPU, WHO, WIPO, WMO, WTO

Economy

GDP: \$3.4 billion (1983), \$3,692 per capita; 0.7% annual growth rate (1981)

Agriculture: commercial—cocoa, coffee, wood, palm oil, rice; main food crops—pineapples, bananas, manioc, peanuts, root crops; imports food

Fishing: catch 52,638 metric tons (1982)

Major industries: petroleum production, sawmills, petroleum refinery, food and beverage processing; mining of increasing importance; major minerals—manganese, uranium, iron (not produced)

Electric power: 280,000 kW capacity (1984); 735 million kWh produced (1984), 767 kWh per capita

Exports: \$2.2 billion (f.o.b., 1982); crude petroleum, wood and wood products, minerals (manganese, uranium concentrates, gold)

Imports: \$0.7 billion (f.o.b., 1982); mining, roadbuilding machinery, electrical equipment, transport vehicles, foodstuffs, textiles

Major trade partners: France, US, FRG, Curação

Budget: (1982) revenues, \$1.4 billion; current expenditures, \$0.5 billion; capital expenditures, \$0.6 billion

Monetary conversion rate: 479.875 Communauté Financière Africaine (CFA) francs=US\$1 (December 1984)

Fiscal year: calendar year

Gabon (continued)

Communications

Railroads: 970 km 1.437-meter standard gauge under construction; 180 km are completed

Highways: 7,393 km total; 300 km paved, 3,493 km gravel and improved and 3,600 km unimproved

Inland waterways: approximately 1,600 km perennially navigable

Pipelines: crude oil, 270 km

Ports: 2 major (Owendo and Port-Gentil), 3 minor

Civil air: 12 major transport aircraft

Airfields: 78 total, 76 usable; 8 with permanent-surface runways; 2 with runways 2,440-3,659 m, 20 with runways 1,220-2,439 m

Telecommunications: adequate system of open-wire, radio-relay, tropospheric scatter links and radiocommunication stations; 2 Atlantic Ocean satellite stations; 6 AM, 6 FM, 8 TV stations; 11,600 telephones (1.2 per 100 popl.)

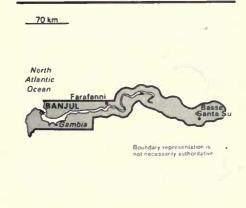
Defense Forces

Branches: Army, Navy, Air Force, paramilitary Gendarmerie

Military manpower: males 15-49, 234,000; 121,000 fit for military service; 7,000 reach military age (20) annually

Military budget: for fiscal year ending 31 December 1984, \$73.4 million; 4.9% of central government budget

The Gambia



Land

See regional map VII

11,295 km²; twice the size of Delaware; 55% upland cultivable, built on, and other; 25% uncultivated savanna; 16% swamp; 4% forest park

Land boundaries: 740 km

Water

Limits of territorial waters (claimed): 200 nm

Coastline: 80 km

People

Population: 751,000 (July 1985), average annual growth rate 3.5%

Nationality: noun—Gambian(s); adjective—Gambian

Ethnic divisions: 90% African (37.7% Mandinka 16.2% Fula, 14% Wolof, 8.5% Jola, 7.8% Serahuli, 5.3% other); 10.5% non-Gambian

Religion: 85% Muslim, 14% Christian, 1% indigenous beliefs

Language: English (official); Mandinka, Wolof, Fula, other indigenous vernaculars

Literacy: about 15%

Labor force: 378,850 (1980 est.); 75% agriculture; 18.9% industry, commerce, and services; 6.1% government

Organized labor: 25-30% of wage labor force at most

Government

Official name: Republic of The Gambia

Type: republic; independent since February 1965 (The Gambia and Senegal in early 1982 formed a loose confederation named Senegambia, which calls for the integration of their armed forces, economies and monetary systems, and foreign policies)

Capital: Banjul

Political subdivisions: Banjul and five divisions

Legal system: based on English common law and customary law; constitution came into force upon independence in 1965, new republican constitution adopted in April 1970; accepts compulsory ICJ jurisdiction, with reservations

National holiday: Independence Day, 18 February

Branches: Cabinet of 13 members; unicameral legislative (43-member House of Representatives), in which four seats are reserved for tribal chiefs, four seats are government appointed, 35 are filled by election for five-year terms, a Speaker is elected by the House, and the Attorney General is an appointed member; independent judiciary

Government leader: Sir Dawda Kairaba JAWARA, President (since February 1965)

Political parties and leaders: People's Progressive Party (PPP), secretary general, Dawda K. Jawara; National Convention Party (NCP), Sheriff Dibba

Suffrage: universal adult over 21

Elections: general election held May 1982; PPP 37 seats, NCP 3 seats, independents 2 seats

Communists: no Communist party

Member of: AfBD, APC, Commonwealth, ECA, ECOWAS, FAO, G-77, GATT, IBRD, ICAO, IDA, IDB—Inter-American Development Bank, IFAD, IMF, IMO, IRC, ITU, NAM, OAU, OIC, UN, UNESCO, UPU, WFTU, WHO, WMO, WTO

Economy

GDP: \$138 million (1984), about \$190 per capita; real growth rate 13.4% (FY83)

Agriculture: main crops—groundnuts, millet, sorghum, rice, maize, palm kernels, cotton

Fishing: catch 9,704 metric tons (1982)

Major industries: peanut processing, brewing, soft drinks, agricultural machinery assembly, small woodworking and metalworking, clothing

Electric power: 30,000 kW capacity (1984); 64 million kWh produced (1984), 88 kWh per capita

Exports: \$66 million (f.o.b., FY84 est.) peanuts and peanut products, fish, palm kernels

Imports: \$87 million (f.o.b., FY84 est.); textiles, foodstuffs, tobacco, machinery, petroleum products, chemicals

Major trade partners: exports—mainly EC, Africa; imports—EC, Africa

Aid: economic commitments—Western (non-US) countries, ODA and OOF (1970-82), \$200 million; US (FY70-83), \$42 million

Budget: (1982-83 est.) revenues \$44.2 million, current expenditures \$34.90 million, development expenditures \$19.7 million

Monetary conversion rate: 1 dalasi=US\$4.28 (December 1984)

Fiscal year: 1 July-30 June

Communications
Railroads: none

Highways: 3,083 km total; 431 km paved, 501 km gravel/laterite, and 2,151 km unimproved earth

Inland waterways: 400 km

Ports: 1 major (Banjul)

Civil air: no major transport aircraft

Airfields: 1 usable with permanent-surface runways 2,440-3,659 m

Telecommunications: adequate network of radio relay and wire; 3,500 telephones (0.5 per 100 popls); 2 FM, 3 AM, no TV stations; 1 Atlantic Ocean satellite station

Defense Forces

Branches: Army, paramilitary Gendarmerie

Military manpower: males 15-49, 167,000; 85,000 fit for military service

Military budget: for fiscal year ending 30 June 1981, \$2.4 million; 6.2% of central government budget; includes fire and police expenditures

German Democratic Republic



Land

108,178 km²; the size of Virginia; 43% arable, 27% forest, 15% meadow and pasture, 15% other

Land boundaries: 2,309 km

Water

Limits of territorial waters (claimed): 12 nm (200 nm fishing zone)

Coastline: 901 km (including islands)

People

Population: 16,701,000, including East Berlin (July 1985), average annual growth rate 0.0%

Nationality: noun—German(s); adjective—German

Ethnic divisions: 99.7% German, 0.3% Slavic and other

Religion: 47% Protestant, 7% Roman Catholic, 46% unaffiliated or other; less than 5% of Protestants and about 25% of Roman Catholics active participants

Language: German, small Sorb (West Slavic) minority

Literacu: 99%

German Democratic

Republic (continued)

Labor force: 8.87 million; 37.9% industry, 20.7% services, 10.7% commerce, 10.1% agriculture, 7.4% transport and communications, 6.9% construction, 3.1% handicrafts, 3.2% other (1983)

Organized labor: 87.7% of total labor force

Government

Official name: German Democratic Repub-

Type: Communist state

Capital: East Berlin (not officially recognized by US, UK, and France, which together with the USSR have special rights and responsibilities in Berlin)

Political subdivisions: (excluding East Berlin) 14 districts (Bezirke), 218 counties (Kreise), 7,600 communities (Gemeinden)

Legal system: civil law system modified by Communist legal theory; new constitution adopted 1974; court system parallels administrative divisions; no judicial review of legislative acts; legal education at Universities of Berlin, Leipzig, Halle, and Jena; has not accepted compulsory ICJ jurisdiction; more stringent penal code adopted 1968, amended in 1974 and 1979

National holiday: Foundation of German Democratic Republic, 7 October

Branches: unicameral legislature (People's Chamber—Volkskammer, elected directly); executive (Council of State, Council of Ministers); judiciary (Supreme Court); entire structure dominated by Socialist Unity (Communist) Party

Government leaders: Erich HONECKER, Chairman, Council of State (Head of State; since October 1976); Willi STOPH, Chairman, Council of Ministers (Premier; since October 1976)

Suffrage: all citizens age 18 and over

Elections: national every five years; prepared by an electoral commission of the National Front; ballot supposed to be secret and voters permitted to strike names off ballot; more candidates than offices available; parliamentary election held 14 June 1981, and local elections held 6 May 1984

Political parties and leaders: Socialist Unity (Communist) Party of Germany (SED), headed by General Secretary Erich Honecker, dominates the regime; four token parties (Christian Democratic Union, National Democratic Party, Liberal Democratic Party, and Democratic Peasants' Party) and an amalgam of special interest organizations participate with the SED in National Front

Voting strength: 1984 parliamentary elections and 1979 local elections; over 99% voted the regime slate

Communists: 2.1 million party members

Other special interest groups: Free German Youth, Free German Trade Union Federation, Democratic Women's Federation of Germany, German Cultural Federation (all Communist dominated)

Member of: CEMA, IAEA, ICES, ILO, IMO, IPU, ITU, UN, UNESCO, UPU, Warsaw Pact, WFTU, WHO, WIPO, WMO, WTO

Economy

GNP: \$154.8 billion (1983), \$9,270 per capita; 1983 growth rate 2.0%

Agriculture: food deficit area; main crops—potatoes, rye, wheat, barley, oats

Fishing: catch 265,015 metric tons (1983)

Major industries: metal fabrication, chemicals, light industry, brown coal, shipbuilding

Shortages: grain, vegetables, vegetable oil, beef, coking coal, coke, crude oil, rolled steel products, nonferrous metals

Crude steel: 7.2 million metric tons produced (1983), approx. 432 kg per capita

Electric power: 23,010,000 kW capacity (1984); 113.568 billion kWh produced (1984), 6,793 kWh per capita

Exports: \$31.5 billion, est. (f.o.b., 1983)

Imports: \$30.2 billion, est. (f.o.b., 1983)

Major trade partners: 65.2% Socialist countries, 29.4% developed West, 5.4% less developed countries

Monetary conversion rate: 2.60 ostmarks=US\$1 (June 1984)

Fiscal year: same as calendar year

Communications

Railroads: 14,226 km total; 13,933 km 1.435meter standard gauge, 293 km 1.000-meter or other narrow gauge, 3,830 (est.) km 1.435meter double track standard gauge; 2,096 km overhead electrified (1983)

Highways: 120,455 km total; 47,455 km concrete, asphalt, stone block, of which 1,887 km are autobahn and limited access roads; over 73,000 km asphalt treated, gravel, crushed stone, and earth (1982)

Inland waterways: 2,319 km (1983)

Freight carried: rail—325.6 million metric tons, 54.9 billion metric ton/km (1983); highway—584.1 million metric tons, 15.4 billion metric ton/km (1983); waterway—17.5 million metric tons, 2.4 billion metric ton/km (excluding international transit traffic) (1983)

Pipelines: crude oil, 1,200 km; refined products, 500 km; natural gas 1,500 km

Ports: 4 major (Rostock, Wismar, Stralsund, Sassnitz), 13 minor; principal inland waterway ports are E. Berlin, Riesa, Magdeburg, and Eisenhuttenstadt

Telecommunications: 3.441 million telephones in use (1983)

Germany, Federal Republic of

Defense Forces

Branches: National People's Army, Border Troops, Ministry of State Security Guard Regiment, Air and Air Defense Command, People's Navy

Military manpower: males 15-49, 4,318,000; 3,460,000 fit for military service; 121,000 reach military age (18) annually

Ships: 12 principal surface combatants, 6 patrol combatants, 12 amphibious warfare ships, 82 coastal patrol river/roadstead craft, 30 mine warfare craft, 6 underway replenishment ships, 2 fleet support ships, 30 other auxiliaries

Military budget: announced for fiscal year ending 31 December 1984, 12.2 billion marks; 5.8% of total budget



Land

248,577 km² (including West Berlin); the size of Wyoming; 33% cultivated, 29% forest, 23% meadow and pasture, 13% waste or urban, 2% inland water

Land boundaries: 4,232 km

Water

Limits of territorial waters (claimed): 3 nm (fishing 200 nm)

Coastline: 1,488 km (approx.)

People

Population: 61,132,000, including West Berlin (July 1985), average annual growth rate -0.2%

Nationality: noun—German(s); adjective—German

Ethnic divisions: primarily German; Danish minority

Religion: 45% Roman Catholic, 44% Protestant, 11% other

Language: German

Literacy: 99%

Labor force: 25.668 million (1982); 33.8% manufacturing, 29.2% services, 16.8% government, 5.9% construction, 5.4%

agriculture, 1.7% other; 9.2% unemployed (February 1985)

Organized labor: 37% of total labor force; 46.4% of wage and salary earners (1982)

Government

Official name: Federal Republic of Germany

Type: federal republic

Capital: Bonn

Political subdivisions: 10 Lander (states); Western sectors of Berlin are ultimately controlled by US, UK, and France, which, together with the USSR, have special rights and responsibilities in Berlin

Legal system: civil law system with indigenous concepts; constitution adopted 1949; judicial review of legislative acts in the Supreme Federal Constitutional Court; has not accepted compulsory ICJ jurisdiction

Branches: bicameral parliament—Bundesrat (Federal Council, upper house), Bundestag (National Assembly, lower house); President (titular head of state), Chancellor (executive head of government); independent judiciary

Government leaders: Richard von WEIZSÄCKER, President (since July 1984); Dr. Helmut KOHL, Chancellor (since October 1982)

Suffrage: universal over age 18

Elections: national election generally held every four years; last held on 6 March 1983

Political parties and leaders: Christian Democratic Union (CDU), Helmut Kohl, Gerhard Stoltenberg, Ernst Albrecht, Alfred Dregger, Lother Spaeth; Christian Social Union (CSU), Franz Josef Strauss, Edmund Stoiber, Friedrich Zimmermann, Theo Waigel; Free Democratic Party (FDP), Martin Banqe-Mann, Hans-Dietrich Genscher, Wolfgang Mischnick; Social Democratic Party (SPD), Willy Brandt, Hans-Jochen Vogel, Johannes Rau, Hans Apel, Horst Ehmke; National

Germany, Federal Republic of (continued)

Democratic Party (NPD), Martin Mussgnug; Communist Party (DKP), Herbert Mies; Green Party (Greens), Petra Kelly, Otto Schily, Roland Vogt

Voting strength: (1983 election) 48.8% CDU/CSU (CDU 38.2%, CSU 10.6%), 38.2% SPD, 6.9% FDP, 5.6% Greens, .5% other

Communists: about 40,000 members and supporters

Other political or pressure groups: expellee, refugee, and veterans groups

Member of: ADB, Council of Europe, DAC, EC, EIB, ELDO, EMS, ESRO, FAO, GATT, IAEA, IBRD, ICAC, ICAO, ICES, ICO, IDA, IDB—Inter-American Development Bank, IFAD, IEA, IFC, IHO, ILO, International Lead and Zinc Study Group, IMF, IMO, INTELSAT, INTERPOL, IPU, ITC, ITU, NATO, OAS (observer), OECD, UN, UNESCO, UPU, WEU, WHO, WIPO, WMO, WSG, WTO

Economy

GNP: \$655.5 billion (1983), \$10,672 per capita (1982); 56.3% private consumption, 20.4% public consumption, 17.5% private investment, 30% public investment, 0.4% inventory change, 2.4% net foreign balance; growth rate 1.1% (1982, at 1976 prices); growth rate 1.3% (1983, at 1976 prices)

Agriculture: main crops—grains, potatoes, sugar beets; 75% self-sufficient

Fishing: catch 274,000 metric tons, \$126.9 million (1983); exports \$228.9 million, imports \$625.9 million (1982)

Major industries: among world's largest producers of iron, steel, coal, cement, chemicals, machinery, ships, vehicles, machine tools

Shortages: fats and oils, pulses, tropical products, sugar, cotton, wool, rubber, petroleum, irou ore, bauxite, nonferrous metals, sulfur

Crude steel: 50-60 million metric tons capacity; 35.7 million metric tons produced (1983), 580 kg per capita

Electric power: 93,095,000 kW capacity (1984); 394.115 billion kWh produced (1984), 6,420 kWh per capita

Exports: \$168.7 billion (f.o.b., 1983); manufactures 84.7% (including machines and machine tools, chemicals, motor vehicles, iron and steel products), agricultural products 5.5%, fuels 3.3%, raw materials 2.8%, other 3.7%

Imports: \$152.0 billion (c.i.f., 1983); manufactures 55.4%, fuels 21.3%, agricultural products 12.4%, raw materials 8.2%, other 2.6%

Major trade partners: (1983) EC 47.1% (France 12.9%, Netherlands 8.8%, UK 8.1%, Italy 7.5%, Belgium-Luxembourg 7.3%,), other Europe 19.1%, US 7.6%, OPEC 7.2%, Communist 5.3%

Aid: donor—bilateral economic aid commitments (ODA and OOF), \$39.2 billion (1970-82)

Budget: (1983) federal government expenditures, \$97.4 billion; revenues, \$84.9 billion; deficit, \$12.5 billion

Monetary conversion rate: 3.07 marks=US\$1 (October 1984)

Fiscal year: calendar year

Communications

Railroads: 32,555 km total; 28,533 km 1.435-meter government owned, standard gauge, 12,491 km double track; 11,140 km electrified; 4,022 km nongovernment owned; 3,598 km 1.435-meter standard gauge; 214 km electrified, 424 km 1.000-meter gauge; 186 km electrified

Highways: 466,305 km total; 169,568 km classified, includes 6,435 km autobahn, 32,460 km national highways (Bundesstrassen), 65,425 km state highways (Landesstrassen), 65,248 km county roads (Kreisstrassen), and 296,737 km of unclassified communal roads (Gemeindestrassen)

Inland waterways: 5,222 km, of which almost 70% usable by craft of 990 metric ton capacity or larger

Pipelines: crude oil, 2,343 km; refined products, 3,389 km; natural gas, 95,414 km

Ports: 10 major, 11 minor

Civil air: 194 major transport aircraft

Airfields: 479 total, 442 usable; 232 with permanent-surface runways; 3 with runways over 3,659 m, 33 with runways 2,440-3,659 m, 42 with runways 1,220-2,439 m

Telecommunications: highly developed, modern telecommunication service to all parts of the country; fully adequate in all respects; 31.37 million telephones (51 per 100 popl.); 77 AM, 392 FM, and 6,030 TV stations; 6 submarine coaxial cables; 2 satellite stations with total of 7 antennas

Defense Forces

Branches: Army, Navy, Air Force

Military manpower: males 15-49, 16,595,000; 13,858,000 fit for military service; 525,000 reach military age (18) annually

Military budget: for fiscal year ending 31 December 1983, \$22.1 billion; almost 22.9% of the proposed central government budget

Ghana



Land

238,538 km²; slightly smaller than Oregon; 60% forest and brush, 19% agricultural, 21% other

Land boundaries: 2,285 km

Water

Coastline: 539 km

Limits of territorial waters (claimed): 200 nm

People

Population: 13,197,000 (July 1985), average annual growth rate 3.0%

Nationality: noun—Ghanaian(s); adjective—Ghanaian

Ethnic divisions: 99.8% black African (major tribes Akan, Ewe, Ga), 0.2% European and other

 $\begin{tabular}{ll} Religion: 42\% & Christian, 38\% & indigenous beliefs, 12\% & Muslim, 7\% & other \end{tabular}$

Language: English (official); African languages include 44% Akan, 16% Mole-Dagbani, 13% Ewe, and 8% Ga-Adangbe

Literacy: 30%

Labor force: 3.7 million; 54.7% agriculture and fishing; 18.7% industry; 15.2% sales and clerical; 7.7% services, transportation, and

communications; 3.7% professional; 400,000 unemployed

Organized labor: 467,000 or approximately 13% of labor force

Government

Official name: Republic of Ghana

Type: republic; 31 December 1981 coup ended two-year-old civilian government and suspended constitution and political activity

Capital: Acera

Political subdivisions: 8 administrative regions and separate Greater Accra Area; regions subdivided into 58 districts and 267 local administrative districts

Legal system: based on English common law and customary law; legal education at University of Ghana (Legon); has not accepted compulsory ICJ jurisdiction

National holiday: Independence Day, 6 March

Branches: executive authority vested in seven-member Provisional National Defense Council (PNDC); on 21 January 1982 PNDC appointed secretaries to head most ministries

Government leader: Flt. Lt. (Ret.) Jerry John RAWLINGS, Chairman of PNDC (since December 1981)

Suffrage: universal at age 18

Elections: elections held in June 1979 for parliament and president; presidential runoff election held in July; none scheduled since 1981 coup

Political parties and leaders: political parties outlawed after 3I December 1981 coup

Communists: a small number of Communists and sympathizers

Member of: AfDB, Commonwealth, ECA, ECOWAS, FAO, G-77, GATT, IAEA, IBA, IBRD, ICAO, ICO, IDA, IFAD, IFC, ILO, IMF, IMO, INTELSAT, INTERPOL, IRC,

ISO, ITU, NAM, OAU, UN, UNESCO, UPU, World Confederation of Labor, WHO, WIPO, WMO, WTO

Economy

GNP: \$10.5 billion(1982 est.) real growth rate -7.2% (1982 est.)

Agriculture: main crop—cocoa; other crops include root crops, corn, sorghum, millet, coffee, peanuts; not self-sufficient but can become so

Fishing: catch 230,593 metric tons (1981)

Major industries: mining, lumbering, light manufacturing, fishing, aluminum

Electric power: 1,200,000 kW capacity (1984); 2.102 billion kWh produced (1984), 152 kWh per capita

Exports: \$856.9 million (f.o.b., 1982); cocoa (about 45%), wood, gold, diamonds, manganese, bauxite, aluminum (aluminum regularly excluded from balance-of-payments data)

Imports: \$668.7 million (f.o.b., 1982); textiles and other manufactured goods, food, fuels, transport equipment

Major trade partners: UK, EC, US

Budget: revenues, \$1.8 billion; expenditures and net lending, \$3.5 billion (1981/82)

Monetary conversion rate: 50 cedi=US\$1 (December 1984)

Fiscal year: calendar year

Communications

Railroads: 953 km, all 1.067-meter gauge; 32 km double track; diesel locomotives gradually replacing steam engines

Highways: 32,250 km total; 6,084 km concrete or bituminous surface, 26,166 km gravel or laterite

Inland waterways: Volta, Ahkobra, and Tano rivers provide 168 km of perennial

Ghana (continued)

navigation for launches and lighters; Lake Volta reservoir provides 1,125 km of arterial and feeder waterways

Pipelines: refined products, 3 km

Ports: 2 major (Tema, Takoradi)

Civil air: 7 major transport aircraft

Airfields: 11 total, 10 usable; 5 with permanent-surface runways; 2 with runways 2,440-3,659 m, 7 with runways 1,220-2,439 m

Telecommunications: fair system of openwire and cable, radio-relay links; 68,900 telephones (0.6 per 100 popl.); 6 AM, 9 TV stations; 1 Atlantic Ocean satellite ground station.

Defense Forces

Branches: Army, Navy, Air Force, paramilitary Palace Guard, paramilitary People's Militia

Military manpower: males 15-49, 2,841,000; 1,581,000 fit for military service; 136,000 reach military age (18) annually

Military budget: for fiscal year ending 30 June 1984, \$75.8 million; 5.5% of central government budget

Gibraltar



Land

6.5 km2; smaller than Washington, D.C.

Land boundaries: 1.6 km

Water

Limits of territorial waters (claimed): 3 nm

Coastline: 12 km

People

Population: 31,000 (July 1985), average annual growth rate 0.9%

Nationality: noun—Gibraltarian; adjective—Gibraltar

Ethnic divisions: mostly Italian, English, Maltese, Portuguese, and Spanish descent

Religion: 75% Roman Catholic, 8% Church of England, 2.25% Jewish

Language: English and Spanish are primary languages; Italian, Portuguese, and Russian also spoken; English used in the schools and for all official purposes

Literacy: illiteracy is negligible

Labor force: approx. 14,800, including non-Gibraltar laborers

Organized labor: over 6,000

Government

Official name: Gibraltar

Type: British colony

Capital: none

Legal system: English law; constitutional talks in July 1968; new system effected in 1969 after electoral inquiry

Branches: parliamentary system comprising the Gibraltar House of the Assembly (15 elected members and 3 ex officio members), the Council of Ministers headed by the Chief Minister, and the Gibraltar Council; the Governor is appointed by the Crown

Government leaders: Adm. Sir David W. WILLIAMS, Governor and Commander in Chief (since 1982); Sir Joshua A. HASSAN, Chief Minister (1964-69 and since 1972)

Suffrage: all adult Gibraltarians, plus other UK subjects resident six months or more

Elections: every four years; last held in January 1984

Political parties and leaders: Gibraltar Labor Party/Association for the Advancement of Civil Rights (GCL/AACR), Sir Joshua Hassan; Democratic Party of British Gibraltar (DPBG), Peter Isola; Socialist Labor Party, Joe Bossano

Voting strength: (January 1984) House of the Assembly—GCL/AACR, 8 seats; Socialist Labor, 7 seats

Communists: negligible

Other political or pressure groups: Housewives Association, Chamber of Commerce, Gibraltar Representatives Organization

Economy

Economic activity in Gibraltar centers on commerce and large British naval and air bases; nearly all trade in the well-developed port is transit trade and port serves also as important supply depot for fuel, water, and ships, wares; recently built dockyards and machine shops provide maintenance and repair services to 3,500-4,000 vessels that call at Gibraltar each year; UK military establishments and civil government employ nearly half the insured labor force and a recently

Greece

announced decision to close the Royal Navy dockyard will significantly add to unemployment; local industry is confined to manufacture of tobacco, roasted coffee, ice, mineral waters, candy, beer, and canned fish; some factories for manufacture of clothing are being developed; a small segment of local population makes its livelihood by fishing; in recent years tourism has increased in importance

Electric power: 59,600 kW capacity (1984); 210 million kWh produced (1984), 7,000 kWh per capita

Exports: \$47.8 million (1983); principally reexports of tobacco, petroleum, and wine

Imports: \$136.8million (1983); principally manufactured goods, fuels, and foodstuffs: 65% from UK

Major trade partners: UK, Morocco, Portugal, Netherlands

Budget: (FY82) revenues, \$89 million; expenditure, \$84.2 million

Monetary conversion rate: .833 Gibraltar pound=.833 pound sterling=US\$1 (December 1984)

Communications

Railroads: 1.000-meter gauge system in dockyard area only

Highways: 56 km, mostly paved

Ports: 1 major (Gibraltar)

Civil air: 1 major transport aircraft

Airfields: 1 usable with permanent-surface runways 1,220-2,439 m

Telecommunications: adequate international radiocommunication facilities; automatic telephone system serving 9,400 telephones (31.5 per 100 popl.); 1 AM, 6 FM, 4 TV stations; 1 Atlantic Ocean satellite station

Defense Forces

Defense is responsibility of United Kingdom

Branches: Gibraltar Regiment



Land

131,944 km²; the size of New York; 40% meadow and pasture; 29% arable and permanent crop; 20% forest; 11% waste, urban, and other

Land boundaries: 1,191 km

Water

Limits of territorial waters (claimed): 6 nm

Coastline: 13,676 km

People

Population: 9,966,000 (July 1985), average annual growth rate 0.6%

Nationality: noun—Greek(s); adjective—Greek

Ethnic divisions: 97.7% Greek, 1.3% Turkish; 1.0% Vlach, Slav, Albanian, Pomach

Note: The Greek Government states that there are no ethnic minorities in Greece

Religion: 98% Greek Orthodox, 1.3% Muslim, 0.7% other

Language: Greek (official); English and French widely understood

Literacy: 95%

Labor force: 3.7 million (1981 census); approximately 39% services, 31% agriculture, 30% industry; urban unemployment is esti-

mated at 10%; substantial unreported unemployment exists in agriculture

Organized labor: 10-15% of total labor force, 20-25% of urban labor force

Government

Official name: Hellenic Republic

Type: presidential parliamentary government; monarchy rejected by referendum 8 December 1974

Capital: Athens

Political subdivisions: 51 departments (nomoi) constitute basic administrative units for country; each nomos headed by officials appointed by central government and policy and programs tend to be formulated by central ministries; degree of flexibility each nomos may have in altering or avoiding programs imposed by Athens depends upon tradition and influence that prominent local leaders and citizens may exercise vis-a-vis key figures in central government; the departments of Macedonia and Thrace exercise some degree of autonomy from Athens since they are governed through the Ministry of Northern Greece

Legal system: new constitution enacted in June 1975

National holiday: Independence Day, 25 March

Branches: executive consisting of a President, elected by the Vouli (Parliament), a Prime Minister, and a Cabinet; unicameral legislature consisting of the 300-member Vouli; and an independent judiciary

Government leaders: Dr. Andreas PAPANDREOU, Prime Minister (since October 1981); Christos SARTZETAKIS, President

Suffrage: universal age 18 and over

Elections: every four years; Papandreou's Panhellenic Socialist Movement defeated the incumbent New Democracy government of

Greece (continued)

George Rallis in elections held on 18 October 1981; presidential election 17 March 1985

Political parties and leaders: Panhellenic Socialist Movement (PASOK), Andreas Papandreou; New Democracy (ND), Constantine Mitsotakis; Communist Party-Exterior (KKE-Ext), Kharilaos Florakis; Communist Party-Interior (KKE-Int), Giannis Banias; United Democratic Left (EDA), Ilias Iliou; National Political Union, George Popadopoulos

Voting strength: Parliament—Panhellenic Socialist Movement, 165 seats; New Democracy, 109 seats; Communists (Exterior), 12 seats; independents and minor parties, 14 seats

Communists: an estimated 25,000-30,000 members and sympathizers

Member of: EC, EIB (associate), EMA, FAO, GATT, IAEA, IBRD, ICAO, IDA, IFAD, IFC, IHO, ILO, IMF, IMO, INTELSAT, INTERPOL, IOOC, ITU, IWC—International Wheat Council, NATO, OECD, UN, UNESCO, UPU, WHO, WIPO, WMO, WSG, WTO

Economy

GNP: \$34.9 billion (1983), \$3,544 per capita; real growth rate 0.8% (1983)

Agriculture: main crops—wheat, olives, tobacco, cotton, raisins; nearly self-sufficient; food shortages—livestock products

Major industries: food and tobacco processing, textiles, chemicals, metal products

Crude steel: 1.3 million metric tons produced (1983 est.), 132 kg per capita

Electric power: 9,928,000 kW capacity (1984); 24.613 billion kWh produced (1984), 2,485 kWh per capita

Exports: \$4.41 billion (f.o.b., 1983); principal items—tobacco, minerals, fruits, textiles

Imports: \$9.5 billion (c.i.f., 1983); principal items—machinery and automotive equipment, petroleum and petroleum products,

manufactured consumer goods, chemicals, meat and live animals

Major trade partners: (1983 est.) imports—17.3% FRG, 12.4% Saudi Arabia, 8.9% Italy, 6.8% Japan, 6.8% France; exports—20.1% FRG, 13.5% Italy, 7.4% France, 7,3% Saudi Arabia, 6.3% US

Atd: economic commitments—US, including Ex-Im, \$525 million (FY70-82); other Western bilateral (ODA and OOF), \$1 billion (1970-82); Communist countries (1970-83), \$360 million; military—US, \$2.1 billion (FY70-83)

Budget: (1983) central government revenues \$9.4 billion, expenditures \$13.3 billion, \$3.9 billion deficit

Monetary conversion rate: 124.40 Greek drachmas=US\$1 (October 1984)

Fiscal year: calendar year

Communications

Railroads: 2,479 km total; 1,565 km 1.435meter standard gauge, of which 36 km electrified and 100 km double track, 889 km 1.000-meter gauge; 22 km 0.750-meter narrow gauge; all government owned

Highways: 38,938 km total; 16,090 km paved, 13,676 km crushed stone and gravel, 5,632 km improved earth, 3,540 km unimproved earth

Inland waterways: system consists of three coastal canals and three unconnected rivers, which provide navigable length of just under 80 km

Pipelines: crude oil, 26 km; refined products, 547 km

Ports: 2 major, 12 secondary, 37 minor

Civil air: 39 major transport aircraft

Airfields: 81 total, 78 usable; 55 with permanent-surface runways; 1 with runways over 3,659 m, 21 with runways 2,440-3,659 m, 21 with runways 1,220-2,439 m

Telecommunications: adequate, modern networks reach all areas on mainland islands; 3.11 million telephones (31.6 per 100 popl.); 28 AM, 37 FM, and 195 TV stations; 5 submarine cables; 1 satellite station with 2 Atlantic Ocean antennas and 1 Indian Ocean antenna

Defense Forces

Branches: Hellenic Army, Hellenic Navy, Hellenic Air Force

Military manpower: males 15-49, 2,360,000; 1,908,000 fit for military service; about 77,000 reach military age (21) annually

Military budget: for fiscal year ending 31 December 1983, \$2.2 billion; about 17.5% of central government budget

Greenland



Land

2,175,600 km²; larger than contiguous US; 84% permanent ice and snow, less than 1% arable (of which only a fraction cultivated), 15% other

Water

Limits of territorial waters (claimed): 3 nm (fishing 200 nm)

Coastline: approx. 44,087 km (includes minor islands)

People

Population: 54,000 (July 1985), average annual growth rate 1.2%

Nationality: noun—Greenlander(s); adjective—Greenlandic

Ethnic divisions: 86% Greenlander (Eskimos and Greenland-born whites), 14% Danish

Religion: Evangelical Lutheran

Language: Danish, Eskimo dialects

Literacy: 99%

Labor force: 21,378; largely engaged in fishing, hunting, and sheep breeding

Government

Official name: Greenland

Type: self-governing province of Kingdom of Denmark; two representatives in Danish parliament; separate Minister for Greenland in the Danish Cabinet

Capital: Godthåb (Nuuk)

Political subdivisions: 3 counties, 19 communes

Legal system: Danish law; transformed from colony to province in 1953; limited home rule began in spring 1979

Branches: legislative authority rests jointly with the elected 26-seat Landsting and Danish parliament; executive power vested in Premier and four-person council; 19 lower courts

Government leaders: MARGRETHE II, Queen (since January 1972); Jonathan MOTZFELDT, Prime Minister (since May 1979)

Suffrage: universal, but not compulsory, over age 21

Elections: held every four years; most recent, 6 June 1984

Political parties: Siumut, 11 seats (moderate socialist, advocating more distinct Greenland identity and greater autonomy from Denmark); Atassut Party, 11 seats (more conservative, favors continuing close relations with Denmark); Inuit Ataqatigiit, 3 seats (Marxist-Leninist party favoring complete independence from Denmark rather than home rule)

Economy

GNP: included in that of Denmark

Agriculture: arable areas largely in hay; sheep grazing; garden produce

Fishing: catch 105,830 tons (1982); exports \$108.6 million (1980)

Major industries: mining, fishing, sealing

Electric power: 80,000 kW capacity (1984); 168 million kWh produced (1984), 3,170 kWh per capita

Exports: \$168.4 million (f.o.b., 1980); fish and fish products, metallic ores and concentrates

Imports: \$259.4 million (c.i.f., 1980); petroleum and petroleum products, machinery and transport equipment, food products

Major trade partners: (1980) Denmark 49.4%, Finland 9.5%, FRG 8.1%, US 6.3%, UK 2.9%

Monetary conversion rate: 10.80 Danish Kroner=US\$1 (November 1984 average)

Fiscal year: calendar year

Communications
Railroads: none

Highways: 80 km

Ports: 7 major, 16 minor

Civil air: 2 major transport aircraft

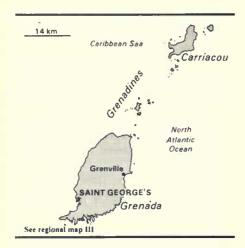
Airfields: 10 total, 7 usable; 5 with permanent-surface runways; 2 with runways 2,440-3,659 m, 2 with runways 1,220-2,439 m

Telecommunications: adequate domestic and international service provided by cables and radio relay; 15,300 telephones (30.9 per 100 popl.); 9 AM, 13 FM, 4 TV stations; 2 coaxial submarine cables; 1 Atlantic Ocean satellite station

Defense Forces
Defense is responsibility of Denmark

Military manpower: included with Denmark

Grenada



Land

344 km² (Grenada and southern Grenadines); twice the size of Washington, D.C.; 44% cultivated; 17% unused but potentially productive; 12% forest; 4% pasture; 23% built on, waste, and other

Water

Limits of territorial waters (claimed): 12 nm (economic, including fishing, 200 nm)

Coastline: 121 km

People

Population: 88,000 (July 1985), average annual growth rate -0.4%

Nationality: noun—Grenadian(s); adjective—Grenadian

Ethnic divisions: mainly of African Negro descent

Religion: largely Roman Catholic; Anglican; other Protestant sects

Language: English (official); some French patois

Literacy: unknown

Labor force: 38,000 (1980 est.); 38% services, 20% agriculture, 11% construction, 4% manufacturing; 27% unemployment

Organized labor: 80% of labor force

Government

Official name: Grenada

Type: independent state; recognizes Elizabeth II as Chief of State

Capital: St. George's

Political subdivisions: 6 parishes

Legal system: based on English common law

National holiday: Independence Day, 7 February

Branches: bicameral legislature (15-member elected House of Representatives and 13-member appointed Senate; executive is Cabinet led by the Prime Minister; judiciary consists of Grenada Supreme Court, composed of the High Court of Justice and two-tier Court of Appeals

Government leaders: Sir Paul SCOON, Governor General (since 1978); Herbert BLAIZE, Prime Minister (since December 1984)

Suffrage: universal adult

Elections: last general election held 3 December 1984

Political parties and leaders: the New National Party (NNP) is the ruling party and is a three-party centrist coalition composed of the Grenada National Party (GNP), the National Democratic Party (NDP), and the Grenada Democratic Movement (GDM); former Prime Minister Eric Gairy revived his Grenada United Labor Party (GULP) in 1984; the Maurice Bishop Patriotic Movement (MBPM) was formed in May 1984 and is composed of pro-Cuban Socialists; the New Jewel Movement (NJM) consists of supporters of Bernard Coard and other hardliners accused of killing Bishop in 1983

Voting strength: (1984 election) NNP 59%, GULP 36%, MBPM 5%; parliamentary seats—NNP, 14; GULP, I

Communists: the New Jewel Movement, which is currently trying to revitalize, and

the less hardline Maurice Bishop Patriotic Movement

Member of: CARICOM, FAO, G-77, GATT (de facto), IBRD, ICAO, IDA, IFAD, IFC, ILO, IMF, NAM, OAS, PAHO, SELA, UN, UNESCO, UPU, WHO

Economy

GDP: \$119 million (1983), \$1,337 per capita; real growth rate 2.6% (1983 est.)

Agriculture: main crops—cocoa, nutmeg, mace, and bananas

Electric power: 12,000 kW capacity (1984); 26 million kWh produced (1984), 300 kWh per capita

Exports: \$19.1 million (f.o.b., 1983 prelim.); cocoa beans, nutmeg, bananas, mace

Imports: \$56.2 million (c.i.f., 1983 prelim.); food, machinery and transport equipment, oil, building materials

Major trade partners: exports—32% UK, 10% FRG, 10% Netherlands (1982); imports—20% US, 19% Trinidad and Tobago, 15% UK (1982)

Budget: (prelim. 1982) revenues, \$27 million; expenditures, \$62 million

Monetary conversion rate: 2.70 East Caribbean dollars=US\$1 (December 1984)

Fiscal year: calendar year

Communications

Railroads: none

Highways: 1,000 km total; 600 km paved, 300 km otherwise improved; 100 km unimproved

Ports: 1 major (St. George's), 1 minor

Civil air: no major transport aircraft

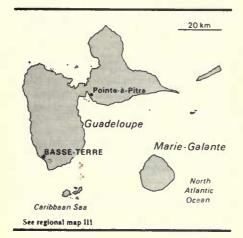
Airfields: 3 total, 3 usable; 2 with permanentsurface runways, 1 with runways 2,440-3,659 m, 1 with runways I,220-2,439 m

Guadeloupe

Telecommunications: automatic, islandwide telephone system with 5,650 telephones (5.4 per 100 popl.); new SHF links to Trinidad and St. Vincent; VHF and UHF links to Trinidad and Carriacou; 2 AM stations, 1 TV station

Defense Forces

Branches: Royal Grenada Police Force



Land

1,779 km²; more than twice the size of New York City; area consists of two islands; 47% waste and built on, 24% crop, 16% forest, 9% pasture, 4% potential crop

Water

Limits of territorial waters (claimed): 12 nm (fishing 200 nm; exclusive economic zone 200 nm)

Coastline: 306 km

People

Population: 333,000 (July 1985), average annual growth rate 0.4%

Nationality: noun—Guadeloupian(s); adjective—Guadeloupe

Ethnic divisions: 90% black or mulatto; 5% Caucasian; less than 5% East Indian, Lebanese, Chinese

Religion: 95% Roman Catholic, 5% Hindu and pagan African

Language: French, creole patois

Literacy: over 70%

Labor force: 120,000; services, government, and commerce 53%; industry 25.8%; agriculture 21.2%; significant unemployment

Organized labor: 11% of labor force

Government

Official name: Department of Guadeloupe

Type: overseas department and region of France; represented by three deputies in the French National Assembly and two senators in the Senate; last Assembly election, 21 June 1981

Capital: Basse-Terre

Political subdivisions: 3 arrondissements; 34 communes, each with a locally elected municipal council

Legal system: French legal system; highest court is a court of appeal based in Martinique with jurisdiction over Guadeloupe, French Guiana, and Martinique

Branches: executive, Prefect appointed by Paris; legislative, popularly elected General Council of 36 members and a Regional Council composed of members of the local General Council and the locally elected deputies and senators to the French parliament; judicial, under jurisdiction of French judicial system

Government leader: Maurice SABORIN, Prefect of the Republic (since 1984)

Suffrage: universal over age 18

Elections: General Council elections are normally held every five years; last General Council election took place in June 1981; regional assembly elections held February 1983

Political parties and leaders: Rally for the Republic (RPR), Gabriel Lisette; Communist Party of Guadeloupe (PCG), Henri Bangou; Socialist Party (MSG), leader unknown; Progressive Party of Guadeloupe (PPG), Henri Rodes; Independent Republicans; Federation of the Left; Union for French Democracy (UDF); Union for a New Majority (UNM)

Voting strength: (1981 election) French National Assembly—MSG, 1 seat; PCG, 1 seat; UDF, 1 seat

Communists: 3,000 est.

Guadeloupe (continued)

Other political or pressure groups: Guadeloupe Liberation Army (GLA), Caribbean Revolutionary Alliance (ARC), Popular Movement for Independent Guadeloupe (MPGI)

Member of: WFTU

Economy

GDP: \$1.18 billion (1980), \$3,765 per capita; real growth rate 15.7% (1979-80 average)

Agriculture: sugarcane, bananas, pineapples, vegetables

Major industries: construction, cement, rum, light industry, tourism

Electric power: 80,000 kW capacity (1984); 273 million kWh produced (1984), 822 kWh per capita

Exports: \$89.2 million (1981); bananas, sugar, rum

Imports: \$560 million (1981); vehicles, foodstuffs, clothing and other consumer goods, construction materials, petroleum products

Major trade partners: exports—88% franc zone; imports—73% franc zone, 3% Italy (1981)

Aid: economic—bilateral ODA and OOF commitments (1970-79) from Western (non-US) countries, \$2.4 billion; no military aid

Budget: \$198 million (1981)

Monetary conversion rate: 9.65 French francs=US\$1 (January 1985)

Fiscal year: calendar year

Communications

Railroads: privately owned, narrow-gauge plantation lines

Highways: 1,954 km total; 1,600 km paved, 340 km gravel and earth

Ports: 1 major (Pointe-à-Pitre), 3 minor

Civil air: 2 major transport aircraft

Guatemala

Airfields: 9 total, 9 usable, 8 with permanentsurface runways; 1 with runways 2,440-3,659 m

Telecommunications: domestic facilities inadequate; 50,200 telephones (15.7 per 100 popl.); interisland radio-relay to Åntigua, Dominica, and Martinique; 2 AM, 3 FM, 9 TV stations

Defense Forces

Defense is responsibility of France

Military manpower: males 15-49, 89,000



Land

108,780 km²; the size of Tennessee; 57% forest; 14% cultivated; 10% pasture; 19% other

Land boundaries: 1,625 km

Water

Limits of territorial waters (claimed): 12 nm (economic, including fishing, 200 nm)

Coastline: 400 km

People

Population: 8,335,000 (July 1985), average annual growth rate 3.1%

Nationality: noun—Guatemalan(s); adjective—Guatemalan

Ethnic divisions: 58.6% Ladino (mestizo and westernized Indian), 41.4% Indian

Religion: predominantly Roman Catholic; also Protestant, traditional Mayan

Language: Spanish, but over 40% of the population speaks an Indian language as a primary tongue (18 Indian dialects, including Quiche, Cakchiquel, Kekchi)

Literacy: 50%

Labor force (1984): 2.5 million; 57.0% agriculture, 14.0% manufacturing, 13.0% services, 7.0% commerce, 4.0% construction, 3.0% transport, 0.8% utilities, 0.4% mining; unemployment 33%

Organized labor: 10% of labor force (1984)

Government

Official name: Republic of Guatemala

Type: republic

Capital: Guatemala

Political subdivisions: 22 departments

Legal system: civil law system; constitution came into effect 1966 but suspended following March 1982 coup; Constituent Assembly elected in July 1984 currently drafting new constitution and other electoral laws in anticipation of national elections later this year; judicial review of legislative acts; legal education at University of San Carlos of Guatemala; has not accepted compulsory ICJ jurisdiction

National holiday: Independence Day, 15 September

Branches: traditionally dominant executive; unicameral legislature (National Congress) abolished 23 March 1982; power vested in Office of President; seven-member (minimum) Supreme Court

Government leader: Maj. Gen. Oscar Humberto MEJIA Victores, Chief of State (since August 1983)

Suffrage: universal over age 18, compulsory for literates, optional for illiterates

Elections: last election (Constituent Assembly) held I July 1984; Presidential and Congressional elections held 7 March 1982

Political parties and leaders: 20 political groups participated in elections for an 88-member Constituent Assembly in July 1984; national elections tentatively scheduled during 1985; Democratic Institutional Party (PID), Oscar Humberto Rivas García; Revolutionary Party (PR), Napoleón Alfaro; National Liberation Movement (MLN), Mario Sandoval Alarcón; Guatemalan Christian Democratic Party (DCG), Vinicio Cerezo Arévalo; Nationalist Authentic Central (CAN), Mario Roberto Aguilar Arroyo;

National United Front (FUN), Gabriel Girón Ortiz; Nationalist Renovator Party (PNR), Alejandro Maldonado Aguirre; United Revolutionary Party (FUR), Edmundo López Durán; National Centrist Union (UCN), Jorge Carpio Nicolle

Voting strength: (July 1984) Constituent Assembly—DCG 318,300 (16%), UCN 269,500 (13%), MLN/CAN 245,500 (12%); PR 142,600 (7%); PNR 129,700 (6%); PID 102,800 (5%).

Communists: Guatemalan Labor Party (PGT); main radical left guerrilla groups—Guerrilla Army of the Poor (EGP), Revolutionary Organization of the People in Arms (ORPA), Rebel Armed Forces (FAR), and PGT Dissidents

Other political or pressure groups: Federated Chambers of Commerce and Industry (CACIF)

Member of: CACM, FAO, G-77, IADB, IAEA, IBRD, ICAC, ICAO, ICO, IDA, IDB—Inter-American Development Bank, IFAD, IFC, IHO, ILO, IMF, INTELSAT, INTERPOL, IRC, ISO, ITU, IWC—International Wheat Council, OAS, ODECA, PAHO, SELA, UN, UNESCO, UPEB, UPU, WFTU, WHO, WMO

Economy

GDP: \$8.9 billion (1983), \$1,136 per capita; 26% commerce, 25% agriculture, 9% financial services, 7% transportation and communication, 6% government, 11% other; average annual real growth rate (1975-80), 5.7%; real growth rate 1983, -5.4%

Agriculture: main products—coffee, cotton, corn, beans, sugarcane, bananas, livestock

Fishing: catch 4,898 metric tons (1980)

Major industries: food processing, textiles and clothing, furniture, chemicals, non-metallic minerals, metals

Electric power: 655,000 kW capacity (1983); 1.8 billion kWh produced (1983), 235 kWh per capita Exports: \$1.1 billion (f.o.b., 1983); coffee, cotton, sugar, bananas, meat

Imports: \$1.12 billion (c.i.f., 1983); manufactured products, machinery, transportation equipment, chemicals, fuels

Major trade partners: exports (1983)—30% US, 17% El Salvador, 6% Honduras, 5% Costa Rica; imports (1983)—33% US, 10% El Salvador, 8% Netherland Antilles, 7% Mexico, 7% Venezuela

Aid: economic commitments—US, including Ex-Im (FY70-83), \$305 million; from other Western (non-US) countries, ODA and OOF (1970-82), \$5.8 billion; military—assistance from US (FY70-79), \$22 million

Central government budget: (1983 est.) expenditures, \$1.03 billion; revenues, \$704 million

Monetary conversion rate: 1 quetzal=US\$1 (official; February 1984)

Fiscal year: calendar year

Communications

Railroads: 870 km 0.914-meter gauge, single track; 780 km government owned, 90 km privately owned

Highways: 26,429 km total; 2,851 km paved, 11,438 km gravel, and 12,140 km unimproved

Inland waterways: 260 km navigable year round; additional 730 km navigable during high-water season

Pipelines: crude oil, 48 km

Ports: 2 major (Puerto Ouezal, formerly known as San José, and Santo Tomás de Castilla), 3 minor

Civil air: 10 major transport aircraft

Airfields: 498 total, 451 usable; 11 with permanent-surface runways; 3 with runways 2,440-3,659 m, 20 with runways 1,220-2,439 m

Guatemala (continued)

Guinea

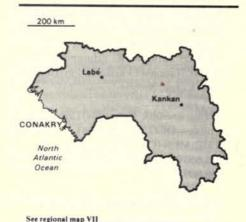
Telecommunications: fairly modern telecom network centered on Guatemala City; 97,670 telephones (1.6 per 100 popl.); 98 AM, 20 FM, 25 TV stations; connection into Central American microwave net; 1 Atlantic Ocean satellite station

Defense Forces

Branches: Army, Navy, Air Force

Military manpower: males 15-49, 1,979,000; 1,343,000 fit for military service; about 77,000 reach military age (18) annually

Military budget: proposed for fiscal year ending 31 December 1984, \$179.8 million; 14.9% of central government budget



Land

245,957 km²; slightly smaller than Oregon; 10% forest, 3% crop

Land boundaries: 3,476 km

Water

Limits of territorial waters (claimed): 12 nm (economic, including fishing, 200 nm)

Coastline: 346 km

People

Population: 5,734,000 (July 1985), average annual growth rate 2.7%

Nationality: noun—Guinean(s); adjective—Guinean

Ethnic divisions: Fulani, Malinke, Sousou, 15 smaller tribes

Religion: 75% Muslim, 24% indigenous beliefs, 1% Christian

Language: French (official); each tribe has own language

Literacy: 20% in French; 48% in local languages

Labor force: 2.4 million (1983); 82% agriculture, 11% industry and commerce, 5.4% services, 1.6% government

Organized labor: virtually 100% of wage labor force loosely affiliated with the National Confederation of Guinean Workers

Government

Official name: Republic of Guinea

Type: republic

Capital: Conakry

Political subdivisions: 8 provinces, divided into 36 prefectures

Legal system: based on French civil law system, customary law, and decree; 1958 constitution suspended after military coup on 3 April 1984; legal codes currently being revised; has not accepted compulsory ICJ jurisdiction

National holiday: Independence Day, 2 October; Anniversity of Committee for National Redressment, 3 April

Branches: coup on 3 April 1984 established the 25-member (currently 20 members) Military Committee for National Redressment to determine government policy; the highest ranking CMRN member became President, with other CMRN assuming most Cabinet portfolios; precoup unicameral legislature has been abolished

Government leaders: Col. Lansana CONTE, Head of Government (since April 1984)

Suffrage: universal over age 18

Elections: none scheduled but CMRN has promised to create a true and viable democracy

Political parties and leaders: following 3 April 1984 coup all political activity banned and only party, Democratic Party of Guinea (PDG), dissolved

Communists: no Communist party, although there are some sympathizers

Member of: AfDB, ECA, ECOWAS, FAO, G-77, GATT, IBA, IBRD, ICAO, ICO, IDA, IDB—Islamic Development Bank, IFAD, ILO, IMF, IMO, INTELSAT, INTERPOL, ITU, Mano River Union, Niger River Commission, NAM, OAU, OATUU, OIC, UN, UNESCO, UPU, WHO, WMO

Economy

GDP: \$1.51 billion (1983 est.), \$278 per capita; real growth rate 1.3% (1984 est.)

Agriculture: cash crops—coffee, bananas, palm products, peanuts, citrus fruits, pineapples; staple food crops—cassava, rice, millet, corn, sweet potatoes; livestock raised in some areas

Major industries: bauxite mining, alumina, diamond mining, light manufacturing and processing industries

Electric power: 100,000 kW capacity (1984); 264 million kWh produced (1984), 47 kWh per capita

Exports: \$537 million (f.o.b., 1984 est.); bauxite, alumina, diamonds, coffee, pineapples, bananas, palm kernels

Imports: \$403 million (f.o.b., 1984 est.); petroleum products, metals, machinery and transport equipment, foodstuffs, textiles

Major trade partners: imports—France, USSR, US; exports—US, USSR, France, Spain

Budget: (1983) public revenues, \$444 million; current expenditures, \$330 million; development expenditures, \$104 million

Monetary conversion rate: 25.1 sylis=US\$1 (December 1984)

Fiscal year: calendar year

Communications

Railroads: I,045 km; 806 km 1.000-meter gauge, 239 km I.435-meter standard gauge

Highways: 30,000 km total; 1,087 km paved, 13,013 km gravel or laterite, 16,000 km unimproved earth

Inland waterways: 1,295 km navigable by shallow-draft native craft

Ports: 1 major (Conakry), 2 minor

Civil air: 7 major transport aircraft

Airfields: 17 total, 17 usable; 5 with permanent-surface runways; 3 with runways 2,440-3,659 m, 9 with runways 1,220-2,439 m

Defense Forces

Branches: Army (ground forces), Navy (acts primarily as a coast guard), Air Force, paramilitary National Gendaramerie

Military manpower: males 15-49, 1,282,000; 645,000 fit for military service

Guinea-Bissau (formerly Portuguese Guinea)

80 km



See regional map VII

Land

36,260 km² (includes Bijagos archipelago); about the size of New Hampshire and Connecticut combined

Land boundaries: 740 km

Water

Limits of territorial waters (claimed): 12 nm (economic, including, fishing 200 nm)

Coastline: 274 km

People

Population: 858,000 (July 1985), average annual growth rate I.9%

Nationality: noun—Guinea-Bissauan(s); adjective—Guinea-Bissauan

Ethnic divisions: about 99% African (30% Balanta, 20% Fula, 14% Manjaca, 13% Mandinga, 7% Papel); less than 1% European and mulatto

Religion: 65% indigenous beliefs, 30% Muslim, 5% Christian

Language: Portuguese (official); Criolo and numerous African languages

Literacy: 9%

Labor force: 90% agriculture; 5% industry, services, and commerce; 5% government

Guinea-Bissau

(continued)

Government

Official name: Republic of Guinea-Bissau

Type: republic; highly centralized one party regime since September 1974

Capital: Bissau

Political subdivisions: 9 municipalities, 3 circumscriptions (predominantly indigenous population)

Legal system: new constitution approved May 1984

National holiday: Independence Day, 24 September

Branches: president and cabinet; 150-member National Popular Assembly, overseen by 15-member Council of State

Government leaders: Brig. Gen. João Bernardo VIEIRA, President, Council of State (since November 1980); Paulo CORREIA, First Vice President, Council of State (since May 1984); Iafai CAMARA, Second Vice President, Council of State (since May 1984)

Suffrage: universal over age 15

Elections: legislative elections held March 1984

Political parties and leaders: African Party for the Independence of Guinea-Bissau and Cape Verde (PAIGC), led by President Vieira, only legal party; Guinea-Bissau decided to retain the binational party title despite its formal break with Cape Verde

Communists: a few Communists, some sympathizers

Member of: AfDB, CEAO, FAO, G-77, GATT (de facto), IBRD, ICAO, ICO, IDA, IDB—Islamic Development Bank, IFAD, IFC, ILO, IMF, IMO, ISCON, ITU, NAM, OAU, OIC, UN, UNESCO, UPU, WFTU, WHO, WMO

Economy

GDP: \$154 million (FY83), \$182 per capita, real growth rate -5.1% (1983)

Agriculture: main crops—rice, palm products, root crops, coconuts, peanuts, wood

Fishing: catch 6,000 metric tons (1983)

Major industries: agricultural processing, beer, soft drinks

Electric power: 20,000 kW capacity (1984); 26 million kWh produced (1984), 30 kWh per capita

Exports: \$8.6 million (1983); principally peanuts; also palm kernels, shrimp, fish, lumber

Imports: \$57.1 million (1983); foodstuffs, manufactured goods, fuels, transport equipment

Major trade partners: mostly Portugal, Spain, and other European countries

Budget: (1983 est.) revenues, \$12.2 million; current expenditures, \$27.4 million; investment expenditures, \$27.9 million

Monetary conversion rate: 83.528 Guinea Bissauan pesos=US\$1 (November 1984)

Fiscal year: calendar year

Communications

Railroads: none

Highways: approx. 3,218 km (418 km bituminous, remainder earth)

Inland waterways: scattered stretches are important to coastal commerce

Ports: 1 major (Bissau)

Civil air: 2 major transport aircraft

Airfields: 56 total, 50 usable; 5 with permanent-surface runways; 1 with runways 2,440-3,659 m, 7 with runways 1,220-2,439 m

Telecommunications: limited system of open-wire lines, radio-relay links, and radiocommunication stations; 3,000 telephones (0.5 per 100 popl.); 1 AM station, 1 FM station, no TV stations

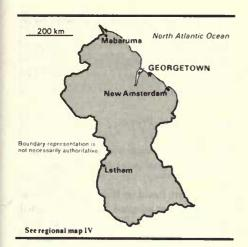
Defense Forces

Branches: People's Revolutionary Armed Force (FARP); Army, Navy, and Air Force are separate components

Military manpower: males 15-49, 197,000; 115,000 fit for military service

Ships: no combat ships

Guyana



Land

214,970 km²; the size of Idaho; 66% forest; 22% water, urban, and waste; 8% savanna; 3% pasture; 1% cropland

Land boundaries: 2,575 km

Water

Limits of territorial waters (claimed): 12 nm (fishing 200 nm; economic zone 200 nm)

Coastline: 459 km

People

Population: 798,000 (July 1985), average annual growth rate 0.4%

Nationality: noun—Guyanese (sing., pl.); adjective—Guyanese

Ethnic divisions: 51% East Indian, 43% black and mixed, 4% Amerindian, 2% European and Chinese

Religion: 57% Christian, 33% Hindu, 9% Muslim, 1% other

Language: English, Amerindian dialects

Literacy: 85%

Labor force: 200,000 (1982); 44.5% industry and commerce, 33.8% agriculture, 21.7% services; 64% public sector employment; approximately 21% unemployed

Organized labor: 34% of labor force

Government

Official name: Cooperative Republic of Guyana

Type: republic within Commonwealth

Capital: Georgetown

Political subdivisions: 10 government districts

Legal system: based on English common law with certain admixtures of Roman-Dutch law; has not accepted compulsory ICJ jurisdiction

National holiday: Republic Day, 23 February

Branches: Executive President, who appoints and heads a cabinet; unicameral legislature (53-member National Assembly) elected by proportional representation every five years

Government leader: Linden Forbes Sampson BURNHAM, Executive President (since 1964; elected in 1980 under new constitution)

Suffrage: universal adult over age 18

Elections: last held in December 1980

Political parties and leaders: People's National Congress (PNC), Forbes Burnham; People's Progressive Party (PPP), Cheddi Jagan; Working People's Alliance (WPA), Rupert Roopnarine, Clive Thomas, Walter Omawale, Eusi Kwayana, Moses Bhagwan, Kenneth Persand; United Force (UF), Feilden Singh; Vanguard for Liberation and Democracy (VLD; also known as Liberator Party), Ganraj Kumar, Dr. J. K. Makepeace Richmond; Democratic Labor Movement, Dr. Paul Tennassee

Voting strength: (1980 election, unofficial returns) 77% PNC (41 seats), 19% PPP (10 seats), 4% UF (2 seats)

Communists: est. 100 hardcore within PPP; top echelons of PPP and PYO (Progressive Youth Organization, militant wing of the PPP) include many Communists, but rank and file is conservative and non-Communist; small but unknown number of orthodox Marxist-Leninists within PNC, some of whom are PPP turncoats

Other political or pressure groups: Trades Union Congress (TUC); Working People's Vanguard Party (WPVP); Guyana Council of Indian Organizations (GCIO); Civil Liberties Action Committee (CLAC); the latter two organizations are small and active but not well organized

Member of: CARICOM, CDB, FAO, G-77, GATT, IADB, IBA, IBRD, ICAO, IDA, IDB—Inter-American Development Bank, IFAD, IFC, ILO, IMF, IMO, INTERPOL, IRC, ISO, ITU, NAM, OAS (observer), PAHO, SELA, UN, UNESCO, UPU, WFTU, WHO, WMO

Economy

GNP: \$430 million (1982), \$539 per capita; real growth -10% (1982)

Agriculture: main crops—sugarcane, rice, other food crops; food shortages—wheat flour, cooking oil, processed meat, dairy products

Major industries: bauxite mining, sugar and rice milling, timber fishing (shrimp), textiles, gold mining

Electric power: 200,000 kW capacity (1984); 266 million kWh produced (1984), 335 kWh per capita

Exports: \$241 million (c.i.f., 1982); bauxite, sugar, rice, shrimp, molasses, timber, rum

Imports: \$283 million (c.i.f., 1982); manufactures, machinery, food, petroleum

Major trade partners: exports—28% UK, 21% US, 14% CARICOM, 6% Canada; imports—35% CARICOM, 23% UK, 22% US, 4% Canada (1980)

Budget: est. revenue, \$200 million; expenditure \$381 million (1983)

Monetary conversion rate: G\$4.25=US\$1 (December 1984)

Guyana (continued)

Fiscal year: calendar year

Communications

Railroads: 185 km total, all single track 1.435meter gauge

Highways: 7,650 km total; 550 km paved, 5,000 km gravel, 1,525 km earth, 575 km unimproved

Inland waterways: 6,000 km total of navigable waterways; Berbice, Demerara, and Essequibo Rivers are navigable by oceangoing vessels for 150 km, 100 km, and 80 km, respectively

Ports: 1 major (Georgetown), 6 minor

Civil air: 5 major transport aircraft

Airfields: 86 total, 85 usable; 6 with permanent-surface runways; 11 with runways 1,220-2,439 m

Telecommunications: fair telecom system with radio-relay network and over 27,000 telephones (3.3 per 100 popl.); tropospheric scatter link to Trinidad; 3 AM, 3 FM, no TV stations: 1 Atlantic Ocean satellite station

Defense Forces

Branches: Guyana Defense Force (including Maritime Corps and Air Corps), Guyana Police Force, Guyana People's Milita, Guyana National Service

Military manpower: males 15-49, 206,000; 164,000 fit for military service

Haiti



Land

27,749 km²; the size of Maryland; 44% unproductive, 31% cultivated, 18% rough pasture, 7% forest

Land boundary: 361 km

Water

Limits of territorial waters (claimed): 12 nm (economic, including fishing, 200 nm)

Coastline: 1,771 km

People

Population: 5,762,000 (July 1985), average annual growth rate 1.9%

Nationality: noun—Haitian(s); adjective— Haitian

Ethnic divisions: 95% black, 5% mulatto and European

Religion: 75-80% Roman Catholic (of which an overwhelming majority also practice Voodoo), 10% Protestant

Language: French (official) spoken by only 10% of population; all speak Creole

Literacy: 23%

Labor force: 2.3 million (est. 1975); 79% agriculture, 14% services, 7% industry; significant unemployment; shortage of skilled labor; unskilled labor abundant

Organized labor: less than 1% of labor force

Government

Official name: Republic of Haiti

Type: republic

Capital: Port-au-Prince

Political subdivisions: five departments despite constitutional provision for nine)

Legal system: based on Roman civil law system; constitution adopted 1964 and amended 1971 and 1983; legal education at State University in Port-au-Prince and private law colleges in Cap-Haïtien, Les Cayes, Gonaïves, and Jérémie; accepts compulsory ICJ jurisdiction

National holiday: Independence Day, 1 January

Branches: lifetime President; unicameral legislature (59-member National Assembly) has very limited powers; judiciary appointed by President

Government leader: Jean-Claude DUVA-LIER, President for Life (since 1971)

Suffrage: universal over age 18

Elections: constitution as amended in 1983 named Duvalier President for Life and granted him authority to name his successor; most recent legislative election held February 1984

Political parties and leaders: National Unity Party, inactive government party; Haitian Christian Democratic Party, Sylvio Claude (inactive); Haitian Christian Socialist Party, Grégoire Eugéne (inactive)

Voting strength: (1984 legislative elections) Assembly comprised of regime loyalists

Communists: United Haitian Communist Party (PUCH), illegal and in exile; domestic strength unknown; party leaders in exile

Other political or pressure groups: none

Honduras

Member of: FAO, G-77, GATT, IADB, IAEA, IBA, IBRD, ICAO, ICO, IDA, IDB—Inter-American Development Bank, IFAD, IFC, ILO, IMF, IMO, INTELSAT, INTERPOL, IRC, ITU, OAS, PAHO, SELA, UN, UNESCO, UPU, WHO, WMO, WTO

Economy

GNP: \$1.5 billion (1982), \$300 per capita; real growth rate 1982, -1%

Agriculture: main crops—coffee, sugarcane, rice, corn, sorghum

Major industries: sugar refining, textiles, flour milling, cement manufacturing, bauxite mining, tourism, light assembly industries

Electric power: 184,000 kW capacity (1984); 314 million kWh produced (1984), 54 kWh per capita

Exports: \$167.6 million (f.o.b., 1983); coffee, light industrial products, bauxite, essential oils, sisal

Imports: \$284 million (f.o.b., 1982); consumer durables, foodstuffs, industrial equipment, petroleum products, construction materials

Major trade partners: exports—59% US; imports—45% US (1978)

Aid: economic—bilateral commitments, including Ex-Im (FY70-83), from US, \$317 million; ODA and OOF from other Western countries (1970-82), \$296 million; military US (FY70-83), \$3 million

Budget: (1982) revenues, \$176 million; expenditures, \$366 million

Monetary conversion rate: 4.94 gourdes=US\$1 (November 1984)

Fiscal year: 1 October-30 September

Communications

Ratlroads: 80 km 0.760-meter narrow gauge, single-track, privately owned industrial line

Highways: 3,975 km total; 950 km paved, 900 km otherwise improved, 2,125 km unimproved

Inland waterways: negligible; less than 100 km navigable

Ports: 2 major (Port-au-Prince, Cap Haïtien), 12 minor

Civil air: 4 major transport aircraft

Atrfields: 15 total, 12 usable; 3 with permanent-surface runways; 1 with runways 2,440-3,659 m, 5 with runways 1,220-2,439 m

Telecommunications: domestic facilities barely adequate, international facilities slightly better; 40,000 telephones (0.8 per 100 popl.); 34 AM, 11 FM, 2 TV stations; 1 Atlantic Ocean satellite station

Defense Forces

Branches: Army, Navy, Air Corps, Volunteers for National Security

Military manpower: males 15-49, 1,293,000; 720,000 fit for military service; about 62,000 reach military age (18) annually



Land

112,088 km²; slightly larger than Tennessee; 36% waste and built on; 30% pasture; 27% forest; 7% crop

Land boundaries: 1,530 km

Water

Limits of territorial waters (claimed): 12 nm (economic, including fishing, 200 nm)

Coastline: 820 km

People

Population: 4,394,000 (July 1985), average annual growth rate 3.4%

Nationality: noun—Honduran(s); adjective—Honduran

Ethnic divisions: 90% mestizo (mixed Indian and European), 7% Indian, 2% black, 1% white

Religion: about 97% Roman Catholic; small Protestant minority

Language: Spanish, Indian dialects

Literacy: 56%

Labor force: 1.2 million (1984); 54% agriculture, 28% services, 13% manufacturing, 4% construction, 1% other; 30% unemployed; 60% underemployed

Organized labor: 40% of urban labor force, 20% of rural work force (1981)

Honduras (continued)

Government

Official name: Republic of Honduras

Type: republic

Capital: Tegucigalpa

Political subdivisions: 18 departments

Legal system: rooted in Roman and Spanish civil law; some influence of English common law; new constitution became effective in January 1982; the nine Supreme Court justices are appointed by Congress; legal education at University of Honduras in Tegucigalpa; accepts ICJ jurisdiction, with reservations

National holiday: Independence Day, 15 September

Branches: constitution provides for elected President, unicameral legislature (82-member National Congress), and national judicial branch

Government leader: Dr. Roberto SUAZO Córdova, President (since January 1982)

Suffrage: universal and compulsory over age 18

Elections: national election for president and legislature held every four years; next election scheduled for 25 November 1985; legislature chosen by proportional representation; 282 county councils

Political parties and leaders: Liberal Party (PLH)—party president, Romualdo Bueso Peñalba; faction leaders, Roberto Suazo Córdova (Rodista faction), José Azcona del Hoyo (Azconista subfaction), Jorge Bueso Arias (ALIPO faction), Jorge Arturo Reina (M-Lider faction); National Party (PNH)—party president, Juan Pablo Urrutia (leader of MUC faction); leaders are Ricardo Zúñiga Augustinus (Officialista faction), Mario Rivera Löpez (Riverista subfaction), and Rafael Leonardo Callejas (MONARCA faction); National Innovation and Unity Party (PINU)-Miguel Andonie Fernández; Christian Democratic Party (PDCH)—Efráin Díaz Arivillaga

Voting strength: (1981 election) 1.2 million out of 1.5 million eligible voters cast ballots; PLH 52%, PNH 41%, PINU 2.4%, PDCH 1.6%, legislative seats—PLH 44, PNH 34, PINU 3, PDCH 1

Communists: up to 1,500; Honduran leftist groups—Communist Party of Honduras (PCH), Communist Party of Honduras/ Marxist-Leninist (PCH/ML), Morazanist Front for the Liberation of Honduras (FMLH), People's Revolutionary Union/ Popular Liberation Movement (URP/MPL), Popular Revolutionary Forces-Lorenzo Zelaya (FPR), Socialist Party of Honduras (PASO), and Central American Workers Revolutionary Party (PRTC)

Other political or pressure groups: National Association of Honduran Campesinos (ANACH), Honduran Council of Private Enterprise (COHEP), Confederation of Honduran Workers (CTH), National Union of Campesinos (UNC), General Workers Confederation (CGT), United Federation of Honduran Workers (FUTH)

Member of: FAO, G-77, IADB, IBRD, ICAO, ICO, IDA, IDB—Inter-American Development Bank, IFAD, IFC, ILO, IMF, IMO, INTELSAT, INTERPOL, ISO, ITU, OAS, PAHO, SELA, UN, UNESCO, UPEB, UPU, WFTU, WHO, WMO

Economy

GDP: \$3.2 billion (1984), \$753 per capita; real growth rate average =3.1% (1980-83); real growth rate 2.8% (1984)

Agriculture: main crops—bananas, coffee, corn, beans, sugarcane, rice, tobacco

Fishing: catch 5,023 metric tons (1982)

Major industries: agricultural processing, textiles, clothing, wood products

Electric power: 255,000 kW capacity (1984); 1.1 billion kWh produced (1984), 250 kWh per capita Exports: \$675 million (f.o.b., 1983); bananas, coffee, lumber, meat, petroleum products

Imports: \$705 million (f.o.b., 1983); manufactured products, machinery, transportation equipment, chemicals, petroleum

Major trade partners: exports—54% US, 8% CACM, 6% Japan, 5% FRG (1983); imports—47% US, 11% CACM, 6% Japan, 5% Trinidad and Tobago (1983)

Aid: economic commitments—US, including Ex-Im (FY70-83), \$485 million loans; other Western (non-US) countries, ODA and ODF (1970-82), \$333 million; military—assistance from US (FY79-83), \$112 million

Budget: (1983) revenues, \$389 million; expenditures, \$605 million

Monetary conversion rate: 2 lempiras=US\$1 (4 January 1984)

Fiscal year: calendar year

Communications

Ratlroads: 1,207 km total; 444 km 1.067-meter gauge, 763 km 0.914-meter gauge

Highways: 8,950 km total; 1,700 km paved, 5,000 km otherwise improved, 2,250 km unimproved earth

Inland waterways: 730 km navigable by small craft

Ports: 1 major (Puerto Cortés), 4 minor

Civil air: 9 major transport aircraft

Airfields: 200 total, 182 usable; 7 with permanent-surface runways; 3 with runways 2,440-3,659 m; 9 with runways 1,220-2,439 m

Telecommunications: improved, but still inadequate; connection into Central American microwave net; 33,700 telephones (1.0 per 100 popl.); 129 AM, 32 FM, 7 TV stations; 2 Atlantic Ocean satellite ground stations

Hong Kong

Defense Forces

Branches: Armed Forces, Naval Forces, Air Force

Military manpower: males 15-49, 965,000; 575,000 fit for military service; about 48,000 reach military age (18) annually



See regional map VIII

Land

1,064 km²; about one and one-third times the size of New York City; 14% arable, 10% forest, 76% other (mainly grass, shrub, steep hill country)

Land boundaries: 24 km

Water

Limits of territorial waters (claimed): 3 nm

Coastline: 733 km

People

Population: 5,491,000 (July 1985), average annual growth rate 1.6%

Nationality: adjective-Hong Kong

Ethnic divisions: 98% Chinese, 2% other

Religion: 90% eclectic mixture of local religions, 10% Christian

Language: Chinese (Cantonese), English

Literacy: 75%

Labor force: (June 1984) 2.52 million; 37.3% manufacturing; 22.1% commerce; 18.4% services; 7.6% construction; 7.6% transport and communications; 5.4% financing, insurance, and real estate; 1.2% agriculture, fishing, mining, and quarrying; 0.4% other; unemployment (seasonally adjusted) 3.6%

Organized labor: 15.2% of 1984 labor force

Government

Official name: Hong Kong

Type: British dependent territory; scheduled to revert to China in 1997

Capital: none

Political subdivisions: Hong Kong, Kowloon, and New Territories

Legal system: English common law

Branches: Governor assisted by advisory Executive Council, legislates with advice and consent of Legislative Council; Executive Council composed of governor, five senior officials, and 12 unofficial members; Legislative Council composed of governor, three ex-officio members, 16 official members, and 27 unofficial members; Urban Council, which alone includes elected representatives, responsible for health, recreation, and resettlement; independent judiciary

Government leader: Sir Edward YOUDE, Governor and Commander in Chief (since May 1982)

Suffrage: limited to 200,000 to 300,000 professional or skilled persons

Elections: every two years to select half of elected membership of Urban Council; other Urban Council members appointed by the Governor

Political parties: no significant parties

Communists: an estimated 2,000 cadres affiliated with Communist Party of China

Other political or pressure groups: Federation of Trade Unions (Communist controlled), Hong Kong and Kowloon Trade Union Council (Nationalist Chinese dominated), Hong Kong General Chamber of Commerce, Chinese General Chamber of Commerce (Communist controlled), Federation of Hong Kong Industries, Chinese Manufacturers' Association of Hong Kong

Member of: ADB, IMO, INTERPOL, Multifiber Arrangement, WMO

Hong Kong (continued)

Hungary

Economy

GDP: (1984 est.) \$31.5 billion, \$5,830 per capita; real growth, 8.5%

Agriculture: agriculture occupies a minor position in the economy; main products rice, vegetables, dairy products; less than 20% self-sufficient; shortages—rice, wheat, water

Major industries: textiles and clothing, tourism, electronics, plastics, toys, watches, and clocks

Shortages: industrial raw materials

Electric power: 5,512,000 kW capacity (1984); 16.870 billion kWh produced (1984), 3,127 kWh per capita

Exports: \$22.1 billion (f.o.b., 1983), including \$7.7 billion reexports; principal products—clothing, plastic articles, textiles, electrical goods, wigs, footwear, light metal manufactures

Imports: \$24.1 billion (c.i.f., 1983)

Major trade partners: (1983) exports—32% US, 11% China, 5% UK, 5% FRG; imports—24% China, 23% Japan, 11% US

Budget: (1983/84) \$4.5 billion

Monetary conversion rate: 7.798 Hong Kong dollars=US\$1 (February 1984)

Fiscal year: 1 April-31 March

Communications

Railroads: 35 km 1.435-meter standard gauge, government owned

Highways: 1,160 km total; 794 km paved, 306 km gravel, crushed stone, or earth

Ports: 1 major (Hong Kong)

Civil air: 16 major transport aircraft

Airfields: 2 total; 2 usable; 2 with permanentsurface runways; 1 with runways 2,440-3,659 m Telecommunications: modern facilities provide excellent domestic and international services; 62 telephone exchanges, 1.5 million telephones; 5 AM and 9 FM radiobroadcast stations with 11 transmitters; 5 TV stations; 2.5 million radio and 1.1 million TV receivers; 10,100 Telex subscriber lines with, direct connections to 47 countries; 2 INTELSAT ground stations with access to Pacific and Indian Ocean satellites; coaxial cable to Guangzhou (Canton), China; 3 international submarine cables; troposcatter to Taiwan available but inactive

Defense Forces

Defense is the responsibility of United Kingdom

Branches: Headquarters of British Forces, Gurkha Field Forces, Royal Navy, Royal Air Force, Royal Hong Kong Auxiliary Air Force, Royal Hong Kong Police Force

Military manpower: males 15-49, 1,628,000; 1,280,000 fit for military service; about 53,000 reach military age (18) annually

Military budget: est. for fiscal year ending 30 June 1984, \$195.3 million; about 4.3% of central government budget and 1% of GDP



See regional map V

Land

92,980 km²; slightly smaller than Indiana; 70.9% cultivated, 54.0% arable, 16% forest, 14% agricultural, 10% other

Land boundaries: 2.245 km

People

Population: 10,645,000 (July 1985), average annual growth rate -0.2%

Nationality: noun—Hungarian(s); adjective—Hungarian

Ethnic divisions: 92.4% Hungarian, 3.3% Gypsy, 2.5% German, 0.7% Jewish, 1.1% other

Religion: 67.5% Roman Catholic, 20.0% Calvinist, 5.0% Lutheran, 7.5% atheist and other

Language: 98.2% Hungarian, 1.8% other

Literacy: 98%

Labor force: 4,970,100 (1983); 32% industry; 22% agriculture; 46% services, trade, government, and other

Government

Official name: Hungarian People's Republic

Type: Communist state

Capital: Budapest

Political subdivisions: 19 megyes (counties), 5 autonomous cities in county status

Legal system: based on Communist legal theory, with both civil law system (civil code of 1960) and common law elements; constitution adopted 1949 amended 1972; Supreme Court renders decisions of principle that sometimes have the effect of declaring legislative acts unconstitutional; legal education at Loránd Eötvös University Faculty of Law in Budapest and two other schools of law; has not accepted compulsory ICJ jurisdiction

National holiday: Liberation Day, 4 April

Branches: executive—Presidential Council (elected by parliament); unicameral legislature—National Assembly (elected by direct suffrage); judicial—Supreme Court (elected by parliament)

Government leaders: Pál LOSONCZI, President, Presidential Council (since April 1967); György LÁZÁR, Premier, Council of Ministers (since May 1975)

Suffrage: universal over age 18

Elections: every five years (last election June 1980); national and local elections are held separately

Political parties and leaders: Hungarian Socialist (Communist) Workers' Party (MSZMP), sole party; János Kádár, First Secretary (since November 1956)

Voting strength: (1980 election) 7,809,000 (99.3%) for Communist-approved candidates; 97% of electorate eligible to vote did so

Communists: about 820,000 party members (June 1982)

Member of: CEMA, Danube Commission, FAO, GATT, IAEA, IBRD, ICAC, ICAO, ILO, International Lead and Zinc Study Group, IMF, IMO, IPU, ISO, ITC, ITU, UN, UNESCO, UPU, Warsaw Pact, WFTU, WHO, WIPO, WMO

Economy

GNP: \$68.8 billion in 1983 (at 1982 US dollars), \$6,439 per capita; 1983 growth rate, -0.5%

Agriculture: normally self-sufficient; main crops—corn, wheat, potatoes, sugar beets, wine grapes

Major industries: mining, metallurgy, engineering industries, processed foods, textiles, chemicals (especially pharmaceuticals)

Shortages: metallic ores (except bauxite), copper, high grade coal, forest products, crude oil

Crude steel: 3.6 million metric tons produced (1983), 338 kg per capita

Electric power: 6,530,000 kW capacity (1984); 26.709 billion kWh produced (1984), 2,513 kWh per capita

Exports: \$14.7 billion (f.o.b., 1983); 37% fuels, raw materials, and semifinished products; 26% machinery and equipment; 23% agricultural and forestry products; 14% manufactured consumer goods

Imports: \$13.8 billion (c.i.f., 1983); 67% fuels, raw materials, and semifinished products; 17% machinery and equipment; 9% manufactured consumer goods; 7% agricultural and forestry products

Major trade partners: 30% USSR, 9% FRG (1983)

Monetary conversion rate: 50.721 forints=US\$1 (October 1984)

Fiscal year: calendar year

Communications

Railroads: 8,039 km total; 7,790 km 1.435-meter standard gauge, 214 km narrow gauge (mostly 0.760-meter), 35 km 1.524-meter broad gauge, 1,174 km double track, 1,488 km electrified; government owned (1981)

Highways: 29,805 km total; 24,848 km concrete, asphalt, stone block; 4,255 km asphalt treated, gravel, crushed stone; 702 km earth (1981)

Inland waterways: 1,688 km (1980)

Pipelines: crude oil, 850 km; refined products, 1,050 km; natural gas, 3,800 km

Freight carried: rail—129.8 million metric tons, 24.4 billion metric ton/km (1980); highway—231.7 million metric tons, 5.9 billion metric ton/km (1980); waterway—est. 4.1 million metric tons, 7.9 billion metric ton/km (excluding international transit traffic)

River ports: 2 principal (Budapest, Dunaujváros); no maritime ports; outlets are Rostock, GDR; Gdánsk, Gdynia, and Szczecin in Poland; and Galati and Braila in Romania (1978)

Defense Forces

Branches: Hungarian People's Army, Frontier Guard, Air and Air Defense Command

Military manpower: males 15-49, 2,589,000; 2,076,000 fit for military service; about 74,000 reach military age (18) annually

Military budget: announced for fiscal year ending 31 December 1984, 21.9 billion forints; 3.9% of total budget

Iceland



Land

102,845 km²; the size of Virginia; arable and forest negligible, 22% meadow and pasture, 78% other

Water

Limits of territorial waters (claimed): 12 nm (economic, including fishing, 200 nm)

Coastline: 4,988 km

People

Population: 241,000 (July 1985), average annual growth rate 1.0%

Nationality: noun—Icelander(s); adjective—Icelandic

Ethnic divisions: homogeneous mixture of descendants of Norwegians and Celts

Religion: 95% Evangelical Lutheran, 3% other Protestant and Roman Catholic, 2% no affiliation

Language: Icelandic

Literacy: 99.9%

Labor force: 105,000; 18.6% commerce, finance, and services; 12.2% construction; 9.0% agriculture; 6.3% transportation and communications; 5.4% fishing; 8.0% fish processing; 16.8% other manufacturing; 23.7% other; 1.0% unemployment (1983 average)

Organized labor: 60% of labor force

Government

Official name: Republic of Iceland

Type: republic

Capital: Reykjavík

Political subdivisions: 23 rural districts, 215 parishes, 14 incorporated towns

Legal system: civil law system based on Danish law; constitution adopted 1944; legal education at University of Iceland; does not accept compulsory ICJ jurisdiction

National holiday: Anniversary of the Establishment of the Republic, 17 June

Branches: legislative authority rests jointly with President and parliament (Althing); executive power vested in President but exercised by Cabinet responsible to parliament; Supreme Court and 29 lower courts

Government leaders: Vigdís FINN-BOGADOTTIR, President; Steingrímur HERMANNSSON, Prime Minister (since May 1983)

Suffrage: universal, over age 20; not compulsory

Elections: parliamentary every four years, last 23 April 1983; presidential, every four years, last August 1984

Political parties and leaders: Independence (conservative), Thorsteinn Pálsson; Progressive, Steingrimur Hermannsson; Social Democratic, Kjartan Jóhannsson; People's Alliance (leftist front), Svavar Gestsson

Voting strength: (1983 election) 38.7% Independence, 19.5% Progressive, 17.3% People's Alliance, 11.7% Social Democratic, 12.8% other

Communists: est. 2,200, many of whom participate in the People's Alliance, which drew 22,489 votes in the 1983 parliamentary elections

Member of: Council of Europe, EC (free trade agreement pending resolution of fishing limits issue), EFTA, FAO, GATT, IAEA, IBRD, ICAO, ICES, IDA, IFC, IHO, ILO, IMF, IMO, INTELSAT, INTERPOL, IPU, ITU, IWC—International Whaling Commission, NATO, Nordic Council, OECD, UN, UNESCO, UPU, WHO, WMO, WSG

Economy

GNP: \$2.1 billion (1983), \$8,898 per capita; 64.7% private consumption, 16.2% private investment, 24% government (1981); -4.9% net export of goods and services (1981); growth rate -5.5% (1983)

Agriculture: cattle, sheep, dairying, hay, potatoes, turnips

Fishing: catch, 788,000 (1982) metric tons; marine product exports, \$699.7 million (1981)

Major industries: fish processing, aluminum smelting, diatomite production, hydroelectricity

Shortages: grains, sugar, vegetables and vegetable fibers, fuel, wood, minerals

Electric power: 913,000 kW capacity (1984); 4.226 billion kWh produced (1984), 17,682 kWh per capita

Exports: \$677.2 million (f.o.b., 1982); fish and fish products, animal products, aluminum, diatomite

Imports: \$92.7 million (c.i.f., 1982); machinery and transportation equipment, petroleum, foodstuffs, textiles

Major trade partners: (1982) exports—EC 31.6% (UK 13.2%, FRG 7.1%), US 25.8%, CEMA 8.5%

Aid: economic authorizations, including Ex-Im from US, \$19.1 million (FY70-81)

Budget: (1984) expenditures \$619.3 million, revenues \$619.6 million

India

Monetary conversion rate: 36.36 kronur=US\$1 (November 1984 average)

Fiscal year: calendar year

Communications
Railroads: none

Highways: 12,343 km total; 166 km bitumen and concrete; 1,284 km bituminous treated and gravel; 10,893 km earth

Ports: 1 major (Reykjavík), 3 secondary (Akureyri, Hafnarfjördhur, Seydhisfjördhur), and about 50 minor

Civil air: 20 major transport aircraft

Airfields: 101 total, 92 usable; 3 with permanent-surface runways; 1 with runways 2,440-3,659 m, 12 with runways 1,220-2,439 m

Telecommunications: adequate domestic service, wire and radio communication system; 116,900 telephones (49.7 per 100 popl.); 4 AM, 33 FM, and 96 TV stations; 2 submarine cables; 1 satellite station with Atlantic Ocean antenna

Defense Forces

Branches: Police, Coast Guard

Military manpower: males 15-49, 63,000; 54,000 fit for military service (Iceland has no conscription or compulsory military service)



Land

3,287,590 km² (includes Jammu and Kashmir, the Indian-annexed part of the former state of Jammu and Kashmir); one-third the size of the US; 50% arable; 22% forest; 20% desert, waste, or urban; 5% permanent meadow and pasture; 3% inland water

Land boundaries: 12,700 km

Water

Limits of territorial waters (claimed): 12 nm (fishing 200 nm; additional 100 nm is fisheries conservation zone, December 1968; archipelago concept baselines); 200 nm exclusive economic zone.

Coastline: 7,000 km (includes offshore islands)

People

Population: 762,507,000, including Sikkim and the Indian-held part of disputed Jammu and Kashmir (July 1985); average annual growth rate 2.1%

Nationality: noun—Indian(s); adjective—Indian

Ethnic divisions: 72% Indo-Aryan, 25% Dravidian, 3% Mongoloid and other

Religion: 83.5% Hindu, 11% Muslim, 2.6% Christian, 2.0-2.5% Sikh, 0.7% Buddhist, 0.2% other

Language: Hindi, English, and 14 other official languages; 24 languages spoken by a million or more persons each; numerous other languages and dialects, for the most part mutually unintelligible; Hindi is the national language and primary tongue of 30 percent of the people; English enjoys "associate" status but is the most important language for national, political, and commercial communication; Hindustani, a popular variant of Hindi/Urdu, is spoken widely throughout northern India

Literacy: 36%

Labor force: (1981) about 232 million; 67% agriculture; more than 10% unemployed and underemployed

Organized labor: less than 5% of total labor force

Government

Official name: Republic of India

Type: federal republic

Capital: New Delhi

Political subdivisions: 22 states, 9 union territories

Legal system: based on English common law; constitution adopted 1950; limited judicial review of legislative acts; accepts compulsory ICJ jurisdiction, with reservations

National holiday: Republic Day, 26 January

Branches: bicameral parliament—Council of States, House of the People; relatively independent judiciary

Government leader: Rajiv GANDHI, Prime Minister (since October 1984); Zail SINGH, President

Suffrage: universal over age 21

Elections: national and state elections ordinarily held every five years; may be postponed in emergency and may be held more frequently if government loses confidence vote; last general election in December 1984; state elections staggered

India (continued)

Political parties and leaders: Indian National Congress, controlled national government from independence to March 1977; split in January 1978 and 1979; party currently headed by Prime Minister Rajiv Gandhi; the Dalit Mazdoor Kisan Party (DMKP), formed in late 1984 by Charan Singh of the Lok Dal Party, also absorbed the Democratic Socialist Party, a breakaway faction of the Janata Party, and Sharad Pawar's Congress (S) Party; Janata Party led by Chandra Shekhar; Bharatiya Janata Party, A. B. Vajpayee; Communist Party of India (CPI), C. Rajeswara Rao; Communist Party of India/Marxist (CPI/M), E. M. S. Namboodiripad; Communist Party of India/Marxist-Leninist (CPI/ML), Satyanarayan Singh; All-India Anna Dravida Munnetra Kazagham (AIADMK), a regional party in Tamil Nadu, led by M. G. Ramachandran; Akali Dal representing Sikh religious community in the Punjab; Telugu Desam, a regional party in Andhra Pradesh led by N. T. Rama Rao; National Sanjay Front (SVM), led by Maneka Gandhi; National Conference (NC), a regional party in Kashmir, split into factions led by Farooq Abdullah and G. M. Shah

Voting strength: India Congress, 74%; Telugu Desam Party, 5%; CPM, 4%; Janata, 1.8%; CPI, 1.1%; DMKP, 0.5%; BJP, 0.4%; others, 6.6%; 34 seats vacant as of January 1985

Communists: 466,000 members claimed by CPI, 270,000 members claimed by CPI/M; Communist extremist groups, about 15,000 members

Other political or pressure groups: various separatist groups seeking reorganization of states; numerous "senas" or militant/chauvinistic organizations, including Shiv Sena (in Bombay), Anand Marg, and Rashtriya Swatamsevak Sangh

Member of: ADB, AIOEC, ANRPC, Colombo Plan, Commonwealth, FAO, G-77, GATT, IAEA, IBRD, ICAC, ICAO, ICO, IDA, IFAD, IFC, IHO, ILO, International Lead and Zinc Study Group, IMF, IMO, INTELSAT, INTERPOL, IPU, IRC, ITC,

ITU, IWC—International Wheat Council, NAM, UN, UNESCO, UPU, WFTU, WHO, WIPO, WMO, WSG, WTO

Economy

GNP: \$150 billion (FY82/83 at current prices), \$210 per capita; real growth 1.8% est. in FY82/83

Agriculture: main crops—rice, other cereals, pulses, oilseed, cotton, jute, sugarcane, to-bacco, tea, coffee

Fishing: catch 2.526 million metric tons (1983); exports \$337 million (1982)

Major industries: textiles, food processing, steel, machinery, transportation equipment, cement, jute manufactures

Crude steel: 10.0 million metric tons of ingots (1983)

Electric power: 40,000,000 kW capacity (1984); 144 billion kWh produced (1984), 194 kWh per capita

Exports: \$9.4 billion (f.o.b., FY83/84); engineering goods, textiles and clothing, tea

Imports: \$15.0 billion (c.i.f., FY83/84); machinery and transport equipment, petroleum, edible oils, fertilizers

Major trade partners: US, UK, USSR, Japan

Budget: (FY83/84) central government revenue and capital receipts, \$35.8 billion; disbursements, \$37.8 billion

Monetary conversion rate: 12.092 rupees=US\$1 (October 1984)

Fiscal year: 1 April-31 March

Communications

Railroads: 61,950 km total (1981); 31,750 km 1.676-meter broad gauge, 25,550 km 1.000-meter gauge, 4,650 km narrow gauge (0.762-meter and 0.610-meter); 12,617 km double track; 5,345 km electrified

Highways: 1,633,400 km total (1979); 515,300 km mainly secondary and about 1,118,000 km gravel, crushed stone, or earth

Inland waterways: 16,000 km; 2,575 km navigable by river steamers

Pipelines: crude oil, 3,497 km; refined products, 1,828 km; natural gas, 260 km

Ports: 9 major, 79 minor

Civil air: 93 major transport aircraft

Airfields: 345 total, 296 usable; 186 with permanent-surface runways; 2 with runways over 3,659 m, 54 with runways 2,440-3,659 m, 96 with runways 1,220-2,439 m

Telecommunications: fair domestic telephone service where available, good internal microwave links; telegraph facilities widespread; AM broadcast adequate; international radio communications adequate; 2.6 million telephones (0.4 per 100 popl.); about 174 AM stations at 80 locations, 17 TV stations; domestic satellite system for communications and TV; submarine cable extends to Sri Lanka

Defense Forces

Branches: Army, Navy, Air Force, Coast Guard, Paramilitary Forces

Military manpower: males 15-49, 198,429,000; 121,075,000 fit for military service; about 8,858,000 reach military age (17) annually

Military budget: for fiscal year ending 31 March 1985; est. budget \$7.3 billion; 17.5% of central government budget

Indonesia



Land

2,027,087 km²; about the size of Alaska and California combined; 64% forest; 24% inland water, waste, urban, and other; 12% small holding and estate; 8.6% cultivated

Land boundaries: 2,736 km

Water

Limits of territorial waters (claimed): under an archipelago theory, claims I2 nm, measured seaward from straight baselines connecting the outermost islands (economic, including fishing, 200 nm)

Coastline: 54,716 km

People

Population: 173,103,000, including East Timor and West Irian (July 1985), average annual growth rate 2.1%

Nationality: noun—Indonesian(s); adjective—Indonesian

Ethnic divisions: majority of Malay stock comprising 45% Javanese, I4% Sundanese, 7.5% Madurese, 7.5% coastal Malays, 26% other

Religion: 88% Muslim, 6% Protestant, 3% Roman Catholic, 2% Hindu, 1% other

Language: Indonesian (modified form of Malay; official); English and Dutch leading foreign languages; local dialects, the most widely spoken of which is Javanese

Literacy: 64%

Labor force: 61 million (1982); 66% agriculture, 23% trade and commerce, 10% services

Organized labor: est. 5% of labor force

Government

Official name: Republic of Indonesia

Type: republic

Capital: Jakarta

Political subdivisions: 27 first-level administrative subdivisions or provinces, which are further subdivided into 282 second-level areas

Legal system: based on Roman-Dutch law, substantially modified by indigenous concepts and by new criminal procedures code; constitution of 1945 is legal basis of government; legal education at University of Indonesia, Jakarta; has not accepted compulsory ICJ jurisdiction

National holiday: Independence Day, 17 August

Branches: executive headed by President who is chief of state and head of Cabinet; Cabinet selected by President; unicameral legislature (DPR or House of Representatives) of 460 members (96 appointed, 364 elected); second body (MPR or People's Consultative Assembly) of 920 members includes the legislature and 460 other members (chosen by several processes, but not directly elected); MPR elects President and Vice President and theoretically determines national policy; judicial, Supreme Court is highest court

Government leader: Gen. (Ret.) SOEHARTO, President (since March 1968)

Suffrage: universal over age 17 and married persons regardless of age

Political parties and leaders: Golkar (quasiofficial "party" based on functional groups), Lt. Gen. Sudharmono; Indonesia Democracy Party (federation of former Nationalist and Christian Parties), Sunawar Sukowati; United Development Party (federation of former Islamic parties), John Naro

Voting strength: (1982 election) Golkar 64.1%, Unity Development 28%, Indonesia Democracy 7.9%

Communists: Communist Party (PKI) was officially banned in March 1966; current strength est. at I,000-3,000, with less than 10% engaged in organized activity; pre-October 1965 hardcore membership has been estimated at I.5 million

Member of: ADB, ANRPC, ASEAN, Association of Tin Producing Countries, CIPEC, ESCAP, FAO, G-77, GATT, IAEA, IBA, IBRD, ICAO, ICO, IDA, IDB—Islamic Development Bank, IFAD, IFC, IHO, ILO, IMF, IMO, INTELSAT, INTERPOL, IPU, IRC, ISO, ITC, ITU, NAM, OIC, OPEC, UN, UNESCO, UPU, WFTU, WHO, WIPO, WMO, WTO

Economy

GNP: \$90.0 billion (1984), about \$530 per capita; real average annual growth, 6.0% (1979-83); real annual growth rate 4.5% (1984)

Agriculture: subsistence food production, and smallholder and plantation production for export; main crops—rice, cassava, rubber, copra, other tropical products; food shortages—rice, wheat

Fishing: catch 2.0 million metric tons (1982); exports \$180 million (1983), imports \$8 million (1977)

Major industries: petroleum, textiles, mining, cement, chemical fertilizer production, timber

Electric power: 9,100,000 kW capacity (1984); 24.3 billion kWh produced (1984), 144 kWh per capita

Exports: \$19.8 billion (f.o.b., FY83/84); petroleum and liquefied natural gas (\$14.5 billion; 0.9 million b/d), timber, rubber, coffee, tin, palm oil, tea, copper

Indonesia (continued)

Imports: \$16.3 billion (FY83/84); rice, wheat, textiles, chemicals, iron and steel products, machinery, transport equipment, consumer durables

Major trade partners: (1983) exports—46% Japan, 20% US, 15% Singapore; imports— 23% Japan, 21% Singapore, 15% US, 4% FRG

Budget: (1983-84) expenditures, \$18.3 billion; receipts, \$14.4 billion domestic, \$3.9 billion foreign

Monetary conversion rate: 1,063 rupiahs=US\$1 (30 November 1984)

Fiscal year: 1 April-31 March

Communications

Railroads: 6,964 km total; 6,389 km 1.067-meter gauge, 497 km 0.750-meter gauge, 78 km 0.600-meter gauge; 211 km double track; 101 km electrified; government owned

Highways: 93,063 km total; 26,583 km paved, 41,521 km gravel or crushed stone, 24,959 km improved or unimproved earth

Inland waterways: 21,579 km; Sumatra 5,471 km, Java and Madura 820 km, Borneo 10,460 km, Celebes 241 km, and Irian Jaya 4,587 km

Pipelines: crude oil, 2,450 km; refined products, 456 km; natural gas, 450 km

Ports: 15 ocean ports

Civil air: approximately 150 major transport aircraft

Airfields: 393 total, 373 usable; 96 with permanent-surface runways; 2 with runways over 3,659 m, 11 with runways 2,440-3,659 m, 69 with runways 1,220-2,439 m

Telecommunications: interisland microwave system and HF police net; domestic service fair, international service good; radiobroadcast coverage good; 392,563 telephones (0.2 per 100 popl.); 251 AM, 1 FM, 14 TV

Iran

stations; 1 international ground satellite station (1 Indian Ocean antenna and 1 Pacific Ocean antenna), and a domestic satellite communications system

Defense Forces

Branches: Army, Navy, Air Force, National

Military manpower: males 15-49, 43,881,000; 25,964,000 fit for military service; about 1,915,000 reach military age (18) annually

Military budget: for fiscal year ending 31 March 1985, \$2.1 billion; about 10.2% of central government budget



Land

1,648,000 km²; smaller than Alaska and Washington combined; 51% desert, waste, or urban; 30% arable (16% cultivable with adequate irrigation; 11.5% cultivated; 14% agricultural); 11% forest; 8% migratory grazing and other

Land boundaries: 5,318 km (including areas belonging to Iran and now occupied by Iraq during continuing border war)

Water

Limits of territorial waters (claimed): 12 nm (fishing 200 nm)

Coastline: 3,180 km, including islands, with 676 km

People

Population: 45,191,000 (July 1985, average annual growth rate 3.1%; figures do not take into account the impact of the Iran-Iraq war

Nationality: noun—Iranian(s); adjective—Iranian

Ethnic divisions: 63% ethnic Persian, 18% Turkic, 13% other Iranian, 3% Kurdish, 3% Arab and other Semitic, 1% other

Religion: 93% Shiʻa Muslim; 5% Sunni Muslim; 2% Zoroastrian, Jewish, Christian, and Baha'i

Language: Farsi, Turki, Kurdish, Arabic, English, French

Literacy: 48%

Labor force: 12.0 million, est. (1979); 33% agriculture, 21% manufacturing; shortage of skilled labor; unemployment may be as high as 35%

Government

Official name: Islamic Republic of Iran

Type: theocratic republic

Capital: Tehran

Political subdivisions: 23 provinces, subdivided into districts, subdistricts, counties, and villages

Legal system: the new constitution codifies Islamic principles of government

National holiday: Shi'a Islam religious holidays observed nationwide

Branches: Ayatollah ol-Ozma Ruhollah Khomeini, the leader of the revolution, provides general guidance for the government, which is divided into executive, unicameral legislature (Islamic Consultative Assembly), and judicial branches

Government leaders: Ayatollah ol-Ozma Ruhollah KHOMEINI, "Guardian Jurisprudent" (since February 1979); Ali KHAMENEI (cleric), President (since October 1981); Mir Hosein MUSAVI-KHAMENEI, Prime Minister (since October 1981); Ali Akbar HASHEMIRAF SANJANI (cleric), Speaker of Islamic Consultative Assembly (since July 1980)

Suffrage: universal over age 15

Elections: elections to select a president held in November 1981; those to select an Assembly of Experts to name Khomeini's successor held in December 1982; parliamentary elections held in 1984; next presidential election to be held during the summer of 1985; next parliamentary elections to be held in 1988

Political parties and leaders: Islamic Republic Party (IRP), Ali Khamenei

Voting strength: reliable figures not available; supporters of the Islamic Republic dominate the parliament

Communists: 1,000 to 2,000 est. hardcore; 15,000 to 20,000 est. sympathizers; crackdown in 1983 crippled the party; trials of captured leaders began in late 1983 and remain incomplete

Other political or pressure groups: People's Strugglers (Mujahedin), People's Fedayeen, and Kurdish Democratic Party are armed political groups that have been harshly but not completely repressed by the government; other ethnic minorities, local leaders, and Islamic Committees enforce their political views through armed militia

Member of: Colombo Plan, FAO, G-77, IAEA, IBRD, ICAC, ICAO, IDA, IFAD, IFC, IHO, ILO, IMF, IMO, INTELSAT, INTERPOL, IPU, IRC, ITU, NAM, OIC, OPEC, Regional Cooperation for Development, UN, UNESCO, UPU, WFTU, WHO, WMO, WSG, WTO; continued participation in some of these organizations doubtful under the new Islamic constitution

Economy

GDP: \$118 billion (1984 est.)

Agriculture: wheat, barley, rice, sugar beets, cotton, dates, raisins, tea, tobacco, sheep, goats

Major industries: crude oil production (2.3 million b/d in 1984) and refining, textiles, cement and other building materials, food processing (particularly sugar refining and vegetable oil production), metal fabricating (steel and copper)

Electric power: 11,212,100 kW capacity (1984); 35.363 billion kWh produced (1984), 807 kWh per capita

Exports: \$15.5 billion (est., 1984); 98% petroleum; also carpets, fruits, nuts

Imports: \$18.5 billion (est., 1984); machinery, military supplies, foodstuffs, pharmaceuticals, technical services Major trade partners: exports—Japan, Italy, Netherlands, Spain, France, FRG; imports— FRG, Japan, UK, Italy

Budget: (FY84) proposed expenditures of \$42 billion; projected deficit of \$3 billion—actual deficit likely to be higher

Monetary conversion rate: 92.9 rials=US\$I (October 1984)

Fiscal year: 21 March-20 March

Communications

Railroads: 4,601 km total; 4,509 km 1.435meter standard gauge

Highways: 85,000 km total; 36,000 km gravel and crushed stone, 15,000 km improved earth, 19,000 bituminous and bituminoustreated surfaces, 15,000 unimproved earth

Inland waterways: 904 km, excluding the Caspian Sea, 104 km on the Shatt al Arab (closed since September 1980 because of Iran-Iraq conflict)

Pipelines: crude oil, 5,900 km; refined products, 3,900 km; natural gas, 3,282 km

Ports: 4 major (Bandar Abbas, Bandar Azadi, Bandar Khomeini, and Büshehr), 6 minor (Khorramshahr destroyed)

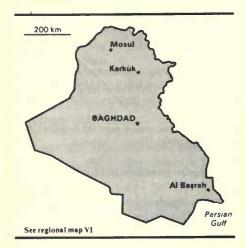
Civil air: 44 major transport aircraft

Airfields: 158 total, 128 usable; 75 with permanent-surface runways; 14 with runways over 3,659 m, 16 with runways 2,440-3,659 m, 62 with runways 1,220-2,439 m

Defense Forces

Branches: Islamic Ground Forces, Navy, Air Force, and Revolutionary Guard (includes Basij militia)

Military manpower: males 15-49, 10,462,000; 6,428,000 fit for military service; about 448,000 reach military age (21) annually



Land

434,924 km²; larger than California; 68% desert, waste, or urban; 18% cultivated; 10% seasonal and other grazing; 4% forest and wood

Land boundaries: 3,668 km (including areas belonging to Iraq and now occupied by Iran during continuing border war)

Water

Limits of territorial waters (claimed): 12 nm

Coastline: 58 km

People

Population: 15,507,000 (July 1985), average annual growth rate 3.3%; figures do not take into account the impact of the Iran-Iraq war

Nationality: noun—Iraqi(s); adjective— Iraqi

Ethnic divisions: 75% Arab, 15-20% Kurdish, 10% Turkic, Assyrian, and other

Religion: 90% Muslim (55% Sh'ia, 40% Sunni), 10% Christian or other

Language: Arabic (official), Kurdish (official in Kurdish regions); Assyrian, Armenian

Literacy: about 50%

Labor force: 3.1 million (1977); 30% agriculture, 27% industry, 21% government, 22% other; severe labor shortage due to war; expatriate labor force est. at 900,000

Organized labor: 11% of labor force

Government

Official name: Republic of Iraq

Type: republic; National Front government consisting of Ba'th Party (BPI), weak nationalist parties, and proadministration Kurds

Capital: Baghdad

Political subdivisions: 18 provinces under centrally appointed officials

Legal system: based on Islamic law in special religious courts, civil law system elsewhere; provisional constitution adopted in 1968; judicial review was suspended; legal education at University of Baghdad; has not accepted compulsory ICJ jurisdiction

National holidays: anniversaries of the 1958 and 1968 revolutions are celebrated 14 July and 17 July; various religious holidays

Branches: Ba'th Party of Iraq has been in power since 1968 coup; unicameral legislature (National Assembly)

Government leaders: Saddam HUSAYN, President (since July 1979); Izzat IBRAHIM, Deputy Chairman of the Revolutionary Command Council (since July 1979)

Suffrage: universal adult

Elections: elections—National Assembly elections held October 1984; Legislative Council for the Autonomous Region held September 1980

Communists: est. 2,000 hardcore members

Political or pressure groups: political parties and activity severely restricted; possibly some opposition to regime from disaffected members of the regime, army officers, and religious and ethnic dissidents

Member of: Arab League, FAO, G-77, IAEA, IBRD, ICAO, IDA, IDB—Islamic Development Bank, IFAD, IFC, ILO, IMF, IMO, INTELSAT, INTERPOL, ITU, NAM,

OAPEC, OIC, OPEC, UN, UNESCO, UPU, WFTU, WHO, WIPO, WMO, WSG, WTO

Economy

GNP: \$27 billion (1984 est.)

Agriculture: dates, wheat, barley, rice, live-stock

Major industry: crude petroleum I billion b/d (1984 est.); petroleum revenues, \$10.2 billion (1984 est.)

Electric power: 4,759,000 kW capacity (1984); 14.590 billion kWh produced (1984), 972 kWh per capita

Exports: \$10.3 billion (f.o.b., 1984 est.); from nonoil receipts, \$300 million est.

Imports: \$13.7 billion (f.o.b., 1984 est.); 14% from Communist countries (1980)

Major trade partners: exports—France, Italy, Brazil, Japan, Turkey, UK, USSR, other Communist countries; imports—FRG, Japan, France, US, UK, USSR, other Communist countries (1980)

Budget: public revenues, \$17 billion; current expenditures, \$8.9 billion; development expenditures, \$11.1 billion (1979 est.)

Monetary conversion rate: .3109 Iraqi dinar=US\$1 (October 1984)

Fiscal year: calendar year

Communications

Railroads: 1,700 km total; 1,123 km 1.435meter standard gauge, 577 km 1.000-meter gauge; 16 km 1.000-gauge double track

Highways: 20,791 km total; 6,490 km paved, 4,654 km improved earth, 9,656 km unimproved earth

Inland waterways: 1,015 km; Shatt al-Arab navigable by maritime traffic for about 104 km (closed since September 1980 because of Iran-Iraq war); Tigris and Euphrates navigable by shallow-draft steamers (of little importance); Shatt al-Basrah canal probably navigable by shallow draft vessels

Ireland

Ports: 3 major (Basra, Umm Qasr, Al-Faw), none in operation due to war

Pipelines: crude oil, 3,821 km; 725 km refined products; 1,360 km natural gas

Civil air: 16 major transport aircraft

Airfields: 103 total, 94 usable; 50 with permanent-surface runways; 5 with runways over 3,659 m, 50 with runways 2,440-3,659 m, 11 with runways 1,220-2,439 m

Telecommunications: good network consists of coaxial cables, radio-relay links, and radiocommunication stations; about 500,000 telephones (3.9 per 100 popl.); 9 AM, no FM, 81 TV stations; 1 Atlantic Ocean, 1 Indian Ocean, and 1 Intersputnik satellite station; coaxial cable and radio-relay to Kuwait, Jordan, Syria, and Turkey

Defense Forces

Branches: Army, Navy, Air Force

Military manpower: males 15-49, 3,545,000; 2,038,000 fit for military service; about 171,000 reach military age (18) annually

Military budget: estimated for fiscal year ending 31 December 1983, \$14.0 billion



Land

70,282 km²; larger than West Virginia; 51% meadow and pasture, 27% waste or urban, 17% arable, 3% forest, 2% inland water

Land boundaries: 360 km

Water

Limits of territorial waters (claimed): 3 nm (fishing 200 nm)

Coastline: 1,448 km

People

Population: 3,590,000 (July 1985), average annual growth rate 1.0%

Nationality: noun—Irishman(men), Irish (collective pl.); adjective—Irish

Ethnic divisions: Celtic, with English minority

Religion: 94% Roman Catholic, 4% Anglican, 2% other

Language: Irish (Gaelic) and English (official); English is generally spoken

Literacy: 99%

Labor force: about 1,173,000 (1981); 19.6% manufacturing; 17.8% agriculture, forestry, fishing; 16.2% commerce; 8.3% construction; 5.8% government; 5.5% transportation; 26.8% other; 10.9% unemployment (average 1981)

Organized labor: 36% of labor force

Government

Official name: Ireland, Eire (Gaelic)

Type: republic

Capital: Dublin

Political subdivisions: 26 counties

Legal system: based on English common law, substantially modified by indigenous concepts; constitution adopted 1937; judicial review of legislative acts in Supreme Court; has not accepted compulsory ICJ jurisdiction

National holiday: St. Patrick's Day, 17 March

Branches: elected President; bicameral parliament (Seanad, Dail) reflecting proportional and vocational representation; judiciary appointed by President on advice of government

Government leaders: Dr. Patrick J. HILLERY, President (since 1976); Dr. Garret FITZGERALD, Prime Minister (since 1982); Richard SPRING, Deputy Prime Minister (since 1982)

Suffrage: universal over age 18

Elections: Dail (lower house) elected every five years—last election November 1982; President elected for seven-year term—last election October 1983

Political parties and leaders: Fianna Fail, Charles Haughey; Labor Party, Richard Spring; Fine Gael, Garret FitzGerald; Communist Party of Ireland, Michael O'Riordan; Workers' Party, Tomas MacGiolla; Sinn Fein, Gerry Adams

Voting strength: (1982 election) Dail— Fianna Fail, 75 seats; Fine Gael, 70 seats; Labor Party, 16 seats; independents, 3 seats; Workers' Party, 2 seats

Communists: under 500

Member of: Council of Europe, EC, EMS, ESRO (observer), FAO, GATT, IAEA, IBRD,

Ireland (continued)

ICAO; ICES, IDA, IEA, IFAD, IFC, ILO, IMF, IMO, INTELSAT, INTERPOL, IPU, ISO, ITC, ITU, IWC—International Wheat Council, OECD, UN, UNESCO, UPU, WHO, WIPO, WMO, WSG

Economy

GNP: \$15 billion (1983), \$4,263 per capita; 64.2% consumption, 24.8% investment, 21.9% government, 0.6% inventories; —11.5% net foreign demand; 0.6% real GNP (1983)

Agriculture: 70% of agricultural area used for permanent hay and pasture; main products—livestock and dairy products, turnips, barley, potatoes, sugar beets, wheat; 85% self-sufficient; food shortages—grains, fruits, vegetables

Fishing: catch 197,000 metric tons (1983); exports of fish and fish products \$97 million (1982), imports of fish and fish products \$36 million (1982)

Major industries: food products, brewing, textiles and clothing, chemicals and pharmaceuticals, machinery and transportation equipment

Crude steel: 66,000 metric tons produced in 1978

Electric power: 3,335,000 kW capacity (1984); 11.422 billion kWh produced (1984), 3,210 kWh per capita

Exports: foodstuffs (primarily dairy products), \$8.76 billion (f.o.b., February 1982); computers, live animals, machinery, chemicals, clothing

Imports: \$9.163 billion (c.i.f., 1983); machinery, petroleum and petroleum products, chemicals, semifinished goods, cereals

Major trade partners: imports—67.2% EC (45.3% UK, 8.0% FRG, 4.7% France), 14.7% US, I.6% Communist (1983); exports—68.6% EC (36.9% UK, 9.9% FRG, 8.3% France), 8.1% US, I.3% Communist (1983)

Budget: (1984 est.) expenditures, \$7.19 billion; revenues, \$6.08 billion; deficit, \$1.11 billion

Monetary conversion rate: 0.9818 Irish pound=US\$1 (October 1984)

Fiscal year: calendar year

Communications

Railroads: 2,190 km 1.600-meter gauge, government owned; 485 km double track

Highways: 92,294 km total; 87,422 km surfaced, 4,872 km gravel or crushed stone

Inland waterways: limited for commercial traffic

Pipelines: natural gas, 225 km

Ports: 2 major, 6 secondary, 38 minor

Civil air: 23 major transport aircraft

Airfields: 40 total, 36 usable; 13 with permanent-surface runways; 1 with runways 2,440-3,659 m, 3 with runways 1,220-2,439 m

Telecommunications: small, modern system using cable and radio-relay circuits; 779,000 telephones (22.2 per 100 popl.); 24 AM, 14 FM, 74 TV stations; 2 coaxial submarine cables; planned satellite station

Defense Forces

Branches: Army, Naval Service, Army Air Corps

Military manpower: males 15-49, 844,000; 691,000 fit for military service; about 27,000 reach military age (17) annually

Major ground units: 4 infantry brigades and 2 independent battalions

Supply: UK and France are the principal suppliers of army materiel; UK provides 105-mm light guns and Scorpion light tanks, and France provides MILAN antitank missiles and Panhard reconnaissance vehicles; Sweden also provides weapon systems, including RBS-70 surface-to-air missiles, recoilless rifles, and armored personnel carriers

Military budget: for fiscal year ending 31 December 1984, \$250 million; about 2.5% of the central government budget

Israel (West Bank and Gaza Strip listed at end of table)



NOTE: The Arab territories occupied by Israel since the 1967 war are not included in the data below; as stated in the 1978 Camp David Accords and reaffirmed by the President's I September 1982 peace initiative, the final status of the West Bank and Gaza Strip, their relationship with their neighbors, and a peace treaty between Israel and Jordan are to be negotiated among the concerned parties; Camp David further specifies that these negotiations will resolve the location of the respective boundaries; pending the completion of this process, it is US policy that the final status of the West Bank and Gaza Strip has yet to be determined (see West Bank and Gaza Strip "Factsheet"); on 25 April 1982 Israel relinquished control of the Sinai to Egypt; statistics for the Israeli-occupied Golan Heights are included in the Syria "Factsheet."

Land

20,720 km²; the size of Massachusetts; 40% pasture and meadow; 29% unsurveyed (mostly desert); 20% cultivated; 4% forest; 4% desert, waste, or urban; 3% inland water

Land boundaries: 1,036 km (before 1967 war)

Water

Limits of territorial waters (claimed): 6 nm

Coastline: 273 km (before 1967 war)

People

Population: 4,085,000, excluding West Bank, Gaza Strip, and East Jerusalem (July 1985), average annual growth rate 1.6%

Nationality: noun—lsraeli(s); adjective—lsraeli

Ethnic divisions: 85% Jewish, 15% non-Jewish (mostly Arab)

Religion: 85% Judaism, 11% Islam, 4% Christian and other

Language: Hebrew official; Arabic used officially for Arab minority; English most commonly used foreign language

Literacy: 88% Jews, 70% Arabs

Labor force: est. 1,400,000 (1984); 29.5% public services; 22.8% industry, mining, and manufacturing; 12.8% commerce; 9.5% finance and business; 6.8% transport, storage, and communications; 6.5% construction and public works; 5.5% agriculture, forestry, and fishing; 5.8% personal and other services; 1.0% electricity and water (1983); unemployment about 6% (1984 est.)

Organized labor: 90% of labor force

Government

Official name: State of Israel

Type: republic

Capital: Jerusalem; not recognized by US, which maintains Embassy in Tel Aviv

Political subdivisions: six administrative districts

Legal system: mixture of English common law and, in personal area, Jewish, Christian, and Muslim legal systems; commercial matters regulated substantially by codes adopted since 1948; no formal constitution; some of the functions of a constitution are filled by the Declaration of Establishment (1948), the basic laws of the Knesset (legislature)—relating to the Knesset, Israeli lands, the president, the government—and the Israel citizenship

law; no judicial review of legislative acts; legal education at Hebrew University of Jerusalem; accepts compulsory ICJ jurisdiction, with reservations

National holidays: Israel declared independence on 14 May 1948; because the Jewish calendar is lunar, however, the holiday varies from year to year; all major Jewish religious holidays are also observed as national holidays

Branches: president has largely ceremonial functions, except for the authority to decide which political leader should try to form a ruling coalition following an election or the fall of a previous government; executive power vested in Cabinet; unicameral parliament (Knesset) of 120 members elected under a system of proportional representation; legislation provides fundamental laws in absence of a written constitution; two distinct court systems (secular and religious)

Government leaders: Shimon PERES, Prime Minister (since September 1984); Chaim HERZOG, President (since May 1983)

Suffrage: universal over age 18

Elections: held every four years unless required by dissolution of Knesset; last election held in July 1984; next scheduled for November 1988

Political parties and leaders: Israel currently has a national unity government comprised of 8 parties that hold 97 of the Knesset's 120 seats; members of the unity government— Labor Alignment, Prime Minister Shimon Peres; Likud Bloc, Vice Prime Minister and Foreign Minister Yitzhak Shamir (in 1986 Shamir and Peres will trade government positions); Shinui Party, Minister of Communications Amnon Rubenstein: National Religious Party, Minister of Religious Affairs Yosef Burg; SHAS, Minister of Interior Yitzhak Peretz; opposition parties-Tehiya-Tzomet, Yuval Ne'eman; MAPAM, Eliezer Grant; Citizens' Rights Movement, Shulamit Aloni; RAKAH (Communist party), Meir Wilner; Progressive List for Peace, Muhammad Mi'ari

Voting strength: Labor Alignment, 40 seats; Likud, 41 seats; MAPAM, 6 seats; Tehiya-Tzomet, 5 seats; Citizens' Rights Movement, 4 seats; RAKAH, 4 seats; SHAS, 4 seats; National Religious Party, 4 seats; Shinui Party, 3 seats; Morasha, 2 seats; Agudat Yisrael, 2 seats; Progressive List for Peace, 2 seats; Ometz, 1 seat; Kakh, 1 seat; TAMI, 1 seat

Communists: RAKAH (predominantly Arab but with Jews in its leadership) has some 1,500 members

Other political or pressure groups: Black Panthers, a loosely organized youth group seeking more benefits for oriental Jews; Gush Emunim, Jewish rightwing nationalists pushing for freedom for Jews to settle anywhere on the West Bank; Peace Now critical of government's West Bank and Lebanon policies

Member of: FAO, GATT, IAEA, IBRD, ICAC, ICAO, IDA, IDB—Inter-American Development Bank, IFAD, IFC, ILO, IMF, IMO, IOOC, INTELSAT, INTERPOL, IPU, ITU, IWC—International Wheat Council, OAS (observer), UN, UNESCO, UPU, WHO, WIPO, WMO, WSG, WTO

Economy

GNP: \$24.5 billion (1984, in 1984 prices), \$6,093 per capita; 1984 growth of real GNP 0.0%

Agriculture: main products—citrus and other fruits, vegetables, beef and dairy products, poultry products

Major industries: food processing, diamond cutting and polishing, textiles and clothing, chemicals, metal products, transport equipment, electrical equipment, miscellaneous machinery, potash mining, high-technology electronics

Electric power: 3,585,000 kW capacity (1984); 15.305 billion kWh produced (1984), 3,810 kWh per capita

Exports: \$5.5 billion (f.o.b., 1983); major items—polished diamonds, citrus and other fruits, textiles and clothing, processed foods, fertilizer and chemical products, electronics; tourism is important foreign exchange earner

Israel (continued)

Imports: \$8.8 billion (f.o.b., 1983); major items—military equipment, rough diamonds, oil, chemicals, machinery, iron and steel, cereals, textiles, vehicles, ships, and aircraft

Major trade partners: exports—US, UK, FRG, France, Belgium, Luxembourg, Italy; imports—US, FRG, UK, Switzerland, Italy, Belgium, Luxembourg

Budget: public revenue \$10.4 billion, expenditure \$15.2 billion (1981)

Monetary conversion rate: the Israeli pound was allowed to float on 31 October 1977; the shekel became the unit of account on 1 October 1980 (1 shekel=10 Israeli pounds); 56.21 shekels=US\$1 (average conversion rate for 1983)

Fiscal year: 1 April-31 March

Communications

Railroads: 647 km 1.435-meter single track standard gauge; diesel operated

Highways: 4,459 km; majority is bituminous surfaced

Inland waterways: none

Pipelines: crude oil, 708 km; refined products, 290 km; natural gas, 89 km

Ports: 3 major (Haifa, Ashdod, Elat), 5 minor

Civil air: 25 major transport aircraft

Airfields: 66 total, 56 usable; 26 with permanent-surface runways; 6 with runways 2,440-3,659 m, 11 with runways 1,220-2,439 m

Telecommunications: most highly developed in the Middle East though not the largest; good system of coaxial cable and radio relay; 1,302,000 telephones (32.1 per 100 popl.); 11 AM, 24 FM, 54 TV stations; 2 submarine cables; 2 Atlantic Ocean satellite stations; 1 Indian Ocean satellite station

Italy

Defense Forces

Branches: Israel Defense Forces; historically there have been no separate Israeli military services; ground, air, and naval components are part of Israel Defense Forces

Military manpower: eligible 15-49, 1,941,000; of 979,000 males 15-49, 616,000 fit for military service; of 962,000 females 15-49, 603,000 fit for military service; 37,000 males and 35,000 females reach military age (18) annually; both sexes liable for military service

Military budget: for fiscal year ending 31 March 1984, \$3.7 billion; 32% of central government budget



Land

301,223 km²; slightly larger than Arizona; 50% cultivated, 21% forest, 17% meadow and pasture, 9% waste or urban; 3% unused but potentially productive

Land boundaries: 1,702 km

Water

Limits of territorial waters (claimed): 12 nm

Coastline: 4,996 km

People

Population: 57,149,000 (July 1985), average annual growth rate 0.3%

Nationality: noun—Italian(s); adjective— Italian

Ethnic divisions: primarily Italian but population includes small clusters of German-, French-, and Slovene-Italians in the north and of Albanian-Italians in the south

Religion: almost 100% nominally Roman Catholic

Language: Italian; parts of Trentino-Alto Adige region (for example, Bolzano) are predominantly German speaking; significant French-speaking minority in Valle d'Aosta region; Slovene-speaking minority in the Trieste-Gorizia area

Literacy: 93%

Labor force: 23,272,000 (October 1984); 29.9% industry, 10.6% agriculture, 49.3% services (October 1984); 10.2% unemployment (October 1984)

Organized labor: 50-55% (est.) of labor force

Government

Official name: Italian Republic

Type: republic

Capital: Rome

Political subdivisions: constitution provides for establishment of 20 regions; five with special statute (Sicilia, Sardegna, Trentino-Alto Adige, Friuli-Venezia Giulia, and Valle d'Aosta) have been functioning for some time, and the remaining 15 regions with regular statute were instituted on 1 April 1972; 95 provinces, 8,081 communes

Legal system: based on civil law system, with ecclesiastical law influence; constitution came into effect 1 January 1948; judicial review under certain conditions in Constitutional Court; has not accepted compulsory ICJ jurisdiction

National holiday: Anniversary of the Republic, 2 June

Branches: executive—President empowered to dissolve Parliament and call national election; he is also Commander of the Armed Forces and presides over the Supreme Defense Council; otherwise, authority to govern invested in Council of Ministers; bicameral legislature—popularly elected Parliament (315-member Senate, 630-member Chamber of Deputies); independent judicial establishment

Government leaders: Sandro PERTINI, President (since July 1978); Bettino CRAXI, Premier (since August 1983)

Suffrage: universal over age 18 (except in senatorial elections, where minimum age of voter is 25)

Elections: national election for Parliament held every five years (most recent, June 1983); provincial and municipal elections held every five years with some out of phase; regional elections every five years (held June 1980)

Political parties and leaders: Christian Democratic Party (DC), Ciriaco DeMita (political secretary); Communist party (PCI),
Alessandro Natta (secretary general); Socialist Party (PSI), Bettino Craxi (party secretary); Social Democratic Party (PSDI),
Pietro Longo (party secretary); Liberal Party (PLI), Valerio Zanone (secretary general);
Italian Social Movement (MSI), Giorgio
Almirante (national secretary); Republican
Party (PRI), Giovanni Spadolini (political secretary)

Voting strength: (1983 election) 32.5% DC, 30.5% PCI, 11.3% PSI, 6.6% MSI, 5.2% PRI, 4.0% PSDI, 3.0% PLI

Communists: 1,673,751 members (1983)

Other political or pressure groups: the Vatican; three major trade union confederations (CGIL—Communist dominated, CISL—Christian Democratic, and UIL—Social Democratic, Socialist, and Republican); Italian manufacturers association (Confindustria); organized farm groups

Member of: ADB, ASSIMER, CCC, Council of Europe, DAC, EC, ECOWAS, EIB, ELDO, EMS, ESRO, FAO, GATT, IAEA, IBRD, ICAC, ICAO, ICO, IDA, IDB—Inter-American Development Bank, IFAD, 1EA, IFC, IHO, ILO, International Lead and Zinc Study Group, IMF, IMO, INTELSAT, INTERPOL, IOOC, IPU, IRC, ITC, ITU, NATO, OAS (observer), OECD, UN, UNESCO, UPU, WEU, WHO, WIPO, WMO, WSG

Economy

GDP: \$352.8 billion (1983), \$6,208 per capita; 63.9% private consumption, 18.0% gross fixed investment, 20.0% government, net foreign balance -1.4%; 1982 growth rate -1.2% (1970 constant prices)

Agriculture: important producer of fruits and vegetables; main crops—cereals, potatoes, olives; 95% self-sufficient; food shortages—fats, meat, fish, and eggs

Fishing: catch 406,828 metric tons (1982); exports \$86 million (1983), imports \$697 million (1983)

Major industries: machinery and transportation equipment, iron and steel, chemicals, food processing, textiles

Shortages: coal, fuels, minerals

Crude steel: 24 million metric tons produced (1983), 422 kg per capita

Electric power: 50,561,000 kW capacity (1984); 186.332 billion kWh produced (1984), 3,269 kWh per capita

Exports: \$72.8 billion (f.o.b., 1983); principal items—machinery and transport equipment, textiles, foodstuffs, chemicals, footwear

Imports: \$80.3 billion (c.i.f., 1983); principal items—machinery and transport equipment, foodstuffs, ferrous and nonferrous metals, wool, cotton, petroleum

Major trade partners: (1981) 45% EC (17% FRG, 15% France, 6% UK, 3% Netherlands), 14% OPEC (4% Saudi Arabia), 8% US, 3% USSR, 1% Eastern Europe

Aid: donor—bilateral economic aid committed ODA and OOF, \$8.2 billion (1970-82)

Monetary conversion rate: 1,944.0 lire=US\$1 (3 January 1985)

Fiscal year: calendar year

Communications

Railroads: 20,085 km total; 16,140 km 1.435-meter government-owned standard gauge, 8,585 km electrified; 3,945 km privately owned—2,100 km 1.435-meter standard gauge, 1,155 km electrified, and 1,845 km 0.950-meter narrow gauge, 380 km electrified

Ivory Coast

Highways: 294,410 km total; autos—trade 5,900 km, state highways 45,170 km, provincial highways 101,680 km, communal highways 141,660 km; 260,500 km concrete, bituminous, or stone block, 26,900 km gravel and crushed stone, 7,010 km earth

Inland waterways: 1,600 km for various types of commercial traffic

Pipelines: crude oil, 1,703 km; refined products, 2,148 km; natural gas, 16,660 km

Ports: 9 major, 11 secondary, 40 minor

Civil air: 132 major transport aircraft

Airfields: 147 total, 140 usable; 85 with permanent-surface runways; 2 with runways over 3,659 m, 34 with runways 2,440-3,659 m, 39 with runways 1,220-2,439 m

Telecommunications: well engineered, well constructed, and efficiently operated; 21.68 million telephones (38.2 per 100 popl.); 135 AM, 1,837 FM, 1,407 TV stations; 20 submarine cables; 2 communication satellite ground stations with a total of 5 antennas

Defense Forces

Branches: Army, Navy, Air Force

Military manpower: males 15-49, 14,187,000; 11,960,000 fit for military service; 461,000 reach military age (18) annually

Military budget: for fiscal year ending 31 December 1984, \$9.5 billion; about 5.3% of central government budget



Land

322,463 km²; slightly larger than New Mexico; 52% grazing, fallow, and waste; 40% forest and wood; 8% cultivated; 322 km of lagoons and connecting canals extend eastwest along eastern part of the coast

Land boundaries: 3,227 km

Water

Limits of territorial waters (claimed): 12 nm (economic, including fishing, 200 nm)

Coastline: 515 km

People

Population: 10,056,000 (July 1985), average annual growth rate 4.0%

Nationality: noun—Ivorian(s); adjective—Ivorian

Ethnic divisions: 7 major indigenous ethnic groups; no single tribe more than 20% of population; most important are Agni, Baoule, Krou, Senoufou, Mandingo; approximately 2 million foreign Africans, mostly Burkinabe; about 70,000 to 75,000 non-Africans (40,000 French and 25,000 to 30,000 Lebanese)

Religion: 63% indigenous, 25% Muslim, 12% Christian

Language: French (official), over 60 native dialects; Dioula most widely spoken

Literacy: 24%

Labor force: over 85% of population engaged in agriculture, forestry, livestock raising; about 11% of labor force are wage earners, nearly half in agriculture, remainder in government, industry, commerce, and professions

Organized labor: 20% of wage labor force

Government

Official name: Republic of the Ivory Coast

Type: republic; one-party presidential regime established 1960

Capital: Abidjan (capital city changed to Yamoussoukro in March 1983 but not recognized by US)

Political subdivisions: 25 departments subdivided into 127 subprefectures

Legal system: based on French civil law system and customary law; constitution adopted 1960; judicial review in the Constitutional Chamber of the Supreme Court; legal education at Abidjan School of Law; has not accepted compulsory ICJ jurisdiction

National holiday: 7 December

Branches: President has sweeping powers, unicameral legislature (140-member National Assembly), separate judiciary

Government leader: Félix HOUPHOUET-BOIGNY, President (since 1960)

Suffrage: universal over age 21

Elections: legislative and municipal elections were held in November 1980; Houphouët-Boigny reelected in October 1980 to his fifth consecutive five-year term; next round of national elections scheduled for October 1985

Political parties and leaders: Democratic Party of the Ivory Coast (PDCI), only party; Houphouët-Boigny firmly controls party

Communists: no Communist party; possibly some sympathizers

Jamaica

Member of: AfDB, CEAO, EAMA, ECA, ECOWAS, EIB (associate), Entente, FAO, G-77, GATT, IAEA, IBRD, ICAO, ICO, IDA, IFAD, IFC, ILO, IMF, IMO, INTELSAT, INTERPOL, IPU, ITU, Niger River Commission, NAM, OAU, OCAM, UN, UNESCO, UPU, WHO, WIPO, WMO, WTO

Economy

GDP: \$7.6 billion (1982), \$871 per capita; real average annual growth rate, 1.8% (1982)

Agriculture: commercial—coffee, cocoa, wood, bananas, pineapples, palm oil; food crops—corn, millet, yams, rice; other commodities—cotton, rubber, tobacco, fish

Fishing: catch 92,469 metric tons (1982); exports \$44.7 million (1979), imports \$71.9 million (1979)

Major industries: food and lumber processing, oil refinery, automobile assembly plant, textiles, soap, flour mill, matches, three small shipyards, fertilizer plant, and battery factory

Electric power: 974,000 kW capacity (1984); 2.133 billion kWh produced (1984), 220 kWh per capita

Exports: \$2.45 billion (f.o.b., 1982 est.); cocoa (30%), coffee (20%), tropical woods (11%), cotton, bananas, pineapples, palm oil, cotton

Imports: \$1.85 billion (f.o.b., 1982 est.); manufactured goods and semifinished products (50%), consumer goods (40%), raw materials and fuels (10%)

Aid: economic commitments—Western (non-US) ODA and OOF (1970-82), \$2.7 billion; US authorizations, including Ex-Im (FY70-82), \$340 million

Major trade partners: (1979) France and other EC countries about 65%, US 10%, Communist countries about 3%

Budget: (1982), revenues, \$2.1 billion; current expenditures, \$1.9 billion; capital expenditures and net lending, \$0.8 billion

Monetary conversion rate: 397.45 Communauté Financière Africaine (CFA) francs=US\$1 (October 1983)

Fiscal year: calendar year

Communications

Railroads: 657 km of the 1,175 km Abidjan to Ouagadougou, Burkina Faso, line, all single track 1.000-meter gauge; only diesel locomotives in use

Highways: 46,600 km total; 3,600 km bituminous and bituminous-treated surface; 32,000 km gravel, crushed stone, laterite, and improved earth; 11,000 km unimproved

Inland waterways: 740 km navigable rivers and numerous coastal lagoons

Ports: 2 major (Abidjan, San Pedro), 2 minor

Civil air: 25 major transport aircraft, including multinationally owned Air Afrique flect

Airfields: 49 total, 45 usable; 3 with permanent-surface runways; 3 with runways 2,440-3,659 m; 13 with runways 1,220-2,439 m

Teleconmunications: system above African average; consists of open-wire lines and radio-relay links; 87,700 telephones (1.3 per 100 popl.); 3 AM, 17 FM, 11 TV stations; 2 Atlantic Ocean satellite stations; 2 coaxial submarine cables

Defense Forces

Branches: Army, Navy, Air Force, paramilitary Gendarmerie

Military manpower: males 15-49, 2,424,000; 1,245,000 fit for military service; 94,000 males reach military age (18) annually

Caribbean Sea

Ocho Rios

Montego Bay

Part Antonio

Mandeville

KINGSTON

Caribbean Sea

Land

10,991 km²; slightly smaller than Connecticut; 23% meadow and pasture; 21% arable; 19% forest; 37% waste, urban, or other

Water

Limits of territorial waters (claimed): 12 nm

Coastline: 1,022 km

People

Population: 2,428,000 (July 1985), average annual growth rate 1.6%

Nationality: noun—Jamaican(s); adjective—Jamaican

Ethnic divisions: 76.3% African, 15.1% Afro-European, 3.4% East Indian and Afro-East Indian, 3.2% white, 1.2% Chinese and Afro-Chinese, 0.9% other

Religion: predominantly Protestant (including Anglican and Baptist), some Roman Catholic, some spiritualist cults

Language: English, Creole

Literacy: 76%

Labor force: 703,000 (1980); 36.4% agriculture, 32.7% services, 16% government, 14.9% industry and commerce; shortage of technical and managerial personnel; significant unemployment

Organized labor: about 33% of labor force (1980)

Jamaica (continued)

Government Official name: Jamaica

Type: independent state within Commonwealth, recognizing Elizabeth II as head of state

Capital: Kingston

Political subdivisions: 12 parishes and the Kingston-St. Andrew corporate area

Legal system: based on English common law; has not accepted compulsory ICJ jurisdiction

National holiday: Independence Day, first Monday in August

Branches: Cabinet headed by Prime Minister; bicameral legislature—21-member
Senate (13 nominated by the Prime Minister, eight by opposition leader, if any; currently no official opposition because of People's National Party boycott of December 1983 election; eight non-Jamaica Labor Party members appointed to current Senate by Prime Minister Seaga), 60-member elected House of Representatives; judiciary follows British tradition under a Chief Justice

Government leaders: Edward Philip George SEAGA, Prime Minister (since November 1980); Sir Florizel A. GLASSPOLE, Governor General (since 1973)

Suffrage: universal adult at age 18

Elections: at discretion of Governor General upon advice of Prime Minister but within five years; last held 15 December 1983

Political parties and leaders: Jamaica Labor Party (JLP), Edward Seaga; People's National Party (PNP), Michael Manley; Workers' Party of Jamaica (WPJ), Trevor Munroe; Communist Party of Jamaica

Voting strength: in the 1983 general elections 54 seats were uncontested; in 6 contested seats the JLP won overwhelmingly against several fringe parties; the PNP and WPJ boycotted the election; in 1980 general elections approx. 58.8% JLP (51 seats in House), 41.2% PNP (9 seats)

Communists: Workers' Party of Jamaica (Marxist-Leninist)

Other political or pressure groups: New World Group (Caribbean regionalists, nationalists, and leftist intellectual fraternity); Rastafarians (Negro religious/racial cultists, pan-Africanists); New Creation International Peacemakers Tabernacle (leftist group); Workers Liberation League (a Marxist coalition of students/labor)

Member of: CARICOM, Commonwealth, FAO, G-77, GATT, IADB, 1AEA, IBA, IBRD, ICAO, ICO, IDB—Inter-American Development Bank, IFAD, IFC, 1LO, 1MF, 1MO, INTERPOL, ISO, ITU, NAM, OAS, PAHO, SELA, UN, UNESCO, UPU, WFTU, WHO, WIPO, WMO, WTO

Economy

GNP: \$3.0 billion (1982), \$1,360 per capita; real growth rate 1984, -1.0% est.

Agriculture: main crops—sugarcane, citrus fruits, bananas, pimento, coconuts, coffee, cocoa, tobacco

Major industries: tourism, bauxite mining, textiles, food processing, light manufactures

Electric power: 1,030,000 kW capacity (1984); 1.8 billion kWh produced (1984), 754 kWh per capita

Exports: \$713 million (f.o.b., 1983); alumina, bauxite, sugar, bananas, citrus fruits and fruit products, rum, cocoa

Imports: \$1.5 billion (c.i.f., 1983); fuels, machinery, transportation and electrical equipment, food, fertilizer

Major trade partners: exports—US 45%, UK 19%, Canada 6%, Norway 5%; imports—US 32%, Venezuela 18%, Netherlands Antilles 12%, UK 10% (1979)

Budget: revenues, \$1.0 billion; expenditures, \$1.6 billion (1982)

Monetary conversion rate: 4.97 Jamaican dollars=US\$1 (January 1985)

Fiscal year: 1 April-31 March

Communications

Railroads: 370 km, all 1.435-meter standard gauge, single track

 $\it Highways: 18,200~km$ total; 12,600 km paved, 3,200 km gravel, 2,400 km improved earth

Pipelines: refined products, 10 km

Ports: 2 major (Kingston, Montego Bay), 10 minor

Civil air: 6 major transport aircraft

Airfields: 48 total, 34 usable; 15 with permanent-surface runways; 2 with runways 2,440-3,659 m, 5 with runways 1,220-2,439 m

Telecommunications: fully automatic domestic telephone network with 124,300 telephones (6.0 per 100 popl.); 2 Atlantic Ocean INTELSAT stations; 9 AM, 13 FM, 8 TV stations; 3 coaxial submarine cables

Defense Forces

Branches: Jamaica Defense Force (includes Coast Guard and Air Wing)

Military manpower: males 15-49, 579,000; 428,000 fit for military service; no conscription; 34,000 reach minimum volunteer age (18) annually

Personnel: 2,974 total

Major ground units: 2 active infantry battalions, 1 reserve battalion

Military budget: for fiscal year ending 31 March 1985, \$22.6 million; about 2.8% of central government budget



Land

372,313 km²; slightly smaller than California; 69% forest; 16% arable and cultivated, 12% urban and waste, 3% grass

Water

Limits of territorial waters (claimed): 12 nm except 3 nm in five international straits (fishing 200 nm)

Coastline: 13,685 km

People

Population: 120,691,000 (July 1985), average annual growth rate 0.6%

Nationality: noun—Japanese (sing., pl.); adjective—Japanese

Ethnic divisions: 99.4% Japanese, 0.6% other (mostly Korean)

Religion: most Japanese observe both Shinto and Buddhist rites; about 16% belong to other faiths, including 0.8% Christian

Language: Japanese

Literacy: 99%

Labor force: (1983) 58.9 million; 52% trade and services; 35% manufacturing, mining, and construction; 10% agriculture, forestry, and fishing; 3% government; 2.7% unemployed

Organized labor: about 30% of labor force

Government

Official name: Japan

Type: constitutional monarchy

Capital: Tokyo

Political subdivisions: 47 prefectures

Legal system: civil law system with English-American influence; constitution promulgated in 1946; judicial review of legislative acts in the Supreme Court; accepts compulsory ICJ jurisdiction, with reservations

National holiday: Birthday of the Emperor, 29 April

Branches: Emperor is merely symbol of state; executive power is vested in Cabinet dominated by the Prime Minister, chosen by the lower house of the bicameral, elective legislature—Diet (House of Councilors, House of Representatives); judiciary is independent

Government leaders: HIROHITO, Emperor (since December 1926); Yasuhiro NAKA-SONE, Prime Minister (since November 1982)

Suffrage: universal over age 20

Elections: general elections held every four years or upon dissolution of lower house, triennially for half of upper house

Political parties and leaders: Liberal Democratic Party (LDP), Y. Nakasone, president; Japan Socialist Party (JSP), M. Ishibashi, chairman; Democratic Socialist Party (DSP), R. Sasaki, chairman; Japan Communist Party (JCP), T. Fuwa, Presidium chairman; Clean Government Party (CGP), Y. Takeiri, chairman; New Liberal Club (NLC), Y. Kono; Social Democratic Federation (SDF), S. Eda

Voting strength: (1983 election) Lower House—45.8% LDP, 19.5% JSP, 10.1% CGP, 9.3% JCP, 7.3% DSP, 2.4% NLC, 0.7% SDF, 5% independents and minor parties; Upper House—35.3% LDP, 24.3% JSP, 10.5% JCP, 7.8% CGP, 5.7% DSP, 1.2% NLC, 0.0% SDF, 11.8% independents and minor parties Communists: approximately 470,000 registered Communist Party members

Member of: ADB, ASPAC, Colombo Plan, DAC, ESCAP, FAO, GATT, IAEA, IBRD, ICAC, ICAO, ICO, IDA, IDB—Inter-American Development Bank, IEA, IFAD, IFC, IHO, ILO, International Lead and Zinc Study Group, IMF, IMO, INTELSAT, INTERPOL, IPU, IRC, ISO, ITC, ITU, IWC—International Whaling Commission, IWC—International Wheat Council, OECD, UN, UNESCO, UPU, WFTU, WHO, WIPO, WMO, WSG

Economy

GNP: \$1,156 billion (1983, at 237.52 yen=US\$1); \$9,695 per capita (1983); 59% personal consumption, 28% investment, 10% government current expenditure, negligible stocks, and 2% foreign balance; real growth rate 3.0% (1983); average annual growth rate (1978-82), 4.2%

Agriculture: land intensively cultivated; rice, sugar, vegetables, fruits; 72% self-sufficient in food (1980); food shortages—meat, wheat, feed grains, edible oils and fats

Fishing: catch 10.8 million metric tons (1982)

Major industries: metallurgical and engineering industries, electrical and electronic industries, textiles, chemicals

Shortages: fossil fuels, most industrial raw materials

Crude steel: 97 million metric tons produced (1983)

Electric power: 168,700,000 kW capacity (1984); 609 billion kWh produced (1984), 5,075 kWh per capita

Exports: \$146.9 billion (f.o.b., 1983); 97% manufactures (including 25% machinery, 18% motor vehicles, 9% iron and steel)

Imports: \$126.4 billion (c.i.f., 1983); 47% fossil fuels, 22.4% manufactures, 12% foodstuffs, 8% machinery

Major trade partners: exports—29% US, 23% Southeast Asia, 16% Western Europe,

Japan (continued)

12% Middle East, 6% Communist countries, imports—27% Middle East, 22% Southeast Asia, 19% US, 8% Western Europe, 6% Communist countries

Aid: donor—bilateral economic commitments (ODA and OOF), \$31.5 billion (1970-83)

Budget: revenues, \$144 billion; expenditures, \$211 billion; deficit, \$67 billion (general account for fiscal year ending March 1985)

Monetary conversion rate: 251.40 yen=US\$1 (2 January 1985)

Fiscal year: 1 April-31 March

Communications

Railroads: 21,387 km total (1982); 1,835 km 1.435-meter standard gauge, 19,552 km predominantly 1.067-meter narrow gauge, 5,690 km double- and multitrack sections, 8,830 km 1.067-meter narrow gauge electrified, 1,804 km 1.435-meter standard gauge electrified

Highways: 1,113,388 km total (1980); 510,904 km paved, 602,484 km gravel, crushed stone, or unpaved; 2,579 km national expressways, 40,212 km national highways, 43,907 km principal local roads, 86,930 km prefectural roads, 939,760 km municipal roads

Inland waterways: approx. 1,770 km; seagoing craft ply all coastal "inland seas"

Pipelines: crude oil, 131 km; natural gas, 1,800 km; refined products, 275 km

Ports: 17 Japanese Port Association specifically designated major ports, 110 other major ports, over 2,000 minor ports

Civil air: 265 major transport aircraft

Airfields: 181 total, 161 usable; 124 with permanent-surface runways; 2 with runways over 3,659 m; 25 with runways 2,440-3,659 m, 50 with runways 1,220-2,439 m

Telecommunications: excellent domestic and international service; 58.0 million telephones (49.5 per 100 popl.); 318 AM stations, 58 FM stations plus 436 relay stations; about 7,800 TV stations (196 major—1 kw or greater), and 2 ground satellite stations; submarine cables to US (via Guam), Philippines, China, and USSR

Defense Forces

Branches: Japan Ground Self-Defense Force (army), Japan Maritime Self-Defense Force (navy), Japan Air Self-Defense Force (air force), Maritime Safety Agency (coast guard)

Military manpower: males 15-49, 31,516,000; 26,283,000 fit for military service; about 865,000 reach military age (18) annually

Personnel: Ground Self-Defense Force, 156,000; Maritime Self-Defense Force, 42,100 (including 11,900 air arm); Air Self-Defense Force, 43,400; Maritime Safety Agency, 11,200

Ships: 50 destroyers/frigates, 14 submarines, 50 mine warfare, 8 amphibious, 15 auxiliary and over 300 surface craft (an additional 520 patrol and service craft operate under the jurisdiction of the Marine Safety Agency)

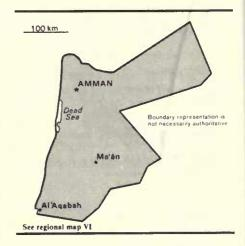
Atrcraft: 23 F-15, 130 F-4, and 90 F-104 fighter interceptors; 14 RF-4E reconnaissance aircraft; 65 F-1 fighter-support aircraft; 31 C-1, 10 YS-11 transport aircraft; 50 T-1, 70 T-2, 50 T-3, 60 T-33A trainers

Missiles: 6 operational NIKE-Hercules groups, 8 operational HAWK groups (NIKE in air force, HAWK in ground force)

Supply: defense industry potential is large, with capability of producing the most sophisticated equipment; manufactured equipment includes small arms artillery, armored vehicles, and other types of ground forces materiel, aircraft (jet and prop), naval vessels (submarines, guided missile and other destroyers, patrol craft, mine warfare ships, and other minor craft, including amphibious, auxiliaries, service craft, and small support ships), small amounts of all types of army materiel; several missile systems are produced under US license, and a vigorous domestic missile development program exists

Military budget: actual for fiscal year ending 31 March 1986, \$12.8 billion; 5.98% of total budget

Jordan (West Bank and Gaza Strip listed at end of table)



NOTE: the war between Israel and the Arab states in June 1967 ended with Israel in control of the West Bank; as stated in the 1978 Camp David Accords and reaffirmed by the President's 1 September 1982 peace initiative, the final status of the West Bank and Gaza Strip, their relationship with their neighbors, and a peace treaty between Israel and Jordan are to be negotiated among the concerned parties; Camp David further specifies that these negotiations will resolve the location of the respective boundaries; pending the completion of this process, it is US policy that the final status of the West Bank and Gaza Strip has yet to be determined (see West Bank and Gaza Strip "Factsheet").

Land

97,740 km²; slightly larger than Indiana; 88% desert, waste, or urban; 11% agricultural; 1% forest

Land boundaries: 1,770 km (1967)

Water

Limits of territorial waters (claimed): 3 nm

Coastline: 26 km

People

Population: 2,794,000, excluding West Bank and East Jerusalem (July 1985), average annual growth rate 3.8% Nationality: noun—Jordanian(s); adjective—Jordanian

Ethnic divisions: 98% Arab, 1% Circassian, 1% Armenian

Religion: 90-92% Sunni Muslim, 8-10% Christian

Language: Arabic official; English widely understood among upper and middle classes

Literacy: about 70%

Labor force: 463,000

Organized labor: about 10% of labor force

Government

Official name: Hashemite Kingdom of Jordan

Type: constitutional monarchy

Capital: Amman

Political subdivisions: five governorates under centrally appointed officials

Legal system: based on Islamic law and French codes; constitution adopted 1952; judicial review of legislative acts in a specially provided High Tribunal; has not accepted compulsory ICJ jurisdiction

National holiday: Independence Day, 25 May

Branches: King holds balance of power; Prime Minister exercises executive authority in name of King; Cabinet appointed by King and responsible to parliament; bicameral parliament with House of Representatives last chosen by national elections in April 1967, dissolved by King in February 1976, and reconvened in January 1984; Senate last appointed by King in January 1984; secular court system based on differing legal systems of the former Transjordan and Palestine; law Western in concept and structure; Sharia (religious) courts for Muslims, and religious community council courts for non-Muslim communities; desert police carry out quasijudicial functions in desert areas

Government leader: HUSSEIN I, King (since August 1952)

Suffrage: all citizens over age 20

Political parties and leaders: political party activity illegal since I957

Communists: party actively repressed, membership estimated at less than 500

Member of: Arab League, FAO, G-77, IAEA, IBRD, ICAO, IDA, IDB—Islamic Development Bank, IFAD, IFC, ILO, IMF, IMO, INTELSAT, INTERPOL, IPU, ITU, NAM, OIC, UN, UNESCO, UPU, WFTU, WHO, WIPO, WMO, WTO

Economy

GNP: \$5.1 billion (1983), \$1,971 per capita; real growth rate (1983), 3.7%

Agriculture: main crops—vegetables, fruits, olive oil, wheat; not self-sufficient in many foodstuffs

Major industries: phosphate mining, petroleum refining, cement production, light manufacturing

Electric power: 659,000 kW capacity (1984); 2.078 billion kWh produced (1984), 772 kWh per capita

Exports: \$580 million (f.o.b., 1983); fruits and vegetables, phosphate rock; Communist share 13% of total (1983)

Imports: \$3,036 million (c.i.f., 1983); petroleum products, textiles, capital goods, motor vehicles, foodstuffs; Communist share 7% of total (1983)

Aid: economic commitments—US, including Ex-Im (1970-83), \$1.2 billion; Western (non-US) countries, ODA and OOF (1970-82), \$744 million; military—US (FY70-83), \$1.1 billion

Budget: (1983) total revenue, \$1,977 million; current expenditures, \$1,237 million; capital expenditures, \$740 million

Monetary conversion rate: .363 Jordanian dinar=US\$1 (1983 average)

Fiscal year: calendar year

Communications

Railroads: 817 km 1.050-meter gauge, single track

Highways: 6,332 total; 4,837 paved, 1,495 gravel and crushed stone

Pipelines: crude oil, 209 km

Ports: I major (Agaba)

Civil air: 25 major transport aircraft

Airfields: 25 total, 21 usable; 16 with permanent-surface runways; 2 with runways over 3,659 m, 13 with runways 2,440-3,659 m, 3 with runways 1,220-2,439 m

Telecommunications: adequate system of radio-relay, cable, and radio; 81,300 telephones (3 per 100 popl.); 3 AM, 2 FM, 24 TV stations; I Atlantic Ocean satellite station, I Indian Ocean satellite station; I Arab satellite station under construction; coaxial cable and radio-relay to Iraq, Saudi Arabia, and Syria; radio-relay to Lebanon inactive

Defense Forces

Branches: Jordan Arab Army, Royal Jordanian Air Force, Royal Jordanian Coast Guard

Military manpower: males 15-49, 630,000; 445,000 fit for military service; 40,000 reach military age (18) annually



Land

582,646 km²; slightly smaller than Texas; 66% mainly grassland adequate for grazing; 21% forest and wood; 20% arable, 13% suitable for agriculture

Land boundaries: 3,368 km

Water

Limits of territorial waters (claimed): 12 nm (economic, including fishing, 200 nm)

Coastline: 536 km

People

Population: 20,194,000 (July 1985), average annual growth rate 4.2%

Nationality: noun—Kenyan(s); adjective— Kenyan

Ethnic divisions: 21% Kikuyu, 14% Luhya, 13% Luo, 11% Kalenjin, 11% Kamba, 6% Kisii, 5% Meru, 1% Asian, European, and Arab

Religion: 38% Protestant, 28% Catholic, 26% indigenous beliefs, 6% Muslim

Language: English and Swahili (official); numerous indigenous languages

Literacy: 47%

Labor force: 5.4 million; about 1.1 million wage earners; 47% public sector, 18% industry and commerce, 17% agriculture, 13% services

Organized labor: about 390,000

Government

Official name: Republic of Kenya

Type: republic within Commonwealth

Capital: Nairobi

Political subdivisions: 7 provinces plus Nairobi area

Legal system: based on English common law, tribal law, and Islamic law; constitution enacted 1963; judicial review in Supreme Court; legal education at Kenya School of Law in Nairobi; accepts compulsory ICJ jurisdiction, with reservations; constitutional amendment in 1982 made Kenya a de jure one-party state

National holiday: Jamhuri Day, 12 December

Branches: President and Cabinet responsible to unicameral legislature (National Assembly) of 170 seats, 158 directly elected by constituencies and 12 appointed by the President; High Court, with Chief Justice and at least 11 justices, has unlimited original jurisdiction to hear and determine any civil or criminal proceeding; provision for systems of courts of appeal

Government leader: Daniel T. arap MOI, President (since 1978)

Suffrage: universal over age 21

Elections: Assembly at least every five years; present National Assembly and President elected September 1983

Political party and leader: Kenya Africa National Union (KANU), Kenya's sole legal political party; Daniel arap Moi, president

Voting strength: KANU holds all seats in the National Assembly

Communists: may be a few Communists and sympathizers

Other political or pressure groups: labor unions

Member of: AfDB, Commonwealth, FAO, G-77, GATT, IAEA, IBRD, ICAO, ICO, IDA, IFAD, IFC, ILO, IMF, IMO, INTELSAT, INTERPOL, IRC, ISO, ITU, IWC—International Wheat Council, NAM, OAU, UN, UNDP, UNESCO, UPU, WHO, WIPO, WMO, WTO

Economy

GDP: \$5.5 billion (1983), \$295 per capita; real growth rate, 2.1% (1983 est.)

Agriculture: main cash crops—coffee, sisal, tea, pyrethrum, cotton, livestock; food crops—corn, wheat, sugarcane, rice, cassava; largely self-sufficient in food

Major industries: small-scale consumer goods (plastic, furniture, batteries, textiles, soap, cigarettes, flour), agricultural processing, oil refining, cement, tourism

Electric power: 550,000 kW capacity (1984); 1.686 billion kWh produced (1984), 87 kWh per capita

Exports: \$921.9 million (f.o.b., 1983); reexporting of petroleum products, coffee, tea, sisal, livestock products, pyrethrum, soda ash, wattle-bark tanning extract

Imports: \$1,234.3 million (f.o.b., 1983); machinery, transport equipment, crude oil, paper and paper products, iron and steel products, and textiles

Major trade partners: EC, Japan, Iran, US, Zambia, Uganda

Budget: (1982/83) revenues, \$1.2 billion; grants, \$24 million, current expenditures, \$1.3 billion; net lending, —\$8 million

External public debt: \$2.9 billion (1982 est.) debt service payment 23% of exports

Monetary conversion rate: 14.964 Kenya shillings=US \$1 (30 September 1984)

Fiscal year: 1 July-30 June

Kiribati (formerly Gilbert Islands)

Communications

Railroads: 2,040 km 1.000-meter gauge

Highways: 55,400 km total; 6,800 km paved, 4,150 km gravel, remainder improved earth

Inland waterways: part of Lake Victoria system is within boundaries of Kenya

Pipelines: refined products, 483 km

Ports: 1 major (Mombasa)

Civil air: 9 major transport aircraft

Airfields: 216 total, 196 usable; 14 with permanent-surface runways; 2 with runways over 3,659 m, 4 with runways 2,440-3,659 m, 47 with runways 1,220-2,439 m

Telecommunications: in top group of African systems; consists of radio-relay links, open-wire lines, and radiocommunication stations; 216,700 telephones (1.3 per 100 popl.); 11 AM, 4 FM, 4 TV stations; Atlantic and Indian Ocean satellite service from 1 station

Defense Forces

Branches: Kenya Army, Kenya Navy, 82 Air Force; paramilitary General Service Unit

Military manpower: males 15-49, 4,016,000; 2,472,000 fit for military service; no conscription

North Pacific Ocean

TARAWA Christmas

Gilbert Islands Phoenix Islands

Squth Pacific Ocean

Land

See regional map X

About 690 km²; slightly smaller than New York City

Water

Limits of territorial waters: 3 nm (fishing 200 nm)

Coastline: about 1,143 km

People

Population: 62,000 (July 1985), average annual growth rate 1.6%

Nationality: noun—Kiribatian(s); adjective—Kiribati

Ethnic divisions: Micronesian

Religion: Roman Catholic, Protestant

Language: English (official), Gilbertese

Literacy: 90%

Labor force: 15,921 (1973); general unemployment rate 4.9%

Government

Official name: Republic of Kiribati

Type: republic

Capital: Tarawa

Branches: unicameral legislature (35-member House of Assembly); nationally elected President

Government leader: leremia T. TABAI, President (since July 1979)

Political parties and leaders: Gilbertese National Party, Christian Democratic Party

Member of: ADB, Commonwealth, GATT (de facto), ICAO

Economy

GDP: \$20.4 million (1983 est.), \$340 per capita

Agriculture: limited; copra, subsistence crops of vegetables, supplemented by domestic fishing

Industry: formerly phosphate production; supply exhausted by mid-1981

Electric power: 2,700 kW capacity (1984); 8 million kWh produced (1984), 126 kWh per capita

Exports: phosphate, formerly 80% of exports, exhausted in 1981; copra accounted for 80% (A\$1.45 million) in 1982

Imports: \$15 million (1979); foodstuffs, fuel, transportation equipment

Aid: Western (non-US) commitments ODA and OOF (1970-82), \$168 million; Australia (1980-83), \$8.1 million committed

Budget: \$15.2 million (1979)

Monetary conversion rate: 1.0392 Australian\$=US\$1 (23 February 1983)

Communications Railroads: none

Highways: 483 km of motorable roads

Inland waterways: small network of canals, totaling 5 km, in Northern Line Islands

Ports: 3 minor

Kiribati (continued)

Korea, North

Civil air: 2 Trislanders; however, no major transport aircraft

Airfields: 19 total; 16 usable; 4 with permanent-surface runways, 4 with runways 1,220-2,439 m

Telecommunications: 1 AM broadcast station; 1,400 telephones (2.33 per 100 popl.)



Land

121,129 km²; slightly smaller than Mississippi; 74% forest, scrub, and brush; 17% arable and cultivated; remainder waste and urban

Land boundaries: 1.675 km

Water

Limits of territorial waters (claimed): 12 nm (economic, including fishing, 200 nm; military 50 nm)

Coastline: 2,495 km

People

Population: 20,082,000 (July 1985), average annual growth rate 2.3%

Nationality: noun—Korean(s); adjective— Korean

Ethnic divisions: racially homogeneous

Religion: Buddhism and Confucianism; religious activities now almost nonexistent

Language: Korean

Literacy: 95% est.

Labor force: 6.1 million (1980); 48% agricultural, 52% nonagricultural; shortage of skilled and unskilled labor

Government

Official name: Democratic People's Republic of Korea Type: Communist state; one-man rule

Capital: P'yongyang

Political subdivisions: nine provinces, four special cities (P'yongyang, Kaesong, Chongjin, and Nampo)

Legal system: based on German civil law system with Japanese influences and Communist legal theory; constitution adopted 1948 and revised 1972; no judicial review of legislative acts; has not accepted compulsory ICJ jurisdiction

National holiday: 9 September

Branches: Supreme People's Assembly theoretically supervises legislative and judicial function; State Administration Council (cabinet) oversees ministerial operations

Government leaders: KIM Il-song, President (since December 1972); KANG Song-san, Premier (since January 1984)

Suffrage: universal at age 17

Elections: election to SPA every four years, but this constitutional provision not necessarily followed—last election February 1982

Political party and leaders: Korean Workers' Party (KWP); Kim Il-song, General Secretary, and his son, Kim Chong-il, Secretary

Communists: KWP claims membership of about 2 million, or about 11% of population

Member of: FAO, G-77, IAEA, ICAO, IPU, ITU, NAM, UNCTAD, UNESCO, UPU, WFTU, WHO, WIPO, WMO; official observer status at UN; does not hold UN membership

Economy

GNP: \$19.6 billion (1984), \$998 per capita

Agriculture: main crops—corn, rice, vegetables; food shortages—meat, cooking oils; production of foodstuffs adequate for domestic needs

Korea, South

Major industries: machine building, electric power, chemicals, mining, metallurgy, textiles, food processing

Shortages: complex machinery and quipment, coking coal, coal, petroleum, electric power, transport

Crude steel: 4.3 million metric tons produced (1983), 224 kg per capita

Electric power: 6,500,000 kW capacity (1984); 35.5 billion kWh produced (1984), 1,810 kWh per capita

Coal: 50 million tons (1984)

Exports: \$1.40 billion (1983); minerals, metallurgical products, agricultural products, manufactures

Imports: \$1.50 billion (1983); petroleum, machinery and equipment, coking coal, grain

Major trade partners: total trade turnover \$2.9 billion (1983); 54% with Communist countries, 46% with non-Communist countries

Aid: economic and military aid from the USSR and China

Monetary conversion rate: 2 wons=US\$1 (December 1984)

Fiscal year: calendar year

Communications

Railroads: 4,535 km total operating in 1980; 3,870 km 1.435-meter standard gauge, 665 km 0.762-meter narrow gauge, 159 km double track; about 2,940 km electrified; government owned

Highways: about 20,280 km (1980); 98.5% gravel, crushed stone, or earth surface; 1.5% concrete or bituminous

Inland waterways: 2,253 km; mostly navigable by small craft only

Pipelines: crude oil, 37 km

Ports: 6 major, 26 minor

Defense Forces

Branches: North Korean People's Army (consists of the army, navy, and air force)

Military manpower: males 15-49, 4,641,000; 2,843,000 fit for military service; 225,000 reach military age (18) annually

Personnel: army 700,000 (reserves 230,000), navy 33,500 (reserves 40,000), air force 51,000, security forces 38,000, civilian militia 1,760,000

Major ground units: 9 corps headquarters, 2 armored divisions, 3 motorized infantry divisions, 35 infantry divisions, 5 armored brigades, 4 infantry brigades, 100,000 special forces, 2 tank regiments, 5 infantry regiments, 250 artillery battalions, 80 multiple rocket battalions, 5 FROG battalions, 5 rivercrossing regiments

Ships: 21 submarines, 4 frigates, 18 missile boats, 32 large patrol craft, 333 fast attack craft, 30 coastal patrol boats, 99 landing craft

Aircraft: 70 11-28 bombers, 20 SU-7 fighter/ground attack, 290 MIG-15/-17, 700 MIG-19, 160 MIG-21, 250 transports, 60 helicopters, 190 jet trainers, 4 SAM brigades with 250 SA-2 in 40 sites



Land

98,500 km²; slightly larger than Indiana; 66% forest, 23% arable (22% cultivated), 10% urban and other

Land boundaries: 241 km

Water

Limits of territorial waters: 12 nm and 3 nm in Korea Strait (12 nm fishing zone)

Coastline: 2,413 km

People

Population: 42,643,000 (July 1985), average annual growth rate 1.5%

Nationality: noun—Korean(s); adjective—Korean

Ethnic divisions: homogeneous; small Chinese minority (approx. 20,000)

Religion: strong Confucian tradition; pervasive folk religion (Shamanism); Buddhism (including estimated 20,000 members of Soka Gakkai); Chondokyo (religion of the heavenly way), eclectic religion with nationalist overtones founded in 19th century, claims about 1.5 million adherents

Language: Korean; English widely taught in high school

Literacy: over 90%

Korea, South (continued)

Labor force: 15.1 million (1983); 47% services and other; 30% agriculture, fishing, forestry; 21% mining and manufacturing; average unemployment 4.1% (1983)

Organized labor: about 10% of nonagricultural labor force

Government

Official name: Republic of Korea

Type: republic; power centralized in a strong executive

Capital: Seoul

Political subdivisions: nine provinces, four special cities; heads centrally appointed

Legal system: combines elements of continental European civil law systems, Anglo-American law, and Chinese classical thought; constitution approved 1980; has not accepted compulsory ICJ jurisdiction

National holiday: Independence Day, 15 August

Branches: unicameral legislature (National Assembly), judiciary

Government leaders: CHUN Doo Hwan, President (since August 1980); LHO Shinyong, Prime Minister (since February 1985)

Suffrage: universal over age 20

Elections: under new constitution of October 1980, President elected every seven years indirectly by a 5,000-man electoral college; last election February 1981; four-year National Assembly, elected in March 1981, consists of 276 representatives, 184 directly elected and 92 chosen through proportional representation

Political parties and leaders: major party is government's Democratic Justice Party (DJP), Chun Doo Hwan, president, and Roh Tae Woo, chairman; opposition parties are New Korea Democratic Party (NKDP), Lee Min-woo; Democratic Korea Party (DKP), no

president currently named; Korean National Party (KNP), Lee Man-sup, acting president; several smaller parties

Communists: Communist activity banned by government

Other political or pressure groups: Korean National Council of Churches; Federation of Korean Trade Unions; Korean Veterans' Association; large, potentially volatile student population concentrated in Seoul

Member of: ABD, AfDB, Asian-African Legal Consultative Committee, Asian Parliamentary Union, APACL—Asian People's Anti-Communist League, ASPAC, Colombo Plan, ESCAP, FAO, G-77, GATT, Geneva Conventions of 1949 for the protection of war victims, IAEA, IBRD, ICAC, ICAO, IDA, IFAD, IFC, IHO, IMF, IMO, INTELSAT, INTERPOL, IPU, IRC, ITU, IWC-International Whaling Commission, IWC-International Wheat Council, UNCTAD, UNDP, UNESCO, UNICEF, UNIDO, UN Special Fund, UPU, WACL-World Anti-Communist League, WHO, WIPO, WMO, WTO; official observer status at UN; does not hold UN membership

Economy

GNP: \$75.3 billion (1983, in 1983 prices), \$1,820 per capita; real growth 9.5% (1983); real growth 4.3% (1979-83 average)

Agriculture: 25% of the population lives on the land, but agriculture, forestry, and fishing constitute 16% of GNP; main crops—rice, barley; food shortages—wheat, dairy products, corn

Fishing: catch 2,793,023 metric tons (1983)

Major industries: textiles and clothing, food processing, chemicals, steel, electronics, ship building

Shortages: base metals, lumber, and certain food grains

Electric power: 13,970,000 kW capacity (1984); 53 billion kWh produced (1984), 1,261 kWh per capita

Exports: \$24.4 billion (f.o.b., 1983); textiles and clothing, electrical machinery, footwear, steel, ships, fish

Imports: \$26.2 billion (c.i.f., 1983); machinery, oil, steel, transport equipment, textiles, organic chemicals, grains

Major trade partners: exports—33% US, 14% Japan; imports—24% US, 24% Japan (1983)

Aid: economic—US (FY46-83), \$11.2 billion committed; Japan (1965-75), \$1.8 billion extended; military—US (FY46-83) \$8.1 billion committed; other Western aid, ODA and OOF (1980-81), \$707 million

Budget: expenditures, \$13.7 billion (1985)

Monetary conversion rate: 822 won=US\$1 (4 January 1985)

Fiscal year: calendar year

Communications

Railroads: 3,106.5 km operating in 1983; 3,059.4 km 1.435-meter standard gauge, 46.9 0.610-meter narrow gauge, 712.5 km double-track, 417.9 km electrified; government owned

Highways: 53,936 km total (1982); 13,476 km national highway, 49,460 km provincial and local roads

Inland waterways: 1,609 km; use restricted to small native craft

Freight carried: rail (1983) 51 million metric tons; highway 126 million metric tons; air (1983) 47,000 metric tons (domestic)

Pipelines: 294 km refined products

Ports: 11 major, 32 minor

Civil air: 93 major transport aircraft

Airfields: 129 total, 120 usable; 68 with permanent-surface runways; 23 with runways 2,440-3,659 m, 12 with runways 1,220-2,439 m

Kuwait

Telecommunications: adequate domestic and international services; 4.8 million telephones (121 per 100 popl.); 79 AM, 46 FM, 256 TV stations (57 of 1 kW or greater); I ground satellite station

Defense Forces

Branches: Army, Navy, Air Force, Naval Marine Force

Military manpower: males 15-49, 11,876,000; 8,008,000 fit for military service; 457,000 reach military age (18) annually

Personnel: army 540,000 (reserves 1,100,000), navy 29,000 (reserves 25,000), marines 20,000 (reserves 60,000), air force 33,600 (reserves 55,000)

Major ground units: 3 army headquarters, 6 corps headquarters, 20 infantry divisions, 3 airborne divisions, I mechanized infantry division, 2 special forces brigades, 2 AAA brigades, 2 SSM battalions with Honest Johns, 2 SAM brigades, I army aviation brigade

Ships: 11 ex-US destroyers, 8 frigates, 3 ex-US Auk corvettes, 11 FAC with SSM; 8 ex-US large patrol craft; 28 coastal patrol craft, 8 minesweeping vessels, 24 ex-US landing ships

Aircraft: 7 combat wings, 2 transport wings, 18 FGA squadrons (250 F-5A/B/E/F, 70 F-86F, 6 A-10), 4 AD squadrons (70 F-4D/E), 1 COIN squadron (13 OV-10, some A-37), 1 recce squadron (10 RF-5A), 2 ASW squadrons (20 S-2A, 10 helicopters), 1 SAR helicopter squadron (26 UH-H/UH-1B/H), 5 transport squadrons (34 aircraft), 192 trainers

Military budget: proposed for fiscal year ending 31 December 1985, \$4.6 billion; about 33.6% of central government budget; for fiscal year ending 31 December 1984, \$4.6 billion; about 33.6% of central government budget



Land

17,818 km² (excluding neutral zone but including islands); slightly smaller than New Jersey; nearly all desert, waste, or urban; insignificant forest; 1% cultivated

Land boundaries: 459 km

Water

Limits of territorial waters (claimed): 12 nm

Coastline: 499 km

People

Population: 1,870,000 (July 1985), average annual growth rate 6.2%

Nationality: noun—Kuwaiti(s); adjective—Kuwaiti

Ethnic divisions: 39% Kuwaiti, 39% other Arab, 9% South Asian, 4% Iranian, 9% other

Religion: 95% Muslim, 5% Christian, Hindu, Parsi, and other

Language: Arabic (official); English widely spoken

Literacy: about 71%

Labor force: 630,000 (1983 est.); 74% services, 11% industry, 11% construction; 70% of labor force is non-Kuwaiti

Organized labor: labor unions, first authorized in 1964, formed in oil industry and among government personnel

Government

Official name: State of Kuwait

Type: nominal constitutional monarchy

Capital: Kuwait

Political subdivisions: 3 governorates, 25 voting constituencies

Legal system: civil law system with Islamic law significant in personal matters; constitution took effect in 1963; popularly elected 50-man National Assembly (the 15 cabinet members can also vote) reinstated in March 1981 after being suspended in 1976; judicial review of legislative acts not yet determined; has not accepted compulsory ICJ jurisdiction

National holiday: National Day, 25 February

Branches: Council of Ministers; legislature— National Assembly

Government leader: Jabir al-Ahmad al-Jabir Al SABAH, Amir (since December 1977)

Suffrage: nativeborn and naturalized males age 21 or over; law requires 20 years residency after naturalization

Elections: National Assembly elected in February 1985

Political parties and leaders: political parties prohibited, some small clandestine groups are active

Communists: insignificant

Other political or pressure groups: large (300,000) Palestinian community

Member of: Arab League, FAO, G-77, GATT, GCC, IAEA, IBRD, ICAO, IDA, IDB—Islamic Development Bank, IFAD, IFC, ILO, IMF, IMO, INTELSAT, INTERPOL, IPU, ITU, NAM, OAPEC, OIC, OPEC, UN, UNESCO, UPU, WFTU, WHO, WMO, WTO

Economy

GDP: \$26.7 billion (1983), \$16,162 per capita GNP (1983)

Kuwait (continued)

Agriculture: virtually none, dependent on imports for food; approx. 75% of potable water must be distilled or imported

Major industries: crude petroleum production average for 1981, 980,000 b/d; effective refinery capacity approximately 0.5 million b/d; other major industries include petrochemicals, retail trade, and manufacturing; water desalinization capacity 387.6 million liters per day (1981)

Electric power: 3,987,300 kW capacity (1984); 15.718 billion kWh produced (1984), 8,940 kWh per capita

Exports: \$11.7 billion (f.o.b., 1983 est.), of which petroleum accounted for about 80%

Imports: \$10.3 billion (f.o.b., 1983 est.); major suppliers—Japan, US, FRG, UK

Budget: (1982/83) revenues, \$14.9 billion; expenditures, \$11.1 billion

Monetary conversion rate: .30 Kuwaiti dinar=US\$1 (October 1983)

Fiscal year: 1 July-30 June

Communications Railroads: none

Highways: 2,875 km total; 2,585 km bituminous; 290 km earth, sand, light gravel

Pipelines: crude oil, 877 km; refined products, 40 km; natural gas, 121 km

Ports: 3 major (Ash-Shuwaikh, Ash-Shuaybah, Mina al-Ahmadi), 4 minor

Civil air: 22 major transport aircraft

Airfields: 11 total, 5 usable; 4 with permanent-surface runways; 4 with runways 2,440-3,659 m

Telecommunications: excellent international and adequate domestic telecommunication facilities; 232,000 telephones (15.3 per 100 popl.); 2 AM, 2 FM, 3 TV stations; 1 Indian Ocean and 2 Atlantic Ocean satellite stations, 1 INMARSAT satellite station; coaxial cable and radio-relay to Iraq and Saudi Arabia

Defense Forces

Branches: Army, Navy, Air Force

Military manpower: males 15-49, about 463,000; about 281,000 fit for military service

Military budget: for fiscal year ending 30 June 1984, \$1.4 billion; 11.2% of central government budget



Land

236,804 km²; slightly larger than Utah; 60% forest; 8% agricultural; 32% urban, waste, or other; except in limited areas, soil is poor; most of forested area is not exploitable

Land boundaries: 5,053 km

People

Population: 3,805,000 (July 1985), average annual growth rate 2.2%

Nationality: noun—Lao (sing., Lao or Laotian); adjective—Lao or Laotian

Ethnic divisions: 48% Lao; 25% Phoutheung (Kha); 14% Tribal Tai; 13% Meo, Yao, and other

Religion: 50% Buddhist, 50% animist and other

Language: Lao (official), French, and English

Literacy: 28%

Labor force: about 1-1.5 million; 80-90% agriculture

Organized labor: only labor organization is subordinate to the Communist Party

Government

Official name: Lao People's Democratic Republic

Tupe: Communist state

Capital: Vientiane

Political subdivisions: 16 provinces subdivided into districts, cantons, and villages

Legal system: based on civil law system; has not accepted compulsory ICJ jurisdiction

National holiday: 2 December

Branches: President; 37-member Supreme People's Council; Cabinet; Cabinet is totally Communist but Council contains a few nominal neutralists and non-Communists; National Congress of People's Representatives established the current government structure in December 1975

Government leaders: SOUPHANOU-VONG, President (since December 1975); KAYSONE PHOMVIHAN, Chairman (since December 1975)

Suffrage: universal over age 18

Elections: elections for National Assembly, originally scheduled for 1 April 1976, have not yet been held

Political parties and leaders: Lao People's Revolutionary Party (Communist), Kaysone Phomvihan, party chairman; includes Lao Patriotic Front and Alliance Committee of Patriotic Neutralist Forces; other parties moribund

Other political or pressure groups: non-Communist political groups moribund; most leaders have fled the country

Member of: ADB, Colombo Plan, ESCAP, FAO, G-77, IBRD, ICAO, IDA, IFAD, ILO, IMF, INTERPOL, IPU, IRC, ITU, Mekong Committee, NAM, UN, UNCTAD, UNESCO, UPU, WFTU, WHO, WMO, WTO

Economy

GNP: \$525 million, \$144 per capita (1983 est.)

Agriculture: main crops—rice (overwhelmingly dominant), corn, vegetables, tobacco, coffee, cotton; formerly self-sufficient; food

shortages (due in part to distribution deficiencies) include rice

Major industries: tin mining, timber, green coffee, electric power

Shortages: capital equipment, petroleum, transportation system, trained personnel

Electric power: 175,000 kW capacity (1984); 900 million kWh produced (1984), 240 kWh per capita

Exports: \$52 million (f.o.b., 1983 est.); electric power, forest products, tin concentrates; coffee, undeclared exports of opium and tobacco

Imports: \$125 million (c.i.f., 1983 est.); rice and other foodstuffs, petroleum products, machinery, transportation equipment

Major trade partners: imports—Thailand, USSR, Japan, France, China, Vietnam; exports—Thailand, Malaysia

Aid: economic commitments—Western (non-US) countries ODA and OOF (1970-82), \$348 million; US (FY70-79), \$276 million; military—US assistance \$1.119 billion (1970-75)

Budget: (1979 est.) receipts, \$100 million; expenditures, \$191 million; deficit, \$91 million

Monetary conversion rate: official—10 kips=US\$1; commercial—35 kips=US\$1; inward remittances—108 kips=US\$1 (February 1984)

Fiscal year: 1 July-30 June

Communications

Highways: about 21,300 km total; 1,300 km bituminous or bituminous treated; 5,900 km gravel, crushed stone, or improved earth; 14,100 km unimproved earth and often impassable during rainy season mid-May to mid-September

Inland waterways: about 4,587 km, primarily Mekong and tributaries; 2,897 additional kilometers are sectionally navigable by craft drawing less than 0.5 m

Ports (river): 5 major, 4 minor

Airfields: 66 total, 51 usable; 10 with permanent-surface runways; 2 with runways 2,440-3,659 m, 12 with runways 1,220-2,439 m

Telecommunications: service to general public considered poor; radio network provides generally erratic service to government users; approx. 10 AM stations; 1 TV station; over 2,000 est. telephones; 1 ground satellite station

Defense Forces

Branches: Lao People's Army (LPA, which consists of an army with naval, aviation, and militia elements), Air Force, National Police Department

Military manpower: males 15-49, 908,000; 485,000 fit for military service; 44,000 reach military age (18) annually; no conscription age specified



Land

10,360 km²; smaller than Connecticut; 64% desert, waste, or urban; 27% agricultural; 9% forest; 400,000 hectares under cultivation

Land boundaries: 531 km

Water

Limits of territorial waters (claimed): 12 nm

Coastline: 225 km

People

Population: 2,619,000 (July 1985), average annual growth rate 0.7%

Nationality: noun—Lebanese (sing., pl.); adjective—Lebanese

Ethnic divisions: 93% Arab, 6% Armenian, 1% other

Religion: 57% Muslim (Sunni and Sh'ia) and Druze, 42% Christian (Maronite, Greek Orthodox and Catholic, Roman Catholic, Protestant), 1% other (official estimates); Muslims, in fact, constitute a majority

Language: Arabic (official); French is widely spoken; Armenian, English

Literacy: 75%

Labor force: 650,000 (1981); 75% industry, commerce, and services, 17% agriculture, 8% government; high unemployment

Organized labor: about 65,000

Government

NOTE: Between early 1975 and late 1976 Lebanon was torn by civil war between its Christians—then aided by Syrian troops and its Muslims and their Palestinian allies. The cease-fire established in October 1976 between the domestic political groups generally held for about six years, despite occasional fighting. Syrian troops constituted as the Arab Deterrent Force by the Arab League have remained in Lebanon. Syria's move toward supporting the Lebanese Muslims and the Palestinians and Israel's growing support for Lebanese Christians brought the two sides into rough equilibrium, but no progress was made toward national reconciliation or political reforms—the original cause of the war.

Continuing Israeli concern about the Palestinian presence in Lebanon led to the Israeli invasion of Lebanon in June 1982. Israeli forces occupied all of the southern portion of the country and mounted a summerlong seige of Beirut, which resulted in the evacuation of the PLO from Beirut in September under the supervision of a multinational force made up of US, French, and Italian troops.

Within days of the departure of the multinational force (MNF), Lebanon's newly elected president, Bashir Gemayel, was assassinated. In the wake of his death, Christian militia men massacred hundreds of Palestinian refugees in two Beirut camps. This prompted the return of the MNF to ease the security burden on Lebanon's weak army and security forces. In late March 1984 the last MNF units withdrew.

Lebanon continues to be occupied by Israel in the south and by Syria in the north and east. Israel and Lebanon signed a withdrawal agreement on 17 May 1983. The agreement was never implemented and was subsequently voided. A partial Israeli withdrawal and government attempts to extend its authority have led to renewed factional fighting. The following description is based on the present constitutional and customary practices of the Lebanese system.

Official name: Republic of Lebanon

Type: republic

Capital: Beirut

Political subdivisions: 5 provinces

Legal system: mixture of Ottoman law, canon law, and civil law system; constitution mandated in 1926; no judicial review of legislative acts; legal education at Lebanese University; has not accepted compulsory ICJ jurisdiction

National holiday: Independence Day, 22 November

Branches: power lies with President elected by unicameral legislature (National Assembly, formerly Chamber of Deputies); Cabinet appointed by President, approved by legislature; independent secular courts on French pattern; religious courts for matters of marriage, divorce, inheritance, etc.; by custom, President is a Maronite Christian, Prime Minister is a Sunni Muslim, and president of legislature is a Sh'ia Muslim; each of nine religious communities represented in legislature in proportion to national numerical strength

Government leader: Amine Pierre GEMAYEL, President (since September 1982); Rashid KARAMI, Prime Minister (since May 1984)

Suffrage: compulsory for all males over 21; authorized for women over 21 with elementary education

Elections: National Assembly held every four years or within three months of dissolution of Chamber; security conditions have prevented parliamentary elections since April 1972

Political parties and leaders: political party activity is organized along largely sectarian lines; numerous political groupings exist, consisting of individual political figures and followers motivated by religious, clan, and economic considerations; most parties have well-armed militias, which are still involved in occasional clashes

Lesotho

Communists: the Lebanese Communist Party was legalized in 1970; members and sympathizers estimated at 2,000-3,000

Member of: Arab League, FAO, G-77, IAEA, IBRD, ICAO, IDA, IDB—Islamic Development Bank, IFAD, IFC, ILO, IMF, IMO, INTELSAT, INTERPOL, IPU, ITU, IWC—International Wheat Council, NAM, OIC, UN, UNESCO, UPU, WFTU, WHO, WMO, WSG, WTO

Economy

GDP: \$4.2 billion (1980 est.)

Agriculture: fruits, wheat, corn, barley, potatoes, tobacco, olives, onions; not self-sufficient in food

Major industries: service industries, food processing, textiles, cement, oil refining, chemicals, some metal fabricating, tourism

Electric power: 922,000 kW capacity (1984); 1.212 billion kWh produced (1984), 465 kWh per capita

Exports: \$690 million (f.o.b., 1983)

Imports: \$3.3 billion (f.o.b., 1983)

Budget: (1984 est.) public revenues, \$500 million; public expenditures, \$1.3 billion

Monetary conversion rate: 7.6 Lebanese pounds=US\$1 (October 1984)

Fiscal year: calendar year

Communications

Railroads: 378 km total; 296 km 1.435-meter standard gauge, 82 km 1.050-meter gauge; all single track; most not in use

Highways: 7,370 km total; 6,270 km paved, 450 km gravel and crushed stone, 650 km improved earth

Pipelines: crude oil, 72 km

Ports: 3 major (Beirut, Tripoli, Sayda), 5 minor

Civil air: 28 major transport aircraft

Airfields: 9 total, 7 usable; 5 with permanentsurface runways; 3 with runways 2,440-3,659 m; 3 with runways 1,220-2,439 m; major military airfields are Riyaq, Kleiat, and al-Fidar Air Strip

Telecommunications: rebuilding program disrupted; had fair system of radio relay, cable; approx 150,400 telephones (5.0 per 100 popl.); 3 FM, 5 AM, 15 TV stations; 1 Indian Ocean and 1 Atlantic Ocean statellite station, both inactive; 3 submarine coaxial cable and radio-relay to Jordan and Syria inoperable

Defense Forces

Branches: Army, Navy, Air Force

Military budget: for fiscal year ending 31 December 1982, \$272 million; 26% of central government budget



Land

30,460 km²; slightly larger than Maryland; 15% cultivable, 13% arable, largely mountainous

Land boundaries: 805 km

People

Population: 1,512,000 (July 1985), average annual growth rate 2.5%

Nationality: noun—Mosotho (sing.), Basotho (pl.); adjective—Basotho

Ethnic divisions: 99.7% Sotho; 1,600 Europeans, 800 Asians

Religion: 80% Christian, rest indigenous beliefs

Language: Sesotho (southern Sotho) and English (official); also Zulu and Xhosa

Literacy: 55%

Labor force: 426,000 economically active (1976); 87.4% of resident population engaged in subsistence agriculture; 150,000-250,000 spend from six months to many years as wage earners in South Africa

Organized labor: negligible

Government

Official name: Kingdom of Lesotho

Lesotho (continued)

Type: constitutional monarchy under King Moshoeshoe II; independent member of Commonwealth

Capital: Maseru

Political subdivisions: 10 administrative districts

Legal system: based on English common law and Roman-Dutch law; constitution came into effect 1966; judicial review of legislative acts in High Court and Court of Appeal; legal education at National University of Lesotho; has not accepted compulsory ICJ jurisdiction

National holiday: 4 October

Branches: executive, divided between a largely ceremonial King and a Prime Minister who leads Cabinet of at least seven members; Prime Minister dismissed bicameral legislature in early 1970 and subsequently appointed Interim National Assembly to act as legislative branch; judicial—63 Lesotho courts administer customary law for Africans, High Court and subordinate courts have criminal jurisdiction over all residents, Court of Appeal at Maseru has appellate jurisdiction

Government leaders: MOSHOESHOE II, King (since 1966); Dr. Leabua JONATHAN, Prime Minister (since April 1965)

Suffrage: universal for adults

Elections: elections held in January 1970; nullified allegedly because of election irregularities; elections promised in 1985

Political parties and leaders: Basotho National Party (BNP), Leabua Jonathan; Basutoland Congress Party (BCP), Ntsu Mokhehle; Christian Democratic Alliance (CDA), C. D. Molapo; National Independent Party (NIP), A. C. Manyeli

Voting strength: (1965 election) National Assembly—BNP, 32 seats; BCP, 22 seats; minor parties, 4 seats

Communists: negligible, Communist Party of Lesotho banned in early 1970

Member of: AfDB, Commonwealth, FAO, G-77, GATT (de facto), IBRD, ICAO, IDA, IFAD, IFC, ILO, IMF, INTERPOL, ITU, NAM, OAU, SADCC, UN, UNESCO, UPU, WHO, WMO

Economy

GNP: \$640 million (1982), \$455 per capita

Agriculture: exceedingly primitive, mostly subsistence farming and livestock; principal crops are corn, wheat, pulses, sorghum, barley

Major industries: none

Electric power: 2,000 kW capacity (1984); 1 million kWh produced (1984), 6 kWh per capita

Exports: labor to South Africa (deferred remittances \$94 million est. in 1983); \$30 million (f.o.b., 1983), wool, mohair, wheat, cattle, peas, beans, corn, hides, skins, tourism

Imports: \$450 million (f.o.b., 1983); mainly corn, building materials, clothing, vehicles, machinery, petroleum, oil, and lubricants

Major trade partner: South Africa; member of Southern African Customs Union

Budget: (FY83/84) revenues, \$160 million; current expenditures, \$130 million; development (capital) expenditures, \$50 million

Monetary conversion rate: the Lesotho maloti exchanges at par with the South African rand; 2.1 maloti=US\$1 (30 December 1984)

Fiscal year: 1 April-31 March

Communications

Railroads: 1.6 km; owned, operated, and included in the statistics of the Republic of South Africa

Highways: approx. 4,221 km total; 508 km paved; 1,585 km crushed stone, gravel, or stabilized soil; 946 km improved, 2,128 km unimproved earth

Civil air: 1 major transport aircraft

Airfields: 28 total, 28 usable; 1 with permanent surface runways; 1 with runways 2,440-3,659 m, 3 with runways 1,220-2,439 m

Telecommunications: system a modest one consisting of a few landlines, a small radio-relay system, and minor radio-communication stations; 5,920 telephones (0.3 per 100 popl.); 2 AM, 2 FM stations; 1 TV station planned; 1 Atlantic Ocean satellite station

Defense Forces

Branches: Army, Army Air Wing, Police Department

Military manpower: males 15-49, 344,000; 184,000 fit for military service

Liberia



Land

111,370 km²; slightly smaller than Pennsylvania; 40% forest, 30% jungle and swamp, 20% agricultural, 10% other

Land boundaries: 1,336 km

Water

Limits of territorial waters (claimed): 200 nm

Coastline: 579 km

People

Population: 2,232,000 (July 1985), average annual growth rate 3.3%

Nationality: noun—Liberian(s); adjective—Liberian

Ethnic divisions: 95% indigenous African tribes, including Kpelle, Bassa, Gio, Kru, Grebo, Mano, Krahn, Gola, Gbandi, Loma, Kissi, Vai, and Bella; 5% descendants of repatriated slaves known as Americo-Liberians

Religion: 75% traditional, 15% Muslim, 10% Christian

Language: English (official); more than 20 local languages of the Niger-Congo language group; English used by about 20%

Literacy: 24%

Labor force: 510,000, of which 160,000 are in monetary economy; non-African foreigners

hold about 95% of the top-level management and engineering jobs; 70.5% agriculture, 10.8% services, 4.5% industry and commerce, 14.2% other

Organized labor: 2% of labor force

Government

Official name: Republic of Liberia

Type: republic under military rule since April 1980

Capital: Monrovia

Political subdivisions: country divided into 12 counties

Legal system: new constitution approved by nationwide referendum in July 1984 superceded old constitution (suspended in April 1980); judicial powers invested in People's Supreme Court and lower courts

National holiday: National Redemption Day, 12 April; Independence Day, 26 July

Branches: executive powers held by Head of State, assisted by appointed Cabinet; legislative powers held by Interim National Assembly; independent judiciary

Government leader: Gen. Samuel Kanyon DOE, President, Interim National Assembly, and Commander in Chief of the Armed Forces (since April 1980)

Suffrage: universal at age 18 for property owners

Elections: military has set 6 January 1986 as the date for return to civilian rule; presidential and legislative elections scheduled for 20 October 1985

Political parties and leaders: 13 parties have formed since lifting of ban on politics in July 1984; chief among them are National Democratic Party of Liberia, headed by Samuel Doe; United People's Party, headed by Gabriel Baccus Matthews; Liberian People's Party, headed by Amos Sawyer; and Liberian Action Party, headed by Tuan Wreh

Communists: no Communist Party and only a few sympathizers

Member of: AfDB, ECA, ECOWAS, FAO, G-77, IAEA, IBRD, ICAO, ICO, IDA, IFAD, IFC, ILO, IMF, IMO, INTERPOL, IPU, IRC, ITU, Mano River Union, NAM, OAU, UN, UNESCO, UPU, WHO, WMO

Economy

GDP: \$1.06 billion (1982), \$492 per capita; -5% real annual growth rate (1982)

Agriculture: rubber, rice, oil palm, cassava, coffee, cocoa; imports of rice, wheat, and live cattle and beef are necessary for basic diet

Fishing: catch 13,553 metric tons (1982)

Major industries: rubber processing, food processing, construction materials, furniture, palm oil processing, mining (iron ore, diamonds)

Electric power: 370,000 kW capacity (1984); 1.134 billion kWh produced (1984), 525 kWh per capita

Exports: \$429 million (f.o.b., 1983); iron ore, rubber, diamonds, lumber and logs, coffce,

Imports: \$424 million (c.i.f., 1983); machinery, transportation equipment, petroleum products, manufactured goods, foodstuffs

Major trade partners: US, FRG, Netherlands, Italy, Belgium

Aid: economic commitments—Western (non-US), ODA and OOF (1970-82), \$454 million; US authorizations (including Ex-Im) (FY70-83), \$377 million; Communist (1970-79), \$23.0 million; military commitments US (FY70-83), \$44 million

Budget: (FY84-85) revenues, \$315 million; current expenditures, \$258 million; development expenditures, \$113 million

Monetary conversion rate: uses the US dollar

Fiscal year: 1 July-30 June

Communications

Railroads: 487 km total; 342 km 1.435-meter standard gauge, 145 km 1.067-meter narrow gauge; all lines single track; rail systems owned and operated by foreign steel and financial interests in conjunction with Liberian Government

Highways: 10,087 km total; 603 km bituminous treated, 2,848 km all-weather, 4,313 km dry-weather

Inland waterways: no significant waterways

Ports: 1 major (Monrovia), 4 minor

Civil air: 2 major transport aircraft

Airfields: 79 total, 75 usable; 2 with permanent-surface runways; 1 with runways 2,440-3,659 m, 5 with runways 1,220-2,439 m

Telecommunications: telephone and telegraph service via radio-relay network; main center is Monrovia; 7,700 telephones (0.5 per 100 popl.); 3 AM, 4 FM, 5 TV stations; 1 Atlantic Ocean satellite station

Defense Forces

Branches: Armed Forces of Liberia, Liberia National Coast Guard

Military manpower: males 15-49, 482,000; 260,000 fit for military service; no conscription

Military budget: for fiscal year ending 30 June 1984, \$22.4 million; 5.8% of central government budget



Land

1,759,540 km²; larger than Alaska; 93% desert, waste, or urban; 6% agricultural; 1% forest

Land boundaries: 4,345 km

Water

Limits of territorial waters (claimed): 12 nm (except for Gulf of Sidra where sovereignty is claimed and northern limit of jurisdiction fixed at 32°30′N and the unilaterally proclaimed 100 nm zone around Tripoli)

Coastline: 1.770 km

People

Population: 4,003,000 (July 1985), average annual growth rate 6.5%

Nationality: noun—Libyan(s); adjective—Libyan

Ethnic divisions: 97% Berber and Arab with some black stock; some Greeks, Maltese, Jews, Italians, Egyptians, Pakistanis, Turks, Indians, and Tunisians

Religion: 97% Sunni Muslim

Language: Arabic; Italian and English widely understood in major cities

Literacy: 50%

Labor force: 1.5 million, of which about 550,000 are resident foreigners

Government

Official name: Socialist People's Libyan Arab Jamahiriya

Type: republic; major overhaul of the constitution and government structure in March 1977 established a system of popular congresses, which theoretically controls the ruling General Secretariat

Capital: Tripoli

Political subdivisions: 10 administrative provinces closely controlled by central government

Legal system: based on Italian civil law system and Islamic law; separate religious courts; no constitutional provision for judicial review of legislative acts; legal education at Law School at University of Libya at Benghazi; has not accepted compulsory ICJ jurisdiction

National holiday: Independence Day, 1 September

Branches: paramount political power and authority rests with the Secretariat of the General People's Congress, which theoretically functions as a parliament with a cabinet called the General People's Committee

Government leaders: Col. Mu'ammar Abu Minyar al-QADHAFI (no official title; runs country and is treated as chief of state; Miftah al-Ista 'UMAR, Secretary of the General People's Congress (chief of state in theory but not treated as such)

Suffrage: universal adult

Elections: representatives to the General People's Congress are drawn from popularly elected municipal committees

Political parties: none

Communists: no organized party, negligible membership

Liechtenstein

Other political or pressure groups: various Arab nationalist movements and the Arab Socialist Resurrection (Ba'th) party with almost negligible memberships may be functioning clandestinely

Member of: AfDB, Arab League, FAO, G-77, IAEA, IBRD, ICAO, IDA, IDB—Islamic Development Bank, IFAD, IFC, ILO, IMF, IMO, INTELSAT, INTERPOL, IOOC, ITU, NAM, OAPEC, OAU, OIC, OPEC, UN, UNESCO, UPU, WHO, WIPO, WMO, WSG

Economy

GDP: roughly \$26.9 billion (1984 est), \$7,175 per capita

Agriculture: main crops—wheat, barley, olives, dates, citrus fruits, peanuts; 65% of food is imported

Major industries: petroleum, food processing, textiles, handicrafts

Electric power: 3,872,600 kW capacity (1984); 11.870 billion kWh produced (1984), 3,170 kWh per capita

Exports: \$10.0 billion (f.o.b., 1984); petroleum

Imports: \$8.0 billion (f.o.b., 1984); manufactures, food

Major trade partners: imports—Italy, FRG; exports—Italy, FRG, Spain, France, Japan, UK

Budget: (1984 est.) revenues, \$10.50 billion; expenditures, \$10.1 billion, including development expenditure of \$6.3 billion

Monetary conversion rate: .2961 Libyan dinar=US\$1 (February 1984)

Fiscal year: calendar year

Communications Railroads: none

Highways: 19,300 km total; 10,800 km bituminous and bituminous treated, 8,500 km gravel, crushed stone and earth

Pipelines: crude oil 3,893 km; natural gas 938 km; refined products 443 km (includes 217 km liquid petroleum gas)

Ports: 4 major (Tobruk, Tripoli, Benghazi, Misratah), 2 secondary, 15 minor, and 6 petroleum terminals

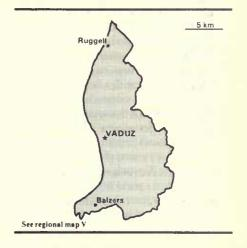
Civil air: 62 major transport aircraft

Airfields: 115 total, 105 usable; 35 with permanent-surface runways, 7 with runways over 3,659 m, 23 with runways 2,440-3,659 m, 37 with runways 1,220-2,439 m

Defense Forces

Branches: Armed Forces of the Libyan Arab Jamahariyya (including Arab Army, Arab Air Force, Arab Air Defense Command, Arab Navy)

Military manpower: males 15-49, 967,000; 569,000 fit for military service; about 40,000 reach military age (17) annually; conscription now being implemented



Land

160 km2; the size of Washington, D.C.

Land boundaries: 76 km

People

Population: 28,000 (July 1985), average annual growth rate 1.8%

Nationality: noun—Liechtensteiner(s); adjective—Liechtenstein

Ethnic divisions: 95% Alemannic, 5% Italian and other

Religion: 82.7% Roman Catholic, 7.1% Protestant, 10.2% other

Language: German (official), Alemannie dialect

Literacy: 100%

Labor force: 11,368; 5,078 foreign workers (mostly from Switzerland and Austria); 54.5% industry, trade, and building; 41.6% services; 4.0% agriculture, fishing, forestry, and horticulture

Government

Official name: Principality of Liechtenstein

Tupe: hereditary constitutional monarchy

Capital: Vaduz

Political subdivisions: 11 communes

Liechtenstein (continued)

Legal system: principality has its own civil and penal codes; lowest court'is county court (Landgericht), presided over by one judge, which decides minor civil cases and summary criminal offenses; criminal court (Kriminalgericht), with a bench of five judges, is for major crimes; another court of mixed jurisdiction is the court of assizes (three judges) for misdemeanors; Superior Court (Obergericht) and Supreme Court (Oberster Gerichtshof) are courts of appeal for civil and criminal cases (five judges each); an administrative court of appeal from government actions and the State Court determine the constitutionality of laws; accepts compulsory ICJ jurisdiction, with reservations

Branches: unicameral legislature (Diet) with 15 deputies elected to four-year terms, hereditary Prince, independent judiciary

Government leaders: FRANZ JOSEF II, Prince (since 1938); Hans BRUNHART, Head of Government (Prime Minister; since May 1978); the Prince transferred most of his executive powers to his son, Prince HANS ADAM, in August 1984

Suffrage: universal adult male; female suffrage limited to national issues

Elections: every four years; last election 1982

Political parties and leaders: Fatherland Union (VU), Dr. Otto Hasler; Progressive Citizens' Party (FBP), Dr. Peter Marxer; Christian Social Party, Fritz Kaiser; Action Sleeping Beauty (Aktion Dornroschen)

Voting strength: (1982) VU 53.4% (8 seats), FBP 46.4% (7 seats)

Communists: none

Member of: Council of Europe, EFTA, IAEA, INTELSAT, INTERPOL, ITU, UNCTAD, UNIDO, UNICEF, UPU, WIPO; considering UN membership; under several post-World War I treaties Switzerland handles Liechtenstein's customs and postal, telephone, and telegraph systems and represents the principality abroad on a diplomatic and consular level whenever requested to do so by the Liechtenstein Government

Economy

Liechtenstein has a prosperous economy based primarily on small-scale light industry and some farming; metal industry is by far the most prominent sector; high-frequency installations, boilers for central heating, hardware, small machinery, canned goods, furniture and upholstery, chemical and pharmaceutical goods, vacuum installations, optical and measuring instruments, oil tanks, artificial teeth, ceramics, and textiles are the principal manufactures, intended almost entirely for export; industry accounts for 52% of total employment, service sector 44%, and agriculture and forestry 4%; livestock raising and dairying are the main sources of income in the small farm sector; the sale of postage stamps to foreign collectors, estimated at \$10 million annually provides for 10% of state expenditures; companies incorporated in Liechtenstein solely for tax purposes provide a further 30% of the state budget; low business taxes (the maximum tax rate is 20%) and easy incorporation rules have induced between 20,000 and 30,000 holding companies, so-called letter box companies, to establish nominal offices in the principality; economy is tied closely to that of Switzerland in a customs union: no national accounts data are available

GNP: approximately \$16,900 per capita (1980)

Agriculture: livestock, vegetables, corn, wheat, potatoes, grapes

Major industries: high technology, metal manufacturing, textiles, ceramics, pharmaceuticals, food products

Electric power: 23,000 kW capacity (1984); 150 million kWh produced (1984), 5,556 kWh per capita

Exports: (1981) \$441 million; 40.5% EC, 32.2% EFTA (23.8% Switzerland), 27.3% other

Major trade partners: exports (1979)—\$466 million; 42% EC, 32% EFTA (24% Switzerland), 26% other

Budget: (1980) revenues, \$124 million; expenditures, \$124 million

Monetary conversion rate: 2.15 Swiss francs=US\$1 (third quarter 1983)

Communications

Railroads: 18.5 km 1.435-meter standard gauge, electrified; owned, operated, and included in statistics of Austrian Federal Railways

Highways: 130.66 km main roads, 192.27 km byroads

Civil air: no transport aircraft

Airfields: none

Telecommunications: automatic telephone system serving about 20,020 telephones (77.0 per 100 popl.); no broadcast facilities

Defense Forces

Defense is responsibility of Switzerland

Branches: Police Department

Luxembourg



Land

2,586 km²; smaller than Rhode Island; 43.9% arable, 33% forest, 27% meadow and pasture, 15% waste or urban, negligible inland water

Land boundaries: 356 km

People

Population: 367,000 (July 1985), average annual growth rate 0.1%

Nationality: noun—Luxembourger(s); adjective—Luxembourg

Ethnic divisions: Celtic base, with French and German blend; also guest and worker residents from Portugal, Italy, and European countries

Religion: 97% Roman Catholic, 3% Protestant and Jewish

Language: Luxembourgish, German, French; most educated Luxembourgers also speak English

Literacy: 100%

Labor force: (1981) 161,700; one-third of labor force is foreign, comprising mostly workers from Portugal, Italy, France, Belgium, and FRG (1981); unemployment 1.0% (1981 average); 45% services, 42% industry and commerce, 12% government, 0.5% agriculture

Government

Official name: Grand Duchy of Luxembourg

Type: constitutional monarchy

Capital: Luxembourg

Political subdivisions: unitary state, but for administrative purposes has 3 districts (Luxembourg, Diekirch, Grevenmacher) and 12 cantons

Legal system: based on civil law system; constitution adopted 1868; accepts compulsory ICJ jurisdiction

National holiday: 23 June

Branches: parliamentary democracy; seven ministers compose Council of Government headed by President, which constitutes the executive; it is responsible to the unicameral legislature (Chamber of Deputies); the Council of State, appointed for indefinite term, exercises some powers of an upper house; judicial power exercised by independent courts; coalition governments are usual

Government leaders: JEAN, Grand Duke (since 1964); Jacques SANTER, Prime Minister (since June 1984)

Suffrage: universal and compulsory over age 18

Elections: every five years for entire Chamber of Deputies; latest elections June 1984

Political parties and leaders: Christian Social Party, Jacques Santer, parliamentary president, and Jean Spautz, party president; Socialist Workers, Robert Krieps, party president; Social Democrat, Henry Cravatte, party president; Liberal, Colette Flesch; Communist, Dominique Urbany; Independent Socialists, Jean Gremling, party president; Enrôlés de Force

Voting strength: (1984) Chamber of Deputies—Christian Socialist, 25; Socialist Workers, 21; Liberals, 14; Communists, 2; Green Alternative Party, 2

Communists: 500 party members (1981)

Other political or pressure groups: group of steel industries representing iron and steel industry, Centrale Paysanne representing agricultural producers; Christian and Socialist labor unions; Federation of Industrialists; Artisans and Shopkeepers Federation

Member of: Benelux, BLEU, Council of Europe, EC, EIB, EMS, FAO, GATT, IAEA, IBRD, ICAO, IDA, IEA, IFAD, IFC, ILO, IMF, INTELSAT, INTERPOL, IOOC, IPU, ITU, NATO, OECD, UN, UNESCO, UPU, WEU, WHO, WIPO, WMO

Economy

GNP: \$4.7 billion, \$13.988 per capita (1983); 60.9% private consumption, 17.1% government consumption, 24.9% investment, 2.0% stockbuilding, 4.9% net foreign balance; -0.5% real GDP growth (1983)

Agriculture: mixed farming, dairy products, and wine

Major industries: banking, iron and steel, food processing, chemicals, metal products and engineering, tires, and banking,

Crude steel: 4.6 million metric tons produced (1980), 14 metric tons per capita; 6.4 metric ton capacity (1981)

Electric power: 1,497,000 kW capacity (1984); 843 million kWh produced (1984), 2,303 kWh per capita

Exports, imports, major trade partners:
Luxembourg has a customs union with Belgium under which foreign trade is recorded jointly for the two countries; Luxembourg's principal exports are iron and steel products, principal imports are minerals, metals, foodstuffs, and machinery; most of its foreign trade is with FRG, Belgium, France, and other EC countries (for totals, see Belgium)

Budget: (1983 est.) revenues, \$1.34 billion; expenditures, \$1.16 billion; deficit, \$0.18 million

Luxembourg (continued)

Macau

Monetary conversion rate: 62.0 Luxembourg francs=US\$1 (December 1984); under the BLEU agreement, the Luxembourg franc is equal in value to the Belgian franc, which circulates freely in Luxembourg

Fiscal year: calendar year

Communications

Railroads: 270 km 1.435-meter standard gauge; 160 km double track; 162 km electri-

fied

Highways: 5,108 km total; 4,995 km paved, 57 km gravel, 56 km earth; about 80 km limited access divided highway

Inland waterways: 37 km; Moselle River

Pipelines: refined products, 48 km

Port: (river) Mertert

Civil air: 13 major transport aircraft

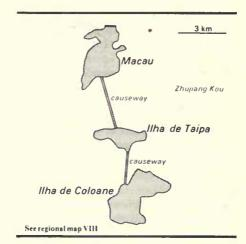
Airfields: 2 total, 2 usable; 1 with permanentsurface runways; 1 with runways 2,440-3,659 m

Telecommunications: adequate and efficient system, mainly buried cables; 199,000 telephones (54.8 per 100 popl.); 2 AM, 3 FM, 3 TV stations

Defense Forces
Branches: Army

Military manpower: males 15-49, 96,000; 80,000 fit for military service; about 2,000 reach military age (19) annually

Military budget: for fiscal year ending 31 December 1983, \$40 million; 3.4% of central government budget



Land

15.5 km²; smaller than Washington, D.C.; 90% urban, 10% agricultural

Land boundaries: 201 m

Water

Limits of territorial waters (claimed): 6 nm; fishing, 12 nm

Coastline: 40 km

People

Population: 393,000 (July 1985), average annual growth rate 3.4%

Nationality: noun—Macanese (sing. and pl.); adjective—Macan

Ethnic divisions: 98% Chinese, 2% Portuguese

Religion: mainly Buddhist; 17,000 Catholics, of whom about half are Chinese

Language: 98% Chinese, 2% Portuguese

Literacy: almost 100% among Portuguese and Macanese; no data on Chinese population

Government
Official name: Macan

Type: Chinese territory under Portuguese administration

Capital: Lisbon (Portugal)

Political subdivisions: municipality of Macau and two islands (Taipa and Coloane)

Legal system: Portuguese civil law system

Branches: 18-member Legislative Assembly, with Governor and 5 appointed, 6 nominated, and 6 elected representatives

Government leader: Rear Adm. Vasco Fernando Lecte da Almeida e COSTA, Governor (since June 1981)

Suffrage: Portuguese, Chinese, and foreign residents over 18

Elections: conducted every four years

Political parties and leaders: Association to Defend the Interests of Macau; Macau Democratic Center; Group to Study the Development of Macau; Macau Independent Group

Communists: numbers unknown

Other political or pressure groups: wealthy Macanese and Chinese representing local interests, wealthy pro-Communist merchants representing China's interests; in January 1967 Macau Government acceded to Chinese demands that gave Chinese veto power over administration of the enclave

Member of: Multifiber Agreement

Economy GNP: \$640 million (1980 est.)

Agriculture: main crops—rice, vegetables; food shortages—rice, vegetables, meat; depends mostly on imports for food requirements

Major industries: textiles, toys, plastic products, furniture

Electric power: 123,000 kW capacity (1984); 330 million kWh produced (1984), 870 kWh per capita

Madagascar

Exports: \$755.9 million (f.o.b., 1983); textiles and clothing

Imports: \$722.4 million (c.i.f., 1983); foodstuffs

Major trade partners: exports—27% US, 22% Hong Kong, 12% FRG, 10% France; imports—39% Hong Kong, 28% China (1983)

Budget: (1982) expenditures, \$140.4 million

Monetary conversion rate: 8.0 patacas=US\$1 (June 1984)

Fiscal year: calendar year

Communications
Highways: 42 km paved

Ports: 1 major

Civil air: no major transport aircraft

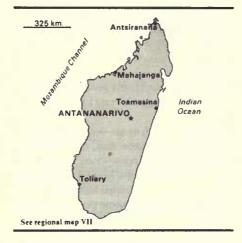
Airfields: none; 1 seaplane station

Telecommunications: fairly modern communication facilities maintained for domestic and international services; 13,000 telephones; 4 AM and 3 FM radio broadcast transmitters; est. 75,000 radio receivers; in international HF radio communication facility; access to international communications carriers provided via Hong Kong and China

Defense Forces

Defense is responsibility of Portugal

Military manpower: males 15-49, 106,000; 61,000 fit for military service



Land

592,900 km²; slightly smaller than Texas; 58% pasture, 21% forest, 8% waste, 5% cultivated, 2% rivers and lakes, 6% other

Water

Limits of territorial waters (claimed): 50 nm (economic, including fishing, 150 nm)

Coastline: 4,828 km

People

Population: 9,941,000 (July 1985), average annual growth rate 2.8%

Nationality: noun—Malagasy (sing. and pl.); adjective—Malagasy

Ethnic divisions: basic split between high-landers of predominantly Malayo-Indonesian origin, consisting of Merina (1,643,000) and related Betsileo (760,000) on the one hand and coastal tribes—collectively termed the Côtiers—with mixed Negroid, Malayo-Indonesian, and Arab ancestry on the other; coastal tribes include Betsimisaraka 941,000, Tsimihety 442,000, Antaisaka 415,000, Sakalava 375,000; there are also 10,000-12,000 European French, 5,000 Indians of French nationality, and 5,000 Creoles

Religion: more than half indigenous beliefs; about 41% Christian, 7% Muslim

Language: French and Malagasy official

Literacy: 53%

Labor force: about 3.4 million, of which 90% are nonsalaried family workers engaged in subsistence agriculture; of 175,000 wage and salary earners, 26% agriculture, 17% domestic service, 15% industry, 14% commerce, 11% construction, 9% services, 6% transportation, 2% miscellaneous

Organized labor: 4% of labor force

Government

Official name: Democratic Republic of Madagascar

Type: real authority in hands of President Ratsiraka, although Supreme Revolutionary Council is theoretically ultimate executive authority

Capital: Antananarivo

Political subdivisions: 6 provinces

Legal system: based on French civil law system and traditional Malagasy law; constitution of 1959 modified in October 1972 by law establishing provisional government institutions; new constitution accepted by referendum in December 1975; legal education at National School of Law, University of Madagascar; has not accepted compulsory ICJ jurisdiction

National holiday: Independence Day, 26 June

Branches: executive—a 19-member Supreme Revolutionary Council (made up of military and political leaders); assisted by cabinet called Council of Ministers; unicameral legislative—Popular National Assembly; Military Committee for Development; regular courts are patterned after French system, and a High Council of Institutions reviews all legislation to determine its constitutional validity

Government leader: Adm. Didier RATSIRAKA, President (since June 1975); Lt. Col. Desire Rakotoarijaona, Prime Minister

Suffrage: universal over age 18

Elections: referendum held in December 1975 gave overwhelming approval to government and new constitution; elections for Popular National Assembly held in June 1977 and in August 1983; only one political group allowed to take part in the election, The National Front for the Defense of the Revolution, which presented a single list of candidates; a presidential election in November 1982 returned President Ratsiraka with an 80% majority; the challenger, Monja Jaona, received 20% and was later arrested after leading demonstrations to protest election fraud

Political parties and leaders: seven parties are now allowed limited political activity under the national front and are represented on the Supreme Revolutionary Council: Advance Guard of the Malagasy Revolution (AREMA), Didier Ratsiraka; Congress Party for Malagasy Independence (AKFM), Pastor Richard Andriamanjato; Movement for National Unity (VONIY), Dr. Marojama Razanabahiny; Malagasy Christian Demeratic Union (UDECMA), Norbert Andriamorasata: Militants for the Establishment of a Proletarian Regime (MFM), Manandafy Rakotonirina: National Movement for the Independence of Madagascar (MONIMA), Monja Jaona; Socialist Organization MONIMA (VS MONIMA), Jaona Remanindry

Voting strength: 4.8 million registered voters (1982); in 1977 local elections, President Ratsiraka's AREMA captured approximately 89.5% of the 73,000 available positions on 11,400 local executive committees; AKFM won about 7.3% of the seats, MONIMA 1.7%, and VONJY 1.4%; UDECMA won only about 45 seats; in the 1983 legislative election AREMA won 117 out of the 137 seats in the Popular National Assembly

Communists: Communist party of virtually no importance; small and vocal group of Communists has gained strong position in leadership of AKFM, the rank and file of which is non-Communist

Member of: AfDB, EAMA, FAO, G-77, GATT, IAEA, IBRD, ICAO, ICO, IDA, IFAD, IFC, ILO, IMF, IMO, INTELSAT,

INTERPOL, IRC, ISO, ITU, NAM, OAU, OCAM, UN, UNESCO, UPU, WFTU, WHO, WMO, WTO

Economy

GDP: \$2.5 billion (1984 prov.), about \$260 per capita; real growth rate 1.6% (1984 prov.)

Agriculture: cash crops—coffee, vanilla, cloves, sugar, tobacco, sisal, rice, raffial; cocoa; pepper; food crops—rice, cassava, cereals, potatoes, corn, beans, bananas, coconuts, and peanuts; animal husbandry widespread; imports some rice, milk, and cereal

Fishing: catch 48,001 (1982 est.); marketed output—22,150 metric tons fish (1984 prov.); 6,695 metric tons shellfish (1984 prov.)

Major industries: agricultural processing (meat canneries, soap factories, brewery, tanneries, sugar refining), light consumer goods industries (textiles, glassware), cement plant, auto assembly plant, paper mill, oil refinery

Electric power: 110,000 kW capacity (1984); 420 million kWh produced (1984), 43 kWh per capita

Exports: \$328 million (f.o.b., 1984 prov.); coffee, vanilla, sugar, cloves; agricultural and livestock products account for about 85% of export earnings

Imports: \$356 million (f.o.b., 1984 prov.); raw materials, intermediate goods, foodstuffs

Major trade partners: France, US, other EC, Saudi Arabia; trade with Communist countries remains a minute part of total trade

Budget: overall government operations (1984 prov.)—total revenues, \$417 million; current expenditures, \$295 million; capital expenditures, \$149 million

External debt: \$2.2 billion disbursed; debt service payment 30% of exports after rescheduling

Monetary conversion rate: 621.12 Malagasy francs=US\$1 (October 1984)

Fiscal year: calendar year

Communications

Railroads: 1,020 km 1.000-meter gauge

Highways: 40,000 km total; 4,694 km paved, 811 km crushed stone, gravel, or stabilized soil; remainder improved and unimproved earth (est.)

Inland waterways: of local importance only; isolated streams and small portions of Canal des Pangalanes

Ports: 4 major (Tamatave, Diego Suarez, Majunga, Tulear)

Civil air: 6 major transport aircraft

Airfields: 152 total, 125 usable; 28 with permanent-surface runways; 3 with runways 2,440-3,659 m, 46 with runways 1,220-2,439 m

Telecommunications: fair system includes open-wire lines, coaxial cables, and radio-relay links; 1 Indian Ocean satellite station; 38,200 telephones (0.4 per 100 popl.); 14 AM, no FM, 24 TV stations

Defense Forces

Branches: Popular Army, Aeronaval Forces (includes Navy and Air Force), paramilitary Gendarmerie

Military manpower: males 15-49, 2,197,000; 1,344,000 fit for military service; 90,000 reach military age (20) annually

Malawi



Land

118,484 km²; the size of Pennsylvania; 34% of land area arable (of which 86% is cultivated), nearly 25% forest, 6% meadow and pasture, 38% other

Land boundaries: 2,881 km

People

Population: 7,056,000 (July 1985), average annual growth rate 3.3%

Nationality: noun—Malawian(s); adjective—Malawian

Ethnic divisions: Chewa, Nyanja, Tumbuko, Yao, Lomwe, Sena, Tonga, Ngoni, Asian, European

Religion: 55% Protestant, 20% Roman Catholic, 20% Muslim; traditional indigenous beliefs are also practiced by some members of these groups

Language: English and Chichewa (official); Tombuka is second African language

Literacy: 25%

Labor force: 344,052 wage earners employed in Malawi (1982); 52% agriculture, 16% personal services, 9% manufacturing, 7% construction, 6% commerce, 4% miscellaneous services, 5% other permanently employed

Organized labor: small minority of wage earners are unionized

Government

Official name: Republic of Malawi

Type: one-party state

Capital: Lilongwe

Political subdivisions: 3 administrative regions and 24 districts

Legal system: based on English common law and customary law; constitution adopted 1964; judicial review of legislative acts in the Supreme Court of Appeals; has not accepted compulsory ICJ jurisdiction

National holiday: Republic Day, 6 July

Branches: strong presidential system with Cabinet appointed by President; unicameral National Assembly of 87 elected and up to 15 nominated members; High Court with Chief Justice and at least two justices

Government leader: Dr. Hastings Kamuzu BANDA, President (since 1966)

Suffrage: universal over age 18

Elections: President Banda designated President for Life in 1970; parliamentary elections last held June 1983, next scheduled for 1988

Political parties and leaders: Malawi Congress Party (MCP), post of secretary general unfilled since death of Dick Matenje in May 1983

Communists: no Communist party

Member of: AfDB, Commonwealth, EC (associated member), FAO, G-77, GATT, IBRD, ICAO, IDA, IFAD, IFC, ILO, IMF, INTERPOL, IPU, ISO, ITU, NAM, OAU, SADCC, UN, UNESCO, UPU, WHO, WIPO, WMO, WTO

Economy

GDP: \$1.34 billion (1982), \$213 per capita; real growth rate 3.0% (1982)

Agriculture: cash crops—tobacco, tea, sugar, peanuts, cotton, tung, maize; subsistence crops—corn, sorghum, millet, pulses, root crops, fruit, vegetables, rice; self-sufficient in food production

Electric power: 175,000 kW capacity (1984); 458 million kWh produced (1984), 67 kWh per capita

Major industries: agricultural processing (tea, tobacco, sugar), sawmilling, cement, consumer goods

Exports: \$203.5 million (c.i.f., 1983); tobacco, tea, sugar, peanuts, cotton, corn

Imports: \$273.5 billion (c.i.f., 1983); manufactured goods, machinery and transport equipment, building and construction materials, fuel, fertilizer

Major trade partners: exports—UK, FRG, US, Netherlands, South Africa; imports—South Africa, UK, Japan, US, FRG

Aid: economic commitments—Western (non-US) countries, ODA and OOF (1970-82), \$1.1 billion; US authorized (FY70-83), \$45 million

Budget: 1983 revenues \$211.9 million, expenditures \$231.9 million

Monetary conversion rate: 1.33 Malawi kwacha=US\$1 (June 1984)

Fiscal year: 1 April-31 March

Communications

Railroads: 754 km 1.067-meter gauge

Highways: 10,775 km total; 2,364 km paved; 381 km crushed stone, gravel, or stabilized soil; 8,569 km improved earth

Inland waterways: Lake Malawi, 1,290 km; Shire River, 144 km, 3 lake ports

Civil air: 4 major transport aircraft

Airfields: 50 total, 47 usable; 6 with permanent-surface runways; 1 with runways 2,440-3,659 m; 9 with runways 1,220-2,439 m

Malawi (continued)

Telecommunications: fair system of openwire lines, radio-relay links, and radio communication stations; 29,000 telephones (0.5 per 100 popl.); 7 AM, 13 FM, no TV stations; 1 Indian Ocean and 1 Atlantic Ocean satellite station

Defense Forces

Branches: Army, Army Air Wing, Army Naval Detachment, paramilitary Police Mobile Unit

Military manpower: males 15-49, 1,498,000; about 854,000 fit for military service

Military budget: for fiscal year ending 31 March 1984 \$20.1 million; about 6.1% of central government budget

Malaysia



See regional map IX

NOTE: Established on 16 September 1963, Malaysia consists of Peninsular Malaysia, which includes 11 states of the former Federation of Malaya, plus East Malaysia, which includes the two former colonies of North Borneo (renamed Sabah) and Sarawak

Land

Peninsular Malaysia: 131,313 km²; larger than New Mexico; 26% forest reserve, 20% cultivated, 54% other;

Sabah: 76,146 km; smaller than Nebraska; 34% forest reserve, 13% cultivated, 53% other

Sarawak: 125,097 km; larger than New Mexico; 24% forest reserves, 21% cultivated, 55% other

Land boundaries: 509 km Peninsular Malaysia, 1,786 km East Malaysia

Water

Limits of territorial waters (claimed): 12 nm (economic, including fishing, 200 nm)

Coastline: 2,068 km Peninsular Malaysia, 2,607 km East Malaysia

People

Population: 15,664,000 (July 1985), average annual growth rate 2.2%

Peninsular Malaysia: 12,854,000 (July 1985), average annual growth rate 2.0%

Sabah: 1,279,000 (July 1985), average annual growth rate 3.9%

Sarawak: 1,532,000 (July 1985), average annual growth rate 2.4%

Nationality: noun—Malaysian(s); adjective—Malaysian

Ethnic divisions: 50% Malay, 36% Chinese, 10% Indian, 4% other

Religion:

Peninsular Malaysia: Malays nearly all Muslim, Chinese predominantly Buddhists, Indians predominantly Hindu

Sabah: 38% Muslim, 17% Christian, 45% other

Sarawak: 35% tribal religion, 24% Buddhist and Confucianist, 16% Christian, 2% other

Language:

Peninsular Malaysia: Malay (official); English, Chinese dialects, Tamil

Sabah: English, Malay, numerous tribal dialects, Mandarin and Hakka dialects predominate among Chinese

Sarawak: English, Malay, Mandarin, numerous tribal languages

Literacy:

Peninsular Malaysia: 75%

Sabah: 58%

Sarawak: 55%

Labor force:

Malaysia: 5.58 million (1983); 37% agriculture, forestry, livestock, and fishing; 39% trade, transport, and services; 22% manufacturing and construction

Organized labor: 612,000 (November 1983), about 11% of total labor force; unemployment about 6.0% of total labor force (1983), but higher in urban areas

Government

Official name: Malaysia

Type:

Malaysia: constitutional monarchy nominally headed by Paramount Ruler (King); a bicameral Parliament consisting of a 58-member Senate and a 154-member House of Representatives

Peninsular Malaysian states: hereditary rulers in all but Penang and Malacca where Governors appointed by Malaysian Government; powers of state governments limited by federal constitution

Sabah: self-governing state within Malaysia in which it holds 16 seats in House of Representatives; foreign affairs, defense, internal security, and other powers delegated to federal government

Sarawak: self-governing state within Malaysia in which it holds 24 seats in House of Representatives; foreign affairs, defense, and internal security, and other powers are delegated to federal government

Capital:

Peninsular Malaysia: Kuala Lumpur

Sabah: Kota Kinabalu

Sarawak: Kuching

Political subdivisions: 13 states (including Sabah and Sarawak)

Legal system: based on English common law; constitution came into force 1963; judicial review of legislative acts in the Supreme Court at request of Supreme Head of the Federation; has not accepted compulsory ICJ jurisdiction

National holiday: 31 August

Branches: nine state rulers alternate as Paramount Ruler for five-year terms; locus of executive power vested in Prime Minister and Cabinet, who are responsible to bicameral Parliament (Senate, House of Representatives); following communal rioting in May 1969, government imposed state of emergency and suspended constitutional rights of all parliamentary bodies; parliamentary democracy resumed in February 1971

Peninsular Malaysia: executive branches of 11 states vary in detail but are similar in design; a Chief Minister, appointed by hereditary ruler or Governor, heads an executive council (cabinet), which is responsible to an elected, unicameral legislature

Sarawak and Sabah: executive branch headed by Governor appointed by central government, largely ceremonial role; executive power exercised by Chief Minister who heads parliamentary cabinet responsible to unicameral legislature; judiciary part of Malaysian judicial system

Government leader: Dr. MAHATHIR bin Mohamad, Prime Minister (since July 1981)

Suffrage: universal over age 20

Elections: minimum of every five years; last elections April 1982

Political parties and leaders:

Peninsular Malaysia: National Front, a confederation of 10 political parties dominated by United Malay National Organization (UMNO), Mahathir bin Mohamad; opposition parties are Democratic Action Party (DAP), Chen Man Hin; and Islamic Party (PAS), Yusof Rawa

Sabah: Berjaya Party, Datuk Harris Salleh; Sabah Chinese Consolidated Party (SCCP); opposition United Sabah National Organization (USNO), Tun Datuk Mustapha; opposition Parti Bersatu Rakyat Bumiputra Sabah (Perkasa), Datuk Pengiran Othman Rauf

Sarawak: coalition Sarawak National Front composed of the Party Pesaka Bumipatra Bersatu (PPBB), Datuk Abdul Taib; the United People's Party (SUPP), Wong Soon Kai; and the Sarawak National Party (SNAP), Datuk James Wong; opposition is Parti Bansa Dayak Sarawak (PBDS), Leo Maggie

Voting strength:

Peninsular Malaysia: (1982 election) lower house of parliament; National Front, 132 seats; Democratic Action Party, 9 seats; Islamic Party, 5 seats; independents, 8 seats Sabah: (March 1981 election) State Assembly—Berjaya Party, 43 seats; USNO, 3 seats; SCCP, 1 seat; 1 seat vacant

Sarawak: (1979 election) State Assembly National Front controls 45 of 48 seats

Communists:

Peninsular Malaysia: approximately 3,000 armed insurgents on Thailand side of Thai/Malaysia border; approximately 300 full-time inside Peninsular Malaysia

Sarawak: 125 armed insurgents in Sarawak

Sabah: insignificant

Member of: ADB, ANRPC, ASEAN, Association of Tin Producing Countries, Colombo Plan, Commonwealth, FAO, G-77, GATT, IAEA, IBRD, ICAO, IDA, IDB—Islamic Development Bank, IFC, ILO, IMF, IMO, INTELSAT, INTERPOL, IPU, IRC, ITC, ITU, NAM, OIC, UN, UNESCO, UPU, WHO, WMO, WTO

Economy

GNP: \$25.1 billion (1981), \$1,750 per capita; annual growth 5.6% (1983)

Agriculture:

Peninsular Malaysia: natural rubber, oil palm, rice; 10-15% of rice requirements imported

Sabah: mainly subsistence; main crops—rubber, timber, coconut, rice; food deficit—rice

Sarawak: main crops—rubber, timber, pepper; food deficit—rice

Fishing: catch 683,000 metric tons (1982)

Major industries:

Peninsular Malaysia: rubber and oil palm processing and manufacturing, light manufacturing industry, electronics, tin mining and smelting, logging and processing timber

Sabah: logging, petroleum production

Sarawak: agriculture processing, petroleum production and refining, logging

Electric power:

Peninsular Malaysta: 2,500,000 kW capacity (1984); 10.156 billion kWh produced (1984), 806 kWh per capita

Sabah: 206,000 kW capacity (1984); 604 million kWh produced (1984), 490 kWh per capita

Sarawak: 155,000 kW capacity (1984); 388 million kWh produced (1984), 260 kWh per capita

Exports: \$14.0 billion (f.o.b., 1983); natural rubber, palm oil, tin, timber, petroleum, light manufactures

Imports: \$11.8 billion (f.o.b., 1983)

Major trade partners: exports—22% Singapore, 20% Japan, 15% EC, 13% US; imports—25% Japan, 16% US, 14% EC, 14% Singapore (1983)

Budget: 1985 operating expenditures, \$9.1 billion; development expenditures, \$2.8 billion; deficit, \$2.7 billion

Monetary conversion rate: 2.371 ringgits=US\$1 (September 1984)

Fiscal year: calendar year

Communications

Railroads:

Peninsular Malaysia: 1,665 km 1.04-meter gauge; 13 km double track; government owned

East Malaysia: 136 km 1.000-meter gauge in Sabah

Highways:

Peninsular Malaysia: 19,753 km total; 15,900 km hard surfaced (mostly bituminous surface treatment), 3,000 km crushed stone/gravel, 883 km improved or unimproved earth East Malaysia: about 5,426 km total (1,644 km in Sarawak, 3,782 km in Sabah); 819 km hard surfaced (mostly bituminous surface treatment), 2,936 km gravel or crushed stone, 1,671 km earth

Inland waterways:

Peninsular Malaysia: 3,209 km

East Malaysia: 4,200 km (1,569 km in Sabah, 2,518 km in Sarawak)

Ports:

Peninsular Malaysia: 3 major, 14 minor

East Malaysia: 3 major, 12 minor (2 major, 3 minor in Sabah; 1 major, 9 minor in Sarawak)

Civil air: approximately 28 major transport aircraft

Pipelines: crude oil, 707 km; natural gas, 379 km

Airfields: 135 total, 133 usable; 29 with permanent-surface runways; 7 with runways 2,440-3,659 m, 17 with runways 1,220-2,439 m

Telecommunications:

Peninsular Malaysia: good intercity service provided mainly by microwave relay; international service good; good coverage by radio and television broadcasts; 609,288 telephones (5.13 per 100 popl.); 26 AM, 1 FM, 20 TV stations; IOCON submarine cables extend to India; connected to SEACOM submarine cable terminal at Singapore by microwave relay; 2 international ground satellite stations; 1 domestic ground satellite station

Sabah: adequate intercity radio-relay network extends to Sarawak via Brunei; 43,000 telephones (3.94 per 100 popl.); 14 AM, 1 FM, 7 TV stations; SEACOM submarine cable links to Hong Kong and Singapore; 1 ground satellite station

Sarawak: adequate intercity radio-relay net work extends to Sabah via Brunei; 64,512 telephones (4.65 per 100 popl.); 5 AM stations, no FM. 6 TV stations **Defense Forces**

Branches: Royal Malaysian Army, Royal Malaysian Navy, Royal Malaysian Air Force, Royal Malaysian Police Force

Military manpower: males 15-49, 3,997,000; 2,535,000 fit for military service; 174,000 reach military age (21) annually

External defense dependent on loose Five Power Defense Agreement (FPDA), which replaced Anglo-Malayan Defense Agreement of 1957 as amended in 1963

Military budget: for fiscal year ending 31 December 1985, \$1.82 million; about 15% of central government budget

Maldives



Land

298 km²; twice the size of Washington, D.C.; 2,000 islands grouped into 19 atolls; about 220 islands inhabited

Water

Limits of territorial waters (claimed): the land and sea between latitudes 7°9'N and 0°45'S and between longitudes 72°30'E and 73°48'E; these coordinates form a rectangle of approximately 37,000 nm; territorial sea ranges from 2.75 to 55 nm; fishing, approximately 100 nm; economic, approximately 200 nm

Coastline: 644 km (approx.)

People

Population: 178,000 (July 1985), average annual growth rate 3.0%

Nationality: noun—Maldivian(s); adjective—Maldivian

Ethnic divisions: admixtures of Sinhalese, Dravidian, Arab, and black

Religion: Sunni Muslim

Language: Divehi (dialect of Sinhala; script derived from Arabic); English spoken by most government officials

Literacy: 36%

Labor force: total employment is approximately 66,000; fishing industry employs 80% of the labor force

Government

Official name: Republic of Maldives

Type: republic

Capital: Male

Political subdivisions: 19 administrative districts corresponding to atolls, plus capital city

Legal system: based on Islamic law with admixtures of English common law primarily in commercial matters; has not accepted compulsory ICJ jurisdiction

National holidays: Independence Day, 26 July; Republic Day, 11 November

Branches: popularly elected unicameral national legislature People's Council (members elected for five-year terms); elected President, chief executive; appointed Chief Justice responsible for administration of Islamic law

Government leader: Maumoon Abdul GAYOOM, President (since 1978)

Suffrage: universal over age 21

Political parties and leaders: no organized political parties; country governed by the Didi clan for the past eight centuries

Communists: negligible number

Member of: ADB, Colombo Plan, Commonwealth (special member), FAO, G-77, GATT (de facto), IBRD, ICAO, IDA, IDB—Islamic Development Bank, IFAD, IMF, IMO, ITU, NAM, OIC, UN, UNESCO, UPU, WHO, WMO

Economy

GDP: \$74 million (1982), \$462 per capita; real growth rate (est. 1983), 10%

Agriculture: crops—coconut, limited production of millet, corn, pumpkins, sweet potatoes; shortages—rice, sugar, flour

Fishing: catch 30,300 (est.) metric tons (1982)

Major industries: fishing, tourism, some coconut processing, garment industry, woven mats, shipping, coir (rope)

Electric power: 4,690 kW capacity (1984); 9 million kWh produced (1984), 54 kWh per capita

Exports: US\$17.3 million (1982)

Imports: US\$46.0 million (1982)

Major trade partners: Japan, Sri Lanka, Thailand

Budget: (1983 est.) revenues, \$22.7 million; expenditures, \$41.65 million (at official rate of 5.50 rufiyaa=US\$1

Monetary conversion rate: 5.50 Maldivian rufiyas=US\$1, official rate; 7.05 Maldivian rufiyas=US\$1, market rate (August 1983)

Fiscal year: calendar year

Communications
Railroads: none

Highways: none

Ports: 2 minor (Male, Gan)

Civil air: 1 major transport aircraft

Airfields: 2 total, 2 usable; 2 with permanentsurface runways; 2 with runways 2,440-3,659 m

Telecommunications: minimal domestic and international telecommunication facilities; 1,060 telephones (0.7 per 100 popl.); 1 TV, 1 FM, 2 AM stations; 1 Indian Ocean INTELSAT station

Military budget: for fiscal year ending 31 December 1984, about \$1.8 million



Land

1,240,000 km²; larger than Texas and California combined; 75% sparse pasture or desert, about 25% arable, negligible forest

Land boundaries: 7,459 km

People

Population: 7,735,000 (July 1985), average annual growth rate 2.3%

Nationality: noun—Malian(s); adjective—Malian

Ethnic divisions: 50% Mande (Bambara, Malinke, Sarakole), 17% Peul, 12% Voltaic, 6% Songhai. 5% Tuareg and Moor

Religion: 90% Muslim, 9% indigenous beliefs, 1% Christian

Language: French (official); Bambara spoken by about 80% of the population

Literacy: 10%

Labor force: 3.1 million (1981); 80% agriculture, 19% services, 1% industry and commerce

Organized labor: National Union of Malian Workers (UNTM) is umbrella organization over 13 national unions

Government

Official name: Republic of Mali

Type: republic; military regime in power since November 1968; began a phased feturn to civilian rule in June 1979

Capital: Bamako

Political subdivisions: 7 administrative regions

Legal system: based on French civil law system and customary law; constitution adopted 1974, came into full effect in 1979; judicial review of legislative acts in Constitutional Section of Court of State; has not accepted compulsory ICJ jurisdiction

National holiday: Independence Day, 22 September

Branches: until 1979 executive authority exercised by Military Committee of National Liberation (MCNL) composed of 11 army officers; now Cabinet composed of civilians and army officers; unicameral legislature (National Council); judiciary

Government leader: Gen. Moussa TRAORE, President (led Mali as President of MCNL during 1968-79; President since 1979)

Suffrage: universal over age 21

Political parties and leaders: Democratic Union of Malian People (UDPM), is the sole political party; under civilian leadership

Elections: constitutional elections took place June 1979

Communists: a few Communists and some sympathizers (no legal Communist party)

Member of: AfDB, APC, CEAO, ECA, ECOWAS, FAO, G-77, GATT (de facto), IAEA, IBRD, ICAO, IDA, IDB—Islamic Development Bank, IFAD, IFC, ILO, IMF, INTELSAT, INTERPOL, IRC, ITU, Niger River Commission, NAM, OAU, OIC, OMVS (Organization for the Development of the Senegal River Valley), UN, UNESCO, UPU, WHO, WMO, WTO

Economy

GDP: \$1.0 billion (1982), \$138 per capita; annual real growth rate 4.4% (1982)

Agriculture: main crops—millet, sorghum, rice, corn, peanuts; cash crops—peanuts, cotton, livestock

Fishing: catch 98,000 tons (1981)

Major industries: small local consumer goods and processing

Electric power: 92,000 kW capacity (1984); 161 million kWh produced (1984), 21 kWh per capita

Exports: \$145.8 million (f.o.b., 1982); livestock, peanuts, dried fish, cotton, skins

Imports: \$232.6 million (f.o.b., 1982); textiles, vehicles, petroleum products, machinery, sugar, cereals

Major trade partners: mostly franc zone and Western Europe; also with USSR, China

Budget: (1982) revenues, \$154 million; expenditures and net lending, \$169 million

Monetary conversion rate: 479.875 Communauté Financière Africaine (CFA) francs=US\$1 (December 1984)

Fiscal year: calendar year

Communications

Railroads: 642 km 1.000-meter gauge

Highways: approximately 15,700 km total; 1,670 km bituminous, 3,670 km gravel and improved earth, 10,360 km unimproved earth

Inland waterways: 1,815 km navigable

Civil air: 5 major transport aircraft

Airfields: 39 total, 31 usable; 8 with permanent-surface runways; 5 with runways 2,440-3,659 m, 10 with runways 1,220-2,439 m

Malta

Telecommunications: domestic system poor and provides only minimal service; radio-relay, wire, and radio communications stations in use; expansion of radio relay in progress; 8,000 telephones (0.1 per 100 popl.); 2 AM, 2 FM, no TV stations; I Atlantic and I Indian Ocean satellite ground station

Defense Forces

Branches: Army, Air Force

Military manpower: males 15-49, 1,691,000; 854,000 fit for military service; no conscription

Military budget: for fiscal year ending 31 December 1984, \$24.8 million; about 22.2% of central government budget



Land

313 km²; twice the size of Washington, D.C.; 45% agricultural; negligible forest; remainder urban, waste, or other

Water

Limits of territorial waters (claimed): 12 nm (fishing 25 nm)

Coastline: 140 km

People

Population: 355,000 (July 1985), average annual growth rate -0.5%

Nationality: noun—Maltese (sing. and pl.); adjective—Maltese

Ethnic divisions: mixture of Arab, Sicilian, Norman, Spanish, Italian, English

Religion: 98% Roman Catholic

Language: Maltese and English (official)

Literacy: 83%

Labor force: 120,419 (1983); 33% services (except government), 26% manufacturing, 23% government (except job corps), 5% agriculture, 5% utilities and drydocks; 8.2% registered unemployed

Organized labor: approximately 40% of labor force

Government

Official name: Republic of Malta

Type: parliamentary democracy, independent republic within the Commonwealth since December 1974

Capital: Valletta

Political subdivisions: 2 main populated islands, Malta and Gozo, divided into 13 electoral districts (divisions)

Legal system: based on English common law; constitution adopted 1961, came into force 1964; has accepted compulsory ICJ jurisdiction, with reservations

Branches: executive, consisting of Prime Minister and Cabinet; unicameral legislature (65-member House of Representatives); independent judiciary

National holiday: Freedom Day, 31 March

Government leaders: Agatha BARBARA, President (since February 1982); Karmenu Mifsud BONNICI, Prime Minister (since December 1984)

Suffrage: universal over age 18; registration required

Elections: at the discretion of the Prime Minister, but must be held before the expiration of a five-year electoral mandate; last election December 1981

Political parties and leaders: Nationalist Party, Edward Fenech Adami; Malta Labor Party, Dominic Mintoff

Voting strength: (1981 election) House of Representatives—Labor, 34 seats (49% of the vote); Nationalist, 31 seats (51% of the vote)

Communists: less than 100 (est.)

Member of: Commonwealth, Council of Europe, FAO, G-77, GATT, ICAO, IFAD, ILO, IMF, IMO, INTERPOL, ITU, IWC—International Wheat Council, NAM, UN, UNDP, UNESCO, UNICEF, UPU, WHO, WIPO, WMO

Malta (continued)

Economy

GDP: \$1.12 billion (1982), \$3,145 per capita (1982); 66.2% private consumption, 26.0% gross investment; 18.4% government consumption, 16.2% net foreign sector; change in stocks 5.5%; in 1982 real GDP growth was 2.3%

Agriculture: overall, 20% self-sufficient; generally adequate supplies of vegetables, poultry, milk, and pork products; seasonal or periodic shortages in grain, animal fodder, fruits, other basic foodstuffs; main products—potatoes, cauliflower, grapes, wheat, barley, tomatoes, citrus, cut flowers, green peppers, hogs, poultry, eggs

Major industries: tourism, ship repair yard, clothing, building industry, food manufacturing, textiles

Shortages: most consumer and industrial needs (fuels and raw materials) must be imported

Electric power: 157,000 kW capacity (1984); 703 million kWh produced (1984), 1,972 kWh per capita

Exports: \$397.6 million (f.o.b., 1983); clothing, textiles, ships, printed matter

Imports: \$732.5 million (c.i.f., 1983)

Major trade partners: 72% EC (32% FRG, 17% UK, 10% Italy); 4% US (1980)

Budget: (1984) projects \$474 million in expenditures, \$476 million in revenues

Monetary conversion rate: 2.0 Maltese pounds=US\$1 (September 1984)

Fiscal year: 1 January-31 December

Communications

Highways: 1,292 km total; 1,179 km paved (asphalt), 77 km crushed stone or gravel, 35 km improved and unimproved earth

Ports: 1 major (Valletta), 1 secondary, 1 mi-

Civil air: 8 major transport aircraft

Airfields: 1 usable with permanent-surface runways, 2,440-3,659 m

Telecommunications: modern automatic telecom system centered in Valletta; 82,700 telephones (26.2 per 100 popl.); 8 AM, 5 FM, 2 TV stations; 1 coaxial submarine cable

Defense Forces

Branches: Armed Forces, Police, Task Force, Paramilitary Dejima Force

Military manpower: males 15-49, 89,000; 73,000 fit for military service

Supply: various facilities and equipment turned over by the UK in 1965; has received 2 patrol boats, small arms, and mortars from Libya; vehicles and engineer equipment from Italy

Military budget: for fiscal year ending 31 December 1984, \$22.8 million; about 5.6% of central government budget

Martinique



Land

1,100 km²; slightly smaller than Rhode Island; 31% crop, 29% forest, 24% waste or built on, 16% pasture

Water

Limits of territorial waters (claimed): 12 nm (fishing 200 nm; exclusive economic zone 200 nm)

Coastline: 290 km

People

Population: 327,000 (July 1985), average annual growth rate 0.1%

Nationality: noun—Martiniquais (sing. and pl.); adjective—Martiniquais

Ethnic divisions: 90% African and African-Caucasian-Indian mixture, 5% Caucasian, less than 5% East Indian, Lebanese, Chinese

Religion: 95% Roman Catholic, 5% Hindu and pagan African

Language: French, Creole patois

Literacy: over 70%

Labor force: 100,000; 31.7% service industry, 29.4% construction and public works, 13.1% agriculture, 7.3% industry, 2.2% fisheries, 16.3% other; 14% unemployed

Organized labor: 11% of labor force

Government

Official name: Department of Martinique

Type: overseas department and region of France; represented by three deputies in the French National Assembly and two senators in the Senate

Capital: Fort-de-France

Political subdivisions: 3 arrondissements; 34 communes, each with a locally elected municipal council

Legal system: French legal system; highest court is a court of appeal based in Martinique with jurisdiction over Guadeloupe, French Guiana, and Martinique

Branches: executive, Prefect appointed by Paris; legislative, popularly elected council of 36 members and a Regional Council including all members of the local general council and the locally elected deputies and senators to the French parliament; judicial, under jurisdiction of French judicial system

Government leader: Jean CHEVANCE, Prefect of the Republic (since 1981)

Suffrage: universal over age 18

Elections: General Council election normally is held every five years; last General Council election took place in June 1981; regional assembly elections held February 1983

Political parties and leaders: Rally for the Republic (RPR), Edmond Valcin; Progressive Party of Martinique (PPM), Aimé Césaire; Communist Party of Martinique (PCM), Armand Nicolas; Democratic Union of Martinique (UDM), Léon-Laurent Valère

Voting strength: RPR, 1 seat in French National Assembly; UDF, 1 seat; Socialist Party, 1 seat

Communists: 1,000 estimated

Other political or pressure groups: Proletarian Action Group (GAP), Socialist Revolution Group (GRS), Martinique Independence Movement (MIM), Caribbean Revolutionary Alliance (ARC)

Member of: WFTU

Economy

GDP: \$1.38 billion (1980), \$4,543 per capita

Agriculture: bananas, pineapples, vegetables, flowers, limited sugarcane for rum

Major industries: construction, rum, cement, oil refining, light industry, tourism

Electric power: 66,000 kW capacity (1984); 319 million kWh produced (1984), 970 kWh per capita

Exports: \$123 million (1981); refined petroleum products, bananas, rum, pineapples

Imports: \$703 million (1981); petroleum products, foodstuffs, construction materials, vehicles, clothing and other consumer goods

Major trade partners: exports—56% France (1978); imports—62% France, 28% EC and franc zone, 4.5% US, 5.5% other (1977)

Aid: economic—bilateral ODA and OOF commitments (1970-81) from Western (non-US) countries, \$3.1 billion; no military aid

Budget: (1981) expenditures, \$215 million

Monetary conversion rate: 9.65 French francs=US\$1 (January 1985)

Fiscal year: calendar year

Communications
Railroads: none

Highways: 1,680 km total; 1,300 km paved, 380 km gravel and earth

Ports: 1 major (Fort-de-France), 5 minor

Civil air: no major transport aircraft

Airfields: 4 total; 3 usable; 1 with permanentsurface runways; 1 with runways 2,440-3,659 m

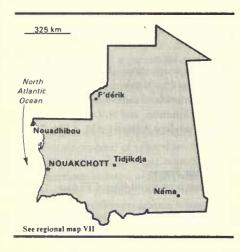
Telecommunications: domestic facilities are adequate; 68,900 telephones (21.5 per 100 popl.); interisland radio-relay links to Guadeloupe, Dominica, and St. Lucia; 1 Atlantic Ocean satellite station; 1 AM, 4 FM, 7 TV stations

Defense Forces

Defense is responsibility of France

Military manpower: males 15-49, 84,000

Mauritania



Land

1,030,700 km²; the size of Texas and California combined; almost 90% desert, 10% pasture, less than 1% suitable for crops

Land boundaries: 5,118 km

Water

Limits of territorial waters (claimed): 70 nm (economic, including fishing, 200 nm)

Coastline: 754 km

People

Population: 1,656,000 (July 1985), average annual growth rate 2.0%

Nationality: noun—Mauritanian(s); adjective—Mauritanian

Ethnic divisions: 40% mixed Moor/black; 30% Moor, 30% black

Religion: nearly 100% Muslim

Language: Hasanya Arabic (national); French (official); Toucouleur, Fula, Sarakole, Wolof

Literacu: 17%

Labor force: total labor force 465,000 (1981 est.); about 45,000 wage earners (1980 IMF); 47% agriculture, 29% services, 14% industry and commerce, 10% government; considerable unemployment

Organized labor: 30,000 members claimed by single union, Mauritanian Workers' Union

Government

NOTE: Mauritania acquired administrative control of the southern third of Western (formerly Spanish) Sahara under a 1975 agreement with Morocco and Spain. Following an August 1979 peace agreement with Polisario insurgents fighting for control of Western Sahara, Mauritania withdrew from the territory and renounced all territorial claims.

Official name: Islamic Republic of Mauritania

Type: republic; military seized power in bloodless coup 10 July 1978

Capital: Nouakchott

Political subdivisions: 12 regions and a capital district

Legal system: based on Islamic law; military constitution April 1979

National holiday: Independence Day, 28 November

Branches: executive, Military Committee for National Salvation rules by decree; National Assembly and judiciary suspended pending restoration of civilian rule

Government leader: Col. Maaouiya Ould Sid Ahmed TAYA, President and Prime Minister

Suffrage: universal for adults

Elections: in abeyance; last presidential election August 1976

Political parties and leaders: suspended

Communists: no Communist Party, but there is a scattering of Maoist sympathizers

Member of: AfDB, AIOEC, Arab League, CEAO, CIPEC (associate), EAMA, EIB (associate), FAO, G-77, GATT, IBRD, ICAO, IDA, IDB—Islamic Development Bank, IFAD, IFC, ILO, IMF, IMO, INTELSAT, INTERPOL, IPU, ITU, NAM, OAU, OIC, OMVS (Organization for the Development of the Senegal River Valley), UN, UNESCO, UPU, WHO, WIPO, WMO

Economy

GNP: about \$730 million (1982 est.), \$460 per capita

Agriculture: most Mauritanians are nomads or subsistence farmers; main products—livestock, cereals, vegetables, dates; cash crops—gum arabic

Fishing: artisanal fish catch 350,000 metric tons (1983 est.); commercial fishing exports 312,000 metric tons in 1983

Major industries: mining of iron ore and gypsum, fish processing

Electric power: 131,000 kW capacity (1984); 114 million kWh produced (1984), 70 kWh per capita

Exports: \$275 million (f.o.b., 1984); iron ore, processed fish, and small amounts of gum arabic and gypsum; also unrecorded but numerically significant cattle exports to Senegal

Imports: \$215 million (f.o.b., 1984); foodstuffs and other consumer goods, petroleum products, capital goods

Major trade partners: France and other EC members, Senegal, and US

Budget: \$225 million budgeted in 1984; \$184 million revenues (planned 1984)

Monetary conversion rate: 61.4 ouguiyas=US\$1 (30 July 1984)

Fiscal year: calendar year

Communications

Railroads: 740 km 1.435-meter standard gauge, single track, privately owned

Highways: 7,540 km total; 1,350 km paved; 710 km gravel, crushed stone, or otherwise improved; 5,480 km unimproved

Mauritius

Inland waterways: 800 km

Ports: 2 major (Nouadhibou and Nouakchott), 2 minor

Civil air: 5 major transport aircraft

Airfields: 32 total, 32 usable; 10 with permanent-surface runways; 4 with runways 2,440-3,659 m; 16 with runways 1,220-2,439 m

Telecommunications: poor system of cable and open-wire lines, minor radio-relay links, and radio communications stations; 5,200 telephones (0.2 per 100 popl.); 2 AM, no FM or TV stations; satellite ground station under construction

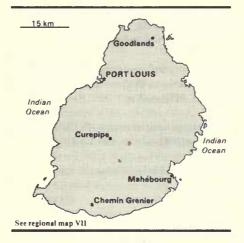
Defense Forces

Branches: Army, Navy, Air Force, paramilitary Gendarmerie, paramilitary National Guard

Military manpower: males 15-49, 361,000; 175,000 fit for military service; conscription law not implemented

Supply: primarily dependent on France; has also received material from Algeria, Morocco, UK, Spain, and Romania

Military budget: for fiscal year ending 31 December 1983, \$39.4 million; 17% of central government budget



Land

1,865 km²; smaller than Rhode Island (excluding dependencies); 50% agricultural, intensely cultivated; 39% forest, wood, mountain, rivers, and natural resources; 5% lakes; 3% built on; 2% roads and tracks; 1% waste

Water

Limits of territorial waters (claimed): 12 nm (economic, including fishing, 200 nm)

Coastline: 177 km

People

Population: 1,011,000 (July 1985), average annual growth rate 0.9%

Nationality: noun—Mauritian(s); adjective—Mauritian

Ethnic divisions: 68% Indo-Mauritian, 27% Creole, 3% Sino-Mauritian, 2% Franco-Mauritian

Religion: 51% Hindu, 30% Christian (mostly Roman Catholic with a few Anglicans), 17% Muslim

Language: Creole, French, English, Hindi, Urdu, Hakka, Bojpoori

Literacy: 61%

Labor force: 335,000; 29% agriculture and fishing, 28% government services, 23%

industry and commerce, 20% other; 14% are unemployed

Organized labor: about 35% of labor force, forming over 270 unions

Government

Official name: Mauritius

Type: independent state, recognizing Elizabeth 11 as Chief of State

Capital: Port Louis

Political subdivisions: 5 organized municipalities and various island dependencies

Legal system: based on French civil law system with elements of English common law in certain areas; constitution adopted 6 March 1968

National holiday: Independence Day, 12 March

Branches: executive power exercised by Prime Minister and 19-member Council of Ministers; unicameral legislature (Legislative Assembly) with 62 members elected by direct suffrage, 8 specially elected under "best loser" system

Government leader: Aneerood JUGNAUTH, Prime Minister (since June 1982)

Suffrage: universal over age 18

Elections: legislative August 1983

Political parties and leaders: the government is currently controlled by a coalition composed of the Militant Socialist Movement (MSM), A. Jugnauth, and the Mauritian Social Democratic Party (PMSD), G. Duval; the Mauritian Labor Party (MLP) faction, led by party head S. Boolell, voted to leave the coalition in February 1984; the main opposition parties are the Mauritian Militant Movement (MMM), P. Bérenger, and the Rodrigues People's Organization (OPR)

Voting strength: MSM, 30 of 70 seats in the Assembly; MMM, 21; MLP, 11; PMSD, 4; OPR, 2; and independents, 2

Mexico

Communists: may be 2,000 sympathizers; several Communist organizations; Mauritius Lenin Youth Organization, Mauritius Women's Committee, Mauritius Communist Party, Mauritius People's Progressive Party, Mauritius Young Communist League, Mauritius Liberation Front, Chinese Middle School Friendly Association, Mauritius/ USSR Friendship Society

Other political or pressure groups: various labor unions

Member of: AfDB, Commonwealth, FAO, G-77, GATT, IAEA, IBRD, ICAO, IDA, IFAD, IFC, ILO, IMF, IMO, INTERPOL, ISO, ITU, IWC—International Wheat Council, NAM, OAU, OCAM, UN, UNESCO, UPU, WFTU, WHO, WIPO, WMO, WTO

Economy

GDP: \$1.1 billion (1983/84 prov.), \$1,053 per capita; real growth rate, 1.2% (1983/84 prov.)

Agriculture: sugar crop is a major economic asset; over 90% of cultivated land area is planted in sugar; most food imported

Shortage: land

Major industries: mainly food manufacturing (largely sugar milling); textiles and wearing apparel; chemical and chemical products; and metal products, transport equipment, and nonelectrical machinery

Electric power: 212,000 kW capacity (1984); 464 million kWh produced (1984), 455 kWh per capita

Exports: \$362.3 million (merchandise, f.o.b., 1983/84 prov.); sugar (59%), textiles; tourism earned an additional \$44 million

Imports: \$383.3 million (f.o.b., 1983/84); food, petroleum products, consumer goods

Major trade partners: all EC countries and US have preferential treatment, UK buys almost all of Mauritius's sugar export at subsidized prices; small amount of sugar exported to Canada, US, and Italy; nonoil

imports from UK and EC primarily, also from South Africa, Australia, US, and Japan; some minor trade with China

Budget: central government—(1983/84 prov.) revenues, \$245 million; current expenditures, \$276 million

Monetary conversion rate: 15.120 Mauritian rupees=US\$1 (31 October 1984)

Fiscal year: 1 July-30 June

Communications

Highways: 1,984 km total; 1,152 km paved, 832 km earth

Ports: 1 major (Port Louis)

Civil air: 1 major transport aircraft

Airfields: 5 total, 4 usable; 2 with permanentsurface runways; 1 with runways 2,440-3,659 m

Telecommunications: small system with good service; new microwave link to Reunion; HF radio links to several countries; 2 AM, no FM, 4 TV stations; 37,800 telephones (4.0 per 100 popl.); 1 Indian Ocean satellite station

Defense Forces

Branches: paramilitary Special Mobile Force, Police Riot Units, and Police Force

Military manpower: males 15-49, 270,000; 141,000 fit for military service

Military budget: for fiscal year ending 30 June 1981, \$4.5 million



Land

1,972,547 km²; three times the size of Texas; 40% pasture; 22% forest; 12% crop; 26% other, including waste, urban areas and public lands

Land boundaries: 4,220 km

Water

Limits of territorial waters (claimed): 12 nm (economic, including fishing, 200 nm)

Coastline: 9,330 km

People

Population: 79,662,000 (July 1985), average annual growth rate 2.5%

Nationality: noun—Mexican(s); adjective— Mexican

Ethnic divisions: 60% mestizo (Indian-Spanish), 30% Amerindian or predominantly Amerindian, 9% white or predominantly white, 1% other

Religion: 97% nominally Roman Catholic, 3% Protestant

Language: Spanish

Literacy: 74%

Labor force: 21,500,000 (1982); 31.4% services; 26% agriculture, forestry, hunting, fishing; 13.9% commerce; 12.8% manufacturing; 9.5% construction; 4.8%

transportation; 1.3% mining and quarrying; 0.3% electricity; 10% unemployed, 40% underemployed

Organized labor: 20% of total labor force

Government

Official name: United Mexican States

Type: federal republic operating in fact under a centralized government

Capital: México (also known as Mexico City)

Political subdivisions: 31 states and the Federal District

Legal system: mixture of US constitutional theory and civil law system; constitution established in 1917; judicial review of legislative acts; accepts compulsory ICJ jurisdiction, with reservations

National holiday: Independence Day, 16 September

Branches: dominant executive, bicameral legislature (National Congress—Senate, Federal Chamber of Deputies), Supreme Court

Government leader: Miguel DE LA MA-DRID Hurtado, President (since December 1982)

Suffrage: universal over age 18; compulsory but unenforced

Elections: next presidential election to be held in 1988

Political parties and leaders: Institutional Revolutionary Party (PRJ), Adolfo Lugo Verduzco; National Action Party (PAN), Pablo Emilio Madero; Popular Socialist Party (PPS), Jorge Cruickshank García; Unified Socialist Party of Mexico (PSUM), Pablo Gómez Alvarez; Mexican Democratic Party (PDM), Ignacio González Gollaz; Socialist Workers Party (PST), Rafael Aguilar Talamantes; Revolutionary Workers Party (PRT), José Manuel Aguilar Mora; Mexican Workers Party (PMT), Heberto Castillo Martínez

Voting strength: (1982 presidential election) 74% PRI, 15% PAN, 4% PSUM, 7% other opposition and annulled

Other political or pressure groups: Roman Catholic Church, Confederation of Mexican Workers (CTM), Confederation of Industrial Chambers (CONCAMIN), Confederation of National Chambers of Commerce (CONCANACO), National Peasant Confederation (CNC), National Confederation of Popular Organizations (CNOP), Revolutionary Confederation of Workers and Peasants (CROC)

Member of: FAO, G-77, IADB, IAEA, IBRD, ICAC, ICAO, ICO, IDA, IDB—Inter-American Development Bank, IFAD, IFC, ILO, International Lead and Zinc Study Group, IMF, IMO, INTELSAT, INTERPOL, IRC, ISO, ITU, IWC—International Whaling Commission, LAIA, NAMUCAR (Caribbean Multinational Shipping Line), OAS, PAHO, SELA, UN, UNESCO, UPU, WHO, WIPO, WMO, WSG, WTO

Economy

GDP: \$121.2 billion (1983), \$1,601 per capita; 66% private consumption, 9% private investment, 8% public consumption, 7% public investment (1983); net foreign balance 4%; real growth rate 1983, -5.3%

Agriculture: main crops—corn, cotton, wheat, coffee, sugarcane, sorghum, oilseed, pulses, and vegetables

Fishing: catch 1,100,045 metric tons (1983); exports valued at \$481 million, imports at \$21.9 million (1982)

Major industries: processing of food, beverages, and tobacco; chemicals, basic metals and metal products, petroleum products, mining, textiles and clothing, and transport equipment

Crude steel: 10 million metric tons capacity (1982); 6.895 million metric tons produced (1983)

Electric power: 18,650,000 kW capacity (1984); 67.8 billion kWh produced (1984), 873 kWh per capita

Exports: \$21.399 billion (f.o.b., 1983); cotton, coffee, nonferrous minerals (including lead and zinc), shrimp, petroleum, sulfur, salt, cattle and meat, fresh fruit, tomatoes, machinery and equipment

Imports: \$7.72 billion (f.o.b., 1983); machinery, equipment, industrial vehicles, and intermediate goods

Major trade partners: exports—58% US, 19% EC, 7% Japan (1983); imports—60% US, 19% EC, 4% Japan

Aid: economic commitments, including Ex-Im (FY70-83), US authorizations \$2.8 billion; (1970-82) Western (non-US) countries, ODA and OOF, \$3.5 billion; Communist countries (1970-83), \$47 million; military commitments, US (FY70-83), \$7.6 million

Budget: 1983 public sector, budgeted revenues, \$52.8 billion; budgeted expenditures, \$51.9 billion

Monetary conversion rate: dual exchange rates—controlled rate 193 pesos=US\$1; "free" rate 209=US\$1 (both rates as of 1 January 1985, rates depreciating by 17 centavos as of 1 January 1985)

Fiscal year: calendar year

Communications

Railroads: 20,680 km total; 19,950 km 1.435-meter standard gauge; 730 km 0.914-meter narrow gauge

Highways: 210,000 km total; 65,000 km paved, 30,000 km semipaved or cobblestone, 60,000 km rural roads (improved earth) or roads under construction, 55,000 km unimproved earth roads

Inland waterways: 2,900 km navigable rivers and coastal canals

Pipelines: crude oil, 5,134 km; refined products, 6,875 km; natural gas, 9,490 km

Ports: 11 major, 20 minor

Civil air: 174 major transport aircraft

Mexico (continued)

Airfields: 1,961 total, 1,771 usable; 179 with permanent-surface runways; 3, with runways over 3,659 m, 27 with runways 2,440-3,659 m, 266 with runways 1,220-2,439 m

Telecommunications: highly developed telecom system with extensive radio-relay links; connection into Central American microwave net; 2 Atlantic Ocean satellite ground antennas; 5.41 million telephones (7.6 per 100 popl.); 630 AM, 110 FM, 120 TV stations; and about 180 low-power relay stations; 200 domestic satellite terminals

Defense Forces

Branches: Army, Air Force, Navy, Marine Corps

Military manpower: males 15-49, 18,887,000; 14,976,000 fit for military service; 882,000 reach military age (18) annually

Military budget: for year ending 31 December 1985, \$1.09 billion (proj.); expenditures, including support of parastatals, 1.4% of central government budget

Monaco



Land

1.9 km²; about one-tenth the size of Washington, D.C.

Land boundaries: 3.7 km

Water

Limits of territorial waters (claimed): 12 nm

Coastline: 4.1 km

People

Population: 28,000 (July 1985), average annual growth rate 1.2%

Nationality: noun—Monacan(s) or Monegasque(s); adjective—Monacan or Monegasque

Ethnic divisions: 58% French, 19% Monegasque, 17% Italian, 6% unspecified

Religion: 95% Roman Catholicism

Language: French (official), English, Italian, Monegarque

Literacy: 99%

Government

Official name: Principality of Monaco

Type: constitutional monarchy

Capital: Monaco

Political subdivisions: 1 commune composed of 4 communal sectors

Legal system: based on French law; new constitution adopted 1962; has not accepted compulsory ICJ jurisdiction

National holiday: 19 November

Branches: legislative branch is composed of the Prince and National Council of 18 members; executive consists of the Prince as Chief of State, the Minister of State as Head of Government (senior French civil servant appointed by Prince), and the Council of Government as Cabinet; judicial authority is delegated by the Prince to the Supreme Tribunal

Government leader: Prince RAINIER III, Chief of State (since November 1949)

Suffrage: universal adult

Elections: National Council every five years; national election held January 1983; municipal election held February 1983

Political parties and leaders: National and Democratic Union (UND), Democratic Union Movement (MUD), Monaco Action, Monegasque Socialist Party (PSM)

Voting strength: (1978) National Council UND 18 seats

Member of: IAEA, ICAO, IHO, INTELSAT, INTERPOL, IPU, ITU, UN (permanent observer), UNESCO, UPU, WHO, WIPO

Economy

GNP: 55% tourism; 25-30% industry (small and primarily tourist oriented); 10-15% registration fees and sales of postage stamps; about 4% traceable to the Monte Carlo casino

Major industries: chemicals, food processing, precision instruments, glass making, printing

Electric power: 8,000 kW (standby) capacity (1983); power supplied by France (1984)

Mongolia

Trade: full customs integration with France, which collects and rebates Monacan trade duties; also participates in EC market system through custom union with France

Monetary conversion rate: 8.40 French francs=US\$1 (4 January 1984)

Communications

Railroads: 1.6 km 1.435-meter gauge

Highways: none; city streets

Ports: 1 minor

Civil air: no major transport aircraft

Atrfields: 1 usable airfield with permanentsurface runways

Telecommunications: served by the French communications system; automatic telephone system with about 45,000 telephones (160.7 per 100 popl.); 2 AM, 4 FM, and 4 TV stations

Defense Forces

Defense is the responsibility of France

550 km



See regional map VIII

Land

1,564,619 km²; more than twice the size of Texas; almost 90% of land area is pasture or desert waste, varying in usefulness; 10% forest; less than 1% arable

Land boundaries: 8,000 km

People

Population: 1,912,000 (July 1985), average annual growth rate 2.7%

Nationality: noun—Mongolian(s); adjective—Mongolian

Ethnic divisions: 90% Mongol, 4% Kazakh, 2% Chinese, 2% Russian, 2% other

Religion: predominantly Tibetan Buddhist, about 4% Muslim, limited religious activity because of Communist regime

Language: Khalkha Mongol used by over 90% of population; minor languages include Turkic, Russian, and Chinese

Literacy: about 80%

Labor force: primarily agricultural, over half the adult population is in the labor force, including a large percentage of women; shortage of skilled labor (no reliable information available)

Government

Official name: Mongolian People's Republic

Type: Communist state

Capital: Ulaanbaatar

Political subdivisions: 18 provinces and 3 autonomous municipalities (Ulaanbaatar, Darhan, and Erdenet)

Legal system: blend of Russian, Chinese, and Turkish systems of law; new constitution adopted 1960; no constitutional provision for judicial review of legislative acts; legal education at Ulaanbaatar State University; has not accepted compulsory ICJ jurisdiction

National holiday: People's Revolution Day, 11 July

Branches: executive—Council of Ministers; legislative—unicameral People's Great Hural; judicial—court system; Supreme Court elected by People's Great Hural

Government leaders: Jambyn BATMONH, Chairman of the Presidium of the People's Great Hural (since December 1984); Dumaagiyn SODNOM, Chairman of the Council of Ministers (since December 1984)

Suffrage: universal; age 18 and over

Elections: legislative election theoretically held every four years; last election held June 1981

Political party and leader: Mongolian People's Revolutionary Party (MPRP), Jambyn Batmonh, General Secretary (since August 1984)

Communists: estimated MPRP membership, 81,000 (1984)

Member of: CEMA, ESCAP, FAO, 1AEA, ILO, IPU, ITU, UN, UNESCO, UPU, WFTU, WHO, WIPO, WMO

Economy

GDP: \$1.20 billion (1976 est.); average annual real growth, 1.6% (1970-77)

Agriculture: livestock raising predominates; main crops—wheat, oats, barley

Major industries: processing of animal products; building materials; mining

Mongolia (continued)

Electric power: 557,000 kW capacity (1984); 1.885 billion kWh produced (1984), 1,000 kWh per capita

Exports: livestock, animal products, wool, hides, fluorspar, nonferrous metals, minerals

Imports: machinery and equipment, petroleum, clothing, building materials, sugar, tea, chemicals

Major trade partners: nearly all trade with Communist countries (approx. 80% with USSR); total turnover about \$1.0 billion (1977)

Aid: heavily dependent on USSR

Monetary conversion rate: 3.3555 tugriks=US\$1 (February 1984)

Fiscal year: calendar year

Communications

Railroads: 1,600 km (1981); all 1.524-meter

broad gauge

Highways: 46,700 km total; 700 km hard surface; 46,000 km other surfaces (1981)

Inland waterways: 397 km of principal routes (1981)

Freight carried: rail—10.7 million metric tons, 3,609 million metric ton/km (1981); highway—27.8 million metric tons, 1,624 million metric ton/km (1981); waterway—0.04 million metric tons, 4.7 million metric ton/km (1981)

Defense Forces

Branches: Mongolian People's Army, Air Force

Military manpower: males 15-49, 438,000; 286,000 fit for military service; 20,000 reach military age (18) annually

Supply: military equipment supplied by USSR

Military budget: for fiscal year ending 31 December 1977, 405 million tugriks, 12% of total budget

Morocco



Land

446,550 km²; larger than California; 51% desert, waste, or urban; about 32% arable and grazing; 17% forest and esparto grass

Land boundaries: 1,996 km

Water

Limits of territorial waters (claimed): 12 nm (economic, including fishing, 200 nm)

Coastline: 1,835 km

People

Population: 24,258,000 (July 1985), average annual growth rate 2.9%

Nationality: noun—Moroccan(s); adjective—Moroccan

Ethnic divisions: 99.1% Arab-Berber, 0.7% non-Moroccan, 0.2% Jewish

Religion: 98.7% Muslim, 1.1% Christian, 0.2% Jewish

Language: Arabic (official); several Berber dialects; French is language of much business, government, diplomacy, and postprimary education

Literacy: 28%

Labor force: 6.1 million (1982 est.); 50% agriculture, 26% services, 15% industry, 9% other; at least 20% of urban labor unemployed

Organized labor: about 5% of the labor force, mainly in the Union of Moroccan Workers (UMT) and the Democratic Confederation of Labor (CDT)

Government

Official name: Kingdom of Morocco

Type: constitutional monarchy (constitution adopted 1972)

Capital: Rabat

Political subdivisions: 39 provinces (including 4 in Western Sahara) and 2 prefectures (Rabat-Salé and Casablanca, which consists of 5 divisions)

NOTE: Morocco acquired administrative control in 1976 over the northern two-thirds of the former Spanish Sahara under an agreement with Mauritania, but the legal question of sovereignty over the area has yet to be determined. Spain's role as coadministrator of the disputed territory ended in February 1976. Morocco moved to occupy and assert administrative control over the former Mauritanian-claimed (southern) sector of Western Sahara in August 1979, thereby establishing a fourth additional province in the Sahara.

Legal system: based on Islamic law and French and Spanish civil law system; judicial review of legislative acts in Constitutional Chamber of Supreme Court; modern legal education at branches of Mohamed V University in Rabat and Casablanca and Karaouine University in Fès

National holiday: Independence Day, 18 November

Branches: constitution provides for Prime Minister and ministers named by and responsible to King; King has paramount executive powers; unicameral legislature (Chamber of Representatives), of which two-thirds are directly elected and one-third are indirectly elected; judiciary independent of other branches

Government leaders: HASSAN II, King (since March 1961); Mohamed KARIM-LAMRANI, Prime Minister (since November 1983)

Suffrage: universal over age 20

Elections: provincial elections held 10 June 1983; elections for National Assembly held 14 September 1984

Political parties and leaders: Morocco has 14 political parties; the major ones are as follows—Istiglal Party, M'Hamed Boucetta; Socialist Union of Popular Forces (USFP), Abderrahim Bouabid; Popular Movement (MP), Mahjoubi Aherdan; National Assembly of Independents (RNI) formed in October 1978 is progovernment grouping of previously unaffiliated deputies in parliament, Ahmed Osman; National Democratic Party (PND), a splinter group from the RNI formed July 1981, Mohamed Arsalane El-Jadidi; Party for Progress and Socialism (PPS), legalized in August 1974, is front for Moroccan Communist Party (PCM), which was proscribed in 1959, Ali Yata; new promonarchy party—The Constitutional Union (UC), Maati Bouabid

Voting strength: progovernment parties hold absolute majority in Chamber of Representatives; with palace-oriented Popular Movement deputies, the King controls over two-thirds of the seats

Communists: 2,000 est.

Member of: AfDB, Arab League, EC (associate), FAO, G-77, IAEA, IBRD, ICAO, IDA, IDB—Islamic Development Bank, IFAD, IFC, ILO, International Lead and Zinc Study Group, IMF, IMO, INTELSAT, INTERPOL, IOOC, IPU, ITU, NAM, OAU, OIC, UN, UNESCO, UPU, WHO, WIPO, WMO, WTO

Economy

GDP: \$11.9 billion (1984 est.), about \$500 per capita; average annual real growth 6-7% during 1973-77, 3-4% during 1978-80, 2.0% in 1984 (est.)

Agriculture: cereal farming and livestock raising predominate; main products—wheat, barley, citrus fruit, wine, vegetables, olives; some fishing

Fishing: catch 320,000 metric tons (1983); exports \$165 million (1983)

Major sectors: mining and mineral processing (phosphates, smaller quantities of iron, manganese, lead, zinc, and other minerals), food processing, textiles, construction and tourism

Electric power: 2,100,000 kW capacity (1984); 6.438 billion kWh produced (1984), 273 kWh per capita

Exports: \$2.10 billion (f.o.b., 1984 est.); 38% phosphates, 62% other

Imports: \$3.40 billion (f.o.b., 1984 est.); 29% petroleum products, 18% foodstuffs, 18% capital goods

Major trade partners: France, FRG, Italy, Saudi Arabia

Budget: (1984 est.) revenues, \$4.5 billion; current expenditures, \$3.6 billion; development expenditures, \$2.0 billion

Monetary conversion rate: 8.9 dirhams=US\$1 (average 1984)

Fiscal year: calendar year

Communications

Railroads: 1,756 km 1.435-meter standard gauge, 16I km double track; 708 km electrified

Highways: 55,970 km total; 24,700 km bituminous treated, 4,000 km gravel, crushed stone, and improved earth, 27,270 km unimproved earth

Pipelines: 362 km crude oil; 491 km (abandoned) refined products; 241 km natural gas

Ports: 10 major (including Spanish-controlled Ceuta and Melilla), 14 minor

Civil air: 17 major transport aircraft

Airfields: 74 total, 70 usable; 26 with permanent-surface runways; 2 with runways over 3,659 m, 14 with runways 2,440-3,659 m, 28 with runways 1,220-2,439 m

Telecommunications: good system composed of wire lines, cables, and radio-relay links; principal centers Casablanca and Rabat, secondary centers Fés, Marrakech, Oujda, Tangier and Tetouan; 241,100 telephones (1.2 per 100 popl.); 14 AM, 6 FM, 47 TV stations; 5 submarine cables; 2 Atlantic Ocean satellite stations; radio-relay to Gibraltar, Spain, and Western Saraha; coaxial cable to Algeria

Defense Forces

Branches: Royal Moroccan Army, Royal Moroccan Navy, Royal Moroccan Air Force

Military manpower: males 15-49, 5,352,000; 3,306,000 fit for military service; 262,000 reach military age (18) annually; limited conscription



Land

783,030 km²; larger than Texas; 56% wood and forest; 30% arable, of which 1% cultivated; 14% waste and inland water

Land boundaries: 4.627 km

Water

Limits of territorial waters (claimed): 12 nm (economic, including fishing, 200 nm)

Coastline: 2,470 km

People

Population: 13,776,000 (July 1985), average annual growth rate 2.8%

Nationality: noun—Mozambican(s); adjective—Mozambican

Ethnic divisions: majority from indigenous tribal groups; approximately 10,000 Europeans, 35,000 Euro-Africans, 15,000 Indians

Religion: 60% indigenous beliefs, 30% Christian, 10% Muslim

Language: Portuguese (official); many indigenous dialects

Literacy: 14%

Government

Official name: People's Republic of Mozambique

Type: people's republic

Capital: Maputo

Political subdivisions: 10 provinces subdivided into 112 districts; administrators are appointed by central government

Legal system: based on Portuguese civil law system and customary law

National holiday: Independence Day, 25 June

Branch: unicameral legislature (People's Assembly)

Government leader: Samora Moïsés MACHEL, President (since June 1975)

Suffrage: universal adult

Elections: information not available on future election schedule

Political parties and leaders: the Mozambique Liberation Front (FRELIMO), led by Samora Machel, is only legal party

Communists: FRELIMO is a Marxist organization and maintains close ties to the Soviet Union and its allies but has recently taken steps to improve relations with the West and neighboring South Africa

Member of: AfDB, FAO, G-77, GATT (de facto), ICAO, IFAD, ILO, IMO, ITU, NAM, OAU, SADCC, UN, UNESCO, UPU, WHO, WMO

Economy

GNP: \$2 billion (1983 est.), about \$150 per capita; average annual growth rate -1% (1971-81)

Agriculture: cash crops—raw cotton, cashew nuts, sugar, tea, copra, sisal; other crops—corn, wheat, peanuts, potatoes, beans, sorghum, cassava; imports corn and wheat

Major industries: food processing (chiefly sugar, tea, wheat, flour, cashew kernels); chemicals (vegetable oil, oilcakes, soap,

paints); petroleum products; beverages; textiles; nonmetallic mineral products (cement, glass, asbestos, cement products); tobacco

Electric power: 2,200,000 kW capacity (1984); 9.636 billion kWh produced (1984), 718 kWh per capita

Major trade partners: Portugal, South Africa, US, UK, FRG

Budget: (1982) current expenditures, \$500 million; revenues, \$600 million

Monetary conversion rate: 43.39 meticais=US\$1 (10 October 1984)

Fiscal year: calendar year

Communications

Railroads: 3,436 km total; 3,288 km 1.067meter gauge; 148 km 0.750-meter narrow gauge

Highways: 26,498 km total; 4,593 km paved; 829 km gravel, crushed stone, stabilized soil; 21,076 km unimproved earth

Inland waterways: approx. 3,750 km of navigable routes

Pipelines: crude oil, 306 km (not operating); refined products, 280 km

Ports: 3 major (Maputo, Beira, Nacala), 2 significant minor

Civil air: 7 major transport aircraft

Airfields: 255 total, 216 usable; 29 with permanent surface runways; 5 with runways 2,440-3,659 m; 32 with runways 1,220-2,439 m

Telecommunications: fair system of troposcatter, open-wire lines, and radio relay; 57,400 telephones (0.5 per 100 popl.); 9 AM, 3 FM stations; 1 TV station; 1 Atlantic Ocean satellite station

Namibia (South-West Africa)

Defense Forces

Branches: Mozambique Armed Forces (including Army, Border Guard, Naval Command, Air Force)

Military manpower: males 15-49, 3,030,000; 1,791,000 fit for military service

Supply: mostly from the USSR and China, and to a lesser extent from other Communist countries and Portugal

Military budget: for fiscal year ending 31 December 1982, \$177.4 million; 29.0% of central government budget



Land

824,296 km²; twice the size of California; mostly desert except for interior plateau and area along northern border

Land boundaries: 3,798 km

Water

Limits of territorial waters (claimed): 6 nm (fishing 12 nm)

Coastline: 1,489 km

People

Population: 1,108,000 (July 1985), average annual growth rate 3.0%

Nationality: noun—Namibian(s); adjective—Namibian

Ethnic divisions: 85.6% black, 7.5% white, 6.9% mixed; approximately half the Africans belong to Owambo tribe

Religion: whites predominantly Christian, nonwhites either Christian or indigenous beliefs

Language: Afrikaans principal language of about 60% of white population, German of 33%, and English of 7% (all official); several indigenous languages

Literacy: 100% whites, 28% nonwhites

Labor force: about 500,000 (1981); 60% agriculture, 19% industry and commerce, 8% services, 7% government, 6% mining

Organized labor: 6 trade unions, membership almost exclusively white and mulatto

Government

Official name: Namibia

Type: former German colony of South-West Africa mandated to South Africa by League of Nations in 1920; UN formally ended South Africa's mandate on 27 October 1966, but South Africa has retained administrative control

Capital: Windhoek

Political subdivisions: 10 tribal homelands, mostly in northern sector, and zone open to white settlement with administrative subdivisions similar to a province of South Africa

Legal system: based on Roman-Dutch law and customary law

Branches: since September 1977 Administrator General, appointed by South African Government, has exercised coordinative functions over zone of white settlement and tribal homelands, where traditional chiefs and representative bodies exercise limited autonomy; Namibian National Assembly terminated February 1983; no elections scheduled

Government leader: Willem VAN NIEKERK, Administrator General (since February 1983)

Suffrage: universal white adult suffrage at territorial level; lower level elections open to blacks

Elections: election of Namibian National Assembly, December 1978

Political parties and leaders: approximately 45 political parties; the major white parties include Action Front for the Preservation of the Turnhalle Principles (AKTUR), also known as the National Party of South-West Africa, Kosje Pretorius; Federal Party, Bryan

Namibia (continued)

O'Linn; Republican Party, Dirk Mudge; many of the nonwhite parties belong to the Democratic Turnhalle Alliance (DTA), a multiethnic alliance of traditional tribal leaders and the white Republican Party, which is favored in South Africa; the other multiethnic alliance, the largely moribund Namibian National Front (NNF), consists of the white Federal Party and various nonwhite groups opposed to the homeland system, each of which operates independently; Christian Democratic Action Party, a primarily Owambo party formed in early 1982 as a result of a split in the DTA, Peter Kalangula

Voting strength: (1978 election) Namibian National Assembly—DTA, 41 seats; AKTUR, 6 seats; 3 minuscule parties, 1 seat each; NNF and SWAPO boycotted elections; 15 additional, appointed seats have not been filled; Assembly prorogued in January 1983

Communists: no Communist Party; SWAPO guerrilla force is supported by USSR, Cuba, and other Communist states as well as OAU

Other political or pressure groups: South-West Africa People's Organization (SWAPO), led by Sam Nujoma, maintains a foreign-based guerrilla movement; is predominantly Ovambo but has some influence among other tribes; is the only Namibian group recognized by the UN General Assembly and the Organization of African Unity

Member of: FAO, ILO, UNESCO, WFTU, WHO

Economy

GDP: \$1.5 billion (1983 est.); annual real growth, -7% (1983)

Agriculture: livestock raising (cattle and sheep) predominates; subsistence crops (millet, sorghum, corn, and some wheat) are raised but most food must be imported

Fishing: est. catch 202,000 metric tons (1982); down by more than a third since 1979; processed mostly in South African enclave of Walvis Bay

Major industries: (nearly all for export) meatpacking, fish processing, copper, lead, zinc, diamond, and uranium mining, dairy products

Electric power: 400,000 kW capacity (1984); 1.261 billion kWh produced (1984), 1,170 kWh per capita

Monetary conversion rate: 1 South African rand=US\$.47 (as of 30 December 1984); 2.1 SA rands=US\$1

Fiscal year: 1 April-31 March

Communications

Railroads: 2,340 km 1.067-meter gauge, single track

Highways: 54,500 km; 4,079 km paved, 2,540 gravel, remainder earth roads and tracks

Ports: 2 major (Walvis Bay and Luderitz)

Civil air: 3 major transport aircraft

Airfields: 134 total, 123 usable; 21 with permanent-surface runways; 1 with runways over 3,659 m; 4 with runways 2,440-3,659 m, 55 with runways 1,220-2,439 m

Telecommunications: good urban, fair rural services; radio relay connects major towns, wires extend to other population centers; 57,400 telephones (6.0 per 100 popl.); 2 AM, 13 FM, 3 TV stations

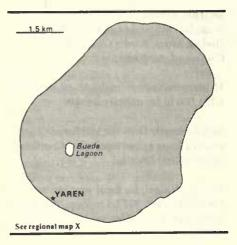
Defense Forces

Defense is responsibility of Republic of South Africa; however, a Southwest African Territory Force was established 1 August 1980 (includes an air element)

Military manpower: males 15-49, about 248,000; about 148,000 fit for military service

Military budget: for fiscal year ending 31 March 1984, \$128.3; 8% of central government budget

Nauru



Land

20.7 km²; less than one-eighth the size of Washington, D.C.; insignificant arable land, no urban areas, extensive phosphate mines

Water

Limits of territorial waters (claimed): 12 nm (economic, including fishing, 200 nm)

Coastline: 24 km

People

Population: 8,000 (July 1985), average annual growth rate 1.3%

Nationality: noun—Nauruan(s); adjective— Nauruan

Ethnic divisions: 58% Nauruan, 26% other Pacific Islander, 8% Chinese, 8% European

Religion: Christian (two-thirds Protestant, one-third Catholic)

Language: Nauruan, a distinct Pacific Island language (official); English widely understood and spoken

Literacy: 99%

Government

Official name: Republic of Nauru

Type: republic

Capital: no capital city per se; government offices in Yaren District

Nepal

Political subdivisions: 14 districts

National holidays: Independence Day, 31 January; Constitution Day, 17 May; Angram Day, 26 October

Branches: President elected from and by Parliament for an unfixed term; popularly elected 18-member unicameral legislature (Parliament); Cabinet to assist the President, four members, appointed by President from Parliament members

Government leader: Hammer DEROBURT, President (since May 1978)

Suffrage: universal adult

Elections: last held in December 1983

Political parties and leaders: governing faction, President DeRoburt; opposition Nauru Party, Lagumot Harris

Member of: Commonwealth (special member), ESCAP, ICAO, INTERPOL, ITU, South Pacific Commission, UPU

Economy

GNP: over \$155.4 million (1981), \$21,400 per capita

Agriculture: negligible; almost completely dependent on imports for food and water

Major industries: mining of phosphates, about 2 million tons per year

Electric power: 13,000 kW capacity (1984); 48 million kWh produced (1984), 6,000 kWh per capita

Exports: \$75 million (f.o.b., 1979)

Imports: \$11 million (c.i.f., 1979); food, fuel, water

Major trade partners: exports—75% Australia and New Zealand; imports—Australia, UK, New Zealand, Japan

Monetary conversion rate: 1.0778 Australian dollars=US\$1 (February 1984)

Fiscal year: 1 July-30 June

Communications
Railroads: none

Highways: about 27 km total; 21 km paved, 6 km improved earth

Inland waterways: none

Ports: 1 minor

Civil air: 3 major transport aircraft, one on order

Airfields: 1 usable with runways 1,220-2,439 m

Telecommunications: adequate intraisland and international radio communications provided via Australian facilities; 1,500 telephones (20.8 per 100 popl.); 3,600 radio receivers, 1 AM, no FM or TV stations; 1 ground satellite station

Defense Forces

No formal defense structure and no regular armed forces

Military manpower: males 15-49, about 1,800; fit for military service, about 1,000; about 100 reach military age (18) annually

200 km



See regional map VIII

Land

140,791 km²; the size of North Carolina; 38% alpine land (nonarable), waste, or urban; 32% forest; 16% agricultural; 14% permanent meadow and pasture

Land boundaries: 2,800 km

People

Population: 16,996,000 (July 1985), average annual growth rate 2.5%

Nationality: noun—Nepalese (sing. and pl.); adjective—Nepalese

Ethnic divisions: Newars, Indians, Tibetans, Gurungs, Magars, Tamangs, Bhotias, Rais, Limbus, Sherpas, as well as many smaller groups

Religion: only official Hindu kingdom in world, although no sharp distinction between many Hindu (about 88%) and Buddhist groups; small groups of Muslims and Christians

Language: Nepali (official); 20 mutually unintelligible languages divided into numerous dialects

Literacy: 20%

Labor force: 4.1 million; 93% agriculture, 5% services, 2% industry; great lack of skilled labor

Nepal (continued)

Government

Official name: Kingdom of Nepal

Type: nominally a constitutional monarchy; King Birendra exercises autocratic control over multitiered panchayat system of government

Capital: Kathmandu

Political subdivisions: 75 districts, 14 zones

Legal system: based on Hindu legal concepts and English common law; legal education at Nepal Law College in Kathmandu; has not accepted compulsory ICJ jurisdiction

National holiday: Birthday of the King and National Day, 28 December

Branches: Council of Ministers appointed by the King; Rastriya Panchayat (National Assembly; 112 directly elected, 28 appointed by King)

Government leaders: BIRENDRA Bir Bikram Shah Dev, King (since 1973); Lokendra Bahadur CHAND, Prime Minister (since July 1984)

Suffrage: universal over age 21

Elections: village, town, and district councils (panchayats) elected by universal suffrage; a constitutional amendment in 1980 provided for direct elections to the National Panchayat, which consists of 140 members (including 28 appointed by the King), who serve five-year terms; Nepal's first general election in 22 years was held in May 1981

Political parties and leaders: all political parties outlawed but operate more or less openly; Nepali Congress Party (NCP), Ganesh Man Singh, K. P. Bhattarai, G. P. Koirala

Communists: Communist Party of Nepal (CPN), B. B. Manandhar; two wings of CPN are Communist Party of Nepal/Left (CPN/L), Man Mohan Adhikari, Pushpa Lal Shrestha, and Communist Party of Nepal/Right (CPN/R), Dr. Keshar Jung Rayamajhi; these wings are each split into several factions

Other political or pressure groups: numerous small, left-leaning student groups in the capital; Indian merchants in Terai and capital

Member of: ADB, Colombo Plan, FAO, G-77, IBRD, ICAO, IDA, IFAD, IFC, ILO, IMF, IMO, INTERPOL, IPU, IRC, ITU, NAM, UN, UNESCO, UPU, WHO, WMO, WTO

Economy

GDP: \$2.4 billion (FY83/84 current prices), \$152 per capita; 9.1% real growth in FY83/84 (est.)

Agriculture: over 90% of population engaged in agriculture; main crops—rice, corn, wheat, sugarcane, oilseeds

Major industries: small rice, jute, sugar, and oilseed mills; match, cigarette, and brick factories

Electric power: 160,000 kW capacity (1984); 395 million kWh produced (1984), 24 kWh per capita

Exports: \$79.2 million (FY82/83 est.); rice and other food products, jute, timber, manufactured goods

Imports: \$431.8 million (FY82/83); manufactured consumer goods, fuel, construction materials, fertilizers, food products

Major trade partner: India

Budget: (FY83/84 revised est.) domestic revenues, \$211.2 million; expenditures, \$438.3 million

Monetary conversion rate: 17.50 Nepalese rupees=US\$1 (October 1984)

Fiscal year: 15 July-14 July

Communications

Railroads: 63 km (1977), all 0.762-meter narrow gauge; all in Terai close to Indian border; 10 km from Raxaul to Biranj is government owned Highways: 4,136 km total; 1,751 km paved, 556 km gravel or crushed stone, 1,829 km improved and unimproved earth; additionally 322 km of seasonally motorable tracks

Civil air: 5 major transport aircraft

Airfields: 39 total, 38 usable; 5 with permanent-surface runways; 1 with runways 2,440-3,659 m, 8 with runways 1,220-2,439 m

Telecommunications: poor telephone and telegraph service; fair radiocommunication and broadcast service; international radiocommunication service is poor; 10,000 telephones (less than 0.1 per 100 popl.); 3 AM, no FM or TV stations

Defense Forces

Branches: Royal Nepal Army, Royal Nepalese Army Air Service, Nepalese Police Force

Military manpower: males 15-49, 4,084,000; 2,062,000 fit for military service, 191,000 reach military age (17) annually

Military budget: for fiscal year ending 15 July 1984, \$51.1 million; 8.4% of central government budget

Netherlands



Land

40,844 km²; the size of Massachusetts, Connecticut, and Rhode Island combined; 70% cultivated, 8% forest, 8% inland water, 5% waste, 9% other

Land boundaries: 1,022 km

Water

Limits of territorial waters (claimed): 3 nm (fishing 200 nm)

Coastline: 451 km

People

Population: 14,467,000 (July 1985), average annual growth rate 0.4%

Nationality: noun—Netherlander(s); adjective—Netherlands

Ethnic divisions: 99% Dutch, 1% Indonesian and other

Religion: 40% Roman Catholic, 31% Protestant, 24% unaffiliated

Language: Dutch

Literacy: 99%

Labor force: 4.9 million (1981); 30% manufacturing, 24% services, 16% commerce, 10% agriculture, 9% construction, 7% transportation and communications, 4% other; 11.3% unemployment, September 1982

Organized labor: 33% of labor force

Government

Official name: Kingdom of the Netherlands

Type: constitutional monarchy

Capital: Amsterdam, but government resides at The Hague

Political subdivisions: 11 provinces and 4 special municipalities governed by centrally appointed commissioners of Queen

Legal system: civil law system incorporating French penal theory; constitution of 1815 frequently amended, reissued 1947; judicial review in the Supreme Court of legislation of lower order than Acts of Parliament; legal education at six law schools; accepts compulsory ICJ jurisdiction, with reservations

National holiday: Queen's Day, 30 April

Branches: executive (Queen and Cabinet of Ministers), which is responsible to bicameral parliament (States General) consisting of a First Chamber (75 indirectly elected members) and a Second Chamber (150 directly elected members); independent judiciary; coalition governments are usual

Government leaders: BEATRIX Wilhelmina Armgard, Queen (since April 1980); Ruud LUBBERS, Prime Minister (since November 1982)

Suffrage: universal over age 18

Elections: must be held at least every four years for lower house (most recent held 8 September 1982); following an amendment to the constitution that took effect in 1983, elections are held for the upper house every four years (most recent August 1983)

Political parties and leaders: Christian Democratic Appeal (CDA), Chairman Pieter Bukman; Labor (PvdA), Max van den Berg; Liberal (VVD), Jan Kamminga; Democrats 66 (D'66), Jacob Kohnstamm; Communist (CPN), Henk Hoekstra; Pacifist Socialist (PSP), Bram van der Lek; Political Reformed (SGP), Hette G. Abma; Reformed Political Union (GPV), Jan van der Jagt; Radical Party

(PPR), Herman Verbeek; Democratic Socialist 70 (DS'70), Z. Hartog; Rightist Peoples Party (RVP), Hendrik Koekoek; Reformed Political Federation (RPF), P. Lamgeler; Center Party (CP), H. Janmatt; Evangelical People's Party (EVP), J. Renes

Voting strength: (1982 election) 30.8% PvdA (47 seats), 29.3% CDA (45 seats), 23% VVD (36 seats), 4.3% D'66 (6 seats), 2.3% PSP (3 seats), 1.9% SGP (3 seats), 1.8% CPN (3 seats), 1.7% PPR (2 seats), 1.3% RDF (2 seats), 0.8% GPF (1 seat), 0.8% CP (1 seat); 0.7% EVP (1 seat); two members of the CDA were expelled from the party in 1984, and they are now serving as independents

Communists: CPN claims about 27,000 members

Other political or pressure groups: large multinational firms; Federation of Netherlands Trade Union Movement (comprising Socialist and Catholic trade unions) and a Protestant trade union; Federation of Catholic and Protestant Employers Associations; the nondenominational Federation of Netherlands Enter prises; and IKV—Interchurch Peace Council

Member of: ADB, Benelux, Council of Europe, DAC, EC, ECE, EIB, ELDO, EMS, ESRO, FAO, GATT, IAEA, IBRD, ICAC, ICAO, ICES, ICO, IDA, IDB—Inter-American Development Bank, IEA, IFAD, IFC, IHO, ILO, IMF, IMO, INRO, INTELSAT, International Lead and Zinc Study Group, INTERPOL, IPU, IRC, ITC, ITU, IWC—International Wheat Council (with respect to interests of the Netherlands Antilles and Suriname), NATO, OAS (observer), OECD, UN, UNESCO, UPU, WEU, WHO, WIPO, WMO, WSG

Economy

GNP: \$131 billion (1983), \$9,120 per capita; 61.1% consumption, 18.5% investment, 17.7% government, —.4% inventories, 3.1% net foreign demand, 0.8% real GNP growth (1983)

Agriculture: animal husbandry predominates; main crops—horticultural crops,

Netherlands Antilles

grains, potatoes, sugar beets; food shortages—grains, fats, oils

Fishing: catch 328,000 metric tons (1983); exports of fish and fish products, \$416.1 million (1982); imports, \$150.2 million (1982)

Major industries: food processing, metal and engineering products, electrical and electronic machinery and equipment, chemicals, petroleum products, natural gas

Shortages: crude petroleum, raw cotton, base metals and ores, pulp, pulpwood, lumber, feedgrains, oilseeds

Crude steel: 8.6 million metric ton capacity (1981); 8.2 million metric tons produced, 586 kg per capita (1983)

Electric power: 19,546,000 kW capacity (1984); 61.354 billion kWh produced (1984), 4,250 kWh per capita

Exports: \$71.6 billion (f.o.b., 1983); foodstuffs, machinery, chemicals, petroleum products, natural gas, textiles

Imports: \$67.8 billion (c.i.f., 1983); machinery, transportation equipment, crude petroleum, foodstuffs, chemicals, raw cotton, base metals and ores, pulp

Major trade partners: (1983) exports—71.3% EC (13.6% Belgium-Luxembourg, 10.3% France, 9.0% UK), 4.2% US, 1.9% Communist; imports—53.2% EC (22.0% FRG, 10.7% Belgium-Luxembourg, 8.7% UK), 9.1% US, 5.8% Communist

Aid: donor—bilateral economic aid committed (ODA and OOF), \$10.5 billion (1970-81)

Budget: (1984 est.) revenues, \$38.5 billion; expenditures, \$47.6 billion; deficit, \$9.2 billion, at exchange rate of 3.4160 guilders= US\$1 (October 1984); (1983 est.) revenues, \$43.1 billion; expenditures, \$53.9 billion; deficit. \$10.8 billion

Monetary conversion rate: 3.4160 guilders=US\$1 (October 1984)

Fiscal year: calendar year

Communications

Railroads: 3,016 km 1.435-meter standard gauge; 2,850 km government owned (NS), 1,799 km electrified, 1,800 km double track; 166 km privately owned

Highways: 108,360 km total; 92,525 km paved (including 2,185 km of limited access, divided highways); 15,835 km gravel, crushed stone

Inland waterways: 6,340 km, of which 35% is usable by craft of 900 metric ton capacity or larger

Pipelines: 418 km crude oil; 965 km refined products; 10,230 km natural gas

Ports: 8 major, 10 minor

Civil air: 98 major transport air craft

Airfields: 29 total, 28 usable; 19 with permanent-surface runways; 12 with runways 2,440-3,659 m, 4 with runways 1,220-2,439 m

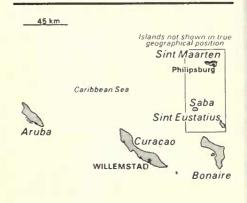
Telecommunications: highly developed, well maintained, and integrated; extensive system of multiconductor cables, supplemented by radio-relay links; 8.03 million telephones (56.0 per 100 popl.); 7 AM, 33 FM, 29 TV stations; 9 submarine cables; 1 satellite station with 2 Atlantic Ocean and 2 Indian Ocean antennas

Defense Forces

Branches: Royal Netherlands Army, Royal Netherlands Navy/Marine Corps, Royal Netherlands Air Force

Military manpower: males 15-49, 3,985,000; 3,381,000 fit for military service; 131,000 reach military age (20) annually

Military budget: for fiscal year ending 31 December 1983, \$4.3 billion; about 9.4% of central government budget



Land

1,821 km²; more than one and one-half times the size of New York City; 95% waste, urban, or other; 5% arable

Water

Limits of territorial waters (claimed): 3 nm, fishing 200 nm

Coastline: 364 km

See regional map [1]

People

Population: 256,000 (July 1985), average annual growth rate 1.2%

Nationality: noun—Netherlands Antillean(s); adjective—Netherlands Antillean

Ethnic divisions: 85% mixed African; remainder Carib Indian, European, Latin, and Oriental

Religion: predominantly Roman Catholic; Protestant, Jewish, Adventist

Language: Dutch (official); Papiamento, a Spanish-Portuguese-Dutch-English dialect predominates; English widely spoken; Spanish

Literacy: 95%

Labor force: 89,000 (1983); 65% government, 28% industry and commerce, 1.5% agriculture; unemployment about 16% on Curação and about 10% on Aruba (1984 est.)

Organized labor: 60-70% of labor force

Government

Official name: Netherlands Antilles

Type: autonomous territory within Kingdom of the Netherlands, enjoying complete domestic autonomy

Capital: Willemstad, Curação

Political subdivisions: four island territories—Aruba, Bonaire, Curação, and the Windward Islands—St. Eustatius, southern part of St. Martin (northern part is French), Saba

Legal system: based on Dutch civil law system, with some English common law influence; constitution adopted 1954

Branches: federal executive power rests nominally with Governor (appointed by the Crown), actual power exercised by eightmember Council of Ministers or cabinet presided over by Minister-President; legislative power rests with 22-member Legislative Council; independent court system under control of Chief Justice of Supreme Court of Justice (administrative functions under Minister of Justice); each island territory has island council headed by Lieutenant Governor

Government leaders: Maria LIBERIA-PETERS, Prime Minister (since September 1984); Dr. Rene ROMER, Governor (since 1983)

Suffrage: universal age 18 and over

Elections: federal elections mandatorily held every four years, last regular held 25 June 1982; island council elections every four years, last held 25 April 1983

Political parties and leaders: political parties are indigenous to each island:

Curação: Movement for a New Antilles (MAN), Domenico Felip Martina; Democratic Party (DP), Augustin Diaz; People's National Party (PNP), Maria Liberia-Peters; Frente Obrero de Liberacion (FOL), Wilson "Papa" Godett; Social Democratic Party (PSD), Efraim Cintje

Aruba: People's Electoral Movement (MEP), G. F. "Betico" Croes; Aruban Patriotic Party (PPA), Benny Nisbet; Aruban People's Party (AVP), Henny Eman; Democratic Party of Aruba (PDA), Dr. Leo Berlinski

Bonaire: Union Party of Bonaire (UPB), Charles E. R. Ellis; Democratic Party of Bonaire, Jopie Abraham; New Democratic Action (ADEN)

Windward Islands: Windward Islands Democratic Party (DPWI), Leo Chance and Claude Wathey; United Federation of Antillean Workers (UFA); Windward Islands People's Movement (WIPM); and others

Voting strength: in June 1984 the government of Prime Minister Don Martina lost its majority in the Legislative Council; an interim coalition government was appointed by the Governor; the coalition controls 15 of 22 seats in the Council and consists of members of the PNP, DP, MEP, DPWI, and UPB parties

Communists: small leftist groups

Member of: EC (associate), INTERPOL; associated with UN through the Netherlands; UPU, WMO

Economy

GNP: \$131.6 billion (1983), \$9,140 per capita; real growth rate, 7.0% (1978)

Agriculture: little production

Major industries: petroleum refining on Curação and Aruba; petroleum transshipment facilities on Curação, Aruba, and Bonaire; tourism on Curação, Aruba, and St. Martin; light manufacturing on Curação and Aruba

Electric power: 433,000 kW capacity (1984); 1.517 billion kWh produced (1984), 6,000 kWh per capita

Exports: \$6.0 billion (f.o.b., 1980); 96% petroleum products, phosphate

Imports: \$5.9 billion (f.o.b., 1980); 64% crude petroleum, food, manufactures

Major trade partners: exports—46% US, 2% Canada, 1% Netherlands; imports—35% Venezuela, 11% US, 4% Netherlands (1977)

Aid: bilateral ODA and OOF commitments (1970-79), economic—Western (non-US) countries \$353 million

Budget: (1982) public sector revenues, \$373 million; public sector expenditures, \$378 million

Monetary conversion rate: 1.8 Netherlands Antillean florins (NAF)=US\$1 (February 1984)

Fiscal year: calendar year

Communications Railroads: none

Highways: 950 km total; 300 km paved, 650 km gravel and earth

Ports: 5 major (Willemstad, Oranjestad, St. Nicolaas, Philipsburg, Caracabaai); 6 minor

Civil air: 5 major transport aircraft

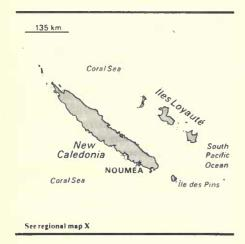
Airfields: 7 total, 7 usable; 7 with permanentsurface runways; 2 with runways 2,440-3,659 m, 2 with runways 1,220-2,439 m

Telecommunications: generally adequate telecom facilities; extensive interisland radio-relay links; 56,000 telephones (21.1 per 100 popl.); 11 AM, 3 FM, 4 TV stations; 2 submarine cables; 2 Atlantic Ocean satellite stations

Defense Forces

Defense is responsibility of the Netherlands

Military manpower: males 15-49, 63,000; 36,000 fit for military service; about 2,600 reach military age (20) annually



Land

22,139 km²; larger than Massachusetts; 22% pasture, 15% forest, 6% arable, 57% waste or other

Water

Limits of territorial waters (claimed): 12 nm (fishing 200 nm; exclusive economic zone 200 nm)

Coastline: 2,254 km

People

Population: 153,000 (July 1985), average annual growth rate 1.7%

Nationality: noun—New Caledonian(s); adjective—New Caledonian

Ethnic divisions: Melanesian 42.5%, European 37.1%, Wallisian 8.4%, Polynesian 3.8%, Indonesian 3.6%, Vietnamese 1.6%

Religion: over 60% Roman Catholic, 30% Protestant

Language: French; Melanesian-Polynesian dialects

Literacy: unknown

Labor force: 50,469 (1980 est.); Javanese and Tonkinese laborers were imported for plantations and mines in pre-World War II period; immigrant labor now coming from Wallis Islands, New Hebrides, and French Polynesia; est. 8% unemployment

Organized labor: labor not organized

Government

Official name: Territory of New Caledonia and Dependencies

Type: French overseas territory; represented in French parliament by two deputies and one senator

Capital: Nouméa

Political subdivisions: 4 islands or island group dependencies—Isle of Pines, Loyalty Islands, Huon Islands, Island of New Caledonia

Legal system: French law

Branches: administered by High Commissioner, responsible to French Ministry for Overseas France and Council of Government; 42-seat Territorial Assembly

Government leader: Edgard PISANI, French High Commissioner and President of the Council of Government (since December 1984); KANAK Provisional Government— Jean-Marie Tjibaou, President (since December 1984)

Suffrage: universal

Elections: Assembly elections every five years, last in November 1984

Political parties: white-dominated Rassemblement pour la Calédonie dans la République (RPCR)—Conservative; Melanesian proindependence Kanak Socialist National Liberation Front (FLNKS); Melanesian moderate Kanak Socialist Liberation (LKS)

Voting strength: (1984 election) Territorial Assembly—RPCR, 34 seats; LKS, 6 seats; splinter groups, 2 seats; FLNKS boycotted the election

Communists: number unknown; Palita extreme left party; some politically active Communists deported during 1950s; small number of North Vietnamese

Member of: ElB (associate), WFTU, WMO

Economy

GNP: \$637 million (1979), \$4,000 per capita; 1.0% growth (1977)

Agriculture: large areas devoted to cattle grazing; major products—coffee, maize, wheat, vegetables; 60% self-sufficient in beef

Industry: mining of nickel

Electric power: 390,000 kW capacity (1984); 2.1 billion kWh produced (1984), 14,189 kWh per capita

Exports: \$257.4 million (f.o.b., 1980); 95% nickel metal (95%), nickel ore

Imports: \$318.2 million (c.i.f., 1980); fuels and minerals, machines and electrical equipment

Major trade partners: (1980) exports—54.9% France; imports—32.5% France

Budget: (1981) revenues, \$187.1 million; expenditures, \$168.3 million

Monetary conversion rate: 127.05 francs CFP=US\$1 (December 1982)

Communications
Railroads: none

Highways: 5,399 km total (1979); 558 km paved, 2,251 km improved earth, 2,639 km unimproved earth

Inland waterways: none

Ports: 1 major (Noumea), 21 minor

Civil air: no major transport aircraft

Airfields: 31 total, 30 usable; 4 with permanent-surface runways; 1 with runways 2,440-3,659 m, 1 with runway 1,220-2,439 m

Telecommunications: 23,000 telephones (17 per 100 popl.); 5 AM, no FM, 7 TV stations; 1 earth satellite station

New Zealand



Land

268,676 km²; the size of Colorado; 50% pasture; 16% forest; 10% park and reserve; 3% cultivated; 1% urban; 20% waste, water, or other; 4 principal islands, 2 minor inhabited islands, several minor uninhabited islands

Water

Limits of territorial waters (claimed): 12 nm (economic, including fishing, 200 nm)

Coastline: about 15.134 km

People

Population: 3,295,000 (July 1985), average annual growth rate 1.4%

Nationality: noun—New Zealander(s); adjective—New Zealand

Ethnic divisions: 87% European, 9% Maori, 2% Pacific Islander, 2% other

Religion: 81% Christian, 18% none or unspecified, 1% Hindu, Confucian, and other

Language: English (official), Maori

Literacy: 98%

Labor force: 1,325,000 (1981); 29.9% manufacturing, mining, and construction; 24.2% commerce and finance; 21.2% services; 10.7% agriculture; 8.3% transportation and communications; 2% other; unemployment 3.7% (February 1981)

Organized labor: 46% of labor force

Government

Official name: New Zealand

Type: independent state within Commonwealth, recognizing Elizabeth II as head of state

Capital: Wellington

Political subdivisions: 239 territorial units (boroughs, counties, town and district councils); 657 special-purpose bodies

Legal system: based on English law, with special land legislation and land courts for Maoris; constitution consists of various documents, including certain acts of the UK and New Zealand Parliaments; legal education at Victoria, Auckland, Canterbury, and Otago Universities; accepts compulsory ICJ jurisdiction, with reservations

National holiday: Waitangi Day, 6 February

Branches: unicameral legislature (92-member House of Representatives, commonly called Parliament); Cabinet responsible to Parliament; three-level court system (magistrates, courts, Supreme Court, and Court of Appeal)

Government leader: David LANGE, Prime Minister (since July 1984)

Suffrage: universal age 18 and over

Elections: held at three-year intervals or sooner if Parliament is dissolved by Prime Minister; last election July 1984

Political parties and leaders: New Zealand Labor Party (NZLP; government), David Lange; National Party (NP; opposition), Jim McLay; Social Credit Political League (Socred), Bruce Beetham; New Zealand Party, Bob Jones; Socialist Unity Party (SUP; pro-Soviet), G. H. "Bill" Andersen

Voting strength: (1981 election) Parliament—National Party, 47 seats; Labor Party, 43 seats; Social Credit, 2 seats

Communists: CPNZ about 300, SUP about 100

Member of: ADB, ANZUS, ASPAC, Colombo Plan, Commonwealth of Nations, DAC, ESCAP, FAO, GATT, IAEA, IBRD, ICAO, ICO, IDA, IEA, IFAD, IFC, IHO, ILO, IMF, IMO, INTELSAT, INTERPOL, IPU, ISO, ITU, OECD, UN, UNESCO, UPU, WHO, WMO, WSG

Economy

GNP: \$16.2 billion (year ending March 1984), \$5,063 per capita; real average annual growth (1974-84), 1.1%

Agriculture: fodder and silage crops, about one-half of area planted in field crops; main products—wool, meat, dairy products; food surplus country

Fishing: catch 116,000 metric tons (1982); exports—80,000 metric tons valued at \$110 million (1982)

Major industries: food processing, textile production, machinery, transport equipment, wood and paper products

Electric power: 7,300,000 kW capacity (1984); 27.08 billion kWh produced (1984), 8,330 kWh per capita

Exports: \$5.3 billion (f.o.b., 1983); principal products—beef, wool, dairy

Imports: \$5.3 billion (c.i.f., 1983); principal products—petroleum, cars, trucks, iron and steel, petroleum products

Major trade partners: (trade year 1982/83) exports—15% Japan, 15% Australia, 14% US, 11% UK; imports—21% Japan, 20% Australia, 15% US, 4% FRG

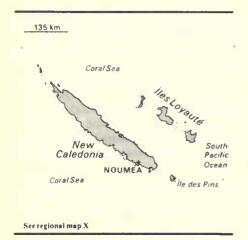
Aid: bilateral economic aid commitments (ODA and OOF), \$338 million (1970-82)

Budget: (1984/85) expenditures, \$7.3 billion; receipts, \$6.0 billion; deficit, \$1.3 billion

Monetary conversion rate: NZ\$2.13=US\$1 (8 January 1985)

Fiscal year: 1 April-31 March

New Caledonia



Land

22,139 km²; larger than Massachusetts; 22% pasture, 15% forest, 6% arable, 57% waste or other

Water

Limits of territorial waters (claimed): 12 nm (fishing 200 nm; exclusive economic zone 200 nm)

Coastline: 2,254 km

People

Population: 153,000 (July 1985), average annual growth rate 1.7%

Nationality: noun—New Caledonian(s); adjective—New Caledonian

Ethnic divisions: Melanesian 42.5%, European 37.1%, Wallisian 8.4%, Polynesian 3.8%, Indonesian 3.6%, Vietnamese 1.6%

Religion: over 60% Roman Catholic, 30% Protestant

Language: French; Melanesian-Polynesian dialects

Literacy: unknown

Labor force: 50,469 (1980 est.); Javanese and Tonkinese laborers were imported for plantations and mines in pre-World War II period; immigrant labor now coming from Wallis Islands, New Hebrides, and French Polynesia; est. 8% unemployment Organized labor: labor not organized

Government

Official name: Territory of New Caledonia and Dependencies

Type: French overseas territory; represented in French parliament by two deputies and one senator

Capital: Nouméa

Political subdivisions: 4 islands or island group dependencies—Isle of Pines, Loyalty Islands, Huon Islands, Island of New Caledonia

Legal system: French law

Branches: administered by High Commissioner, responsible to French Ministry for Overseas France and Council of Government; 42-seat Territorial Assembly

Government leader: Edgard PISANI, French High Commissioner and President of the Council of Government (since December 1984); KANAK Provisional Government— Jean-Marie Tjibaou, President (since December 1984)

Suffrage: universal

Elections: Assembly elections every five years, last in November 1984

Political parties: white-dominated
Rassemblement pour la Calédonie dans la
République (RPCR)—Conservative; Melanesian proindependence Kanak Socialist
National Liberation Front (FLNKS); Melanesian moderate Kanak Socialist
Liberation (LKS)

Voting strength: (1984 election) Territorial Assembly—RPCR, 34 seats; LKS, 6 seats; splinter groups, 2 seats; FLNKS boycotted the election

Communists: number unknown; Palita extreme left party; some politically active Communists deported during 1950s; small number of North Vietnamese

Member of: EIB (associate), WFTU, WMO

Economy

GNP: \$637 million (1979), \$4,000 per capita; 1.0% growth (1977)

Agriculture: large areas devoted to cattle grazing; major products—coffee, maize, wheat, vegetables; 60% self-sufficient in beef

Industry: mining of nickel

Electric power: 390,000 kW capacity (1984); 2.1 billion kWh produced (1984), 14,189 kWh per capita

Exports: \$257.4 million (f.o.b., 1980); 95% nickel metal (95%), nickel ore

Imports: \$318.2 million (c.i.f., 1980); fuels and minerals, machines and electrical equipment

Major trade partners: (1980) exports—54.9% France; imports—32.5% France

Budget: (1981) revenues, \$187.1 million; expenditures, \$168.3 million

Monetary conversion rate: 127.05 francs CFP=US\$1 (December 1982)

Communications Railroads: none

Highways: 5,399 km total (1979); 558 km paved, 2,251 km improved earth, 2,639 km unimproved earth

Inland waterways: none

Ports: 1 major (Noumea), 21 minor -

Civil air: no major transport aircraft

Airfields: 31 total, 30 usable; 4 with permanent-surface runways; 1 with runways 2,440-3,659 m, 1 with runway 1,220-2,439 m

Telecommunications: 23,000 telephones (17 per 100 popl.); 5 AM, no FM, 7 TV stations; 1 earth satellite station

New Zealand



Land

268,676 km²; the size of Colorado; 50% pasture; 16% forest; 10% park and reserve; 3% cultivated; 1% urban; 20% waste, water, or other; 4 principal islands, 2 minor inhabited islands, several minor uninhabited islands

Water

Limits of territorial waters (claimed): 12 nm (economic, including fishing, 200 nm)

Coastline: about 15,134 km

People

 $\begin{tabular}{ll} Population: 3,295,000 (July 1985), average annual growth rate <math display="inline">1.4\% \end{tabular}$

Nationality: noun—New Zealander(s); adjective—New Zealand

Ethnic divisions: 87% European, 9% Maori, 2% Pacific Islander, 2% other

Religion: 81% Christian, 18% none or unspecified, 1% Hindu, Confucian, and other

Language: English (official), Maori

Literacy: 98%

Labor force: 1,325,000 (1981); 29.9% manufacturing, mining, and construction; 24.2% commerce and finance; 21.2% services; 10.7% agriculture; 8.3% transportation and communications; 2% other; unemployment 3.7% (February 1981)

Organized labor: 46% of labor force

Government

Official name: New Zealand

Type: independent state within Commonwealth, recognizing Elizabeth II as head of state

Capital: Wellington

Political subdivisions: 239 territorial units (boroughs, counties, town and district councils); 657 special-purpose bodies

Legal system: based on English law, with special land legislation and land courts for Maoris; constitution consists of various documents, including certain acts of the UK and New Zealand Parliaments; legal education at Victoria, Auckland, Canterbury, and Otago Universities; accepts compulsory ICJ jurisdiction, with reservations

National holiday: Waitangi Day, 6 February

Branches: unicameral legislature (92-member House of Representatives, commonly called Parliament); Cabinet responsible to Parliament; three-level court system (magistrates, courts, Supreme Court, and Court of Appeal)

Government leader: David LANGE, Prime Minister (since July 1984)

Suffrage: universal age 18 and over

Elections: held at three-year intervals or sooner if Parliament is dissolved by Prime Minister; last election July 1984

Political parties and leaders: New Zealand Labor Party (NZLP; government), David Lange; National Party (NP; opposition), Jim McLay; Social Credit Political League (Socred), Bruce Beetham; New Zealand Party, Bob Jones; Socialist Unity Party (SUP; pro-Soviet), G. H. "Bill" Andersen

Voting strength: (1981 election) Parliament—National Party, 47 seats; Labor Party, 43 seats; Social Credit, 2 seats

Communists: CPNZ about 300, SUP about 100

Member of: ADB, ANZUS, ASPAC, Colombo Plan, Commonwealth of Nations, DAC, ESCAP, FAO, GATT, IAEA, IBRD, ICAO, ICO, IDA, IEA, IFAD, IFC, IHO, ILO, IMF, IMO, INTELSAT, INTERPOL, IPU, ISO, ITU, OECD, UN, UNESCO, UPU, WHO, WMO, WSG

Economy

GNP: \$16.2 billion (year ending March 1984), \$5,063 per capita; real average annual growth (1974-84), 1.1%

Agriculture: fodder and silage crops, about one-half of area planted in field crops; main products—wool, meat, dairy products; food surplus country

Fishing: catch 116,000 metric tons (1982); exports—80,000 metric tons valued at \$110 million (1982)

Major industries: food processing, textile production, machinery, transport equipment, wood and paper products

Electric power: 7,300,000 kW capacity (1984); 27.08 billion kWh produced (1984), 8,330 kWh per capita

Exports: \$5.3 billion (f.o.b., 1983); principal products—beef, wool, dairy

Imports: \$5.3 billion (c.i.f., 1983); principal products—petroleum, cars, trucks, iron and steel, petroleum products

Major trade partners: (trade year 1982/83) exports—15% Japan, 15% Australia, 14% US, 11% UK; imports—21% Japan, 20% Australia, 15% US, 4% FRG

Aid: bilateral economic aid commitments (ODA and OOF), \$338 million (1970-82)

Budget: (1984/85) expenditures, \$7.3 billion; receipts, \$6.0 billion; deficit, \$1.3 billion

Monetary conversion rate: NZ\$2.13=US\$1 (8 January 1985)

Fiscal year: 1 April-31 March

Nicaragua (continued)

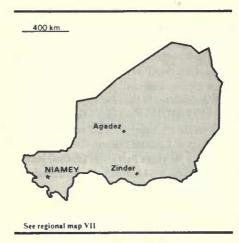
Niger

Telecommunications: low-capacity radiorelay and wire system; connection into Central American microwave net; Atlantic Ocean station; 60,000 telephones (2.2 per 100 popl.); 52 AM, 11 FM, 5 TV stations; Intersputnik communications satellite facility

Defense Forces

Branches: Sandinista Popular Army, Sandinista War Navy, Sandinista Air Force/Air Defense, Sandinista Popular Militia

Military manpower: males 15-49, 676,000; 418,000 fit for military service; 33,000 reach military age (18) annually



Land

1,267,000 km²; almost three times the size of California; 7.6% permanent meadow and pasture, 2.6% arable, 2.3% forest and woodland, .02% inland water, 87% other, remainder desert

Land boundaries: 5.745 km

People

Population: 6,495,000 (July 1985), average annual growth rate 3.3%

Nationality: noun—Nigerien(s) adjective— Nigerien

Ethnic divisions: 56% Hausa; 22% Djerma; 8.5% Fula; 8% Tuareg; 4.3% Beri Beri (Kanouri); 1.2% Arab, Toubou, and Gourmantche; about 4,000 French expatriates

Religion: 80% Muslim, remainder indigenous beliefs and Christians

Language: French (official); Hausa, Djerma

Literacy: 5%

Labor force: 2.5 million (1982) wage earners; 90% agriculture, 6% industry and commerce, 4% government

Organized labor: negligible

Government

Official name: Republic of Niger

Type: republic; military regime in power since April 1974

Capital: Niamey

Political subdivisions: 7 departments, 32 arrondissements

Legal system: based on French civil law system and customary law; constitution adopted 1960, suspended 1974; committee appointed January 1984 to "reflect" on a new national charter; has not accepted compulsory ICJ jurisdiction

National holidays: Independence Day, 3 August; Republic Day, 18 December

Branches: executive authority exercised by President Seyni Kountché in the name of the Supreme Military Council (SMC), which is composed of army officers; office of prime minister created January 1983; since November 1983, civilians have held all cabinet portfolios except Defense and Interior, which are held by President Kountché

Government leader: Brig. Gen. Seyni KOUNTCHE, President of Supreme Military Council, Chief of State (since 1974); Hamid ALGABID, Prime Minister (since November 1983)

Suffrage: universal adult

Elections: popular elections currently allowed only for choosing representatives for village Development Councils, which advise on local economic development

Political parties and leaders: political parties banned

Communists: no Communist party; some sympathizers in outlawed Sawaba party

Member of: AfDB, APC, CEAO, EAMA, ECA, ECOWAS, Entente, FAO, G-77, GATT, IAEA, IBRD, ICAO, IDA, IDB—Islamic Development Bank, IFAD, IFC, ILO, IMF, INTELSAT, INTERPOL, IPU, ITU, Lake Chad Basin Commission, Niger River Commission, NAM, OAU, OCAM, OIC, UN, UNESCO, UPU, WHO, WIPO, WMO

Nigeria

Economy

GDP: \$2.0 billion (1982), \$425 per capita; annual real growth rate -0.8% (1970-1980)

Agriculture: commercial—cowpeas, groundnuts, cotton; main food crops—millet, sorghum, rice

Major industries: cement plant, brick factory, rice mill, small cotton gins, oil presses, slaughterhouse, and a few other small light industries; uranium production began in 1971

Electric power: 74,000 kW capacity (1984); 96 million kWh produced (1984), 15 kWh per capita

Exports: \$362 million (f.o.b., 1982); about 75% uranium in 1982, rest livestock, cowpeas, onions, hides, skins; exports understated because much regional trade not recorded

Imports: \$438 million (f.o.b., 1982); petroleum products, primary materials, machinery, vehicles and parts, electronic equipment, pharmaceuticals, chemical products, cereals, foodstuffs

Major trade partners: France (about half), other EC countries, Nigeria, UDEAC countries; US (3.8%, 1981); preferential tariff to EC and franc zone countries

Budget: (1981/82 prov.) revenues, \$234 million; current expenditures, \$190 million; capital expenditures, \$38 million; extrabudgetary expendituresss, \$215 million

Monetary conversion rate: 422.25 Communauté Financière Africaine (CFA) francs=US\$1 (February 1984)

Fiscal year: 1 October-30 September

Communications
Railroads: none

Highways: 8,547 km total; 3,001 km paved bituminous, 2,658 km gravel, 2,888 km unimproved earth

Inland waterways: Niger River navigable 300 km from Niamey to Gaya on the Benin frontier from mid-December through March

Civil air: 3 major transport aircraft

Airfields: 68 total, 62 usable; 7 with permanent-surface runways; 1 with runways 2,440-3,659 m, 19 with runways 1,220-2,439 m

Telecommunications: small system of wire and radio-relay links concentrated in southwestern area; 9,800 telephones (0.2 per 100 popl.); 9 AM, 2 FM, 12 TV stations; 2 Atlantic Ocean satellite stations, 4 domestic antennas

Defense Forces

Branches: Army, Air Force, paramilitary Gendarmerie, paramilitary Republican Guard

Military manpower: males 15-49, 1,408,000; 759,000 fit for military service; about 64,000 reach military age (18) annually



See regional map VII

Land

923,768 km²; more than twice the size of California; 35% forest; 24% arable (13% of total land area under cultivation); 41% desert, waste, urban, or other

Land boundaries: 4,034 km

Water

Limits of territorial waters (claimed): 30 nm (economic, including fishing, 200 nm)

Coastline: 853 km

People

Population: 91,178,000 (July 1985), average annual growth rate 3.4%

Nationality: noun—Nigerian(s); adjective—Nigerian

Ethnic divisions: of the more than 250 tribal groups, the Hausa and Fulani of the north, the Yoruba of the southwest, and the lbos of the southeast comprise 65% of the population; about 27,000 non-Africans

Religion: no exact figures on religious breakdown, but last census (1963) showed Nigeria to be 47% Muslim, 34% Christian, and 18% indigenous beliefs

Language: English (official); Hausa, Yoruba, and Ibo also widely used

Literacy: 25-30%

Nigeria (continued)

Labor force: est. 35-40 million (1983); 55% agriculture; 17% industry, commerce, and services; 15% government

Organized labor: 3.52 million wage earners belong to one of 42 recognized trade unions, which are under a single national labor federation, the Nigerian Labor Congress (NLC)

Government

Official name: Federal Republic of Nigeria

Type: military government since 31 December 1983

Capital: Lagos

Political subdivisions: 19 states, headed by appointed military governors

Legal system: based on English common law, tribal law, and Islamic law

National holiday: Independence Day, 1 October

Branches: ruling Supreme Military Council and Federal Executive Council (cabinet), advisory National Council of State

Government leader: Maj. Gen. Muhammadu BUHARI, Head of the Federal Military Government and Commander in Chief (since December 1983)

Suffrage: none

Elections: last national elections under civilian rule held August-September 1983

Political parties and leaders: all political parties banned after 31 December 1983

Communists: the pro-Communist underground comprises a fraction of the small Nigerian left; leftist leaders are prominent in the country's central labor organization but have little influence on government

Member of: AfDB, APC, Commonwealth, ECA, ECOWAS, FAO, G-77, GATT, IAEA, IBRD, ICAO, ICO, IDA, IFAD, IFC, ILO, IMO, IMF, INTELSAT, INTERPOL, IRC, ISO, ITC, ITU, IWC—International Wheat

Council, Lake Chad Basin Commission, Niger River Commission, NAM, OAU, OPEC, UN, UNESCO, UPU, WHO, WMO, WTO

Economy

GDP: \$67 billion (1982), \$760 per capita; -4.4% growth rate (1983 est.)

Agriculture: main crops—peanuts, cotton, cocoa, rubber, yams, cassava, sorghum, palm kernels, millet, corn, rice; livestock

Fishing: catch 512,000 metric tons (1982); imports nonprocessed and processed fish

Major industries: mining—crude oil, natural gas, coal, tin, columbite; processing industries—oil palm, peanut, cotton, rubber, petroleum, wood, hides, skins; manufacturing industries—textiles, cement, building materials, food products, footwear, chemical, printing, ceramics

Electric power: 3,100,000 kW capacity (1984); 8.146 billion kWh produced (1984), 92 kWh per capita

Exports: \$10.5 billion (f.o.b., 1983); oil (98%), cocoa, palm products, rubber, timber, tin

Imports: \$12.1 billion (f.o.b., 1983); machinery and transport equipment, manufactured goods, chemicals

Major trade partners: UK, EC, US

Budget: (1984) revenues, \$15.1 billion; current expenditures, \$7.0 billion

Monetary conversion rate: .8049 naira=US\$1 (December 1984)

Fiscal year: calendar year

Communications

Railroads: 3,505 km 1.067-meter gauge

Highways: 107,990 km total 30,019 km paved (mostly bituminous surface treatment); 25,411 km laterite, gravel, crushed stone, improved earth; 52,560 km unimproved

Inland waterways: 8,575 km consisting of Niger and Benue rivers and smaller rivers and creeks

Pipelines: 2,042 km crude oil; 120 km natural gas; 3,000 km refined products

Ports: 6 major (Lagos, Port Harcourt, Calabar, Warri, Onne, Sapele), 9 minor

Civil air: 72 major transport aircraft

Airfields: 87 total, 83 usable; 29 with permanent-surface runways; 1 with runways over 3,659 m, 14 with runways 2,440-3,659 m, 20 with runways 1,220-2,439 m

Telecommunications: above-average system limited by poor maintenance; major expansion in progress; radio-relay and cable routes; 155,000 telephones (0.2 per 100 popl.); 37 AM, 9 FM, 34 TV stations; satellite station with Atlantic and Indian Ocean antennas, domestic satellite system with 19 stations; 1 coaxial submarine cable

Defense Forces

Branches: Army, Navy, Air Force

Military manpower: males 15-49, 19,548,000; 11,240,000 fit for military service; 935,000 reach military age (18) annually

Norway



Land

Continental Norway, 324,219 km²; slightly larger than New Mexico; Svalbard, 62,160 km²; Jan Mayen, 373 km²; 21% forest; 3% arable, 2% meadow and pasture; 74% other

Land boundaries: 2,579 km

Water

Limits of territorial waters (claimed): 4 nm (economic, including fishing, 200 nm)

Coastline: mainland 3,419 km; islands 2,413 km (excludes long fjords and numerous small islands and minor indentations, which total as much as 16,093 km overall)

People

Population: 4,160,000 (July 1985), average annual growth rate 0.4%

Nationality: noun—Norwegian(s); adjective—Norwegian

Ethnic divisions: Germanic (Nordic, Alpine, Baltic) and racial-cultural minority of 20,000 Lapps

Religion: 94% Evangelical Lutheran (state church), 4% other Protestant and Roman Catholic, 2% other

Language: Norwegian (official); small Lappand Finnish-speaking minorities

Literacy: 100%

Labor force: 2.024 million (1983); 30.9% services; 19.6% mining and manufacturing; 16.7% commerce; 8.8% transportation; 7.6% construction; 7.2% agriculture, forestry, fishing; 5.7% banking and financial services; 3.3% unemployed

Organized labor: 60% of labor force

Government

Official name: Kingdom of Norway

Type: constitutional monarchy

Capital: Oslo

Political subdivisions: 19 counties, 2 territories, 404 communes, 47 towns

Legal system: mixture of customary law, civil law system, and common law traditions; constitution adopted 1814, modified 1884; Supreme Court renders advisory opinions to legislature when asked; legal education at University of Oslo; accepts compulsory ICJ jurisdiction, with reservations

National holiday: Constitution Day, 17 May

Branches: legislative authority rests jointly with Crown and parliament (Storting—Lagting, upper house; Odelsting, lower house); executive power vested in Crown but exercised by Cabinet responsible to parliament; Supreme Court, 5 superior courts, 104 lower courts

Government leaders: OLAV V, King (since 1957); Kåre WILLOCH, Prime Minister (since September 1981)

Suffrage: universal at age 18 but not compulsory

Elections: held every four years (next in 1985)

Political parties and leaders: Labor, Gro Harlem Brundtland; Conservative, Erling Norvik; Center, Johan J. Jakobsen; Christian People's, Kjell Magne Bondevik; Liberal, Odd Einar Dørum; Socialist Left, Theo Koritzinsky; Norwegian Communist, Hans I. Kleven; Progressive, Carl I. Hagen Voting strength: (1981 election) Labor, 37.3%; Conservative, 31.6%; Christian People's, 9.3%; Center, 6.7%; Socialist Left (Socialist Electoral Alliance), 4.9%; Progressive, 4.5%; Liberal, 3.9%; Red Electoral Alliance, 0.7%; Liberal People's Party (antitax), 0.6%; Norwegian Communist, 0.3%

Communists: 15,500 est.; 5,500 Norwegian Communist Party (NKP); 10,000 Workers Communist Party Marxist-Leninist (AKP-ML, pro-Chinese)

Member of: ADB, Council of Europe, DAC, EC (Free Trade Agreement), EFTA, ESRO (observer), FAO, GATT, IAEA, IBRD, ICAC, ICAO, ICES, ICO, IDA, IEA (associate member), IFAD, IFC, IHO, ILO, IMF, IMO, INTELSAT, INTERPOL, International Lead and Zinc Study Group, IPU, ITU, IWC—International Whaling Commission, IWC—International Wheat Council, NATO, Nordic Council, OECD, UN, UNESCO, UPU, WHO, WIPO, WMO, WSG

Economy

GNP: \$55.1 billion in 1983, \$13,300 per capita; 47.9% private consumption; 19.5% government; 24.5% private investment; net exports of goods and services 8.1%; 1983 growth rate 3.2%, in 1980 prices

Agriculture: animal husbandry predominates; main crops—feed grains, potatoes, fruits, vegetables; 40% self-sufficient; food shortages—food grains, sugar

Fishing: catch 2.5 million metric tons (1982); exports \$750 million (1982)

Major industries: oil and gas, food processing, shipbuilding, wood pulp, paper products, metals, chemicals

Shortages: most raw materials except timber, petroleum, iron, copper, and ilmenite ore; dairy products and fish

Crude petroleum: 20.7 million metric tons produced (1983), exports \$5.6 billion (1983)

Crude steel: 768,000 metric tons produced (1982), 185 kg per capita

Oman

Electric power: 22,915,000 kW capacity (1984); 117.882 billion kWh produced (1984), 28,440 kWh per capita

Exports: \$18.0 billion (f.o.b., 1983); principal items—oil, natural gas, metals, pulp and paper, fish products, ships, chemicals, oil

Imports: \$13.5 million (c.i.f., 1983); principal items—foodstuffs, ships, fuels, motor vehicles, iron and steel, chemical compounds, textiles

Major trade partners: 69% EC (34% UK, 19% FRG, 10% Sweden), 4.3% US (1983)

Aid: donor—bilateral economic commitments (ODA and OOF), \$2.1 billion (1970-82)

Budget: (1982) revenues, \$28.3 billion; expenditures, \$26.6 billion

Monetary conversion rate: 9.1500 kroner=US\$1 (2 January 1985)

Fiscal year: calendar year

Communications

Railroads: 4,257 km 1.435-meter standard gauge; Norwegian State Railways (NSB) operates 4,241 km (2,440 km electrified and 91 km double track); 16 km privately owned and electrified

Highways: 78,116 km total; 17,699 km concrete and bitumen; 19,277 km bituminous treated; 41,140 km gravel, crushed stone, and earth

Inland waterways: 1,577 km; 1.5-2.4 m draft vessels maximum

Pipelines: refined products, 53 km

Ports: 9 major, 69 minor

Civil air: 62 major transport aircraft

Airfields: 96 total, 95 usable; 54 with permanent-surface runways; 12 with runways 2,440-3,659 m, 14 with runways 1,220-2,439 m

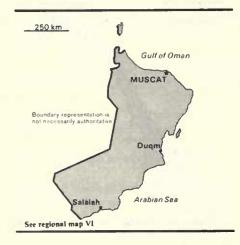
Telecommunications: high-quality domestic and international telephone, telegraph, and telex services; 2.20 million telephones (53.5 per 100 popl.); 8 AM, 806 FM, 1,623 TV stations; 6 coaxial submarine cables; 6 domestic satellite stations

Defense Forces

Branches: Royal Norwegian Army, Royal Norwegian Navy, Royal Norwegian Air Force

Military manpower: males 15-49, 1,048,000; 851,000 fit for military service; 33,000 reach military age (20) annually

Military budget: for fiscal year ending 31 December 1983, \$1.7 billion; about 10.7% of central government budget



Land

About 212,380 km²; about the size of New Mexico; negligible amount forested; remainder desert, waste, or urban

Land boundaries: 1,384 km

Water

Limits of territorial waters (claimed): 12 nm (economic, including fishing, 200 nm)

Coastline: 2,092 km

People

Population: 1,228,000 (July 1985), average annual growth rate 3.9%

Nationality: noun—Omani(s); adjective—Omani

Ethnic divisions: almost entirely Arab, with small Baluchi, Zanzibari, and Indian groups

Religion: 75% Ibadhi Muslim; remainder Sunni Muslim, Sh'ia Muslim, some Hindu

Language: Arabic (official); English, Baluchi, Urdu, Indian dialects

Literacy: 20%

Labor force: 500,000; 50% are non-Omani; est. 60% agriculture

Government

Official name: Sultanate of Oman

Type: absolute monarchy; independent, with strong residual UK influence

Capital: Muscat

Political subdivisions: 1 province (Dhofar), 2 governorates (Musandam and Muscat), and numerous districts (wilayats)

Legal system: based on English common law and Islamic law; no constitution; ultimate appeal to the Sultan; has not accepted compulsory ICJ jurisdiction

Branches: executive—Sultan, who appoints 45-member State Consultative Assembly to advise him; legislative—none; judicial—traditional Islamic judges and a nascent civil court system

National holiday: National Day, 18-19 November

Government leader: QABOOS bin Said, Sultan (since July 1970)

Political parties: none

Other political or pressure groups: outlawed Popular Front for the Liberation of Oman (PFLO), based in South Yemen

Member of: Arab League, FAO, G-77, GCC, IBRD, ICAO, IDA, IDB—Islamic Development Bank, IFAD, IFC, IMF, IMO, INTELSAT, INTERPOL, ITU, NAM, OIC, UN, UNESCO, UPU, WFTU, WHO, WMO

Economy

GNP: \$6.8 billion (1982), \$6,300 per capita est.

Agriculture: based on subsistence farming (fruits, dates, cereals, cattle, camels), fishing

Major industries: petroleum discovery in 1964; production began in 1967; production 1982, 320,000 b/d; pipeline capacity, 400,000 b/d; copper mine and smelter recently opened

Electric power: 984,000 kW capacity (1984); 2.155 billion kWh produced (1984), 1,820 kWh per capita

Exports: \$4.3 billion (f.o.b., 1983), mostly petroleum; nonoil consist mostly of re-exports and some agricultural goods

Imports: \$3.0 billion (c.i.f., 1983), machinery, transportation equipment, manufactured goods, food, livestock, mineral fuels, lubricants

Major trade partners: exports—52% Japan, 30% Europe, 8% US; imports—22% Japan, 19% UK, 18% UAE, 8% US (1983)

Budget: (1983) revenues, \$3.7 billion; expenditures, \$4.3 billion

Monetary conversion rate: .3454 rial=US\$1 (October 1984)

Fiscal year: calendar year

Communications
Railroads: none

Highways: 16,900 km total; 2,200 km bituminous surface, 14,700 km motorable track

Pipelines: crude oil 1,300 km; natural gas 850 km

Ports: 1 major (Qaboos, Rayzut), 3 minor

Civil air: 22 major transport aircraft, including multinationally owned Gulf Air Fleet

Airfields: 123 total, 117 usable; 6 with permanent-surface runways; 1 with runways over 3,659 m, 5 with runways 2,440-3,659 m, 54 with runways 1,220-2,439 m

Telecommunications: fair system of openwire, radio-relay, and radio communications stations; 23,000 telephones (2.2 per 100 popl.); 3 AM, 2 FM, 11 TV stations; 1 Indian Ocean satellite station, 7 domestic satellite stations

Defense Forces

Branches: Army, Navy, Air Force, Royal
Oman Police

Military manpower: males 15-49, 275,000; 157,000 fit for military service

Military budget: for fiscal year ending 31 December 1984, \$1.9 billion; 38.4% of central government budget



Land

803,943 km² (excludes Northern Areas and Azad Kashmir, the Pakistani-controlled parts of the former state of Jammu and Kashmir); larger than Texas; 40% arable, including 24% cultivated; 34% probably mostly waste; 23% unsuitable for cultivation; 3% forested

Land boundaries: 5,900 km

Water

Limits of territorial waters (claimed): 12 nm (economic, including fishing, 200 nm)

Coastline: 1,046 km

People

Population: 99,199,000, excluding Junagardh, Manavadar, Gilgit, Baltistan, and the disputed area of Jammu and Kashmir (July 1985); average annual growth rate 2.6%

Nationality: noun—Pakistani(s); adjective— Pakistani

Ethnic divisions: Punjabi, Sindhi, Pushtan (Pathan), Baluchi

Religion: 97% Muslim, 3% Christian, Hindu, and other

Language: Urdu and English (official); total spoken languages—64% Punjabi, 12% Sindhi, 8% Pushtu, 7% Urdu, 9% Baluchi and other; English is lingua franca

Literacy: 24%

Labor force: 25.24 million (1982 est.); extensive export of labor; 52% agriculture, 21% industry, 8% services, 19% other

Organized labor: negligible

Government

Official name: Islamic Republic of Pakistan

Type: parliamentary, federal republic; military seized power 5 July 1977 and suspended 1973 constitution; President Mohammad Zia-ul-Haq won a special referendum in December 1984 confirming him as president through March 1990; he held parliamentary elections in February 1985 and declared he would end martial law and reinstate an amended constitution after the parliament is seated

Capital: Islamabad

Political subdivisions: four provinces (Baluchistan, North-West Frontier, Punjab, Sind), I territory (Federally Administered Tribal Areas)

Legal system: based on English common law but gradually being transformed to correspond to Koranic injunction; accepts compulsory ICJ jurisdiction, with reservations; President Zia's government has established Islamic Shariat courts paralleling the secular courts and has introduced Koranic punishments for criminal offenses; martial law courts also have jurisdiction to hear civil and criminal cases; common law procedures do not apply

National holiday: Pakistan Day, 23 March

Government leader: Gen. Mohammad ZIA-UL-HAQ, President and Chief Martial Law Administrator (since July 1977)

Suffrage: universal from age 18

Elections: opposition agitation against rigging elections in March 1977 led to military coup; military promised to hold new national and provincial assembly elections in October 1977 but postponed them; in 1979 elections were postponed indefinitely; elections for municipal bodies were held in 1979 and

1983; national elections were held in February 1985; political parties were not permitted to participate

Political parties and leaders: Pakistan People's Party (PPP), Benazin Bhutto (major leader)-opposed to accommodation with Zia; Ghulam Mustapha Jatoi (leading moderate); Tehrik-i-Istiqlal, Asghar Khan; National Democratic Party (NDP), Sherbaz Mazari (formed in 1975 by members of outlawed National Awami Party-NAP-of Abdul Wali Khan, who is de facto NDP leader); all the aforementioned are in the Movement for Restoration of Democracy (MRD), formed in February 1981; Pakistan National Party (PNP), Ghaus Bakhsh Bizenjo (Baluch elements of the former NAP); Jamiat-ul-Ulemai-Pakistan (JUP), Maulana Shah Ahmed Noorani; Pakistan Muslim League (PML)— Pir of Pagaro group; Jamaat-i-Islami (JI), Tofail Mohammed; Jamiat-ul-Ulema-i-Islam (JUI), Fazlur Rahman; political activity restricted but political discussion is permitted

Communists: party membership very small; sympathizers estimated at several thousand; party is outlawed

Other political or pressure groups: military remains dominant political force; Ulema (clergy), industrialists, and small merchants also influential

Member of: ADB, Colombo Plan, FAO, G-77, GATT, IAEA, IBRD, ICAC, ICAO, IDA, IDB—Islamic Development Bank, IFAD, IFC, IHO, ILO, IMF, IMO, INTELSAT, INTERPOL, IRC, ITU, IWC—International Wheat Council, NAM, OIC, Regional Cooperation for Development, UN, UNESCO, UPU, WHO, WFTU, WIPO, WMO, WSG, WTO

Economy

GNP: figures reflect impact of rupee devaluation in 1982; \$31 billion (FY84 est.); \$300 per capita (FY84); real growth 4.6% (FY84)

Agriculture: extensive irrigation; main crops—wheat, rice, sugarcane, cotton

Fishing: catch 337,000 metric tons (1982)

Panama

Major industries: cotton textiles, steel, food processing, tobacco, engineering, chemicals, natural gas

Electric power: 5,068,000 kW capacity (1984); 19.3 billion kWh produced (1984), 200 kWh per capita

Exports: \$2.7 billion (f.o.b., FY84); primarily rice, cotton (raw and manufactured)

Imports: \$6.0 billion (f.o.b., FY84); petroleum (crude and products)

Major trade partners: exports—Iran 16%, US 9%, Japan 8%, Saudi Arabia 7%, UK 5%; imports—Iran 19%, Saudi Arabia 16%, Japan 13.0%, US 11%, UK 6%

Budget: FY83—current expenditures, \$5.3 billion; development expenditures, \$2.2 billion (reflects impact of rupee devaluation)

Monetary conversion rate: 13.48 rupees=US\$1 (FY84 average); in January 1982, the rupee was delinked from the US dollar and floated

Fiscal year: 1 July-30 June

Communications

Railroads: (1984) 8,822 km 1.676-meter broad gauge, 535 km 1.000-meter gauge, and 610 km 0.762-meter narrow gauge; 1,037 km broad gauge double track and 286 km electrified; government owned

Highways: 98,000 km total (1984); 40,000 km paved, 23,000 km gravel, improved earth, and unimproved earth road sand tracks

Inland waterways: negligible

Pipelines: 250 km crude oil; 2,269 km natural gas; 750 km refined products

Ports: 2 major, 4 minor

Civil air: 30 major transport aircraft

Airfields: 114 total, 94 usable; 68 with permanent-surface runways; 1 with runways over 3,659 m, 29 with runways 2,440-3,659 m, 38 with runways 1,200-2,439 m

Telecommunications: good international radiocommunication service over microwave and INTELSAT satellite; domestic radio communications poor; broadcast service good; 314,000 telephones (0.3 per 100 popl.); 27 AM, no FM, 16 TV stations; 1 ground satellite station

Defense Forces

Branches: Army, Air Force, Navy, Civil Armed Forces, National Guards

Military manpower: males 15-49, 23,880,000; 16,251,000 fit for military service; 1,202,000 reach military age (17) annually

Military budget: for fiscal year ending 30 June 1984, \$1.98 billion; about 29% of central government budget

155 km



North Pacific Ocean

See regional map 111

Land

77,080 km²; slightly larger than West Virginia; 24% agricultural land (11% pasture, 9% fallow, 4% crop); 20% exploitable forest; 56% other forest, urban or waste

Land boundaries: 630 km

Water

Limits of territorial waters (claimed): 200 nm (continental shelf, including sovereignty over superjacent waters)

Coastline: 2,490 km

People

Population: 2,038,000 (July 1985), average annual growth rate 1.8%

Nationality: noun—Panamanian(s); adjective—Panamanian

Ethnic divisions: 70% mestizo, 14% West Indian, 10% white, 6% Indian

Religion: over 93% Roman Catholic, 6% Protestant

Language: Spanish (official); 14% speak English as native tongue; many Panamanians bilingual

Literacy: 90%

Labor force: est. 625,000 (January 1982); 45% commerce, finance, and services; 29% agriculture, hunting, and fishing; 10%

manufacturing and mining; 5% construction; 5% transportation and communications; 4% Canal Zone; 1.2% utilities; 2% other; unemployed estimated at 20% (January 1984); shortage of skilled labor but an oversupply of unskilled labor

Organized labor: approximately 15% of labor force (1982)

Government

Official name: Republic of Panama

Type: centralized republic

Capital: Panama

Political subdivisions: 9 provinces, 1 intendancy

Legal system: based on civil law system; constitution adopted in 1972, but major reforms adopted in April 1983; judicial review of legislative acts in the Supreme Court; legal education at University of Panama; accepts compulsory ICJ jurisdiction, with reservations

National holiday: Independence Day, 3 November

Branches: under April 1983 reforms, a President, two Vice Presidents, and a 67-member Legislative Assembly are elected by popular vote for 5-year terms; Supreme Court of Justice is appointed by the Cabinet, subject to legislative approval, for a 10-year period

Government leaders: Nicolás ARDITO BARLETTA, President (since October 1984); Eric Arturo DELVALLE, First Vice President (since October 1984); Roderick ESQUIVEL, Second Vice President (since October 1984)

Suffrage: universal and compulsory over age 18

Elections: seven electoral slates made up of 14 registered political parties were on the May 1984 ballot with the president and other winners decided by simple pluralities; mayoral and municipal elections were held in June 1984

Political parties and leaders: (registered for 1984 presidential and legislative elections) National Democratic Union (UNADE; government coalition)-Democratic Revolutionary Party (PRD, official government party); Republican Party (PR); Liberal Party (PL); Labor Party (PALA); Panamenista Party (PP); Popular Broad Front Party (FRAMPO); Democratic Opposition Alliance (ADO; opposition)—Christian Democratic Party (PDC); Authentic Panamenista Party (PPA); other opposition parties—Popular Nationalist Party (PNP); Popular Action Party (PAPO); People's Party (PdP, Soviet-oriented Communist); Socialist Workers Party (PST); Revolutionary Workers Party (PRT)

Voting strength: in the May 1984 elections the government coalition received 300,748 votes, narrowly defeating the opposition alliance, which received 299,035 votes; UNADE won 45 seats in the 67-member Legislative Assembly, and ADO won the remaining 22 seats

Communists: People's Party (PdP), progovernment mainline Communist party, met requirements for certification as a legal party in 1981; PdP has approximately 35,000 adherents; 1,500 members and sympathizers of rival Fracción movement, which split from PdP in 1974

Other political or pressure groups: National Council of Organized Workers (CONATO); National Council of Private Enterprise (CONEP); Panamanian Association of Business Executives (APEDE)

Member of: FAO, G-77, IADB, IAEA, IBRD, ICAO, ICO, IDA, IFAD, IDB—Inter-American Development Bank, IFC, ILO, IMF, IMO, INTELSAT, INTERPOL, IRC, ITU, IWC—International Whaling Commission, IWC—International Wheat Council, NAM, OAS, PAHO, SELA, UN, UNESCO, UPEB, UPU, WFTU, WHO, WMO, WTO

Economy

GNP: \$4.286 billion (1983), \$2,177 per capita; real growth (1983), 0%

Agriculture: main crops—bananas, rice, sugarcane, coffee, corn; self-sufficient in basic foods

Fishing: catch 337,000 metric tons (1982); exports \$60.2 million (1981)

Major industries: food processing, beverages, petroleum products, construction materials, clothing, paper products

Electric power: 1,100,000 kW capacity (1984); 2.9 billion kWh produced (1984), 1,450 kWh per capita

Exports: \$347 million (f.o.b., 1983); petroleum products, bananas, shrimp, sugar

Imports: \$1.35 billion (f.o.b., 1983); petroleum products, manufactured goods, machinery and transportation equipment, chemicals, foodstuffs

Major trade partners: exports—39% US, 10% Mexico, 7% Switzerland, 5% FRG; imports—31% Japan, 20% US, 5% Venezuela, 5% Mexico (1983)

Aid: economic—US, authorized, including Ex-1m (FY70-83), \$382 million; Western (non-US) countries, ODA and OOF (1970-82), \$414 million; Communist countries (1970-83), \$5 million; military—US (FY70-83), \$23 million

Budget: (1983) revenues, \$906 million; expenditures, \$1.13 billion

Monetary conversion rate: 1 balboa=US\$1 (January 1985)

Fiscal year: calendar year

Communications

Railroads: 278 km total; 78 km 1.524-meter gauge, 200 km 0.914-meter gauge

Highways: 8,530 km total; 2,745 km paved, 3,270 km gravel or crushed stone, 2,515 km improved and unimproved earth

Inland waterways: 800 km navigable by shallow draft vessels; 82 km Panama Canal

Papua New Guinea

Pipelines: refined products, 96 km; crude oil, 130 km

Ports: 2 major (Crístobal and Balboa), 8 minor

Civil air: 16 major transport aircraft

Airfields: 131 total, 128 usable; 42 with permanent-surface runways; 2 with runways 2,440-3,659 m; 16 with runways 1,220-2,439 m

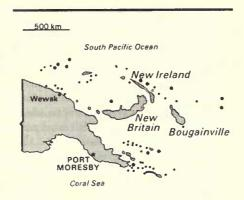
Telecommunications: domestic and international telecom facilities well developed; connection into Central American microwave net; 2 Atlantic Ocean satellite antennas; 213,000 telephones (10.0 per 100 popl.); 72 AM, 30 FM, 14 TV stations; 1 coaxial submarine cable

Defense Forces

Branches: Defense Forces of the Republic of Panama (formerly known as the National Guard) includes military ground forces (still designated National Guard), Panamanian Air Force, National Navy, Panama Canal Defense Force, police force, traffic police/highway patrol, National Department of Investigation, and Department of Immigration

Military manpower: males 15-49, 523,000; 360,000 fit for military service; no conscription

Military budget: for fiscal year beginning 1 January 1985, \$92 million; 3.4% of central government budget



See regional map X

Land

 $461,691~km^2;$ slightly larger than California; 70% forest, 3% cultivated, 2% pasture, 25% other

Land boundaries: 966 km

Water

Limits of territorial waters (claimed): 12 nm (economic including fishing 200 nm)

Coastline: about 5,152 km

People

Population: 3,326,000 (July 1985), average annual growth rate 2.1%

Nationality: noun—Papua New Guinean(s); adjective—Papua New Guinean

Ethnic divisions: predominantly Melanesian and Papuan; some Negrito, Micronesian, and Polynesian

Religion: over half of population nominally Christian (490,000 Catholic, 320,000 Lutheran, other Protestant sects); remainder indigenous beliefs

Language: 715 indigenous languages; pidgin English in much of the country and Motu in Papua region are linguae francae; English spoken by 1-2% of population

Literacy: 32%

Labor force: 1.44 million (1979); 352,500 (1980) in salaried employment; 53% agriculture, 20% government, 17% industry and commerce, 10% services

Government

Official name: Papua New Guinea

Type: independent parliamentary state within Commonwealth recognizing Elizabeth II as head of state

Capital: Port Moresby

Political subdivisions: 19 provinces

Legal system: based on English common law

National holiday: Independence Day, 16 September

Branches: executive—National Executive Council; legislature—House of Assembly (109 members); judiciary—court system consists of Supreme Court of Papua New Guinea and various inferior courts (district courts, local courts, children's courts, wardens' courts)

Government leaders: Sir Kingsford DIBELA, Governor General (since March 1983); Michael Thomas SOMARE, Prime Minister (since August 1982)

Suffrage: universal adult

Elections: preferential-type elections for 109-member House of Assembly every five years, last held in June 1982

Political parties: Pangu Party, People's Progress Party, United Party, Papua Besena, National Party, Melanesian Alliance

Communists: no significant strength

Member of: ADB, ANRPC, CIPEC (associate), Commonwealth, ESCAP (associate), FAO, G-77, GATT (de facto), IBRD, ICAO, IDA, IFAD, IFC, ILO, IMF, IMO, INTELSAT, INTERPOL, ITU, South Pacific Commission, South Pacific Forum, UN, UNESCO, UPU, WHO, WMO

Papua New Guinea

(continued)

Economy

GNP: \$2 billion (1980), \$650 per capita; real growth (1979) 3% est.

Agriculture: main crops—coffee, cocoa, coconuts, timber, tea

Major industries: sawmilling and timber processing, copper mining (Bougainville), fish canning

Electric power: 720,000 kW capacity (1984); 1.6 billion kWh produced (1984), 477 kWh per capita

Exports: \$960.0 million (f.o.b., 1979); copper, coconut products, coffee beans, cocoa, copra, timber

Imports: \$935.5 million (c.i.f., 1979)

Major trade partners: Australia, UK, Japan

Aid: economic—Australia, \$1,158 million committed (1976-81); World Bank group (1968-September 1969), \$14.8 million committed; US, including Ex-Im (FY70-83), \$125 million; other Western countries, ODA and OOF bilateral commitments (1980-82), \$4.2 billion

Budget: (1983) expenditures, \$1.02 million

Monetary conversion rate: .8658 kina=US\$1 (February 1984)

Fiscal year: calendar year

Communications Railroads: none

Highways: 19,200 km total; 640 km paved, 10,960 km gravel, crushed stone, or stabilized soil surface, 7,600 km unimproved earth

Inland waterways: 10,940 km

Parts: 5 principal, 9 minor

Civil air: about 15 major transport aircraft

Airfields: 535 total, 436 usable; 15 with permanent-surface runways; 2 with runways 2,440-3,659 m; 37 with runways 1,220-2,439 m

Telecommunications: Papua New Guinea telecom services are adequate and are being improved; facilities provide radiobroadcast, radiotelephone and telegraph, coastal radio, aeronautical radio and international radiocommunication services; submarine cables extend from Madang to Australia and Guam; 45,274 telephones (1.5 per 100 popl.); 31 AM, no FM, or TV stations

Defense Forces

Branches: Papua New Guinea Defense Force

Military manpower: males 15-49, 800,000; about 443,000 fit for military service

Supply: dependent on Australia

Military budget: for fiscal year ending 31 December 1984, \$29.4 million; about 3% of central government budget

Paraguay



Land

406,750 km²; the size of California; 52% forest; 24% meadow and pasture; 22% urban, waste, and other; 2% crop

Land boundaries: 3,444 km

People

Population: 3,722,000 (July 1985), average annual growth rate 2.7%

Nationality: noun—Paraguayan(s); adjective—Paraguayan

Ethnic divisions: 95% mestizo (Spanish and Indian), 5% white and Indian

Religion: 97% Roman Catholic; Mennonite and other Protestant denominations

Language: Spanish (official) and Guarani

Literacy: 81%

Labor force: 1.1 million (1983 est.); 44% agriculture; 34% industry and commerce, 18% services, 4% government; unemployment rate 15% (1984)

Organized labor: about 5% of labor force

Government

Official name: Republic of Paraguay

Type: republic; under authoritarian rule

Capital: Asunción

Political subdivisions: 19 departments and the national capital

Legal system: based on Argentine codes, Roman law, and French codes; constitution promulgated 1967; judicial review of legislative acts in Supreme Court; legal education at National University of Asunción and Catholic University of Our Lady of the Assumption; does not accept compulsory ICJ jurisdiction

National holiday: Independence Day, 14 May

Branches: President heads executive; bicameral legislature (Senate, Chamber of Deputies); judiciary headed by Supreme Court

Government leader: Gen. (Ret.) Alfredo STROESSNER, President (since May 1954)

Suffrage: universal; compulsory between ages of 18-60

Elections: President and Congress elected together every five years (last election February 1983)

Political parties and leaders: Colorado Party, Juan Ramón Chaves; Authentic Radical Liberay Party (PLRA), Miguel Angel Martínez Yaryes; Christian Christian Democratic Party (PDC), Alfredo Rojas León; Febrerista Revolutionary Party (PRF), Euclides Acevedo; Liberal Party (PL), Joaquín Burgos; Popular Colorado Movement (MOPOCO), Miguel Angel González Casabianca; Radical Liberal Party (PLR), Percio Franco

Voting strength: (February 1983 general election) 90% Colorado Party, 5.6% Radical Liberal Party, 3.2% Liberal Party; Febrerista Party boycotted elections

Communists: Oscar Creydt faction and Miguel Angel Soler faction (both illegal); est. 3,000 to 4,000 party members and sympathizers in Paraguay, very few are hard core; party in exile is small and deeply divided

Other political or pressure groups: Popular Colorado Movement (MoPoCo) led by Epifanio Méndez, in exile; National Accord includes MoPoCo and Febrerista, Radical Liberal, and Christian Democratic Parties

Member of: FAO, G-77, IADB, IAEA, IBRD, ICAO, ICO, IDA, IDB—Inter-American Development Bank, IFAD, IFC, ILO, IMF, INTELSAT, INTERPOL, IPU, IRC, ITU, LAIA, OAS, SELA, UN, UNESCO, UPU, WHO, WMO, WSG

Economy

GDP: \$2.5 billion (1984), \$700-900 per capita (depending on exchange rate); 7% public consumption; 66% private consumption (1983), 28% gross domestic investment, 4-5% real growth rate (1980); real growth rate 1982, -2%

Agriculture: main crops—oilseeds, cotton, wheat, manioc, sweet potatoes, tobacco, corn, rice, sugarcane; self-sufficient in most foods

Major industries: meat packing, oilseed crushing, milling, brewing, textiles, light consumer goods, cement

Electric power: 1,100,000 kW capacity (1984); 2.9 billion kWh produced (1983), 800 kWh per capita

Exports: \$326 million (f.o.b., 1983); cotton, oilseeds, meat products, tobacco, timber, coffee, essential oils, tung oil

Imports: \$551 million (f.o.b., 1983); fuels and lubricants, machinery and motors, motor vehicles, beverages and tobacco, foodstuffs

Major trade partners: exports—21% Brazil, 14% Netherlands, 12% Argentina, 12% FRG, 9% US, 7% Switzerland, 2% Japan; imports—28% Brazil, 19% Argentina, 7% FRG, 6% US, 5% Japan, 5% UK (1983)

Aid: economic bilateral commitments, US (FY70-83) \$151 million, other Western countries, ODA and OOF (1970-82) \$490 million; military commitments (FY70-83), US \$18 million

Budget: (1983 est.) revenues, \$494 million; expenditures, \$741 million

Monetary conversion rate: 240 guaranies=US\$1 (October 1984)

Fiscal year: calendar year

Communications

Railroads: 970 km total; 440 km 1.435-meter standard gauge, 60 km 1.000-meter gauge, 470 km various narrow gauge (privately owned)

Highways: 21,960 km total; 1,788 km paved, 474 km gravel, and 19,698 km earth

Inland waterways: 3,100 km

Ports: 1 major (Asunción), 9 minor (all river)

Civil air: 4 major transport aircraft

Airfields: 884 total, 769 usable; 6 with permanent-surface runways; 2 with runway 2,440-3,659 m, 27 with runways 1,220-2,439 m

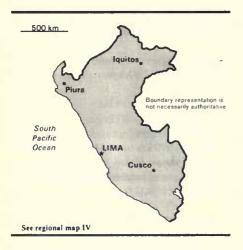
Telecommunications: principal center in Asunción, fair intercity microwave net; 64,300 telephones (2.0 per 100 popl.); 35 AM, 21 FM, 5 TV stations; I Atlantic Ocean satellite station

Defense Forces

Branches: Paraguayan Army, Paraguayan Navy, Paraguayan Air Force

Military manpower: males 15-49, 885,000; 703,000 fit for military service; 43,000 reach military age (17) annually

Military budget: for fiscal year ending 31 December 1984, \$128.4 million; 14.4% of central government budget



Land

1,285,216 km² (other estimates range as low as 1,248,380 km²); five-sixths the size of Alaska; 55% forest; 14% meadow and pasture; 2% crop; 29% urban, waste, or other

Land boundaries: 6,131 km

Water

Limits of territorial waters (claimed): 200 nm

Coastline: 2,414 km

People

Population: 19,532,000 (July 1985), average annual growth rate 2.4%

Nationality: noun—Peruvian(s); adjective—Peruvian

Ethnic divisions: 45% Indian; 37% mestizo (white-Indian); 15% white; 3% black, Japanese, Chinese, and other

Religion: predominantly Roman Catholic

Language: Spanish and Quechua (official), Aymara

Literacy: est. 72%

Labor force: 5.6 million (1980); 41% government and other services, 40% agriculture, 19% industry and mining; unemployment about 9% (1983 est.)

Organized labor: about 40% of salaried workers (1983 est.)

Government

Official name: Republic of Peru

Type: republic

Capital: Lima

Political subdivisions: 23 departments with limited autonomy plus constitutional Province of Callao

Legal system: based on civil law system; 1979 constitution reestablished civilian government with a popularly elected president and bicameral legislature; legal education at the National Universities in Lima, Trujillo, Arequipa, and Cuzco; has not accepted compulsory ICJ jurisdiction

National holiday: Independence Day, 28 July

Branches: executive, judicial, bicameral legislature (Senate, Chamber of Deputies)

Government leader: Fernando BELAUNDE Terry, President (since July 1980); Luis PERCOVICH Roca, Prime Minister (since October 1984)

Suffrage: universal over age 18

Elections: elections for president and congress held every five years; elections for a civilian government were held on 18 May 1980, with the new government installed in July 1980; election for president and congress to be held on 14 April 1985 with a possible second round runoff in May 1985 for president if no candidate gets a majority; new government to be inaugurated on 28 July 1985

Political parties and leaders: Popular Action Party (AP), Fernando Belaúnde Terry; American Popular Revolutionary Alliance (APRA), Alan García; Popular Christian Party (PPC), Luis Bedoya Reyes; United Left (IU), Alfonso Barrantes Voting strength: (1980 presidential election) 45% AP, 27% APRA, 10% PPC

Communists: Communist Party of Peru (PCP), pro-Soviet, 2,000; pro-Chinese (2 factions) 1,200

Member of: Andean Pact, AIOEC, ASSIMER, CIPEC, FAO, G-77, GATT, IADB, IAEA, IATP, IBRD, ICAO, ICO, IDA, IDB—Inter-American Development Bank, IFAD, IFC, ILO, INTERPOL, IMF, IMO, INTELSAT, International Lead and Zinc Study Group, ISO, ITU, IWC—International Wheat Council, LAIA, NAM, OAS, PAHO, SELA, UN, UNESCO, UPU, WFTU, WHO, WMO, WSG, WTO

Economy

GNP: \$16.3 billion (1983 est.), \$875 per capita; 71% private consumption, 15% public consumption, 17% gross investment; $\pm 3\%$ net foreign balance (1982); real growth rate (1983), $\pm 11.8\%$

Agriculture: main crops—wheat, potatoes, beans, rice, barley, coffee, cotton, sugarcane; imports—wheat, meat, lard and oils, rice, corn

Fishing: catch 3.452 million metric tons (1982); exports—oil, other products, \$331 million (1979); meal, \$202 million (1982)

Major industries: mining of metals, petroleum, fishing, textiles and clothing, food processing, cement, auto assembly, steel, shipbuilding, metal fabrication

Electric power: 3,675,000 kW capacity (1984); 12.7 billion kWh produced (1984), 663 kWh per capita

Exports: \$3.0 billion (f.o.h., 1983); copper, fish and fish products, copper, silver, iron, cotton, sugar, lead, zinc, petroleum, coffee

Imports: \$2.2 billion (f.o.b., 1983); foodstuffs, machinery, transport equipment, iron and steel semimanufactures, chemicals, pharmaceuticals

Major trade partners: exports—36% US, 15% Japan, 5% UK, 3% Italy, 3% Germany, 3% France, 3% Belgium (1983); imports—

Philippines

40% US, 8% Japan, 8% Germany, 4% France, 3.5% Italy (1983)

Budget: 1982—revenues, \$3.6 billion; expenditures, \$4.3 billion

Monetary conversion rate: 2394.27 soles=US\$1 (February (1984)

Fiscal year: calendar year

Communications

Railroads: 1,876 km total; 1,576 km 1.435meter standard gauge, 300 km 0.914-meter gauge

Highways: 56,645 km total; 6,030 km paved, 11,865 km gravel, 14,610 km improved earth, 24,140 km unimproved earth

Inland waterways: 8,600 km of navigable tributaries of Amazon River system and 208 km Lake Titicaca

Pipelines: crude oil, 800 km; natural gas and natural gas liquids. 64 km

Ports: 7 major, 25 minor

Civil air: 27 major transport aircraft

Airfields: 241 total, 232 usable; 31 with permanent-surface runways; 2 with runways over 3,659 m, 24 with runways 2,440-3,659 m, 42 with runways 1,220-2,439 m

Telecommunications: fairly adequate for most requirements; nationwide radio-relay system; 1 Atlantic Ocean satellite station, 12 domestic antennas; 519,600 telephones (2.8 per 100 popl.); 212 AM, 20 FM, 73 TV stations

Defense Forces

Branches: Peruvian Army, Navy, and Air Force

Military manpower: males 15-49, 4,681,000; 3,172,000 fit for military service; 182,000 reach military age (20) annually

Military budget: for fiscal year ending 31 December 1984, \$1,134.0 million; 6.7% of estimated GDP



Land

 $300,440~\rm km^2$; slightly larger than Nevada; 53% forest, 30% arable, 5% pasture, 12% other

Water

Limits of territorial waters (claimed): 0-300 nm (under an archipelago theory, waters within straight lines joining appropriate points of outermost islands are considered internal waters; waters between these baselines and the limits described in the Treaty of Paris, 10 December 1898, the US-Spain Treaty of 7 November 1900, and the US-UK Treaty of 2 January 1930 are considered to be the territorial sea); economic, including fishing, 200 nm

Coastline: about 22,540 km

People

 $\begin{tabular}{ll} Population: 56,808,000 (July 1985), average annual growth rate 2.3% \end{tabular}$

Nationality: noun—Filipino(s); adjective—Philippine

Ethnic divisions: 91.5% Christian Malay, 4% Muslim Malay, 1.5% Chinese, 3% other

Religion: 83% Roman Catholic, 9% Protestant, 5% Muslim, 3% Buddhist and other

Language: Pilipino (based on Tagalog) and English (both official)

Literacu: about 88%

Labor force: 17.8 million (1982 est); 47% agriculture, 20% industry and commerce, 13.5% services, 10% government, 9.5% other

Government

Official name: Republic of the Philippines

Type: republic

Capital: Manila (de facto), Quezon City (designated)

Political subdivisions: 72 provinces and 61 chartered cities

Legal system: based on Spanish, Islamic, and Anglo-American law; parliamentary constitution passed 1973; constitution amended in 1981 to provide for French-style mixed presidential-parliamentary system; judicial review of legislative acts in the Supreme Court; legal education at University of the Philippines, Ateneo de Manila University, and 71 other law schools; accepts compulsory ICJ jurisdiction, with reservations; martial law lifted in January 1981

National holiday: Independence Day, 12 June

Branches: constitution provides for unicameral legislature (Batasang Pambansa) and a strong executive branch under President and Prime Minister; judicial branch headed by Supreme Court with descending authority in a three-tiered system of local, regional trial, and intermediate appellate courts

Government leader: Ferdinand Edralin MARCOS, President (since 1965); César VIRATA, Prime Minister (since 1981)

Suffrage: universal and compulsory

Elections: next provincial elections (for governors and mayors) scheduled for May 1986

Political parties: national parties are Marcos's New Society Party (KBL); UNIDO, a coalition of moderate opposition groups; and the Liberals, Nacionalistas, and PDP-Laban; prominent regional parties include the Mindanao Alliance and the Pusyon Visaya

Poland

Communists: the Communist Party of the Philippines (CPP) controls about 16,000 armed insurgents; not recognized as legal party; a second Communist party, the Philippine Communist Party (PKP), has quasi-legal status

Member of: ADB, ASEAN, ASPAC, Colombo Plan, ESCAP, FAO, G-77, GATT, IAEA, IBRD, ICAO, IDA, IFAD, IFC, IHO, ILO, IMF, IMO, INTELSAT, INTERPOL, IPU, IRC, ISO, ITU, UN, UNESCO, UPU, WFTU, WHO, WIPO, WMO, WTO

Economy

GNP: \$32.093 billion (1984 prelim.), \$630 per capita; -5.5% real growth, 1984 prelim.

Agriculture: main crops—rice, corn, coconut, sugarcane, bananas, abaca, tobacco

Fishing: catch 1.8 million metric tons (1982)

Major industries: textiles, pharmaceuticals, chemicals, wood products, food processing, electronics assembly

Electric power: 6,486,000 kW capacity (1984); 23 billion kWh produced (1984), 414 kWh per capita

Exports: \$5.348 billion (f.o.b., 1984 prelim.); coconut products, sugar, logs and lumber, copper concentrates, bananas, garments, nickel, electrical components, gold

Imports: \$5.928 billion (f.o.b., 1984 prelim.); petroleum, industrial equipment, wheat

Major trade partners: (1983) exports—36% US, 20% Japan; imports—23% US, 17% Japan

Budget: (1983) revenues, \$4.1 billion; expenditures, \$4.8 billion (capital expenditures, \$.9 billion), deficit, \$.7 billion

Monetary conversion rate: (floating) 19.855 pesos=US\$1 (December 1984); 16.698 pesos=US\$1 (average 1984)

Fiscal year: calendar year

Communications

Railroads: total rehabilitation of 474 km 1.067-meter gauge underway; 378 km operable (1982); 34% government owned Highways: 152,800 km total (1980); 27,800 km paved; 73,000 km gravel, crushed stone, or stabilized soil surface; 52,000 km unimproved earth

Inland waterways: 3,219 km; limited to shallow-draft (less than 1.5 m) vessels

Pipelines: refined products, 357 km

Ports: 10 major, numerous minor

Civil air: approximately 53 major transport aircraft

Airfields: 338 total, 289 usable; 68 with permanent-surface runways; 9 with runways 2,440-3,659 m, 49 with runways 1,220-2,439 m

Telecommunications: good international radio and submarine cable services; domestic and interisland service adequate; 707,000 telephones (1.28 per 100 popl.); 267 AM stations, including 6 US; 55 FM stations; 33 TV stations, including 4 US; submarine cables extended to Hong Kong, Guam, Singapore, Taiwan, and Japan; tropospheric-scatter link to Taiwan; 2 international ground satellite stations; 11 domestic satellite stations

Defense Forces

Branches: Army, Navy, Air Force, Marine Corps, Constabulary—Integrated National Police

Military manpower: males 15-49, 14,232,000; 10,087,000 fit for military service; about 597,000 reach military age (20) annually

Supply: limited small arms and small arms ammunition, small patrol craft production; licensed assembly of transport aircraft; most other materiel obtained from US; naval ships and equipment from Australia, Japan, Italy, Singapore, US, and Italy; aircraft and helicopters from West Germany, US, Italy, and the Netherlands

Military budget: for fiscal year ending 31 December 1985, \$404.5 million; about 13.5% of central government budget



Land

312,612 km²; smaller than New Mexico; 49% arable, 27% forest, 14% other agricultural, 10% other

Land boundaries: 3,090 km

Water

Limits of territorial waters (claimed): 12 nm (6 nm contiguous zone claimed in addition to the territorial sea; fishing 200 nm, lateral limits based on geographical coordinates)

Coastline: 491 km

People

Population: 37,236,000 (July 1985), average annual growth rate 0.9%

Nationality: noun—Pole(s); adjective—Polish

Ethnic divisions: 98.7% Polish, 0.6% Ukrainian, 0.5% Byelorussian, less than 0.05% Jewish, 0.2% other

Religion: 95% Roman Catholic (about 75% practicing), 5% Uniate, Greek Orthodox, Protestant, and other

Language: Polish, no significant dialects

Literacy: 98%

Labor force: 19.3 million; 27% agriculture, 32% industry, 41% other nonagricultural (1980)

Organized labor: new government trade unions formed following dissolution of Solidarity and all government unions in October 1982

Government

Official name: Polish People's Republic

Type: Communist state

Capital: Warsaw

Political subdivisions: 49 provinces

Legal system: mixture of Continental (Napoleonic) civil law and Communist legal theory; constitution adopted 1952; court system parallels administrative divisions with Supreme Court, composed of 104 justices, at apex; no judicial review of legislative acts; legal education at seven law schools; has not accepted compulsory ICJ jurisdiction

National holiday: National Liberation Day, 22 July

Branches: unicameral legislative (Sejm), executive, judicial system dominated by parallel Communist party apparatus

Government leaders: Army Gen. Wojciech JARUZELSKI, Chairman of Council of Ministers (Premier; since February 1981); Henryk JABŁOŃSKI, Chairman of Council of State (President; since March 1972)

Suffrage: universal and compulsory over age 18

Elections: parliamentary and local government every four years; March 1984 election postponed until mid-1985

Dominant political party and leader: Polish United (Communist) Workers' Party (PZPR), Wojciech Jaruzelski, First Secretary (since October 1981)

Voting strength: (March 1980 election) 98.87% voted for Communist-approved single slate

Communists: 2.2 million (1984)

Other political or pressure groups: United Peasant Party (ZSL), Democratic Party (SD), progovernment pseudo-Catholic Pax Association and Christian Social Association, Catholic independent Znak group; powerful Roman Catholic Church, Patriotic Movement of National Rebirth (PRON)

Member of: CEMA, FAO, GATT, 1AEA, 1CAO, ICES, IHO, Indochina Truce Commission, IMO, International Lead and Zinc Study Group, 1PU, ISO, 1TC, ITU, Korea Truce Commission, UN, UNESCO, UPU, WFTU, WHO, Warsaw Pact, W1PO, WMO, WTO

Economy

GNP: \$203.7 billion in 1983 (1982 dollars), \$5,570 per capita; 1983 growth rate 3.8%

Agriculture: self-sufficient for minimum requirements; main crops—grain, sugar beets, oilseed, potatoes, exporter of livestock products and sugar; importer of grains

Fishing: catch 715,000 metric tons (1983)

Major industries: machine building, iron and steel, extractive industries, chemicals, shipbuilding, food processing

Crude steel: 16.2 million metric tons produced (1983), about 441 kg. per capita

Electric power: 28,173,000 kW capacity (1984); 131 billion kWh produced (1984), 3,550 kWh per capita

Exports: \$16.703 billion (f.o.b., 1983); 46.3% machinery and equipment; 29.1% fuels, raw materials, and semimanufactures; 11.1% light industrial products, 8.1% agricultural and food products; 5.4% other (1983)

Imports: \$16.023 billion (f.o.b., 1982); 25.7% machinery and equipment; 39.1% fuels, raw materials, and semimanufactures; 11.4% agricultural and food products; 6.4% light industrial products, 17.4% other (1983)

Major trade partners: \$32.726 billion (1983); 64% with Communist countries, 36% with West

Monetary conversion rate: 138 złotys=US\$1 (February 1984)

Fiscal year: same as calendar year

Communications

Railroads: 27,176 km total; 23,969 km 1.435-meter standard gauge, 397 km 1.534-meter broad gauge, 2,810 km narrow gauge; 8,843 km double track; 3,828 km electrified; government owned (1983)

Highways: 291,166 km total; 67,537 km concrete, asphalt, stone block; 114,904 km crushed stone, gravel; 116,675 km earth (1982)

Inland waterways: 4,040 km navigable rivers and canals (1983)

Pipelines: 4,000 km for natural gas; 1,600 km for crude oil; 322 km for refined products

Freight carried: rail—414.5 million metric tons (1983), 118.1 billion metric ton/km (1983); highway—1,397.2 million metric tons, 34.0 billion metric ton/km (1983); waterway—14.28 million metric tons, 1.5 billion metric ton/km (1983)

Ports: 4 major (Gdańsk, Gdynia, Szczecin, Świnoujście), 12 minor (1979); principal inland waterway ports are Gliwice, Wrołcaw, and Warsaw (1979)

Defense Forces

Branches: Polish People's Army, Internal Defense Forces, National Territorial Defense, National Air Defense Forces, Air Force Command, Navy

Military manpower: males 15-49, 9,397,000; 7,460,000 fit for military service; 256,000 reach military age (19) annually

Ships: 4 submarines, 1 principal surface combatant, 1 patrol combatant, 23 amphibious warfare ships, 23 mine warfare ships, 50 coastal patrol-river/roadstead craft, 19 amphibious warfare craft, 26 mine warfare craft, 3 underway replenishment ships, 5 fleet support ships, 10 other auxiliaries

Military budget: announced for fiscal year ending 31 December 1984, 211.9 billion złotys; 8.7% of total budget



Land

Portugal, 92,082 km², including the Azores and Madeira Islands; slightly smaller than Indiana; 48% arable; 31% forest; 6% meadow and pasture 5% waste, urban, inland water, or other

Land boundaries: 1,207 km

Water

Limits of territorial waters (claimed): 12 nm (economic, including fishing, 200 nm)

Coastline: 860 km; excludes Azores (708 km) and Madeira (225 km)

People

Population: 10,045,000 (July 1985), including the Azores and Madeira Islands; average annual growth rate 0.5%

Nationality: noun—Portuguese (sing. and pl.); adjective—Portuguese

Ethnic divisions: homogeneous Mediterranean stock in mainland, Azores, Madeira Islands; citizens of black African descent who immigrated to mainland during decolonization number less than 100,000

Religion: 97% Roman Catholic, 1% Protestant sects, 2% other

Language: Portuguese

Literacy: 80%

Labor force: 4.6 million (1983); 37% services, 36% industry, 27% agriculture; unemployment, 10.2% (June 1984)

Organized labor: about 45% of Portuguese labor is organized; the Communist-dominated General Confederation of Portuguese Workers—National Intersindical (CGTP-IN) represents about half of the unionized labor force; its main competition, the General Workers Union (UGT), is organized by the Socialists and Social Democrats and represents a little less than half of unionized labor

Government

Official name: Portuguese Republic

Type: republic, first government under new constitution formed July 1976

Capital: Lisbon

Political subdivisions: 18 districts in mainland Portugal; Portugal's two autonomous regions, the Azores and Madeira Islands, have 4 districts (3 of them in the Azores); Macau, Portugal's remaining overseas territory, was granted broad executive and legislative autonomy in February 1976; Portugal has not officially recognized the unilateral annexation of Portuguese Timor by Indonesia

Legal system: civil law system; constitution adopted April 1976 and revised October 1982; the Constitutional Tribunal reviews the constitutionality of legislation; legal education at Universities of Lisbon and Coimbra; accepts compulsory ICJ jurisdiction, with reservations

National holiday: 25 April

Branches: executive with President and Prime Minister; unicameral legislature (popularly elected Assembly of the Republic); independent judiciary

Government leaders: Gen. António dos Santos Ramalho EANES, President (since June 1976); Mário SOARES, Prime Minister (since June 1983)

Suffrage: universal over age 18

Elections: national elections for Assembly of the Republic normally to be held every four years; Assembly elections held April 1983; national election for President to be held every five years, second constitutional president elected in December 1980; local elections to be held every three years, last elections in December 1982

Political parties and leaders: Portuguese Socialist Party (PS), Mário Soares; Social Democratic Party (PSD), formerly the Popular Democratic Party (PPD), Rui Machete; Social Democratic Center (CDS), Francisco Lucas Pires; Portuguese Communist Party (PCP), Alvaro Cunhal; Party of Democratic Renewal (PRD), Herminio Martinho

Voting strength: (1983 parliamentary election) Socialists, 36.3%; Social Democrats, 27.0%; Center Democrats, 12.4%; Communists (in a front coalition called the United Peoples Alliance—APU), 18.2%; (1982 local elections) Democratic Alliance (AD), which consists primarily of the PSD and the CDS, 41%; PS, 32.0%; APU, 21.5%

Communists: Portuguese Communist Party claims membership of 200,753 (December 1983)

Member of: Council of Europe, EFTA, FAO, GATT, IAEA, IATP, IBRD, ICAC, ICAO, ICES, ICO, IDB—Inter-American Development Bank, IEA, IFAD, IFC, IHO, ILO, IMF, IMO, INTELSAT, INTERPOL, IOOC, IRC, ISO, ITU, IWC—International Wheat Council, NATO, OECD, UN, UNESCO, UPU, WHO, WIPO, WMO, WSG

Economy

GNP: \$20.7 billion (1983); 15% government consumption, 69% private consumption; 30% fixed capital formation; -1% change in stocks; -13% net exports; real growth rate -0.5% (1983)

Agriculture: generally underdeveloped; main crops—grains, potatoes, olives, grapes for wine; deficit foods—sugar, grain, meat, fish, oilseed

Fishing: catch 315,277 metric tons (1982)

Qatar

Major industries: textiles and footwear; wood pulp, paper, and cork; metalworking; oil refining; chemicals; fish canning; wine

Crude steel: 668,833 tons produced (1982), 69 kg per capita

Electric power: 5,115,000 kW capacity (1984); 16.555 billion kWh produced (1984), 1,648 kWh per capita

Exports: \$4.5 billion (f.o.b., 1983); principal items—cotton textiles, cork and cork products, canned fish, wine, timber and timber products, resin, machinery, and appliances

Imports: \$8.0 billion (c.i.f., 1983); principal items—petroleum, cotton, industrial machinery, iron and steel, chemicals

Major trade partners: 58% EC, 6% US, 2% Communist countries, 20% other developed countries, 12% less developed countries

Aid: economic authorizations—US, including Ex-lm, \$1.5 billion (FY70-83); other Western countries (ODA and OOF), \$686 million (1970-82); military authorizations—US, \$367 million (FY70-83)

Budget: (1983) expenditures, \$9.7 billion; revenues, \$8.8 billion; deficit, \$0.9 billion

Monetary conversion rate: 160.85 escudos=US\$1 (October 1984)

Fiscal year: calendar year

Communications

Railroads: 3,602 km total: state-owned Portuguese Railroad Co. (CP) operates 2,830 km 1.665-meter gauge (432 km electrified and 426 km double track), 760 km meter gauge (1.000 m); 12 km (1.435-meter gauge) electrified, double, nongovernment owned

Highways: 57,499 km total; 49,537 km paved (bituminous, gravel, and crushed stone), including 140 km of limited-access divided highway; 7,962 km improved earth; plus an additional 4,100 km of unimproved earth roads (motorable tracks)

Inland waterways: 820 km navigable; relatively unimportant to national economy, used by shallow-draft craft limited to 297 metric ton cargo capacity

Pipelines: crude oil, 11 km.

Ports: 7 major, 34 minor

Civil air: 34 major transport aircraft

Airfields (including Azores and Madeira Islands): 69 total, 66 usable; 35 with permanent-surface runways; 2 with runways over 3,659 m, 9 with runways 2,440-3,659 m, 12 with runways 1,220-2,439 m

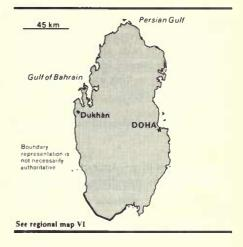
Telecommunications: facilities are generally adequate; 1.57 million telephones (14.0 per 100 popl.); 47 AM, 55 FM, 66 TV stations; 5 submarine cables; 3 Atlantic Ocean satellite antennas (on mainland and Azores)

Defense Forces

Branches: Army, Navy, Air Force

Military manpower: males 15-49, 2,418,000; 1,979,000 fit for military service; 90,000 reach military age (20) annually

Military budget: for fiscal year ending 31 December 1984, \$690 million; about 10.2% of central government budget



Land

About 11,000 km²; smaller than Connecticut; negligible forest; mostly desert, waste, or urban

Land boundaries: 56 km

Water

Limits of territorial waters (claimed): 3 nm (fishing, 200 nm)

Coastline: 563 km

People

Population: 301,000 (July 1985), average annual growth rate 3.4%

Nationality: noun—Qatari(s); adjective— Qatari

Ethnic divisions: 40% Arab, 18% Pakistani, 18% Indian, 10% Iranian

Religion: 95% Muslim

Language: Arabic (official); English is commonly used as second language

Literacy: 40%

Labor force: 104,000 (1983); 85% non-Qatari in private sector

Government

Official name: State of Qatar

Type: traditional monarchy; independence declared in 1971

Reunion

Capital: Doha

Legal system: discretionary system of law controlled by the ruler, although civil codes are being implemented; Islamic law is significant in personal matters; a constitution was promulgated in 1970

National holiday: Independence Day, 3 September

Branches: executive—Amir and Council of Ministers; legislature—State Advisory Council

Government leader: Khalifa bin Hamad Al THANI, Amir and Prime Minister (since February 1972)

Suffrage: no specific provisions for suffrage laid down

Elections: constitution calls for elections for part of State Advisory Council, a consultative body, but no elections have been held

Political parties and leaders: none

Other political or pressure groups: a few small clandestine organizations are active

Member of: Arab League, FAO, G-77, GATT (de facto), GCC, IBRD, ICAO, IDB— Islamic Development Bank, IFAD, ILO, IMF, IMO, INTELSAT, INTERPOL, ITU, NAM, OAPEC, OIC, OPEC, UN, UNESCO, UPU, WHO, WIPO, WMO

Economy

GNP: \$7.6 billion (1983); \$27,000 per capita (1983)

Agriculture: farming and grazing on small scale; commercial fishing increasing in importance; most food imported; rice and dates staple diet

Major industries: oil production and refining; crude oil production averaged 295,000 b/d (1983); oil revenues accrued \$1.8 billion (est.) in FY83, representing 75% of government revenue

Electric power: capacity 1,316,000 kW (1984); 4.149 billion kWh produced (1984), 14,250 kWh per capita

Exports: \$3.3 billion (f.o.b., 1983), of which petroleum accounted for \$3.0 billion

Imports: \$1.5 billion (c.i.f., 1983)

Budget: (FY83) revenues, \$3.8 billion; expenditures, \$3.7 billion

Monetary conversion rate: 3.64 Qatar riyals=US\$1 (October 1984)

Fiscal year: 1 April-31 March

Communications
Railroads: none

Highways: 840 km total; 490 km bituminous; 350 km gravel; undetermined mileage of earth tracks

Pipelines: crude oil, 235 km; natural gas, 360 km

Ports: 2 major (Ad Dawhah, Umm Said), 1 minor

Airfields: 3 total, 3 usable; 2 with permanentsurface runways, 1 with runways over 3,659 m, 2 with runways 1,220-2,439 m

Civil air: 3 major transport aircraft

Airfields: 4 total, 3 usable; 3 with permanentsurface runways; 1 with runways over 3,659 m, 2 with runways 1,220-2,439 m

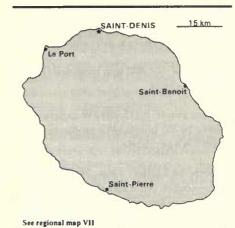
Telecommunications: modern system center in Doha; 70,000 telephones (26.1 per 100 popl.); 1 Atlantic Ocean and 1 Indian Ocean satellite station; tropospheric scatter to Bahrain; radio-relay to Saudi Arabia; 2 AM, 1 FM, 3 TV stations

Defense Forces

Branches: Army, Sea Arm, Air Force, Police Department

Military manpower: males 15-49, 128,000; 69,000 fit for military service

Military budget: for fiscal year ending 31 December 1978, \$157 million; 7.3% of central government budget



Land

2,512 km²; about three times the size of New York City; two-thirds of island extremely rugged, consisting of volcanic mountains; 48,600 hectares (less than one-fifth of the land) under cultivation

Water

Limits of territorial waters (claimed): 12 nm

Coastline: 201 km

People

Population: 537,000 (July 1985), average annual growth rate 1.1%

Nationality: noun—Reunionese (sing. and pl.); adjective—Reunionese

Ethnic divisions: most of the population is of thoroughly intermixed ancestry of French, African, Malagasy, Chinese, Pakistani, and Indian origin

Religion: 94% Roman Catholic

Language: French (official); Creole widely used

Literacy: over 80% among younger generation

Labor force: primarily agricultural workers; high seasonal unemployment

Government

Official name: Department of Reunion

Type: overseas department of France; represented in French Parliament by three deputies and two senators

Capital: Saint-Denis

Legal system: French law

Branches: Reunion is administered by a Prefect appointed by the French Minister of Interior, assisted by a Secretary General and an elected 36-man General Council; in 1974 France created an elected 45-member Regional Assembly to coordinate economic and social development policies; in 1981 both the General Council and the Regional Assembly received greater authority for fiscal policy

Government leader: Michel BLANGY, Commissioner of the Republic (since February 1984)

Suffrage: universal adult

Elections: last municipal and General Council elections in 1983; parliamentary election June 1981; Regional Assembly election February 1983

Political parties and leaders: Reunion Communist Party (RCP), Paul Verges; Popular Movement for the Liberation of Reunion, Georges Sinamale; other political candidates affiliated with metropolitan French parties, which do not maintain permanent organizations on Reunion

Voting strength: (parliamentary election 1981) Union for French Democracy Rally for the Republic coalition elected two deputies; the Socialists elected one deputy; in the 1983 Regional Assembly election, leftist parties received 45.7% of the vote

Communists: Communist Party small but has support among sugarcane cutters and the minuscule Popular Movement for the Liberation of Reunion (MPLR) and in Le Port District

Member of: WFTU

Economy GNP: not available

Agriculture: cash crops—almost entirely sugarcane, small amounts of vanilla and perfume plants; food crops—tropical fruit and vegetables, manioc, bananas, corn, market garden produce, some tea, tobacco, and coffee; food crop inadequate, most food needs imported

Major industries: 12 sugar processing mills, rum distilling plants, cigarette factory, 2 tea plants, fruit juice plant, canning factory, a slaughterhouse, and several small shops producing handicraft items

Electric power: 180,000 kW capacity (1984); 570 million kWh produced (1984), 1,065 kWh per capita

Exports: \$128 million (f.o.b., 1980); 90% sugar, 5% rum and molasses, 4% perfumes essences, 1% vanilla and tea

Imports: \$871 million (c.i.f., 1980); manufactured goods, food, beverages, tobacco, machinery and transportation equipment, raw materials and petroleum products

Major trade partners: France and Mauritius

Aid: economic commitments—Western (non-US) countries, ODA and OOF (1970-81), \$4.0 billion

Monetary conversion rate: 7.974 French francs=US\$1 (31 October 1983)

Fiscal year: probably calendar year

Communications Railroads; none

Highways: 2,745 km total; 2,168 km paved, 300 km gravel, crushed stone, or stabilized earth

Ports: 1 major (Port des Galets)

Civil air: 1 major transport aircraft

Airfields: 2 total, 2 usable; 2 with permanentsurface runways; 1 with runways 2,440-3,659 m, 1 with runways 1,220-2,439 m Telecommunications: adequate system for needs; modern open-wire line and radio-relay network; principal center Saint-Denis; radiocommunication to Comoros Islands, France, Madagascar; new radio relay route to Mauritius; 71,500 telephones (14.0 per 100 popl.); 2 AM, 9 FM stations; 1 TV station with 17 relay transmitters; 1 Indian Ocean satellite station

Defense Forces

Military manpower: males 15-49, 155,000; 81,000 fit for military service; 7,000 reach military age (18) annually



Land

237,499 km²; slightly smaller than Oregon; 44% arable, 27% forest, 19% other agricultural, 10% other

Land boundary: 2,969 km

Water

Limits of territorial waters (claimed): 12 nm

Coastline: 225 km

People

Population: 22,772,000 (July 1985), average annual growth rate 0.5%

Nationality: noun—Romanian(s); adjective—Romanian

Ethnic divisions: 88.1% Romanian; 7.9% Hungarian; 1.6% German; 2.4% Ukrainian, Serb, Croat, Russian, Turk, and Gypsy

Religion: 80% Romanian Orthodox; 6% Roman Catholic; 4% Calvinist, Lutheran, Jewish, Baptist, and other

Language: Romanian, Hungarian, German

Literacy: 98%

Labor force: 10.5 million (1983); 37.8% industry, 29.2% agriculture, 33% other nonagricultural (1983)

Government

Official name: Socialist Republic of Romania

Type: Communist state

Capital: Bucharest

Political subdivisions: 40 counties, city of Bucharest has administrative status equal to a county

Legal system: mixture of civil law system and Communist legal theory that increasingly reflects Romanian traditions; constitution adopted 1965; legal education at University of Bucharest and two other law schools; has not accepted compulsory ICJ jurisdiction

National holiday: Liberation Day, 23 August

Branches: Presidency; Council of Ministers; the Grand National Assembly, under which is Office of Prosecutor General and Supreme Court; Council of State

Government leaders: Nicolae CEAUŞESCU, President of the Socialist Republic (head of state; since 1967); Constantin DĂSCĂ-LESCU, Prime Minister (since May 1982)

Suffrage: universal and compulsory over age 18

Elections: elections held every five years for Grand National Assembly deputies and local people's councils

Political parties and leaders: Communist Party of Romania only functioning party, Nicolae Ceauşescu, Secretary General (since March 1965)

Voting strength: (1980 election) overall participation reached 99.99%; of those registered to vote (15,631,351), 98.52% voted for party candidates

Communists: 3,400,000 (November 1984)

Member of: CEMA, FAO, G-77, GATT, IAEA, IBRD, ICAO, IFAD, ILO, IMF, IMO, INTERPOL, IPU, ITC, ITU, UN, UNESCO, UPU, Warsaw Pact, WFTU, WHO, WIPO, WMO, WTO

Economy

GNP: \$109.7 billion in 1983 (1983 dollars), \$4,860 per capita; 1983 real growth rate, 1.1%

Agriculture: net exporter; main crops—corn, wheat, oilseed; livestock—cattle, hogs, sheep; consumer and food supplies weak

Fishing: catch 244,000 metric tons (1982)

Major industries: mining, forestry, construction materials, metal production and processing, chemicals, machinebuilding, food processing

Shortages: iron ore, coking coal, metallurgical coke, cotton fibers, natural rubber

Crude steel: 12.6 million metric tons produced (1983), 559 kg per capita

Electric power: 17,805,000 kW capacity (1984); 71.647 billion kWh produced (1984), 3,160 kWh per capita

Exports: \$11.0 billion (f.o.b., 1983); 31.8% machinery and equipment; 23.7% fuels, minerals, and metals; 16.2% manufactured consumer goods; 13.5% agricultural materials and forestry products; 14.8% other (1981)

Imports: \$8.7 billion (f.o.b. 1983); 31.8% machinery and equipment; 23.7% fuels, minerals, and metals; 11.6% agricultural and forestry products; 3.9% manufactured consumer goods; 10.1% other (1981)

Major trade partners: \$19.7 billion in 1983; 51% non-Communist countries, 49% Communist countries (1982)

Monetary conversion rate: 23.2 lei=US\$1 (October 1984)

Fiscal year: calendar year

Communications

Railroads: 11,110 km total; 10,506 km 1.435-meter standard gauge, 559 km narrow gauge, 45 km broad gauge; 2,367 km electrified, 2,424 km double track; government owned (1980)

Rwanda

Highways: 73,364 km total; 29,228 km concrete, asphalt, stone block; 38,880 km asphalt treated, gravel, crushed stone; 5,256 km other (1980)

Inland waterways: 1,660 km (1980)

Pipelines: 2,735 km crude oil; 1,429 km refined products; 6,400 km natural gas

Freight carried: rail—274.6 million metric tons, 75.5 billion metric ton/km (1980); highway—451.2 million metric tons, 11.7 billion metric ton/km (1980); waterway—12.3 million metric tons, 2.3 billion metric ton/km (1980)

Ports: 4 major (Constanța, Galați, Brăila, Mangalia), 7 minor; principal inland waterway ports are Giurgiu, Turnu Severin, and Orsova

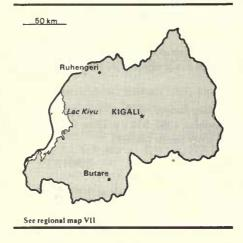
Defense Forces

Branches: Romanian People's Army, Security Troops; Patriotic Guard, Air and Air Defense Forces, Romanian Navy

Military manpower: males 15-49, 5,637,000; 4,757,000 fit for military service; 187,000 reach military age (20) annually

Ships: 3 patrol combatants, 6 mine warfare ships, 81 coastal patrol-river/roadstead craft, 30 mine warfare craft, 2 material support ships, 2 fleet support ships, 4 other auxiliaries

Military budget: announced for fiscal year ending 31 December 1984, 11.7 billion lei; about 3.8% of total budget



Land

26,338 km²; the size of Maryland; almost all arable land; about 33% cultivated; about 33% pasture

Land boundaries: 877 km

People

Population: 6,246,000 (July 1985), average annual growth rate 3.7%

Nationality: noun—Rwandan(s); adjective— Rwandan

Ethnic divisions: 85% Hutu, 14% Tutsi, 1% Twa (Pygmoid)

Religion: 65% Catholic, 9% Protestant, 1% Muslim, rest indigenous beliefs

Language: Kinyarwanda and French official; Kiswahili used in commercial centers

Literacy: 37%

Labor force: 2.7 million (1983); 93% agriculture, 3% industry and commerce, 3% government, 1% services

Government

Official name: Republic of Rwanda

Type: republic; presidential system in which military leaders hold key offices; new constitution adopted 17 December 1978

Capital: Kigali

Political subdivisions: 10 prefectures, subdivided into 143 communes

Legal system: based on German and Belgian civil law systems and customary law; judicial review of legislative acts in the Supreme Court; has not accepted compulsory ICJ jurisdiction

National holiday: Independence Day, 1 July

Branches: executive (President, 16-member Cabinet); unicameral legislative (National Development Council); judiciary (4 senior courts, magistrates)

Government leader: Maj. Gen. Juvénal HABYARIMANA, President and Head of State (since 1973)

Suffrage: universal adult

Elections: national elections, including constitutional referendum and presidential plebiscite, held December 1978; National Development Council elected and President reelected in December 1983

Political parties and leaders: National Revolutionary Movement for Development (MRND), General Habyarimana (officially a "development movement," not a party)

Communists: no Communist party

Member of: AfDB, EAMA, FAO, G-77, GATT, IBRD, ICAO, ICO, IDA, IFAD, IFC, ILO, IMF, INTERPOL, IPU, ITU, NAM, OAU, OCAM, UN, UNESCO, UPU, WHO, WMO, WTO

Economy

GDP: \$1.537 billion (1983), \$270 per capita; real growth rate (1984 est.), 2.9%

Agriculture: cash crops—mainly coffee, tea, some pyrethrum; main food crops—bananas, cassava; stock raising; self-sufficiency declining; country imports foodstuffs

Rwanda (continued)

Major industries: mining of cassiterite (tin ore) and wolfram (tungsten ore), agricultural processing, and production of beer, soft drinks, soap, furniture, shoes, plastic goods, textiles, cigarettes

Electric power: 42,000 kW capacity (1984); 132 million kWh produced (1984), 22 kWh per capita

Exports: \$114 million (f.o.b., 1983 est.); mainly coffee, tea, cassiterite, wolfram, pyrethrum

Imports: \$182 million (c.i.f., 1983 est.); textiles, foodstuffs, machines, equipment

Major trade partners: US, Belgium, FRG, Kenya

External debt: \$225 million (1983), external debt ratio 4.5% (1983)

Budget: (1983 est.) revenues, \$161.5 million; current expenditures, \$164.3 million; development expenditures, \$30.6 million

Monetary conversion rate: 100.96 Rwanda francs=US\$1 (August 1984)

Fiscal year: calendar year

Communications Railroads: none

Highways: 5,688 km total; 460 km paved, 1,725 km gravel and/or improved earth, remainder unimproved

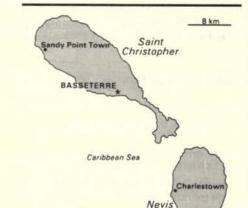
Inland waterways: Lake Kivu navigable by shallow draft barges and native craft

Civil air: 1 major transport aircraft

Airfields: 8 total, 8 usable; 2 with permanentsurface runways; 1 with runways 2,440-3,659 m, 2 with runways 1,220-2,439 m

Telecommunications: fair system with lowcapacity radio-relay system centered on Kigali; 4,600 telephones (0.1 per 100 popl.); 2 AM, 5 FM, no TV stations; SYMPHONIE satellite station, 1 Indian Ocean satellite station

St. Christopher and Nevis



Defense Forces

Branches: Army, paramilitary, Gendarmerie

Military manpower: males 15-49, 1,334,000; 676,000 fit for military service; no conscription

Military budget: for fiscal year ending 31 December 1983, \$34.4 million; 14% of central government budget

Land

261 km2; about one-third the size of New York City: 40% arable, 33% waste and built on, 17% forest, 10% pasture

Water

Limits of territorial waters (claimed): 12 nm (economic, including fishing, 200 nm)

Coastline: 135 km

See regional map III

People

Population: 44,000 (July 1985), average annual growth rate -0.3%

Ethnic divisions: mainly of African Negro descent

Nationality: noun-Kittsian(s), Nevisian(s); adjective-Kittsian, Nevisian

Religion: Anglican, other Protestant sects, Roman Catholic

Language: English

Literacy: 80%

Labor force: 20,000 (1981)

Organized labor: 6,700

Government

Official name: Federation of St. Christopher and Nevis

Type: independent state within Commonwealth, recognizing Elizabeth II as Chief of State

Capital: Basseterre, St. Christopher; Charlestown, Nevis

Political subdivisions: 11 districts

Legal system: based on English common law; constitution of 1960; highest judicial organ is Court of Appeal of Leeward and Windward Islands

Branches: legislative, 11-member popularly elected House of Assembly; executive, Cabinet headed by Prime Minister; separate Nevis Island Legislature and Nevis Island Assembly headed by Premier

Government leaders: Dr. Kennedy Alphonse SIMMONDS, Prime Minister (since 1980); Clement Athelston ARRINDELL, Governor General (since 1981)

Suffrage: universal adult suffrage

Elections: at least every five years; last election held June 1984

Political parties and leaders: St. Christopher-Nevis Labor Party (SKNLP), Lee Moore; People's Action Movement (PAM), Kennedy Simmonds; Nevis Reformation Party (NRP), Simeon Daniel

Voting strength: (June 1984 election) House of Assembly—PAM, 6 seats; SKNLP, 2 seats; NRP, 3 seats

Communists; none known

Member of: CARICOM, Commonwealth, IBRD, ISO, OAS, UN

Economy

GNP: \$41.6 million (1982), \$950 per capita; 3.9% real growth in 1982

Agriculture: main crops—sugar on St. Christopher, cotton on Nevis

Major industries: sugar processing, tourism, cotton, salt, copra

Electric power: 13,500 kW capacity (1984); 30 million kWh produced (1984), 682 kWh per capita

Exports: \$30.6 million (1983); sugar

Imports: \$47.3 million (1983); foodstuffs, manufactures, fuel

Major trade partners: exports—50% US, 35% UK; imports—21% UK, 17% Japan, 11% US (1973)

Aid: economic—bilateral commitments, including Ex-Im, from Western (non-US) countries (1970-81), \$15 million; no military aid

Budget: (1982) revenues, \$23 million; expenditures, \$23 million

Monetary conversion rate: 2.70 East Caribbean dollars=US\$1 (February 1984)

Communications

Railroads: 58 km 0.760-meter narrow gauge on St. Christopher for sugarcane

Highways: 300 km total; 125 km paved, 125 km otherwise improved, 50 km unimproved earth

Ports: 1 major—Basseterre, St. Christopher, and 1 minor—Charlestown, Nevis

Civil air: no major transport aircraft

Airfields: 2 total, 2 usable; 2 with permanentsurface runways; 1 with runways 2,440-3,659 m

Telecommunications: good interisland VHF/UHF/SHF radio connections and international link via Antigua and St. Martin; about 2,400 telephones (5.0 per 100 popl.); 2 AM, 5 TV stations

Defense Forces

Branches: Royal St. Christopher-Nevis Police Force



Land

619 km²; about one-fifth the size of Rhode Island; 50% arable, 23% wasteland and built on, 19% forest, 5% unused but potentially productive, 3% pasture

Water

Limits of territorial waters (claimed): 3 nm (fishing 12 nm)

Coastline: 158 km

People

 $\begin{tabular}{ll} Population: 122,000 (July 1985), average annual growth rate 1.1% \\ \end{tabular}$

Nationality: noun—St. Lucian(s); adjective—St. Lucian

Ethnic divisions: 90.3% African descent, 5.5% mixed, 3.2% East Indian, 0.8% Caucasian

Religion: 90% Roman Catholic, 7% Protestant, 3% Church of England

Language: English (official), French patois

Literacy: 78%

Labor force: 45,000 (1979); 43.4% agriculture, 38.9% services, 17.7% industry and commerce; 13% unemployment (1979)

Organized labor: 20% of labor force

St. Lucia (continued)

Government

Official name: St. Lucia

Type: independent state within Commonwealth, recognizing Elizabeth II as Chief of State

Capital: Castries

Political subdivisions: 16 parishes

Legal system: based on English common law; constitution of 1960; highest judicial body is Court of Appeal of Leeward and Windward Islands

Branches: bicameral legislative (Senate, House of Assembly); executive, Cabinet headed by Prime Minister

Government leaders: John G. M. COMP-TON, Prime Minister (since February 1975); Sir Allen LEWIS, Governor General (since December 1982)

Suffrage: universal adult over age 18

Elections: every five years; last election held May 1982

Political parties and leaders: United Workers' Party (UWP), John Compton; St. Lucia Labor Party (SLP), Julian Hunte; Progressive Labor Party (PLP), George Odlum

Voting strength: (1982 election) House of Assembly—UWP, 14 seats; SLP, 2 seats; PLP, 1 seat

Communists: negligible

Member of: CARICOM, FAO, G-77, GATT (de facto), IBRD, IC AO, IDA, IFAD, IFC, ILO, IMF, IMO, NAM, OAS, PAHO, UN, UNE SCO, UPU, WFTU, WHO, WMO

Economy

GDP: \$141.4 million (1983), \$1,190 per capita; 3.1% real GDP growth (1982)

Agriculture: main crops—bananas, coconuts, sugar, cocoa spices Major industries: garments, electronic components, beverages, corrugated boxes, tourism, lime processing, tropical agriculture

Shortages: food, machinery, capital goods

Electric power: 18,500 kW capacity (1984); 56 million kWh produced (1984), 467 kWh per capita

Exports: \$42.07 million (f.o.b., 1982); bananas, cocoa

Imports: \$119 million (c.i.f., 1982); foodstuffs, machinery and equipment, fertilizers, petroleum products

Major trade partners: exports—49% UK, 9% Barbados; imports—36% US, 19% UK, 10% Trinidad and Tobago (1979)

Aid: economic—bilateral commitments, ODA and OOF, Western (non-US) countries, (1970-81), \$34 million; no military aid

Budget: (1982 proj.) revenues, \$47 million; expenditures, \$56 million

Monetary conversion rate: 2.70 East Caribbean dollars=US\$1 (February 1984)

Communications Railroads: none

Highways: 760 km total; 500 km paved; 260 km otherwise improved

Ports: 1 major (Castries), 1 minor

Civil air: 2 major transport aircraft

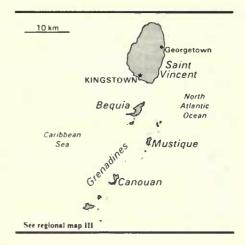
Airfields: 2 total, 2 usable; 2 with permanentsurface runways, 1 with runways 2,440-3,659 m, 1 with runways 1,220-2,439

Telecommunications: fully automatic telephone system with 9,500 telephones (8.0 per 100 popl.); direct radio-relay link with Martinique and St. Vincent; interisland troposcatter link to Barbados; 3 AM stations, 1 TV station

Defense Forces

Branches: Royal St. Lucia Police Force

St. Vincent and The Grenadines



Land

389 km² (including northern Grenadines); about twice the size of Washington, D.C.; 50% arable, 44% forest, 3% pasture, 3% waste and built on

Water

Limits of territorial waters (claimed): 3 nm (fishing 12 nm)

Coastline: 84 km

People

Population: 102,000 (July 1985), average annual growth rate 1.4%

Nationality: noun—St. Vincentian(s) or Vincentian(s); adjectives—St. Vincentian or Vincentian

Ethnic divisions: mainly of African Negro descent; remainder mixed, with some white, East Indian, Carib Indian

Religion: Anglican, Methodist, Roman Catholic

Language: English, some French patois

Literacy: 82%

Labor force: 61,000 (1979 est.); about 20% unemployed (1978)

Organized labor: 10% of labor force

San Marino

Government

Official name: St. Vincent and the Grenadines

Type: independent state within Commonwealth

Capital: Kingstown

Legal system: based on English common law; constitution of 1960; highest judicial body is Court of Appeal of Leeward and Windward Islands

Branches: unicameral legislature (House of Assembly), judiciary (Supreme Court)

Government leaders: James "Son" MITCH-ELL, Prime Minister (since 1984); Joseph Lambert EUSTACE, Governor General (since February 1985)

Suffrage: universal adult at age 18

Elections: every five years; most recent 18 July 1984

Political parties and leaders: New Democratic Party (NDP), James "Son" Mitchell; St. Vincent Labor Party (SVLP), Hudson Tannis; Progressive Democratic Party (PDP), Randolph Russell; People's Democratic Movement (PDM), Parnel Campbell and Kenneth John; People's Political Party (PPP), Clive Tannis; United People's Movement (UPM), Renwick Rose and Oscar Allen; Movement for National Unity (MNU), Ralph Gonsalves

Voting strength: (1984 election) House of Assembly—NDP, 9 seats; SVLP, 4 seats

Member of: CARICOM, FAO, G-77, GATT (de facto), IMF, IMO, OAS, UN, UPU, WFTU

Economy

GNP: \$69.6 million (1981), \$628 per capita; 2% real growth in 1982

Agriculture: bananas, arrowroot

Major industries: food processing

Electric power: 10,000 kW capacity (1984); 22 million kWh produced (1984), 220 kWh per capita

Exports: \$32.7 million (f.o.b., 1982 est.); bananas, arrowroot, copra

Imports: \$61.6 million (c.i.f., 1982 est.); foodstuffs, machinery and equipment, chemicals and fertilizers, minerals and fuels

Major trade partners: exports*—75% UK, 13% Trinidad and Tobago (1979); imports 30% UK, 20% Trinidad and Tobago, 9% Canada, 9% US (1976)

Aid: economic—bilateral economic commitments, ODA and OOF, from Western (non-US) countries, (1970-81), \$25 million; no military aid

Budget: (1982) revenues, \$25 million; expenditures, \$36 million

Monetary conversion rate: 2.70 East Caribbean dollars=US\$1 (February 1984)

Communications Railroads: none

Highways: approx. 1,000 km total; 300 km paved; 400 km improved; 300 km unimproved

Ports: 1 major (Kingstown), 1 minor

Civil air: no major transport aircraft

Airfields: 6 total, 6 usable; 3 with permanentsurface runways, 1 with runways 1,220-2,439 m

Telecommunications: island—wide fully automatic telephone system with 6,050 sets (4.6 per 100 popl.); VHF/UHF interisland links to Barbados and the Grenadines; new SHF links to Grenada and St. Lucia; 2 AM stations

Defense Forces

Branches: Royal St. Vincent and the Grenadines Police Force



Land

62 km²; about one-third the size of Washington, D.C.; 74% cultivated, 22% meadow and pasture, 4% built on

Land boundaries: 34 km

People

Population: 23,000 (July 1985), average annual growth rate 1.6%

Nationality: noun—Sanmarinese (sing. and pl.); adjective—Sanmarinese

Religion: Roman Catholic

Language: Italian

Literacy: 97%

Labor force: approx. 4,300

Organized labor: Democratic Federation of Sanmarinese Workers (affiliated with ICFTU) has about 1,800 members; Communist-dominated General Federation of Labor, 1,400 members

Government

Official name: Republic of San Marino

Type: republic (dates from 4th century A.D.); in 1862 the Kingdom of Italy concluded a treaty guaranteeing the independence of San Marino; although legally sovereign, San Marino is vulnerable to pressure from the Italian Government

San Marino (continued)

Capital: San Marino

Political subdivisions: San Marino is divided into 9 castles"—Acquaviva, Borgo Maggiore, Chiesanuova, Dogmanano, Faetano, Fiorentino, Monte Giardino, San Marino, Serravalle

Legal system: based on civil law system with Italian law influences; electoral law of 1926 serves some of the functions of a constitution; has not accepted compulsory ICJ jurisdiction

National holiday: Anniversary of the Liberation of the Republic, 5 February

Branches: the Grand and General Council is the legislative body elected by popular vote; its 60 members serve five-year terms; Council in turn elects two Captains-Regent who exercise executive power for term of six months, the Congress of State whose members head government administrative departments, and the Council of Twelve, the supreme judicial body; actual executive power is wielded by the Secretary of State for Foreign Affairs and the Secretary of State for Internal Affairs

Government leaders: Giordano Bruno REFFI (Socialist), Secretary of State for Foreign and Political Affairs and for Information (since July 1978); Alvaro SELVA (Communist), Secretary of State for Internal Affairs and Justice (since July 1978); Dr. Emilio DELLA BALDA (Unitary Socialist), Secretary of State for Budget, Finance, and Planning (since July 1978)

Suffrage: universal (since 1960)

Elections: elections to the Grand and General Council required at least every five years; last election was held 29 May 1983

Political parties and leaders: Christian Democratic Party (DCS), Clara Boscaglia; Social Democratic Party (PSDS), Alvaro Casali; Socialist Party (PSS), Remy Giacomini; Communist Party (PCS), Umberto Barulli; Unitary Socialist Party (PSU), Emilio Della Balda; Committee for the Defense of the Republic (CDR), leader unknown

Voting strength: (1983 election) 42.1% DCS, 24.4% PCS, 14.8% PSS, 13.9% PSU, 2.9% PSDS

Communists: approx. 300 members (number of sympathizers cannot be determined); the PCS, in conjunction with the PSS, PSU, and PSDS, has led the government since 1978

Other political parties or pressure groups: political parties influenced by policies of their counterparts in Italy; the two Socialist parties are not united

Member of: ICJ, International Institute for Unification of Private Law, International Relief Union, ITU, IRC, UNESCO, UPU, WFTU, WHO, WTO; observer status in NAM

Economy

Principal economic activities of San Marino are farming, livestock raising, light manufacturing, and tourism; the largest share of government revenue is derived from the sale of postage stamps throughout the world and from payments by the Italian Government in exchange for Italy's monopoly in retailing tobacco, gasoline, and a few other goods; main problem is finding additional funds to finance badly needed water and electric power systems expansions

Agriculture: principal crops are wheat (average annual output about 4,400 metric tons/year) and grapes (average annual output about 700 metric tons/year); other grains, fruits, vegetables, and animal feedstuffs are also grown; livestock population numbers roughly 6,000 cows, oxen, and sheep; cheese and hides are most important livestock products

Electric power: power supplied by Italy (1984)

Manufacturing: consists mainly of cotton textile production at Serravalle, brick and tile production at Dogane, cement production at Acquaviva, Dogane, and Fiorentino, and pottery production at Borgo Maggiore; some tanned hides, paper, candy, baked goods, Moscato wine, and gold and silver souvenirs are also produced

Foreign transactions: dominated by tourism; in summer months 20,000 to 30,000 foreigners visit San Marino every day; several hotels and restaurants have been built in recent years to accommodate them; remittances from Sanmarinese abroad also represent an important net foreign inflow; commodity trade consists primarily of exchanging building stone, lime, wood, chestnuts, wheat, wine, baked goods, hides, and ceramics for a wide variety of consumer manufactures

Monetary conversion rate: 1704.0 Italian lire=US\$1 (January 1984)

Communications
Railroads: none


Highways: about 104 km

Civil air: no major transport aircraft

Airfields: none

Telecommunications: automatic telephone system serving 7,700 telephones (25.7 per 100 popl.); no radiobroadcasting or television facilities

Sao Tome and Principe



Land

963 km² (Sao Tome, 855 km² and Principe, 109 km²; including small islets of Pedras Tinhosas); slightly larger than New York City

Water

Limits of territorial waters: 12 nm (economic, including fishing, 200 nm)

Coastline: estimated 209 km

People

Population: 88,000 (July 1985), average annual growth rate 0.8%

Nationality: noun—Sao Tomean(s); adjective—Sao Tomean

Ethnic divisions: mestiço, angolares (descendents of Angolan slaves), forros (descendents of freed slaves), servicais (contract laborers from Angola, Mozambique, and Cape Verde), tongas (children of servicais born on the islands), and Europeans (primarily Portuguese)

Religion: Roman Catholic, Evangelical Protestant, Seventh Day Adventist

Language: Portuguese (official)

Literacy: est. 50%

Labor force: most of population engaged in subsistence agriculture and fishing; some unemployment, but labor shortages on plantations and for skilled work

Government

Official name: Democratic Republic of Sao Tome and Principe

Type: republic

Capital: São Tomé

Legal system: based on Portuguese law system and customary law; constitution adopted December 1975; has not accepted compulsory ICJ jurisdiction

National holidays: Martyr's Day, 4 February; Independence Day, 12 July; Armed Forces Day, first week in September (varies); Farmer's Day, 30 September

Branches: President heads the government assisted by a cabinet of ministers; unicameral legislature (elected National Popular Assembly)

Government leader: Dr. Manuel Pinto DA COSTA, President (since 1975)

Suffrage: universal for age 18 and over

Elections: da Costa reelected May 1980 by Popular Assembly; Assembly elections held March-April 1980

Political parties and leaders: Movement for the Liberation of Sao Tome and Principe (MLSTP), Manuel Pinto da Costa

Communists: no Communist party, probably a few sympathizers

Member of: AfDB, FAO, G-77, GATT (de facto), IBRD, ICAO, IDA, IFAD, IMF, ITU, NAM, OAU, UN, UNESCO, UPU, WHO, WMO

Economy

GDP: \$30 million (1981 est.); per capita income \$300(1981 est.); average annual growth rate 10% (1981 est.)

Agriculture: cash crops—cocoa, copra, coconuts, coffee, palm oil, bananas

Fishing: catch 2,700 metric tons (1982)

Major industries: light construction, shirts, soap, beer, fisheries, shrimp processing

Electric power: 4,300 kW capacity (1984); 7 million kWh produced (1984), 78 kWh per capita

Exports: \$8.8 million (f.o.b., 1981 est.); mainly cocoa (90%), copra (7%), coffee, palm oil

Imports: \$20.0 million (f.o.b., 1981 est.); food products, machinery and electrical equipment, fuels

Major trade partners: main partner Netherlands, followed by Portugal, US, and FRG

Aid: economic commitments—Western (non-US) countries, ODA and OOF (1970-81), \$583 million; US (FY77-83), \$2.7 million; Communist countries (1970-83), \$23 million

Budget: (1981 est.) central government budget \$22.0 million; (1979 est.) revenues, \$15.7 million; current expenditures, \$10.4 million; capital expenditures, \$9.1 million

Monetary conversion rate: 46.2051 dobra=US\$1 (December 1984)

Fiscal year: calendar year

Communications

Ports: 1 major (São Tomé), 1 minor

Civil air: 2 major transport aircraft

Airfields: 2 total, 2 usable; 2 with permanentsurface runways; 2 with runways 1,220-2,439 m

Telecommunications: minimal system; 1500 telephones (1.7 per 100 popl.); 1 AM, 2 FM, no TV stations; 1 Atlantic Ocean satellite ground station

Defense Forces
Branches: Army, Navy

Saudi Arabia



Land

Estimated at about 2,149,690 km² (boundaries undefined and disputed); one-third the size of the US; 98% desert, waste, or urban; 1% agricultural; 1% forest

Land boundaries: 4,537 km

Water

Limits of territorial waters (claimed): 12 nm (plus 6 nm "necessary supervision zone")

Coastline: 2,510 km

People

Population: 11,152,000 (July 1985), average annual growth rate 3.3%

Nationality: noun—Saudi(s); adjective— Saudi Arabian or Saudi

Ethnic divisions: 90% Arab, 10% Afro-Asian

Religion: 100% Muslim

Language: Arabic

Literacy: 52%

Labor force: about one-third (one-half foreign) of population; 45% commerce, services, government, and other; 30% agriculture; 15% construction; 5% industry; 5% oil and mining

Government

Official name: Kingdom of Saudi Arabia

Type: monarchy

Capital: Riyadh; Foreign Ministry and foreign diplomatic representatives located in Riyadh

Political subdivisions: 14 provinces

Legal system: based on Islamic law, several secular codes have been introduced; commercial disputes handled by special committees; has not accepted compulsory ICJ jurisdiction

National holiday: 23 September

Branches: King rules in consultation with royal family and Council of Ministers

Government leader: FAHD bin 'Abd al-'Aziz Al Sa'ud, King and Prime Minister (since 1982)

Communists: negligible

Member of: Arab League, FAO, G-77, GCC, IAEA, IBRD, ICAO, IDA, IDB—Islamic Development Bank, IFAD, IFC, ILO, IMF, IMO, INTELSAT, International Maritime Satellite Organization, INTERPOL, ITU, IWC—International Wheat Council, NAM, OAPEC, OIC, OPEC, UN, UNESCO, UPU, WHO, WMO

Economy

GDP: \$108 billion (FY84 est.), \$10,335 per capita; annual growth in nonoil GDP in constant 1969/70 prices approx. 7% (1981-84)

Agriculture: dates, grains, livestock; not self-sufficient in food except wheat

Major industries: petroleum production 4.5 million b/d (1984); oil revenue payments to Saudi Arabian Government, \$39 billion (FY84); basic petrochemicals, cement production and small steel-rolling mill and oil refinery; several other light industries, including factories producing detergents, plastic products, furniture

Electric power: 18,802,000 kW capacity (1984); 52.702 billion kWh produced (1984), 4,882 kWh per capita

Exports: \$48 billion (f.o.b., 1983); 99% petroleum and petroleum products

Imports: \$39 billion (c.i.f., 1983); manufactured goods, transportation equipment, construction materials, and processed food products

Major trade partners: exports—Japan, US, France; imports—US, Japan, FRG

Budget: FY84 appropriations, \$75.4 billion; current expenditures, \$31.9 billion; capital expenditures, \$43.5 billion

Monetary conversion rate: 3.56 Saudi riyals=US\$1 (October 1983)

Fiscal year: follows Islamic year; the 1984-85 Saudi fiscal year covers the period 22 April 1984 to 22 March 1985

Communications

Railroads: 575 km 1.435-meter standard gauge

Highways: 63,000 km total; 28,000 km bituminous, 39,000 km gravel and improved earth

Pipelines: 6,000 km crude oil; 150 km refined products; 2,200 km natural gas, includes 1,600 km of natural gas liquids

Ports: 6 major (Jiddah [Jeddah], Dammam, Ra's Tanura, Qizan, Jubail, Yanbu'), 17 minor

Civil air: 162 major transport aircraft

Airfields: 184 total, 156 usable; 59 with permanent-surface runways; 9 with runways over 3,659 m, 24 with runways 2,440-3,659 m, 85 with runways 1,220-2,439 m

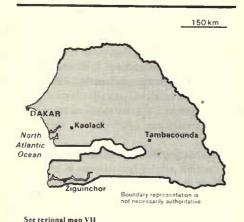
Telecommunications: good system exists, major expansion program completed with extensive microwave and coaxial cable systems; 790,000 telephones (8.0 per 100 popl.); 21 AM, 2 FM, 63 TV stations; 2 Atlantic and 2 Indian Ocean satellite stations; radio-relay to Bahrain, Jordan, Kuwait, Qatar, UAR, and Sudan; coaxial cable to Kuwait

Senegal

Defense Forces

Branches: Saudi Arabian Land Forces, Royal Saudi Naval Forces, Royal Saudi Air Force, Saudi Arabian National Guard, Frontier Force, Coast Guard

Military manpower: males 15-49, 2,981,000; 1,704,000 fit for military service; about 103,000 reach military age (18) annually



Land

196,192 km²; the size of South Dakota; 40% agricultural (12% cultivated); 13% forest; 47% built up, waste, or other

Land boundaries: 2,680 km

Water

Limits of territorial waters (claimed): 150 nm (fishing, 200 nm)

Coastline: 531 km

People

Population: 6,755,000 (July 1985), average annual growth rate 3.2%

Nationality: noun—Senegalese (sing. and pl.); adjective—Senegalese

Ethnic divisions: 36% Wolof, 17.5% Fulani, 16.5% Serer, 9% Toucouleur, 9% Diola, 6.5% Mandingo, 4.5% other African, 1% European and Lebanese

Religion: 92% Muslim, 6% indigenous beliefs, 2% Christian (mostly Roman Catholic)

Language: French (official); Wolof, Pulaar, Diola, Mandingo

Literacy: 10%

Labor force: 1,732,000; 70% subsistence agricultural workers; 175,000 wage earners—40% private sector, 60% government and parapublic

Organized labor: majority of wage-labor force represented by unions; however, duespaying membership very limited; major confederation is National Confederation of Senegalese Labor (CNTS), an affiliate of governing party

Government

Official name: Republic of Senegal

Type: republic under multiparty democratic rule; (early in 1982, Senegal and The Gambia formed a loose confederation named Senegambia, which calls for the eventual integration of their armed forces, economies and monetary systems, and foreign policies)

Capital: Dakar

Political subdivisions: 10 regions, subdivided into 30 departments, 95 arrondissements

Legal system: based on French civil law system; constitution adopted 1960, revised 1963, 1970, and 1981; judicial review of legislative acts in Supreme Court (which also audits the government's accounting office); legal education at University of Dakar; has not accepted compulsory ICJ jurisdiction

National holiday: Independence Day, 4 April

Branches: government dominated by the President; unicameral legislature (120-member National Assembly), elected for five years; President elected for five-year term by universal suffrage; judiciary headed by Supreme Court, with members appointed by President

Government leaders: Abdou DIOUF, President (since January 1981)

Suffrage: universal adult

Elections: presidential and legislative elections held February 1983; Socialist Party holds 111 of 120 seats

Political parties and leaders: Socialist Party (PS), Abdou Diouf; Senegalese Democratic Party (PDS), Abdoulaye Wade; 13 other small uninfluential parties

Seychelles

Communists: small number of Communists and sympathizers

Other political or pressure groups: students, teachers, labor, Muslim Brotherhood

Member of: AfDB, APC, CEAO, EAMA, ECA, ECOWAS, EIB (associate), FAO, G-77, GATT, IAEA, IBRD, ICAO, IDA, IDB—Islamic Development Bank, IFAD, IFC, ILO, IMF, IMO, INTELSAT, INTERPOL, ITU, NAM, OAU, OCAM, OIC, OMVS (Organization for the Development of the Senegal River Valley), UN, UNESCO, UPU, WFTU, WHO, WIPO, WMO, WTO

Economy

GDP: \$2.5 billion (1983), \$400 (1983) per capita; real growth =14.3% in 1983

Agriculture: main crops—peanuts (primary cash crop); millet, sorghum, manioc, maize, rice, livestock; deficit production of food

Fishing: catch 213,000 metric tons (1982); exports \$120 million (1982)

Major industries: fishing, agricultural processing plants, light manufacturing, mining

Electric power: 184,000 kW capacity (1984); 725 million kWh produced (1984), 110 kWh per capita

Exports: \$438 million (f.o.b., 1983); peanuts and peanut products, phosphate rock, fish, petroleum products (reexport)

Imports: \$820 million (f.o.b., 1983); food, consumer goods, machinery, transport equipment, petroleum

Major trade partners: France, other EC, and franc zone

Budget: (1983/84) public revenues, \$500 million; current expenditures, \$517 million; capital expenditures, \$99 million

Monetary conversion rate: about 479.8 Communauté Financière Africaine (CFA) francs=US\$1 (December 1984)

Fiscal year: 1 July-30 June

Communications

Railroads: 1,034 km 1.000-meter gauge; 70 km double track

Highways: 13,898 km total; 3,461 km paved, 6,741 km gravel or graded earth, 3,696 km of unimproved roads

Inland waterways: 1,505 km

Ports: 1 major (Dakar), 3 minor

Civil air: 3 major transport aircraft

Airfields: 25 total, 22 usable; 10 with permanent-surface runways; 1 with runways 2,440-3,659 m, 17 with runways 1,220-2,439 m

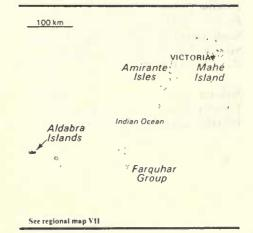
Telecommunications: above-average urban system, using radio-relay and cable; 40,200 telephones (0.8 per 100 popl.); 8 AM stations, no FM, 1 TV station; 3 submarine cables; 1 Atlantic Ocean satellite station

Defense Forces

Branches: Army, Navy, Air Force, paramilitary Gendarmerie

Military manpower: males 15-49, 1,505,000; 759,000 fit for military service; 70,000 reach military age (18) annually

Military budget: for fiscal year ending 30 June 1985, \$66.9 million; about 8.8% of central government budget



Land

280 km²; less than two-thirds the size of New York City; 54% arable land, nearly all cultivated; 17% woods and forest; 29% other (mainly reefs and other surfaces unsuited for agriculture); 40 granitic and 50 or more coralline islands

Water

Limits of territorial waters (claimed): 12 nm (economic, including fishing, 200 nm)

Coastline: 491 km (Mahé Island 93 km)

People

Population: 66,000 (July 1985), average annual growth rate 0.9%

Nationality: noun—Seychellois (sing. and pl.); adjective—Seychelles

Ethnic divisions: Seychellois (mixture of Asians, Africans, Europeans)

Religion: 90% Roman Catholic, 8% Anglican, 2% other

Language: English and French (official); Creole

Literacy: 60%

Labor force: 15,000 in monetized sector (excluding self-employed, domestic servants, and workers on small farms); 49% government, 19% industry and commerce, 18.5% agriculture, 13.5% services

Organized labor: 3 major trade unions

Government

Official name: Republic of Seychelles

Type: republic; member of the Commonwealth

Capital: Victoria, Mahé Island

Legal system: based on English common law, French civil law, and customary law

National holidays: 5 and 29 June

Branches: President, Council of Ministers, People's Assembly

Government leader: France Albert RENE, President (since June 1979)

Suffrage: universal adult

Elections: general election held June 1979 gave 98% approval to René as only presidential candidate on yes/no ballot; reelected in June 1984 with 92% of vote

Political parties and leaders: René, who heads the Seychelles People's Progressive Front, came to power by a military coup in June 1977; until then he had been Prime Minister in an uneasy coalition with then President James Mancham, who headed the Seychelles Democratic Party; René banned the Seychelles Democratic Party in March 1978 and announced a new constitution in March 1979 that turned the country into a one-party state

Communists: negligible, although some Cabinet ministers espouse pro-Soviet line

Other political or pressure groups: trade unions, church

Member of: AfDB, FAO, G-77, GATT (de facto), IBRD, ICAO, IDA, IFAD, IFC, ILO, IMF, IMO, INTERPOL, NAM, OAU, UN, UNESCO, UPU, WHO, WMO

Economy

GDP: \$150 million (1983 est.); \$2,310 per capita (1983 est.); real growth rate -0.2% (1981 est.)

Agriculture: islands depend largely on coconut production and export of copra; cinnamon, vanilla, and patchouli (used for perfumes) are other cash crops; food crops—small quantities of sweet potatoes, cassava, sugarcane, and bananas; islands not self-sufficient in foodstuffs and the bulk of the supply must be imported; fish is an important food source

Major industries: tourism is largest industry; processing of coconut and vanilla, fishing, small-scale manufacture of consumer goods, coir rope factory, tea factory

Electric power: 20,000 kW capacity (1984); 52 million kWh produced (1984), 787 kWh per capita

Exports: \$2.8 million (f.o.b., 1982); cinnamon (bark and oil) and copra account for about 60%; fish 35%; tourism earned an additional \$32.5 million

Imports: \$80.9 million (f.o.b., 1983); manufactured goods about 25%; food, tobacco, and beverages almost 20%; machinery and transport equipment almost 20%; and petroleum products about 20%

Major trade partners: exports—UK, Italy, Bahrain, Japan

Aid: economic commitments—Western (non-US) countries, ODA and OOF (1978-82), \$184 million; US (FY78-83), \$8.7 million; Communist countries (1970-83), \$10 million

Budget: (1983) revenues, \$59 million; grants, \$13 million; current expenditures, \$65 million; development expenditures, \$16 million; net lending, \$9 million

Monetary conversion rate: 7.28 Seychelles rupees=US\$1 (31 October 1984)

Fiscal year: calendar year

Communications Railroads: none

Highways: 215 km total; 145 km bituminous, 70 km crushed stone or earth

Ports: 1 small port (Victoria)

Civil air: 1 major transport aircraft

Airfields: 7 total, 7 usable; 1 with permanentsurface runways 2,440-3,659 m

Telecommunications: direct radio communications with adjacent islands and African coastal countries; 8,300 telephones (11.9 per 100 popl.); 2 AM, no FM stations; 1 TV station; Indian Ocean satellite station; USAF tracking station

Defense Forces

Branches: Army, Navy, Air Force

Military manpower: males 15-49, 16,000; 8,000 fit for military service

Supply: infantry-type weapons and ammunition from Tanzania, USSR, and China

Sierra Leone



Land

71,740 km²; slightly smaller than South Carolina; 65% arable (6% cultivated), 27% pasture, 4% swamp, 4% forest

Land boundaries: 933 km

Water

Limits of territorial waters (claimed): 200

Coastline: 402 km

People

Population: 3,883,000 (July 1985), average annual growth rate 2.6%

Nationality: noun—Sierra Leonean(s); adjective—Sierra Leonean

Ethnic divisions: over 99% native African (30% Temne, 30% Mende, 2% Creole), rest European and Asian; 13 tribes

Religion: 60% Muslim, 30% indigenous beliefs, 10% Christian

Language: English (official); regular use limited to literate minority; principal vernaculars are Mende in south and Temne in north; "Krio," the language of the resettled exslave population of the Freetown area, is used as a lingua franca

Literacy: about 15%

Labor force: about 1.5 million; most of population engages in subsistence agriculture; only small minority, some 65,000, earn wages

Organized labor: 35% of wage earners

Government

Official name: Republic of Sierra Leone

Type: republic under presidential regime since April 1971

Capital: Freetown

Political subdivisions: 3 provinces; divided into 12 districts with 146 chiefdoms, where paramount chief and council of elders constitute basic unit of government; plus western area, which comprises Freetown and other coastal areas of the former colony

Legal system: based on English law and customary laws indigenous to local tribes; constitution adopted 1978; highest court of appeal is the Sierra Leone Court of Appeals; has not accepted compulsory ICJ jurisdiction

National holiday: Republic Day, 19 April

Branches: executive authority exercised by President; unicameral parliament consists of 104 authorized seats, 85 of which are filled by elected representatives of constituencies and 12 by Paramount Chiefs elected by fellow Paramount Chiefs in each district; President authorized to appoint up to seven members; independent judiciary

Government leader: Dr. Siaka Probyn STE-VENS, President (since 1968); Sorie Ibrahim KOROMA, First Vice President (since April 1971); Francis Minah, Second Vice President (since May 1984)

Suffrage: universal over age 21

Elections: the Constitution of Sierra Leone Act, 1971, has been replaced by the Constitution of Sierra Leone, 1978, which provides for one-party rule; Dr. Siaka Stevens was named as the first Executive President under the one-party constitution; the President's tenure has been extended from five to seven years; next presidential election June 1985

Political parties and leaders: All People's Congress (APC), headed by Stevens

Communists: no party, although there are a few Communists and a slightly larger number of sympathizers

Member of: AfDB, AlOEC, Commonwealth, ECA, ECOWAS, FAO, G-77, GATT, IAEA, IBA, IBRD, ICAO, ICO, IDA, IDB—Islamic Development Bank, IFAD, IFC, ILO, IMF, IMO, INTERPOL, IPU, IRC, ITU, Mano River Union, NAM, OAU, OIC, UN, UNESCO, UPU, WHO, WMO, WTO

Economy

GDP: (current factor cost) \$1 billion (1983/84 est.); real growth rate 0.5% (1983/84)

Agriculture: main crops—palm kernels, coffee, cocoa, rice, yams, millet, ginger, cassava; much of cultivated land devoted to subsistence farming; food crops insufficient for domestic consumption

Fishing: catch 65,500 metric tons (1982)

Major industries: mining—diamonds, iron ore, bauxite, rutile; manufacturing beverages, textiles, cigarettes, construction goods; 1 oil refinery

Electric power: 96,000 kW capacity (1984); 210 million kWh produced (1984), 55 kWh per capita

Exports: \$104 million (f.o.b., 1983/84); diamonds, iron ore, palm kernels, cocoa, coffee

Imports: \$126 million (f.o.b., 1983/84); machinery and transportation equipment, manufactured goods, foodstuffs, petroleum products

Major trade partners: UK, EC, US, Japan, Communist countries

Budget: (1983/84) revenues, \$109 million; current expenditures, \$146 million; development expenditures, \$68 million

Monetary conversion rate: (official) 2.5 leones=US\$1 (October 1983)

Singapore

Fiscal year: 1 July-30 June

Communications

Railroads: about 84 km 1.067-meter narrow gauge privately owned mineral line operated by the Sierra Leone Development Company

Highways: 7,460 km total; 1,225 km bituminous, 490 km laterite (some gravel), remainder improved earth

Inland waterways: 800 km; 600 km navigable year round

Ports: 1 major (Freetown), 2 minor

Civil air: no major transport aircraft

Airfields: 14 total, 11 usable; 5 with permanent-surface runways; I with runways 2,440-3,659 m, 3 with runways 1,220-2,439 m

Telecommunications: fair telephone and telegraph service; 16,000 telephones (0.5 per 100 popl.); INTELSAT Atlantic Ocean satellite ground station; 3 AM stations, 1 FM, 2 TV stations

Defense Forces

Branches: Army, Navy

Military manpower: males 15-49, 853,000; 414,000 fit for military service; no conscription



Land

618 km²; smaller than New York City; 31% built on, roads, railroads, and airfields; 22% agricultural; 47% other

Water

Limits of territorial waters (claimed): 3 nm (fishing 12 nm)

Coastline: 193 km

People

Population: 2,562,000 (July 1985), average annual growth rate 1.2%

Nationality: noun—Singaporean(s), adjective—Singapore

Ethnic divisions: 76.7% Chinese, 14.7% Malay, 6.4% Indian, 2.2% other

Religion: majority of Chinese are Buddhists or atheists; Malays nearly all Muslim; minorities include Christians, Hindus, Sikhs, Taoists, Confucianists

Language: Chinese, Malay, Tamil, and English (official); Malay (national)

Literacy: 84.2%

Labor force: 1,142,374 (June 1982); 29.5% manufacturing, 28.5% services, 22.3% trade, 11.4% transport and communication, 6.3% construction, 1.0% agriculture and fishing, 1.0% other

Organized labor: 18.6% of labor force

Government

Official name: Republic of Singapore

Type: republic within Commonwealth

Capital: Singapore

Legal system: based on English common law; constitution based on preindependence State of Singapore constitution; legal education at University of Singapore; has not accepted compulsory ICJ jurisdiction

National holiday: 9 August

Branches: ceremonial President; executive power exercised by Prime Minister and Cabinet responsible to unicameral legislature (Parliament)

Government leaders: Dr. YEOH Ghim Seng, Acting President (as of 28 March 1985); LEE Kuan Yew, Prime Minister (since June 1959)

Suffrage: universal over age 20; voting compulsory

Elections: normally every five years

Political parties and leaders: government— People's Action Party (PAP), Lee Kuan Yew; opposition—Barisan Sosialis (BS), Dr. Lee Siew Choh; Workers' Party (WP), J. B. Jeyaretnam; United People's Front (UPF), Harbans Singh; Singapore Democratic Party (SDP), Chiam See Tong; Communist Party illegal

Voting strength: (1984 election) PAP won 77 of 79 seats in Parliament and received 63% of the vote; WP and SDP won one seat each

Communists: 200-500; Barisan Sosialis infiltrated by Communists

Member of: ADB, ANRPC, ASEAN, Colombo Plan, Commonwealth, G-77, GATT, IAEA, IBRD, ICAO, IFC, IHO, ILO, IMF, IMO, INTELSAT, INTERPOL, IPU, ISO, ITU, NAM, UN, UNESCO, UPU, WHO, WMO, WTO

Singapore (continued)

Economy

GDP: \$16.0 billion (1983), \$6,395 per capita; 7.8% average annual real growth (1973-83), 7.9% (1983)

Agriculture: occupies a position of minor importance in the economy, self-sufficient in pork, poultry, and eggs; must import much of its other food requirements; major crops—rubber, copra, fruit and vegetables

Fishing: catch 19,099 metric tons (1983), imports—99,099 metric tons (1983), exports 56,046 metric tons (1983)

Major industries: petroleum refining, electronics, oil drilling equipment, rubber processing and rubber products, processed food and beverages, ship repair, entrepot trade, financial services

Electric power: 2,691,000 kW capacity (1984); 8.6 billion kWh produced (1984), 3,400 kWh per capita

Exports: \$21.0 billion (f.o.b., 1983); petroleum, rubber, manufactured goods

Imports: \$27.0 billion (c.i.f., 1983); major retained imports—capital equipment, manufactured goods, petroleum

Major trade partners: exports—US, Malaysia, Japan, Hong Kong, Thailand, Australia, FRG; imports—Japan, US, Malaysia, Saudi Arabia

Aid: economic commitments—Western (non-US) countries (1970-82), \$490 million; US, including Ex-Im (FY70-83), \$575 million; military—US (FY70-82), \$2 million

Budget: (FY83/84) revenues, \$4.7 billion; expenditures, \$7.5 billion; deficit, \$2.8 billion

Monetary conversion rate: 2.20 Singapore dollars=US\$1 (8 January 1985)

Fiscal year: 1 April-31 March

Communications

Railroads: 38 km of 1.000-meter gauge

Highways: 2,314 km total (1980); 2,006 km paved, 308 km crushed stone or improved earth

Ports: 3 major, 2 minor

Civil air: approx. 30 major transport aircraft

Atrfields: 6 total, 6 usable; 6 with permanentsurface runways; 2 with runways over 3,659 m, 2 with runways 2,440-3,659 m, 1 with runways 1,220-2,439 m

Telecommunications: good domestic facilities; good international service; good radio and television broadcast coverage; 700,000 telephones (26.5 per 100 popl.); 13 AM, 4 FM, 2 TV stations; submarine cables extend to Hong Kong via Sabah, Philippines; 1 ground station to Hong Kong via Sabah, Malaysia; 1 ground satellite station

Defense Forces

Branches: Army, Navy, Air Force, Army Reserve, Singapore Armed Forces (SAF)

Military manpower: males 15-49, 764,000; 599,000 fit for military service

Ships: 6 missile attack boats, 19 coastal patrol, 13 amphibious ships, 2 coastal minesweepers, 1 auxiliary

Military budget: announced for fiscal year ending 31 March 1985, \$1.09 billion; about 11.9% of central government budget

Solomon Islands



Land

NOTE: This archipelagic nation includes southern Solomon Islands, primarily Guadalcanal, Malaita, San Cristobal, Santa Isabel, Choiseul; northern Solomon Islands constitute part of Papua New Guinea.

Land

About 29,785 km²; slightly larger than Maryland

Water

Limits of territorial waters (claimed): 12 nm (economic, including fishing, 200 nm)

Coastline: about 5.313 km

People

Population: 273,000 (July 1985), average annual growth rate 3.7%

Nationality: noun—Solomon Islander(s); adjective—Solomon Islander

Ethnic divisions: 93.0% Melanesian, 4.0% Polynesian, 1.5% Micronesian, 0.8% European, 0.3% Chinese, 0.4% other

Religion: almost all at least nominally Christian; Roman Catholic, Anglican, and Methodist churches dominant

Language: English (official), local languages

Literacy: 60%

Somalia

Labor force: 20,631 economically active (1980); 30% forestry and fishing, 28.2% social services, 10.8% manufacturing, 9.6% commerce, 7.7% construction, 7.1% transportation and communications

Government

Official name: Solomon Islands

Type: independent parliamentary state within Commonwealth

Capital: Honiara on the island of Guadalcanal

Political subdivisions: 4 administrative districts

Legal system: a High Court plus Magistrates Courts; also a system of native courts throughout the islands

Branches: executive authority in Governor General; unicameral legislature (38-member National Parliament)

Government leaders: Sir Baddeley DEVES1, Governor General (since July 1978); Sir Peter KENILOREA, Prime Minister (since November 1984)

Suffrage: universal adult at age 21

Elections: every four years, latest October 1984

Political parties and leaders: United Party, Peter Kenilorea; People's Alliance Party, Solomon Mamaloni, National Democratic Party, Bartholemew Ulufa'alu

Member of: ADB, Commonwealth, G-77, GATT (de facto), IBRD, IDA, IFAD, IFC, IMF, UN, UPU

Economy

GNP: \$110 million (1980), \$460 per capita

Agriculture: largely dominated by coconut production with subsistence crops of yams, taro, bananas; self-sufficient in rice

Electric power: 15,000 kW capacity (1984); 30 million kWh produced (1984), 114 kWh per capita

Exports: \$68.4 million (1981); copra, timber, fish

Imports: \$72.2 million (1981); energy fuels

Major trade partners: exports—Japan 37%, UK 11%, Australia 3%; imports—Australia 31%, Singapore 16%, Japan 15%, UK 9% (1981)

Aid: economic commitments from Western (non-US) countries, ODA (1979), \$13.3 million

Budget: (1979) million revenues, \$22.45 million; expenditures, \$37.3 million

Monetary conversion rate: 1.222 Australian dollars=US\$1 (February 1984)

Communications

Railroad: none

Highways: 834 km total; 241 km sealed or allweather

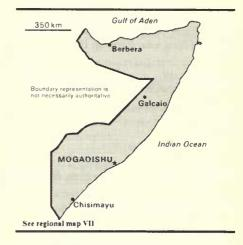
Inland waterways: none

Ports: 5 minor (including Honiara, Gizo, Yandina)

Civil air: no major transport aircraft

Airfields: 25 total, 23 usable; 2 with permanent-surface runways; 5 with runways 1,220-2,439 m

Telecommunications: 4 AM, no FM, no TV stations; 2,000 telephones, no TV sets; one ground satellite station



Land

637,657 km²; slightly smaller than Texas; 32% grazing; 14% scrub and forest; 13% arable (0.3% cultivated); 41% mainly desert, urban, or other

Land boundaries: 2,263 km

Water

Limits of territorial waters (claimed): 200 nm

Coastline: 3,025 km

People

Population: 7,595,000 (July 1985), average annual growth rate 3.0%

Nationality: noun—Somali(s); adjective—Somali

Ethnic divisions: 85% Somali, rest mainly Bantu; 30,000 Arabs, 3,000 Europeans, 800 Asians

Religion: almost entirely Sunni Muslim

Language: Somali (official); Arabic, Italian, English

Literacy: 60%

Labor force: about 2.2 million; very few are skilled laborers; 70% pastoral nomad, 30% agriculturists, government employees, traders, fishermen, handicraftsmen, other

Somalia (continued)

Organized labor: General Federation of Somali Trade Unions, a government-controlled organization, established in 1977

Government

Official name: Somali Democratic Republic

Type: republic

Capital: Mogadishu

Political subdivisions: 16 regions, 60 districts

National holiday: 21 October

Branches: President dominates political system; Cabinet carries out day-to-day government functions; unicameral legislature (National People's Assembly) exists but has little power

Government leader: Maj. Gen. Mohamed SIAD Barre, President (since October 1969)

Political party and leader: the Somali Revolutionary Socialist Party (SRSP), created on 1 July 1976, is sole legal party; Maj. Gen. Mohamed Siad Barre is general secretary of the SRSP

Elections: parliamentary elections held 31 December 1984

Communists: probably some Communist sympathizers in the government hierarchy

Member of: AfDB, Arab League, EAMA, FAO, G-77, IBRD, ICAO, IDA, IDB—
Islamic Development Bank, IFAD, IFC, ILO, IMF, IMO, INTELSAT, INTERPOL, ITU, NAM, OAU, OIC, UN, UNESCO, UPU, WFTU, WHO, WMO

Economy

GDP: \$1.875 million (1982 est.), \$375 per capita

Agriculture: mainly a pastoral country, raising livestock; crops—bananas, sugarcane, cotton, cereals

Major industries: a few small industries, including sugar refining, tuna beef canning, textiles, iron rod-plant, and petroleum refining

Electric power: 47,000 kW capacity (1984); 62 million kWh produced (1984), 9 kWh per capita

Exports: \$101 million (f.o.b., 1983); livestock, hides, skins, bananas

Imports: \$407 million (c.i.f.., 1983); textiles, cereals, transport equipment, machinery, construction materials and equipment, petroleum products; also military material in 1977

Major trade partners: exports—Saudi Arabia 84%, Italy 6% (1981); imports—UK 29%, Italy 21%, FRG 13% (1981)

External debt: \$1.2 billion (1983 est.); external debt service 17% of exports of goods and services

Budget: (1983 est.) revenues and grants, \$278 million; current expenditures, \$216 million; development expenditures and transfers, \$143 million

Monetary conversion rate: 26.0 Somali shillings=US\$1 (September 1984)

Fiscal year: calendar year

Communications
Railroads: none

Highways: 17,215 km total; 2,335 km bituminous surface, 2,880 km gravel, and 12,000 km improved earth or stabilized soil

Pipelines: 15 km crude oil

Ports: 3 major (Mogadishu, Berbera, Kisimayo)

Civil air: 5 major transport aircraft

Airfields: 59 total, 47 usable; 6 with permanent-surface runways; 2 with runways over 3,659 m, 5 with runways 2,440-3,659 m; 19 with runways 1,220-2,439 m

Telecommunications: poor telephone and telegraph service; radio-relay system centered on Mogadishu connects a few towns; 6,000 telephones (0.2 per 100 popl.); 1 Indian Ocean satellite station; 2 AM, no FM stations, 1 TV station

Defense Forces

Branches: Somali National Army (including Navy, Air Force, and Air Defense Force)

Military manpower: males 15-49, 1,483,000; 801,000 fit for military service; no conscription

South Africa



Land

1,221,037 km² (includes enclave of Walvis Bay, 1,124 km²; Transkei, 44,000 km², and Bophuthatswana, 38,000 km²); four-fifths the size of Alaska; 86% desert, waste, or urban; 12% cultivable; 2% forest

Land boundaries: 2,044 km

Water

Limits of territorial waters (claimed): 12 nm (fishing 200 nm)

Coastline: 2,881 km, including Transkei

People

Population: 32,465,000 (July 1985), including Bophuthatswana, Ciskei, Kwazulu, Lebowa, Transkei, and Venda; average annual growth rate 2.4%; Bophuthatswana 1,623,000 (July 1985), average annual growth rate 3.9%; Ciskei 763,000 (July 1985), average annual growth rate 2.3%; Kwazulu 4,347,000 (July 1985), average annual growth rate 4.6%; Lebowa 2,208,000 (July 1985), average annual growth rate 4.5%; Transkei 2,960,000 (July 1985), average annual growth rate 3.4%; Venda 412,000 (July 1985), average annual growth rate 2.7%

Nationality: noun—South African(s); adjective—South African

Ethnic divisions: 69.9% African, 17.8% white, 9.4% Colored, 2.9% Indian

Religion: most whites and Coloreds and roughly 60% of Africans are Christian; roughly 60% of Indians are Hindu, 20% Muslim

Language: Afrikaans, English (official); Africans have many vernacular languages, including Zulu, Xhosa, North and South Sotho, Tswana

Literacy: almost all white population literate; government estimates 50% of Africans literate

Labor force: 8.7 million economically active (1980); 53% agriculture, 27% miscellaneous services, 8% manufacturing, 7% mining, 5% commerce

Organized labor: about 7% of total labor force is unionized (mostly white workers); African unions represent less than 15% of black labor force

Government

Official name: Republic of South Africa

Type: republic

Capital: administrative, Pretoria; legislative, Cape Town; judicial, Bloemfontein

Political subdivisions: 4 provinces, each headed by centrally appointed administrator; provincial councils, elected by white electorate, retain limited powers

Legal system: based on Roman-Dutch law and English common law; constitution enacted 1961, changing the Union of South Africa into a republic; possibility of judicial review of Acts of Parliament concerning dual official languages; accepts compulsory ICJ jurisdiction, with reservations

National holiday: Republic Day, 31 May

Branches: president is chief of state, head of government, and chairman of cabinet; tricameral legislature—House of Assembly (whites), House of Representatives (Coloreds), and House of Delegates (Indians)

elected directly by respective racial electorates; judiciary maintains substantial independence of government influence

Government leaders: Pieter Willem BO-THA, President (since September 1984)

Suffrage: general suffrage limited to whites over 18 (17 in Natal Province) and to Coloreds and Indians over 18

Elections: must be held at least every five years; last white election April 1981; last Colored and Indian elections August 1984; because of the introduction of a new constitution in 1984, the next white elections probably will be delayed until 1989 to coincide with nonwhite elections

White political parties and leaders: National Party, P. W. Botha; Progressive Federal Party, Frederick Van Zyl Slabbert; New Republic Party, Bill Sutton; Conservative Party, Dr. Andries P. Treurnicht; Herstigte National Party, Jaap Marais

Colored political parties and leaders: Labor Party, Allan Hendrickse (majority party); People's Congress Party, Peter Marais

Indian political parties and leaders: National People's Party, Amichand Rajbansi (majority party); Solidarity, J. N. Reddy

Voting strength: white parliamentary seats—National Party, 125; Progressive Federal Party, 27; Conservative Party, 18; New Republic, 8

Communists: small Communist Party illegal since 1950; party in exile maintains head-quarters in London; Moses Mabhida, Joe Slovo

Other political groups: (insurgent groups in exile) African National Congress (ANC), Oliver Tambo; Pan-Africanist Congress (PAC), John Pokela

Member of: GATT, IAEA, IBRD, ICAO, IDA, IFC, IHO, International Lead and Zinc Study Group, IMF, INTELSAT, ISO, ITU, IWC—International Whaling Commission, IWC—International Wheat Council, UN,

Soviet Union

UPU, WFTU, WHO, WIPO, WMO, WSG (membership rights in IAEA, ICAO, ITU, UPU, WHO, WIPO, and WMO suspended or restricted)

Economy

GDP: \$79 billion (1983), about \$2,500 per capita; -3% real growth in 1983

Agriculture: main crops—corn, wool, wheat, sugarcane, tobacco, citrus fruits; dairy products; self-sufficient in foodstuffs

Fishing: catch 577,152 metric tons (1982)

Major industries: mining, automobile assembly, metalworking, machinery, textile, iron and steel, chemical, fertilizer

Electric power: 23,800,000 kW capacity (1984); 114.668 billion kWh produced (1984), 3,617 kWh per capita

Exports: \$18.2 billion (f.o.b., 1983, including gold); wool, diamonds, corn, uranium, sugar, fruit, hides, skins, metals, metallic ores, asbestos, fish products; net gold output \$8.9 billion (1983)

Imports: \$14.4 billion (f.o.b., 1983); motor vehicles, machinery, metals, petroleum products, textiles, chemicals

Major trade partners: US, FRG, Japan, UK, France; member of Southern African Customs Union

Budget: (FY1983/84 est.) revenues, \$16.6 billion; current expenditures, \$18.4 billion

Monetary conversion rate: 2.1 SA rand=US\$1 (30 December 1983)

Fiscal year: 1 April-31 March

Communications

Railroads: 35,530 km total (includes Namibia); 34,824 km 1.067-meter gauge, of which 6,143 km are multiple track; 16,006 km electrified; 706 km 0.610-meter gauge single track

Highways: 229,690 km total; 80,796 km paved, 148,894 km crushed stone, gravel, or improved earth

Pipelines: 931 km crude oil; 1,748 km refined products; 322 km natural gas

Ports: 7 major (Durban, Cape Town, Port Elizabeth, Richards Bay, Saldanha Bay, East London, and Mossel Bay)

Civil air: 76 major transport aircraft

Airfields: 915 total, 831 usable; 106 with permanent-surface runways; 3 with runways over 3,659 m, 9 with runways 2,440-3,659 m, 199 with runways 1,220-2,439 m

Telecommunications: the system is the best developed, most modern, and highest capacity in Africa and consists of carrier-equipped open-wire lines, coaxial cables, radio-relay links, and radiocommunication stations; key centers are Bloemfontein, Cape Town, Durban, Johannesburg, Port Elizabeth, and Pretoria; 3.21 million telephones (13.1 per 100 popl.); 14 AM, 286 FM, 67 main TV stations with 450 relay transmitters; 1 submarine cable; 1 satellite station with 1 Indian Ocean and 2 Atlantic Ocean antennas

Defense Forces

Branches: Army, Navy, Air Force, Medical Services

Military manpower: males 15-49, 7,732,000; 4,659,000 fit for military service; 279,000 reach military age (18) annually; obligation for service in Citizen Force or Commandos begins at 18; volunteers for service in permanent force must be 17; national service obligation is two years; figures do not include Bophuthatswana, Transkei, and Venda

Military budget: for year ending 31 March 1985, \$3.1 billion; 15.1% of central government budget



NOTE: The US Government does not recognize the incorporation of the Baltic States Estonia, Latvia, and Lithuania into the Soviet Union.

Land

22,402,200 km²; nearly two and one-half times the size of the US; 35.5% forest, 16.8% pasture and hay, 10.2% cultivated, 37.5% other

Land boundaries: 20,619 km

Water

Limits of territorial waters (claimed): 12 nm (economic, including fishing, 200 nm)

Coastline: 46,670 km (incl. Sakhalin)

People

Population: 277,930,000 (July 1985), average annual growth rate 1.0%

Nationality: noun—Soviet(s); adjective—Soviet

Ethnic divisions: 52% Russian, 16% Ukrainian, 32% among over 100 other ethnic groups, according to 1979 census

Religion: 18% Russian Orthodox; 9% Muslim; 3% Jewish, Protestant, Georgian Orthodox, or Roman Catholic; population is 70% atheist

Language: Russian (official); more than 200 languages and dialects (at least 18 with more than 1 million speakers); 75% Slavic group,

8% other Indo-European, 12% Altaic, 3% Uralian, 2% Caucasian

Literacy: 99.8%

Labor force: civilian 147 million (midyear 1982), 20% agriculture, 80% industry and other nonagricultural fields; unemployed not reported; shortage of skilled labor reported

Government

Official name: Union of Soviet Socialist Republics

Type: Communist state

Capital: Moscow

Political subdivisions: 15 union republics, consisting of 20 autonomous republics, 6 krays, 123 oblasts, 8 autonomous oblasts, and 10 autonomous okrugs

Legal system: civil law system as modified by Communist legal theory; revised constitution adopted 1977; no judicial review of legislative acts; legal education at 18 universities and 4 law institutes; has not accepted compulsory ICJ jurisdiction

National holiday: October Revolution Day, 7 November

Branches: executive—USSR Council of Ministers, legislative—USSR Supreme Soviet, judicial—Supreme Court of USSR

Government leaders: Mikhail GOR-BACHEV, General Secretary of the Central Committee of the Communist Party (since I1 March 1985) Nikolay Aleksandrovich TIK-HONOV, Chairman of the USSR Council of Ministers (since 23 October 1980)

Suffrage: universal over age 18; direct, equal

Elections: to Supreme Soviet every five years; 1,499 deputies elected in 1984; 71.4% party members

Political party: Communist Party of the Soviet Union (CPSU) only party permitted

Voting strength: (1984 election) 184,006,350 persons over 18; allegedly 99.95% voted

Communists: over 18 million party members

Other political or pressure groups: Komsomol, trade unions, and other organizations that facilitate Communist control

Member of: CEMA, Geneva Disarmament Conference, IAEA, IBEC, ICAC, ICAO, ICCAT, ICCO, ICES, ILO, IMO, International Lead and Zinc Study Group, INRO, IPU, ISO, ITC, ITU, JWC—International Whaling Commission, IWC—International Wheat Council, UN, UNESCO, UPU, Warsaw Pact, WFTU, WHO, WIPO, WMO, WTO

Economy

GNP: \$1,843 billion (1983, in 1983 geometric mean prices), 6,763 per capita; in 1983 percentage shares were—53% consumption, 34% investment, 13% government and other, including defense (based on 1970 GNP in rubles at adjusted factor cost); average annual growth rate of real GNP (1971-83), 3.1%, average annual growth rate (1976-83), 2.2%, (1983) 3.6%

Agriculture: principal food crops—grain (especially wheat), potatoes; main industrial crops—sugar beets, cotton, sunflowers, and flax; degree of self-sufficiency depends on fluctuations in crop yields, particularly grain; large grain importer over past decade

Fishing: catch 9.9 million metric tons (1983); exports 453,384 metric tons (1983), imports 320,132 metric tons (1983); exports exclude canned fish, canned crab, and caviar

Major industries: diversified, highly developed capital goods industries; consumer goods industries comparatively less developed

Shortages: fertilizer, feed, natural rubber, bauxite and alumina, tantalum, tin, tungsten, fluorspar, molybdenum, and finished steel products

Crude steel: 172 million metric ton capacity as of I January 1984; 152.5 million metric tons produced in 1983, 562 kg per capita

Electric power: 306,000,000 kW capacity (1984); 1,465 billion kWh produced (1984), 5,305 kWh per capita

Exports: \$91.652 billion (f.o.b., 1983); petroleum and petroleum products, natural gas, metals, wood, agricultural products, and a wide variety of manufactured goods (primarily capital goods)

Imports: \$80,440 billion (f.o.b., 1983); grain and other agricultural products, machinery and equipment, steel products (including large diameter pipe), consumer manufactures

Major trade partners: \$172.1 billion (1983 total turnover); trade 56% with Communist countries, 30% with industrialized West, and 14% with less developed countries

Aid: economic—total extended to non-Communist less developed countries (1954-81), \$22 billion

Official monetary conversion rate: 0.743 rubles=US\$1 (1983 average)

Communications

Railroads: 143,600 km total; 141,467 km 1.524-meter broad gauge; 1,833 km mostly 0.750-meter narrow gauge; 112,915 km broad gauge single track; 46,800 km electrified; does not include industrial lines (1983)

Highways: 1,479,300 km total; 421,000 km asphalt, concrete, stone block; 352,000 km asphalt treated, gravel, crushed stone; 706,300 km earth (1983)

Inland waterways: 137,900 km navigable, exclusive of Caspian Sea (1983)

Freight carried: rail—3,851 million metric tons, 3.6 billion metric ton/km (1983); highways—26.4 billion metric tons, 486 billion metric ton/km (1983); waterway—606.7 million metric tons, 273.2 billion metric ton/km, excluding Caspian Sca (1983)

Soviet Union (continued)

Spain

Pipelines: 75,000 km crude oil and refined products; 155,000 km natural gas (1983)

Ports: 53 major (most important—Leningrad, Riga, Tallinn, Kaliningrad, Liepaja, Ventspils, Murmansk, Arkhangel'sk, Odessa, Novorossiysk, Il'ichevsk, Nikolayev, Sevastopol, Vladivostok, Nakhodka); over 180 selected minor; 58 major inland ports (some of the more important—Astrakhan, Baku, Gorkiy, Kazan, Khabarovsk, Krasnoyarsk, Kuybyshev, Moscow, Rostov, Volgograd, Kiev (1982)

Defense Forces

Branches: Ground Forces, Navy, Air Defense Forces, Air Forces, Strategic Rocket Forces

Military manpower: males 15-49, 65,461,000; 55,070,000 fit for military service; 2,058,000 reach military age (17) annually



Land

504,782 km², including Canary (7,511 km²) and Balearic Islands (5,025 km²); the size of Arizona and Utah combined; 41% arable and crop, 27% meadow and pasture, 22% forest, 10% urban or other

Land boundaries: 1,899 km

Water

Limits of territorial waters (claimed): 12 nm (economic, including fishing, 200 nm)

Coastline: 4,964 km (includes Balearic Islands, 677 km, and Canary Islands, 1,158 km)

People

Population: 38,629,000 (July 1985), including the Balearic and Canary Islands and Ceuta and Melilla (two towns on the Moroccan coast); average annual growth rate 0.5%

Nationality: noun—Spaniard(s); adjective—Spanish

Ethnic divisions: composite of Mediterranean and Nordic types

Religion: 99% Roman Catholic, 1% other sects

Language: Castilian Spanish; second languages include 17% Catalan, 7% Galician, and 2% Basque

Literacy: 97%

Labor force: 13.2 million (1984); 43% services, 24% industry, 16% agriculture, 9% construction; unemployment now estimated at nearly 20.5% of labor force (September 1984)

Organized labor: labor unions legalized April 1977; represent no more than a quarter of the labor force (1983)

Government

Official name: Spanish State

Type: parliamentary monarchy defined by new constitution of December 1978, that completed transition from authoritarian regime of the late Generalissimo Franco and confirmed Juan Carlos 1 as monarch, but without the exceptional powers inherited from Franco on being proclaimed King 22 November 1975

Capital: Madrid

Political subdivisions: metropolitan Spain, including the Canaries and Balearics, divided into 50 provinces, which form 17 autonomous regions assuming numerous powers previously exercised by the central government; also five places of sovereignty (presidios) on the Mediterranean coast of Morocco; transferred administration of Spanish Sahara to Morocco and Mauritania on 26 February 1976

Legal system: civil law system, with regional applications; new constitution provides for rule of law, established jury system as well as independent constitutional court to rule on unconstitutionality of laws and to serve as court of last resort in protecting liberties and rights granted in constitution; does not accept compulsory ICJ jurisdiction

National holiday: 24 June

Branches: executive, with King's acts subject to countersignature, Prime Minister "(Presidente) and his ministers responsible to lower house; bicameral legislature—Cortes Generales, consisting of more powerful Congress of Deputies (350 members) and Senate (208 members), with possible addition of one to six members from each new autonomous region; judiciary, independent

Government leaders: JUAN CARLOS I, King (since November 1975); Felipe GON-ZALEZ Márquez, Prime Minister (Presidente; since December 1982)

Suffrage: universal at age 18

Elections: parliamentary election 28 October 1982 for four-year term; local elections for municipal councils April 1983; regional elections staggered

Political parties and leaders: principal national parties, from right to left—Popular Alliance (AP), Manuel Fraga Iribarne; Popular Democratic Party (PDP), Oscar Alzaga; Liberal Union (UL), José Antonio Segurado; Social Democratic Center (CDS), Adolfo Suárez; Spanish Socialist Workers Party (PSOE), Felipe González Márquez; Spanish Communist Party (PCE), Gerardo Iglesias; chief regional parties—Convergence and Unity (CiU), Jordi Pujol, in Catalonia; Republican Left of Catalonia (ERC), Herribert Barrera; Basque Nationalist Party (PNV), Román Sudure; Basque radical coalitions Popular Unity (HB) and Basque Left (EE); Andalusian Party (PA), Luis Uruñuela; Democratic Reform Party (PRD), Antonio Garrigues Walker

Voting strength: (1982 parliamentary election in lower house) PSOE 46%, and 202 seats (26 seats over a majority); AP, PDP, and UL in coalition 25.4%, 106 seats; UCD 7.31%, 12 seats; PCE 3.9%, 4 seats; CiU 3.7%, 12 seats; CDS 2.9%, 2 seats; PNV 1.9%, 8 seats; HB 1%, 2 seats; EE .47%, 1 seat; ERC .47%, 1 seat; PA .33% 0 seats

Communists: PCE membership has declined from a possible high of 160,000 in 1977 to roughly 60,000 today; the party lost 64% of its voters and 20 deputies in the 1982 election; remaining strength is in labor where it dominates the Workers Commissions trade union (one of the country's two major labor centrals), which claims a membership of about 1 million; experienced a modest recovery in 1983 municipal election, receiving 8% of the vote

Other political or pressure groups: on the extreme left, the Basque Fatherland and Liberty (ETA) and the First of October Antifascist Resistance Group (GRAPO) use terrorism to oppose the government; free labor unions (authorized in April 1977) include the Communist-dominated Workers Commissions (CCOO); the Socialist General Union of Workers (UGT), and the smaller independent Workers Syndical Union (USO); the Catholic Church; business and landowning interests; Opus Dei; university students

Member of: Andean Pact (observer),
ASSIMER, Council of Europe, ESRO, FAO,
GATT, 1AEA, 1BRD, ICAC, 1CAO, ICES,
1CO, 1DA, IDB—Inter-American Development Bank, 1EA, 1FAD, 1FC, 1HO, 1LO,
IMF, IMO, INTELSAT, International Lead
and Zinc Study Group, INTERPOL, IOOC,
IPU, 1TC, 1TU, IWC—International Wheat
Council, NATO, OAS (observer), OECD,
UN, UNESCO, UPU, WHO, WIPO, WMO,
WSG, WTO; applied for full membership in
the EC 28 July 1977

Economy

GNP: \$156.4 billion (1983); 70% private consumption, 12% government consumption, 19% gross fixed capital investment; -1% net exports; real growth rate 2.3% (1983)

Agriculture: main crops—grains, vegetables, fruits; virtually self-sufficient in good crop years

Fishing: catch, 1,248,882 metric tons (1982)

Major industries: textiles and apparel (including footwear), food and beverages, metals and metal manufactures, chemicals, shipbuilding, automobiles

Crude steel: 12.7 million metric tons produced (1983), 332 kg per capita

Electric power: 37,815,000 kW capacity (1984); 119.887 billion kWh produced (1984), 3,120 kWh per capita

Exports: \$19.76 billion (f.o.b., 1983); principal items—iron and steel products, machinery, automobiles, fruits and vegetables, textiles, footwear

Imports: \$29.2 billion (c.i.f., 1983); principal items—fuels (40%), machinery, chemicals, iron and steel, vegetables, automobiles

Major trade partners: (1983) 48% EC, 7% US, 8% other developed countries, 3% Communist countries, 33% less developed countries

Aid: economic commitments—US authorizations, \$1.9 billion, including Ex-Im (FY70-83); other Western bilateral (ODA and OOF), \$545.0 million (1970-79); military authorizations—US (FY70-83), \$1.6 billion

Budget: (1983 central government) revenues, \$26 billion; expenditures, \$34 billion; deficit, \$8 billion

Monetary conversion rate: 169.96 pesetas=US \$1 (October 1984)

Fiscal year: calendar year

Communications

Railroads: 16,282 km total; Spanish National Railways (RENFE) operates 13,543 km 1.668-meter gauge, 6,156 km electrified, and 2,295 km double track; FEVE (governmentowned narrow-gauge railways) operates 1,821 km, of predominantly 1.000-meter gauge, and 441 km electrified; privately owned railways operate 918 km, of predominantly 1.000-meter gauge, 512 km electrified, and 56 km double track

Highways: 149,352 km total; 82,070 km national 2,433 km limited-access divided highway, 63,042 km bituminous treated, 17,038 km intermediate bituminous, concrete, or stone block; the remaining 67,282 km are provincial or local roads (bituminous treated, intermediate bituminous, or stone block)

Inland waterways: 1,045 km; of minor importance as transport arteries and contribute little to economy

Pipelines: 265 km crude oil; 1,719 km refined products; 1,130 km natural gas

Ports: 23 major, 175 minor

Civil air: 142 major transport aircraft

Spain (continued)

Sri Lanka

Airfields: (including Balearic and Canary Islands) 117 total, 113 usable; 61 with permanent-surface runways; 4 with runways over 3,659 m, 20 with runways 2,440-3,659 m, 33 with runways 1,220-2,439 m

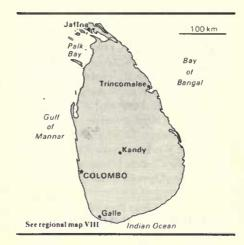
Telecommunications: generally adequate, modern facilities; 13.3 million telephones (35.0 per 100 popl.); 175 AM, 293 FM, 1,405 TV stations; 20 coaxial submarine cables; 2 satellite stations with total of 5 antennas

Defense Forces

Branches: Army, Navy, Air Force

Military manpower: males 15-49, 9,310,000; 7,565,000 fit for military service; 344,000 reach military age (20) annually

Military budget: for fiscal year ending 31 December 1984, \$3.5 billion; 10.2% of the central government budget



Land

65,610 km²; about one-half the size of North Carolina; 44% forest; 31% waste, urban, or other; 25% cultivated

Water

Limits of territorial waters (claimed): 12 nm (economic, including fishing, 200 nm; also pearling in the Gulf of Mannar)

Coastline: 1.340 km

People

 $Population: 16,206,000 \ (July \ 1985), \ average \\ annual \ growth \ rate \ 1.8\%$

Nationality: noun—Sri Lankan(s); adjective—Sri Lankan

Ethnic divisions: 74% Sinhalese; 18% Tamil; 7% Moor; 1% Burgher, Malay, and Veddoh

Religion: 69% Buddhist, 15% Hindu, 8% Christian, 8% Muslim, 0.1% other

Language: Sinhala (official); Sinhala and Tamil listed as national languages; Sinhala spoken by about 74% of population; Tamil spoken by about 18%; English commonly used in government and spoken by about 10% of the population

Literacy: 87%

Labor force: 4 million; 15% unemployed; employed persons—45.9% agriculture, 13.3% mining and manufacturing, 12.4%

trade and transport, 26.3% services and other; extensive underemployment

Organized labor: about 33% of labor force, over 50% of which employed on tea, rubber, and coconut estates

Government

Official name: Democratic Socialist Republic of Sri Lanka

Type: independent state since 1948

Capital: Colombo

Political subdivisions: 9 provinces, 24 administrative districts, and four categories of semiautonomous elected local governments

Legal system: a highly complex mixture of English common law, Roman-Dutch, Muslim, and customary law; new constitution 7 September 1978 reinstituted a strong, independent judiciary; legal education at Sri Lanka Law College and University of Colombo; has not accepted compulsory 1CJ jurisdiction

National holiday: Independence Day, 22 May

Branches: the 1978 constitution established a strong presidential form of government under J. R. Jayewardene, who had been Prime Minister since his party's election victory in July 1977; Jayewardene was elected to a second term in October 1982 and will serve until 1989 regardless of whether Parliament is dissolved; the current Parliament was extended until August 1989 by a national referendum held in December 1982

Government leader: Junius Richard JAYEWARDENE, President (since 1978)

Suffrage: universal over age 18

Elections: national elections ordinarily held every six years; must be held more frequently if government loses confidence vote; the constitution was amended in August 1982 to permit the President to call early presidential election Political parties and leaders: Sri Lanka Freedom Party (SLFP), Sirimavo Ratwatte Dias Bandaranaike; Lanka Sama Samaja Party (LSSP; Trotskyite), C. R. de Silva; Nava Sama Samaja Party (NSSP), V. Nanayakkara; Tamil United Liberation Front, A. Amirthalingam; United National Party (UNP), J. R. Jayewardene; Communist Party/Moscow, K. P. Silva; Communist Party/Peking, N. Shanmugathasan; Mahajana Eksath Peramuna (People's United Front), M. B. Ratnayaka; Janatha Vimukthi Peramuna (JVP; People's Liberation Front), Rohana Wijeweera; All-Ceylon Tamil Congress, Kumar Ponnambalam

Voting strength: (October 1982 presidential election) UNP 52.91%, SLFP 39.07%, JVP 4.18%, All Ceylon Tamil Congress 2.67%, LSSP.9%, NSSP.27%

Communists: approximately 107,000 voted for the Communist Party in the July 1977 general election; Communist Party/Moscow approximately 5,000 members (1975), Communist Party/Peking I,000 members (1970 est.)

Other political or pressure groups: Buddhist clergy, Sinhalese Buddhist lay groups; farleft violent revolutionary groups; labor unions; Tamil separatist groups

Member of: ADB, ANRPC, Colombo Plan, Commonwealth, FAO, G-77, GATT, IAEA, IBRD, ICAO, IDA, IFAD, IFC, ILO, IMF, IMO, INTELSAT, INTERPOL, IPU, IRC, ITU, NAM, UN, UNESCO, UPU, WFTU, WHO, WIPO, WMO, WTO; is applying for membership in ASEAN

Economy

GDP: \$4.9 billion (1983), \$316 per capita; real growth rate 4.9% (1983)

Agriculture: agriculture accounts for about 25% of GDP; main crops—rice, rubber, tea, coconuts

Fishing: catch 211,000 metric tons (1982 est.)

Major industries: processing of rubber, tea, and other agricultural commodities; consumer goods manufacture; garment industry Electric power: 642,000 kW capacity (1984); 2.1 billion kWh produced (1984), 132 kWh per capita

Exports: \$1.1 billion (f.o.b., 1983); tea, rubber, petroleum products, textiles

Imports: \$1.7 billion (c.i.f., 1983); petroleum, machinery, transport equipment, sugar

Major trade partners: (1982) exports—14% US, 6% UK; imports—15% Saudi Arabia, 14% Japan

Budget: (1983) revenues, \$1.0 billion; expenditures, \$1.7 billion

Monetary conversion rate: 25.990 rupees=US\$1 (October 1984)

Fiscal year: I January-31 December

Communications

Railroads: 1,496 km total (1980); all 1.435meter broad gauge; 102 km double track; no electrification; government owned

Highways: 66,176 km total (1979); 24,300 km paved (mostly bituminous treated), 28,916 km crushed stone or gravel, 12,960 km improved earth or unimproved earth; in addition, several thousand km of tracks, mostly unmotorable

Inland waterways: 430 km; navigable by shallow-draft craft

Pipelines: crude, 14 km; refined products, 55 km

Ports: 3 major, 9 minor

Civil air: 8 major transport (including 1 leased)

Airfields: 14 total, 10 usable; 10 with permanent-surface runways; 1 with runways 2,440-3,659 m, 6 with runways 1,220-2,439 in

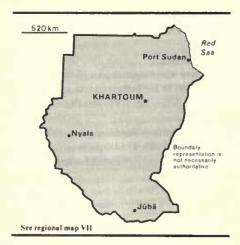
Telecommunications: good international service; 75,000 (est.) telephones (0.5 per 100 popl.); 16 AM, 2 FM stations; 1 TV station; submarine cables extend to India; I ground satellite station

Defense Forces

Branches: Army, Air Force, Navy, Police Force

Military manpower: males 15-49, 4,301,000; 3,378,000 fit for military service; 188,000 reach military age (18) annually

Military budget: for fiscal year ending 31 December 1985, \$117.6 million, 5% of central government estimated budget



Land

2,505,813 km²; over one-fourth the size of the US; 37% arable (3% cultivated); 33% desert, waste, or urban; 15% grazing; 15% forest

Land boundaries: 7,805 km

Water

Limits of territorial waters (claimed): 12 nm (plus 6 nm "necessary supervision zone")

Coastline: 853 km

People

Population: 21,761,000 (July 1985), average annual growth rate 2.7%

Nationality: noun—Sudanese (sing. and pl.); adjective—Sudanese

Ethnic divisions: 52% black, 39% Arab, 6% Beja, 2% foreigners, 1% other

Religion: 70% Sunni Muslim in north, 20% indigenous beliefs, 5% Christian (mostly in south)

Language: Arabic (official), Nubian, Ta Bedawie, diverse dialects of Nilotic, Nilo-Hamitic, and Sudanic languages, English; program of Arabization in process

Literacy: 20%

Labor force: 8.6 million (1979); roughly 78% agriculture, 12% services, 10% industry; labor shortages for almost all categories of

employment coexist with urban unemployment

Government

Official name: Democratic Republic of the Sudan

Type: republic under military control since coup in May 1969

Capital: Khartoum

Political subdivisions: 8 regions

Legal system: based on English common law and Islamic law; in September 1983 President Nimeiri declared the penal code would conform to Islamic law; some separate religious courts; permanent constitution promulgated April 1973; legal education at University of Khartoum and extension of Cairo University at Khartoum; accepts compulsory ICJ jurisdiction, with reservations

National holiday: Independence Day, 1 January

Branches: President and Cabinet; unicameral legislature (151-member National People's Assembly); regional assemblies

Government leader: General Abdel Rahman SUWAR EL DAHAB, Chairman, Transitional Military Council (since 9 April 1985)

Suffrage: universal adult

Elections: presidential referendum last held in 1983

Political parties and leaders: all political parties outlawed since May 1969

Other political or pressure groups: Muslim Brotherhood has participated actively in government since 1977; Ansar Muslim sect and National Unionist Party do not participate directly in government

Member of: AfDB, APC, Arab League, FAO, G-77, IAEA, IBRD, ICAC, ICAO, IDA, IDB—Islamic Development Bank, IFAD, IFC, ILO, IMF, IMO, INTELSAT, INTERPOL, ITU, NAM, OAU, OIC, UN, UNESCO, UPU, WFTU, WHO, WIPO, WMO, WTO

Economy

GDP: \$7.31 billion at current prices (FY84), \$346 per capita at current prices (FY83)

Agriculture: main crops—sorghum, millet, wheat, sesame, peanuts, beans, barley; not self-sufficient in food production; main cash crops—cotton, gum arabic, peanuts, sesame

Major industries: cotton ginning, textiles, brewery, cement, edible oils, soap, distilling, shoes, pharmaceuticals

Electric power: 450,000 kW capacity (1984); 1.419 billion kWh produced (1984), 67 kWh per capita

Exports: \$790 million (f.o.b., FY84 proj.); cotton (31%), gum arabic, peanuts, sesame; \$40 million exports to Communist countries (FY82)

Imports: \$1.8 billion (c.i.f., FY84 proj.); textiles, petroleum products, foodstuffs, transport equipment, manufactured goods

Major trade partners: UK, FRG, Italy, US, Saudi Arabia, France, Egypt, Japan

Budget: (FY84) public revenue \$1.24 billion, total expenditures \$2.9 billion, including development expenditure of \$498 million

Monetary conversion rate: 1.32 Sudanese pounds=US\$1 (October 1984) official; 2.60 Sudanese pounds=US\$1 free market (October 1984)

Fiscal year: 1 July-30 June

Communications

Railroads: 5,516 km total; 4,800 km 1.067meter gauge, 716 km 1.6096-meter gauge plantation line

Highways: 20,000 km total; 2,000 km bituminous treated, 4,000 km gravel, 2,304 km improved earth; remainder unimproved earth and track

Inland waterways: 5,310 km navigable

Pipelines: refined products, 815 km

Ports: 1 major (Port Sudan)

Suriname

Civil air: 13 major transport aircraft

Airfields: 89 total, 79 usable; 9 with permanent-surface runways; 4 with runways 2,440-3,659 m, 32 with runways 1,220-2,439 m

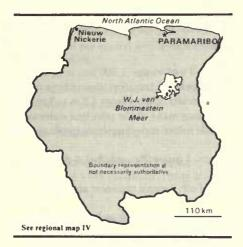
Telecommunications: large system by African standards, but barely adequate; consists of radio relay, cables, radio communications, and troposcatter; domestic satellite system with 14 stations; 68,500 telephones (0.4 per 100 popl.); 4 AM, no FM, 2 TV stations; 1 Atlantic Ocean satellite station

Defense Forces

Branches: Army, Navy, Air Force, Air Defense Force

Military manpower: males 15-49, 5,006,000; 3,059,000 fit for military service; 229,000 reach military age (18) annually

Military budget: for fiscal year ending 14 September 1985, \$211.5 million; 10% of central government budget



Land

163,265 km²; slightly larger than Georgia; negligible arable land, meadow and pasture; 76% forest; 16% built on, waste, or other; 8% unused but potentially productive

Land boundaries: 1,561 km

Water

Limits of territorial waters (claimed): 12 nm (economic, including fishing, 200 nm)

Coastline: 386 km

People

Population: 377,000 (July 1985), average annual growth rate 1.8%

Nationality: noun—Surinamer(s); adjective—Surinamese

Ethnic divisions: 37% Hindustani (East Indian), 31% Creole (black and mixed), 15.3% Javanese, 10.3% Bush Negro, 2.6% Amerindian, 1.7% Chinese, 1.0% Europeans, 1.7% other

Religion: Hindu, Muslim, Roman Catholic, Moravian, other

Language: Dutch (official); English widely spoken; Sranang Tongo (Surinamese, sometimes called Taki-Taki) is native language of Creoles and much of the younger population and is lingua franca among others; Hindi; Javanese

Literacy: 65%

Labor force: 100,000; unemployment 20% (1983)

Organized labor: approx. 33% of labor force

Government

Official name: Republic of Suriname

Type: military-civilian rule

Capital: Paramaribo

Political subdivisions: 9 districts, each headed by District Commissioner responsible to Minister of Internal Affairs, Local Administration, and Justice; 100 People's Committees" installed at local level

Legal system: suspended constitution; judicial system functions in ordinary civil and criminal cases

National holiday: Independence Day, 25 November

Branches: civilian government controlled by the military

Government leaders: Lt. Col. Desire BOUTERSE, Army Commander and strongman (since February 1980); Lachmipersad Frederick RAMDAT-MISIER, Acting President (figurehead; since February 1982); Willem Alfred UDEN-HOUT, Prime Minister (since February 1984)

Suffrage: suspended

Elections: none planned

Political parties and leaders: 25 February National Unity Movement (November 1983) established by Bouterse; regular party activity officially suspended, although some continue low-level functioning; leftists (all small groups)—Revolutionary People's Party (RVP), Michael Naarendorp; Progressive Workers and Farmers (PALU), Iwan Krolis Member of: ECLA, FAO, GATT, G-77, IBA, IBRD, ICAO, IDB—Inter-American Development Bank, ILO, IMF, IMO, INTERPOL, ITU, NAM, OAS, PAHO, SELA, UN, UNESCO, UPU, WHO, WIPO, WMO

Economy

GDP: \$1.298 billion (1983); \$3,250 per capita (1983); real growth rate -3.3% (1983)

Agriculture: main crops—rice, sugarcane, bananas

Major industries: bauxite mining, alumina and aluminum production, lumbering, food processing

Electric power: 400,000 kW capacity (1984); 1.4 billion kWh produced (1984), 3,784 kWh per capita

Exports: \$429 million (f.o.b., 1982); alumina, bauxite, aluminum, rice, wood and wood products

Imports: \$457 million (c.i.f., 1983); capital equipment, petroleum, iron and steel, cotton, flour, meat, dairy products

Major trade partners: exports—41% US, 33% EC, 12% other European countries; imports—33% EC, 31% US, 16% Caribbean countries (1977)

Aid: economic—bilateral commitments, including Ex-Im—US (FY70-83), \$2.5 million, Western (non-US) countries, ODA and OOF (1970-82), \$1.4 billion; no military aid

Budget: revenues, \$289 million; expenditures, \$441 million (1982)

Monetary conversion rate: 1.76 Suriname guilders=US\$1 (November 1984)

Fiscal year: calendar year

Communications

Railroads: 166 km total; 86 km 1.000-meter gauge, government owned, and 80 km 1.435-meter standard gauge; all single track

Highways: 8,800 km total; 1,000 km paved, 5,400 km bauxite gravel, crushed stone, or improved earth

Inland waterways: 1,200 km; most important means of transport; oceangoing vessels with drafts ranging from 4.2 m to 7 m can navigate many of the principal waterways while native canoes navigate upper reaches

Ports: 1 major (Paramaribo), 6 minor

Civil air: 2 major transport aircraft

Airfields: 39 total, 38 usable; 4 with permanent-surface runways; 1 with runways 2,440-3,659 m, 1 with runways 1,220-2,439 m

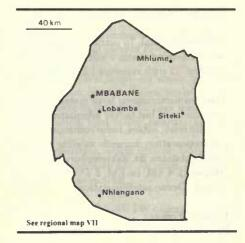
Telecommunications: international facilities good; domestic radio-relay system; 27,500 telephones (6.3 per 100 popl.); 6 AM, 10 FM, 6 TV stations; 2 Atlantic satellite stations

Defense Forces

Branches: National Army (including Infantry Battalion, Military Police Brigade Navy [company-size], Air Force)

Military manpower: males 15-49, 71,000; 43,000 fit for military service

Military budget: 1983, \$41.8 million; 8.2% of central government budget



Land

17,363 km²; slightly smaller than New Jersey; mostly crop or pasture

Land boundaries: 435 km

People

 $\begin{tabular}{ll} Population: 671,000 (July 1985), average annual growth rate <math>3.0\% \end{tabular}$

Nationality: noun—Swazi(s); adjective— Swazi

Ethnic divisions: 96% African, 3% European, 1% mulatto

Religion: 57% Christian, 43% indigenous beliefs

Language: English and siSwati (official); government business conducted in English

Literacy: 65%

Labor force: 195,000; over 60,000 engaged in subsistence agriculture; 55,000-60,000 wage earners, many only intermittently, with 36% agriculture and forestry, 20% community and social services, 14% manufacturing, 9% construction, 21% other; 12,000 employed in South Africa (1982)

Organized labor: about 15% of wage earners are unionized

Government

Official name: Kingdom of Swaziland

Type: monarchy; independent member of Commonwealth since September 1968

Capital: Mbabane (administrative)

Political subdivisions: 4 administrative districts

Legal system: based on South African Roman-Dutch law in statutory courts, Swazi traditional law and custom in traditional courts; legal education at University of Botswana and Swaziland; has not accepted compulsory ICJ jurisdiction

National holiday: Somhlolo (Independence) Day, 6 September

Branches: constitution was repealed and Parliament dissolved by King Sobhuza II (deceased August 1982) in April 1973; new bicameral Parliament (Senate, House of Assembly) formally opened in January 1979; 80-member electoral college chose 40 members of lower house and 10 members of upper house; additional 10 members for each house chosen by King; executive authority vested in the King or Queen (with the advice of the Supreme Council of State), whose assent is required before parliamentary acts become law; King's authority exercised through Prime Minister and Cabinet who must be members of Parliament; judiciary is part of Ministry of Justice but otherwise independent of executive and legislative branches; cases from subordinate courts can be appealed to the High Court and the Court of Appeal

Government leaders: Head of State, Ntombi THWALA, Queen Regent (since September 1983); Prince Bhekimpi DLAMINI, Prime Minister (since March 1983)

Suffrage: universal for adults

Communists: no Communist party

Member of: AfDB, FAO, G-77, GATT (de facto), IBRD, ICAO, IDA, IFAD, IFC, ILO, IMF, INTERPOL, ISO, ITU, NAM, OAU, SADCC, UN, UNESCO, UPU, WHO

Economy

GDP: approximately \$580 million (1983), about \$900 per capita; annual real growth 1.7% (1979-82)

Agriculture: main crops—maize, cotton, rice, sugar, and citrus fruits

Major industry: mining

Electric power: 115,000 kW tapacity (1984); 150 million kWh produced (1984), 230 kWh per capita

Exports: \$330 million (f.o.b., 1983); sugar, asbestos, wood and forest products, citrus, and canned fruit

Imports: \$464 million (f.o.b., 1983); motor vehicles, chemicals, petroleum products, and foodstuffs

Major trade partners: South Africa, UK, US; member of South African Customs Union

Aid: economic commitments—Western (non-US) countries, ODA and OOF (1970-82), \$280 million; US (FY70-83), \$73 million

Budget: 1983/84 (est.)—revenues, \$170 million; current expenditures, \$120 million

Monetary conversion rate: the Swazi lilangeni exchanges at par with the South African rand; 2.1 emalangeni=US\$1 (30 December 1984)

Fiscal year: 1 April-31 March

Communications

Railroads: 515 km 1.067-meter gauge, single track

Highways: 2,853 km total; 510 km paved, 1,230 km crushed stone, gravel, or stabilized soil, and 1,113 km improved earth

Civil air: 6 major transport aircraft

Airfields: 27 total, 27 usable; 1 with runways 2,440-3,659, 1 with runways 1,220-2,439 m

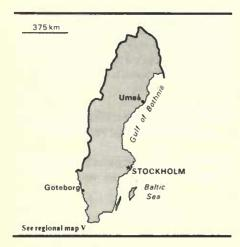
Telecommunications: system consists of carrier-equipped open-wire lines and low capacity radio-relay links; 15,400 telephones (2.3 per 100 popl.); 4 AM, 8 FM, 11 TV stations; Atlantic Ocean satellite station

Defense Forces

Branches: Swaziland Umbutfo Defense Force, Royal Swaziland Police Force

Military manpower: males 15-49, 146,000; 84,000 fit for military service

Sweden



Land

449,964 km²; larger than California; 55% forest, 7% arable, 2% meadow and pasture, 36% other

Land boundaries: 2,196 km

Water

Limits of territorial waters (claimed): 12 nm (fishing 200 nm)

Coastline: 3,218 km

People

Population: 8,338,000 (July 1985), average annual growth rate 0%

Nationality: noun—Swede(s); adjective—Swedish

Ethnic divisions: homogeneous white population; small Lappish minority; est. 12% foreign born or first generation immigrants (Finns, Yugoslavs, Danes, Norwegians, Greeks)

Religion: 93.5% Evangelical Lutheran, I.0% Roman Catholic, 5.5% other

Language: Swedish, small Lapp- and Finnish-speaking minorities; immigrants speak native languages

Literacy: 99%

Labor force: 4.35 million; 31% private services; 30.6% government services; 21.9%

mining and manufacturing; 7.2% construction; 5.2% agriculture, forestry, and fishing; 0.9% electricity; gas, and waterworks; 3.5% unemployed (1983 average)

Organized labor: 80% of labor force

Government

Official name: Kingdom of Sweden

Type: constitutional monarchy

Capital: Stockholm

Political subdivisions: 24 counties, 278 municipalities (townships)

Legal system: civil law system influenced by customary law; a new constitution was adopted in 1975 replacing the Acts of 1809, 1866, and 1949; legal education at Universities of Lund, Stockholm, and Uppsala; accepts compulsory ICJ jurisdiction, with reservations

National holiday: no national holiday; King's birthday, 30 April, celebrated as such by Swedish embassies

Branches: legislative authority rests with unicameral parliament (Riksdag); executive power vested in Cabinet, responsible to parliament; Supreme Court, 6 superior courts, 108 lower courts

Government leaders: CARL XVI Gustaf, King (since September 1973); Olof PALME, Prime Minister (since September 1982)

Suffrage: universal but not compulsory over age 18; after three years of legal residence immigrants may vote in county and municipal but not national elections

Elections: every three years (next in September 1985)

Political parties and leaders: Moderate coalition (conservative), Ulf Adelsohn; Center, Thorbjörn Fälldin; People's Party (Liberal), Bengt Westerberg; Social Democratic, Olof Palme; Left Party-Communist (VPK), Lars

Werner; Swedish Communist Party (SKP), Roland Pettersson; Communist Workers' Party, Rolf Hagel

Voting strength: (1982 election) 45.9% Social Democratic, 23.6% Moderate Coalition, 15.5% Center, 5.9% Liberal, 5.6% Communist, 3.8% other

Communists: VPK and SKP; VPK, the major Communist party, is reported to have roughly 17,800 members; in the 1982 election, the VPK attracted 308,899 votes; in addition, there are 4 other active Communist parties, for which membership figures are not available; in the 1982 elections, these parties obtained an additional 6,500 votes

Member of: ADB, Council of Europe, DAC, EC (Free Trade Agreement), EFTA, ESRO, FAO, GATT, IAEA, IBRD, ICAC, ICAO, ICES, ICO, IDA, IDB—Inter-American Development Bank, IEA, IFAD, IFC, IHO, ILO, IMF, IMO, INTERPOL, INTELSAT, International Lead and Zinc Study Group, IPU, ISO, ITU, IWC—International Whaling Commission, IWC—International Wheat Council, Nordic Council, OECD, UN, UNESCO, UPU, WHO, WIPO, WMO, WSG

Economy

GDP: \$86.9 billion, \$10,434 per capita (1983); 53.3% private consumption, 12.7% private investment, 29.7% government consumption; 6.0% public investment; 1.0% change in stock building; 0.9% net exports of goods and services; 1983 growth rate, 2.3%

Agriculture: animal husbandry predominates, with milk and dairy products accounting for 37% of farm income; main crops—grains, sugar beets, potatoes; 100% self-sufficient in grains and potatoes, 85% self-sufficient in sugar beets

Fishing: catch 259,000 metric tons (1982), exports \$76 million, imports \$199.1 million

Major industries: iron and steel, precision equipment (bearings, radio and telephone parts, armaments), wood pulp and paper products, processed foods, motor vehicles

Switzerland

Shortages: coal, petroleum, textile fibers, potash, salt, oils and fats, tropical products

Crude steel: 3.9 million metric tons produced (1982), 468 kg per capita

Electric power: 36,841,000 kW capacity (1984); 112.885 billion kWh produced (1984), 13,544 kWh per capita

Exports: \$26.28 billion (f.o.b., 1983); machinery, motor vehicles, wood pulp, paper products, iron and steel products, metal ores and scrap, chemicals

Imports: \$25.022 billion (c.i.f., 1983); machinery, motor vehicles, petroleum and petroleum products, textile yarn and fabrics, iron and steel, chemicals, food, live animals

Major trade partners: EC 46.1%, other developed 33.9%, non-OPEC less developed countries 7.7%, OPEC 7.2%, CEMA 3.0% (1982)

Aid: donor—economic aid commitments (ODA and OOF) (1970-82), \$4.8 billion

Budget: (1984/85) revenues \$28.0 billion, expenditures \$38.1 billion, deficit \$10.1 billion

Monetary conversion rate: 8.7 kronor=US\$1 (1 November 1983)

Fiscal year: 1 July-30 June

Communications

Railroads: 12,518 km total; Swedish State Railways (SJ)—11,179 km 1.435-meter standard gauge, 6,959 km electrified and 1,152 km double track; 182 km 0.891-meter gauge; 117 km rail ferry service; privately owned railways—511 km 1.435-meter standard gauge, 332 km electrified; 371 km 0.891-meter gauge electrified

Highways: classified network, 97,400 km, of which 51,899 km paved; 20,659 km gravel; 24,842 km unimproved earth

Inland waterways: 2,052 km navigable for small steamers and barges

Ports: 17 major and 30 minor

Civil air: 65 major transports

Airfields: 262 total, 258 usable; 136 with permanent-surface runways; 9 with runways 2,440-3,659 m, 89 with runways 1,220-2,439 m

Telecommunications: excellent domestic and international facilities; 7.13 million telephones (85.5 per 100 popl.); 3 AM, 343 FM, 814 TV stations; 9 submarine coaxial cables, 2 Atlantic Ocean satellite stations

Defense Forces

Branches: Royal Swedish Army, Royal Swedish Air Force, Royal Swedish Navy

Military manpower: males 15-49, 2,086,000; 1,848,000 fit for military service; 62,000 reach military age (19) annually

Military budget: for fiscal year ending 30 June 1985, \$2.7 billion proposed; about 7.4% of proposed central government budget

80 km



See regional map V

Land

41,228 km²; the size of Massachusetts, Connecticut, and Rhode Island combined; 43% meadow and pasture, 24% forest, 20% waste or urban, 3% inland water

Land boundaries: 1,884 km

People

Population: 6,512,000 (July 1985), average annual growth rate 0.2%

Nationality: noun—Swiss (sing. & pl.); adjective—Swiss

Ethnic divisions: total population—65% German, 18% French, 10% Italian, 1% Romansch, 5% other; Swiss nationals—74% German, 20% French, 4% Italian, 1% Romansch, 1% other

Religion: 49% Catholic, 48% Protestant, 0.3% Jewish

Language: total population—65% German, 18% French, 12% Italian, 1% Romansch, 4% other; Swiss nationals—74% German, 20% French, 4% Italian, 1% Romansch, 1% other

Literacy: 99%

Labor force: 3.05 million, about 706,000 foreign workers, mostly Italian; 42% services, 39% industry and crafts, 11% government, 7% agriculture and forestry, 1% other; approximately 0.8% unemployed in October 1983

Switzerland (continued)

Organized labor: 20% of labor force

Government

Official name: Swiss Confederation

Type: federal republic

Cavital: Bern

Political subdivisions: 23 cantons (3 divided into half cantons)

Legal system: civil law system influenced by customary law; constitution adopted 1874, amended since; judicial review of legislative acts, except with respect to federal decrees of general obligatory character; legal education at Universities of Bern, Geneva, and Lausanne and four other university schools of law; accepts compulsory ICJ jurisdiction, with reservations

National holiday: National Day, 1 August

Branches: bicameral parliament (National Council, Council of States) has legislative authority; federal council (Bundesrat) has executive authority; justice left chiefly to cantons

Government leader: Kurt FURGLER, President (1985; presidency rotates annually)

Suffrage: universal over age 20

Elections: held every four years; next elections 1987

Political parties and leaders: Social Democratic Party (SPS), Helmuth Hubacher, president; Radical Democratic Party (FDP), Yann Richter, president; Christian Democratic People's Party (CVP), Hans Wyer, president; Swiss People's Party (SVP), Fritz Hofmann, chairman; Labor Party (PdA), Armand Magnin, chairman; National Aetion Party (NA), Hans Zwicky, chairman; Independents' Party (LdU), Walter Biel, president; Republican Movement (Rep); Liberal Party (LPS) Rud Thi Sazrasin, president; Evangelical People's Party (EVP), Paul Gysel, president; Maoist Party (POSH/PSA); Green Party (GP); Autonomous Socialist

Party (PSA), Werner Carobbio, seeretary; Progressive Swiss Organization (POS), George Degen, secretary

Voting strength: (1983 election) 23.4% FDP, 22.8% SPS, 20.5% CVP, 11.1% SVP, 3.5% NA, 2.9% GP, 16.1% others

Communists: about 5,000 members

Member of: ADB, Couneil of Europe, DAC, EFTA, ELDO (observer), ESRO, FAO, GATT, IAEA, ICAC, ICAO, ICO, IDB—Inter-American Development Bank, IEA, IFAD, ILO, IMO, INTELSAT, INTERPOL, IPU, ITU, IWC—International Wheat Council, OECD, UNESCO, UPU, World Confederation of Labor, WFTU, WHO, WIPO, WMO, WSG, WTO; permanent observer status at the UN; does not hold UN membership

Economy

GNP: \$100.2 billion (1983), \$15,390 per capita; 60% consumption, 22% investment, 0.13% government, -1% net foreign balance; real growth rate 0% (1983)

Agriculture: dairy farming predominates; less than 50% self-sufficient; food shortages—fish, refined sugar, fats and oils (other than butter), grains, eggs, fruits, vegetables, meat

Major industries: machinery, ehemicals, watches, textiles, precision instruments

Shortages: praetically all important raw materials except hydroelectric energy

Electric power: 16,690,000 kW capacity (1984); 56.203 billion kWh produced (1984), 8,650 kWh per capita

Exports: \$25.6 billion (f.o.b., 1983); principal items—machinery and equipment, chemicals, precision instruments, metal products, textiles, foodstuffs

Imports: \$28.6 billion (f.o.b., 1983); principal items—machinery and transportation equipment, metals and metal products, foodstuffs, chemicals, textile fibers and yarns

Major trade partners: 57% EC, 22% other developed, 4% Communist, 15% less developed countries

Aid: donor—bilateral eeonomic aid committed, ODA and OOF (1970-82), \$1.1 billion

Budget: receipts, \$8.45 billion; expenditures, \$9.0 billion; deficit, \$0.55 billion (1983)

Monetary conversion rate: 2.44 franes=US\$1 (third quarter 1984)

Fiscal year: ealendar year

Communications

Railroads: 5,157 km total; 2,952 km government owned (SBB), 2,879 km 1.435-meter standard gauge; 73 km 1.000-meter narrow gauge; I,432 km donble track, 99% electrified; 2,203 km nongovernment owned, 710 km 1.435-meter standard gauge, I,418 km 1.000-meter gauge, 75 km 0.790-meter gauge, 100% electrified

Highways: 62,145 km total (all paved), of which 18,620 km are canton and 1,057 km are national highways (740 km autobahn); 42,468 km are communal roads

Pipelines: 314 km crude oil; 1,046 km natural gas

Inland waterways: 65 km; Rhine River— Basel to Rheinfelden, Schaffhausen to Constanz; in addition, there are 12 navigable lakes

Ports: 1 major (Basel), 2 minor (all inland)

Civil air: 89 major transport aircraft

Airfields: 75 total, 72 usable; 42 with permanent-surface runways; 2 with runways over 3,660 m, 6 with runways 2,440-3,659 m, 16 with runways 1,220-2,439 m

Telecommunications: excellent domestic, international, and broadcast services; 4.98 million telephones (77.0 per 100 popl.); 7 AM, 209 FM, 1,203 TV stations; 1 satellite station with 2 Atlantic Ocean antennas

Syria

Defense Forces

Branches: Army, Air Force

Military manpower: males 15-49, 1,707,000; 1,475,000 fit for military service; 50,000 reach military age (20) annually

Military budget: proposed for fiscal year ending 31 December 1985, \$1.9 billion; 20.1% of proposed central government budget



See regional map VI

Land

185,180 km² (including 1,295 km² of Israelioccupied territory); the size of North Dakota; 48% arable, 29% grazing, 21% desert, 2% for-

Land boundaries: 2,196 km (1967) (excluding occupied area 2,156 km)

Water

Limits of territorial waters (claimed): 35 nm

Coastline: 193 km

People

Population: 10,535,000 (July 1985), average annual growth rate 3.7%

Nationality: noun—Syrian(s); adjective— Syrian

Ethnic divisions: 90.3% Arab; 9.7% Kurds, Armenians, and other

Religion: 74% Sunni Muslim; 16% Alawite, Druze, and other Muslim sects; 10% Christian (various sects)

Language: Arabic (official), Kurdish, Armenian, Aramaic, Circassian; French and English widely understood

Literacy: about 50%

Labor force: 2.3 million; 37% miscellaneous services, 32% agriculture, 31% industry

(including construction); majority unskilled; shortage of skilled labor

Organized labor: 5% of labor force

Government

Official name: Syrian Arab Republic

Type: republic; under leftwing military regime since March 1963

Capital: Damascus

Political subdivisions: 13 provinces and city of Damascus administered as separate unit

Legal system: based on Islamic law and civil law system; special religious courts; constitution promulgated in 1973; legal education at Damascus University and University of Aleppo; has not accepted compulsory ICJ jurisdiction

National holiday: Independence Day, 17 April

Branches: executive powers vested in President and Council of Ministers; power rests in unicameral legislative (People's Council); seat of power is the Ba'th Party Regional (Syrian) Command

Government leader: Lt. Gen. Hafiz al-ASSAD, President (since February 1971)

Suffrage: universal at age 18

Elections: People's Council election November 1983; presidential election February 1985

Political parties and leaders: ruling party is the Arab Socialist Resurrectionist (Ba'th) Party: the Progressive National Front is dominated by Ba'thists but includes independents and members of the Syrian Arab Socialist Party (ASP), Arab Socialist Union (ASU), Socialist Unionist Movement, and Syrian Communist Party (SCP)

Communists: mostly sympathizers, numbering about 5,000

Tanzania

Other political or pressure groups: non-Ba'th parties have little effective political influence; Communist Party ineffective; greatest threat to Assad regime lies in factionalism in the military; conservative religious leaders; Muslim Brotherhood

Member of: Arab League, FAO, G-77, IAEA, IBRD, ICAO, IDA, IDB—Islamic Development Bank, IFAD, IFC, ILO, IMF, IMO, INTELSAT, INTERPOL, IOOC, IPU, ITU, IWC—International Wheat Council, NAM, OAPEC, OIC, UN, UNESCO, UPU, WFTU, WHO, WMO, WSG, WTO

Economy

GDP: \$19.7 billion (1983), \$1,964 per capita; real GDP growth rate 3% (1983)

Agriculture: main crops—cotton, wheat, barley, tobacco; sheep and goat raising; self-sufficient in most foods in years of good weather

Major industries: textiles, food processing, beverages, tobacco; petroleum—163,000 b/d production (1982), 220,000 b/d refining capacity

Electric power: 2,257,000 kW capacity (1984); 5.93 billion kWh produced (1984), 588 kWh per capita

Exports: \$1.8 billion (f.o.b., 1983); petroleum, textiles and textile products, tobacco, fruits and vegetables, cotton

Imports: \$7.3 billion (f.o.b., 1983); petroleum, machinery and metal products, textiles, fuels, foodstuffs

Major trade partners: exports—Italy, Romania, US, USSR; imports—Iran, FRG, Italy, Saudi Arabia

Budget: 1983—revenues \$5.4 billion (excluding Arab aid payments); expenditures \$8.6 billion

Monetary conversion rate: 3.925 Syrian pounds=US\$1 (official rate, February 1984); two other officially sanctioned rates—the "parallel" and "tourist" rates are determined by the government guided by supply and demand

Fiscal year: calendar year

Communications

Railroads: 1,543 km total; 1,281 km standard gauge, 262 km 1.050-meter narrow gauge

Highways: 16,939 km total; 12,051 km paved, 2,625 km gravel or crushed stone, 2,263 km improved earth

Inland waterways: 672 km; of little importance

Pipelines: 1,304 km crude oil; 515 km refined products

Ports: 3 major (Tartus, Latakia, Baniyas), 2 minor

Civil air: 11 major transport aircraft

Airfields: 77 total, 71 usable; 27 with permanent-surface runways; 21 with runways 2,440-3,659 m, 3 with runways 1,220-2,439 m

Telecommunications: fair system currently undergoing significant improvement; 472,000 telephones (4.7 per 100 popl.); 9 AM, no FM, 40 TV stations; 1 Indian Ocean satellite station; 1 Intersputnik satellite station under construction; 1 submarine cable; coaxial cable and radio-relay to Iraq, Jordan, Turkey, and Lebanon (inactive)

Defense Forces

Branches: Syrian Arab Army, Syrian Arab Air Force, Syrian Arab Navy

Military manpower: males 15-49, 2,316,000; 1,298,000 fit for military service; about 109,000 reach military age (19) annually



Land

942,623 km² (including islands of Zanzibar and Pemba, 2,642 km²); more than twice the size of California; forest 45%, meadow and pasture 37%, inland water 6%, arable 4%, crop 1%, other 7%

Land boundaries: 3,883 km

Water

Limits of territorial waters (claimed): 50 nm

Coastline: 1,424 km (this includes 113 km Mafia Island, 177 km Pemba Island, and 212 km Zanzibar)

People

Population: 21,733,000 (July 1985), average annual growth rate 3.2%

Nationality: noun—Tanzanian(s); adjective—Tanzanian

Ethnic divisions: mainland—99% native African consisting of well over 100 tribes; 1% Asian, European, and Arab; Zanzibar—almost all Arab

Religion: mainland—33% Christian, 33% Muslim, 33% indigenous beliefs; Zanzibar—almost all Muslim

Language: Swahili and English (official); English primary language of commerce, administration, and higher education; Swahili widely understood and generally used for communication between ethnic groups; first

language of most people is one of the local languages; primary education is generally in Swahili

Literacy: 79%

Labor force: 208,680 in paid employment (1983); 90% agriculture, 10% industry and commerce

Organized labor: 15% of labor force

Government

Official name: United Republic of Tanzania

Type: republic; single party constitutionally supreme on the mainland and on Zanzibar

Capital: Dar es Salaam

Political subdivisions: 25 regions—20 on mainland, 5 on Zanzibar

Legal system: based on English common law; permanent constitution adopted 1977, replaced interim constitution adopted 1965; Zanzibar has its own constitution but remains subject to provisions of the union constitution; judicial review of legislative acts limited to matters of interpretation; legal education at University of Dar es Salaam; has not accepted compulsory ICJ jurisdiction

National holiday: Union Day, 26 April; Independence Day, 9 December

Branches: President Julius Nyerere has full executive authority on the mainland; National Assembly dominated by Nyerere and the Chama Cha Mapinduzi (Revolutionary Party); National Assembly consists of 233 members, 72 from Zanzibar, of whom 10 are directly elected, 65 appointed from the mainland, and 96 directly elected from the mainland (these numbers are slated to be changed when amendments to the Constitution are approved)

Government leaders: Julius Kambarage NYERERE, President (Chief Minister 1960-62; President since 1962); Ali Hassan MWINYI, Vice President (since April 1972) and President of Zanzibar (since October 1980); Salim Ahmed SALIM, Prime Minister (since November 1979) Suffrage: universal adult over age 18

Political party and leader: Chama Cha Mapinduzi (Revolutionary Party), only political party, dominated by Nyerere; has considerable power over domestic policies and the enforcement of them

Voting strength: (October 1980 national elections) close to 7 million registered voters; Nyerere received 93% of about 6 million votes cast; general elections scheduled for late 1985

Communists: a few Communist sympathizers, especially on Zanzibar

Member of: AfDB, Commonwealth, FAO, G-77, GATT, IAEA, IBRD, ICAC, ICAO, ICO, IDA, IFAD, IFC, ILO, IMF, IMO, INTELSAT, INTERPOL, ITU, NAM, OAU, SADCC, UN, UNESCO, UPU, WHO, WMO, WTO

Economy

GDP: \$4.2 billion (1984), \$210 per capita; real growth rate, 0.6% (1984 prelim.)

Agriculture: main crops—cotton, coffee, sisal on mainland; cloves and coconuts on Zanzibar

Major industries: primarily agricultural processing (sugar, beer, cigarettes, sisal twine), diamond mine, oil refinery, shoes, cement, textiles, wood products

Electric power: 429,000 kW capacity (1984); 1.127 billion kWh produced (1984), 53 kWh per capita

Exports: \$396 million (f.o.b., 1984); coffee, cotton, sisal, cashew nuts, meat, cloves, to-bacco, tea, coconut products

Imports: \$83I million (c.i.f., 1984); manufactured goods, machinery and transport equipment, cotton piece goods, crude oil, foodstuffs

Major trade partners: exports—FRG, UK, US; imports—FRG, UK, US, Iran

External debt: \$2.8 billion (1983); debt service ratio 68.1% (1984—not including IMF)

Budget: (1984/85) revenues, \$891.8 million; current expenditures, \$1.017 billion; development expenditures, \$359.5 million

Aid: economic aid commitments from Western (non-US) countries (1970-79), ODA and OOF, \$100 million; US, including Ex-Im (FY70-80), \$200 million

Monetary conversion rate: 17 Tanzanian shillings=US\$1 (14 June 1984)

Fiscal year: 1 July-30 June

Communications

Railroads: 3,555 km total; 960 km 1.067meter gauge; 2,595 km 1.000-meter gauge, 6.4 km double track; 962 km Tan-Zam Railroad 1.067-meter gauge in Tanzania

Highways: total 34,260 km, 3,620 km paved; 5,529 km gravel or crushed stone; remainder improved and unimproved earth

Pipelines: 982 km crude oil

Inland waterways: 1,168 km of navigable streams; several thousand km navigable on Lakes Tanganyika, Victoria, and Malawi

Ports: 3 major (Dar es Salaam, Mtwara, Tanga)

Civil air: 7 major transport aircraft

Airfields: 101 total, 94 usable; 11 with permanent-surface runways; 3 with runways 2,440-3,659 m, 47 with runways 1,220-2,439 m

Telecommunications: fair system of open wire, radio relay, and troposcatter; 96,600 telephones (0.6 per 100 popl.); 6 AM, no FM, 2 TV stations; 1 Indian Ocean satellite station

Defense Forces

Branches: Tanzanian People's Defense Force includes Army, Navy, and Air Force; paramilitary Police Field Force Unit

Military manpower: males 15-49, 4,569,000; 2,624,000 fit for military service

Thailand



Land

514,820 km²; about the size of Texas; 56% forest, 24% farm, 20% other

Land boundaries: 4,868 km

Water

Limits of territorial waters (claimed): 12 nm (economic, including fishing, 200 nm)

Coastline: 3,219 km

People

Population: 52,700,000 (July 1985), average annual growth rate 1.9%

Nationality: noun—Thai (sing. and pl.); adjective—Thai

Ethnic divisions: 75% Thai, 14% Chinese, 11% other

Religion: 95.5% Buddhist, 4% Muslim, 0.5% other

Language: Thai; English secondary language of elite; ethnic and regional dialects

Literacy: 84%

Labor force: 23.4 million (1981 est.); 76% agriculture, 9% industry and commerce, 9% services, 6% government

Government

Official name: Kingdom of Thailand

Type: constitutional monarchy

Capital: Bangkok

Political subdivisions: 73 centrally controlled provinces

Legal system: based on civil law system, with influences of common law; legal education at Thammasat University; has not accepted compulsory ICJ jurisdiction

National holiday: Birthday of the King, 5 December

Branches: King is head of state with nominal powers; bicameral legislature (National Assembly—Senate appointed by King, elected House of Representatives); judiciary relatively independent except in important political subversive cases

Government leaders: BHUMIBOL ADULYADEJ, King (since June 1946); Gen. (Ret.) PREM TINSULANONDA, Prime Minister (since March 1980)

Suffrage: universal at age 20

Elections: last held April 1983

Political parties: Social Action Party, Thai Nation Party, Thai People's Party, Thai Citizen Party, Democrat Party, Freedom and Justice Party, Nation and People Party, New Force Party, National Democracy Party; other small parties represented in parliament along with numerous independents

Communists: strength of illegal Communist Party is about 1,000; Thai Communist insurgents throughout Thailand total an estimated 7,000, perhaps as low as 2,000

Member of: ADB, ANRPC, ASEAN, ASPAC, Association of Tin Producing Countries, Colombo Plan, GATT, ESCAP, FAO, G-77, IAEA, IBRD, ICAO, IDA, IFAD, IFC, IHO, ILO, IMF, IMO, INTELSAT, INTERPOL, IPU, IRC, ITC, ITU, UN, UNESCO, UPU, WHO, WMO, WTO

Economy

GNP: \$40.3 billion (1983), \$790 per capita; 5.8% real growth in 1983 (8.2% real growth, 1975-79)

Agriculture: main crops—rice, sugar, corn, rubber, manioc

Fishing: catch 1.9 million metric tons (1982); major fishery export, shrimp, 20,150 metric tons, about \$138 million (1983)

Major industries: agricultural processing, textiles, wood and wood products, cement, tin and tungsten ore mining; world's second largest tungsten producer and third largest tin producer

Shortages: fuel sources, including coal and petroleum; scrap iron; and fertilizer

Electric power: 4,976,000 kW capacity (1984); 19.1 billion kWh produced (1984), 370 kWh per capita

Exports: \$6.3 billion (f.o.b., 1983); rice, sugar, corn, rubber, tin, tapioca, kenaf

Imports: \$10.2 billion (c.i.f., 1983); machinery and transport equipment, fuels and lubricants, base metals, chemicals, and fertilizer

Major trade partners: exports—Japan, US, Singapore, Netherlands, Hong Kong, Malaysia; imports—Japan, US, FRG, UK, Singapore, Saudi Arabia; about 1% or less trade with Communist countries

Budget: (FY83) estimate of expenditures, \$7.7 billion

Monetary conversion rate: 27 baht=US\$1 (November 1984)

Fiscal year: 1 October-30 September

Communications

Railroads: 3,800 km 1.000-meter gauge, 97 km double track; 140 km 1.000-meter gauge under construction from Chachoeng Sao to Sattahip

Highways: 34,950 km total; 16,244 km paved, 5,353 km improved earth; 13,373 km unimproved earth

Inland waterways: 3,999 km principal waterways; 3,701 km with navigable depths of 0.9 m or more throughout the year; numerous minor waterways navigable by shallow-draft native craft

Pipelines: natural gas, 600 km

Ports: 2 major, 16 minor

Civil air: 30 (plus 2 leased) major transport aircraft

Airfields: 131 total, 106 usable; 56 with permanent-surface runways; 1 with runways over 3,659 m, 12 with runways 2,440-3,659 m, 29 with runways 1,220-2,439 m

Telecommunications: service to general public adequate; bulk of service to government activities provided by multichannel cable and radio-relay network; satellite ground station; domestic satellite system being developed; 496,558 telephones (1.1 per 100 popl.); approx. 150 AM, 20 FM, 10 TV transmitters in government-controlled networks

Defense Forces

Branches: Royal Thai Army, Royal Thai Navy (includes Royal Thai Marine Corps), Royal Thai Air Force

Military manpower: males 15-49, 13,604,000; 8,349,000 fit for military service; about 634,000 reach military age (18) annually

Military budget: for fiscal year ending 30 September 1985, \$1.3 million; 19.45% of central government budget



Land

56,980 km²; slightly larger than West Virginia; nearly 50% arable, under 15% cultivated

Land boundaries: 1,646 km

Wate

Limits of territorial waters (claimed): 30 nm (economic, including fishing, 200 nm)

Coastline: 56 km

People

Population: 3,018,000 (July 1985), average annual growth rate 3.1%

Nationality: noun—Togolese (sing. and pl.); adjective—Togolese

Ethnic divisions: 37 tribes; largest and most important are Ewe, Mina, and Kabyè; under 1% European and Syrian-Lebanese

Religion: about 70% indigenous beliefs, 20% Christian, 10% Muslim

Language: French, both official and language of commerce; major African languages are Ewe and Mina in the south and Dagomba and Kabyè in the north

Literacy: 18%

Labor force: 78% agriculture, 22% industry; about 88,600 wage earners, evenly divided between public and private sectors

Organized labor: one national union, the National Federation of Togolese Workers

Government

Official name: Republic of Togo

Type: republic; one-party presidential regime with a centralized national administration

Capital: Lomé

Political subdivisions: 21 circumscriptions

Legal system: French-based court system with a court of appeals

National holiday: Independence Day, 27 April

Branches: strong executive President; unicameral legislature (National Assembly); separate judiciary, including State Security Court, established in 1970; a new constitution was endorsed by referendum in 1979 that provided for an elective presidential system and a 67-member National Assembly

Government leader: Gen. Gnassingbé EYADEMA, President (since 1967)

Suffrage: universal adult

Elections: to be held every seven years; last held in December 1979; General Eyadéma, the sole candidate, was elected by almost 100% of votes cast

Political party: single party formed by President Eyadéma in September 1969, Rally of the Togolese People (RPT); structure and staffing of party closely controlled by government

Communists: no Communist Party; possibly some sympathizers

Member of: AfDB, CEAO (observer), EAMA, ECA, ECOWAS, ENTENTE, FAO, G-77, GATT, IBRD, ICAO, ICO, IDA, IFAD, IFC, ILO, IMF, INTERPOL, ITU, NAM, OAU, OCAM, UN, UNESCO, UPU, WHO, WIPO, WMO, WTO

Togo (continued)

Economy

GNP: \$950 million (1982 est.), about \$340 per capita; 3.2% real growth in 1982

Agriculture: main cash crops—coffee, cocoa, cotton; major food crops—yams, cassava, corn, beans, rice, millet, sorghum, fish

Fishing: catch 14,000 metric tons (1982)

Major industries: phosphate mining, agricultural processing, cement, handicrafts, textiles, beverages

Electric power: 172,000 kW capacity (1984); 452 million kWh produced (1984), 154 kWh per capita

Exports: \$202 million (f.o.b., 1982); phosphates, cocoa, coffee, palm kernels

Imports: \$390 million (f.o.b., 1982); consumer goods, fuels, machinery, tobacco, foodstuffs

Major trade partners: mostly France and other EC countries

Budget: (1982 proj.), revenues, \$243.1 million; current expenditures, \$219 million; development expenditures, \$89 million

Monetary conversion rate: 479.875 Communauté Financière Africaine (CFA) francs=US\$1 (December 1984)

Fiscal year: calendar year

Communications

Railroads: 570 km 1.000-meter gauge, single track

Highways: 7,562 km total; 1,505 km paved, 1,257 km improved earth, remainder unimproved earth

Inland waterways: section of Mono River and about 50 km of coastal lagoons and tidal creeks

Ports: 1 major (Lomé), 1 minor

Civil air: no major transport aircraft

Tonga

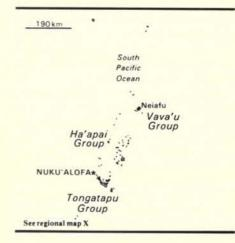
Airfields: I1 total, 11 usable; 2 with permanent-surface runways 2,440-3,659 m

Telecommunications: fair system based on network of open-wire lines supplemented by radio-relay routes; 9,800 telephones (0.4 per 100 popl.); 2 AM, no FM, 3 TV stations; 1 Atlantic Ocean satellite station and 1 SYMPHONIE station

Defense Forces

Branches: Army, Navy, Air Force, paramilitary Gendarmerie

Military manpower: males 15-49, 659,000; 343,000 fit for military service; no conscription



Land

997 km² (169 islands, only 36 inhabited); smaller than New York City; 77% arable, 13% forest, 3% pasture, 3% inland water, 4% other

Water

Limits of territorial waters (claimed): rectangular/polygonal claim (12 nm for Minerva Reef)

Coastline: 419 km (est.)

People

Population: 107,000 (July 1985), average annual growth rate 1.9%

Nationality: noun—Tongan(s); adjective— Tongan

Ethnic divisions: Polynesian; about 300 Europeans

Religion: Christian; Free Wesleyan Church claims over 30,000 adherents

Language: Tongan, English

Literacy: 90-95%; compulsory education for children ages 6-14

Labor force: agriculture 10,300; mining 600

Government

Official name: Kingdom of Tonga-

Type: constitutional monarchy within the Commonwealth

Trinidad and Tobago

Capital: Nuku'alofa, on Tongatapu Island

Political subdivisions: three main island groups (Tongatapu, Ha'apai, Vava'u)

Legal system: based on English law

Branches: executive—King, Cabinet, and Privy Council; unicameral legislature—Legislative Assembly composed of seven nobles elected by their peers, seven elected representatives of the people, eight Ministers of the Crown; the King appoints one of the seven nobles to be the speaker; judiciary—Supreme Court, Magistrate's Court, Land Court

Government leaders: Taufa'ahau TUPOU IV, King (since December 1965); Prince Fatafehi TU'IPELEHAKE), Premier (since December 1965)

Suffrage: all literate, tax-paying males and all literate females over 21

Elections: supposed to be held every three years, last in April 1978

Communists: none known

Member of: ADB, Commonwealth, FAO, ESCAP, GATT (de facto), IFAD, ITU, South Pacific Bureau for Economic Cooperation, South Pacific Bureau Forum, UNESCO, UPU, WHO

Economy GNP: \$50 million (1980), \$520 per capita

Agriculture: largely dominated by coconut and banana production, with subsistence crops of taro, yams, sweet potatoes, breadfruit

Electric power: 5,000 kW capacity (1984); 8 million kWh produced (1984), 75 kWh per capita

Exports: \$7 million (1979); 65% copra, 8% bananas, 7% coconut products

Imports: \$29 million (1979); food, machinery, petroleum

Major trade partners: exports—36% Australia, 34% New Zealand, 14% US; imports 38% New Zealand, 31% Australia, 6% Japan, 5% Fiji (1979)

Aid: economic commitments—Western* (non-US) countries, ODA and OOF (1970-81), \$77 million

Budget: (1981-82) revenues, 14,744,237 pa'anga; expenditures, 14,735,833 pa'anga (est.)

Monetary conversion rate: 1.0778 pa'anga=US\$1 (February 1984)

Fiscal year: 1 July-30 June

Communications
Railroads: none

Highways: 198 km metaled road (Tongatapu); 74 km (Vava'u); 94 km unsealed roads usable only in dry weather

Ports: 2 minor (Nuku'alofa, Neiafu)

Civil air: no major transport aircraft

Airfields: 4 total, 4 usable; 1 with permanentsurface runways 1,220-2,439 m

Telecommunications: 1,285 telephones (1.4 per 100 popl.); 11,000 radio sets; no TV sets; 1 AM station; 1 ground satellite station

Defense Forces
Branches: Army



Land

5,128 km²; the size of Delaware; 41.9% farm (25.7% cultivated or fallow, 10.6% forest, 4.1% unused or built on, and 1.5% pasture); 58.1% grassland, forest, built on, wasteland, and other

Water

Limits of territorial waters (claimed): 12 nm (fishing, 200 nm)

Coastline: 362 km

People

Population: 1,185,000 (July 1985), average annual growth rate 1.5%

Nationality: noun—Trinidadian(s), Tobagan(s); adjective—Trinidadian, Tobagan

Ethnic divisions: 43% black, 40% East Indian, 14% mixed, 1% white, 1% Chinese, 1% other

Religion: 36.2% Roman Catholic, 23% Hindu, 13.1% Protestant, 6% Muslim, 21.7% unknown

Language: English (official), Hindi, French, Spanish

Literacy: 95%

Labor force: about 473,000 (est. 1979-81); 23.0% service; 20.0% mining, quarrying, and manufacturing; 17.4% commerce; 15.7%

Trinidad and Tobago

(continued)

construction and utilities; 13.5% agriculture; 7.5% transportation and communication; 2.9% other

Organized labor: 30% of labor force

Government

Official name: Republic of Trinidad and Tobago

Type: parliamentary democracy

Capital: Port-of-Spain

Political subdivisions: 8 counties (29 wards, Tobago is 30th)

Legal system: based on English common law; constitution came into effect 1976; judicial review of legislative acts in the Supreme Court; has not accepted compulsory ICJ jurisdiction

National holiday: Independence Day, 31 August

Branches: bicameral legislature (36-member elected House of Representatives and 31-member appointed Senate); executive is Cabinet led by the Prime Minister; judiciary is headed by the Chief Justice and includes a Court of Appeal, High Court, and lower courts

Government leaders: George Michael CHAMBERS, Prime Minister (since 1981); Ellis Emmanuel Innocent CLARKE, President (since 1976)

Suffrage: universal over age 18

Elections: elections to be held at intervals of not more than five years; last election held 9 November 1981

Political parties and leaders: People's National Movement (PNM), George Chambers; United Labor Front (ULF), Basdeo Panday; Organization for National Reconstruction (ONR), Karl Hudson-Phillips; Democratic Action Congress (DAC), Arthur Napoleon Raymond Robinson; Tapia House Movement, Michael Harris

Voting strength: (1981 election) 55% of registered voters cast ballots; House of

Representatives—PNM, 26 seats; ULF, 8; DAC, the 2 Tobago seats

Communists: People's Popular Movement (PPM), Michael Als; February 18 Movement (F/18), James Millette; Workers' Revolutionary Committee (WRC), John Poon

Other political pressure groups: National Joint Action Committee (NJAC), radical antigovernment Black-identity organization; Trinidad and Tobago Peace Council, leftist organization affiliated with the World Peace Council; Trinidad and Tobago Chamber of Industry and Commerce; Trinidad and Tobago Labor Congress, moderate labor federation; Council of Progressive Trade Unions, radical labor federation

Member of: CARICOM, Commonwealth, FAO, G-77, GATT, IADB, IBRD, International Coffee Agreement, ICAO, ICO, IDA, IDB—Inter-American Development Bank, IFC, ILO, IMF, IMO, INTELSAT, INTERPOL, ISO, ITU, IWC—International Wheat Council, NAM, OAS, PAHO, SELA, UN, UNESCO, UPU, WFTU, WHO, WMO, WTO

Economy

GNP: \$7.316 billion (1982), \$6,651 per capita; real growth rate (1983), -2.6%

Agriculture: main crops—sugar, cocoa, coffee, rice, citrus, bananas; largely dependent upon imports of food

Fishing: catch 4,461 metric tons (1980)

Major industries: petroleum, chemicals, tourism, food processing, cement

Electric power: 1,009,000 kW capacity (1984); 2.6 billion kWh produced (1984), 2,226 kWh per capita

Exports: \$2.4 billion (f.o.b., 1983); petroleum and petroleum products, ammonia, fertilizer, chemicals, sugar, cocoa, coffee, citrus; includes exports of oil under processing agreement

Imports: \$2.5 billion (c.i.f., 1983); crude petroleum (33%), machinery, fabricated metals, transportation equipment, manufactured

goods, food, chemicals; includes imports under processing agreement

Major trade partners: exports—US 57%, Netherlands 6%; imports—Saudi Arabia 31%, US 26%, UK 10%

Aid: economic—bilateral commitments, including Ex-Im (FY70-82), US, \$320 million; (1970-82) other Western countries, ODA and OOF, \$118 million

Budget: (1982) consolidated central government revenues, \$3.1 billion; expenditures, \$4.0 billion (current, \$3.0 billion; capital, \$973 million)

Monetary conversion rate: 2.37 Trinidad and Tobago dollars=US\$1 (November 1984)

Fiscal year: calendar year

Communications

Railroads: minimal agricultural system near San Fernando

Highways: 8,000 km total; 4,000 km paved, 1,000 km improved earth, 3,000 km unimproved earth

Pipelines: 1,032 km crude oil; 19 km refined products; 904 km natural gas

Ports: 2 major (Port-of-Spain, Chaguaramas Bay), 7 minor

Civil air: 14 major transport aircraft

Airfields: 7 total, 5 usable; 3 with permanentsurface runways; 1 with runways 2,440-3,659 m, 3 with runways 1,220-2,439 m

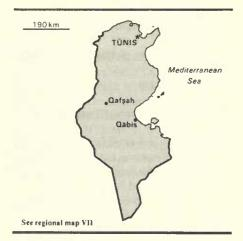
Telecommunications: excellent international service via tropospheric scatter links to Barbados and Guyana; fair local service; 1 Atlantic Ocean satellite station; 86,900 telephones (7.0 per 100 popl.); 2 AM, 3 FM, 3 TV stations

Defense Forces

Branches: Trinidad and Tobago Defense Force, Trinidad and Tobago Police Service

Military manpower: males 15-49, 340,000; 243,000 fit for military service

Tunisia



Land

163,610 km²; about the size of Missouri; 43% desert, waste, or urban; 28% arable and tree crop; 23% range and esparto grass; 6% forest

Land boundaries: 1,408 km

Water

Limits of territorial waters (claimed): 12 nm (fishing 12 nm exclusive fisheries zone follows the 50-meter isobath for part of the coast, maximum 65 nm)

Coastline: 1,143 km (includes offshore islands)

People

Population: 7,352,000 (July 1985), average annual growth rate 2.4%

Nationality: noun—Tunisian(s); adjective—Tunisian

Ethnic divisions: 98% Arab, 1% European, less than 1% Jewish

Religion: 98% Muslim, 1% Christian, less than 1% Jewish

Language: Arabic (official); Arabic and French (commerce)

Literacy: about 62%

Labor force: 1.9 million, 32% agriculture; 15%-25% unemployed; shortage of skilled labor

Organized labor: about 360,000 members claimed, roughly 20% of labor force; General Union of Tunisian Workers (UGTT), quasi-independent of Destourian Socialist Party

Government

Official name: Republic of Tunisia

Type: republic

Capital: Tunis

Political subdivisions: 23 governorates (provinces)

Legal system: based on French civil law system and Islamic law; constitution patterned on Turkish and US constitutions adopted 1959; some judicial review of legislative acts in the Supreme Court in joint session; legal education at Institute of Higher Studies and Superior School of Law of the University of Tunis

National holiday: Independence Day, 1 June

Branches: executive dominant; unicameral legislative (National Assembly) largely advisory; judicial, patterned on French and Koranic systems

Government leaders: Habib BOURGUIBA, President (Prime Minister in 1956; President since 1957; President for Life since November 1974); Mohamed MZALI, Prime Minister (since April 1980)

Suffrage: universal over age 21

Elections: national elections held every five years; last elections 1 November 1981

Political party and leader: Destourian Socialist Party is official ruling party; two small parties—Movement of Social Democrats and Movement of Popular Unity—legalized in 1983

Voting strength: (1981 election) over 95% Destourian Socialist Party; 3.23% Social Democrats, under 1% Popular United Movement, under 1% Communist Party Communists: a small number of nominal Communists, mostly students; Tunisian Communist Party legalized in July 1981

Member of: AfDB, Arab League, AIOEC, FAO, G-77, GATT (de facto), IAEA, IBRD, ICAO, IDA, IDB—Islamic Development Bank, IFAD, IFC, ILO, International Lead and Zinc Study Group, IMF, IMO, INTELSAT, INTERPOL, IOOC, ITU, IWC—International Wheat Council, NAM, OAPEC, OAU, OIC, Regional Cooperation for Development, UN, UNESCO, UPU, WHO, WIPO, WMO, WTO

Economy

GNP: \$8.3 billion (1984 est.), \$1,150 per capita (1982); 57% private consumption, 16% government consumption, 29% gross fixed capital formation; average annual real growth (1980-83), 4%

Agriculture: main crops—cereals (harley and wheat), olives, grapes, citrus fruits, and vegetables

Major sectors: agriculture; industry—mining (phosphate), energy (petroleum, natural gas), manufacturing (food processing and textiles), services (transport, telecommunications, tourism, government)

Electric power: 1,070,000 kW capacity (1984); 3.271 billion kWh produced (1984), 454 kWh per capita

Exports: \$1.5 billion (f.o.b., 1984); 51% crude petroleum, 17% textiles, 15% phosphates and chemicals, 5% other

Imports: \$3.0 billion (f.o.b., 1984)

Major trade partners: France, Italy, FRG, Greece

Tourism and foreign worker remittances: \$934 million (1984)

Budget: (1984 prelim.) total revenues, \$2.88 billion; operating budget, \$2.5 billion; capital budget, \$1.0 billion

Monetary conversion rate: 0.80 Tunisian dinar (TD)=US\$1 (30 August 1984)

Tunisia (continued)

Fiscal year: calendar year

Communications

Railroads: 2,089 km total; 503 km 1.435meter standard gauge, 1,586 km 1.000-meter gauge

Highways: 17,762 km total; 9,970 km bituminous; 1,421 km improved earth; 6,371 km unimproved earth

Ptpelines: 797 km crude oil; 86 km refined products; 742 km natural gas

Ports: 5 major, 14 minor; 1 petroleum, oils, and lubricants terminal

Civil air: 16 major transport aircraft

Airfields: 28 total, 25 usable; 12 with permanent-surface runways; 5 with runways 2,440-3,659 m; 9 with runways 1,220-2,439 m

Telecommunications: the system is above the African average; facilities consist of openwire lines, multiconductor cable, and radio relay; key centers are Safaqis, Susah, Bizerte, and Tunis; 188,500 telephones (3.0 per 100 popl.); 18 AM, 4 FM, 14 TV stations; 3 submarine cables; ARABSAT satellite back-up control station under construction; coaxial cable to Algeria; radio-relay to Algeria, Libya, and Italy

Defense Forces

Branches: Army, Navy, Air Force

Military manpower: males 15-49, 1,777,000; 992,000 fit for military service; about 83,000 reach military age (20) annually

Turkey



See regional map VI

Land

780,576 km²; twice the size of California; 35% crop, 25% meadow and pasture, 23% forest, 17% other

Land boundaries: 2,574 km

Water

Limits of territorial waters (claimed): 6 nm, except in Black Sea, where it is 12 nm (fishing 12 nm)

Coastline: 7.200 km

People

Population: 51,259,000 (July 1985), average annual growth rate 2.1%

Nationality: noun—Turk(s); adjective—Turkish

Ethnic divisions: 85% Turkish, 12% Kurd, 3% other

Religion: 98% Muslim (mostly Sunni), 2% other (mostly Christian and Jewish)

Language: Turkish (official), Kurdish Arabic

Literacu: 70%

Labor force: 18.1 million (1983); 61% agriculture, 27% service, 12% industry and commerce; surplus of unskilled labor (1982)

Organized labor: 10-15% of labor force

Government

Official name: Republic of Turkey

Type: republican parliamentary democracy

Capital: Ankara

Political subdivisions: 67 provinces

Legal system: derived from various continental legal systems; constitution adopted in November 1982; legal education at Universities of Ankara and Istanbul; accepts compulsory ICJ jurisdiction, with reservations

National holiday: Republic Day, 29 October

Branches: executive—President empowered to call new elections, promulgate laws (elected for a seven-year term); unicameral legislature (400-member Grand National Assembly); independent judiciary

Government leaders: Gen. Kenan EVREN, President (since 1982); Turgut ÖZAL, Prime Minister (since 1983)

Suffrage: universal over age 21

Elections: according to the 1982 Constitution, elections to the Grand National Assembly to be held every five years; most recent election 6 November 1983

Political parties and leaders: military leaders banned all traditional parties from taking part in the parliamentary election of November 1983 and banned many prominent party leaders from taking part in politics for 10 years; three new parties allowed to take part in the election—Motherland Party (MP), Turgut Özal; Populist Party (PP), Necdet Calp; Nationalist Democracy Party (NDP), Turgut Sunalp; additional parties permitted to take part in local elections in March 1984—Social Democratic Party (SODEP), Erdal Inönü; Correct Way Party (ČWP), Yildirim Avci

Voting strength: (1983 election) Grand National Assembly—Motherland Party, 211 seats; Populist Party, 117 seats; Nationalist Democracy Party, 71 seats

Turks and Caicos Islands

Communists: strength and support negligible

Member of: ASSIMER, Council of Europe, EC (associate member), ECOSOC, FAO, GATT, IAEA, IBRD, ICAC, ICAO, IDA, IDB—Islamic Development Bank, IEA, IFAD, IFC, IHO, ILO, IMF, IMO, INTELSAT, INTERPOL, IOOC, IPU, ITC, ITU, NATO, OECD, OIC, Regional Cooperation for Development, UN, UNESCO, UPU, WHO, WIPO, WMO, WSG, WTO

Economy

GNP: \$51.0 billion (1983), \$1,079 per capita; 3.4% real growth 1983, 4.2% average annual real growth 1973-83

Agriculture: main products—cotton, tobacco, cereals, sugar beets, fruits, nuts, and livestock products; self-sufficient in food in average years

Major industries: textiles, food processing, mining (coal, chromite, copper, boron minerals), steel, petroleum

Crude steel: 1.76 million tons produced (1982)

Electric power: 7,291,000 kW capacity (1984); 31.932 billion kWh produced (1984), 640 kWh per capita

Exports: \$5,728 million (f.o.b., 1983); cotton, tobacco, fruits, nuts, metals, livestock products, textiles and clothing

Imports: \$9,235 million (c.i.f., 1983); crude oil, machinery, transport equipment, metals, mineral fuels, fertilizers, chemicals

Major trade partners: (1983) exports—19.0% Iran, 14.6% FRG, 7.4% Italy, 6.4% Saudi Arabia, 5.6% Iraq; imports—13.2% Iraq, 11.4% FRG, 10.3% Iraq, 8.6% Libya, 7.5% US

Budget: (FY83) revenues, \$9.6 billion; expenditures, \$11.2 billion; deficit, \$1.7 billion

Monetary conversion rate: 415.62 Turkish liras=US\$1 (October 1984)

Fiscal year: calendar year

Communications

Railroads: 8,156 km I.435-meter standard gauge; 204 km double track; 204 km electrified

Highways: 60,954 km total; 38,298 km bituminous; 16,169 km gravel or crushed stone; 4,180 km improved earth; 2,155 km unimproved earth

Inland waterways: approx. 1,200 km

Pipelines: 1,288 km crude oil; 2,145 km refined products

Ports: 4 major, 8 secondary, 16 minor

Civil air: 30 major transport aircraft

Airfields: 117 total, 97 usable; 61 with permanent-surface runways; 3 with runways over 3,660 m, 26 with runways 2,440-3,659 m, 25 with runways 1,220-2,439 m

Telecommunications: fair domestic and international systems; trunk radio-relay network; 2.39 million telephones (5.3 per 100 popl.); 20 AM, 27 FM, 181 TV stations; 2 satellite ground stations, 1 submarine telephone cable

Defense Forces

Branches: Land Forces, Navy, Air Force, Gendarmerie

Military manpower: males 15-49, 12,548,000; 7,426,000 fit for military service; about 527,000 reach military age (20) annually

Military budget: for fiscal year ending 31 December 1984, \$2.5 billion; 21.4% of central government budget



Land

430 km²; about two-thirds the size of New York City; more than 30 islands, including 8 inhabited; largest is Grand Caicos

People

Population: 7,436 (1980)

Ethnic division: majority of African descent

Religion: Anglican, Roman Catholic, Baptist, Methodist, Church of God, Seventh-day Adventist

Language: English (official)

Literacy: about 99%

Labor force: some subsistence agriculture; majority engaged in fishing and tourist industries

Organized labor: St. George's Industrial Trade Union (Cockburn Harbor), 250 members

Government

Official name: Turks and Caicos Islands

Type: British dependent territory; constitution introduced in 1976

Capital: Cockburn Town on Grand Turk Island

Political subdivisions: 3 districts

Turks and Caicos Islands

(continued)

Legal system: probably based on English common law

National holiday: Commonwealth Day, 31 May

Branches: executive, bicameral legislature (Executive Council, 14-member Legislative Council), judicial (Supreme Court)

Government leader: Nathaniel FRANCIS, Chief Minister (since March 1985); Christopher J. TURNER, Governor (since 1982)

Suffrage: universal adult at age 18

Elections: last 1984 for 11 Legislative Council seats

Political parties and leaders: People's Democratic Movement (PMD), Oswald Skippings; Progressive National Party (PNP), Norman Saunders

Voting strength: PDM, 3 seats, PNP, 8 seats

Communist: none known

Economy

GNP: \$15 million (1980)

Agriculture: corn, beans

Fishing: catch 395.76 metric tons (1981)

Major industries: fishing, tourism; formerly produced salt by solar evaporation

Exports: \$2.5 million (1982); crawfish, dried and fresh conch, conch shells

Imports: \$20.9 million (1982); foodstuffs, drink, tobacco, clothing

Major trade partners: US (lobster, conch, tourism) and UK

Budget: revenues, \$5.9 million; expenditures, \$7.2 million (1981/82)

Monetary conversion rate: uses the US dollar

Fiscal year: probably calendar

Communications

Railroads: none

Highways: 121 km, including 24 km tarmac

Ports: 4 major (Grand Turk, Salt Cay, Providenciales, Cockburn Harbor)

Civil air: Air Turks and Caicos (passenger service) and Turks Air Ltd. (cargo service)

Airfields: 7 total, 7 usable; 4 with permanentsurface runways; 4 with runways 1,220-2.439 m

Telecommunications: cable and wireless services (932 telephones, 1981); 1 AM station (21,500 radio receivers, 1982)

Defense Forces

Defense is responsibility of UK

Branches: police

Tuvalu (formerly Ellice Islands)



Land

NOTE: On 1 October 1975, by Constitutional Order, the Ellice Islands were formally separated from the British colony of Gilbert and Ellice Islands, thus forming the colony of Tuvalu. The remaining islands in the former Gilbert and Ellice Islands Colony are now named Kiribati. Tuvalu includes the islands of Nanumanga, Nanumea, Nui, Niutao, Vaitupu, and the four islands of the Tuvalu group formerly claimed by the United States—Funafuti, Nukufetau, Nukulailai (Nukulaelae), and Nurakita (Niulakita)

Land

26 km²; less than one-half the size of Manhattan

Water

Limits of territorial waters (claimed): 12 nm (economic, including fishing, 200 nm)

Coastline: about 24 km

People

Population: 8,000 (July 1985), average annual growth rate 1.7%

Nationality: noun—Tuvaluans(s); adjective—Tuvaluan

Ethnic divisions: 96% Polynesian

Religion: Christian, predominantly Protestant

Uganda

Language: Tuvaluan, English

Literacy: less than 50%

Government Official name: Tuvalu

Type: independent state with special membership" in the Commonwealth, recognizing Elizabeth II as head of state

Capital: Funafuti

Branches: executive—Prime Minister and Cabinet; unicameral legislature—12-member House of Parliament judicial—High Court, 8 island courts with limited jurisdication

Government leaders: Dr. Tomasi PUAPUA, Prime Minister (since September 1981); Sir Fiatau Penitala TEO, Governor General (since October 1978)

Elections: last general election September 1981, next September 1985

Political parties: none

Member of: GATT (de facto), SPC, UPU

Economy

GNP: \$4 million (1980 est.), \$570 per capita

Agriculture: limited; coconut palms, copra

Electric power: 2,600 kW capacity (1984); 3 million kWh produced (1984), 375 kWh per capita

Exports: copra—\$26,789 (1981)

Imports: \$2.8 million (1981); food and mineral fuels

Major trade partners: UK, Australia

Aid: economic commitments—Western (non-US) countries, ODA (1970-79), \$22 million

Budget: (1983 est.) revenues, \$2.59 million; expenditures, \$3.6 million

Monetary conversion rate: 1.0778 Australian dollars=US\$1 (February 1984)

Communications

Railroads: none

Highways: 8 km gravel

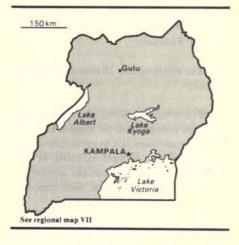
Inland waterways: none

Ports: 2 minor (Funafuti) and Nukufetau

Civil air: no major transport aircraft

Airfields: 1 usable with runways 1,220-2,439 m

Telecommunications: 1 AM station; about 300 radio telephones (0.5 per 100 popl.); 4.000 radio sets



Land

235,885 km²; slightly smaller than Oregon; 45% forest, wood, and grass; 21% inland water and swamp, including territorial waters of Lake Victoria; about 21% cultivated; 13% national park, forest, and game reserve

Land boundaries: 2,680 km

People

Population: 14,733,000 (July 1985), average annual growth rate 3.2%

Nationality: noun—Ugandan(s); adjective— Ugandan

Ethnic divisions: 99% African, 1% European, Asian, Arab

Religion: 33% Roman Catholic, 33% Protestant, 16% Muslim, rest indigenous beliefs

Language: English (official); Luganda and Swahili widely used; other Bantu and Nilotic languages

Literacy: 52%

Labor force: estimated 4.5 million; about 250,000 in paid labor; remainder in subsistence activities

Organized labor: 125,000 union members

Government

Official name: Republic of Uganda

Uganda (continued)

Type: republic

Capital: Kampala

Political subdivisions: 10 provinces and 34 districts

Legal system: provisional government plans to restore system based on English common law and customary law to reinstitute a normal judicial system; legal education at Makerere University, Kampala; accepts compulsory ICJ jurisdiction, with reservations

National holiday: Independence Day, 9 October

Branches: government that assumed power in December 1980 consists of three branches—an executive headed by a President, a unicameral legislature (National Assembly), and a judiciary; in practice President has most power

Government leader: Dr. (Apollo) Milton OBOTE, President (since December 1980)

Suffrage: universal adult

Elections: general election (held December 1980) elected present National Assembly; winning party then named President

Political parties: Ugandan People's Congress (UPC), Democratic Party (DP)

Voting strength: (December 1980 election) National Assembly UPC, 74; DP, 51; other, I

Communists: possibly a few sympathizers

Member of: AfDB, Commonwealth, FAO, G-77, GATT, IAEA, IBRD, ICAC, ICAO, ICO, IDA, IDB—Islamic Development Bank, IFAD, IFC, ILO, IMF, INTELSAT, INTERPOL, ISO, ITU, NAM, OAU, OIC, UN, UNESCO, UPU, WHO, WIPO, WMO, WTO

Economy

GDP: \$4.8 billion in 1982 (est.); real growth rate 5.0% (1983/84 est.)

Agriculture: main cash crop—coffee (180,600 metric tons produced in 1983/84, est.); other cash crops—cotton, tobacco, tea, sugar, fish, livestock

Major industries: agricultural processing (textiles, sugar, coffee, plywood, beer), cement, copper smelting, corrugated iron sheet, shoes, fertilizer

Electric power: 200,000 kW capacity (1984); 525 million kWh produced (1984), 35 kWh per capita

Exports: \$380 million (f.o.b., 1983/84 est.); coffee (98%), cotton, tea

Imports: \$509 million (c.i.f., 1983/84 est.); petroleum products, machinery, cotton piece goods, metals, transport equipment, food

Major trade partners: exports—41% US, 10% UK, 8% France; imports—32% Kenya, 18% UK, 11% FRG (1982)

Budget: revenues, \$473 million (FY82/83); grants, \$5 million, current expenditures, \$434 million; development expenditures, \$85 million; other, \$157 million

Monetary conversion rate: 495.0 Uganda shillings=US\$1 (31 October 1984)

Fiscal year: 1 July-30 June

Communications

Railroads: 1,216 km, 1.000-meter gauge single track

Highways: 27,540 km total; 2,504 km paved; 5,036 km crushed stone, gravel, and laterite; remainder earth roads and tracks

Inland waterways: Lake Victoria, Lake Albert, Lake Kyoga, Lake George, Lake Edward; Kagera River, Victoria Nile

Civil air: 5 major transport aircraft

Airfields: 38 total, 34 usable; 5 with permanent-surface runways; 1 with runways over 3,659 m, 3 with runways 2,440-3,659 m, 12 with runways 1,220-2,439 m

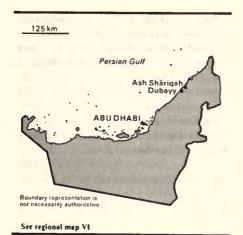
Telecommunications: fair system with radio-relay and communications stations in use; 61,600 telephones (0.5 per 100 popl.); 9 AM, no FM, 9 TV stations; 1 Atlantic Ocean INTELSAT station

Defense Forces

Branches: Uganda National Liberation Army (including army and air force), paramilitary Police Special Force

Military manpower: males 15-49, about 3,223,000; about 1,735,000 fit for military service

United Arab Emirates



Land

83,600 km²; the size of Maine; almost all desert, waste, or urban

Land boundaries: 1,094 km (does not include boundaries between adjacent UAE states)

Water

Limits of territorial waters (claimed): 3 nm for all states except Sharjah, where claimed limit is 12 nm (economic, including fishing, 200 nm)

Coastline: 1,448 km

People

Population: 1,320,000 (July 1985), average annual growth rate 4.4%

Nationality: Noun—Emirian(s), adjective— Emirian

Ethnic divisions: Emirian 19%, other Arab 23%, South Asian 50% (fluctuating), other expatriates (includes Westerners and East Asians) 8%; fewer than 20% of the population are UAE citizens (1982)

Religion: Muslim 96%; Christian, Hindu, and other 4%

Language: Arabic (official); Farsi and English widely spoken in major cities; Hindi, Urdu

Literacy: 56.3% est.

Labor force: 541,000 (1980 est.); 85% industry and commerce, 5% agriculture, 5% services, 5% government; 80% of labor force is foreign

Government

Official name: United Arab Emirates (composed of former Trucial States)

Member states: Abu Dhabi, Ajman, Dubai, al Fujayrah, Ra's al-Khaymah, Sharjah, Umm al-Qaywayn

Type: federation; constitution signed December 1971, which delegated specified powers to the UAE central government and reserved other powers to member shaykhdoms

Capital: Abu Dhabi

Legal system: secular codes are being introduced by the UAE Government and in several member shaykhdoms; Islamic law remains influential

National holiday: 2 December

Branches: executive—Supreme Council of Rulers (seven members), from which a President and Vice President are elected; Prime Minister and Council of Ministers; unicameral legislature—Federal National Council; judicial—Union Supreme Court

Government leaders: Shaykh Zayid bin Sultan Al NUHAYYAN of Abu Dhabi, President (since December 1971); Shaykh Rashid ibn Sa'id Al MAKTUM of Dubai, Vice President (since 1971) and Prime Minister (since April 1979)

Suffrage: none

Elections: none

Political or pressure groups: none; a few small clandestine groups are active

Member of: Arab League, FAO, G-77, GATT (de facto), GCC, IAEA, IBRD, ICAO, IDA, IDB—Islamic Development Bank, IFAD, IFC, ILO, IMF, IMO, INTELSAT, INTERPOL, ITU, NAM, OAPEC, OIC, OPEC, UN, UNESCO, UPU, WHO, WIPO, WTO

Economy

GDP: \$27.5 billion (1983), \$22,710 per capita

Agriculture: food imported; some dates, alfalfa, vegetables, fruit, tobacco raised

Electric power: 5,178,000 kW capacity (1984); 13.58 billion kWh produced (1984), 10,760 kWh per capita

Exports: \$15.3 billion (f.o.b., 1983); \$12.8 billion in crude oil, \$2.5 billion consisting mostly of gas, reexports, dried fish, dates

Imports: \$8.3 billion (f.o.b., 1983); food, consumer and capital goods

Major trade partners: Japan, EC, US

Budget: (1982 est.) current expenditures, \$6.6 billion; development, \$1.9 billion; revenue, \$8.8 billion

Monetary conversion rate: 3.671 UAE dirhams=US\$1 (October 1984)

Fiscal year: calendar year

Communications
Railroads: none

Highways: 2,000 km total; 1,800 km bituminous, 200 km gravel and graded earth

Pipelines: 830 km crude oil; 870 km natural gas, including natural gas liquids

Ports: 7 major, 18 minor

Civil air: 6 major transport aircraft

Airfields: 43 total, 30 usable; 20 with permanent-surface runways; 5 with runways over 3,659 m, 3 with runways 2,440-3,659 m, 4 with runways 1,220-2,439 m

Telecommunications: adequate system of radio-relay and coaxial cable; key centers are Abu Dhabi and Dubai; 241,000 telephones

United Arab Emirates

(continued)

(20.0 per 100 popl.); 8 AM, 3 FM, 9 TV stations; 3 INTELSAT stations with 1 Atlantic and 2 Indian Ocean antennas; plan submarine cables to India and Pakistan; tropospheric scatter to Bahrain; radio-relay to Saudi Arabia

Defense Forces

Branches: Army, Navy, Air Force

Military manpower: males 15-49, 547,000; 379,000 fit for military service

Military budget: for fiscal year ending 31 December 1984, \$1.9 billion; 40% of central government budget

United Kingdom



Land

243,977 km²; slightly smaller than Oregon; 50% meadow and pasture, 30% arable, 12% waste or urban, 7% forest, 1% inland water

Land boundaries: 360 km

Water

Limits of territorial waters (claimed): 3 nm (fishing 200 nm)

Coastline: 12,429 km

People

 $Population: 56,437,000 \ (July \ 1985), \ average \\ annual \ growth \ rate \ 0.1\%$

Nationality: noun—Briton(s), British (collective pl.); adjective—British

Ethnic divisions: 81.5% English, 9.6% Scottish, 2.4% Irish, 1.9% Welsh, 1.8% Ulster, 0.8% other; West Indian, Indian, Pakistani 2%

Religion: 27.0 million Anglican, 5.3 million Roman Catholic, 2.0 million Presbyterian, 760,000 Methodist, 450,000 Jewish (registered)

Language: English, Welsh (about 26% of population of Wales), Scottish form of Gaelic (about 60,000 in Scotland)

Literacy: 99%

Labor force: (1982) 26.08 million; 54.4% industry and commerce, 29.9% services, 7.6% self-employed, 6.6% government, 1.5% agriculture; 12.5% unemployed (early 1984)

Organized labor: 40% of labor force

Government

Official name: United Kingdom of Great Britain and Northern Ireland

Type: constitutional monarchy

Capital: London

Political subdivisions: 650 parliamentary constituencies

Legal system: common law tradition with early Roman and modern continental influences; no judicial review of Acts of Parliament; accepts compulsory ICJ jurisdiction, with reservations

National holiday: celebration of birthday of the Queen, 16 June

Branches: legislative authority resides in Parliament (House of Lords, House of Commons); executive authority lies with collectively responsible Cabinet led by Prime Minister; House of Lords is supreme judicial authority and highest court of appeal

Government leader: ELIZABETH II, Queen (since 1952); Margaret THATCHER, Prime Minister (since 1979)

Suffrage: universal over age 18

Elections: at discretion of Prime Minister, but must be held before expiration of a fiveyear electoral mandate; last election 9 June 1983

Political parties and leaders: Conservative, Margaret Thatcher; Labor, Neil Kinnock; Social Democratic, David Owen; Communist, Gordon McLennan; Scottish National, Donald Stewart; Plaid Cymru, Dafydd Wigley; Official Unionist, James Molyneaux; Democratic Unionist, Ian Paisley; Social Democratic and Labor, John Hume; Sinn Fein, Gerry Adams; Alliance, John Coshnahan; Liberal, David Steel

Voting strength: (1983 election) House of Commons—Conservative, 397 seats (42.4%); Labor, 209 seats (27.6%); Social Democratic-Liberal Alliance, 23 seats (17 Liberal, 6 SDP) (25.4%); Scottish National Party, 2 seats; Plaid Cymru (Welsh Nationalist), 2 seats; Ulster (Official) Unionist (Northern Ireland), 11 seats; Ulster Democratic Unionist (Northern Ireland), 3 seats; Ulster Popular Unionist (Northern Ireland), 1 seat; Social Democratic and Labor (Northern Ireland), 1 seat; Sinn Fein (Northern Ireland), 1 seat

Communists: 15,961

Other political or pressure groups: Trades Union Congress, Confederation of British Industry, National Farmers' Union, Campaign for Nuclear Disarmament

Member of: ADB, CENTO, Colombo Plan, Council of Europe, DAC, EC, ELDO, ESRO, FAO, GATT, IAEA, IBRD, ICAC, ICAO, ICES, ICO, IDA, IDB—Inter-American Development Bank, IEA, IFAD, IFC, IHO, ILO, International Lead and Zinc Study Group, IMF, IMO, INTELSAT, INTERPOL, 1OOC, IPU, IRC, ISO, ITC, ITU, IWC—International Whaling Commission, IWC—International Wheat Council, NATO, OECD, UN, UNESCO, UPU, WEU, WHO, WIPO, WMO, WSG

Economy

GNP: \$460.0 billion (1983), \$8,214 per capita; 60.3% consumption, 16.4% investment, 21.7% government; 0.1% stockbuilding, 1.1% net foreign balance, real growth 3.4% (1983)

Agriculture: mixed farming predominates; main products—wheat, barley, potatoes, sugar beets, livestock, dairy products; 62% self-sufficient (1982); dependent on imports for more than half of consumption of refined sugar, butter, oils and fats, bacon and ham

Fishing: catch 744,966 metric tons (1983); imports 707,000 metric tons (1983), exports 379,000 metric tons (1983)

Major industries: machinery and transport equipment, metals, food processing, paper and paper products, textiles, chemicals, clothing Crude steel: 15.0 million metric tons produced (1983); 266 kg per capita (1983); 25.4 million tons capacity (1981)

Electric power: 94,333,000 kW capacity (1984); 280.05 billion kWh produced (1984), 4,970 kWh per capita

Exports: \$ 96.5 billion (f.o.b., 1982); machinery, transport equipment, petroleum, manufactured goods, chemicals, foodstuffs

Exports: \$91.4 billion (f.o.b., 1983); manufactured goods, machinery, fuels, chemicals, semifinished goods, transport equipment

Imports: \$99.2 billion (c.i.f., 1983); manufactured goods, machinery, semifinished goods, foodstuffs, consumer goods

Major trade partners: exports—43.4% EC (10.0% FRG, 9.4% France, 9.0% Netherlands), 13.8% US, 1.9% Communist (1983); imports—45.7% EC (14.8% FRG, 7.8% Netherlands, 7.7% France), 11.4% US, 2.3% Communist (1983)

Aid: donor—bilateral economic aid committed (ODA and OOF) (1970-82), \$13 billion

Budget: (national and local government, including nationalized industries) FY84 (est.) revenues, \$193.9 billion; expenditures, \$179.9 billion; deficit \$14 billion

Monetary conversion rate: 0.833 pounds sterling=US\$1 (December 1984)

Fiscal year: 1 April-31 March

Communications

Railroads: Great Britain—17,249 km total; British Railways (BR) operates 17,230 km 1.435-meter standard gauge (3,718 km electrified, 12,591 km double or multiple track), and 19 km 0.597-meter gauge; several additional small standard gauge and narrow gauge lines are privately owned; Northern Ireland Railways (NIR) operates 332 km 1.600-meter gauge, 190 km double track

Highways: United Kingdom, 362,982 km total; Great Britain, 339,483 km paved

(including 2,573 km limited-access divided highway); Northern Ireland, 23,499 km (22,907 paved, 592 km gravel)

Inland waterways: 3,219 km publicly owned; 605 km major commercial routes

Pipelines: 933 km crude oil, almost all insignificant; 2,907 km refined products; 1,770 km natural gas

Ports: 9 major, 15 secondary, 190 minor

Civil air: 618 major transport aircraft

Airfields: 570 total, 351 usable; 249 with permanent-surface runways; 1 with runways over 3,659 m, 37 with runways 2,440-3,659 m, 139 with runways 1,220-2,439 m

Telecommunications; modern, efficient domestic and international system; 29.1 million telephones (51.7 per 100 popl.); excellent countrywide broadcast; 100 AM, 317 FM, 1,784 TV stations; 33 coaxial submarine cables; 4 earth satellite stations with a total of 8 antennas

Defense Forces

Branches: Royal Army, Royal Navy, Royal Air Force, Royal Marines

Military manpower: males 15-49, 14,034,000; 11,902,000 fit for military service; no conscription

Military budget: for fiscal year ending 31 March 1984, \$24.1 billion; about 19.7% of central government budget

United States

This "Factsheet" on the US is provided solely as a service to those wishing to make rough comparisons of foreign country data with a US "yardstick." Information is from US open sources and publications and in no sense represents estimates by the US Intelligence Community.

Land

9,372,614 km² (contiguous US plus Alaska and Hawaii); 32% forest; 27% grazing and pasture; 19% cultivated; 22% waste, urban, and other

Water

Limits of territorial waters (claimed): 3 nm (200 nm exclusive economic zone)

Coastline: 19,924 km

People

Population: 238,848,000 (July 1985), average annual growth rate 0.9%

Ethnic divisions: 80% white; 11% black; 6.2% Spanish origin; 1.6% Asian and Pacific Islander; 0.7% American Indian, Eskimo, and Aleut (1980)

Religion: total membership in religious bodies 134.8 million; Protestant 73.479 million, Roman Catholic 50.45 million, Jewish 5.92 million, other religions 4.968 million (1982)

Language: predominantly English; sizable Spanish-speaking minority

Literacy: 99.5% of total population 15 years or older

Labor force: 115.786 million (includes 2.208 million members of the armed forces in the US); unemployment rate 7.2% (1985); 10.411 million unemployed (January 1984)

Organized labor: approximately 17.4 million members; 18.8% of civilian labor force (1984)

Government

Official name: United States of America

Type: federal republic; strong democratic tradition

Capital: Washington, D.C.

Political subdivisions: 50 states and the District of Columbia; dependencies include Commonwealth of Puerto Rico, Guam, Virgin Islands, American Samoa, Wake and Midway Islands, Johnston Atoll, and Kingman Reef; under UN trusteeship Caroline, Marshall, and Northern Mariana Islands

Legal system: based on English common law; dual system of courts, state and federal; constitution adopted 1789; judicial review of legislative acts; accepts compulsory ICJ jurisdiction, with reservations

National holiday: Independence Day, 4 July

Branches: executive (President), bicameral legislature (House of Representatives and Senate), and judicial (Supreme Court); branches, in principle, independent and maintain balance of power

Government leaders: Ronald REAGAN, President (since January 1981); George BUSH, Vice President (since January 1981)

Suffrage: all citizens over age 18, not compulsory

Elections: presidential, every four years (next November 1988); all members of the House of Representatives, every two years; onethird of members of the Senate, every two years

Political parties and leaders: Republican Party, Frank J. Fahrenkopf, Jr., chairman; Democratic Party, Paul G. Kirk, Jr., chairman; several other groups or parties of minor political significance

Voting strength: 40% voter participation (1982 congressional election); 53.9% voter participation (1984 presidential election) Republican Party (Ronald Reagan), 59% of the popular vote (525 electoral votes); Democratic Party (Walter Mondale), 41% (13 electoral votes)

Communists: Communist Party membership, claimed 15,000-20,000 (1983); general secretary, Gus Hall; in the 1980 presidential election the Communist Party candidate received 43,896 votes; Socialist Workers Party membership, claimed 1,800; national secretary, Jack Barnes; in the 1980 presidential election, the Socialist Workers Party candidate received 48,650 votes

Member of: ADB, ANZUS, Bank of International Settlements, CCC, CENTO, Colombo Plan, DAC, FAO, GATT, Group of Ten, IADB, IAEA, IBRD, ICAC, ICAO, ICEM, ICES, ICO, IDA, IDB—Inter-American Development Bank, IEA, IFAD, IFC, IHO, ILO, International Lead and Zinc Study Group, IMF, IMO, INTELSAT, INTERPOL, IPU, IRC, ITC, ITU, IWC—International Whaling Commission, IWC—International Wheat Council, NATO, OAS, OECD, PAHO, SPC, UN, UPU, WHO, WIPO, WMO, WSG, WTO

Economy

GNP: (September 1983 prelim, seasonally adjusted at annual rates) \$3,363.3 billion; (September 1983 prelim., seasonally adjusted at annual rates) \$2,186.5 billion (65%) personal consumption, \$501.0 billion (14.9%) private investment, \$701.8 billion (20.9%) government, \$25.9 billion (\$-.07%) net exports; \$14,300 per capita; annual growth rate 6.8% (1984)

Agriculture: food grains, feed crops, oilbearing crops, cattle, dairy products

Fishing: catch 4 million metric tons (1982); 13.0 lb per capita consumption (1981); imports \$4.173 billion (1981); exports \$1.156 billion, (1981); est. value, \$2.388 billion (1981)

Crude steel: 75.6 million metric tons produced (1983)

Electric power: 686,453,000 (public utilities only) kW capacity (1984); 2,651.569 billion (net) kWh produced (1984), 11.216 kWh per capita

Exports: \$200.5 billion (f.o.b., 1983); machinery, chemicals, transport equipment, agricultural products

Uruguay

Imports: \$269.9 billion (c.i.f., 1983); crude and partly refined petroleum, machinery, transport equipment (mainly new automobiles)

Major trade partners: exports—\$33.72 billion Canada, \$20.966 billion Japan, \$11.816 billion Mexico, \$10.644 billion UK, \$9.291 billion FRG (1982); imports—\$46.476 billion Canada, \$37.743 billion Japan, \$15.565 billion Mexico, \$13.094 billion UK, \$11.974 billion FRG (1982)

Aid: obligations and loan authorizations, including Ex-Im (FY82), economic \$11.2 billion, military (FY82) \$4.2 billion

Budget: (1984) receipts, \$666.5 billion; outlays, \$841.8 billion; deficit, \$175.3 billion

Fiscal year: 1 October-30 September

Communications Railroads: 270,312 km (1981)

114.110446. 210,012 km (1001)

Highways: 6,198,994 km, including 88,641 km expressways (1981)

Inland waterways: est. 41,009 km of navigable inland channels, exclusive of the Great Lakes

Freight carried: rail—1,430.0 million metric tons, 1,175.0 billion metric ton/km (1982); highways—830.05 billion metric ton/km (1982); inland water freight (excluding Great Lakes traffic)—512.0 million metric tons, 312.24 billion metric ton/km (1982); air—9,500 million metric ton/km (1982)

Pipelines: petroleum, 278,035 km (1981); natural gas, 418,018 km (1981)

Ports: 44 handling 10.9 million metric tons or more per year

Civil air: 2,699 commercial multiengine transport aircraft, including 2,504 jet, 159 turboprop, 36 piston (1982)

Airfields: 15,422 in operation (1981)

Telecommunications: 182,558,000 telephones (791 telephones per 1,000 popl.); 4,689 AM, 3,380 FM, 1,132 TV broadcast stations; 477 million radio and 142 million TV receivers (1982)

Defense Forces

Branches: Department of the Army, Department of the Navy (including Marine Corps), US Coast Guard, Department of the Air Force

Military manpower: 2,116,800 total; 790,800, army; 581,000, air force; 553,000, navy; 192,000, marines (1982)

Military budget: \$205.0 billion (1983); \$231.0 billion (1984 est.); \$264.4 billion (1985 proj.); 29.1% of central government budget (planned, 1985)



Land

176,215 km²; the size of Washington; 84% agricultural (73% pasture, 11% crop); 16% forest, urban, waste, and other

Land boundaries: 1,352 km

Water

Limits of territorial waters (claimed): 200 nm (fishing 200 nm; overflight and navigation permitted beyond 12 nm)

Coastline: 660 km

People

Population: 2,936,000 (July 1985), average annual growth rate 0.3%

Nationality: noun—Uruguayan(s); adjective—Uruguayan

Ethnic divisions: 85-90% white, 5-10% mestizo, 3-5 black

Religion: 66% Roman Catholic (less than half adult population attends church regularly), 2% Protestant, 2% Jewish, 30% nonprofessing or other

Language: Spanish

Literacy: 94.3%

Labor force: about 1.28 million (1981); 19% manufacturing; 19% government; 16% agriculture; 12% commerce; 12% utilities,

Uruguay (continued)

construction, transport, and communications; 22% other services; unemployment more than 15% (1984 est.)

Organized labor: government authorized non-Communist union activities in 1981 for the first time since 1973 military takeover

Government

Official name: Oriental Republic of Uruguay

Type: republic

Capital: Montevideo

Political subdivisions: 19 departments with limited autonomy

Legal system: based on Spanish civil law system; most recent constitution implemented 1967 but large portions are currently in suspension and the whole is under study for revision; legal education at University of the Republic in Montevideo; accepts compulsory ICJ jurisdiction

National holiday: Independence Day, 25 August

Branches: executive, headed by President; bicameral National Congress (Senate and House of Deputies); national judiciary headed by court of justice

Government leaders: Julio M. SANGUI-NETTI, President (since March 1985); Enrique E. TARIGO, Vice President (since March 1985)

Suffrage: universal over age 18

Elections: last November 1984; elections held every five years

Political parties and leaders: National (Blanco) Party, Wilson Ferreira; Frente Amplio Colition, Liber Seregni; Colorado Party, Julio Sanguinetti Enrique Tarigo, Jorge Pacheco Areco

Voting strength: (1984 elections) 41% Colorado, 34.9% Blanco, 21.7% Frente Amplio, 2.4% Civic Union, 0.5% Radical Christian Union

Communists: 5,000-10,000, including former youth group and sympathizers

Other political or pressure groups: Christian Democratic Party (PDC); Communist Party (PCU), proscribed in 1973; Socialist Party of Uruguay (PSU), proscribed in 1973; National Liberation Movement (MLN)—Tupamaros, leftist revolutionary terrorist group, proscribed and now virtually annihilated

Member of: FAO, G-77, GATT, IADB, IAEA, IBRD, ICAO, IDB—Inter-American Development Bank, IFAD, IFC, ILO, IMF, IMO, INTELSAT, INTERPOL, IRC, ITU, LAIA, OAS, PAHO, SELA, UN, UNESCO, UPU, WHO, WIPO, WMO, WSG

Economy

GDP: \$5.4 billion (1983), \$1,817 per capita; 89% consumption, 13% gross investment, -2.0% foreign; real growth rate 1983, -4.7%

Agriculture: large areas devoted to extensive livestock grazing; main crops—wheat, rice, corn, sorghum; self-sufficient in most basic foodstuffs

Major industries: meat processing, wool and hides, textiles, footwear, leather apparel, tires, cement, fishing, petroleum refining

Electric power: 1,300,000 kW capacity (1984); 5 billion kWh produced (1984), 1,709 kWh per capita

Exports: \$1.256 billion (f.o.b., 1982); wool, hides, meat, textiles, leather products, fish, rice, furs

Imports: \$706 million (c.i.f., 1983); fuels and lubricants (37%), metals, machinery, transportation equipment, industrial chemicals

Major trade partners: exports—22% LAIA; 21% EC, 8% US, imports—39% LAIA (13% Brazil, 11% Argentina), 15% EC, 7% US (1981)

Aid: economic commitments—US authorized, including Ex-Im (FY70-83), \$78 million; other Western countries, ODA and OOF (1970-82) \$124 million; Communist

countries (1970-83), \$65 million; military—US authorized (FY70-82) \$39 million

Budget: (1983 est.) revenues, \$854 million; expenditures, \$960 million

Monetary conversion rate: 57.75 new pesos=US\$1 (August 1984)

Fiscal year: calendar year

Communications

Railroads: 3,000 km, all 1.435-meter standard gauge (1.435 m) and government owned

Highways: 49,900 km total; 6,700 km paved, 3,000 km gravel, 40,200 km earth

Inland waterways: 1,600 km; used by coastal and shallow-draft river craft

Ports: 1 major (Montevideo), 9 minor

Civil air: 14 major transport aircraft

Airfields: 95 total, 91 usable; 14 with permanent-surface runways; 2 with runways 2,440-3,659 m, 16 with runways 1,220-2,439 m

Telecommunications: most modern facilities concentrated in Montevideo; new nationwide radio-relay network 294,300 telephones (9.9 per 100 popl.); 82 AM, 4 FM, 22 TV stations; 1 Atlantic Ocean satellite station

Defense Forces

Branches: Army, Navy, Air Force

Military manpower: males 15-49, 679,000; 552,000 fit for military service; no conscription

Military budget: for fiscal year ending 31 December 1980, \$283.6 million; 16% of central government budget

Vanuatu (formerly New Hebrides)



Land

About 14,763 km²; about the size of Connecticut; over 80 islands

Water

Limits of territorial waters: 3 nm (fishing 200 nm)

Coastline: about 2,528 km

People

Population: 134,000 (July 1985), average annual growth rate 2.7%

Nationality: noun—Vanuatuan(s); adjective—Vanuatuan

Ethnic divisions: 90% indigenous Melanesian; 8% French; remainder Vietnamese, Chinese, and various Pacific Islanders

Religion: most at least nominally Christian

Language: English and French (official); pidgin (known as Bislama or Bichelama)

Literacy: probably 10-20%

Government

Official name: Republic of Vanuatu

Type: republic, formerly Anglo-French condominium of New Hebrides, independent 30 July 1980

Capital: Port-Vila

Political subdivisions: four administrative districts

Legal system: unified system being created from former dual French and British systems

Branch: unicameral legislature (39-member Parliament), elected November 1983

Government leader: Father Walter Hadye LINI, Prime Minister

Political parties and leaders: National Party (Vanuaaku Pati), chairman Walter Lini

Member of: ADB, Commonwealth, G-77, IFC, IMF, ITU, South Pacific Forum, UN

Economy

Agriculture: export crops of copra, cocoa, coffee, some livestock and fish production; subsistence crops of copra, taro, yams

Electric power: 10,000 kW capacity (1984); 20 million kWh produced (1984), 154 kWh per capita

Exports: \$24 million (1980); 24% copra, 59% frozen fish, meat

Imports: \$53 million (1980); 18% food

Aid: Australia (1980-83), \$14.4 million

Monetary conversion rate: 102.034 vantus=US\$1; 1.0778 Australian dollars=US\$1 (February 1984)

Communications

Railroads: none

Highways: at least 240 km sealed or allweather roads

Inland waterways: none

Ports: 2 minor (Port-Vila, Luganville)

Civil air: no major transport aircraft

Airfields: 30 total, 24 usable; 2 with permanent-surface runways, 2 with runways 1,220-2,439 m

Telecommunications: 2 AM broadcast stations; 2,400 telephones (2.4 per 100 popl.); 1 ground satellite station under construction

Defense Forces

Personnel: no military forces maintained; however, a paramilitary force is responsible for internal and external security

Vatican City





See regional map V

Land 0.438 km²

Land boundaries: 3 km

People

Population: 1,000 (July 1985), average annual growth rate 0.1%

Ethnic divisions: primarily Italians but also many other nationalities

Religion: Roman Catholic

Language: Italian, Latin, and various other languages

Literacy: 100%

Labor force: approx. 700; Vatican City employees divided into three categories—executives, office workers, and salaried employees

Organized labor: none

Government

Official name: State of the Vatican City

Type: monarchical-sacerdotal state

Capital: Vatican City

Political subdivisions: Vatican City includes St. Peter's, the Vatican Palace and Museum, and neighboring buildings covering more than 13 acres; 13 buildings in Rome and Castel Gandolfo, the Pope's summer residence, although outside the boundaries, enjoy extraterritorial rights

Legal system: Canon laws of 1929 serve some of the functions of a constitution

National holiday: 30 June

Branches: the Pope possesses full executive, legislative, and judicial powers; he delegates these powers to the President of the Pontifical Commission, who is subject to pontifical appointment and recall; the administrative structure of the Roman Catholic Church is known as the Roman Curia; its most important temporal components include the Secretariat of State and Council for Public Affairs (which handles Vatican diplomacy) and the Prefecture of Economic Affairs; the College of Cardinals act as chief papal advisers

Government leader: JOHN PAUL II, Supreme Pontiff (Karol WOJTYŁA, elected Pope 16 October 1978)

Suffrage: limited to cardinals less than 80 years old

Elections: Supreme Pontiff elected for life by College of Cardinals

Communists: none known

Other political or pressure groups: none (exclusive of influence exercised by other church officers in universal Roman Catholic Church)

Member: IAEA, INTELSAT, ITU, IWC— International Wheat Council, UPU, WIPO, WTO; permanent observer status at FAO, OAS, UN, and UNESCO

Economy

The Vatican City, seat of the Holy See, is supported financially by contributions (known as Peter's pence) from Roman Catholics throughout the world; some income derived from sale of Vatican postage stamps and tourist mementos, fees for admission to Vatican museums, and sale of publications; industrial

activity consists solely of printing and production of a small amount of mosaics and staff uniforms; the banking and financial activities of the Vatican are worldwide; the Institute for Religious Works (IOR) carries out fiscal operations and invests and transfers funds of Roman Catholic religious communities throughout the world; the Administration of the Patrimony of the Holy See manages the Holy See's capital assets; the Vatican announced an operating deficit of \$25 million for 1981

Electric power: 2,100 kW (standby) capacity (1984); power supplied by Italy

Monetary conversion rate: the Vatican issues its own coinage, which is interchangeable with the Italian lira; 1690.25 lira=US\$ 1 (February 1984)

Communications

Railroads: none

Highways: none (city streets)

Civil air: no major transport aircraft

Airfields: none

Telecommunications: 2 AM and 2 FM stations; 2,000-line automatic telephone exchange

Defense Forces Defense is responsibility of Italy

Venezuela



Land

912,050 km²; more than twice the size of California; 21% forest; 18% pasture; 4% cropland; 57% urban, waste, or other

Land boundaries: 4,181 km

Water

Limits of territorial waters (claimed): 12 nm plus 3 nm contiguous zone for customs and sanitation (economic, including fishing, 200 nm)

Coastline: 2.800 km

People

Population: 17,810,000 (July 1985), average annual growth rate 3%

Nationality: noun—Venezuelan(s); adjective—Venezuelan

Ethnic divisions: 67% mestizo, 21% white, 10% black, 2% Indian

Religion: 96% nominally Roman Catholic, 2% Protestant

Language: Spanish (official); Indian dialects spoken by about 200,000 Amerindians in the remote interior

Literacu: 85.6%

Labor force: 5.5 million (1984); 27% services; 22% commerce; 16% agriculture; 16% manu-

facturing; 9% construction; 7% transportation; 3% petroleum, utilities, and other

Organized labor: 32% of labor force

Government

Official name: Republic of Venezuela

Type: republic

Capital: Caracas

Political subdivisions: 20 states, 1 federal district, 2 federal territories, and 72 island dependencies in the Caribbean

Legal system: based on Napoleonic code; constitution promulgated 1961; judicial review of legislative acts in Cassation Court only; dual court system, state and federal; legal education at Central University of Venezuela; has not accepted compulsory ICJ jurisdiction

National holiday: Independence Day, 5 July

Branches: executive (President), bicameral legislature (National Congress—Senate, Chamber of Deputies), judiciary

Government leader: Jaime LUSINCHI, President (since February 1984)

Suffrage: universal and compulsory over age 18, though rarely enforced

Elections: every five years by secret ballot; last held December 1983; next national election for President and bicameral legislature to be held December 1988

Political parties and leaders: Social Christian Party (COPEI), Rafael Caldera, Luis Herrera Campíns; Democratic Action (AD), Jaime Lusinchi, Carlos Andrés Pérez; Movement Toward Socialism (MAS), Teodoro Petkoff, Pompeyo Márquez

Voting strength: (1983 election) 56.8% AD, 34.5% COPEI, 4.17% MAS, 4.53% others

Communists: 3,000-5,000 members (est.)

Other political or pressure groups: FEDECAMARAS, a conservative business group

Member of: Andean Pact, AIOEC, FAO, G-77, IADB, IAEA, IBRD, ICAO, ICO, IDB—Inter-American Development Bank, IFAD, IFC, IHO, ILO, IMF, IMO, INTELSAT, INTERPOL, IPU, IRC, ITU, IWC—International Wheat Council, LAIA, NAMUCAR (Caribbean Multinational Shipping Line), OAS, OPEC, PAHO, SELA, WFTU, UN, UNESCO, UPU, WHO, WMO, WTO

Economy

GDP: \$66.4 billion (1983), \$3,860 per capita (1983); 58.8% private consumption, 13.6% public consumption, 24.1% gross investment (1982); real growth rate —1.7% (1982)

Agriculture: main crops—cereals, fruits, sugar, coffee, rice

Fishing: catch 213,000 metric tons (1982); exports \$1.6 million (1979), imports \$19.7 million (1980)

Major industries: petroleum, iron-ore mining, construction, food processing, textiles

Crude steel: 1.9 million metric tons produced (1982)

Electric power: 12,700,000 kW capacity (1984); 36.5 billion kWh produced (1984), 2,110 kWh per capita

Exports: \$15.7 billion (f.o.b., 1984 prelim.); petroleum (95%), iron ore

Imports: \$7.5 billion (f.o.b., 1984 prelim.)

Major trade partners: imports—44% US, 7.4% Japan, 4.7% Italy, 4.5% FRG; exports—25% US, 9.5% Canada (1981)

Budget: revised 1983—revenues, \$18.6 billion; expenditures, \$18.4 billion, capital \$110 billion

Monetary conversion rate: 4.3 preferential, 7.5 commercial, and 12.5 free market bolivares=US\$1 (December 1984)

Venezuela (continued)

Fiscal year: calendar year

Communications

Railroads: 419 km total; 240 km 1.435-meter standard gauge all single track, government owned; 179 km 1.435-meter gauge, privately owned

Highways: 77,785 km total; 22,780 km paved, 24,720 km gravel, 14,450 km earth roads, and 15,835 km unimproved earth

Inland waterways: 7,100 km; Orinoco River and Lake Maracaibo accept oceangoing vessels

Pipelines: 6,370 km crude oil; 480 km refined products; 2,480 km natural gas

Ports: 6 major, 17 minor

Civil air: 58 major transport aircraft

Airfields: 259 total, 238 usable; 104 with permanent-surface runways; 7 with runways 2,440-3,659 m, 82 with runways 1,220-2,439 m

Telecommunications: modern expanding telecom system; 2 satellite ground stations; 1.38 million telephones (8.5 per 100 popl.); 168 AM, 25 FM, 57 TV stations; 3 submarine coaxial cables; 1 Atlantic Ocean satellite station with 2 antennas, and 3 domestic satellite stations

Defense Forces

Branches: Ground Forces, Naval Forces, Air Forces, Armed Forces of Cooperation (National Guard). Marines, Coast Guard

Military manpower: males 15-49, 4,328,000; 3,287,000 fit for military service; 193,000 reach military age (18) annually

Military budget: proposed for fiscal year ending 31 December 1983, \$1,091 million; about 6.2% of central government budget

Vietnam



Land

329,707 km²; the size of New Mexico; 50% forest; 14% cultivated; 36% urban, inland water, and other

Land boundaries: 4,562 km

Water

Limits of territorial waters (claimed): 12 nm plus 12 nm contiguous customs and security zone (economic, including fishing, 200 nm)

Coastline: 3,444 km (excluding islands)

People

Population: 60,492,000 (July 1985), average annual growth rate 2.4%

Nationality: noun—Vietnamese (sing. and pl.); adjective—Vietnamese

Ethnic divisions: 85-90% predominantly Vietnamese; 3% Chinese; ethnic minorities include Muong, Thai, Meo, Khmer, Man, Cham; other mountain tribes

Religion: Buddhist, Confucian, Taoist, Roman Catholic, indigenous beliefs, Islamic, and Protestant

Language: Vietnamese (official), French, Chinese, English, Khmer, tribal languages (Mon-Khmer and Malayo-Polynesian)

Literacy: 78%

Labor force: approximately 29 million, not including military

Government

Official name: Socialist Republic of Vietnam

Type: Communist state

Capital: Hanoi

Political subdivisions: 36 provinces, 3 municipalities under central government control, 1 special zone

Legal system: based on Communist legal theory and French civil law system

National holiday: 2 September

Branches: bicameral legislature (Council of State, National Assembly); highly centralized executive nominally subordinate to National Assembly

Government leaders: LE DUAN, Communist Party Secretary General (since December 1976); TRUONG CHINH, Chairman, Council of State (since July 1981)

Suffrage: universal over age 18

Elections: pro forma elections held for national and local assemblies; latest election for National Assembly held on 25 April 1976

Political parties and leaders: Vietnam Communist Party (VCP), formerly known as the Vietnam Workers Party, headed by Le Duan

Communists: probably more than 1 million

Member of: ADB, CEMA, Colombo Plan, ESCAP, FAO, G-77, IAEA, IBRD, ICAO, IDA, IFAD, IFC, ILO, IMF, INTELSAT, IRC, ITU, Mekong Committee, NAM, UN, UNDP, UNESCO, UNICEF, UPU, WFTU, WHO, WIPO, WMO, WTO

Economy

GNP: \$14.8 billion, \$245 per capita (1983)

Agriculture: main crops—rice, rubber, fruits and vegetables; some corn, manioc, and sugarcane; major food imports—wheat, corn, dairy products

Wallis and Futuna

Fishing: catch 445,000 metric tons (1982)

Major industries: food processing, textiles, machinebuilding, mining, cement, chemical fertilizer, glass, tires

Shortages: foodgrains, petroleum, capital goods and machinery, fertilizer

Electric power: 1,795,000 kW capacity (1984); 4.5 billion kWh produced (1984), 75 kWh per capita

Exports: \$652 million (1983); agricultural and handicraft products, coal, minerals, ores

Imports: \$1,550 million (1983); petroleum, steel products, railroad equipment, chemicals, medicines, raw cotton, fertilizer, grain

Major trade partners: exports—USSR, East European countries, Japan, other Asian markets; imports—USSR, East Europe, Japan

Aid: accurate data on aid since April 1975 unification unavailable; estimated annual economic aid on annual basis is—USSR, \$600 million or more; East European countries, \$150 million; non-Communist countries, \$50 million; international institutions, \$50 million; value of military aid deliveries since 1975 are not available

Monetary conversion rate: 10.7 dong=US\$1 (November 1984)

Fiscal year: calendar year

Communications

Railroads: 2,816 km total; 2,224 1.000-meter gauge, 130 km standard gauge, 230 km dual gauge, 212 km unoperable

Highways: 41,190 km total; 5,471 km bituminous, 27,030 km gravel or improved earth, 8,690 km unimproved earth

Pipelines: 100 km, refined products

Inland waterways: about 17,702 km navigable; more than 5,149 km navigable at all times by vessels up to 1.8-m draft

Ports: 9 major, 23 minor

Civil air: military controlled

Atrfields: 217 total, 128 usable; 46 with permanent-surface runways; 12 with runways 2,440-3,659 m, 28 with runways 1,220-2,439 m

Defense Forces

Branches: Army, Navy, Air Force

Military manpower: males 15-49, 14,185,000; 9,014,000 fit for military service; 671,000 reach military age (17) annually

Supply: dependent on the USSR and East Enropean Communist countries for virtually all new equipment; produces negligible quantities of infantry weapons, ammunition and explosive devices (Vietnam possesses a huge but dated inventory of US-manufactured weapons and equipment captured from the RVN)

Military budget: no expenditure estimates are available; military aid from the USSR has been so extensive that actual allocation of Vietnam's domestic resources to defense has not been indicative of total military effort

50 km

MATA UTUA

South Pacific Ocean

Ìle Futuna Leava Ìle Alofi

See regional map X

Land

About 207 km²; about the size of New York City

Vater

Limits of territorial waters: 12 nm (fishing 200 nm; exclusive economic zone 200 nm)

Coastline: about 129 km

People

Population: 12,000 (July 1985) average annual growth rate 2.5%

Nationality: noun—Wallisian(s), Futunan(s), or Wallis and Futuna Islanders; adjective—Wallisian, Futunan, or Wallis and Futuna Islander

Ethnic divisions: almost entirely Polynesian

Religion: largely Roman Catholic

Government

Official name: Territory of the Wallis and Futuna Islands

Type: overseas territory of France

Capital: Matu Utu

Political subdivisions: three districts

Branches: territorial assembly of 20 members; popular election of one deputy to National Assembly in Paris and one senator

Wallis and Futuna (continued)

Government leaders: Mirhel KUHN-MUNCH, Superior Administrator and President of Territorial Assembly

Suffrage: universal adult

Elections: every five years

Economy

Agriculture: dominated by coconut production, with subsistence crops of yams, taro, bananas

Electric power: 1,000 kW capacity (1984); 1 million kWh produced (1984), 83 kWh per capita

Exports: negligible

Imports: \$3.4 million (1977); largely food stuffs and some equipment associated with development programs

Aid: (1978) France, European Development Fund, \$2.6 million

Monetary conversion rate: 127.05 Colonial Francs Pacifique (CFP)=US\$1 (December 1982)

Communications

Highways: 100 km of improved road on Uvea Island (1977)

Ports: 2 minor

Airfields: 2 total, 2 usable; 1 with permanentsurface runways 1,220-2,439 m

Telecommunications: 148 telephones (1.2 per 100 popl.)

Defense Forces

Defense is the responsibility of France

Western Sahara (formerly Spanish Sahara)



Land

266,770 km²; larger than Utah; nearly all desert

Land boundaries: 2,086 km

Water

Limits of territorial waters (claimed): 6 nm (fishing 12 nm)

Coastline: 1,110 km

People

Population: 91,000 (July 1985), average annual growth rate 1.8%

Nationality: noun—Saharan(s), Moroccan(s); adjective—Saharan, Moroccan

Ethnic divisions: Arab and Berber

Religion: Muslim

Language: Hassaniya Arabic, Moroccan Arabic

Literacy: among Moroccans, probably nearly 20%; among Saharans, perhaps 5%

Labor force: 12,000; 50% animal husbandry and subsistence farming, 50% other

Organized labor: none

Government

Official name: Western Sahara

Type: legal status of territory and question of sovereignty unresolved—territory partitioned between Morocco and Mauritania in April 1976, with Morocco acquiring the northern two-thirds, including the rich phosphate reserves at Bu Craa. Mauritania, under pressure from the Polisario guerrillas, abandoned all claims to its portion in August 1979; Morocco moved to occupy that sector shortly thereafter and has since asserted administrative control there; the Polisario's government in exile seated as an OAU member in 1984, while guerrilla activities continue into 1985

Government leader: Muhamad ABDEL-AZIZ, President of Sahara Democratic Arab Republic (since October 1982) and secretary general of the Polisario (since August 1976)

Economy

GNP: not available

Agriculture: practically none; some barley is grown in nondrought years; fruit and vegetables in the few oases; food imports are essential; camels, sheep, and goats are kept by the nomadic natives; cash economy exists largely for the garrison forces

Major industries: phosphate, fishing, and handicrafts

Shortages: water

Electric power: 60,000 kW capacity (1984); 78 million kWh produced (1984), 876 kWh per capita

Exports: in 1982, up to \$5 million in phosphates, all other exports valued at under \$3 million

Imports: up to \$30 million (1982); development, fuel for fishing fleet, foodstuffs

Major trade partners: Morocco claims administrative control over Western Sahara and controls all trade with the country; Western Sahara trade figures are included in overall Moroccan accounts

Western Samoa

Aid: small amounts from Spain in prior years; currently Morocco is major source of support

Monetary conversion rate: uses Moroccan dirham; 8.9 dirham=US\$1 (1984)

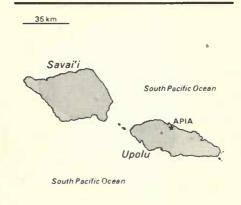
Communications Railroads: none

Highways: 6,100 km total; 500 km bituminous treated, 5,600 km unimproved earth roads and tracks

Ports: 2 major (El Aaiun, Dakhla)

Civil air: no data available

Airfields: 16 total, 16 usable; 3 with permanent-surface runways, 3 with runways 2,440-3,659 m, 7 with runways 1,220-2,439 m



See regional map X

Land

2,934 km²; the size of Rhode Island; comprised of 2 large islands of Savai'i and Upolu and several smaller islands, including Manono and Apolima; 65% forest; 24% cultivated; 11% industry, waste, or urban

Water

Limits of territorial waters (claimed): 12 nm (economic, including fishing, 200 nm)

Coastline: 403 km

People

Population: 163,000 (July 1985), average annual growth rate 0.9%

Nationality: noun—Western Samoan(s); adjective—Western Samoa

Ethnic divisions: Samoan; about 12,000 Euronesians (persons of European and Polynesian blood), 700 Europeans

Religion: 99.7% Christian (about half of population associated with the London Missionary Society; includes Congregational, Roman Catholic, Methodist, Latter Day Saints, Seventh Day Adventist)

Language: Samoan (Polynesian), English

Literacy: 90%

Labor force: about 37,000 (1983); about 22,000 employed in agriculture

Organized labor: none

Government

Official name: Independent State of Western Samoa

Type: constitutional monarchy under native chief; special treaty relationship with New Zealand

Capital: Apia

Legal system: based on English common law and local customs; constitution came into effect upon independence in 1962; judicial review of legislative acts with respect to fundamental rights of the citizen; has not accepted compulsory ICJ jurisdiction

National holiday: Independence Day, I January

Branches: Head of State and Executive Council; unicameral legislature (47-member Legislative Assembly); Supreme Court, Court of Appeal, Land and Titles Court, village courts

Government leaders: MALIETOA Tanumafili II, Head of State (since 1962); Taisi Tupuola Tofilau ETI, Prime Minister (since March 1976)

Suffrage: 45 members of Legislative Assembly are elected by holders of matai (heads of family) titles (about 12,000 persons); two members are elected by universal adult suffrage of persons lacking traditional family ties

Elections: held triennially, last in February 1982

Political parties and leaders: no clearly defined political party structure

Communists: unknown

Member of: ADB, Commonwealth, ESCAP, FAO, G-77, IBRD, IDA, IFAD, IFC, IMF, South Pacific Forum, South Pacific Commission, UH, WHO

Economy

GNP: \$130 million (1978), \$770 per capita

Weslern Samoa (continued)

Agriculture: cocoa, bananas, copra; staple foods include coconuts, bananas, taro, yams

Major industries: timber, tourism, light industry

Electric power: 21,000 kW capacity (1984); 51 million kWh produced (1984), 315 kWh per capita

Exports: \$9 million (f.o.b., 1982); copra 43.3%, cocoa 32.3%, timber 2.0%, mineral fuel, bananas

Imports: \$38 million (c.i.f., 1982); food 30%, manufactured goods 25%, machinery

Major trade partners: exports—31% FRG, 26% New Zealand, 12% US, 2% Australia; imports—30% US, 28% New Zealand, 10% Australia, 6% UK (1981)

Aid: economic commitments—US (FY70-83), \$10 million; Western (non-US) countries, ODA and OOF (1970-82), \$144 million

Budget: (1982 est.) revenues, \$36.9 million; expenditures, \$37.6 million; development expenditure, \$34.9 million

Monetary conversion rate: 1.533 WS tala=US\$1 (February 1984)

Communications
Railroads: none

Highways: 784 km total; 375 km bituminous, remainder mostly gravel, crushed stone, or earth

Inland waterways: none

Ports: 1 principal (Apia), I minor

Civil air: 3 major transport aircraft

Airfields: 4 total, 4 usable; 1 with permanentsurface runways 1,220-2,439 m

Telecommunications: 3,800 telephones (2.5 per 100 popl.0; 50,000 radio receivers; 1 AM station

Defense Forces

Military manpower: males 15-49, 39,000; 20,000 fit for military service

Yemen Arab Republic (North Yemen)



Land

194,250 km² (parts of border with Saudi Arabia and South Yemen undefined); slightly smaller than South Dakota; 79% desert, waste, or urban; 20% agricultural; 1% forest

Land boundaries: 1,528 km

Water

Limits of territorial waters (claimed): 12 nm (plus 6 nm "necessary supervision zone")

Coastline: 523 km

People

Population: 6,058,000 (July 1985), average annual growth rate 2.7%

Nationality: noun—Yemeni(s); adjective—Yemeni

Ethnic divisions: 90% Arab, 10% Afro-Arab (mixed)

Religion: 100% Muslim (Sunni and Shi'a)

Language: Arabic

Literacy: 15% (est.)

Labor force: approximately one-third expatriate laborers; remainder almost entirely agriculture and herding

Government

Official name: Yemen Arab Republic

Type: republic; military regime assumed power in June 1974

Capital: Sanaa

Political subdivisions: 11 provinces

Legal system: based on Turkish law, Islamic law, and local customary law; first constitution promulgated December 1970, suspended June 1974; has not accepted compulsory ICJ jurisdiction

National holiday: Proclamation of the Republic, 26 September

Branches: President, Prime Minister, Cabinet; People's Constituent Assembly

Government leaders: Col. 'Ali 'Abdallah SALIH, President (since 1978); 'Abd al-'Aziz 'ABD AL-GHANI, Prime Minister (since 1983)

Communists: small number

Political parties or pressure groups: no legal political parties; in 1983 President Salih started the General People's Congress, which is designed to function as the country's sole political party; conservative tribal groups, Muslim Brotherhood, and leftist factions—pro-lraqi Bathists, Nasirists, National Democratic Front (NDF) supported by South Yemen—exert political influence

Member of: Arab League, FAO, G-77, IBRD, ICAO, IDA, IDB—Islamic Development Bank, IFAD, IFC, ILO, IMF, IMO, INTELSAT, INTERPOL, ITU, NAM, OIC, UN, UNESCO, UPU, WFTU, WHO, WIPO, WMO

Economy

GNP: \$3.8 billion (FY79), \$544 per capita

Agriculture: sorghum and millet, qat (a mild narcotic), cotton, coffee, fruits and vegetables

Major industries: cotton textiles and leather goods produced on a small scale; handicraft and some fishing; small aluminum products factory

Yemen, People's Democratic Republic of (South Yemen)

Electric power: 195,000 kW capacity (1984); 500 million kWh produced (1984), 80 kWh per capita

Exports: \$11 million (f.o.b., 1981); qat, cotton, coffee, hides, vegetables

Imports: \$1,748 million (f.o.b., 1981); textiles and other manufactured consumer goods, petroleum products, sugar, grain, flour, other foodstuffs, and cement (worst export/import ratio in the world)

Major trade partners: China, South Yemen, USSR, Japan, UK, Australia, Saudi Arabia

Budget: (1981) total receipts, \$1,066 million; current expenditures, \$1,569 million; development expenditures, \$590 million

Monetary conversion rate: 5.740 rials=US\$1 (October 1984)

Fiscal year: 1 July-30 June

Communications Railroads: none

Highways: 4,000 km total; 1,775 km bituminous; 500 km crushed stone and gravel; 1,725 km earth, sand, and light gravel

Ports: 1 major (Al Hudaydah), 3 minor

Civil air: 9 major transport aircraft

Airfields: 21 total, 15 usable; 4 with permanent-surface runways; 7 with runways 2,440-3,659 m, 5 with runways 1,220-2,439 m

Telecommunications: system still inadequate but improving; new radio-relay and cable networks; 35,000 telephones (0.6 per 100 popl.); 3 AM stations, no FM, 5 TV stations; 1 Indian Ocean and 1 Atlantic Ocean satellite station; tropospheric scatter to South Yemen

Defense Forces

Branches: Army, Navy, Air Force

Military manpower: males 15-49, 1,140,000; 635,000 fit for military service; about 66,000 reach military age (18) annually



Land

322,968 km²; the size of Nevada; (border with Saudi Arabia and North Yemen undefined); only about 1% arable (of which less than 25% cultivated)

Land boundaries: 1,802 km

Water

Limits of territorial waters (claimed): 12 nm plus 6 nm "necessary supervision zone" (economic, including fishing, 200 nm)

Coastline: 1,383 km

People

Population: 2,211,000, excluding the islands of Perim and Kamaran, for which no data are available (July 1985); average annual growth rate 2.9%

Nationality: noun—Yemeni(s); adjective—Yemeni

Ethnic divisions: almost all Arabs; a few Indians, Somalis, and Europeans

Religion: Sunni Muslim, some Christian and Hindu

Language: Arabic

Literacy: 25%

Government

Official name: People's Democratic Republic of Yemen

Type: republic; power centered in ruling Yemeni Socialist Party (YSP)

Capital: Aden; Madin at ash Sha'b, administrative capital

Political subdivisions: six governorates

Legal system: based on Islamic law (for personal matters) and English common law (for commercial matters); highest judicial organ, Federal High Court, interprets constitution and determines disputes between states

National holiday: 14 October

Branches: unicameral legislature (People's Assembly); Supreme Cabinet

Government leaders: 'Ali Nasir Muhammad al-HASANI, Chairman of the Presidium of the Supreme People's Council, YSP Secretary General (since 1980); Heydar Abu Bakr al-'ATTAS, Chairman of the Council of Ministers (since February 1985)

Suffrage: granted by constitution to all citizens 18 and over

Elections: elections for legislative body, Supreme People's Council, called for in constitution; none have been held

Political parties and leaders: Yemeni Socialist Party (YSP), the only legal party, is coalition of National Front, Ba'th, and Communist Parties

Communists: unknown number

Member of: Arab League, FAO, G-77, GATT (de facto), IBRD, ICAO, IDA, IDB— Islamic Development Bank, IFAD, ILO, IMF, IMO, ITU, NAM, OIC, UN, UNESCO, UPU, WFTU, WHO, WMO, WTO

Economy

GNP: \$792 million (1978 est.), \$430 per capita (1980)

Yemen, South (continued)

Agriculture: cotton is main cash crop; cereals, dates, qat (a mild narcotic), coffee, and livestock are raised, and there is a growing fishing industry; large amount of food must be imported (particularly for Aden); cotton, hides, skins, dried and salted fish are exported

Major industries: petroleum refinery at Little Aden operates on imported crude; 1981 output about one-half of rated capacity of 170,000 b/d; oil exploration activity

Electric power: 195,000 kW capacity (1984); 427 million kWh produced (1984), 200 kWh per capita

Exports: \$38 million (1980)

Imports: \$670 million (f.o.b., 1980)

Major trade partners: North Yemen, East Africa, but some cement and sugar imported from Communist countries; crude oil imported from Persian Gulf, exports mainly to UK and Japan

Budget: (1980) total receipts \$495 million, current expenditures \$280 million, development expenditures \$200 million

Monetary conversion rate: 0.3425 dinar=US\$1 (February 1984)

Fiscal year: calendar year

Communications
Railroads: none

Highways: 5,600 km total; 1,700 km bituminous treated, 630 km crushed stone and gravel, 3,270 km motor able track

Pipelines: refined products, 32 km

Ports: 1 major (Aden), 4 minor

Civil air: 8 major transport aircraft

Airfields: 46 total, 31 usable; 5 with permanent-surface runways; 10 with runways 2,440-3,659 m, 12 with runways 1,220-2,439 m

Telecommunications: small system of openwire, radio-relay, multiconductor cable, and radio communications stations; only center Aden; estimated 10,000 telephones (0.6 per 100 popl.); 1 AM, no FM, 5 TV stations; 1 Indian Ocean satellite antenna; tropospheric scatter to North Yemen

Defense Forces

Branches: Army, Navy, Air Force

Military manpower: males 15-49, 479,000; 268,000 fit for military service

Yugoslavia



Land

255,804 km²; the size of Wyoming; 34% forest, 32% arable, 25% meadow and pasture, 9% other

Land boundaries: 3.001 km

Water

Limits of territorial waters (claimed): 12 nm

Coastline: 1,521 km (mainland), plus 2,414 km (offshore islands)

People

Population: 23,137,000 (July 1985), average annual growth rate -0.7%

Nationality: noun—Yugoslav(s); adjective—Yugoslav

Ethnic divisions: 36.2% Serb, 19.7% Croat, 8.9% Muslim, 7.8% Slovene, 7.7% Albanian, 5.9% Macedonian, 5.4% Yugoslav, 2.5% Montenegrin, 1.9% Hungarian, 4.0% other (1981 census)

Religion: 41% Serbian Orthodox, 32% Roman Catholic, 12% Muslim, 3% other, 12% none (1953 census; later information unavailable)

Language: Serbo-Croatian, Slovene, Macedonian (all official); Albanian, Hungarian, Italian

Literacy: 85%

Labor force: 9.7 million (1983); 29% agriculture, 24% mining and manufacturing, 11% noneconomic activities; (est.) unemployment about 15% of domestic labor force

Government

Official name: Socialist Federal Republic of Yugoslavia

Type: Communist state, federal republic in form

Capital: Belgrade

Political subdivisions: six republics with two autonomous provinces (within the Republic of Serbia)

Legal system: mixture of civil law system and Communist legal theory; constitution adopted 1974; legal education at several law schools; has not accepted compulsory ICJ jurisdiction

National holiday: Proclamation of the Socialist Federal Republic of Yugoslavia, 29 November

Branches: bicameral legislature (Federal Assembly—Federal Chamber, Chamber of Republics and Provinces) constitutionally supreme; executive includes cabinet (Federal Executive Council) and the federal administration; judiciary; the State Presidency is a collective, rotating policymaking body composed of a representative from each republic and province, Veselin Djurahovíc presides as President of the Republic until May 1985, when he will be replaced by the representative from the Province of Vojvodina, Radovan Vlajkovíc

Government leader: Milka PLANINC, President of the Federal Executive Council (since 1982)

Suffrage: universal over age 18

Elections: Federal Assembly elected every four years by a complicated, indirect system of voting

Political parties and leaders: League of Communists of Yugoslavia (LCY) only; leaders are 23 members of party Presidium, selected proportionally from republics, provinces, and Yugoslav People's Army, with the President rotating on an annual basis and the Secretary rotating every two years; current president is Ali %14Sukrija from Kosovo (until June 1985)

Communists: 2.1 million party members (June 1982)

Other political or pressure groups: Socialist Alliance of Working People of Yugoslavia (SAWPY), the major mass front organization for the LCY; Confederation of Trade Unions of Yugoslavia (CTUY), Union of Youth of Yugoslavia (UYY), Federation of Yugoslav War Veterans (SUBNOR)

Member of: ASSIMER, CEMA (observer but participates in certain commissions), FAO, G-77, GATT, IAEA, IBA, IBRD, ICAC, ICAO, IDA, IDB—Inter-American Development Bank, IFAD, IFC, IHO, ILO, IMF, IMO, INTELSAT, International Lead and Zinc Study Group, INTERPOL, IPU, ITC, ITU, NAM, OECD (participant in some activities), UN, UNESCO, UPU, WHO, WIPO, WMO, WTO

Economy

GNP: \$122.3 billion (1983 est., at 1983 prices), \$5,364 per capita; real growth rate -1.9% (1983)

Agriculture: diversified agriculture with many small private holdings and large agricultural combines; main crops—corn, wheat, tobacco, sugar beets, and sunflowers; occasionally a net exporter of foodstuffs and live animals; imports tropical products, cotton, wool, and vegetable meal feeds

Fishing: catch 66,841 metric tons (1982)

Major industries: metallurgy, machinery and equipment, oil refining, chemicals, textiles, wood processing, food processing

Shortages: electricity, fuels

Crude steel: 4.2 million metric tons produced (1983), 183 kg per capita

Electric power: 17,115,000 kW capacity (1984); 68.412 billion kWh produced (1984), 2,980 kWh per capita

Exports: \$9.9 billion (f.o.b., 1983); 52% raw materials and semimanufactures, 31% consumer goods, 17% equipment

Imports: \$12.2 billion (c.i.f., 1983); 79% raw materials and semimanufactures, 15% equipment, 6% consumer goods

Major trade partners: 58% non-Communist countries; 42% Communist countries, of which 26% USSR (1983)

Monetary conversion rate: 188.32 dinars=US\$1 (November 1984)

Fiscal year: calendar year (all data refer to calendar year or to middle or end of calendar year as indicated)

Communications

Railroads: 9,393 km total; 9,393 km 1.435meter standard gauge; 891 km double track; 3,320 km electrified (1983)

Highways: 116,300 km total; 59,500 km asphalt, concrete, stone block; 37,300 km asphalt treated, gravel, crushed stone; 19,500 km earth (1983)

Inland waterways: 2,600 km (1982)

Freight carried: rail—88.9 million metric tons, 25.7 billion metric ton/km (1981); highway—189.1 million metric tons, 19.6 billion metric ton/km (1981); waterway—22.7 million metric tons, 4.2 billion metric ton/km (excluding international transit traffic)

Pipelines: 1,373 km crude oil; 2,760 km natural gas; 150 km refined products

Ports: 9 major (most important: Rijeka, Split, Koper, Bar, and Ploce), 24 minor; principal inland water port is Belgrade

Yugoslavia (continued)

Airfields: 140 total, 137 usable; 48 with permanent-surface runways, 23 with runways 2,440-3,659 m, 20 with runways 1,220-2,439 m

Telecommunications: 4.6 million radios, 1.9 million telephones (1979)

Defense Forces

Branches: Yugoslav People's Army—Ground Forces, Naval Forces, Air and Air Defense Forces, Frontier Guard; Territorial Defense Force; Civil Defense; People's Militia (police)

Military manpower: males 15-49, 6,016,000; 4,856,000 fit for military service; 184,000 reach military age (19) annually

Ships: 7 submarines, 2 principal surface combatants, 76 coastal patrol-river/roadstead craft, 40 amphibious warfare craft, 31 mine warfare craft, 2 fleet support ships, 9 other auxiliaries

Military budget: announced for fiscal year ending 31 December 1984, 246.6 billion dinars; about 4.1% of national income

Zaire



Land

2,345,409 km²; one-fourth the size of the US; 45% forest, 22% agricultural (2% cultivated or pasture), 33% other

Land boundaries: 9,902 km

Water

Limits of territorial waters (claimed): 12 nm

Coastline: 37 km

People

Population: 32,985,000 (July 1985), average annual growth rate 2.9%

Nationality: noun—Zairian(s); adjective—Zairian

Ethnic divisions: over 200 African ethnic groups, the majority are Bantu; four largest tribes—Mongo, Luba, Kongo (all Bantu), and the Mangbetu-Azande (Hamitic) make up about 45% of the population

Religion: 50% Roman Catholic, 20% Protestant, 10% Kimbanguist, 10% Muslim, 10% other syncretic sects and traditional beliefs

Language: French (official), English, Lingala, Swahili, Kingwana, Kikongo, and Tshiluba

Literacy: 40% males, 15% females

Labor force: about 8 million, but only about 13% in wage structure

Government

Official name: Republic of Zaire

Type: republic; constitution establishes strong presidential system

Capital: Kinshasa

Political subdivisions: eight regions and federal district of Kinshasa

Legal system; based on Belgian civil law system and tribal law; new constitution promulgated February 1978; legal education at National University of Zaire; has not accepted compulsory ICJ jurisdiction

National holiday: Independence Day, 30 June; Anniversary of the Regime, 24 November

Branches: President elected originally in 1970 for seven-year term; Marshal Mobutu reelected July 1984; limits on reelection removed by new constitution; unicameral legislature (310-member National Legislative Council elected for five-year term); the official party is the supreme political institution

Government leader: Marshal MOBUTU Sese Seko, President (since 1965); KENGO Wa Dondo, First State Commissioner (prime minister; since November 1982)

Suffrage: universal and compulsory over age

Elections: elections for rural collectivities' urban zone councils, and the Legislative Council of the Popular Movement of the Revolution were held June-September 1982; presidential referendum/election held July 1984; presidential election/referendum scheduled for 1991

Political parties and leaders: Popular Movement of the Revolution (MPR), only legal party

Voting strength: Mobutu polled 99.6% of vote in the 1984 election

Communists: no Communist party

Zambia

Member of: Afdb, APC, CIPEC, EAMA, EIB (associate), FAO, G-77, GATT, IAEA, IBRD, ICAO, ICO, IDA, IFAD, IFC, IHO, ILO, IMF, IMO, INTELSAT, INTERPOL, IPU, ITC, ITU, NAM, OAU, OCAM, UDEAC, UN, UNESCO, UPU, WHO, WIPO, WMO, WTO

Economy

GDP: \$3.4 billion (1981), \$110 per capita; 3.0% real growth (1984 est.)

Agriculture: main cash crops—coffee, palm oil, rubber, quinine; main food crops—manioc, bananas, root crops, corn; some provinces self-sufficient

Fishing: catch 102,415 metric tons (1980)

Major industries: mining, mineral processing, consumer products (including textiles, footwear, and cigarettes), processed foods and beverages, cement

Electric power: 2,412,000 kW capacity (1984); 4.96 billion kWh produced (1984), 154 kWh per capita

Exports: \$1.424 million (f.o.b., 1983 est.); \$1.611 million (1984 est.) copper, cobalt, diamonds, petroleum, coffee

Imports: \$1.041 million (f.o.b., 1983 est.); \$1.130 million (1984 est.) consumer goods, foodstuffs, mining and other machinery, transport equipment, fuels

Major trade partners: Belgium, US, France, and West Germany

Budget: (1984 est.) revenues, \$603 million; current expenditures, \$609 million; capital expenditures, \$28 million

Monetary conversion rate: 37.534 zaires=US\$1 (August 1984)

Fiscal year: calendar year

Communications

Railroads: 5,254~km~total; 3,968~km~1.067-meter~gauge~(851~km~electrified), 125~km~1,000-meter~gauge; 136~km~0.615-meter~gauge, 1,025~km~0.600-meter~gauge

Highways: 145,050 km total; 2,350 km bituminous, 46,230 km gravel and improved earth; remainder unimproved earth

Inland waterways: comprising the Zaire, its tributaries, and unconnected lakes, the waterway system affords over 15,000 km of navigable routes

Pipelines: refined products, 390 km

Ports: 2 major (Matadi, Boma), 1 minor

Civil air: 57 major transport aircraft

Airfields: 319 total, 283 usable; 26 with permanent-surface runways; 1 with runways over 3,659 m, 6 with runways 2,440-3,659 m, 65 with runways 1,220-2.439 m

Telecommunications: barely adequate wire and radio-relay service, 30,300 telephones (0.1 per 100 popl.); 10 AM, 3 FM, 17 TV stations; 1 Atlantic Ocean satellite station and 13 domestic satellite stations

Defense Forces

Branches: Army, Navy, Air Force, National Gendarmerie, Logistics Corps, Special Presidential Brigade

Military manpower: males 15-49, 7,417,000; 3,748,000 fit for military service



Land

752,614 km²; larger than Texas; 61% scattered wood and grass, 13% dense forest, 10% grazing, 6% marsh, 5% arable and under cultivation

Land boundaries: 6,003 km

People

 $Population: 6{,}770{,}000 \, (July \, 1985), \, average \\ annual \, growth \, rate \, 3.2\%$

Nationality: noun—Zambian(s); adjective—Zambian

Ethnic divisions: 98.7% African, 1.1% European, 0.2% other

Religion: 50-75% Christian, 1% Muslim and Hindu, remainder indigenous beliefs

Language: English (official); about 70 indigenous languages

Literacy: 54%

Labor force: 402,000 wage earners; 375,000 Africans, 27,000 non-Africans; 23% government and miscellaneous services, 19% construction, 15% mining, 10% manufacturing, 9% agriculture, 9% domestic service, 9% commerce, 6% transport

Organized labor: approximately 238,000 wage earners are unionized

Zambia (continued)

Government

Official name: Republic of Zambia

Type: one-party state

Capital: Lusaka

Political subdivisions: nine provinces

Legal system: based on English common law and customary law; new constitution adopted September 1973; judicial review of legislative acts in an ad hoc constitutional council; legal education at University of Zambia in Lusaka; has not accepted compulsory ICJ jurisdiction

National holiday: Independence Day, 24 October

Branches: modified presidential system; unicameral legislature (National Assembly); judiciary

Government leaders: Dr. Kenneth David KAUNDA, President (since October 1964); Nalumino MUNDIA, Prime Minister (February 1981)

Suffrage: universal adult at age 18

Elections: general election held 27 October 1983; next general election scheduled for 1988

Political parties and leaders: United National Independence Party (UNIP), Kenneth Kaunda; former opposition party banned in December 1972 when one-party state proclaimed

Voting strength: (1983 election) 63.5% of eligible voters participated; Kaunda, who was the only candidate for President, received a 93% "yes" vote; National Assembly seats were contested by members of UNIP

Communists: no Communist party, but socialist sympathizers in upper levels of government and UNIP

Member of: AfDB, Commonwealth, FAO, G-77, GATT (de facto), IAEA, IBRD, ICAO, IDA, IEA, IFAD, IFC, ILO, IMF,

INTELSAT, International Lead and Zinc Study Group, INTERPOL, IPU, ITU, NAM, OAU, SADCC, UN, UNESCO, UPU, WHO, WIPO, WMO, WTO

Economy

GDP: \$2.9 billion (1981), \$476 per capita; real growth rate, 1.8% (1981)

Agriculture: main crops—corn, tobacco, cotton; net importer of most major agricultural products

Major industries: transport, construction, foodstuffs, beverages, chemicals, textiles, and fertilizer

Electric power: 1,920,000 kW capacity (1984); 10.091 billion kWh produced (1984), 1,539 kWh per capita

Exports: \$1,030 million (f.o.b., 1983); copper, zinc, cobalt, lead, tobacco

Imports: \$1,060 million (c.i.f., 1983); machinery, transport equipment, foodstuffs, fuels, manufactures

Major trade partners: EC, Japan, China, South Africa

Budget: (central government, 1983) revenues, \$860 million (est.); expenditures, \$1,070 million (est.)

Monetary conversion rate: 1.831 Zambian kwachas=US\$1 (July 1984)

Fiscal year: calendar year

Communications

Railroads: 1,204 km, all 1.067-meter gauge; 13 km double track

Highways: 36,370 km total; 6,500 km paved, 7,000 km crushed stone, gravel, or stabilized soil; 22,870 km improved and unimproved earth

Inland waterways: 2,250 km, including Zambezi River, Luapula River, Lake Tanganyika; Mpulungu is small port on Lake Tanganyika Pipelines: 1,724 km crude oil

Civil air: 9 major transport aircraft

Airfields: 128 total, 114 usable; 11 with permanent-surface runways; 1 with runways over 3,659 m, 4 with runways 2,440-3,659 m, 18 with runways 1,220-2,439 m

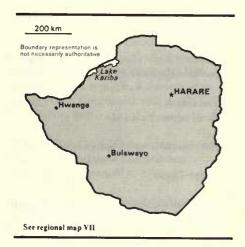
Telecommunications: facilities are among the best in Sub-Saharan Africa; high-capacity radio relay connects most larger towns and cities; 67,300 telephones; (1.0 per 100 popl.); 9 AM, 2 FM, 10 TV stations; 1 Indian Ocean satellite station

Defense Forces

Branches: Army, Air Force, paramilitary Police Mobile Force, Police Paramilitary

Military manpower: males 15-49, 1,413,000; 737,000 fit for military service

Zimbabwe



Land

391,090 km²; nearly as large as California; 40% arable (of which 6% cultivated), 60% extensive grazing; of this total 48% worked communally by Africans, 39% owned by Europeans (farmed by modern methods), 7% national land, 6% other

Land boundaries: 3,017 km

People

Population: 8,667,000 (July 1985), average annual growth rate 3.3%

Nationality: noun—Zimbabwean(s); adjective—Zimbabwean

Ethnic divisions: about 97% African (over 77% members of Shona-speaking subtribes, 19% speak Ndebele); about 3% white, 1% mixed and Asian

Religion: 50% syncretic (part Christian, part indigenous beliefs), 25% Christian, 24% indigenous beliefs, a few Muslim

Language: English (official); ChiShona and Si Ndebele

Literacy: 45-55%

Labor force: 1,048,000 (1981); 35% agriculture; 25% mining, manufacturing, construction; 40% transport and services

Organized labor: about one-third of European wage earners are unionized, but only a small minority of Africans

Government

Official name: Republic of Zimbabwe

Type: independent; a British-style parliamentary democracy

Capital: Harare

Political subdivisions: eight provinces

Legal system: Roman-Dutch

Branches: legislative authority resides in a Parliament consisting of a 100-member House of Assembly (with 20 seats reserved for whites) and a 40-member Senate (10 elected by white members of the House, 14 elected by the other members of the House; 10 chiefs, 5 from Mashonaland and 5 from Matabeleland, elected by members of the Council of Chiefs; 6 appointed by the President, on the advice of the Prime Minister); executive authority lies with a Cabinet led by the Prime Minister; the High Court is the superior judicial authority

Government leaders: Rev. Canaan Sodindo BANANA, President (since April 1980); Robert MUGABE, Prime Minister (since April 1980)

Suffrage: universal over age 18; for at least seven years after independence (1980), white, mixed, and Asians vote on a separate roll for 20 seats in the House of Assembly

Elections: at discretion of Prime Minister but must be held before expiration of five-year electoral mandate

Political parties and leaders: Zimbabwe African National Union (ZANU), Robert Mugabe; Zimbabwe African People's Union (ZAPU), Joshua Nkomo; Conservative Alliance (CA), Ian Smith; independent white (former RF) members of Parliament, Chris Andersen; United African National Council (UANC), Bishop Abel Muzorewa; others failed to win any seats in Parliament

Voting strength: (February 1980 elections) ZANU (also known as ZANU-PF), 57 seats; ZAPU (also known as the Patriotic Front), 20 seats; CA, 9 seats; independents, 11 seats; UANC, 3 seats

Communists: negligible

Member of: AfDB, Commonwealth, FAO, G-77, GATT, IBRD, ICAO, IDA, IFAD, IFC, ILO, IMF, INTERPOL, ITO, NAM, OAU, SADCC, UN, UNESCO, UPU, WFTU, WHO, WMO

Economy

GDP: \$6.6 billion (1982), \$870 per capita; real growth 12% (1980 and 1981), 2% (1982)

Agriculture: main crops—tobacco, corn, tea, sugar, cotton; livestock

Major industries: mining, steel, textiles, chemicals, vehicles

Electric power: 1,280,000 kW capacity (1984); 5.606 billion kWh produced (1984), 670 kWh per capita

Exports: \$1.12 billion (f.o.b., 1983), including net gold sales and reexports; tohacco, asbestos, cotton, copper, tin, chrome, gold, nickel, meat, clothing, sugar

Imports: \$1.43 billion (f.o.b. 1982); machinery, petroleum products, wheat, transport equipment

Major trade partner: South Africa

Atd: economic commitments—Western (non-US) countries, ODA and OOF (1970-81), \$446 million; US, including Ex-Im (1980-83), \$229 million; Communist countries (1970-83), \$59 million

Budget: (FY83/84 est.) revenues, \$1.82 billion; expenditures, \$2.223 billion; deficit, \$400 million

Monetary conversion rate: 1.26 Zimbabwean dollars=US\$1 (July 1984)

Fiscal year: 1 July-30 June

Zimbabwe (continued)

Communications

Railroads: 3,394 km 1.067-meter gauge; 42 km double track; 12% of railroad is electrified

Highways: 85,237 km total; 12,243 km paved, 28,090 km crushed stone, gravel, stabilized soil: 23,097 km improved earth; 21,807 km unimproved earth

Inland waterways: Lake Kariba is a potential line of communication

Pipelines: 8 km refined products

Civil air: 12 major transport aircraft

Airfields: 484 total, 448 usable; 21 with permanent-surface runways; 2 with runways over 3,659 m, 3 with runways 2,440-3,659 m, 29 with runways 1,220-2,439 m

Telecommunications: system was one of the best in Africa but now suffers from poor maintenance; consists of radio-relay links, open-wire lines, and radio communication stations; principal center Harare, secondary center Bulawayo; 236,500 telephones (3.1 per 100 popl.); 8 AM, 15 FM, 8 TV stations; satellite station under construction

Defense Forces

Branches: Zimbabwe National Army, Zimbabwe Air Force, Police Support Unit, People's Militia

Military manpower: males 15-49, 1,859,000; 1,142,000 fit for military service

Military budget: for fiscal year ending 30 June 1984, \$377 million; 13.7% of central government budget

Taiwan (China listed in alphabetic order)



Land

32,260 km2 (Taiwan and Pescadores); the size of Maryland and Delaware combined: 55% forest, 24% cultivated, 6% pasture, 5% other (urban, industrial, waste, or water)

Water

Limits of territorial waters (claimed): 3 nm (fishing 12 nm)

Coastline: 1,240 km Taiwan, 327 km Pescadores

People

Population: 19,358,000, excluding the population of Ouemoy and Matsu Islands and foreigners (July 1985), average annual growth rate 1.5%

Nationality: noun-Chinese (sing., pl.); adjective-Chinese

Ethnic divisions: 84% Taiwanese, 14% mainland Chinese, 2% aborigine

Religion: 93% mixture of Buddhist, Confucian, and Taoist; 4.5% Christian; 2.5% other

Language: Mandarin Chinese (official); Taiwanese and Hakka dialects also used

Literacy: about 89.7%

Labor force: 7,266,000 (1983); 19% agriculture, 40% industry and commerce, 30%

services, 7% civil administration; 1.6% unemployment (1983)

Organized labor: about 15% of 1978 labor force (government controlled)

Government

Official name: Taiwan

Type: one-party presidential regime

Capital: Taipei

Political subdivisions: 16 counties, 5 cities, 2 special municipalities (Taipei and Kaohsiung)

Legal system: based on civil law system; constitution adopted 1946, though 1948 amendments set most of the constitution aside; martial law declared in 1949 still in effect; accepts compulsory ICJ jurisdiction, with reservations

National holiday: 10 October

Branches: five independent branches (executive, legislative, judicial, plus traditional Chinese functions of examination and control), dominated by executive branch; President and Vice President elected by National Assembly

Government leaders: CHIANG Ching-kuo, President (since March 1978); YÜ Kuo-hua, Premier (since June 1984)

Suffrage: universal over age 20

Elections: national level—Legislative Yuan every three years; National Assembly and Control Yuan every six years; no general election held since 1948 election on mainland (partial elections for Taiwan province representatives in December 1969, 1972, 1975. 1980, 1983, and 1984); local level-provincial assembly, county and municipal executives every four years; county and municipal assemblies every four years

Political parties and leaders: Kuomintang, or National Party, led by Chairman Chiang Ching-kuo

Voting strength: (1983 Legislative Yuan elections) 62 seats Kuomintang, 19 seats independents; 1981 local elections, with 63% turnout of eligible voters, Kuomintang received 71% of the popular vote, non-Kuomintang 29%

Other political or pressure groups: loose coalition of oppositionist/independent politicians has emerged in the past six years

Member of: expelled from UN General Assembly and Security Council on 25 October 1971 and withdrew on same date from other charter-designated subsidiary organs; expelled from IMF/World Bank group April/May 1980; member of ADB and seeking to join GATT and/or MFA; attempting to retain membership in ICAC, ISO, INTELSAT, INTERPOL, IWC—International Wheat Council, PCA; suspended from IAEA in 1972 but still allows IAEA controls over extensive atomic development

Economy

GNP: \$56.6 billion (1984 est), \$2,985 per capita; real growth, 8.8% (1984)

Agriculture: most arable land intensely farmed—60% cultivated land under irrigation; main crops—rice, sweet potatoes, sugarcane, bananas, pineapples, citrus fruits; food shortages—wheat, corn, soybeans

Fishing: catch 930,582 metric tons (1983)

Major industries: textiles, clothing, chemicals, electronics, food processing, plywood, sugar milling, cement, shipbuilding

Electric power: 13,071,000 kW capacity (1984); 45.5 billion kWh produced (1984), 2,390 kWh per capita

Exports: \$30.4 billion (f.o.b., 1984 est.); 20.5% textiles, 18.8% electrical machinery, 9% general machinery and equipment, 9% telecommunications equipment, 7.4% basic metals and metal products, 5.4% foodstuffs, 2.5% plywood and wood products

Imports: \$21.6 billion (c.i.f., 1984 est.); 25% machinery and equipment, 17.7% crude oil, 11.9% chemical and chemical products, 6.7% basic metals, 6.3% foodstuffs

Major trade partners: exports—49% US, 10% Japan; imports—29% Japan, 23% US, 8.6% Saudi Arabia (1983)

Aid: economic commitments—US authorizations, including Ex-Im (FY46-82), \$4.6 billion; Western (non-US) countries, ODA and OOF (1970-81), \$275 million; military—US (FY46-81), \$4.4 billion authorized

Budget: central government expenditure, \$42.5 billion (FY83)

Monetary conversion rate: NT (New Taiwan) \$39.7=US\$1 (October 1984)

Fiscal year: 1 July-30 June

Communications

Railroads: about 1,075 km common carrier lines and over 3,800 km industrial lines; common carrier lines consist of the 1.067-meter gauge 708 km West Line and the 367 km East Line; a 98.25 km South Link Line connection is under construction; common carrier lines owned by the government and operated by the Railway Administration under Ministry of Communications; industrial lines owned and operated by government enterprises

Highways: network totals 18,800 km (15,800 km are bitumous or concrete surface); 2,500 km are crushed stone or gravel surface; and 500 km are graded earth

Pipelines: 615 km refined products, 97 km natural gas

Ports: 5 major (Kaohsiung, Keelung, Hualien, Suao, and Taichung), 4 minor (Tanshui, Tainan, Tapeng, and Makung)

Airfields: 40 total, 39 usable; 32 with permanent-surface runways; 3 with runways over 3,659 m, 17 with runways 2,440-3,659 m, 8 with runways 1,220-2,439 m

Telecommunications: very good international and domestic service; 3.6 million telephones; about 100 radio broadcast stations with 270 AM and 12 FM transmitters; 12 TV stations and 6 repeaters; 8 million radio receivers and 3.6 million TV receivers; 2

INTELSAT ground stations; tropospheric scatter links to Hong Kong and the Philippines available but inactive; submarine cables to Okinawa (Japan), the Philippines, Guam, Singapore, and Hong Kong

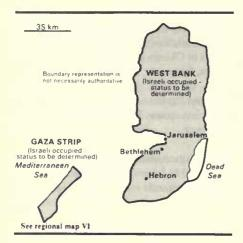
Defense Forces

Branches: Army, Navy (including Marines), Air Force

Military manpower: males 15-49, 5,235,000; 4,115,000 fit for military service; about 212,000 currently reach military age (19) annually

Military budget: announced expenditures for national defense for fiscal year ending 30 June 1985, \$3.8 billion; about 39.4% of central government budget; however, total military expenditures may be closer to \$4.46 billion or about 50% of the central government budget

West Bank and Gaza Strip



NOTE: the war between Israel and the Arab states in June 1967 ended with Israel in control of the West Bank and the Gaza Strip. As stated in the 1978 Camp David Accords and reaffirmed by the President's 1 September 1982 peace initiative, the final status of the West Bank and the Gaza Strip, their relationship with their neighbors, and a peace treaty between Israel and Jordan are to be negotiated among the concerned parties. Camp David further specifies that these negotiations will resolve the respective boundaries. Pending the completion of this process, it is US policy that the final status of the West Bank and the Gaza Strip has yet to be determined. In the view of the United States, the term "West Bank" describes all of the area west of the Jordan River under Jordanian administration before the 1967 Arab-Israeli war. However, with respect to negotiations evisaged in the framework agreement, it is US policy that a distinction must be made between Jerusalem and the rest of the West Bank because of the city's special status and circumstances. Therefore, a negotiated solution for the final status of Jerusalem could be different in character in some respects from that of the rest of the West Bank.

Land

West Bank—5,858.1 km² (includes West Bank, East Jerusalem, Latrun and "Jerusalem No Man's Land," and the northwest

quarter of the Dead Sea; excludes Mt. Scopus); less than one-half the size of North Carolina; Gaza Strip—363.3 km²; larger than Washington, D.C.

Land boundaries: West Bank—480.2 km; Gaza Strip—72.1 km

Water

Coastline: West Bank—none; Gaza Strip—39.7 km

People

Population: total, 1,443,000 (July 1985); average annual growth rate 2.7%; West Bank (including East Jerusalem)—930,000 (July 1984), average annual growth rate 3.3%; Gaza Strip—508,000 (July 1984), average annual growth rate 3.7%

Nationality: West Bank—to be determined; Gaza Strip—to be determined

Ethnic divisions: West Bank—84% Palestinian Arab and other, 12% Jewish, 4% Bedouin; Gaza Strip—99.8% Palestinian Arab and other, 0.2% Jewish

Religion: West Bank—80% Muslim (predominantly Sunni), 12% Jewish, 7% Christian and other; Gaza Strip—99% Muslim (predominantly Sunni), 0.8% Christian, 0.2% Jewish

Language:

West Bank: Arabic; Israeli settlers speak Hebrew; English widely understood

Gaza Strip: Arabic; Israeli settlers speak Hebrew; English widely understood

Literacy: West Bank—statistics unavailable; Gaza Strip—statistics unavailable

Labor force:

West Bank: (excluding Israeli Jewish settlers) 29.6% small industry, commerce, and business; 24.7% construction; 22.6% agriculture; and 23.1% service and other (1983)

Gaza Strip: (excluding Israeli Jewish settlers) 30.7% small industry, commerce and busi-

ness; 26.1% construction; 25.2% service and other; and 18.0% agriculture

Government

The West Bank and the Gaza Strip are currently governed by Israeli military authorities and their civil administrations. It is US policy that the final status of these areas will be determined by negotiations among the concerned parties. These negotiations will determine how this area is to be governed.

Economy

GNP: West Bank—\$999 million (1982); Gaza Strip—\$486 million (1982)

Agriculture: West Bank—olives, citrus, and other fruits, vegetables, beef, and dairy products; Gaza Strip—olives, citrus, and other fruits, vegetables, beef, and dairy products

Major industries: the Israelis have established modern industries in the settlements and industrial centers (3 in West Bank and 1 in Gaza Strip); generally small family businesses that produce cement, textiles, soap, olive wood carvings, and mother-of-pearl souvenirs; Gaza Strip—generally small family businesses that produce cement, textiles, soap, olive wood carvings, and mother-of-pearl souvenirs

Electric power: the Israel Electric Corporation, Ltd., exported 201.3 million kWh during 1982; the 1983 export is estimated at 255 million kWh (exported is understood to mean power provided to occupied territories)

West Bank: bulk of installed capacity contained in two diesel powerplants—
Jerusalem-Shoufat plant (22,000 kW) and
Nablus plant (19,600 kW); total estimated capacity for all West Bank powerplants is
45,000 kW (1984); 90 million kWh produced (1984), 60 kWh per capita

Gaza Strip: no known installed capacity; power probably obtained from Israel

Exports: West Bank—\$206.9 million (1983); Gaza Strip—\$168.5 million (1983)

West Bank and

Gaza Strip (continued)

Imports: West Bank—\$462.4 million (1983); Gaza Strip—\$329.5 million (1983)

Major trade partners: West Bank—Jordan and Israel; Gaza Strip—Egypt and Israel

Budget: within the occupied territories, each municipality has its own budget; the following data represent the sum of the revenues and expenditures of the municipalities in each area for fiscal year beginning 1 April 1983

West Bank: revenues, \$15.2 million; expenditures, \$24.3 million

Gaza Strip: revenues, \$12.0 million; expenditures, \$16.7 million

Monetary conversion rate:

West Bank: units of currency used are Israeli shekel (56.21=US\$1, 1983 average), Jordanian dinar (0.36=US\$1, 1983 average), and US dollar

Gaza Strip: units of currency used are Israeli shekel (56.21=US\$1, 1983 average), Egyptian pound (1.43=US\$1, February 1983 average), and US dollar

Communications

Railroads: West Bank—none; Gaza Strip one abandoned line throughout the entire territory

Highways:

West Bank: small, poorly developed indigenous road network; Israelis have improved major axial highways Gaza Strip: small, poorly developed indigenous road network; Israelis have improved major axial highways

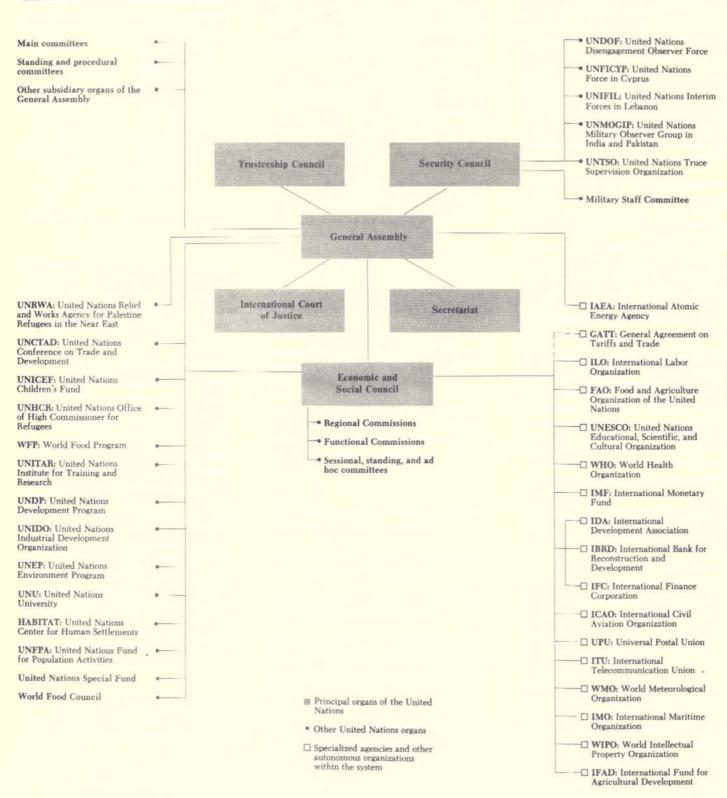
Pipelines: West Bank—none; Gaza Strip—none

Ports: West Bank—none; Gaza Strip—facilities for small boats at Gaza

Civil air: West Bank—statistics unavailable; Gaza Strip—statistics unavailable

Telecommunications: West Bank—no local radio or TV stations; Gaza Strip—no local radio or TV stations

Appendix A The United Nations System



Appendix B

Selected UN Organizations

Principal Organs	GA	General Assembly
	SC	Security Council
	ECOSOC	Economic and Social Council
	TC	Trusteeship Council
	ICJ	International Court of Justice
	A (A - A)	Secretariat
Other organs	UNCTAD	UN Conference on Trade and Development
	TDB	Trade and Development Board
	UNDP	UN Development Program
	UNICEF	UN Children's Fund
	UNIDO	UN Industrial Development Organization
Regional Economic	ECA	Economic Commission for Africa
Commissions	ECE	Economic Commission for Europe
	ECLA	Economic Commission for Latin America
	ECWA	Economic Commission for Western Asia
	ESCAP	Economic and Social Commission for Asia and the Pacific
Specialized	FAO	Food and Agriculture Organization
Agencies and Other autonomous	IBRD	International Bank for Reconstruction and Development (World Bank)
Organizations	ICAO	International Civil Aviation Organization
Within the	IDA	International Development Association (IBRD Affiliate)
System	IFAD	International Fund for Agricultural Development
	IFC	International Finance Corporation (IBRD Affiliate)
	ILO	International Labor Organization
	IMF	International Monetary Fund
	IMO	International Maritime Organization
	ITU	International Telecommunication Union
	UNESCO	UN Educational, Scientific, and Cultural Organization
	UPU	Universal Postal Union
	WFC	World Food Council
	WHO	World Health Organization
	WIPO	World Intellectual Property Organization
	WMO	World Meteorological Organization
	GATT	General Agreement on Tariffs and Trade
	IAEA	International Atomic Energy Agency

Appendix C

Selected International Organizations

A	AAPSO	Afro-Asian People's Solidarity Organization
	ADB	Asian Development Bank
	AfDB	African Development Bank
	AIOEC	Association of Iron Ore Exporting Countries
	ANRPC	Association of Natural Rubber Producing Countries
	ANZUS	ANZUS Council; treaty signed by Australia, New Zealand, and the United States
	APC	African Peanut (Groundnut) Council
	41414	Arab League (League of Arab States)
	ASEAN	Association of Southeast Asian Nations
	ASPAC	Asian and Pacific Council
	ASSIMER	International Mercury Producers Association
В	BENELUX	Belgium, Netherlands, Luxembourg Economic Union
	BLEU	Belgium-Luxembourg Economic Union
	CACM	Central American Common Market
	CARICOM	Caribbean Common Market
	CARIFTA	Caribbean Free Trade Association
	CCC	Customs Cooperation Council
	CDB	Caribbean Development Bank
	CEAO	West African Economic Community
	CEMA	Council for Mutual Economic Assistance
	CENTO	Central Treaty Organization
	CIPEC	Intergovernmental Council of Copper Exporting Countries
	CH EC	Colombo Plan
	* * * *	Council of Europe
)	DAC	Development Assistance Committee (OECD)
	EAMA	African States associated with the EEC
	EC	European Communities
	ECOWAS	Economic Community of West African States
	EFTA	European Free Trade Association
	EIB	European Investment Bank
	ELDO	European Space Vehicle Launcher Development Organization
	EMS	European Monetary System
	ENTENTE	Political-Economic Association of Ivory Coast, Dahomey, Niger,
		Upper Volta, and Togo
	ESRO	European Space Research Organization
3	G-77	Group of 77
	GCC	Gulf Cooperation Council
	IADB	Inter-American Defense Board
	IATP	International Association of Tungsten Producers
	IBA	International Bauxite Association
	IBEC	International Bank for Economic Cooperation
	ICAC	International Cotton Advisory Committee
	ICCAT	International Commission for the Conservation of Atlantic Tunas
	ICCO	International Cocoa Organization
	ICEM	Intergovernmental Committee for European Migration
	ICES	International Cooperation in Ocean Exploration
	ICO	International Coffee Organization
	IDB	Inter-American Development Bank
	IDB	Islamic Development Bank
	IEA	International Energy Agency (associated with OECD)

I	IHO	International Hydrographic Organization
	474.40	International Lead and Zinc Study Group
	IIB	International Investment Bank
	INRO	International Natural Rubber Organization
	INTELSAT	International Telecommunications Satellite Organization
	IOOC	International Olive Oil Council
	IPU	Inter-Parliamentary Union
	IRC	International Rice Council
	ISO	International Sugar Organization
	ITC	International Tin Council
	IWC	International Whaling Commission
	IWC	International Wheat Council
L	LAIA	Latin American Integration Association
N	NAM	Nonaligned Movement
	NATO	North Atlantic Treaty Organization
0	OAPEC	Organization of Arab Petroleum Exporting Countries
	OAS	Organization of American States
	OAU	Organization of African Unity
	OCAM	Afro-Malagasy and Mauritian Common Organization
	ODECA	Organization of Central American States
	OECD	Organization for Economic Cooperation and Development
	OIC	Organization of the Islamic Conference
	OPEC	Organization of Petroleum Exporting Countries
P	РАНО	Pan American Health Organization
S	SADCC	Southern African Development Coordination Committee
	SELA	Latin American Economic System
	SPC	South Pacific Commission
U	UDEAC	Economic and Customs Union of Central Africa
	UEAC	Union of Central African States
	UPEB	Union of Banana Exporting Countries
w	WEU	Western European Union
	WFTU	World Federation of Trade Unions
	WPC	World Peace Council
	WSG	International Wool Study Group
	WTO	World Tourism Organization

Appendix D

Country Membership in Selected Organizations

Country	Inter	national	Organiz	ations													
	ADB	ARAB LEAGUE	ASEAN	CACM	CARICOM	CEMA	EC	G-77	GCC	IDBa	IDBp	INTELSAT	LAIA	NAM	NATO	OAPEC	O
Afghanistan					SECTION STATE												- 3
Albania					B Land	• d	3						100				-
Algeria					F		(11)						8				
Andorrac						4					1		A				
Angola			75						3.11		-		1				
Antigua and Barbuda	5			-	•	No.					-						10
Argentina	-										1000						
Australia			7								1			100	-	1	-
Austria					-				-				KILL	-1			-
Bahamas			1			-	100				1		-		1	-	- 8
Bahrain			-	-						-							-
		-	-					-							100	•	- 6
Bangladesh	•				1000			•				i ·		-			-
Barbados								•	-		-			•	7	-	
Belgium		1	2	-						· ·	77.75	•			•		-
Belize	4	4	-		•			•					100	•	(
Benin								•	1		1			•	3/2		4
Bhutan	•						11-12		200				1000	•	121		1
Bolivia	3							•		•	100	•	•				2
Botswana	13							•					3	•			3
Brazil		Ť.						•	-		1						
Brunei	1115	1					3-8		1								
Bulgaria			A TOP		2433	•					100						-
Burkina Faso					1901-1901			•	· 4								9
Burma			7 5						1				M-E		N. 1		
Burundi			KARL					•	194 3				0.50		MAG		
Cambodia							100		3 11			0	N. L		1 2000		ı
Cameroon	1 17								1				0	•	3		N
Canada					25-37-10				122		1		17				Car.
Cape Verde	-										9				1		-
Central African Republic		-		V	Election in				2 100		10000		-			1	8
Chad								•					21				-
Chile	8																
China, People's		1									90000						
Republic of			No.		1000		-		8-6-4				1988	8	1000		
Colombia	Care de				10000		FILE	•	1						-		i
Comoros			-				1			3		200	100		15000		N
Congo									Real Property								
Cook Islands ^c		1			-		No.	-	-			-	*	4	-		100
Costa Rica						-	-		4		1		10000				1
Cuba				-		•						•				-	
	- 4						-	•			-	•			-	-	
Cyprus		·					2	•				•					-
Czechoslovakia	-					•			-				1		1 1000	1	
Denmark	•		1							•		•	-		•		1
Djibouti		•						•			•		4				A
Dominica	31 18		4					•		-	2 11						-
Dominican Republic								•		•	1	•	VI				٧.
Ceuador							7	•	1	•		•	•	•	1		
gypt	y- 1/2	• c	7	-	4-1-1		2	٠				•	2	•	B. F. P.	• c	-
l Salvador								•	4 14	٠	1	•			2-11		
Quatorial Guinea			6 6				1	•			W. J.		No.		9 3 3 4		
Ethiopia	1		CITY OF		The same		100		1		The D	•	100				

^a Inter-American Development Bank

^b Islamic Development Bank

c Not a member of UN

_	_					Linit	ed Natio	ns Org	anizatio	ns	_	_										
OAU	OECD	OIC	OPEC	SELA	WFTU		GATT	_			ICI	IDA	IFAD	IFC	ILO	IMF	IMO	ITU	UNESCO	UPU	WHO	WMO
											,			٠								
	-	• c						•					•						•	1.	•	1.
					-	-		•	-							-			•	•	•	
•	100		1.1					•											•	1.	•	
		-	-					7										-	•			
•	-	-			-		•		-	•	·	-	•	-	÷	-		•	•	•	•	1.0
	-		-																•	1		
		-																				
-					-															1		
			-									3		7								
1177	1				1000			1000				-		7		1.						
	-3-3		1				•															7.1
	57		1		300		•	1	•			551			•							
	1					•	•	•	•		•								•			
	ET.					2	•		•	1	•				٠	1			•	12/1		11-12
•	18-14		1		10		•		•		•	•	•		•		٠	•	•	•	٠	
			1		1				•	No.	•	•			4				•		•	
fle.	300		1243	•	1	•			•	•	٠		•					•	•	•	•	70
•	3 3				133			7.8			•		1.					•	•	•		11.
	- Daniel		-	•		•	•	•	•	•	•		•				•		•	•		
		•	3			7								100				3				7115
			2	-	-	G				1	0.							1	•	•	•	
•	-	•	-	-	2.	•	•		•	•	•	•	•	-	•				•		•	7.
	-		2	-				•	÷					•			•		•	•	•	
•	-		3				-						·			•		•	•	•		
•	1			-	-						•			•					•			-
															•		•					
•	7				233									-						-		
•					-									-								
•			1000							•			•									
			-		3 2		•		•				•					1	•			
1911	3113		19 13		1	300		15.00				1		1		1		4		1		The Real Property lies
			413		1		1	•	•		•	•	•		•	•	•	•	•	•	٠	
			-	•			•		•		•		1.	-		•	•	•	•		•	•
•	Toward	•			-		-	2	•		•	•	•	0	•	•	-	•	•	•	•	•
•			37 116		3.	• -	•			•	•	•	•			•	•	•	•		•	-
-	-	1	-	-	-		-					•	•									7 3
-10			-	÷			•									1	÷	•	1			•
					100			1.									÷		•			-
-			-		1					V.						1	÷				·	
100					7	1		•											•			
•	-		-														•				•	1.
	-				300	1.				3								-				
			71111				•			9.	•									• 10	•	
	100					100		1.		1.					•						•	
•	200	•					•	•	•	1	•		•		•		•	10	٠			
	-			•	1.					11-11	•	. 1	•			-	•	1	•		•	•
•						1	•	1		11.	•	•	•		•	•	•		·		•	
•	GIE		TE IN		1.11					1	•		•		•		•	•	•		•	•

d Ceased to participate in 1961

e Suspended

Country	Inter	national	Organiz	ations													
	ADB	ARAB LEAGUE	ASEAN	CACM	CARICOM	CEMA	EC	G-77	GCC	IDBa	IDBp	INTELSAT	LAIA	NAM	NATO	OAPEC	OAS
Fiji	300		3/19/		Magazin.		100		1960		737		100				
Finland				8	EFIRE.		100				4 = 1		-		2503		10
France			100		- 9 9				700				330	200	100		
French Guianac	933		1000		ALCO .		- 150		100				200		BLO.		(20)
Gabon	100		5300		WE'VE		118		1656				2000		230		1000
Gambia, The	1000		1300		PURE	8	33		050		*		TAD IT				1000
German Democratic Republic			138				28								1		
Germany, Federal Republic of					336				100			•	9-418				
Ghana	15794		-				353		100		000	•	MOS		SHI		(83)
Greece	1		VISH						45				1000		F		
Grenada			100				133		1000						100		
Guadeloupec	30		1000	1	0.000		233		1000				1				
Guatemala	3000				10 th 10 th		100		100		A TURE				Derion		
Guinea	0.63		68.63	N.	2000		Parl I		1865				1996		56 1		100
Guinea-Bissau	230		1050		1000		100		482		1		1000		100	5	100
Guyana	1000		1000				200		986		110		100		27/19		100
Haiti	1500		1000	1	2000		100						1000		1000		200
Honduras	100		-				100				1000		1000		Territor.	i i	
Hong Kong ^c			- F		250000		100		100		8 .		73		100		100
Hungary	5000						100		10000		150		-		3 800		2750
Iceland	2000		1	-		-	100		1000		1		100		100		1000
India			-				200				-		1		1000		100
			5	-			1		-						-		102129
Indonesia	1000	-				-	-		1000	-	-	-	1000		-		1000
Iran	1000		1	-		-	-	÷	100	-			-	-			100
Iraq	1000	•		-		-	100	H-	100	-	-	_	1000		2000		1000
Ireland	-		51			-		-	Ol h		1	•	19.000				2000
Israel			1000			-	100	-	-		15	•	C 2010				1000
Italy			100		788 A 100			_	9160		CAR		1000		-34		
Ivory Coast	100		-			_	5-3		1		1000		1000		1005		1000
Jamaica	2500		1000		100		100		1000		1000		20000				1100
Japan			74 300		Time CB		500				E Service	•			100-0		1000
Jordan		•			9 9 3 3 3		900		DOV.			•	1000		100		100
Kenya	1000		MIN'S		Berth St		We		200		14 7	•	100		1000		1000
Kiribatic	1						178		45.00		1770		100	100	1000		1933
Korea, North ^c	No.		5.74		No. 18		33		100		33		2000		13/2		200
Korea, South ^c	100		100		There		966				1000		1777		1		000
Kuwait	1000		101110				100		[F . H.]				No.		1500		
Laos			DO DO		TO STORY				7 7		500		100		600		1
Lebanon	183	•	7000		St 11.55				0.45		16		THE ST		17.14		200
Lesotho	EUR		1500017		100000		100		300		1925		100		597.05		100
Liberia	200		STEELS.		USO IS		EVA		200		100		10.		100		100
Libya	1000		2000		10000		100		100				1000		1000		1500
Liechtensteinc	10000		10000		100000		1000		-55		100		600		10000		100
Luxembourg	-		-						1000		100		-				1
Madagascar	1000		1		District Co.		100				BV.		To Take		10000		
Malawi	1000	-	1				THE REAL PROPERTY.		1000		10						
Malaysia					1		7	÷			0.0		1000		-		10000
Maldives			III A		The second		1000	i i	Total Control		100		1000				
	1000										_			_	-		-
Mali	100						1	•	-				ALC: NO	•	1000		

						Unite	d Natio	ns Org	anizatio	ns												
OAU	OECD	OIC	OPEC	SELA	WFTU		GATT				ICJ	IDA	IFAD	IFC	ILO	IMF	IMO	ITU	UNESCO	UPU	WHO	wmo
									•	•		1		-		-						0.40
	700		Gran.		-			1.		•					H	-			•			1.46
			1		1			1.				9 30										
			S.			12		3		1		N.								1		9 10
•			10		100																	
•			2		• 16			9	•		•	10								No.		10
			100		500	3.00			1	1				100	1	1						1
	-				-	4				- Caperana	•	-			•	200	•		•			
	7.				200	7		1.		7.00		15.3		-				745				
•			The same		1			•													•	
	•		3		- Complete				•													1.
			1000		100		•		•			•						-	•			7 1
	-		7.12			4 3		3-1						No.	Į.	100		9.10		-		3 3 1
			MEET	•	•				٠	•	•		•		•				•	11.		10
•	The same	•			100		٠		•	•	•		1.	1000	•	•	•		•	(·	•	
•		٠	1		•	•	•		•	•			•		•		•		•		•	
				•	-		•		•		1.				•				•	1	٠	•
	-			•		•	1.	•	•	•		•			•		•		•		•	•
	-	-		•	•	•				•	•	•			•	•	•	1	•	7	•	
	9					1		7		7				2		E COL	•			7		•
			- N			7. • **	•	•	•	•					•		•		•	-	•	
	•				1	•	•	•	•	•	•	•			•	•	•		•	•	•	
	4						•				•	1	•	•	•		•	•	-	•	•	•
	-	-	-	-			•	•				•	÷		•		•			•	-	
															•	7.0						
					111111										•							
					100										•							
			-			1. 1				N						3.						3.0
•			0-5		1		•	•			•		•				•	•				1
				•			•		•		•	1 1	•	-	•	10.13	•		•			
	•				1		•		•		•						•		•		•	
		•				•			٠		•		•				•		•	•	•	
•			The Palls				•	•		1		•	•		٠		•		•	•	•	•
						1 1	•	7 3 =		•		211						-	1			1
			BEE		1.	100		•				- 3		12	-		-		•		•	•
	4						•	•	•			•	•	•		•	•		•	•	•	•
	4	•	•		1.		•	•	•	•	•	•	•		•	•	•		•		•	•
					•				•	•		•	•		•	•		•	•			2 • 0
	-	•		-	•	•			•	•		•			•		•		•	•	•	•
•	-		1		2	1	-				·	-	·		+	•	-	•	•	•		
•	1												·									
						4												1	-			5
-	•		-		3		•	•	•												•	
•							•			1.												
•	3775				3 3		•		•				•		•	•						
100			No.	-			•		•		•	. 8			•		•		•		•	
	4		P ALL		1776	1.0	•		•		•	. 1		1			•		•	•	•	•
•	-	•	Real !		No. of	1.	•	•			•	. 7	•	V.	٠			1.	•		•	

Country	Inter	national	Organiz	ations													
	ADB	ARAB LEAGUE	ASEAN	CACM	CARICOM	CEMA	EC	G-77	GCC	IDBa	IDBb	INTELSAT	LAIA	NAM	NATO	OAPEC	OAS
Malta			18 10		17,493		100		200		1150		1000		-		100
Martiniquec	189						100		955		1600				2000		100
Mauritania	225		100		A 100 C		131		100				Cont		1000		193
Mauritius					The same		(5)		100		50.0		100		0.00		200
Mexico	100		CILLUI				500		Con.		100				100		
Monacoc	1000		Caro		F 5 100				12.50		100		100	100	150		100
Mongolia	17.00		9 3		BERK		100		88		1		1400		1000		100
Morocco	1500		Marie Co		E91100		150		100		(4)		1000		583		
Mozambique	15000		Jan Ville		1000		100		E 1		200		3375		10000		100
Namibiac	1200		200		THE REAL PROPERTY.		100		2.00		100		1500		200		100
Nauruc	3100		8357				100		100		100		2500		200		100
Nepal			1000				100		2000		-		1530		1000		100
Netherlands			1000		-		1		100		1000		-	-			-
Netherlands Antillesc	HEAD		1000				100		5.00		100		1				100
New Caledoniac	1000		15000	_			-		750		100		1000		100		100
New Zealand		_			Section 1		-		200		150		1000				100
Nicaragua Nicaragua	1000		200			-	100		-		100		1		1000		
The second secon	-	-	-	-	1	-	-	-	200		100		0.000		-		-
Niger	200	-	-		-	-	100		2000	-	100		20/35		1000		100
Nigeria	100		-				100		11000		200	•			2000		190
Norway	100	1000	2000				1000		10000	-	1000		100000				100
Oman	900	•			EMMIN		980		*	9	*		1202		1000		100
Pakistan	28		2000		- 100 Page 199		100		0.00	-	150	•	1000		13.00		100
Panama	100		1276		10000				200		1000	•	100		1000		
Papua New Guinea					200		1000		1000						1000		
Paraguay	530		1913				525		Sile.		1000		200		100	100	
Peru	108		873		4 753		100		(500)		2500				1000		
Philippines	5.						19.00		155				500		1556	-	100
Poland	1000		1		0.00		100		153				FEE		1000		100
Portugal	1				THE PARTY.		100				200		100				
Qatar	3300				TO SE		100						TO S		100		12
Reunionc	33		37-23				1000		1313		1		3.0		100		536
Romania	1995		1835		THE STATE OF		100		500		A STATE OF		100		FREE		103
Rwanda	100		1160		(E.S.)		000		115		1031		No.		300		365
St. Christopher and Nevis	100		100				999		55/6		150		00000		2000		
St. Lucia	100		RT-LI		10000		100		200				Paris .			-	
St. Vincent and the Grenadines	370		200				30		300						100		
San Marino ^c	1000				The same		100		U.S.		500		1000		The same of		100
Sao Tome and Principe	100				THE REAL PROPERTY.		500		100		180		1000		No.		600
Saudi Arabia	Breit.		1886		100 CO		1000						1000		100		100
Senegal	9,99		1000		1300		100		800				200		-	8 7 7 7	19.00
Seychelles	1000		FIRST		VETVI		1		100		100		1909				1
Sierra Leone					THE REAL PROPERTY.		100		1001				100		77.5		1
Singapore					The Part of the		1		1000		100		-			100	100
Solomon Islands	1	,	1000		10000		100		200		1000		THE REAL PROPERTY.		1000		100
Somalia	VIDE		Harry Co.		0.000		100		1970				1000		1000	100	19.11
South Africa	NO	Table 1	1		200		32		1000		100		1000				170
Spain	1		1		The last		1		1		200		1000				000
Sri Lanka			100				-				-		-		100		-
Sudan			1		The same			i i						-			-
Management of the Control of the Con	1	•					-	_	-			-	-		-		
Suriname	No.						1150		1		1		The same				100

						Unite	d Natio	ons Org	anizatio	ns												
DAU	OECD	OIC	OPEC	SELA	WFTU	FAO	GATT	IAEA	IBRD	ICAO	ЮJ	IDA	IFAD	• IFC	ILO	IMF	IMO	ITU	UNESCO	UPU	WHO	WM
						100				160						100				100		
					1.					5		-				8		7		5. 10		
•																Ya						
•	1115				-		٠									1			•			
				•		10			0.				•		•						•	
					100	- 500						4										
		-	- Committee		110	10			5	1		-							•		•	
•				4					•				•	•	•				•			
•	-	_	-		3413		•	1					•		•		•		•		•	
			-		0.10	-				-	-	-			•	2		1		1177	•	-
	-		· Comment	-	-		-	-												•		700
			-			•	•	1.				•	•	•	•	•	•	•		•		
		-	-		-										-	2011			1	•	•	
	3		-		8.0	-				100		1		1		-		1				
	•		1		1 ()	3.13																
	1		-								•		•							1		
		•					•						•	11.1			9				•	
•					V DEEP				-				•								•	
							•		•				•						0		•	
		٠							•	•	•					•			•			
			100		10-10		•		•	•			•	10		•			•	•	•	1
				•				100	•		•		•						•		•	
	-			-	13 19		•		•	•	•		•		•				•	•		•
	-			•				•					•	•	•	•		•	•	•	•	
				•		•	•	1	•		•	•			•	•	•	•	•		•	
					•	•			•		<u>:</u>		•	•		•			•	•	•	•
			3		- S S S S S S S S	-	1.								•							
	-		7. 1			F. 18								1000					-			
				-	1	-		1														
			9-53									1							•			
				1			•				•											
			7 1					-		1	•	A R						1				300
			2				•	3-	•				•					1				
	19-18		18		Barr.					BANG						LIFE						1
	4		-	1		• 3	•			100		3		1		•	•			•		4.
			4	-	•		•	6			•							•	•		•	-
•	-		-		2 1	100	-				·						•	•	•			
	3	•	2 1										•									
	3				220										•							
	-	•					•															
	- Same		777				•	•				311		•	•				•			
	BAN		1		Tank!		•			No.	•		•									18
•		•	3 7			•			٠	•	•		•		٠	•	•	•	•		•	
							•		•			•									•	
	•		D. M			•	•		٠		•	•	•		٠				•		•	
					•		•		•		•		•		•				•	11-	•	
٠	-	•			•	•			•		•		•		•	•	•		•		•	
			200	•	-	•	•	A Comment	•			3		200					•		•	

Country	Inter	rnational	Organiz	zations		-											
	ADB	ARAB LEAGUE	ASEAN	CACM	CARICOM	CEMA	EC	G-77	GCC	IDBa	IDBp	INTELSAT	LAIA	NAM	NATO	OAPEC	OAS
Swaziland	160		and the		1000				500		133				1		1
Sweden					The same		100		200		VIII.		100		1000		100
Switzerlandc	10		100	9			300		1951			• :	100		1000	10	
Syria	198		F5170		= 30.T		100		100				100		1000		
Tanzania	550		1816				100		100		103		333		100	N.	100
Thailand	10		1000				181		100		100		1072		12300	B .	
Togo	600		200		1000		130		100		150		1000		100		
Tongac			2000	0	CHICA		100		230		250		1000		1000		100
Trinidad and Tobago			10000				100				3500	•			000		
Tunisia	-		1500	10	Was In		100		1				1000		10000		
Turkey	860		1888	10	138 62		100		1000				Con	10		0	
Tuvalu c	936		3.33		ASSESSED FOR		25		1000		160		100	1	10000	1	
Uganda	921		18 38		40.53		250		2000				18:00		DOM:	N .	
Union of Soviet Socialist Republics	100		100		NO STATE						100				183		
United Arab Emirates		• (To be				100						100		1000		100
United Kingdom			100		1370 =		100		1000		100		000				100
United States			To Ch		Sec. Sec.		100		100		100		1000	0		10	
Uruguay	1000		1500				00		150						136		
Vanuatu			114 19		7657. 5		100		8.0		1		100		1000	1	
Vatican City ^c	200				1000		100		100		230		53415		1000		
Venezuela	100		15 mu						188		Sinc.				5.00		
Vietnam			WES						350				1000		1000		
Western Samoa			1000				888		530		1000		100		THE REAL PROPERTY.		
Yemen Arab Republic	100		200		158111		194		30				111111		5000		
Yemen, People's Demo- cratic Republic of	E.S.						61				1		1350			1	
Yugoslavia	1000		130100				1000		52		1500		15 13		Berli		
Zaire	500		1		ELWIN		100		100						The state of	1	
Zambia	200						100		His		1000						
Zimbabwe	100		1000		The same				100		1000		160,136		1000		
Taiwan c	1		100 To 100		The state of		160		1		20		U.U		1000		100



						Unit	ed Natio	ons Org	anizatio	ns												
DAU	OECD	OIC	OPEC	SELA	WFTU	FAO	GATT	IAEA	IBRD	ICAO	ICJ	IDA	IFAD	IFC	ILO	IMF	IMO	ITU	UNESCO	UPU	WHO	WM
	300		1000	iii.	100			10515				10										100
			WE C		27100	-		100				80										
	1	8	3 3		2500			7.				100		336		89,31						
	120		1999																			13.
•	E 348		1000		100																	10
	1000		-00		BEET ST			100	•					100		(J.						
•	100		23		1000			1199						1								
			239		83	1		100				235				500		100				-
	TO THE		1000					1000						1								
•	1770		1		4200			100						(4)								
					000	100			•		٠	0.				100		17.	•			10
	100		N P		7000	100		6.6		80		UCS		216		300		3				100
•	500		100		1930	*	•												•			. 3
	10 3		0.00		1	365	8	17/2		150	780	1	8	553		0881	100	200		100	-	- 10
_	10000	- 2	17/16/1	-	(*)	200				*				1123		TIES !			•	100		-
_			7. 1	-	200										H	100		4.0	•		*	- 100
_	100	-	1000	-	10000	1000		1000	- 11	100	÷					100			•			100
-	100	-			10000				-	1000	÷	200	•		H		-					
_	10000		100	-	1000			100		100		200					-			•		-
-	1000	-		-	1000	2000	-	5.0			-	2000	-	1000		-		198		14		10
-		-				100	50	100												179		10
-	No. of Concession, Name of Street, or other party of the Concession, Name of Street, or other pa					000						2000				100	-					-
_	100000				100			250		1000					-		-	200	17	100		- 10
-			-					100														100
-	6000		1	1	7.00	-		1000		1000	-	1000		100		-		100		100	-	100
	ELL		100					35						Sec								100
	400		1000		19.00													1				-
	10000		1310		5.00													- 24	•			177
	1985		De To		200												75					2
	TO US		S. SEC.					380								1500				10		17
	1200		To large		100	E III		25.00	6	1000	8	100		1000	2	1000	10	100		1000		100

Appendix E

Conversion Factors



To Convert From	То	Multiply By	To Convert From	То	Multiply By
Acres	Hectares	0.4046856	Meters, cubic	Tons, register	0.353147
Acres	Kilometers, square	0.004046856	Miles, nautical	Kilometers	1.852
Acres	Meters, square	4046.856	Miles, statute	Centimeters	160934.4
Centimeters	Meters	0.01	Miles, statute	Meters	1609.344
Centimeters, square	Meters, square	0.0001	Miles, statute	Kilometers	1.609344
Degrees, Fahrenheit	Degrees, Celsius	subtract 32 and	Miles, square	Hectares	258.9998
		multiply by 5/9	Miles, square	Kilometers, square	2.589998
Feet	Centimeters	30.48	Ounces, avoirdupois	Grams	28.349523
Feet	Meters	0.3048	Ounces, avoirdupois	Kilograms	0.028349523
Feet	Kilometers	0.0003048	Ounces, troy	Pounds, troy	0.083333
Feet, cubic	Liters	28.316847	Ounces, troy	Grams	31.10348
Feet, cubic	Meters, cubic	0.028316847	Pints, liquid	Milliliters	473.176473
Feet, square	Centimeters, square	929.0304	Pints, liquid	Liters	0.473176473
Feet, square	Meters, square	0.09290304	Pounds, avoirdupois	Grams	453.59237
Gallons, US liquid	Liters	3.785412	Pounds, avoirdupois	Kilograms	0.45359237
Gallons, US liquid	Meters, cubic	0.003785412	Pounds, avoirdupois	Quintals	0.00453592
Grams	Ounces, troy	0.032151	Pounds, avoirdupois	Tons, metric	0.000453592
Grams	Pounds, troy	0.002679	Pounds, troy	Ounces, troy	12
Hectares	Kilometers, square	0.01	Pounds, troy	Grams	373.241722
Hectares	Meters, square	10,000	Quarts, dry	Liters	1.101221
Inches	Centimeters	2.54	Quarts, dry	Dekaliters	0.1101221
Inches	Meters	0.0254	Quarts, liquid	Milliliters	946.352946
Inches, cubic	Milliliters	16.387064	Quarts, liquid	Liters	0.946352946
Inches, cubic	Liters	0.016387064	Quintals	Tons, metric	0.1
Inches, cubic	Meters, cubic	0.000016387064	Tons, long	Kilograms	1016.047
Inches, square	Centimeters, square	6.4516	Tons, long	Tons, metric	1.016047
Inches, square	Meters, square	0.00064516	Tons, metric	Quintals	10
Kilograms	Ounces, troy	32.15075	Ton-miles, long	Ton-kilometers, metric	1.635169
Kilograms	Pounds, troy	2.679229	Ton-miles, short	Ton-kilometers, metric	1.459972
Kilograms	Tons, metric	0.001	Tons, register	Meters, cubic	2.831685
Kilometers, square	Hectares	100	Tons, short	Kilograms	907.185
Liters	Milliliters	1000	Tons, short	Tons, metric	0.907185
Liters	Meters, cubic	0.001	Yards	Centimeters	91.44
Meters	Millimeters	1000	Yards	Meters	0.9144
Meters	Centimeters	100	Yards, cubic	Liters	764.5549
Meters	Kilometers	0.001	Yards, cubic	Meters, cubic	0.7645549
Meters, cubic	Liters	1000	Yards, square	Meters, square	0.836127

The World (Guide to Regional Maps)



