Chapter 1:

Introduction

In

Ecological and Biological Diversity of National Forests in Region 3

Bruce Vander Lee, Ruth Smith, and Joanna Bate The Nature Conservancy



SAVING THE LAST GREAT PLACES ON EARTH

EXECUTIVE SUMMARY

We summarized existing regional-scale biological and ecological assessment information from Arizona and New Mexico for use in the development of Forest Plans for the eleven National Forests in USDA Forest Service Region 3 (Region 3). Under the current Planning Rule, Forest Plans are to be strategic documents focusing on ecological, economic, and social sustainability. In addition, Region 3 has identified restoration of the functionality of fire-adapted systems as a central priority to address forest health issues. Assessments were selected for inclusion in this report based on (1) relevance to Forest Planning needs with emphasis on the need to address ecosystem diversity and ecological sustainability, (2) suitability to address restoration of Region 3's major vegetation systems, and (3) suitability to address ecological conditions at regional scales.

We identified five assessments that addressed the distribution and current condition of ecological and biological diversity within Region 3. We summarized each of these assessments to highlight important ecological resources that exist on National Forests in Arizona and New Mexico:

- Extent and distribution of potential natural vegetation types in Arizona and New Mexico
- Distribution and condition of low-elevation grasslands in Arizona
- Distribution of stream reaches with native fish occurrences in Arizona
- Species richness and conservation status attributes for all species on National Forests in Arizona and New Mexico
- Identification of priority areas for biodiversity conservation from Ecoregional Assessments from Arizona and New Mexico

Analyses of available assessments were completed across all management jurisdictions for Arizona and New Mexico, providing a regional context to illustrate the biological and ecological importance of National Forests in Region 3. For example, we identified several ecologically important potential natural vegetation types that occur predominately on Region 3 National Forests – ponderosa pine forest, Madrean encinal woodland, interior chaparral, and mixed conifer forest (Chapter 3). Understanding the regional context of the biological and ecological resources managed by Region 3 – both the distribution and condition of those resources – is a necessary pre-requisite to the identification of management strategies that would enable Region 3 to attain ecosystem diversity and ecological sustainability goals. Moreover, multiple land managers share management responsibility for some of the same resources across Arizona and New Mexico; regional data and syntheses provide a starting point for identifying areas where collaborative restoration would be feasible and an effective means of addressing land health issues that span jurisdictional boundaries.

Syntheses of several other assessments illustrate the importance of National Forests within Arizona. For example, based on an assessment of native fish habitat, headwater streams in Region 3 National Forests contain more native fish habitat with higher levels of species richness than streams managed by any other landowner. Our analysis also identified stream reaches on each National Forest that might appropriately be managed to

maintain native fishes based on contemporary occurrences. Based on the Arizona Grasslands Assessment, we summarized the distribution and condition of low-elevation grasslands (5,000 ft. and below) on National Forests in Arizona. As a statewide assessment, it provides valuable context for identifying appropriate grassland management strategies, as some of the best native-dominated grasslands remaining in Arizona overlap National Forests. The assessment also identifies areas where grassland restoration is most feasible. The Forest Plan revision process provides an important opportunity to develop strategies that will maintain grasslands in good condition or enhance those in need of restoration to maximize Region 3's ability to meet sustainability goals for this important regional ecosystem type.

As with vegetation systems, it is important to address species sustainability at appropriate scales. We aggregated existing information on species occurrences on each Region 3 National Forest to develop a regional database with consistent attributes that are useful in addressing species diversity and conservation needs within Forest Plans. The database can be used to quickly identify potential species of management concern for each Forest. Importantly, the database can also be used to distinguish species that might appropriately be considered at multi-forest scales for planning, management, and monitoring activities.

Ecoregional conservation assessments provide an important starting point for evaluating overall ecosystem diversity and ecological sustainability. These large-landscape assessments synthesize numerous datasets and identify a network of areas that are vital to the sustainability of biodiversity in the region. Our analysis of ecoregional assessment information demonstrated significant overlap between the network and National Forest lands in Arizona and New Mexico, demonstrating the important role Region 3 Forests play in maintaining the region's biological diversity. The assessments also point to priority geographies on National Forest lands where the role of natural disturbance processes in maintaining ecosystem diversity, and the compatibility of land management activities and land-use allocations, should be evaluated to maximize options for attaining ecological sustainability goals.

The assessments analyzed in this report provide basic information on the status and distribution of ecosystems and species that occur throughout Region 3 Forests. The data provide a starting point for understanding the range of biological and ecological elements that would need to be addressed during the Forest Plan revision process. Regional-scale assessment information provides a context for understanding the role USFS plays in managing regional-scale resources and how proposed management strategies will affect the balance of those resources both on USFS lands and the region as a whole.

Acknowledgments

We would like to thank the following people for their assistance in reviewing and/or developing the Ecological and Biological Diversity Reports:

- Wayne Robbie, Bryce Rickell, Amy Unthank, Ron Maes, Charlie McDonald, Rueban Weisz, Ernie Taylor, and several anonymous reviewers from the U.S. Forest Service Region 3 Office
- Jennifer Ruyle, Tom Skinner, Larry Jones, Gary Helbing, Glenn Frederick, Anne Casey from the Coronado National Forest
- Susan Bruin, Beverly DeGruyter, Dan Garcia de la Cadena, Bryan Hajny, Chuck Milner, David Heft, Alan Warren, Rick Newmon, and Hart Schwartz from the Cibola National Forest and Grasslands
- Bruce Higgins and Bill Noble from the Kaibab National Forest
- Jerry Ward, Mitchel R. White, and Cathy Taylor From the Apache-Sitgreaves National Forests
- Katherine Farr, Mike Manthei, Carol Boyd, Rory Steinke, Russ Copp, Cecelia Overby, Barbara Phillips, and Heather Green from the Coconino National Forest
- Maximillian Wahlberg, Maximillian Wahlberg, and Noel Fletcher from the Prescott National Forest
- Art Telles from the Gila National Forest
- Bill Britton and Esther Nelson from the Santa Fe National Forest
- Chirre Keckler from the Carson National Forest
- Danney Salas, Larry Paul, and Larry Cordova from the Lincoln National Forest
- Richard Holthausen from the U.S. Forest Service Washington Office
- Marilyn Myers from U.S. Fish and Wildlife Service
- Rob Marshall, Patrick McCarthy, Bill Ulfelder, Gary Bell, Dave Gori, Heather Schussman, Ed Smith, Bob Dale, Mike List, Dale Turner, Reese Lolley, and Carrie Enquist of The Nature Conservancy

Introduction

The 11 National Forests of the U.S. Forest Service (USFS) Southwestern Region (Region 3) will begin revising their Forest Management Plans (forest plans) in the near future. The new National Forest Management Act (NFMA) planning regulations [published in the *Federal Register* on 5 January 2005 (70 Fed. Reg. 1023)] that will be used in the revision of forest plans within Region 3 emphasize the importance of ecological, social, and economic sustainability as the overall goal in forest planning. Forest plans will be strategic in nature and will describe desired future conditions for ecological, social, and economic components. A central focus of the ecological sustainability component is restoring and maintaining ecosystem health (structure and function) as a means to maintain the plant and animal communities that depend on them. Additionally, the planning regulations provide a framework for maintaining species diversity by identifying and developing provisions for species whose continued existence may be of concern. In addition to the planning regulations, Region 3 has identified strategic priorities for forest plans. A central priority is the restoration of the ecological functionality of southwestern forests and rangelands, with a primary focus on the functionality of fire-adapted systems.

A key need within the plan revision process is the availability of timely and relevant scientific information on the ecosystems, biological processes, and species that occur on Region 3 Forests. In preparation for this, Region 3 developed a *Strategic Approach to Meet Regional Priorities and Prepare for Forest Plan Revisions* that identified tools, techniques and information "to conduct analyses needed to support the regional and national central priority of restoring the functionality of fire-adapted systems," and to revise forest plans. In 2004, The Nature Conservancy entered into a cost-share agreement with Region 3 to conduct ecological analyses and gather pertinent scientific information relating to the needs identified by Region 3. This collaborative project aims to prepare relevant scientific background information relating to three primary objectives:

- 1. Assessment of Assessments, a review of information developed since creation of the previous Land and Resource Management Plans that will enable the Forest Service to satisfy information standards established under new planning regulations and to ensure that the best available scientific information is integrated into the development of forest plans.
- 2. **Determining the Historical/Natural Range of Variation** for major vegetation types and the biological diversity they harbor. HRV characterizations provide a baseline for evaluating the short- and long-term effects of natural and anthropogenic disturbances on forest resources. The historical range of variation in disturbance regimes, and climatic effects on those regimes, is the foundation for developing models of vegetative change.
- 3. **Developing Models of Vegetation Change** for major southwestern vegetation types. Development of ecological models for vegetation types will enable the Forest Service to evaluate management activities and better incorporate the role of ecological processes in forest management.

This report provides a summary and analysis of existing, relevant ecological assessments (Objective 1) pertinent to forest plans in Region 3. In order to provide consistent information

across Region 3, a priority has been placed on identifying and analyzing assessments conducted at large spatial scales, such as state or regional levels. Also, the assessments included in this report are directly related to the ecosystem health, functionality, and species diversity objectives in the planning regulations and Region 3's strategic priorities. Assessments relating to the following types of information relevant to forest planning needs are included:

- Distribution and extent of potential natural vegetation types (PNVTs)
- Distribution and condition of grassland systems
- Distribution of native fish species
- Conservation status of plant and animal species on Region 3 Forests
- Conservation areas and targets associated with Ecoregional Assessments

Details about the specific assessments used for analyses are provided in Chapter 2 (Methods).

A primary focus of this report is to identify the important biological values that occur on National Forests in Region 3. This information may be useful as part of the forest planning process for evaluating the suitability of current management activities and land management designations, identifying ecological characteristics that may be considered in developing desired conditions, and identifying species that may need special consideration due to continuing threats to their existence.

Because understanding ecosystem structure and functions, as well as species diversity, requires information at several scales, this report provides analysis of assessment information at two scales. Chapter 3 provides a detailed analysis of the assessments across major landowners within Region 3, as well as comparisons amongst individual National Forests. Chapters 4 -15 provide a detailed analysis of the assessment information for each National Forest in Region 3 (National Grasslands on the Cibola National Forest are considered in a separate chapter).

Chapter 2:

Methods

In

Ecological and Biological Diversity of National Forests in Region 3

Bruce Vander Lee, Ruth Smith, and Joanna Bate The Nature Conservancy



SAVING THE LAST GREAT PLACES ON EARTH

Table of Contents

List of Tables
List of Figures
Introduction2-2
II. Distribution and Condition of Grasslands2-4
III. Riparian and Freshwater Systems and Species2-8
IV. Plant and Animal Species Richness2-10
V. Ecoregional Assessment Conservation Areas and Conservation Targets2-14
References2-17
Appendix 2-A2-20
Appendix 2-B2-24

List of Tables

Table 2-1. Grassland types identified in the Arizona Grasslands Assessment (Schussman and Gori 2004, Gori and Enquist 2003) based on native/non-native perennial grass dominance and cover, shrub cover, and soil erosion severity		
Table 2-2. Common names, scientific names, and status under the Endangered Species Act (ESA) for 33 native fishes included in the Arizona State-wide Freshwater Assessment (Turner and List, <i>In Prep</i>).2-9		
Table 2-3. List of taxa and species' attributes included in the R3 Species Database. The R3 Species Database includes all amphibian, bird, fish, mammal, and reptile species that are known to occur on Region 3 National Forest Service lands, and species of conservation concern for crustaceans, clams, insects, plants and snails		
List of Figures		
Figure 2-1. The Arizona Statewide Grasslands Assessment (Schussman and Gori 2004, Gori and Enquist 2003) GIS-based layer depicts the condition of grasslands across Arizona, as well as parts of southwest New Mexico and north central Mexico that occur within the Apache Highlands Ecoregion		
Figure 2-2. Overlap of The Nature Conservancy ecoregions and U.S. Forest Service Region 3 lands in Arizona and New Mexico		

Introduction

This report utilizes existing ecological assessment information to identify and summarize important biological values that exist on the 11 U.S. Forest Service (USFS) Southwestern Region (Region 3) National Forests. The individual assessments analyzed in this report were included based on their geographic scale and relevance to the development of forest plans. Assessments conducted at broad geographic scales (regional or state level) and across multiple or all National Forests were included to provide as consistent information as possible for each National Forest. Additionally, we included assessments that were closely associated with the ecological sustainability (ecosystem and species diversity) focus of the National Forest Management Act (NFMA) planning regulation, and Region 3's central priority of restoring the functionality of fire-adapted systems. Descriptions of each assessment analyzed in this report, including a summary of its content, the methods used to create it, its geographic scale, and specific details regarding its analysis are provided below.

In general, the ecological information within each assessment was characterized by major landowners across Region 3 (see Chapter 3; including all of New Mexico and Arizona), as well as for each National Forest within Region 3 (see Chapters 4-15; Grasslands of the Cibola National Forest are considered in a separate chapter). For these analyses, the following two geographic information systems (GIS) data layers were utilized in addition to the assessment data:

- A land ownership layer developed using data from the Arizona Land Resource Information Service (ALRIS; http://www.land.state.az.us/alris/index.html) and the New Mexico Resource Geographic Information System Program (RGIS; http://rgis.unm.edu/). ALRIS and RGIS data layers were edge-matched using topological editing procedures and management attributes were cross-walked. Land ownership categories included: US Forest Service, Bureau of Land Management, Department of Defense, National Park Service, Private, State Trust, Tribal, US Fish and Wildlife Service and Other. The 'Other' category included non-federal parks, Valle Calderas National Preserve, county lands, Department of Energy, USDA Research, State Game and Fish, and unnamed areas.
- 2. National Forest administrative boundaries, including ranger districts.

Due to the occurrence of non-USFS owned lands within the administrative boundaries, the calculation of area or stream lengths relating to National Forest lands may differ between these two scales of analysis. All geo-spatial analyses were conducted using ArcGIS 9.0/9.1 (ESRI; Redlands, CA).

I. Potential Natural Vegetation Types

The distribution of potential natural vegetation types (PNVTs) on Region 3 National Forest lands and across land owners throughout Arizona and New Mexico was analyzed. Potential natural vegetation types are coarse-scale groupings of ecosystem types that share similar geography, vegetation, and historic ecosystem disturbances such as fire, drought, and native herbivory. PNVTs were used to summarize vegetation for this analysis because of their relevance to the characterizations of historic range of variability and vegetation models being developed for PNVTs in preparation for the forest planning process.

To determine PNVTs for Region 3 Forests and throughout Arizona and New Mexico, geo-spatial vegetation data were obtained from The Southwest Regional Gap Analysis Project (SWReGAP). SWReGAP is a collaborative project covering five states (Arizona, Colorado, Nevada, New Mexico and Utah) coordinated by the U.S. Geological Survey's Gap Analysis Program (GAP; USGS National Gap Analysis Program 2004). Parts of the Oklahoma Gap Analysis Program (OK-GAP; USGS National Gap Analysis Program) and the Texas Gap Analysis Program (TX-GAP; USGS National Gap Analysis Program) data were used to analyze PNVTs on Region 3 National Grasslands in Oklahoma and Texas, respectively.

The geo-referenced spatial dataset of SWReGAP is based on multi-season data acquired from Landsat 7 Enhanced Thematic Mapper 30m satellite imagery, coincident digital elevation models, and extensive field observations. The OK-GAP data are based on Thematic Mapper I imagery from 1991- 1993 and field reconnaissance. For more information regarding OK-GAP refer to the following website: http://www.biosurvey.ou.edu/gap-ok.html. The TX-GAP data is generated from Multi-Resolution Land Characteristics Consortium's hyper-clustered Landsat Thematic Mapper satellite imagery. For more information regarding TX-GAP see the final report at ftp://ftp.gap.uidaho.edu/products/Texas/report/TX_GAPReport.pdf.

Land cover (vegetation) types from SWReGAP, OK-GAP, and TX-GAP data were modeled and/or interpreted by each state team and described as ecological systems or map classes as developed by NatureServe. (For information on NatureServe and ecological systems see http://www.natureserve.org. For information on the SWReGAP map classes see http://earth.gis.usu.edu/swgap/legend_desc.html.) Ecological systems are based on ecological and geographical groupings of vegetation associations as defined by the National Vegetation Classification System (http://biology.usgs.gov/npsveg/nvcs.html).

A total of 135 ecological system types were identified from the SWReGAP, OK-GAP, and TX-GAP for all of Arizona, New Mexico, and the Region 3 National Grasslands in Oklahoma and Texas. These ecosystem types were then aggregated and cross-walked to 30 PNVTs identified by The Nature Conservancy (TNC) ecologists. A cross-walk between these ecosystem types and TNC-designated PNVTs can be found in Appendix 2-A. In addition, descriptions of each PNVT can be found in Appendix 2-B.

It should be noted that SWReGAP data have not been accuracy tested, and some errors with this dataset are known. Therefore, these inaccuracies may be compounded by our ecosystem type grouping and cross-walk process. However, this cross-walk allows for a comprehensive look at

PNVTs across the southwest region and hence, is a valuable tool for comparing PNVTs of Region 3 Forests and other landowners within Arizona and New Mexico. Also, it should be noted that SWReGAP, OK-GAP, and TX-GAP data may not be appropriate for use at fine spatial scales.

Other data sources considered for these analyses but not utilized include: Brown, Lowe, and Pase (1980); USFS General Ecosystem Survey; USFS Terrestrial Ecosystem Survey; and the USFS Region 3 mid-scale vegetation maps currently being developed. Data from Brown, Lowe, and Pase (1980) and the General Ecosystem Survey were deemed too coarse in scale for these analyses. The USFS Terrestrial Ecosystem Survey data and USFS Region 3 mid-scale vegetation maps were not completed at the time of this project for all Region 3 National Forests, and were therefore not utilized. Furthermore, data from the General Ecosystem Survey, Terrestrial Ecosystem Survey, and mid-scale vegetation maps do not extend beyond Forest Service boundaries and were therefore not available for comparisons between PNVTs of Region 3 Forests and other landowners in Arizona and New Mexico.

Total area and distribution of PNVTs were calculated for each Region 3 National Forest and compared amongst other Region 3 Forest and to other landowners in Arizona and New Mexico using the land ownership layer for Region 3 described above.

II. Distribution and Condition of Grasslands

The Arizona Statewide Grassland Assessment (grassland assessment, Schussman and Gori 2004, Gori and Enquist 2003; available at http://www.azconservation.org) was used to identify the extent, distribution, and condition of former and current grasslands that exist across land ownerships and on each National Forest within Arizona. This statewide assessment (which also includes the portions of southwest New Mexico and Mexico that are within the Apache-Highlands Ecoregion; Figure 2-1) was developed through a combination of expert-based mapping and intensive, quantitative field sampling to verify and improve accuracy. Grassland condition was assessed and assigned to condition classes based on native/non-native grass dominance and cover, shrub cover, and erosion severity. For the purposes of this analysis, condition classes were aggregated into five grassland condition types (Table 2-1).

The Arizona Grasslands Assessment was limited to low-elevation grasslands (< 5000 ft.), and so does not address all grasslands (particularly montane grasslands) that exist within Arizona. Also, approximately 32% of grasslands within the state, predominately on Native American Trust Lands, were not assigned to a condition type. Therefore, these areas were excluded from all percentage calculations associated with relative abundance of grassland classes. In addition, this analysis only includes portions of the grassland assessment in Arizona and New Mexico and does not include the Mexican portion of the assessment. Due to differences in the approach and scale used to classify vegetation, the distribution and extent of grasslands identified by the grassland assessment likely vary from other vegetation assessment and mapping projects, such as the SWReGAP. Comparable data were not available for most of New Mexico.

Detailed descriptions of the grassland categories that exist in Arizona and New Mexico (i.e. desert, Great Basin, Colorado Plateau, Plains, and Montane grasslands), their ecology, and general changes from historic conditions were provided by Finch (2004). This resource provides valuable information for understanding the changes in grassland structure and function documented in the Arizona Grassland Assessment.

In Chapter 3, the Arizona Grasslands GIS-based layer (available at

http://www.azconservation.org) was used, along with the land ownership layer (described above), to identify the distribution and condition of grasslands amongst major landowners and each National Forest in Arizona. In Chapters 4-15, the grasslands layer was overlaid on the administrative boundaries for each National Forest to identify the location and extent of grasslands of varying condition types amongst ranger districts.

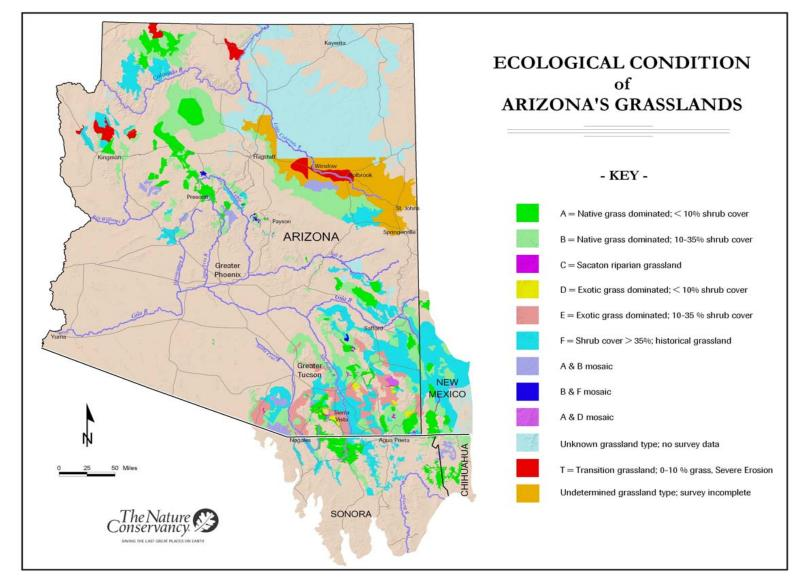


Figure 2-1. The Arizona Statewide Grasslands Assessment (Schussman and Gori 2004, Gori and Enquist 2003) GIS-based layer depicts the condition of grasslands across Arizona, as well as parts of southwest New Mexico and north central Mexico that occur within the Apache Highlands Ecoregion.

Table 2-1. Grassland types identified in the Arizona Grasslands Assessment (Schussman and Gori 2004, Gori and Enquist 2003) based on native/non-native perennial grass dominance and cover, shrub cover, and soil erosion severity.

Grassland Type	Description
Open Native Grassland	A grassland with <10% shrub cover and herbaceous component is predominantly native perennial grasses and herbs.
Restorable (Shrub Invaded) Native Grassland	A grassland with 10-35% total shrub cover and mesquite or juniper cover $< 15\%$ whose herbaceous component is predominantly native perennial grasses and herbs.
Non-native Grassland	A grassland with herbaceous component dominated by non- native perennial grasses. Includes both open (<10% shrub cover) and shrub invaded (10-35% total shrub cover of mesquite and juniper cover > 15%) grassland types.
Former Grasslands	A grassland that has been converted to shrub land, with $> 15\%$ canopy cover of mesquite and juniper and/or $> 35\%$ total shrub cover, and little or no perennial grass cover.
Transition Grasslands	A grassland with <5% canopy cover of perennial grasses and/or severe soil erosion problems.

III. Riparian and Freshwater Systems and Species

The Arizona Statewide Freshwater Assessment (Turner and List, In Prep; available at www.azconservation.org) was used to summarize the occurrence and distribution of stream reaches with native fish occurrences across major landowners and National Forests in Arizona. This assessment was developed for use in regional planning and includes occurrence information for 33 native fish species (Table 2-2) in streams across all of Arizona. Point localities for each species from 1975 and later were obtained from a variety of sources, including the Arizona Game and Fish Department's (AGFD) Heritage Data Management System, the SONFISHES database (Fagan and others 2002), US Fish and Wildlife Service (Sponholtz and others 2003), U.S. Forest Service, and the AGFD native fish program. For each species, these point localities were mapped to perennial stream reaches on a 1:100,000 scale linear hydrography layer for Arizona to approximate the extent of occupied habitat. This process accounted for biologically significant breaks in stream continuity, including dams and ephemeral reaches. Additionally, the assessment integrated the distributions for all 33 native fishes into a single geo-spatial data layer that represents the number of native fish with occurrences on stream reaches across Arizona. While this analysis currently includes only Arizona (including the Kaibab, Coconino, Prescott, Tonta, Apache-Sitegreaves National Forests, and the Coronado National Forest in Arizona), a similar data set for New Mexico is currently being developed and results from that analysis may be incorporated into this document.

In Chapter 3, this geo-spatial data was overlaid on landownership information from the Arizona Land Resource Information Service and the New Mexico Resource Geographic Information system (see description above) to determine the distribution (number of stream miles) of stream reaches with varying numbers of native fish species occurrences for nine major landowners and six individual National Forests in Arizona. In areas where streams serve as the boundary between landowners for a distance greater than five miles, one-half of the length of that stream reach was attributed to each landowner.

The Freshwater Assessment data was also used, along with a data layer representing the administrative boundaries of each National Forest, to identify and summarize the distribution of each species on stream reaches within each National Forest (Chapters 4-15). It is recognized that at these relatively fine scales, reaches with identified occurrences of various native fish species in the Freshwater Assessment may differ from current native fish distributions. Thus, each National Forest was given the opportunity to review the information in the Freshwater Assessment to identify stream reaches that differed from known current conditions. These differences are addressed and the information is used to demonstrate the types and magnitude of changes in native fish distributions that have occurred on National Forests within the last 30 years. In addition, information from Olden and Poff (2005) was used, where applicable, to characterize the long-term changes in distributions for native fish that occur on National Forest lands. It is important to note that the stream mile lengths for these analyses, based on Forest boundaries, differ from those presented in Chapter 3, which are based on land ownership information.

Common Name	Scientific Name	ESA Status ^A
Longfin Dace	Agosia chrysogaster	SC
Mexican Stoneroller	Campostoma ornatum	SC
Desert Sucker	Catostomus clarki	SC
Bluehead Sucker	Catostomus discobolus	
Sonora Sucker	Catostomus insignis	SC
Flannelmouth Sucker	Catostomus latipinnis	SC
Little Colorado Sucker	Catostomus sp.	
Zuni Mountain Sucker	Catostomus yarrowi	
Beautiful Shiner	Cyprinella formosa	LT
Desert Pupfish	Cyprinodon macularius	LE
Machete (Pacific Tenpounder)	Elops Affinis	
Humpback Chub	Gila cypha	LE
Sonora Chub	Gila ditaenia	LT
Bonytail Chub	Gila elegans	LE
Gila Chub	Gila intermedia	PE
Headwater Chub	Gila nigra	
Yaqui Chub	Gila purpurea	LE
Roundtail Chub	Gila robusta	PS
Virgin River Chub	Gila seminuda	LE
Yaqui Catfish	Ictalurus pricei	LT
Virgin Spinedace	Lepidomeda mollispinis mollispinis	PS
Little Colorado Spinedace	Lepidomeda vittata	LT
Spikedace	Meda fulgida	LT
Striped Mullet	Mugil Cephalus	
Apache (Arizona) Trout	Oncorhynchus apache	LT
Gila Trout	Oncorhynchus gilae	LE
Woundfin	Plagopterus argentissimus	LE
Gila Topminnow	Poeciliopsis occidentalis occidentalis	LE
Yaqui Topminnow	Poeciliopsis occidentalis sonoriensis	LE
Colorado Pikeminnow	Ptychocheilus lucius	LE
Speckled Dace	Rhinichthys osculus	PS
Loach Minnow	Tiaroga cobitis	LT
Razorback Sucker	Xyrauchen texanus	LE

Table 2-2. Common names, scientific names, and status under the Endangered Species Act (ESA) for 33 native fishes included in the Arizona State-wide Freshwater Assessment (Turner and List, *In Prep*).

 ^{A}C = Candidate, LE = Listed Endangered, LT = Listed Threatened, SC= Species of Concern, PS = Partial Status

IV. Plant and Animal Species Richness

The R3 Species Database was used to examine the plant and animal species richness on each Region 3 Forest and the conservation status of these species. The R3 Species Database was developed collaboratively by Region 3 staff, species experts, and The Nature Conservancy to address information needs associated with forest plan revisions. It was compiled from several Regional and Forest level datasets into one database that consists of updated and consistent information across taxa regarding state, federal, non-government, and USFS conservation statuses, and identifies the National Forest(s) a species inhabits. The R3 Species Database incorporates information on all terrestrial and aquatic vertebrates that are known to inhabit Region 3 National Forests. It also includes known crustacean, clam, insect, plant and snail species that are of conservation concern. Table 2-3 lists the taxonomic groups and species' attributes included in the R3 Species Database. More information regarding the R3 Species Database can be found at http://www.azconservation.org.

Table 2-3. List of taxa and species' attributes included in the R3 Species Database. The R3 Species Database includes all amphibian, bird, fish, mammal, and reptile species that are known to occur on Region 3 National Forest Service lands, and species of conservation concern for crustaceans, clams, insects, plants and snails.

	The R3 Species Database Fields
	General Taxonomic Group
•	NatureServe Unique Identifier Number
•	NatureServe Scientific Name
•	Synonyms
	NatureServe Common Name
	Other Common Names
•	NatureServe Global Conservation Status (G-rank)
•	NatureServe Subnational Conservation Status (S-rank) for Arizona
•	NatureServe Subnational Conservation Status (S-rank) for New Mexico
•	NatureServe Subnational Conservation Status (S-rank) for Oklahoma
•	NatureServe Subnational Conservation Status (S-rank) for Texas
•	Federal Listing Status under Endangered Species Act
•	Arizona State Status (Arizona Native Plant Law 1983, Wildlife of Special Concern in Arizona 1996)
•	New Mexico State Status under Wildlife Conservation Act (1978) and Endangered Plant Species Act (1985)
•	Oklahoma State Status of Threatened, Endangered and Species of Special Concern
•	Texas State Status of threatened fish and wildlife
•	U.S. Forest Service Region 3 Sensitive Species (Updated 2000)
•	U.S. Forest Service Region 3 Proposed Sensitive Species (2005)
•	U.S. Fish and Wildlife Service Birds of Conservation Concern Partners in Flight Watch List
•	Species Occurrence on each National Forest in Region 3

Conservation status information for the R3 Species Database was gathered from USFS data as well as from NatureServe, U.S. Fish and Wildlife Service, Arizona Game and Fish Department, New Mexico Department of Game and Fish, Oklahoma Department of Wildlife and Conservation, Texas Parks and Wildlife Department, and Partners in Flight. It is important to note that nomenclature (NatureServe is the standard used in the database) and conservation statuses can change over time. Data regarding species presence by National Forest were based on datasets maintained by USFS personnel and were reviewed by biologists and other resource staff on each Region 3 Forest. Because the accuracy of these data is dependent upon the quality of the source datasets and the review by a limited number of personnel in each Forest, data gaps may exist in the R3 Species Database.

Because the R3 Species Database was developed specifically for Region 3 National Forests, it was not possible to summarize species information across landowners for Chapter 3. However, information in the R3 Species Database was used to summarize plant and animal information for each Region 3 Forest and National Grasslands in Chapters 4-15. Additionally, the species that occur on each forest, along with the associated conservation status attributes, were included as an appendix within each individual Forest chapter.

Species Richness — Occurrence information from the R3 Species Database was used to identify the numbers of species, by taxon, that occur on each National Forest.

Federally listed threatened, endangered, and candidate species — Under the Endangered Species Act (1973) the U.S. Fish and Wildlife Service designates a suite of species as federally threatened or endangered. Also of importance are those species that are currently being considered for the status of threatened or endangered (including candidate or proposed species). The R3 Species Database was used to determine the federally listed endangered, threatened, candidate or proposed species (status determined as of 1 May 2005) that inhabit each Region 3 National Forest.

Arizona, New Mexico, Oklahoma, and Texas state conservation status — Included in the R3 Species Database are the Arizona, New Mexico, Oklahoma, and Texas state conservation statuses for plant and animal species. The designations for each state are:

- In Arizona, Wildlife of Special Concern (WSC) status may be assigned to species whose occurrence is or may be at risk in the state, as described by the Arizona Game and Fish Department (1996). WSC status does not include plant species. The Arizona Department of Agriculture assigns special state status for plant species under the Arizona Native Plant Law (1993) which includes: highly safeguarded (HS), salvage restricted (SR), export restricted (ER), salvage assessed (SA), and harvest restricted (HR).
- The New Mexico Game and Fish Department designates special state status to both wildlife and plant species as threatened or endangered.
- The Oklahoma Department of Wildlife and Conservation assigns species with the rank of endangered, threatened, or of special concern.
- Texas Parks and Wildlife Department considers fish or wildlife indigenous to Texas endangered if listed on: (1) the United States List of Endangered Native Fish and Wildlife; or (2) the list of fish or wildlife threatened with statewide extinction as filed by the director of the department.

The R3 Species Database was used to identify, by taxon, the numbers of species that have special state conservation status as of 1 May 2005, that occur on each National Forest.

NatureServe global conservation status ranking — The R3 Species Database includes NatureServe global rankings that reflect the conservation status of species from a global perspective. These ranks are primarily based on three biological attributes: the number of species occurrences; the total overall abundance of the species; and the overall size of the geographic range of the species (Natural Heritage New Mexico 2005). Global conservation status rankings are determined by NatureServe based on data provided by Natural Heritage Programs and Conservation Data Centers. The global conservation status rankings are: GX =presumed extinct; GH = possibly extinct; G1 = critically imperiled; G2 = imperiled; G3 =vulnerable; G4 = apparently secure; G5 = secure; GNR = not ranked; GU = unrankable; T =infraspecific taxon (subspecies, race, variety). The numbers of species by taxon occurring on each National Forest and assigned to each global conservation status ranking as of 1 May 2005 were identified.

NatureServe subnational conservation status ranking — The R3 Species Database incorporates NatureServe subnational rankings for Arizona, New Mexico, Oklahoma, and Texas for species that have rankings assigned to them. The NatureServe subnational conservation status ranking reflects the conservation status of a species from a local perspective, characterizing the relative rarity or risk of a species' population within each state. Rankings are based on the estimated or actual number of extant occurrences of the species within a state and other aspects such as threats, trends and abundance (Natural Heritage New Mexico 2005). The subnational conservation status rankings are: SX = presumed extirpated; SH = possibly extirpated; S1 = critically imperiled; S2 = imperiled; S3 = vulnerable; S4 = apparently secure; S5 = secure; SNA = not applicable; SNR = not ranked; SU = unrankable. Some species in the R3 Species Database have a subnational conservation status ranking from one or more states (Arizona, New Mexico, Oklahoma, and Texas), while some species do not have a subnational conservation status ranking from any state. The numbers of species, by taxon, assigned to each subnational conservation status as of 1 May 2005 were identified.

Potential Species-of-Concern — According to the interim directives published in the Federal Register on March 23, 2005 (70 Fed. Reg. 14637), which supplement the NFMA planning regulations (70 Fed. Reg. 1023), each National Forest may consider a category of species called "species-of-concern" as part of the new forest plans. The interim directives suggest determining species-of-concern by their NatureServe Global conservation rank. Any species with a NatureServe global conservation rank of G1, G2, G3, T1, T2, or T3 and not listed as federally endangered or threatened, may be considered a species-of-concern. Federally designated candidate or proposed species may also be considered species-of-concern. The R3 Species Database was used to identify potential species-of-concern for each Region 3 National Forest using the criteria listed above.

Potential Species-of-Interest — Another category of species addressed in the interim directives is species-of-interest. According to the sustainability directive in the Forest Service Handbook (FSH 1909.12 chapter 40) that supplements the new NFMA planning regulations, this category may include state-listed threatened and endangered species; birds on the U.S. Fish and Wildlife

Service's "Birds of Conservation Concern National Priority" list; S1 and S2 ranked species in the NatureServe ranking system; and other species of regional or local concern due to significant threats, declining populations, or rarity (FSH 43.22b). For this analysis, if a National Forest occurs in one state, the state conservation status from that state was considered. If a National Forest occurs in more than one state, species that have special state conservation status in any of those states were included as a potential species-of-interest. Based on these criteria, a suite of potential species-of-interest were identified for each Region 3 National Forest, using information from the R3 Species Database. We did not include 'other species of regional or local concern due to significant threats, declining populations, or rarity' as suggested in the interim directives, due to the subjective nature of this determination. Species listed as federally threatened or endangered, or included in species-of-concern were not included as potential species-of-interest.

Birds of conservation concern — In 2002, the U.S. Fish and Wildlife Service Division of Migratory Bird Management identified 131 bird species and subspecies as Birds of Conservation Concern for those species that were likely to become federally threatened or endangered under the Endangered Species Act if conservation measures were not taken. The R3 Species Database was used to identify the bird species with this designation for each National Forest.

Partners in Flight Watch List — Partners in Flight (PIF), a cooperative effort involving governmental agencies and non-governmental organizations dedicated to the conservation of birds that inhabit terrestrial habitats, developed a Watch List that contains bird species whose populations are thought to be of management concern and are believed to be in need of monitoring. The PIF Watch List consists of three categories of conservation status for bird species, including: species with multiple causes for concern across their entire range; species that are moderately abundant or widespread with declines or high threats; and species with restricted distribution or low population size. For more information about PIF and their Watch List refer to the website at http://www.partnersinflight.org/. The R3 Species Database was used to identify the bird species on the PIF Watch List as of 1 May 2005 for each National Forest.

Accidental species in the R3 Species Database — The R3 Species Database includes several species of birds that are designated as occurring on one or more Region 3 National Forest, but are considered 'accidental' according to The Sibley Guide to Birds (2001) and NatureServe Explorer (http://www.natureserve.org/explorer/). Accidental species are those thought to be out of their normal distributional range for the species' known over-wintering or breeding grounds, or migratory path. Because it is unlikely that more than a few individuals of these species occur on a National Forest at any given time, analyses in this report did not include accidental species.

Extirpated Species – Species that are known to be extirpated on individual Forests are not included in the R3 Species Database, but are identified in the individual Forest chapters. This information is based on species experts, forest biologists, scientific literature and wildlife databases that include NatureServe Explorer (http://www.natureserve.org/explorer/) and Biota Information System of New Mexico (http://fwie.fw.vt.edu/states/nm.htm).

V. Ecoregional Assessment Conservation Areas and Conservation Targets

The results of eight ecoregional assessments (Bell and others 1999, 2004 Marshall and others 2000, 2004, Neely and others 2001, The Nature Conservancy 2001, 2005, Tuhy 2002) were used to identify the extent and distribution of conservation areas across land ownerships in Arizona and New Mexico. Ecoregional assessments are science-based efforts to identify the minimum set of areas (conservation areas) on the landscape that are necessary to maintain the biological diversity of the ecoregion.

Ecoregions are large, contiguous units of land or water defined by ecological and environmental elements, rather than geo-political boundaries, and typically contains geographically distinct assemblages of species, natural communities, and environmental conditions. Because ecoregions typically include large proportions of ecosystem, community, and species distributions, they are useful for conservation planning. Ecoregional assessments rely on a comprehensive scientific analysis to identify conservation areas sufficient in size and distribution to maintain the biological diversity of the entire ecoregion. As an initial step, assessments identify conservation targets, a subset of organisms and ecological systems that comprehensively represent the ecoregion's biological diversity. Targets include ecological systems, typically represented by plant communities and supporting ecological processes, and a broad range of species representing major taxonomic groups, which often serve as surrogates for other species. For each conservation target, a conservation goal is determined that defines the number, spatial distribution, and spatial extent of viable occurrences of the target necessary to maintain its existence. An iterative process relying on computer software and expert review was used to identify a suite of areas that most efficiently meet the conservation goals for all conservation targets within the ecoregion. These conservation areas, collectively called a conservation portfolio, represent the most current and scientifically robust hypotheses on the magnitude and distribution of areas on the landscape necessary to protect the biodiversity of the region.

In general, ecoregional assessments serve several conservation, management and scientific purposes, including:

- 1. A spatial hypothesis on how to maximize the viability of a region's native species and ecological systems.
- 2. A spatial delineation of the areas where land-uses and land management activities should be evaluated to identify and minimize potential adverse effects to the viability of species and ecological systems.
- 3. A spatial delineation of priority areas that land managers and others interested in promoting conservation should evaluate first to ensure that disturbance processes that perpetuate native ecological systems (e.g., fire, flooding) are maintained at a scale, frequency, and intensity that falls within the historical range of variation.
- 4. A network of cross-jurisdictional priorities that could serve as a basis for collaboration and the use of limited resources to maximize conservation values.

While nine ecoregional assessments overlap Arizona and New Mexico (Figure 2-2), information from eight ecoregions was synthesized as part of this analysis. The Central Shortgrass Prairie Ecoregional Assessment (The Nature Conservancy 1998), which overlaps a small portion of

northeast New Mexico (not including any National Forest lands), was not included in this analysis. As part of a regional data rollup effort, The Nature Conservancy merged conservation area information from six individual assessments (Apache Highlands, Arizona-New Mexico Mountains, Colorado Plateau, Mojave Desert, Sonoran Desert, and the Southern Rocky Mountains) into a single regional geo-spatial data layer (http://www.azconservation.org). This dataset includes conservation area boundaries and attributes for the conservation targets that occur within each conservation area in those ecoregions. The assessments for Chihuahuan Desert Ecoregion, which overlaps a small part of the Lincoln National Forest, the Southern Shortgrass Prairie Ecoregion, which includes portions of the Santa Fe National Forest and Cibola National Grasslands, were included individually.

Date from the ecoregional assessments were used, along with the land ownership GIS-based layer and National Forest boundary layer (see descriptions above), to identify the extent and distribution of overlap of conservation areas and major landowners (Chapter 3) and each Forest in Region 3 (Chapters 4 - 15). Additionally, the individual targets associated with each conservation area were identified for each Forest. To determine how conservation areas overlap with current land-use designations on each National Forest, conservation areas were overlaid with designated wilderness areas, inventoried roadless areas, and other areas with special designations (e.g. research natural areas, zoological-botanical areas).

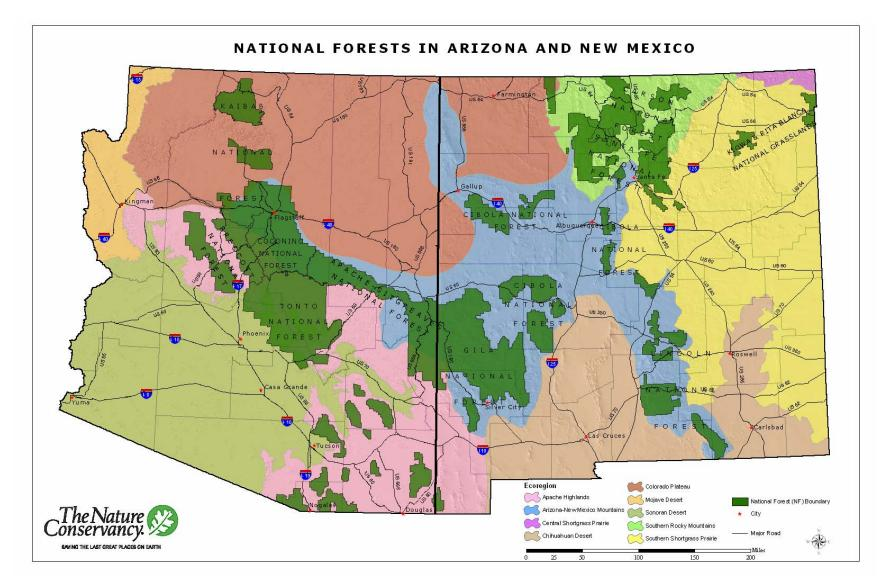


Figure 2-2. Overlap of The Nature Conservancy ecoregions and U.S. Forest Service Region 3 lands in Arizona and New Mexico.

References

- Arizona Game and Fish Department. March 16, 1996. Wildlife of Special Concern in Arizona (Public Review DRAFT). Phoenix, AZ, 85023-4399.
- Bell, G., Baumgartner, J., Humke, J., Laurenzi, A., McCarthy, P., Mehlhop, P., Rich, K., Silbert, M., Smith, E., Spicer, B., Sullivan, T., and Yanoff, S. 1999. Ecoregion Conservation Analysis of the Arizona-New Mexico Mountains. Prepared by The Nature Conservancy with support from agency and institutional partners. 151 pp. Document available at http://www.azconservation.org.
- Bell, G.P., Yanoff S., Cotera, M., Guadarrama, E., Brenner, J., Arango, A.M., García Garza, M.E., Sullivan, T., Najera, S., Gronemeyer, P., Weigel, J., Karges, J., McCready, R., Mehlman, D., Bergan, J., King, J., Gallyoun, M., Certain, D.L., Potts, R., Wrinkle, J., Bezaury, J., Arias, H.M., Atchley Montoya, J., Parra, I.E., Muldavin, E., Neville, T., and Kittel, G. 2004. Ecoregional Conservation Assessment of the Chihuahuan Desert. Pronatura Noreste, Monterrey, MX, The Nature Conservancy, Santa Fe, NM, World Wildlife Fund, Chihuahua, MX
- Brown, D. E., Lowe, C. H. and Pase, C. P. 1980. A digitized systematic classification for ecosystems with an illustrated summary of natural vegetation of North America. USDA Forest Service, General Technical Report RM-73.
- Fagan, W.F., P.J. Unmack, C. Burgess, and W.L. Minckley. 2002. Rarity, fragmentation, and extinction risk in desert fishes. Ecology 83(12): 3250-3256.
- Finch, D. M., Editor. 2004. Assessment of grassland ecosystem conditions in the Southwestern United States. Volume 1. Gen. Tech. Rep. RMRS-GTR-135-vol. 1. Fort Collins, CO: U.S. Department of Agriculture, Forest Service, Rocky Mountain Research Station. 167 p.
- Gori, D.F., and C.A.F. Enquist. 2003. An assessment of the spatial extent and condition of grasslands in central and southern Arizona, southwestern New Mexico, and Northern Mexico. Prepared by The Nature Conservancy, Arizona Chapter. 28 pp.
- Marshall, R.M., Anderson, S., Batcher, M., Comer, P., Cornelius, S., Cox, R., Gondor, A., Gori, D., Humke, J., Aguilar, R.P., Parra, I.E., and Schwartz, S. 2000. An Ecological analysis of conservation priorities in the Sonoran Desert ecoregion. Prepared by the Nature Conservancy Arizona Chapter, Sonoran Institute, and Instituto del Medio Ambiente y el Desarrollo Sustentable del Estado de Sonora with support from Department of defense Legacy Program, Agency and Institutional partners. 146 pp. Document available at http://www.azconservation.org.

- Marshall, R.M., Turner, D., Gondor, A., Gori, D., Enquist, C., Luna, G., Aguilar, R.P., Anderson, S., Schwartz, S., Watts, C., Lopez, E., and Comer, P. 2004. An Ecological analysis of conservation priorities in the Apache Highlands ecoregion. Prepared by The Nature Conservancy of Arizona, Instituto del Medio Ambiente y el Desarrollo Sustentable del Estado de Sonora, agency and institutional partners. 152 pp. Document available at http://www.azconservation.org.
- Neely, B., Comer, P., Moritz, C., Lammert, M., Rondeau, R., Pague, C., Bell, G., Copeland, H., Humke, J., Spackman, S., Schulz, T., Thoebold, D., Valutis, L. 2001. Southern Rocky Mountains: An Ecoregional Assessment and Conservation Blueprint. Prepared by The Nature Conservancy with support from U.S. Forest Service, Rocky Mountain Region, Colorado Division of Wildlife, and Bureau of Land Management. 354 pp. . Document available at http://www.azconservation.org.

Natural Heritage New Mexico. 2005. http://nmnhp3.unm.edu/

- Olden, J.D. and Poff, N.L. 2005. Long-term trends of native and non-native fish faunus in the American Southwest. Animal Biodiversity and Conservation, 28.1:75-89.
- Schussman, H. and Gori, D.F. 2004. An ecological assessment of the Bureau of Land Management's Current Fire Management Plans: Materials and Recommendations for future fire planning. The Nature Conservancy, Tucson, Arizona.

- The Nature Conservancy. 2001. Ecoregion-based conservation in the Mojave Desert. Prepared by The Nature Conservancy of Nevada with support from agency and institutional partners. 332 pp. Document available at http://www.azconservation.org.
- The Nature Conservancy. 2005. DRAFT: A Biodiversity and Conservation Assessment for the Southern Shortgrass Prairie Ecoregion. Southern Shortgrass Prairie Ecoregional Planning Team. The Nature Conservancy. San Antonio, TX.
- The Nature Conservancy. 2005. R3 Species Database. Information available at http://www.azconservation.org.

- Tuhy, J.S., P. Comer, D. Dorfman, M. Lammert, J. Humke, B. Cholvin, G. Bell, B. Neely, S. Silbert, L. Whitham, B. Baker, The Nature Conservancy, and The Colorado Plateau Ecoregional Planning Team. 2002. A Conservation assessment of the Colorado Plateau ecoregion. Prepared by The Nature Conservancy of Utah with support from agency and institutional partners. 110 pp. + appendices. Document available at http://www.azconservation.org.
- Turner, D. S. and List, M. In Prep. Mapping Arizona's native fish distributions: a tool for conservation analysis.
- U.S. Fish and Wildlife Service. 2002. Birds of Conservation Concern 2002. Division of Migratory Bird Management, Arlington, VA. 99 p.

Appendix 2-A: Potential Natural Vegetation Types (PNVTs) cross-referenced to Southwest Regional GAP

PNVT (Number of Land Cover Types)	SWReGAP, OK-GAP, and TX-GAP Land Cover Types
Alpine and tundra (3)	Rocky Mountain Alpine Bedrock and Scree Rocky Mountain Alpine Fell-Field Rocky Mountain Dry Tundra
Aspen forest and woodland (2)	Inter-Mountain West Aspen-Mixed Conifer Forest and Woodland Rocky Mountain Aspen Forest and Woodland
Barren (2)	Bare Soil Barren Lands, Non-specific
Cottonwood willow riparian forest (7)	Western Bottomland Forests Western Great Plains Riparian Woodland and Shrubland Invasive Southwest Riparian Woodland and Shrubland North American Warm Desert Riparian Mesquite Bosque Temporary Flooded Cold-Deciduous Woodland Temporary Flooded Microphyllous Shrublands Temporary Flooded Temperate Grasslands with Sparse Cold- Deciduous Woodlands
Desert communities (15)	Chihuahuan Mixed Salt Desert Scrub Chihuahuan Stabilized Coppice Dune and Sand Flat Scrub Chihuahuan Succulent Desert Scrub Mojave Mid-Elevation Mixed Desert Scrub North American Warm Desert Active and Stabilized Dune North American Warm Desert Badland North American Warm Desert Bedrock Cliff and Outcrop North American Warm Desert Pavement North American Warm Desert Playa North American Warm Desert Volcanic Rockland North American Warm Desert Wash Sonora-Mojave Creosotebush-White Bursage Desert Scrub Sonora-Mojave Mixed Salt Desert Scrub Sonoran Mid-Elevation Desert Scrub Sonoran Paloverde-Mixed Cacti Desert Scrub
Disturbed/altered (2)	Recently Burned Recently Mined or Quarried
Gallery coniferous riparian forest (1)	Rocky Mountain Sub-alpine-Montane Riparian Woodland
Great Basin / Colorado Plateau grassland and steppe (16)	Colorado Plateau Blackbrush-Mormon-tea Shrubland Colorado Plateau Mixed Bedrock Canyon and Tableland (not with Mixed Conifer) Inter-Mountain Basins Greasewood Flat Inter-Mountain Basins Juniper Savanna Inter-Mountain Basins Mat Saltbush Shrubland Inter-Mountain Basins Mixed Salt Desert Scrub

	Inter-Mountain Basins Montane Sagebrush Steppe Inter-Mountain Basins Playa Inter-Mountain Basins Semi-Desert Grassland Inter-Mountain Basins Semi-Desert Shrub Steppe Inter-Mountain Basins Shale Badland Inter-Mountain Basins Volcanic Rock and Cinder Land Inter-Mountain Basins Wash
	Invasive Annual and Biennial Forbland
	Invasive Annual Grassland
	Southern Colorado Plateau Sand Shrubland
Great Plains grassland (24)	Annual Graminoid or Forb Vegetation Extremely Xeromorphic Deciduous Shrubland Grama – Buffalograss Prairie Gypsum Grasslands Intermittently Flooded Temperate or Subpolar Grassland Lowland Mixed Evergreen – Drought Deciduous Shrubland Medium – Tall Bunch Temperate or Subpolar Grassland Microphyllous Evergreen Shrubland Midgrass Prairie Midgrass Sand Prairie Midgrass Sandsage Prairie Sandsage Prairie Sandsage Prairie Sandsage Savanna Semi-permanently Flooded Temperate or Subpolar Grassland Shinnery Oak Shrubland Short Sod Temperate or Subpolar Grassland Southern Rocky Mountain Juniper Woodland and Savanna Tall Sod Temperate Grassland with a Sparse Shrub Layer Western Great Plains Cliff and Outcrop Western Great Plains Foothill and Piedmont Grassland Western Great Plains Mesquite Woodland and Shrubland Western Great Plains Mesquite Woodland and Shrubland Western Great Plains Mesquite Woodland and Shrubland
	Western Great Plains Shortgrass Prairie
Interior chaparral (4)	Coahuilan Chaparral Great Basin Semi-Desert Chaparral Mogollon Chaparral Rocky Mountain Gambel Oak-Mixed Montane Shrubland (Not with Mixed Conifer)
Madrean encinal woodland (2)	Madrean Encinal Madrean Pinyon-Juniper Woodland
Madrean pine-oak woodland (1)	Madrean Pine-Oak Forest and Woodland
Mixed broad leaf deciduous riparian forest (3)	North American Warm Desert Riparian Woodland and Shrubland Rocky Mountain Bigtooth Maple Ravine Woodland Rocky Mountain Lower Montane Riparian Woodland and Shrubland
Mixed conifer forest (5)	Madrean Upper Montane Conifer-Oak Forest and Woodland

PNVT ((Number	of Land	Cover '	Types)
--------	---------	---------	---------	--------

SWReGAP, OK-GAP, and TX-GAP Land Cover Types

	Recently Logged Areas Rocky Mountain Cliff and Canyon Rocky Mountain Montane Dry-Mesic Mixed Conifer Forest Rocky Mountain Montane Mesic Mixed Conifer Forest and Woodland
Montane grassland (1)	Rocky Mountain Sub-alpine Mesic Meadow
Montane Willow Riparian Forests (2)	North American Warm Desert Lower Montane Riparian Woodland Rocky Mountain Sub-alpine-Montane Riparian Shrubland
No Value (1)	No Value
Oklahoma Oak Woodland (1)	Eastern Red Cedar – Oak Woodland
Pinyon-juniper woodland (6)	Colorado Plateau Pinyon-Juniper Shrubland Colorado Plateau Pinyon-Juniper Woodland Great Basin Pinyon-Juniper Woodland Recently Chained Pinyon-Juniper Areas Rocky Mountain Lower Montane-Foothill Shrubland (Not with Montane Conifer) Southern Rocky Mountain Pinyon-Juniper Woodland
Ponderosa pine (1)	Southern Rocky Mountain Ponderosa Pine Woodland
Sagebrush shrubland (3)	Colorado Plateau Mixed Low Sagebrush Shrubland Inter-Mountain Basins Active and Stabilized Dune Inter-Mountain Basins Big Sagebrush Shrubland
Semi-desert grasslands (8)	Apacherian-Chihuahuan Mesquite Upland Scrub Apacherian-Chihuahuan Piedmont Semi-Desert Grassland Chihuahuan Creosotebush, Mixed Desert and Thorn Scrub Chihuahuan Gypsophilous Grassland and Steppe Chihuahuan Sandy Plains Semi-Desert Grassland Chihuahuan-Sonoran Desert Bottomland and Swale Grass Invasive Perennial Grassland Madrean Juniper Savanna
Shinnery Oak Shrubland (1)	Shinnery Oak Shrubland
Spruce-fir forest (4)	Rocky Mountain Lodgepole Pine Forest Rocky Mountain Sub-alpine Dry-Mesic Spruce-Fir Forest Rocky Mountain Sub-alpine Mesic Spruce-Fir Forest and Rocky Mountain Sub-alpine-Montane Limber-Bristlecone
Sub-alpine grassland (1)	Southern Rocky Mountain Montane-Sub-alpine Grassland
Texas Oak Woodland (2)	Cold Deciduous Woodland Temperate Broad-leafed Evergreen Shrubland
Texas Pinyon-Juniper (1)	Round Crowned Temperate or Subpolar Needle-leaved Evergre Woodland

PNVT (Number of Land Cover Types)

Urban and agricultural area (7)	Agriculture Crop – Warm Season Cropland (irrigated, row, herbaceous, etc.) Developed, Medium - High Intensity Developed, Open Space - Low Intensity Improved/Introduced Pasture – Warm Season Residential/ Industrial
Water (5)	Lake/Reservoir Open Water Pond Riverine Water
Wetland/cienega (4)	North American Arid West Emergent Marsh Rocky Mountain Alpine Wet Meadow Western Great Plains Saline Depression Wetland Wetland

Appendix 2-B: Descriptions of potential natural vegetation types (PNVTs).

Alpine and Tundra – Alpine conditions begin around 10,600 ft. Alpine areas are typically barren with sparse vegetation including grasses, forbs, lichens and low shrubs. Unstable substrates, exposure to high winds, and short growing season make it difficult for plants to establish and grow in these areas. Barren areas include rocky outcroppings, scree slopes, and open fell-fields. Open fell-fields may include the following species: mountain sandwort (*Arenaria capillaries*), black and white sedge (*Carex albonigra*), Payson's sedge (*Carex paysonis*), Ross's avens (*Geum rossii*), Bellardi bog sedge (*Kobresia myosuroides*), twinflower sandwort (*Minuartia obtusiloba*), Asian forget-me-not (*Myosotis asiatica*), nailwort (*Paronychia pulvinata*), wherry (*Phlox pulvinata*), creeping sibbaldia (*Sibbaldia procumbens*), and moss campion (*Silene acaulis*). Within the alpine region, tundra can be found on gradual to moderate slopes, flat ridges, valleys, and basins, where there is fairly stable soil. The tundra system is typically characterized by low-growing, perennial graminoids and forbs. Rhizomatous, sod-forming sedges are the dominant graminoids, and prostrate and mat-forming plants with thick rootstocks or taproots characterize the forbs. Dominant species include sagebrush (*Artemisia arctica*), sedges (*Carex spp.*), tufted hairgrass (*Deschampsia caespitosa*), fescue grasses (*Festuca spp.*), Ross's avens (*Geum rossii*), Bellardi bog sedge (*Kobresia myosuroides*), wherry (*Phlox pulvinata*), und alpine clover (*Trifolium dasyphyllum*).

Aspen Forest and Woodland – Aspen forest and woodlands are found in montane and sub-alpine zones at elevations ranging from approximately 5,000 to10,000 ft., but occasionally at lower elevations in some areas. These upland forests and woodlands are dominated by quaking aspen (*Populus tremuloides*) and may or may not have a significant conifer component, depending upon successional status. The understory structure may have shrubs and an herbaceous layer, or just an herbaceous layer. The herbaceous layer may be dense or sparse, dominated by graminoids or forbs. Some of the species typically found associated with aspen include Arizona peavine (*Lathyrus arizonica*), meadow rue (*Thalictrum fendleri*), deer's ears (*Swertia radiata*), yarrow (*Achillea lanulosa*), violet (*Viola canadensis*), paintbrush (*Castilleja* spp.), arnica (*Arnica montanum*), and several grasses and sedges (*Poa spp.* and *Carex* spp.). Distribution of this PNVT is limited by several factors including soil type, adequate soil moisture required to meet its high evapotranspiration demand, the length of the growing season or low temperatures, and major disturbances that clear areas of vegetation and stimulate root sprouting and colonization.

Barren – Areas where there is less than approximately 15% vegetation cover and accumulation of earthen materials.

Desert Communities – This PNVT spans several types of desert communities, and desert provinces including the Sonoran, Chihuahuan, Great Basin and Mojave. Vegetation types and density will vary with geographic location, precipitation, and topography. Some areas within this PNVT may be barren with an abundance of sand, rock, gravel, scree or tallus. Other areas may have sparse to dense vegetation cover that includes succulent species, desert grasses, desert scrub, and some herbaceous cover. Some species occurring in desert communities include: catclaw acacia (*Acacia greggii*), triangleleaf bursage (*Ambrosia deltoidea*), white bursage (*Ambrosia dumosa*), mesquite (*Prosopis* spp.), desert ironwood (*Olneya tesota*), saltbush (*Atriplex* spp.), cresosote (*Larrea tridentate*), iodine bush (*Allenrolfea occidentalis*), splitleaf brickellia (*Brickellia laciniata*), desert broom (*Baccharis sarothroides*), desert willow (*Chilopsis linearis*), Apache plume (*Fallugia paradoxa*), cheesebush (*Hymenoclea salsola*), barrel cactus (*Ferocactus* spp.), hedgehog cacti (*Echinocereus spp.*), cholla and prickly pear (*Opuntia* spp.) saguaro (*Carnegia gigantean*), salt grass (*Distichlis spicata*), rice grasses (*Oryzopsis* spp.), and dropseed grasses (*Sporobolus* spp.).

Disturbed/Altered – Areas that are barren or have relatively low vegetation cover due to some form of human alteration or management regime.

Gallery Coniferous Riparian Forest – Found at montane to sub-alpine elevations (5,000 to 11,000 ft) in the Rocky Mountains and Sierra Madre Occidental, this "canyon bottom forest" system contains many of the woody species that occur in the conifer and aspen woodlands adjacent to montane streams. This PNVT experiences periodic flooding and high water tables. Dominant tree species typically include sub-alpine fir (*Abies lasiocarpa*), Engelmann spruce (*Picea engelmannii*), Douglas-fir (*Pseudotsuga menziesii*), blue spruce (*Picea pungens*), quaking aspen (*Populus tremuloides*), narrowleaf cottonwood (*Populus angustifolia*), bigtooth maple (*Acer gradidentatum*); box elder (*Acer negundo*), alder (*Alnus oblongifolia*), willows (*Salix* spp.), Gambel oak (*Quercus gambelii*), Ponderosa pine (*Pinus ponderosa*), and Rocky Mountain juniper (*Juniperus scopulorum*).

Great Basin / Colorado Plateau Grassland and Steppe – In general, this PNVT is found at lower elevations with vegetation coverage consisting of mostly grasses and interspersed shrubs. Grass species may include but are not limited to: Indian ricegrass (*Achnatherum hymenoides*), threeawn spp. (*Aristida* spp.), blue grama (*Bouteloua gracilis*), fescue spp. (*Festuca* spp.), needle and thread grass (*Hesperostipa comata*), spike fescue (*Leucopoa kingii*), *Muhlenbergia* spp., James' galleta (*Pleuraphis jamesii*), and Sandberg bluegrass (*Poa secunda*). Shrub species may include but are not limited to: sagebrush (*Artemesia tridentate* spp.), saltbush (*Atriplex* spp.), *Ephedra*, snakeweed (*Gutierrezia*), winterfat (*Krascheninnikovia lanata*), one-seeded juniper (*Juniperus monosperma*), and wax currant (*Ribes cereum*).

Great Plains Grassland -- This PNVT is characterized by mixed grass to tall grass prairie found on moderate to gentle slopes. Rain, temperature and soils limit this PNVT to lower elevations. This PNVT is mostly dominated by one or some of the following species: big bluestem (*Andropogon gerardii*), little bluestem (*Schizachyrium scoparium*), mountain muhly (*Muhlenbergia montana*), green needlegrass (*Nassella viridula*), western wheatgrass (*Pascopyrum smithii*), sand dropseed (*Sporobolus cryptandrus*), blue grama (*Bouteloua gracilis*), needle and thread grass (*Hesperostipa comata*), or New Mexico feathergrass (*Hesperostipa neomexicana*). This PNVT may also include areas that are dominated by low cover grasses and forbs.

Interior Chaparral – This PNVT is typically found on mountain foothills and lower slopes where low-elevation desert landscapes transition into wooded evergreens. Interior chaparral consists of mixed shrub associations including but not limited to the following species: Manzanita spp. (*Arctostaphylos* spp.), crucifixion thorn (*Canotia holacantha*), desert ceanothus (*Ceanothus greggii*), mountain mahogany (*Cercocarpus montanus*), little-leaved mountain mahogany (*Cercocarpus intricatus*), Antelope bushes (*Purshia* spp.), silktassles (*Garrya spp.*), Stansbury cliffrose (*Purshia stansburiana*), shrub live oak (*Quercus turbinella*), and sumacs (*Rhus* spp.)

Madrean Encinal Woodland – Found in the Madrean Province, this PNVT occurs on foothills, canyons, bajadas and plateaus between the semi-desert grasslands and Madrean pine-oak woodlands. This PNVT is dominated by Madrean evergreen oaks such as Arizona white oak (*Quercus arizonica*), Emory oak (*Quercus emoryi*), gray oak (*Quercus grisea*), Mexican blue oak (*Quercus oblongifolia*), and Toumey oak (*Quercus toumeyi*). Madrean pine, Arizona cypress, pinyon and juniper trees and interior chaparral species may be present, but do not co-dominate. The ground cover is dominated by warm-season grasses such as threeawns (*Aristida* spp.), blue grama (*Bouteloua gracilis*), sideoats grama (*Bouteloua curtipendula*), Rothrock grama (*Bouteloua rothrockii*), Arizona cottontop (*Digitaria californica*), plains lovegrass (*Eragrostis intermedia*), curly-mesquite (*Hilaria belangeri*), green sprangletop (*Leptochloa dubia*), muhly grasses (*Muhlenbergia* spp.), or Texas bluestem (*Schizachyrium cirratum*).

Madrean Pine-Oak Woodland – Found in the Madrean province, this PNVT is dominated by open to closed canopy of evergreen oaks such as Arizona white oak (*Quercus arizonica*), alligator juniper (*Juniperus deppeana*), Chihuahua pine (*Pinus leiophylla*) and other various pines with a grassy understory. Madrean pine-oak woodlands usually occupy foothills and mountains ranging from approximately 4000 to 7000 ft. in elevation. Climate generally consists of mild winters and wet summers with mean annual precipitation ranging from about 10 to 25 inches; half of the precipitation typically occurs in summer, with the remainder occurring during the winter and spring.

scattered conifers and possibly some quaking aspen (Populus tremuloides). Other sites can be dominated by a

Mixed Conifer Forest – This PNVT spans a variety of dominant and co-dominant species in both dry and mesic environments in the Rocky Mountain and Madrean Provinces. In the Rocky Mountains, montane conifer forests may be found at elevations between 5,000 and 10,000 ft., situated between ponderosa pine, pine-oak, or pinyon-juniper woodlands and spruce-fir or sub-alpine conifer forests. Dominant and co-dominant vegetation varies in elevation and moisture availability. In the lower and drier elevation portions within this PNVT, Gambel oak (*Quercus gambelii*) and ponderosa pine (*Pinus ponderosa*) may co-dominate. In higher and more mesic areas ponderosa pine may co-dominate with Douglas fir (*Pseudotsuga menziesii*) and white fir (*Abies concolor*). Other vegetation that may be present but does not co-dominate in these higher and mesic areas include Englemann spruce (*Picea engelmannii*) and Colorado blue spruce (*Picea pungens*). In the Madrean Province, this PNVT can be characterized by large and small-patch forests and woodlands dominated by Douglas fir or white fir with Madrean oaks such as silverleaf oak (*Quercus hypoleucoides*) and netleaf oak (*Quercus rugosa*). The understory vegetation is comprised of a wide variety of shrubs, grasses, graminoids (sedges, etc.), and forbs; the compositions depends on soil type, aspect, elevation, disturbance history and other factors.

Montane Grassland – This PNVT is typically found at sub-alpine elevations (9,000 ft. and higher) on gentle to moderate gradient slopes. Soils are usually moist throughout the year. Dominant vegetation cover includes forbs with some graminoids. Common species found in this PNVT include but are not limited to: fleabane spp. (*Erigeron* spp.), asters (*Asteraceae* spp.), bluebells (*Mertensia* spp.), *Penstimon* spp., lupine spp. (*Lupinus* spp.) and goldenrods (*Solidago* spp.).

Montane Willow Riparian Forest – This PNVT stretches along various elevational gradients from lower elevations (3,500 ft.) in mountain canyons and valleys to higher mountainous elevations (10,000ft.). At lower elevations this PNVT can be found along perennial and seasonally intermittent streams. Here, the dominant woody vegetation includes cottonwood spp. (*Populus* spp.), Arizona sycamore (*Platanus wrightii*), Arizona Walnut, (*Juglans major*), velvet ash (*Fraxinus velutina*), and soapberry (*Sapindus saponaria*). Shrubs include willow spp. (*Salix* spp.), cherry (*Prunus* spp.) and Arizona alder (*Alnus oblongifolia*). At higher elevations, this PNVT is found along streambanks, seeps, fens, and isolated springs. At higher elevations, this PNVT are shrub and herb dominated. Dominant shrubs include alder spp. (*Alnus* spp.), birch spp. (*Betula* spp.), redosier dogwood (*Cornus sericea*), and a variety of willow spp. (*Salix* spp.).

Oklahoma Oak woodland – This PNVT can be found on portions of Region 3 National Grasslands. It is dominated by blackjack oak (*Q. marilandica*) and post oak (*Q. stellata*) with a savanna-like structure at the boundaries with the tall grass prairie and denser canopies occurring away from the forest grassland transition. This woodland type occurs throughout the Great Plains region on xeric sites with sandy soils.

Pinyon-juniper Woodland – Mostly found on lower slopes of mountains and in upland rolling hills at approximately 4,500 to 7,500 ft. in elevation. Most common pinyon pine is the Colorado pinyon (*Pinus edulis*), with singleleaf pinyon (*Pinus monophylla*) occurring in limited areas. One-seed juniper (*Juniperus monosperma*) is most common in Arizona and New Mexico; however, there are areas with Utah juniper (*Juniperus osteosperma*) and Rocky Mountain juniper (*Juniperus scopulorum*). In addition, annual and perennial grasses and graminoids, forbs, half-shrubs and shrubs can be found beneath the woodland overstory.

Ponderosa Pine – The ponderosa pine forest is widespread in the Southwest occurring at elevations ranging from 6,000-9,000 ft on igneous, metamorphic, and sedimentary parent soils with good aeration and drainage, and across elevational and moisture gradients. The dominant species in this system is Ponderosa pine (*Pinus ponderosa*). Other trees, such as Gambel oak (*Quercus gambelii*), Douglas-fir (*Pseudotsuga menziesii*), pinyon pine (*Pinus edulis*), and juniper spp. (*Juniperus* spp.) may be present. There is typically a shrubby understory mixed with

grasses and forbs, although this type sometimes occurs as savannah with extensive grasslands interspersed between widely spaced clumps or individual trees. This system is adapted to drought during the growing season, and has evolved several mechanisms to tolerate frequent, low intensity surface fires.

Sagebrush Shrubland -- This PNVT is dominated by big sagebrush (*Artemisia tridentata*) and ranges from the state of Washington east to the Dakotas, and south as far as Arizona and New Mexico. Within the southwest sagebrush shrubland primarily occurs in northern Arizona and northwestern New Mexico adjacent to Great Basin grassland and pinyon juniper woodland PNVTs. While big sagebrush is the dominant species other shrubs such as broom snakeweed and shadscale (*Atriplex confertifolia*) are common, as are grassland species such as blue grama (*Bouteloua gracilis*). Shrubland sites in the southwest are usually found on deep well-drained valley bottom soils between 4,800 and 5,800 ft. with precipitation ranging between 10 to 18 inches per year.

Semi-desert Grassland – Semi-desert grassland occurs throughout southeastern Arizona and southern New Mexico at elevations ranging from 3,000 to 4,500 ft. These grasslands are bounded by Sonoran or Chihuahuan desert at the lowest elevations and woodlands or chaparral at the higher elevations. Species composition and dominance varies across the broad range of soils and topography that occur within the two states. Dominant grassland associations/types are black grama (*Bouteloua eriopoda*) grassland, blue grama (*Bouteloua gracilis*) grassland, tobossa (*Hilaria mutica*) grassland, giant sacaton (*Sporobolus wrightii*) grassland, mixed native perennial grassland, and non-native perennial grassland. Shrubs also occupy these grasslands and their abundance and species composition also varies.

Shinnery Oak Woodland – This PNVT is can be found on portions of Region 3 National Grasslands. This PNVT is found in the western regions of the Great Plains on primarily sandy soils. The dominant vegetation type is shinnery oak also known as Harvard oak (*Quercus harvardii*). Other vegetation that may be present includes a variety of grasses such as bluestems (*Andropogon gerardi*), grama species (*Bouteloua* spp.), and sand dropseed (*Sporobolus cryptandrus*). Also may be present may be present are yucca spp. (*Yucca* spp.); mesquite species (*Prosopis* spp.); catclaw acacia (*Acacia greggii*), and sand sage (*Artemesia filifolia*) and other vegetation.

Spruce-fir Forest – Also known as sub-alpine conifer forests, spruce-fir forests range in elevation from 9,000 to 11,500 ft. along a variety of gradients including gentle to very steep mountain slopes. Englemann spruce (*Picea engelmannii*) and sub-alpine fir (*Abies lasiocarpa*) or corkbark fir (*Abies lasiocarpa* var. *lasiocarpa*) dominate this PNVT either mixed or alone. Douglas-fir (*Pseudotsuga menziesii*) along with mixed conifer and quaking aspen (*Populus tremuloides*) stands may also be present in this system for long periods without regeneration. Herbaceous species may include but are not limited to red baneberry (*Actaea rubra*), starry false Solomon's seal (*Maianthemum stellatum*), fleabane (*Erigeron eximius*), blackberry (*Rubus pedatus*), and sub-alpine lupine (*Lupinus arcticus* spp. *Subalpinus*). Natural disturbances in this PNVT are blow-downs, insect outbreaks and stand replacing fires.

Sub-alpine Grassland - Also referred to as montane grasslands, this system occurs at elevations ranging from 8,000-11,000 ft., and often harbors several plant associations with varying dominant grasses and herbaceous species. Such dominant species may include Parry's oatgrass (*Danthonia parryi*), Arizona fescue (*Festuca arizonica*), Thurber's fescue (*Festuca thurberi*), pine dropseed (*Blepharoneuron tricholepis*), Kentucky bluegrass (*Poa pratensis*), small camas (*Camassia quamash*), various sedges (*Carex* spp.), shooting star (*Dodecatheon jeffreyi*), fowl manna grass (*Glyceria striata*), Sierra rush (*Juncus nevadensis*), Rocky Mountain iris (*Iris missouriensis*), Parry's bellflower (*Campanula parryi*), California false hellebore (*Veratrum californicum*), and bulrush spp. (*Scirpus* and/or *Schoenoplectus* spp). Trees may occur along the periphery of the meadows, which may include southwestern white pine (*Pinus strobiformis*), Engelmann spruce (*Picea engelmannii*), and sub-alpine fir (*Abies lasiocarpa*). Some shrubs may also be present. These meadows are seasonally wet, which is closely tied to snowmelt. They typically do not experience flooding events.

Texas Oak Woodland – This PNVT can be found on small portions of Region 3 National Grasslands. This PNVT includes the Harvard oak or shinnery oak (*Quercus harvardii*) shrubland alliance, honey mesquite (*Prosopis glandulosa*) woodland alliance, and post oak-black jack oak (*Quercus stellata – Quercus merilandica*) woodland alliances.

Texas Pinyon-juniper Woodland – This can be found on small portions of Region 3 National Grasslands. This PNVT includes the following species: ashe juniper (*Juniperus ashei*), alligator juniper (*Juniperus deppeana*), one-

seed juniper (*Juniperus monosperma*), red berry juniper (*Juniperus erythrocarpa*), pinyon pine (*Pinus edulis*), and a few oak spp. (Quercus spp.)

Urban and Agricultural Area – Dominated by urban development and land used for agricultural purposes.

Water – Areas with water including reservoirs, rivers, and streams.

Wetland/Cienega – This PNVT is associated with perennial springs or headwater streams where groundwater intersects the surface and creates pools of standing water, sometime with channels flowing between pools. Often soils in the area are highly saline. Distribution and types of vegetation vary due to a gradient in saturated soils and salinity. Some vegetation types found in wetland/cienegas include salt grass (*Distichlis spicata*), yerba mansa (*Anemopsis californica*), and sacaton in more saline areas; in saturated soils are rushes, sedges, flat sedges and spike rushes and deep pools support a variety of aquatic vegetation. This PNVT also includes high elevation (3,500 – 11,000 ft.) meadows with subsurface flows dominated by herbaceous cover.

Chapter 3:

Ecological and Biological Assessments Across Major Landowners in Arizona and New Mexico

In

Ecological and Biological Diversity of National Forests in Region 3

Bruce Vander Lee, Ruth Smith, and Joanna Bate The Nature Conservancy



SAVING THE LAST GREAT PLACES ON EARTH

Table of Contents

List of Tables	
List of Figures	
Introduction	
I. Potential Natural Vegetation Types	3-4
II. Distribution and Condition of Grasslands	
III. Distribution of Stream Reaches with Native Fish Occurrences	3-11
IV. Ecoregional Assessments and Conservation Areas	3-16
Discussion	3-19
References	

List of Tables

Table 3-1. Approximate area (in acres) of potential natural vegetation types (PNVTs) in Arizona and New Mexico across major landowners. The Other landowner category in this table includes: Bureau of Reclamation, non-federal parks, Valle Calderas National Preserve, county lands, Department of Energy, USDA Research, State Game and Fish, and unnamed lands. USFS Region 3 National Grasslands in New Mexico, Oklahoma and Texas were not included in this analysis. Data used to generate this table came from The Southwest Regional Gap Analysis Program (SWReGAP) and the landownership GIS-based layer. Note that accuracy testing has not been conducted for SWReGAP data. See Chapter 2 for further information regarding these datasets
Table 3-2. Approximate area (in acres) of potential natural vegetation types (PNVTs) across 11 Region 3 National Forests in Arizona and New Mexico. Region 3 National Grasslands in New Mexico, Oklahoma and Texas were not included in this analysis. Data used to generate this table included The Southwest Regional Gap Analysis Program (SWReGAP) and the landownership GIS-based layer. Note that SWReGAP data have not been tested for accuracy and is derived from remote sensing; therefore, analyses at the individual National Forest scale may be inaccurate. See Chapter 2 for further information regarding these datasets 3-7
Table 3-3. Area (acres) identified as low elevation (<5000 feet) historic grasslands (Schussman and Gori 2004) for nine major landowners and seven National Forests in Arizona and parts of New Mexico that fall within the Apache Highlands Ecoregion. Grassland areas are based on all identified historic grasslands areas, even if the current condition was not determined
Table 3-4. Current condition of low elevation (< 5000 feet) grasslands for nine landowner categories and seven National Forests in Arizona and parts of New Mexico that fall within the Apache Highlands Ecoregion. Areas with undetermined current condition are not listed or included in percentage calculations.3-10
Table 3-5. Approximate length (miles) of stream reaches with varying numbers of native fish species occurrences (1-9) for nine major landowner categories and six National Forests in Arizona. Native fish occurrences in stream reaches were determined based on occurrence information from 1975 and later

Table 3-6. Overlap between conservation areas from eight ecoregional assessments with major landowners and 11 National Forests in Arizona and New Mexico. 3-19

List of Figures

Figure 3-1. Stream reaches with occurrences of a varying number of native fish species (1-9) in Arizona.	3-13
Figure 3-2. Approximate length (miles) of stream reaches with varying numbers of native fish species occurrences (1-9) for the three landowners (Forest Service, tribal, and private) with the most miles of stream with native fish occurrences	3-15
Figure 3-3. Conservation areas from eight ecoregional assessments in Arizona and New Mexico showing overlap with National Forest boundaries	3-18

Introduction

Within Arizona and New Mexico, the US Forest Service (USFS) Region 3 National Forests include a broad range of ecological components, including a large diversity of vegetation systems, ranging along elevational gradients from deserts to alpine/tundra, and the species that depend on these systems. In addition, many important aquatic and riparian systems, some of the most threatened in the nation, occur on Region 3 National Forests. While these important ecological systems and species are distributed across many landowners in the Southwest, Region 3 National Forests contain relatively large proportions of certain systems and species. Identifying these systems and species may be useful in planning efforts that focus on ensuring ecological sustainability across the region.

In this chapter, existing regional (Arizona and New Mexico) scale assessment information was used to highlight the ecological importance of Region 3 National Forests within the context of major landowners in Arizona and New Mexico. Additionally, important ecological components of individual National Forests were identified. Four existing regional-scale assessments were used to examine the ecological diversity and conservation opportunities on Region 3 National Forests relative to other landowners. These include assessments relating to the distribution of potential natural vegetation types (PNVTs), distribution and condition of grasslands, distribution of native fish occurrences, and the distribution of conservation areas identified through ecoregional assessments. A fifth data source, the R3 Species Database, contains species diversity information specific to Region 3 National Forests and was used to compare and highlight animal and plant diversity amongst Region 3 National Forests.

I. Potential Natural Vegetation Types

The relative distribution of potential natural vegetation types in Arizona and New Mexico across the various major landowners was assessed. (Refer to Chapter 2, Appendix 2-A and 2-B for a listing and descriptions of PNVTs). Total acreage of each PNVT was also compared amongst the 11 Region 3 National Forests lands in Arizona and New Mexico. Region 3 National Grasslands in New Mexico, Oklahoma and Texas were not included in either of these analyses.

To conduct these analyses two geo-spatial datasets (described in detail in Chapter 2) were utilized:

 The Southwest Regional Gap Analysis Project (SWReGAP; USGS National Gap Analysis Program 2004). The SWReGAP data are a geo-spatial vegetation dataset based on multi-season data from satellite imagery (Landsat ETM+) and digital elevation models (DEM) from 1999-2001. Ecosystem cover types from SWReGAP were aggregated and cross-walked to PNVTs (see Chapter 2, Appendix 2-A for cross-walk details). Although the accuracy of SWReGAP data have not been assessed, the dataset serves as the most recent and complete data source for all of Arizona and New Mexico at the time of this analysis. Furthermore, because SWReGAP is built upon remote sensing data, inaccuracies are likely to be found when used at finer spatial scales. Therefore, SWReGAP data may be best suited for regional assessments rather than for project planning or district level analyses.

2) The second dataset used was the landownership GIS-based layer. This data layer was generated from information from the Arizona Land Resource Information Service (http://www.land.state.az.us/alris/index.html) and the New Mexico Resource Geographic Information System Program (http://rgis.unm.edu/). Major landowner categories included in this data layer were: Bureau of Land Management, Department of Defense, National Park Service, private, State Trust, tribal, US Fish and Wildlife Service, USDA Forest Service, and other (which included Bureau of Reclamation, non-federal Parks, Valle Calderas National Preserve, County Lands, Department of Energy, USDA Research, State Game and Fish, and unnamed lands).

Results indicate that Region 3 manages the highest relative proportions of nine of the 25 PNVTs analyzed (36%) across all major landowners in Arizona and New Mexico. These nine PNVTs and the proportions that Region 3 Forests collectively manage for include: aspen forest and woodland (64%), interior chaparral (43%), Madrean encinal woodland (42%), Madrean pine-oak woodland (59%), mixed conifer forest (68%), montane grasslands (47%), ponderosa pine forest (63%), spruce-fir forest (58%) and sub-alpine grasslands (52%; Table 3-1).

Results also demonstrate the diversity and distribution of PNVTs across Region 3 National Forests, and identify which Forests manage large proportions of certain PNVTs within Region 3 (Table 3-2). For example, the Carson National Forest manages the largest proportion of aspen forest and woodlands (35%), gallery coniferous riparian forests (100%), montane grasslands (97%), spruce-fir conifer forests (49%), sub-alpine grasslands (37%), and wetland/cienegas (84%) across all Region 3 Forests. The Cibola National Forest (not including the National Grasslands in New Mexico, Oklahoma or Texas) has the largest proportion of Great Plains grasslands (61%), mixed-broadleaf deciduous riparian forests (34%), and pinyon-juniper woodland (21%). The Coconino National Forest contains the largest proportion of alpine/tundra (80%) and Great Basin/Colorado Plateau grassland and steppe (23%). The Coronado manages 26% of the Madrean encinal found on Region 3 National Forests. The Gila manages the largest proportion (30%) of ponderosa pine forests. The Kaibab National Forest manages 50% of the sagebrush shrubland on Region 3 lands. The Santa Fe National Forest contains the largest proportion of mixed conifer forests (32%) across Region 3. The Tonto National Forest manages the largest proportion of cottonwood willow riparian forests (41%), desert communities (76%), interior chaparral (40%), Madrean pine-oak (41%), montane willow riparian forests (20%), and semi-desert grasslands (37%) on Region 3 Forests. As discussed earlier, these results are based on SWReGAP data that may not be inaccurate at Forest level spatial analyses.

Table 3-1. Approximate area (in acres) of potential natural vegetation types (PNVTs) in Arizona and New Mexico across major landowners. The Other landowner category in this table includes: Bureau of Reclamation, non-federal parks, Valle Calderas National Preserve, county lands, Department of Energy, USDA Research, State Game and Fish, and unnamed lands. USFS Region 3 National Grasslands in New Mexico, Oklahoma and Texas were not included in this analysis. Data used to generate this table came from The Southwest Regional Gap Analysis Program (SWReGAP) and the landownership GIS-based layer. Note that accuracy testing has not been conducted for SWReGAP data. See Chapter 2 for further information regarding these datasets.

Potential Natural Vegetation Type	US Forest Service	Bureau of Land Management	Department of Defense	National Park Service	Private	State Trust	Tribal	US Fish and Wildlife Service	Other
Alpine/Tundra	1,600	0	0	0	6,100	0	0	0	0
Aspen Forest and Woodland	335,900	500	0	3,400	93,200	2,200	75,900	0	11,600
Barren	0	26,900	13,000	100	35,900	14,900	196,400	2,100	300
Cottonwood Willow Riparian Forest	19,500	74,800	14,900	7,100	219,500	55,600	389,000	28,500	11,000
Desert Communities	1,018,300	8,593,300	3,537,800	1,321,000	3,418,000	3,340,700	3,429,500	1,583,200	252,800
Disturbed/Altered	83,300	9,200	600	6,000	218,200	37,200	47,800	5,600	400
Gallery Coniferous Riparian Forest	100	0	0	0	1,100	0	100	0	0
Great Basin/ Colorado Plateau Grassland and Steppe	684,400	2,853,400	23,000	572,300	5,695,500	2,599,300	12,175,500	43,200	18,500
Great Plains Grassland	316,800	1,270,300	29,000	10,000	16,055,000	3,158,400	181,000	14,100	11,400
Interior Chaparral	1,345,900	414,600	33,800	31,300	590,500	350,800	333,100	6,400	11,000
Madrean Encinal Woodland	2,736,200	518,800	151,400	34,400	1,259,800	609,300	1,165,200	14,800	2,200
Madrean Pine-Oak Woodland	831,900	20,200	1,700	5,000	89,200	30,100	438,400	100	200
Mixed Broad Leaf Deciduous Riparian Forest	42,600	36,200	5,000	4,200	115,800	17,300	65,500	7,900	4,300
Mixed Conifer Forest	1,216,300	33,900	2,700	43,500	225,900	13,800	191,000	1,000	52,000
Montane Grassland	17,200	0	0	0	16,900	0	2,300	0	0
Montane Willow Riparian Forest	17,300	14,400	800	600	42,800	11,500	12,100	100	4,100
Pinyon-Juniper Woodland	3,375,200	2,872,700	22,300	556,700	4,442,500	1,505,300	5,647,800	19,000	51,600
Ponderosa Pine Forest	5,835,300	112,500	16,400	94,200	1,408,400	147,000	1,588,900	900	44,100
Sagebrush Shrubland	134,500	685,200	1,600	66,300	642,100	184,700	977,200	21,200	11,700
Semi-desert Grassland	1,642,300	8,013,000	1,463,300	99,000	7,996,600	5,914,600	951,900	321,000	185,000
Spruce-fir Forest	355,200	35,000	1,000	7,000	128,200	2,300	72,000	300	10,000
Sub-alpine Grasslands	311,700	13,900	200	2,500	183,400	10,700	55,700	0	27,000
Urban/Agriculture	20,800	35,100	49,200	2,300	4,119,500	219,000	334,900	5,600	23,900
Water	25,300	25,000	2,300	79,100	122,000	900	38,100	15,600	55,500
Wetland/Cienega	8,900	9,500	200	400	35,000	7,100	6,800	2,900	1,100

Table 3-2. Approximate area (in acres) of potential natural vegetation types (PNVTs) across 11 Region 3 National Forests in Arizona and New Mexico. Region 3 National Grasslands in New Mexico, Oklahoma and Texas were not included in this analysis. Data used to generate this table included The Southwest Regional Gap Analysis Program (SWReGAP) and the landownership GIS-based layer. Note that SWReGAP data have not been tested for accuracy and is derived from remote sensing; therefore, analyses at the individual National Forest scale may be inaccurate. See Chapter 2 for further information regarding these datasets.

Potential Natural Vegetation	Apache-	G	Cibola (Mt.	<i>a</i> .	<i>a</i> 1	C.1	T Z (] 1		D (1)	Santa	T (
Type	Sitgreaves	Carson	Districts)	Coconino	Coronado	Gila	Kaibab	Lincoln	Prescott	Fe	Tonto
Alpine/Tundra	0	300	0	1,200	0	0	0	0	0	0	0
Aspen Forest and Woodland	29,000	118,400	13,500	18,300	6,600	90,300	7,700	6,100	0	46,000	100
Barren	0	0	0	0	0	0	0	0	0	0	0
Cottonwood Willow Riparian	0	200	1 000	200	5 200	0	0	1 000	200	2 (00	7 000
Forest	0	300	1,000	200	5,300	0	0	1,000	200	3,600	7,900
Desert Communities	800	0	19,900	23,000	173,800	4,700	11,000	3,200	10,100	0	771,900
Disturbed/Altered	3,000	3,800	100	10,400	200	9,200	10,300	3,200	500	36,600	5,900
Gallery Coniferous Riparian Forest	0	100	0	0	0	0	0	0	0	0	0
Great Basin/ Colorado Plateau											
Grassland and Steppe	62,500	51,200	113,400	159,400	13,900	115,900	100,600	1,200	13,900	43,000	9,400
Great Plains Grassland	0	25,000	191,900	0	0	0	0	19,800	0	80,200	0
Interior Chaparral	18,000	32,800	9,500	76,800	151,400	48,800	19,500	53,200	368,400	23,400	543,900
Madrean Encinal Woodland	275,300	0	18,900	219,600	723,900	396,500	500	331,600	370,200	100	399,700
Madrean Pine-Oak Woodland	16,600	0	600	29,700	139,200	32,100	2,900	162,200	103,500	300	344,800
Mixed Broad Leaf Deciduous											
Riparian Forest	100	2,300	14,300	300	800	200	0	8,900	400	5,400	9,800
Mixed Conifer Forest	146,300	189,500	74,100	31,000	26,800	157,200	70,600	123,100	0	392,700	5,100
Montane Grassland	0	16,600	0	0	0	0	0	100	0	500	0
Montane Willow Riparian Forest	2,500	2,000	2,700	3,100	3,600	1,500	0	5,700	3,300	600	6,200
Pinyon-Juniper Woodland	381,700	278,200	724,800	290,000	100	578,300	640,100	70,800	138,400	269,600	3,300
Ponderosa Pine Forest	926,400	408,000	508,900	814,600	65,400	1,754,600	555,100	68,500	98,400	505,400	130,100
Sagebrush Shrubland	700	58,000	700	100	0	200	67,200	0	0	7,800	0
Semi-desert Grassland	74,100	200	41,000	106,800	406,300	47,900	6,800	204,000	146,500	100	608,600
Spruce-fir Forest	18,500	174,900	10,700	7,200	0	17,900	20,800	17,600	0	87,400	0
Sub-alpine Grasslands	56,800	113,900	1,600	31,900	0	10,200	26,800	14,600	0	55,800	0
Urban/Agriculture	1,200	2,900	1,200	6,700	300	200	1,700	100	1,600	500	4,400
Water	2,000	200	300	2,700	200	300	300	0	100	1,500	17,700
Wetland/Cienega	0	7,400	1,100	0	0	0	0	0	0	300	0

II. Distribution and Condition of Grasslands

The Arizona Statewide Grasslands Assessment (Schussman and Gori 2004, Gori and Enquist 2003) was used to summarize the extent of low elevation historic grasslands and their current condition by major landowners within Arizona and the portion of the Apache Highlands ecoregion that falls within New Mexico (See Chapter 2, Figure 2-1). The Mexico portion of the Grassland Assessment was not included in this analysis. In addition, grasslands on National Forests within the assessment area were summarized for each Forest. This included all of the Kaibab, Coconino, Prescott, Tonto, Apache-Sitgreaves, and Coronado National Forests in Arizona, and a small portion of the Gila National Forest in New Mexico.

The Grassland Assessment used a combination of expert mapping and intensive field verification and vegetation sampling to identify low elevation (< 5000 feet) historic grasslands in Arizona and determine their current condition. Montane grasslands were not included in the assessment. Current grassland condition was assessed based on relative dominance of native/non-native species, degree of encroachment by woody species, and erosion severity. Based on these factors, grasslands were assigned to five condition types: open native, restorable native, former, non-native, and transitional (see Chapter 2, Table 2-1, for detailed descriptions of these condition types). The current condition of grasslands in parts of the assessment area was not determined.

The extent and current condition of grasslands were determined for major landowners within the analysis area using landownership information from the Arizona Land Resource Information Service and the New Mexico Resource Geographic Information system. Detailed information about this data layer is provided in Chapter 2. For this analysis, areas were calculated for each major landowner as well as for each National Forest. It is important to note that the acreages calculated for National Forests in this section of the report which are based strictly on landownership, differ from acreages presented within the individual Forest chapters (Chapters 4-15), which are based on administrative boundaries and include lands owned by other landowners. Areas where current grassland conditions are undetermined are not included in percentages of grassland conditions by landowner.

The Grasslands Assessment identified over 26.6 millions acres of low elevation grasslands (< 5000 feet) within the analysis area (Table 3-3). Tribal lands, privately owned lands, and state trust lands contain the largest acreages of these grasslands. Nearly 2 million acres (7.5%) fall on National Forest lands. Within the National Forests, the Coronado, Coconino, and Apache-Sitgreaves National Forests have the largest acreages of low elevation grassland.

Overall, over 2.9 million acres (18.4%) of grasslands in the analysis area remain in open native condition (Table 3-4). Substantial portions of historic grasslands have experienced some shrub encroachment (restorable native, 37.6%), but can be restored to open native condition, while other portions (30.6%) have experienced significant shrub encroachment and probable conversion to shrubland (former grasslands). Compared to overall

conditions in the analysis area, grasslands on National Forests have higher proportions in open native (20.0%) and restorable native condition (58.5%), and lower proportions that have converted to shrublands (12.4%). The proportion of grasslands on National Forests dominated by non-native grasses is similar to the overall assessment area. However, nearly all non-native grasslands on National Forest occur on the Coronado National Forest, primarily due to the presence of Lehman (*Eragrostis lehmanniana*) and Boer (*Eragrostis chloromelas*) lovegrasses.

Table 3-3. Area (acres) identified as low elevation (<5000 feet) historic grasslands (Schussman and Gori 2004, Gori and Enquist 2003) for nine major landowners and seven National Forests in Arizona and parts of New Mexico that fall within the Apache Highlands Ecoregion. Grassland areas are based on all identified historic grasslands areas, even if the current condition was not determined.

		% of		% of Total
	Total	Assessment	Grassland	Grassland
Landowner	Acres	Area	Acres	Area
Bureau of Land Management	13,103,000	17.3	3,627,900	13.6
Department of Defense	2,848,700	3.8	59,500	0.2
US Fish and Wildlife Service	1,710,800	2.3	115,500	0.4
National Park Service	2,567,300	3.4	334,400	1.3
Other	304,300	0.4	21,500	0.1
Private	13,836,000	18.3	6,872,300	25.8
State Trust	9,789,400	12.9	5,460,800	20.5
Tribal	20,109,400	26.6	8,186,600	30.7
US Forest Service				
Apache-Sitgreaves N.F	2,013,200	2.7	347,000	1.3
Coconino N.F	1,831,300	2.4	365,100	1.4
Coronado N.F.	1,717,900	2.3	726,400	2.7
Gila N.F.	117,400	0.2	10,000	< 0.1
Kaibab N.F	1,541,900	2.0	153,300	0.6
Prescott N.F	1,254,100	1.7	271,600	1.0
Tonto N.F	2,865,400	3.8	119,100	0.4
US Forest Service Total	11,341,200	15.0	1,992,400	7.5
Total	75,610,100	100.0	26,670,900	100.0

					Grassland Co	ndition				
			Restora	ble						
	Open Native		Nativ	Native		er	Non-nat	ive	Transiti	onal
Landowner	Acres	%	Acres	%	Acres	%	Acres	%	Acres	%
Bureau of Land										
Management	404,500	12.2	1,101,300	33.1	1,569,800	47.2	18,800	0.6	234,800	7.1
Department of Defense	8,900	14.9	600	1.0	1,200	2.0	48,900	82.0	0	0.0
US Fish and Wildlife										
Service	3,100	2.7	13,000	11.3	3,800	3.3	95,600	82.8	0	0.0
National Park Service	1,400	1.0	6,400	4.5	131,000	91.9	2,500	1.8	1,200	0.8
Other	500	5.7	4,400	50.0	2,000	22.7	600	6.8	1,300	14.8
Private	1,230,700	23.4	1,862,100	35.4	1,210,700	23.0	646,000	12.3	313,100	5.9
State Trust	747,100	16.5	1,722,100	38.0	1,453,300	32.0	497,500	11.0	117,400	2.6
Tribal	220,100	25.3	317,000	36.4	324,000	37.2	0	0.0	10,500	1.2
US Forest Service										
Apache-Sitgreaves N.F	0	0.0	236,400	72.6	89,100	27.4	0	0.0	0	0.0
Coconino N.F	3,800	1.4	244,100	90.5	21,800	8.1	0	0.0	0	0.0
Coronado N.F.	180,200	24.8	317,500	43.7	75,700	10.4	153,000	21.1	0	0.0
Gila N.F.	9,000	90.0	0	0.0	1,000	10.0	0	0.0	0	0.0
Kaibab N.F	0	0.0	23,100	83.1	0	0.0	0	0.0	4,700	16.9
Prescott N.F	129,400	47.6	116,900	43.0	23,100	8.5	2,100	0.8	0	0.0
Tonto N.F	27,000	22.7	85,700	72.0	6,300	5.3	0	0.0	0	0.0
US Forest Service Total	349,400	20.0	1,023,800	58.5	217,100	12.4	155,100	8.9	4,700	0.3
Total	2,965,700	18.4	6,050,700	37.6	4,912,900	30.6	1,465,000	9.1	683,000	4.2

Table 3-4. Current condition of low elevation (< 5000 feet) grasslands for nine landowner categories and seven National Forests in Arizona and parts of New Mexico that fall within the Apache Highlands Ecoregion (from Schussman and Gori 2004, Gori and Enquist 2003). Areas with undetermined current condition are not listed or included in percentage calculations.

III. Distribution of Stream Reaches with Native Fish Occurrences

The Arizona Statewide Freshwater Assessment (Turner and List, *In Prep;* available at www.azconservation.org) was used to summarize the occurrence and distribution of stream reaches with native fishes across major landowners and National Forests in Arizona. This assessment was developed for use in regional planning and includes occurrence information for 33 native fish species. Point localities for each species from 1975 and later, obtained from a variety of sources (see Chapter 2 for more details), were mapped to perennial stream reaches on a 1:100,000 scale linear hydrography layer for Arizona. Native fish occurrences were mapped to stream reaches which approximate the bounds of currently occupied habitat. However, it is recognized that at finer scales these reaches may differ somewhat from current native fish distributions. These differences are addressed on a forest by forest basis in the individual Forest chapters (Chapters 4-15). At the large statewide scale of this analysis, this data set provides the most current and useful information available for understanding the distribution of important stream reaches for native fishes. This analysis includes only Arizona. However, a similar data set for New Mexico is currently being developed, and results from that analysis may be incorporated into this document when available.

The Freshwater Assessment includes a database that integrates the distribution of all 33 native fishes into a single data layer that represents number of native fish species with occurrences on stream reaches across Arizona. This information was used along with landownership information from the Arizona Land Resource Information Service and the New Mexico Resource Geographic Information system (detailed information about this geo-spatial data layer is provided in Chapter 2) to determine the distribution (number of stream miles) of stream reaches with varying levels of native fish richness by major landowners and for individual National Forests in Arizona. In areas where streams serve as the boundary between landowners for a distance greater than five miles, one-half of the length of that stream reaches with occurrences are provided in individual Forest chapters (Chapters 4-15).

Approximately 3,650 miles of stream reaches within Arizona have had occurrences of native fish species in the last 30 years, with the number of species with occurrences on stream reaches ranging from one to nine (Figure 3-1). Of major landowners in the state, the largest number of stream miles with native fish occurrences occurs on USFS lands, followed by Tribal and privately owned lands (Table 3-5). Together, these three landowner categories account for more than 75% of the stream miles with native fish occurrence in Arizona. While tribal lands tend to have more stream miles at low native species richness, National Forest lands tend to have the largest number of stream miles with high native fish richness (Figure 3-2). Overall, 50% of the stream miles with occurrences of five or more native fish species occur on Forest lands. Within National Forests, the Apache-Sitgreaves and Tonto National Forests have the majority of stream miles with native fish occurrences, including a large portion of the stream miles with occurrences of a large number of native fish species. However, the Coconino and Prescott National Forests also have noteworthy areas with occurrences of a high number of native fish species.

Of all native species in Arizona, fish may have suffered the largest losses (Minckley & Deacon, 1968; Williams and others 1985; Minckley & Rinne 1991; Olden & Poff 2005). Arizona has been ranked first among states in the proportion of native freshwater species at risk of extinction (Stein 2002). Olden and Poff (2005) documented substantial changes in the abundances of lower

Colorado River Basin species that occur on USFS lands in Region 3. For example, the following species have shown population declines: the Gila topminnow (36.8% decline), Apache trout (26.9% decline), speckled dace (16.5% decline), Gila chub (15.9% decline), and desert sucker (13.5% decline). However, some species have shown population increases, such as the longfin dace and Sonora (11.4% and 8.2%, respectively).

The causes of decline are many and have varied over time and space. Demands placed upon the region's limited water supplies are increasing as Arizona's population continues to grow, suggesting that activities occurring outside Forest boundaries could play an increasing role in the status of resources USFS is responsible for managing in a sustainable manner. Regional assessment data summarized here demonstrate the important role USFS plays in managing native fish habitat. Changes documented in native fish distribution combined with increasing pressure on limited water supplies indicate that native fish, watershed, and ground-water management may be an important focal area for comprehensive evaluation in forest plan revisions.

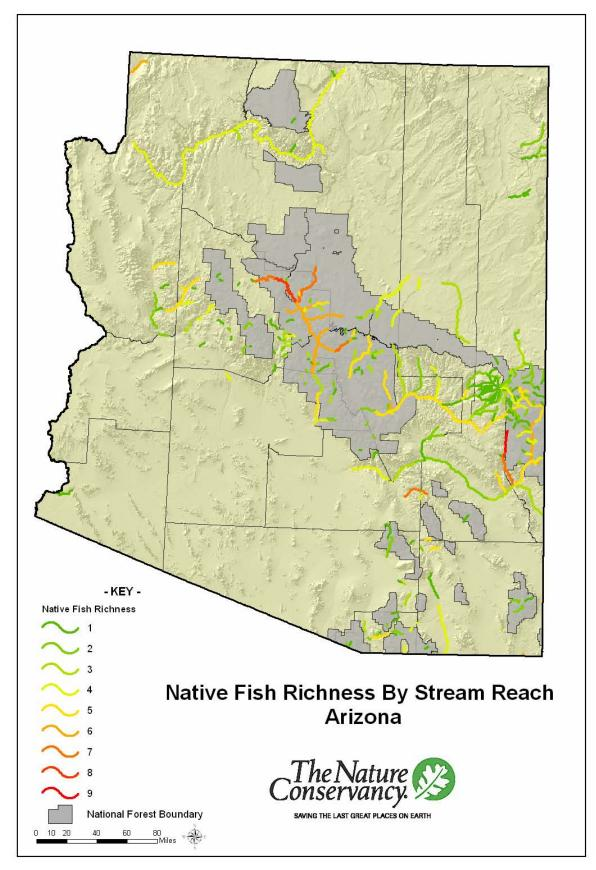


Figure 3-1. Stream reaches with occurrences of a varying number of native fish species (1-9) in Arizona.

		Native Fish Richness								
Landowner	1	2	3	4	5	6	7	8	9	Total
Bureau of Land Management	29	63	88	51	52	13	11	0	0	307
Department of Defense	0	4	0	0	0	0	0	0	0	4
US Fish and Wildlife Service	0	36	25	0	0	2	0	0	0	63
National Park Service	27	71	5	207	0	1	0	0	0	311
Other	1	5	9	19	2	0	5	0	0	41
Private	93	141	163	95	78	37	63	19	7	696
State Trust	25	20	24	44	27	1	2	0	0	143
Tribal	229	305	103	140	168	2	9	6	2	964
US. Forest Service										
Apache-Sitgreaves N.F	95	87	21	97	87	34	4	0	10	435
Coconino N.F	0	13	18	7	12	53	21	7	0	131
Coronado N.F.	34	41	0	0	0	0	0	0	0	75
Kaibab N.F	4	0	0	0	0	0	0	0	0	4
Prescott N.F	13	13	3	2	0	13	17	12	0	73
Tonto N.F	43	43	69	13	130	84	21	0	0	403
US. Forest Service Total	189	197	111	119	230	183	63	19	10	1121
Total	593	842	528	675	557	239	153	44	19	3650

Table 3-5. Approximate length (miles) of stream reaches with varying numbers of native fish species occurrences (1-9) for nine major landowner categories and six National Forests in Arizona. Native fish occurrences in stream reaches were determined based on occurrence information from 1975 and later.

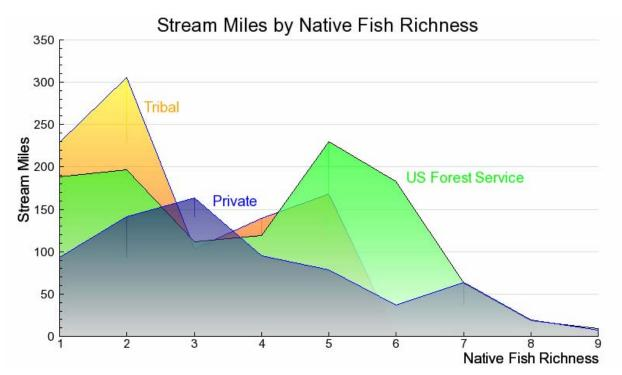


Figure 3-2. Approximate length (miles) of stream reaches with varying numbers of native fish species occurrences (1-9) for the three landowners (Forest Service, tribal, and private) with the most miles of stream with native fish occurrences.

IV. Ecoregional Assessments and Conservation Areas

The results of eight ecoregional assessments (Bell and others 1999, 2004 Marshall and others 2000, 2004, Neely and others 2001, The Nature Conservancy 2001, 2005, Tuhy 2002) were used to identify a network of areas important for sustaining the viability of the region's species and ecological systems across landownerships in Arizona and New Mexico. The individual areas that make up the network are referred to as conservation areas. Ecoregional assessments are comprehensive and systematic efforts to identify the minimum network of conservation areas on the landscape that are necessary to maintain the biological diversity of the ecoregion.

Ecoregions are large, contiguous units of land or water defined by ecological and environmental elements, rather than geo-political boundaries, and typically contain geographically distinct assemblages of species, natural communities, and environmental conditions. Because ecoregions typically include large proportions of ecosystem, community, and species distributions, they are useful for conservation planning. The ecoregional assessment process includes the identification of conservation targets (including species, ecological systems, and important biological features) that represent the biological diversity within the ecoregion. Conservation goals (including distribution, size and minimum number of viable occurrences) are established for each conservation target within the ecoregion. An iterative process is used to identify a network of conservation areas that most efficiently meets the conservation goals for all conservation targets within the ecoregion. These conservation areas, collectively called a conservation portfolio, represent the most current and scientifically robust hypotheses on the magnitude and distribution of areas on the landscape necessary to protect the biodiversity of the region. A more detailed description of the ecoregional assessment process can be found in Chapter 2, and the specific methods used for each ecoregion can be found within the ecoregional assessments. Many of the assessments are available for download at http://www.azconservation.org.

In general, ecoregional assessments serve several conservation, management and scientific purposes, including:

- 1. A spatial hypothesis on how to maximize the viability of a region's native species and ecological systems.
- 2. A spatial delineation of areas where land-uses and land management activities should be evaluated to identify and minimize potential adverse effects to the viability of species and ecological systems.
- 3. A spatial delineation of priority areas that land managers and others interested in promoting conservation should evaluate first to ensure that disturbance processes that perpetuate native ecological systems (e.g., fire, flooding) are maintained at a scale, frequency, and intensity that falls within the historical range of variation.
- 4. A network of cross-jurisdictional priorities that could serve as a basis for collaboration and the efficient use of limited resources to maximize conservation values.

While nine ecoregional assessments overlap Arizona and New Mexico (See Chapter 2, Figure 2-2), information from eight ecoregions was synthesized as part of this analysis. The Central Shortgrass Prairie Ecoregional Assessment (The Nature Conservancy 1998), which overlaps a small portion of northeast New Mexico (not including any National Forest lands), was not

included in this analysis. As part of a regional data rollup effort, The Nature Conservancy merged conservation area information from six individual assessments (Apache Highlands, Arizona-New Mexico Mountains, Colorado Plateau, Mojave Desert, Sonoran Desert, and the Southern Rocky Mountains) into a single regional data layer (http://www.azconservation.org). This dataset includes conservation area boundaries and attributes for the conservation targets that occur within each conservation area in those ecoregions. The assessments for Chihuahuan Desert Ecoregion, which overlaps a small part of the Lincoln National Forest, the Southern Shortgrass Prairie Ecoregion, which includes portions of the Santa Fe National Forest and Cibola Grasslands, were included individually.

The amount of overlap between conservation areas from the eight ecoregional assessments and major landowners within Arizona and New Mexico was calculated using landownership information from the Arizona Land Resource Information Service and the New Mexico Resource Geographic Information system. Detailed information about this geo-spatial data layer is provided in Chapter 2. It is important to note that the acreages calculated for National Forests here, based strictly on landownership, differ from those presented within the individual Forest chapters (Chapters 4-15), which are based on administrative boundaries and include lands owned by other landowners.

Nearly 57 million acres (37.6%) of land within Arizona and New Mexico have been identified as part of the network of conservation areas (Figure 3-3). The majority of these acres occur on private (29.7%), Region 3 US Forest Service (17.1%), and Bureau of Land Management (15.8%) lands (Table 3-6). However, the highest percentage overlap with conservation areas occurs on US Fish and Wildlife Service (93.1%), National Park Service (83%), and the Department of Defense (72.4%) lands, followed by US Forest Service (47.1%). Within National Forests, the Tonto (1,349,500 acres), Coconino (1,294,700 acres), Coronado (1,067,200 acres), and Gila (1,016,200 acres) National Forests have the largest acreages within conservation areas, while the Coconino (70.7%), Coronado (62.1%), and Santa Fe (58.8%) National Forests have the highest proportion of their lands overlapping with conservation areas.

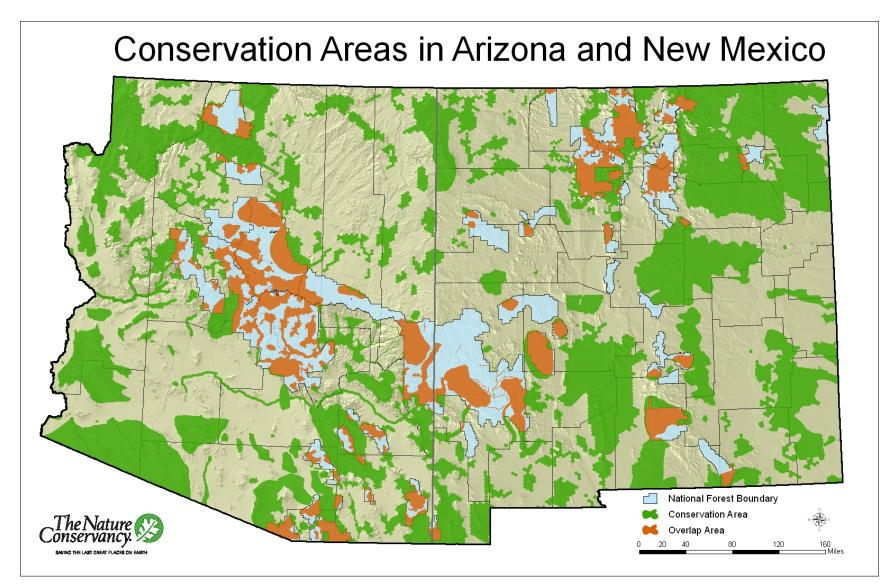


Figure 3-3. Conservation areas from eight ecoregional assessments in Arizona and New Mexico showing overlap with National Forest boundaries.

	Total Acres	% in	% of All
	Overlapped by	Conservation	Conservation
Landowner	Conservation Areas	Areas	Areas
Bureau of Land Management	8,940,200	34.9	15.8
Department of Defense	3,876,500	72.4	6.8
US Fish and Wildlife Service	1,950,300	93.1	3.4
National Park Service	2,448,100	83.0	4.3
Other	366,200	46.3	0.6
Private	16,834,500	35.7	29.7
State Trust	6,372,300	35.0	11.2
Tribal	6,244,700	22.2	11.0
US Forest Service			
Apache-Sitgreaves N.F	943,500	46.9	1.7
Carson N.F.	769,000	51.7	1.4
Cibola N.F.	683,300	39.1	1.2
Coconino N.F	1,294,700	70.7	2.3
Coronado N.F.	1,067,200	62.1	1.9
Gila N.F.	1,016,200	31.1	1.8
Kaibab N.F	547,200	35.5	1.0
Lincoln N.F.	539,600	49.3	1.0
Prescott N.F	560,500	44.7	1.0
Santa Fe N.F.	918,100	58.8	1.6
Tonto N.F	1,349,500	47.1	2.4
US Forest Service Total	9,688,800	47.5	17.1
Total	56,721,700	37.6	100.0

Table 3-6. Overlap between conservation areas from eight ecoregional assessments with major landowners and 11 National Forests in Arizona and New Mexico.

Discussion

This synthesis of existing regional assessment information highlights the ecological components that exist on National Forests and places them in context of other major landowners in Arizona and New Mexico. This information may be useful in identifying the opportunities and challenges that National Forests across the region face in developing forest plans that meet the ecological sustainability standard of the new forest planning rule [36 CFR sec. 219.10(b)]. In addition, the synthesis also provides a comparison of the ecological components across individual Forests. Each Forest contains ecological components that are either unique or occur disproportionately on their lands.

Potential Natural Vegetation Types

Within Arizona and New Mexico, Region 3 National Forests contain large proportions of several PNVTs that support unique plant and animal species. For example, according to SWReGAP data (note limitations of these data discussed earlier in this Chapter), Region 3 (led by the Carson, Gila, and Tonto National Forests) manages more high elevation PNVTs (aspen forest and woodlands, Madrean pine-oak, mixed conifer forests, montane grasslands, ponderosa pine forests, spruce-fir forests, and sub-alpine grasslands) than other major landowners in the Southwest. Also, Region 3 manages more interior chaparral (led by the Tonto National Forest) and Madrean encinal (led by the Coronado National Forest) than other landowners. It is obvious that Region 3 National Forests have an important role to play in maintaining the sustainability of these systems and the species that depend on them. Within the forest planning process, it may be important to consider the range of ecological processes that shaped historic conditions within these PNVTs, and evaluate the ability of current management actions to support ecosystem and species diversity. By understanding the context in which these PNVTs exist on National Forests, this information can be used to identify processes and conditions that support sustainability, formulate strategic goals, and evaluate the need to change management to meet the goal of ecological sustainability across the region.

According to the Arizona Grasslands Assessment (Schussman and Gori 2004) National Forests within the Southwest contain a relatively small proportion of low elevation (< 5000 feet) grasslands compared to other landowners. While a similar proportion of grasslands on National Forests remain in open native condition compared to other landowners, the proportions of other grassland conditions differ from other landowners in notable ways. For example, it is apparent that grasslands for all landowners, including National Forests face significant threats from encroachment by woody species as noted by the high proportion of grasslands in restorable native and former grassland conditions. However, on National Forests, a smaller proportion of these encroached grasslands have undergone a type conversion to shrublands while a larger proportion retains the potential for restoration to open native condition. Amongst National Forests, the Apache-Sitgreaves has seen a larger proportion of its grasslands converted to shrublands. The Coronado National Forest, due to the threats from non-native lovegrasses, has the largest proportion of non-native grasslands.

Based on the documented loss of grasslands region-wide, the need for appropriate maintenance and restoration goals and management to arrest declines is paramount. Based on this analysis, the Coronado, Prescott, Apache-Sitgreaves, Coconino, and Tonto National Forests, with their large acreages of open native and restorable grasslands, can make a significant contribution to regional sustainability of grasslands by identifying and evaluating the drivers of grassland change and developing strategic goals that would provide for the restoration and maintenance of this important ecological system.

Protecting and restoring grasslands in the Southwest from encroaching shrubs and non-native grasses are some of the major challenges landowners, including USFS, face in maintaining the ecological and biological integrity of grassland systems. Brunson and others (2001) suggest that prescribed burns can be utilized to reduce shrub cover when sufficient fuel loads are present, which may require rest from grazing. According to Schussman and Gori (2004), some

grasslands in Arizona could be burned with only three growing seasons or less of rest, while other sites would require longer periods of rest to build adequate fuel loads. In contrast, fire may not be a useful approach when attempting to control the spread of non-native grasses. Because some non-native grasses may spread further when burned and the general lack of information of how many non-native grasses respond to fire, Schussman and Gori (2004) suggest using caution when burning areas dominated by non-native grass species such as Lehmann lovegrass (*Eragrostis lehmanniana*), Boer lovegrass (*Eragrostis chloromelas*) and especially cheatgrass (*Bromus tectorum*).

Freshwater Species and Systems

It is widely recognized that native freshwater fishes in the United States are highly imperiled, and Arizona and New Mexico have some of the highest percentages of threatened fish species (85% and 30%, respectively; Warran and Burr 1994). It is thought that the first and most dramatic decline in native fishes in the Southwest occurred between 1890 and 1935 as a result of intensive water management, introduction of non-native species, and the construction of dams (Mueller and Marsh 2002, Olden and Poff 2005). Today, many native fish species in the Southwest have limited distributions, making their continued viability particularly vulnerable to local and regional threats. Within Arizona, National Forests have a vital role in assuring the sustainability of these species. Amongst major landowners, National Forests have the largest proportion of stream miles with occurrences of one or more of 33 native fish species. The Apache-Sitgreaves and Tonto National Forests, in particular, have substantial stream miles with native fishes. Compared to other landowners, National Forests have a greater proportion (as much as one-half) of the stream miles with high native fish species richness. From a planning perspective, these areas, which are identified in individual Forest chapters (Chapters 4-15) may serve as important areas in considering the sustainability of aquatic vertebrate species. Given the magnitude and rate of loss of native fishes in the Southwest, and the potential role Region 3 can play in maintaining biodiversity of freshwater systems, it is vital that these systems and the species that depend upon them are an integral component of the ecological sustainability of forest plans.

Ecoregional Assessments

The ecoregional assessments that address Arizona and New Mexico provide a useful regional perspective on areas important for sustaining biodiversity. They also point to the role that National Forest lands play in maintaining biodiversity in the region. The degree of overlap between ecoregional conservation areas and National Forests in Arizona and New Mexico underscores the important ecological values that exist on National Forests lands. Nearly one-half of National Forest lands overlap conservation areas, representing over 17% of all conservation areas in the two-state region, which is the second highest percentage of any landowner overlap. Nearly all Region 3 National Forests have significant areas of overlap, led by the Tonto, which has the largest acreage (1,349,500 acres) and proportion (2.4%) of overlap.

The suite of conservation areas, when considered as a whole, represents not only priority locations in these two states for maintaining biodiversity, but also the minimum area on the landscape needed to maintain the region's biodiversity. As such, the suite of areas is intended to be highly strategic and can provide important leverage for maintaining biodiversity at large, ecoregional scales. Furthermore, none of the identified conservation areas should be considered inconsequential for maintaining biodiversity at an ecoregional scale. Each conservation area is important and should be evaluated in terms of currently allowable uses and activities and their associated impacts to biodiversity. In some cases, analyses of this type may indicate the need for management change.

It is important to note that these conservation areas do not necessarily imply the need for special protections; nor does it necessitate blanket restriction of activities within these areas. Rather, conservation areas can be viewed as priority areas for assessment of impacts associated with ongoing uses and activities and determination of their compatibility with sustaining biodiversity at ecoregional scales. From the perspective of forest planning for the maintenance of ecosystem and species diversity, conservation areas can serve several important functions. First, they can be used as an analysis tool for assessing land use suitability. Second, they can be used to help determine appropriate objectives for individual management areas; for example, managing ecosystem characteristics and processes within the historic range of variability. Third, they can aid in identifying specific plan components, including management objectives and guidelines, for species whose sustainability is threatened.

To further aid in planning efforts, each conservation area has associated with it a number of conservation targets (species, vegetation systems, and ecological features), which are representative of the biodiversity in the area. An analysis and breakdown of these conservation targets is provided for each National Forest in the individual Forest chapters (Chapters 4-15). These conservation targets and the threats they face can be used to analyze and address the likely impacts of current management on ecological sustainability in terms of both ecosystem and species diversity. These targets can also aid in identifying and characterizing the need for management change and evaluating new management strategies for addressing sustainability, i.e., maintaining both ecosystem and species diversity.

Given the regional perspective of the ecoregional assessments and the strategic nature of the conservation areas, use of conservation areas and conservation targets as analysis tools for addressing the threats facing biodiversity can provide a key step, within the context of forest planning, in sustaining the ecosystems and species that exist in the region.

References

- Bell, G.P., Baumgartner, J., Humke, J., Laurenzi, A., McCarthy, P., Mehlhop, P., Rich, K., Silbert, M., Smith, E., Spicer, B., Sullivan, T., and Yanoff, S. 1999. Ecoregion Conservation Analysis of the Arizona-New Mexico Mountains. Prepared by The Nature Conservancy with support from agency and institutional partners. 151 pp. Document available at http://www.azconservation.org.
- Bell, G.P, Yanoff, S., Cotera, M., Guadarrama, E., Brenner, J., Arango, A.M., García Garza, M.E., Sullivan, T., Najera, S., Gronemeyer, P., Weigel, J., Karges, J., McCready, R., Mehlman, D., Bergan, J.,King, J.,Gallyoun, M., Certain, D.L., Potts, R., Wrinkle, J., Bezaury, J., Arias, H.M., Atchley Montoya, J., Parra, I.E., Muldavin, E., Neville, T., Kittel, G. 2004 Ecoregional Conservation Assessment of the Chihuahuan Desert. Pronatura Noreste, Monterrey, MX, The Nature Conservancy, Santa Fe, NM, World Wildlife Fund, Chihuahua, MX.
- Brunson E., Gori, D., and Backer, D. 2001. Watershed improvement to restore riparian and aquatic habitat on the Muleshoe Ranch CMA. Report to the Arizona Water Protection Fund, Project Number 97-035. Arizona Department of Water Resources.
- Gori, D.F., and C.A.F. Enquist. 2003. An assessment of the spatial extent and condition of grasslands in central and southern Arizona, southwestern New Mexico, and Northern Mexico. Prepared by The Nature Conservancy, Arizona Chapter. 28 pp.
- Marshall, R.M., Anderson, S., Batcher, M., Comer, P., Cornelius, S., Cox, R., Gondor, A., Gori, D., Humke, J., Aguilar, R.P., Parra, I.E., and Schwartz, S. 2000. An Ecological analysis of conservation priorities in the Sonoran Desert ecoregion. Prepared by the Nature Conservancy Arizona Chapter, Sonoran Institute, and Instituto del Medio Ambiente y el Desarrollo Sustentable del Estado de Sonora with support from Department of defense Legacy Program, Agency and Institutional partners. 146 pp. Document available at http://www.azconservation.org.
- Marshall, R.M., Turner, D., Gondor, A., Gori, D., Enquist, C., Luna, G., Aguilar, R.P., Anderson, S., Schwartz, S., Watts, C., Lopez, E., and Comer, P. 2004. An Ecological analysis of conservation priorities in the Apache Highlands ecoregion. Prepared by The Nature Conservancy of Arizona, Instituto del Medio Ambiente y el Desarrollo Sustentable del Estado de Sonora, agency and institutional partners. 152 pp. Document available at http://www.azconservation.org.
- Minckley, W.L., and J.E. Deacon. 1968. Southwestern fishes and enigma of endangered species. Science 159:1424-1432.
- Minckley, W.L., and J.N. Rinne. 1991. Native fishes of arid lands: a dwindling resource of the desert southwest.

- Mueller, G. A. and Marsh, P.C. 2002. Lost, a desert river and its native fishes: a historical perspective of the Lower Colorado River, Information and Technology Report USGS/BRD/ITR-2002-0010: U.S. Government Printing Office, Denver, CO.
- Neely, B., Comer, P., Moritz, C., Lammert, M., Rondeau, R., Pague, C., Bell, G., Copeland, H., Humke, J., Spackman, S., Schulz, T., Thoebold, D., Valutis, L. 2001. Southern Rocky Mountains: An Ecoregional Assessment and Conservation Blueprint. Prepared by The Nature Conservancy with support from U.S. Forest Service, Rocky Mountain Region, Colorado Division of Wildlife, and Bureau of Land Management. 354 pp. . Document available at http://www.azconservation.org.
- Olden, J.D. and Poff, N.L. 2005. Long-term trends of native and non-native fish faunas in the American Southwest. Animal Biodiversity and Conservation 28: 75-89.
- Schussman, H. and Gori D.F. 2004. An ecological assessment of the Bureau of Land Management's Current Fire Management Plans: Materials and Recommendations for future fire planning. The Nature Conservancy, Tucson, Arizona.
- The Nature Conservancy. 1998. Ecoregion-based conservation in the Central Shortgrass Prairie. Prepared by The Nature Conservancy of Colorado with support from agency and institutional partners. 221 pp.
- The Nature Conservancy. 2001. Ecoregion-based conservation in the Mojave Desert. Prepared by The Nature Conservancy of Nevada with support from agency and institutional partners. 332 pp. Document available at http://www.azconservation.org.
- The Nature Conservancy. 2005. A Biodiversity and Conservation Assessment for the Southern Shortgrass Prairie Ecoregion. Southern Shortgrass Prairie Ecoregional Planning Team. The Nature Conservancy. San Antonio, TX.
- Tuhy, J.S., Comer, P., Dorfman, D., Lammert, M., Humke, J., Cholvin, B., Bell, G., Neely, B., Silbert, S., Whitham, L., Baker, B., The Nature Conservancy, and The Colorado Plateau Ecoregional Planning Team. 2002. A Conservation assessment of the Colorado Plateau ecoregion. Prepared by The Nature Conservancy of Utah with support from agency and institutional partners. 110 pp. + appendices. Document available at http://www.azconservation.org.
- Turner, D.S. and List, M. In Prep. Mapping Arizona's Native Fish Distributions: A Tool for Conservation Analysis.
- U.S. Geological Survey National Gap Analysis Program. 2004. Provisional Digital Land Cover Map for the Southwestern United States. Version 1.0. RS/GIS Laboratory, College of Natural Resources, Utah State University.
- Warren, M. L., Jr. and Burr, B. M. 1994. Status of freshwater fishes of the United States: overview of an imperiled fauna. *Fisheries* **19:** 6-18.

Williams, J.E., D.B. Bowman, J.E. Brooks, A.A. Eschelle, and R.J. Edwards. 1985. Endangered aquatic ecosystems in North American deserts with a list of vanishing fishes of the region. Journal of the Arizona-Nevada Academy of Sciences 20(1): 1-61.

Chapter 12:

Ecological & Biological Diversity of the Tonto National Forest

In

Ecological and Biological Diversity of National Forests in Region 3

Bruce Vander Lee, Ruth Smith, and Joanna Bate The Nature Conservancy



SAVING THE LAST GREAT PLACES ON EARTH

Table of Contents

List of Tables	
List of Figures	
Introduction	
Results	
I. Potential Natural Vegetation Types within the Tonto National Forest	
II. Distribution and Condition of Grasslands	
III. Riparian and Freshwater Systems and Species	
IV. Plant and Animal Species Richness	
V. Ecoregional Assessment Conservation Areas and Conservation Targets	
Discussion	
Systems Diversity	
Grasslands	
Riparian and Aquatic Species and Systems	
Species Richness and Conservation Status	
Relevance to Forest Planning	
References	
Appendix 12-A	
Appendix 12-B	
Appendix 12-C	

List of Tables

Table 12-1. Approximate area (in acres) and percent of total area of each potential natural vegetation type on the Tonto National Forest. Areas were calculated using data from the Southwest Regional Gap Analysis Project (SWReGAP). SWReGAP land cover types were aggregated and converted to potential natural vegetation types. See Chapter 2 for more details on methods utilized
Table 12-2. Acres of low elevation grasslands in three condition types occurring on five ranger districts (no grasslands were identified on the Mesa Ranger District) on the Tonto National Forest in Arizona (from Schussman and Gori 2004, Gori and Enquist 2003)
Table 12-3. Number of stream miles with occurrences of 12 native fishes on six ranger districts on the Tonto National Forest in Arizona based on the Arizona Freshwater Assessment (Turner and List, In Prep).12-12
Table 12-4. Number of perennial stream miles, number of stream miles with occurrences (1975 to present) of one or more native fish species, and number of native fish species with occurrences on six ranger districts on the Tonto National Forest in Arizona based on the Arizona Freshwater Assessment (Turner and List, In Prep)
Table 12-5. Stream systems, number of native fish species with occurrences, and the total streamreach length with native fish occurrences for 33 stream systems with native fishes on theTonto National Forest in Arizona.12-15
Table 12-6. Conservation areas (N=15) that overlap six ranger districts on the Tonto National Forest in Arizona
Table 12-7. Extent of overlap between 15 ecoregional conservation areas and six ranger districts on the Tonto National Forest in Arizona.12-18
Table 12-8. Number of conservation targets associated with aquatic/riparian and terrestrial habitats for 15 conservation areas that overlap the Tonto National Forest in Arizona12-19
Table 12-9. Overlap between conservation areas designated wilderness areas, and inventoriedroadless areas on the Tonto National Forest in Arizona.12-20

List of Figures

Figure 12-1. Distribution of potential natural vegetation types on the Tonto National Forest. Map was created using data from the Southwest Regional Gap Analysis Project (SWReGAP; U.S. Geological Survey National Gap Analysis Program. 2004). SWReGAP vegetation types were aggregated and converted to potential natural vegetation types. See Chapter 2 for more information regarding methods used. SWReGAP data have not been accuracy tested and are based on satellite imagery. Therefore, SWReGAP may not be
appropriate at fine spatial scales
Figure 12-2. Percent area of cover of each potential natural vegetation type that occurs on the Tonto National Forest in relation to all Region 3 National Forests combined. Analysis was conducted using data from the Southwest Regional Gap Analysis Project (SWReGAP). See Chapter 2 for information regarding the limitations of SWReGAP
Figure 12-4. Grassland types, based on condition, on six ranger districts on the Tonto National Forest in Arizona (from Schussman and Gori 2004, Gori and Enquist 2003) 12-10
Figure 12-5. Number of stream miles with varying native fish species richness based on occurrences from 1975 to present (Turner and List, In Prep) for six districts on the Tonto National Forest, Arizona
Figure 12-6. Perennial stream reaches with varying numbers of native fish species with occurrences on six ranger districts on the Tonto National Forest in Arizona. Only major river and stream systems are labeled
Figure 12-7. Conservation areas (N=15) that overlap the Tonto National Forest in Arizona.12-17
Figure 12-8. Number of conservation targets, by type, that occur on 15 conservation areas overlapping the Tonto National Forest in Arizona

Introduction

The Tonto National Forest is one of 11 National Forests of the U.S. Forest Service (USFS) Southwestern Region (Region 3) and comprises approximately 13% of the total area of Region 3 Forests, not including the Cibola National Grasslands. This Forest is the second largest in Region 3 and encompasses approximately 2,967,895 acres (1,201,107 hectares) in central Arizona. It is bordered by the Mogollon Rim to the north, with elevation on the Forest ranging from approximately 1,300 ft. (396 m) to nearly 8,000 ft. (2,440 m).

The proximity of the Tonto National Forest to the Mogollon Rim provides a diverse set of vegetation systems and elevation zones. Vegetation ranges from Sonoran Desert communities in the lower elevations of the Forest, through interior chaparral to pine-oak woodlands at higher elevations. The Forest also includes significant portions of the Salt and Verde Rivers, two major river systems in the Southwest. These river systems, along with others in the area, are of critical conservation concern because of the diverse communities they support, many of which are imperiled in the Southwest.

The goal of this chapter is to synthesize information from existing regional-scale assessments to identify important ecological and biological values that occur on the Tonto National Forest and highlight information that may be pertinent to forest planning. Information from three assessments was synthesized for the Forest, including:

- Distribution and extent of potential natural vegetation types (PNVTs)
- Distribution and condition of grassland systems
- Distribution of native fish species
- Plant and animal species richness and their conservation statuses (Not included in this draft)
- Conservation areas and targets associated with Ecoregional Assessments

These types of information may be useful within the forest planning process for evaluating the suitability of current management activities and land management designations, identifying ecological characteristics that may be considered in developing desired conditions, and identifying species that may need special consideration because of continuing threats to their existence. Detailed descriptions of these datasets and the methods used to analyze them are available in Chapter 2. A summary and analysis of these assessments and comparisons of the Tonto National Forest to other major landowners in the Southwest (Arizona and New Mexico) and National Forests in Region 3 is provided in Chapter 3. It is important to note that the information in this chapter has not been reviewed by Tonto National Forest staff.

Results

I. Potential Natural Vegetation Types within the Tonto National Forest

Data from the Southwest Regional Gap Analysis Project (SWReGAP; USGS National Gap Analysis Program 2004) were used to characterize the extent of potential natural vegetation types (PNVTs) on the Tonto National Forest. PNVTs represent the climax vegetation type that would dominate a site under natural disturbance regimes and biological processes. PNVTs were used to summarize vegetation for this analysis because of their relevance to the characterizations of historic range of variability and vegetation models being developed for PNVTs in preparation for forest planning. For this analysis, the extent and proportion of each PNVT on the Tonto National Forest were summarized, as well as the proportion of each PNVT within Region 3 that occurs on the Tonto. More detailed information on the data and methods used in this analysis can be found in Chapter 2, and information comparing PNVTs on the Tonto to other major landowners in the Southwest, including National Forests within Region 3 is available in Chapter 3.

Sixteen PNVTs were identified on the Tonto National Forest (Figure 12-1). Of these, five comprise 93% (2,668,900 acres) of the total area of the Tonto (Table 12-1). These five PNVTs include desert communities (26.9%), semi-desert grasslands (21.2%), interior chaparral (19.0%), Madrean encinal woodlands (13.9%), and Madrean pine-oak woodlands (12.0%). The remaining 11 PNVTs cover 7% of the Tonto National Forest.

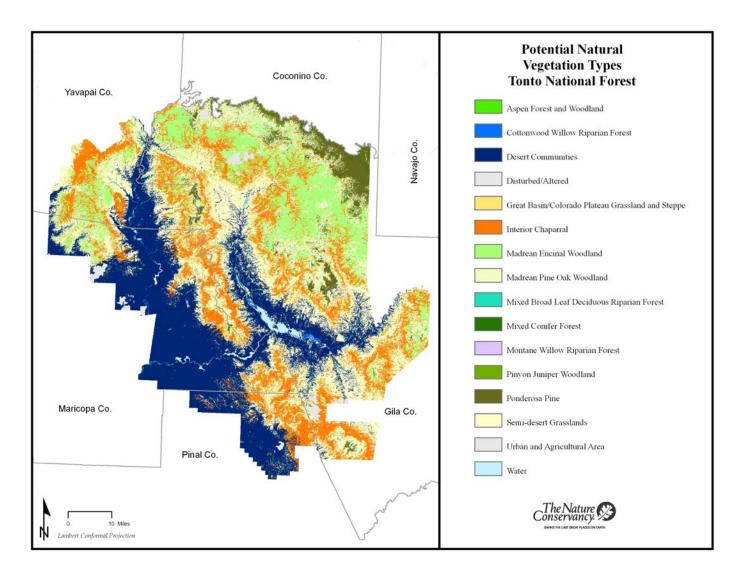
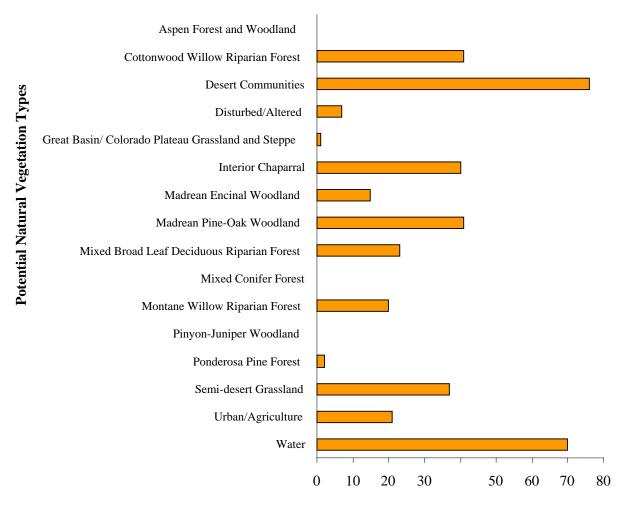


Figure 12-1. Distribution of potential natural vegetation types on the Tonto National Forest. Map was created using data from the Southwest Regional Gap Analysis Project (SWReGAP; U.S. Geological Survey National Gap Analysis Program. 2004). SWReGAP vegetation types were aggregated and converted to potential natural vegetation types. See Chapter 2 for more information regarding methods used. SWReGAP data have not been accuracy tested and are based on satellite imagery. Therefore, SWReGAP may not be appropriate at fine spatial scales.

Table 12-1. Approximate area (in acres) and percent of total area of each potential natural vegetation type on the Tonto National Forest. Areas were calculated using data from the Southwest Regional Gap Analysis Project (SWReGAP). SWReGAP land cover types were aggregated and converted to potential natural vegetation types. See Chapter 2 for more details on methods utilized.

Potential Natural Vegetation Type	Total Area (acres)	Percent of Total Area
	100	<0.1
Aspen Forest and Woodland		
Cottonwood Willow Riparian Forest	7,900	0.3
Desert Communities	771,900	26.9
Disturbed/Altered (quarries and mines)	5,900	0.2
Great Basin/ Colorado Plateau Grassland and Steppe	9,400	0.3
Interior Chaparral	543,900	19.0
Madrean Encinal Woodland	399,700	13.9
Madrean Pine-Oak Woodland	344,800	12.0
Mixed Broadleaf Deciduous Riparian Forest	9,800	0.3
Mixed Conifer Forest	5,100	0.2
Montane Willow Riparian Forest	6,200	0.2
Pinyon-juniper Woodland	3,300	0.1
Ponderosa Pine	130,100	4.5
Semi-desert Grassland	608,600	21.2
Urban and Agricultural Area	4,400	0.2
Water	17,700	0.6
Total	3,868,800	

The Tonto National Forest is responsible for managing large proportions of several PNVTs on Region 3 National Forest lands. The Tonto National Forest manages more than half (76%) of desert communities on Region 3 National Forest lands. Also, 41% of cottonwood willow riparian forest and Madrean pine-oak woodland, 40% of interior chaparral, 37% of semi-desert grassland, 23% of mixed broad-leaf deciduous riparian forest, 20% of montane willow riparian forest, and 15% of Madrean encinal woodlands on Region 3 National Forest lands are found on the Tonto National Forest. Within all landowners in Arizona and New Mexico, 24% of Madrean pine-oak and 17% of interior chaparral are found on the Tonto National Forest.



Percent (%) cover on the Tonto NF relative to all Region 3 Forests

Figure 12-2. Percent area of cover of each potential natural vegetation type that occurs on the Tonto National Forest in relation to all Region 3 National Forests combined. Analysis was conducted using data from the Southwest Regional Gap Analysis Project (SWReGAP). See Chapter 2 for information regarding the limitations of SWReGAP.

II. Distribution and Condition of Grasslands

The Arizona Statewide Grassland Assessment (Schussman and Gori 2004, Gori and Enquist 2003; available at http://www.azconservation.org) was used to identify the extent, distribution, and condition of historic and current low-elevation (<5000 ft) grasslands on the Tonto National Forest. This statewide assessment (which also includes the portions of southwest New Mexico and Mexico that are within the Apache-Highlands Ecoregion; Figure 2-1 in Chapter 2) was developed through a combination of expert-based mapping and intensive, quantitative field sampling to verify and improve accuracy. Grassland condition was assessed and assigned to condition classes based on native/non-native grass dominance and cover, shrub cover, and erosion severity. For the purposes of this analysis, condition classes were aggregated into five grassland condition types (Table 2-1 in Chapter 2): open native, restorable native, non-native, former, and transitional grasslands. More detailed information on the data and methods used in this analysis can be found in Chapter 2, and information comparing the extent and distribution of grasslands on the Tonto to other major landowners and National Forests within Region 3 is available in Chapter 3.

The Arizona Grassland Assessment identified approximately 120,900 acres of extant and historic grasslands on the Tonto National Forest (Table 12-2), representing 4.1% of the Forest. Overall, the Tonto National Forest manages 5.6% of all grasslands, 6.9% of open native grasslands, 8.1% of restorable grasslands, and 2.5% of former grasslands that occur on National Forests in Arizona. The majority (72.3%) of grasslands on the Tonto are in restorable native condition, with the remainder in open native (22.4%) or former (5.3%) grassland condition (Table 12-2). The largest proportions of identified grasslands occur on the Payson (46.2%) and Globe (22.8%) Ranger Districts and the largest proportion of open native grasslands (68.5%) is found within the Cave Creek district (Table 12-2).

			Grassland	Туре				
	Open N	lative	Restorable	e Native	Forn	ner	Tot	al
District	Acres	% ^A	Acres	% ^A	Acres	% ^A	Acres	$\%^{B}$
Cave Creek	12,400	68.5	5,700	31.5	0	0	18,100	15.0
Globe	1,900	6.9	22,800	82.6	2,900	10.5	27,600	22.8
Payson	8,000	14.3	44,500	79.7	3,300	5.9	55,800	46.2
Pleasant Valley	800	25.8	2300	74.2	0	0	3,100	2.6%
Tonto Basin	4,000	24.5	12,100	74.2	200	1.2	16,300	13.5
Total	27,100	22.4	87,400	72.3	6,400	5.3	120,900	100

Table 12-2. Acres of low elevation grasslands in three condition types occurring on five ranger districts (no grasslands were identified on the Mesa Ranger District) on the Tonto National Forest in Arizona (from Schussman and Gori 2004, Gori and Enquist 2003).

^A Percent of total grasslands on each ranger district in that grassland condition type

^B Percent of total grasslands on Tonto NF on each ranger district

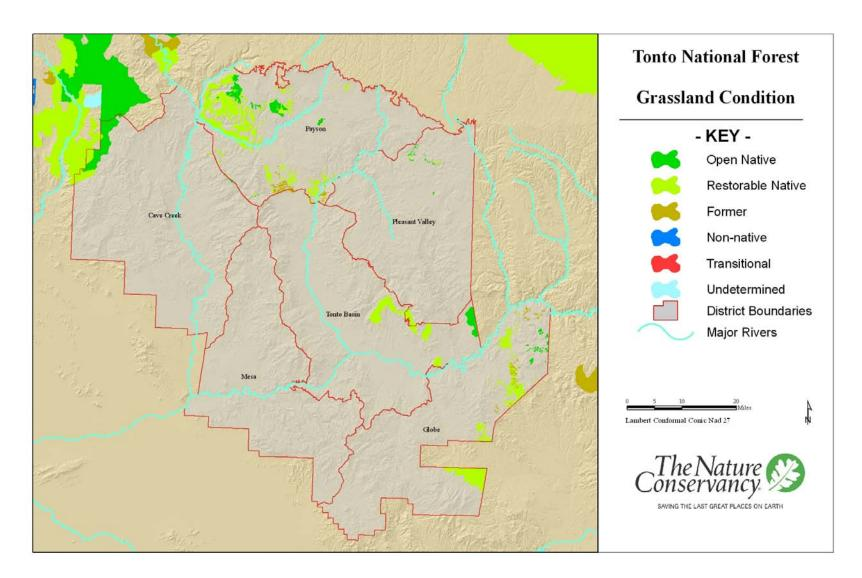


Figure 12-3. Grassland types, based on condition, on six ranger districts on the Tonto National Forest in Arizona (from Schussman and Gori 2004, Gori and Enquist 2003).

III. Riparian and Freshwater Systems and Species

The Arizona Statewide Freshwater Assessment (Turner and List, *In Prep*; available at www.azconservation.org) was used to summarize the occurrence and distribution of stream reaches with native fishes across major landowners (Chapter 3) and National Forests in Arizona. This assessment was developed for use in regional planning and includes occurrence information (1975 to present) for 33 native fish species (Table 2-2 in Chapter 2) in streams across all of Arizona. This information was used to identify and summarize the occurrences of each native fish species on stream reaches within the Tonto National Forest and to summarize the number of native fish species with occurrences on stream reaches on the Forest. More detailed information on the data and methods used in this analysis can be found in Chapter 2, and information comparing the extent of native fish occurrences on the Tonto to other landowners in the Southwest and National Forests within Region 3 is available in Chapter 3.

According to the Arizona Freshwater assessment, 12 native fish species have occurrences on one or more stream reaches on the Tonto National Forest (Table 12-3; see Table 2-2 for scientific names). Together, these 12 species have occurrences on approximately 407 miles (72.7%) of the 560 miles of perennial streams that exist on the Tonto (Table 12-3). Overall, the Tonto accounts for 30.1% of the perennial streams and 32.0% of the stream reaches with native fish occurrences that exist on National Forests in Arizona.

The desert sucker, longfin dace, Sonora sucker, and roundtail chub have the largest distribution of occurrences on the Tonto National Forest, while the Gila trout and desert pupfish have very limited distributions (Table 12-3). All occurrences of the desert pupfish in streams on National Forests in Arizona are on the Tonto National Forest. In addition, within National Forests in Arizona, over one-half of the stream reaches with occurrences of headwater chub (55.6%) and roundtail chub (51.2%) occur on the Tonto (Table 12-3).

Olden and Poff (2005) characterized the temporal trends in native fish distributions within the Lower Colorado River basin, including all 12 native fish species on the Tonto. Nine of these 12 species (75.0%) have undergone declines in distribution across Lower Colorado River basin, with the remaining three showing slight increases (Table 12-3). While these declines do not indicate specific trends in species distribution on the Tonto National Forest, they are indicative of ongoing changes in these species distributions in the Southwest.

Within National Forests in Arizona, 39.0% of stream reaches with occurrence of 5 or more native fish species occur on the Tonto National Forest. Nearly all ranger districts on the Tonto National forest have stream lengths with 5 or more species. (Figure 12-4). Cave Creek and Payson Ranger Districts, in particular, have significant stream lengths with more than 5 species. These two districts also have the largest lengths of streams with native fish species occurrences, as well as the highest number of total species occurring (11 and 10 respectively; Table 12-4). According to the Arizona Freshwater Assessment, 33 stream reaches (ranging from less than one to 75 miles in length) on the Tonto National Forest have occurrences of native fish species, with the number of species on each reach ranging from 1 to 7 (Table 12-5, Figure 12-5).

			Rang	er District	t				
Species	Cave Creek	Globe	Mesa	Payson	Pleasant Valley	Tonto Basin	Total	% of AZ Forests ^A	% Change in Distribution ^B
Colorado Pikeminnow	41	0	0	3	0	0	44	41.5	-100.0
Desert Pupfish	<1	2	0	0	0	0	2	100.0	-100.0
Desert Sucker	78	24	29	105	56	38	330	40.8	-13.5
Gila Chub	<1	0	0	45	0	2	47	26.7	-15.9
Gila Topminnow	11	0	0	0	0	3	14	14.9	-36.8
Gila Trout	0	0	0	2	0	0	2	28.6	-84.0
Headwater Chub	2	0	0	8	0	0	10	55.6	12.6
Longfin Dace	63	24	26	109	33	43	298	40.5	11.4
Razorback Sucker	61	0	0	34	0	17	112	42.3	-49.7
Roundtail Chub	65	21	10	91	62	33	282	51.2	-6.2
Sonora Sucker	72	21	25	93	32	46	289	39.5	8.2
Speckled Dace	15	21	<1	109	59	40	244	28.4	-16.5

Table 12-3. Number of stream miles with occurrences of 12 native fishes on six ranger districts on the Tonto
National Forest in Arizona based on the Arizona Freshwater Assessment (Turner and List, In Prep).

^APercent of all stream reaches with occurrences on National Forests ^BBased on Olden and Poff (2005)

Table 12-4. Number of perennial stream miles, number of stream miles with occurrences (1975 to present) of one or more native fish species, and number of native fish species with occurrences on six ranger districts on the Tonto National Forest in Arizona based on the Arizona Freshwater Assessment (Turner and List, In Prep).

Dan gan District	Perennial Flow	Occupied Habitat	Number of Native Fish
Ranger District	(Miles)	(Miles)	Species
Cave Creek	107	99	11
Globe	39	26	6
Mesa	70	35	5
Payson	158	120	10
Pleasant Valley	74	65	5
Tonto Basin	112	62	8
Total	560	407	12 ^A

^ATotal number of native fish species with occurrences on the Tonto National Forest. Several species occur on multiple ranger districts.

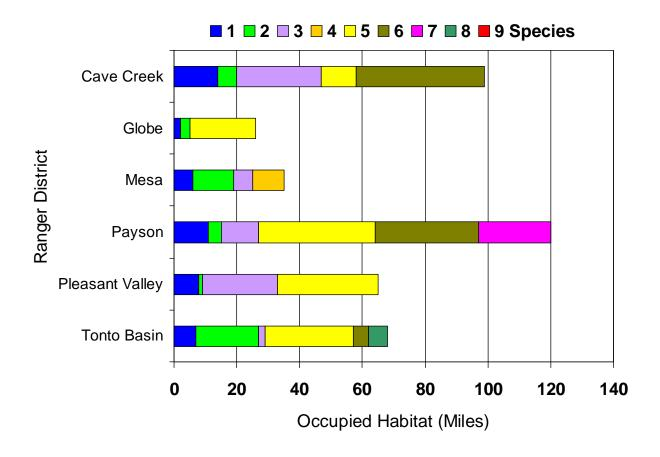


Figure 12-4. Number of stream miles with varying native fish species richness based on occurrences from 1975 to present (Turner and List, In Prep) for six districts on the Tonto National Forest, Arizona.

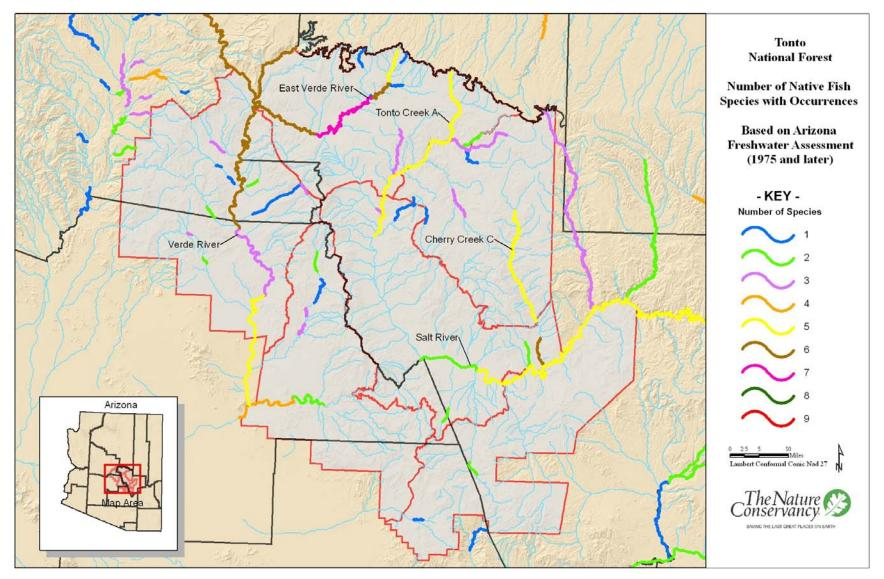


Figure 12-5. Perennial stream reaches with varying numbers of native fish species with occurrences on six ranger districts on the Tonto National Forest in Arizona. Only major river and stream systems are labeled.

Camp Creek B12Campaign Creek C32Canyon Creek C53Cherry Creek C326Cibecue Creek<12Coon Creek A52Deadman Creek111Dude Creek21East Verde River527Ellison Creek B31Fossil Creek86Gordon Canyon Creek52Gun Creek101Haigler Creek153Houston Creek C103Joes Hill 1<12Lime Creek51Pinto Creek32Queen Creek A43	Stream Name ^A	Occupied Habitat (miles)	Number of Native Fish Species ^B
Campaign Creek32Canyon Creek C53Cherry Creek C326Cibecue Creek212Coon Creek A52Deadman Creek111Dude Creek21East Verde River527Ellison Creek B31Fossil Creek86Gordon Canyon Creek52Gun Creek101Haigler Creek153Houston Creek C103Joes Hill 1<1	Comme Carala D	1	2
Caryon Creek C53Cherry Creek C326Cibecue Creek C22Coon Creek A52Deadman Creek111Dude Creek21East Verde River527Ellison Creek B31Fossil Creek86Gordon Canyon Creek52Gun Creek101Haigler Creek153Houston Creek C103Joes Hill 1<1	-		
Cherry Creek C326Cibecue Creek<1			
Cibecue Creek<12Coon Creek A52Deadman Creek111Dude Creek21East Verde River527Ellison Creek B31Fossil Creek86Gordon Canyon Creek52Gun Creek101Haigler Creek153Houston Creek C103Joes Hill 1<1	•		
Coon Creek A52Deadman Creek111Dude Creek21East Verde River527Ellison Creek B31Fossil Creek86Gordon Canyon Creek52Gun Creek101Haigler Creek153Houston Creek C103Joes Hill 1<1	-		
Deadman Creek111Dude Creek21East Verde River527Ellison Creek B31Fossil Creek86Gordon Canyon Creek52Gun Creek101Haigler Creek153Houston Creek C103Joes Hill 1<1			
Dude Creek21East Verde River527Ellison Creek B31Fossil Creek86Gordon Canyon Creek52Gun Creek101Haigler Creek153Houston Creek C103Joes Hill 1<1			
East Verde River527Ellison Creek B31Fossil Creek86Gordon Canyon Creek52Gun Creek101Haigler Creek153Houston Creek C103Joes Hill 1<1			
Ellison Creek B31Fossil Creek86Gordon Canyon Creek52Gun Creek101Haigler Creek153Houston Creek C103Joes Hill 1<1			
Fossil Creek86Gordon Canyon Creek52Gun Creek101Haigler Creek153Houston Creek C103Joes Hill 1<1			
Gordon Canyon Creek52Gun Creek101Haigler Creek153Houston Creek C103Joes Hill 1<1			
Gun Creek101Haigler Creek153Houston Creek C103Joes Hill 1<1			
Haigler Creek153Houston Creek C103Joes Hill 1<1			
Houston Creek C103Joes Hill 1<1			
Joes Hill 1<12Lime Creek32Marsh Creek51Pinto Creek32Queen Creek21Red Creek A43	0		
Lime Creek32Marsh Creek51Pinto Creek32Queen Creek21Red Creek A43			
Marsh Creek51Pinto Creek32Queen Creek21Red Creek A43			
Pinto Creek32Queen Creek21Red Creek A43			
Queen Creek21Red Creek A43			
Red Creek A 4 3			
	•		
Rye Creek23			3
Salt River716	Salt River	71	
Seven Springs Wash B 1 3	Seven Springs Wash B	1	3
Silver Creek B <1 3	Silver Creek B	<1	3
South Fork Deadman Creek23	South Fork Deadman Creek	2	3
Spring Creek H 6 3	Spring Creek H	6	
Sycamore Creek E 16 3	Sycamore Creek E	16	3
Sycamore Creek I 2 2	Sycamore Creek I	2	2
Tangle Creek31	Tangle Creek	3	1
Tonto Creek A 44 5		44	5
Verde River 75 7	Verde River	75	7
Webber Creek62	Webber Creek	6	2

Table 12-5. Stream systems, number of native fish species with occurrences, and the total stream reach length with native fish occurrences for 33 stream systems with native fishes on the Tonto National Forest in Arizona.

^ALetters following stream names differentiate multiple streams with identical names within Arizona.

^BMaximum number of species. Some portions of the reach may have less.

IV. Plant and Animal Species Richness

V. Ecoregional Assessment Conservation Areas and Conservation Targets

Ecoregional assessments are science-based efforts to identify the minimum set of areas (conservation areas) on the landscape that are necessary to maintain the biological diversity of an ecoregion. The ecoregional assessment process includes the identification of conservation targets (including species, ecological systems, and important biological features) that represent the biological diversity within the ecoregion. Conservation goals (including distribution, size and minimum number of viable occurrences) are established for each conservation target within the ecoregion. An iterative process is used to identify a suite of conservation areas that most efficiently meets the conservation goals for all conservation targets within the ecoregion. A more detailed explanation of the ecoregional assessment process is provided in Chapter 2. For this report, the results of these ecoregional analyses were used to identify the extent and distribution of overlap between conservation areas and ranger districts, roadless areas, and wilderness areas on the Tonto National Forest. The conservation targets associated with each overlapping conservation area were also identified.

Fifteen individual conservation areas from ecoregional assessments overlap the Tonto National Forest (Figure 12-6, Table 12-6), totaling 1,373,900 acres, or 46.3% of the Forest. Conservation area overlap on individual districts ranged from 35.1% on the Globe Ranger District to 59.9% on the Payson Ranger District (Table 12-7). Overall, 41.2% of the total area of these 15 conservation areas overlaps the Tonto National Forest. For six of the 15 overlapping conservation areas, the entire conservation area lies within the Tonto National Forest (Table 12-6). The majority (>50%) of four additional conservation areas overlaps the Forest, indicating that the Forest has primary responsibility for the management that takes place in these areas.

Nearly two-thirds (66.5%) of the area of the Tonto National Forest overlapped by conservation areas is not designated wilderness area or inventoried roadless area (Table 12-9), while approximately27.4% is designated wilderness area and 6.2% is roadless area. A higher percentage of wilderness area (63.6%) and inventoried roadless area (49.6%) are overlapped by conservation areas than areas that do not have these designations (41.2).

Conservation targets were summarized for all 15 conservation areas that overlap the Tonto National Forest. A total of 132 conservation targets occur within these conservation areas (Figure 12-7). Of these, 24 (18.2%) are coarse filter targets (ecological systems, communities or features), while 108 (81.8%) are individual species. Sixty-one (46.2%) targets are associated with riparian and aquatic systems, while 71 (53.8%) are associated with terrestrial habitats (Table 12-8). A complete listing of all conservation targets by taxonomic group for the Tonto is provided in Appendix 12-B and conservation targets for each conservation area are provided in Appendix 12-C.

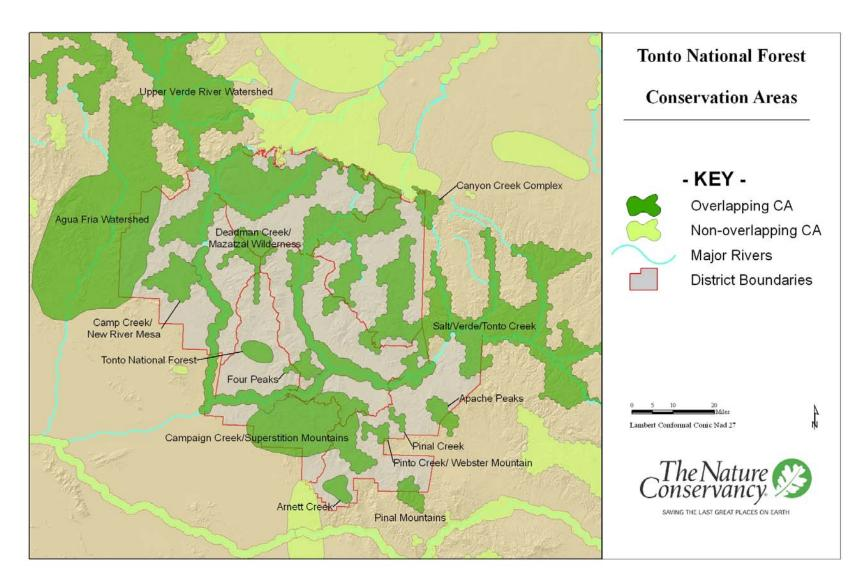


Figure 12-6. Conservation areas (N=15) that overlap the Tonto National Forest in Arizona.

			% of
		Overlap	Conservation
Conservation Area	Ranger Districts ^A	(Acres)	Area
Agua Fria Watershed	CC	92,900	14.0
Apache Peaks	G	14,800	59.9
Arnett Creek	G	18,700	100.0
Camp Creek/ New River Mesa	CC	54,400	100.0
Campaign Creek/Superstition Mountains	G,M.TB	220,900	94.2
Canyon Creek Complex	PV	7,600	30.5
Deadman Creek/ Mazatzal Wilderness	CC,M.P,TB	54,400	100.0
Four Peaks	M,TB	19,800	100.0
Mogollon Canyons Complex	P,PV	4,000	1.2
Pinal Creek	G	7,400	100.0
Pinal Mountains	G	9,200	39.1
Pinto Creek/ Webster Mountain	G	13,200	97.1
Salt/Verde/Tonto Creek	CC,G,M,P,PV,TB	589,100	55.4
Tonto National Forest	Μ	19,900	100.0
Upper Verde River Watershed	CC,P	246,100	31.9

Table 12-6. Conservation areas (N=15) that overlap six ranger districts on the Tonto National Forest in Arizona.

^ACC=Cave Creek, G=Globe, M=Mesa, P=Payson, PV = Pleasant Valley, TB = Tonto Basin

Table 12-7. Extent of overlap between 15 ecoregional conservation areas and six ranger districts on the Tonto National Forest in Arizona.

	Number of		
District	Conservation Areas	Overlap (Acres)	Percent of District
Cave Creek	5	288,100	47.1
Globe	7	165,100	35.1
Mesa	5	211,000	47.5
Payson	4	277,500	59.9
Pleasant Valley	3	219,700	50.7
Tonto Basin	4	212,500	39.4
Tonto N.F Total	15 ^A	1,373,900	46.3

^ASeveral conservation areas overlap more than one ranger district

	Habitat Ty	pe	
Conservation Area	Aquatic/Riparian	Terrestrial	Total
Agua Fria Watershed	20	20	40
Apache Peaks	0	10	10
Arnett Creek	7	3	10
Camp Creek/ New River Mesa	8	8	16
Campaign Creek/Superstition Mountains	6	15	21
Canyon Creek Complex	9	7	16
Deadman Creek/ Mazatzal Wilderness	9	11	20
Four Peaks	2	8	10
Mogollon Canyons Complex	14	23	37
Pinal Creek	0	5	5
Pinal Mountains	2	13	15
Pinto Creek/ Webster Mountain	5	3	8
Salt/Verde/Tonto Creek	41	47	88
Tonto National Forest	3	2	5
Upper Verde River Watershed	35	29	64

Table 12-8. Number of conservation targets associated with aquatic/riparian and terrestrial habitats for 15 conservation areas that overlap the Tonto National Forest in Arizona.

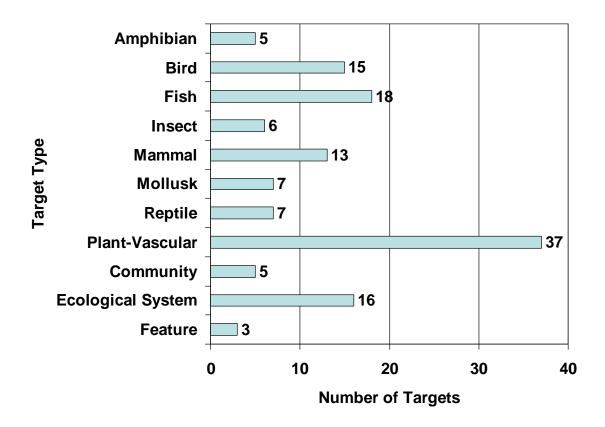


Figure 12-7. Number of conservation targets, by type, that occur on 15 conservation areas overlapping the Tonto National Forest in Arizona.

	Acres within	% of Conservation	% of Designated
Designation	Conservation Areas	Areas	Areas
Wilderness Areas	374,000	27.4	63.6
Roadless Areas	84,400	6.2	49.6
No Designation	908,400	66.5	41.2

Table 12-9. Overlap between conservation areas designated wilderness areas, and inventoried roadless areas on the Tonto National Forest in Arizona.

Discussion

Systems Diversity

According to data from the Southwest Regional Gap Analysis Project (SWReGAP; USGS National Gap Analysis Program 2004), the Tonto National Forest includes a variety of potential natural vegetation types. Unlike many forests that are dominated by one or two major vegetation system, the Tonto National Forest is dominated by five PNVTs, which each make up a significant portion of the Forest and together make up over 90% of the vegetation systems.

At lower elevations, desert communities and semi-desert grasslands predominate. Within all Region 3 Forests, the Tonto National Forest is responsible for three-quarters of the deserts communities and over one-third of the semi-desert grasslands that exist. Interior chaparral occurs at elevations above the desert and grassland communities and makes up approximately 20% of the Forest. Interior chaparral is a highly fire adapted system dominated by shrubland vegetation, including a variety of oaks, mahogany, and manzanita, that are adapted to the fairly frequent stand-replacing fires that are associated with this vegetation system. The Tonto National Forest includes 40% of interior chaparral within Region 3 Forests, and 17% of all interior chaparral that occurs in Arizona and New Mexico.

The Tonto National Forest also includes significant areas of Madrean encinal (13.9%) and pineoak (12.0%) woodlands. Within the United States, the distributions of these two systems are limited to the Southwest, where they are considered to be at the northern limit of their distribution. These systems also depend on low intensity frequent fires that require an open stand structure. Within Region 3 Forests, the Tonto National Forest has 41% of Madrean pineoak woodlands and 15% of Madrean encinal. Also, the Forest manages 24% of all pine-oak woodlands in Arizona and New Mexico. In addition to these upland types, the Tonto National Forest also has several significant riparian systems. Over 20% of the mixed broad-leaf deciduous riparian forest and montane willow riparian forests within Region 3 occur on the Tonto National Forest.

The variety of PNVTs that exist on the Forest provide significant challenges and opportunities for sustaining a broad range of biodiversity. Each of these systems is associated with a unique

suite of ecological process and disturbance regimes that support the vegetation composition and structure, as well as a variety of animal species that depend on them. Understanding the historic range of conditions for these systems, and how they function to sustain the diversity that depends on them, may be a useful tool in forest planning for developing desired conditions for the vegetation systems and identifying management strategies. Because of the number of PNVTs with widespread distributions on the Forest, the Tonto National Forest has the ability and responsibility to develop strategies to sustain a broad variety of ecological systems and species.

Grasslands

Grasslands in the Southwest typically maintain high levels of diversity for both plants and animals. In part, the blending of several biogeographical regions (Parmenter and others 1995) results in a mixing of species from northern and southern regions. Also, southwestern grasslands lie adjacent to other habitat types and, along with grassland-specialist species, are used by generalist species from adjacent habitats (Parmenter and Van Devender 1995). This is particularly true on the Tonto, where altitudinal gradients lead to a blending of low and midelevation communities. Notably high diversity of many widespread animal groups, including invertebrates (e.g. grasshoppers, termites, and ants) and vertebrates (e.g. rodents), is associated with southwestern grasslands. The richness of these species found on southwestern grasslands is tied to the natural species composition, habitat structure, and productivity of the plant community (Arenz and Joern 1996, Lawton 1983).

Changes in the structure and function of grassland systems have been noted as the primary cause of the loss of native diversity within grasslands (Stacy 1995). Finch (2004) identified and summarized the major threats to grassland biodiversity as the loss of natural fire cycles, overgrazing by livestock, prairie dog eradication, exotic grasses, shrub encroachment, erosion, and habitat fragmentation. The Arizona Statewide Grasslands Assessment documented shrub encroachment as a threat on the Tonto National Forest, as over 70% of grasslands on the Tonto where current condition was assessed are shrub invaded. Increases in shrub cover within grasslands can significantly affect richness of associated species. While the diversity of some groups, such as certain species of birds, may actually increase due to increased vertical structure associated with shrubs or trees (Knopf and Scott 1990) these changes are generally associated with increases in habitat generalists and a sharp decline in grassland specialists (Knopf 1992).

A key characteristic of shrub-invaded grasslands is its restoration potential. The potential to restore shrub-invaded grasslands is affected by a complex web of interacting physical and biological factors that include climate, topography, grazing, introduced/invasive species, and fire. Shrub cover can be reduced with prescribed burns when sufficient fuels are present to carry a fire of adequate intensity (Brunson and others 2001). Often, the fuels required to allow fires of adequate intensity to achieve this goal are lacking, and areas must be rested from grazing to allow fuels to accumulate. The number of growing seasons of rest needed to accumulate these fuels varies from site to site. Schussman and Gori (2004) estimated that 44% of sites in Arizona could be burned with three growing seasons or less of rest, while the remainder of grasslands would need longer periods of rest.

According to the Arizona Grasslands Assessment, a small proportion (5.3%) of grasslands on the Tonto National Forest have exceeded a threshold of 35% shrub cover that indicates a type conversion from grassland to shrubland. This transition can result in a likely permanent loss of grassland systems and the species that depend on them. Even given long periods (50 years) of grazing rest, it is unlikely that these former grasslands can be restored to open native conditions (Hennessey and others 1983). While increases in perennial grass cover may occur (Valone and others. 2002) at certain sites based upon soil type, erosion levels and shrub species composition, it is unlikely that these sites will accumulate sufficient fine fuels to carry a fire intense enough to reduce shrub cover and restore open grassland conditions.

Riparian and Aquatic Species and Systems

Aquatic and Riparian systems are obviously an important component of the diversity that exists on the Tonto National Forest. According to the Arizona Freshwater Assessment, the Tonto National Forest includes 32% of all occupied stream miles within Region 3 National Forests in Arizona, and 39% of stream reaches with occurrences of 5 or more species. More than half of the stream segments within National Forests in Arizona with occurrences of desert pupfish, headwater chub, and roundtail chub occur on the Tonto National Forest.

Based on Olden and Poff (2005), it is evident that native fish distributions within the Lower Colorado watershed and throughout the Southwest are dynamic, with the distribution of most native fishes declining. Olden and Poff (2005) also found a significant relationship between distributional declines and probability of local extirpation for native fish species. Olden and Poff (2005) determined that nine of 12 native fish species on the Tonto have declining distributions, which suggests an increased probability of local extirpations these species. The Freshwater Assessment clearly identifies occurrences of these native fish on the Tonto National Forest. Within a forest planning context, it may be important to consider the uses and activities that occur within these areas to assess their compatibility with maintaining the distribution and populations of native fish on the Tonto National Forest.

The many causes of native fish decline vary over time and space. Demands placed upon the region's limited water supplies are increasing as Arizona's population continues to grow. This and other activities occurring outside Forest boundaries may threaten the status of resources USFS is responsible for managing in a sustainable manner. Regional assessment data summarized here demonstrate the important role USFS plays in managing native fish habitat. Changes documented in native fish distribution combined with increasing pressure on limited water supplies indicate that native fish, watershed, and ground-water management may be an important focal area for comprehensive evaluation in forest plan revisions.

Species Richness and Conservation Status

As habitat loss and degradation is a major threat for many species of conservation concern, maintaining healthy vegetation systems that support these species should be an important component in sustaining viable populations of species of conservation concern on the Tonto National Forest. The assessments discussed in this report provide important information on the systems, and their locations on the Forest, that are important for maintaining system and species diversity. For instance, the analysis of PNVTs highlighted the important vegetation systems that occur on the Tonto, which include desert communities, semi-desert grasslands, interior chaparral, Madrean encinal, and Madrean pine-oak woodland. In addition, conservation areas, identified through ecoregional assessments, identify and delineate areas on the landscape that provide the greatest opportunity for sustaining these systems and the species they support.

All of the ranger districts on the Tonto are overlapped by one or more conservation areas. These conservation areas include 132 conservation targets, including 108 individual species. The specific locations where conservation areas overlap the Tonto highlight important places for the conservation of ecosystem and species diversity on the Forest. While these areas are not the only places where important species occur, these areas of overlap represent the most viable locations on the Tonto for sustaining the important species, ecological systems, and biological processes that are key to insuring sustainability on the Forest.

Relevance to Forest Planning

This analysis of existing regional assessment information identifies important biological and ecological characteristics of the Tonto National Forest. This information serves as an important baseline for addressing the ecological sustainability component of the forest plan process under the new National Forest Management Act planning regulations, both in terms of ecosystem and species diversity. It may also be useful in understanding the current condition of ecological resources on the Tonto, identifying ecological characteristics that may be useful in defining desired future conditions, and identifying areas where changes in management may be necessary to sustain biodiversity. For example, the analysis of ecosystem data demonstrates the variety of systems that occur on the Tonto, and identifies systems (and their associated species diversity) for which the Tonto has disproportionate responsibility within the context of Region 3 Forests, such as the desert communities and interior chaparral.

Ecoregional assessments provide a strategic, regional perspective on maintaining biodiversity at large, ecoregional scales that may be useful in forest planning. The suite of conservation areas identified in the ecoregional assessments represents the minimum area on the landscape needed to maintain the region's biodiversity and may serve as priority areas for considering the impacts of management on ecological sustainability. Used within a Forest planning context, consideration of conservation areas incorporates, by default, a regional perspective on ecological sustainability and demonstrates consideration of sustainability issues at scales beyond its boundaries.

Within the forest planning framework, it may be useful to evaluate currently allowable land uses and activities within conservation areas and determine associated impacts to biodiversity. As an example, a synthesis of conservation area overlap with designated wilderness and inventoried roadless areas on the Tonto demonstrates the variety of current management emphases and activities that occur within conservation areas. For forest planning purposes, it may be useful to determine the compatibility of current forest structure and ecological processes within these overlap areas with biodiversity goals, and identify management actions that may be needed to achieve sustainability. It is apparent that achieving biodiversity sustainability on the Gila must be accomplished within the varied uses and activities that occur on the Forest. Regardless of the types of land use considered, conservation areas provide a means to prioritize consideration of areas based on their importance to biodiversity sustainability.

While the above example focused on wilderness and roadless areas, it is important to note that conservation areas do not imply the need for special protections or blanket restriction of activities. Rather, conservation areas can be viewed as priority areas, based on the large scale perspective of ecoregional assessments, for assessing the impacts of ongoing or planned uses and activities in regards to their compatibility with sustaining biodiversity at regional scales. To aid in these planning efforts, each conservation area has associated with it a suite of conservation targets (species, vegetation communities, and ecological systems, and features) that are representative of the biodiversity in that area. Evaluation of the environmental and ecological needs of these conservation targets, including both the habitats and ecological processes that support them, as well as identifying threats to their sustainability can be used to assess the compatibility of ongoing or planned uses or activities in these areas.

For example, the Arnett Creek conservation area encompasses 18,700 acres and lies completely within the Tonto National Forest. Ten conservation targets, including 9 individual species and 1 feature (streams, springs and sinks; see Appendix 10-C), are associated with the Arnett Creek conservation area. These targets can be used as a tool to assess the compatibility of current or planned activities within the conservation area with sustainability goals. For example, it may be useful to evaluate current conditions of the aquatic systems and communities within this conservation area, identify threats to their sustainability, and identify potential changes in management that would mitigate these potential threats.

References

- Arenz, C.L. and Joern, A. 1996. Prairie legacies -- invertebrates. Pages 91-109. In: F.B. Samson and F.L. Knopf, eds. Prairie conservation: preserving North America's most endangered ecosystem. Washington, DC: Island Press.
- Brunson, E., Gori, D., and Backer, D. 2001. Watershed improvement to restore riparian and aquatic habitat on the Muleshoe Ranch CMA. Report to the Arizona Water Protection Fund, Project Number 97-035.
- Finch, Deborah M., Editor. 2004. Assessment of grassland ecosystem conditions in the Southwestern United States. Volume 1. Gen. Tech. Rep. RMRS-GTR-135-vol. 1. Fort Collins, CO: U.S. Department of Agriculture, Forest Service, Rocky Mountain Research Station. p.167.
- Gori, D.F., and C.A.F. Enquist. 2003. An assessment of the spatial extent and condition of grasslands in central and southern Arizona, southwestern New Mexico, and Northern Mexico. Prepared by The Nature Conservancy, Arizona Chapter. 28 pp.
- Hennessy, J.T., Gibbens, R.P., Tromble, J.M., and Cardenas, M. 1983. Vegetation changes from 1935 to 1980 in mesquite dunelands and former grasslands of southern New Mexico. Journal of Range Management 36: 370-374.
- Lawton, J.H. 1983. Plant architecture and the diversity of phytophagous insects. Annual Review of Entomology. 28: 23-29.
- Knopf, F.L. 1992. Faunal mixing, faunal integrity, and the biopolitical template for diversity conservation. Transactions of the North American Wildlife and Natural Resources Conference. 57: 330-342.
- Knopf, F.L. and Scott, M. L. 1990. Altered flows and created landscapes in the Platte River Headwaters, 1840-1990. Pages 47-70. In: J.M. Sweeney, ed. Management of Dynamic Ecosystems. West Lafayette: North Central Section, Wildlife Society.
- Olden, J.D. and Poff, N.L. 2005. Long-term trends of native and non-native fish faunas in the American Southwest. Animal Biodiversity and Conservation 28: 75-89.
- Parmenter, R. R., Brantley, S. L., Brown, J. H., Crawford, C. S., Lightfoot, D. C. and Yates, T. L. 1995. Diversity of animal communities on southwestern rangelands: species patterns, habitat relationships, land management. Pages 50-71. In: N.E. West, ed. Biodiversity on Rangelands. Logan: Utah State University, College of Natural Resources.
- Parmenter, R.R. and Van Devender T.R. 1995. Diversity, spatial variability, and functional roles of vertebrates in the desert grassland. Pages 196-229. In: M.P. McClaran and T.R. Van Devender, eds. The desert grassland. Tucson: University of Arizona Press.

- Schussman, H. and Gori D.F. 2004. An ecological assessment of the Bureau of Land Management's Current Fire Management Plans: Materials and Recommendations for future fire planning. The Nature Conservancy, Tucson, Arizona.
- Stacey, P.B. 1995. Diversity of rangeland bird populations. Pages 33-41. In: N.E. West, ed. Biodiversity on Rangelands. Logan: Utah State University, College of Natural Resources.
- Turner, D.S. and List, M. In Prep. Mapping Arizona's Native Fish Distributions: A Tool for Conservation Analysis.
- U.S. Geological Survey National Gap Analysis Program. 2004. Provisional Digital Land Cover Map for the Southwestern United States. Version 1.0. RS/GIS Laboratory, College of Natural Resources, Utah State University.
- Valone, T.J, Meyer, M., Brown, J.H. and Chew R. M. 2002. Timescale of perennial grass recovery in desertified arid grasslands following livestock removal. Conservation Biology 16: 995-1002.

Appendix 12-A. Plants and animals of the Tonto National Forest. Refer to Chapter 2 for more information on how the data was generated for this table. Also, see information regarding the R3 Species data base at www.azconservation.org.

Appendix 12-B. Conservation targets (N=132), by target type, that occur on one or more of 15 conservation areas that overlap the Tonto National Forest in Arizona.

Target Type / Scientific Name	Common Name	Habitat Type	# of Conservation Areas	Conservation Areas ^A
Target Type / Scientific Name	Common Name	Habitat Type	Aleas	Aleas
Amphibian				
Bufo microscaphus microscaphus		Aquatic/Riparian	6	1,4,9,12,13,15
Hyla eximia	Mountain Treefrog	Aquatic/Riparian	4	6,9,13,15
Rana chiricahuensis	Chiricahua Leopard Frog	Aquatic/Riparian	3	9,13,15
Rana pipiens	Northern Leopard Frog	Aquatic/Riparian	2	6,15
Rana yavapaiensis	Yavapi Leopard Frog	Aquatic/Riparian	12	1,3,4,5,7,8,9,11,1 ,13,14,15
Bird				
Accipiter gentilis	Northern Goshawk	Terrestrial	4	6,9,13,15
Buteo albonotatus	Zone-Tailed Hawk	Aquatic/Riparian	3	1,4,11
Buteogallus anthracinus	Common Black-Hawk	Aquatic/Riparian	5	1,4,6,13,15
Ceryle alcyon	Belted Kingfisher	Aquatic/Riparian	2	6,15
Cinclus mexicanus	American Dipper	Aquatic/Riparian	1	13
Coccyzus americanus occidentalis	Western Yellow-Billed Cuckoo	Aquatic/Riparian	3	1,13,15
Colaptes chrysoides	Gilded Flicker	Terrestrial	1	13
Dendroica petechia	Yellow Warbler	Aquatic/Riparian	1	13
Empidonax traillii extimus	Southwest Willow Flycatcher	Aquatic/Riparian	2	13,15
Falco peregrinus anatum	American Peregrine Falcon	Terrestrial	3	5,13,15
Glaucidium brasilianum cactorum	Cactus Ferruginous Pygmy Owl	Terrestrial	1	13
Haliaeetus leucocephalus	Bald Eagle	Terrestrial	3	1,13,15
Pipilo aberti	Abert's Towhee	Aquatic/Riparian	1	13
Rallus longirostris yumanensis	Yuma Clapper Rail	Aquatic/Riparian	1	13
Strix occidentalis lucida	Mexican Spotted Owl	Terrestrial	7	5,6,7,9,11,13,15
Fish				
Agosia chrysogaster	Longfin Dace	Aquatic/Riparian	6	1,3,4,5,13,15
Catostomus clarki	Desert Sucker	Aquatic/Riparian	7	1,3,6,7,9,13,15
Catostomus insignis	Sonora Sucker	Aquatic/Riparian	4	7,9,13,15

^A 1=Agua Fria Watershed, 2=Apache Peaks, 3=Arnett Creek, 4=Camp Creek/ New River Mesa, 5=Campaign Creek/Superstition Mountains, 6=Canyon Creek Complex, 7=Deadman Creek/ Mazatzal Wilderness, 8=Four Peaks, 9=Mogollon Canyons Complex, 10=Pinal Creek, 11=Pinal Mountains, 12=Pinto Creek/ Webster Mountain, 13=Salt/Verde/Tonto Creek, 14=Tonto National Forest, 15=Upper Verde River Watershed

arget Type / Scientific Name	Common Name	Habitat Type	# of Conservation Areas	Conservation Areas ^A
Catostomus latipinnis	Flannelmouth Sucker	Aquatic/Riparian	1	3
Catostomus sp 3	Little Colorado Sucker	Aquatic/Riparian	2	9,13
Cyprinodon macularius	Desert Pupfish	Aquatic/Riparian	1),15
Cyprinodon macularius macularius	Desert Pupfish	Aquatic/Riparian	3	1,3,13
Gila elegans	Bonytail Chub	Aquatic/Riparian	1	13
Gila intermedia	Gila Chub	Aquatic/Riparian	4	1,7,13,15
Gila robusta	Roundtail Chub	Aquatic/Riparian	5	1,7,9,13,15
Lepidomeda vittata	Little Colorado Spinedace	Aquatic/Riparian	1	9
Meda fulgida	Spikedace	Aquatic/Riparian	2	13,15
Plagopterus argentissimus	Woundfin	Aquatic/Riparian	1	13,15
Poeciliopsis occidentalis	w oundrin	Aquatic/Riparian	1	13
Poeciliopsis occidentalis Poeciliopsis occidentalis occidentalis	Gila Topminnow Infraspecific.	Aquatic/Riparian	1 7	1,3,4,5,13,14,15
Ptychocheilus lucius	Colorado Pikeminnow	Aquatic/Riparian	1	1,5,4,5,15,14,15
Rhinichthys cobitis	Loach Minnow	Aquatic/Riparian	1	13
Rhinichthys coollis Rhinichthys osculus	Speckled Dace	Aquatic/Riparian	6	1,4,6,7,13,15
nsect				
Abedus herberti	Giant Water Bug	Aquatic/Riparian	1	15
Agathon arizonicus	Glant water bug	Terrestrial	1	13
Cicindela oregona maricopa	Maricopa Tiger Beetle	Aquatic/Riparian	6	1,9,12,13,14,15
Cylloepus parkeri	Parker's Cylloepus Riffle Beetle	Aquatic/Riparian	1	1,9,12,13,14,13
Metrichia volada	r arker's Cynoepus Kinne Beene	Aquatic/Riparian	1	15
Psephenus montanus	White Mountains Water Penny Beetle	Aquatic/Riparian	1	13
fammal				
Antilocapra americana	Pronghorn	Terrestrial	2	1,15
Corynorhinus townsendii pallescens	Pale Lump-nosed Bat	Terrestrial	2	2,13
Idionycteris phyllotis	Allen's Big-Eared Bat	Terrestrial	1	13
Macrotus californicus	California Leaf-Nosed Bat	Terrestrial	2	1,13
Myotis lucifugus occultus		Terrestrial	4	1,11,13,15
Myotis thysanodes	Fringed Myotis Bat	Terrestrial	3	6,13,15
Myotis velifer	Cave Myotis Bat	Terrestrial	3	1,2,13
Nyctinomops femorosaccus	Pocketed Free-Tailed Bat	Terrestrial	2	1,3
Nyctinomops macrotis	Big Free-Tailed Bat	Terrestrial	1	15
Sciurus arizonensis	Arizona Gray Squirrel	Terrestrial	6	1,6,7,8,13,15
Sorex nanus	Dwarf Shrew	Terrestrial	1	13

Target Type / Scientific Name	Common Name	Habitat Type	# of Conservation Areas	Conservation Areas ^A
Ursus americanus	Black Bear	Terrestrial	10	1,2,4,5,6,7,8,11,13, , 15
Zapus hudsonius luteus	New Mexican Jumping Mouse	Aquatic/Riparian	1	13
Mollusk				
Anodonta californiensis	California Floater	Aquatic/Riparian	1	13
Pyrgulopsis glandulosa	Verde Rim Springsnail	Aquatic/Riparian	1	1
Pyrgulopsis montezumensis	Montezuma Well Springsnail	Aquatic/Riparian	1	15
Pyrgulopsis morrisoni	Page Springsnail	Aquatic/Riparian	1	15
Pyrgulopsis simplex	Fossil Springsnail	Aquatic/Riparian	1	15
Pyrgulopsis sola	Brown Springsnail	Aquatic/Riparian	1	15
Pyrgulopsis trivialis	1 0	Aquatic/Riparian	1	13
Reptile				
Cnemidophorus flagellicaudus	Gila Spotted Whiptail	Terrestrial	1	9
Gopherus agassizii	Desert Tortoise	Terrestrial	1	14
Lampropeltis pyromelana	Sonoran Mountain Kingsnake	Terrestrial	1	9
Phyllorhynchus browni lucidus	Maricopa Leafnose Snake	Terrestrial	2	3,13
Thamnophis eques megalops	Mexican Garter Snake	Aquatic/Riparian	3	1,13,15
Thamnophis rufipunctatus	Narrowhead Garter Snake	Aquatic/Riparian	4	6,9,13,15
Xantusia vigilis		Terrestrial	1	14
Plant-Vascular				
Abutilon parishii	Parish's Abutilon	Terrestrial	1	5
Agave arizonica	Arizona Agave	Terrestrial	3	1,4,13
Agave delamateri	Tonto Basin Agave	Terrestrial	4	8,10,13,15
Agave murpheyi	Murphy Agave	Terrestrial	3	1,3,13
Allium gooddingii	Goodding's Onion	Aquatic/Riparian	1	13
Carex ultra	Cochise Sedge	Aquatic/Riparian	1	15
Castilleja mogollonica	-	Terrestrial	1	13
Cimicifuga arizonica	Arizona Bugbane	Aquatic/Riparian	2	9,13
Cirsium parryi ssp mogollonicum	e e e e e e e e e e e e e e e e e e e	Terrestrial	1	9
Clematis palmeri		Terrestrial	1	13
Echinocereus triglochidatus var. Arizonicus	Arizona Hedgehog Cactus	Terrestrial	4	2,5,11,13
Ericameria brachylepis		Terrestrial	3	1,5,13
Erigeron anchana		Terrestrial	3	5,13,15
Erigeron piscaticus	Fish Creek Fleabane	Aquatic/Riparian	1	5

Target Type / Scientific Name	Common Name	Habitat Type	# of Conservation Areas	Conservation Areas ^A
Erigeron pringlei	Pringle's Fleabane	Terrestrial	1	11
Erigeron saxatilis	8	Terrestrial	1	9
Eriogonum apachense		Terrestrial	1	15
Eriogonum ripleyi	Ripley's Wild Buckwheat	Terrestrial	3	4,13,15
Heuchera eastwoodiae	Senator Mine Allum-Root Pinaleno Mountains	Terrestrial	2	1,9
Hymenoxys ambigens var. Ambigens	Rubberweed/Pinaleno Mountain Plummera	Terrestrial	1	11
Hymenoxys jamesii		Terrestrial	1	15
Justicia candicans		Terrestrial	2	5,13
Lotus mearnsii var. Equisolensis		Terrestrial	2	4,13
Mabrya acerifolia	Mapleleaf Snapdragon	Terrestrial	2	5,13
Penstemon nudiflorus	Flagstaff Beardtongue	Terrestrial	1	15
Perityle gilensis var. Salensis	e e	Terrestrial	1	13
Perityle saxicola	Fish Creek Rockdaisy	Terrestrial	2	5,13
Potentilla multifoliolata	·	Terrestrial	1	9
Purshia subintegra	Arizona Cliff Rose	Terrestrial	2	13,15
Rumex orthoneurus	Bloomer's Dock	Aquatic/Riparian	4	6,9,13,15
Salvia amissa	Catalina Mountain Sage	Aquatic/Riparian	1	13
Salvia davidsonii		Terrestrial	1	13
Salvia dorrii ssp mearnsii		Terrestrial	1	15
Senecio neomexicanus var. Metcalfei	Metcalf's Groundsel	Terrestrial	1	13
Senecio quaerens	New Mexico Groundsel	Terrestrial	1	13
Talinum validulum	Western Flame Flower	Terrestrial	1	15
Washingtonia filifera		Aquatic/Riparian	1	1
Community				
Blue Spruce Forest Community (specific)		Terrestrial	1	13
Cienega		Aquatic/Riparian	4	1,8,13,15
Ponderosa Pine Forest Community (specific)		Terrestrial	2	9,13
Subalpine Forest Community (specific)		Terrestrial	1	9
White Fir Forest Community (specific)		Terrestrial	6	9
Ecological System			ć	
Apachean Grassland and Savanna Condition Class		Terrestrial	4	1,7,13,15
Apachean Grassland and Savanna Condition Class		Terrestrial	2	1,15
Apachean Grassland and Savanna Condition Class	В	Terrestrial	5	1,2,7,13,15

			# of Conservation	Conservation
Target Type / Scientific Name	Common Name	Habitat Type	Areas	Areas ^A
Apachean Shrubland		Terrestrial	8	1,2,4,7,10,11,13, 15
Desert Wash		Aquatic/Riparian	4	7,12,13,15
Interior Chaparral		Terrestrial	11	1,2,4,5,7,8,10,11, 12,13,15
Madrean Encinal		Terrestrial	4	7,11,13,15
Madrean Oak-Pine Woodland		Terrestrial	5	5,8,11,12,13
Montane Grassland		Terrestrial	1	6
Montane Mixed Forest		Terrestrial	5	5,9,11,13,15
Montane Riparian Woodland and Shrubland		Aquatic/Riparian	6	1,5,6,7,13,15
Pinyon-Juniper Woodland		Terrestrial	11	1,2,4,5,7,8,10,11, 12,13,15
Playa		Aquatic/Riparian	2	4,15
Ponderosa Pine Forest and Woodland		Terrestrial	6	2,6,7,8,13,15
Riparian Woodland		Aquatic/Riparian	6	1,5,7,12,13,15
Sonoran Desert Scrub		Terrestrial	10	1,2,4,5,7,8,10,11, 13,15
Feature				
Ecological gradient		Terrestrial	1	1
Riparian habitat and watershed, springs.		Aquatic/Riparian	1	9
Streams, springs and sinks (group)		Aquatic/Riparian	1	3

onservation Area/				Global	ESA
arget Type	Scientific Name	Common Name	Habitat Type	Rank	Statu
ana Fria Watanahad					
gua Fria Watershed Amphibian	Rana yavapaiensis	Yavapi Leopard Frog	Aquatic/Riparian	G4	
Amphibian	Bufo microscaphus microscaphus	Tavapi Leopard Prog	Aquatic/Riparian	G4 G3	
Ampinolan	вијо тистозсарниз тистозсарниз		Aqualic/Ripariali	05	PS:L7
Bird	Haliaeetus leucocephalus	Bald Eagle	Terrestrial	G4	PDL
Bird	Buteo albonotatus	Zone-Tailed Hawk	Aquatic/Riparian	G4	
Bird	Buteogallus anthracinus	Common Black-Hawk	Aquatic/Riparian	G4	
Bird	Coccyzus americanus occidentalis	Western Yellow-Billed Cuckoo	Aquatic/Riparian	G3	С
Fish	Agosia chrysogaster	Longfin Dace	Aquatic/Riparian	G4	SC
Fish	Cyprinodon macularius	Desert Pupfish	Aquatic/Riparian	G1	LE
Fish	Cyprinodon macularius macularius	Desert Pupfish	Aquatic/Riparian	G1	LE
Fish	Gila robusta	Roundtail Chub	Aquatic/Riparian	G3	PS
Fish	Catostomus clarki	Desert Sucker	Aquatic/Riparian	G3	SC
Fish	Poeciliopsis occidentalis occidentalis	Gila Topminnow Infraspecific.	Aquatic/Riparian	G3	LE
Fish	Rhinichthys osculus	Speckled Dace	Aquatic/Riparian	G5	PS
Fish	Gila intermedia	Gila Chub	Aquatic/Riparian	G2	PE
Insect	Cicindela oregona maricopa	Maricopa Tiger Beetle	Aquatic/Riparian	G3	
Mammal	Ursus americanus	Black Bear	Terrestrial	G5	
Mammal	Sciurus arizonensis	Arizona Gray Squirrel	Terrestrial	G4	
Mammal	Nyctinomops femorosaccus	Pocketed Free-Tailed Bat	Terrestrial	G4	
Mammal	Myotis lucifugus occultus		Terrestrial	G3	
Mammal	Antilocapra americana	Pronghorn	Terrestrial	G5	
Mammal	Macrotus californicus	California Leaf-Nosed Bat	Terrestrial	G4	
Mammal	Myotis velifer	Cave Myotis Bat	Terrestrial	G5	
Mollusk	Pyrgulopsis glandulosa	Verde Rim Springsnail	Aquatic/Riparian	G1	
Reptile	Thamnophis eques megalops	Mexican Garter Snake	Aquatic/Riparian	G3	
Plant-Vascular	Washingtonia filifera		Aquatic/Riparian	G2	
Plant-Vascular	Agave arizonica	Arizona Agave	Terrestrial	G1	LF
Plant-Vascular	Agave murpheyi	Murphy Agave	Terrestrial	G2	SC
Plant-Vascular	Heuchera eastwoodiae	Senator Mine Allum-Root	Terrestrial	G3	
Plant-Vascular	Ericameria brachylepis		Terrestrial	G4	
Community	Cienega		Aquatic/Riparian	GU	
Ecological System	Apachean Shrubland		Terrestrial	GU	
Ecological System	Pinyon-Juniper Woodland		Terrestrial	GU	
Ecological System	Riparian Woodland		Aquatic/Riparian	GU	

Appendix 12-C. Conservation targets associated with 15 conservation areas that overlap the Tonto National Forest in Arizona.

Conservation Area/				Global	ESA
Target Type	Scientific Name	Common Name	Habitat Type	Rank	Status
Ecological System	Sonoran Desert Scrub		Terrestrial	GU	
Ecological System	Interior Chaparral		Terrestrial	GU	
Ecological System	Montane Riparian Woodland and Shrubl		Aquatic/Riparian	GU	
Ecological System	Apachean Grassland and Savanna Condi		Terrestrial	GU	
Ecological System	Apachean Grassland and Savanna Condi		Terrestrial	GU	
Ecological System	Apachean Grassland and Savanna Condi	tion Class B	Terrestrial	GU	
Feature	Ecological gradient		Terrestrial	GU	
Apache Peaks					
Mammal	Corynorhinus townsendii pallescens	Pale Lump-nosed Bat	Terrestrial	G4	
Mammal	Ursus americanus	Black Bear	Terrestrial	G5	
Mammal	Myotis velifer	Cave Myotis Bat	Terrestrial	G5	
Plant-Vascular	Echinocereus triglochidatus var. arizonicus	Arizona Hedgehog Cactus	Terrestrial	G2	LE
Ecological System	Apachean Shrubland		Terrestrial	GU	
Ecological System	Pinyon-Juniper Woodland		Terrestrial	GU	
Ecological System	Ponderosa Pine Forest and Woodland		Terrestrial	GU	
Ecological System	Interior Chaparral		Terrestrial	GU	
Ecological System	Sonoran Desert Scrub		Terrestrial	GU	
Ecological System	Apachean Grassland and Savanna Condi	tion Class B	Terrestrial	GU	
Arnett Creek					
Amphibian	Rana yavapaiensis	Yavapi Leopard Frog	Aquatic/Riparian	G4	
Fish	Poeciliopsis occidentalis occidentalis	Gila Topminnow Infraspecific.	Aquatic/Riparian	G3	LE
Fish	Cyprinodon macularius macularius	Desert Pupfish	Aquatic/Riparian	G1	LE
Fish	Catostomus latipinnis	Flannelmouth Sucker	Aquatic/Riparian	G3	SC
Fish	Catostomus clarki	Desert Sucker	Aquatic/Riparian	G3	SC
Fish	Agosia chrysogaster	Longfin Dace	Aquatic/Riparian	G4	SC
Mammal	Nyctinomops femorosaccus	Pocketed Free-Tailed Bat	Terrestrial	G4	
Reptile	Phyllorhynchus browni lucidus	Maricopa Leafnose Snake	Terrestrial	G2	
Plant-Vascular	Agave murpheyi	Murphy Agave	Terrestrial	G2	SC
Feature	Streams, springs and sinks (group)		Aquatic/Riparian	GU	
Camp Creek/ New River	Mesa				
Amphibian	Rana yavapaiensis	Yavapi Leopard Frog	Aquatic/Riparian	G4	
Amphibian	Bufo microscaphus microscaphus	······································	Aquatic/Riparian	G3	
Bird	Buteogallus anthracinus	Common Black-Hawk	Aquatic/Riparian	G4	
Bird					

nservation Area/	a			Global	ESA
get Type	Scientific Name	Common Name	Habitat Type	Rank	Status
Fish	Agosia chrysogaster	Longfin Dace	Aquatic/Riparian	G4	SC
Fish	Rhinichthys osculus	Speckled Dace	Aquatic/Riparian	G5	PS
Fish	Poeciliopsis occidentalis occidentalis	Gila Topminnow Infraspecific.	Aquatic/Riparian	G3	LE
Mammal	Ursus americanus	Black Bear	Terrestrial	G5	
Plant-Vascular	Lotus mearnsii var. equisolensis		Terrestrial	G1	
Plant-Vascular	Agave arizonica	Arizona Agave	Terrestrial	G1	LE
Plant-Vascular	Eriogonum ripleyi	Ripley's Wild Buckwheat	Terrestrial	G2	
Ecological System	Interior Chaparral		Terrestrial	GU	
Ecological System	Sonoran Desert Scrub		Terrestrial	GU	
Ecological System	Apachean Shrubland		Terrestrial	GU	
Ecological System	Pinyon-Juniper Woodland		Terrestrial	GU	
Ecological System	Playa		Aquatic/Riparian	GU	
mpaign Creek/Supers	tition Mountains				
Amphibian	Rana yavapaiensis	Yavapi Leopard Frog	Aquatic/Riparian	G4	
Bird	Strix occidentalis lucida	Mexican Spotted Owl	Terrestrial	G3	LT
Bird	Falco peregrinus anatum	American Peregrine Falcon	Terrestrial	G3	
Fish	Agosia chrysogaster	Longfin Dace	Aquatic/Riparian	G4	SC
Fish	Poeciliopsis occidentalis occidentalis	Gila Topminnow Infraspecific.	Aquatic/Riparian	G3	LE
Mammal	Ursus americanus	Black Bear	Terrestrial	G5	
Plant-Vascular	Perityle saxicola	Fish Creek Rockdaisy	Terrestrial	G1	
Plant-Vascular	Justicia candicans	•	Terrestrial	G4	
Plant-Vascular	Mabrya acerifolia	Mapleleaf Snapdragon	Terrestrial	G2	
Plant-Vascular	Abutilon parishii	Parish's Abutilon	Terrestrial	G2	
Plant-Vascular	Erigeron anchana		Terrestrial	G2	
Plant-Vascular	Erigeron piscaticus	Fish Creek Fleabane	Aquatic/Riparian	G1	
Plant-Vascular	Ericameria brachylepis		Terrestrial	G4	
Plant-Vascular	Echinocereus triglochidatus var. arizonicus	Arizona Hedgehog Cactus	Terrestrial	G2	LE
Ecological System	Interior Chaparral		Terrestrial	GU	
Ecological System	Montane Riparian Woodland and Shrubl	and	Aquatic/Riparian	GU	
Ecological System	Montane Mixed Forest		Terrestrial	GU	
Ecological System	Riparian Woodland		Aquatic/Riparian	GU	
Ecological System	Pinyon-Juniper Woodland		Terrestrial	GU	
Ecological System	Sonoran Desert Scrub		Terrestrial	GU	
Ecological System	Madrean Oak-Pine Woodland		Terrestrial	GU	

Target TypeScientific NameCommon NameHabitat TypeRankStatusCanyon Creck ComplexAmphibianRone pipersNorthern Leopard FrogAquatic/RiparianG5AmphibianHyle extinitMountain TreefrogAquatic/RiparianG4BirdBird subrogallus antracienusCommon Black-HawkAquatic/RiparianG4BirdStrix occidentalis lucidaMexican Spotted OwlTerrestrialG3LTBirdCeryle alcyonBclicd KingfisherAquatic/RiparianG3SCFishCatostomus clarkiDesern SuckerAquatic/RiparianG3SCFishRhinichhys osculusSpeckled DaceAquatic/RiparianG3SCMammalSciurus arizonensisArizona Gray SquirrelTerrestrialG4MammalUrsus americanusBlack BearTerrestrialG3Plant-VascularRumeo tribunctatusNarowhead Gater SnakeAquatic/RiparianG3Ecological SystemMontane Riparian WoodlandBloomer's DockAquatic/RiparianG4Ecological SystemMontane Riparian WoodlandTerrestrialG1LTFishGila intermediaGila ChubAquatic/RiparianG3SCFishGila internedGatostriaCreekAquatic/RiparianG3SCPlant-VascularRame yaroptiensisYavapi Loopard FrogAquatic/RiparianG4LFishGila intermediaGila ChubAquatic/RiparianG3LFish<	Conservation Area/				Global	ESA
Amphibian Rana pipiens Northern Leopard Frog Aquatic Riparian G5 Amphibian Hyla extinia Mountain Treefrog Aquatic Riparian G4 Bird Birteogallus anthracinus Common Black-Hawk Aquatic Riparian G4 Bird Strix occidentalis lucida Mexican Spotted Owl Terrestrial G3 LT Bird Accipiter gentilis Northern Goshawk Terrestrial G5 Fish Catostomus clarki Desert Sucker Aquatic Riparian G5 Fish Rinichthys osculus Speckled Dace Aquatic Riparian G5 PS Mammal Myois thysanodes Fringed Myoits Bat Terrestrial G4 Mammal Ursus americanus Black Bear Terrestrial G3 L Matinal Myois thysanodes Fringed Myoits Bat Terrestrial G1 Errestrial G3 E Reptile Thamophis rigipunctatus Black Bear Terrestrial G3 E E Reptile Thamophis rigipunctatus Bloomer's Dock Aquatic Riparian G3 E <t< th=""><th>0 11</th><th>Scientific Name</th><th>Common Name</th><th>Habitat Type</th><th>Rank</th><th>Status</th></t<>	0 11	Scientific Name	Common Name	Habitat Type	Rank	Status
Amphibian Hyla ciximia Mountain Treefrog Aquatic/Riparian G4 Bird Bureogallus anthracinus Common Black-Hawk Aquatic/Riparian G4 Bird Strix occidentalis lucida Mexican Spotted Ov1 Terrestrial G3 LT Bird Ceryle alcyon Belted Kingfisher Aquatic/Riparian G5 S Fish Catostonus clarki Desert Sucker Aquatic/Riparian G3 SC Fish Catostonus clarki Desert Sucker Aquatic/Riparian G3 SC Mammal Sciurus arizonensis Arizona Gray Squirrel Terrestrial G4 Sci Mammal Myotis thysanodes Fringed Myotis Bat Terrestrial G4 Sci Mammal Myotis thysanodes Fringed Myotis Bat Terrestrial G3 L Reptile Thomophis rufpincetatus Narowhead Garter Snake Aquatic/Riparian G3 L Plant-Vascular Runex orthoneurus Bloomer's Dock Aquatic/Riparian G4 L Ecological System Ponterosa Pine Forest and Woodland Mexian Spotted Ov1 Terrestrial </td <td></td> <td></td> <td></td> <td></td> <td></td> <td></td>						
BirdBute ogallus and/racinusCommon Black-HawkAquatic/RiparianG4BirdStrix occidentalis lucidaMexican Spotted OwlTerrestrialG3I.TBirdCeryle alcyonBelled KingfisherAquatic/RiparianG5G5BirdAccipiter genilisNorthern GoshawkTerrestrialG5S6FishCatostomus clarkiDesert SuckerAquatic/RiparianG3SCFishRhinichthys osculusSpeckled DaceAquatic/RiparianG3SCMammalMyotis thysanodesFringed Myotis BatTerrestrialG4MammalUrsus americanusBlack BearTerrestrialG3FPlant-VascularRumes orthoneurusBloomer's DockAquatic/RiparianG3CUPlant-VascularRumes orthoneurusBloomer's DockAquatic/RiparianG3CUEcological SystemMontane Riparian Woodland and ShrublandTerrestrialGUTerrestrialGUEcological SystemMontane Riparian WoodlandMexican Spotted OwlTerrestrialG1LTBirdStrix occidentalis lucidaMexican Spotted OwlTerrestrialG3LTFishGila intermediaGila ChubAquatic/RiparianG3PSFishGila robustaRoundtail ChubAquatic/RiparianG3PSFishGila intermediaGila ChubAquatic/RiparianG3SCFishGila intermediaGila ChubAquatic/RiparianG3SC<						
BirdStrix occidentalis lucidaMexican Spotted OwlTerrestrialG3LTBirdCeryle aleyonBelted KingfisherAquatic/RiparianG5BirdAccipiter gentilisNorthem GoshawkTerrestrialG5FishCatostomus clarkiDesert SuckerAquatic/RiparianG3SCFishRhinichthys osculusSpeckled DaceAquatic/RiparianG3SCMammalSciurus arizonensisArizona Gray SquirrelTerrestrialG4MammalMyoits thysanodesFringed Myoits BatTerrestrialG4MammalUrsus americanusBlack BecarTerrestrialG3FReptileThamophis rufipunctatusNarowhead Garter SnakeAquatic/RiparianG3FPlant-VascularRumex orthoneurusBloomer's DockAquatic/RiparianG4FEcological SystemMontane Riparian WoodlandMexican Spotted OvlTerrestrialG4TEcological SystemMontane GrasslandTerrestrialG4LTTBirdStrix occidentalis lucidaMexican Spotted OvlTerrestrialG3LTFishGila intermediaGila ChubAquatic/RiparianG3LTFishGila internediaBlock BearTerrestrialG4LTFishGila internediaMexican Spotted OvlTerrestrialG4LTFishGila internediaGila ChubAquatic/RiparianG3PEFishGila internediaGila Ch						
BirdCeryle alcyonBelted KingfisherAquatic/RiparianG5BirdAccipiter gentilisNorthem GoshawkTerrestrialG5FishCatostomus clarkiDesert SuckerAquatic/RiparianG5P5MammalSciurus arizonensisArizona Gray SquirrelTerrestrialG4FishMammalMyotis thysanodesFringed Myotis BatTerrestrialG4FishMammalUrsus americanusBlack BearTerrestrialG5FishReptileThannophis rufpunctatusNarrowhead Garter SnakeAquatic/RiparianG3FPlant-VascularRunex orthoneurusBloomer's DockAquatic/RiparianG3FEcological SystemMontane Riparian Woodland and ShrublandAquatic/RiparianG3LTEcological SystemMontane GrasslandTerrestrialG1LTFishGila intermediaGila ChubAquatic/RiparianG3LTFishGila intermediaGila ChubAquatic/RiparianG3SCFishGila robustaRoundtail ChubAquatic/RiparianG3SCFishCatostomus clarkiDesert SuckerAquatic/RiparianG3SCFishCatostomus clarkiDesert SuckerAquatic/RiparianG3SCFishCatostomus clarkiDesert SuckerAquatic/RiparianG3SCFishCatostomus clarkiDesert SuckerAquatic/RiparianG3SCFishCatostomus clarkiDesert						
BirdAccipiter gentilisNorthern CoshawkTerrestrialG5FishCatostomus clarkiDesert SuckerAquatic/RiparianG5PSMammalSciurus arizonensisArizona Gray SquirelTerrestrialG4MammalMyotis thys anodesFringed Myotis BatTerrestrialG4MammalUrsus americanusBlack BearTerrestrialG5ReptileThamnophis rufipunctatusNarrowhead Garter SnakeAquatic/RiparianG3Ecological SystemMontane Riparian Woodland and ShrublandAquatic/RiparianG3EEcological SystemMontane GrasslandMentres ShockAquatic/RiparianG4BirdStrix occidentalis lucidaMentres Spotted ColTerrestrialG1Ecological SystemMontane GrasslandTerrestrialG1TEcological SystemMontane GrasslandTerrestrialG2PEFishGila intermediaGila ChubAquatic/RiparianG2PEFishGila crobustaRoundail ChubAquatic/RiparianG3PEFishGila crobustaRoundail ChubAquatic/RiparianG3SCFishCatostomus insignisSonoraSuckerAquatic/RiparianG3SCFishCatostomus insignisSonoraSuckerAquatic/RiparianG3SCFishCatostomus insignisSpeckled DaceAquatic/RiparianG3SCFishCatostomus elarkiDesent SuckerAquatic/Riparian <t< td=""><td></td><td></td><td>1</td><td></td><td></td><td>LT</td></t<>			1			LT
FishCatostonus clarkiDesert SuckerAquatic/RiparianG3SCFishRhinichthys osculusSpeckled DaceAquatic/RiparianG3PSMammalSciurus arizonensisArizona Gray SquirrelTerrestrialG4MammalMyotis thysanodesFringed Myotis BatTerrestrialG4MammalUrsus americanusBlack BearTerrestrialG3SCReptileThannophis rufpunctatusNarrowhead Garter SnakeAquatic/RiparianG3SCPlant-VascularRunex orthoneurusBloomer's DockAquatic/RiparianG3SCEcological SystemMontane GrasslandTerrestrialGUTerrestrialGUEcological SystemPonderosa Pine Forest and WoodlandTerrestrialGUTerrestrialG2Ecological SystemNartowhead Garter SnakeAquatic/RiparianG3LTEcological SystemNontane GrasslandTerrestrialG3LTEcological SystemRana yavapaiensisYavapi Leopard FrogAquatic/RiparianG2PEAmphibianRana yavapaiensisYavapi Leopard FrogAquatic/RiparianG3SCFishGila robustaRoundail ChubAquatic/RiparianG3SCFishGila robustaRoundail ChubAquatic/RiparianG3SCFishCatostonus clarkiDesert SuckerAquatic/RiparianG3SCFishCatostonus clarkiDesert SuckerAquatic/RiparianG3SC<	Bird	5 5				
FishRhinichthys osculusSpeckled DaceAquatic/RiparianG5PSMammalSciurus arizonensisArizona Gray SquirelTerrestrialG4MammalMyotis thysanodesFringed Myotis BatTerrestrialG5ReptileThammophis rafipunctatusNarrowhead Garter SnakeAquatic/RiparianG3Plant-VascularRumex orthoneurusBloomer's DockAquatic/RiparianG3Ecological SystemMontane Riparian Woodland and ShrublandAquatic/RiparianG1Ecological SystemMontane GrasslandTerrestrialG1Ecological SystemMontane GrasslandTerrestrialG2Deadman Creek/MazatzWotare GrasslandTerrestrialG3Deadman Creek/MazatzJavapaiensisYavapi Leopard FrogAquatic/RiparianG3BirdStrix occidentalis lucidaMexican Spotted OwlTerrestrialG3PEFishGila intermediaGila ChubAquatic/RiparianG3PSFishCatostomus insignisSonora SuckerAquatic/RiparianG3SCFishCatostomus sclarkiDesert SuckerAquatic/RiparianG3SCFishRhinichthys osculusSpeckled DaceAquatic/RiparianG3SCFishRhinichthys osculusSpeckled DaceAquatic/RiparianG3SCFishRhinichthys osculusSpeckled DaceAquatic/RiparianG5PSMammalStrums arizonensisArizona Gray SquirelTerrestrialG4 <td></td> <td></td> <td></td> <td></td> <td></td> <td></td>						
MammalSciurus urizonensisArizona Gray SquirrelTerrestrialG4MammalMyotis hysanodesFringed Myotis BatTerrestrialG5ReptileThamnophis rufipunctatusBlack BearTerrestrialG3Plant-VascularRunex orthoneurusBloomer's DockAquatic/RiparianG3Ecological SystemMontane Riparian Woodland and ShrublandAquatic/RiparianG1Ecological SystemPonderosa Pine Forest and WoodlandTerrestrialG1Ecological SystemPonderosa Pine Forest and WoodlandTerrestrialG3Ecological SystemMontane GrasslandTerrestrialG3LTFishGila intermediaGila ChubAquatic/RiparianG4BirdStrix occidentalis lucidaMexican Spotted OwlTerrestrialG3LTFishGila robustaRoundtail ChubAquatic/RiparianG2PEFishGila robustaRoundtail ChubAquatic/RiparianG3SCFishCatostomus insignisSonra SuckerAquatic/RiparianG3SCFishCatostomus clarkiDesert SuckerAquatic/RiparianG5PSMammalUrus americanusBlack BearTerrestrialG4MammalUrus americanusBlack BearTerrestrialG3SCFishCatostomus clarkiDesert SuckerAquatic/RiparianG3SCFishRationus artizonensisAlackaTerrestrialG4MammalUrus americanus<		Catostomus clarki	Desert Sucker			
MammalMyotis thysanodesFringed Myotis BatTerrestrialG4MammalUrsus americanusBlack BearTerrestrialG5ReptileTharmophis rufipunctatusNarrowhead Garter SnakeAquatic/RiparianG3Plant-VascularRumex orthoneurusBloomer's DockAquatic/RiparianG3Ecological SystemMontane Riparian Woodland and ShrublandAquatic/RiparianGUTerrestrialEcological SystemPonderosa Pine Forest and WoodlandTerrestrialGUTerrestrialGUEcological SystemMontane GrasslandYavapi Leopard FrogAquatic/RiparianG4TerrestrialG3LTBirdStrix occidentalis lucidaMexican Spotted OwlTerrestrialG3LTFishGila robustaGila chubAquatic/RiparianG3PSFishCatostomus insignisSonora SuckerAquatic/RiparianG3SCFishCatostomus clarkiDesert SuckerAquatic/RiparianG3SCFishRinichthys osculusSpeckled DaceAquatic/RiparianG3SCFishRinichthys osculusSpeckled DaceAquatic/RiparianG5PSPSMammalUrsus americanusBlack BearTerrestrialGUErcological SystemModerne SpandanG1FishCatostomus clarkiDesert SuckerAquatic/RiparianG3SCFSMammalVirus americanusBlack BearTerrestrialGUErcological SystemMontane RiparianG3 </td <td>Fish</td> <td>Rhinichthys osculus</td> <td>Speckled Dace</td> <td>Aquatic/Riparian</td> <td>G5</td> <td>PS</td>	Fish	Rhinichthys osculus	Speckled Dace	Aquatic/Riparian	G5	PS
MammalUrsus americanusBlack BearTerrestrialG5ReptileThamnophis rufipunctatusNarrowhead Garter SnakeAquatic/RiparianG3Plant-VascularRumex orthoneurusBloomer's DockAquatic/RiparianG3Ecological SystemMontane Riparian Woodland and ShrublandBloomer's DockAquatic/RiparianGUEcological SystemPonderosa Pine Forest and WoodlandTerrestrialGUTerrestrialGUEcological SystemMontane GrasslandTerrestrialGUTerrestrialG3LTDeadman Creek/ MazatzalWildernessHildernessTerrestrialG3LTFish <i>Rana yavapaiensis</i> Yavapi Leopard FrogAquatic/RiparianG4EFish <i>Gila intermedia</i> Gila ChubAquatic/RiparianG2PEFish <i>Gila robusta</i> Roundtail ChubAquatic/RiparianG3SCFish <i>Catostomus insignis</i> Sonora SuckerAquatic/RiparianG3SCFish <i>Catostomus clarki</i> Desert SuckerAquatic/RiparianG3SCFish <i>Catostomus clarki</i> Desert SuckerAquatic/RiparianG5PSMammal <i>Ursus americanus</i> Black BearTerrestrialG4MammalUrsus americanusBlack BearTerrestrialG4Ecological SystemMontane Riparian WoodlandTerrestrialG4Ecological SystemMontane Riparian WoodlandTerrestrialG4Ecological SystemMontane Ripari	Mammal	-		Terrestrial		
ReptileThammophis rufipunctatusNarrowhead Garter SnakeAquatic/RiparianG3Plant-VascularRumex orthoneurusBloomer's DockAquatic/RiparianG3Ecological SystemMontane Riparian Woodland and ShrublandAquatic/RiparianGUEcological SystemMontane GrasslandTerrestrialGUDeadman Creek/ MazatzuWidernessTerrestrialG3AmphibianRana yavapaiensisYavapi Leopard FrogAquatic/RiparianG4BirdStrix occidentalis lucidaMexican Spotted OwlTerrestrialG3LTFishGila intermediaGila ChubAquatic/RiparianG3SCFishGila robustaRoundtail ChubAquatic/RiparianG3SCFishCatostomus insignisSonora SuckerAquatic/RiparianG3SCFishCatostomus clarkiDesert SuckerAquatic/RiparianG3SCMammalSciurus arizonensisArizona Gray SquirrelTerrestrialG4MammalUrsus americanusBlack BearTerrestrialG1MammalUrsus americanusBlack BearTerrestrialGUEcological SystemMontane Riparian Woodland and ShrublandAquatic/RiparianG3SCEcological SystemMontane Riparian Woodland and ShrublandTerrestrialGUEcological SystemMontane Creats and MoodlandTerrestrialGUEcological SystemMachean Grassland and Savanna Condition Class ATerrestrialGUEcolo	Mammal	Myotis thysanodes	Fringed Myotis Bat	Terrestrial		
Plant-VascularRumex orthomeurusBloomer's DockAquatic/RiparianG3Ecological SystemMontane Riparian Woodland and ShrublandAquatic/RiparianGUEcological SystemPonderosa Pine Forest and WoodlandTerrestrialGUDeadman Creek/ MazatzalWilcernessTerrestrialGUDeadman Creek/ MazatzalWilcernessTerrestrialG3AmphibianRana yavapaiensisYavapi Leopard FrogAquatic/RiparianG4BirdStrix occidentalis lucidaMexican Spotted OwlTerrestrialG3LTFishGila intermediaGila ChubAquatic/RiparianG2PEFishGila tobustaRoundtail ChubAquatic/RiparianG3SCFishCatostomus insignisSonora SuckerAquatic/RiparianG3SCFishCatostomus carkitDeset SuckerAquatic/RiparianG3SCFishRhninchthys osculusSpeckled DaceAquatic/RiparianG5PSMammalUrsus americanusBlack BearTerrestrialG4MammalUrsus americanusBlack BearTerrestrialGUEcological SystemMontane Riparian Woodland and ShrublandAquatic/RiparianG3SCEcological SystemMontane Riparian Woodland and ShrublandTerrestrialGUEcological SystemMontane Riparian WoodlandTerrestrialGUEcological SystemMontane Riparian Woodland and ShrublandTerrestrialGUEcological System	Mammal	Ursus americanus	Black Bear	Terrestrial	G5	
Ecological SystemMontane Riparian Woodland and Shrubland Ecological SystemAquatic/RiparianGU TerrestrialGUEcological SystemPonderosa Pine Forest and Woodland Ecological SystemTerrestrialGUTerrestrialGUDeadman Creek/ MazatzalWildernessStrix occidentalis lucidaYavapi Leopard FrogAquatic/RiparianG4BirdStrix occidentalis lucidaMexican Spotted OwlTerrestrialG3LTFishGila intermediaGila ChubAquatic/RiparianG2PEFishGila intermediaGila ChubAquatic/RiparianG3PSFishCatostomus insignisSonora SuckerAquatic/RiparianG3SCFishCatostomus clarkiDesert SuckerAquatic/RiparianG3SCFishRhinichthys osculusSpeckled DaceAquatic/RiparianG5PSMammalSciurus arizonensisArizona Gray SquirrelTerrestrialGUEcological SystemPonderosa Pine Forest and WoodlandTerrestrialGUEcological SystemMontane Riparian WoodlandTerrestrialGUEcological SystemMontane Riparian WoodlandTerrestrialGUEcological SystemMontane Riparian WoodlandTerrestrialGUEcological SystemMontane Riparian WoodlandTerrestrialGUEcological SystemSystem Sonoran Desert ScrubTerrestrialGUEcological SystemSonoran Desert ScrubTerrestrialGUEcological System <td>Reptile</td> <td>Thamnophis rufipunctatus</td> <td>Narrowhead Garter Snake</td> <td>Aquatic/Riparian</td> <td>G3</td> <td></td>	Reptile	Thamnophis rufipunctatus	Narrowhead Garter Snake	Aquatic/Riparian	G3	
Ecological System Ecological SystemPonderosa Pine Forest and Woodland Montane GrasslandTerrestrialGU TerrestrialDeadman Creek/ Mazatzal WildernessWildernessAmphibian BirdRana yavapaiensisYavapi Leopard Frog (Bird Strix occidentalis lucidaAquatic/RiparianG4BirdStrix occidentalis lucidaMexican Spotted OwlTerrestrialG3LTFishGila intermediaGila ChubAquatic/RiparianG2PEFishGila robustaRoundtail ChubAquatic/RiparianG3SCFishCatostomus insignisSonora SuckerAquatic/RiparianG3SCFishCatostomus clarkiDesert SuckerAquatic/RiparianG3SCFishRhinichthys osculusSpeckled DaceAquatic/RiparianG5PSMammalUrsus americanusBlack BearTerrestrialGUEcological SystemApachean Grassland and Savanna Condition Class ATerrestrialGUEcological SystemApachean StrublandAquatic/RiparianGUEcological SystemApachean StrublandTerrestrialGUEcological SystemNontane Riparian Woodland and ShrublandTerrestrialGUEcological SystemRiparian WoodlandTerrestrialGUEcological SystemRiparian WoodlandTerrestrialGUEcological SystemRiparian WoodlandAquatic/RiparianGUEcological SystemRiparian WoodlandCerrestrialGUEcological System </td <td>Plant-Vascular</td> <td>Rumex orthoneurus</td> <td>Bloomer's Dock</td> <td>Aquatic/Riparian</td> <td></td> <td></td>	Plant-Vascular	Rumex orthoneurus	Bloomer's Dock	Aquatic/Riparian		
Ecological SystemMontane GrasslandTerrestrialGUDeadman Creek/ Mazzatzal WildernessAmphibianRana yavapaiensisYavapi Leopard FrogAquatic/RiparianG4BirdStrix occidentalis lucidaMexican Spotted OwlTerrestrialG3LTFishGila intermediaGila ChubAquatic/RiparianG2PEFishGila robustaRoundtail ChubAquatic/RiparianG3PSFishCatostomus insignisSonora SuckerAquatic/RiparianG3SCFishCatostomus clarkiDesert SuckerAquatic/RiparianG3SCFishRhinichthys osculusSpeckled DaceAquatic/RiparianG5PSMammalSciurus arizonensisArizona Gray SquirrelTerrestrialG4MammalUrsus americanusBlack BearTerrestrialG5Ecological SystemPonderosa Pine Forest and WoodlandTerrestrialGUEcological SystemMontane Riparian Woodland and ShrublandAquatic/RiparianGUEcological SystemInterior ChaparralCUTerrestrialGUEcological SystemSonoran Desert ScrubTerrestrialGUEcological SystemNontane Riparian WoodlandTerrestrialGUEcological SystemNontane Riparian WoodlandTerrestrialGUEcological SystemNontane Riparian WoodlandTerrestrialGUEcological SystemNontane Riparian WoodlandTerrestrialGUEcological	Ecological System	Montane Riparian Woodland and Shrublan	nd	Aquatic/Riparian	GU	
Deadman Creek/ Mazatzal WildernessAmphibianRana yavapaiensisYavapi Leopard FrogAquatic/RiparianG4BirdStrix occidentalis lucidaMexican Spotted OwlTerrestrialG3LTFishGila intermediaGila ChubAquatic/RiparianG2PEFishGila robustaRoundtail ChubAquatic/RiparianG3PSFishGila robustaRoundtail ChubAquatic/RiparianG3SCFishCatostomus insignisSonora SuckerAquatic/RiparianG3SCFishCatostomus clarkiDesert SuckerAquatic/RiparianG3SCFishRhinichthys osculusSpeckled DaceAquatic/RiparianG5PSMammalSciurus arizonensisArizona Gray SquirrelTerrestrialG4MammalUrsus americanusBlack BearTerrestrialG1Ecological SystemPonderosa Pine Forest and WoodlandTerrestrialGUEcological SystemApachean Grassland and Savanna Condition Class ATerrestrialGUEcological SystemApachean ShrublandTerrestrialGUEcological SystemSnorar Desert ScrubTerrestrialGUEcological SystemNontane Riparian WoodlandTerrestrialGUEcological SystemNontane Riparian WoodlandTerrestrialGUEcological SystemSnorara Desert ScrubTerrestrialGUEcological SystemPinyon-Juniper WoodlandTerrestrialGUEcologi	Ecological System	Ponderosa Pine Forest and Woodland		Terrestrial	GU	
AmphibianRana yavapaiensisYavapi Leopard FrogAquatic/RiparianG4BirdStrix occidentalis lucidaMexican Spotted OwlTerrestrialG3LTFishGila intermediaGila ChubAquatic/RiparianG2PEFishGila robustaRoundtail ChubAquatic/RiparianG3PSFishCatostomus insignisSonora SuckerAquatic/RiparianG3SCFishCatostomus clarkiDesert SuckerAquatic/RiparianG3SCFishRhinichthys osculusSpeckled DaceAquatic/RiparianG5PSMammalSciurus arizonensisArizona Gray SquirrelTerrestrialG4MammalUrsus americanusBlack BearTerrestrialG5Ecological SystemPonderosa Pine Forest and WoodlandTerrestrialGUEcological SystemApachean Grassland and Savanna Condition Class ATerrestrialGUEcological SystemInterior ChaparralGUTerrestrialGUEcological SystemInterior ChaparralTerrestrialGUEcological SystemSonora Desert SrubTerrestrialGUEcological SystemInterior ChaparralGUTerrestrialEcological SystemInterior ChaparralTerrestrialGUEcological SystemRiparian WoodlandAquatic/RiparianGUEcological SystemRiparian WoodlandTerrestrialGUEcological SystemRiparian WoodlandAquatic/RiparianGUEc	Ecological System	Montane Grassland		Terrestrial	GU	
AmphibianRana yavapaiensisYavapi Leopard FrogAquatic/RiparianG4BirdStrix occidentalis lucidaMexican Spotted OwlTerrestrialG3LTFishGila intermediaGila ChubAquatic/RiparianG2PEFishGila robustaRoundtail ChubAquatic/RiparianG3PSFishCatostomus insignisSonora SuckerAquatic/RiparianG3SCFishCatostomus clarkiDesert SuckerAquatic/RiparianG3SCFishRhinichthys osculusSpeckled DaceAquatic/RiparianG5PSMammalSciurus arizonensisArizona Gray SquirrelTerrestrialG4MammalUrsus americanusBlack BearTerrestrialG5Ecological SystemPonderosa Pine Forest and WoodlandTerrestrialGUEcological SystemApachean Grassland and Savanna Condition Class ATerrestrialGUEcological SystemInterior ChaparralGUTerrestrialGUEcological SystemInterior ChaparralGUTerrestrialGUEcological SystemSonora Desert SrubTerrestrialGUEcological SystemInterior ChaparralGUTerrestrialGUEcological SystemInterior ChaparralGUTerrestrialGUEcological SystemSonora Desert SrubTerrestrialGUEcological SystemRiparian WoodlandAquatic/RiparianGUEcological SystemRiparian WoodlandAquatic/Ripar						
BirdStrix occidentalis lucidaMexican Spotted OwlTerrestrialG3LTFishGila intermediaGila ChubAquatic/RiparianG2PEFishGila robustaRoundtail ChubAquatic/RiparianG3PSFishCatostomus insignisSonora SuckerAquatic/RiparianG3SCFishCatostomus clarkiDesert SuckerAquatic/RiparianG3SCFishRhinichthys osculusSpeckled DaceAquatic/RiparianG5PSMammalSciurus arizonensisArizona Gray SquirrelTerrestrialG4MammalUrsus americanusBlack BearTerrestrialG1Ecological SystemApachean Grassland and Savanna Condition Class ATerrestrialGUEcological SystemApachean ShrublandAquatic/RiparianGUEcological SystemInterior ChaparralGUTerrestrialGUEcological SystemRiparian WoodlandTerrestrialGUEcological SystemInterior ChaparralGUTerrestrialGUEcological SystemRiparian WoodlandTerrestrialGUEcological SystemRiparian WoodlandTerrestrialGUEcological SystemRiparian WoodlandTerrestrialGUEcological SystemRiparian WoodlandAquatic/RiparianGUEcological SystemRiparian WoodlandTerrestrialGUEcological SystemRiparian WoodlandAquatic/RiparianGUEcological SystemRipa						
FishGila intermediaGila ChubAquatic/RiparianG2PEFishGila robustaRoundtail ChubAquatic/RiparianG3PSFishCatostomus insignisSonora SuckerAquatic/RiparianG3SCFishCatostomus clarkiDesert SuckerAquatic/RiparianG3SCFishRhinichthys osculusSpeckled DaceAquatic/RiparianG3SCMammalSciurus arizonensisArizona Gray SquirrelTerrestrialG4MammalUrsus americanusBlack BearTerrestrialG5SCEcological SystemPonderosa Pine Forest and WoodlandTerrestrialGUEcological SystemApachean Grassland and Savanna Condition Class ATerrestrialGUEcological SystemMontane Riparian Woodland and ShrublandTerrestrialGUEcological SystemInterior ChaparralGUTerrestrialGUEcological SystemRiparian WoodlandTerrestrialGUEcological Syst						
FishGila robustaRoundtail ChubAquatic/RiparianG3PSFishCatostomus insignisSonora SuckerAquatic/RiparianG3SCFishCatostomus clarkiDesert SuckerAquatic/RiparianG3SCFishRhinichthys osculusSpeckled DaceAquatic/RiparianG5PSMammalSciurus arizonensisArizona Gray SquirrelTerrestrialG4MammalUrsus americanusBlack BearTerrestrialG5Ecological SystemPonderosa Pine Forest and WoodlandTerrestrialGUEcological SystemApachean Grassland and Savanna Condition Class ATerrestrialGUEcological SystemApachean ShrublandTerrestrialGUEcological SystemInterior ChaparralTerrestrialGUEcological SystemSonora Desert ScrubTerrestrialGUEcological SystemRiparian WoodlandTerrestrialGUEcological SystemSonora Desert ScrubTerrestrialGUEcological SystemRiparian WoodlandTerrestrialGUEcological SystemRiparian WoodlandTerrestrialGUEcological SystemRiparian WoodlandTerrestrialGUEcological SystemRiparian WoodlandTerrestrialGUEcological SystemRiparian WoodlandTerrestrialGUEcological SystemRiparian WoodlandTerrestrialGUEcological SystemRiparia WoodlandTerrestrialGUEcologic						
FishCatostomus insignisSonora SuckerAquatic/RiparianG3SCFishCatostomus clarkiDesert SuckerAquatic/RiparianG3SCFishRhinichthys osculusSpeckled DaceAquatic/RiparianG5PSMammalSciurus arizonensisArizona Gray SquirrelTerrestrialG4MammalUrsus americanusBlack BearTerrestrialG5SCEcological SystemPonderosa Pine Forest and WoodlandTerrestrialGUGUEcological SystemApachean Grassland and Savanna Condition Class ATerrestrialGUEcological SystemApachean ShrublandAquatic/RiparianGUEcological SystemApachean ShrublandTerrestrialGUEcological SystemSonoran Desert ScrubTerrestrialGUEcological SystemSonoran Desert ScrubTerrestrialGUEcological SystemRiparian WoodlandTerrestrialGUEcological SystemPinyon-Juniper WoodlandTerrestrialGUEcological SystemPinyon-Juniper WoodlandTerrestrialGUEcological SystemApachean Grassland and Savanna Condition Class BTerrestrialGU						
FishCatostomus clarkiDesert SuckerAquatic/RiparianG3SCFishRhinichthys osculusSpeckled DaceAquatic/RiparianG5PSMammalSciurus arizonensisArizona Gray SquirrelTerrestrialG4MammalUrsus americanusBlack BearTerrestrialG5Ecological SystemPonderosa Pine Forest and WoodlandTerrestrialGUEcological SystemApachean Grassland and Savanna Condition Class ATerrestrialGUEcological SystemMontane Riparian Woodland and ShrublandAquatic/RiparianGUEcological SystemApachean ShrublandTerrestrialGUEcological SystemInterior ChaparralTerrestrialGUEcological SystemSonoran Desert ScrubTerrestrialGUEcological SystemRiparian WoodlandTerrestrialGUEcological SystemRiparian WoodlandTerrestrialGUEcological SystemSonoran Desert ScrubTerrestrialGUEcological SystemRiparian WoodlandTerrestrialGUEcological SystemRiparian WoodlandTerrestrialGUEcological SystemRiparian WoodlandTerrestrialGUEcological SystemRiparian Grassland and Savanna Condition Class BTerrestrialGU						
FishRhinichthys osculusSpeckled DaceAquatic/RiparianG5PSMammalSciurus arizonensisArizona Gray SquirrelTerrestrialG4MammalUrsus americanusBlack BearTerrestrialG5Ecological SystemPonderosa Pine Forest and WoodlandTerrestrialGUGUEcological SystemApachean Grassland and Savanna Condition Class ATerrestrialGUGUEcological SystemMontane Riparian Woodland and ShrublandAquatic/RiparianGUGUEcological SystemApachean ShrublandTerrestrialGUGUEcological SystemInterior ChaparralTerrestrialGUGUEcological SystemSonoran Desert ScrubTerrestrialGUGUEcological SystemRiparian WoodlandTerrestrialGUGUEcological SystemSonoran Desert ScrubTerrestrialGUEcological SystemRiparian WoodlandAquatic/RiparianGUEcological SystemPinyon-Juniper WoodlandTerrestrialGUEcological SystemPinyon-Juniper WoodlandTerrestrialGUEcological SystemApachean Grassland and Savanna Condition Class BTerrestrialGU		ē		1 1		
MammalSciurus arizonensisArizona Gray SquirrelTerrestrialG4MammalUrsus americanusBlack BearTerrestrialG5Ecological SystemPonderosa Pine Forest and WoodlandTerrestrialGUEcological SystemApachean Grassland and Savanna Condition Class ATerrestrialGUEcological SystemMontane Riparian Woodland and ShrublandAquatic/RiparianGUEcological SystemApachean ShrublandTerrestrialGUEcological SystemInterior ChaparralTerrestrialGUEcological SystemSonoran Desert ScrubTerrestrialGUEcological SystemRiparian WoodlandAquatic/RiparianGUEcological SystemSonoran Desert ScrubTerrestrialGUEcological SystemRiparian WoodlandAquatic/RiparianGUEcological SystemPinyon-Juniper WoodlandTerrestrialGUEcological SystemPinyon-Juniper WoodlandTerrestrialGUEcological SystemApachean Grassland and Savanna Condition Class BTerrestrialGU						
MammalUrsus americanusBlack BearTerrestrialG5Ecological SystemPonderosa Pine Forest and WoodlandTerrestrialGUEcological SystemApachean Grassland and Savanna Condition Class ATerrestrialGUEcological SystemMontane Riparian Woodland and ShrublandAquatic/RiparianGUEcological SystemApachean ShrublandTerrestrialGUEcological SystemInterior ChaparralTerrestrialGUEcological SystemSonoran Desert ScrubTerrestrialGUEcological SystemRiparian WoodlandAquatic/RiparianGUEcological SystemRiparian WoodlandGUGUEcological SystemPinyon-Juniper WoodlandAquatic/RiparianGUEcological SystemPinyon-Juniper WoodlandTerrestrialGUEcological SystemApachean Grassland and Savanna Condition Class BTerrestrialGU	Fish	2				PS
Ecological SystemPonderosa Pine Forest and WoodlandTerrestrialGUEcological SystemApachean Grassland and Savanna Condition Class ATerrestrialGUEcological SystemMontane Riparian Woodland and ShrublandAquatic/RiparianGUEcological SystemApachean ShrublandTerrestrialGUEcological SystemInterior ChaparralTerrestrialGUEcological SystemSonoran Desert ScrubTerrestrialGUEcological SystemRiparian WoodlandAquatic/RiparianGUEcological SystemPinyon-Juniper WoodlandAquatic/RiparianGUEcological SystemPinyon-Juniper WoodlandTerrestrialGUEcological SystemApachean Grassland and Savanna Condition Class BTerrestrialGU						
Ecological SystemApachean Grassland and Savanna Condition Class ATerrestrialGUEcological SystemMontane Riparian Woodland and ShrublandAquatic/RiparianGUEcological SystemApachean ShrublandTerrestrialGUEcological SystemInterior ChaparralGUEcological SystemSonoran Desert ScrubTerrestrialGUEcological SystemRiparian WoodlandGUEcological SystemRiparian WoodlandGUEcological SystemPinyon-Juniper WoodlandGUEcological SystemPinyon-Juniper WoodlandTerrestrialGUEcological SystemApachean Grassland and Savanna Condition Class BTerrestrialGU			Black Bear			
Ecological SystemMontane Riparian Woodland and ShrublandAquatic/RiparianGUEcological SystemApachean ShrublandTerrestrialGUEcological SystemInterior ChaparralTerrestrialGUEcological SystemSonoran Desert ScrubTerrestrialGUEcological SystemRiparian WoodlandAquatic/RiparianGUEcological SystemRiparian WoodlandAquatic/RiparianGUEcological SystemPinyon-Juniper WoodlandTerrestrialGUEcological SystemApachean Grassland and Savanna Condition Class BTerrestrialGU						
Ecological SystemApachean ShrublandTerrestrialGUEcological SystemInterior ChaparralTerrestrialGUEcological SystemSonoran Desert ScrubTerrestrialGUEcological SystemRiparian WoodlandAquatic/RiparianGUEcological SystemPinyon-Juniper WoodlandTerrestrialGUEcological SystemApachean Grassland and Savanna Condition Class BTerrestrialGU						
Ecological SystemInterior ChaparralTerrestrialGUEcological SystemSonoran Desert ScrubTerrestrialGUEcological SystemRiparian WoodlandAquatic/RiparianGUEcological SystemPinyon-Juniper WoodlandTerrestrialGUEcological SystemApachean Grassland and Savanna Condition Class BTerrestrialGU			nd			
Ecological SystemSonoran Desert ScrubTerrestrialGUEcological SystemRiparian WoodlandAquatic/RiparianGUEcological SystemPinyon-Juniper WoodlandTerrestrialGUEcological SystemApachean Grassland and Savanna Condition Class BTerrestrialGU				Terrestrial		
Ecological SystemRiparian WoodlandAquatic/RiparianGUEcological SystemPinyon-Juniper WoodlandTerrestrialGUEcological SystemApachean Grassland and Savanna Condition Class BTerrestrialGU	Ecological System			Terrestrial		
Ecological SystemPinyon-Juniper WoodlandTerrestrialGUEcological SystemApachean Grassland and Savanna Condition Class BTerrestrialGU						
Ecological System Apachean Grassland and Savanna Condition Class B Terrestrial GU				Aquatic/Riparian		
	Ecological System	Pinyon-Juniper Woodland		Terrestrial		
Ecological System Madrean Encinal Terrestrial GU	Ecological System	Apachean Grassland and Savanna Condition	on Class B	Terrestrial		
	Ecological System	Madrean Encinal		Terrestrial	GU	

Conservation Area/ Target Type	Scientific Name	Common Name	Habitat Type	Global Rank	ESA Status
Ecological System	Desert Wash		Aquatic/Riparian	GU	Status
Ecological System	Desert wash		Aquatic/Kipanan	00	
Four Peaks					
Amphibian	Rana yavapaiensis	Yavapi Leopard Frog	Aquatic/Riparian	G4	
Mammal	Ursus americanus	Black Bear	Terrestrial	G5	
Mammal	Sciurus arizonensis	Arizona Gray Squirrel	Terrestrial	G4	
Plant-Vascular	Agave delamateri	Tonto Basin Agave	Terrestrial	G2	
Community	Cienega	-	Aquatic/Riparian	GU	
Ecological System	Pinyon-Juniper Woodland		Terrestrial	GU	
Ecological System	Sonoran Desert Scrub		Terrestrial	GU	
Ecological System	Madrean Oak-Pine Woodland		Terrestrial	GU	
Ecological System	Interior Chaparral		Terrestrial	GU	
Ecological System	Ponderosa Pine Forest and Woodland		Terrestrial	GU	
Mogollon Canyons Comp				- · ·	
Amphibian	Rana yavapaiensis	Yavapi Leopard Frog	Aquatic/Riparian	G4	
Amphibian	Bufo microscaphus microscaphus		Aquatic/Riparian	G3	
Amphibian	Hyla eximia	Mountain Treefrog	Aquatic/Riparian	G4	
Amphibian	Rana chiricahuensis	Chiricahua Leopard Frog	Aquatic/Riparian	G3	LT
Bird	Strix occidentalis lucida	Mexican Spotted Owl	Terrestrial	G3	LT
Bird	Accipiter gentilis	Northern Goshawk	Terrestrial	G5	
Fish	Catostomus clarki	Desert Sucker	Aquatic/Riparian	G3	SC
Fish	Gila robusta	Roundtail Chub	Aquatic/Riparian	G3	PS
Fish	Lepidomeda vittata	Little Colorado Spinedace	Aquatic/Riparian	G1	LT
Fish	Catostomus sp 3	Little Colorado Sucker	Aquatic/Riparian	G2	SC
Fish	Catostomus insignis	Sonora Sucker	Aquatic/Riparian	G3	SC
Insect	Cicindela oregona maricopa	Maricopa Tiger Beetle	Aquatic/Riparian	G3	
Reptile	Thamnophis rufipunctatus	Narrowhead Garter Snake	Aquatic/Riparian	G3	
Reptile	Cnemidophorus flagellicaudus	Gila Spotted Whiptail	Terrestrial	G4	
Reptile	Lampropeltis pyromelana	Sonoran Mountain Kingsnake	Terrestrial	G5	
Plant-Vascular	Potentilla multifoliolata	-	Terrestrial	G4	
Plant-Vascular	Cimicifuga arizonica	Arizona Bugbane	Aquatic/Riparian	G2	
Plant-Vascular	Rumex orthoneurus	Bloomer's Dock	Aquatic/Riparian	G3	
Plant-Vascular	Cirsium parryi ssp mogollonicum		Terrestrial	G1	
Plant-Vascular	Heuchera eastwoodiae	Senator Mine Allum-Root	Terrestrial	G3	
Plant-Vascular	Erigeron saxatilis		Terrestrial	G3	
Community	White Fir Forest Community (6 specific	occurrences)	Terrestrial	GU	
Community	Subalpine Forest Community (specific)	,	Terrestrial	GU	

Conservation Area/ Target Type	Scientific Name	Common Name	Habitat Type	Global Rank	ESA Status
Community	Ponderosa Pine Forest Community (7 spec		Terrestrial	GU	Status
Ecological System	Montane Mixed Forest	chie occurrences)	Terrestrial	GU	
Feature	Riparian habitat and watershed, springs.		Aquatic/Riparian	G0 G4	
reature	Ripartan naonat and watersned, springs.		Aqualic/Riparian	04	
Pinal Creek					
Plant-Vascular	Agave delamateri	Tonto Basin Agave	Terrestrial	G2	
Ecological System	Sonoran Desert Scrub		Terrestrial	GU	
Ecological System	Interior Chaparral		Terrestrial	GU	
Ecological System	Apachean Shrubland		Terrestrial	GU	
Ecological System	Pinyon-Juniper Woodland		Terrestrial	GU	
Pinal Mountains					
Amphibian	Rana yavapaiensis	Yavapi Leopard Frog	Aquatic/Riparian	G4	
Bird	Buteo albonotatus	Zone-Tailed Hawk	Aquatic/Riparian	G4	
Bird	Strix occidentalis lucida	Mexican Spotted Owl	Terrestrial	G3	LT
Mammal	Ursus americanus	Black Bear	Terrestrial	G5	
Mammal	Myotis lucifugus occultus		Terrestrial	G3	
	Echinocereus triglochidatus var.				
Plant-Vascular	arizonicus	Arizona Hedgehog Cactus	Terrestrial	G2	LE
Plant-Vascular	Erigeron pringlei	Pringle's Fleabane	Terrestrial	G2	
	0 1 0	Pinaleno Mountains Rubberweed/Pinaleno			
Plant-Vascular	Hymenoxys ambigens var. ambigens	Mountain Plummera	Terrestrial	G1	
Ecological System	Pinyon-Juniper Woodland		Terrestrial	GU	
Ecological System	Montane Mixed Forest		Terrestrial	GU	
Ecological System	Sonoran Desert Scrub		Terrestrial	GU	
Ecological System	Madrean Encinal		Terrestrial	GU	
Ecological System	Madrean Oak-Pine Woodland		Terrestrial	GU	
Ecological System	Apachean Shrubland		Terrestrial	GU	
Ecological System	Interior Chaparral		Terrestrial	GU	
Pinto Creek/ Webster M	Tountain				
Amphibian	Bufo microscaphus microscaphus		Aquatic/Riparian	G3	
Amphibian	Rana yavapaiensis	Yavapi Leopard Frog	Aquatic/Riparian	G4	
Insect	Cicindela oregona maricopa	Maricopa Tiger Beetle	Aquatic/Riparian	G3	
Ecological System	Madrean Oak-Pine Woodland	nimitespu liger beene	Terrestrial	GU	
Ecological System	Pinyon-Juniper Woodland		Terrestrial	GU	
Ecological System	Interior Chaparral		Terrestrial	GU	
Ecological System	Riparian Woodland		Aquatic/Riparian	GU	

Conservation Area/ Target Type	Scientific Name	Common Name	Habitat Type	Global Rank	ESA Status
Ecological System	Desert Wash		Aquatic/Riparian	GU	
alt/Verde/Tonto Creek					
Amphibian	Rana yavapaiensis	Yavapi Leopard Frog	Aquatic/Riparian	G4	
Amphibian	Bufo microscaphus microscaphus	Tutupi Deopara Tiog	Aquatic/Riparian	G3	
Amphibian	Hyla eximia	Mountain Treefrog	Aquatic/Riparian	G4	
Amphibian	Rana chiricahuensis	Chiricahua Leopard Frog	Aquatic/Riparian	G3	LT
Bird	Strix occidentalis lucida	Mexican Spotted Owl	Terrestrial	G3	LT
Bird	Accipiter gentilis	Northern Goshawk	Terrestrial	G5	21
Bird	Coccyzus americanus occidentalis	Western Yellow-Billed Cuckoo	Aquatic/Riparian	G3	С
Bird	Pipilo aberti	Abert's Towhee	Aquatic/Riparian	G3	e
Bird	Buteogallus anthracinus	Common Black-Hawk	Aquatic/Riparian	G4	
Bird	Haliaeetus leucocephalus	Bald Eagle	Terrestrial	G4	PS:L7 PDL
Bird	Glaucidium brasilianum cactorum	Cactus Ferruginous Pygmy Owl	Terrestrial	G3	LE
Bird	Rallus longirostris yumanensis	Yuma Clapper Rail	Aquatic/Riparian	G3	LE
Bird	Falco peregrinus anatum	American Peregrine Falcon	Terrestrial	G3	
Bird	Colaptes chrysoides	Gilded Flicker	Terrestrial	G5	
Bird	Cinclus mexicanus	American Dipper	Aquatic/Riparian	G5	
Bird	Empidonax traillii extimus	Southwest Willow Flycatcher	Aquatic/Riparian	G2	LE
Bird	Dendroica petechia	Yellow Warbler	Aquatic/Riparian	G3	
Fish	Catostomus clarki	Desert Sucker	Aquatic/Riparian	G3	SC
Fish	Agosia chrysogaster	Longfin Dace	Aquatic/Riparian	G4	SC
Fish	Catostomus insignis	Sonora Sucker	Aquatic/Riparian	G3	SC
Fish	Poeciliopsis occidentalis occidentalis	Gila Topminnow Infraspecific.	Aquatic/Riparian	G3	LE
Fish	Rhinichthys cobitis	Loach Minnow	Aquatic/Riparian	G2	LT
Fish	Cyprinodon macularius macularius	Desert Pupfish	Aquatic/Riparian	G1	LE
Fish	Poeciliopsis occidentalis	1	Aquatic/Riparian	G3	LE
Fish	Meda fulgida	Spikedace	Aquatic/Riparian	G2	LT
Fish	Plagopterus argentissimus	Woundfin	Aquatic/Riparian	G1	LE
Fish	Gila elegans	Bonytail Chub	Aquatic/Riparian	G1	LE
Fish	Gila intermedia	Gila Chub	Aquatic/Riparian	G2	PE
Fish	Rhinichthys osculus	Speckled Dace	Aquatic/Riparian	G5	PS
Fish	Gila robusta	Roundtail Chub	Aquatic/Riparian	G3	PS
Fish	Catostomus sp 3	Little Colorado Sucker	Aquatic/Riparian	G2	SC
Fish	Ptychocheilus lucius	Colorado Pikeminnow	Aquatic/Riparian	G1	LE,X
Insect	Cicindela oregona maricopa	Maricopa Tiger Beetle	Aquatic/Riparian	G3	,
Insect	Psephenus montanus	White Mountains Water Penny Beetle	Aquatic/Riparian	G2	SC

onservation Area/				Global	ESA
arget Type	Scientific Name	Common Name	Habitat Type	Rank	Statu
Insect	Agathon arizonicus		Terrestrial	G1	
Mammal	Sorex nanus	Dwarf Shrew	Terrestrial	G4	
Mammal	Sciurus arizonensis	Arizona Gray Squirrel	Terrestrial	G4	
Mammal	Myotis velifer	Cave Myotis Bat	Terrestrial	G5	
Mammal	Myotis lucifugus occultus		Terrestrial	G3	
Mammal	Corynorhinus townsendii pallescens	Pale Lump-nosed Bat	Terrestrial	G4	
Mammal	Macrotus californicus	California Leaf-Nosed Bat	Terrestrial	G4	
Mammal	Zapus hudsonius luteus	New Mexican Jumping Mouse	Aquatic/Riparian	G2	SC
Mammal	Myotis thysanodes	Fringed Myotis Bat	Terrestrial	G4	
Mammal	Idionycteris phyllotis	Allen's Big-Eared Bat	Terrestrial	G3	
Mammal	Ursus americanus	Black Bear	Terrestrial	G5	
Mollusk	Anodonta californiensis	California Floater	Aquatic/Riparian	G4	SC
Mollusk	Pyrgulopsis trivialis		Aquatic/Riparian	G1	SC
Reptile	Thamnophis rufipunctatus	Narrowhead Garter Snake	Aquatic/Riparian	G3	
Reptile	Phyllorhynchus browni lucidus	Maricopa Leafnose Snake	Terrestrial	G2	
Reptile	Thamnophis eques megalops	Mexican Garter Snake	Aquatic/Riparian	G3	
Plant-Vascular	Purshia subintegra	Arizona Cliff Rose	Terrestrial	G1	LF
Plant-Vascular	Perityle gilensis var. Salensis		Terrestrial	G2	
Plant-Vascular	Senecio quaerens	New Mexico Groundsel	Terrestrial	G2	SC
Plant-Vascular	Ericameria brachylepis		Terrestrial	G4	~ ~
Plant-Vascular	Perityle saxicola	Fish Creek Rockdaisy	Terrestrial	G1	
Plant-Vascular	Castilleja mogollonica		Terrestrial	G1	SC
Plant-Vascular	Agave arizonica	Arizona Agave	Terrestrial	G1	LE
Plant-Vascular	Lotus mearnsii var. equisolensis		Terrestrial	G1	
Plant-Vascular	Eriogonum ripleyi	Ripley's Wild Buckwheat	Terrestrial	G2	
Plant-Vascular	Mabrya acerifolia	Mapleleaf Snapdragon	Terrestrial	G2 G2	
Plant-Vascular	Justicia candicans	mapiereur snaperugen	Terrestrial	G4	
Plant-Vascular	Echinocereus triglochidatus var. arizonicus	Arizona Hedgehog Cactus	Terrestrial	G2	LE
Plant-Vascular	Agave murpheyi	Murphy Agave	Terrestrial	G2	SC
Plant-Vascular	Rumex orthoneurus	Bloomer's Dock	Aquatic/Riparian	G3	
Plant-Vascular	Agave delamateri	Tonto Basin Agave	Terrestrial	G2	
Plant-Vascular	Cimicifuga arizonica	Arizona Bugbane	Aquatic/Riparian	G2	
Plant-Vascular	Salvia amissa	Catalina Mountain Sage	Aquatic/Riparian	G2	
Plant-Vascular	Senecio neomexicanus var. Metcalfei	Metcalf's Groundsel	Terrestrial	G3	
Plant-Vascular	Erigeron anchana		Terrestrial	G2	
Plant-Vascular	Salvia davidsonii		Terrestrial	G2 G2	
Plant-Vascular	Clematis palmeri		Terrestrial	G2 G2	

Conservation Area/				Global	ESA
Target Type	Scientific Name	Common Name	Habitat Type	Rank	Status
Plant-Vascular	Allium gooddingii	Goodding's Onion	Aquatic/Riparian	G4	
Community	Blue Spruce Forest Community (specific		Terrestrial	GU	
Community	Ponderosa Pine Forest Community (spec	ific)	Terrestrial	GU	
Community	Cienega		Aquatic/Riparian	GU	
Ecological System	Montane Mixed Forest		Terrestrial	GU	
Ecological System	Sonoran Desert Scrub		Terrestrial	GU	
Ecological System	Interior Chaparral		Terrestrial	GU	
Ecological System	Pinyon-Juniper Woodland		Terrestrial	GU	
Ecological System	Riparian Woodland		Aquatic/Riparian	GU	
Ecological System	Madrean Oak-Pine Woodland		Terrestrial	GU	
Ecological System	Ponderosa Pine Forest and Woodland		Terrestrial	GU	
Ecological System	Montane Riparian Woodland and Shrubl	and	Aquatic/Riparian	GU	
Ecological System	Madrean Encinal		Terrestrial	GU	
Ecological System	Apachean Grassland and Savanna Condi	tion Class A	Terrestrial	GU	
Ecological System	Apachean Grassland and Savanna Condi	tion Class B	Terrestrial	GU	
Ecological System	Desert Wash		Aquatic/Riparian	GU	
Ecological System	Apachean Shrubland		Terrestrial	GU	
Tonto National Forest				C 1	
Amphibian	Rana yavapaiensis	Yavapi Leopard Frog	Aquatic/Riparian	G4	
Fish	Poeciliopsis occidentalis occidentalis	Gila Topminnow Infraspecific.	Aquatic/Riparian	G3	LE
Insect	Cicindela oregona maricopa	Maricopa Tiger Beetle	Aquatic/Riparian	G3	
Reptile	Gopherus agassizii	Desert Tortoise	Terrestrial	G4	LT,T(
Reptile	Xantusia vigilis		Terrestrial	G5	
Upper Verde River Wate	ershed				
Amphibian	Bufo microscaphus microscaphus		Aquatic/Riparian	G3	
Amphibian	Rana yavapaiensis	Yavapi Leopard Frog	Aquatic/Riparian	G4	
Amphibian	Hyla eximia	Mountain Treefrog	Aquatic/Riparian	G4	
Amphibian	Rana chiricahuensis	Chiricahua Leopard Frog	Aquatic/Riparian	G3	LT
Amphibian	Rana pipiens	Northern Leopard Frog	Aquatic/Riparian	G5	
Bird	Haliaeetus leucocephalus	Bald Eagle	Terrestrial	G4	PS:LT,
	×	0			PDL
Bird	Falco peregrinus anatum	American Peregrine Falcon	Terrestrial	G3	
Bird	Buteogallus anthracinus	Common Black-Hawk	Aquatic/Riparian	G4	
Bird	Ceryle alcyon	Belted Kingfisher	Aquatic/Riparian	G5	
Bird	Accipiter gentilis	Northern Goshawk	Terrestrial	G5	
Bird	Empidonax traillii extimus	Southwest Willow Flycatcher	Aquatic/Riparian	G2	LE

onservation Area/				Global	ESA
arget Type	Scientific Name	Common Name	Habitat Type	Rank	Status
Bird	Coccyzus americanus occidentalis	Western Yellow-Billed Cuckoo	Aquatic/Riparian	G3	С
Bird	Strix occidentalis lucida	Mexican Spotted Owl	Terrestrial	G3	LT
Fish	Gila intermedia	Gila Chub	Aquatic/Riparian	G2	PE
Fish	Meda fulgida	Spikedace	Aquatic/Riparian	G2	LT
Fish	Catostomus clarki	Desert Sucker	Aquatic/Riparian	G3	SC
Fish	Rhinichthys osculus	Speckled Dace	Aquatic/Riparian	G5	PS
Fish	Agosia chrysogaster	Longfin Dace	Aquatic/Riparian	G4	SC
Fish	Poeciliopsis occidentalis occidentalis	Gila Topminnow Infraspecific.	Aquatic/Riparian	G3	LE
Fish	Gila robusta	Roundtail Chub	Aquatic/Riparian	G3	PS
Fish	Catostomus insignis	Sonora Sucker	Aquatic/Riparian	G3	SC
Insect	Cylloepus parkeri	Parker's Cylloepus Riffle Beetle	Aquatic/Riparian	G1	
Insect	Metrichia volada		Aquatic/Riparian	GU	
Insect	Abedus herberti	Giant Water Bug	Aquatic/Riparian	GU	
Insect	Cicindela oregona maricopa	Maricopa Tiger Beetle	Aquatic/Riparian	G3	
Mammal	Myotis lucifugus occultus		Terrestrial	G3	
Mammal	Antilocapra americana	Pronghorn	Terrestrial	G5	
Mammal	Ursus americanus	Black Bear	Terrestrial	G5	
Mammal	Myotis thysanodes	Fringed Myotis Bat	Terrestrial	G4	
Mammal	Sciurus arizonensis	Arizona Gray Squirrel	Terrestrial	G4	
Mammal	Nyctinomops macrotis	Big Free-Tailed Bat	Terrestrial	G5	
Mollusk	Pyrgulopsis sola	Brown Springsnail	Aquatic/Riparian	G1	
Mollusk	Pyrgulopsis morrisoni	Page Springsnail	Aquatic/Riparian	G1	С
Mollusk	Pyrgulopsis simplex	Fossil Springsnail	Aquatic/Riparian	G1	
Mollusk	Pyrgulopsis montezumensis	Montezuma Well Springsnail	Aquatic/Riparian	G1	
Reptile	Thamnophis eques megalops	Mexican Garter Snake	Aquatic/Riparian	G3	
Reptile	Thamnophis rufipunctatus	Narrowhead Garter Snake	Aquatic/Riparian	G3	
Plant-Vascular	Eriogonum apachense		Terrestrial	G1	
Plant-Vascular	Erigeron anchana		Terrestrial	G2	
Plant-Vascular	Eriogonum ripleyi	Ripley's Wild Buckwheat	Terrestrial	G2	
Plant-Vascular	Talinum validulum	Western Flame Flower	Terrestrial	G3	
Plant-Vascular	Carex ultra	Cochise Sedge	Aquatic/Riparian	G3	
Plant-Vascular	Purshia subintegra	Arizona Cliff Rose	Terrestrial	G1	LE
Plant-Vascular	Penstemon nudiflorus	Flagstaff Beardtongue	Terrestrial	G2	
Plant-Vascular	Salvia dorrii ssp mearnsii	6	Terrestrial	G3	
Plant-Vascular	Rumex orthoneurus	Bloomer's Dock	Aquatic/Riparian	G3	
Plant-Vascular	Agave delamateri	Tonto Basin Agave	Terrestrial	G2	
Plant-Vascular	Hymenoxys jamesii		Terrestrial	G2	
Community	Cienega		Aquatic/Riparian	GU	

Conservation Area/				Global	ESA
Target Type	Scientific Name	Common Name	Habitat Type	Rank	Status
Ecological System	Interior Chaparral		Terrestrial	GU	
Ecological System	Apachean Shrubland		Terrestrial	GU	
Ecological System	Ponderosa Pine Forest and Wo	odland	Terrestrial	GU	
Ecological System	Montane Riparian Woodland a	nd Shrubland	Aquatic/Riparian	GU	
Ecological System	Playa		Aquatic/Riparian	GU	
Ecological System	Pinyon-Juniper Woodland		Terrestrial	GU	
Ecological System	Apachean Grassland and Sava	nna Condition Class A	Terrestrial	GU	
Ecological System	Montane Mixed Forest		Terrestrial	GU	
Ecological System	Sonoran Desert Scrub		Terrestrial	GU	
Ecological System	Madrean Encinal		Terrestrial	GU	
Ecological System	Apachean Grassland and Sava	nna Condition Class B	Terrestrial	GU	
Ecological System	Apachean Grassland and Savanna Condition Class A&B		Terrestrial	GU	
Ecological System	Desert Wash		Aquatic/Riparian	GU	
Ecological System	Ecological System Riparian Woodland		Aquatic/Riparian	GU	