# County Durham Rare Plant Register 2016



JOHN L. DURKIN MSc. MCIEEM BSBI Recorder for County Durham 25 May Avenue. Winlaton Mill, Blaydon, NE21 6SF

> durkinjl@aol.com www.durhamnature.co.uk

# Contents

Introduction to the rare plants register

Notes on plant distribution and protection

The individual species accounts in alphabetical order

Site Index

First published 2010.

This is the 2016, fourth edition of the "RPR", dedicated to Keith Cunningham, who helped so much with the early databases and in many other ways.

Improvements in this edition include-

- The new English Red List is incorporated into this edition.
- An additional 10% records, most of these more recent and more precise.

Cover picture—Bird's Eye Primrose at Widdybank Fell.

# **Introduction**

Most counties are in the process of compiling a County Rare Plant Register, to assist in the study and conservation of their rare species. The process is made easier if the county has a published Flora and a strong Biological Records Centre, and Durham is fortunate to have Gordon Graham's Flora and the Durham Wildlife Trust's "Recorder" system. We have also had a Biodiversity project, based at Rainton Meadows, which until 2013 carried out conservation projects to protect the rare species. It is hoped that the "RPR" will act as a stimulus for local botanists to make special efforts to improve the database by recording these species. The register will be used to increase our understanding of the status and distribution of the rare species, and to aid and promote their conservation.

# **Species Covered**

Three groups of vascular plant species are included. Firstly, the nationally rare and/or declining species listed in the BSBI/IUCN list. These are classified as "Critically Endangered", "Endangered", "Near Threatened", "Vulnerable", on the basis of decline, numbering 91 in Durham. Species that are "Rare" or "Scarce" on the basis of numbers, but not declining, account for another 35. These species are mainly those that were listed in the "Red Data Book "and in "Scarce Plants in Britain". These two publications give ecological information on the species covered, which is not repeated here.

Durham has an exceptionally large number of the two groups described above, 126 in all, mainly because of the importance of the Teesdale flora.

Secondly, the "English Red List", produced on the same basis, but covering just England. This accounts for another 97 species. See below for details of this.

Thirdly, to cover species of local rather than national importance, a species qualifies as "locally rare" if it has been recorded in three or less sites in the county. A "site" has also been defined as a "Wells" site. A "Wells" site is a floating kilometre square, so that, for example, most of the rare species in Hawthorn Dene have a single Wells site there, even though plants may be on both sides of a kilometre grid line or may be present in two "tetrads". The number of Wells sites gives a better indication of a plant's scarcity. This would include 54 species in Durham.

For the purposes of the current edition, I have excluded some casual, hortal and/or introduced species, and some species that have not been recorded for some time. The lists would otherwise, for example, include many long-extinct ballast aliens.

"Critical" species of *Rubus* are not included in this edition.

# The New English Red List

This text is largely from "A Vascular Plant Red List for England"

The results detailed in the vascular plant Red List present for the first time the current state of England's flora measured against standardised IUCN criteria. Almost one in five species has been assessed as threatened, with many more species assessed as 'Near Threatened'. The destruction and transformation of semi-natural habitats across the English landscape since the publication of the first *Atlas of the British Flora* (Perring & Walters 1962) is well known, and these changes are mirrored not only in the long list of taxa assessed as threatened in England but also in the decline in distribution by 20% or more of a suite of 'Near Threatened' species, some of which were previously assumed to be widespread and with relatively stable distributions. The strategic approach advocated by Lawton *et al.* (2010) to restore, create and connect extant habitats at the landscape scale is essential if the declines identified in this and other Red Lists are to be arrested. Such an approach demands long-term commitment, considerable resources and a recognition of the benefits to be gained from a more diverse and adaptable environment.

The analysis produced a number of results that may seem surprising to some, perhaps none more so than the **NT** status assigned to taxa that may be presumed by many to be under no immediate threat, notably *Briza media*, *Calluna vulgaris*, *Campanula rotundifolia*, *Cruciata laevipes*, *Drosera rotundifolia*, *Erica cinerea*, *Erica tetralix*, *Fragaria vesca*, *Helianthemum nummularium*, *Hydrocotyle vulgaris*, *Knautia arvensis*, *Nardus stricta*, *Oxalis acetosella*, *Plantago media*, *Potentilla erecta*, *Sanicula europaea*, *Silene flos-cuculi*, *Solidago virgaurea*, *Succisa pratensis*, *Valeriana officinalis*, *Veronica officinalis*, and *Veronica scutellata*.

At first glance it seems remarkable that many of these species were so close to being assessed as **VU** in England. However, the *New Atlas* accounts for all but three of the 22 species listed above mention decline in range or population, and closer examination of this suite of species reveals a pattern of decline similar to, but less severe than, many taxa assessed as threatened. For example, many have suffered their greatest losses in lowland England and display a strong preference for infertile and moderately acidic soils (e.g. *Calluna vulgaris, Drosera rotundifolia, Erica cinerea, E. tetralix, Nardus stricta, Potentilla erecta*), whereas others (e.g. *Hydrocotyle vulgaris, Silene floscuculi, Succisa pratensis, Veronica scutellata*) are associated with wet, generally infertile soils that may be particularly prone to habitat loss or damage as a result of eutrophication, loss of grazing and/or hydrological changes including land drainage.

National Categories	
Critically Endangered	4
Endangered	17
Vulnerable	43
Near Threatened	27
Rare or Scarce, but not declining.	35
Total	126
English Categories (additional to	
National Categories)	
Critically Endangered	2
Endangered	4
Vulnerable	28
Near Threatened	60
Data deficient	3
Total	
Durham County Categories	
Locally rare or very scarce	54
Grand Total	267

# **Geographical Area**

The Durham Rare Plant Register covers the Watsonian Vice County of Durham, numbered as "66". Short notes on the VC65 area of Upper Teesdale are included because this is now part of the administrative county of Durham, and because the important Upper Teesdale National Nature Reserve is bisected by the VC boundary. This nationally important botanical area holds a large proportion of the British populations of a number of Red Data Book species, with most of these occurring on both sides of the Tees. The Upper Teesdale NNR also holds most or all of the English distribution of several species of predominantly Scottish distribution, such as Scottish Asphodel, Alpine Willowherb and Alpine Meadow Rue. Sites in VC65 are included in the maps, and are indicated as such in the text, but are not usually listed.

# Contributors

The Register is compiled by John Liam Durkin, from about 500,000 records including many extracted from "Recorder" by Keith Cunningham, from Gordon Graham's Durham Flora, from Andy McLay's survey of Gateshead district, Darlington and Teesdale Naturalists Field Club, the Natural History Society of Northumbria, Anne and Gordon Young, John O'Reilly and contributions from many recorders via the BSBI system, and from other written sources. These records have been compiled into the "Mapmate" recording system and the BSBI on-line database. There are about 7000 records of the selected rare species.

New records, amendments and updates are very welcome.

Photographs that have no credits are by John Durkin. Several high quality photographs were kindly provided by UKWildflowers.com; these and other contributions are individually credited.

# The Species Accounts; Introduction

## Text

The text is intentionally brief, and usually summarises distribution and highlights any trends. More details of historic records and recorders can be found in the Durham Flora. More details of the biology of these species can be found in the Vascular Plants Red Data Book and in Scarce Plants in Britain.

The species are listed in alphabetical order and mostly follow Stace 4.

### The Records

For each species, a table of the most recent record for each grid reference is given. The grid references vary considerably in definition- most are to the nearest 100m, a few are only to 1 kilometre, and many of the most recent are GPS readings accurate to less than 10 metres. In time, all of the modern records will be at 10 metre accuracy, unless there is a good reason for not publicising this.

For most taxa, only records since 1980 are listed. The site klists are colour coded, White background =SSSI, Green =LWS, Red = no status

Some of tables are quite large, particularly for *Sesleria* and for the *Alchemillas*. The option of excluding these tables in favour of a map and description was rejected. Though they take up a lot of space, they reflect the importance of County Durham for these rare species.

#### **Protected Status of Sites**

Each row in the tables of records is background coloured according to the protected status of the site-

- Most of the records are from NNRs and SSSIs, and are uncoloured/white.
- Local Wildlife Sites, formerly known as County Wildlife Sites or Sites of Nature Conservation Importance, are coloured in green.
- Sites with no protected status are coloured red, for danger !

There are several uncertainties here. Some records, particularly older ones, could be inside or outside the designated site. For most of the LWSs, there are not easily accessible, up to date boundary maps. LWSs are currently being reviewed by local authorities, so there may be changes in the pipeline.

In the current assessment, about 60% of the listed records are in SSSIs/NNRs. Just over 20% are in Local Wildlife Sites, and just under 20% are in sites with no designation.

Being within a designated site is not the whole picture for the conservation of a rare species, but it's a good start. There are some discrepancies in the protection afforded to different species, and these are highlighted below and in the species accounts.

#### The Maps

All of the species are mapped at 1 km or 2km level, using DMAP. Dark green squares are records since 2000, light green squares are 1990-1999, and yellow squares are older records, from all periods. Species with a distribution solely in the west "NY" part of the county or in the eastern part of County Durham are mapped with larger scale maps of the relevant part of the county, and on a one kilometre basis, again with dark green squares showing records since 2000.

The maps include the VC65 area of Upper Teesdale.

The squares are centred on the grid reference, and may overlap. Note that this is different, and more accurate, than the maps of earlier editions, which simply mapped monads and tetrads.

Sometimes the maps show quite distinct declines in the distribution of a species- see, for instance, *Primula farinosa* and *Astragalus danicus*. In the rare cases of expanding ranges, this is covered in the text.

#### **Significant Populations**

Durham has significant populations of a number of nationally rare and scarce species-

Species		Proportion in Durham
Alchemilla acutiloba	Starry Lady's Mantle	100%
Alchemilla glomerulans	Clustered Lady's Mantle	More than 15%
Alchemilla monticola	Velvet Lady's Mantle	100%
Alchemilla subcrenata	Large-toothed Lady's Mantle	100%
Bartsia alpine	Alpine Bartsia	More than 30%
Epipactis atrorubens	Dark Red Helleborine	More than 60%
Helianthemum oelandicum levigatum	Teesdale Rockrose	100%
Maianthemum bifolium	May Lily	More than 30%
Minuartia stricta	Teesdale Sandwort	100%
Potentilla fruticosa	Shrubby Cinquefoil	About 70%
Saxifraga hirculus	Marsh Saxifrage	More than 50%
Sesleria caerulea	Blue Moor Grass	More than 20%
Viola rupestris	Teesdale Violet	More than 30%

# **Deficient Site Protection**

Several species have site protection which seems inadequate for their status. The most notable are Rock Whitebeam *Sorbus rupicola* and May Lily *Maianthemum bifolium*.

The main site for Rock Whitebeam, with two thirds of its North Pennine population, has no protection at all, though the cliffs on which it grows also have four other RPR species; *Sesleria caerulea, Asplenium pachyrachis, Potentilla fruticosa* and *Juniperus communis.* 

The only site for May Lily is just a Local Wildlife Site, with the boundary drawn too tightly around the plant's location, so that it could easily be adversely affected by forestry operations nearby. *Crepis mollis* is found in the adjoining woodlands.

Several species, notably Wood Barley, Downy Currant, Dog Violet, Greater Butterfly Orchid and Intermediate Wintergreen are well covered at the Local Wildlife Site level, but lacking in SSSI sites. The Intermediate Wintergreen LWSs in Hamsterley Forest are drawn too tightly around the previously recorded locations.



The county's least protected rare species site, the Rock Whitebeam cliffs at Winch Bridge.

# The Species Accounts, Alphabetical List



Bird's Eye Primrose, a very pale form at Widdybank.

#### Alchemilla acutiloba Starry Lady's Mantle

National Status	Vulnerable
County Status	Declining

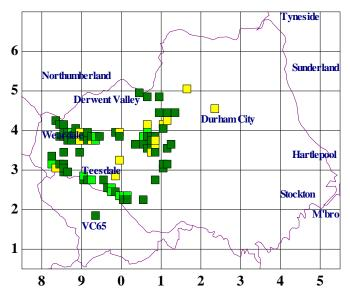
The account of this species follows the text of a recent review by Margaret Bradshaw.

A. acutiloba is a Northern Montane European species that grows in Teesdale and in Weardale. It has been known to be in Teesdale since 1946 but was not collected in Weardale until 1951 when Bradshaw found a dense colony, determined by Walters, on the disturbed ground near the new Burnhope reservoir dam.

In the 1950s it was very frequent in some meadows and on road and rail verges in Weardale but not as common in these habitats in Teesdale. It is also known in a scatter of sites, mostly roadsides to the east and north. There are several recent discoveries in the NZ14, Lanchester area.

Since the mid 20<sup>th</sup> century this species has become much scarcer in both Dales. In the meadows, the records of *A. acutiloba* in Teesdale have been reduced from 20 visited sites (of 27 originally identified) to 16 and in Weardale from 164 to 82, losses of 20% and 50% respectively.

These losses amount to 80% overall. There have been even greater losses in both Dales from roadside and rail-side habitats and from certain meadows.



#### Alchemilla acutiloba

#### **Teesdale sites**

			K Bowie, K
		A689, High	Cunning-
		Burnt Hills, S	ham, Frank
2001	NY840417	verge	Daly.
		_	K Bowie, K
		A689, near	Cunning-
		Mill Hills, N	ham, Frank
2001	NZ117356	verge	Daly.
		A689, opp	K Bowie, K
		Mount	Cunning-
		Pleasant, N	ham, Frank
2001	NY840418	verge	Daly.
		A689, opp	K Bowie, K
		Mount	Cunning-
		Pleasant, S	ham, Frank
2001	NY837420	verge	Daly.
		B6277, S of	K Bowie, K
11		Langdon Book Bridgo	Cunning-
11-Jun- 03	NY854311	Beck Bridge,	ham, Frank
03	111004311	east verge	Daly.
		B6277, S of Langdon	K Bowie, K Cunning-
		Beck Bridge,	ham, Frank
04-Jul-03	NY853310	west verge	Daly.
25-Jun-	111055510	West Verge	Wigginton,
96	NY865396	Bellhill	Dr M.J.
		Harwood	
12/07/06	NY8529	Beck	G Young
25-Jun-	NY868395	Blackdene	Wigginton,
96	NY869393		Dr M.J.
01/09/02	NY84003195	Bowes Close	M Bradshaw
24-Jul-99	NY905280	Bowlees	M Bradshaw
26/06/91	NY920271	Brockers Gill	GGG
09/09/03	NY91852725	Brockers Gill	M Bradshaw
		Brockers Gill	Graham,
Jun-89	NY921272	Meadow	Rev G.G.
		Burncroft	K Bowie, K
		Farm, near	Cunning-
		retaining	ham Frank
13-Jun-		wall, south	Daly, John
02	NY987241	verge	Durkin.
07 1 1 07		Causeway	
07-Jul-05	NY85333868	Road	Jane Young
22/08/00	NZ07103573	Chatterley	M Bradshaw
31-Jul-07	NZ127360	Coal Road	K Cunningham
28/06/02	NY84924150	Cornriggs	M Bradshaw
20 1		Cornriggs	Deligne
30-Jun-		Meadows	Baines, Miriam
09	NY846416	SSSI Towdy Botto	wiriam
23-Jun-		Towdy Potts, edge of	J O'Reilly &
23-Jun- 08	NZ064358	meadow	Fiona Corby
00	142004330	meauow	Piona Corby

29/06/07	NZ00892232	Eggleston	K Cunningham
31-Jul-99	NZ00902321	Eggleston	M Bradshaw
30-Jul-99	NZ00552345	Eggleston	M
<b>30-Ju</b> - <i>33</i>		Legicston	Bradshaw
	NZ00952320		
	NZ01002315		
30/08/99	NY97812468	Egglesburn	M Bradshaw
31-Jul-99	NY98252450	Egglesburn	M Bradshaw
18/06/07	NY915375	Field Head	John O'Deille
	NY915377		O'Reilly
	NY916376		
	NY916377		
	NY917376		
	NY917377		
Jun-90	NZ011230	Folly Top	GGG
21/06/00	NZ01502265	Folly Top	M Bradshaw
		Hannah's	Cleveland
11-Jun-		Meadows	Naturalists
05	NY9318	SSSI	Field Club
			Natural
2009	NY82733324	Harwood	England
16-Jun- 00	NY85973030	Harwood Beck	M Bradshaw
00	N185975050	Heathery	M
28/06/02	NY84734162	Cleugh	Bradshaw
20,00,02	11104704102	High	John
13-Jul-07	NY850418	Greenfield	O'Reilly
17-Jul-07	NY879381	High Prys	J O'Reilly
26-Jun-			Wigginton,
96	NY829315	Honey Pot	Dr M.J.
08/10/06	NZ05102264	Kinninvie	M Bradshaw
08/10/06	NZ05102265	Kinninvie	M Bradshaw
30-Jun-		Langdon	Μ
00	NY85303113	Beck	Bradshaw
		Langdon	Natural
2009	NY841319	Beck	England
26-Jun-		Langdon Beck	Wigginton, Dr M.J.
96	NY853312	Langdon	Dr M.J. M
2000	NY85603450	Common	Bradshaw
		Low Rigg	
11-Jul-08	NY859392	meadow	Fiona Corby
			K Bowie, K
		Low Thatch	Cunning-
17-May-		Lea, north	ham F Daly,
02	NY963255	verge	J Durkin.
18-Jun-		Meadow nr	John
07	NY996382	Bushy Flat	O'Reilly
		Middlehope Bank porth	K Bowie, K Cunningham
2001	NY885405	Bank, north verge	Frank Daly.
27-Jun-		High Dyke to	
05	NY95052728	Middle End	Jane Young

		1	
		Middleton in	М
31-Jul-99	NY97052550	Teesdale	Bradshaw
25-Jun-			Wigginton,
96	NY871391	Newhouse	Dr M.J.
		Newhouse to	
		Burtreeford	
12-Jul-05	NY86793938	Road	Jane Young
		River Tees,	
		up-river	
		from	Ann &
		Cronkley	Gordon
12-Jul-06	NY8629	Bridge	Young
		Road verge	John
03/06/08	NY909389	Scutter Hill	O'Reilly
		Stotley Hall,	K Bowie, K
		north verge E	Cunning-
		of metalled	ham F Daly,
20/06/02	NY969255	road.	J Durkin.
		Toby Hill	K Bowie, K
		Farm,	Cunning-
		entrance, S	ham F Daly,
17/05/02	NY982244	verge	J Durkin.
	NY84096	Verge E of	John
26/06/09	31936	Greenhills	O'Reilly
08/07/92	NY990238	Eggleston	GGG
		West	М
1999	NY91822721	<b>Brockers Gill</b>	Bradshaw
09/09/03	NY90452795	Winch Bridge	M Bradshaw

## Wear Sites

wear Site	5		
			K Bowie,
			Keith
		A689, W of	Cunningh
		Stanhope,	am Frank
2001	NY985394	south verge	Daly.
			М
2000	NZ10203149	Bedburn	Bradshaw
			М
2000	NZ10893142	Bedburn	Bradshaw
			М
24-Jul-99	NZ10853140	Bedburn	Bradshaw
		Broadwood	John
16-Jun-08	NZ038363	Quarry	O'Reilly
			Wigginton
25-Jun-96	NY932376	Brotherlee	, Dr M.J.
22-Aug-		Doctor's	М
00	NZ07453535	Gate	Bradshaw
24-Aug-			М
00	NY94103805	Eastgate	Bradshaw
			M
2000	NY94103807	Eastgate	Bradshaw
2000	11134200007	LustBate	M
2000	NY94273808	Eastgate	Bradshaw
	11134273000	-	M
24-Aug- 00	NY94303808	Eastgate	Bradshaw
	11194505000	Feetente	1
24-Aug-	NIVO 4252042	Eastgate	M
00	NY94353812		Bradshaw
		Eastgate	Wigginton
25-Jun-96	NY932382		, Dr M.J.
			Μ
2000	NZ10023048	Hamsterley	Bradshaw
02-Aug-			М
03	NZ100305	Hamsterley	Bradshaw
			Μ
29/05/00	NZ101306	Hamsterley	Bradshaw
			М
2000	NZ11003100	Hamsterley	Bradshaw
			М
24-Jul-99	NZ11203135	Hamsterley	Bradshaw
			М
2000	NZ11203137	Hamsterley	Bradshaw
			М
24-Jul-99	NZ11303135	Hamsterley	Bradshaw
18-Jun-07	NY910378	, Haswicks	J O'Reilly
18-Jun-07	NY911379	Haswicks	J O'Reilly
10-Juli-07	1113112/9	ITASWICKS	-
17 00	NIV949204		M
17-Jun-06	NY848384	Ireshopeburn	Bradshaw
			M
01/05/07	NY852389	Ireshopeburn	Bradshaw
			Μ
24-Jun-00	NY86583890	Ireshopeburn	Bradshaw
28-Aug-			м
99	NY869378	Ireshopeburn	Bradshaw

			М
24-Jun-00	NY84154170	Lanehead	Bradshaw
02/09/10	NZ087385	Redgate Quarry	A McLay
05-Jul-07	NZ08603411	Shull	K Cunningham
2000	NY86913738	St John's	M
	NY87563746	Chapel	Bradshaw
	NY88733812		
		St John's	M
24-Jun-00	NY87303835	Chapel	Bradshaw
24-Jul-99	NY87553740	St John's	Μ
	NY886383	Chapel	Bradshaw
	NY87973822		
	NY88753810		
	NY88603845		
		St John's	М
09-Sep-03	NY88603830	Chapel	Bradshaw
10-Jun-00	NY89603452	Swinhope	Μ
		Burn	Bradshaw
		Swinhope	Μ
09-Sep-06	NY89573462	Burn	Bradshaw
2002	NY89583455	Swinhope	M
	NY89583460	Head	Bradshaw
19-Aug-		Tunstall	Graham,
97	NZ064408	Reservoir	Rev G.G.
25-Jun-96	NZ063408	Tunstall Reservoir	Wigginton , Dr M.J.
23-341-30	112003408	Waskerley	Wigginton
25-Jun-96	NZ074377	Burn	, Dr M.J.
		Wearhead	M
24-Jun-00	NY85413948		Bradshaw
		Wearhead	Μ
24-Jun-00	NY85503948		Bradshaw
24 Jun 00		Wearhead	M
24-Jun-00	NY85573955	Wearhead	Bradshaw M
29/05/00	NY85453949	Weatheau	Bradshaw
_0,00,00		Wearhead	M
29/05/00	NY85533952		Bradshaw
2000	NY86603900	West	М
	NY86653951	Blackdene	Bradshaw
	NY86733948		
	NY86803931		
27-Jul-99	NY86653955	West	М
	NY86753950	Blackdene	Bradshaw
		West	М
30-Jul-99	NY86803935	Blackdene	Bradshaw
		Westgate	Μ
1999	NY92353800		Bradshaw
30-Aug-		Westgate	M
99	NY91153785		Bradshaw

30/08/99	NY91173790	Westgate	M Bradshaw
03-Sep-99	NY91103785	Westgate	м
	NY91533779		Bradshaw
	NY91703777		
	NY918377		
2000	NY91153788	Westgate	M Bradshaw
07-Jun-00	NY90903801	Westgate	М
	NY91003907		Bradshaw
	NY91173785		
24-Aug-	NY90853880	Westgate	М
00	NY90973869		Bradshaw
	NY91003905		
	NY91003915		
	NY91243788		
	NY92553802		
09-Sep-03	NY91153795	Westgate	M Bradshaw
09-3ep-05	N191155795	Westgate	M
09-Sep-03	NY91603770	Westgate	Bradshaw
2000	NZ06713829	Wolsing-ham	M
	NZ07203619		Bradshaw
	NZ07273570		
	11207273370	Wolsingham	Μ
2002	NZ07493530		Bradshaw
03-Sep-99	NZ05723820	Wolsing-ham	М
-	NZ06753828		Bradshaw
	NZ07053838		
	NZ072382		
	NZ06753825	Wolsing-ham	М
16/05/00	11200733023		Bradshaw
	NZ06953810		
22-Aug-	NZ05253680	Wolsing-ham	М
00	NZ05553683		Bradshaw
	NZ07233620		
	NZ07503685		
	NZ07623795		
	NZ07623812		
09-Sep-03	NZ06903820	Wolsing-ham	М
	NZ07603795		Bradshaw
	NZ07603810		
02-Aug-			M
03	NZ08502725	Woodland	Bradshaw
08 Aug	NZ115443	East Butsfield	S M Hedley
2011		Alchemilla	
		verge	
30 Aug	NZ132447	B6296 near	S M Hedley
2011	N7104400	Stobilee Farm	C NA LLA IL
12 Jul 2011	NZ104408	Butterwife	S M Hedley
		Sike Barn, B6296 W side	
		BOZJO W Slue	

21 Jun	NZ093445	North of	S M Hedley
2011		Denehouse	
		Bridge, E side	
Derwent V	alley Sites		
		Muggles-	
		wick	John
24-Jul-07	NZ046490	Woods	O'Reilly
		Waskerley	
		way,	Northern
		Rowley to	Naturalists'
		Hownsgill	Union
21/05/04	NZ0948	Viaduct	Meetings
		Horsley-	Keith
		hope	Cunning-
05-Jul-11	NZ0648	Ravine	ham
			Keith
		Derwent	Cunning-
20-Jul-06	NZ05654905	Gorge NNR	ham

# *Alchemilla filicaulis filicaulis* Slender Lady's Mantle

National Status	None
County Status	Rare

17 Jun 2006	NY9012	Crooks o'	Robson, Craig
	2495	Green Fell	

#### Alchemilla glomerulans Clustered Lady's Mantle

National Status	Vulnerable
English Status	Endangered
County Status	Declining

The account of this species follows the text of a recent review by Margaret Bradshaw.

This species has an Arctic–Alpine distribution, in Scotland mostly above 615m and in the North of England near to the southern limit of its distribution as low as 250m. Walters found *A. glomerulans* when he visited Teesdale in 1947, it is now known in meadows, meadow-type vegetation by the Tees and hill grassland up to 676m in VC 69 and also in four adjacent meadows in Teesdale which were not included in the original survey and in a meadow and on a verge in VC 70. It was found by Bradshaw in one meadow and on a nearby railway cutting in Weardale in the 1950s and it is still at the latter site.

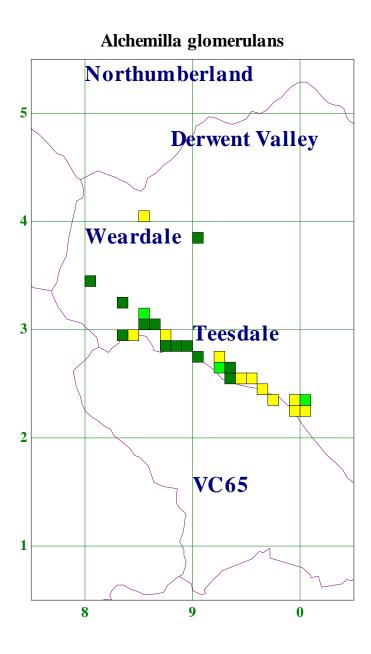
The main areas of distribution of *A.* glomerulans are in Scotland where it is scarce. In England it is on the southern fringe of its range.

It is absent from the Lakes and has become scarcer in both Craven and the Durham Dales. The loss of the Pennine plants would constitute a serious contraction of its range.

Like the meadow species the records of *A. glomerulans* in Teesdale have decreased, from 74 in the 1950s to 14 (including 4 recent finds in a group of fields not covered in the original survey), a loss of 82%. In Weardale it has gone from the meadow leaving just the railway cutting site, a loss of 50%. Some losses are from meadows, one due to ploughing, but it is the sites, usually with single plants, in close grazed hill pastures that have decreased the most.



Photographed in County Durham by UKWildflowers.com



Weardale	Site
----------	------

10.0+00	NIV00003001	Masterta	M Bradshaw
10-001-00	N190903801	wesigate	M Bradshaw

### **Teesdale Sites**

l eesdale	Sites		
09/09/03	NY93602550	Breckholm	M Bradshaw
29-Aug-02	NY83722956	Cronkley Scar	M Bradshaw
2009	NY808341	Dale Head	Natural England
14-Jun-00	NY93302634	Dent Bank	M Bradshaw
09-Sep-03	NY93302620	Dent Bank	M Bradshaw
09-Sep-03	NY93602590	Dent Bank	M Bradshaw
09-3cp-03	NY93152615	Dent Bank	M Bradshaw
			IN Bradshaw
	NY933261		
2000	NY933262	East Under	Netwol
2009	NY863308	Hurth	Natural England
	NY864308		Englanu
20.6	N7004224	Eggleston	
20-Sep-91	NZ001234	Burn	M Bradshaw
12-Jun-04	NY87752835	Force Garth	M Bradshaw
17-Jul-03	NY88022872	Force Garth	M Bradshaw
08-Jun-00	NY88052855	Force	M Bradshaw
	NY87982858	Garth	
09-Sep-03	NY88052860	Force Garth	M Bradshaw
		Force Garth	M Bradshaw
10-Jun-04	NY87752840	Pasture	
20-Jun-00	NY8332	Harwood	Schober, M
27 Aug 07	NIVOODEDODO	Holwick	M Bradshaw
27-Aug-07	NY88852828	Head Bridge Holwick	M Bradshaw
20-Jun-02	NY89052830	Head Bridge	IVI Drausnaw
		Holwick	M Bradshaw
28-Jun-02	NY89952825	Head Bridge	
		Harwood	- · ·
12/07/06	NY8530	beck	G Young
		Langdon Beck bridge,	Jones,
21-Jun-99	NY8531	near	Vincent
		Meadow by	
04-Jun-08	NY909273	River Tees	John O'Reilly
08-Jun-00	NY935262	Middleton in Teesdale	M Bradshaw
	NY93592593	in reescale	
07-Jun-00	NY93602555	Middleton	M Bradshaw
	NY93682553	in Teesdale	
		Middleton	M Bradshaw
16-Oct-00	NY93682595	in Teesdale	
		Sedlington	Graham, Rev
02-Jun-81	NY858400	Farm, Cowshill	G G.
		Woodside	
1997	NY929269	Farm	Sykes, M.
		West Under	M Bradshaw
09-Sep-03	NY86303090	Hurth	
31-May-			
-		Widdybank	
07	NY83842990	Widdybank Farm	John O'Reilly
-	NY83842990 NY89822821	-	John O'Reilly M Bradshaw M Bradshaw

#### Alchemilla monticola Velvet Lady's Mantle

National Status Endangered County Status

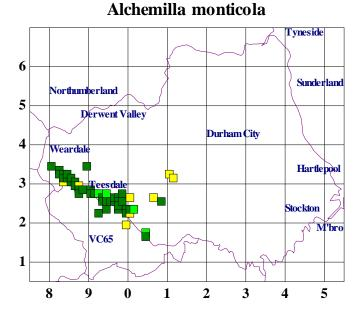
The account of this species follows the text of a recent review by Margaret Bradshaw.

*A. monticola* is a Northern Montane European species that grows in Teesdale and in Weardale.

The Teesdale presence of *A. monticola* was first known in 1922 and Walters (1947) found it to be frequent in meadows and on roadsides and this was still the case in the 1950s. In upper Weardale, Bradshaw found one colony on a verge in a side valley – still there in 2006 – and many plants to the east, around Hamsterley Village Green on the south side of the valley.

Since the mid 20<sup>th</sup> century this species has become much scarcer in both Dales. The records for *A. monticola* in Teesdale have declined from 330 to 63. At Hamsterley the plants have been destroyed due to tidying of the Green, but the very small colony of plants at the other Weardale site survive.

These losses amount to 97%. There have been even greater losses in both Dales from roadside and rail-side habitats and from certain meadows



Photographed in County Durham by UKWildflowers.com

#### **Teesdale Sites**

		B6277	
		Rdside W of	Margaret
01/09/02	NY84413186	Mile Post 14	Bradshaw
		B6277, adj	Kaith
		to	Keith
		Greenhills	Bowie,
		road	Keith
		junction, N	Cunningham
11/06/03	NY841319	verge	Frank Daly.
		B6277,	
		Bowes	K Bowie, K
		Close, NE	Cunningham
04-Jul-03	NY834325	verge.	Frank Daly.
		B6277,	
		north of	
		Langdon	K Bowie, K
		Beck Bridge,	Cunningham
11/06/03	NY853310	east verge	F Daly.
		B6277, NW	14 at the
		of Bowes	Keith
		Close, NE	Bowie,
		verge above	Keith
		retaining	Cunningham
07-Jul-03	NY833326	wall	Frank Daly.
		B6277, NW	
		of Peases	K Bowie, K
		Cottage, NE	Cunningham
04-Jul-03	NY824336	verge	F Daly.
		B6277, SE of	K Bowie, K
		Lingy Hill,	Cunningham
04-Jul-03	NY830329	NE verge.	F Daly.
		B6277, S of	
		Langdon	K Bowie, K
11-Jun-		Beck Bridge,	Cunningham
03	NY854311	east verge	F Daly.
24/06/00	NY94702385	Bowbank	M Bradshaw
24/00/00	1134/02305	DOWDallk	IN DIAUSIIdW

31/08/02   09/09/03   24/06/00	NY83403230 NY83403236	Bowes Close Bowes Close	M Bradshaw M Bradshaw
	11103403230	Dowes close	
24/00/00	NY90102873	Bowlees	M Bradshaw
16/10/00	NY90502795	Bowlees	M Bradshaw
		Bowlees	M Bradshaw
24-Jul-99	NY905280		M Bradshaw
09/09/03	NY93602550	Breckholm	
26/06/91	NY920271	Brockers Gill Brockers Gill	GGG M Bradshaw
09-Sep- 03	NY91702710	Meadow	IVI DI dUSI dW
00	NY91852725	Burncroft	K Bowie, K
		Farm, near	Cunningham
13-Jun-		retaining	F Daly, J
02	NY987241	wall, S verge	Durkin.
			Natural
2009	NY809340	Dale Head	England
02/06/79	NY937258	Dent Bank	M Bradshaw
05-Jun-	NV022262	Dont Bank	
08 16-Oct-	NY932263	Dent Bank	J O'Reilly M Bradshaw
00	NY93202613	Dent Bank	IVI DI dUSI dW
	NY933261	Dout Douk	NA Due debeuu
09-Sep- 03	NY93252610	Dent Bank	M Bradshaw
	NY93302620		
14-Jun- 00	NY93102615	Dent Bank	M Bradshaw
	NY93212655		
	NY93252630		
	NY93302634		
	NY934262		
	NY93452615		
	NY93522594		
	NY935262		
2009	NY863308	East Under	Natural
	NY864308	Hurth	England
	NY864309		
08-Oct-		Egglesburn	M Bradshaw
06	NY97692480	Bridge	
2002		Egglesburn	M Bradshaw
2002	NY98802403	Bridge	666
08-Jul-92	NY990238	Eggleston	GGG M Bradshaw
22-Jul-99	NY983244	Eggleston	M Bradshaw
16/10/00	NY98802405	Eggleston	M Bradshaw
16/10/00	NY99952350	Eggleston	M Bradshaw
16/10/00	NZ00452355	Eggleston	M Bradshaw
16/10/00	NY98122545	Eggleston	M Bradshaw
	NY98152452	Burn	
20-Jul-03	NZ00222377	Eggleston Burn	M Bradshaw
			Upper
06-14-24		Flatts	Teesdale Botany
			Dutally
06-May- 06	NZ043172	Wood	Group

27-Jun-			Wigginton,
96	NZ012231	Folly Top	Dr M.J.
26-Jun-		,	Wigginton,
96	NY823333	Force Foot	Dr M.J.
14-Jun-	NY87702878	Force	M Bradshaw
00	NY879286	Garth	
	NY87982858		
45.1	NY88052855	Fame Canth	
15-Jun-	NIV0700207C	Force Garth	M Bradshaw
00 17-Jul-03	NY87902876	Forma	M Bradshaw
17-Jui-03	NY877273	Force Garth	IVI Brausnaw
	NY87932850	Garti	
	NY88022872		
09/09/03	NY88052860	Force Garth	M Bradshaw
09/09/03	NY87752835	Force Garth	M Bradshaw
		Force	M Bradshaw
10-Jun-		Garth	
04	NY87752840	Pasture	
22-Jun-		Forest-in-	M Bradshaw
00	NY86103032	Teesdale	
09-Sep-	NY86003030	Forest-in-	M Bradshaw
03	NY86652990	Teesdale	
	NY86803020		
		Forest-in-	Natural
2009	NY856302	Teesdale	England
2009	NY82533347	Harwood	Natural
	NY83043293		England
		Harwood	Margaret
01-Jul-03	NY82353250	Beck	Bradshaw
16-Jun-		Harwood	Margaret
00	NY85973030	Beck	Bradshaw
		Heatherlea	
		opposite	K Bowie, K
20 1		view point	Cunningham
20-Jun-	NY977248	car park, N	Frank Daly,
02 04-Jun-	NY977248	verge. Holwick -	John Durkin. John
04-Jun- 08	NY903270	road verge	John O'Reilly
22-Aug-	117903270	Langdon	M Bradshaw
22-Aug- 00	NY85303115	Beck	
		Langdon	Natural
2009	NY841319	Beck	England
26/06/09	NY83528	Meadow by	John
,,,	31822	beck SW of	O'Reilly
		Greenhills	,
26-Aug-	NY96197	Meadow	John & Clare
06	25172	east of	O'Reilly
	NY962250	Middleton	
30/06/09	NY84272	Meadow	John
, , ,	32080	south of	O'Reilly
	NY84292	Red Wing	· ···,
	32050		
	NY84255	1	
	32054		
L	1	1	

26-Jun-	NY83677	maadaw	John
26-Jun- 09	32036	meadow west of	John O'Reilly
09	52050	Greenhills	Okeniy
09-Jun-	NY943254	Meadow	Fiona Corby
08	11745254	west of	riona corby
	NY944255	Middleton	
24/06/00	NY93752630	Middle Side	M Bradshaw
26-Jun-			Wigginton,
96	NY931268	Middle Side	Dr M.J.
01-May-		Middleton	
00	NY93522598	in Teesdale	M Bradshaw
14-Jun-		Middleton	M Bradshaw
00	NY936263	in Teesdale	
16-Oct-		Middleton	M Bradshaw
00	NY93682553	in Teesdale	
24-Jun-	NY93692614	Middleton in Teesdale	M Bradshaw
00	NY93702615	in reesuale	
	NY937261		
23-Jun-	NY93682595	Middleton	M Bradshaw
00	NY93732626	in Teesdale	
09-Sep-	NY96002520	Middleton	M Bradshaw
03	NY96422515	in Teesdale	
	NY96202525		
15-Jun-	NY96212520	Middleton	M Bradshaw
00	NY96252515	in Teesdale	in bradshaw
	NY96352513		
	NY96452513		
	NY96452513		
10 1.00	NY95952520		M Dredehau
16-Jun- 00	NY96252505	Middleton in Teesdale	M Bradshaw
00	NY96432507	in reesuale	
	NY96452510		
	NY98152788		
22-Aug-		Middleton	M Bradshaw
00	NY96722613	in Teesdale	
16-Oct-	NY93602555	Middleton	M Bradshaw
00	NY97352520	in Teesdale	
23-Jun-		New House	John
09	NY85843022	meadow	O'Reilly
24/05/03	NY91702722	Newbiggin	M Bradshaw
2009	NY843318	Near	Natural
	NY843319	Langdon Beck	England
	NY846317		
26-Aug-		Pasture E of	John & Clare
06	NY957252	Middleton	O'Reilly
2009	NY836320	Harwood	Natural
	NY839319	Beck	England
02-Jul-09	NY82721	Verge by	John
	33254	Peases	O'Reilly
02 1.1 00	NIV02400	Cottage	laha
02-Jul-09	NY82408	Verge E of Force Foot	John O'Roilly
	33324	FOICE FOOT	O'Reilly

		Verge near	J O'Reilly, M
01-Jun-		Stotley	Bradshaw,
08	NY972264	Grange	L Robinson
02-Jul-09	NY82591	Verge S of	John
02-301-03	33444	Hill Top	O'Reilly
20.1		•	-
30-Jun-	NY84830	Verge	John
09	31712	south east	O'Reilly
	NY84803	of Red	
	31734	Wing	
	NY84769		
	31738		
	NY84703		
	31762		
	NY84665		
	31776		
	NY84615		
	31804		
	NY84497		
	31860		
	NY84463		
	31872		
	NY84454		
	31876		
		Romaldkirk,	K Bowie, K
		north of	Cunningham
27-Jun-		Beer Beck,	F Daly, J
02	NY992224	south verge	Durkin.
			Wigginton,
26/06/96	NY949275	Snaisgill	Dr M.J.
30-Jun-	NY96602623	Stotley	M Bradshaw
00	NY96722623	Grange	
16-Jun-		Stotley	M Bradshaw
00	NY96722625	Grange	
00 27-Aug-	NY96722625	Grange Stotley	M Bradshaw
	NY96722625 NY96732629	-	M Bradshaw
27-Aug-		Stotley	M Bradshaw
27-Aug-		Stotley Grange Stotley Hall, north	M Bradshaw K Bowie, K
27-Aug-		Stotley Grange Stotley	
27-Aug-		Stotley Grange Stotley Hall, north	K Bowie, K
27-Aug- 07		Stotley Grange Stotley Hall, north verge E of	K Bowie, K Cunningham
27-Aug- 07 20-Jun-	NY96732629	Stotley Grange Stotley Hall, north verge E of metalled	K Bowie, K Cunningham Frank Daly,
27-Aug- 07 20-Jun- 02	NY96732629 NY969255	Stotley Grange Stotley Hall, north verge E of metalled road.	K Bowie, K Cunningham Frank Daly, John Durkin. John O'Reilly
27-Aug- 07 20-Jun- 02	NY96732629 NY969255 NY84095	Stotley Grange Stotley Hall, north verge E of metalled road. Verge E of	K Bowie, K Cunningham Frank Daly, John Durkin. John
27-Aug- 07 20-Jun- 02	NY96732629 NY969255 NY84095	Stotley Grange Stotley Hall, north verge E of metalled road. Verge E of Greenhills	K Bowie, K Cunningham Frank Daly, John Durkin. John O'Reilly
27-Aug- 07 20-Jun- 02 26/06/09 24/06/00	NY96732629 NY969255 NY84095 31936 NY867299	Stotley Grange Stotley Hall, north verge E of metalled road. Verge E of Greenhills West Blackdene West	K Bowie, K Cunningham Frank Daly, John Durkin. John O'Reilly
27-Aug- 07 20-Jun- 02 26/06/09 24/06/00 16/10/00	NY96732629 NY969255 NY84095 31936	Stotley Grange Stotley Hall, north verge E of metalled road. Verge E of Greenhills West Blackdene	K Bowie, K Cunningham Frank Daly, John Durkin. John O'Reilly M Bradshaw M Bradshaw
27-Aug- 07 20-Jun- 02 26/06/09 24/06/00 16/10/00 27-Jun-	NY96732629 NY969255 NY84095 31936 NY867299	Stotley Grange Stotley Hall, north verge E of metalled road. Verge E of Greenhills West Blackdene West Brockers Gill West Force	K Bowie, K Cunningham Frank Daly, John Durkin. John O'Reilly M Bradshaw M Bradshaw John
27-Aug- 07 20-Jun- 02 26/06/09 24/06/00 16/10/00	NY96732629 NY969255 NY84095 31936 NY867299	Stotley Grange Stotley Hall, north verge E of metalled road. Verge E of Greenhills West Blackdene West Brockers Gill	K Bowie, K Cunningham Frank Daly, John Durkin. John O'Reilly M Bradshaw M Bradshaw John O'Reilly
27-Aug- 07 20-Jun- 02 26/06/09 24/06/00 16/10/00 27-Jun-	NY96732629 NY969255 NY84095 31936 NY867299	Stotley Grange Stotley Hall, north verge E of metalled road. Verge E of Greenhills West Blackdene West Brockers Gill West Force Garth	K Bowie, K Cunningham Frank Daly, John Durkin. John O'Reilly M Bradshaw M Bradshaw John O'Reilly K Bowie, K
27-Aug- 07 20-Jun- 02 26/06/09 24/06/00 16/10/00 27-Jun- 07	NY96732629 NY969255 NY84095 31936 NY867299	Stotley Grange Stotley Hall, north verge E of metalled road. Verge E of Greenhills West Blackdene West Brockers Gill West Force Garth N verge W	K Bowie, K Cunningham Frank Daly, John Durkin. John O'Reilly M Bradshaw M Bradshaw John O'Reilly K Bowie, K Cunningham
27-Aug- 07 20-Jun- 02 26/06/09 24/06/00 16/10/00 27-Jun- 07 20-Jun-	NY96732629 NY969255 NY84095 31936 NY867299 NY91822721 NY876288	Stotley Grange Stotley Hall, north verge E of metalled road. Verge E of Greenhills West Blackdene West Brockers Gill West Force Garth N verge W of West	K Bowie, K Cunningham Frank Daly, John Durkin. John O'Reilly M Bradshaw M Bradshaw John O'Reilly K Bowie, K Cunningham F Daly, J
27-Aug- 07 20-Jun- 02 26/06/09 24/06/00 16/10/00 27-Jun- 07 20-Jun- 02	NY96732629 NY969255 NY84095 31936 NY867299 NY867299 NY876288	Stotley Grange Stotley Hall, north verge E of metalled road. Verge E of Greenhills West Blackdene West Blackdene West Brockers Gill West Force Garth N verge W of West Stotley	K Bowie, K Cunningham Frank Daly, John Durkin. John O'Reilly M Bradshaw M Bradshaw John O'Reilly K Bowie, K Cunningham F Daly, J Durkin.
27-Aug- 07 20-Jun- 02 26/06/09 24/06/00 16/10/00 27-Jun- 07 20-Jun-	NY96732629 NY969255 NY84095 31936 NY867299 NY876288 NY876288	Stotley Grange Stotley Hall, north verge E of metalled road. Verge E of Greenhills West Blackdene West Blackdene West Brockers Gill West Force Garth N verge W of West Stotley West	K Bowie, K Cunningham Frank Daly, John Durkin. John O'Reilly M Bradshaw M Bradshaw John O'Reilly K Bowie, K Cunningham F Daly, J
27-Aug- 07 20-Jun- 02 26/06/09 26/06/00 26/06/00 16/10/00 27-Jun- 07 20-Jun- 02 24-Jul-99	NY96732629 NY969255 NY84095 31936 NY867299 NY867299 NY876288	Stotley Grange Stotley Hall, north verge E of metalled road. Verge E of Greenhills West Blackdene West Blackdene West Brockers Gill West Force Garth N verge W of West Stotley	K Bowie, K Cunningham Frank Daly, John Durkin. John O'Reilly M Bradshaw M Bradshaw John O'Reilly K Bowie, K Cunningham F Daly, J Durkin. M Bradshaw
27-Aug- 07 20-Jun- 02 26/06/09 26/06/09 24/06/00 27-Jun- 07 20-Jun- 07 20-Jun- 02 24-Jul-99	NY96732629 NY969255 NY84095 31936 NY867299 NY867299 NY876288 NY876288 NY876288	Stotley Grange Stotley Hall, north verge E of metalled road. Verge E of Greenhills West Blackdene West Brockers Gill West Force Garth N verge W of West Stotley West Underhurth	K Bowie, K Cunningham Frank Daly, John Durkin. John O'Reilly M Bradshaw M Bradshaw John O'Reilly K Bowie, K Cunningham F Daly, J Durkin.
27-Aug- 07 20-Jun- 02 26/06/09 26/06/09 24/06/00 27-Jun- 07 20-Jun- 02 24-Jul-99	NY96732629 NY969255 NY84095 31936 NY867299 NY876288 NY876288	Stotley Grange Stotley Hall, north verge E of metalled road. Verge E of Greenhills West Blackdene West Brockers Gill West Force Garth N verge W of West Stotley West Underhurth	K Bowie, K Cunningham Frank Daly, John Durkin. John O'Reilly M Bradshaw M Bradshaw John O'Reilly K Bowie, K Cunningham F Daly, J Durkin. M Bradshaw

09/09/03	NY85703080	West Underhurth	M Bradshaw
20-Jun- 02	NY974251	Whistle Crag, north verge	K Bowie, K Cunningham F Daly, J Durkin.
09/09/03	NY90452795	Winch Bridge	M Bradshaw

### Weardale Sites

		Meadow S	John & Clare
20-Aug-06	NZ084253	of Copley	O'Reilly
		Swinhope	M Bradshaw
09-Sep-06	NY896344	Burn	
		Swinhope	M Bradshaw
2000	NY89603442	Head	
		B6277, W	
		of St Johns	Keith
		Chapel	Bowie,
		road	Keith
		junction, N	Cunningham
11-Jun-03	NY843318	verge.	Frank Daly.

#### Alchemilla subcrenata Large-toothed Lady's Mantle

National Status	Endangered
County Status	Declining

The account of this species follows the text of a recent review by Margaret Bradshaw.

A subcrenata is the scarcest of the four Northern Montane European species of Alchemilla vulgaris agg found in Britain. It was first discovered in 1951 by Bradshaw near Newbiggin-in-Teesdale and identified by Walters. Its main area of distribution is restricted to Newbiggin and Holwick in Teesdale. In 2007 a few plants were found in a meadow near Allendale, in Northumberland (VC 67) a considerable distance from its centre in Teesdale.

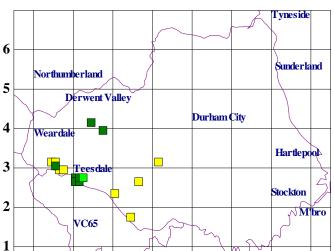
In the early 1950s Bradshaw mapped its distribution in Teesdale and Weardale, revisiting the sites of the records in 2000 and subsequent years to 2007. Since the first survey the number of fields in which it has been recorded in Teesdale has fallen from 22 to 10 (49 to 25 dots) and it is now only in one road verge site. Most records are in meadows, where it is scarce, and two sites are in pastures. Plants found in two fields north of Stanhope in the 1950s could not be found in 2000 or 2002, the fields having been 'agriculturally improved'.

Only the plants in one pasture are within the Moor House - Upper Teesdale NNR. Margaret Bradshaw's estimate of the number of individual plants is less than 100.

#### Wear Sites

#### **Tees sites**

26-Jun-91	NY918273	Brockers Gill	GGG
		Brockers	
		Gill	Graham,
Jun-90	NY9227	Meadow	Rev G.G.



2

3

4

1

8

9

0

5

1979	NZ043172	Flatts Wood	Sykes, M.
		Harwood	G Young
12/07/06	NY8530	Beck	
24-Jul-99	NY90752724	Holwick	M Bradshaw
22-Aug-00	NY90752705	Holwick	M Bradshaw
	NY90852715		
	NY90902723		
	NY91122668		
	NY91252662		
	NY91282659		
	NY91382655		
24-Aug-00	NY91342656	Holwick	M Bradshaw
09-Sep-03	NY90802715	Holwick	M Bradshaw
25-Jun-05	NY90962675	Holwick	M Bradshaw
25-Jun-05	NY91032671	Holwick	M Bradshaw
08/07/00	NY905279	Bowlees	M Atkinson
26-Jun-91	NY912273	Newbiggin	GGG
24/05/03	NY91552723	Newbiggin	M Bradshaw
08-Jun-03	NY91552728	Newbiggin	M Bradshaw
08-Jun-03	NY91572718	Newbiggin	M Bradshaw
24/05/03	NY91602735	Newbiggin	M Bradshaw
24/05/03	NY916272	Newbiggin	M Bradshaw
04-Jun-08	NY909268	Seats Hill	J O'Reilly
22-Aug-00	NY91752710	West	M Bradshaw
		Brockers	
	NY91822721	Gill	
09-Sep-03	NY91852725	West	M Bradshaw
		Brockers	
	NY91702710	Gill	
22-Aug-07	NY90352775	Winch Bridge	M Bradshaw
09-Sep-03	NY90452775	Winch Bridge	M Bradshaw

#### Alchemilla subcrenata

#### Alchemilla wichurae

National Status	Endangered
County Status	Declining

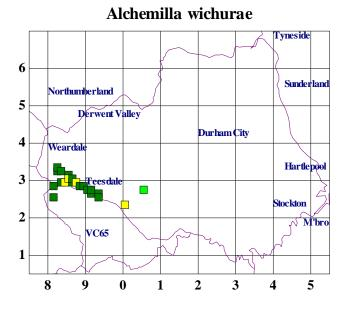
The account of this species follows the text of a recent review by Margaret Bradshaw.

This species has an Arctic–Sub-arctic distribution, found in Scotland mostly above 615m and in the North of England near to the southern limit of its distribution as low as 250m.

A wichurae was collected by Walters on Ingleborough (VC 64) in 1946 and in Teesdale in 1947 (VC 66 & 69). It has been found mainly as single plants in a few meadows, upland pastures and on limestone outcrops. Several records occur by waterfalls over the whin sill.

The main areas of distribution of *A. wichurae* are in Scotland where it is scarce. In England it is on the southern fringe of its range. *A. wichurae* is thinly scattered in Teesdale, Craven and The Lakes. The loss of the Pennine and Lakes District plants would constitute a serious contraction of range.

The changes in the records of *A. wichurae* are from 27 to 15. Most of the losses are from the meadow sites. *A. wichurae* has survived in the hill pastures better than *A. glomerulans,* though most records are of single plants.



		Blackling	McCutcheon
28-Apr-98	NZ052273	Hole	D.E.
09-Sep-03	NY83343223	Bowes	M Bradshaw
	NY83483219	Close	
09-Sep-03	NY93602550	Breckholm	M Bradshaw
31-Aug-02	NY814255	Cauldron	M Bradshaw
	NY814286	Snout	
29-Aug-02	NY83652945	Cronkley	M Bradshaw
	NY83722956	Scar	
09-Sep-03	NY93252610	Dent Bank	M Bradshaw
24-Aug-00	NY933261	Dent Bank	M Bradshaw
24-Aug-00 2009	NY862308	East Under	Natural
2005	NY863308	Hurth	England
	111803308	Forest in	Natural
2009	NY865290	Teesdale	England
2009	NY82893338	Harwood	M Bradshaw
31-Jul-99	NY91752650	Holwick	M Bradshaw
24-Aug-00	NY90902738	Holwick	M Bradshaw
<b>v</b>		Holwick	M Bradshaw
09-Sep-03	NY90802715		M Bradshaw
09-Sep-03	NY91852725	Holwick Holwick	M Bradshaw
24-Aug-00	NY891283	Head Bridge	IVI Drausnaw
		Holwick	M Bradshaw
20-Jun-02	NY89052830	Head Bridge	
26 1 1 22	NN/000 42020	Holwick	M Bradshaw
26-Jul-03	NY88842828	Head Bridge Holwick	
27-Aug-07	NY88862828	Head Bridge	M Bradshaw
		Langdon	
07-Jun-03	NY8531	Beck	Hume, A.O.
31-Aug-02	NY82443222	Low End	M Bradshaw
		Peases	M Bradshaw
28-Aug-99	NY829334	Cottage	
		Peases	M Bradshaw
24-Aug-00	NY82913336	Cottage	
		Peases	M Bradshaw
09-Sep-03	NY82903340	Cottage	NA Due dala ai
24 Aug 00	NIV01752650	Brockers	M Bradshaw
24-Aug-00	NY91752650	Gill, near	John
31/05/07	NY838298	Widdybank Farm	O'Reilly
		Widdybank	M Bradshaw
24-Aug-00	NY83842990	Farm	
		Widdybank	M Bradshaw
22-Aug-07	NY83982990	Farm	
09-Sep-03	NY90452775	Winch Bridge	M Bradshaw
24-Aug-00	NY90382770	Winch Bridge	M Bradshaw

#### Actaea spicata

#### Baneberry

National Status Scarce County Status Extinct

Recorded only once, at Bowes, at the future site of the Bowes Museum, in 1597 by Gerard. This was the first British record for this species.

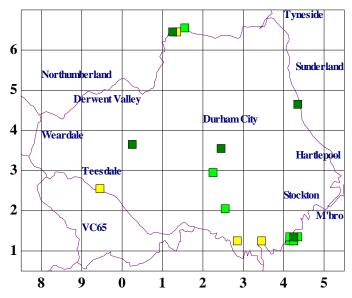
#### Allium oleraceum Field Garlic

National Status Vulnerable County Status Occasional

Mainly on riverbanks.

22 Jun 98	NZ223296	Bishop	Graham, Rev
		Auckland	G.G.
07 Jul 90	NZ416132	Eaglescliffe	Bungard, Dr S.J.
1990	NZ426124	Eaglescliffe	Bungard, Dr S.J.
1990	NZ430133	Eaglescliffe	Bungard, Dr S.J.
08 Jul 90	NZ416128	Eaglescliffe	Bungard, Dr S.J.
12 Jul 06	NZ4213	Egglescliffe	CNFC
21 Jun 98	NZ252202	Heighington	Graham, G.G.
2006	NZ0236	Frosterley	Shimwell, Dr
			D.W.
28 Jul 91	NZ152651	<b>Ryton Willows</b>	Rewcastle, L.
10 Apr 10	NZ1264	Tyne riverbanks,	John Liam
		Wylam	Durkin

#### Allium oleraceum



#### *Adiantum capillus-veneris* Maidenhair Fern

National Status	Scarce
County Status	Rare hortal

Allium schoenopr	Chives	
National Status County Status	Scarce Extinct	

Rocky pastures.

There are no recent records.

#### Alopecurus magellanicus Alpine Foxtail

National Status	Scarce
English Status	Near Threatened
County Status	Extinct

Formerly rare in Upper Teesdale.

Found in 1945 on sheep cropped mounds of short turf near to the Tees by JKM, determined by CE Hubbard. The site is now under the Cow Green Reservoir.

			Morton,
1945	NY8030	Cow Green Reservoir	Dr J.K.

#### Andromeda polifolia

English Status Near Threatened County Status Rare

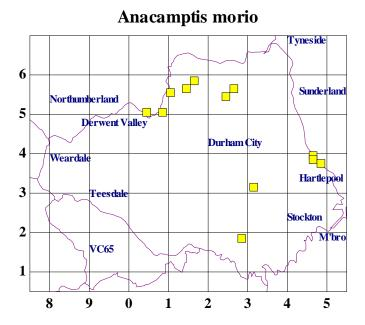
Rare, on Stanhope Common. It is more frequent in VC65.

21/08/1996	NY960430	Stanhope	JW Aitchison, KA
		Common	Crowther, LJ
			Redgrave & P
			Dullaghan
1992	NY9743	Stanhope	D Horsfield,
		Common	K Graham,
			M Webb

#### Anacamptis morio Green winged Orchid

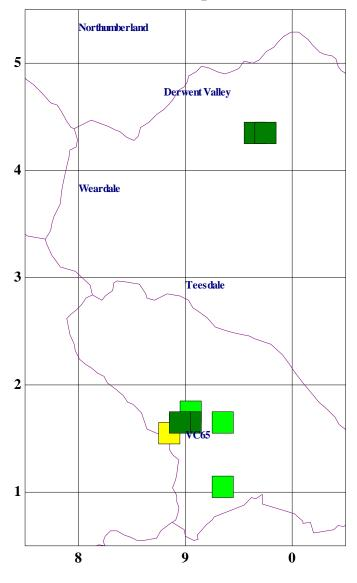
National Status Near Threatened County Status Rare

Formerly widespread in old meadows and pastures, mostly in the Derwent Valley and at Blackhall Rocks. There are no recent records, though there may be undocumented reintroductions in the Stocktonarea.



1925	NZ1055	Ebchester	JWHH
1927	NZ2818	Myer's Flatts	Nowers, J.E.
1950	NZ3131	Mainsforth	Cafe, R E N
1960	NZ4639	Blackhall Rocks	Taylor, Sir G.

#### Andromeda polifolia



#### Antennaria dioica Mountain Everlasting

English Status	Vulnerable
County Status	Scarce

One of the large number of plants with a distribution on both the Permian and the Magnesian limestones.

1995	NY8145	Widdybank	Stephen Willis
	3026	exclosure	
Jun-07	NY9027	Wynch	Moses, G.W.
		Bridge	
08/08/97	NY829359	Coldberry	McCutcheon,
		End	D.E.
21-Jun-05	NY903280	Winch	Wild Flower
		Bridge	Society
01-Jul-06	NY8129	Widdybank	Wood, D and
		Fell	Woods, M
25-Jun-11	NY8176	Widdybank	Hogg, J.
	2971	exclosure	
	NY8168		
	2997		
20/08/11	NY816295	Widdybank	British
	NY815303	exclosure	Pteridological
			Society
17-Jul-12	NZ3190	Thrislington	Tom Charman
	3288	NNR	
01-Jun-06	NZ318328	Thrislington	Gordon Young
		NNR	
20/11/08	NZ300329	The Carrs	Alison Hiles
		Quarry	
Jul-98	NZ363443	Haswell, Pig	Alec Coles
		Hill	

#### Antennaria dioica Tyneside 6 Sunderland Northumberland 5 Derwent Valley Durham City 4 Weardale Hartlepool 3 Teesda Stockton 2 Mbro VC65 1 8 1 2 3 4 5 9 0

#### Aphanes australis Slender Parsley Piert

National Status None County Status Rare

		North of Park	
05/06/08	NY9226	End Wood	John O'Reilly
12/08/06	NZ01U	Tetrad NZ01U	John O'Reilly
			Graham, Rev
08-Jun-96	NZ05A	Tetrad NZ05A	G.G.
			Graham, Rev
29/05/95	NZ113251	Cockfield Fell	G.G.
			Graham, Rev
09/06/95	NZ133311	Edge Knoll Farm	G.G.
Jul-99	NZ134251	Low Lands	Kay, G.M.

### Apera spica-venti Loose Silky-bent

National Status County Status Near Threatened Extinct

There are no recent records.

#### Apium inundatum Fool's Water Cress

National Status Least Concern English Status Vulnerable County Status Scarce, declining.

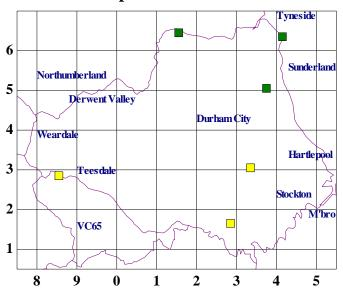
18/06/99	NZ156649	Ryton Willows, Gut Pond	A & G Young
11/08/09	NZ370505	Warden law LNR	Andy Mclay
06/09/07	NZ412634	Whitburn Point	John O'Reilly

#### Arabis hirsuta

English Status County Status

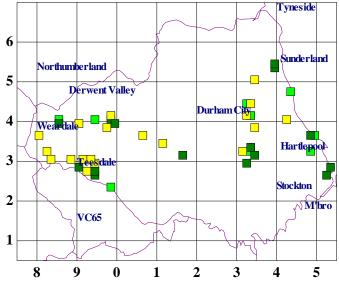
Near Threatened Common/no decline

This species is declining in England, but at a much slower rate in County Durham. Sites are too many to list.



# Apium inundatum

Arabis hirsuta



### Arctostaphylos uva-ursi Bear Berry

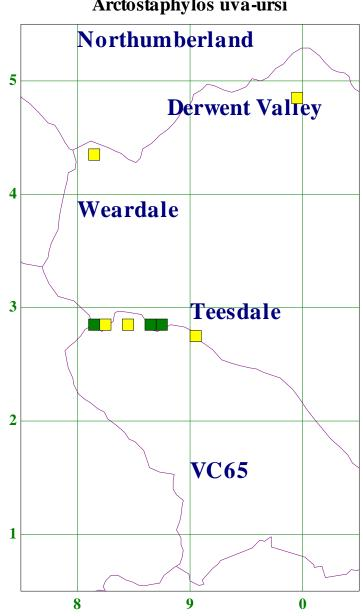
National Status	Least Concern
English Status	Near Threatened
County Status	Scarce, declining.

Mainly at Falcon Clints, the listed sites are patches of several square metres, visible from the Pennine Way footpath. There are probably more small sites on the crags.

		Dineholm	
2005	NY867282	Scar	J L Durkin
		East Force	
08/01/04	NY8728	Garth	Schober. M
		Falcon	
28/09/11	NY82052813	Clints	J L Durkin
		Falcon	
28/09/11	NY81972822	Clints, west	J L Durkin
		<b>River Tees</b>	
		Banks, High	
		Force	
Jul-06	NY871281	Quarry	J L Durkin
28/01/10	NY8535	Noon Hill	Amy Christie
28/01/10	NY8334	Three Pikes	Amy Christie



Typical crag habitat (right of tree)

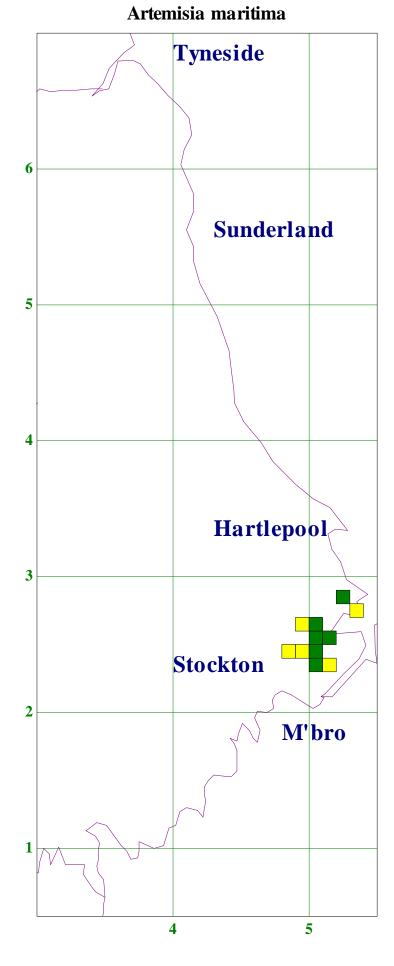


## Arctostaphylos uva-ursi

#### *Artemisia maritima* Sea Wormwood

English StatusNear ThreatenedCounty StatusScarce, declining.

		Cowpen	
24/05/00	NZ5024	Marsh	A & G Young
	NZ5125	Greatham	lan Bond
2009	NZ5025	Creek	
		Greenabella	
2009	NZ5026	Marsh	lan Bond



#### Asplenium marinum Sea S

Sea Spleenwort

National Status	None
English Status	None
County Status	Scarce, declining.

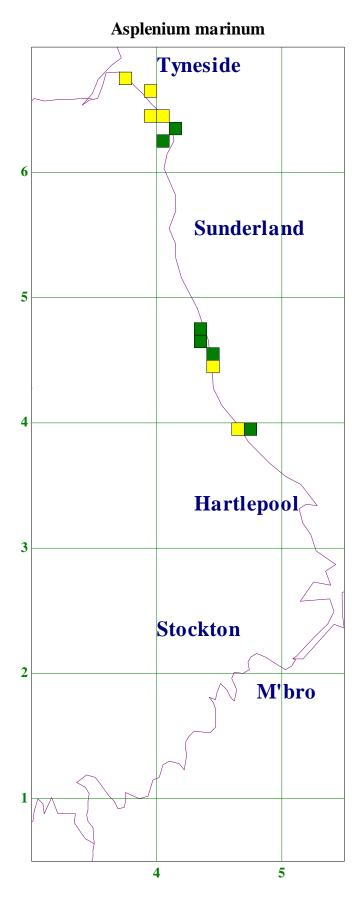
In three groups along the coast, where the magnesian limestine is particularly hard and "pock-marked".

In South Tyneside, the main site is at Potter's Hole and Byers Hole, with several smaller groups in bays south as far as the bird observatory. Sites further north may have been lost to coastal erosion.

The Chourdon Bay sites (1, 1, 5 and 40 plants, north to south in 2011) have all declined recently, due to competition with other plants, particularly ivy. The nearby Shippersea site has recently been reduced from 80 to 5 plants, by a rock fall. The site north of Noses Point, however, had 8 old plants and 32 very young ones in 2012.

The Blackhall sites are 3 groups in the bays north of the cave headland, with one or two plants in the roof of the caves, the latter not seen recently. The total here was 340 plants in 2012.

		Whitburn	
		Coastal	
1997	NZ412633	Park	J L Durkin
June 11	NZ410639	Byers Hole	N Butler
		Potter's	J L Durkin
12/08/05	NZ411637	Hole	
07/07/12	NZ437479	N of Noses	J L Durkin
		Point	
07/06/11	NZ43574757	Chourdon	J L Durkin
		Вау	
	NZ4367047342		
04/06/11	NZ43945	Chourdon	J L Durkin
	46823	Bay	
		Shippersea	J L Durkin
20/04/11	NZ44374514	Вау	
16/07/14	NZ4706839188	Blackhall	Ruth
	NZ4710739133	Rocks	Jackson
	to		
	NZ4711939120		
	NZ4712339124		



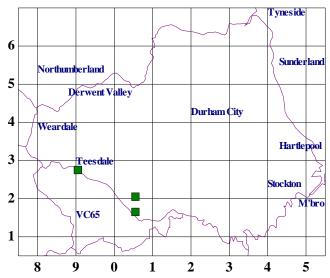
#### Asplenium pachyrachis (Asplenium csikii) Lobed Maidenhair Spleenwort

National StatusNear ThreatenedCounty StatusRare

This fern has only recently been separated from *Asplenium trichomanes quadrivalens* in Britain. Most of the records are from castle walls in Wales. In Durham it is known from three sites in Teesdale. The Durham plants are less ornately lobed than the Welsh and Northumberland plants, "Var subequale". The photo shows the Barnard Castle plants.

			Wild
		Winch	Flower
21/06/05	NY90702765	Bridge Crags	Society
		Barnard	
12/06/13	NZ05121642	Castle	J L Durkin
		Bluestone	
		Grange	John Liam
Jun-03	NZ05702002	cutting LWS	Durkin

### Asplenium trichomanes subsp. pachyrachis





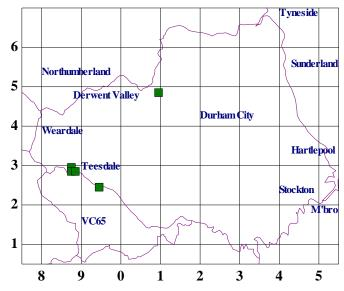
#### Asplenium trichomanes trichomanes Delicate Maidenhair Spleenwort

National Status None County Status Scarce, declining

On whin sill exposures and hard sandstones, but absent from the higher altitude whin sill at Falcon Clints and Cronkley.

		Dufton Moss	
Jul-06	NY871291	Quarry	J L Durkin
		Hown's Gill	J L Durkin
19/04/14	NZ097489	Quarry	
		Middleton	J L Durkin
27-Jun-08	NY948245	Quarry SSSI	
		River Tees	J L Durkin
		banks, High	
Aug-07	NY885285	Force	

# Asplenium trichomanes subsp. trichomanes



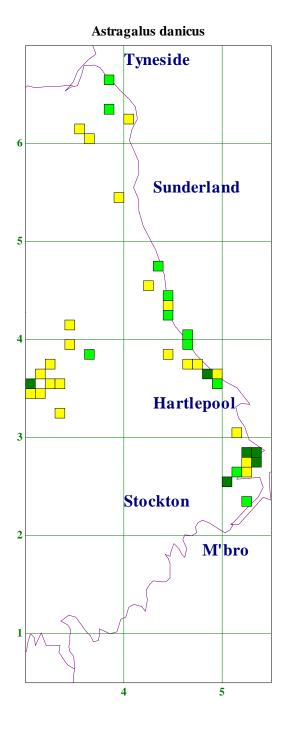


#### Astralagus danicus Purple Milk-vetch

National Status	Endangered
County Status	Scarce, declining

Found in two habitats, inland on the Magnesian Limestone, where it is usually sparse, and at the coast, both on the limestone and on sandy soils, where it is sometimes frequent. It is quite common at Seaton Dunes, particularly in short turf along the paths behind the dunes, so the sites here are indicative rather than comprehensive.

It has recently declined quite substantially at the inland sites, and slightly at the coastal sites, as can be seen from the map.



May-94	NZ5223	BASF plc	Chester P
			Graham,
24/06/96	NZ4640	Blackhall	Rev G.G.
		Blue House	Mitchell
29-Jul-90	NZ4639	Gill	D
May-96	NZ3863	Cleadon Hills	Hedley, S.
1995	NZ388633	Cleadon Hills	Durkin, J.
		Coast at	
20/06/96	NZ4347	Horden	GGG
08/06/08	NZ4836	Crimdon Dene	J O'Reilly
		Greenabella	
12/11/93	NZ517263	Marsh	Lowe C.J.
13/06/98	NZ497359	Hart Warren	Dines Dr T.
08-Jul-01	NZ535285	North Gare	Lawrence I
07/08/11	NZ5369927439	Seaton Dunes	J Durkin
	NZ5371027464		
	NZ5371027733		
	NZ5368028029		
	NZ5366428094		
	NZ5367728207		
	NZ5372028398		
		The Bottoms	English
1999	NZ3638	SSSI	Nature
15/06/91	NZ3866	Trow Point	Collins, P.
		Warren	Graham,
25/06/96	NZ4442	House Gill	Rev G.G.

#### Atriplex longipes x prostrata Atriplex longipes Long-Stalked Orache

National Status Scarce County Status Rare

Saltmarsh

The hybrid *Atriplex longipes x prostrata* was recorded at Greatham Creek on 24<sup>th</sup> September 1977 by Russell McAndrew, and determined by Taschereau. Similar plants were found at the Old River Tees, Stockton. *Atriplex longipes* was suspected to be present nearby, but was not found.

24-Sep-77 NZ4927 Greatham McAndrew R T

#### *Atriplex pedunculata* Annual Sea Purslane

National StatusCritically EndangeredCounty StatusExtinct

A single record, as a ships' ballast hill casual, "near Sunderland" WW Robson 1794. There is a specimen in the Hancock Museum.

There are no recent records.

#### Atriplex praecox

#### Early Orache

English StatusCritically EndangeredCounty StatusRare, discovered in 2014

14/09/2014	NZ464194	Portrack	F Sarker
		Marsh	

### Bartsia alpina Alpine Bartsia

National Status	Least Concern
English Status	Vulnerable
County Status	Scarce

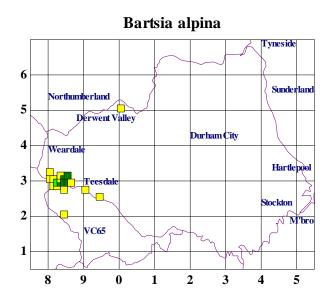
In upper Teesdale, mainly on Widdybank, but also on road verges. There is a single, old record from the Derwent Valley. Most sites have few plants, and appear to be declining.

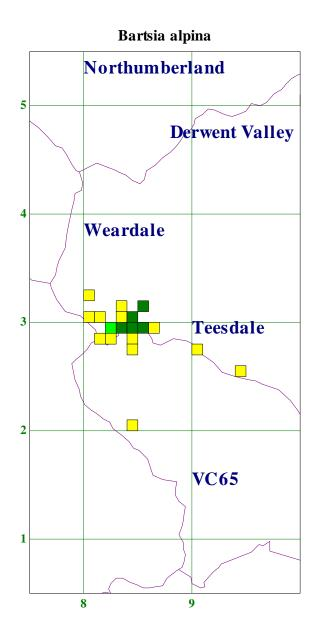
**Conservation**- Most of the sites are in the Upper Teesdale National Nature Reserve.

			М
09/07/00	NY843299	Cetry Bank	Atkinson
			Wood, D&
30-Jun-06	NY843298	Cetry Bank	Woods, M
			Moses,
Jun-04	NY8531	Langdon Beck	GW
			Natural
2009	NY852298	Whey Sike	England
		Widdybank	
02-Jul-93	NY8229	Fell	Wood, D.C
06/06/11	NY84273028	Widdybank	J Richards
	NY841302		
2008	NY847304	Wildscar Sike	Jeremy
	NY837299		Roberts



Photographed in County Durham by UKWildflowers.com





#### Betula nana Dwarf Birch

National Status	Least Concern/Scarce
English Status	Critically Endangered
County Status	Rare

Teesdale 1772, Camden. Re-found, possibly at the same site in 1965 by T. C. Hutchinson. In 1979 J. Blakemore counted six plants.

**Conservation**- The site is in the Upper Teesdale Nature Reserve.

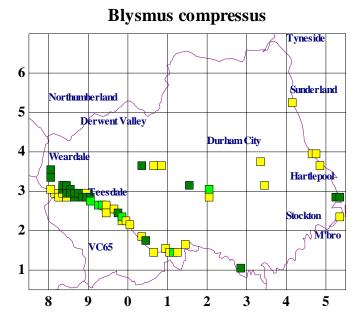
		Widdybank	
15/09/09	NY8202128805	Fell	M Schober

#### Blysmus compressus Flat Sedge

National Status County Status Vulnerable Rare

Found mainly in Teesdale, but also on some coastal and magnesian limestone sites.

It has declined quite considerably, especially from the east of the county.



		Bishop	
21/06/96	NZ209303	Auckland	GGG
28/06/08	NY90742842	Bowlees	J & C
	NY90742843	Quarry	O'Reilly
	NY90752843		
	NY90752844		
	NY90752845		
	NY90752846		
	NY90752847		
	NY90762843		
	NY90762844		
	NY90762845		
	NY90762846		
	NY90762847		
	NY90772846		
	NY90772847		
			Wood, D &
30/06/06	NY8429	Cetry Bank	Woods, M
28/06/08	NY86132951	Cronkley	J & C
	NY86132952	Bridge	O'Reilly
	NY86132953		
	NY86142950		
	NY86142951		
	NY86152947		
	NY86152948		
	NY86152949		
	NY86162945		
	NY86162946		
	NY86162947		
	NY86172943		
	NY86172944		
	NY86172945		
	NY86182942		
	NY86192940		
	NY86202939		
	NY86202940		
	NY86212939		
	NY86212940		
03/08/08	NY854300	Harwood	M Rogers,
,	NY854301	Beck to	C Irving,
	NY854302	Saur Hill	L Robinson
	NY855298	Bridge	
	NY855299 NY855300		
	NY856297		
	NY857297		
	NY858296		
47.1.1.00	NY859296	Dent De l	
17-Jul-93	NY9326	Dent Bank	GGG

		Egglesburn				South of	John
		Shingle Bank	Valerie	18/08/09	NY8095633874	Hill End	Jonn O'Reill
1992	NY983237	CWS 6.19	Standen	10/00/09	1410050055074		John
		Flatts		29-Jul-08	NY897282	Tees bank	O'Reilly
11-Sep-		Wood CWS		25 541 00	111057202		Wood,
06	NZ0417	6.36	DTNFC	30/06/06	NY8530	Sayer Hill	Woods
			Andy			Wheysike	
01/08/08	NZ0336	Frosterley	Mclay	19/06/09	NY85592985	House	J O'Reil
			1 & C				Peacoc
28/06/08	NY861295	Haugh Hill	O'Reilly	07-Jul-92	NZ110146	Whorlton	н.
07/08/10	NY860296	Haugh Hill	A McLay			Widdybank	1 % C
			Tom	28/06/08	NY840300	Farm	O'Reilly
06/06/95	NZ281109	Hell's Kettles	Spowart	04/07/14	NY83263107	Peghorn	BSBI tri
04-Jul-15	NZ280108	Hell's Kettles	F Sarker			Lodge T	
			Wood, D &			junction	
30/06/06	NY8828	High Force	Woods, M	04/07/14	NY83263108	Peghorn	BSBI tri
19-Jun-	NY85423033	Hunter's	John			Lodge T	
09	NY85284	Close Bank	O'Reilly			junction	
	30484			28/06/08	NY842300	Widdybank	J&C
			Sykes, Mrs			Pasture	O'Reilly
16/06/99	NY904278	Low Force	М.	03-Jul-08	NY84773006	Widdybank	J.O'Reil
		Meadow by beck S of			NY84243001	Pasture	J
30-Jun-		Langdon	John		NY84223002		Quinon
09	NY84773101	Beck Ptn	O'Reilly		NY84213002		
07/08/09	NY853305	Opposite	John		NY84183005		
,,	111055505	Hunter's	O'Reilly		NY84173003		
	NY854304	Close Bank	,		NY84163005		
		R Tees,			NY84153006		
		Cronkley	1 & C				
28/06/08	NY862294	Bridge	O'Reilly		NY84153005		
	NY9757	R Tees bank	A & G		NY84143008		
20/06/07	2462	near Ornella	Young		NY84143006		
		Beck bank in			NY84133007		
		meadow SW	John		NY84133006		
30/06/09	NY84673116	of Langdon	O'Reilly		NY84113007		
04/07/09		Beck Ptn Riverbank	John		NY84113006		
04/07/09	NY8637629114	south and	O'Reilly		NY84103007		
	NY8629029296	west of			NY84103006		
	NY8629029310	Wat Garth			NY84093007		
	NY8639829004				NY84093006		
	NY8648928890				NY84083006		
		Beck bank S	John				Richard
20/06/00	NV94003107	of Langdon	O'Reilly				Friend a
30/06/09	NY84883107	Beck Ptn Sand Siko	lohr			Ashgill	Lizzie
12/08/09	NY839309	Sand Sike	John O'Reilly	31/08/15	NY808353	Head mine	Maddis
	NY840309	4					
	NY841309						
04/07/09	NY8418830968	Sand Sike	John				
	NY8444430992		O'Reilly				
	NY8434630934	]					
	NY8429930918	1					
	NY8423930936	1					
29/07/13		Seaton	Martin				
	1	Jeaton					

# Botrychium lunaria

Moonwort

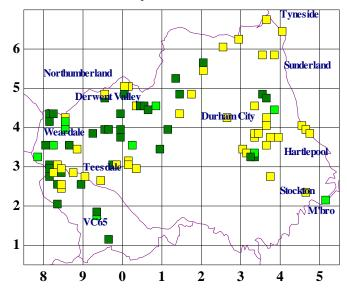
English Status	Vul
County Status	Oc

Vulnerable Occasional

1995	NY7832	Backside Fell	G G Graham
Jun-10	NY8168	Cow Green	J L Durkin
	2997		
	NY815306		
09/07/00	NY817298	Widdybank	M Atkinson
05/07/00	111017250	Exclosure	IN Addition
31-Aug-	NY817296	Widdybank	A & G Young
05	11101/200	Exclosure	/ a c roung
2001	NY817433	A689,	K Bowie, K
		Killhope,	Cunningham,
		North Verge	Frank Daly
2001	NY8180	Killhope	K Bowey, K
	4335	•	Cunningham,
			M Street
01-Jul-06	NY818298	Widdybank	Wood, David,
		Fell	Woods, Mark
2001	NY818413	A689,	K Bowie, K
		Killhope,	Cunningham,
		South Verge	Frank Daly.
2001	NY823433	A689, Near	K Bowie, K
		Carriers Hill,	Cunningham,
		North Verge	Frank Daly
08-Aug-	NY827357	Coldberry End	DE
97			McCutcheon
03-Jun-	NY8540	Burtreeford	J L Durkin
99	NY859410		
17-Jun-	NY86294	Chapel Fell	Lloyd, M
11	35109		
15-May-	NY920387	Heights	Andy Mclay
11		Quarry	
2003	NY9501	Hunstanworth	K Bowey, K
	4732		Cunningham,
			F Daly
15-Jul-03	NY950473	Ramshaw	K Bowey, K
		Corner	Cunningham,
			F Daly
15/04/11	NY954394	Rookhope	Andy Mclay
03/05/11	NY9639	Bewdley Plain	Andy Mclay
22/08/08	NY978298	Great Eggles	Andy Mclay
		Норе	
31/05/10	NY998375	Thimbleby Hill	Andy Mclay
10/06/11	NY996436	Wilkinson's	Andy Mclay
		Cut	
25/06/13	NY99323	Stanhope,	J Angel, J
	39802	Ashes Quarry	Summerson,
			A Horsley, L
			Maddison
12-Jul-10	NZ0048	Harehope	Andy Mclay

		Burn	
1994	NZ024357	Bollihope Burn	P.S. Graham
31-May-	NZ0445	Waskerley	Andy Mclay
11		Way	
25-Jun-	NZ055452	Waskerley	A & G Young
05	NZ064447	Way	
Feb-94	NZ0845	Stuartfield	Valerie
		Moor CWS	Standen
22-May-	NZ095346	Knitsley Fell:	Andy Mclay
11		Howlea Lane	
27-Jun-	NZ115399	Inkerman	Andy Mclay
11		Farm	
2007	NZ1352	Brooms	DH Ecological
			Consultancy
2002	NZ143481	Hurbuck	Stobbs, J. et
		Triangle Cws	al.
2002	NZ2056	Causey Bank	Hedley, S.
		Mires Sssi	
19-Jun-	NZ331326	Bishop	Ruth Jackson
08		Middleham	
		Quarry	
13-Jun-	NZ332327	Bishop	Christopher
98		Middleham	Lowe
		Quarry	
29-May-	NZ33158	Bishop	J L Durkin
11	32741	Middleham	
	NZ33172	Quarry	
	32750		
12-Jul-01	NZ358484	Eppleton	D Mitchell
	NZ3676	Railway Lws	and P Pickles
	4722		
19-May-	NZ515215	Hargreaves	Christopher
95		Quarry	Lowe

# Botrychium lunaria



#### *Brassica oleracea oleracea* Wild Cabbage

National StatusScarceCounty StatusRare casual

No recent records.

The former Wearmouth colony no longer exists, but the VC67 site in similar coastal cliff habitat at Tynemouth is still there.

#### Briza media

English Status	Near Threatened
County Status	Common/no decline

This species is declining in England, but at a much slower rate in County Durham. Sites are too many to list.

#### Bromus hordeaceus thominei Coastal Soft-Brome

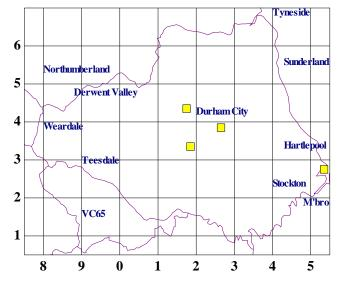
National Status Scarce County Status Rare

Rare on fixed sand dunes at Teesmouth.

Found in 1970 by Gordon Graham, on fixed dunes at the North Gare, determined by P M Smith.

28-Jun-79	NZ173431	Cornsay Colliery GGG	
		Helmington Hall hayfield,	GGG
27-Jun-79	NZ187335	Hunwick	
		River Browney,	GGG
		Sunderland	
13-Jul-79	NZ263381	Bridge	
09-Jun-70	NZ535278	North Gare	GGG

Bromus hordeaceus subsp. thominei



#### Bromus commutatus Meadow Brome

National Status	None
County Status	Rare

29/09/03	NZ5025	Saltholme	F Sarker
2000	NZ334151	Stockton and	David Green
		Darlington	
		<b>Railway Track</b>	
03 Sep	NZ3350	Houghton le	Bullen
2003		Spring	Consultants

#### Bupleurum tenuissimum

# Slender Hare's Ear

National StatusVulnerableCounty StatusExtinct

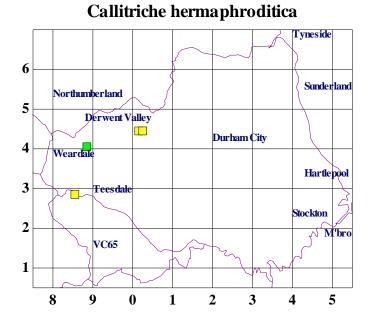
No recent records

## Callitriche hermaphroditica Autumnal Water-starwort

National Status County Status None Scarce, declining.

Starworts are not yet very well-recorded in the county.

		Middlehope	McCutcheon,
08/07/97	NY8840	Moor	D.E.
		Waskerley	Morton, Dr
1946	NZ0244	Reservoir	J.K.



## Calluna vulgaris Heather

English StatusNear ThreatenedCounty StatusCommon/no decline

This species is declining in England, but at a much slower rate in County Durham. Sites are too many to list.

#### *Cardamine impatiens* Narrow Leaved Bitter Cress

National Status County Status Near Threatened Extinct

No recent records.

# *Calystegia soldanella* Sea Bindweed

08 Jun 2008 NZ43Y

National StatusNoneEnglish StatusVulnerableCounty StatusRare

18 Aug 1996 NZ383666 Trow Point

#### *Carduus tenuiflorus* Slender Thistle

National Status None County Status Rare

	28/07/93	NZ3964	Marsden Hall	Ann & Gordon
			Quarry	Young
	1991	NZ15	<b>Derwent Walk</b>	Boyce, Mr R.
	05/06/04	NZ347138	The Whinnies	DTNFC
_			LNR	

# Campanula patula Spreading Bellflower

Crimdon

Dene

McCutcheon DE

John O'Reilly

National StatusEndangeredCounty StatusExtinct.

There are no recent records.

# Campanula rotundifolia Harebell

English Status	Near Threatened
County Status	Common/no decline

This species is declining in England, but at a much slower rate in County Durham. Sites are too many to list.

# Carex aquatilis

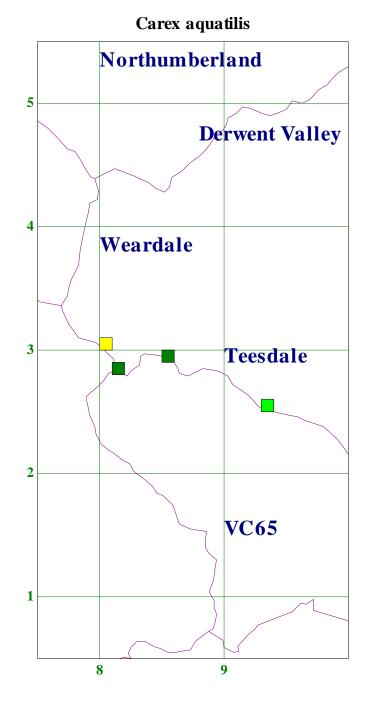
# Water Sedge

National StatusA "Scottish" speciesCounty StatusRare

Teesdale has a large proportion of the English distribution of this sedge.

Possibly still under-recorded along the upper Tees.

Aug-91	NY937254	Breckholme S Bank of Tees, CWS 6.04	Valerie Standen
01/07/06	NY818283	River Tees	Wood, D& Woods, M
23/06/09	NY85649 29718	Swamp NW of Wheysike House	John O'Reilly



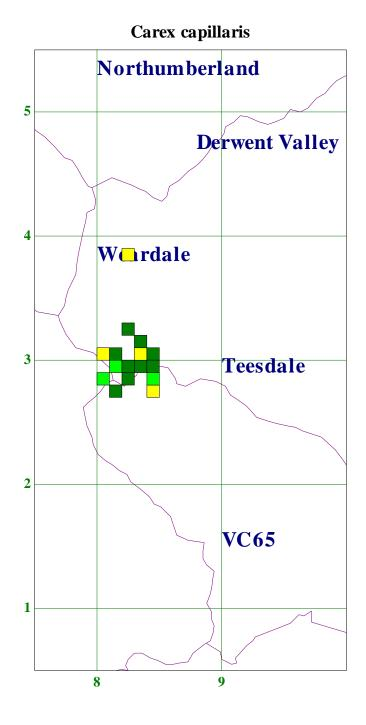
# Carex capillaris

Hair Sedge

National Status Scarce County Status Rare

In base-rich flushes and on damp sugarlimestone at Widdybank and nearby in Upper Teesdale.

**Conservation-** The sites are all in the Upper Teesdale Nature Reserve and adjacent SSSIs.



1995	NY813303	Widdybank	Stephen
	NY8145		Willis
	3026		
	NY8176		
	2985		
	NY8172		
	2973		
			A & G
31/08/05	NY815303	Cow Green	Young
			David,
Jun-90	NY818294	Cow Green	RW
			Natural
2009	NY848296	Cetry Bank	England
		, Merrygill	Robson,
11/06/06	NY819278	Moss	Craig
		Forest-in-	Natural
2009	NY823326	Teesdale	England
		Harwood	Natural
2009	NY835318	Beck	England
		Wildscar	Jeremy
2008	NY837299	Sike	Roberts
04-Jul-09	NY8436130922	Sand Sike	John
	NY8434730936		O'Reilly
	NY8434130938		-
	NY8435430924		
	NY8432030926		
	NY8423130938		
	NY8423330938		
	NY8440930948		
		Sand Sike	John
08/07/09	NY8433830938		O'Reilly
-		Widdybank	Natural
2009	NY844308	Pasture	England
		Above Wild	M Schober
15/09/09	NY824295	Scar	
			1 & C
02/07/06	NY8328	<b>Cronkley Fell</b>	O'Reilly
24/06/96	NY8428	Cronkley Fell	Jones, V

# Carex diandra Lesser Tussock Sedge

National StatusNear ThreatenedCounty StatusExtinct

Recorded once at Eastgate in Weardale by Heslop-Harrison in 1939. This is possibly a doubtful record.

The only current record is at a planted site.

			Cleveland
		Stillington	Naturalists
2000	NZ3723	Forest Park	Field Club

# Carex echinata

English Status	Near Threatened
County Status	Common/no decline

This species is declining in England, but at a much slower rate in County Durham. Sites are too many to list.

# Carex ericetorum Rare Spring Sedge

National Status	Vulnerable
County Status	Rare

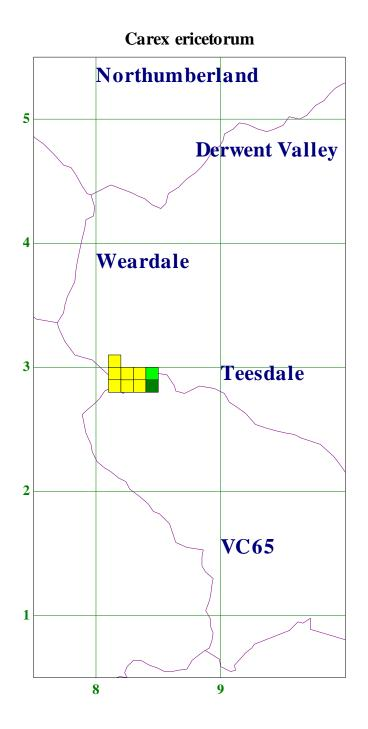
In sugar limestone at Widdybank and Cronkley.

This is the northernmost British location for this species.

Reported at Thrislington on the magnesian limestone by Professor J W H Harrison in 1954, but this is a doubtful record.

**Conservation-** All of the sites are in the Upper Teesdale National Nature Reserve.

1995	NZ813303 NY8176	Widdybank Fell	Stephen Willis
22/05/05	2985	Coture Doub	Lawse Marsaut
23/06/96 18/06/06	NY8429 NY848283	Cetry Bank Cronkley Fell	Jones, Vincent C N F Club
02/06/81	NY837282	White Well	Gagg, A.N.
02/00/01	111037202	white wen	Cagg, A.N.



### Carex lasiocarpa

Carex pseudocyperus Cyperus Sedge

English Status	Vulnerable
County Status	Extinct

Recorded from Tanfield in Winch, but there are no subsequent records.

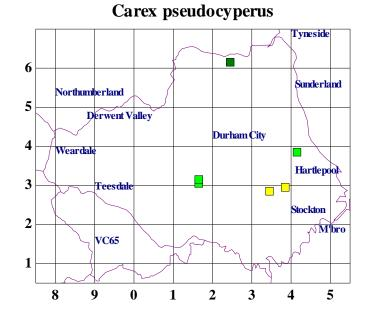
Carex magellanica	Tall Bog Sedge	

National Status	Least Concern/Scarce
English Status	Near Threatened
County Status	Rare

There is a single record from Cronkley, VC65.

08-May-06	NY813279	<b>Cronkley Fell</b>	Robson, Craig
-----------	----------	----------------------	---------------

National Status County Status None Scarce, declining.



14-Jul-01	NZ240613	Norwood Pond (ptd)	J L Durkin
Jul-95	NZ419380	Castle Eden	Sutcliffe, M.
1977	NZ3428	Hardwick Hall Country Park	Wheeler Dr B.D.
02/11/95	NZ1631	Witton-le- Wear SSSI	Graham, Mrs P.S.

#### Carex pulicaris

English Status Near Threatened County Status Common/no decline

This species is declining in England, but at a much slower rate in County Durham. Sites are too many to list.

# Carex vaginata

## Sheathed Sedge

National Status Scarce County Status Rare

There is a single record from Mickle Fell, which is in VC65. Probably present elsewhere at high altitudes, perhaps in VC66.

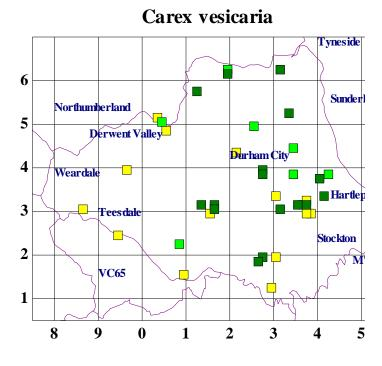
### Conservation

The site is in the Upper Teesdale National Nature Reserve.

Jul-05	NY8224	Upper	Rod
		Teesdale	Corner,
		NNR,	Jeremy
		Mickle Fell	Roberts,
		top	Linda
			Robinson

# Carex vesicaria

English Status	Vulnerable
County Status	Occasional



02-Jul-09	NZ334529	Herrington CP	J L Durkin
		Muggleswick	Valerie
Sep-90	NZ0450	Marsh CWS	Standen
		Mainsforth,	
		large pond	John Durkin
	NZ3176	with island and	and Julie
20-Jul-06	3055	marsh	Stobbs
	NZ3587	Fishburn	J Durkin and
20-Jun-06	3167	Colliery ponds	Julie Stobbs
18-Jun-11	NZ1961	Axwell Park	J L Durkin
07-Jun-94	NZ1962	Axwell Park	Bowey, K.
13-Jun-98	NZ342384	Cassop Vale	J L Durkin
16-Jul-98	NZ254490	South Burn	J L Durkin
		Low Barns	
02-Nov-95	NZ165314	Nature Reserve	Graham P.S.
		Low Barns	
01-Aug-07	NZ167314	Dragonfly Pond	Andy Mclay
22-Jun-95	NZ368313	Mill House	G G Graham
03-May-			McCutcheon,
97	NZ4238	Castle Eden	D.E.
	NZ3439	Horseshoe	
Jun-95	4410	Pond	Sutcliffe, M.
		Low Wood	
		House Marsh	
Sep-93	NZ084226	CWS	Wharton, S.
	NZ3199	Monkton Fell	
14-Jun-13	6253	pond	J L Durkin
	NZ2739	Butterby	
		Oxbow SSSI	J L Durkin
21-Jun-11	NZ2738	-	
		Wellfield Brick	Clare
19-Sep-07	NZ4037	Ponds 4 & 5	O'Reilly
12-Apr-11	NZ137315	Garth Wood	Andy Mclay
		Chopwell	
10-Sep-09	NZ127571	Wood	Andy Mclay
		Coatham	Wildflower
2010	NZ278195	Grange Marsh	Ark
		Burtree Gate	Wildflower
2010	NZ267189	Marsh	Ark
	NI744 400 -	Pike Whin Bog	Tom
Apr-15	NZ414334	SSSI Dilus M(him	Charman
	NI7414222	Pike Whin	
Jul-99	NZ414333	Moor	Alec Coles

# Carlina vulgaris

English Status	Near Threatened
County Status	Common/no decline

This species is declining in England, but at a much slower rate in County Durham. Mostly on the magnesian limestone, with some records on the carboniferous limestone in the dales.

Sites are too many to list.

# Catabrosa aquatica

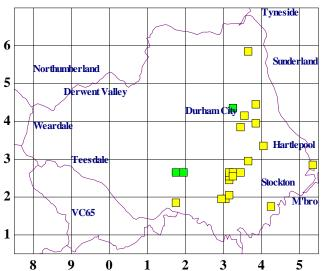
Whorl-grass
-------------

English Status	Vulnerable
County Status	Scarce

Scarce, mostly in the River Skerne catchment.

13/06/98	NZ327435	Hallgarth	Alec Coles
		Hurworth	
1989	NZ4033	Burn Reservoir	Graham G.G.
	NZ3126		
	NZ3125	Railway Stell	Natural
1986	NZ3124	West SSSI	England
		River Skerne	
		at Preston-le-	John Liam
25/06/08	NZ3024	Skerne	Durkin
05/09/95	NZ198262	River Wear	Graham, P.S.
			John & Clare
24-Jul-06	NZ01N	Barnard Castle	O'Reilly
		West	
1995	NZ1726	Auckland	Graham G.G.

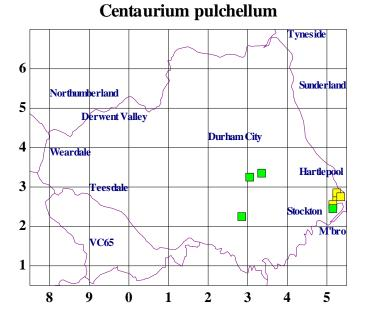
# Catabrosa aquatica



# Centaurium pulchellum Lesser Centaury

National StatusNoneCounty StatusScarce, declining.

On the inland magnesian limestone and at the coast.



Jul-91 Aycliffe **Quarry CWS** NZ281220 7.12 V Standen 1999 Ferryhill Cut CWS 7.3, southern J Stobbs & V Standen NZ304323 pond area. Jul-91 Garmondsway **Moor Quarry** NZ339334 **CWS 7.13** V Standen 1996 ICI - Brinefield Lawrence, NZ517245 No. 4 I.C. 21/08/89 NZ519244 Long Drag Weir, A.

#### *Cephalanthera damasionium* White Helleborine

National StatusVulnerableCounty StatusExtinct hortal

There are no recent records.

# Cephalanthera longifolia Narrow-leaved Helleborine

National Status	Vulnerable
County Status	Extinct

Formerley recorded in most of the magnesian limestone coastal denes.

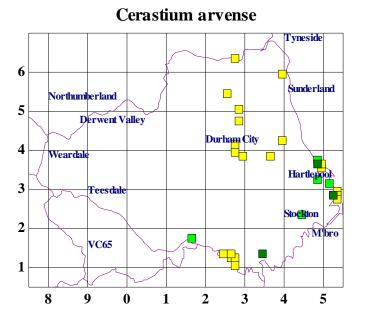
There are no recent records.

# Chamaemelum nobile Chamomile

# Cerastium arvense Field Mouse-ear

English Status	Near Threatened
County Status	Scarce, declining

The county status is a good match for its new English status, with a considerable decline.



		Hart	
31-May-06	NZ488366	Warren	CNFC
		The	
		Whinnies	
05-Jun-04	NZ347138	LNR	DTNFC
		Seaton	
		Sands	J O'Reilly & C
08-Jun-03	NZ52J	NNR	Coleman
13-Jun-98	NZ482374	Crimdon	Dines, Dr T.
27-May-95	NZ1617	Gainford	Gates, Dr P.J.
		Gravel	
04-Sep-92	NZ447232	Hole	Lowe, C.J.
		Hartlepool	
		North	
2010	NZ5131	Sands	Ian Bond

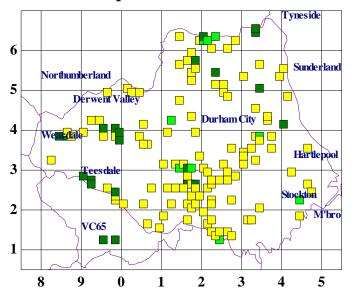
National Status Vulnerable County Status Hortal

All records are hortal.

# *Chenopodium bonus-henricus* Good King Henry

National Status	Vulnerable
County Status	Declining

Formerly quite common, the steep degree of decline can be seen from the map. All records are mapped, but only VC66 records after 1985 are listed.



**Chenopodium bonus-henricus** 

		A690 Houghton	John Liam
24-Jul-05	NZ3450	Cut West verge	Durkin
31-Jul-04	NY91W	Bowes	DTNFC
13-Jun-09	NY906282	Bowlees	DTNFC
		Bowlees	Wild Flower
21-Jun-05	NY905281	roadside	Society
16/05/14	NZ048111	Brignall Banks	J L Durkin
		Byermoor	
17/08/04	NZ1857	Industrial Estate	Mclay, A
06-Jul-91	NZ3438	Cassop Vale	NNU
		Derwenthaugh	
07-Jul-94	NZ2162	salt marsh	Bowey, K.
21/08/94	NZ234136	Low Coniscliffe	DTNFC
21/08/94 Jul-01	NZ234136 NZ207632	Low Coniscliffe Metrocentre	DTNFC J L Durkin
	NZ207632	Metrocentre	
Jul-01	NZ207632 NY9223	Metrocentre Middle Side to	J L Durkin
Jul-01	NZ207632 NY9223	Metrocentre Middle Side to Newbiggin	J L Durkin Jane Young
Jul-01 27-Jun-05	NZ207632 NY9223 2771	Metrocentre Middle Side to Newbiggin North Of Park	J L Durkin Jane Young John
Jul-01 27-Jun-05 05-Jun-08	NZ207632 NY9223 2771 NY9226	Metrocentre Middle Side to Newbiggin North Of Park End Wood	J L Durkin Jane Young John O'Reilly
Jul-01 27-Jun-05 05-Jun-08 1996	NZ207632 NY9223 2771 NY9226 NZ1730	Metrocentre Middle Side to Newbiggin North Of Park End Wood Paradise Tip	J L Durkin Jane Young John O'Reilly GGG
Jul-01 27-Jun-05 05-Jun-08 1996 10/5/11	NZ207632 NY9223 2771 NY9226 NZ1730 NZ403416	Metrocentre Middle Side to Newbiggin North Of Park End Wood Paradise Tip Peterlee	J L Durkin Jane Young John O'Reilly GGG C Gregory

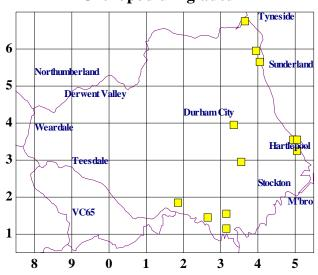
29 /7 /13	NY9937	Stanhope	NHSN
		Toft Rigg to	
		Swinkley	John Liam
13-Jun-02	NY987242	Knoll, N Verge	Durkin
		Urpeth Forge	
17-Jul-01	NZ2354	road verges	Mclay, A
03/08/08	NZ178263	West Auckland	J L Durkin
03-Jul-10	NZ1826	West Auckland	J L Durkin
24/08/96	NZ1430	Witton-le-Wear	GGG
24-Aug-		Witton-le-	John Liam
06	NZ169308	Wear Viaduct	Durkin

# *Chenopodium glaucum* Oak-leaved Goosefoot

National Status	Vulnerable
County Status	Declining

There are no recent records.

Jul 1981	NZ331393	Cassop Vale	Hopkins, Dr J.J.
05 Sep 75	NZ310151	Darlington	Wiggington MJ
26 Jul 77	NZ499357	Hartlepool	McAndrew, Mr
		North Sands	R.T.
25 Aug 72	NZ503355	Hartlepool	Graham et al,
		Slake	Rev G.G.
18 Jun 76	NZ313117	Hurworth	Wiggington,
		Moor	M.J.



# **Chenopodium glaucum**

#### Chicorium intybus Chicory

English Status	Vulnerable
County Status	Widespread hortal.

Widespread, but all records are hortal, some from wildflower seed mixes.

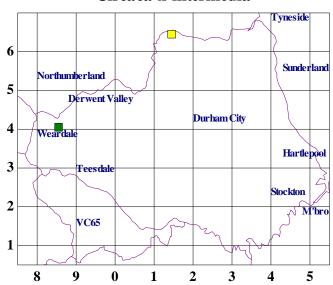
# *Ciraea x intermedia* Hybrid Enchanter's Nightshade

English Status	None
County Status	Very rare

26-Sep-15	NY8561040124	Wearhead	Lynn Flowers
1868	NZ16M	Ryton	STOREY, J.

Only known from a single old record in Baker and Tate, until it was found in Weardale by Lynn Flowers. The site is one that has been visited by many botanists, so perhaps we have been overlooking this plant.





# Circaea x intermedia

# Cirsium dissectum

Meadow Thistle English Status County Status

Least Concern Rare

12-Jul-05	NZ2810	Hell's Kettles	DTNFC
		Witton le Wear	
12-Jun-05	NZ1631	SSSI	DTNFC
		Chopwell	Scurfield
30-Jul-69	NZ128572	Wood	J.G.
		Herrington Hill	Weston
05-Aug-76	NZ346525	Wood	T.J.
		Deepdale	
05 Aug		Wood CWS	
1885	NZ01I	6.34	Mr Roper

# *Cirsium heterophyllum* Melancholy Thistle

English Status County Status Near Threatened Common/no decline

This species is declining in England, but at a much slower rate in County Durham. Its main distribution is in Teesdale and Weardale, more sparse in the Derwent Valley, but coming down almost to the Tyne. There are also a handful of sites in the magnesian limestone area. Sites are too many to list.

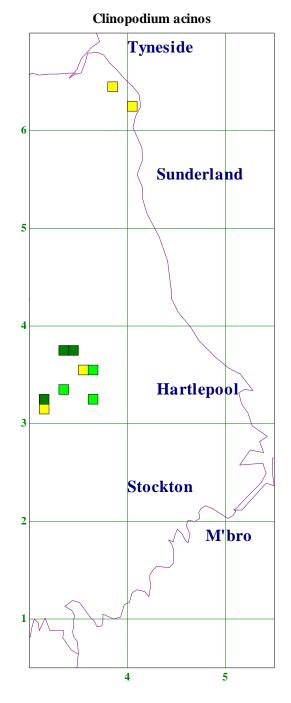
### Clinopodium acinos

Basil Thyme

National Status County Status None Scarce, declining.

Mainly in the hectad NZ33, the core area of the magnesian limestone.

			Valerie
Jul-91	NZ362327	Fishburn	Standen
		Garmondsway	Valerie
Jul-91	NZ339333	Quarry	Standen
		Quarrington Hill	Sarker,
18/09/10	NZ3337	Grasslands SSSI	Falgunee
		Quarrington Hill	Natural
2000	NZ3437	Grasslands SSSI	England
		Thrislington	
10-Jul-05	NZ3132	Plantation NNR	DTNFC
		Trimdon Grange	
		& Railway CWS	Valerie
Jul-91	NZ360353	7.17	Standen



# *Cochlearia anglica* English Scurvy-Grass

National Status None County Status Rare

These are perhaps doubtful records.

1991	NZ384667	Trow Point	Boyce, Mr R.
1986	NZ3965	The Leas	National Trust

# Commarum palustre

English Status	Near Threatened
County Status	Common/no decline

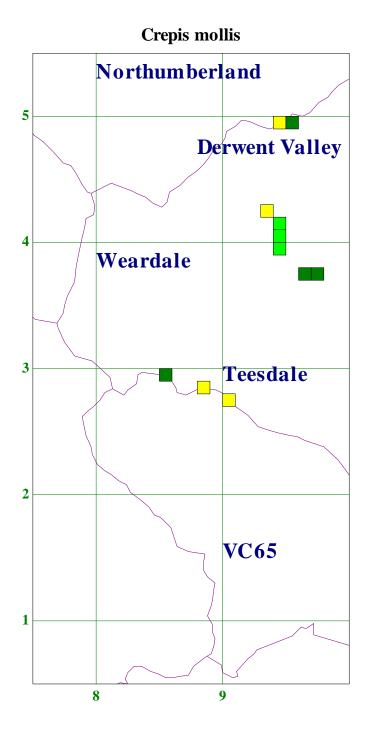
This species is declining in England, but at a much slower rate in County Durham. It is especially frequent in Upper Teesdale. Sites are too many to list.

# Crepis mollis Northern Hawksbeard

National Status	Endangered
County Status	Scarce

Rare and sparse on dry grassy banks, meadows and wood pasture in the Pennines. There are older, doubtful lowland records.

John O'Reilly has been studying this species in North-east England.



		Winch Bridge	L
14/07/08	NY904279	(VC66)	Robinson
23-Jul-91	NY944413	Smailsburn	GGG
Jul-91	NY947397	Sunderland Cleugh LWS	Valerie Standen
		3.0.5	
10-Jul-08	NY951492	Verge between	John
		Hunstanworth	O'Reilly
		and Baybridge	
11-Jul-08	NY96843764	Meadow south	J O'Reilly
		of Horsley Burn	& Julia
	NY96853764	(Weardale)	Quinonez
11-Jul-08	NY96921375		John
	NY97303745	West	O'Reilly &
	NY97323748	Newlandside	Julia
	NY97373749	Farm SSSI	Quinonez
	NY97383744		
	NY97393745		
	NY97373756		
	NY97393756		
	NY97403748		
	NY97423746		
	NY97423749		
	NY97433755		
	NY97433756		
	NY97443751		
	NY97443753		
	NY97453753		
	NY97453754		
	NY97463753		
	NY97463754		

# Cruciata laevipes

English Status County Status Near Threatened Common/no decline

This species is declining in England, but at a much slower rate in County Durham. Sites are too many to list.

# Cryptogramma crispa Parsley Fern

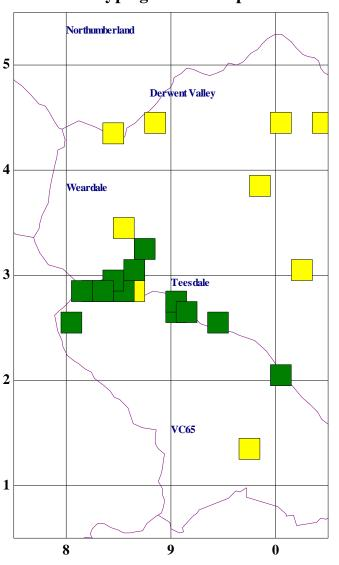
English Status	Vulnerable
County Status	Scarce

Present at few locations, though quite frequent at Falcon Clints and elsewhere in Teesdale. Parsley Fern has gradually died out in the Derwent Valley and in Weardale. Cuscuta epithymum Dodder

National StatusVulnerableCounty StatusExtinct

A casual not seen for some years.

There are no recent records.



Jul-05	NY820282	Falcon Clints	J L Durkin
		Middleton In	
26-Jun-05	NY9425	Teesdale	DTNFC
20/08/11	NY8128	Falcon Clints	BPS
20/08/11	NY8328	Falcon Clints	BPS
		Rose Tree	
25-Jun-09	NY83Q	Farm	John O'Reilly
1986	NY858341	Langdon Beck	J L Durkin
		Church	
07-Jun-06	NY8732	Bowers	<b>Craig Robson</b>
17/10/15	NY910266	Holwick	M Bradshaw

# Cryptogramma crispa

# Cypripedium calceolus Lady's Slipper

National StatusCritically EndangeredCounty StatusRare, re-introduced

Magnesian limestone coastal denes. Castle Eden Dene is the most well known and recorded site, but there were also Ladies Slipper Orchids in Hawthorn Dene, and just possibly in Horden Dene.

**Castle Eden Dene** 1777 S Robson. "In the north branch of the dene called the Black Dene, and in the main branch opposite the Garden of Eden, also on the first great white rock on the north side near the sea coast 9<sup>th</sup> July 1797", Winch, reported in 1832. The "Black Dene "is probably the dene now called Blunts Dene.

In 1848 four plants were seen by R Carr. None could be found by R Burdon in 1856. The Burdon family, local landowners, had been the custodians of the Ladies Slipper Orchids for many years, so this failure to find any plants is significant.

**Hawthorn Dene**, LSO were seen by Mrs D M Metcalfe in the wild and in local greenhouses in the 1920s. Miss M Charlton had a specimen picked for her by a local policeman on Whit Monday, 1926.

"In another dene some miles further to the north [of Castle Eden Dene] Mr John Cameron gathered it in 1874 and observed 17 plants with MR E C Robson on a further visit (on a land slip on the southern side). F A Lees 1875 and 1876. This is almost certainly Hawthorn Dene, but could possibly be Horden Dene. **Conservation**- The sites are in Castle Eden Dene National Nature Reserve and in Hawthorn Dene SSSI.



Archive.org

#### Cystopteris alpina

National Status County Status Critically Endangered Extinct

There are no recent records, despite careful searches.

# *Dactylorhiza traunsteinerioides* Narrow-leaved Marsh Orchid

National Status	Scarce
County Status	Rare

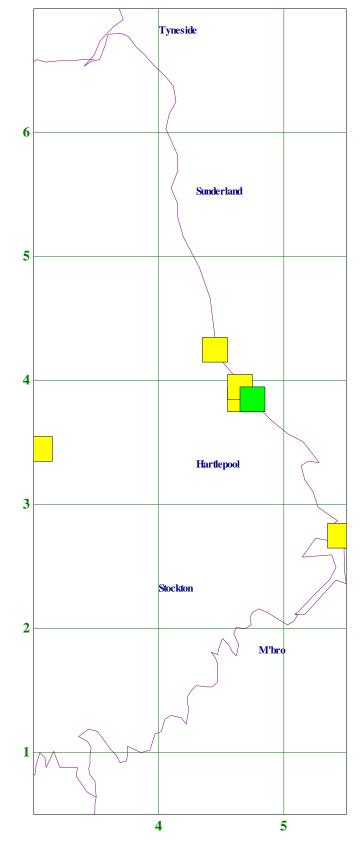
Rare in flushed grassland on magnesian limestone coastal cliffs.

**Conservation** All of the sites are within the Durham Coast SSSI. The Blackhall and Blue House Gill sites are also in a Durham Wildlife Trust reserve.

		Blue House	JWHH and
1953	NZ4639	Gill	Richardson, J A
05/07/83	NZ447427	Horden Point	Lowe, M.R.
		Blackhall	
17/06/90	NZ475385	Rocks	Mitchell, D.N.
		Seaton	
22/06/79	NZ5427	<b>Carew Dunes</b>	A J Richards

# Dactylorhiza fuchsii x traunsteinerioides

27/06/79	NZ475385	Blackhall	Gordon
		Rocks	Graham



# Dactylorhiza traunsteinerioides

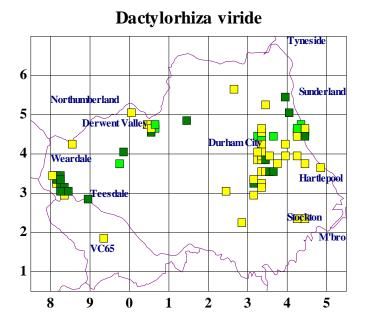
# Dactylorhiza viride

**Frog Orchid** 

National StatusVulnerableCounty StatusDeclining

limestone sites.

Still well distributed in the county, but has declined, particularly on the inland magnesian



# **Dales sites**

		B6277, W of access to East Friar House, N	K Bowie, K Cunningham
29/05/03	NY894283	verge.	F Daly.
		B6277, E of	K Bowie, K
		Rough Rigg,	Cunningham
10-Jul-03	NY820342	N verge	F Daly.
	NY82092	Field S of	John
25-Jul-09	32030	Marshes Gill	O'Reilly
	NY82253	Force Foot	John
02-Jul-09	33404	meadow	O'Reilly
02-Jul-07	NY8134	Force Hill	J O'Reilly
		Forest-in-	Schober,
09-Jul-07	NY8232	Teesdale	Marie
02-Jul-07	NY8133	Herdship	J O'Reilly
		Horsleyhope	
		Mill	
		Meadow	Valerie
Aug-91	NZ064474	LWS 1.7	Standen
		Lanchester	
		Way, North	
15-Jun-05	NZ149480	side of track	A & G Young
		Lingy Hill,	
		Marshes Gill	Laha
		& Stoney Hill	John
2009	NY83G	farms	O'Reilly

25-Jul-09	NY82296	Meadow	John
	32688	north-west	O'Reilly
	NY82302	of Marshes	
	32662	Gill	
	NY82295		
	32668		
		Marshes Gill	
		(Binks House	
		meadows) &	John
Mar. 00	NUV025	Greenhills	
May-09	NY83F	farms	O'Reilly
	NY83556	Meadow SW	John
26-Jun-09	31880	of Greenhills	O'Reilly
		Nanny Mayer's	
		Railway LWS	Valerie
		Naliway LVV3	· a.cc
Jul-90	NZ0545	1.8	Standen
Jul-90	NZ0545 NY81423	1.8 South of	Standen John
Jul-90 18-Aug-09		-	
	NY81423	South of	John
	NY81423	South of Clover Yard	John
18-Aug-09	NY81423 33344	South of Clover Yard Stanhope	John O'Reilly
	NY81423	South of Clover Yard Stanhope Dene, bank down to waterfalls	John
18-Aug-09	NY81423 33344	South of Clover Yard Stanhope Dene, bank down to waterfalls Crawleyside	John O'Reilly
18-Aug-09	NY81423 33344	South of Clover Yard Stanhope Dene, bank down to waterfalls Crawleyside quarry, near	John O'Reilly
18-Aug-09 05-Jul-06	NY81423 33344 NY986409	South of Clover Yard Stanhope Dene, bank down to waterfalls Crawleyside quarry, near first pool from	John O'Reilly A & G Young
18-Aug-09	NY81423 33344	South of Clover Yard Stanhope Dene, bank down to waterfalls Crawleyside quarry, near first pool from road	John O'Reilly A & G Young A & G Young
18-Aug-09 05-Jul-06 05-Jul-06	NY81423 33344 NY986409 NY987407	South of Clover Yard Stanhope Dene, bank down to waterfalls Crawleyside quarry, near first pool from road Waskerley	John O'Reilly A & G Young A & G Young Len Fallick &
18-Aug-09 05-Jul-06	NY81423 33344 NY986409	South of Clover Yard Stanhope Dene, bank down to waterfalls Crawleyside quarry, near first pool from road Waskerley Way	John O'Reilly A & G Young A & G Young
18-Aug-09 05-Jul-06 05-Jul-06	NY81423 33344 NY986409 NY987407	South of Clover Yard Stanhope Dene, bank down to waterfalls Crawleyside quarry, near first pool from road Waskerley Way West	John O'Reilly A & G Young A & G Young Len Fallick &
18-Aug-09 05-Jul-06 05-Jul-06	NY81423 33344 NY986409 NY987407	South of Clover Yard Stanhope Dene, bank down to waterfalls Crawleyside quarry, near first pool from road Waskerley Way West Newlandside	John O'Reilly A & G Young A & G Young Len Fallick & G Young
18-Aug-09 05-Jul-06 05-Jul-06	NY81423 33344 NY986409 NY987407	South of Clover Yard Stanhope Dene, bank down to waterfalls Crawleyside quarry, near first pool from road Waskerley Way West	John O'Reilly A & G Young A & G Young Len Fallick &

# Magnesian Limestone sites for Frog Orchid

	r		
28-Jun-00	NZ341384	Cassop Vale	A & G Young
20-Jun-96	NZ4347	Chourdon Bay	GGG
02-Jun-04	NZ443453	Easington	A & G Young
	NZ442453		
Jul-98	NZ363443	Haswell	Coles, A.
		Hawthorn	
1995	NZ438468	Dene	White, A.
		Hawthorn	
	NZ4371	Quarry edge,	
29-Jun-08	4612	quarry spoil	A & G Young
		Hawthorn	
07-Jun-06	NZ437464	Quarry	Andy Mclay
29-Jun-08	NZ4387	Hawthorn	A & G Young
	4639	quarry, near	
	NZ4384 4650	entrance	
	4050	Hawthorn	
08-Jun-08	NZ4445	Hive	CNFC
08-Juli-08	NZ4445	Thrislington	DWT Hedges
13-Jun-98	NZ315326	NNR	Survey
20-Jun-92	NZ3244	Pittington	Boyce, R.
20-3411-32	1123244	Pittington	boyce, n.
1992	NZ3344	Hill	Boyce, R.
08-Jul-09	NZ3535	Raisby Quarry	Richards, A.J.
14/06/06	NZ310326	Thrislington	G Young
	NZ3124		
10-Jun-07	3254	Thrislington	A & G Young
		Trimdon	<b>y</b>
		Limestone	
24-Jun-01	NZ361352	Quarry SSSI	CNFC
10-Jul-99	NZ392546	<b>Tunstall Hills</b>	Coles, A.
28-Jun-10	NZ391546	<b>Tunstall Hills</b>	A & M White
17-Jul-05	NZ4344	White Lea	DTNFC

#### Daphne mezereum Mezereon

National Status	Vulnerable
County Status	Probably hortal

Gordon Graham described this plant's former presence at Tunstall Hills as possibly native. It would have been the northernmost native site for this shrub.

Hortal, Stanhope riverbank, 2006.

# *Dianthus deltoides* Maiden Pink

National StatusNear ThreatenedCounty StatusRare or extinct.

Gordon Graham said in his Flora "very rare on sunny banks. Formerly found in several localities, but only one extant site is known". The one site was at Edmundbyers, but the plant has now gone from there.

The old records are listed here, in the hope that it may be re-found.

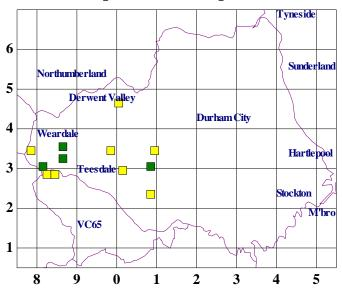
1952	NZ0649	R Derwent	Bowman JTB
1952	NZ0750	Allensford	Bowman JTB
1944	NZ2755	Birtley	JW HH.
07/08/1951	NZ3131	Mainsforth	Richardson, Dr J

# Diphasiastrum alpinum Alpine Clubmoss

National StatusNoneCounty StatusScarce, declining.

A scarce species in County Durham, mainly associated with almost bare ground in old quarry spoil areas.

		Hamsterley	
23-Jul-06	NZ03V	Forest	DTNFC
		Harthope	
2002	NY83R	Head	Hedley, S.
	NY86286	Harthope	
June 2011	35278	Head Quarry	Mel Lloyd
		Slapestone	M.E.
2011	NY8130	Sike	Bradshaw



# Diphasiastrum alpinum

# Dryas octopetala

#### Mountain Avens

National Status	Least Concern/Scarce
English Status	Vulnerable
County Status	Rare

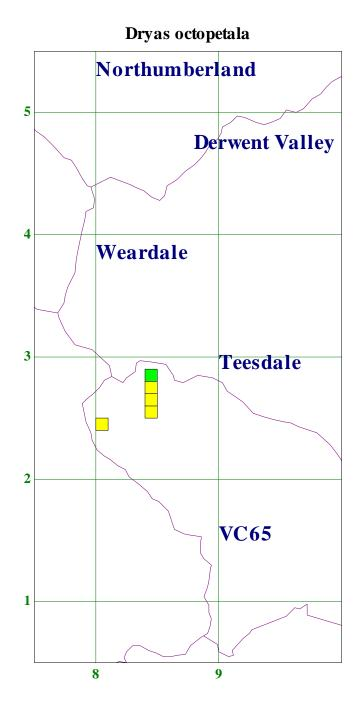
Only recorded from Cronkley Fell, vc65, where the site is now within one of the "exclosures". There are older records from Mickel Fell, where it may still be present. Pollen cores show it was once on Widdybank Fell, but such a distinctive plant is certainly absent there now.

**Conservation**- The sites are in the Upper Teesdale Nature Reserve.

			Cleveland
		Cronkley	Naturalists
18-Jun-06	NY848283	Fell	Field Club



Archive.org



# Drosera rotundifolia

English Status County Status Near Threatened Common/no decline

This species is declining in England, but at a much slower rate in County Durham. Found almost entirely in the Pennines, but with two lowland bog sites in Hartlepool. Sites are too many to list.

## *Dryopteris submontana* Rigid Buckler Fern

National Status Scarce County Status Rare

Not recorded at the time of Gordon Graham's Flora, but now known to be present at three sites, two in the Dales and one on the magnesian limestone. These are this fern's northernmost sites in Britain. They are marked as hortal in the "New Flora", but appear to natural colonists.

#### Dryopteris submontana Tyneside 6 Sunderland Northumberland 5 Derwent Valley Durham City 4 Wea<mark>r</mark>dale Hartlepool 3 **Teesdale** Stockton N M'bro 2 VC65 1 8 9 0 1 2 3 4 5



# **Eleogiton fluitans Floating Club-rush**

National Status	None
County Status	Not recently recorded.

16 Jul 1970	NY854286	Tarn Dub	Hall, E.M. MacAlister
30 Jul 1981	NY853287	Tarn Dub	Newbold, C.

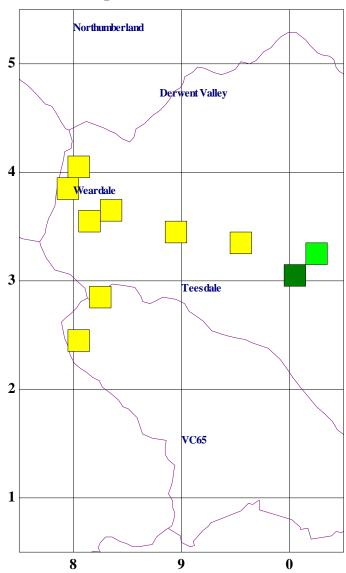
		Ireshopeburn, old silver/	
14/07/04	NY857375	lead mine.	J L Durkin
04/11/07	NY955464	Ramshaw	J L Durkin
2006	NZ341352	Raisby quarry	J L Durkin

# *Epilobium alsinifolium* Chickweed Willowherb

National Status	None
County Status	Scarce, declining.

		East Todd	
01-Jun-78	NY956337	Sike	M Burnip
10-Aug-15		Burnhope	Richard
	NY7938	Moor	Friend
		Dead	
19-Aug-80	NY793383	Stones	GGG
		Ireshope	
24-Aug-72	NY833363	Moor	GGG
		Pikestone	McCutcheon,
14-Oct-98	NZ021322	Fell	D.E.
		Sharnberry	
01-Aug-07	NZ03A	Gill	J L Durkin
		Swinhope	
		Head	
19-Jun-77	NY891342	House	M Burnip

# Epilobium alsinifolium

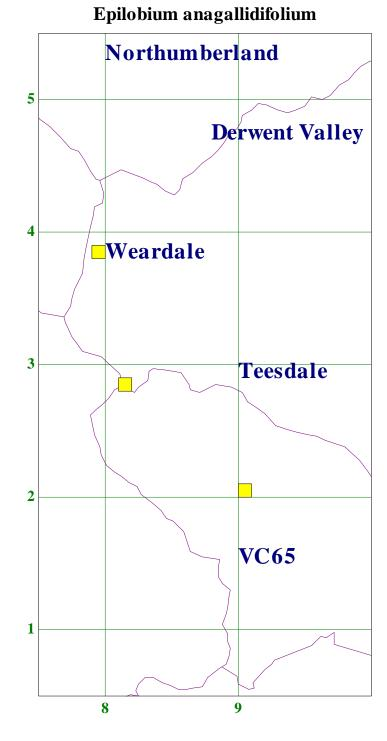


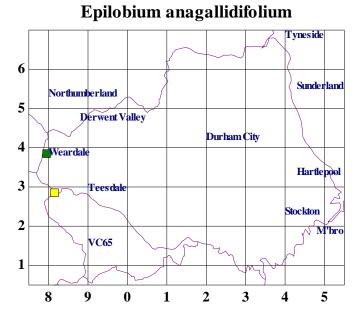
# *Epilobium anagallidifolium* Alpine Willow Herb

National Status	Least Concern
English Status	Vulnerable
County Status	Rare

County Durham has a large proportion of the English distribution of this willow herb. It is poorly recorded, because of the remoteness of its sites.

10/08/15	NY7913	Burnhope Seat	<b>Richard Friend</b>
	038667		
1939	NY8128	<b>Cauldron Snout</b>	JWHH &
			Temperley, G W





# *Epipactis atrorubens* Dark Red Helleborine

National Status	Scarce
County Status	Scarce

On the magnesian limestone, mostly in disused quarries. The disused quarries at Bishop Middleham and Raisby, both Durham Wildlife Trust reserves, are probably the best British sites for this orchid.

Re-found at or maybe re-colonised Hastings Hill, the most northerly site, in 2011.

There is one upland site, at Cronkley Fell in VC65 which includes paler and white flowered plants.

Hybrids with Broad-leaved Helleborine have been identified at Bishop Middleham Quarry by John Richards in 2010.

County Durham has a significant proportion of the national distribution of this species, most of the plants and all of the best sites.



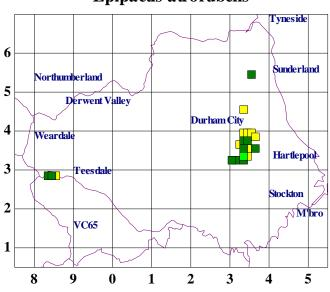
Photographed in County Durham by UKWildflowers.com

#### **Magnesian Limestone sites**

14/06/06	NZ318327	Thrislington NNR	A & G
	NZ318328		Young
1999	NZ319326	Thrislington NNR	Boyce, R.
11/08/09	NZ319329	Thrislington NNR	J Durkin
2014	NZ319329	Thrislington	Janet
	NZ310326	working quarry	Simkin
	NZ319327		
	NZ319329		
		Rough Furze	John Liam
11/08/09	NZ318324	Quarry LWS 7.27	Durkin
2000	NZ3337	Quarrington Hill	Natural
		Grasslands SSSI	England
01/07/10	NZ341375	Quarrington Hill	D Mitchell
		Grasslands SSSI	
11/08/09	NZ330325	Bishop Middle-	John Liam
		ham Quarry	Durkin
09/07/11	NZ330328	Bishop Middle-	John Liam
	NZ330326	ham Quarry	Durkin
	NZ330327		
	NZ331325		
	NZ331326		
	NZ331327		
13-Jun-			DWT Hedges
98	NZ332337	Fox and Hounds	Survey
		Raisby	
		Grassland, small	Ruth
07/08/12	NZ333352	quarry	Jackson
	NZ335355		CM Port and
10/07/07	NZ337355	Raisby Grassland	R Jackson
			Кау
24/06/11	NZ353544	Hastings Hill	McDowell
	NZ36426	Trimdon Railway	Richards,
08-Jul-09	35373	Walk	A.J.
		Trimdon Grange	
Jul-99	NZ367354	Pit Heap LWS 7.36	Stobbs, J.
20/11/08	NZ300329	The Carrs Quarry	Alison Hiles



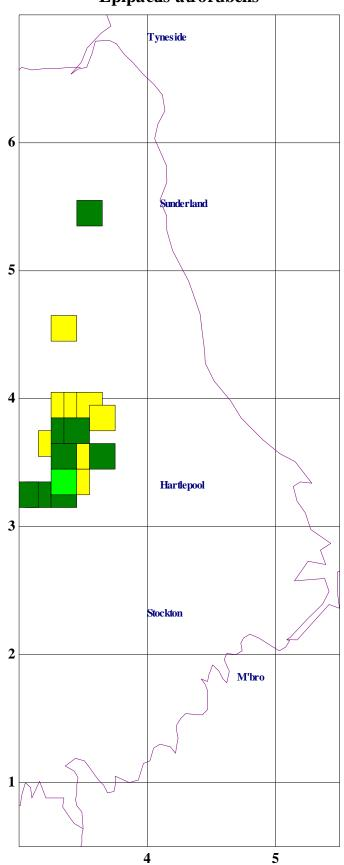
Dark Red Helleborine at Bishop Middleham Quarry



Epipactis atrorubens

# Upper Teesdale Sites are all in VC65

2007	NY8428	<b>Cronkley Fell</b>	Bradshaw Dr ME
31/07/76	NY851283	<b>Cronkley Fell</b>	Lang, D.C.
		Cronkley	
		Fell,	
04/97/14	NY839282	White Well	BSBI trip



**Epipactis atrorubens** 

# *Epipactis dunensis* Dune Helleborine

National Status	Rare
English Status	data deficient
County Status	Rare

Recorded from a single site, where it has been known for many years.

**Conservation-** The plants are in a Local Wildlife Site.

Jul-94 NZ4936 Hart Warren Chris J. Lowe (Dr.)

### *Epipactis palustris* Marsh Helleborine

National Status English Status County Status Least Concern Near Threatened Scarce

07/08/73	NZ4639	Blackhall Rocks	Burnip, M.
21/07/70	NZ4936	Crimdon Dene	GGG
21/07/70	NZ4936	Hart Warren	GGG
11 Aug	NZ318324	Rough Furze	J L Durkin
2009		Quarry CWS 7.27	
Jul 1981	NZ316327	Thrislington	Bruce, C.
		Plantation	
1989	NZ3132	Thrislington	Lowes, M.
		Plantation NNR	

#### Epipactis palustris

### *Epipactis leptochila* Narrow Lipped Helleborine

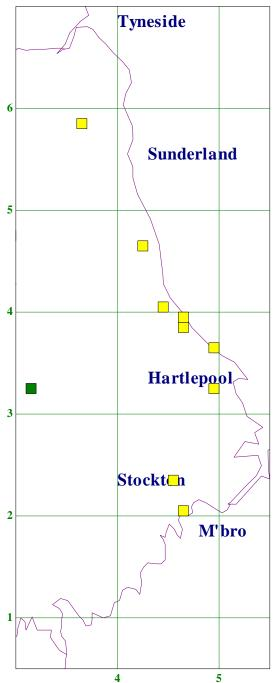
National Status	Scarce
English Status	data deficient
County Status	Rare

The Wylam site is on wooded river banks influenced by lead mining spoil deposits, across the Tyne from a VC67 site. It is the downstream continuation of a much more extensive Northumberland distribution. Numbers have declined as the site has become more densely wooded. Searched for, but not seen recently. Between Wylam and Clara Vale.

The Billingham site is on a disused railway track, two plants.

**Conservation**- The Wylam plants are in a Local Wildlife Site.

22-May-01	NZ125647	Tyne riverbanks, Wylam	John Liam Durkin
16/07/2003	Billingham Railtrack	NZ448234	Dave Laing. Confirmed by Ian Lawrence



#### *Erica cinerea* Bell Heather

English Status	Near Threatened
County Status	Common/no decline

This species is declining in England, but at a much slower rate in County Durham. Sites, mainly in the west of the county, are too many to list.

# *Erica tetralix* Cross-leaved Heath

English Status	Near Threatened
County Status	Common/no decline

This species is declining in England, but at a much slower rate in County Durham Sites, mainly in the west of the county, are too many to list.

# *Eriophyllum angustifolium* Common Cottongrass

English Status	Vulnerable
County Status	Frequent

Frequent on the Pennine Moors, occasional in the east of the county. There are too many sites (130) to list here. Western sites with no recent records are probably under-recorded, but there is a distinct decline in the east.

# Equisetum pratense Shady Horsetail

National Status	Least Concern/Scarce
English Status	Near Threatened
County Status	Scarce

Stream banks in upper Teesdale and along the Rookhope Burn.

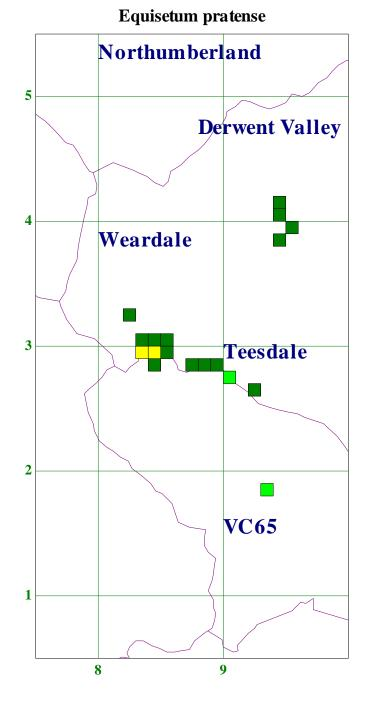
Branched forms are present at most of the sites. The Rookhope branched plants were initially identified as the hybrid with *E. sylvaticum*, but subsequently determined by Marcus Lubiensky as a branched form of E. *pratense*. This form also occurs at Langdon Beck.

County Durham has a significant proportion of the national distribution of this species, and all or almost all of the English population.

**Conservation-** Most of the Teesdale sites are in the Upper Teesdale National Nature Reserve. The Rookhope sites are partly, but not entirely, in a LWS.

<b>Teesdale site</b>	S
----------------------	---

reesuale	reescale sites			
		Tees bank at	John	
28/05/09	NY823326	Marshes Gill	O'Reilly	
2009	NY823327	Forest-in-	Natural	
	NY824326	Teesdale	England	
	NY826323			
	NY855300			
31-May-		Widdybank	John	
07	NY837300	Farm	O'Reilly	
19-Jun-		Saur Hill	John	
09	NY85453019	Bridge	O'Reilly	
		S of Saur Hill		
07-Aug-		Bridge on N	John	
09	NY855299	side of beck	O'Reilly	
19/06/09	NY85502996	Wheysike	John	
	NY85542997	House	O'Reilly	
	NY85592985			
		Harwood	Ann &	
		Beck,	Gordon	
28-Jul-07	NY85622987	bankside	Young	
11/05/12	NY875281	Sun Wood	iSpot	
			Wood, D&	
30/06/06	NY8828	High Force	Woods, M	
21-Jun-		Winch	Jones,	
99	NY9027	Bridge, VC65	Vincent	
		N of Park	John	
05/06/07	NY924263	End Wood	O'Reilly	
27/07/91	NY933188	High Hat	Sykes, M.	



#### **Rookhopedale Sites**

27/05/11	NY947405	Rookhope	A McLay
	NY946411	Burn	
1998	NY943417	Rookhope	John Durkin
	NY946407	Burn	
		Rookhope	A and G
27/04/05	NY944416	Burn	Young
		Rookhope	A and G
20/06/05	NY953390	Burn	Young

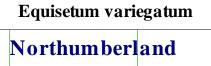
# *Equisetum variegatum* Variegated Horsetail

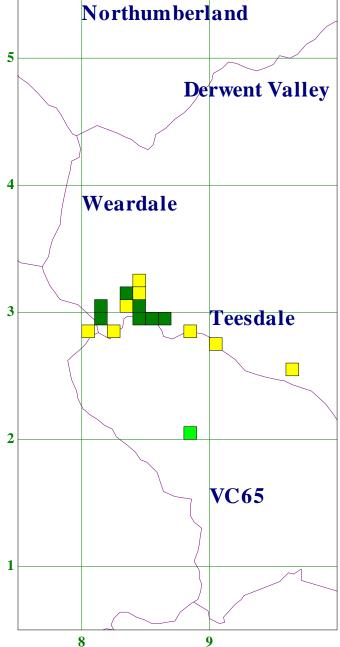
National Status	Scarce
County Status	Scarce

Rare on wet rock ledges and damp eroded soil at Widdybank and formerly down the Tees to Middleton in Teesdale.

**Conservation**- Most of the sites are in the Upper Teesdale Nature Reserve.

			Wood, D&
30/06/06	NY844298	Cetry Bank	Woods, M
12/07/06	NY8529	Harwood Beck	G Young
	NY8166		A & G
21/05/08	2943	Red Sike	Young
		River Tees, 50m	Ann &
		up-river from	Gordon
12-Jul-06	NY862294	<b>Cronkley Bridge</b>	Young
	NY8603	River Tees,	A & G
28-Jul-07	2960	riverside bank	Young
	NY8163	Roadside at Red	
2011	2950	Sike	J L Durkin
	NY84338		
08/07/09	30938	Sand Sike	J O'Reilly
	NY8152		
2011	3044	Slapestone Sike	J L Durkin
10/09/13	NY8151	Slapestone Sike	J L Durkin
	3043		and SNH.
	NY8150		
	3043		
	NY8150		
	3042		
03/07/09	NY8331	Widdybank Fell	Schober. M
		Widdybank	Natural
2009	NY844309	Pasture	England







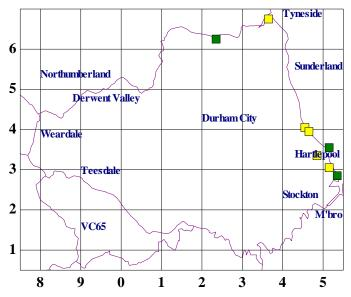
# *Eryngium maritimum* Sea Holly

National Status	Least Concern
English Status	Near Threatened
County Status	Rare

Not seen as a native plant since 1948, but found within its former range in 2011 by David Shimwell.

The Gateshead site was planted in 1990.

17/08/2001	NZ2362	Gateshead Garden Festival site	J L Durkin
1948	NZ4639	Blackhall Rocks	Lowe, R.H.
16/09/2011	NZ511351	Hartlepool North Sands	Shimwell, Dr D.W.
20/09/2011	NZ535285	Seaton Dunes	Shimwell, Dr D.W.



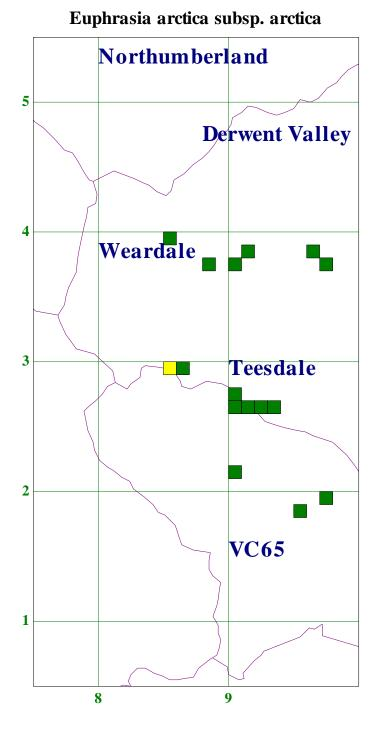
# Eryngium maritimum

#### *Euphrasia arctica arctica* Arctic Evebright

National Status	Data deficient
County Status	Scarce

Most of the modern records are from surveys of upland meadows by John O'Reilly.

10 Jul	NY850398	• •	Fiona Corby
2008		north of Black	
		Cleugh, Wearhead	
27 Jun	NY856391	• •	J O'Reilly & J
2008		at Irestone	Quinonez
28 Jun	NY861295	Haugh Hill	John & Clare
2008			O'Reilly
27 Jun	NY887378	upland haymeadow	J O'Reilly &
2008		at Rigg Side, St	Julia
		John's Chapel	Quinonez
10 Jun	NY902379	bank in meadow	John
2008		west of Westgate	O'Reilly
09 Jul	NY907218	upland haymeadow	Fiona Corby
2008		east of Wemmergill	
		Hall farm	
04 Jun	NY909268	bank in meadow at	John
2008		Low Way Farm,	O'Reilly
		Holwick	-
05 Jun	NY909273	meadow by River	John
2008		Tees	O'Reilly
03 Jun	NY910389	upland haymeadow	John
2008		at Scutter Hill	O'Reilly
19 Jun	NY917263	upland haymeadow	John
2008		E of Millbeck Wood	O'Reilly
05 Jun	NY927263	upland haymeadow	John
2007		by River Tees	O'Reilly
19 Jun	NY931262		John
2008		at Stonygill Foot	O'Reilly
13 Jun	NY951185		O'Reilly, J
2008		improved hay	and
		meadow, W of	Quinonez, J
		Pitcher House	
11 Jun	NY959187		John
2008		at Scoon Ban	O'Reilly
06 Jun	NY963382		John
2008		Horsley Hall	O'Reilly
		Stanhope	····,
11 Jun	NY970194		John
2008		meadow at West	O'Reilly
		Briscoe	
11/07/08	NY973375		J O'Reilly J
	NY974375		Quinonez
	11374373	l	Quinone2



# Euphrasia nemorosa

English Status County Status Near Threatened Common/no decline

This species is declining in England, but at a much slower rate in County Durham. Sites are too many to list.

# *Euphrasia officinalis monticola* An Eyebright

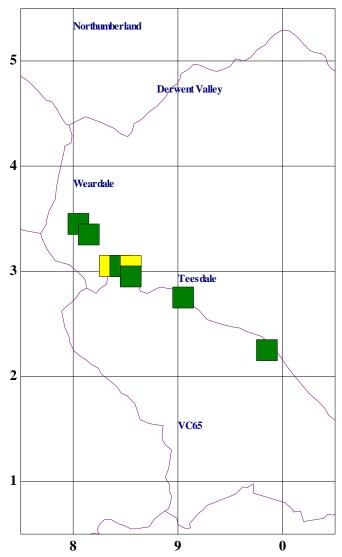
National Status	Vulnerable
County Status	Rare

Grassy tracksides.

**Conservation**- All of the sites are in the Upper Teesdale Nature Reserve and SSSI or in adjacent SSSIs.

02-Jul-07	NY813338	Herdship	J O'Reilly
2009	NY823326	Forest-in-	Natural
	NY824325	Teesdale	England
		Widdybank	
13-Jul-08	NY8329	Farm	Simpson, G
21/06/00	NY8034	Frog Hall	Schober, M
02-Jul-07	NY810339	Frog Hall	J O'Reilly
	NY81441	South of	John
18/08/09	33348	Clover Yard	O'Reilly
27/06/02	NY8529	Whey Sike	Schober, M
01/09/07	NY8428	Cronkley Fell	J L Durkin
		Meadow S of	John
03-Jul-07	NY904276	Winch bridge	O'Reilly

# Euphrasia officinalis subsp. monticola



# *Euphrasia ostenfeldii* An Eyebright

National Status	Scarce, Data deficient	
English status	Data deficient	
County Status	Rare	
One old record, from Teesdale.		

Jul 1927 NY8128 Falcon Clints J. Fraco
----------------------------------------

# *Euphrasia tetraquetra* Western Eyebright

National Status	Least Concern
English Status	Near Threatened
County Status	Rare

1981	NZ44K	Castle Eden	Richards, A.J &
		Dene Mouth	Haigh, M.
03/09/81	NZ473388	Blackhall Rocks	Appleyard, Miss P.R.
03/09/81	NZ4639	Blackhall Rocks	Appleyard, Miss P.R.

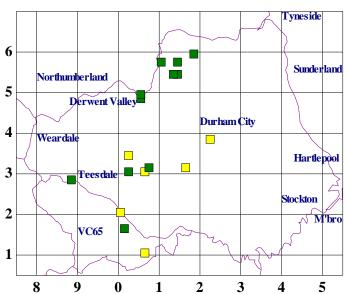
# Festuca altissima

Wood Fescue

National Status	None
County Status	Scarce

Typically in small numbers on wet, limestone or shale vertical faces.

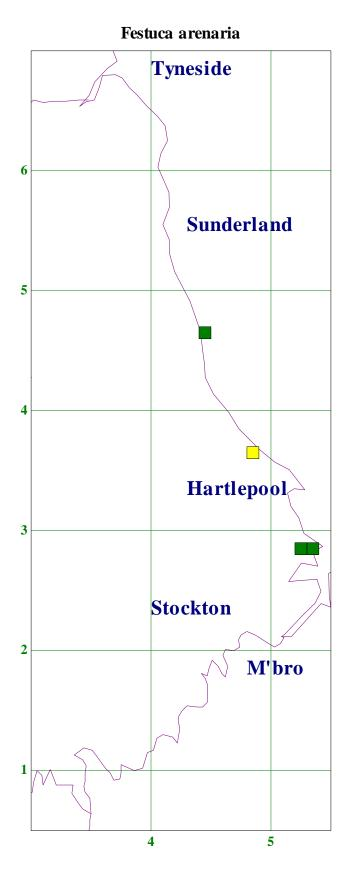
		Brignall	
	NZ05689	Banks SSSI	
16/05/14	11252	(VC65)	J L Durkin
	NZ0784	(1000)	J&C
08-Jul-06	3101	Ayhope Beck	O'Reilly
	0101	Chopwell	J L Durkin
Feb-08	NZ140574	Crags	
		Chopwell	J L Durkin
Feb-08	NZ141574	Crags	
		Gibside,	J L Durkin
10-Feb-08	NZ181594	Snipes Dene	
		Gibside,	J L Durkin
		Viaduct	
10-Feb-08	NZ181596	Wood	
		Hamsterley	
		Forest CWS	
		6.25	
		Sharnberry	
16/04/11	NZ022308	Beck	A McLay
		Hamsterley	
Jun-90	NZ075312	Forest	GGG.
Feb-92	NZ024307	Hamsterley	V Standen
		Forest CWS	
	NZ077311	6.25	
			Wood, D &
30/06/06	NY8828	High Force	Woods, M
		Milkwellburn	
Nov-09	NZ1057	Wood	J L Durkin
	NZ0541	Muggleswick	Richards,
10/09/09	4886	Woods	A.J.
		Muggleswick	
06/04/11	NZ054488	Woods	J L Durkin
	NZ051491		
	to	Muggleswick	
06/04/11	NZ052491	Woods	J L Durkin
		Pontburn	
		Woods, W	
16/04/06	NZ1454	Trust	J L Durkin
		Pontburn	
01/08/13	NZ13785423	Woods	J L Durkin
		Deepdale,	
		Raven Scar	
26/05/13	NZ011161	(VC65)	J L Durkin
		Deepdale	
26/05/13	NZ01181622	(VC65)	J L Durkin



# Festuca altissima

# Festuca arenaria Rush-leaved Fescue

National Status Scarce County Status Rare.

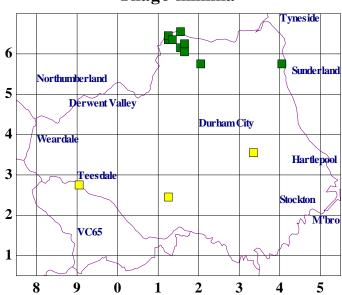


		Hawthorn	
07/06/06	NZ4446	Hive	G Young
08-Jul-01	NZ5328	North Gare	Lawrence I.C.
10/08/2013	NZ5354	Seaton Dunes	Martin Allen
	2870		

English Status	Near Threatened
County Status	Scarce

This species has a limited distribution, mainly in the Gateshead sand quarries.

14-Jul-09	NZ409571	Hendon	J L Durkin
		Sidings	
12-Sep-07	NZ040454	Waskerley	A & G
		Way	Young
01-Jun-12	NZ205572	Marley Hill	Janet
		former colliery	Simkin
11-Apr-04	NZ1662	Blaydon	McLay, A
		Quarry	
04-Aug- 04	NZ1565	Ryton Willows	McLay, A
02-Oct-06	NZ2057	Tanfield	McLay, A
		Railway	
		Sidings	
31-Jul-06	NZ1660	Lilycrook Hill	McLay, A
03-Sep-10	NZ1363	Crawcrook	Andy Mclay
	NZ1263	Quarry South	
08-Jun-11	NZ1264	Crawcrook	Andy Mclay
		Quarry north	
05-Aug-	NZ1561	Barlow Burn	Andy Mclay
07			
26-Aug-	NZ1662	Blaydon	Andy Mclay
10		Quarry:	
		Perimeter	
		Path	
06-Aug-	NZ163625	Blaydon	Karen
07		Quarry	McArthur
08-May-	NZ207575	Tanfield	K McArthur
07		Railway	& A McLay
		Sidings	



Filago minima

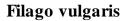
#### Filago vulgaris C

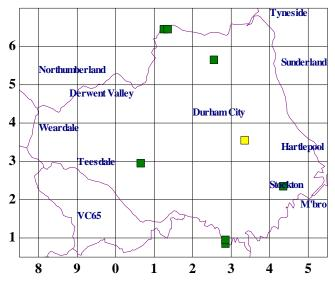
**Common Cudweed** 

National Status County Status Near Threatened Rare

Very rare in dry sandy places.

1960	NZ0629	Hamsterley Forest	Wanless, T.W.
01-Jul-07	NZ2556	Tyne Yard	Andy Mclay
11-Jul-72	NZ439231	Norton	GGG
24/03/1999	NZ439231	Calf Fallow	Wildflower
			Ark & Ian
			Lawrence



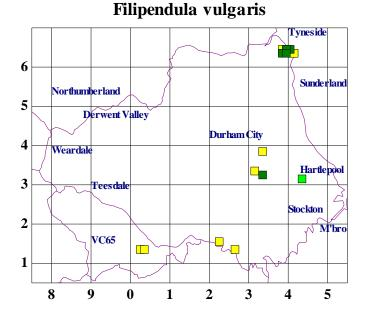


#### Filipendula vulgaris

Dropwort

National StatusNoneCounty StatusScarce, declining.

The main sites for this southern species are, perversly, at the northern edge of the magnesian limestone.



**Bishop** Middleham 11/08/09 NZ332327 **Quarry SSSI** J L Durkin Cleadon Julia NZ387635 Waterworks Quinonez 29/07/10 Crookfoot NZ433312 Reservoir Lowe, C.J. 14/09/93 Marsden NZ4064 Grotto, S of. Boyce, R. 1999 Marsden Old Matt Hawking 2011 NZ395643 Quarry Matt NZ404644 **Rocket Green** Hawking 2011 South Shields HS/FC for E3 NZ3960 18-Aug-05 6377 Golf Course Ecology

Frankenia laevis Sea Heath

National StatusNear ThreatenedCounty StatusRare

A single, probably doubtful record from possibly suitable habitat. Needs checking.

Apr 1989 NZ520261	Tioxide	Newell
-------------------	---------	--------

#### *Fumaria purpurea* Purple Ramping –Fumitory

National Status Scarce County Status Extinct

No recent records.

#### Galeopsis angustifolia Red Hemp-nettle

National Status County Status Critically Endangered Extinct

No recent records.

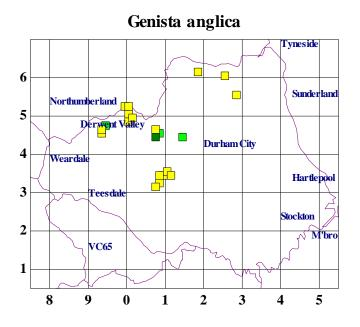
#### Genista anglica Petty Whin

National StatusNear ThreatenedCounty StatusScarce

On the road verges of the lower heather moors, between Bedburn and Wolsingham and at Muggleswick and Stanhope Commons.

Formerly more widespread, the map shows a very strong decline. The only recent record is in a Small Pearl Bordered Fritillary conservation site.

19/05/14	NZ072444	Burnhill	Dave Liddle
		Baxton Law	McCutcheon
21/05/99	NY941471	verge	D.E.
		Stuartfield	
		Moor LWS	Valerie
Feb-94	NZ0845	1.24	Standen
Jul-91	NZ144447	Ragpath	V Standen
		Heath LWS	
		1.25	
1989	NZ145448		Dunn, T.C.

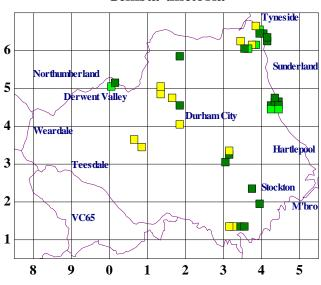


#### Genista tinctoria Dyer's Greenweed

English Status	
County Status	

Vulnerable Scarce

Mainly on the magnesian limestone, and especially at the coast. There are also a few sites in the Derwent Valley.



Genista tinctoria



02-Aug-00	NZ013517	Powhill Country	A & G Young
		Park	
Jul-96	NZ014515	Pow Hill Meadow	
		cws	& PS, Stokke
20/05/07	NZ016513	Dow Hill Moodow	Stobbs, J
30/05/07	INZU10513	Pow Hill Meadow CWS	
11-Jul-13	NZ18072 58758	Gibside	Phil Younge
27-Jun-08	NZ1845	Malton Nature Reserve	CNFC
10/06/07	NZ3165 3272	Thristlington, compartment 4	A & G Young
2000	NZ349134	The Whinnies	David Green
10-Jul-07	NZ349138	The Whinnies	DTNFC
19-Jul-05	NZ3513	Oak Tree	DTNFC
Aug-05	NZ3553	Turner's Hill LWS	
	6064		
1997	NZ362602	Quarry Hill, West Boldon	DWS
1987	NZ3761	<b>Boldon Pastures</b>	Natural
		SSSI	England
01/08/02	NZ377236	Stillington LNR	Pat Wood
1995	NZ381615	Boldon Flats	J L Durkin
2004	NZ3919	Briarcroft	Natural
		Pasture SSSI	England
02-Aug-05	NZ3964	Marsden (Old Hall) Quarry, LNR	J L Durkin
1995	NZ397657	Marsden Cliff	J L Durkin
30-Jul-11	NZ401648	Marsden Cliff	Jim Bowyer
12-Aug-05	NZ411637	Byer's Hole	J L Durkin
15-Jun-11	NZ413628	Jackie's Beach,	Matt
		Whitburn	Hawking
04-Aug-10	NZ436474	Nose's Point	A & G Young
•	NZ436476	-	
	NZ436477	-	
	NZ437471	-	
19-Jul-14	NZ4245	Hawthorn Dene	Judith Dyke
15-Jun-11	NZ439461	meadow Hawthorn Dene	J L Durkin
29-Jun-08	NZ439463	meadow Hawthorn Quarry	A & G Young
29-Jun-08	NZ4415	Hawthorn Hive	A & G Young
23-JUII-00	NZ4415 4612		
	NZ4417	1	
	4625		
02/05/10	NZ4445	Hawthorn Hive	J L Durkin
30-Apr-11	NZ440460	Hawthorn Hive	J L Durkin
04-Jun-11	NZ4446	Chourdon Bay	J L Durkin
07-Jul-12	NZ438469	Chourdon Gill	J L Durkin
07-Jui-12	112430403		

#### Gentiana verna Spring Gentian

National Status	Least Concern/Rare
English Status	Vulnerable
County Status	Scarce

In short grazed turf on limestone, upper Teesdale.

County Durham, famously, has a significant proportion of the national distribution of this species.

**Conservation-** Most of the sites are in the Upper Teesdale Nature Reserve or in adjacent SSSIs.

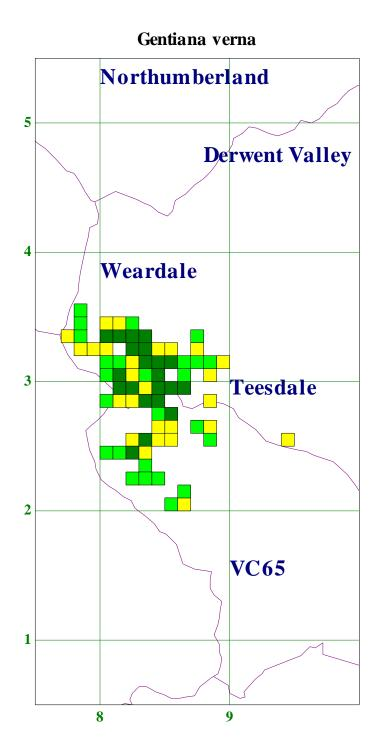
05/06/93   NY781353   Crook Burn   GGG     NY781354   NY781354       26/06/93   NY781336   Herdship Fell   GGG     NY781334   Herdship Fell   GGG     NY781333   Herdship Fell   GGG     NY781333   Herdship Fell   GGG     NY780333   Herdship Fell   GGG     05/06/93   NY782341   Herdship Fell   GGG     NY782343   Herdship Fell   GGG     NY782343   Herdship Fell   GGG     NY783344   NY783344   Natural     2009   NY811337   Herdship   England     28/05/93   NY805314   Pikestone Hurth   GGG     2009   NY808339   Hill End   England     26/06/93   NY810310   Cow Green   GGG     1995   NY813303   Cow Green   Stephen	
NY782344   Herdship Fell   GGG     26/06/93   NY781336   Herdship Fell   GGG     NY781334   NY781343   A   A     NY781343   NY781343   A   A     NY781343   Herdship Fell   GGG   GGG     NY780333   Herdship Fell   GGG   GGG     05/06/93   NY782341   Herdship Fell   GGG     NY782341   Herdship Fell   GGG   A     NY782341   Herdship Fell   GGG   A     2009   NY811337   Herdship   England     28/05/93   NY805314   Pikestone Hurth   GGG     2009   NY808339   Hill End   England     2009   NY808339   Hill End   England     26/06/93   NY810310   Cow Green   GGG     1995   NY813303   Cow Green   Stephen	
26/06/93NY781336Herdship FellGGGNY781334NY781343ANY780333NY780333A05/06/93NY782341Herdship FellGGGNY782343NY782343AANY782341NY782341AANY782341Herdship FellGGGNY782343AAANY782343AAA2009NY811337HerdshipEngland28/05/93NY805314Pikestone HurthGGG2009NY808339Hill EndEngland2009NY810310Cow GreenGGG1995NY813303Cow GreenStephen	
NY781334 NY781343NY781334 NY781343NY781343NY78033305/06/93NY782341NY782343Herdship FellNY782343NY782341NY782341NY783344NY783344Natural2009NY811337HerdshipEngland28/05/93NY805314Pikestone HurthGGG2009NY808339Hill EndEngland2009NY808339J1995NY813303Cow GreenGGG	
NY781343   ANY781343     NY780333   Herdship Fell   GGG     05/06/93   NY782341   Herdship Fell   GGG     NY782343   Herdship Fell   GGG     NY782341   Herdship Fell   Fell     NY782343   NY782341   NY782341     NY782341   Herdship Fell   Fell     NY783344   NY83344   Natural     2009   NY811337   Herdship   England     28/05/93   NY805314   Pikestone Hurth   GGG     2009   NY808339   Hill End   England     2009   NY808339   GGG GGG   Natural     2009   NY810310   Cow Green   GGG     1995   NY813303   Cow Green   Stephen	
NY780333Anterdestrip05/06/93NY782341Herdship FellGGGNY782343Herdship FellGGGNY782341NY782341HerdshipNY783344NY783344Herdship2009NY811337HerdshipEngland28/05/93NY805314Pikestone HurthGGG2009NY808339Hill EndEngland2009NY808339Gow GreenGGG1995NY813303Cow GreenStephen	
05/06/93NY782341 NY782343Herdship Fell ANY782343GGGNY782343Antral NY783344Antral England2009NY811337HerdshipEngland28/05/93NY805314Pikestone HurthGGG2009NY808339Hill EndEngland2009NY808339Hill EndEngland2009NY808339Hill EndEngland2009NY808339Hill EndEngland2009NY810310Cow GreenGGG1995NY813303Cow GreenStephen	
NY782343NY782341NY782341NY783344NY783344NY783344NY811337HerdshipEngland28/05/93NY805314Pikestone HurthGGGNY808339Hill EndEngland26/06/93NY813303Cow GreenStephen	
NY782341   NY782341     NY783344   NY783344     NY783344   Natural     2009   NY811337   Herdship   England     28/05/93   NY805314   Pikestone Hurth   GGG     2009   NY808339   Hill End   England     2009   NY808339   GGG   Natural     26/06/93   NY810310   Cow Green   GGG     1995   NY813303   Cow Green   Stephen	
NY783344Natural2009NY811337HerdshipEngland28/05/93NY805314Pikestone HurthGGG28/05/93NY805314Fikestone HurthGGG2009NY808339Hill EndEngland2009NY808339Cow GreenGGG1995NY813303Cow GreenStephen	
NetworkNetwork2009NY811337HerdshipEngland28/05/93NY805314Pikestone HurthGGG28/05/93NY805319Hill EndNatural2009NY808339Hill EndEngland26/06/93NY810310Cow GreenGGG1995NY813303Cow GreenStephen	
2009NY811337HerdshipEngland28/05/93NY805314Pikestone HurthGGG2009NY808339Hill EndEngland26/06/93NY810310Cow GreenGGG1995NY813303Cow GreenStephen	
28/05/93NY805314Pikestone HurthGGG2009NY808339Hill EndEngland26/06/93NY810310Cow GreenGGG1995NY813303Cow GreenStephen	
2009NY808339Hill EndNatural26/06/93NY810310Cow GreenGGG1995NY813303Cow GreenStephen	
2009   NY808339   Hill End   England     26/06/93   NY810310   Cow Green   GGG     1995   NY813303   Cow Green   Stephen	
26/06/93   NY810310   Cow Green   GGG     1995   NY813303   Cow Green   Stephen	
1995   NY813303   Cow Green   Stephen	
NY8145 Willis	
3026	
26/06/93 NY814312 Long Band GGG	
26/06/93 NY814312 West Common GGG	
26/06/93 NY815312 West Common GGG	
28/05/93 NY815308 Cow Green GGG	
21/05/08 NY815306 Cow Green A & G	
NY8168 Nature Trail Young	
2997	
08/05/12 NY816301 Cow Green iSpot	
Widdybank A & G	
21/05/08 NY817296 exclosure Young	
NY8172	
2973 Widdybank Stephen	
1995NY8176exclosuresWillis	
2985	
28/05/93 NY818308 Cow Green GGG	

06/06/93	NY819309	The Knott	GGG
		Above Wild	M Schober
15/09/09	NY824295	Scar	
17/06/93	NY829332	Langdon	GGG
	NY830330	Common	
12/06/93	NY829334	Langdon	GGG
	NY831333	Common	
	NY831334		
12/06/93	NY829333	Birk Sike	GGG
	NY8300		Natural
2009	3318	Tarnhole Edge	England
02-Jul-93	NY8229	Widdybank Fell	Wood DC
03-Jul-09	NY8331	Widdybank Fell	Schober M
		Widdybank	Natural
2009	NY844309	Pasture	England
		Widdybank	McCutcheon
27-Jul-96	NY8330	Pasture	D.E.
			Natural
2009	NY844313	Langdon Beck	England
1993	NY833333	Langdon	GGG
	NY836331	Common	
	NY838331		
04-Jul-09	NY844309	Sand Sike	J O'Reilly
06/06/93	NY838309	Sand Sike	GGG
2009	NY8263	Harwood	Natural
	3236		England
	NY8330		_
	3288		
	NY8293		
	3330		
11/06/93	NY844314	Harwood Beck	GGG
11/06/93	NY827325	Harwood Beck	GGG
2009	NY847296	Cetry Bank	Natural
	NY847297		England
12/07/06	NY8529	Harwood Beck	G Young
30-Jul-09	NY852312	Langdon Beck	Schober M
06/06/93	NY854314	Old Folds	GGG
		Tees, 50m up-	A & G
12-Jul-06	NY860295	river past gate	Young
12/06/93	NY861295	Haugh Hill	GGG
1993	NY862314	High Hurth Edge	GGG
	NY865312	- 0	
1993	NY866308	Middle Hurth	GGG
1993	NY870312	High Hurth	GGG
1993	NY871313	High Hurth	GGG
28/05/94	NY886310	High Beck Head	GGG



Photographed in County Durham by UKWildflowers.com





#### Gentianella amarella

English Status	Near Threatened
County Status	Occasional/no decline

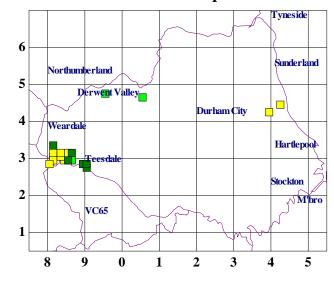
This species is declining in England, but at a much slower rate in County Durham. Sites are too many to list. (75)

#### *Gentianella campestris* Field Gentian

English Status County Status Endangered Scarce

Mostly in Teesdale, with two sites in the Derwent Valley and old records on the magnesian limestone.

09/07/00	NY817298	Widdybank Fell	M Atkinson
12 Aug 09	NY81997 33466	Between Force Foot and Rigg Side	John O'Reilly
10 Aug 96	NY956478	Boltshope Park	Mccutcheon, D.E.
21 Jul 97	NY8629	Cronkley Bridge	McCutcheon, D.E.
09 Aug 09	NY818332	Harwood Beck	Andy Mclay
28 Jun 08	NY859296	Harwood Beck, steep bankside	John O'Reilly
03/08/08	NY8549 3003	Saur Hill Bridge	L Robinson
28 Jun 08	NY8590 2970	Haugh Hill	John O'Reilly
	NY8587 2972		
	NY8588 2969		
	NY8589 2971		
	NY8588 2971	-	
	NY8589 2970		
16 Jul 97	NZ0546	Honey Hill	McCutcheon, D.E.
19 Jun 03	NY8631	Langdon Beck	Schober, Marie
29 Jul 08	NY897282	Tees bank between Wynch Bridge and Holwick Head	O'Reilly, John
29 Jul 08	NY901280	Tees bank upstream of Low Force	John O'Reilly

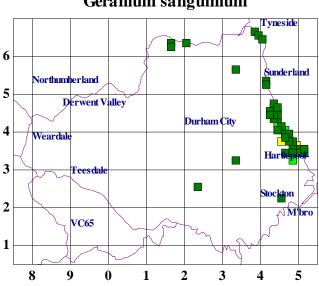


#### Gentianella campestris

#### Geranium sanguinium **Bloody Cranesbill**

**English Status** Near Threatened County Status Common/no decline

This species is declining in England, but at a much slower rate in County Durham. Almost all sites are along the coast, with occasional sites on sandy inland sites and inland magnesian limestone. Sites are too many to list.



Geranium sanguinium

#### Geranium sylvaticum

#### Wood Cranesbill

English Status	Nea
County Status	Corr

r Threatened nmon/no decline

This species is declining in England, but at a much slower rate in County Durham. Sites are too many to list.

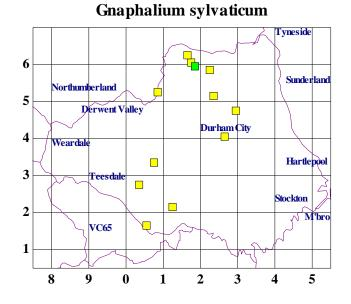
#### Gnaphalium sylvaticum Heath Cudweed

National Status Endangered County Status Rare

Rare and severely declining, on sandy soils.

Formerly abundant at Owlet Hill, but probably extinct there now.

		Blackburn	Burnip, Mrs
25/09/77	NZ072336	Lodge	М.
07/11/74	NZ161621	Burn Hills	Groom, R.E.
		Finchale	Moses, Mrs
01/10/77	NZ294472	Priory	Ρ.
05/08/77	NZ030279	High Acton	Lear, Mrs B.
1997	NZ181598	Owlet Hill	Durkin, J.
		Thornley	
1988	NZ178605	Wood	Groom, R.E.
			McCallum
10/09/77	NZ236515	Hett Hills	Webster M



#### Groenlandia densa **Opposite-leaved Pondweed**

National Status	Vulnerable
County Status	Rare

			Faber
2007	NZ3124	Preston-le-Skerne	Maunsell
21/10/71	NZ318267	Swan Carr	GGG

# *Gymnocarium dryopteris* Oak Fern

English StatusNear ThreatenedCounty StatusCommon/no decline

This species is declining in England, but at a much slower rate in County Durham. It is typically found near watrerfalls in ancient woodland in the west of the county. Sites are too many to list (40).

#### *Gymnocarpium robertianum* Limestone Oak Fern

National Status	Scarce
County Status	Very Rare

On an old mine wall in Swinhope, Weardale, covering about a square metre.

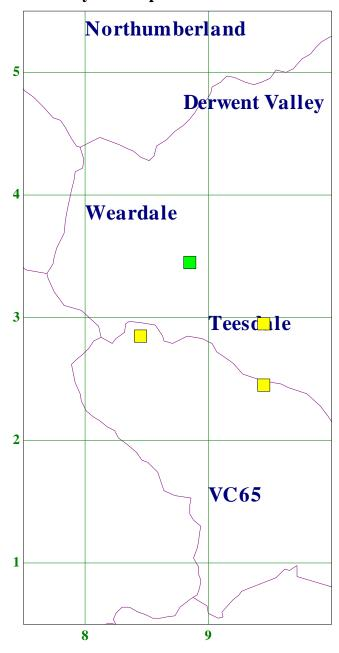
The Weardale site is one of the northernmost British locations for this fern.

There is a 1969 record from Middleton Quarry, which needs investigating.

There is an old record from Hudeshope Beck-"limestone cliffs on the banks of the stream that runs into the Tees at Middleton" 1868 Baker and Tate.

It was seen in the county in 1920 by G W Temperley and R B Cooke, but no locality was given.

		Swinhope	John Liam
28/06/05	NY885342	Moor LWS	Durkin
		Hudeshope	
1868	NY9429	Beck	Baker and Tate
		Middleton	
		Quarry SSSI	
1969	NY948245	VC65	Unknown
		Cronkley	
1863	NY82P	Fell, VC65	Brown, W H
		Falcon	
1855	NY8228	Clints	Thomas Moore



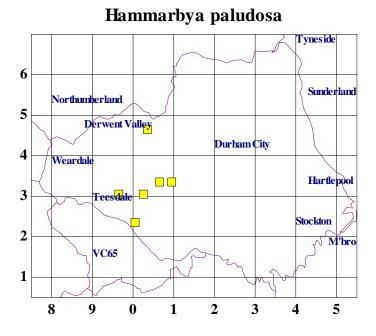
#### Gymnocarpium robertianum

#### *Hammarbya paludosa* Bog Orchid

English Status	Vulnerable
County Status	Very Rare

Very rare in the west of the county, not seen since 1967, though there are recent records nearby in VCs 65 and 67.

		Banks of the	
		Egglesburn	
		near the	
		Manor Gill	
1867	NY969304	Lead Mine	Baker and Tate
			Harrison,
1942	NZ0023	Eggleston	J.W.Heslop.
		Sharnberry	
1810	NZ0230	Gill	Binks, Mr J.
		Muggleswick	
		Common	Rev. J.W.
1967	NZ0346	CWS	Fawcett
			Feather-
			stonehaugh, Rev.
1903	NZ05A	Edmundbyers	Walter
1843	NZ0633	St John's	J Backhouse Snr
1868	NZ0933	Dryderdale	Baker and Tate



## *Helianthemum nummularia* Rockrose

English Status	Near Threatened
County Status	Common/no decline

This species is declining in England, but at a much slower rate in County Durham. Sites are too many to list.

#### *Helianthemum oelandicum levigatum* Teesdale Rockrose

National Status	Vulnerable
County Status	Rare

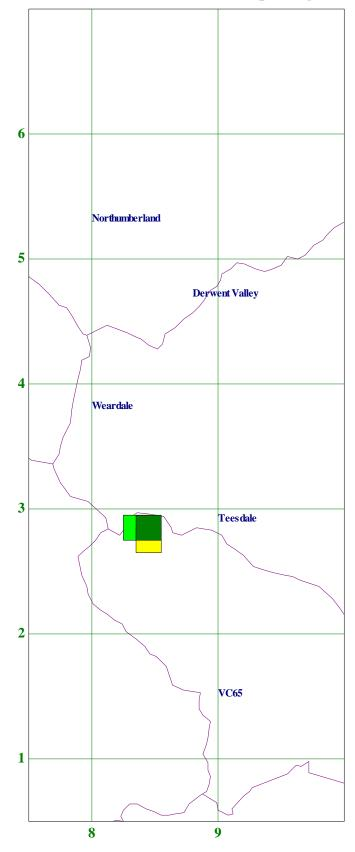
VC65 only. Limestone outcrops on Cronkley Fell, at 535 metres, now mostly in "exclosures", with a few plants nearby. This is all of the distribution of this subspecies.

**Conservation**- The sites are all in the VC65 part of the Upper Teesdale National Nature Reserve.

		<b>Cronkley Fell</b>	Wild Flower
22/06/05	NY842283	exclosure	Society
		<b>Cronkley Fell</b>	Jones,
22/06/99	NY848283	exclosure	Vincent
1993		White Well	
	NY838282	Green	Findlay, I.
1992	NY849284	Cronkley	Findlay, I.
		Knoll	



Photographed in Teesdale by UKWildflowers.com



#### Helianthemum oelandicum subsp. levigatum

#### Helleborus foetidus Stinking Hellebore

National Status	Scarce
County Status	Probably hortal

"Scarce Plants in Britain" and the "New Atlas" say that this species is not native north-east of the Wirral-Thames line. It is, though, long established at several sites on the banks of the Tees at Whorlton. The other sites are definitely "hortal" records, either planted or garden escapes.

15/06/05	NZ164473	Lanchester Way, on wall	A & G
		opposite the old station	Young
06/05/13	NZ240613	Norwood Nature Reserve	J L Durkin
March	NZ224621	Dunston railway	AJ
2014		embankment	Richards
01/07/11	NZ2252	West Pelton	J L Durkin
1997	NZ110145	Whorlton	Sykes, M.
10/04/93	NZ106146	Whorlton Banks CWS	Graham,
		6.12	Rev G.G.
10/03/92	NZ105146	Whorlton Banks CWS	Burnip, M.
		6.12	

Hippocrepis comosa

**Horseshoe Vetch** 

National Status	None
County Status	Rare

May 1994	NZ5223	BASF plc site	P. Chester
08/06/08	NZ43Y	Crimdon Dene	John O'Reilly
17/08/11	NZ465396	Blackhall Rocks	Andy Mclay

#### **Fyneside** 6 Sunderland Northumberland 5 **Derwent Valley** Durham City 4 Weardale Hartlepool 3 Tees dal tockton N Mbro 2 VC65 1 8 9 0 1 2 3 4 5

**Helleborus foetidus** 

#### Hippophae rhamnoides Sea Buckthorn

National StatusScarceCounty StatusFrequent planted/hortal

Introduced, widely planted on the coast and by the estuaries.

"One thousand buckthorns were planted at Seaton Carew by Charles Carter, captain of the Golf Club" about 1929, Hornby 1974. This is still the largest site for this plant in the county. Efforts are being made to control its dominance at this site.

#### Hieracium Hawkweeds

This account follows "The Atlas of British and Irish Hawkweeds" 2011. Most of the records are from herbarium specimens.

Hieracium taxa are difficult to determine, and have rarely been recorded in the county. All records, of any date, are included here.

The absence of recent records is more likely to be due to lack of recording than to the extinction of these taxa.

#### Hieracium bakeranum **Baker's Hawkweed**

National Status	Endangered
English Status	Endangered
County Status	Extinct

Sep 1859	NY8928	River Tees, south	Baker J.G.
		side upstream of	
		Winch Bridge	
		(VC65)	

#### Hieracium integratum Toothless Hawkweed

National Status English Status County Status

Endangered Critical Rare, probably introduced here.

31/05/06 NZ537273 Teesside Vince Jones

#### Hieracium caesiopilosum

National Status	Least Concern
English Status	Endangered
County Status	Rare

03/07/1953	NY82	Langdon Beck	D. McCosh
			database

#### Hieracium crebridens **Chapel-le-Dale Hawkweed**

National Status	Vulnerable
English Status	Least Concern
County Status	Rare

1922	NY903280	River Tees at Winch Bridge	Robinson, F.
23 Jul 1908	NY9027	Winch Bridge, south side	Foggitt <i>,</i> Thomas J
1922	NY9027	Winch Bridge	Anon

#### Hieracium iricum **Erin Hawkweed**

National Status	Least Concern
English Status	Endangered
County Status	Rare

22/06/2005	NY862294	Cronkley Bridge	Wild
			Flower
			Society
1867	NY8228	Falcon Clints, east	Baker
	NY8128	Falcon Clints, west	and Tate
	NY9027	Winch Bridge	
1844	NY8531	Langdon Beck bridge,	Baker
		near	and Tate
22 Jun 1996	NY92D	Winch Bridge, south	Jones,
		side (VC65)	Vincent
15 Jun 1998	NY92M	Middleton in	Baker,
		Teesdale	Neil
14/08/1956	NY92	Below Ettersgill	D.
			McCosh
			database
02/08/1996	NY861296	Haugh Hill bank	V Jones
Hieracium peccense			

Hieracium peccense

#### Peak Hawkweed

National StatusVulnerableEnglish StatusLeast ConcernCounty StatusRare

03/07/1953	NY854313	Langdon	D. McCosh
		Beck	database
25/06/2002	NY8608	Confluence	V Jones
	2957	of Tees and	
		Langdon	
		Beck	

#### *Hieracium pycnotrichum* Dense-leaved Hawkweed

<b>National Status</b>	Extinct
County Status	Extinct
County Status	Extinct

05 Aug 1876	NZ2029	Bishop	Soutter, J.P.
		Auckland	

#### Hieracium stenopholidium

National Status	Least Concern
English Status	Near Threatened
County Status	Rare

03/07/1953	NY854313	Langdon	D. McCosh
		Beck	database

## Hieracium sublasiophyllum

National Status	Near Threatened
English Staus	Near Threatened
County Status	Rare

04/07/1953	Falcon Clints	NY813283	D. McCosh database
11/07/1997	Falcon Clints	NY8228	V Jones

#### Hordelymus europaeus Wood Barley

National Status	Scarce
County Status	Scarce

Scarce in ancient woodlands, by the Tees around Barnard Castle, the Wear around Bishop Auckland, and the Derwent around Rowland's Gill.

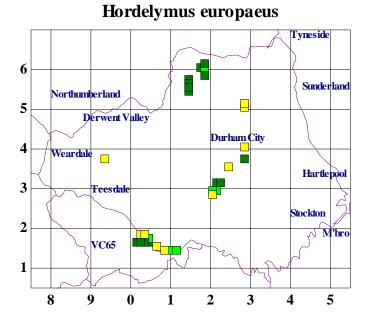
Most sites for this grass consist of a single clump, of a few square metres. Bellburn Wood and Gibside West Wood have patches of about ten square metres. Deepdale is the best site in VCs 65 to 68, with hundreds of plants over several hectares in two kilometres of the wood.

Though this grass is usually described as liking basic soils, some of the Derwent Valley sites are fairly acidic, and in Lands Wood one of the patches is in bilberry. Lands Wood is one of the northernmost British locations for this grass. The Lands Wood Woodland Trust site is being eliminated by strimming.

There are no records yet for Brignall Banks, VC65, which seems to be a likely site given its proximity and similarity to Deepdale.

#### Conservation

While most of its sites are in LWSs, only one is in an SSSI.



07/06/10	NZ2231	Bellburn Wood	A McLay
13/08/97	NZ2029	<b>Bishop Auckland</b>	Graham, P.S.
13/08/97	NZ217293	Bracket Wood	GGG
		Brack's Wood	
Jul-97	NZ218294	LWS 3.47	Wharton, S.
01/05/00	NZ1457	Chopwell Crags	J L Durkin
Aug 2012	NZ031163	Deepdale Wood	J L Durkin
	NZ032163	VC65	
	NZ033164		
	NZ034164		
	NZ03571		
	16521		
	NZ01508		
	16317		
	NZ01542		
	16293		
	NZ0150		
May	1629		
2013	NZ0143		
	1629		
Feb 2014	NZ033168	Ray Gill Wood	J L Durkin
June		VC65	
2013	NZ030168		1
	NZ04653	Flatts Wood	
20/08/13	16924		J L Durkin
31-Jul-94	NZ0417	Flatts Wood	DTNFC
18/08/91	NZ046168	Flatts Wood	Sykes, M.
26-Jan-		Gibside, West	John Liam
08	NZ180581	Wood	Durkin
45 140 145	NZ1810	Gibside, Snipes	John Liam
15/10/15	5956	Dene	Durkin
15/10/15	NZ1810	Gibside, Snipes	John Liam
15/10/15	5955	Dene	Durkin
10/10/15	NZ18108	Lands Wood	John Liam
10/10/15	61208 NZ18230	(farmer) Lands Wood	Durkin John Liam
10/10/15	61213	(Wland Trust)	Durkin
10/10/15	NZ18350	Lands Wood	John Liam
10/10/13	61061	(J LDurkin)	Durkin
	51001	Paddock Hill	John Liam
01/05/05	NZ179603	Wood	Durkin
01,00,00	1121/3000	Pont Burn Wood	John Liam
01-Jul-05	NZ1456	WT Comp't 2B	Durkin
		Pontburn Wood,	John Liam
24/03/09	NZ148558	WT Comp't 3D	Durkin
	NZ17871		John Liam
05/10/15	60784	Thornley Wood	Durkin
15/04/06	NZ2131	Vinovia	J & C O'Reilly
29/07/14	NZ289370	Tursdale Wood	M Birtle
	NZ28579		
29/07/14	57264	Tursdale Wood	F Sarker
21-Jul-98	NZ106146	Whorlton	Sykes, M.
Jul-99	NZ107146	Whorlton	Kay, G.M.
Jul-94	NZ109147	Whorlton	Peacock, H
05/08/97	NZ110145	Whorlton	Sykes, M.

#### Hordeum marinum Sea Barley

National Status Vulnerable County Status Rare

Recorded on the coast in the south of the county.

		Blackhall	Temperley, G
1939	NZ4639	Rocks	W and JWHH
			Temperley, G
1939	NZ5130	Seaton Carew	W and JWHH
17/09/06	NZ52J	Seaton Carew	DYNFC

#### Hydrocharis morsus-ranae Frogbit

National Status Vulnerable County Status Rare/extinct

Formerly abundant at Ryton Willows SSSI, particularly in the Curling Pond, but dying out around 2000, possibly shaded out by total coverage of *Lemna minuta*. This was its northernmost British native site. Still present at some nearby sites, including garden ponds, to which plants had been transferred. The introduction at Thornley Woods died out. The other sites are hortal.

**Conservation**- The former Ryton Willows site is an SSSI.

22-Jul-91	NZ152650	<b>Ryton Willows</b>	Rutherford S
1996	NZ155649	<b>Ryton Willows</b>	Durkin J
24/09/90	NZ177605	Thornley Wood	Westerberg S
		<b>Boldon Colliery</b>	
25/06/13	NZ353622	Wood Pond	J L Durkin
09-Jul-07	NZ337655	Jarrow	Andy Mclay
19/09/07	NZ383423	Pesspool Wood	John O'Reilly
05/03/93	NZ408153	Carter Moor	Scaife, R W

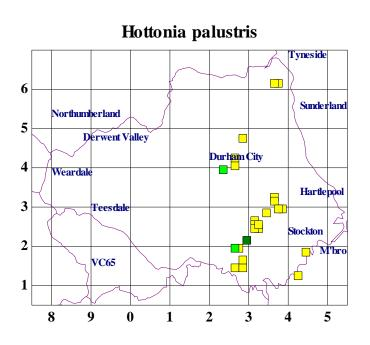
#### Hottonia palustris

Water Violet

English Status County Status Vulnerable Rare

Formerley more widespread, mainly in the River Skerne catchment, now much rarer.

Sep-96	NZ238393	Brandon	Stobbs, J.H.
		Burtreee	
1990	NZ268190	Gate Marsh	Green, D.
14-Jun-05	NZ2921	Brafferton	DTNFC



#### *Hydroctyle vulgaris* Marsh Pennywort

English StatusNear ThreatenedCounty StatusCommon/no decline

This species is declining in England, but at a much slower rate in County Durham. Sites are too many to list.

#### Hyoscyamus niger Henbane

National Status	None
English Status	Vulnerable
County Status	Scarce

There are no recent records.

1973	NZ378546	Barnes Park	Hall, D.
09 Jul 1968	NZ290143	Darlington	Durham Flora
25 Aug 1979	NZ496360	Hart Warren	Appleyard P.R.
22 Sep 1988	NZ516329	Hartlepool	Appleyard P.R.
1973	NZ378546	Silksworth	Hall, D.
1971	NZ391387	Wheatley Hill	GGG

#### *Hypericum montanum* Pale St John's Wort

National StatusNear ThreatenedCounty StatusScarce

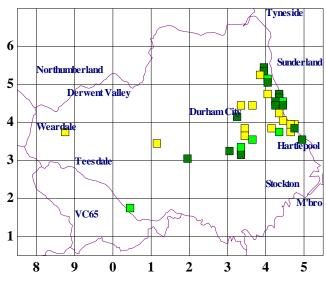
Scarce in rough grassland, scrub and open woodland, mainly on the magnesian limestone, but also in the dales.

There has been a considerable decline, as can be seen from the map. Perhaps, though, it is slightly under-recorded.

		Flatts Wood	Valerie
Jun-91	NZ049174	LWS 6.36	Standen
			Cunning-
27/09/07	NZ190300	Escomb Pastures	ham K
			DWT
13-Jun-			Hedges
98	NZ332337	Fox and Hounds	Survey
09/07/11	NZ33293254	Bishop Middle-	John
	NZ33283260	ham Quarry	Durkin
	NZ33083270		
	NZ33093259		
21/02/07	NZ337314	Island Farm	Andy
	NZ338316		Mclay
			G
1993	NZ361395	Trimdon Quarry	Pickerell
1999	NZ390544	Tunstall Hills	Boyce, R.
13/07/10	NZ395538	Tunstall Hills	A McLay
28/08/93	NZ407517	Ryhope Dene	GGG
20/06/96	NZ4347	Horden coast	GGG
13/06/98	NZ436379	Hesleden	Dines, T.
	NZ42949		
22/06/11	45444	Hawthorn Dene	J L Durkin
29-Jun-	NZ4387	Hawthorn	A & G
08	4639	quarry	Young
		Easington	G and A
21/07/95	NZ4444	Colliery Coast	Young
17/08/11	NZ475382	Cross Gill	A McLay
		Hart Warren	
		Railway	Martin
2009	NZ4935	Embankment	Allen
			Alison
20/11/08	NZ300329	The Carrs	Hiles
			Alex
26/07/07	NZ329418	Sherburn Quarry	Staddon



Hypericum montanum



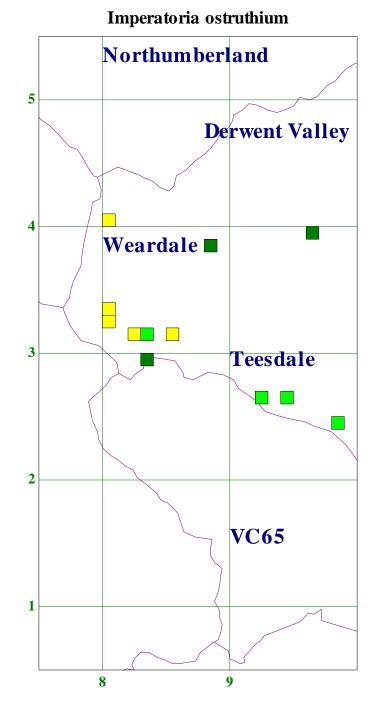
#### Imperatoria ostruthium Masterwort

National Status	Near Threatened
County Status	Occasional

Well known at a number of Teesdale sites, and more sparsely in Weardale.

03/05/11	NY968397	East Bewdley	A McLay
04/07/14	NY8316 3128	Peghorn Lodge	BSBI trip
May 2007	NY83Z	St John's Chapel riverside	John Durkin
Oct 1993	NY982244	Toby Hill Farm	Porter, M.S.
1993	NY929262	Upper Teesdale	GGG
21/06/05	NY838298	Widdybank Farm	Wild Flower Society





#### Iberis amara

#### Wild Candytuft

National Status County Status Vulnerable Hortal

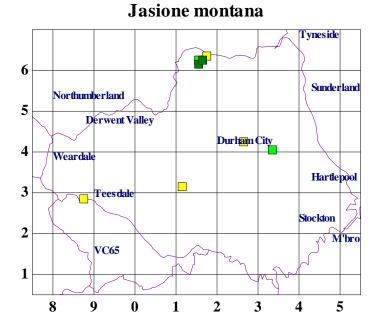
As a casual on river banks, quarries, railways. Most records are probably *Iberis umbellata*.

#### Jasione montana Sheeps Bit

English Status	Vulnerable
County Status	Very Rare or extinct.

Formerly more widespread, more recently restricted to a small area of Burnhills and Blaydon Quarrys. Appears to be gone from Burnhills Quarry. The most recent record is of a single flower at Blaydon Quarry.

15-Sep-96	NZ1561	Burnhills sand quarry	Mccutcheon, D.E.
1996	NZ162622	Burnhills sand quarry	John Liam Durkin
04-Aug-94	NZ164624	Blaydon Quarry	Bowey, K.
26-Aug-10	NZ16520 62383	Blaydon Quarry Perimeter Path	Andy Mclay

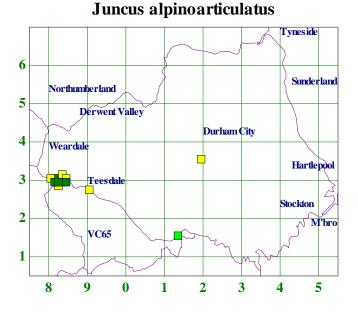


#### Juncus alpinoarticulatus Alpine Rush

National Status	Scarce
County Status	Rare

Basic flushes in Upper Teesdale, mainly at Widdybank, but also downstream to NZ11.

**Conservation-** Most of the sites are in the Upper Teesdale Nature Reserve.



21/08/11	NY816294	Widdybank	M Wilcox
	NY816295		
			Natural
2009	NY849296	Cetry Bank	England
21-May-		Slapestone	A & G
08	NY81483041	Sike	Young
06/08/97	NZ137155	Stony Bank	Sykes, M.
		Widdybank	Wood, D&
01-Jul-06	NY8229	Fell	Woods, M
		Widdybank	Jeremy
2008	NY837299	Pasture	Roberts

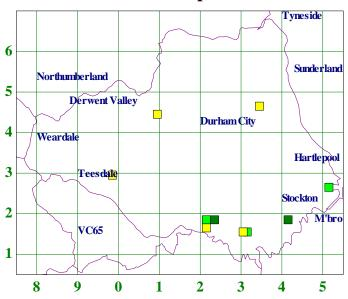
#### Juncus x alpiniformis

1931	NY82J		Druce, Mr G.C.
Oct 2012	NY832359	Cutthroat Moss	Valerie Hack

#### *Juncus compressus* Round-fruited Rush

National Status English Status County Status None Vulnerable Scarce, declining.

Often recorded for *Juncus gerardii* by mistake. Mostly on road verges and hence not in protected sites.



#### Juncus compressus

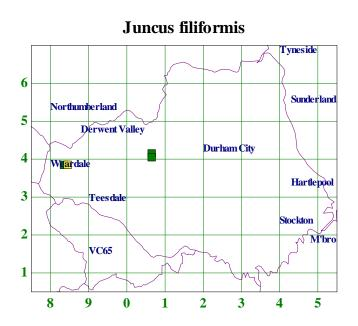
10-Jul-95	NZ210180	Denton	Wharton T.S.
08/08/14	NZ236187	Walworth	C J Lowe
		Stockton and	
		Darlington	
		Railway Track,	
1995	NZ310152	Western Marsh	David Green
1997	NZ517263	Tioxide	Physalia Ltd.
1997	NZ517263	Tioxide	Physalia Ltd.
			Wildflower
			Ark & Ian
28/07/99	NZ410182	Yarm Back Lane	Lawrence
	NZ4101		
27/04/14	218111	Yarm Back lane	Martin Allen

#### Juncus filiformis

#### Thread Rush

National StatusScarceCounty StatusScarce

Shores of upland reservoirs, gradually spreading.

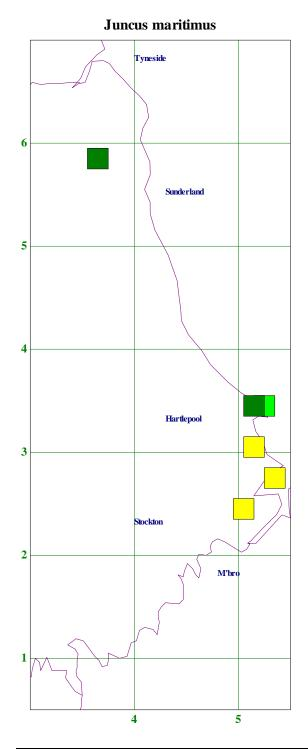


		Burnhope	
2011	NY832386	Reservoir	Andy McLay
		Tunstall	
		Reservoir	
25/06/05	NZ0640	LWS 3.18	A & G Young
		Tunstall	
		Reservoir	
2009	NZ068419	LWS 3.18	Keith Regan

#### *Juncus maritimus* Sea Rush

National Status County Status

None Scarce, declining.



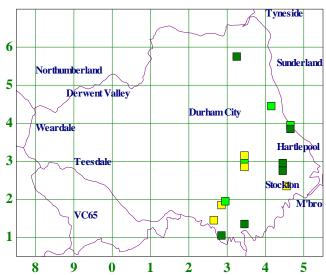
1993	NZ502246	Cowpen Marsh	Unknown
		Hartlepool	
24/02/94	NZ520340	Docks	Lowe, C.J.
01/08/2001	NZ5141	Hartlepool	Russell
	3416	Slake	McAndrew
		Hartlepool	
2009	NZ5134	Slake	lan Bond
		Timber Beach	
30/09/01	NZ368582	saltmarsh	J L Durkin

#### *Juncus subnodulosus* Blunt-flowered Rush

National Status	None
County Status	Scarce, declining.

	NZ3275		Martin
23/07/13	5706	Barmston Pond	Hammond
19/08/00	NZ43U	Blackhall Rocks	NNU
13/00/00	112430	Dideknan Noeks	Ruth
16/07/14	NZ465394	Blue House Gill	Jackson
04/07/15	NZ281108	Hell Kettles SSSI	F Sarker
2010	NZ44298	Gunnersvale	Wildflower
2010	29428	Marsh	Ark
	NZ44244	IVIGI SIT	
	29412		
	NZ44275		
	29415		
	NZ44290		
	29396		
	NZ44298		
	29385		
	NZ44298		
	29428		
	NZ44231		
	29433		
	NZ44244		
	29412		
2010	NZ44457	North Burn	Wildflower
	27792	Marsh	Ark
	NZ44448		
	27785		
	NZ44448		
	27785		
	NZ44472		
	27754		
	NZ4443		
	827812		
	NZ44443		
	27807		
	NZ44472		
	27754		
	NZ44439		
	27824		
		Redcar Field	
21-Jul-98	NZ292198	Nature Reserve	DTNFC
		The Whinnies	David
2000	NZ349134	LNR	Green

#### Juncus subnodulosus



#### Juncus triglumis Three-flowered Rush

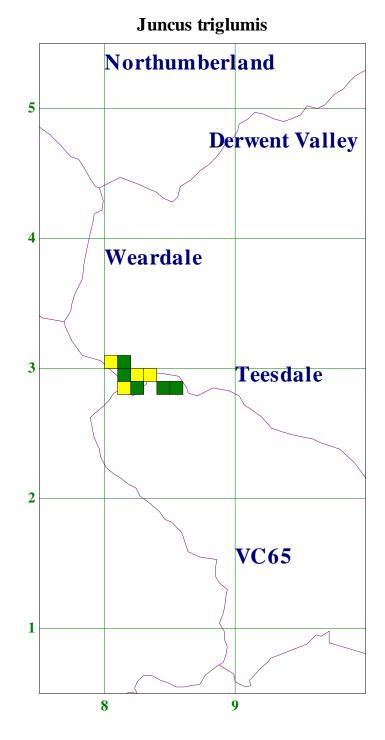
National Status	A "Scottish" species
English Status	Least Concern
County Status	Scarce

Least Concern Scarce This species is included in the Rare Plant

Register because, while it is not scarce nationally, Durham has most of the English population.

Very rare and sparse in shallow stony sikes at Widdybank and Cronkley Fells.

22/06/05	NY8528	Cronkley Fell	Wild Flower
			Society
02/07/06	NY82J	Cronkley Fell	John & Clare
			O'Reilly
22/06/99	NY848283	Cronkley Fell	Jones, Vincent
		Exclosure	
19/08/11	NY8165	Red Sike	J L Durkin
	2945		
19/08/11	NY815304	Slapestone Sike	J L Durkin
02/06/04	NY8164	Cow Green	C Metherell
	2948		



#### Juniperus communis

Juniper

National Status	Least Concern/UKBAP
English Status	Near Threatened
County Status	Durham BAP

The following text follows the Durham BAP.

The majority of junipers in Durham are in the North Pennines Natural Area, on unimproved pasture or moorland in isolated stands. The total area of these habitats is approximately 115ha, split between 26 sites. Around 100ha of this is in the Upper Teesdale NNR (counted as one site).

A notable exception to this distribution are surviving lowland native sites on the Durham Coast at Chourdon Bay and Blackhall Rocks.

Surveys in 1973 and 1994 highlighted the local decline in juniper. Twelve sites and 36% of bushes were lost in this period. Juniper stands are dominated by old bushes (over 100 years) and natural regeneration is rare.

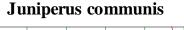
#### Current or recent activity

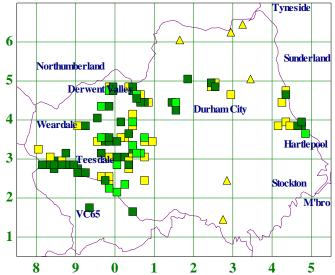
Comprehensive surveys of juniper colonies in North-east England were undertaken by English Nature in 1973 and 1994.

Outside Upper Teesdale NNR, planting schemes to extend existing stands, re-instate extinct sites and to create new ones have been undertaken by English Nature, Durham County Council, Northumbrian Water, Durham Wildlife Trust, Game Conservancy, Woodland Trust and others. The Woodland Trust's Castle Hill Wood is a particularly successful site.

Seed from an old stand at Hishopeburn was collected from 2004 onwards and has being propagated by Trees Please Nursery near Corbridge.

Lowland sites where Juniper has been planted as an ornamental are not listed, but appear on the map as yellow triangles.





#### Native or re-introduced lowland sites

26/07/05	NZ344504	Houghton Cut	J L Durkin
29/08/10	NZ245493	Daisy Hill	J L Durkin
02/03/10	NZ2548	Waldridge Fell	J L Durkin
		Blackhall	A & G
28/05/03	NZ472386	Rocks	Young
	NZ4748	Blackhall	D Mitchell
06/07/07	3839	Rocks	et al
	NZ4387		
07/07/12	4694	Chourdon Bay	J L Durkin
		Crimdon	
24/06/95	NZ4836	Denemouth	Mitchell D
31/07/09	NZ475385	Cross Gill	Chris Pope



Bonsai juniper at High Force

# Upland Sites, VC66 only, including introductions in italics.

		Ayhope Shield	Valerie
Mar-91	NZ051317	LWS 3.9	Standen K. Dausia
29/05/03	NY891284	B6277, W of Ettersgill	K Bowie, K Cunning-
		junction, N	ham,
		verge	F Daly.
2012	NZ033361	Bollihope	J L Durkin
2001	NY973347	Bollihope	J L Durkin
2001	NY974347	Bollihope	J L Durkin
		Jonnope	National
			Juniper
22/10/04	NY975348	Bollihope	Survey
29-Nov-		Bollihope	
07	NY982350	Common	J L Durkin
		Harnisha Crags,	
01/12/12	NY987349	Bollihope	V Hack
01/09/11	NZ070444	Longburn Ford Field (LWS1.51)	J L Durkin
01/09/11	NZU70444	Burnhope Burn	J L DURKIN
Jun-95	NY980475	LWS 3.39	Stobbs, J.
		Castle Hill	
2012	NZ078490	Wood	J L Durkin
		Cliff Sike LWS	
Jun-95	NZ069317	6.42	Stobbs, J.
06/04/11	NZ042487	Coal Gate	J L Durkin
10/09/13	NY816284	Falcon Clints	J L Durkin
19/08/11	NY819282	Falcon Clints	J L Durkin
	NY818283		
	NY817284		
	NY820281		
	NY821281		
	NY822281		
	NY823281		
	NY824281	1	
	NY825281	]	
09/09/13	NY846296	Brock Holm	J L Durkin
		island in Tees	
19/08/11	NY828282	"Juniper	J L Durkin
	NY829282	Island" in Tees	
21/06/11	NY999483	Feldon Burn	A McLay
21/05/07	NY987475	Feldon Burn	J L Durkin
	NY997470		
	NY997471		
05/11/02	NY8731	Fendrith Hill	Schober M
		Great	
		Egglestone	
10/11/13	NY963310	Beck	J L Durkin
		Greencroft &	
00/00/00	N7100504	Langley Moor	
08/08/06	NZ186501	SSSI	J L Durkin

01/09/07		Hometoriou	J L Durkin
01/08/07	NZ020309	Hamsterley Forest	J L DURKIN
	NZ021309	rorest	
	NZ023308		
		Hamsterley	G Simpson
14/05/02	NZ037275	Forest	
10/07/07	NZ1542	Hedleyhope Dene, DWT	J L Durkin
10/07/07	N21342	Hisehope Burn	JEDUKI
06/05/11	NZ0447	SSSI	A McLay
		Hunder Beck	,,,,,,,,,,,,,,,,,,,,,,,,,,,,,,,,,,,,,,
16/07/05	NY931178	Juniper SSSI	Brown, Kit
		Harehope	Juniper
22/10/04	NZ038363	Quarry	Survey
Jul-06	NY8828	Keedholm Scar	J L Durkin
08/08/06	NZ1850	Langley Moor	J L Durkin
			Juniper
22/10/04	NZ003343	Howden Burn	Survey
		Middles West	Stobbs, Ms
Jun-95	NZ058464	LWS 1.41	J.
		North Grains	
03/07/11	NZ0432	Beck	A McLay
		Orchard Brae, Barnard Castle.	J L Durkin
06/02/08	NZ0416	Woodland Trust	
		Pallet Crag LWS	Valerie
1994	NZ026232	6.23	Standen
10/02/93	NZ158445	Ragpath, east of.	Lawson, G
	NY8850	R Tees banks,	J L Durkin
Aug-07	2857	High Force	
		River Tees	
		banks, High	
Jul-06	NY871281	Force Quarry	J L Durkin
02/02/06		R Tees bank	A&G
03/02/06	NY974247 NY9070	near Sun Bank	Young John
24/10/13	2765	Winch Bridge Crags (W limit)	Durkin
24/10/13	2765 NY9081	Winch Bridge	John
24/10/13	2748	Crags (E limit)	Durkin
, _ 0, _ 3		Rushy Lea LWS	
Jun-95	NZ070353	3.41	Stobbs, J.
14/05/10	NZ010396	Saugh Sykes	A McLay
01/08/07	NZ016308	Sharnberry Gill	, J L Durkin
, ,	NZ017308	,	
	NZ017308		
10/00/07	NZ019308	Hoighte Occurr	
10/08/07	NY920388	Heights Quarry	J L Durkin
25/06/05	NZ0545	Waskerley	B Astley J L Durkin
Aug 2011	NZ063446	Waskerley Way, Burnhills	J L Durkin
2011	NZ063447	Way, Burnhills Junction	
	NZ064445	Junction	
	NZ064444		
		West Whiteley	A & G
31/07/02	NY983431	Burn	Young

#### Knautia arvensis Field Scabious

English Status Near Threatened County Status Common/no decline

This species is declining in England, but at a much slower rate in County Durham. Sites are too many to list.

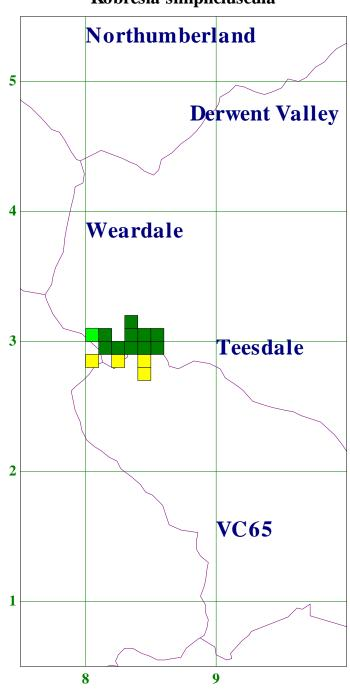
#### Kobresia simpliciuscula False Sedge

National Status	Nationally Rare
County Status	Scarce

Locally abundant in sugar limestone turf and montane, base-rich sedge marsh. There were occasional "wash-down" colonies further down the Tees. These have declined in recent years.

**Conservation**- Most of the sites are in the Upper Teesdale Nature Reserve.

01/07/06	NY814290	Widdybank Fell	Wood, D&
	NY8130		Woods, M
	NY8229		
03/07/09	NY8331	Widdybank Fell	Schober, M
19/08/11	NY816295	Red Sike	
		Widdybank	Jeremy
2008	NY837299	Pasture	Roberts
1993	NY839299	Widdybank	GGG
		Widdybank	Jeremy
2008	NY835303	Pasture	Roberts
		Widdybank	Jeremy
2008	NY847304	Pasture	Roberts
2009	NY847297	Cetry Bank	Natural
	NY848296		England
		Allotment SW	John
07/08/09	NY848301	of Sayer Hill	O'Reilly
2009	NY850296	Whey Sike	Natural
	NY850297		England
	NY851297	]	
	NY852298	]	
			Wood, D&
30/06/06	NY8530	Langdon Beck	Woods, M



#### Kobresia simpliciuscula

Lepidium campestre

**Field Pepperwort** 

#### *Lamium confertum* Northern Dead Nettle

National Status	None
English Status	Endangered
County Status	Rare

There are no recent records.

NZ340599	1979	Sunderland Airfield	Burnip, M.
NZ3258	08 Jun	Sunderland Airport	Burnip, M.
	1978		
NZ301581	1977	Concord Village	Gibbons, E.M.

English	Status
County	Status

Near Threatened Scarce

		Lanchester	
	NZ1631	Way, entrance	
18-Oct-08	4761	to Cartergate	A & G Young
		Waskerley	
		Way, near	
		Lydgett's	
09-Jun-08	NZ099493	Crossing	A & G Young
15/07/06	NZ12T	NZ12T	DTNFC
15/07/06	NZ12N	NZ12N	DTNFC
		Hurworth	
31/08/03	NZ4133	Burn	CNFC
		Shibdon Pond:	
28-Jun-02	NZ195631	Grassland	McLay, A
29/05/97	NZ4623	Billingham	LOWE, Dr C.
07/09/96	NZ1730	Witton Park	Graham P.S.
			McCutcheon,
14-Jun-82	NZ1863	Blaydon	D.E.

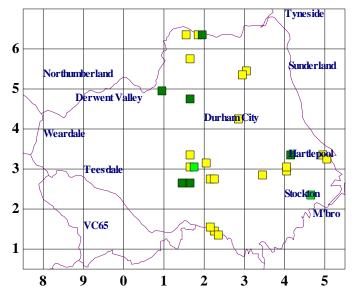
#### Lathyrus linifolius

#### Bitter Vetch

English Status County Status Near Threatened Common/no decline

This species is declining in England, but at a much slower rate in County Durham. Sites are too many to list.

#### Lepidium campestre



#### *Limonium humile* Lax-flowered Sea-lavender

National Status	Scarce
English Status	Least Concern
County Status	Rare

Doubtful records, at Greatham Creek by JWHH, were later confirmed by Michael Wilcox. This population includes hybrids with Common Sea Lavender.

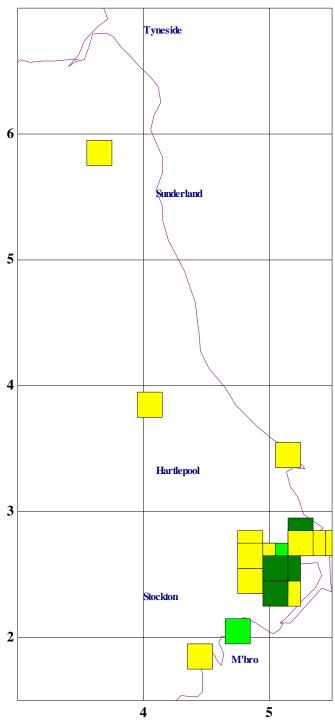
22 Jul 2015	NZ50844 25417	Greatham Creek	M Wilcox
22 Jul 2015	NZ51251 25437	Greatham Creek	M Wilcox

#### Limonium vulgare

#### Sea lavender

English Status County Status Near Threatened Rare

22-Sep-07	NZ52J	Teesmouth	DTNFC
		Greenabella	
08-Aug-94	NZ5026	Marsh	Lowe, C.J.
		Billingham	
04-Jan-93	NZ4720	Beck	Lowe, C.J.
		Cowpen	McAndrew,
1989	NZ42X	Marsh	Russell
		Cowpen	A & G
24-May-00	NZ5024	Marsh	Young
29-Sep-13	NZ5025	Saltholme	F Sarker
28-Jul-13	NZ5025	Saltholme	F Sarker
30-Sep-12	NZ504233	Saltholme	F Sarker
			F Sarker
25-Sep-11	NZ52J	Seaton Sands	and J Dyke
		Teesside,	
		verge and	Teresa
28-Sep-14	NZ5125	embankment	Bostock
		Greatham	Graham
05-Oct-81	NZ504258	Creek	G.G.
		Greatham	Graham
05-Oct-81	NZ506257	Creek	G.G.
		Greatham	Elizabeth
14-Jul-12	NZ505255	Creek	Elliot
		Greatham	Michael
22-Jul-15	NZ5025	Creek	Wilcox
		Greatham	Michael
22-Jul-15	NZ5125	Creek	Wilcox



#### Limonium vulgare

#### *Limosella aquatica* Mudwort

National StatusScarceCounty StatusProbably Extinct

"Marshy ground surrounding a spring close to the village of Morden, with *Bidens tripartita*" 1868 Rev. A. M. Norman in Baker and Tate.

There are no recent records.

### Linnaea borealis Twinflower

National StatusScarceCounty StatusPossibly Extinct

The Weardale record for this plant may be native or introduced. It has not been recorded for some years now. Unsuccessfully searched for in 2011; the grid reference may be inaccurate.

08/07/79 NY883440 Frazer's Quarry M Burnin	)
--------------------------------------------	---

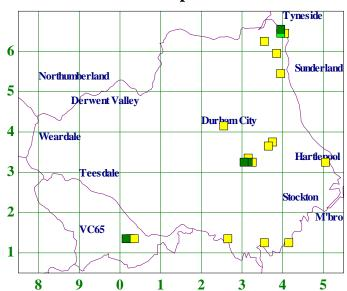
#### Linum perenne anglicum Perennial Flax

National Status	Scarce
County Status	Rare

County Durham has a significant proportion of the national distribution of this species.

Mainly on the magnesian limestone, with one site on the Permian limestone in VC65. There are two main sites, at Thrislington NNR and at Harton Downhill SSSI, both of which were well known to local people for many years before they came to the attention of serious botanists. The Thrislington NNR/Rough Furze/Thrislington Quarry population has a proportion of white flowering plants. The Durham populations are on the northern limit for this attractive flower.





			Durham
		Beacon Hill	Wildlife
1997	NZ3964	Quarry	Services
		Harton	Julia
23/06/10	NZ389655	Downhill SSSI	Quinonez
		Harton	John Liam
12/07/05	NZ390655	Downhill SSSI	Durkin
		Huwlands	John Liam
17/06/03	NZ018137	Quarry, Bowes	Durkin
12/07/10	NZ39176570	The Leas	Clare O'Reilly
	to		
	NZ39036579		
Sep-99	NZ391659	Man Haven	Owen, M.J.
		Rough Furze	
		Quarry LWS	John Liam
11/08/09	NZ318324	7.27	Durkin
14/06/06	NZ310326	Thrislington	G Young
		NNR	
		Thrislington	DWT Hedges
13/06/98	NZ315326	NNR	Survey
		Thrislington	
1999	NZ319326	NNR	Boyce, Mr R.
	NZ3189	Thrislington	
10/06/07	3284	compartment 5	A & G Young
		Thrislington	
44/07/40	NZ3032	NNR	Judith Dyke
11/07/10	INZJUJZ		
11/0//10	1423032	Thrislington working quarry	Janet Simkin

#### Linum perenne

#### Lithospermum arvense Field Gromwell

National Status Endangered County Status Rare

A single record from Hart Warren

13 Jun 1998 NZ491364 Hart Warren Dines, Dr T.

#### Luronium natans Floating Water-Plantain

National StatusLeast Concern/ScarceEnglish StatusNear ThreatenedCounty StatusExtinct

There is a record from "a swamp near Birtley", in 1930, by Professor J W H Harrison. "known between the wars, but the area now built over".

Possibly a doubtful record.

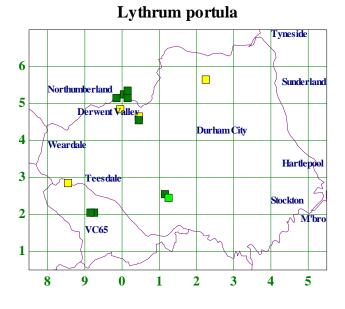
#### Lythrum portula

#### Water-purslane

National Status I County Status

None Scarce

Frequent to dominant on the shores of the Derwent Reservoir. Spreading.



		Carrick's	
20-Jun-08	NY985515	Haugh	Andy Mclay
30-Aug-99	NZ126248	Cockfield Fell	GGG
30-Aug-99	NZ117254	Cockfield Fell	GGG
05/09/10	NZ117252	Cockfield Fell	A McLay
Aug 2011	NZ00870	Derwent	J L Durkin
	52356 to	Reservoir	
	NZ01255	shore,	
	51842	continuous	
03/10/11	NZ025525	Derwent	Jim Bowyer
		Reservoir	
19/07/09	NZ009521	Pow Hill	A McLay
		Grassholme	
10-Sep-06	NY929216	car park	J & C O'Reilly
		Selset	
11/07/10	NY9120	Reservoir	A McLay
		Smiddy Shaw	
		Reservoir	
12-Sep-07	NZ044459	shore	A & G Young

#### Lycopodium clavatum Stags-horn Clubmoss

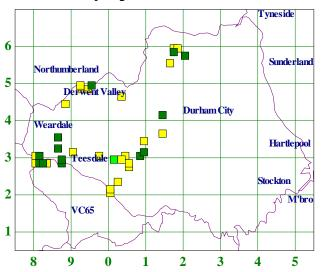
National Status

English Status County Status Least Concern/ Habs. Dir Annex 5 Vulnerable Scarce

NY83R	Harthope Head	Hedley, S.
NY86300	Harthope Head	Mel Lloyd
35287	Quarry	
NZ14873	Hedleyhope Fell	John Liam
41318	CWS 1.22	Durkin
NY816414	Wellhope Burn	T Coult
NY955497	Low Garden House,	A & G Young
	old quarry road	-
NZ175506	Morrison Busty	Laura
	brownfield	Tedstone
NZ206574	Marley Hill,	John Liam
NZ207574	former colliery.	Durkin
NZ181598	Owlet Hill	J L Durkin
NY871281	River Tees banks,	John Liam
	High Force Quarry	Durkin
NY8130	Slapestone Sike	M Bradshaw
	NY86300 35287 NZ14873 41318 NY816414 NY955497 NZ175506 NZ206574 NZ207574 NZ181598 NY871281	NY86300Harthope Head35287QuarryNZ14873Hedleyhope Fell41318CWS 1.22NY816414Wellhope BurnNY955497Low Garden House, old quarry roadNZ175506Morrison Busty brownfieldNZ206574Marley Hill, former colliery.NZ181598Owlet HillNY871281River Tees banks, High Force Quarry



#### Lycopodium clavatum





Jul 2006	NY871291	<b>Dufton Moss Quarry</b>	J L Durkin
Jul 2005	NY8228	Falcon Clints	J L Durkin
Jul 2005	NY8128	Falcon Clints	J L Durkin
2013	NZ1781	Gibside	Phil Younger
	5898		
2010	NZ175588	Gibside	J L Durkin
09/06/09	NZ0931	Hamsterley Forest	Sarker, F
Feb 1992	NZ019298	Hamsterley Forest	Valerie
		CWS 6.25	Standen

#### Maianthemum bifolium May Lily

National Status	Vulnerable
County Status	Rare

In upland ancient semi-natural woodland planted with conifers.

County Durham has a significant proportion, more than 25%, of the national distribution of this species.

Gordon Graham describes May Lily as being introduced to Durham, saying "possibly introduced with conifers", but the Red Data Book describes this site as native.

There is one long-established site, and a number of other reported sites close by, most of which may be incorrect grid references or may have been short-lived colonies or introductions from the main site.

First found by Rev. J C Dunn, then by D Oliver. The May Lily site was initially kept secret.

In 1986 John Durkin found a small colony on the south side of the Beldon Burn, two kilometres upstream of the main site. This colony, probably planted, subsequently died out.

**Conservation** The single site is a Durham County Local Wildlife Site, but this is inadequate status for such an important species.

11/06/03 NY950493 Hunstanworth A & G Young

Marrubium vulgare

White Horehound

National Status Scarce County Status Extinct

No recent records.

#### Meconopsis cambrica Welsh Poppy

National StatusScarceCounty StatusFrequent hortal

A frequent garden escape, especially around villages in the Dales and along the Wear between Stanhope and the A68.

#### Melampyrum pratense Cow Wheat

English Status	Near Threatened
County Status	Common/no decline

This species is declining in England, but at a much slower rate in County Durham. Typical sites are in western, acidic ancient woodlands. Sites are too many to list.



#### Melampyrum sylvaticum Small Cow Wheat

National Status	Endangered
County Status	Extinct

Formerly rare in riverside woodland in Teesdale.

Long extinct on the Durham side at Winch Bridge, and apparently now gone from the Yorkshire side. It's hard to tell if it was formerly more widespread in Teesdale or if some of the records were mistakes for *Melampyrum pratense,* though at least some of these are backed up by herbarium specimens.

There is a Heslop Harrison record for Hisehope Burn, in the Derwent valley.

The most recent record was at Winch Bridge, VC65, 1976 seen by Gordon Graham and determined by D J Tennant.

		Winch Bridge, south	Tennant, D J
1976	NY9027	side	and GGG
1945	NZ0447	Hisehope Burn SSSI	JWHH

Mentha arvensis

Corn Mint

English Status Near Threatened County Status Rare

Of the "English List" species, Corn Mint shows the most drastic decline in the county.

18/08/92	NZ406471	Seaham	Graham, G.G.
17/08/92	NZ407470	Seaham	Graham, G.G.
31-Jul-75	NZ23C	Willington	Graham, G.G.
29/08/03	NY9028	Bowlees	A & G Young
2005	NZ2809	<b>Croft on Tees</b>	Sarker, F
		Flatts Wood	
11-Sep-06	NZ0417	CWS 6.36	DTNFC
2010	NZ4734	Hart Quarry	Wildflower Ark
20-Aug-		Labourn's	
02	NZ0958	Fell	Andy McLay
20-Aug-		Milkwellburn	
02	NZ0957	Wood	McLay, A
		Hollin's Hill,	
20-Aug-		Milkwell	
02	NZ0957	Burn	Andy McLay
	NZ4754		
2008	3450	Hart Quarry	Lee Miller
30-Jul-11	NZ0712	Brignall	Judith Dyke

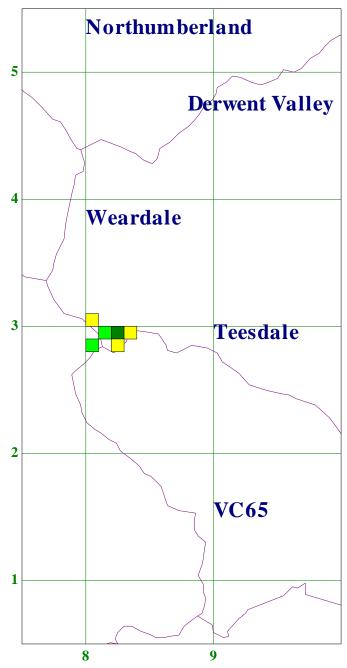
#### Minuartia stricta Teesdale Sandwort

National Status	Vulnerable
County Status	Rare

County Durham has a significant proportion of the national distribution of this species.

In open gravely flushes and eroding margins in two small areas on the sugar limestone at Widdybank Fell.

**Conservation-** Both of the sites are in the Upper Teesdale Nature Reserve.



#### Minuartia stricta

01/07/12	NY82	Undisclosed	Findlay, I.
01/07/13	NY82	Undisclosed	Findlay, I.
1985	NY821291	Fold Sike	Wilson P J
1994	NY817293	Red Sike	Findlay, I.
1985	NY819292	Red Sike	Wilson P J
1985	NY817294	Widdybank Fell	Wilson P J
			Wood, D&
01/07/06	NY826291	Widdybank Fell	Woods, M

#### Minuartia verna

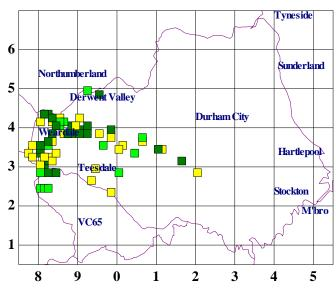
#### Spring Sandwort

National Status County Status Near Threatened Scarce

On lead mining spoil heaps and associated river banks and road verges in upper Weardale and Teesdale. Less frequent in the upper Derwent Valley.

County Durham has a significant proportion of the national distribution of this species.

**Conservation**- Some of the sites are in the Upper Teesdale National Nature Reserve.



#### Minuartia verna

10/08/07	NY932400	Hanging Wells	J L Durkin
10/08/07	NY935404	Hanging Wells	J L Durkin
10/08/07	NY933394	Hanging Wells	J L Durkin
		Beldon Burn	Valerie
Oct-90	NY9249	LWS 3.29	Standen
29/06/11	NY8338	Burnhope Moor	A McLay
03/06/99	NY857408	Burtreeford	J L Durkin
03/06/99	NY8541	Burtreeford	J L Durkin
_			McCutcheon
04-Jul-97	NY8235	Coldberry End	D.E.
21-May-	NY8153		A & G
08	3037	Cow Green	Young
09/07/00		Widdybank, SE	M Atkinson
	NY818298	of exclosure	
09/07/00	NY817294	Red Sike	M Atkinson
1995	NY8145	Widdybank/	Stephen
	3026	Cow Green	Willis
	NY813303		
21-May-	NY8171	Cow Green	A & G
08	2968	Exclosure	Young
22/06/05	NY810309	Cow Green	iSpot
			Mark
21/07/10	NY8130	Cow Green	Woods
			1 & C
02-Jul-06	NY8328	Cronkley Fell	O'Reilly
18/06/06	NY8428	Cronkley Fell	CNFC
			Wild
22-Jun-		Cronkley Fell	Flower
05	NY842283	exclosure	Society
01/08/00	NY8236	Great Stony Hill	Schober M
		Greenfoot	
		Quarry LWS	Stobbs, J.
2002	NY983391	3.54	et al.
21/08/10	NY823434	Killhope	A McLay
24/05/09	NY8143	Killhope	J L Durkin
		Killhope Wheel	Buchanan,
1991	NY826430	LWS 3.6	РТ
			Richard
			Friend and
	• • • • • • •	Ashgill Head	Lizzie
31/08/15	NY808353	mine	Maddison
40/00/00		Lady's Rake	
18/08/09	NY806341	Mine	J O'Reilly
		Low Harperley	John Liam
01-Jul-04	NZ1134	riverside	Durkin
1990	NY8024	Mickle Fell top	English
	NY8124		Nature
	NY8224		
		Middlehope	
27-Jul-09	NY9039	Burn	Andy Mclay

	NY8749		
09-Jul-05	3899	Newhouse	Jane Young
		Newhouse to	
		Middlehope	
		Road Verge	Stobbs, J.
2002	NY8840	LWS 3.56	et al.
			Natural
2009	NY809333	Rough Hill	England
24/05/09	NY8342	Killhope	J L Durkin
11/05/09	NY880389	East Blackdene	CNFC
			McCutcheon
10/08/96	NY957482	Ramshaw	D.E.
21-May-	NY8166		A & G
08	2943	Red Sike	Young
01/06/96	NY9038	Slit Wood	GGG
13/12/12	NY905391	Slit Wood	Alison Hiles
		Ramshaw, old	A & G
18/05/05	NY956483	quarry	Young
		Eggleston	JW
15/06/96	NZ005285	Common	Aitchison
		Witton-le-Wear	
		SSSI meadow	
24-Aug-		alongside rly	John Liam
06	NZ168310	embankment	Durkin
		Wolsingham	
		River Gravels	Valerie
Nov-90	NZ0637	LWS 3.10	Standen



#### Muscari neglectum Grape Hyacinth

National StatusVulnerableCounty StatusHortal

Occasionally well established, usually near houses. Some records may be other *Muscari* taxa.

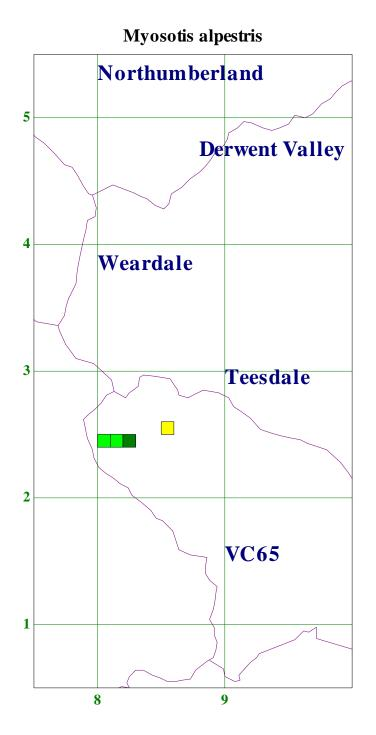
#### *Myosotis alpestris* Alpine Forget-me-not

National Status	Near Threatened
County Status	Rare

All of the sites are south of the Tees, on Mickle Fell (vc65) at 700 to 1180 metres.

		Mickle Fell	
1990	NY8024	top	English Nature
			Rod Corner,
July		Mickle Fell	Jeremy Roberts,
2005	NY8224	top	Linda Robinson
1989	NY811246	Mickle Fell	Findlay, I.
1993	NY827244	Mickle Fell	Findlay, I.

**Conservation**- All of the sites are in the VC65 part of the Upper Teesdale National Nature Reserve.

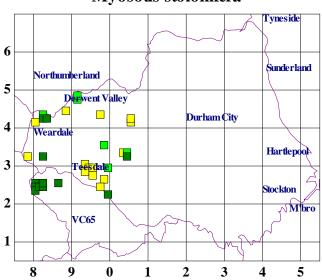


# Myosotis stolonifera Pale Forget-me-not

National Status	Scarce
County Status	Scarce

Flushed fellsides in Teesdale, Weardale and the Derwent Valley.

		1	
23/06/06	NY801248	Mickle Fell	Robson,
	NY802240		Craig
	NY809237		
	NY809243		
	NY815244		
	NY823244		
	NY823250		
	NY823251		
19/06/06	NY8025	Mickle Fell	Robson, C
		Bleabeck	Robson,
18/06/06	NY8625	Grains	Craig
			McCutcheon,
09-Jul-97	NY983356	Catterick Moss	D.E.
		Eggleshope	McCutcheon
09-Jul-97	NY993296	Beck	D.E.
		Forest-in-	Natural
2009	NY822325	Teesdale	England
			Burnip, M,
		Hardberry	Horsley, E,
		Farm, near	Jackson, J,
29-Jul-87	NY938280	stream.	Peacock, H.
08-Jul-97	NY823434	Killhope	McCutcheon,
			D.E.
24/05/09	NY8242	Killhope	J L Durkin
24/05/09	NY8342	Killhope	J L Durkin
			McCutcheon,
23/08/91	NY919472	Nookton Burn	D.E.
24/08/91	NY9148	Nookton Fell	GGG
03/07/11	NY044328	North Grain	A McLay
		Beck	
27-Jun-	NY992224	Romaldkirk,	K Bowie, K
02		North of Beer	Cunning-
		Beck, south	ham, F Daly,
		verge	J Durkin.



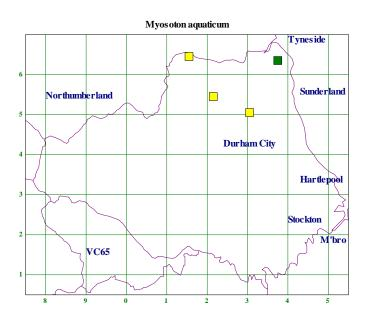
# Myosotis stolonifera

## Myosoton aquaticum Water Chickweed

National Status	None
County Status	Rare

There is only one current site for this species, which is close to its northern limit here.

3/05/67	NZ157649	<b>Ryton Willows</b>	Graham, Rev
		Gut Pond	G.G.
14/04/77	NZ215549	<b>River Team at</b>	Graham, Rev
		Beamish Hall	G.G.
29/09/05	NZ373633	Temple Park	Andy Mclay
		East	



#### *Myriophyllum verticillatum* Whorled Water-Milfoil

National StatusVulnerableCounty StatusRare

Recorded from Ryton Willows. Known from north of the Tyne here for many years.

04/10/12	NZ157649	Ryton Willows	David
		SSSI, Gut Pond	Shimwell

#### Neotinea ustulata Burnt Orchid

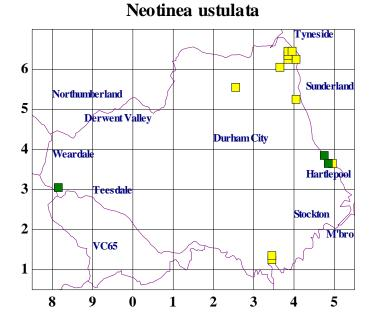
National Status	Endangered
County Status	Rare

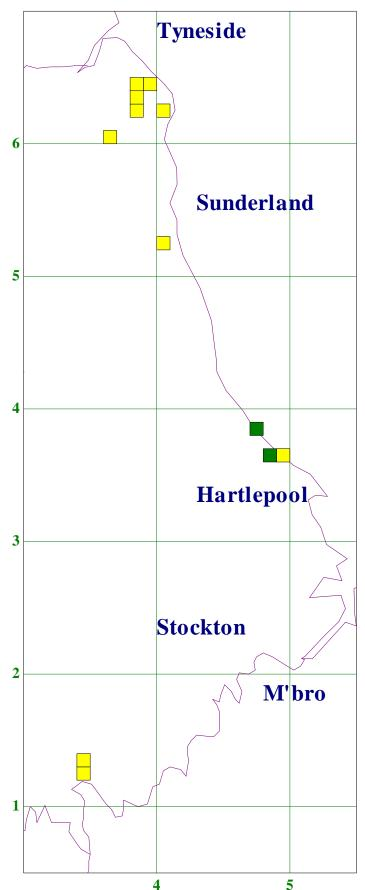
Formerly quite widespread, though always sparse, on the magnesian limestone and now reduced to the southernmost part of its former coastal range.

Hart Warren Golf Course, at several locations on the edge of the dunes.

There is also a recent record from Widdybank in Upper Teesdale

		Hart	
31/05/06	NZ489364	Warren	CNFC
		Hart	
		Warren	
		edge of	
07/06/06	NZ489365	golf course	McKay, Dr M
02/06/04	NY81513064	Widdybank	C Metherell





#### Neotinea ustulata

#### Neottia nidus-avis Bird's Nest Orchid

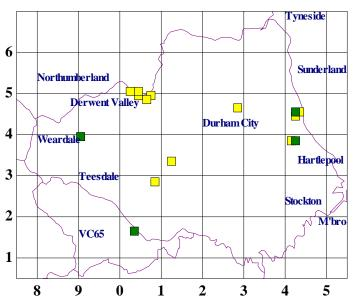
National Status Near Threatened County Status Rare

Rare (<25 flower spikes in all) and sparse in beech and yew stands in the coastal denes, and in oak woodlands in the Derwent Gorge area. The Deepdale (VC65) site is amongst Water Avens under ash/hazel.

All of the sites have less than ten flowering spikes each year.

Only seen recently at Castle Eden Dene, Hawthorn Dene, Slit Wood and Deepdale.

**Conservation**- Castle Eden Dene is a National Nature Reserve, Hawthorn Dene an SSSI, and Deepdale a LWS.



15 Jun 2011	NZ42886 45422	Hawthorn Dene	Peter Wilkinson
June 1997	NZ4291 4543	Hawthorn Dene	A and M White
09/06/98	NZ427389	Castle Eden Dene	J L Durkin
1979	NZ418387	Castle Eden Dene	Graham et al
14 Jun 2003	NZ42554 38964	Castle Eden Dene	J L Durkin
06 Aug 1974	NZ121330	North Carr Wood	Burnip, M.
2015	NY906390	Slit Wood	Falgunee Sarker
1975	NZ063487	Low Horsleyhope	Graham et al
06/05/1973	NZ04NE	Sneap	Swan, Prof G.A.
Aug 1983	NZ072497	Bog Wood <i>,</i> Healeyfield	Lowe, M.R.
28/06/2015	NZ03217 16366	Deepdale Wood	J L Durkin



#### Neottia nidus-avis

#### *Nardus stricta* Mat Grass

English StatusNear ThreatenedCounty StatusCommon/no decline

This species is declining in England, but at a much slower rate in County Durham. Sites are too many to list.

Nepeta catariaCat-mintNational StatusVulnerableCounty StatusRare

Jun 1973 NZ411558 Hendon Railway Hall, Mr D.

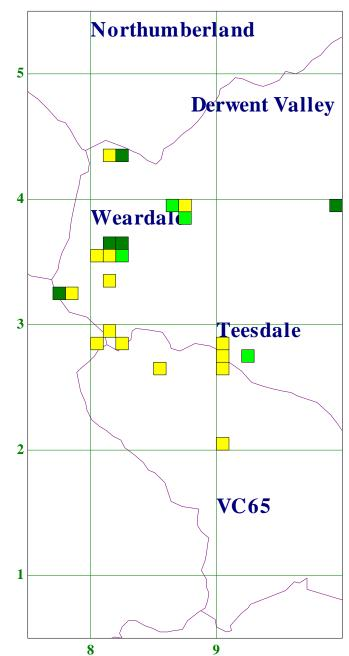
#### Noccaea caerulescens Alpine Penny Cress

National Status	Scarce
County Status	Scarce

On limestone soils with lead mining spoil in upper Teesdale and upper Weardale.

			Richard
			Friend and
		Ashgill Head	Lizzie
31/08/15	NY808353	mine	Maddison
		Blackdene	
		Mine Railway	Valerie
Jul-91	NY867390	LWS 3.02	Standen
		Bridge End	
		Railway,	
		St. John's	
		Chapel LWS	Valerie
Jul-91	NY879384	3.03	Standen
08-Aug-			McCutcheon
97	NY829359	Coldberry End	D.E.
		Crookburn	Robson,
13/06/06	NY779327	Foot	Craig
09-Jun-	NY8178	Great Stony	Robson,
06	3637	Hill	Craig
	NY8219		
	3639		
21/08/10	NY823434	Killhope	A McLay
		Killhope Wheel	Buchanan,
1991	NY826430	LWS 3.6	РТ
11-Jul-87	NY924274	Newbiggin	Burnip, M.
18/10/97	NY924275	Newbiggin	Sykes, M.
25/05/00	NY9939	Stanhope	Moses, G W

**Conservation**- Some of the sites are in the Upper Teesdale National Nature Reserve.



Noccaea caerulescens

#### *Nymphoides peltata* Fringed Water Lily

National StatusScarceCounty StatusScarce, planted

Sometimes established in large numbers, though rarely persisting for long, for example at James Steel Park, Stargate Pools, Croxdale Hall, Wynyard, Brasside and Van Mildert College.

#### *Oenanthe lachenalii* Parsley Water Dropwort

National Status
English Status
County Status

Least Concern Near Threatened Rare

18 Sep 1974	NZ432430	Horden Dene	Burns, Mrs M.
30 Jul 2000	NZ5228	Seaton Sands	DTNFC

#### *Oenanthe aquatica* Fine-leaved Water Dropwort

National Status None County Status Rare

For many years known only from the Butterby SSSI, where it is abundant, but found by Jonathan Shanklin on the other side of the River Wear in 2014.

21 Jun 2011	NZ277387 NZ276386 NZ276387 NZ276388	Butterby Oxbow SSSI	JLDurkin
21/08/14	NZ2792 4046	Houghall	Jonathan Shanklin

#### *Oenanthe fistulosa* Tubular Water Dropwort

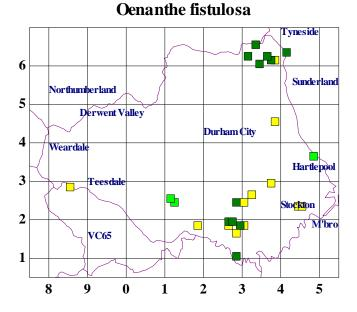
National Status	Vulnerable
English Status	Vulnerable
County Status	Scarce

In marshy places, banks of ponds and ditches, wet ridge-and-furrow pasture.

There are three centres of distribution, South Tyneside, the Skerne catchment, and Cockfield Fell. Plants from Boldon Flats LWS were

transplanted to newly created wetlands nearby in South Tyneside in the 1990s, and are now well established.

Conservation- Hell Kettles is an SSSI. Part of the Boldon Flats population is within the Boldon Pastures SSSI, the rest is in a South Tyneside Council Local Wildlife Site.



17-Sep- 07	NZ285240	Aycliffe Nature Park	Clare O'Reilly
06/09/07	NZ378615	Boldon Flats	J O'Reilly
1995	NZ378614	Boldon Flats	Durkin, J.
2010	NZ26898	Burtree Gate	Wildflower
	19032	Marsh	Ark
2010	NZ27739	Coatham	Wildflower
	19693	Grange Marsh	Ark
2010	NZ27776	Coatham	Wildflower
	19526	Grange Marsh	Ark
30-Aug-	NZ117254	Cockfield Fell	GG and P S
99	NZ126248		Graham
	NZ117254		

24/08/10	NZ1818	Headlam	Moses G W
		Hell Kettles	Sarker,
04/07/15	NZ281108	SSSI	Falgunee
		Hells Kettles,	Sarker,
01/08/09	NZ280109	Double Kettle	Falgunee
June		Monkton Fell	John Liam
2013	NZ319624	pond	Durkin
		Mount Pleasant	Clare
22/07/10	NZ340608	Marsh	O'Reilly
		Mount Pleasant	Clare
04/09/07	NZ340609	Marsh	O'Reilly
		Straker Street	John Liam
14/06/13	NZ338650	Pond, Jarrow	Durkin
06/09/07	NZ366622	Tilesheds	J O'Reilly
			Julia
22/06/10	NZ367621	Tilesheds	Quinonez
		Whitburn	
06/09/07	NZ418633	Point	J O'Reilly
12/07/10	NZ412633	Whitburn	John
		Point	O'Reilly

#### Ophrys insectifera

#### Fly Orchid

National Status	Vulnerable
County Status	Rare

In open woodland in the coastal denes. There are no recent records.

#### Conservation

Castle Eden Dene is a National Nature Reserve. Hawthorn Dene is an SSSI.

1982	NZ4138	Castle Eden	GGG
1953	NZ4245	Hawthorn Dene	Unknown

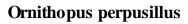
#### Ornithopus perpusillus

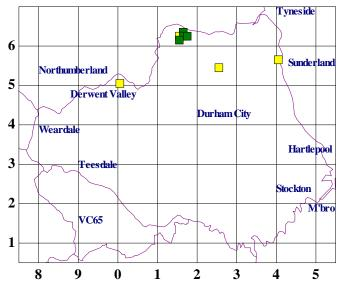
**Bird's Foot** 

National Status None County Status Scarce, declining.

All modern records are from the "sand quarry grasslands" in the Blaydon-Ryton area, where this species is part of a small suite of scarce species restricted to this part of the county.

		Darlau Durn	
		Barlow Burn,	
30-May-04	NZ1561	east	McLay, A
		Blaydon	
26/08/10	NZ170629	Burn LNR	McLay, A
		Blaydon	A Mclay & B
15-Jul-07	NZ163625	Quarry	Pollinger
		Path Head	
08-Oct-10	NZ1663	Quarry	J L Durkin
20/06/11	NZ167629	Stargate	A McLay
18-May-98	NZ163633	Stargate	Young, G.
		Stargate	
09-Apr-07	NZ1663	Pond	Andy Mclay





#### Ononis spinose **Spiny Restharrow**

**English Status** Near Threatened **County Status** 

Common/no decline

This species is declining in England, but at a much slower rate in County Durham. Sites are too many to list.

Orobanche alba

**Thyme Broomrape** 

National Status Scarce County Status Extinct

#### NZ92

"Yorkshire" side of the Tees, vc65, 1941, F.A. Lees.

No recent records.

Orobanche hederae Ivy Broomrape National Status Vulnerable County Status Extinct hortal

Appeared as a casual on ivy in the garden of Professor J W H Harrison at Birtley.

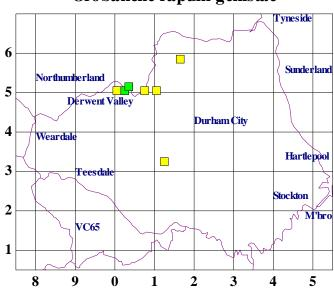
No recent records.

#### Orobanche rapum-genistae Greater Broomrape

National Status	Near Threatened
County Status	Rare, perhaps extinct

The two most recent records are probably the same site. Not seen recently.

1992	NZ0250	Burnhope Burn	Rob Strachan
11/08/99	NZ0351	Roger Hill, near Derwent Reservoir	Terry Coult



# Orobanche rapum-genistae

#### Osmunda regalis

**Royal Fern** 

National Staus County Status None Rare

Rare but surviving at South Burn Wood, reintroduced at Lintzford and introduced at Washington Waterfowl Park.

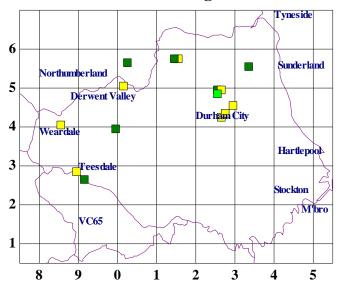
18 Jun 2006	NZ146576	Lintzford Wood	McLay, A
17 Sep 2009	NZ3355	Washington Waterfowl Trust	John Liam Durkin
20 Sep 1974	NZ255491	NE side of South Burn	Wheeler, Dr B.D.
16 Jul 1998	NZ254489	South Burn Wood	John Liam Durkin
17 Jul 2001	NZ254490	South Burn Wood	John Liam Durkin
05/07/15	NY996397	Ashes Quarry	Weardale Naturalists
2015	NY912261	Fairy Glen (VC65)	Linda Robinson

#### Oxalis acetosella Wood Sorrel

English Status County Status Near Threatened Common/no decline

This species is declining in England, but at a much slower rate in County Durham. Sites are too many to list.

#### Osmunda regalis



#### Papaver argemone

#### Prickly Poppy

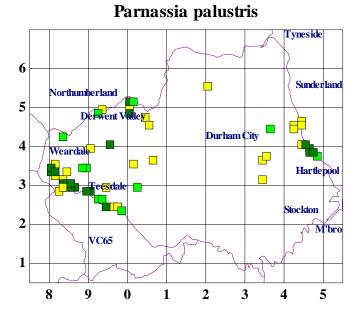
English Status	Endangered
County Status	Rare casual

		Tursdale	
		Junction	John
31-Jul-05	NZ300357	arable field	O'Reilly

#### *Parnassia palustris* Grass of Parnassus

English Status	Vulnerable
County Status	Occasional

Declining on the Magnesian Limestone at a greater rate than on the Permian. Many recent records are in Upper Teesdale, by John O'Reilly..



	NY80717		
18-Aug-09	34064	Comber Hill	John O'Reilly
	NY80933	South of Hill	
18-Aug-09	33858	End	John O'Reilly
	NY81087	South of Hill	
18-Aug-09	33742	End	John O'Reilly
	NY81393	South of	
18-Aug-09	33404	Clover Yard	John O'Reilly
	NY81414	South of	
18-Aug-09	33412	Clover Yard	John O'Reilly
		Killhope	
Sep-96	NY833424	Bank	Heney. S.
		Widdybank	John & Clare
28-Jun-08	NY840300	Pasture	O'Reilly
	NY839309		
	NY840309	along Sand	
12-Aug-09	NY841309	Sike	John O'Reilly
	NY84210		
04-Jul-09	30970	Sand Sike	John O'Reilly
	NY84338		
08-Jul-09	30938	Sand Sike	John O'Reilly
	NY84382		
04-Jul-09	30922	Sand Sike	John O'Reilly
30-Jun-06	NY844298	Cetry Bank	Wood, D and

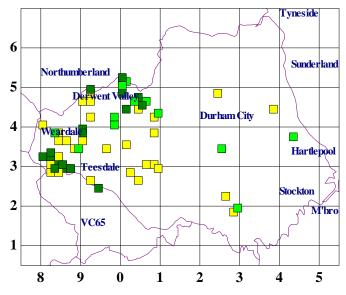
			Woods, M
		allotment	
		SW of Sayer	
07-Aug-09	NY850300	Hill	John O'Reilly
		Harwood	John Liam
Aug-08	NY8529	Beck	Durkin
		S of Saur Hill	
07-Aug-09	NY855300	Bridge	John O'Reilly
07-Aug-10	NY860296	Haugh Hill	Andy Mclay
		River Tees,	
		up-river of	Ann &
		Cronkley	Gordon
12-Jul-06	NY8629	Bridge	Young
		Swinhope	Valerie
08-Sep-90	NY894346	Moor CWS	Standen
17-Jul-93	NY9326	Dent Bank	Graham G.G.
		Castleberry	
01-Jun-91	NY94J	Cleugh	Graham G.G.
		Stanhope	Ann &
		Burn, N of	Gordon
31-Jul-02	NY9841	stone bridge	Young
		Egglesburn	
		Shingle Bank	Valerie
1992	NY983237	CWS	Standen
		Harehope	Angel, J and
31-Aug-12	NZ0048	Burn	Horsley, A
07-Aug-12	NZ009518	Pow Hill Bog	Amy Christie
		Hamsterley	Valerie
Feb-92	NZ029298	Forest CWS	Standen
		Hisehope	English
1988	NZ0447	Burn SSSI	Nature
Jul-98	NZ363443	Pig Hill	Coles, A.
		Castle Eden	
23-Jun-90	NZ4540	Dene Mouth	Mitchell,D.N.
			CM Port, D
21 6 07		Hart Warren	Mitchell, R
21-Sep-07	NZ459402	Hart Warren SSSI	
21-Sep-07	NZ459402		Mitchell, R
21-Sep-07	NZ459402	SSSI	Mitchell, R
21-Sep-07 16-Jul-14	NZ459402 NZ465395	SSSI Blackhall	Mitchell, R
		SSSI Blackhall Rocks, Blue	Mitchell, R Jackson
		SSSI Blackhall Rocks, Blue	Mitchell, R Jackson Ruth Jackson
16-Jul-14	NZ465395	SSSI Blackhall Rocks, Blue House Gill	Mitchell, R Jackson Ruth Jackson Richard

#### Pedicularis palustris Marsh lousewort

**English Status County Status** 

Vulnerable Occasional, declining

**Pedicularis** palustris



S of Force John O'Reilly 19-Jun-09 NY821333 Foot Meadow N of Marshes 28-May-09 NY822327 Gill John O'Reilly Widdybank Jeremy 2008 NY837299 Fell Roberts Stoney Hill & Herdship 03-Jul-09 **NY83B** farms John O'Reilly Widdybank 28-Jun-08 NY840300 Pasture J & C O'Reilly Wood, D and Langdon 30-Jun-06 NY8530 Beck Woods, M along stream in meadow s S of Wat 20-Jun-08 NY865293 Garth John O'Reilly Forest-In-NY8729 Teesdale John O'Reilly 20-Jun-08 Middlehope 27-Jul-09 NY9039 Burn Andy Mclay 29-Sep-05 NY922496 **Red Braes**, J L Durkin 28-May-07 **NY93E** Slit Wood A & G Young Burnhope McCutcheon, 05-Sep-98 NY9840 Burn D.E. **Stanhope** Burn, N of NY986427 stone bridge Young, G. 31-Jul-02 Harehope Angel, J and 31-Aug-12 NZ0048 Burn Horsley, A Pow Hill 31-Aug-11 NZ0052 Heath J L Durkin Pow Hill 02-Aug-00 NZ0151 **Country Park** Young, G. Hunter House NZ007522 Plantation J L Durkin 31-Aug-11 Waskerley **Reservoir:** 27-Jul-10 NZ016442 **Shield Green** Andy Mclay **Round Hill** Mccutcheon, 15-Jul-97 NZ0346 Bog D.E. 06-May-11 **Andy Mclay** NZ042474 **Seavy Sike** Coles, Mr A. 21-Jun-98 NZ042477 **Hise Hope** 06-May-11 Goldhill Edge NZ047472 **Andy Mclay** Nanny Mayer's NZ058459 **Railway LWS** Aug-11 **J L Durkin** Cow Plantation Robson, 1996 NZ257348 **CWS** Terry **Redcar Field** 21-Jul-98 SSSI DTNFC NZ292198 Jul-95 NZ434370 Hulam Fen Sutcliffe, M.

# Pedicularis sylvatica Lousewort

English StatusVulnerableCounty StatusOccasional, declining

Гyneside 6 Sunderland Northumberland 5 Derwent V Durham City 4 Hartlepool 3 ⊢∎ eesdale Stoc kton 2 N M bro VC65 1 9 0 5 8 1 2 3 4

**Pedicularis sylvatica** 

21/08/10 NY823434 Killhope Andy Mclay 13-Jul-08 Widdybank NY8329 Simpson, G. Farm 29-Jun-11 NY8338 Burnhope Andy Mclay Moor 2009 John O'Reilly NY83G Lingy Hill, **Marshes Gill** & Stoney Hill farms 19-Jun-09 NY83K John O'Reilly Sayer Hill & **Intake farms** 16-Jun-06 NY83Q Underhurth John O'Reilly 13-Jul-09 NY8338 Far High Baines, House Miriam and NY840382 Meadows **Amy Christie** SSSI 30-Jun-06 **Cetry Bank** Wood, D and NY844298 Woods, M 27-Jun-07 Yeal Hill NY8728 John O'Reilly 13-Jun-09 NY9028 **Bowlees** DTNFC 23-Jul-08 **Field Head** J O'Reilly & NY9137 **Fiona Corby** McCutcheon, 1997 NY9337 Westernhope D.E. 25-Jul-98 A & G Young NY94SE Stanhope Burn, N of stone bridge 13-Jun-96 NY983509 **Ruffside** Graham G.G. 08-Jul-00 NY982508 Ruffside Andy McLay 31/08/12 NZ0048 Harehope Angel, J and **Burn** Horsley, A 12-Jul-10 NZ0148 Harehope Andy Mclay **Burn** 21-Apr-07 NZ03V Hamsterley John O'Reilly Forest 21-Jun-98 NZ044486 Coles, A. **Hise Hope** Stobbs, J. Jun-95 NZ058464 Middles West CWS 02-Jul-99 NZ05A Pow Hill Young, G. **Country Park** 23-Jun-08 NZ071421 Tunstall Andy Mclay Reservoir A McLay, B 01-Jun-11 NZ1161 The Guards Pollinger 14-Jun-10 NZ1257 **Tongue Burn** J L Durkin Meadows Ramshaw DTNFC 15-Jul-06 **NZ12N** area 15-Jul-06 NZ12T DTNFC Spring Gardens area 04-Jun-11 NZ1859 **Owlet Hill Andy Mclay** 2011 Richard NZ388455 South Hetton SSSI Hockin

#### Persicaria minor Small Water Pepper

## National Status Vulnera County Status probabl

Vulnerable probably extinct

Marshy places.

18-Jun-94	NZ2945	Brasside Pond	NNU

Phleum arenarium

Sand Cat's Tail

National Status English Status County Status None Near Threatened Scarce, declining.

27/06/13	NZ5328	North Gare sands	Cleveland Naturalists
09/05/07	NZ5356 2818 NZ5372 2822	North Gare sands	A & G Young
	NZ5384 2830 NZ5369 2846	-	
1988	NZ5370 2839 NZ5290 2910	Seaton Dunes and Common	Radley, G.P.

#### *Persicaria mitis* Tasteless Water-Pepper

#### National Status Vulnerable County Status Rare

Marshy places.

Plentiful in a swampy field near Beamish 1952 Professor J W H Harrison. Wet hollows in field next to Pockerley Pond SSSI, probably the same site, John Durkin.

		Near Pockerley	John Liam
31-Jul-05	NZ222554	Farm Pond	Durkin

#### Pilularia globulifera

Pillwort

National StatusNear ThreatenedCounty StatusExtinct or doubtful

No recent records.

#### Pinguicula vulgaris

**Butterwort** 

**English Status** Vulnerable County Status

There are too many sites to list (90). This plant has three habitats in the county. Most of its sites are on wet ground and thin soils in the Pennines, with a smaller number on wet, thin Magnesian limestone soils. The most northerly site is at Chopwell Crags, where it grows on wet vertical riverbank tufa.



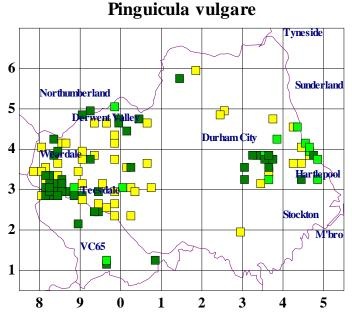
Scots Pine

National Status County Status

Scarce Frequent, planted

Sub-fossil Scots Pine remains are frequent in peat in the upper Derwent Valley, creating speculation that the occasional moorland pines could be native. However, they are almost certainly planted or self-seeded from planted trees. The photo shows Feldon Burn, where there are occasional Scots Pines in birch/rowan/juniper stands.





#### Plantago media **Hoary Plantain**

**English Status** County Status

Near Threatened Common/no decline

This species is declining in England, but at a much slower rate in County Durham. Sites are too many to list.

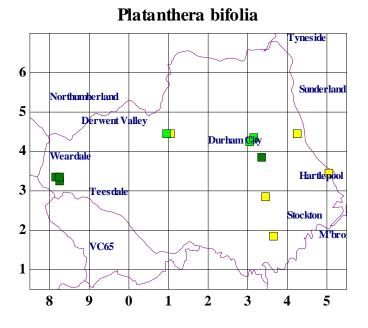
### *Platanthera bifolia* Lesser Butterfly Orchid

National Status Vulnerable County Status Rare

Heathy pastures.

Probably gone from Broomside Scrambles.

		Between	
		Force Foot	John
12/08/09	NY8187833540	and Rigg Side	O'Reilly
02/07/09	NY8225433476	Force Foot	John
	NY8224533518	meadow	O'Reilly
		Lingy Hill,	
		Marshes Gill	
		& Stoney Hill	John
2009	NY8232	farms	O'Reilly
			Alison
24/07/08	NY331384	Cassop Vale	Hiles
		Butsfield &	
		Quick Burn	Valerie
Aug-90	NZ0944	LWS 1.13,	Standen
		Broomside	Graham,
16/06/95	NZ3143	Scrambles	Rev G.G.



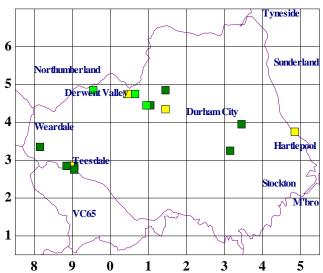
#### Platanthera chlorantha Greater Butterfly Orchid

National StatusNear ThreatenedCounty StatusScarce

In meadows and pastures on base rich soil. The Riggside site had three to four hundred flowers in 2014.

		Riggside,	
04/07/14	NY819334	Harwood	BSBI trip
04/07/14	101813334	Riggside,	взытир
04/07/14	NY818334	Harwood	BSBI trip
04/07/14	111010334		взы пр
04/07/14		Riggside,	
04/07/14	NY818335	Harwood	BSBI trip
04/07/44	NV040225	Riggside,	
04/07/14	NY819335	Harwood	BSBI trip
04/07/44		Riggside,	
	NY818336	Harwood	BSBI trip
	NY901279	Winch Bridge	Coles, A.
16-Jul-02	NY9027	West Farm	Schober M
		Bowlees	
		Pasture LWS	
28/06/06	NY90752835	6.11	M Atkinson
		Bowlees	
		Pasture LWS	
28/06/06	NY90752850	6.11	M Atkinson
		Bolt's Burn,	Valerie
		Ramshaw,	Standen and
Aug-97	NY9548	LWS 3.48	G Batey
		Horsleyhope	
		Mill Meadow	Valerie
Aug-91	NZ064474	LWS 1.7	Standen
		Byerleyhouse	Keith
21/06/06	NZ10634430	Wood	Cunningham
10-Jun-		Hurbuck	
05	NZ143481	Meadow	A & G Young
		Lanchester	Ann &
15-Jun-		Way, North	Gordon
05	NZ149480	side of track	Young
		Thrislington,	
10/06/07	NZ31923265	comp'ment 6	A & G Young
			M Appleby,
		A181, Signing	P Hannaby,
		ATOT, Signing	i nannaby,
15-Jun-		Bank, central	A Lees and

# Platanthera chlorantha





#### Polemonium caeruleum Jacob's Ladder

National Status	Nationally Rare
County Status	Scarce, hortal

Hortal, established for some time along the River Wear, and at Castle Eden Dene. Widespread as a casual hortal.

There are native sites in Northumberland, so the old record "Meadows above the road near the High Force Inn" 1895 F J Hanbury (BM) is interesting.

### Polygala amarella

#### Dwarf Milkwort

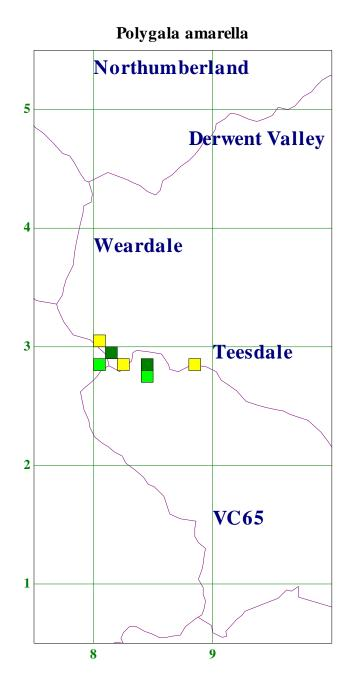
National Status	Endangered
English status	Endangered
County Status	Rare

"Sugar limestone" soils on Widdybank and Cronkley Fells.

**Conservation**- All of the sites are in the Upper Teesdale National Nature Reserve.

2007	NY817294	Widdybank Fell	Bradshaw M
Sep-91	NY817298	Widdybank Fell	White, A.
2007	NY842283	Cronkley Fell	Bradshaw M
1994	NY841279	Cronkley Fell	Findlay, I.
1994	NY841281	Cronkley Fell	Findlay, I.
22/06/99	NY842283	Cronkley Fell	Jones,
		exclosure	Vincent





#### Polystichum lonchitis Holly Fern

National Status	Vulnerable
County Status	Rare

Limestone outcrops at Falcon Clints and Black Ark, Cronkley.

Populations were badly affected by collecting in the 19<sup>th</sup> century, and in 1920 G W Temperley and RBC found only five plants at Falcon Clints.

Currently there are about 25 plants in three groups at Falcon Clints. A fourth group, the westernmost, has died out in recent years. Most plants are long-established, but there are young ferns in the main site.

At Cronkley, there is possibly only one plant.

**Conservation**- All of the sites are in the Upper Teesdale National Nature Reserve.



		Falcon Clints, east limit of	
2011	NY8249828136	main site	J L Durkin
		Falcon Clints,	
		west limit of	
2011	NY8244828120	main site	J L Durkin
		Falcon Clints,	
2011	NY8232828111	rowan crag	J L Durkin
		Falcon Clints,	
2011	NY8226028102	spring crag	J L Durkin
		Falcon Clints,	
1998	NY8171628411	underhang	J L Durkin
			L Robinson
03/07/09	NY84522776	Black Ark	K J Walker
		"Cronkley	
28/01/75	NY843279	Scar"	L. Farrell



Rowan Crag



Main Falcon Clints site



Young plants at Falcon Clints

#### Potamogeton coloratus Fen Pondweed

National Status	Scarce
County Status	Extinct

Formerly at Hell Kettles SSSI, south of Darlington. There are many museum specimens.

There are no recent records.

All of the Potamogetons are poorly recorded in the county.

#### Potamogeton obtusifolius Blunt-leaved Pondweed

National Status County Status None Scarce, declining.

1995			Sunderland
	NZ328488	Joe's Pond	LWS records
01-Sep-10		Bradley Hall	
	NZ122631	Lake	J L Durkin
1986		Chester-le-	
	NZ278504	Street	GGG
20-Jun-80	NZ368313	Mill House	GGG
2011	NY990348	Bollihope	D. Shimwell
		reservoir	

#### Potamogeton lucens Shining Pondweed

National Status County Status None Possibly extinct

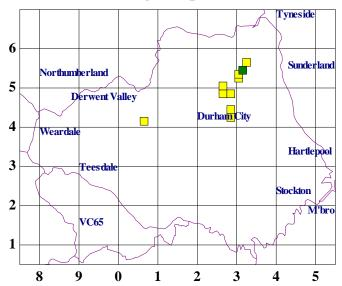
08 Jul 1975	NZ065407	Tunstall	Burnip, Mrs M.
		Reservoir	

#### Potamogeton perfoliatus Perfoliate Pondweed

National StatusNoneCounty StatusScarce, declining.

Jul-10		James Steel	
	NZ316540	Lake	J L Durkin
Jun-77	NZ35I	River Wear	Durham Flora
1977	NZ24X	River Wear	Holmes, Dr
	NZ24U		N.T.H.
	NZ25Q		
	NZ24Z		
	NZ35B		
1980			Wheeler, Dr
	NZ24W	River Wear	B.D.

#### Potamogeton perfoliatus



### Potamogeton praelongus Long-stalked Pondweed

National Status	Near Threatened
County Status	Extinct, doubtful

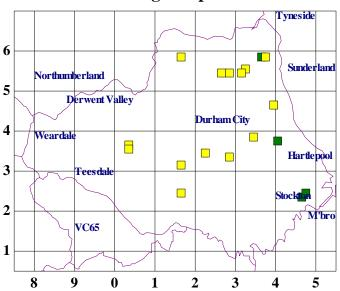
"Known (previously only) in the sub-fossil condition from Durham, now recorded from the River Wear" 1953, Professor J W H Harrison.

There is no specimen for this doubtful record.

#### Potamogeton pusillus Lesser Pondweed

National StatusNoneCounty StatusScarce, declining.

		Hesledon	Natural
1984	NZ3946	Moor East	England
Jul-10	NZ3658	Hylton Dene	J L Durkin
		Wellfield	
		Brick Ponds	Clare
19-Sep-07	NZ4037	Nos 4 & 5	O'Reilly



#### Potamogeton pusillus

#### Potentilla crantzii

**Alpine Cinquefoil** 

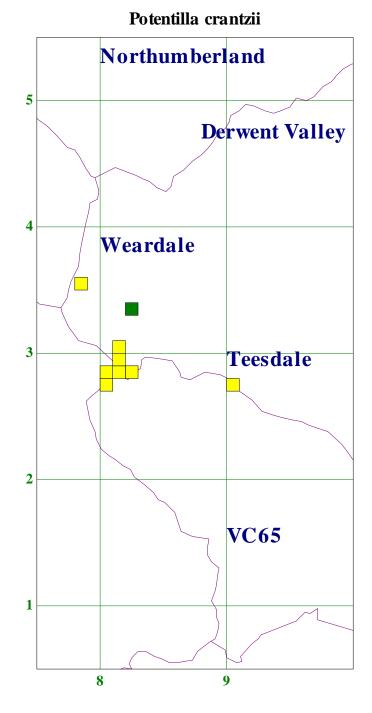
National Status Scarce County Status Rare

Limestone rock crevices in upper Teesdale.

Conservation- The sites are in the Upper Teesdale National Nature Reserve.

			Natural
2009	NY82253388	Harwood	England
18/06/79	NY904279	Winch Bridge	Blakemore J
		Tributary gill	
	NY82276	off Trough	
04/07/14	33895	Sike	BSBI trip
		Trough Sike	
04/07/14	NY82243395	cliff.	BSBI trip
03/08/09	NY826330	UT NNR unit	M Schober
		21 (Birk Sike)	





#### Potentilla erecta Tormentil

English Status County Status Near Threatened Common/no decline

This species is declining in England, but at a much slower rate in County Durham. Sites are too many to list.

# Potentilla fruticosa Shrubby Cinquefoil

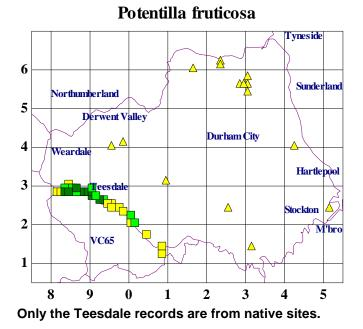
National Status	Near Threatened
County Status	Scarce

County Durham has a significant proportion of the national distribution of this species.

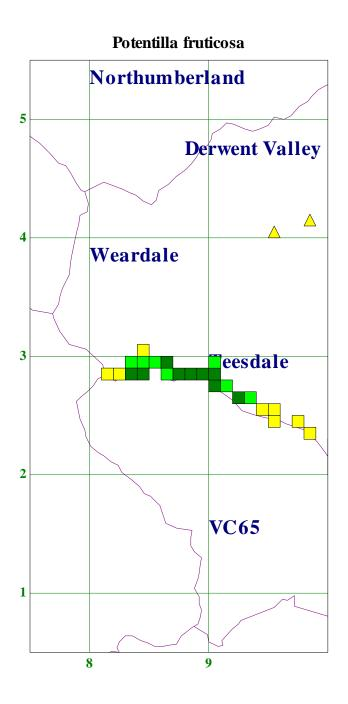
Along the banks of the Tees from Cauldron Snout to below Barnard Castle, as a native. It is a regular feature of gardens in upper Teesdale, and has been planted elsewhere, particularly in Washington.

**Conservation**- Many of the sites are in the Upper Teesdale Nature Reserve.





42/00/00	NIV/000000	D. L.	DINEO
13/06/09	NY903280	Bowlees	DTNFC
07/08/93	NY842299	Brock Holm	GGG
29/09/11	NY835290	Cronkley,	J L Durkin
	NY835291	south bank of	
	NY835292	Tees	
	NY835293		
	NY834289		
	NY834288		
	NY834287		
	NY8428		
09/09/13	NY835294	Cronkley, S	J L Durkin
	NY836294	bank of Tees	and SNH
24-Jul-93	NY870281	Cronkley Scar	GGG
17-Jul-93	NY933260	Dent Bank	GGG
17-Jul-93	NY933264	Dent Bank	GGG
24-Jul-93	NY865285	Dineholm Scar	GGG
27-Jul-93	NY864284	Dineholm Scar	GGG
1993	NZ000226	Great Wood	GGG
31-Jul-93	NY883285	High Force	GGG
	NY880283		
	NY881284	High Force, S	John Liam
24/10/13	NY883285	side of river	Durkin
	NY884285		
		Holwick Head	
31-Jul-93	NY886285	Bridge	GGG
		Meadow on W	
		bank of Tees, N	
		of Cronkley	
15-Jul-08	NY8629	Farm	Fiona Corby
25-Sep-		Near Shipley	
93	NZ013206	Wood	GGG
24/10/13	NY903278	Winch Bridge	J L Durkin
	NY836295	Raven Scar	GGG
1993		River Tees	
1993			
		banks, High	
1993 Jul-06	NY871281	banks, High Force Quarry	J L Durkin
Jul-06		banks, High Force Quarry River Tees,	
	NY871281 NY925265	banks, High Force Quarry River Tees, VC65	J L Durkin J L Durkin
Jul-06		banks, High Force Quarry River Tees, VC65 River Tees,	J L Durkin
Jul-06 Aug-07	NY925265	banks, High Force Quarry River Tees, VC65 River Tees, upstream of	J L Durkin John Liam
Jul-06		banks, High Force Quarry River Tees, VC65 River Tees, upstream of Winch Bridge	J L Durkin John Liam Durkin
Jul-06 Aug-07 24/10/13	NY925265 NY893282	banks, High Force Quarry River Tees, VC65 River Tees, upstream of Winch Bridge Broadley's	J L Durkin John Liam
Jul-06 Aug-07	NY925265	banks, High Force Quarry River Tees, VC65 River Tees, upstream of Winch Bridge Broadley's Gate	J L Durkin John Liam Durkin GGG
Jul-06 Aug-07 24/10/13 16/07/93	NY925265 NY893282 NY904299	banks, High Force Quarry River Tees, VC65 River Tees, upstream of Winch Bridge Broadley's Gate Scoberry	J L Durkin John Liam Durkin
Jul-06 Aug-07 24/10/13 16/07/93 20/08/93	NY925265 NY893282 NY904299 NY910274	banks, High Force Quarry River Tees, VC65 River Tees, upstream of Winch Bridge Broadley's Gate Scoberry Bridge	J L Durkin John Liam Durkin GGG GGG
Jul-06 Aug-07 24/10/13 16/07/93 20/08/93 14/08/93	NY925265 NY893282 NY904299 NY910274 NY855295	banks, High Force Quarry River Tees, VC65 River Tees, upstream of Winch Bridge Broadley's Gate Scoberry Bridge Wheysike	J L Durkin John Liam Durkin GGG GGG GGG
Jul-06 Aug-07 24/10/13 16/07/93 20/08/93 14/08/93 14/08/93	NY925265 NY893282 NY904299 NY910274	banks, High Force Quarry River Tees, VC65 River Tees, upstream of Winch Bridge Broadley's Gate Scoberry Bridge Wheysike	J L Durkin John Liam Durkin GGG GGG GGG GGG
Jul-06 Aug-07 24/10/13 16/07/93 20/08/93 14/08/93	NY925265 NY893282 NY904299 NY910274 NY855295 NY856295 NY856295	banks, High Force Quarry River Tees, VC65 River Tees, upstream of Winch Bridge Broadley's Gate Scoberry Bridge Wheysike Wheysike Under Winch	J L Durkin John Liam Durkin GGG GGG GGG
Jul-06 Aug-07 24/10/13 16/07/93 20/08/93 14/08/93 14/08/93	NY925265 NY893282 NY904299 NY910274 NY855295 NY856295	banks, High Force Quarry River Tees, VC65 River Tees, upstream of Winch Bridge Broadley's Gate Scoberry Bridge Wheysike	J L Durkin John Liam Durkin GGG GGG GGG GGG
Jul-06 Aug-07 24/10/13 16/07/93 20/08/93 14/08/93 14/08/93 08/07/00	NY925265 NY893282 NY904299 NY910274 NY855295 NY856295 NY856295 NY9038 2790	banks, High Force Quarry River Tees, VC65 River Tees, upstream of Winch Bridge Broadley's Gate Scoberry Bridge Wheysike Wheysike Under Winch Bridge	J L Durkin John Liam Durkin GGG GGG GGG GGG M Atkinson
Jul-06 Aug-07 24/10/13 16/07/93 20/08/93 14/08/93 14/08/93	NY925265 NY893282 NY904299 NY910274 NY855295 NY856295 NY856295	banks, High Force Quarry River Tees, VC65 River Tees, upstream of Winch Bridge Broadley's Gate Scoberry Bridge Wheysike Wheysike Under Winch Bridge Winch Bridge	J L Durkin John Liam Durkin GGG GGG GGG GGG
Jul-06 Aug-07 24/10/13 16/07/93 20/08/93 14/08/93 14/08/93 08/07/00 31-Jul-93	NY925265 NY893282 NY904299 NY910274 NY855295 NY856295 NY856295 NY9038 2790 NY900282	banks, High Force Quarry River Tees, VC65 River Tees, upstream of Winch Bridge Broadley's Gate Scoberry Bridge Wheysike Wheysike Under Winch Bridge Winch Bridge Winch Bridge	J L Durkin John Liam Durkin GGG GGG GGG GGG M Atkinson GGG
Jul-06 Aug-07 24/10/13 16/07/93 20/08/93 14/08/93 14/08/93 08/07/00 31-Jul-93 2010	NY925265 NY893282 NY904299 NY904299 NY90274 NY855295 NY856295 NY856295 NY9038 2790 NY900282 NY900282	banks, High Force Quarry River Tees, VC65 River Tees, upstream of Winch Bridge Broadley's Gate Scoberry Bridge Wheysike Wheysike Under Winch Bridge Winch Bridge Winch Bridge Crags	J L Durkin John Liam Durkin GGG GGG GGG M Atkinson GGG J L Durkin
Jul-06 Aug-07 24/10/13 16/07/93 20/08/93 14/08/93 14/08/93 08/07/00 31-Jul-93 2010 1993	NY925265 NY893282 NY904299 NY910274 NY855295 NY856295 NY856295 NY9038 2790 NY900282	banks, High Force Quarry River Tees, VC65 River Tees, upstream of Winch Bridge Broadley's Gate Scoberry Bridge Wheysike Wheysike Under Winch Bridge Winch Bridge Winch Bridge Crags	J L Durkin John Liam Durkin GGG GGG GGG M Atkinson GGG J L Durkin GGG
Jul-06 Aug-07 24/10/13 16/07/93 16/07/93 20/08/93 14/08/93 14/08/93 08/07/00 31-Jul-93 2010	NY925265 NY893282 NY904299 NY904299 NY90274 NY855295 NY856295 NY856295 NY9038 2790 NY900282 NY900282	banks, High Force Quarry River Tees, VC65 River Tees, upstream of Winch Bridge Broadley's Gate Scoberry Bridge Wheysike Wheysike Under Winch Bridge Winch Bridge Winch Bridge Crags	J L Durkin John Liam Durkin GGG GGG GGG M Atkinson GGG J L Durkin



#### Potentilla tabernaemontani Spring Cinquefoil

National Status Scarce County Status Rare

A single large site, several patches on fixed dunes and adjacent brownfield land at Crimdon.

<mark>13/06/13</mark>		Crawcrook	<mark>JLD</mark>
			Cleveland Naturalists
31-May-06	NZ486367	Hart Warren	Field Club
		Hartlepool	Graham,
14-May-91	NZ489366	Golf Course	Rev G.G.
			Graham,
09-Aug-83	NZ491363	Hart Warren	Rev G G.

### Primula farinosa Bird's Eye Primrose

National Status	Vulnerable
County Status	Scarce

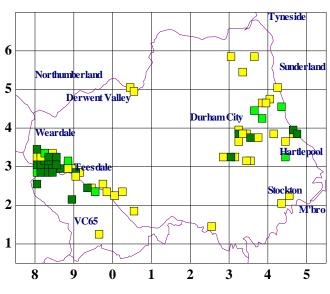
In short turf on damp basic soil, both in Upper Teesdale and on the magnesian limestone. Declining on the magnesian limestone. Formerly also in the Derwent Valley and near Darlington, but now extinct there.

County Durham has a significant proportion of the national distribution of this species.

**Conservation**- Most of the upland plants are in the Upper Teesdale National Nature Reserve. Almost all of the magnesian limestone populations are in the Durham Coast NNR, the Thrislington NNR or in SSSIs.



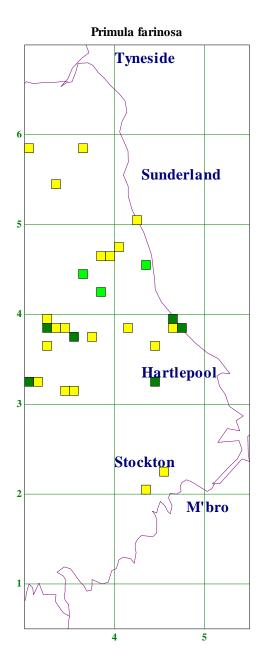
Birds Eye Primrose. Photo by Terry Coult



#### Primula farinosa

#### Magnesian Limestone Sites

		Beacon Hill,	
13/10/93	NZ441326	Elwick	C J Lowe
		Blackhall Rocks	A & G
28/05/03	NZ472386	coastal hollow	Young
			Ruth
16/07/14	NZ465395	Blue House Gill	Jackson
			Amanda
26/06/07	NZ326385	Cassop Vale	Hunter
28/05/90	NZ4738	Cross Gill area	Mitchell D
			English
1992	NZ365444	Pig Hill SSSI	Nature
			Alison
20/11/08	NZ300329	The Carrs	Hiles
12-Aug-		Town Kelloe	Hunter,
09	NZ352373	Bank SSSI	Amanda
		Tuthill Quarry	English
1994	NZ388429	SSSI	Nature

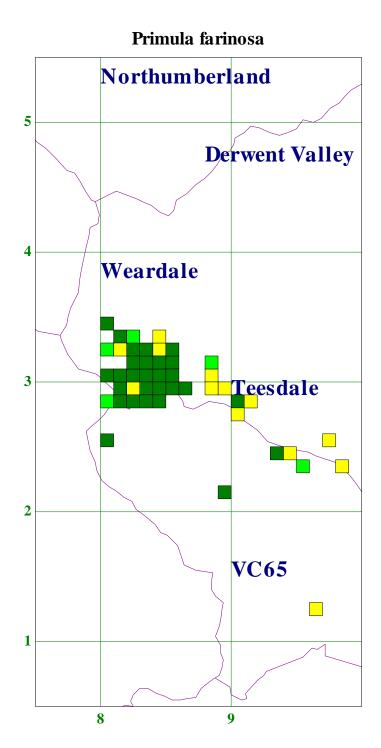


## Teesdale Sites VC66 only

	e Sites VC66 o		1
18/08/09	NY8076934032	Comber Hill	J O'Reilly
18/08/09	NY8064534082	Comber Hill	J O'Reilly
18/08/09		SE of Hill	
	NY8108733742	End	J O'Reilly
2009	NY811331	Herdship	Natural
	NY814333		England
	NY819335		
01-Jul-06	NY820281	Falcon	Wood D&
	NY8128	Clints	Woods M
19/08/11	NY8263028170	Falcon	J L Durkin
		Clints	
10/09/13	NY81513043	Slapestone	J L Durkin
	NY81503043	Sike	and SNH
	NY81503042		
		Slapestone	
19/08/11	NY81523044	Sike	J L Durkin
			Stephen
1995	NY81762985	Widdybank	Willis
		Widdybank	Jeremy
2008	NY837299	Pasture	Roberts
		Widdybank	Simpson,
13-Jul-08	NY839299	Farm	G.
		Harwood	
03-Jul-09	NY835317	Beck	Schober M
		Riggside,	
04/07/14	NY819334	Harwood	BSBI trip
		Riggside,	
04/07/14	NY818334	Harwood	BSBI trip
		Riggside,	
04/07/14	NY818335	Harwood	BSBI trip
		Riggside,	
04/07/14	NY819335	Harwood	BSBI trip
		Riggside,	
04/07/14	NY818336	Harwood	BSBI trip
18/08/09	NY8139333404	South of	John
	NY8141433412	Clover Yard	O'Reilly
	NY8139633312	1	
	NY8127633302		
19/08/11	NY81662943	Red Sike	J L Durkin
06/08/09	NY81703318	Black Hill	J O'Reilly
		NW of	John
06/08/09	NY821327	Marshes Gill	O'Reilly
28-May-		Meadow N of	John
09	NY822327	Marshes Gill	O'Reilly
25-Jul-09	NY8230832278	Pasture	John
		west of	O'Reilly
	NY8225732282	Binks House	
25-Jul-09	NY8233832616	Meadow NW	John
	NY8230832672	of Marshes	O'Reilly
	NY8229632688	Gill	

		Marshes Gill (Binks House	
		meadows) &	
		Greenhills	John
May-09	NY823318	farms	O'Reilly
2009		Forest-in-	Natural
	NY821320	Teesdale	England
2009	NY853310	Langdon	Natural
		Beck Side	England
	NY861295	Nr Cronkley	
		Bridge	Natural
2009		(VC66)	England
04/06/97	NY823333	Force Foot	Doug McCutcheon
25-Jul-09	NY8247931788	Pasture SW	John
	NY8248531798	of Binks	O'Reilly
	NY8241631758	House	
	NY8246431778		
	NY8242031736	]	
		E of Low	
		End bridge,	John
25-Jul-09	NY8274232400	north bank	O'Reilly
04-Jul-09	NY8292932674	Slack Sike	John
	NY8297932558	meadow	O'Reilly
04/05/91	NY8233	Harwood	Burnip, M
		Harwood	Natural
2009	NY82953243		England
20/06/00	NY8332	Harwood	Schober M
26-Jun-		Meadow SW	John
09	NY8355731838	of Greenhills	O'Reilly
12/08/09	NY8411730956	Along Sand	John
	NY8393130940	Sike	O'Reilly
	NY8389430952	-	
	NY8391630942		
	NY8412830954		
04-Jul-09	NY8418830968	Sand Sike	J O'Reilly
	NY8421430966		
	NY8439530962		
	NY8442230948	4	
	NY8434530928 NY8443630962	-	
		-	
2009	NY8436230926 NY843313	Langdor	Natural
2003	NY843313 NY843314	Langdon Beck	England
	111043314	High	J O'Reilly
07-Aug-		Combwell	JONEMY
07-Aug- 09	NY844318	Sike	
		Widdybank	Jeremy
2008	NY842301	Pasture	Roberts
		Widdybank	Jeremy
2008	NY847304	Pasture	Roberts
09/07/00	NY843299	Cetry Bank	M Atkinson
2009	NY848296	, Cetry Bank	Natural
2005	NY847296		England
	NY849298	1	
			1

	11/0 40004		
07-Aug-	NY848301	Allotment	John
09		SW of Sayer	O'Reilly
	NY850300	Hill	
19-Jun-		Hunter's	John
09	NY8528430484	Close Bank	O'Reilly
2009	NY849317	Near	
		Langdon	Natural
	NY847319	Beck	England
		Langdon	
Jun-99	NY849309	Beck	Coles, A.
		Langdon	
22/05/00	NY8532	Beck	Schober M
2009	NY853296	Whey Sike	Natural
	NY853297		England
	NY856294	-	
	NY851296		
	NY851298	-	
	NY850296	-	
07/08/09	NY851299	Whey Sike	J O'Reilly
	111051255	Bank in	Jonenny
		meadow	
		across beck	
		from	
		Langdon	
30-Jun-		Beck Side	John
09	NY85353102	Farm	O'Reilly
20/04/08	NY859297		A McLay
20/04/08	111033237	Haugh Hill	Helen
22/04/11	NV960206		Talbot
23/04/11	NY860296	Haugh Hill High Beck	Tabot
28/05/94	NY885311	ніgn веск Head	GGG
13/06/09	NY9028	Bowlees	DTNFC
13/00/09	11 7020	Crossthwaite	DINFC
27/08/09	NY9324	Common	Schober M
27700703		Cote House	
		Wood &	
		Marsh,	Valerie
Jun-91	NY954234	LWS 6.17	Standen



#### Prunus cerasus Dwarf Cherry

English Status Near Threatened County Status Hortal

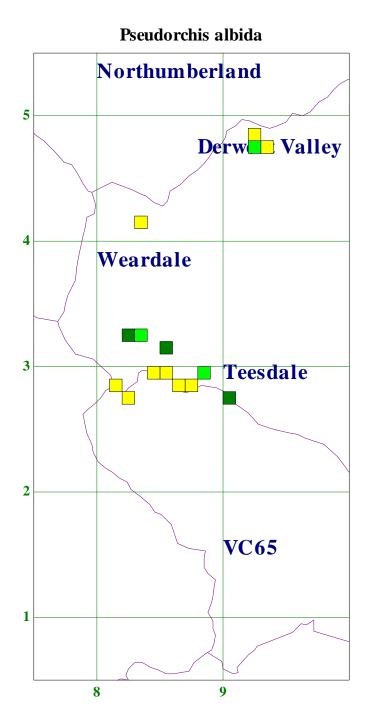
Ocassionally planted.

#### Pseudorchis albida Small White Orchid

National Status	Vulnerable
County Status	Rare

In upland meadows and on moorland turf. Formerly plentiful in the Tees meadows between Langdon Beck and High Force. Formerly also recorded from upper Weardale and still present in the upper Derwent Valley.

21/07/86	NY830414	Cowshill	Stevenson, KR
16/07/93	NY883298	Ettersgill	GGG
2009	NY82923278	Harwood	Natural
	NY82983268		England
10/07/95	NY830325	Lingy Hill	Lowes, M.
		Meadow	
		by River	
13/06/08	NY909273	Tees	John O'Reilly
		Langdon	Natural
2009	NY853308	Beck	England
Jun-95	NY9247	Nookton	Loring, J.

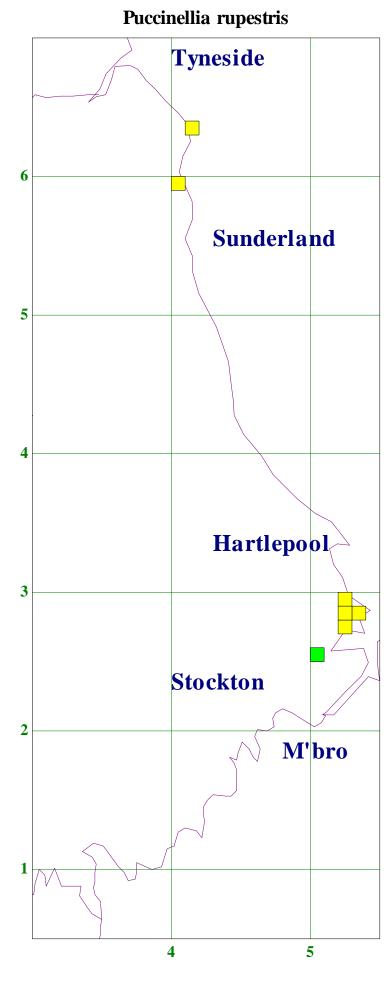


# Puccinellia rupestris Stiff Saltmarsh Grass

National Status Scarce County Status Rare

Open sandy ground near the coast.

30 Jul 1987	NZ527291	Seaton Carew, path SE of.	Appleyard, P.R.
05 Aug 1988	NZ525288	Seaton Carew.	Burnip, M. & Peacock, H.
1994	NZ505252	Cowpen Marsh	Unknown

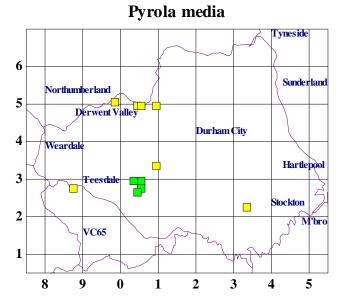


# Pyrola media Intermediate Wintergreen

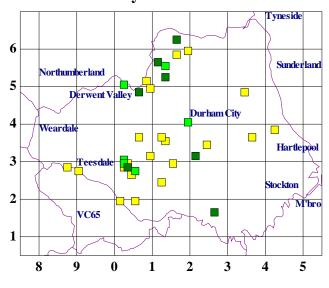
National Status	Vulnerable
County Status	Rare

All of the most recent records are from a cluster of sites in Hamsterley Forest.

16-Jul-94	NZ037294	Euden Beck	GGG
		Hamsterley	
		Forest LWS	
		Spurlwood	Valerie
Feb-92	NZ041268	Beck	Standen
		Hamsterley	Valerie
Feb-92	NZ050293	Forest LWS	Standen
		Hamsterley	Valerie
Feb-92	NZ053277	Forest LWS	Standen
		Hamsterley	Valerie
Feb-92	NZ057293	Forest LWS	Standen







Pyrola minor

**Common Wintergreen** 

English Status County Status Near Threatened Scarce

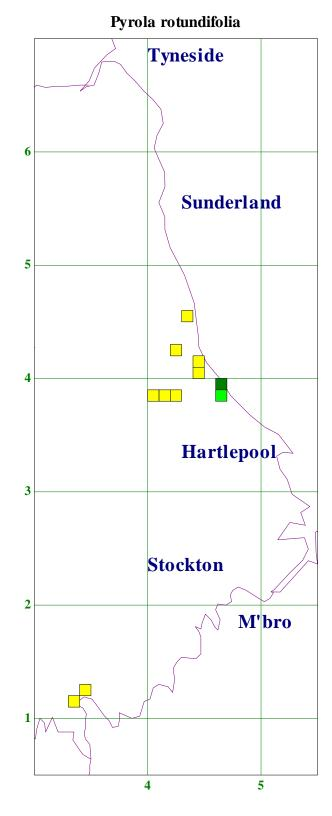
16/07/04	NZ022308	Euden Beck	Graham G.G.
16/07/94			
Jul-90	NZ0250	Burnhope Burn	Valerie
		Wood CWS 1.3	Standen
Feb-92	NZ028296	Hamsterley Forest	Valerie
		CWS 6.25 Redgate	Standen
		Shield	
Feb-92	NZ029297	Hamsterley Forest	Valerie
		CWS 6.25	Standen
12/10/13	NZ030281	Hamsterley Forest	F Sarker
Feb-92	NZ052273	Hamsterley Forest	Valerie
		CWS 6.25	Standen
01/06/07	NZ0612	Horsleyhope	Cunningham,
	4878	Ravine	Keith
03/06/05	NZ0613	Horseleyhope	Cunningham,
	4875	Burn,	Keith
		Combe Bridges	
03/06/03	NZ115561	Derwent walk,	McKay, Dr M
		near Hamsterley	
05-Jul-01	NZ114560	Derwent Walk	A & G Young
		at Low Westwood	
05-Jul-01	NZ116561	Derwent Walk	A & G Young
		at Westwood	
		Lane	
21-Sep-	NZ1316	Billingside	J L Durkin
06	5238	Plantation	
07-Aug-	NZ131558	Cut Throat Wood	McCutcheon,
96			D.E.
04-Jun-	NZ1674	Blaydon Burn	J L Durkin
14	6228	pyrola site	
1991	NZ190405	Crow Gill,	Valerie
		Waterhouses	Standen
		Wood	
Jul-07	NZ2131	Bellburn Wood	Moses, G.W.
12-May-	NZ2616	Darlington	Sarker,
09		West Park LNR	Falgunee

#### *Pyrola rotundifolia* Round-leaved Wintergreen

National Status Near Threatened County Status Rare

Rare, all of the records are from Castle Eden Dene and the nearby coast. The Blue House Gill population was at least 50 in 2014. Some older inland records may have been of other species of *Pyrola*.

		Blue House	
16/07/14	NZ465395	Gill	<b>Ruth Jackson</b>



#### *Ranunculus flammula* Lesser Spearwort

English Status	Vulnerable
County Status	Still frequent

There are too many sites to list here (400), but there does appear to be a decline.

# Rhyncospora alba White Beak Sedge

English Status	Near Threatened
County Status	Extinct

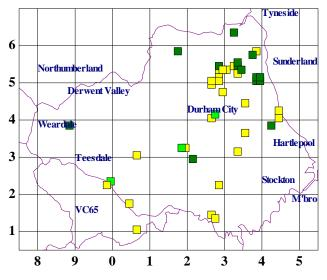
No recent records.

#### *Ribes alpinum* Mountain Currant

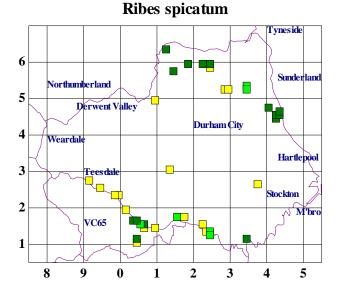
National Status	Scarce
County Status	Scarce, probably hortal

A strong component of the understorey at Penshaw Wood and parts of Castle Eden Dene, probably hortal, though possibly native at some sites. Scarce Plants in Britain shows it as native along the Tees in NZ01 and NZ21; whereas the New Atlas shows these sites as hortal.

#### **Ribes alpinum**



(Sites not listed)



#### Ribes spicatum

**Downy Currant** 

National Status Scarce County Status Scarce

By woodland streams on limestone and on calcareous coal shale, mainly along the River Tees and the River Derwent. At Ravensworth and Bradley, it appears to have been planted, probably in the 19<sup>th</sup> Century.

01/09/10	NZ1263	Bradley Dene	J L Durkin
01/05/00	NZ1457	Chopwell Crags	J L Durkin
07-Sep-		Dawdon Dene	John Liam
07	NZ406477	B1287 to A19	Durkin
	NZ0396		John Liam
July 2012	1660	Deepdale VC65	Durkin
	NZ0386		
24/07/13	1652	Deepdale VC65	NHS Wed.
	NZ04065		John Liam
21/07/14	16053	Deepdale VC65	Durkin
2012	NZ3411	Dinsdale Wood	JLD
03-May-		Egglestone	
91	NZ064150	Abbey	Sykes, M.
		Abbey Bridge	
12/06/13	NZ065150	Wood (VC66)	J L Durkin
		Gibside,	
11/10/05	NZ1859	Viaduct Wood	J L Durkin
15/06/11	NZ43255	Hawthorn Dene	J L Durkin
	45610	(and several	
	NZ43313	other locations	
	45648	along the	
	NZ43695	streambank)	
	45922		
27/04/01	NZ435459	Hawthorn Dene	J L Durkin
		Herrington Hill	
May-92	NZ3452	& Woods	White, A.
10/05/91	NZ246134	Low Coniscliffe	Burnip, M.
14/05/12	NZ227597	Ravensworth	J L Durkin
30/03/92	NZ3453	Foxcover Ptn	GGG
08/05/98	NZ151171	Winston	DTNFC

### *Ruppia maritima* Beaked Tasselweed

National Status	Least Concern
English Status	Near Threatened
County Status	Scarce, declining.

		Cowpen	
1993	NZ502246	Marsh	Unknown
		Cowpen	McAndrew,
1989	NZ42X	Marsh	R.T.
		Cowpen	
1994	NZ502248	Marsh	Unknown
		Greenabella	
2009	NZ5125	Marsh	lan Bond

### Ruppia cirrhosa Spiral Tasselweed

National StatusNear ThreatenedCounty StatusExtinct

"Very rare in saltmarsh pools at Greatham Creek" 1917 Professor J W H Harrison. This is possibly a doubtful record.

### Sagina maritima Sea Pearlwort

National StatusNoneCounty StatusScarce, declining.

		Crimdon	
16/05/97	NZ4836	Dene	McCutcheon DE
19/05/97	NZ53	Hartlepool	McCutcheon DE
		Seaham	McCutcheon,
08/05/97	NZ425505	Hall	D.E.
10/08/13	NZ53874	Seaton	Martin Allen
	28467	Dunes	
		South	McCutcheon DE
Jul-97	NZ36	Shields	
1997	NZ412633	Whitburn	McCutcheon DE

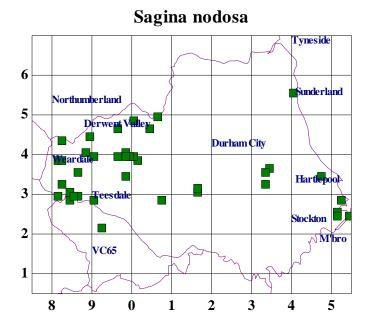
### Sagina nodosa

### **Knotted Pearlwort**

English Status County Status

Vulnerable Still fairly frequent

The map shows only records after the year 2000.



	NY81694		Richard
10-Aug-15	38772	Todd Sike	Friend
22-Aug-07	NY8129	Cow Green	A & G Young
21-Aug-10	NY823434	Killhope	Andy Mclay
	NY82619		Richard
10-Aug-15	38761	Burnhope	Friend
		Lingy Hill,	
		Marshes Gill	
		& Stoney Hill	
2009	NY83G	farms	John O'Reilly

		Widdybank	
17-Jul-06	NY8430	Pasture	M Bradshaw
		Harwood	
12-Jul-06	NY8529	Beck	Young, G.
01-Aug-10	NY860296	Haugh Hill	Andy Mclay
		Rookhope	
21-Aug-11	NY897440	Burn	Andy Mclay
17-Jul-07	NY9028	Bowlees	Andy Mclay
		Middlehope	
27-Jul-09	NY9039	Burn	Andy Mclay
02-Oct-04	NY9835	Bollihope Common	
02-001-04	11 1 9033	Common	A & G Young Richard
10/08/15	NY8138	Todd Sike	Friend
10/08/15	NY8238	Burnhope	R Friend
10,00,10		Stanhope	
31-Jul-02	NY9842	Burn	A & G Young
		Crawleyside	
15-Aug-09	NY94V	quarry	A & G Young
		Far	K Cunningham,
22-Oct-10	NY967464	Sandyford	L Hollingworth
		Bewdley	
24-Aug-09	NY966399	Plain Greenfoot	Andy Mclay
21-Jul-08	NY983391	Quarry CWS	Andy Mclay
21-301-08	111505551	Stanhope,	Andy Miciay
26-Jul-10	NY997394	Ashes Quarry	Andy Mclay
		Bollihope	McCutcheon,
17-Sep-95	NZ0034	Quarry	D.E.
			A & M
25-Aug-10	NZ0039	Stanhope	Horsley
		Harehope	Angel, J and
31-Aug-12	NZ0048	Burn	Horsley, A
31-Aug-10	NZ011384	Round Hill	Andy Mclay
51-Aug-10	NZU11304	Quarry Hisehope	Alluy Iviciay
03-Sep-13	NZ0649	Burn	J L Durkin
2010	NZ076280	Linburn Head	AES Ltd
24/09/96	NZ1430	Low Barns	Graham G.G.
16-Jul-07	NZ1631	Low Barns	Andy Mclay
08-Jul-09	NZ168309	Low Barns	Andy Mclay
18-Sep-06	NZ330350	Raisby Way	Andy Mclay
		Bishop	
		Middleham	
10-Jul-05	NZ3332	Quarry SSSI	DTNFC
05-Sep-07	NZ347366	Kelloe Beck	John O'Reilly
07-Jul-09	NZ408552	Hendon	J L Durkin
	NZ4739		
2008	3438	Hart Quarry	Lee Miller
		Greatham,	-
01-Sep-09	NZ5124	ICI brinefields	Envest
01-Sep-09	NZ5125	Teesmouth	Envest
2006	NZ5424	Teesmouth	VOPAC consultancy
2008	1123424	reeshiouth	consultancy

### Salicornia dolichostachya Long-spiked Glasswort

National Status County Status None Scarce, declining, or possibly now more correctly recorded as other species.

		Baron's	
1988	NZ3557	Quay	Mitchell, D.N.
		Cowpen	
1989	NZ42X	Marsh	McAndrew RT
05-Oct-81	NZ504258	Greatham	GGG
	NZ507257	Creek	
	NZ508257		
		Greenabella	
08/08/94	NZ5026	Marsh	Lowe, C.J.
		Timber	
1988	NZ3758	Beach	Mitchell, D.N.
		Timber	
Oct-89	NZ368582	Beach	Coles, Alec

### *Salicornia fragilis* Long-spiked Glasswort

National Status None County Status Rare

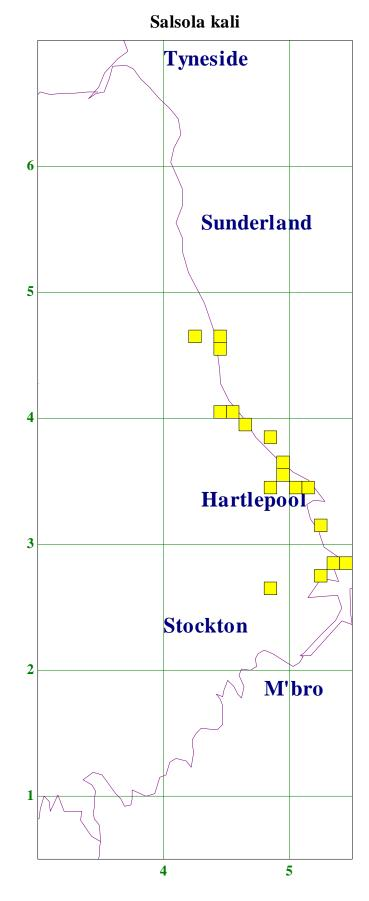
2009 NZ5226 Seal Sands Jones, Vincent

Salsola kali	Saltwort
Salsola kali	Saltwort

National Status Vulnerable County Status Declining

Formerly quite frequent along parts of the coast, but the only recent record is of a single plant.

-	1		
07/08/73	NZ4639	Blackhall Rocks	Burnip, Mrs M.
1974	NZ522310	Carr House Sidings	McAndrew, R.T
1980	NZ44K	Castle Eden Dene Mouth	GGG
25/06/70	NZ4936	Crimdon Dene	GGG
1973	NZ53C	Hartlepool North Sands	McAndrew, R.T
1975	NZ498358	Hartlepool North Sands	McAndrew, R.T
Sep 1972	NZ487386	Hartlepool Golf Course	Appleyard, P.R.
Sep 1972	NZ4936	Hartlepool Golf Course	Appleyard, P.R.
1973	NZ5134	Hartlepool Slake	GGG
1973	NZ4446	Hawthorn Hive	McAndrew, R.T
15/08/72	NZ5227	North Gare Breakwater	GGG
1973	NZ52P	North Gare Sands	McAndrew, R.T
1973	NZ536284	Seaton Carew	GGG
10/08/13	NZ53058 29177	Seaton Dunes	Martin Allen



### Salix repens Creeping Willow

English Status	Near Threatened
County Status	Common/no decline

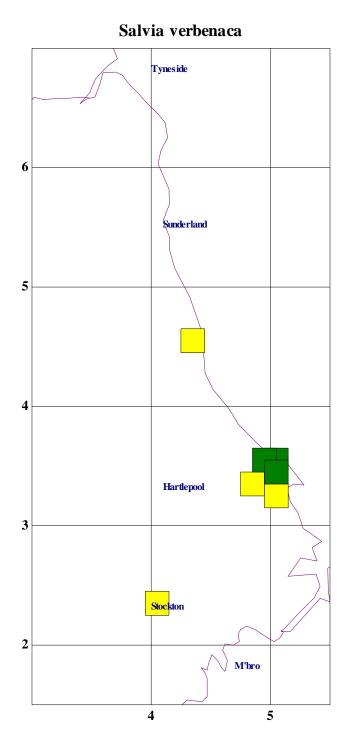
This species is declining in England, but at a much slower rate in County Durham. Sites are too many to list.

### Salvia verbenaca

Wild Clary

National Status English Status County Status Least Concern Near Threatened Rare

04 Jul 1997	NZ498359	Hartlepool	Lowe, Dr C.
		North Sands	
04 Jul 1997	NZ5035	Hartlepool	Mcandrew, Mr
		North Sands	R.T.
31/05/06	NZ53C	Hartlepool, Old	Cleveland
		Cemetery	Naturalists
			Field Club
Jun 1991	NZ502352	Horseshoe	Appleyard,
		Tunnel	Miss P.R.
	NZ49938	Hartlepool Golf	Martin Allen
25/04/14	35505	Club	
			Wildflower
		Hartlepool Golf	Ark and Ian
23 04 1999	NZ492358	Club	Lawrence

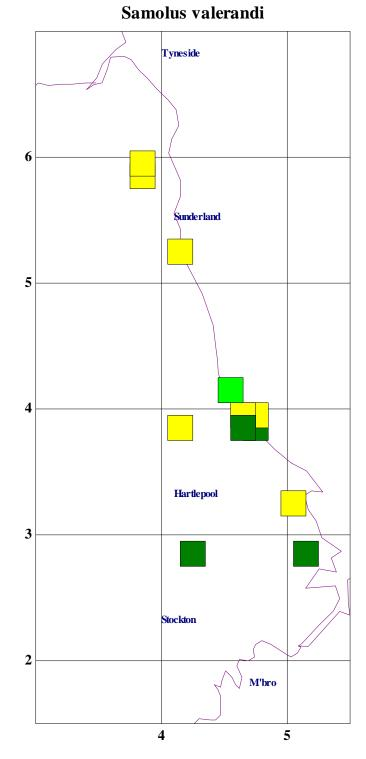


### Samolus valerandi

Brookweed

National Status	None
County Status	Rare

26/06/88	NZ4639	Blackhall Rocks	Alec Coles
06 Jul 2007	NZ47450	Blackhall Rocks	A Hunter, C M
	38448		Port & D
			Mitchell
22 Jul 1990	NZ4541	North Horden	Dave Mitchell,
		area	
2010	NZ42J	Amerston Beck	Wildflower
			Ark
2009	NZ5128	Tofts Farm	Wildflower
		flush	Ark



### Sanicula europaea

Sanicle

English Status	Near Threatened
County Status	Common/no decline

This species is declining in England, but at a much slower rate in County Durham. Sites are too many to list.

### Saxifraga hirculus Marsh Saxifrage

National Status	Vulnerable
County Status	Rare

### Rare in base-rich flushes in the uplands.

National Status	Vulnerable
County Status	Rare

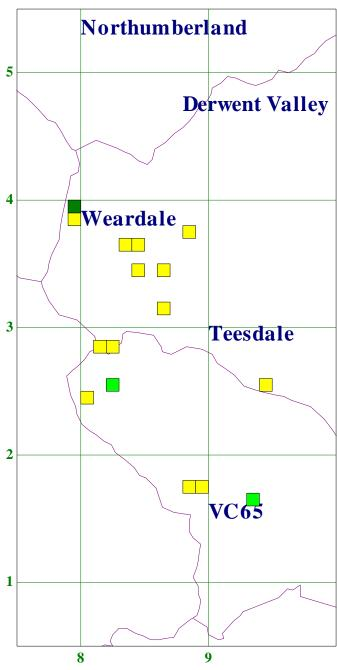
Rare in base-rich flushes in the uplands. Richard Friend recorded 203 flowers in 2015 at Sallygrain Head.



Photographed in County Durham by UKWildflowers.com

19-Aug-80	NY793383	Dead Stones	GGG
	NY79133	Sallygrain	Richard
26/08/15	38671	Head	Friend
26/08/15	NY79162	Sallygrain	Richard
	38717	Head	Friend
26/08/15	NY79098	Sallygrain	Richard
	38674	Head	Friend
26/08/15	NY79160	Sallygrain	Richard
	38679	Head	Friend
10/08/15	NY79130	Sallygrain	Richard
	38667	Head	Friend
		Sallygrain	
01-Aug-00	NY794390	Head	Schober, M
		St Johns	
15-Jul-27	NY8634	Chapel	Lousley J.E.

## Saxifraga hirculus



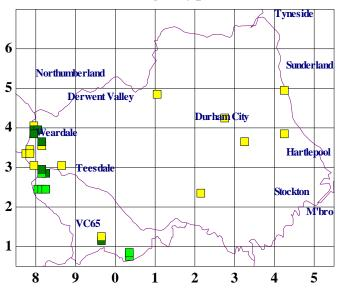
### Saxifraga hypnoides Mossy Saxifrage

National Status	Vulnerable
County Status	Rare

Flushed upland grassland and shaded rocks at 450 to 600 metres. There are also lowland records, mostly old.

	1		
Aug 08	NY795318	Dubby Sike	J L Durkin
Aug 08	NY780344	Crook Burn	J L Durkin
	NY79130		Richard
26/08/15	38667	Sallygrain Head	Friend
01/08/00	NY794390	Sallygrain Head	Schober. M
29/04/08	NY801390	Sally Grain	Andy Mclay
1990	NY8024	Mickle Fell top	English
	NY8124		Nature
	NY8224		
11-Jul-98	NY8128	Falcon Clints	J L Durkin
			Robson,
06/05/06	NY813369	Great Stony Hill	Craig
Jul-05	NY8228	Falcon Clints	J L Durkin
Aug 08	NY8031	Cow Green	J L Durkin
23/08/11	NY96580	Sleight-holme	David
	11908	Beck Gorge SSSI	Clarke
		The Stang,	
		Hope Scar, LWS	Moira J.
1991	NZ033076	6.6	Owen
		The Stang, Hud	Moira J.
1991	NZ037081	Scar, LWS 6.6	Owen
		Bishop	_
		Middleham	Tom
09-Jul-00	NZ3332	Quarry area	Spowart

### Saxifraga hypnoides



### Scandix pecten-veneris Shepherd's Needle

National Status County Status Critically Endangered Extinct

A cornfield weed in the 19<sup>th</sup> century, not seen since 1982.

1982	NZ3442	Sherburn Hill	GGG

### Scleranthus annuus

### Annual Knawel

National Status	Endangered
County Status	Rare

Very rare in Durham, on sandy soils. There are only two recent sites.

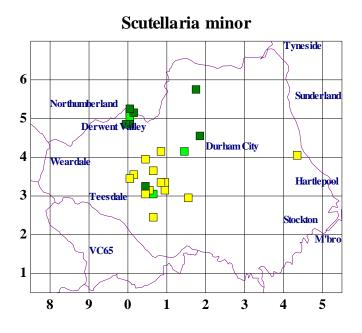
08/10/10	NZ16446344	Path Head Quarry	JL
	NZ16436343		Durkin
	NZ16616348		
23/05/04	NZ166636	Path Head Quarry	McLay A
			A&G
2008	NZ407641	Souter Lighthouse	Young

**Conservation**- Path Head Quarry is a Gateshead Council Local Wildlife Site.

### Scutellaria minor Lesser Skullcap

National Status County Status

None Scarce



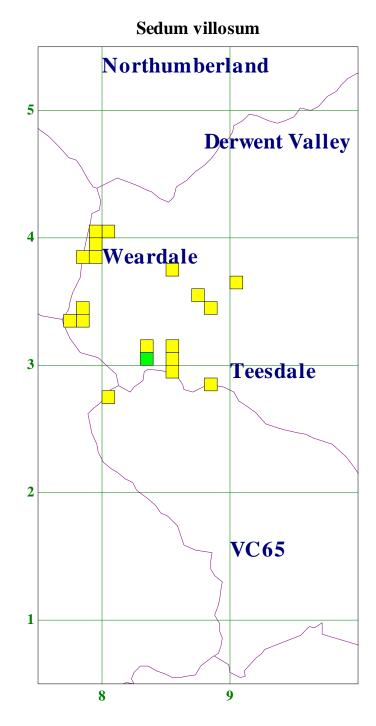
15/09/89	NZ02S	Arn Gill Wood	Humphries BM
21/06/11	NY999483	Feldon Burn	A McLay
		Frog Bog	English
1989	NZ0630	Wood SSSI	Nature
		Hamsterley	
		Forest CWS	Valerie
Feb-92	NZ069303	6.25	Standen
2001	NZ1757	Gibside	J L Durkin
		Harehope	
12/07/10	NZ007486	Burn	A McLay
		Hedleyhope	
05/08/90	NZ147412	Fell	GGG
		Malton	
		Nature	
10/08/05	NZ1845	Reserve	A & G Young
		North Grain	
03/07/11	NZ044328	Beck	A McLay
		Harehope	McCutcheon
15-Jul-97	NZ007485	Burn Bridge	D.E.
30-Jul-08	NZ0151	Pow Hill Heath	Andy Mclay
07/08/12		Pow Hill SSSI	Amy Christie

### Sedum villosum Hairy Stonecrop

National Status County Status Near threatened Declining, possibly extinct.

There are a number of records from upper Weardale and Teesdale, but none are recent.

06 Sep 80NY7938Burnhope HeadGGG19 Aug 80NY7938Burnhope SeatGGG06 Sep 80NY73ZCol north ofGGG	
06 Sep 80 NY73Z Col north of GGG	
Burnhope Head	
08 Aug 80 NY778336 Crookburn Foot Burnip,	М.
19 Aug 80 NY793383 Dead Stones GGG	
1972 NY7834 Harwood Proctor,	, Rev
Common H.G.	
24 Jun 78 NY781339 Holdenhurth Burnip,	м.
Band	
03 Aug 69 NY855303 Knott Hill Bradsha	iw, Dr
M.E.	
14 Sep 78 NY799404 Nag's Head Wigging	ton,
M.J.	
06 Jul 76 NY832311 Peghorn Lodge Bradsha	iw, Dr
M.E.	
1979 NY835306 Peghorn Lodge Sykes, N	Л.
06 Sep 80 NY794390 Sallygrain Head GGG	
1968 NY8529 Wheysike Elkingto	on, Dr
T.T.	
27 Jul 96 NY8330 Widdybank McCutc	heon,
Pasture D.E.	



### Senecio aquatica Marsh Ragwort

English Status I County Status

Near Threatened Common/no decline

This species is declining in England, but at a much slower rate in County Durham. Sites are too many to list.

### Sesleria caerulea

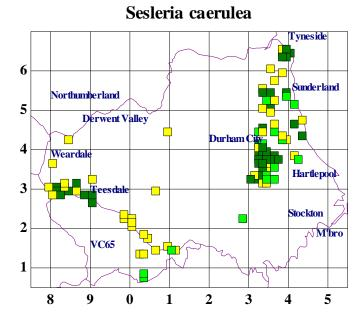
### **Blue Moor Grass**

National StatusScarceCounty StatusFound in 69 tetrads.

Frequent both on the carboniferous limestone of Teesdale and on the magnesian limestone of lowland Durham.

County Durham has a significant proportion of the national distribution of this species.



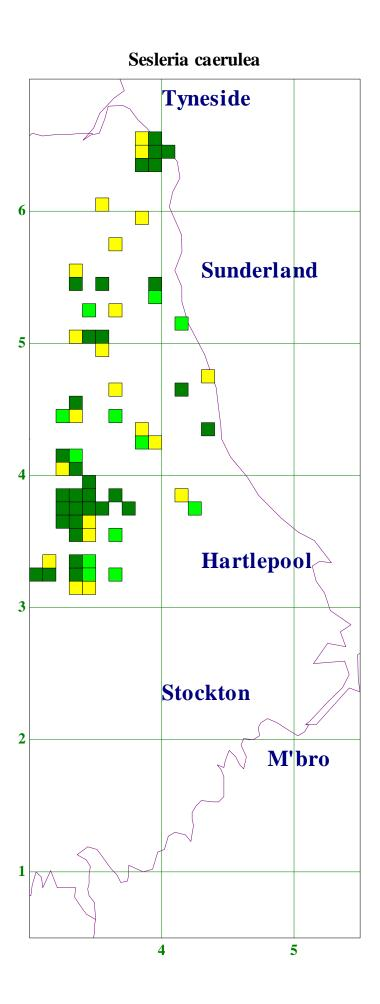


### **Magnesian Limestone sites**

15-Jun-05 M 15-Jun-05 M	NZ3638 NZ345396 NZ342398	A181 at Wheatley Hill bypass, north side A181, Signing Bank, central reservation A181, Signing Bank, north	John Durkin and Julie Stobbs M Appleby, P Hannaby, A Lees, J Stobbs Julie Stobbs
15-Jun-05 N 15-Jun-05 N	NZ345396	bypass, north side A181, Signing Bank, central reservation A181, Signing Bank, north	and Julie Stobbs M Appleby, P Hannaby, A Lees, J Stobbs Julie Stobbs
15-Jun-05 N 15-Jun-05 N	NZ345396	side A181, Signing Bank, central reservation A181, Signing Bank, north	Stobbs M Appleby, P Hannaby, A Lees, J Stobbs Julie Stobbs
15-Jun-05 N		Bank, central reservation A181, Signing Bank, north	P Hannaby, A Lees, J Stobbs Julie Stobbs
15-Jun-05 N		Bank, central reservation A181, Signing Bank, north	A Lees, J Stobbs Julie Stobbs
15-Jun-05 N		reservation A181, Signing Bank, north	J Stobbs Julie Stobbs
15-Jun-05 N		A181, Signing Bank, north	Julie Stobbs
	NZ342398	Bank, north	
	NZ342398	-	
	NZ342398		and Paul
Jul-91		verge.	Hannaby
Jul-91		Aycliffe	Malaria
JUI-21	NZ281220	Quarry CWS 7.12	Valerie Standen
	12201220	B1432 opp	Stanuen
		Richardson's	
		Garden	John Durkin
		Centre, east	and Julie
13-Jun-06 N	NZ412464	verge	Stobbs
09-Jul-00 N	NZ3231	Bishop	Spowart, Mr
		Middleham	T.J.
29/05/11 N	NZ330325	Bishop	John Liam
Ν	NZ330326	Middleham	Durkin
Ν	NZ330327	Quarry SSSI	
Ν	NZ331325		
Ν	NZ331326		
Ν	NZ331327		
Ν	NZ331328		
Ν	NZ332324		
Ν	NZ332325		
Ν	NZ332326		
Ν	NZ332327		
		Bishop	
		Middleham, E	
20/05/11	17220225	verge by	John Durlder
29/05/11 N	NZ330325	reserve. Cassop	John Durkin
15/07/10 N	NZ341383	Quarry	A McLay
		~~~ /	Amanda
23/08/11 N	NZ321386	Cassop Vale	Hunter
29/04/07 N	NZ340383	Cassop Vale	DTNFC
15/07/10 N	NZ336383	Cassop Vale	A McLay
29/05/11 N	NZ339382	Cassop Vale	John Liam
1	NZ343383	SSSI	Durkin
29/06/09 N	NZ338387	Cassop Vale	Alison Hiles
		Cold	
		Hesledon,	
		east verge	John Durkin
		limestone	and Julie
25-Apr-06 N	NZ412463	exposure.	Stobbs

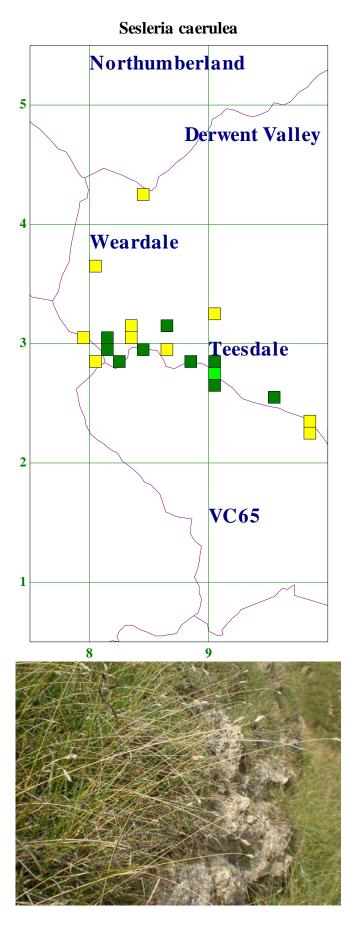
		Coxhoe Bank	J Durkin & J
21-Jun-05	NZ330365	Top verge	Stobbs
		Coxhoe	
		Quarry Wood	J Durkin and
21-Jun-05	NZ324360	verge	Julie Stobbs
08-Nov-		Easington	
06	NZ434436	Colliery	Andy Mclay
May-98	NZ4237	Eden Vale	J Durkin
		Elderberry	
10-Sep-91	NZ362328	Farm	GGG
		Ferryhill Cut	J Stobbs & V
1999	NZ302328	CWS 7.3	Standen
		Fishburn	
00/07/40		Grassland	Amanda
06/07/10	NZ3632	SSSI	Hunter
		Garmonds-	
20 1	NI7220222	way Moor	Andus Malan
29-Jun-06	NZ339333	Quarry	Andy Mclay
		Garmonds-	Crekers
Aug 04	NZ340339	way Triangle	Graham, G.G.
Aug-94		CWS 7.30	
23/06/10	NZ389655	Harton Downhill	Julia Quinonez
		-	
08-Jul-09	NZ355545	Hastings Hill	J L Durkin
08-Jul-09	NZ353544	Hastings Hill	J L Durkin
		High Moorsley	Alex
28/06/07	NZ333455	quarry	Staddon
25-Jul-06	NZ343504	Houghton Hill	Andy Mclay
01-Jul-09	NZ3450	Houghton	McLay, A
01-Jul-09 01-Jul-09	NZ3450 NZ3550	Houghton Houghton	McLay, A McLay, A
01-Jul-09	NZ3550	Houghton	McLay, A
01-Jul-09 Sep-99	NZ3550 NZ391659	Houghton Man Haven	McLay, A Owen, MJ
01-Jul-09 Sep-99 14 Jul	NZ3550 NZ391659	Houghton Man Haven Marsden Hall	McLay, A Owen, MJ John
01-Jul-09 Sep-99 14 Jul	NZ3550 NZ391659	Houghton Man Haven Marsden Hall Quarry	McLay, A Owen, MJ John O'Reilly
01-Jul-09 Sep-99 14 Jul 2010	NZ3550 NZ391659 NZ3964	Houghton Man Haven Marsden Hall Quarry Marsden Hall	McLay, A Owen, MJ John O'Reilly A & G
01-Jul-09 Sep-99 14 Jul 2010 12-Jun-08	NZ3550 NZ391659 NZ3964 NZ395645	Houghton Man Haven Marsden Hall Quarry Marsden Hall Quarry	McLay, A Owen, MJ John O'Reilly A & G Young
01-Jul-09 Sep-99 14 Jul 2010 12-Jun-08	NZ3550 NZ391659 NZ3964 NZ395645	Houghton Man Haven Marsden Hall Quarry Marsden Hall Quarry Marsden Lime	McLay, A Owen, MJ John O'Reilly A & G Young Julia
01-Jul-09 Sep-99 14 Jul 2010 12-Jun-08	NZ3550 NZ391659 NZ3964 NZ395645	Houghton Man Haven Marsden Hall Quarry Marsden Hall Quarry Marsden Lime Kilns	McLay, A Owen, MJ John O'Reilly A & G Young Julia Quinonez
01-Jul-09 Sep-99 14 Jul 2010 12-Jun-08 28/06/10	NZ3550 NZ391659 NZ3964 NZ395645 NZ4064	Houghton Man Haven Marsden Hall Quarry Marsden Hall Quarry Marsden Lime Kilns Merry Knowle	McLay, A Owen, MJ John O'Reilly A & G Young Julia Quinonez Valerie
01-Jul-09 Sep-99 14 Jul 2010 12-Jun-08 28/06/10 Jul-91	NZ3550 NZ391659 NZ3964 NZ395645 NZ4064 NZ345320	Houghton Man Haven Marsden Hall Quarry Marsden Hall Quarry Marsden Lime Kilns Merry Knowle Quarry CWS 7.5 Penshaw Hill	McLay, A Owen, MJ John O'Reilly A & G Young Julia Quinonez Valerie Standen McLay, A
01-Jul-09 Sep-99 14 Jul 2010 12-Jun-08 28/06/10 Jul-91 22/06/10 Jul-98	NZ3550 NZ391659 NZ3964 NZ395645 NZ4064 NZ345320 NZ345320 NZ334543	Houghton Man Haven Marsden Hall Quarry Marsden Hall Quarry Marsden Lime Kilns Merry Knowle Quarry CWS 7.5 Penshaw Hill Pig Hill SSSI	McLay, A Owen, MJ John O'Reilly A & G Young Julia Quinonez Valerie Standen McLay, A Coles, A.
01-Jul-09 Sep-99 14 Jul 2010 12-Jun-08 28/06/10 Jul-91 22/06/10	NZ3550 NZ391659 NZ3964 NZ395645 NZ4064 NZ345320 NZ334543	Houghton Man Haven Marsden Hall Quarry Marsden Hall Quarry Marsden Lime Kilns Merry Knowle Quarry CWS 7.5 Penshaw Hill Pig Hill SSSI Pittington	McLay, A Owen, MJ John O'Reilly A & G Young Julia Quinonez Valerie Standen McLay, A
01-Jul-09 Sep-99 14 Jul 2010 12-Jun-08 28/06/10 Jul-91 22/06/10 Jul-98 1993	NZ3550 NZ391659 NZ3964 NZ395645 NZ4064 NZ345320 NZ34543 NZ365445 NZ3244	Houghton Man Haven Marsden Hall Quarry Marsden Hall Quarry Marsden Lime Kilns Merry Knowle Quarry CWS 7.5 Penshaw Hill Pig Hill SSSI Pittington Old	McLay, A Owen, MJ John O'Reilly A & G Young Julia Quinonez Valerie Standen McLay, A Coles, A. G Pickerell
01-Jul-09 Sep-99 14 Jul 2010 12-Jun-08 28/06/10 Jul-91 22/06/10 Jul-98	NZ3550 NZ391659 NZ3964 NZ395645 NZ4064 NZ345320 NZ345320 NZ334543 NZ365445	Houghton Man Haven Marsden Hall Quarry Marsden Hall Quarry Marsden Lime Kilns Merry Knowle Quarry CWS 7.5 Penshaw Hill Pig Hill SSSI Pittington Old Quarrington	McLay, A Owen, MJ John O'Reilly A & G Young Julia Quinonez Valerie Standen McLay, A Coles, A.
01-Jul-09 Sep-99 14 Jul 2010 12-Jun-08 28/06/10 Jul-91 22/06/10 Jul-98 1993	NZ3550 NZ391659 NZ3964 NZ395645 NZ4064 NZ345320 NZ34543 NZ365445 NZ3244	Houghton Man Haven Marsden Hall Quarry Marsden Hall Quarry Marsden Lime Kilns Merry Knowle Quarry CWS 7.5 Penshaw Hill Pig Hill SSSI Pittington Old	McLay, A Owen, MJ John O'Reilly A & G Young Julia Quinonez Valerie Standen McLay, A Coles, A. G Pickerell
01-Jul-09 Sep-99 14 Jul 2010 12-Jun-08 28/06/10 Jul-91 22/06/10 Jul-98 1993	NZ3550 NZ391659 NZ3964 NZ395645 NZ4064 NZ345320 NZ34543 NZ365445 NZ3244	Houghton Man Haven Marsden Hall Quarry Marsden Hall Quarry Marsden Lime Kilns Merry Knowle Quarry CWS 7.5 Penshaw Hill Pig Hill SSSI Pittington Old Quarrington Quarrington	McLay, A Owen, MJ John O'Reilly A & G Young Julia Quinonez Valerie Standen McLay, A Coles, A. G Pickerell
01-Jul-09 Sep-99 14 Jul 2010 12-Jun-08 28/06/10 Jul-91 22/06/10 Jul-98 1993 2005	NZ3550 NZ391659 NZ3964 NZ395645 NZ4064 NZ345320 NZ34543 NZ365445 NZ3244	Houghton Man Haven Marsden Hall Quarry Marsden Hall Quarry Marsden Lime Kilns Merry Knowle Quarry CWS 7.5 Penshaw Hill Pig Hill SSSI Pittington Old Quarrington Hill and	McLay, A Owen, MJ John O'Reilly A & G Young Julia Quinonez Valerie Standen McLay, A Coles, A. G Pickerell E3
01-Jul-09 Sep-99 14 Jul 2010 12-Jun-08 28/06/10 3Ul-91 22/06/10 Jul-98 1993 2005	NZ3550 NZ391659 NZ3964 NZ395645 NZ4064 NZ345320 NZ34543 NZ365445 NZ3244 NZ3237	Houghton Man Haven Marsden Hall Quarry Marsden Hall Quarry Marsden Lime Kilns Merry Knowle Quarry CWS 7.5 Penshaw Hill Pig Hill SSSI Pittington Old Quarrington Hill and Coxhoe Bank Plantation	McLay, A Owen, MJ John O'Reilly A & G Young Julia Quinonez Valerie Standen McLay, A Coles, A. G Pickerell
01-Jul-09 Sep-99 14 Jul 2010 12-Jun-08 28/06/10 Jul-91 22/06/10 Jul-98 1993 2005	NZ3550   NZ391659   NZ395645   NZ395645   NZ345320   NZ345320   NZ34543   NZ3244   NZ3237   NZ331376   NZ332373	Houghton Man Haven Marsden Hall Quarry Marsden Hall Quarry Marsden Lime Kilns Merry Knowle Quarry CWS 7.5 Penshaw Hill Pig Hill SSSI Pittington Old Quarrington Hill and Coxhoe Bank	McLay, A Owen, MJ John O'Reilly A & G Young Julia Quinonez Valerie Standen McLay, A Coles, A. G Pickerell E3 Andy Mclay
01-Jul-09 Sep-99 14 Jul 2010 12-Jun-08 28/06/10 3Ul-91 22/06/10 Jul-98 1993 2005	NZ3550 NZ391659 NZ3964 NZ395645 NZ4064 NZ345320 NZ34543 NZ365445 NZ3244 NZ3237	Houghton Man Haven Marsden Hall Quarry Marsden Hall Quarry Marsden Lime Kilns Merry Knowle Quarry CWS 7.5 Penshaw Hill Pig Hill SSSI Pittington Old Quarrington Hill and Coxhoe Bank Plantation Quarrington	McLay, A Owen, MJ John O'Reilly A & G Young Julia Quinonez Valerie Standen McLay, A Coles, A. G Pickerell E3 Andy Mclay
01-Jul-09 Sep-99 14 Jul 2010 12-Jun-08 28/06/10 3Ul-91 22/06/10 Jul-98 1993 2005	NZ3550   NZ391659   NZ395645   NZ395645   NZ345320   NZ345320   NZ34543   NZ3244   NZ3237   NZ331376   NZ332373	Houghton Man Haven Marsden Hall Quarry Marsden Hall Quarry Marsden Lime Kilns Merry Knowle Quarry CWS 7.5 Penshaw Hill Pig Hill SSSI Pittington Old Quarrington Hill and Coxhoe Bank Plantation Quarrington Hill	McLay, A Owen, MJ John O'Reilly A & G Young Julia Quinonez Valerie Standen McLay, A Coles, A. G Pickerell E3 Andy Mclay
01-Jul-09 Sep-99 14 Jul 2010 12-Jun-08 28/06/10 3Ul-91 22/06/10 Jul-98 1993 2005	NZ3550   NZ391659   NZ395645   NZ395645   NZ345320   NZ345320   NZ34543   NZ3244   NZ3237   NZ331376   NZ332373	Houghton Man Haven Marsden Hall Quarry Marsden Hall Quarry Marsden Lime Kilns Merry Knowle Quarry CWS 7.5 Penshaw Hill Pig Hill SSSI Pittington Old Quarrington Hill and Coxhoe Bank Plantation Quarrington Hill Grasslands	McLay, A Owen, MJ John O'Reilly A & G Young Julia Quinonez Valerie Standen McLay, A Coles, A. G Pickerell E3 Andy Mclay
01-Jul-09 Sep-99 14 Jul 2010 22J00 328/06/10 22/06/10 Jul-91 22/06/10 Jul-98 1993 2005 2005 01/07/10	NZ3550   NZ391659   NZ395645   NZ395645   NZ305645   NZ345320   NZ345320   NZ34543   NZ3244   NZ3237   NZ331376   NZ332373   NZ341375	Houghton Man Haven Marsden Hall Quarry Marsden Hall Quarry Marsden Lime Kilns Merry Knowle Quarry CWS 7.5 Penshaw Hill Pig Hill SSSI Pittington Old Quarrington Hill and Coxhoe Bank Plantation Quarrington Hill Grasslands SSSI	McLay, A Owen, MJ John O'Reilly A & G Young Julia Quinonez Valerie Standen McLay, A Coles, A. G Pickerell E3 Andy Mclay D Mitchell

		Raisby Hill Grassland,	Ruth
07/08/12	NZ333352	small quarry	Jackson
07700712	112000002	Raisby Hill	John Liam
11-Aug-09	NZ335355	Grassland SSSI	Durkin
		Raisby Hill	CM Port and
10/07/07	NZ337355	Grassland SSSI	R Jackson
		Rough Furze	
11-Aug-09	NZ318324	Quarry CWS	J L Durkin
		Running	
		Waters	
22-Aug-06	NZ334403	Quarry	Andy Mclay
		Ryhope	
2010	NZ419519	Denemouth	J L Durkin
			Alex
26/07/07	NZ329418	Sherburn Hill	Staddon
		Sherburn Hill,	John Liam
11-Sep-07	NZ326418	west	Durkin
	NZ3872	South Shields	J Durkin &
26-Apr-06	6382	Golf Course	Julie Stobbs
	NZ3960	South Shields	HS/FC for E3
18-Aug-05	6377	Golf Course	Ecology
20/11/08	NZ300329	The Carrs SSSI	Alison Hiles
14/06/06	NZ310326	Thrislington	G Young
10-Jun-07	NZ3132	Thrislington	A & G Young
2014	NZ309330	Thrislington	Janet Simkin
	NZ317329	working	
		quarry	
	NZ316328		
		Town Kelloe	Ruth
19/09/12	NZ3537	Bank SSSI	Jackson
10-Jul-99	NZ392546	Tunstall Hills	Coles, A.
15/07/08	NZ392540	Tunstall Hills	Alison Hiles
		Tuthill Quarry	English
1994	NZ388429	SSSI	Nature
	NZ4011	Whitburn	HS/FC for E3
08-Sep-05	6441	Golf Course	Ecology
		Wingate	
19-Jun-04	NZ3737	Quarry	A & G Young



1		Wood, D&
NY8429	Cetry Bank	Woods, M
		Wood, D &
NY8828	High Force	Woods, M
NY8631	Langdon Beck	Schober, M
		Wild Flower
NY903280	Winch Bridge	Society
NY8166		
2943	Red Sike	A & G Young
		Stephen
NY813303	Cow Green	Willis
NY8150	Slapestone	
3042	Sike	A & G Young
NY8172	Widdybank	Stephen
2973		Willis
NY8145		
3026		
NY8176		
NY8176 2985		
	Whorlton	GGG
2985	Whorlton Winch Bridge	GGG
2985		GGG J L Durkin
2985 NZ111145	Winch Bridge	
2985 NZ111145	Winch Bridge	
	NY8631 NY903280 NY8166 2943 NY813303 NY8150 3042 NY8172 2973 NY8145	NY8631Langdon BeckNY903280Winch BridgeNY8166Red Sike2943Red SikeNY813303Cow GreenNY8150Slapestone3042SikeNY8172Widdybank2973NY8145

### Dales sites, VC66 only.



Silene flos-cuculi	Ragged Robin	Sium latifolium	Greater Water-parsnip
English Status County Status	Near Threatened Common/no decline	National Status County Status	Endangered Extinct
	lining in England, but at a County Durham. Sites	Gateshead, in the and Tate (1867) Flo	e is a Winch specimen in

There are no recent records

Silene noctiflora Night Flowering C	Catchfly	Sison amomum	Stone Parsley
National Status County Status	Vulnerable Extinct	National Status County Status	None Rare
•	n the east of the county, cords are from wild flower	1999 Cleadon Hills	s NZ3863 Boyce, Mr R.

Silene uniflora	Sea	(
National Status	None	

Sea Campion

National Status None County Status Rare

meadow seed mixes.

Aug 2005	NZ3964	Marsden (Old	E3
		Hall) Quarry,	
		LNR	
2009	NZ4935	Hart Warren	Martin Allen
		Railway	
		Embankment	

### Solidago virgaurea Goldenrod

English Status Near Threatened County Status Common/no decline

This species is declining in England, but at a much slower rate in County Durham. Sites are too many to list.

### **Rock Whitebeam**

National Status	Scarce
County Status	Scarce

In upper Teesdale, mainly on vertical crags in the gorge of the Tees downstream of High Force. Most are shrub sized, with the largest trees at the main vc65 site, Holwick Scar. The total population is 70 to 80 plants.

High Force, below waterfall, south side (vc65). This is the main site on the vc65 side of the Tees, with 20-30 plants, including the largest trees. Access here is very difficult. Identification material was sampled from the top of the cliff, and the rough count done with binoculars from the Durham side of the river. There may also be *Sorbus aria* or another *Sorbus* here.

High Force, below waterfall, north side near High Force Hotel (vc66), one shrub, seen with binoculars.

Dine Holm Scar, above High Force, one tree 2007 Dr Margaret Bradshaw.


Crags below Winch Bridge. This is the main site on the vc66 side, with 40 plants. Access to the trees here is feasible when the river is low. They can also be viewed from the vc65 side of the river. There is a single, much larger tree on the south side.

One shrub on the south bank of theTees just above Winch Bridge, found by Stuart Hedley.

There is a single planted tree just north of the Bowlees Visitor Centre.

Holwick Scars vc65. Six trees on the upper part of the scars, access here is very difficult. Identification material was sampled from the top of the cliff, and the count done with binoculars from below. These trees have more apiculate leaves than the Rock Whitebeams elsewhere in Teesdale.

24/10/13	NY881284(some)	High	John Durkin
		Force,	
		south side	
	NY880283(most)	of river	
		<b>River Tees</b>	
		banks,	
Aug-07	NY88502857	High Force	John Durkin
01/09/07	NY90202693	Holwick	John Durkin
	NY90582671	Scars	
	NY90272692		
		Holwick	Lucy
17/08/11	NY9000227035	Scars	Hollingworth
,,	NY90328		0
24/10/13	27942	Low Force	John Durkin
		Winch	John Durkin
		Bridge	
	NY906276	Crags,	
13/10/10		south side	
		Dine Holm	
2007	NY8628	Scar	M Bradshaw
		Winch	
		Bridge,	
13/10/10	NY90572762	south side	John Durkin
10, 10, 10	1130372702	Winch	John Durkin
		Bridge	
		Crags	
		(west	
24/10/13	NY90702765	limit)	
24/10/13	11130702703	Winch	John Durkin
		Bridge	John Durkin
		Crags (east	
24/10/13	NY90812748	limit)	
24/10/15	11130012/40	Bowlees	
		Visitor	
24/10/12	NIV00602924		John Durkin
24/10/13	NY90692821	Centre	John Durkin



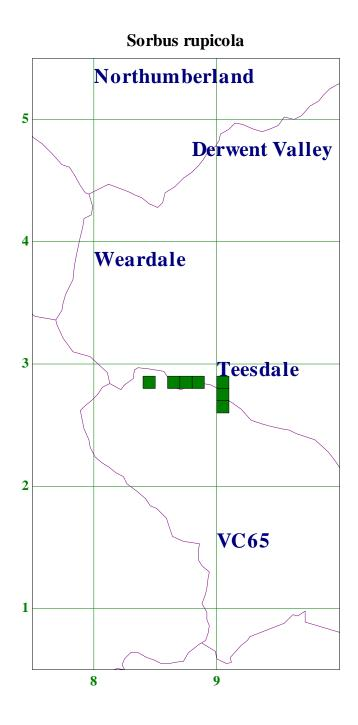
Rock Whitebeams, vc65 below High Force.



Rock Whitebeam habitat, VC65 on the left, below High Force.



Holwick Scar (Lucy Hollingworth).



### *Sparganium angustifolium* Floating Bur-reed

National Status None County Status Rare

23/07/06	NZ03V	Hamsterley Forest	DTNFC
2011	NY990347	Bollihope	Shimwell, Dr
		Common, reservoir	D.W.
		near Juniper Banks	

### Stellaria pallida Lesser Chickweed

National Status County Status None Scarce, declining.

No recent records.

02/06/83	NZ489364	Hart Warren	GGG
		North Gare	Appleyard,
05/05/87	NZ536283	Breakwater, nr.	P.R.
		North Gare	McAndrew
10/05/87	NZ537284	Breakwater	R.T.
		Seaton Golf	
24/04/91	NZ528292	Links	GGG

### Stellaria neglecta Greater Chickweed

National Status	None
County Status	Scarce, declining.

No recent records.

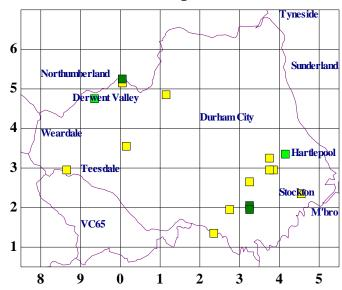
1974	NZ3709	Bowlhole Wood	Burnip, M.
1976	NZ242133	Low Coniscliffe	Wiggington M.J.
01/05/76	NZ373101	Low Middleton	Wiggington M.J.
26/09/70	NZ268163	Mount Pleasant	Worthington Miss H.
26/05/91	NZ390110	Newsham Wood	Bungard, Dr S.J.

### Stellaria palustris Marsh Stitchwort

National Status V County Status R

Vulnerable Rare

Mainly in the River Skerne lowlands.



### Stellaria palustris

31 Aug 2011	NZ008523	Hunter House	J L Durkin
24 Aug 1991	NY9347	Nookton Burn	Graham, G.G.
2010	NZ3219	NZ3219	Bradshaw,
			Michael
1984	NZ415334	Pike Whin Bog	<b>English Nature</b>
		SSSI	
Jul 1999	NZ414333	Pike Whin	Coles, Mr A.
		Moor	

### Stratiotes aloides Water Soldier

National StatusNear ThreatenedCounty StatusRare hortal

A rare hortal well established and flowering at Norwood Nature Park, in a pond created and planted for the Gateshead Garden Festival. Also established at Carter Moor Eaglescliffe, Malton LWS, and at about 6 other sites.



# *Teucrium chamaedrys* Wall Germander

National Status Rare County Status Rare

Known since 1868 at Marsden Old Hall Quarry LWS. There are patches on the cliffs and on rocky ground. Probably of hortal origin.

30 Jun 2007	NZ39606450	Marsden Hall Quarry	A & G Young
14 Jul 2010	NZ396645	Marsden Hall Quarry	John O'Reilly

### Succisa pratensis Devils Bit Scabious

English StatusNear ThreatenedCounty StatusCommon/no decline

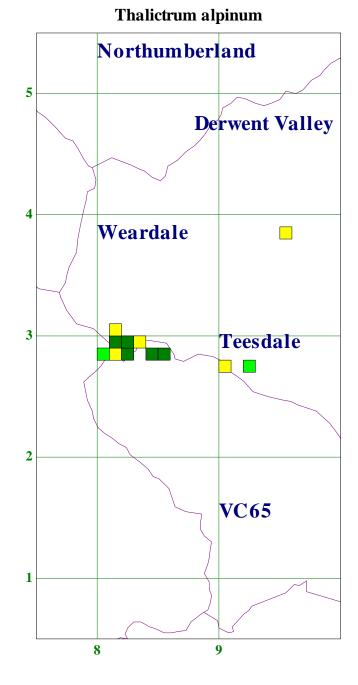
This species is declining in England, but at a much slower rate in County Durham. Sites are too many to list.

### *Thalictrum alpinum* Alpine Meadow Rue

National StatusA "Scottish" speciesCounty StatusRare

Teesdale has a large proportion of the English distribution of this plant.

	NY8176	Cow Green	
22/08/07	2971	exclosure	A & G Young
			Wild Flower
22/06/05	NY8528	<b>Cronkley Fell</b>	Society
02/07/06	NY82J	<b>Cronkley Fell</b>	J & C O'Reilly
18/06/06	NY8428	Cronkley Fell	CNFC
		Low Ravelin	
		verge with	
		lead spoil,	Valerie
Jun-91	NY925274	CWS 6.01	Standen
		Widdybank	Peacock,
09/06/91	NY8129	Fell	Miss H.
		Above Wild	M Schober
15/09/09	NY824295	Scar	



### Tilia platyphyllos

### Large Leaved Lime

National Status County Status Scarce Scarce, planted

There are planted trees in a number of woodlands, for example at Rowlands Gill, Chester Dene, Ray Gill Wood and Hawthorn Dene. There is a very old multi-stemmed cloneon the riverbank at Winlaton Mill.

### Tofieldia pusilla Scottish Asphodel

National StatusA "Scottish" speciesCounty StatusScarce

This species is included in the Rare Plant Register because, while it is not scarce in Great Britain, Durham has most of the English population.

In montane flushes and by upland burns in upper Teesdale.

Tofieldia pusilla Northum berl and Derwent Valley Weardale Teesdale VC65 1 8 9



		Allotment SW	John
07/08/09	NY850300	of Sayer Hill	O'Reilly
30/06/06	NY8429	Cetry Bank	Wood, D &
	NY815305	Cow Green	Woods, M
02/07/95	NY816295	Cow Green	Young, G.
22/08/07	NY8125	Cow Green	A & G Young
01/06/03	NY817296	Red Sike	A & G Young
18/06/06	NY82P	Cronkley Fell	CNFC
	NY84128		John
12/08/09	30954	Sand Sike	O'Reilly
	NY84338		John
08-Jul-09	30938	Sand Sike	O'Reilly
26-Jun-91	NY818294	Widdybank	Rich, Dr T.
03-Jul-09	NY8331	Widdybank Fell	M Schober
10/09/13	NY8151	Slapestone	J L Durkin
	3043	Sike	and SNH
	NY8150		
	3043		
	NY8150		
	3042		
2008	NY837299	Widdybank	Jeremy
	NY847304	Pasture	Roberts
		Widdybank	McCutcheo
27-Jul-96	NY8330	Pasture	n D.E.

Torilis nodosa

### **Knotted Hedge-Parsley**

National Status County Status None Scarce

16 Jun 1999	NZ506247	Greatham	Jenkins, Mr J.
		Creek	
14 Jun 1996	NZ510252	ICI Number 4	Coles, A.
	NZ517245	Brinefields	
06 Jan 1993	NZ4011	Aislaby Wood	Lowe, Dr C.

### *Trichomanes (Vandenboschia) speciosa* Killarney Fern

National StatusVulnerable. Habs Regs.County StatusRare

Known only as the gametophyte from the Brignall Banks area of the River Greta. There is similar habitat in upper Deepdale and below the Sneap at the Derwent Gorge NNR.

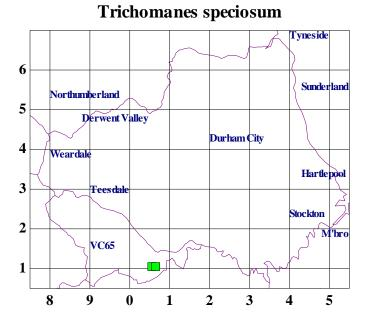
29/11/99	NZ062108	Gill Beck, Brignall Banks	A D Headley
29/11/99	NZ051110	Hening Wood, Brignall Banks	A D Headley

### *Trifolium fragiferum* Strawberry Clover

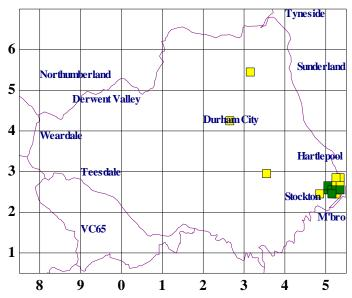
English Status Vulnerable County Status Rare

Restricted to the south-east of the county, around the Seaton coast and the Seal Sands industrial area.

		Greenabella	
2009	NZ5026	Marsh	Ian Bond
		Greatham	
2009	NZ5025	Creek	Ian Bond
		Seaton Carew+	Appleyard,
30-Jul-87	NZ52J	path SE of.	Miss P.R.
		Greatham, ICI	
01-Sep-09	NZ5124	brinefields	Envest
01-Sep-09	NZ5325	Seal Sands	Envest
01-Sep-09	NZ5125	Seal Sands	Envest
01-Sep-09	NZ5225	Seal Sands	Envest



### **Trifolium fragiferum**



Turritis glabra

### **Tower Mustard**

National Status County Status

Endangered Extinct

There are no recent records.

### *Trichophorum cespitosum* Northern Deergrass

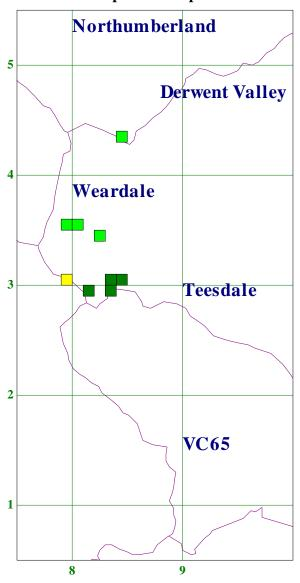
### *Trichophorum x foersteri* Hybrid Deergrass

National Status	Nationally Rare
County Status	Rare

The hybrid was identified from a British Museum specimen from Widdybank, collected in 1905, by T J Foggitt.

Both Northern Deergrass and the hybrid were discovered at Widdybank Pasture in 2008, (J Roberts) and at Red Syke, NY8129, in 2010 (MEB).

The distribution of this plant in County Durham is still largely unknown.



### Trichophorum cespitosum

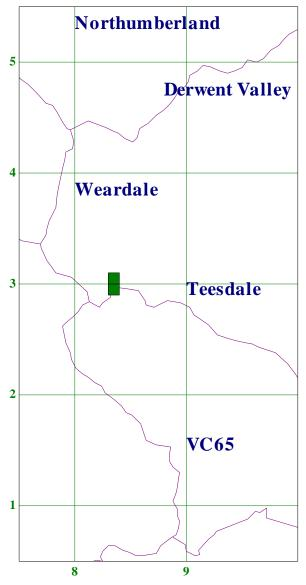
### **Species**

2008	NY837299	Widdybank Fell	Jeremy Roberts
2008	NY847304	Widdybank	Jeremy Roberts
2008	NY837304	Widdybank	Jeremy Roberts
2008	NY835303	Widdybank	Jeremy Roberts
2008	NY842301	Widdybank	Jeremy Roberts
		Pasture	
2010	NY8129	Red Syke	MEB

### Hybrid

2008	NY837299	Widdybank Fell	Jeremy Roberts
2008	NY837304	Widdybank	Jeremy Roberts

### lrichophorum cespitosum nothosubsp. foerstei



### Trifolium striatum

Knotted Clover

National StatusNoneCounty StatusScarce, declining.

The Usworth record is from a "wild flower seed mix"

### Hart 15/06/85 NZ4835 Appleyard, P.R. Station J L Durkin 21/08/09 NZ319587 Usworth J L Durkin Whitburn 1986 NZ402645 **Golf Course** Whitburn J L Durkin **Golf Course** 1997 NZ402644

### *Utricularia vulgaris* Greater Bladderwort

National Status None County Status Rare

24/04/2011	Ryton Willows,	NZ1523	J L Durkin
	Glebe Pond	6495	
Jul 1968	Slapestone Sike	NY8130	Bellamy,
			Prof D.J.
26 Aug 1996	Stargate	NZ1663	McCutcheon
			D.E.
14/09/2014	Portrack Marsh	NZ464194	F Sarker

### *Triglochin palustre* Marsh Arrowgrass

English Status	Near Threatened
County Status	Common/no decline

This species is declining in England, but at a much slower rate in County Durham. Sites are too many to list.

### Valeriana dioca Marsh Valerian

. . . . . .

English Status Near Threatened County Status Common/no decline

This species is declining in England, but at a much slower rate in County Durham. Sites are too many to list.

### Ulex gallii

Western Gorse

National Status County Status

None Rare

04 Sep 76		Hedleyhope Colliery	Graham, Mrs P.S.
15 Sep 77	NZ270431	D.L.I. Museum	Hall, Mr D.

### *Valeriana officinalis* Valerian

Common

English Status County Status Near Threatened Common/no decline

This species is declining in England, but at a much slower rate in County Durham. Sites are too many to list.

### *Valerianella dentata* Narrow-fruited Cornsalad

National StatusEndangeredCounty StatusRare

The most recent record is in 1974.

09/74 NZ363145 High Goosepool Burnip, M.	1.	
------------------------------------------	----	--

Verbascum lychnitis

White Mullein

National Status County Status Scarce Rare

10/07/09	NZ2461	Gateshead	J L Durkin
10/07/09	NZ2557	Tyne Yard	J L Durkin
10/07/09	NZ2656	Tyne Yard	J L Durkin
		Stockton-	
		Darlington	
		Railway Track,	David
1999	NZ344140	plum trees area	Green



### Veronica officinalis Heath Speedwell

English Status	Near Threatened
County Status	Common/no decline

This species is declining in England, but at a much slower rate in County Durham. Sites are too many to list.

Veronica scutellata

English Status

County Status

**Marsh Speedwell** 

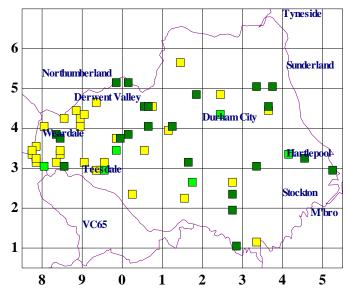
Near Threatened

Some decline

		-	
		Derwent	
		Reservoir:	
		Carrick's	
20-Jun-08	NY985515	Haugh	Andy Mclay
		Elemore	
08-Sep-07	NZ363453	Vale	John O'Reilly
	NZ3332	The Island	
04-Sep-07	3056	Farm Pond	John O'Reilly
25-Jun-05	NZ0545	Waskerley	Brenda Astley
		Tunstall	
25-Jun-05	NZ0640	Reservoir	A & G Young
		Waskerley	
		Way, in	
25-Jun-05	NZ064450	cutting	A & G Young
		Houghton	Bullen
03-Sep-03	NZ3350	le Spring	Consultants
		Pike Whin	
Jul-99	NZ414333	Moor	Alec Coles
02-Sep-97	NZ249434	Bear Park	Alec Coles
			McCutcheon,
21-Jul-97	NY83A	Cow Green	D.E.
		Pikestone	McCutcheon,
09-Jul-97	NY955293	Brow	D.E.
		Bollihope	McCutcheon,
09-Jul-97	NY987346	Common	D.E.

04-Jul-15	NZ280108	Hell Kettles	F Sarker
		Parson	
29-Jul-13	NY9937	Byers	John Richards
23-Jul-12	NZ011518	Pow Hill	A & G Young
23-Jul-12	NZ012517	Powhill	A & G Young
		Pow Hill	Graham, GG
		Meadow	& PS, & J
Jul-96	NZ014515	CWS 3.44	Stobbs
		Burnhope	
29-Jun-11	NY8338	Reservoir	Andy Mclay
		Grasshill	
29-Jun-11	NY841377	Causeway	Andy Mclay
		Seaton	
		Carew Golf	
	NZ5264	Course	
13-Sep-10	2916	Pond	Martin Allen
		Round Hill	
31-Aug-10	NZ011384	Quarry	Andy Mclay
		Warden	
11-Aug-09	NZ370505	Law LNR	Andy Mclay
07-Aug-09	NY853303	Sayer Hill	John O'Reilly
		Hedleyhope	
16-Jul-09	NZ1240	Fell	Andy Mclay
		Burnhope	
		Pond CWS	
27-Jun-08	NZ182482	1.17	CNFC
		Low Barns	
		Dragonfly	
23-Jun-08	NZ167314	Pond	Andy Mclay

### Veronica scutellata



### Vicia lathyroides Spring Vetch

National Status None County Status Rare

	NZ49938	Hartlepool	Martin Allen
25/04/2014	35505	North Sands	
		Hartlepool	lan Lawrence
23/04/1999	NZ492358	Golf Course	
02 May 1972	NZ502352	Hartlepool	GGG
		Slake	
30 Jul 2000	NZ5328	Seaton Sands	DTNFC

### Vicia sylvatica

Wood Vetch

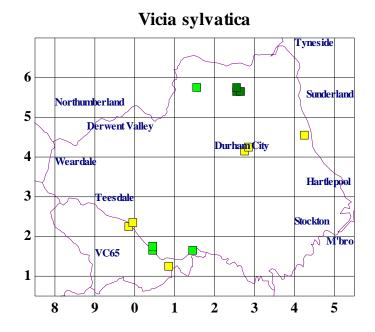
National Status	None
County Status	Scarce, declining.

Our plants are the woodland form, *var sylvatica.* 

The Tyne Yard plants are "hortal" or casual, rather than native.

		Winston	
10-Jun-98	NZ142162	Bridge	DTNFC
2012	NZ047171	Flatts Wood	Fal Sarker
02-Jul-92	NZ044170	Flatts Wood	Peacock, H.
23-Jun-94	NZ046169	Flatts Wood	Sykes, M.
1991	NZ157575	Lintzford	Boyce, R.
15-Jul-09	NZ258571	Tyne Yard	J L Durkin
15-Jul-09	NZ260569	Tyne Yard	J L Durkin
			Andy
01/07/2007	NZ2556	Tyne Yard	McLay

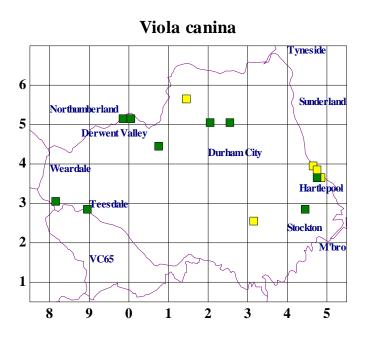




Viola canina	Heath Dog Violet

English Status	Endangered
County Status	Scarce

07/05/05	NY8130	Widdybank Fell	DTNFC
		B6277, W of	Keith Bowie,
		Ettersgill	Keith
		junction, N	Cunningham,
29/05/03	NY891284	verge	Frank Daly.
		N of Carrick's	Keith Bowie,
		Corner, minor	Keith
		road, east	Cunningham,
05/06/03	NY983519	verge.	Frank Daly.
		B6306, S of	Keith Bowie,
		Pow Hill	Keith
		Country Park,	Cunningham,
05/06/03	NZ001511	east verge.	Frank Daly.
Jun-04	NZ070444	Burnhill	Stobbs, J. et
		Junction &	al.
		Longburn Ford	
		LWS 1.51	
		Ousterley	John Durkin
		Wood LWS	and Julie
May-02	NZ207508	1.50	Stobbs
		Sunderland	Graham
06/07/00	NZ4428	Lodge Wood	Megson
			Graham
May-00	NZ4736	Hart railway	Megson

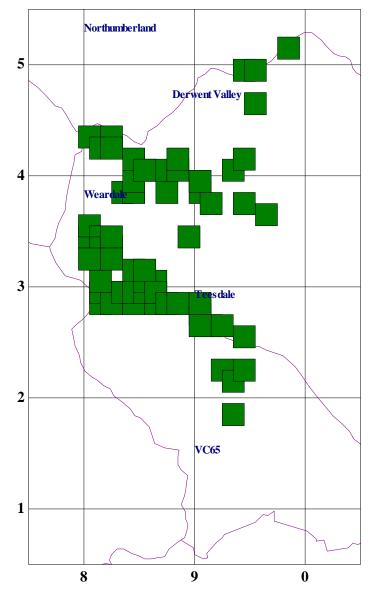


### Viola lutea Mountain Pansy

English StatusNear ThreatenedCounty StatusCommon/no decline

This species is declining in England, but at a much slower rate in County Durham. Sites are too many to list.

Sites are too many to list. The map shows records from 2000 onwards, only.



Viola lutea



### Viola rupestris Teesdale Violet

National Status	Nationally Rare
County Status	Rare

Open and eroded areas in short turf on the sugar limestone of Widdybank Fell. Formerly also at Slapestone Sike, now under the Cow Green Reservoir.

County Durham has a significant proportion of the national distribution of this species.

**Conservation**- All of the sites are in the Upper Teesdale Nature Reserve.

		Cow Green	Ann &
		Nature Trail,	Gordon
21/05/08	NY817296	Exclosure	Young
Jul-05	NY820281	Falcon Clints	J L Durkin
1995	NY8130	Rod's Vein	Findlay, I.
			Wood, D&
01-Jul-06	NY819291	Widdybank Fell	Woods, M
		Widdybank	
		Fell, clearing	Ann &
		up from Red	Gordon
21/05/08	NY81812938	Sike	Young
		Above Wild	M Schober
15/09/09	NY824295	Scar	

# Viola rupestris

5

4

3

2



### Viola x burnatii

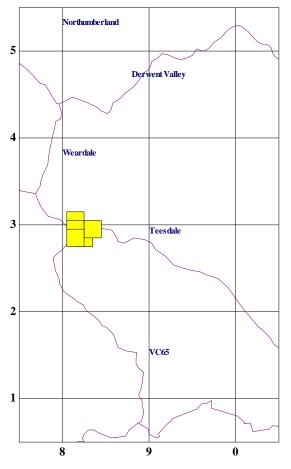
### *Viola rupestris x riviniana* Hybrid Violet

National Status	Vulnerable
County Status	Rare

County Durham has a significant proportion of the national distribution of this hybrid.

On the sugar limestone at Widdybank Fell with the *rupestris* parent. There are no recent records.

**Conservation-** Most of the sites are in the Upper Teesdale Nature Reserve.

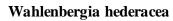


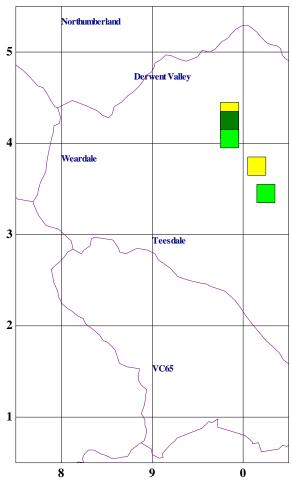
### Wahlenbergia hederacea Ivy-leaved Bellflower

National StatusNear ThreatenedCounty StatusScarce

Well established in Weardale, in the upper part of Stanhope Burn and at Fine Burn.

		Burnhope	McCutcheon,
05/09/98	NY9840	Burn	D.E.
		Stanhope	A and G
25/07/98	NY984(5)429(0)	Burn	Young
27/07/08	NY98589	Stanhope	Andy Mclay
	41921	Burn	
	NY98586		
	42144		
31/07/02	NY985(5)428(0)	Stanhope	A & G Young
	NY985(0)428(5)	Burn	
		Fine Burn	Valerie
Jul-91	NZ025344	LWS 3.0.8	Standen







Photographed in County Durham by UKWildflowers.com

### Woodsia ilvensis Oblong Woodsia

National Status	Endangered
Local Status	Rare, re-introduced

County Durham has a significant proportion of the national distribution of this species.

This fern was known from Falcon Clints and from Cronkley Scar from 1821 until the last specimens were collected, perhaps as late as 1950.

It has recently been re-introduced by Natural England to some of its former sites, using plants of Scottish, Welsh and Lake District origin. A good proportion have survived, but there is no sign of second generation plants yet.



Oblong Woodsia, Woodsia ilvensis in Teesdale

**Conservation**- All of the sites are in the Upper Teesdale Nature Reserve.

		Falcon Clints,	
10/09/13	NY81602847	behind old sheep-fold	John Liam Durkin
09/09/13	NY8329	Cronkley Fell	John Liam Durkin

### Zostera marina

### **Common Eelgrass**

National Status County Status Near Threatened Extinct

Edges of salt marshes.

No recent records



Zostera noltei

### **Dwarf Eelgrass**

National Status County Status Vulnerable Extinct

Edges of salt marshes.

No recent records

### **Bibliography**

**Baker, J.G. & Tate, G.R.** (1868) A new flora of Northumberland and Durham, with sketches of its climate and physical geography. Trans. Nat. Hist. Soc. Northumb., 2, 1-316. (available in modern reprints and free downloads).

Bradshaw, Margaret E. (ed) (2003) The Natural History of Upper Teesdale Durham Wildlife Trust

Cope, Tom and Gray, Alan (2009) Grasses of the British Isles BSBI

**Durham Wildlife Trust** (2007) *MAGical Meadows and the Durham Magnesian Limestone.* Durham Wildlife Trust.

**Graham, G. G.**, (1988). *The Flora and Vegetation of County Durham,* Durham County Conservation Trust.

Lawrence, Ian (1994) A Guide to the Wild Flowers of Cleveland Cleveland County Council

Lowe, Christopher, (1990) Plants of Upper Teesdale Christopher Lowe

Rose, F & O'Reilly C (2006). The Wild Flower Key. Frederick Warne, London.

Stace, C. (2010). New Flora of the British Isles. Cambridge University Press, Cambridge. 3rd ed.

Stewart, A, Pearman, D A and Preston, C D (1994) Scarce Plants in Britain JNCC

Stroh, P. A. A Vascular Plant Red List for England. BSBI 2014

**Swan, G. A.**, (1993). *Flora of Northumberland*. The Natural History Society of Northumbria, Newcastle-upon-Tyne.

Wigginton, M J (1999) British Red Data Books 1 Vascular Plants JNCC

**Winch, N. J, Thornhill, J and Waugh, R.** (1805) *"The botanists guide through the counties of Northumberland and Durham".* Hodgson.

**Winch, N.J.** (1831) Flora of Northumberland and Durham. T. & J. Hodgson. Newcastle. (available as a download pdf from Flora of North East England)

# **Site Index**

Beacon Hill, 104, 136 Bishop Auckland, 22, 33, 87 Bishop Middleham, 62, 63, 152, 155 Bishop Middleham Quarry, 62, 90 Blackhall, 23, 30, 54, 88, 97, 136, 148 Blackhall Rocks, 23, 54, 88, 97, 136, 148 Blue House Gill, 30, 54, 136, 142 Bollihope, 98 Bowlees, 10, 17, 47, 128, 134, 138, 160 Brasside, 118, 125 Brockers Gill, 10, 11, 17, 18, 20, 21 Burnhope Head, 154 Burnhope Seat, 61, 154 Cassop Vale, 47, 56, 136, 155 Castle Eden Dene, 53, 119, 129, 142, 144, 148 Cauldron Snout, 21, 61, 134 Cetry Bank, 32, 33, 40, 41, 67, 77, 93, 100, 137, 158, 165 Chopwell, 87, 144 Cornriggs, 10 Cow Green, 23, 40, 77, 110, 152, 164, 165, 174 **Crimdon Dene**, 30, 148 Crimdon Denemouth, 97 Cronkley Bridge, 11, 33, 34, 67, 79 Cronkley Fell, 40, 41, 42, 58, 63, 70, 81, 83, 96, 110, 129, 134, 164, 165, 176 Cronkley Scar, 15, 21, 130, 134, 176 Darlington, 47, 131, 136, 169 **Dead Stones**, 151, 154 Deepdale, 71, 87, 115, 144, 166 Dent Bank, 15, 17, 21, 33, 134 Dine Holm Scar, 160 Eaglescliffe, 22, 163 Eggleston, 11, 15, 17 **Egglestone Abbey**, 144 Falcon Clints, 70, 98, 106, 130, 132, 137, 152, 174, 176 Flatts Wood, 17, 20, 34, 87, 90 Folly Top, 11, 17 Force Garth, 15, 17, 18 Forest-in-Teesdale, 17, 40, 55, 66, 70, 112, 137 Gateshead, 5, 152, 159, 163, 169 Gibside, 87, 106, 144 Great Wood, 134 Greatham, 31, 145 Greatham Creek, 31, 145

Greenabella, 30 Hamsterley, 8, 12, 16, 73, 98, 106, 141 Hamsterley Forest, 8, 73, 98, 106, 141 Hannah's Meadows, 11 Hart Warren, 30, 64, 90, 105, 114, 135 Hartlepool, 47, 135, 148 Hartlepool Golf Course, 135, 148 Hartlepool Slake, 47, 148 Harton Downhill, 104 Harwood, 11, 15, 17, 18, 21, 40, 66, 77, 79, 133, 137, 139, 154 Hawthorn, 53, 56, 90, 119, 144, 148, 164 Hells Kettles, 119 High Force, 34, 66, 97, 98, 106, 129, 134, 139, 158, 160, 161 Holwick, 15, 17, 20, 21, 79, 134, 160 Holwick Head Bridge, 15, 21, 134 Holwick Scars, 160 Horden, 30, 53, 54, 90 Horsleyhope, 55, 128 Ireshopeburn, 12, 59 Killhope, 110, 112, 117 Lands Wood, 87 Langdon Beck, 10, 11, 15, 16, 17, 18, 21, 32, 34, 77, 79, 100, 137, 138, 139, 158 Low Force, 34, 79, 160 Marsden Hall Quarry, 156, 163 Mickle Fell, 43, 110, 111, 112, 152 Middleton in Teesdale, 11, 15, 18, 67 Middleton Quarry, 81 Nag's Head, 154 Newbiggin, 18, 20, 47, 117 North Gare, 30, 36, 148 Paddock Hill, 87 Path Head Quarry, 152 Peghorn Lodge, 91, 154 Pike Whin, 162 **Pittington**, 56, 156 Pont Burn Wood, 87 Raisby, 56, 59, 62, 156 Red Sike, 67, 96, 109, 110, 137, 158, 165, 174 River Tees, 2, 11, 15, 26, 29, 31, 39, 67, 98, 106, 134, 139, 144, 160 Rookhope Burn, 20, 66 Running Waters, 156 Ryton Willows, 22, 88 Sand Sike, 34, 40, 67, 77, 137, 165 Seaton Carew, 84, 88, 140, 148 Slapestone Sike, 67, 93, 96, 106, 158, 174

Slit Wood, 47, 110 South Tyneside, 119 Stanhope Burn, 175 Stargate, 168 Stockton, 31, 169 Sunderland, 31, 36, 51, 172 Sunderland Cleugh, 51 Swinhope, 12, 19, 81 Temple Park, 113 The Stang,, 152 Thornley Wood, 80, 88 Thrislington, 41, 56, 62, 104, 128, 136, 156 Town Kelloe, 136, 156 Tunstall Hills, 56, 90, 156 **Tunstall Reservoir**, 12, 94 Tyne Yard, 73, 169 **Underhurth**, 18, 19

verge, 10, 11, 12, 14, 16, 17, 18, 19, 20, 47, 55, 75, 98, 112, 155, 156, 164, 172 Verge, 11, 18, 47, 51, 110 Warren House, 30 West Newlandside, 51, 55 Westgate, 12, 13, 15 Whey Sike, 32, 70, 100, 138 Whorlton, 34, 84, 87, 158 Widdybank, 15, 21, 32, 33, 34, 40, 41, 66, 67, 70, 77, 91, 93, 96, 100, 109, 129, 137, 154, 164, 165, 167, 172, 174 Wildscar, 32, 40 Winch Bridge, 8, 11, 19, 20, 21, 29, 66, 98, 108, 128, 133, 134, 158, 160 Wingate Quarry, 156 Winston, 144 Witton-le-Wear, 47, 110 Wolsingham, 13, 75, 110 Wylam, 22, 64