

TABLE OF CONTENTS

INTRODUCTION	3
Proposed Additions to Record of Protected Structures	
Proposed Modifications to Record of Protected Structures	
Proposed Deletions to Record of Protected Structures	17
Existing Record of Protected Structures Index	19
Ballynacally Area	
Ballyvaughan Area	
Bodyke Area	
Boston Area	
Bridgetown Area	
Broadford Area	
Bunratty Area	
Carran Area	
Carrigaholt Area	
Clarecastle Area	
Cloonlara Area	
Connolly Area	
Cooraclare Area	
Corofin Area	
Cratloe Area	
Crusheen Area	
Doolin Area	
Doonaha Area	
Doonbeg Area	
Ennis Area	
Ennistymon Area	
Feakle Area	
Flagmount Area	
Inagh Area	== /
Kilbaha Area	
Killer A rea	
Kilkee Area	
Kilkishen Area	
Killadysert Area	
Killaloe Area	
Killimer Area	
Killinaboy Area	
Kilmaley Area	
Kilmihil Area	
Kilmurry (Sixmilebridge) Area	
Kilmurry McMahon Area	
Kilnamona Area	
Kilrush Area	
Kilshanny Area	
Labasheeda Area	168
Lehinch Area	169

Liscannor Area	172
Lisdoonvarna Area	180
Meelick Area	184
Miltown Malbay Area	185
Mountshannon Area	189
Mullagh Area	190
Newmarket-on-Fergus Area	191
O'Briensbridge Area	196
O'Callaghan's Mills Area	197
Ogonnelloe Area	198
Parteen Area	199
Quilty Area	202
Quin Area	203
Ruan Area	209
Scarriff Area	211
Shannon Area	212
Sixmilebridge Area	213
Spanish Point Area	218
Tuamgraney Area	220
Tubber Area	223
Tulla Area	224
Whitegate Area	229

INTRODUCTION

Section 10(2)(f) of the Planning and Development Act 2000 (as amended) states that the Development Plan shall include objectives for: "The protection of structures, or parts of structures, which are of special architectural, historical, archaeological, artistic, cultural, scientific, social or technical interest."

Section 51(1) of the Planning and Development Act 2000 (as amended) indicates the rationale for providing a Record of Protected Structures, stating that:

"For the purpose of protecting structures, or parts of structures, which form part of the architectural, heritage and which are of special architectural, historical, archaeological, artistic, cultural, scientific, social or technical interest, every development plan shall include a record of protected structures, and shall include in that record every structure which is, in the opinion of the planning authority, of such interest within its functional area."

These structures play an integral part in the life of County Clare and the daily lives of its citizens. These structures are often inhabited or used as places of work, commerce, worship, education, recreation, and contribute positively to the character our towns, villages and countryside.

Accordingly, this Record of Protected Structures has been prepared for the Draft Clare County Development Plan 2023-2029. This document identifies and describes the details of proposed additions, modifications, deletions and all existing Protected Structures in the County.

In addition, objectives for the protection of such structures are included in the Volume 1 Written Statement of the Draft Clare County Development Plan 2023-2029.

What is a Protected Structure?

A protected structure is a building or other feature, (such as a bridge, memorial or castle), which, in the opinion of Clare County Council, is of such special architectural, artistic, archaeological, cultural, social, scientific or technical interest that it should be afforded legal protection so that its intrinsic value can be appreciated by future generations. Such structures can range from the humblest thatched cottage to the largest country house.

Under the Planning and Development Act 2000 (as amended), a *Protected Structure* incorporates the following: -

• The interior of the structure.

- The land lying within the curtilage of the structure
- Any other structures lying within the curtilage and their interiors, and
- All fixtures and features, which form part of the interior or exterior of any structure(s), referred to in subparagraph (a) or (c).

"where a structure is protected, the protection includes the structure, its interior and the land within its curtilage (including their interiors) and all fixtures and features which form part of the interior or exterior of all these structures." (Architectural Heritage Protection - Guidelines for Planning Authorities, Department of Environment, Heritage and Local Government 2004)

Provision is also made for protection to be extended to include features such as gate lodges, gazebos, etc., which have passed into new ownership through the break-up of an estate or the division of a property.

How do I find out if a structure is protected?

All protected structures in County Clare are listed in this Record of Protected Structures. Further clarification may be sought from the Planning Authority.

Responsibilities

Under the provisions of Section 58(1) of the Planning and Development Act 2000 (as amended) "each owner and each occupier shall, to the extent consistent with the rights and obligations arising out of their respective interests in a protected structure or a proposed protected structure, ensure that the structure, or any element of it which contributes to its special architectural, historical, archaeological, artistic, cultural, scientific, social or technical interest, is not endangered". Section 58(4) further indicates that "Any person who without lawful authority, causes damage to a protected structure or a proposed protected structure shall be guilty of offence"

Advice

The Planning Authority is in a position to offer advice, guidance, help and information to the stakeholders in the county on its built heritage, be they owners, occupiers, auctioneers, architects, engineers, solicitors, builders or members of the public.

Development affecting a Protected Structure:

Due to a number of factors, not least the fact that many modern building materials and techniques are often harmful to the fabric of old buildings, due consideration must be given to the use of appropriate materials and methods when undertaking works on Protected Structures. Special provisions have been made in the Planning and Development Act 2000 (as amended) to address the issue of developments that affect protected structures. These provisions include the removal of the usual categories of 'exempted development'.

In order to undertake works on a Protected Structure, an owner or occupier must be in possession of either:

- <u>Planning Permission</u> if the proposed works will materially alter the character of the structure.
- Section 57 Declaration This declaration is available from the Planning Authority of Clare County Council and can identify the nature and scope of works that may be undertaken which will not affect the character of the building. Any works to a Protected Structure, which would be normally considered to be 'exempted development', will require planning permission or a Section 57 Declaration. Such works include extensions to the rear, side or front or internal changes.

Planning Permission Procedures for Protected Structures

Where an application relates to a development which would consist or comprise the carrying out of works to a protected structure or proposed protected structure (including the grounds in which the structure is located) newspaper advertisements and site notices must state that fact. Planning Applications for such developments must be accompanied by sufficient plans, drawings and particulars to show how the proposed development would affect the character of the structure. It is not possible to apply for outline planning permission for development work on a protected structure.

Where a Protected Structure is also listed as a Recorded Monument the National Monuments Service must be informed in writing, detailing the proposed work and how it will be undertaken and completed. No work shall commence unless and until the National Monuments Service have given their consent. (National Monuments (Amendment) Act, 1994: Section 12).

For further information please contact:

Planning Department,

Economic Development Directorate,

Clare County Council,

Arás Contae an Chláir,

New Road,

Ennis

Phone: 065-6821616

Email: planoff@clarecoco.ie

PROPOSED ADDITIONS TO THE RECORD OF PROTECTED STRUCTURES

Proposed additions to the Record of Protected Structures are included as the addition is considered "necessary or desirable in order to protect a structure, or part of a structure, of special architectural, historical, archaeological, artistic, cultural, scientific, social or technical interest" as per Section 54(a) of the Planning and Development Act 2000, as amended.

Prop. RPS No.	NAME and ADDRESS	STRUCTURE TYPE	TOWNLAND	NEAREST TOWN or VILLAGE
889	Lime Kiln, Kilmurry	Lime Kiln	Kilmurry	Sixmilebridge
890	Mountshannon Garda Station	Garda Station	Main Street	Mountshannon
891	The Old Forge, Mountshannon	Forge	Mountshannon	Mountshannon
892	St Coolan's Well, Tuamgraney	Well	Tuamgraney	Tuamgraney
893	St Mary's Church, Kilmurry McMahon	Church	Drumdigus	Kilmurry McMahon
894	Crughaun Mediaeval Church, Bunratty Lower	Church	Ballinphunta	Bunratty
895	Parochial House, Kilshanny	Parochial House	Kilshanny	Kilshanny
896	Broadford Bridge (No1)	Bridge	Broadford	Broadford
897	Broadford Bridge (No2)	Bridge	Broadford	Broadford
898	Broadford Graveyard Steps and Walls	Graveyard	Broadford	Broadford
899	Barrly Thomous Bridge, Woodcock Hill	Bridge	Woodcockhill	Meelick
900	ESB Building, Shantraud, Killaloe	Building	Shantraud	Killaloe
901	Waterways Ireland Building, Killaloe	Building	Shauntraud	Killaloe
902	Cloonwhite North Bridge	Bridge	Cloonwhite North	Cree
903	Saw Mills, Clarecastle	Saw Mill	Clarecastle	Clarecastle
904	Old Garda Station/RIC Barracks, Quin	Garda Station/RIC Barracks	Quin	Quin
905	Tuamgraney Pier, Tuamgraney	Pier	Tuamgraney	Tuamgraney
906	Cratloemoyle Mediaeval	Church	Cratloemoyle	Cratloe

	Church, Cratloe			
907	Old Court House, Kilkee	Courthouse	Kilkee	Kilkee
908	Old Cinema Royal Parade, Killaloe	Cinema	Killaloe	Killaloe
909	Old School House, New Street, Killaloe	School House	New Street	Killaloe
910	AIB (Provincial Bank), Royal Parade, Killaloe	Bank	Royal Parade	Killaloe
911	Mount Prospect House, New Street, Killaloe	House	New Street	Killaloe
912	Murphy's Pub, Kilkee	Public House	Kilkee	Kilkee
913	Folly at Doonass	Folly	Doonass	Doonbeg
914	Keane's Bar, Main Street, Mountshannon	Public House	Main Street	Mountshannon
915	Kilballyowen Lodge, Carrigaholt	House	Carrigaholt	Carrigaholt
916	The Pound, Spancil Hill	Building	Spancil Hill	Spancil Hill
917	Brookville House, Broadford	House	Broadford	Broadford
918	Famine Bridge	Bridge	12 O'Clock Hills	Kilkishen

NIAH No.: **Structure:** Lime Kiln Date: Not known In use as: Not in use Additional Use: N/A

RPS No.: 889

Historical Use: lime

Rating: local

Name: Lime Kiln NGR: 147216 ; 170022 Area: Kilmurry Map: Volume 2 **Townland:** Kilmurry Map reference:

Summary description: Free standing stone built structure with single brick arched opening into chamber. Rare brick arch over draw hole. Substantial restoration has already been carried out and there is potential to make this a feature of local heritage in the landscape

Categories of special interest: Technical,

Archaeological.



RPS No.: 890 NIAH No.: Structure: Barracks

Date: 19th century In use as:

Additional Use: N/A Historical Use: Constabulary Barracks Rating: Regional

Name: Mountshannon Garda NGR: 152230 ; 169907 Station Map: Volume 2 Area: Main Street Map reference:

Townland: Mountshannon

Summary description: A 19th century 4 bay building with 2 storey return. Pitched hipped slate roof with brick chimneys and timber sliding sash windows. Arched entrance door to Main Street and rendered masonry walls.

Categories of special interest: Architectural; streetscape

historical;



RPS No.: 891 NIAH No.: Structure: Forge 19th century

In use as: store Additional Use: N/A Historical Use: forge Rating: local

Name: The Old Forge NGR: 171070; 186815 Area: Mountshannon Map: Volume 2 Townland: Mountshannon Map reference:

Date: late 18th or early Summary description: single storey stone built structure with pitched roof, smaller building attached with corrugated iron roof This is one of the older buildings of the village, and is part of the historic streetscape and a visible link to forge made ironwork in the locality.

Categories of special interest: Streetscape\setting; historical;

technical.



RPS No.: 892 NIAH No.:

In use as: well house Additional Use: N/A Historical Use: Well Rating: local

Name: St Coolan's Well **NGR:** 562418 ; 682476 Area: Tuamgraney Map: Volume 2 Structure: Well house **Townland:** Tuamgraney Map reference:

Date: early 19th century Summary description: Small sandstone building on roadside with vaulted stone roof and small opening to well. Described as

Tobercoolan on 1840 map.

Categories of special interest: Holy Well CL-28-052

Historical: setting:



RPS No.: 893 NIAH No.: Structure: Church **Date:** 1803 In use as: In use Additional Use: N/A Historical Use: Church Rating: local

Name: St Mary's Church **NGR:** 111553 ; 157027 Area: Drumdigus Map: Volume 2 Townland: Kilmurry McMahon Map reference:

Summary description: According to the Killaloe Diocese The cruciform church at Kilmurry McMahon was built in 1803. A stone with the 1803 date has a quotation from St. Luke 11:28 'happy are they who hear the word of God and keep it'. A major renovation took place in 1974, when the roof was replaced and the galleries removed.

Categories of special interest: architectural; historical



RPS No.: 894 NIAH No.: CL062-007-001, CL62-007-002, CL062-008 Structure: Church Date: Pre 1700

Structure: Church
Date: Pre 1700
In use as: Graveyard
Additional Use: N/A

Historical Use: Church Rating: Regional

Name: Crughaun Mediaeval

Area: Ballinphunta Lower Townland: Cratloe

Summary description: This ancient site contains three national monuments including a megalithic tomb. Only two walls of the old church remain standing.

NGR: 147904: 161675

NGR: 157324 : 172789

Map: Volume 2

Map reference:

Map: Volume 2

Map reference:

Categories of special interest: Historical; archaeological;



RPS No.: 895 NIAH No.:

Structure: Parochial House

Date: late 19th century In use as: Vacant Additional Use: N/A Historical Use: Parochial House Rating: Regional Name: Parochial House
Area: Kilshanny
Townland: Kilshanny

Map: Volume 2
Map reference:

Summary description: Two storey 2 hipped roof building with double gable to front and central porch, with centrally located chimneys. This is an imposing parochial house, in the style of many built in the late 19th century adjacent to churches. There are historic photographs of evictions where it is in the background.

Categories of special interest: Architectural; setting.



RPS No.: 896
NIAH No.:
Structure: Bridge
Date: 19th century
In use as: Bridge

In use as: Bridge
Additional Use: N/A
Historical Use: Bridge
Rating: local

Name: Broadford Bridge (No1)

Area: Broadford
Townland: Broadford

Summary description: This two arched bridge which has been landscaped on the east side into a riverside walk ending in another single arched bridge CL-R466-004.00. Both bridges recommended for inclusion due to the fact that they are both important elements in the town.

Categories of special interest: Technical; historical; streetscape;

detail\design.



RPS No.: 897
NIAH No.:
Structure: Bridge
Date: 19th century
In use as: Bridge
Additional Use: N/A
Historical Use: Bridge
Rating: local

Name: Broadford Bridge (No2)
Area: Broadford
Townland: Broadford

NGR: 157403; 172589
Map: Volume 2
Map reference:

Summary description: This single arched bridge CL-R466-004.00 is the entry point to the riverside walk ending in the main two arched bridge in the centre of the town. Both bridges recommended for inclusion due to the fact that they are both important elements in the town.

Categories of special interest: Technical; historical; streetscape detail\design.



NIAH No.: Structure: Graveyard Date: 19th century In use as: Graveyard Additional Use: N/A Historical Use: Graveyard Rating: Regional

RPS No.: 898

Name: Broadford Graveyard Steps NGR: 157219; 172741 and Walls Map: Volume 2

Area: Broadford Map reference: Townland: Broadford

Summary description: The church which originally stood on this site has long been demolished; the walls remain along with the gates, steps, headstones and some mature lime trees.

Categories of special interest: streetscape\setting; historical.



RPS No.: 899 NIAH No.: Structure: Bridge **Date:** 19th century In use as: Bridge **Additional Use:** N/A

Historical Use: Bridge

Name: Barrly Thomous Bridge NGR: 151261 ; 161936 Area: Woodcock Hill **Townland:** Meelick

Map: Volume 2 Map reference:

Summary description: This bridge is an unusual, high, single arched sandstone bridge over a deep gorge. It is very well constructed and worthy of preservation.

Categories of special interest: design\detail; materials;

personality association.



RPS No.: 900 NIAH No.:

Rating: local

Name: ESB Building Area: Mill Yard, Shantraud **Townland:** Killaloe

NGR: 170559 ; 172727 Map: Volume 2 Map reference:

Structure: Building Date:mid 18th century In use as: store Additional Use: N/A Mill

Rating: Regional

Summary description: Two storey stone building with brick details, large span timber roof structure. These buildings and yards

are the remains of the Marble Mills that existed here since the mid Historical Use: Marble 18th Century, with a remarkable amount of historic fabric remaining. They are part of the Canal system and the industrial heritage of Killaloe.

Categories of special interest: technical; historical;

treetscape\setting; interior



RPS No.: 901 NIAH No.: Structure: Building

Date: mid 19th century **Townland:** Killaloe In use as: store

Additional Use: N/A Historical Use: goods

Rating: Regional

Name: Waterways Ireland **NGR:** 170484 ; 172934 Building Map: Volume 2 Area: Shantraud Map reference:

Summary description: This is a modest stone building built of random coursed stone with brick quoins and details around openings; Pitched slate roof .Built in the style of Railway

buildings of the 19th century.

Categories of special interest: Streetscape\setting; Architectural;



RPS No.: 902 NIAH No.: Structure: Bridge **Date:** 19th century In use as: Bridge **Additional Use:** N/A

Historical Use: Bridge Rating: local

Name: Cloonwhite North Bridge NGR: 107304 ; 166831 Area: Cloonwhite North Map: Volume 2 **Townland:** Cloonwhite North Map reference:

Summary description: Old stone bridge with shallow arch and

low walls each side of roadway crossing. Categories of special interest: Technical



NIAH No.: Structure: Saw Mill **Date:** 1846-1847 In use as: vacant Additional Use: N/A Historical Use: Corn Store

RPS No.: 903

Rating: Regional

Name: Saw Mills NGR: 135192 ; 174042 Area: Ouay Road Map: Volume 2 Townland: Clarecastle Map reference:

Summary description: 6 storey building with pitched roof and gable ends and one tall chimney stack remaining; 2 storey and lower structures form yard of building. Built of limestone with brick chimneys and details; This is a very significant building in Clarecastle. Scott's Corn Store, built in 1846 /1847, which was the Clare Saw Mills by 1911.

Categories of special interest: Technical; historical; streetscape;



RPS No.: 904 NIAH No.: Structure: Building Date: mis-late 19th c In use as: Dwelling Additional Use: N/A Historical Use: RIC Barracks Rating: local

Historical Use: Quay

Rating: Regional

Rating: National

Historical Use:

In use as: Vacant

Historical Use:

Rating: Regional

Courthouse Rating: Regional

Name: Old Garda Station NGR: 141673 : 174617 Area: Ouin House Map: Volume 2 Townland: Quin Map reference:

Summary description: 2 storey 3 bay building facing main road with 2 storey return facing side road, located on significant road junction; brick chimneys and small front porch, bay window to side. Decorative barges on gables This building is intact and well mannered in its layout and design, and has a milestone on the corner (RPS 323). Outbuildings are intact.

Categories of special interest: Architectural; design\details;

streetscape\setting.



RPS No.: 905 Name: Tuamgraney Pier NIAH No.: (Reddan's Quay) Structure: Ouay Area: Tuamgraney Date: late 18thc. Townland: Tuamgraney In use as: Pier, mooring Additional Use: N/A

Summary description: While early19th Century in appearance this quay predates scariff harbor and may be 18th century limestone pier walls and remaining limestone mooring posts.

NGR: 164324 ; 183411 Map: Volume 2

Map reference:

Categories of special interest: Technical; historical; materials;



RPS No.: 906 Name: Cratloemoyle Medieval NGR:: NIAH No.: Church Map: Volume 2

Area: Cratloemoyle Structure: Church Map reference: **Date:** Pre 1700 Townland: Cratloe

Summary description: Pre reformation single nave church, in In use as: Ruins

Additional Use: N/A ruins, RMP No CL062-020

Historical Use: Church Categories of special interest: Archaeological; historical;

detail\design.



(clare library)

RPS No.: 907 Name: Old Courthouse NGR: 088759 ; 160142 NIAH No.: Area: Gratten Street Map: Volume 2 Structure: Courthouse Townland: Kilkee Map reference:

Date: mid 19th century Summary description: 2 Storey detached building, 3 bay In use as: Vacant separate entrances to ground and first floors, gables and pitched Additional Use: Local slate roof. This is an example of a country courthouse, simple authority offices

layout, important structure in streetscape.

Categories of special interest: streetscape\setting; Architectural;



RPS No.: 908 NGR: 170384 ; 172930 Name: The Old Cinema NIAH No.: Area: Royal Parade Map: Volume 2 Structure: Cinema Townland: Killaloe Map reference: Date:

Summary description: 3 storey former cinema built of local random coursed sandstone. Prominent location and importance to Additional Use: N/A the streetscape, coupled with the social importance in the memories of the people of Killaloe. Though roofless at present, it is ver capable of being re-developed. It is constructed of very good quality stonework and any new use would enhance its presence in

the streetscape.

Categories of special interest: Historical; streetscape; materials.



RPS No.: 909 NIAH No.: Structure: School House

Rating: Regional

Date: 1901 In use as: Vacant Additional Use: N/A Historical Use: School

Name: The Old School House NGR: 169899 ; 173044 Area: New Street Map: Volume 2 Townland: Killaloe Map reference:

Summary description: Built in 1901 as 'the New Boy's School' this building has quite a presence on the street. It has many of its original features remaining; of particular interest are the still intact forge-made gates.

Categories of special interest: Architectural; design\detail;

setting



RPS No.: 910 NIAH No.: Structure: Bank Date: 1901 In use as: Bank Additional Use: N/A Historical Use: Bank Rating: Regional

Name: AIB (Provincial Bank) NGR: 170387 ; 172896 Area: Royal Parade Map: Volume 2 Map reference: Townland: Killaloe

Summary description: This is a very important building built in 1901 for the Provincial Bank, designed by Carroll & Batchelor [James Rawson Carroll and Frederick Batchelor], who designed the Eye and Ear Hospital on Adelaide Road in Dublin, is of high quality and turns the corner site very well. There are 2 National Monuments listed, a holy well (CL045-033013) and a Sheela-nagig (CL045-033014) in the back garden of the AIB.

Categories of special interest: Architectural; design\detail

streetscape; historical (site)



RPS No.: 911 NIAH No.: Structure: House In use as: Vacant Additional Use: N/A Historical Use: Secondary School and house.

Rating: Regional

Name: Mount Prospect House **NGR:** 169855 ; 173018 Map: Volume 2 Area: New Street Map reference: Townland: Killaloe

Date: early 19th century Summary description: This is an early house with a planned garden and mature specimen trees. It was used as St Senan' Secondary School from 1938 to 1968 and is important locally. To note specially that there are specimen trees which can be seen from the road and are part of the original garden planting.

Categories of special interest: Architectural;

streetscape; gardens\trees.



RPS No.: 912 NIAH No.: Structure: Bar Date: early 19th C In use as: public house Additional Use: N/A Historical Use: Bar and Residence Rating: Regional

Name: Murphy's Bar NGR: 088802 ; 160061 Map: Volume 2 Area: Gratten Street Townland: Kilkee Map reference:

Summary description: 2 storey 3 bay detached building with hipped slate roof. Simple 19thC timber shopfront with original glazed fanlight over door. This early building is important to the streetscape, as a detached building with hipped roof (unusual) and its historic shopfront is intact.

Categories of special interest: Streetscape; architectural

materials:



NIAH No.: Structure: folly\turret Townland: Clonlara

RPS No.: 913

Date: late 18th C\early 19th C. In use as: Runis

Additional Use: N/A Historical Use: Folly Rating: Regional

Name: Folly at Doonass **NGR:** 164895 ; 161482 Map: Volume 2 **Area:** Doonass Estate Map reference:

Summary description: This structure is identifiable on promontory of the river Shannon and a known landmark associated with Doonass House (derelict).

Categories of special interest: Historical; architectural;



RPS No.: 914 NIAH No.: Structure: public house and residence **Date:** 1880-1900 In use as: Residence Bar and Shop Additional Use: N/A Historical Use: Residence Bar and Shop Rating: Regional

Name: Keane's Bar NGR: 171220 ; 186850 Area: Main Street Map: Volume 2 **Townland:** Mountshannon Map reference:

Summary description: Terraced four-bay two-storey house, built c. 1890, with pubfront inserted to ground floor. Pitched slate root with lined-and-ruled rendered chimneystacks, aluminium rainwater goods and with flat-roofed felt canopy over pubfront Channelled rendered walls to ground floor, lined-and-ruled rendered walls with honeycombed rendered panels to first floor having render end pilasters, moulded render architraves and plat band between floors. Plastic lettering set on timber fascia over pubfront. Timber sliding sash windows. Replacement timber glazed doors and display window.

Categories of special interest: Architectural; artistic; social



RPS No.: 915 **NIAH No.:** 20406506 Structure: House Date: 1780-1820 In use as: House **Additional Use:** N/A Historical Use: Residence Rating: Regional

Name: Kilballyowen Lodge NGR: 078485 ; 151036 Area: Kilballyowen Map: Volume 2 **Townland:** Carrigaholt Map reference:

Summary description: Detached L-plan three-bay two-storey house, built c. 1800, with three-bay two-storey return. Flat-roofed porch added to centre and bay window removed, c. 1980. Hipped slate and artificial slate roofs with cast-iron rainwater goods and three rendered chimneystacks. Rendered walls. Timber sliding sash and replacement windows. Timber panelled door to porch. Detached five-bay two-storey outbuilding, with dormer attic added, c. 1985. Pair of cut-stone gate piers. Pair of rendered panelled piers with moulded pyramidal capping.

Categories of special interest: Architectural



RPS No.: 916 NIAH No.:

Structure: Farmhouse **Townland:** Spancilhill with mid 19th century

house

In use as: vacant Additional Use: N/A **Historical Use:** Residence and Pound Rating: Regional

Name: The Pound **NGR:** 139435 ; 180167 Map: Volume 2 **Area:** Spancilhill Map reference:

Date: early 19th century Summary description: This structure is located on the Cross of Spancilhill (made famous in the ballad), was The Pound, and subsequently a farmhouse and associated outbuildings. Excellent stonework and the buildings give structure to the corner of the crossroads.

Categories of special interest: architectural; historical

streetscape; materials



RPS No.: 917 NIAH No.: Structure: House **Date:** late 18th\early 19th century In use as: vacant Additional Use: N/A **Historical Use:** dwelling

Rating: Regional

Name: Brookville House NGR: 157306 ; 172756 Area: Coolagh Map: Volume 2 Map reference: Townland: Broadford

Summary description:2 storey, 3 bay building addressing main junction of road in Broadford; rear of house addresses gardens leading to river. Located at a very important junction, this modest building has become dilapidated recently. It had 6/6 up and down sash windows until very recently and its roof is intact.

Categories of special interest: Architectural; streetscape

historical;



RPS No.: 918 NIAH No.: Structure: Bridge **Date:** 19th century In use as: Bridge Additional Use: N/A Historical Use: Bridge historical; Rating: Regional

Name: Famine Bridge NGR: 152230 ; 169907 Area: 12 O'Clock Hills Map: Volume 2 Map reference: Townland: Kilkishen

Summary description: This is a 19th century limestone arch bridge, with bench mark (OS Datum) shown on OSI historic map. Categories of special interest: Architectural; streetscape



PROPOSED MODIFICATIONS TO THE RECORD OF PROTECTED STRUCTURES

Proposed modifications to the Record of Protected Structures are included to provide greater clarity regarding the structure.

Prop. RPS No.	NAME and ADDRESS	STRUCTURE TYPE	TOWNLAND	NEAREST TOWN or VILLAGE
442	Old Courthouse, Killaloe	Courthouse	Killaloe	Killaloe
599	Nixon's Cottage, Cloonleary	House	Cloonleary	Tulla
457	Lisdoonvarna Spa Buildings, Lisdoonvarna	Spa Buildings	Lisdoonvarna	Lisdoonvarna

RPS No.: 442 NIAH No.: 20300811 Structure: Courthouse Townland: Killaloe **Date:** 1820-1840 In use as: Not in use Additional Use: N/A Historical Use: Courthouse

Rating: Regional

NGR: 128698 : 213617 Name: The Courthouse Area: Killaloe Map: Volume 2 Map reference: I8

Summary description: Detached five-bay two-storey sandstone ashlar courthouse, c.1830, comprising three-bay double-height recessed central block having round-headed window openings and single-bay two-storey advanced end bays having pedimented moulded architraves to door openings with recessed panels over. The interior of this building has not been modernised and retains original fittings and fixtures which are of historic significance.

Categories of special interest: Architectural, Streetscape/Setting, Materials



RPS No.: 599 Name: Nixon's Cottage NGR: 147522 ; 181518 NIAH No.: N/A Area: Tulla Map: Volume 2 Structure: House Townland: Cloonaleary Map reference: I8 **Date:** 1770-1790 Summary description: Three-bay two-storey formally designed In use as: Vacant house, built c.1782. Single-bay lean-to extension to the rear. Additional Use: N/A Largely unaltered and in almost original condition since 1782 Historical Use: Outbuilding and detached forge within curtilage of house. Residence Categories of special interest: Architectural, Detail/Design Rating: Regional



RPS No.: 457 NIAH No.: 20300108 Structure: Spa Buildings **Date:** 1880-1900 In use as: Spa Additional Use: N/A Historical Use: Spa Buildings Rating: Regional

Name: The Spa **NGR:** 113554 ; 197939 Area: Lisdoonvarna Map: Volume 2 Map reference: I1 **Townland:** Lisdoonvarna

Summary description: Group of detached spa buildings comprising: five-bay single-storey pump house, c.1890, with three-bay recessed central block having gablet and single-bay gabled end bays with round-headed openings having hood mouldings over: three-bay two-storey bath house, c.1940, with full-height pilaster strips and lattice roof parapet: three-bay single-and-two-storey ancillary buildings, c.1975.

Categories of special interest: Architectural,

Streetscape/Setting



Note: Text Modification for Protected Structure in green above.

PROPOSED DELETIONS TO THE RECORD OF PROTECTED STRUCTURES

Proposed deletions to the Record of Protected Structures are included as it is considered that the protection of the structure or part is no longer warranted as per Section 54(a) of the Planning and Development Act 2000 (as amended)

Prop. RPS No.	NAME and ADDRESS	STRUCTURE TYPE	TOWNLAND	NEAREST TOWN or VILLAGE
303	Vigo Cottage, Corofin	House	Corofin	Corofin
693	Sean Lemass Library, Shannon	Library	Shannon	Shannon
695	Tim Murphy Library, Ennistymon	Library	Ennistymon	Ennistymon
696	DeValera Library, Ennis	Library	Ennis	Ennis

RPS No.: 303	Name: Vigo Cottage	NGR: 126119 ; 190924
NIAH No.: N/A	Area: Corofin	Map: Volume 2
Structure: House	Townland: Corofin	Map reference: I4
Date: Mid 20th century	Summary description: Thatched	three bay single storey cottage
In use as: Residence	with two storey extension and bay	windows
Additional Use: N/A	Categories of special interest:	Architectural, Detail/Design,
Historical Use:	Materials, Vernacular	



RPS No.: 693	Name: Sean Lemass Library	NGR: 140573 ; 162310
NIAH No.: N/A	Area: Shannon	Map: Volume 2
Structure: Library	Townland: Tullyglass	Map reference: 111
Date: 1970's	Summary description: Single-stor	rey building, steel space frame
In use as: Public	structure, extensive glazing, slate	and masonry screen walls,
	steel framed covered entrance wa	llkway. One of a suite of four
	companion structures in Clare.	•
Historical Use: Library	Categories of special interest: Ar	chitectural, Historical, Artistic,
Rating: Local	Cultural	



RPS No.: 695	Name: Tim Murphy Library	NGR: 113036 ; 188496	
NIAH No.: N/A	Area: Ennistymon	Map: Volume 2	
Structure: Library	Townland: Ennistymon	Map reference: 13	
Date: 1970's	Summary description: Single storey building, steel space frame		
In use as: Public	structure, extensive glazing, slate and masonry screen walls, steel		
Library	framed covered entrance walkway. One of a suite of four		
Additional Use: N/A	companion structures in Clare.		
Historical Use: Library	Categories of special interest: Architectural, Historical, Artistic,		
Rating: Local	Cultural		



RPS No.: 696	Name: DeValera Library	NGR: 133736 ; 177632	
NIAH No.: N/A	Area: Ennis	Map: Volume 2	
Structure: Library	Townland: Lifford	Map reference: 17	
Date: 1975	Summary description: Single storey building, steel space frame		
In use as: Public	structure, extensive glazing, slate and masonry screen walls, steel		
Library	framed covered entrance walkway. One of a suite of four		
Additional Use: N/A	companion structures in Clare.		
Historical Use: Librar	YCategories of special interest: Architectural, Historical, Artistic,		
Rating: Local	Cultural		



INDEX

RPS		STRUCTURE		NEAREST
No.	NAME	TYPE	TOWNLAND	TOWN or VILLAGE
487	Paradise House	House	Ballynagard	Ballynacally
183	Ballycorick Bridge	Bridge	Ballycorick	Ballynacally
100	Christ Church	Church	Knappoge	Ballynacally
196	Clondegad Bridge	Bridge	Ballynacally	Ballynacally
118	Clondegad Church	Church	Knockalehid	Ballynacally
030	Ballycorick House	House	Ballycorick	Ballynacally
031	Clondegad House	House	Knockalehid	Ballynacally
037	The Glebe House	House	Clondegad	Ballynacally
	Cornfield House Gate			
349	Lodge	House	Cornfield	Ballynacally
243	Inisdadrum Oratory	Church	Coney Island	Ballynacally
174	Racket Hall	House	Lavelly South	Ballynacally
195	The Old School House	House	Ballynacally	Ballynacally
231	VR Letter Box	Letter Box	Ballynacally	Ballynacally
412	New Quay Harbour	Harbour	Ballyvelaghan	Ballyvaughan
241	Corcomroe Abbey	Abbey	Corcomroe	Ballyvaughan
	Ailwee Caves Visitors'	Rubble stone-clad		
309	Centre	building	Ailwee	Ballyvaughan
261	Newtown Castle	Towerhouse	Gleninagh	Ballyvaughan
291	Muckinish Castle	Towerhouse	Muckinish West	Ballyvaughan
	St. John The Baptist's			
156	Church	Church	Ballyvaughan	Ballyvaughan
319	Fountain	Fountain	Ballyvaughan	Ballyvaughan
012	Gregan's Castle Hotel	House	Gragan East	Ballyvaughan
167	St. Patrick's Church	Church	Dooneen	Ballyvaughan
003	Ballyallaban House	House	Ballyallaban	Ballyvaughan
015	Mount Vernon Lodge	House	New Quay	Ballyvaughan
017	Rockmount House	House	Ballyvelaghan	Ballyvaughan
304	Thatched House	House	New Quay	Ballyvaughan
	Ballyvelaghan			
007	Schoolhouse	Schoolhouse	New Quay	Ballyvaughan
011	Finavarra House	House	Finavarra	Ballyvaughan
014	J. M. Mooney and Sons	House	Ballyvaughan	Ballyvaughan
	St. Calmanda Chamband	Church and cut-		
225	St Colman's Church and	stone-built	D' 1	D-11
235	Mausoleum	mausoleum Martalla Tarrar	Bishopsquarter	Ballyvaughan
342	Finavarra Martello Tower	Mortello Tower	Rine Gleninagh	Ballyvaughan
320	Cregg Deserted Village	Deserted village		Ballyvaughan
330 001	Tobercornan Well	Well-house	Gleninagh North	Ballyvaughan
204	Abbey House Fanore Bridge	House Bridge	Bealaclugga Fanore More	Ballyvaughan Ballyvaughan
008	Fanore Bridge Former Garda Station	House	Fanore More Fanore	Ballyvaughan
318	Deserted Village	Deserted village	Cathair Bheannach	Ballyvaughan
283	Gleninagh Castle	Towerhouse	Gleninagh	Ballyvaughan
203	Rhodesia House/New	10 Welliouse	Gionnagn	Dany raugnan
340	Quay House	House	Ballyvelaghan	Ballyvaughan
670	Ó'Dálaigh Monument	Stone Pillar	Ballyvelaghan	Ballyvaughan
326	Beach House	House	New Quay	Ballyvaughan
		Boathouse and		, , , , , , , , , , , , , , , , , , , ,
413	Boathouse	Slipway	Loughrask	Ballyvaughan
414	Former landing place/pier	Landing place/pier	Lough Rask	Ballyvaughan
415	Bournapeaka Pier	Pier	Knocknagroagh	Ballyvaughan
416	Castle Quay	Quay	Ballyvaughan	Ballyvaughan
417	Ballyvaughan Pier	Pier	Lisnanard	Ballyvaughan
	Rathborney Church &	Church and		
418	Graveyard	Graveyard	Ballyvaughan	Ballyvaughan
	Gragan Castle	Hall House	Gragan West	Ballyvaughan

RPS	NAME	STRUCTURE	TOWNLAND	NEAREST TOWN or
No.		TYPE		VILLAGE
420	Flood's Cottage	House	Finavarra	Ballyvaughan
421	Coolsiva/Gleninagh Pier	Pier	Aghaglinny North	Ballyvaughan
400		Coastal Artillery		
422	Aughinish Martello Tower	Battery	Aughinish	Ballyvaughan
423	Pier and Quay (former)	Pier and Quay	Lough Rask	Ballyvaughan
424	Harbour Hill	Pier and Quay	Ballyconry	Ballyvaughan
425	Bell Harbour	Pier and Quay	Moneen	Ballyvaughan
225	Disability of Linkshouse	T : =1-41	Murroughtoohy North	Dellemensken
335 667	Black Head Lighthouse St. Patrick's Church	Lighthouse Church	Fanore More	Ballyvaughan Ballyvaughan
007	St. Patrick's Church	Church	Murroughtoohy	Danyvaugnan
555	Stone Éire Signs	Stone Éire Signs	North	Ballyvaughan
333	Church of Our Lady of the	Stolle Elle Signs	North	Danyvaugnan
103	Assumption	Church	Coolready	Bodyke
068	Fort Edward	House	Coolready	Bodyke
072	Cottage	Cottage	Carrownagoul	Boston
098	All Saints Church	Church	Kylecreen	Boston
307	Kelly's	Cottage	Tulla Cross	Boston
190	Bridgetown Bridge	Bridge	Bridgetown	Bridgetown
172	St. Thomas' Church	Church	Ardnataggle	Bridgetown
073	The Forge	House	Ardnataggle	Bridgetown
427	Glenomra House	House	Ballyquin More	Bridgetown
188	Kilbane Bridge	Bridge	Kilbane	Broadford
099	St Mary's Church	Church	Kilbane	Broadford
086	Hurdleston House	House	Broadford	Broadford
347	Annalay Gate Lodge	House	Coolagh	Broadford
428	Glebe House	House	Drimeenagun	Broadford
429	The Old Barracks	House	O'Shea's Acres	Broadford
191	Bunratty Bridge	Bridge	Bunratty West	Bunratty
260	Bunratty Castle	Towerhouse	Bunratty West	Bunratty
077	Bunratty Castle Hotel	House	Bunratty West	Bunratty
078	Bunratty House	House	Bunratty West	Bunratty
148	St. Columba's Church	Church	Crughwill	Carran
430	Stone Slate Cottage	House	Ballydoora	Carran
431	Cusack's Cottage	House	Poulaphoca	Carran
452	The Parochial House	House	Crughwill	Carran
		Coastal Artillery		
344	Kilcredaun Battery	Battery	Kilcredaun	Carrigaholt
194	Carrigaholt Bridge	Bridge	Moyarta West	Carrigaholt
262	Carriaghelt Costl-	Towerhouse and	Comicabalt	Connicabalt
263	Carrigaholt Castle Church of the Blessed	Bawn	Carrigaholt	Carrigaholt
113	Virgin Mary	Church	Rinemackderrig	Carrigaholt
509	Carrigaholt Pier	Pier	Moyarta West	Carriganoit
207	Emergency Period	1 101	1410 yarta 44 CSt	Carriganon
510	Lookout Post	Lookout Post	Kilcredaun	Carrigaholt
515	Castle Pier	Pier	Rinemackaderrig	Carrigaholt
336	Kilcredaun Lighthouse	Lighthouse	Kilcredaun	Carrigaholt
062	Tiermaclane House	House	Tiermaclane	Clarecastle
	Church of St. John the			
108	Baptist	Church	Ballyvullagan	Clarecastle
677	Skehanagh Railway Bridge	Railway Bridge	Skehanagh	Clarecastle
	Knockanima Railway	Railway Bridge		
678	Bridge	,	Knockanimana	Clarecastle
679	Manus Railway Bridge	Railway Bridge	Manusmore	Clarecastle
518	Knockanimana House	House	Knockanimana	Clarecastle
	Killone Augustinian			
245	Convent	Convent	Killone	Clarecastle

RPS No.	NAME	STRUCTURE TYPE	TOWNLAND	NEAREST TOWN or
	C1 A11		CI	VILLAGE
239	Clare Abbey	Abbey	Clarecastle	Clarecastle
211	Latoon Bridge	Bridge	Latoon	Clarecastle
267	Clare Castle and Barracks	Castle and Barracks	Clarecastle	Clarecastle
107	Church of Saints Peter and Paul	Church	Clarecastle	Clarecastle
043	Buncraggy House	House	Buncraggy	Clarecastle
046	Carnelly House	House	Carrownanelly	Clarecastle
048	Glenard House	House	Manusmore	Clarecastle
052	Manus House	House	Manusmore	Clarecastle
053	Manus South House	House	Manusmore South	Clarecastle
057	Newhall House	House	Newhall	Clarecastle
513	McCabes' House	House	Skehanagh	Clarecastle
061	Thomond Villas	Barracks	Clarecastle	Clarecastle
042	Barntick House	House	Barntick	Clarecastle
697	Clarecastle Railway	Railway Station	Skehanagh	Clarecastle
102	Church of the Mother of God	Church	Cloghera	Cloonlara
270	Coollisteige Castle	Towerhouse	Coollisteige	Cloonlara
079	Cloonlara Glebe House	House	Cloonlara	Cloonlara
119	Cloonlara Church	Church	Cloonlara	Cloonlara
143	St. Senan's Church	Church	Cloonlara	Cloonlara
083	Doonass House	House	Cloonlara	Cloonlara
521	The Plassey/Errina Canal	Canal	Coollisteige	Cloonlara
522	Newtown Lock	Canal Lock	Newtown	Cloonlara
523	Cloonlara Bridge	Bridge	Cloonlara	Cloonlara
524	Cloonlara Lock	Lock	Cloonlara	Cloonlara
525	Errina Bridge	Bridge	Coollisteige	Cloonlara
685	The Errina Lock/Canal	Lock	Coollisteige	Cloonlara
206	Friars Bridge	Bridge	Fermoyle Oughteragh Cloontabonniy/	Connolly
203	Driminure Bridge	Bridge	Drumanure	Connolly
139	St. Michael's Church	Church	Connolly	Connolly
170	St. Senan's Church	Church	Kilmacduane West	Cooraclare
033	Danganella House	House	Danganella East	Cooraclare
301	Thatched Outbuilding	Outbuilding	Caherfeenick South	Cooraclare
529	Gower Hall	House	Gower	Cooraclare
197	Corofin Bridge	Bridge	Corofin	Corofin
247	St. Blathmac's Church and Graveyard	Church	Rath	Corofin
	Siarejaia	J1101 C11	Nooan Commons	- VI VIIII
217	Poplar Bridge	Bridge	South	Corofin
259	Ballyportry Castle	Towerhouse	Ballyportry	Corofin
280	Dysert O'Dea Castle	Towerhouse	Dysert O'Dea	Corofin
284	Inchiquin Castle	Castle and Crannog	Inchiquin Island	Corofin
504	Inchiquin Castle	Towerhouse and Manor House	Inchiquin	Corofin
234	moniquin cubiic	Towerhouse and	moniquin	JOI VIIII
505	Tir Mic Bran Castle	Bawn	Adelphi	Corofin
135	St. Bridget's Church	Church	Corofin	Corofin
163	St. Mary's Church	Church	Roxton	Corofin
2.42	Dysert O' Dea Church and		D	C **
242	Round Tower	Church	Dysert O'Dea	Corofin
117	Clare Heritage Centre	Church	Corofin	Corofin
250	Dysert O'Dea High Cross	High Cross	Dysert	Corofin
322	Limekiln	Kiln	Dysert	Corofin
433	Clifden House	House	Clifden	Corofin
054	Mollaneen House	House	Dysert	Corofin

RPS No.	NAME	STRUCTURE TYPE	TOWNLAND	NEAREST TOWN or VILLAGE
060	Synge's Lodge	House	Dysert O'Dea	Corofin
314	St. Tola's Well	Well	Dysert	Corofin
064	Moher Slated Cottage	House	Corofin	Corofin
303 ¹	Vigo Cottage	House	Corofin	Corofin
432	Adelphi House	House	Clifden	Corofin
437	Richmond House	House	Corofin	Corofin
438	Market House	House	Corofin	Corofin
237	Studdert Mausoleum	Mausoleum	Corofin	Corofin
436	P. Crowley's Pub	House	Corofin	Corofin
435	Curtin's Pub	House	Corofin	Corofin
317	Synge's Prosyletising School	House	Dysert	Corofin
434	Corofin Union Workhouse	Workhouse	Kilvoydan	Corofin
530	Bankyle House	House	Bankyle	Corofin
225	Railway View	House	Ballykinnacorra South	Corofin
531	Inchiquin House (Inchiquin Cottage)	House	Killeen	Corofin
522	W.11. D.21	D.:1.	Kells, Caherlough	G 6°
532	Kells Bridge Former Railway Station	Bridge	and Rinneen	Corofin
522		Ctation II	Ballykinnacora South	Compfin
533 534	House Morgan's Forge	Station House Forge	Knocknareeha	Corofin Corofin
535	Applevale House	House	Applevale	Corofin
536	Roxton House	House	Roxton	Corofin
537	Riverstown Bridge	Bridge	Bankyle	Corofin
272	Cratloe Keel Castle	Towerhouse	Cratloe Keel	Cratloe
273	Cratloe More Castle	Towerhouse	Cratloe More	Cratloe
274	Cratloemoyle Castle	Towerhouse	Cratloemoyle	Cratloe
080	Cratloe Woods House	House	Cratloe	Cratloe
499	Heathmount Lodge	House	Heathmount	Cratloe
109	St. John's Church	Church	Cratloe	Cratloe
688	Ballinphunta Bridge	Bridge	Ballinphunta	Cratloe
689	Brickhill Bridge	Bridge	Ballinphunta	Cratloe
690	Punchbowl Bridge	Bridge	Punchbowl	Cratloe
538	Ballymorris House	House	Ballymorris	Cratloe
540	McNamara's Cottage	House	Ballinphunta	Cratloe
541	Woodside Cottage	House	Ballinphunta	Cratloe
	Cratloe Railway Station	Railway Station		
542	House	House	Brickhill West	Cratloe
543	Cratloe Station Master's House	House	Brickhill West	Cratloe
151	St. Cronan's Church	Church	Crusheen	Crusheen
	Church of the Immaculate			
114	Conception	Church	Ballinruan	Crusheen
482	Drumcore House	House	Drumcore	Crusheen
673	Gortaficka Bridge	Bridge	Gortaficka	Crusheen
200	Doolin Bridge	Bridge	Doolin	Doolin
205	Fisherstreet Bridge	Bridge	Doonmacfelim	Doolin
219	Roadford Bridge	Bridge	Teergonean	Doolin
275	Doonnagore Castle	Round Tower house and Bawn	Doonnagore	Doolin
002	Stone Slated Cottage	House	Aughiska	Doolin
544	Thatched Outbuilding	Outbuilding	Carnaun	Doolin
292	O'Brien's Tower	Tower	Lislorkan North	Doolin
545	The Sweater Shop	Cottage	Doonmacfelim	Doolin

¹ RPS 303-Vigo Cottage subject to proposed deletion

RPS No.	NAME	STRUCTURE TYPE	TOWNLAND	NEAREST TOWN or VILLAGE
	Irish Coastguard Doolin			, , , , , , , , , , , , , , , , , , ,
546	Unit	Boathouse	Ballaghaline	Doolin
547	Stone Slate Cottage	Cottage	Doolin	Doolin
548	Stone Slate Cottage	Cottage	Doolin	Doolin
	Stone Slate Cottage and			
549	Terrace	Cottage	Doonmacfelim	Doolin
550	Stone Slate Cottage	House	Teergonean	Doolin
551	Stone Slate Cottage	Cottage	Teergonean	Doolin
126	Tooclae Church	Church	Ballyvoe	Doolin
150	St. Criodan's Church	Church	Doonaha West	Doonaha
032	Costelloe's	House	Querrin	Doonaha
229	Eugene O'Curry Memorial	Memorial	Doonaha West	Doonaha
552	Querrin Quay	Quay	Querrin	Doonaha
553	Doonaha Battery	Battery	Doonaha West	Doonaha
201	Doonbeg Bridge	Bridge	Doonbeg	Doonbeg
276	Doonbeg Castle	Towerhouse	Doonbeg	Doonbeg
035	Knocknagore House	House	Knocknagore	Doonbeg
277	Doonmore Castle	Towerhouse	Doonmore	Doonbeg
554 556	Doonmore House	House	Doonmore	Doonbeg
	Quay St. Senan's Church	Quay	Killard	Doonbeg
142		Church	Carrowblough	Doonbeg
209	Inch Bridge	Bridge	Inch More	Ennis
248	Kilraghtis Old Church	Church	Ballymaconna	Ennis
044	Bushypark House	House	Bushypark	Ennis
674	Drumquin Bridge	Bridge	Drumquin	Ennis
675	Barefield Bridge	Bridge	Barefield	Ennis
676	Dulick Bridge	Bridge	Dulick	Ennis
184	Ballymacquiggan Bridge	Bridge	Drumcliffe	Ennis
266	Castletown	Tower house	Spancilhill	Ennis
526	West Clare Railway	Duides	D1:66-	Ei-
520	Bridge Ballyhee Bridge and	Bridge	Drumcliffe	Ennis
498	Cutting	Dridge and outting	Drumcliffe	Ennis
154	St. Flannan's Church	Bridge and cutting Church	Barefield	Ennis
040	Ballygriffey House	House	Ballygriffey	Ennis
045	Cahercalla House	House	Cahercalla More	Ennis
045	Edenvale House	House	Edenvale	Ennis
056	New Park House	House	New Park	Ennis
039	Ballyallia House	House	Ballyallia	Ennis
672	Wall of Old Ball Court	Handball Court	Clonroad More	Ennis
696 ²	DeValera Library	Public Library	Lifford	Ennis
702	O'Connell Monument	Monument	Clonroad Beg	Ennis
702	Carraig Donn	Bank building	Clonroad Beg	Ennis
703	Bank Of Ireland	Bank building	Lifford	Ennis
705	No. 1 Bank Place	House	Lifford	Ennis
706	No. 2 Bank Place	House	Lifford	Ennis
707	No. 3 Bank Place	House	Lifford	Ennis
707	No. 4 Bank Place	House	Lifford	Ennis
709	Retail Block	Houses	Clonroad Beg	Ennis
710	Allied Irish Bank Place	Bank building	Clonroad Beg	Ennis
711	Post Office	Post office	Lifford	Ennis
711	St. Columba's Parish	Church	Lifford	Ennis
/12	Church	Church	Lilloid	Ellins
713	Munster Group Office	Bank building	Lifford	Ennis
713	No. 6 Bindon Street	House	Lifford	Ennis
715	No. 5 Bindon Street	House	Lifford	Ennis
113	110. 5 Dilluoli Buleet	110030	Linoid	12111113

² RPS 696-DeValera Library subject to proposed deletion

RPS No.	NAME	STRUCTURE TYPE	TOWNLAND	NEAREST TOWN or VILLAGE
716	No. 4 Bindon Street	House	Lifford	Ennis
717	No. 3 Bindon Street	House	Lifford	Ennis
718	No. 2 Bindon Street	House	Lifford	Ennis
719	No. 1/1a Bindon Street	House	Lifford	Ennis
720	No. 7 Bindon Street	House	Lifford	Ennis
721	No. 8 Bindon Street	House	Lifford	Ennis
722	No. 9 Bindon Street	House	Lifford	Ennis
723	No. 10 Bindon Street	House	Lifford	Ennis
724	No. 11 Bindon Street	House	Lifford	Ennis
725	Bindon House, No. 12 Bindon Street	House	Lifford	Ennis
726	County Library HQ (Belleview House)	House	Lifford	Ennis
727	Clare Care Office	House	Lifford	Ennis
728	Clare County Library Gallery	Church	Lifford	Ennis
729	The Rowan Tree	House	Clonroad Beg	Ennis
730	Maoin Ceoil (Erasmus House)	School	Lifford	Ennis
731	Courthouse	Courthouse	Lifford	Ennis
732	Steele's Rock	Memorial Stone	Lifford	Ennis
733	Abbeyfield House	House	Clonroad Beg	Ennis
734	Abbeyview House	House	Clonroad Beg	Ennis
735	The Club Bridge	Bridge	Clonroad Beg	Ennis
736	The Cloister	House	Clonroad Beg	Ennis
737	The Old Friary	Abbey	Clonroad Beg	Ennis
738	Cruise's Bar	House	Clonroad Beg	Ennis
739	Queens Hotel	Hotel	Clonroad Beg	Ennis
740	46 Abbey Street	House	Clonroad Beg	Ennis
741	44 Abbey Street	House	Clonroad Beg	Ennis
742	42 Abbey Street	House	Clonroad Beg	Ennis
743	40 Abbey Street	House	Clonroad Beg	Ennis
744	31, 33, 35 Abbey Street	Houses	Clonroad Beg	Ennis
745	19 Abbey Street	Shop and House	Clonroad Beg	Ennis
746	17 Abbey Street	Shop and House	Clonroad Beg	Ennis
747	13 Abbey Street	Facade of Shop and House	Clonroad Beg	Ennis
748	4 Abbey Street,	Shop and House	Clonroad Beg	Ennis
749	2 Abbey Street	Shop and House	Clonroad Beg	Ennis
750	6 Abbey Street	Shop and House	Clonroad Beg	Ennis
751	16 Abbey Street	Shop and House	Clonroad Beg	Ennis
752	12 Abbey Street	Shop and House	Clonroad Beg	Ennis
753	18 Abbey Street	Shop and House	Clonroad Beg	Ennis
754	28 Abbey Street	Shop and House	Clonroad Beg	Ennis
755	Our Lady's Franciscan Church	Church	Clonroad Beg	Ennis
756	The Friary	Friary	Clonroad Beg	Ennis
757	Stamer Park	House	Clonroad Beg	Ennis
758	7 O'Connell Street	House	Clonroad Beg	Ennis
759	Memorial Plaque	Memorial Plaque	Clonroad Beg	Ennis
760	4 Chapel Lane	Shop and House	Clonroad Beg	Ennis
761	J. Casey	House	Clonroad Beg	Ennis
762	Clune's	Shop and House	Clonroad Beg	Ennis
763	18 Parnell Street	Shop and House	Clonroad Beg	Ennis
764	24-26 Parnell Street	Shop and House	Clonroad Beg	Ennis
765	Stone door-hanging eyes	Stone door hangers	Clonroad Beg	Ennis
766	2 High Street	Shop and House	Clonroad Beg	Ennis
767	(Former) Irish Nationwide	Shop and House	Clonroad Beg	Ennis

RPS No.	NAME	STRUCTURE TYPE	TOWNLAND	NEAREST TOWN or VILLAGE
	Building			
768	River Walls, Newbridge Road/Abbeyview	River walls	Clonroad Beg	Ennis
769	Carpark Wall, Bindon Street/Mill Road	Stone wall	Lifford	Ennis
770	9 Chapel Lane	Shop and House	Clonroad Beg	Ennis
771	Community Centre	Church	Clonroad Beg	Ennis
772	6 Chapel Lane	Shop and House	Clonroad Beg	Ennis
773	25 O'Connell Street	Shop and House	Clonroad Beg	Ennis
774	23 O'Connell Street	Shop and House	Clonroad Beg	Ennis
775	19-21 O'Connell Street	Shop and House	Clonroad Beg	Ennis
776	Temple Gate Hotel	Chapel	Clonroad Beg	Ennis
777	Quinn's Bow Archway	Gateway Arch	Clonroad Beg	Ennis
778	24 O'Connell Street	Shop and House	Clonroad Beg	Ennis
779	26 O'Connell Street	Shop and House	Clonroad Beg	Ennis
780	The Old Ground Hotel	House	Clonroad Beg	Ennis
781	Cathedral of Saints Peter and Paul	Cathedral	Clonroad Beg	Ennis
782	Parochial House	Presbytery	Clonroad Beg	Ennis
783	70 Upper O'Connell Street	Shop and House	Clonroad Beg	Ennis
784	57 O'Connell Street	Shop and House	Clonroad Beg	Ennis
785	51 O'Connell Street	Shop and House	Clonroad Beg	Ennis
786	39 O'Connell Street	Shop and House	Clonroad Beg	Ennis
787	Dove-cote, Lwr Market St	Dove-cote	Clonroad Beg	Ennis
788	Darcy's Corner	House	Clonroad Beg	Ennis
789	Station Road	Ballroom	Clonroad Beg	Ennis
790	Bronze Sculpture	Sculpture	Clonroad More	Ennis
791	Iron Footbridge	Footbridge	Clonroad More	Ennis
792	Stone Warehouse	Warehouse	Clonroad More	Ennis
793	Cast Iron Water Column	Water column	Clonroad More	Ennis
794	Railway Station	Railway station	Clorroad More	Ennis
795	Mercy Convent Cemetery	Graveyard	Clonroad Beg	Ennis
796 797	Old Ground Bar	Public house	Clarged Beg	Ennis
	Town Hall Restaurant	Town hall	Clonroad Beg	Ennis
798 799	Old Ground Hotel County Hospital Nurses'	Tower house Nurses home	Clonroad Beg Lifford	Ennis Ennis
900	Home	II. anital	I :661	E
800 801	County Hospital County Hospital Chapel	Hospital Chapel	Lifford Lifford	Ennis Ennis
802	County Hospital Ancillary Buildings	Hospital buildings	Lifford	Ennis
803	County Hospital Mortuary	Mortuary	Lifford	Ennis
804	St. Senan's Unit, St. Joseph's Hospital	Hospital	Lifford	Ennis
805	Gleneagles	House	Lifford	Ennis
806	Graveyard, St. Senan's Road	Graveyard	Lifford	Ennis
807	Corravorrin Graveyard	Graveyard	Lifford	Ennis
808	Gleneagles	Piers and Gates	Lifford	Ennis
809	Knockanoura Castle Remains	Castle site	Knockanoura	Ennis
810	River Wall, Wood Quay	River wall	Cloghleagh	Ennis
811	Corn stores, Cornmarket Street	Corn Store	Cloghleagh	Ennis
812	Waterville	House	Cloghleagh	Ennis
813	Stone Bridge Causeway, Mill Road	Bridge	Cloghleagh	Ennis
814	Stone Bridge Causeway,	Bridge	Cloghleagh	Ennis

RPS No.	NAME	STRUCTURE TYPE	TOWNLAND	NEAREST TOWN or VILLAGE
	Mill Road			
815	Mill Race	Mill race	Cloghleagh	Ennis
816	Fish Pass and Weir	Weir and fish pass	Cloghleagh	Ennis
817	Mill Road Bridge	Bridge	Cloghleagh	Ennis
818	Three-Storey Corn Store, Cornmarket Street	Corn store	Cloghleagh	Ennis
819	Two-Storey Corn Store, Cornmarket Street	Warehouse	Cloghleagh	Ennis
820	Four-Storey Corn Stores, Cornmarket Street	Corn stores	Cloghleagh	Ennis
821	Maid of Erin Statue	Statue	Cloghleagh	Ennis
822	Ashfield House	House	Lifford	Ennis
823	Ashfield House Entrance	Gates	Lifford	Ennis
824	Westbourne House	House	Lifford	Ennis
825	Westbourne Gates	Gates	Lifford	Ennis
826	Victoria Bridge	Bridge	Lifford	Ennis
827	Amenity Scheme	Mill Yard	Cloghleagh	Ennis
828	78 Parnell Street	Shop and house	Cloghleagh	Ennis
829	68 Parnell Street	Shops and houses	Cloghleagh	Ennis
830	Gravestone (1828)	Headstone memorial	Drumbiggle	Ennis
831	9 Carmody Street	Shop and house	Clonroad Beg	Ennis
832	3 Carmody Street	Shop and house	Clonroad Beg	Ennis
833	2 Carmody Street	Shop and house	Clonroad Beg	Ennis
834	Guerin's Shop Building	Shop and house	Cloghleagh	Ennis
835	Jostle Stone at Guerins	Jostle-stone	Cloghleagh	Ennis
836	Cornmarket Street	Shop and house	Cloghleagh	Ennis
837	Buttermarket at Simm's Lane	Butter market	Cloghleagh	Ennis
838	Avondale House	House	Clonroad Beg	Ennis
839	Former Guard House of Military Barrack	Guard house	Clonroad Beg	Ennis
840	Barrack's Wall and Bastions	Boundary wall	Clonroad Beg	Ennis
841	Engine Sheds	Engine sheds	Clonroad More	Ennis
842	Site of Engine Turntable	Engine Turntable	Clonroad More	Ennis
843	St. Flannan's College	College	Clonroad Beg	Ennis
844	Post Office Lane	House	Clonroad Beg	Ennis
845	Our Lady's Hospital	Hospital	Lifford	Ennis
846	Stone Plaque in Paddy Power Bookmakers	Stone Plaque	Clonroad Beg	Ennis
847	Claureen Bridge	Bridge	Cloghleagh	Ennis
848	Gaurus Flour Mill	Flour Mill, mill race and bridge	Newpark	Ennis
849	Coor Spa Wells	Spa Well Houses	Coor	Ennis
850	Glencairn House	House	Cloghleagh	Ennis
851	Cranagher House	House	Cranagher	Ennis
358	Bank of Ireland,	House	Ennistymon	Ennistymon
212	Moananagh Bridge	Bridge	Moanreel South	Ennistymon
373	Ennistymon Bridge	Bridge	Ennistymon	Ennistymon
149	St. Columba's Church	Church	Teerleheen	Ennistymon
364	Church of the Blessed Virgin Mary and St. Michael	Church		
393	St. Andrew's Church	Church	Ennistymon	Ennistymon
376	Courthouse Gallery	Courthouse	Ennistymon Ennistymon	Ennistymon Ennistymon
310	Gateway at Ennistymon	Courniouse	Eminstymon	Emistymon
378	Community Hospital	Gateway	Cloonaveige	Ennistymon

009Falls HotelHouse and CastleCastlequarterEnnist028Organ's CottageBallagh WestEnnist357ArmsteadHouseBogbereEnnist507Queally's HouseHouseKylemoreEnnist516Ballingaddy HouseHouseBallingaddyEnnist488Moher Slated HouseHouseCullenaghEnnist390Paving, New TownPavingEnnistymonEnnist356A. HealyShop and HouseEnnistymonEnnist360Byrne'sShop and HouseEnnistymonEnnist361SPS PodiartyShop and HouseEnnistymonEnnist362O'LoghlinHouseEnnistymonEnnist365O'Brien'sShop and HouseEnnistymonEnnist366An Teach BiaShop and HouseEnnistymonEnnist367Cooley's HouseShop and HouseEnnistymonEnnist368O'Connor'sHouseEnnistymonEnnist369Daly'sShop and HouseEnnistymonEnnist370Beauty SalonShop and HouseEnnistymonEnnist	ymon ymon ymon ymon ymon ymon ymon ymon
357ArmsteadHouseBogbereEnnist507Queally's HouseHouseKylemoreEnnist516Ballingaddy HouseHouseBallingaddyEnnist488Moher Slated HouseHouseCullenaghEnnist390Paving, New TownPavingEnnistymonEnnist356A. HealyShop and HouseEnnistymonEnnist360Byrne'sShop and HouseEnnistymonEnnist361SPS PodiartyShop and HouseEnnistymonEnnist362O'LoghlinHouseEnnistymonEnnist365O'Brien'sShop and HouseEnnistymonEnnist366An Teach BiaShop and HouseEnnistymonEnnist367Cooley's HouseShop and HouseEnnistymonEnnist368O'Connor'sHouseEnnistymonEnnist369Daly'sShop and HouseEnnistymonEnnist	ymon ymon ymon ymon ymon ymon ymon ymon
507Queally's HouseHouseKylemoreEnnist516Ballingaddy HouseHouseBallingaddyEnnist488Moher Slated HouseHouseCullenaghEnnist390Paving, New TownPavingEnnistymonEnnist356A. HealyShop and HouseEnnistymonEnnist360Byrne'sShop and HouseEnnistymonEnnist361SPS PodiartyShop and HouseEnnistymonEnnist362O'LoghlinHouseEnnistymonEnnist365O'Brien'sShop and HouseEnnistymonEnnist366An Teach BiaShop and HouseEnnistymonEnnist367Cooley's HouseShop and HouseEnnistymonEnnist368O'Connor'sHouseEnnistymonEnnist369Daly'sShop and HouseEnnistymonEnnist	ymon ymon ymon ymon ymon ymon ymon ymon
516Ballingaddy HouseHouseBallingaddyEnnist488Moher Slated HouseHouseCullenaghEnnist390Paving, New TownPavingEnnistymonEnnist356A. HealyShop and HouseEnnistymonEnnist360Byrne'sShop and HouseEnnistymonEnnist361SPS PodiartyShop and HouseEnnistymonEnnist362O'LoghlinHouseEnnistymonEnnist365O'Brien'sShop and HouseEnnistymonEnnist366An Teach BiaShop and HouseEnnistymonEnnist367Cooley's HouseShop and HouseEnnistymonEnnist368O'Connor'sHouseEnnistymonEnnist369Daly'sShop and HouseEnnistymonEnnist	ymon ymon ymon ymon ymon ymon ymon ymon
488Moher Slated HouseHouseCullenaghEnnist390Paving, New TownPavingEnnistymonEnnist356A. HealyShop and HouseEnnistymonEnnist360Byrne'sShop and HouseEnnistymonEnnist361SPS PodiartyShop and HouseEnnistymonEnnist362O'LoghlinHouseEnnistymonEnnist365O'Brien'sShop and HouseEnnistymonEnnist366An Teach BiaShop and HouseEnnistymonEnnist367Cooley's HouseShop and HouseEnnistymonEnnist368O'Connor'sHouseEnnistymonEnnist369Daly'sShop and HouseEnnistymonEnnist	ymon ymon ymon ymon ymon ymon ymon ymon
390Paving, New TownPavingEnnistymonEnnist356A. HealyShop and HouseEnnistymonEnnist360Byrne'sShop and HouseEnnistymonEnnist361SPS PodiartyShop and HouseEnnistymonEnnist362O'LoghlinHouseEnnistymonEnnist365O'Brien'sShop and HouseEnnistymonEnnist366An Teach BiaShop and HouseEnnistymonEnnist367Cooley's HouseShop and HouseEnnistymonEnnist368O'Connor'sHouseEnnistymonEnnist369Daly'sShop and HouseEnnistymonEnnist	ymon ymon ymon ymon ymon ymon ymon ymon
356A. HealyShop and HouseEnnistymonEnnist360Byrne'sShop and HouseEnnistymonEnnist361SPS PodiartyShop and HouseEnnistymonEnnist362O'LoghlinHouseEnnistymonEnnist365O'Brien'sShop and HouseEnnistymonEnnist366An Teach BiaShop and HouseEnnistymonEnnist367Cooley's HouseShop and HouseEnnistymonEnnist368O'Connor'sHouseEnnistymonEnnist369Daly'sShop and HouseEnnistymonEnnist	ymon ymon ymon ymon ymon ymon ymon ymon
360Byrne'sShop and HouseEnnistymonEnnist361SPS PodiartyShop and HouseEnnistymonEnnist362O'LoghlinHouseEnnistymonEnnist365O'Brien'sShop and HouseEnnistymonEnnist366An Teach BiaShop and HouseEnnistymonEnnist367Cooley's HouseShop and HouseEnnistymonEnnist368O'Connor'sHouseEnnistymonEnnist369Daly'sShop and HouseEnnistymonEnnist	ymon ymon ymon ymon ymon ymon ymon ymon
361SPS PodiartyShop and HouseEnnistymon.Ennist362O'LoghlinHouseEnnistymonEnnist365O'Brien'sShop and HouseEnnistymonEnnist366An Teach BiaShop and HouseEnnistymonEnnist367Cooley's HouseShop and HouseEnnistymonEnnist368O'Connor'sHouseEnnistymonEnnist369Daly'sShop and HouseEnnistymonEnnist	ymon ymon ymon ymon ymon ymon ymon ymon
362O'LoghlinHouseEnnistymonEnnist365O'Brien'sShop and HouseEnnistymonEnnist366An Teach BiaShop and HouseEnnistymonEnnist367Cooley's HouseShop and HouseEnnistymonEnnist368O'Connor'sHouseEnnistymonEnnist369Daly'sShop and HouseEnnistymonEnnist	ymon ymon ymon ymon ymon ymon
365O'Brien'sShop and HouseEnnistymonEnnist366An Teach BiaShop and HouseEnnistymonEnnist367Cooley's HouseShop and HouseEnnistymonEnnist368O'Connor'sHouseEnnistymonEnnist369Daly'sShop and HouseEnnistymonEnnist	ymon ymon ymon ymon ymon ymon
366An Teach BiaShop and HouseEnnistymonEnnist367Cooley's HouseShop and HouseEnnistymonEnnist368O'Connor'sHouseEnnistymonEnnist369Daly'sShop and HouseEnnistymonEnnist	ymon ymon ymon ymon ymon
367Cooley's HouseShop and HouseEnnistymonEnnist368O'Connor'sHouseEnnistymonEnnist369Daly'sShop and HouseEnnistymonEnnist	ymon ymon ymon ymon
368O'Connor'sHouseEnnistymonEnnist369Daly'sShop and HouseEnnistymonEnnist	ymon ymon ymon
369 Daly's Shop and House Ennistymon Ennist	ymon ymon
· · · · · · · · · · · · · · · · · · ·	ymon
370 Reauty Salon Shop and House Ennistymon Ennist	•
, i	
371 Garrihy's Shop and House Ennistymon Ennist	ymon
372 M. Devitt's Shop and House Ennistymon Ennist	ymon
Ennistymon Medical	
374 Centre Shop and House Ennistymon Ennist	ymon
377 Conway's Shop and House Ennistymon Ennist	ymon
379 H. Maloney's Shop and House Ennistymon Ennist	ymon
380 Connole's Shop and House Ennistymon Ennist	ymon
381 Richardson's Shop and House Ennistymon Ennist	ymon
382 James Devitt Hardware Shop and House Ennistymon Ennist	ymon
384 The Salmon Bookshop Shop and House Ennistymon Ennist	ymon
385 Honan's Shop and House Ennistymon Ennist	ymon
386 Market House Butter Market Ennistymon Ennist	ymon
387 Michael A. Nagle House Ennistymon Ennist	ymon
391 Walls Shop and House Ennistymon Ennist	ymon
394 Ginger Lou's Restaurant Shop and House Ennistymon Ennist	ymon
O'Domhnallain's and	
388 House beside Market Place Houses Ennistymon Ennist	
359 Blake and Linnane Shops and Houses Ennistymon Ennist	U
363 Carrigg's Shop and House Ennistymon Ennist	
383 James Griffin's Pub Shop and House Ennistymon Ennist	ymon
375 Eugene's Shop and House Ennistymon Ennist	ymon
389 O'hEaghrain Shop and House Ennistymon Ennist	ymon
695 ³ Tim Murphy Library Public Library Ennistymon Ennist	•
557 Derry Mill Mill Caheraderry Ennist	ymon
558 Cullenagh Bridge Railway Bridge Cullenagh Ennist	ymon
559 Anderson's Cottage Cottage Sroohill Ennist	
392 Stack's Shop and House Ennistymon Ennist	
609 Stone Slate Cottage House Carrownaclogh Ennist	
182 Aughadereen Bridge Bridge Carracloon Feakle	
111 Church of St. Mary Church Feakle Feakle	
177 Graveyard Graveyard Feakle Feakle	
560 The Lodge Lodge Garraun Feakle	
Former Patterson's	
561 Cottage Cottage Kilbarron Feakle	!
562 Caher House House Caher Rice Feakle	
187 Bleach Bridge Bridge Island More Flagm	
563 Cahermurphy House House Cahermurphy Flagm	
192 Bunshoon Bridge Bridge Flagmount Flagm	
208 Inagh Bridge Bridge Inagh Inagh	

_

³ RPS 695-Tim Murphy Library subject to proposed deletion

RPS No.	NAME	STRUCTURE TYPE	TOWNLAND	NEAREST TOWN or VILLAGE
	Church of the Immaculate			
115	Conception	Church	Inagh	Inagh
564	Fahy's Cottage	House	Knockatullaghaun	Inagh
226	Kilbaha Pier	Pier	Kilbaha North	Kilbaha
565	Doondalhen Turret	Folly	Kilbaha South	Kilbaha
	Emergency Period	Y 1 . T	Y7:11 1 G 1	7741
566	Lookout Post	Lookout Post	Kilbaha South	Kilbaha
337	Light Keeper's House at	11	Williaha Caush	Wilhaha
337	Loop Head Light Keeper's House at	House	Kilbaha South	Kilbaha
338	Loop Head	House	Kilbaha South	Kilbaha
339	Loop Head Lighthouse	Lighthouse	Kilbaha South	Kilbaha
287	Leamaneh Castle	Towerhouse	Leamaneh	Kilfenora
124	Kilfenora Cathedral	Cathedral	Kilfenora	Kilfenora
251	Kilfenora High Cross	High Cross	Kilfenora	Kilfenora
005	č	House		Kilfenora
006	Ballykeel House Ballyshanny House	House	Ballykeel South Ballyshanny	Kilfenora
010	Fanta Deanery	House	Fanta Glebe	Kilfenora
010	Hollywell House	House	Maryville	Kilfenora
491	Nagles	House	Ballykerin	Kilfenora
503	Forgaard's Cottage	Cottage	Doon	Kilfenora
490		Platform	Kilfenora	Kilfenora
568	Pay-stall		Caherminnaun	Kilfenora
569	Stone Slate Cottage Weighbridge House	Cottage Weighbridge House	Kilfenora	Kilfenora
144	St. Attracta's Church	Church	Inchovea	Kilfenora
152	St. Fachanan's Church	Church	Kilfenora	Kilfenora
398	Former Allied Irish Bank	Bank Building	Kilkee	Kilkee
390		Dalik Dullullig	Klikee	Klikee
305	Thatched Cottage near Cross	Cottage	Cross	Kilkee
399	Bank of Ireland	Bank Building	Kilkee	Kilkee
511	East End Boathouse	Boathouse	Dough	Kilkee
481	Church at Geraldine Place	Church	Kilkee	Kilkee
410	St. James' Church	Church	Kilkee	Kilkee
238	Bishop's Island	Oratory	Bishop's Island	Kilkee
402	Clifton	House	Kilkee	Kilkee
402	2 Lower McDonnell	House	Kiikee	Kinkee
395	Terrace	House	Kilkee	Kilkee
396	3 Clifden Terrace	House	Kilkee	Kilkee
400	Bayview House	House	Kilkee	Kilkee
397	8 Marine Parade	House	Kilkee	Kilkee
401	Bernadette House	House	Kilkee	Kilkee
408	Myles' Creek Guesthouse	House	Kilkee	Kilkee
409	Sykes House	House	Kilkee	Kilkee
411	West End House	House	Kilkee	Kilkee
404	Rose Lodge	House	Kilkee	Kilkee
407	Pair of Houses, West End	Houses	Kilkee	Kilkee
403	Former Railway Station	Railway Station	Kilkee	Kilkee
406	Nolan's	Shop and House	Kilkee	Kilkee
570	Foohagh Spa Well	Well House	Foohagh	Kilkee
	Arcadia Cinema Facade			
571	and Entrance Lobby	Cinema	Kilkee	Kilkee
572	Band Stand	Band Stand	Kilkee	Kilkee
573	Murphy's Bar	Shop and House	Kilkee	Kilkee
574	Parochial House	House	Kilkee	Kilkee
	Chapel Gate Piers and			
		1	17.11	TZ*11
308	Boundary Wall	Gate Piers	Kilkee	Kilkee
308	Boundary Wall Seawall and Promenade at	Gate Piers Sea Wall and	Kilkee	Klikee

RPS		STRUCTURE		NEAREST
No.	NAME	TYPE	TOWNLAND	TOWN or VILLAGE
577	Former Slipway	Slipway	Farrihy	Kilkee
578	Marine Parade	Slipway	Kilkee Upper	Kilkee
579	Sea Baths	Sea Baths	Kilkee Upper	Kilkee
081	Cullaun Castle	House	Cullaun	Kilkishen
315	Steele's Turret	Turret/Gazebo	Cullane	Kilkishen
285	Kilkishen Castle	Towerhouse	Kilkishen Demesne	Kilkishen
125	Kilkishen Cultural Centre	Church	Kilkishen	Kilkishen
	Kilkishen House Entrance			
352	Gates	Gateway	Kilkishen Demesne	Kilkishen
082	Derrymore House	House	Derrymore East	Kilkishen
076	Belvoir House	House	Belvoir Demesne	Kilkishen
087	Kilkishen House	House	Kilkishen	Kilkishen
497	Murphy's	House	Kilkishen	Kilkishen
580	Sunville House	House	Teeronea	Kilkishen
698	The Old Forge	Forge/Smithy	Clonlea	Kilkishen
(00	The Old Blacksmith's	Blacksmith's	Cll.	T7:11-9-1
699	Cottage	Charach	Clonlea	Kilkishen
164	St. Michael's Church	Church	Killadysert	Killadysert
446	Cahiracon House	House Shop and House	Cahiracon	Killadysert
448	J. O'Dea Treasures @ Grace's	•	Killadysert	Killadysert
449		Shop and House	Killadysert	Killadysert
450	The Grove	House	Killadysert	Killadysert
236	Scott Mausoleum (off) Labasheeda Road	Mausoleum	Villa drigger	I/illo degant
312	Ballyleaan Watertower	Watertower	Killadysert Ballyleaan	Killadysert Killadysert
312	Peadar Mac Fhlannchadha	watertower	Danyieaan	Killauysert
234	Memorial	Memorial	Killadysert	Killadysert
254	Beeves Rock Lighthouse,	Wichioriai	Killadysert	Kinauysert
669	Shannon Estuary	Lighthouse	N/A	Killadysert
581	Lacknashinnagh House	House	Lacknashinnagh	Killadysert
582	Killadysert Quay	Quay	Killadysert	Killadysert
153	St. Flannan's Cathedral	Cathedral	Killaloe	Killaloe
210	Killaloe Bridge	Bridge	Killaloe	Killaloe
161	St. Mary's Church	Church	Ballylaghnan	Killaloe
133	Sacred Heart Church	Church	Garraunboy	Killaloe
155	St. Flannan's Church	Church	Killaloe	Killaloe
4424	The Courthouse	Courthouse	Killaloe	Killaloe
252	Killaloe High Cross	High Cross	Killaloe	Killaloe
439	Abbey House	House	Killaloe	Killaloe
441	Clarisford Palace	House	Moys	Killaloe
445	The Deanery	House	Killaloe	Killaloe
	Ballyvalley House Gate			
440	Lodge	Gateway and Lodge	Ballyvalley	Killaloe
443	E. Richardson	Shop and House	Killaloe	Killaloe
	J.Crotty, Italian			
444	Warehouse	Shop and House	Killaloe	Killaloe
089	Two Mile Gate Cottage	House	Ballycuggeran	Killaloe
		Pier Head and Dry		
583	Pier Head and Dry Dock	Dock	Knockyclovaun	Killaloe
584	Johnson's House	House	Knockyclovaun	Killaloe
585	Canal	Canal	Knockyclovaun	Killaloe
586	Lock Bridge	Bridge	Shantraud	Killaloe
587	Slipway and Quay	Slipway and Quay	Shantraud	Killaloe
588	Ardcloony Bridge	Bridge	Ardcloony	Killaloe
169	St. Imy's Church	Church	Carrowdotia North	Killimer
036	Oaklands	House	Knock	Killimer

⁴ RPS 442-The Courthouse, Killaloe subject to proposed modification

RPS No.	NAME	STRUCTURE TYPE	TOWNLAND	NEAREST TOWN or VILLAGE
034	Donogrogue House	House	Donogrogue	Killimer
483	Besborough House	House	Poulnadaree	Killimer
589	Knock Quay	Quay	Knock	Killimer
255	An Cabhail Mhór	Bawn	Killinaboy	Killinaboy
160	St. Joseph's Church	Church	Bunnanagat South	Killinaboy
		Stable complex,		
528	Elmvale	gates and walls	Killinaboy	Killinaboy
049	Glenquin House	House	Poulnalour	Killinaboy
240	Coad Church	Church	Coad	Killinaboy
506	Moravian Church,	Church	Crossard	Killinaboy
300		Church	Ciossaiu	Kiiiiiaboy
253	Killinaboy Tau Cross	T showed areas	Doughon	Villinghor
	(Replica)	T-shaped cross	Roughan	Killinaboy
059	Roughan House	House	Roughan Hill	Killinaboy
246	Killinaboy Old Church and	Ruined Church and	YZ'11' 1	T71111
246	Round Tower	Round Tower	Killinaboy	Killinaboy
105	St. John's Church	Church	Kilmaley	Kilmaley
140	St. Michael's Church	Church	Kilmihil	Kilmihil
				Kilmurry(Sixmile
296	Rossroe Castle	Towerhouse	Rossroe	bridge)
	House - close to Rosroe			Kilmurry(Sixmile
302	Castle	Cottage	Rossroe	bridge)
		_		Kilmurry(Sixmile
590	Rossroe House	House	Rossroe	bridge)
				Kilmurry(Sixmile
591	Mountcashel Castle	Towerhouse	Mountcashel	bridge)
	- Wountedsher Custic	Towernouse	Wiodificasiici	Kilmurry
592	Clonderlaw House	House	Clonderlaw	McMahon
158	St. Joseph's Church	Church	Kilnamona	Kilnamona
517	Shallee Towerhouse	Towerhouse	Shallee	Kilnamona
517			Snanee	Kiinamona
246	Scattery Island Fort and	Coastal Artillary	C T.1 1	17.91
346	Battery	Battery	Scattery Island	Kilrush
186	Blackweir Bridge	Bridge	Garraun	Kilrush
171	St. Senan's Church	Church	Knockerry West	Kilrush
486	Master Gunner's House	House	Scattery Island	Kilrush
872	Vandeleur Mausoleum	Mausoleum	Kilrush	Kilrush
	Lighthouse Keeper's			
485	House	House	Scattery Island	Kilrush
484	Scattery Island Lighthouse	Lighthouse	Scattery Island	Kilrush
324	Moyasta Station	Railway Station	Moyasta	Kilrush
593	Brew's House	House	Ballykett	Kilrush
852	A Ryan and Son	Warehouse	Kilrush	
		/Cornstore		Kilrush
853	P Keating	Shop and House	Kilrush	Kilrush
854	Cappagh Pier	Pier	Cappagh	Kilrush
855	John Street Corn Stores	Pair of Corn stores	Kilrush	Kilrush
856	Community Centre	Schoolhouse	Kilrush	Kilrush
	Limerick and Clare			
857		School	Ballyurra	Kilrush
	Education and Training			
0.50	Board	D : CXX :	77'1 1	T7*1 1
858	Quay Mills	Pair of Warehouses	Kilrush	Kilrush
		/Corn stores		
859	Glynn's House	House	Kilrush	Kilrush
860	The Monastery	Hotel	Kilrush	Kilrush
861	The Old Convent	Convent	Kilrush	Kilrush
862	Crotty's Bar and	Shop and House	Kilrush	Kilrush
	Restaurant			
863	Former Bank	Bank Building	Kilrush	Kilrush
864	Manchester Martyrs	Memorial	Kilrush	Kilrush
	Monument			
I	<u> </u>	20	1	

RPS No.	NAME	STRUCTURE TYPE	TOWNLAND	NEAREST TOWN or VILLAGE
865	Broomhill House	House	Ballyurra	Kilrush
866	O' Sullivan's	Shop and House	Kilrush	Kilrush
867	Saunders	Shop and House	Kilrush	Kilrush
868	St. Senan's Church	Church	Kilrush	Kilrush
869	An Teach Ceoil St. Senan's	Church	Kilrush	Kilrush
870	The Courthouse	Courthouse	Kilrush	Kilrush
871	The Square, Tower and Walls	Boundary wall and tower	Cappagh	Kilrush
873	Vandeleur Estate	Vandeleur Estate	Feagarroge	Kilrush
874	Warehouse/Corn Mill	Warehouse/Corn mill	Kilrush	Kilrush
875	The Market House	House	Kilrush	Kilrush
876	The Stables, Vandeleur Estate	Stable block	Feagarroge	Kilrush
877	The Gate Lodge and Gates, Vandeleur Estate	Gate lodge and gates	Kilrush	Kilrush
878	The Limekilns	Limekilns	Ballymacurtaun	Kilrush
879	The Engine Turntable Site at Cappagh Pier	Engine Turntable Site	Cappagh	Kilrush
880	Bonnie Doon House	House	Kilrush	Kilrush
881	Estate Cottage	House	Kilrush	Kilrush
882	Leadmore House	House	Leadmore	Kilrush
883	House of the late Joe Hawes	House	Kilrush	Kilrush
884	Station House	Railway Station	Kilrush	Kilrush
885	Two Cast-Iron Pumps	Pumps	Cappagh	Kilrush
887	Cappagh House	House	Cappagh	Kilrush
886	West Clare Railway Engine House	Outbuilding	Leadmore West	Kilrush
888	Distillery and Quay	Distillery and Quay	Leadmore West	Kilrush
145	St. Augustine's Church	Church	Carroweragh	Kilshanny
297	Smithstown Castle	Towerhouse	Ballynagowan	Kilshanny
594	Old Post Office	House	Derreen	Kilshanny
447	Erribul House	House Coastal Artillary	Erribul	Labasheeda
345	Kilkerin Fort and Battery	Battery and Fort	Lakyle North	Labasheeda
134	St. Benedict's Church	Church	Coolmeen	Labasheeda
029	Ballyartney House	House	Ballyartney	Labasheeda
451	Claremont Hotel	House	Lehinch	Lehinch
016	Moy House	House	Carrowgar	Lehinch
213	New Bridge	Bridge	Killaspuglonane	Lehinch
519	Clairville	House	Lehinch	Lehinch
453	P. Frawley	House	Lehinch	Lehinch
216	O'Brien's Bridge	Bridge	Dough	Lehinch
595	Fr. Frawley's Cottage	House	Doonnagore	Lehinch
596	Crag Railway Bridge	Bridge	Moy	Lehinch
597	Dough Castle	Towerhouse	Dough	Lehinch
598	Kettlers Shop and House	Shop and House	Lehinch	Lehinch
600	Sea Wall	Sea Wall	Dough	Lehinch
162	St. Flannan's Church	Church	Moy Beg	Lehinch
620	Stone Slate Cottage	House	Kilconnell	Liscannor
623	Stone Roofed Cottage	House	Cloghaundine	Liscannor
625	Stone Roofed Outbuildings	Outbuildings	Hag's Head	Liscannor
288	Liscannor Castle	Towerhouse	Liscannor	Liscannor
146	St. Brigid's Church	Church	Liscannor	Liscannor
232	O'Brien Monument	Monument	Derreen	Liscannor
021	Birchfield House Estate	Gateway and Piers	Beaghy	Liscannor

RPS No.	NAME	STRUCTURE TYPE	TOWNLAND	NEAREST TOWN or VILLAGE
	Gate Lodge Seamount			
353	House	Gate Lodge	Liscannor	Liscannor
224	Liscannor Harbour	Harbour	Liscannor	Liscannor
022	St. Brigid's School	House	Derreen	Liscannor
343	Hags Head Signal Tower	Signal Tower	Ballylaan	Liscannor
329	St. Brigid's Well	Well	Derreen	Liscannor
310	Well House	Well house	Ardnacraa	Liscannor
601	Moher House	House	Shingaunagh	Liscannor
602	Ballylaan	House	Ballylaan	Liscannor
607	Stone Slate Cottage	House	Ballysteen	Liscannor
603	Moher Lodge	House	Kineilty	Liscannor
604	Stone Roofed Cottage	House	Ardnacraa	Liscannor
605	Stone Slate Cottage	Cottage	Ballylaan	Liscannor
606	Stone Slate Cottage	House	Ballymaclinaun	Liscannor
610	Stone Slate Cottage	House	Derreen	Liscannor
611	Stone Slate Cottage	Cottage	Derreen	Liscannor
612	Stone Slate Cottage	Cottage	Kineilty	Liscannor
	Emergency Period			
613	Lookout Post	Lookout Post	Hag's Head	Liscannor
	Liscannor Old Coastguard			
614	Boathouse	Lifeboat house	Liscannor	Liscannor
615	Seamount House Estate	House	Cloghaundine	Liscannor
616	Old Quay Cottage	Outbuildings	Liscannor	Liscannor
617	Stone Slate Cottage	House	Kilconnell	Liscannor
618	Stone Slate Cottage	House	Kilconnell	Liscannor
619	Stone Slate Cottage	House	Kilconnell	Liscannor
621	O'Donnell's	House	Liscannor	Liscannor
622	Stone Slate House	House	Ballymaclinaun	Liscannor
624	Stone Slate Cottage	House	Ballylaan	Liscannor
608	Stone Slate Cottage	House	Caherycahill	Liscannor
018	Sandfield Lodge	House	Knocknaraha	Liscannor
		Tower House and		
256	Ballinalackan Castle	Bawn	Ballinalackan	Lisdoonvarna
221	Spectacle Bridge	Bridge	Lisdoonvarna	Lisdoonvarna
141	St. Mochua's Church	Church	Noughaval	Lisdoonvarna
325	Noughaval Market Stone	Market Stone	Noughaval	Lisdoonvarna
281	Faunarooska Castle	Towerhouse	Faunarooska	Lisdoonvarna
456	The Royal Spa Hotel	Hotel	Lisdoonvarna	Lisdoonvarna
480	Goldfinch Lodge	House	Lisdoonvarna	Lisdoonvarna
004	Ballinalacken House Hotel	House	Ballinalacken	Lisdoonvarna
262	Cabhail Ti Breac	Schoolhouse	Lisdoonvarna	Lisdoonvarna
455	McInerney's	House	Lisdoonvarna	Lisdoonvarna
457 ⁵	The Spa	Spa buildings	Lisdoonvarna	Lisdoonvarna
626	Ballynalacken School	Schoolhouse	Cloughan	Lisdoonvarna
627	Stone Slate Cottage	House	Ballygastell	Lisdoonvarna
628	Lisdoonvarna Pavilion	Hall	Rathbaun	Lisdoonvarna
629	Maiville House	House	Knockaunvickteera	Lisdoonvarna
175	Toovaghera Church	Church	Kilmoon West	Lisdoonvarna
630	Primrose Cottage	House	Cronagort	Lisdoonvarna
121	Corpus Christi Church	Church	Rathbaun	Lisdoonvarna
141	St. John The Baptist's	Cituten	Ranioaun	Lisuounvaina
157	Church	Church	Meelick	Meelick
691	Stonepark Bridge	Bridge	Meelick	Meelick
692	Pass Bridge	Bridge	Pass	Meelick
631	Meelick Bridge	Bridge		Meelick
	ĕ		Clonconane	
632	Thatched Cottage	House	Punchbowl	Meelick

⁵ RPS 457-The Spa subject to proposed modification

RPS No.	NAME	STRUCTURE TYPE	TOWNLAND	NEAREST TOWN or VILLAGE
701	Meelick Post Box	Post Box	Gortgarraun	Meelick
181	Aghy Bridge	Bridge	Knockanalban	Miltown Malbay
179	Graveyard	Graveyard	Leagard South	Miltown Malbay
	Stackpooles Bridge			
222	(South)	Bridge	Knockloskeraun	Miltown Malbay
459	M. Lynch	House	Miltown Malbay	Miltown Malbay
189	Kildeema Bridge	Bridge	Kildeema South	Miltown Malbay
202	Doonsallagh Bridge	Bridge	Knockbrack	Miltown Malbay
207	Honan's Bridge	Bridge	Glendine South	Miltown Malbay
527	West Clare Railway	Duides	D:	Milassa Malhas
112	Bridge Church of St. Joseph	Bridge Church	Rineen Miltown Malbay	Miltown Malbay Miltown Malbay
180	Christ Church	Church	Leagard South	Miltown Malbay
024	Fulford House	House	Legard South	Miltown Malbay
458	D. MacCruitin	Shop and House	Miltown Malbay	Miltown Malbay
460	Station House	Railway Station	Cloonbony	Miltown Malbay
512	Former Workhouse	House	Poulawillin	Miltown Malbay
633	Freagh Castle	House	Freaghcastle	Miltown Malbay
000	Kilfarboy Church,	Church, Graveyard	Treagneastic	1721100 WH 1724154y
635	Graveyard and Holy Well	and Holy Well	Kilfarboy	Miltown Malbay
636	Former Boat House	Boathouse	Freaghcastle	Miltown Malbay
637	Former National School	School	Letterkelly	Miltown Malbay
638	Stone Slate Cottage	House	Miltown Malbay	Miltown Malbay
130	Church	Church	Mountshannon	Mountshannon
147	St. Caimin's Church	Church	Mountshannon	Mountshannon
464	The Old Rectory	House	Mountshannon Bay	Mountshannon
462	Market House	House	Mountshannon	Mountshannon
463	Old Schoolhouse	Schoolhouse	Cappaduff	Mountshannon
106	St. Mary's Church	Church	Finnore More	Mullagh
131	Church of the Most Holy Redeemer	Church	Coor West	Mullagh
316	Dromoland Belvedere	Belvedere	Ballyconneely	Newmarket-on- Fergus
268	Clenagh Castle	Towerhouse	Clenagh	Newmarket-on- Fergus
500	77'1	CI 1	77'1 1 1	Newmarket-on-
502	Kilnasoolagh Church	Church	Kilnasoolagh	Fergus
074	Ballycar House	House	Ballycar	Newmarket-on- Fergus Newmarket-on-
278	Dromoland Castle	Castle	Dromoland	Fergus Newmarket-on-
279	Drumline Castle	Towerhouse	Drumline	Fergus Newmarket-on-
290	Mooghaun South Castle	Towerhouse	Mooghaun South	Fergus Newmarket-on-
294	Rathlaheen Castle	Towerhouse	Rathlaheen	Fergus Newmarket-on-
295	Rosmanagher Castle	Towerhouse	Rossmanagher	Fergus Newmarket-on-
299	Urlanbeg Castle	Towerhouse Towerhouse and	Urlanbeg	Fergus Newmarket-on-
300	Urlanmore Castle	Bawn	Urlanmore	Fergus
090	Newmarket House	House	Newmarket-on- Fergus	Newmarket-on- Fergus
085	Former School	House	Newmarket-on- Fergus	Newmarket-on- Fergus
682	Clancy's Bridge	Bridge	Caherscooby	Newmarket-on- Fergus

RPS No.	NAME	STRUCTURE TYPE	TOWNLAND	NEAREST TOWN or VILLAGE
683	Poulbaun Bridge	Bridge	Granaghan Beg	Newmarket-on- Fergus
684	Pathlahaan Bridga	Bridge	Rathlaheen	Newmarket-on-
694	Rathlaheen Bridge William Smith O'Brien	Public Library	Newmarket	Fergus Newmarket-on-
0, 1	Library	Tueste Electury	1 to williamot	Fergus
620	** **		5 11	Newmarket-on-
639 640	Heffernan's Granaghan More Castle	House Towerhouse	Drumline Granaghan More	Fergus Newmarket-on-
040	Granaghan More Cashe	Towernouse	Granagnan More	Fergus
641	Footpath	Footpath	Kilnasoolagh	Newmarket-on- Fergus
642	Newmarket-on-Fergus Railway Station	House	Ballycar	Newmarket-on- Fergus
643	Carrigoran Estate	Estate	Carrigoran	Newmarket-on-
264	Castlefergus Castle	Towerhouse	Castlefergus	Fergus Newmarket-on- Fergus
700	D 411 D 4D	D (D	D 411 0 4	Newmarket-on-
700 094	Rathlaheen Post Box Ross House	Post Box House	Rathlaheen South Ross	Fergus O'Briensbridge
644	Old Stonebridge House	House	O'Briensbridge	O'Briensbridge
215	O'Brien's Bridge	Bridge	O'Briensbridge	O'Briensbridge
				O'Callaghan's
508	Old Mill and Wheel	Corn Mill	O'Callaghan's Mills	Mills
101 095	Church Tinerana House	Church House	Rahena Beg Islandcosgry	Ogonnelloe Ogonnelloe
095	Tinerana House	Boathouse and	Islandcosgry	Ogonnenoe
228	Tullies Harbour	Quay	Rahena Beg	Ogonnelloe
645	Victorian Post Box, Walls of Tinerana House and Entrance Gates	Post Box	Tinerana	Ogonnelloe
646	Castlebawn Castle	Towerhouse	Carrowena	Ogonnelloe
166	St. Patrick's Church	Church	Garraun	Parteen
244	Ardnacrusha Power	Hydroelectric		
311	Station St. Datairela Charach	Power Station	Ardnacrusha	Parteen
168 092	St. Patrick's Church Parteenalax House	Church House	Parteen Garraun	Parteen Parteen
647	Annabeg Lock	Canal Lock	Gilloge	Parteen
093	Quinnsborough House	House	Parteen	Parteen
648	Gilloge Bridge	Bridge	Gilloge	Parteen
649	Quinspool Bridge	Bridge	Quinspool South	Parteen
650	Blackwater Bridge	Bridge	Parkroe	Parteen
652	VR Post Box	Post Box	Parteen	Parteen
653	Castlebank House	House	Castlebank	Parteen
084 193	Former National School Athlunkard Bridge	School Bridge	Parteen Athlunkard	Parteen Parteen
138	St. Mary's Church	Church	Creegh	Quilty
298	Tromra Castle	Towerhouse	Tromra	Quilty
097	Blessed Virgin Mary Star of the Sea Church	Church	Quilty	Quilty
654	Signal Tower	Signal Tower	Mutton Island	Quilty
656	Storm Wall	Seawall	Quilty West	Quilty
657	Seafield Pier	Pier	Seafield	Quilty
269	Clooney Castle	Towerhouse	Clooney	Quin
249 218	Quin Franciscan Abbey Quin Bridge	Abbey Bridge	Quin Quin	Quin
286	Knappogue Castle	Towerhouse	Quin	Quin Quin
136	St. Finghin's Church	Church	Quin	Quin

RPS No.	NAME	STRUCTURE TYPE	TOWNLAND	NEAREST TOWN or VILLAGE
348	Gates and Pier	Gates and Pier	Knappogue	Quin
063	Toonagh House	House	Toonagh	Quin
323	Milestone	Milestone	Quinville South	Quin
313	Corbally Watertower	Watertower	Corbally	Quin
058	Quinville Abbey	House	Quinville	Quin
271	Craggaunowen Castle	Towerhouse	Craggaunowen	Quin
405	Danganbrack Castle	Towerhouse	Danganbrack	Quin
680	Aylecotty Bridge	Bridge	Aylecotty	Quin
681	Mooghaun Bridge	Bridge	Mooghaun North	Quin
658	Ballykilty Manor	House	Ballykilty	Quin
	Ballyhickey Silver and	Silver and Lead		
659	Lead Mines	Mines	Ballyhickey	Quin
660	Corbally House	House	Corbally	Quin
661	Clooney House	House	Clooney	Quin
041	Ballyhannon House	House	Ballyhannon	Quin
055	Moyriesk House	House	Moyriesk	Quin
514	Wood House	House	Moyriesk	Quin
		Building and		
321	Silvermine	Chimney	Kilbreckan	Quin
038	Ardsollus, Former Railway Station	Railway Station	Ballyhannon	Quin
173	St. Mary's Church	Church	Ruan	Ruan
489	Thornville House	House	Ruan	Ruan
230	Kelly Mausoleum	Mausoleum	Ruan	Ruan
233	O'Loghlen Mausoleum	Mausoleum	Ruan	Ruan
257	Ballycarroll Castle	Hall House	Ballycarroll	Ruan
	Tullagh O'Dea, Ringfort			
333	and Inauguration Place	Ringfort and Well	Tullyodea	Ruan
662	Old National School	Schoolhouse	Toonagh	Ruan
214	Drumconora Bridge	Bridge	Drumconora	Ruan
258	Ballygriffey Castle	Towerhouse	Ballygriffey	Ruan
220	Scarriff Bridge	Bridge	Scarriff	Scarriff
116	Church of the Sacred Heart	Church	Fossa Beg	Scarriff
465	Scarriff Weigh House	Weigh House	Scarriff	Scarriff
467	The Harbour	Shop and House	Scarriff	Scarriff
334	Watertower	Watertower	Scarriff	Scarriff
328	Shannon Airport Terminal	Airport Terminal	Rineanna South	Shannon
104	St. Connaire's Church	Church	Carrigerry	Shannon
693 ⁶	Sean Lemass Library	Public Library	Tullyglass	Shannon
663	Murphy's Cottage	House	Tullyvarraga	Shannon
664	Hastings' Cottage	House	Tullyvarraga	Shannon
468	Credit Union	House	Sixmilebridge	Sixmilebridge
	Our Lady of the Wells			
132	Church	Church	Clonmoney West	Sixmilebridge
	D'Esterre's Bridge and Toll	Bridge and Toll	ĺ	
199	Gates	Gates	Rossmanagher	Sixmilebridge
496	The Bridge	Bridge	Sixmilebridge	Sixmilebridge
	Saints Mary and Finaghta		0.	8.
110	Church	Church	Sixmilebridge	Sixmilebridge
123	Kilfinaghty Public Library	Church	Sixmilebridge	Sixmilebridge
128	Little Church of Cratloe	Church	Sixmilebridge	Sixmilebridge
075	Ballycuneen House	House	Drumline	Sixmilebridge
096	Walton Lodge	House	Ballysheen Beg	Sixmilebridge
306	Thatched Cottage	House	Hurler's Cross	Sixmilebridge
469	Ieverstown House	House	Fairgreen	Sixmilebridge
492	Deerpark House	House	Deerpark	Sixmilebridge
7/4	Decipark House	110030	Decipaix	Similieniuge

_

⁶ RPS 693-Sean Lemass Library subject to proposed deletion

RPS No.	NAME	STRUCTURE TYPE	TOWNLAND	NEAREST TOWN or VILLAGE
493	Garna House	Shops and Houses	Sixmilebridge	Sixmilebridge
494	Waterside Medical Centre	House	Sixmilebridge	Sixmilebridge
495	Market House	Market House	Sixmilebridge	Sixmilebridge
470	The Old House Bar	House	Sixmilebridge	Sixmilebridge
471	Riverside Inn	House	Sixmilebridge	Sixmilebridge
088	Mount Ievers	House	Sixmilebridge	Sixmilebridge
686	Rath Bridge	Bridge	Sixmilebridge	Sixmilebridge
687	Feenagh Bridge	Bridge	Feenagh (Wilson)	Sixmilebridge
666	Water Pump	Water Pump	Clonmoney West	Sixmilebridge
454	Ballintlea House and Mills	House	Ballintlea North	Sixmilebridge
	St. Vincent de Pauls	110000	Danimire Troitin	Similar
665	Church	Church	Oatfield	Sixmilebridge
185	Bealaclugga Bridge	Bridge	Spanish Point	Spanish Point
354	Gate Piers	Gate piers	Leagard South	Spanish Point
019	Atlantic Lodge	House	Breaffy South	Spanish Point
020	Billowville	House	Breaffy South	Spanish Point
020	Mother McAuley House	House	Leagard South	
	ž			Spanish Point
027	The Retreat	House	Leagard South	Spanish Point
026	Stella Maris	House	Leagard South	Spanish Point
223	Belmont House	House	Fintra Beg	Spanish Point
159	St. Joseph's Church	Church	Tuamgraney	Tuamgraney
122	St. Cronan's Church	Church	Tuamgraney	Tuamgraney
327	Raheen Estate	Estate Buildings	Raheen	Tuamgraney
066	Brook Lawn House	House	Tuamgraney	Tuamgraney
466	Scarriff Union Workhouse	Workhouse	Drewsborough	Tuamgraney
227	Scarriff Dock	Quay	Drewsborough	Tuamgraney
500	The Store	Storehouse	Drewsborough	Tuamgraney
501	The Coffin House	Mortuary	Drewsborough	Tuamgraney
355	Raheen Lodge	Gate Lodge	Raheen	Tuamgraney
332	Famine Memorial Park	Burial Ground	Callahy	Tuamgraney
254	Tuamgraney Cross-slabs	Cross slabs	Tuamgraney	Tuamgraney
293	O'Grady's Towerhouse	Towerhouse	Tuamgraney	Tuamgraney
137	Ballyvannan House	House	Ballyvannan	Tuamgraney
651	Lime Kiln	Lime Kiln	Ballyquin	Tuamgraney
091	Drewsborough House	House	Drewsborough	Tuamgraney
655	Ballyquin House	House	Ballyquin	Tuamgraney
265	Moyhree Castle	Towerhouse	Moyhree	Tubber
165	St. Michael's Church	Church	Creggauny-Cahill	Tubber
244	Kilkeedy Old Church	Church	Kilkeedy	Tubber
050	O'Grady's	Shop and House	Carrowcraheen	Tubber
050	Former National School	Schoolhouse	Maghera	Tulla
351	Derrymore Gate Lodge	Gate Lodge	Clogher	Tulla
067	Derrymore House	House	Clogher	Tulla
282	•	Towerhouse		Tulla
	Garuragh Castle		Garruragh	
065	Affick House	House	Affick	Tulla
(71	Kiltanon Gates and Gate	Catan	V:14	T11.
671	Piers	Gates	Kiltanon	Tulla
200	Milltown/Ballymullen	TD 1	D 11 11	
289	Castle	Towerhouse	Ballymullen	Tulla
331	Toomeen Caves	Caves	Toomeen	Tulla
127	Knockjames Church	Church	Knockjames	Tulla
129	Maghera Church	Church	Maghera	Tulla
178	Graveyard, Kilkishen Road	Graveyard	Tulla	Tulla
071	Tyredagh Spa House	House	Ballyblood	Tulla
477	Tulla House	House	Tulla	Tulla
473	House and Shop	House and Shop	Tulla	Tulla
472	Branch Library	Market House	Tulla	Tulla
-1/2				Tulla

RPS No.	NAME	STRUCTURE TYPE	TOWNLAND	NEAREST TOWN or VILLAGE
474	Market House	Market House	Tulla	Tulla
475	Stable Complex	Stable Complex	Tulla	Tulla
479	Newgrove Gates	Gates	Newgrove	Tulla
476	The Courthouse	Courthouse	Tulla	Tulla
634	Cloonteen House	House	Cloonteen	Tulla
599 ⁷	Nixon's Cottage	House	Cloonaleary	Tulla
	Boundary Walls of former	*** ***	G .	T. 11
575	Tulla Workhouse	Workhouse Wall	Garruragh	Tulla
539	St. Mochulla's Church	Church	Tulla	Tulla
069	Furnace	House	Gweeneeny	Whitegate
176	Whitegate Furniture	Church	Whitegate	Whitegate
070	Meelick House	House	Meelick	Whitegate
520	Williamstadt House	House	Williamstadt	Whitegate
426	Post Box	Post Box	Whitegate	Whitegate
350	Williamstown Harbour	Pier	Drummaan East	Whitegate

⁷ RPS 599-Nixon's Cottage subject to proposed modification

Ballynacally Area

RPS No.: 487 NIAH No.: N/A Structure: House **Date:** 1685-1878 In use as: Not inhabited

Name: Paradise House Area: Ballynacally Townland: Ballynagard NGR: 127758 ; 162451 Map: Volume 2 Map reference: I11

Additional Use: N/A Historical Use:

Residence

Summary description: Two-storey detached multi-bay gabled chateau-style house, stone built under render on elevated site overlooking Fergus estuary, with double bow-front façade, 17thcentury. Rear courtyard with stables and outbuildings Recorded Monument CL050-038.

Categories of special interest: Architectural, Setting, Materials

Rating: Regional Design/Detail, Unique



RPS No.: 183 NIAH No.: 20405007 Structure: Bridge **Date:** 1760-1780 In use as: Bridge Additional Use: N/A Historical Use: Bridge Rating: Regional


Name: Ballycorick Bridge **NGR:** 128327 ; 165595 Area: Ballynacally Map: Volume 2 Townland: Ballycorick Map reference: I11

Summary description: Five arch rubble stone hump-back road bridge over river estuary, c.1770, with cut-stone voussoirs, riangular cutwaters and buttresses. Shown on Clare Grand Jury

Map Surveyed 1780.

Categories of special interest: Architectural, Technical,

Materials



RPS No.: 100 NIAH No.: 20405009 Structure: Church **Date:** 1858-1862 In use as: Church Additional Use: N/A Historical Use: Church Rating: Regional

Name: Christ Church NGR: 128274 ; 165224 Area: Ballynacally Map: Volume 2 Townland: Knappoge Map reference: I11

description: Detached three-bay double-height Summarv Catholic Church, dated 1860, on a T-shaped plan comprising single-bay double-height gable-fronted projecting nave to centre naving buttresses and single-bay two-storey transepts; renovated .2005.

Categories of special interest: Architectural, Detail/Design



RPS No.: 196 NIAH No.: 20405005 Structure: Bridge Date: 1790-1810 In use as: Bridge Additional Use: N/A

Rating: Regional

Name: Clondegad Bridge **NGR:** 127194 ; 165756 Map: Volume 2 Area: Ballynacally Townland: Ballynacally Map reference: I7

Summary description: Single arch coursed stone road bridge

over river, c.1800, with cut-stone voussoirs.

Categories of special interest: Architectural,

Historical Use: Bridge Materials



RPS No.: 118 NIAH No.: 20405002 Structure: Church **Date:** 1760-1808 In use as: Not in use Additional Use: N/A Rating: Regional

Name: Clondegad Church **NGR:** 127127 ; 165996 Map: Volume 2 Area: Ballynacally Townland: Knockalehid Map reference: I7

Summary description: Detached two-bay double-height rubble stone-built single-cell Church of Ireland Church, c.1760 and tower dated 1808, with curved corners and single-bay three-stage Historical Use: Church entral tower to left side elevations; now ruinous. Graveyard to site with various cut-stone grave markers. Recorded Monument

> Categories of special interest: Architectural, Unique/Rarity, Detail/Design, Materials



RPS No.: 030 NIAH No.: 20405008 Structure: House **Date:** 1800-1840 In use as: Residence Additional Use: N/A Historical Use: Residence Rating: Regional

Name: Ballycorick House **NGR:** 128101 ; 165715 Area: Ballynacally Map Volume 2 Townland: Ballycorick Map reference: I7

Summary description: Detached five-bay two-storey house, c.1820, with elliptical-headed door opening to centre having fanlight and two-bay single-storey return to rear; attached singlebay single-storey outbuilding with attic to right. Some window repairs to the rear elevation, new modern "slate" roof.

Categories of special interest: Architectural, Archaeological

Feature, Materials



RPS No.: 031 NIAH No.: 20405004 Structure: House **Date:** 1760-1780 In use as: Residence Additional Use: N/A Historical Use: Residence Rating: Regional

Name: Clondegad House NGR: 127110 ; 165758 Area: Ballynacally Map Volume 2 Map reference: I7 Townland: Knockalehid

Summary description: Detached three-bay two-storey house, c.1770, on an L-shaped plan with single-bay single-storey gabled projecting glazed porch to centre, single-bay singlestorey lean-to conservatory to left side elevation and three-bay wo-storey return to rear. Cut-stone piers with cast-iron gates. Categories of special interest: Architectural, Interior, Materials



RPS No.: 037 NIAH No.: 20403706 Structure: House **Date:** 1760-1780 In use as: Residence Additional Use: N/A Historical Use: Residence Rating: Local

NGR: 127156 ; 166083 Name: The Glebe House Area: Ballynacally Map Volume 2 Townland: Clondegad Map reference: I7

Summary description: Detached three-bay two-storey over pasement Glebe House, with overhanging eaves, central chimneys and stone steps to front door. c.1770.

Categories of special interest: Architectural, Design, Materials,

Setting



RPS No.: 349 NIAH No.:20405001 Structure: House **Date:** 1860-1880 In use as: Residence Additional Use: N/A Historical Use: Residence Rating: Regional

Name: Cornfield House Gate **NGR:** 128180 ; 164569 Lodge Map Volume 2 Area: Ballynacally Map reference: I7 Townland: Cornfield

Summary description: Detached two-bay single-storey lodge, c.1870, on an L-shaped plan with single-bay gabled projecting bay to right and single-bay recessed entral bay to left; renovated and extended to right, c.1997. Cut-stone piers with moulded capping and cast-iron gates.

Categories of special interest: Group, Architectural, Detail/Design, Setting, Materials

NGR: 130855 ; 161818

Map Volume 2



RPS No.: 243 NIAH No.: N/A Structure: Church **Date:** Early Christian (c.10th century) In use as: Not in use Additional Use: N/A Historical Use: Oratory

Townland: Coney Island Map reference: Ill Summary description: Stone built early Christian Oratory. Evidence of a window at eastern end. Part of an ope survives. Narrow door in south wall, set in a splayed embrasure. A beam slot for the door survives. Recorded Monument

CL050-050

Name: Inisdadrum Oratory

Area: Ballvnacallv

Categories of special interest: Architectural, Setting



RPS No.:174 NIAH No.: N/A Structure: House **Date:** 1834

Rating: Local

NGR: 127436 : 165532 Name: Racket Hall Map Volume 2 Area: Ballvnacallv Townland: Lavelly South Map reference: I7

In use as: Residence Additional Use: N/A Historical Use:

Rating: Regional

Summary description: Two-storey three-bay house, built 2.1834, with small rear return and a central fanlit front door. Outbuildings to the rear.

Residence

Categories of special interest: Architectural, Detail/Design,

Setting





RPS No.: 195
NIAH No.: N/A
Structure:
Schoolhouse
Date: 1800-1840
In use as: Community
Hall
Additional Use: N/A
Historical Use:

Schoolhouse Rating: Regional

Rating: Regional

Name: The Old Schoolhouse
Area: Ballynacally
Townland: Ballynacally

NGR: 127896; 163497

Map Volume 2

Map reference: I11

Summary description: A detached two-storey three-bay former school building c.1835 with slated gabled roof, cut-stone barge stops, advanced central porch and brick dressings around windows. Render removed.

Categories of special interest: Architectural, Cultural, Design,

Setting



RPS No.: 231	Name: VR Letter Box
NIAH No.: N/A	Area: Ballynacally
Structure: Letter Box	Townland: Ballynacally
Date: 1840-1901	Summary description: A
In use as: Letter Box	car park boundary wall
Additional Use: N/A	over-stamped SE (Saor St
Historical Use: Letter	Categories of special int
Roy	

Summary description: A cast-iron Victorian post box set in the car park boundary wall of St Michael's Church, Ballynacally over-stamped SE (Saor Stát Éireann).

NGR: 128011 ; 163670 **Map** Volume 2

Map reference: I11

Categories of special interest: Historical, Technical



Ballyvaughan Area

RPS No.: 412 NIAH No.: N/A Structure: Harbour Date: 1820-1845 In use as: Harbour Additional Use: N/A Historical Use: Harbour Rating: Regional

Name: New Quay Harbour NGR: 128059 ; 212279 Area: Ballyvaughan Map: Volume 2 **Townland:** Ballyvelaghan Map reference: I2

Summary description: Limestone built pier, built c.1822, with further work carried out c.1882. Earlier pier visible on eastern side of harbour. Earlier pier is constructed out of random rubble limestone blocks. Two weathered limestone mooring posts and kerbing stones still intact. The later pier/harbour extension consists of an L-shaped pier constructed from ashlar limestone with cut and dressed limestone walls with base batter. A single flight of limestone steps leads down to the water with a single cylindrical tapered mooring post still in place. The harbour has undergone significant recent repairs and an extension to the north end of the pier. Marked on first edition OS Map (1842) New Quay Harbour on the 1915 Ordnance Survey Map.

Categories of special interest: Architectural, Detail/Design,



RPS No.: 241 NIAH No.: N/A Structure: Abbey **Date:** 12th century In use as: Not in use Additional Use: Graveyard

Map reference: I2 Summary description: Detached ruined medieval Cistercian stone abbey with central belfry, adjoining cloister garth, boundary walls, gate tower and ancillary buildings. National Monument CL003-029.

Historical Use: Abbey

Categories of special interest: Architectural, Detail/Design,

Materials, Setting

Name: Corcomroe Abbey

Area: Ballyvaughan

Townland: Corcomroe

RPS No.: 309 NIAH No.: 20400504 Structure: Rubble

Rating: National

Centre Area: Ballyvaughan Townland: Ailwee

Name: Ailwee Caves Visitor's

NGR: 125020 ; 204720 Map: Volume 2 Map reference: I2

NGR: 121735 ; 206521

NGR: 129476 ; 208959

Map: Volume 2

stone-clad building **Date:** 1976-1980 In use as: Visitor

Additional Use: N/A

Historical Use: Rubble

Summary description Detached three-bay two-storey rubble stone-clad building, built c.1977, on an ear-shaped plan with recessed upper floor as reception to cave. Detached seven-bay single-storey stone-built outbuilding, c.1980, with dovecote c.1990, on a circular plan with conical roof.

stone-clad building Categories of special interest: Architectural, Interior, Setting,

Rating: National Materials



RPS No.: 261 NIAH No.: N/A Structure: Towerhouse **Date:** 1500-1600 In use as: Visitor Centre

Area: Ballyvaughan Map: Volume 2 Townland: Newtown Map reference: I1 Summary description: Detached single-bay, four-storey, restored

Additional Use: N/A Historical Use: Medieval Residence Rating: Regional

O'Loghlen towerhouse c.1550. Circular built on a square pyramidal base, punctuated by loopholes, machicolations at parapet surrounding conical roof. Recorded Monument CL005-

Categories of special interest: Architectural, Detail/Design,

Materials, Setting

Name: Newtown Castle



RPS No.: 291 NIAH No.: 20400311 Structure: Towerhouse **Date:** 1400-1500 In use as: Not in use Additional Use: N/A Historical Use: Medieval Residence Rating: National

Name: Muckinish Castle NGR: 126260 ; 210376 Area: Ballyvaughan Man: Volume 2 Townland: Muckinish West Map reference: I2

Summary description: Remains of freestanding single-bay fourstorey rubble stone-built O'Loghlen towerhouse, c.1450, on a square plan with base batter, battlemented roof parapet and machicolation; now ruinous. Remains of bawn comprising rubble stone-built boundary wall with cut-stone Recorded Monument CL003-002. Collapsed 1755.

Categories of special interest: Group, Archaeological Feature,

Materials



RPS No.: 156 NIAH No.: 20400203 Structure: Church

Name: St. John the Baptist's Church Area: Ballyvaughan

Townland: Ballyvaughan

Detail/Design, Material

NGR: 122946 ; 207616 Map: Volume 2 Map reference: I1

Date: 1856-1868 In use as: Church Additional Use: Graveyard

Rating: Regional

Summary description: Detached three-bay double-height gablefronted Gothic-style Catholic Church, built c. 1858-1866, with eight-bay side elevations, three-bay gable-fronted projecting Historical Use: Church chancel to front having stepped buttresses, two-bay singlestorey sacristy to left and single-bay two-stage entral tower to right having broach spire; reroofed and renovated internally, c.1985. Graveyard to site with various cut-stone grave markers. Ashlar piers to front with cast-iron gates and railings. Categories of special interest: Architectural, Interior,



RPS No.: 319 NIAH No.: 20400202 Structure: Fountain **Date:** 1874-1876 In use as: Not in use Additional Use: N/A Historical Use: Former Public Water Fountain

Rating: Regional

NGR: 123083 ; 207817 Name: Fountain Map: Volume 2 Area: Ballyvaughan Townland: Ballyvaughan Map reference: I1

Summary description: Freestanding limestone ashlar public fountain, erected c . 1875, on a cut-stone base with inscribed plaques and cast-iron dressings (NIAH, 2000). Plaque contains inscription which reads 'The Water Supply to this Fountain was given by Col. The Hon. Charles White M.P., Tipperary, Lieutenant of Clare 1874'. Cast-iron dressings consist of animal and handle mouldings. This structure is kept in very good condition and forms an integral part of the visual character of Ballyvaughan.

Categories of special interest: Architectural, Setting, Design/Detail



RPS No.: 012 NIAH No.: 20400501 Structure: House Date: 1740-1760 In use as: Hotel Additional Use: N/A Historical Use: Residence Rating: Regional

Name: Gregan's Castle Hotel NGR: 120684 : 203531 Area: Ballyvaughan Map: Volume 2 Map reference: I1 Townland: Gragan East

Summary description: Detached six-bay two-storey house, c.1750, with hood mouldings over openings and half-octagonal lower projection to left; extended to left, c.1840, comprising single-bay two-storey gabled projecting end bay with single-bay single-storey flat-roofed projecting bay to front; extensively renovated and extended to left, c.1990, comprising seven-bay two-storey wing with single-storey canted bay windows to ground floor to accommodate use as hotel. Cut-stone piers, c.1850, with cast-iron gates and railings.

Categories of special interest: Architectural, Interior, Detail/Design



RPS No.: 167 NIAH No.: 20400312 Structure: Church **Date:** 1936-1941 In use as: Church Additional Use: Gravevard

Historical Use: Church Rating: Regional

NGR: 128645 ; 210080 Name: St. Patrick's Church Area: Ballyvaughan Map: Volume 2 Townland: Dooneen Map reference: I2

Summary description: Detached three-bay double-height gable-fronted single-cell Catholic Church, built c.1938-1939, with single-bay single-storey gabled advanced porch to centre having oculus over, six-bay side elevations and bellcote over rear gable; renovated and re-fenestrated, c.1985.

Categories of special interest: Architectural, Interior, Personality Association, Materials



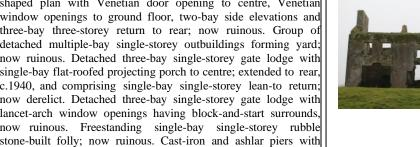
RPS No.: 003 NIAH No.: N/A Structure: House **Date:** 17th-19th century In use as: Residence Additional Use: N/A Historical Use: Residence Rating: Regional

Name: Ballvallaban House **NGR:** 122878 : 204632 Area: Ballyvaughan Map: Volume 2 Townland: Ballyallaban Map reference: I1

Summary description: Detached single-storey three-bay ashlar stone house with central chimneys and low pitched hip-roof containing 17th century fabric. Stone extensions and outbuildings. Categories of special interest: Architectural, Detail/Design, Materials



RPS No.: 015 Name: Mount Vernon Lodge **NGR:** 127049 ; 212414 NIAH No.: 20400303 Area: Ballyvaughan Map: Volume 2 Structure: House Townland: Newquay Map reference: I2 **Date:** 1780-1800 Summary description: Detached three-bay two-storey house In use as: Guesthouse with single-bay full-height bowed section to centre having round-Additional Use: N/A headed door opening, single-bay single-storey rubble stone built Historical Use: ean-to porch to left side elevation, single-bay single-storey linking Residence bay to right and return to rear; extended, c.1990. Attached single-Rating: Regional bay single-storey gable-fronted coach house to right; renovated c.1900, to accommodate residential use. Detached three-bay single-storey rubble stone built stable block with elliptical-headed carriageway to right side elevation; renovated, c.1990. Categories of special interest: Architectural, Interior, Personality Associations, Materials NGR: 128262 ; 212064 RPS No.: 017 Name: Rockmount House NIAH No.: N/A Area: Ballyvaughan Map: Volume 2 Map reference: I2 Structure: House **Townland:** Ballyvelaghan **Date:** 1790-1810 Summary description: Detached single-storey five-bay house In use as: Residence with central front porch, sash windows and two central chimneys Additional Use: N/A c.1800. Historical Use: Categories of special interest: Design, Materials. Setting Residence Rating: Local RPS No.: 304 NGR: 119959 ; 209857 Name: Thatched House NIAH No.: N/A Area: Ballyvaughan Map: Volume 2 Structure: House Townland: New Quay Map reference: I1 **Date:** 1840-1860 Summary description: Detached single-storey In use as: Residence hatched stone rendered house with wooden sash windows and Additional Use: N/A central stone chimney, c.1850. Historical Use: Categories of special interest: Architectural, Detail/Design, Residence Materials, Vernacular Rating: Regional RPS No.: 007 NGR: 128147 ; 211649 Name: Ballyvelaghan NIAH No.: 20400315 Schoolhouse Map: Volume 2 Structure: Area: Ballyvaughan Map reference: I2 Townland: New Quay Schoolhouse **Date:** 1860-1862 Summary description: Detached five-bay single-storey cut-In use as: Residence stone built former schoolhouse, dated 1861, on a cruciform plan Additional Use: N/A with three-bay gabled central breakfront to front and to rear; Historical Use: renovated and re-fenestrated, c.1980, to accommodate residential Schoolhouse use. Detached single-bay single-storey rubble stone-built lean-to Rating: Regional outbuilding. Categories of special interest: Architectural, Historical, Group, Setting RPS No.: 011 Name: Finavarra House **NGR:** 126595 ; 211602 Map: Volume 2 NIAH No.: 20400307 Area: Ballyvaughan Structure: House Townland: Finavarra Map reference: I2 **Date:** 1750-1770 Summary description: Remains of detached three-bay two-In use as: Not storey over basement house with dormer attic, c.1760, on an Linhabited shaped plan with Venetian door opening to centre, Venetian Additional Use: N/A window openings to ground floor, two-bay side elevations and Historical Use: three-bay three-storey return to rear; now ruinous. Group of Residence detached multiple-bay single-storey outbuildings forming yard; Rating: Regional now ruinous. Detached three-bay single-storey gate lodge with single-bay flat-roofed projecting porch to centre; extended to rear, c.1940, and comprising single-bay single-storey lean-to return; now derelict. Detached three-bay single-storey gate lodge with lancet-arch window openings having block-and-start surrounds,



wrought-iron gates. Marked on 1787 Grand Jury Map. Categories of special interest: Architectural, Materials RPS No.: 014 NIAH No.: 20400204 Structure: House Date: 1840-1860 In use as: Residential Additional Use: N/A Historical Use: Shop and Residence

Rating: Regional

Name: J. M. Mooney and Sons
Area: Ballyvaughan
NGR: 123057; 207834
Map: Volume 2
Map reference: I1

Summary description: Detached four-bay two-storey house, c.1850; renovated c.1900, with render pilaster shop front inserted to ground floor having consoles and cornice and moulded architraves to window openings; re-fenestrated, c.1990. Reroofed 2010

Categories of special interest: Architectural, Detail/Design,

Streetscape/Setting



RPS No.: 235
NIAH No.: 20400209
Structure: Church and cut-stone-built mausoleum
Date: 1450-1550
(Church) 1865
(Mausoleum)
In use as: Graveyard Additional Use: N/A Historical Use: Church and Graveyard Rating: Regional

Residue: St. Colman's Mausoleum
Area: Ballyvaughan
Townland: Bishopso Summary descripti storey gable-fronted with four-bay side with various cut-ster present. Freestanding mausoleum, c.1865, chamber, channeled stone obelisk having Categories of special Association, Detail/II

Name: St. Colman's Church and Mausoleum
Area: Ballyvaughan
Townland: Bishopsquarter

NGR: 124717; 208601
Map: Volume 2
Map reference: I1

Summary description: Remains of detached single-bay singlestorey gable-fronted rubble stone-built single-cell Church, c.1500, with four-bay side elevations; now ruinous. Graveyard to site with various cut-stone grave markers and mausolea, c.1700present. Freestanding single-bay two-storey cut-stone-built mausoleum, c.1865, comprising rusticated underground burial chamber, channeled cell over with pilasters surmounted by cutstone obelisk having ball finial and cast-iron railings.

Categories of special interest: Architectural, Group, Personality Association, Detail/Design, Setting, Archaeological Feature



RPS No.: 342 NIAH No.: N/A Structure: Martello Tower Date: 1800-1820 In use as: Not in use Name: Finavarra Martello Tower
Area: Ballyvaughan
Townland: Rine
NGR: 124073; 211604
Map: Volume 2
Map reference: I2

Tower

Date: 1800-1820

In use as: Not in use
Additional Use: N/A

Historical Use: Coastal

Summary description: Free-standing single-bay two-storey, cutstone built Martello Tower, built c.1810, on an ovoid plan with three gun placements to roof parapet; now semi-derelict. Detached single-bay single-storey barracks with dormer attic, now ruinous. Recorded Monument CL002-020.

Categories of special interest: Architectural, Historical, Technical



RPS No.: 320 NIAH No.: N/A Structure: Deserted

Artillery Battery

Rating: Regional

Name: Cregg Deserted Village
Area: Ballyvaughan
Townland: Gleninagh

NGR: 119692; 209946
Map: Volume 2
Map reference: I1

Village

Date: 18th-19th century

In use as: Not

Summary description: Deserted village ruins of five detached three-and-four-bay single-storey fisherman's cottages built from cut local limestone with numerous cut-stone features. The site is extensively overgrown obscuring the surviving structures. High quality stonework throughout.

inhabited
Additional Use: N/A
Historical Use:
Residences
Rating: Local

Categories of special interest: Group, Streetscape/Setting, Materials, Detail/Design



RPS No.: 330 NIAH No.: 20400201 Structure: Well-house Date: 1850-1870 In use as: Well Additional Use: N/A Historical Use: Well Rating: Regional

RPS No.: 330 Name: Tobercornan Well NGR: 120103; 209785
NIAH No.: 20400201 Area: Ballyvaughan Map: Volume 2
Structure: Well-house Townland: Gleninagh North Map reference: I1

Summary description: Freestanding single-bay single-storey cut-stone-built gothic-style well-house over spring, c.1860, with lancet-arch door opening and diagonal stepped corner buttresses having pinnacles.

Categories of special interest: Architectural, Setting, Technical



RPS No.: 001 NIAH No.: 20400309 Structure: House Date: 1800-1840 In use as: Residence Additional Use: N/A Historical Use: Residence Rating: Regional Name: Abbey House
Area: Ballyvaughan
Townland: Bealaclugga

Map: Volume 2
Map reference: I2

Summary description: Detached three-bay two-storey house, c.1820; renovated and extended to rear, c.1985, comprising two-bay single-storey return. Detached four-bay single-storey outbuilding with half-dormer attic, c.1850; renovated c.1985. Cut-stone piers to front with cast-iron gates and cut-stone stile. Categories of special interest: Architectural, Detail/Design



RPS No.: 204 NIAH No.: 20400101 Structure: Bridge **Date:** 1760-1780 In use as: Bridge Additional Use: N/A Historical Use: Bridge

Rating: Regional

Name: Fanore Bridge **NGR:** 114516 ; 208924 Area: Ballyvaughan Map: Volume 2 **Townland:** Fanore More Map reference: I1

Summary description: Single arch coursed limestone road bridge over river, c.1770, with cut-stone voussoirs and rubble

stone parapet walls.

Categories of special interest: Architectural, Technical, Setting

RPS No.: 008 NIAH No.: 20400104 Structure: House **Date:** 1930-1934 In use as: Residence Additional Use: N/A Historical Use: Garda Barracks

Rating: Regional

NGR: 114613 ; 208904 Name: Former Garda Station Area: Ballyvaughan Map: Volume 2 Townland: Fanore Map reference: I1

Summary description: Detached three-bay two-storey former Garda Barracks, built c.1932, on an L-shaped plan with single-bay single-storey advanced porch to centre having cornice, inset arches o ground floor openings and two-bay return to rear having threebay single-storey flat-roofed projecting glazed porch; renovated, c.1985, to accommodate use as hostel. Detached four-bay single-

storey outbuilding to rear. Renovated 2004.

Categories of special interest: Architectural, Interior



RPS No.:318 NIAH No.: 20400208 Structure: Deserted Village **Date:** 1750-1800

Historical Use: Residences Rating: Local

Map: Volume 2 Area: Ballyvaughan Townland: Cathair Bheannach Map reference: I1

In use as: Not inhabited Additional Use: N/A

Summary description: Group of detached three-bay singlestorey rubble-stone houses and outbuildings, c.1775. Probably originally thatched. Village abandoned c.1845-1848.

Categories of special interest: Group, Setting, Materials,

Detail/Design, Vernacular

Name: Deserted village



RPS No.: 283 NIAH No.: N/A Structure: Towerhouse **Date:** 15th-16th century In use as: Not in use Additional Use: N/A Historical Use: Medieval Residence

Rating: Regional

Name: Gleninagh Castle NGR: 119343 ; 210331 Area: Ballyvaughan Map: Volume 2 Townland: Gleninagh Map reference: I1

Summary description: Detached four-storey O'Loghlen shaped towerhouse with basement, four gables and corner machicolations. Some repairs of bawn wall and castle wellhouse. Repaired in 1970s. Recorded Monument CL002-007. Categories of special interest: Architectural, Detail/Design,

Materials, Setting



RPS No.: 340 NIAH No.: N/A Structure: House **Date:** 1800-1840 In use as: Residential Additional Use: N/A Historical Use: Residence

Rating: Regional

Name: Rhodesia House/New Quay House Area: Ballyvaughan Townland: Ballyvelaghan

NGR: 127519 ; 212151 Map: Volume 2 Map reference: I2

NGR: 117252 ; 207660

Summary description: Detached three-bay two-storey house, built in the early 19th century with rear return.

Categories of special interest: Architectural, Detail/Design



RPS No.: 670 NIAH No.: N/A **Date:** 1640-1680 In use as: Memorial Additional Use: N/A Historical Use: Memorial Rating: Local

Name: Ó'Dálaigh Monument NGR: 127056; 211313 Map: Volume 2 Area: Ballyvaughan Structure: Stone pillar Townland: Ballyvelaghan Map reference: I2

> Summary description: Approx. 2m high polygonal limestone standing column overlooking Ballyvaughan Bay, adjacent to the ruined Parkmore pier. Erected probably in the 17th century to commemorate the life and work of Donnchadh Mór Ó Dálaigh, who was one of the founding fathers of the O'Dálaigh Bardic School of Parkmore, which existed from medieval times to the 17th century. The hereditary Bardic family was closely associated with nearby Corcomroe Abbey. Recorded Monument No. CL003-

Categories of special interest: Materials, Design, Personality Association, Historical

RPS No.: 326 NIAH No.: N/A Structure: House **Date:** 1880-1900 In use as: Residence Additional Use: N/A

Historical Use: Garda Barracks Rating: Local

Name: Beach House **NGR:** 127002 ; 212518 Area: Ballyvaughan Map: Volume 2 Townland: New Quay Map reference: I2

Summary description: Detached three-bay two-storey house built c.1890 with advanced stone-slated porch, slated gable oof with sash windows. Steps to elevated site with stone boundary walls.

NGR: 123834 ; 208456

Categories of special interest: Architectural, Detail/ Design



RPS No.: 413 NIAH No.: N/A **Structure:** Boathouse and Slipway **Date:** 1860-1880 In use as: Not in use Additional Use: N/A Historical Use: Coastguard Lifeboat House

Rating: Regional

Map: Volume 2 Area: Ballyvaughan Map reference: I1 **Townland:** Loughrask Summary description: Remains of former coastguard station,

built c.1870. Boathouse comprises single-bay single-storey structure with pitched roof, recently re-roofed with cement tiles and decorative ridge cresting. Segmental opening to front. Limestone rubble stone walls with cut-stone quoins. Remains of slipway to front of boathouse with limestone kerbstones and battered base. Rubble stone walls enclose former coastguard site. Slipway and boathouse marked on 1915 O.S. map.

Categories of special interest: Architectural, Historical,

Technical

Name: Boathouse




RPS No.: 414 NIAH No.: N/A Structure: Landing place/pier Date: Unknown In use as: Landing place/pier Additional Use: N/A Historical Use: Landing place/pier Rating: Local

Name: Former Landing Place/Pier NGR: 123557; 208378 Area: Ballyvaughan Map: Volume 2 Townland: Loughrask Map reference: I1

Summary description: Remains of linear landing place/pier extending from shoreline into sea. Side walls of weathered limestone boulders with up to three courses visible and measuring up to 1m in height. No mortar visible to walls. Infilled with limestone rubble with a number of mooring posts located along its length. Measures approximately 3.60m wide by 140m long. Pier is covered by high tide. A pedestrian gateway to the south gives access to Clareville House. Not marked on first edition 1842) O.S. map, marked *Quay* on 1915 O.S. map.

Categories of special interest: Archaeological, Historical Cultural



RPS No.: 415 NIAH No.: N/A Structure: Pier Date: 1874-1881 In use as: Pier Additional Use: N/A Historical Use: Pier Rating: Regional

Name: Bournapeaka Pier **NGR:** 123164 ; 208498 Area: Ballyvaughan Map: Volume 2 Townland: Knocknagroagh Map reference: I1

Summary description: Stone pier, constructed between 1874 and 1881. With concrete extension to north end and new car parking area to east. Pier extension and car parking area opened 2005 plaque in car park). Walls of pier display battered base, however unfortunately concrete repairs to wall mask original stone construction. Ashlar limestone kerbstones to pier still visible and inset cut limestone steps also intact. Wall to side of pier displays limestone coping. Cobbled walkway measures approximately 6.10m in width with cylindrical tapered mooring posts also intact. Pier is flanked by retaining wall to west side displaying battered base, which continues along roadside leading back into village for some distance. The approach road to the pier with its retaining wall also dates to the construction of the pier. Quay and Mooring Posts are marked on 1915 O.S. map.

Categories of special interest: Architectural, Detail/Design, Technical



NIAH No.: N/A Structure: Quay Date: Possibly late Medieval In use as: Quay Additional Use: N/A Historical Use: Castle

Rating: Regional

RPS No.: 416

Name: Castle Quay **NGR:** 122951 ; 208117 Area: Ballyvaughan Map: Volume 2 **Townland:** Ballyvaughan Map reference: I1

Summary description: Protruding L-shaped section of quay, possibly medieval in origin, associated with Ballyvaughan Castle CL002-052). Composed of uncoursed weathered limestone squared off blocks and rough boulders, some measuring up to 1m by 0.60m. Appears to be drystone built, however original mortar may have been eroded out. Maximum length of walls measures 14.5m with a return of 6.5m by a maximum height of 2m. Quay has been subject to erosion and damage by the sea as evidenced by large number of displaced boulders to base of quay wall. Situated adjacent to a retaining seawall with battered base. Not named on first edition (1842) or 1915 O.S. map

Categories of special interest: Archaeological/Historical and Technical



RPS No.: 417 NIAH No.: N/A Structure: Pier **Date:** 1837-1877 In use as: Pier Additional Use: N/A Historical Use: Pier Rating: Regional

NGR: 122829 ; 208310 Name: Ballyvaughan Pier Area: Ballyvaughan Map: Volume 2 Townland: Lisnanard Map reference: I1

Summary description: Ballyvaughan pier, built c.1857, constructed from local limestone. Ashlar walls of tooled limestone with battered base with cut-stone kerbing to east side. Low oughly coursed wall to west side of pier. Two sets of inset cutlimestone steps lead down to water's edge. Remains of limestone paving to north end of pier. Four cylindrical tapered limestone mooring posts, one iron mooring and four recent aluminium mooring rings to east side of pier. Pier measures 8m in width. A section of later repair work on the southeast side of the pier is discernible as a section of roughly coursed limestone blocks. Pier is flanked by retaining seawall to east and west, which continues along coastline for some distance. Marked Quay on 1915 O.S.Map. Categories of special interest: Architectural, Detail/Design, Technical



RPS No.: 418 NIAH No.: N/A Structure: Church and Area: Ballyvaughan Graveyard

Name: Rathborney Church and Graveyard

Townland: Ballyvaughan

NGR: 120740 ; 204728 Map: Volume 2 Map reference: I1

Date: Late Medieval In use as: Not in use Additional Use: Gravevard

Summary description: Ecclesiastical remains church, graveyard, bullaun stone and souterrain, sited within a ring fort. Impressive multi-order carved stone gothic doorway. Recorded Monument CL005-027

and Graveyard Rating: Regional

Historical Use: Church Categories of special interest: Archaeological, Cultural



RPS No.: 419 NIAH No.: N/A **Date:** 14th/15th century

NGR: 120370 ; 203634 Name: Gragan Castle Area: Ballyvaughan Map: Volume 2 Structure: Hall House Townland: Gragan West Map reference: I1

inhabited Additional Use: N/A Historical Use: Fortified Farm House

Rating: Regional

In use as: Not

Summary description: Late medieval, two-storey O'Loghlen hall/towerhouse and bawn. Towerhouse now restored. Detached 17th century house to south, in ruins. Recorded Monument CL005-08801.

Categories of special interest: Archaeological/Architectural, Detail/Design



RPS No.: 420 NIAH No.: N/A Structure: House **Date:** 1800-1840 In use as: Residence Additional Use: N/A Historical Use: Residence

Rating: Local

Name: Flood's Cottage **NGR:** 126287 ; 211669 Area: Ballyvaughan Map: Volume 2 Townland: Finavarra Map reference: I2

Summary description: Detached four-bay single-storey hatched stone cottage with sash windows. A central chimney and flat roof projecting-porch. Dry stone boundary walls. Categories of special interest: Architectural, Vernacular



RPS No.: 421
NIAH No.: N/A
Structure: Pier
Date: 1881
In use as: Pier
Additional Use: N/A
Historical Use: Pier
Rating: Regional

Name: Coolsiva/Gleninagh Pier Area: Ballyvaughan
Townland: Aghaglinny North

NGR: 118056; 210781
Map: Volume 2
Map reference: I1

Summary description: Limestone built pier and slipway dating to 1881, projecting out to sea with ashlar walls displaying battered base to pier and rubble limestone pier wall with barrel coping (most consisting of concrete repairs but with some original dressed limestone coping surviving in places). Cut-stone plaque '1881' to pier wall. Rock-faced limestone wall with battered base to north side of pier. Inset cut-limestone steps to pier end. Roughly paved limestone surface to walkway with some concrete repairs and pointing in places. Tapered limestone mooring posts to pier. Slipway to south side of pier with roughly coursed limestone walls with cobbled surface.

Categories of special interest: Architectural, Detail/Design, Technical



RPS No.: 422 NIAH No.: N/A Structure: Coastal Artillery Battery Date: 1800-1840 In use as: Residence Additional Use: N/A Historical Use: Battery Rating: Regional

Name: Aughinish Martello Tower
Area: Ballyvaughan
Townland: Aughinish

NGR: 128698; 213617
Map: Volume 2
Map reference: I2

Summary description: "Detached single-bay three-storey cutstone built Martello Tower, c.1810, on an ovoid plan with base batter and roof parapet; extensively renovated, 1998, to accommodate residential use" (NIAH 2000). Modern aluminum stairs lead up to doorway. Cut-limestone marker is situated to the southwest of the Martello Tower. It is square profiled with chamfered edges to top and is inscribed "W ↑ D, No. 15". 6" cannon and iron gun carriage on roof. Marked on 1st edition (1842) and 1915 Ordnance Survey map. Recorded Monument CL003A-001.

Categories of special interest: Architectural, Detail, Technical, Historical



RPS No.: 423 NIAH No.: N/A Structure: Pier and Quay

Quay **Date:** 1800-1840 **In use as:** Pier and

Quay **Additional Use:** N/A **Historical Use:** Pier

and Quay

Rating: Regional

Name: Pier and Quay (former)
Area: Ballyvaughan
Townland: Loughrask

NGR: 123760; 208390
Map: Volume 2
Map reference: I1

Summary description: Limestone pier and length of quay, built c.1820, comprising robust weathered limestone rubble walls set to rough courses (approximately 5-6 courses high). Walkway largely grass covered however erosion has exposed north end of the pier revealing limestone rubble infill. Two weathered limestone mooring posts are visible. There is no evidence of the pointing to pier or quay walls. Pier measures approximately 40m long by 7.5m wide. Marked as *Quay* on first edition (1842) and 1915 O.S. Man.

Categories of special interest: Architectural, Historical, Technical



RPS No.: 424 NIAH No.: N/A Structure: Pier and

Quay **Date:** 1780-1820 **In use as:** Pier

Additional Use: N/A Historical Use: Pier Rating: Regional Name: Harbour Hill
Area: Ballyvaughan
Townland: Ballyconry

NGR: 121241; 209193
Map: Volume 2
Map reference: I1

Summary description: L-shaped quay wall and pier, built c.1800, on the western side of Ballyvaughan Bay. Comprising limestone built pier with curving convex-shaped end. Pier walls are constructed of roughly coursed weathered limestone blocks. Pier measures approximately 7.6m wide by 25.50m long. No original mooring posts survive. L-shaped quay wall extends 35m northwest from pier. Quay wall is constructed of similar material to pier and measures between 1.20m–1.80m high. A set of steps has recently been inserted into quay walls. Pier marked on first edition (1842) O.S. Map as *Quay*.

Categories of special interest: Architectural, Detail/Design Historical



RPS No.: 425 NIAH No.: N/A Structure: Pier and

Quay

Date: Early Period Quay: 1780-1820. Later Period Quay: 1840-1880

In use as: Pier and Quay

Additional Use: N/A Historical Use: Pier and Ouay

Rating: Regional

Name: Bell Harbour
Area: Ballyvaughan
Townland: Moneen


NGR: 128245; 208456
Map: Volume 2
Map reference: I2

Summary description: Limestone built pier and quay with two visible periods of construction.

1. Earlier pier comprised U-shaped pier/quay with limestone walls of roughly coursed random rubble and roughly squared limestone blocks to earlier section with weathered limestone upright mooring posts and two flights of limestone steps to earlier section. Some original lime pointing visible in places to older pier section. Early pier is shown on 1st edition (1842) O.S. Map.

2. Later section comprises a section of quay wall and short pier extending out into the bay. The walls are constructed of cutlimestone blocks built to courses with some displaying rock-facing especially to kerbstones. Tapered cylindrical limestone mooring posts to later section. Later pier and extended quay is shown on 1915 O.S. Map.

Categories of special interest: Architectural, Technical



RPS No.: 335 NIAH No.: 20400105 Structure: Lighthouse Date: 1935-1937 In use as: Lighthouse Additional Use: N/A Historical Use: Lighthouse Rating: Regional

Name: Blackhead Lighthouse
Area: Ballyvaughan

Townland: Murroughtoohy North

Map reference: I1

Summary description: Freestanding single-bay two-storey lighthouse, built c.1936, on a square plan with metal-framed glazed lantern (NIAH, 2000). In 1980 the lights were converted to propane gas and in 2002 the gas light was changed to a solar powered light. Parapet railing to flat roof around lantern with solar panels. Concrete smooth rendered walls with rendered plinth and square-headed openings. Cast-iron rainwater goods. Lighthouse accessed from coast road by concrete steps. "The concrete tower was built by Mr. Robert MacDonald of Galway. Chance Brothers of Birmingham supplied the fourth-order optic. Steven and Sruthers of Glasgow provided the lantern. Glass for the lantern was by Seddon and Sons of St. Helens, Lancashire. W. Moyes of Glasgow supplied the twin 25.4 kilogram generators for the carbide to water acetylene generating plant. They also supplied the flashers. The tower measures 4sq metres by 5.1 metres high

Categories of special interest: Architectural, Technical



RPS No.: 667
NIAH No.: N/A
Structure: Church
Date: 1850-1870
In use as: Church
Additional Use: N/A
Historical Use: Church
Rating: Local

Name: St. Patrick's Church
Area: Ballyvaughan
Townland: Fanore More

NGR: 114717; 208925
Map: Volume 2
Map reference: I1

Summary description: Detached double-height five-bay stone rendered gabled Catholic Church, c.1860, with a single-bay single-storey entral porch to right, bellcote over left gable and single-bay single-storey sacristy to left which were added in 1947. Interior of church renovated in 1978 and structure reroofed in 1994.

Categories of special interest: Materials, Design, Setting



RPS No.: 555
NIAH No.: N/A
Structure: Stone
"Éire" signs
Date: 1940-1942
In use as: Not in use
Additional Use: N/A
Historical Use:
Navigational Signs
Rating: Local

Name: Stone "Éire" Signs
Area: Ballyvaughan
NGR: 115109; 211604
Map: Volume 2
Townland: Murroughtoohy North
Map reference: I1

Summary description: A pair of up to one metre high, drystone walls c.1940 in the plan of higher case letters spelling EIRE, on the karst limestone bedrock of Black Head. Built to identify the coast as the neutral Republic of Ireland, during World War II, for the benefit of aircraft crew.

Categories of special interest: Design, Cultural, Historical



Bodyke Area

RPS No.: 103 Name: Church of Our Lady of the NGR: 159703; 181492 NIAH No.: 20402813 Assumption Map: Volume 2 Structure: Church Area: Bodyke Map reference: I8 **Date:** 1842-1846

Townland: Coolready In use as: Church Summary description: Detached three-bay double-height

Additional Use: N/A Catholic Church, dated 1844, in a T-shaped plan comprising Rating: Regional

Historical Use: Church single-bay gable-fronted projecting nave with cut-stone apex and three-bay side elevations having single-bay transepts; renovated, 1989. This church replaced an earlier T-shape chapel, c.1790.

Categories of special interest: Architectural, Interior,

Detail/Design, Streetscape/Setting

RPS No.: 068 NIAH No.: 20402814 Structure: House **Date:** 1840-1850 In use as: Residence Additional Use: N/A Historical Use: Residence

Rating: Regional

NGR: 159537 ; 181216 Name: Fort Edward Map: Volume 2 **Area:** Bodyke Townland: Coolready Map reference: I8

Summary description: Detached three-bay two-storey singlepile house, c.1845, with rubble stone-built façade having singlebay cut-stone central breakfront with elliptical-headed door opening having fanlight; extended to rear c.1960, comprising single-bay single-storey lean-to return with dormer attic; refenestrated c.1995.

Categories of special interest: Architectural, Interior, Materials



Boston Area

RPS No.: 072 NIAH No.: N/A Structure: House **Date:** 1790-1810 In use as: Residence Additional Use: N/A Historical Use: Residence

Rating: Regional

Name: Cottage **NGR:** 135742 ; 198904 Area: Boston Map: Volume 2 Map reference: I2 **Townland:** Carrownagoul

Summary description: Detached five-bay single-storey directentry thatched cottage, built c.1800 with central chimney Categories of special interest: Architectural, Detail/Design

Vernacular



RPS No.: 098 **NIAH No.:** 20401101 Structure: Church **Date:** 1840-1860 In use as: Church Additional Use: N/A

Rating: Regional

Name: All Saints Church **NGR:** 137484 ; 198167 Area: Boston Map: Volume 2 Townland: Kylecreen Map reference: I2

Summary description: Detached single-bay double-height gable-fronted single-cell Catholic Church, c.1850, with cutstone façade having lancet-arch openings, three-bay side Historical Use: Church elevations and chancel to rear; extensively renovated c.1995, with single-bay single-storey lean-to projecting bay added to rear. Freestanding concrete belfry c.1860, comprising square piers with domed roof having concrete statue over.

Categories of special interest: Architectural, Interior, Materials,

Design/Detail



RPS No.: 307 NIAH No.: 20400701 Structure: House **Date:** 1800-1850 In use as: Residence Additional Use: N/A Historical Use: Residence Rating: Regional

Name: Kelly's **NGR:** 136380 ; 202570 Area: Boston Map: Volume 2 Townland: Tulla Cross Map reference: I2

Summary description: Detached four-bay single-storey thatched cottage with dormer attic, c.1825; re-fenestrated, c.1940; rehatched, c.1990. Detached two-bay single-storey rubble stonebuilt outbuilding with segmental-headed opening. Detached two-bay single-storey lean-to outbuilding. Cut-stone piers with wrought-iron gates.

Categories of special interest: Vernacular, Setting, Materials



Bridgetown Area

RPS No.: 190 NIAH No.: 20404518 Structure: Bridge **Date:** 1750-1770 In use as: Bridge Additional Use: N/A Historical Use: Bridge Rating: Regional

Name: Bridgetown Bridge NGR: 164608 ; 168063 Area: Bridgetown Map: Volume 2 Townland: Bridgetown Map reference: I8

Summary description: Two arch stone road bridge in good repair constructed of rubble limestone with coursed lime mortar joints. No capping exists on parapets however; parapets are raised to the centre over arches. Voussoirs are in good repair and are constructed of cut limestone in segmented arches. Cutwaters are in good condition and interesting in that they are constructed of huge cut limestone blocks with capping. Limestone cut steps located down to river.

Categories of special interest: Design/Detail, Materials,

Technical



RPS No.: 172 NIAH No.: 20405405 Structure: Church **Date:** 1975-1985 In use as: Church Additional Use: N/A

Name: St. Thomas's Church NGR: 164537 ; 167950 Area: Bridgetown Map: Volume 2 Townland: Ardnataggle Map reference: I8

Summary description: Detached four-bay single-storey Catholic Church, c.1980, possibly incorporating fabric of earlier church with pair of single-bay projecting porches to front.

Historical Use: Church Categories of special interest: Group, Detail/Design

Rating: Regional



RPS No.: 073 NIAH No.: N/A Structure: House Date: 18th-19th century Name: The Forge **NGR:** 164656 ; 167745 Area: Bridgetown Map: Volume 2 Townland: Ardnataggle Map reference: I8

In use as: Not inhabited

Summary description: Single-storey four-bay 18th-19th former Blacksmiths Cottage, contains two central chimneys and well-cut quoins.

Additional Use: N/A Historical Use:

Categories of special interest: Design/Detail, Vernacular,

Residence Rating: Local Materials



RPS No.: 427 NIAH No.: N/A Structure: House **Date:** 1910-1915 In use as: Not inhabited

Name: Glenomra House NGR: 161902 : 170212 Area: Bridgetown Map: Volume 2 **Townland:** Ballyquin More Map reference: I8

Additional Use: N/A Historical Use: Residence

Rating: Regional

Summary description: Detached derelict single-storey dormer five-bay architect designed, Edwardian house, c.1912. Two central chimneys, advanced wings to central section flanking open "porch". Gabled extension to left at rear. Ornate carved panelled entrance hall and fireplace.

Categories of special interest: Architectural, Detail/Design

Broadford Area

RPS No.: 188
NIAH No.: 20404407
Structure: Bridge
Date: 1740-1760
In use as: Bridge
Additional Use: N/A
Historical Use: N/A
Rating: Regional

Name: Kilbane Bridge
Area: Broadford
Townland: Kilbane

NGR: 162029; 172600
Map: Volume 2
Map reference: I8

Summary description: Single arch stone road bridge over river in good repair. Constructed of rubble limestone with coursed lime mortar joints. Large cut dressed limestone capping exists on parapet walls. Parapet walls are three courses high with capping on top. Cut-stone voussoirs in good repair with cut ring stones over segmented arches. Soffits are in good repair with no evidence of render.

Categories of special interest: Architectural, Material, Historical, Technical

NGR: 161794 : 172396

Map: Volume 2



RPS No.: 099
NIAH No.: 20404401
Structure: Church
Date: 1840-1860
In use as: Church
Additional Use:
Graveyard
Historical Use: Church

Rating: Regional

Townland: Kilbane Map reference: I8

Summary description: Detached three-bay double-height Gothic-style Catholic Church, c.1850, on a T-shaped plan

Name: St Mary's Church

Area: Broadford

Gothic-style Catholic Church, c.1850, on a T-shaped plan comprising single-bay gable-fronted projecting nave with bellcote over gable, corner pinnacles and three-bay side elevations having single-bay transepts; re-fenestrated c.1990. Graveyard to site with various cut-stone grave markers. Cut-stone piers with cast-iron gates and railings. Re-roofed 2009.

Categories of special interest: Architectural, Interior, Detail/Design



RPS No.: 086 NIAH No.: 20404406 Structure: House Date: 1870-1872 In use as: Residence Additional Use: N/A Historical Use: Residence Rating: Regional Name: Hurdleston House
Area: Broadford
Townland: Broadford

NGR: 157203; 172427
Map: Volume 2
Map reference: I8

Summary description: Detached four-bay two-storey over partraised basement house, dated 1871, on a T-shaped plan with single-bay two-storey gabled projecting bay to left having single-bay full-height canted bay window, single-bay single-storey flat-roofed limestone ashlar Gothic-style projecting porch, single-bay full-height canted bay window to right side elevations and single-bay two-storey return to rear. Refenestrated c.1990.

Categories of special interest: Architectural, Interior, Materials



RPS No.: 347
NIAH No.: N/A
Structure: House
Date: 1840-1860
In use as: Residence
Additional Use: N/A
Historical Use:
Residence
Rating: Local

Name: Annalay Gate Lodge
Area: Broadford
Townland: Coolagh

NGR: 157023; 175117

Map: Volume 2

Map reference: I8

Summary description: Detached three-bay single-storey ashlar former gate lodge, with advanced central porch ornate barge boards, semi-circular fanlight and oriel window to gable.

Categories of special interest: Architectural, Detail/Design,

Materials



RPS No.: 428
NIAH No.: N/A
Structure: House
Date: 1800-1840
In use as: Residence
Additional Use: N/A
Historical Use:
Residence
Rating: Local

Name: Glebe House
Area: Broadford
Townland: Drimeenagun

NGR: 156256; 174993
Map: Volume 2
Map reference: I8

Summary description: Three-bay two-storey house, built c.1830 with quarry slate roof and original timber sash windows to front elevation.

elevation.

Categories of special interest: Architectural, Detail/Design



RPS No.: 429 NIAH No.: N/A Structure: House Date: 1840-1880 In use as: Residence Additional Use: N/A

Historical Use: Barracks Rating: Local Name: The Old Barracks
Area: Broadford
Townland: O'Shea's Acres

NGR: 157304; 173066
Map: Volume 2
Map reference: 18

Summary description: Detached three-bay two-storey former constabulary barracks with rear return and advanced gabled front porch. Rendered walls and timber sash windows

Categories of special interest: Architectural, Detail/Design,

Historical



Bunratty Area

RPS No.: 191 NIAH No.: 20406203 Structure: Bridge **Date:** 1804 In use as: Bridge Additional Use: N/A Historical Use: Bridge Rating: Regional

Name: Bunratty Bridge NGR: 145186 ; 160829 Area: Bunratty Map: Volume 2 **Townland:** Bunratty West Map reference: I11

Summary description: Single arch humpback road bridge constructed of rubble limestone with coursed lime mortar joints. Parapet walls are constructed of rubble limestone with cut limestone slab capping. Bridge itself is constructed of dressed limestone. Voussoirs are in good repair and are constructed of cut limestone arranged in segmented arches. Replaced earlier

Categories of special interest: Architectural, Technical, Setting,

Materials



RPS No.: 260 NIAH No.: 20406204 Structure:

Towerhouse **Date:** 1400-1450 In use as: Visitor Centre

Additional Use: N/A Historical Use: Medieval Residence Rating: National

RPS No.: 077

Name: Bunratty Castle NGR: 145150 ; 160880 Area: Bunratty Map: Volume 2 Map reference: Ill Townland: Bunratty West

Summary description: Detached three-bay seven-storey rubble stone-built McNamara medieval towerhouse, c.1425, on a square plan with single-bay six-storey corner towers having proach connecting arch to side elevation, turrets and battlemented oof parapet; renovated and reconstructed, c.1955, accommodate use as museum and restaurant. Replaced 13th century Norman Castle. Largest Gaelic towerhouse in Ireland. National Recorded Monument CL062-001004.

Categories of special interest: Architectural,

Detail/Design, Archaeological Feature, Materials Name: Bunratty Castle Hotel NGR: 144949 ; 160833 Area: Bunratty Map: Volume 2

NIAH No.: 20406202 Structure: House **Date:** 1800-1820 In use as: Hotel Additional Use: N/A Historical Use: Residence

Rating: Regional

Townland: Bunratty West Map reference: I11 Summary description: Detached five-bay two-storey house, 2.1810, with single-bay central breakfront having round-headed door opening with limestone ashlar Tuscan doorcase and fanlight; renovated and extended 1985 and in use as a 144 bedroom hotel.

Categories of special interest: Architectural, Design/Detail, Materials

RPS No.: 078 NIAH No.: 20406201 Structure: House

Date: 1750-1780 In use as: Museum Additional Use: N/A Historical Use:

Residence Rating: Regional Name: Bunratty House NGR: 145043 ; 161451 Area: Bunratty Map: Volume 2 Townland: Bunratty West Map reference: I11

Summary description: Detached three-bay two-storey over basement house, c.1760, with round-headed door opening to centre having limestone pilaster doorcase, fanlight and tripartite window opening to rear elevation; extended to left, c.1985, comprising two-bay single-storey advanced wing; attached twelve-bay single-storey rubble stone-built outbuildings to left on a quadrangular plan about a courtyard with elliptical-headed carriageways and bellcote.

Categories of special interest: Architectural, Interior,







Carran Area

NGR: 124002 ; 199053

NIAH No.: 20401001
Structure: Church
Date: 1859-1863
In use as: Church
Additional Use: N/A
Historical Use: Church
Rating: Regional

RPS No.: 148

Name: St. Columba's Church
Area: Carran
Map: Volume 2
Map reference: I2

Summary description: Detached single-bay double-height gable-fronted single-cell Catholic Church, dated 1861, with bellcote over rear gable and four-bay side elevations having two-bay single-storey projecting porch to right and two-bay single-storey sacristy to rear.

Categories of special interest: Architectural, Interior, Materials,

Setting

Name: Stone Slate Cottage



RPS No.: 430 NIAH No.: N/A Structure: House Date: 1800-1840 In use as: Not inhabited Additional Use: N/A

Historical Use:

Residence Rating: Local Area: Carran
Townland: Ballydoora
Map: Volume 2
Map reference: I2
Summary description: Detached four-bay s
farmhouse with stone roof built c 1820 with outbuil

Summary description: Detached four-bay single-storey farmhouse with stone roof, built c.1820, with outbuildings to the rear. Stone moher slates, former sash windows under square

heads.

Categories of special interest: Architectural, Detail/Design



RPS No.: 431 NIAH No.: N/A Structure: House Date: 1800-1840 In use as: Visitor Centre

Additional Use: N/A

Historical Use:

Residence Rating: Regional Name: Cusack's Cottage
Area: Carran
Townland: Poulaphuca

NGR: 127264; 197042
Map: Volume 2
Map reference: I4

Summary description: Detached four-bay single-storey thatched cottage with central chimney. Associated with Michael Cusack, founder of the GAA. Renovated, 2008 by GAA.

Categories of special interest: Personality Association,

Vernacular



RPS No.: 452
NIAH No.: N/A
Structure: House
Date: 1900-1920
In use as: Residence
Additional Use: N/A
Historical Use:
Parochial House
Rating: Regional

Name: The Parochial House
Area: Carran
Townland: Crughwill

NGR: 127790; 199143
Map: Volume 2
Map reference: I2

Summary description: Detached three-bay two-storey former parochial house, built in the early 20th century, with single-bay advanced gable-fronted porch, hipped slate roof, rendered walls and original timber sash windows.

Categories of special interest: Architectural, Detail/Design



Carrigaholt Area

RPS No.: 344 NIAH No.: 20407203 Structure: Coastal Artillery Battery **Date:** 1813-1815 In use as: Not in use Additional Use: N/A Historical Use: Defence Tower Rating: Regional

NGR: 85023 ; 149369 Name: Kilcredaun Battery Area: Carrigaholt Map: Volume 2 Fownland: Kilcredaun Map reference: 19

Summary description: Free standing seven-bay single-storey over basement coursed limestone built Napoleonic defence tower, dated 1814 on a rectangular plan with base batter and roof parapet; now disused and partly derelict (NIAH, 2000). Assigned regional rating by NIAH. Remains of cut-stone ashlar limestone gate piers to entrance and flagstaff to site. Recorded Monument CL072-027.

Categories of special interest: Architectural, Historical,

Technical



RPS No.: 194 NIAH No.: 20406504 Structure: Bridge **Date:** 1740-1780 In use as: Bridge Additional Use: N/A Historical Use: Bridge Rating: Regional

Name: Carrigaholt Bridge NGR: 84234 ; 151755 Area: Carrigaholt Map: Volume 2 Map reference: I9 Townland: Moyarta West

Summary description: Single arch coursed stone road bridge over river, c.1760, with ashlar voussoirs and coursed stone piers

having pyramidal capping.

Categories of special interest: Architectural, Technical,

Materials, Streetscape/Setting

NIAH No.: N/A Structure: Towerhouse and bawn **Date:** 15th-16th century In use as: Not in use Additional Use: N/A Historical Use: Medieval Residence Rating: Regional

RPS No.: 263

NGR: 84899 ; 151165 Name: Carrigaholt Castle Area: Carrigaholt Map: Volume 2 Townland: Carrigaholt Map reference: I9

Summary description: Detached three-bay four-storey McMahon towerhouse and bawn. Vaulted ceilings and 17^t century fireplace in top room, wine cellars to ground floor. Recorded Monument CL065-100001.

Categories of special interest: Architectural, Detail/Design.

Materials, Setting



RPS No.: 113 NIAH No.: 20406502 Structure: Church **Date:** 1850-1870 In use as: Church Additional Use: N/A

Rating: Regional

In use as: Pier

Additional Use: N/A

Historical Use: Pier

Rating: Regional

Name: Church of the Blessed NGR: 84200 : 151489 Map: Volume 2 Virgin Mary Area: Carrigaholt Map reference: I9 Townland: Rinemackderrig

description: Detached five-bay Summary Catholic Church, c.1860, on a cruciform plan comprising Historical Use: Church single-bay gable-fronted projecting nave with bellcote over gable, four-bay side elevations having two-bay transepts and single-bay single-storey sacristy to rear; extensively renovated, 2.1985, with flat-roofed concrete canopy inserted over entrance.

Categories of special interest: Architectural, Interior, Personality

Association Name: Carrigaholt Pier RPS No.: 509 NGR: 84350 ; 151662 NIAH No.: N/A Area: Carrigaholt Map: Volume 2 Structure: Pier **Townland:** Moyarta West Map reference: I9 **Date:** 1760-1800

Summary description: Multi-period stone built pier, built c.1780, subject to different phases of repair and extension during the 19th century. Sandstone walls of coursed cut sandstone blocks with at east one section of uncoursed rubble visible. Walls display a base batter. Sandstone kerbstones with rough sandstone mooring posts to walkway and tapered sandstone mooring posts to southern end. Rubble stone parapet wall with upright coping to southern end of pier. Marked Quay on first edition (1842) Ordnance Survey man

Categories of special interest: Architectural, Detail/Design





RPS No.: 510 NIAH No.: N/A Structure: Lookout

Post

Date: 1939-1945 In use as: Not in use Additional Use: N/A Historical Use: Lookout Post Rating: Regional

Name: Emergency Period Lookout Post Area: Carrigaholt

NGR: 84152 ; 149215 Map: Volume 2 Map reference: 19

Townland: Kilcredaun Summary description: Detached single-storey six-bay former emergency period lookout post built c.1942 with canted bay flat concrete roof, walls constructed of rendered concrete breezeblocks. Single opening to west elevation, door no longer intact. Remains of concrete render still largely intact. Small hearth to interior. Set on height of outcropping bedrock facing south towards Kilcredaun lighthouse with good views of the Shannon Estuary and Kerry. Windows now gone. This former lookout post is a reminder of the impact the emergency period had on the west coast of Ireland. This example is of particular significance as it is still largely intact.

Categories of special interest: Architectural, Detail/Design,

Technical



RPS No.: 515 NIAH No.: N/A Structure: Pier **Date:** 1880-1889 In use as: Pier Additional Use: N/A Historical Use: Pier Rating: Regional

Name: Castle Pier NGR: 84938 : 151246 Area: Carrigaholt Map: Volume 2 **Townland:** Rinemackaderrig Map reference: 19

Summary description: L-shaped stone built pier and quay wall, built c.1885, with later concrete repairs, which mask original stone work. Concrete rendered walls displaying base batter to quay section. Concrete parapet wall to pier with granite steps. Concrete walkway to pier with tapered granite mooring posts and inset granite steps leading to waters edge. Granite kerbing stones to pier and quay wall. Cobbled walkway to quay section still intact. Carrigaholt Castle (CL065-100-01) is located immediately adjacent to the pier. Pier is named New Quay on the 1913-1918 Ordnance Survey map. This pier and section of quay wall may have replaced an earlier pier called Lord Clare's pier mentioned by Lewis dating to 1608 but since fallen into decay (Lewis, 1837).

Categories of special interest: Architectural, Archaeological,

Historical, Technical



RPS No.: 336 NIAH No.: 20407202 **Structure:** Lighthouse Date: 1823-1825 In use as: Decommissioned Additional Use: N/A Historical Use: Lighthouse Rating: Regional

NGR: 84137 ; 148958 Name: Kilcredaun Lighthouse Area: Carrigaholt Map: Volume 2 Townland: Kilcreaduan Map reference: 19

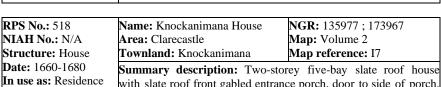
Summary description: "Freestanding single-bay two-storey lighthouse, dated 1824, possibly originally three-storey on a circular plan retaining original fenestration with base batter, consoled cantilevered platform having cast-iron railings, glazed lantern over with conical roof and two-bay single-storey wing to right with single-bay single-storey screen wall having elliptical-headed carriageway to rear; renovated internally, 1931; renovated, 1941, with top floor removed; converted to electric light, 1979. Detached eight-bay single-storey rubble stone-built lean-to outbuilding. Cut-stone piers" (NIAH, 2000). Categories of special interest: Architectural, Historical,

Technical



Clarecastle Area

RPS No.: 062 Name: Tiermaclane House NGR: 131056 : 170304 NIAH No:20404102 Area: Clarecastle Map: Volume 2 Structure: House **Townland:** Tiermaclane Map reference: I7 Date: 1780-1820 Summary description: Detached four-bay two-storey coursed In use as: Not stone-built house, c.1800, with Serlian door opening to centre inhabited and cut-stone surrounds to openings; now ruinous; attached Additional Use: N/A single-bay single-storey rubble stone-built outbuilding to left. Historical Use: Categories of special interest: Architectural, Materials Residence Rating: Regional RPS No.: 108 Name: Church of St. John the **NGR:** 130549 : 170702 **NIAH No.:** 20404101 Baptist Map: Volume 2 Structure: Church Area: Clarecastle Map reference: I7 **Date:** 1857 Townland: Ballyvullagan Summary description: Detached three-bay T-shaped plan In use as: Church Additional Use: N/A Church built 1857, renovated and extended to rear 1991, cut stone Historical Use: Churchpiers, cast-iron gates. Rating: Regional Categories of special interest: Design/Detail, Architectural, Interior, Materials RPS No.: 677 Name: Skehanagh Railway Bridge NGR: 135620; 174601 NIAH No.: N/A Area: Clarecastle Map: Volume 2 Structure: Bridge Townland: Skehanagh Map reference: I7 **Date:** 1854 Summary description: Single arch road over rail bridge. In use as: Railway Rusticated ashlar limestone voussoirs. spandrels. bridge course and parapets. Half-barrel rusticated parapet capping. Additional Use: N/A Categories of special interest: Technical, Design, Materials Historical Use: Bridge Rating: Local Reg No.: OBE 71 RPS No.: 678 NGR: 136381 ; 174177 Name: Knockanimana Railway NIAH No.: N/A Map: Volume 2 Bridge Structure: Bridge Area: Clarecastle Map reference: I7 **Date:** 1857 Townland: Knockanimana In use as: Railway Summary description: Curved high single arch, road over bridge rail bridge. Limestone rubble with rusticated drafted voussoirs Additional Use: N/A with limestone string course over. Brick soffit. Rubble Historical Use: Bridge limestone parapets under half-barrel capping. Corbels under Rating: Local soffit to carry form for arch. Reg No.: OBE 68 Categories of special interest: Technical, Design, Materials RPS No.: 679 NGR: 137811 ; 173366 Name: Manus Railway Bridge NIAH No.: N/A Map: Volume 2 Area: Clarecastle Structure: Bridge Townland: Manusmore Map reference: I7 **Date:** 1857 Summary description: Single arch road over rail rusticated In use as: Railway rubble limestone bridge with advanced, rusticated and drafted limestone voussoirs. String course under arch-soffit and under Additional Use: N/A rubble limestone parapet with cow-and-calf capping. Historical Use: Bridge Categories of special interest: Technical, Design, Materials Rating: Local



Reg. No.: OBE 64

Additional Use: N/A

Historical Use:

Rating: Regional

Residence

Summary description: Two-storey five-bay slate roof house with slate roof front gabled entrance porch, door to side of porch. Small lean-to slate roof extension to rear, side door; access to rear of house. Flat roof single storey extension to end gable. Reroofed 2010. Recorded Monument CL042-001

Categories of special interest: Architectural, Detail/Design



RPS No.: 245 NIAH No.: N/A Structure: Convent Date: 13th Century In use as: N/A **Additional Use:**

Graveyard

Convent Rating: Regional

Historical Use:

Name: Killone Augustinian Convent Area: Clarecastle

NGR: 132315 ; 173241 Map: Volume 2 Map reference: I7

NGR: 137880 ; 171921

Map: Volume 2

Townland: Killone Summary description: Detached ruins of 13th century Augustinian convent built by Donal Mór O'Brien, nave chancel, domestic building, subterranean vault and graveyard

enclosed by high stone wall. Nearby St. John's Well and pilgrim altars. Recorded Monument CL041-62001.

Categories of special interest: Architectural, Historical, Unique,

Design, Setting, Archaeological Feature.



RPS No.: 239 NIAH No.: N/A Structure: Abbey **Date:** 12th Century In use as: N/A Additional Use: Graveyard

Name: Clare Abbey NGR: 134731 ; 175740 Area: Clarecastle Map: Volume 2 Townland: Clarecastle Map reference: I7

Summary description: Detached ruins of 12th century Augustinian abbey built 1190 by Donal Mór O'Brien, Nave chancel, tower, domestic buildings and graveyard enclosed by high stonewall. Recorded Monument CL043-120001.

Categories of special interest: Architectural, Historical, Detail,

Design, Setting, Archaeological Feature.



RPS No.: 211 **NIAH No.:** 20404204 Structure: Bridge **Date:** 1730-1750 In use as: Bridge Additional Use: N/A

Historical Use: Bridge

Rating: Regional

Date: 1250-1780

part inhabited

RPS No.: 107

Historical Use: Abbey

Rating: Regional

Name: Latoon Bridge Area: Clarecastle Townland: Latoon

Map reference: I7 Summary description: Three arch rubble stone humpback road bridge over river, c.1740, with cut-stone voussoirs, keystones and triangular cutwaters.

Categories of special interest: Architectural, Technical, Setting.

Material



RPS No.: 267 NIAH No.: N/A Barracks

Area: Clarecastle Structure: Castle and Townland: Clarecastle

Name: Clare Castle and Barracks NGR:135228 ; 174288 Map: Volume 2 Map reference: I7 Summary description: Detached castle and barracks complex,

dating from 13th to 18th century, on an island in the River In use as: Part derelict, Fergus. Remains of gate tower, bawn walls, and crenellated postern gate enclosing a barracks square and associated buildings from late 18th century, some restored and inhabited. Recorded Monument CL041-089.

Categories of special interest: Architectural, Group, Design,

Setting, Archaeological Feature, Historical



Additional Use: N/A Historical Use: Barracks Rating: Regional

NIAH No.: 20404105

Structure: Church

In use as: Church

Rating: Regional

Additional Use: N/A

Name: Church of Saints Peter & **NGR:** 134742 ; 174173 Map: Volume 2 Paul Map reference: I7 Area: Clarecastle

Date: 1830-1840 **Townland:** Clarecastle

Summary description: Detached three-bay double-height Catholic Church, built 1839, on a T-shaped plan comprising Historical Use: Church single-bay gable-fronted projecting nave with belicote over gable

& four-bay side elevations having single-bay transepts; extensively renovated and extended to front, 1986, comprising single-bay double-height gable-fronted glazed atrium having single-bay double-height gable-fronted advanced end bays with single-bay single-storey gabled projecting glazed porches added to transepts.

Categories of special interest: Architectural, Interior, Design



RPS No.: 043 NIAH No.: 20404104 Structure: House **Date:** 1760-1800 In use as: Residence Additional Use: N/A Historical Use: Residence Rating: Regional

Name: Buncraggy House **NGR:** 132833 ; 171277 Area: Clarecastle Map: Volume 2 Townland: Buncraggy Map reference: I7

Summary description: Detached three-bay two-storey house, c.1780, with single-bay single-storey projecting porch, single-bay full-height canted bay windows and four-bay two-storey lower eturn to rear. Detached five-bay two-storey outbuilding with segmental-headed door opening having cut-stone surround with keystone. Detached three-bay single-storey gate lodge with tripartite window openings; now derelict. Cut-stone piers with cast-iron gates and railings.

Categories of special interest: Architectural, Design



RPS No.: 046 NIAH No.: 20404201 Structure: House Date: 1725-1775 In use as: Residence Additional Use: N/A Historical Use: Residence Rating: National

Name: Carnelly House **NGR:** 136344 ; 173408 Area: Clarecastle Map: Volume 2 **Townland:** Carrownanelly Map reference: I7

Summary description: Detached five-bay three-storey over pasement red brick house, c.1750, with Serlian door opening approached by flight of steps, limestone architraves to openings having keystones & three-bay side elevations; extended to right, c.1840, comprising three-bay two-storey recessed wing. Detached three-bay single-storey double-pile red brick gate lodge with single-bay gabled projecting entral bay to centre having ellipticalheaded door opening and bracketed eaves. Cut-stone piers with curved walls. Designed by Francis Bindon. Re-roofed 2014

Categories of special interest: Architectural, Interior, Personality

Association



RPS No.: 048 NIAH No.: 20404202 Structure: House **Date:** 1800-1820 In use as: Residence Additional Use: N/A Historical Use: Residence Rating: Regional

Name: Glenard House NGR: 137060 : 173325 Area: Clarecastle Map: Volume 2 Townland: Manusmore Map reference: I7

Summary description: Detached three-bay two-storey house, c.1810, possibly originally a rectory on an L-shaped plan and single-bay two-storey return to rear; renovated c.1920, with single-bay single-storey porch added to centre; extended to left c.1955. Gate lodge renovated c.1985 and cut-stone piers with curved walls.

Categories of special interest: Architectural, Interior, Design



RPS No.: 052 NIAH No.: 20404203 Structure: House **Date:** 1790-1830 In use as: Residence Additional Use: N/A Historical Use: Residence Rating: Regional

NGR: 137185 ; 173135 Name: Manus House Area: Clarecastle Map: Volume 2 Townland: Manusmore Map reference: I7

Summary description: Detached three-bay two-storey house, c.1810, with red brick façade, single-bay single-storey gabled projecting glazed porch to centre and three-bay two-storey rubble stone-built return to rear; refenestrated, c.1995. Detached multibay, single-storey rubble stone-built stable complex on an Lshaped plan with segmental-headed carriageways and bellcote over right gable end.

Categories of special interest: Architectural, Interior, Materials



RPS No.: 053 NIAH No.: 20404220 Structure: House **Date:** 1830-1850 In use as: Not inhabited Additional Use: N/A Historical Use: Residence Rating: Regional

Name: Manus South House **NGR:** 137695 ; 172098 Area: Clarecastle Map: Volume 2 Townland: Manusmore South Map reference: I7

Summary description: Detached three-bay two-storey house, c.1840, with single-bay single-storey gabled projecting glazed porch to centre and single-bay single-storey recessed end bay to right; reroofed and re-fenestrated, c.1995, with render façade enrichments added including pediments over ground floor window openings. Detached four-bay two-story outbuilding with cut-stone bellcote. Cut-stone piers with cast-iron gates.

Categories of special interest: Architectural, Group, Personality Association, Setting



RPS No.: 057
NIAH No.: 20404106
Structure: House
Date: 1760-1770
In use as: Residence
Additional Use: N/A
Historical Use:
Residence
Rating: National

Name: Newhall House
Area: Clarecastle
Townland: Newhall

NGR: 131869; 173573
Map: Volume 2
Map reference: I7

Summary description: Detached seven-bay two-storey red brick house, c.1765, with three-bay full-height balustraded canted bowed entral projection to centre having cut-stone shouldered architrave to pedimented door opening, single-bay full-height bow windows to side elevations and eight-bay two and three-storey lower wing to rear on an L-shaped plan possibly incorporating fabric of earlier building, c.1650. Pair of detached single-bay single-storey gate lodges with round-headed niches, lancet-arch openings and diagonal corner piers; now derelict. Cut-stone piers with cast-iron gates and railings.

Categories of special interest: Architectural, Interior Design/Detail, Materials



RPS No.: 513
NIAH No.: N/A
Structure: House
Date: 19th century
In use as: Residence
Additional Use: N/A
Historical Use:
Residence
Rating: Regional

Name: McCabe's House
Area: Clarecastle
Townland: Skehanagh

NGR: 135926; 174764
Map: Volume 2
Map reference: I7

Summary description: Detached single-storey four-bay gabled 19th century farmhouse with dormer attic, high chimneys. **Categories of special interest:** Design, Vernacular, Materials



RPS No.: 061 NIAH No.: 20404108 Structure: Barracks Date: 1740-1760 In use as: Residence Additional Use: N/A Historical Use: Barracks

Rating: Regional

Name: Thomond Villas
Area: Clarecastle
Townland: Clarecastle

NGR: 135261; 174282
Map: Volume 2
Map reference: I7

Summary description: Group of detached army barracks buildings, c.1751, comprising: six-bay three-storey block on an L-shaped plan with three-bay gable projection to right; renovated, c.1975: four-bay three-storey rubble stone-built block with ashlar quoins, red brick relieving arches and three-bay side elevations; renovated, c.1975 and 2004, with single-bay single-storey gabled advanced porch added to right side elevation: five-bay three-storey rubble stone-built officers' building retaining original fenestration with ashlar quoins.

Categories of special interest: Architectural, Streetscape, Setting,



RPS No.: 042
NIAH No.: 20404103
Structure: House
Date: 1660-1670
In use as: Residence
Additional Use: N/A
Historical Use:
Residence
Rating: National

Name: Barntick House
Area: Clarecastle
Townland: Barntick
Map: Volume 2
Map reference: I7
Summary description: Detached three how three storay how

Summary description: Detached three-bay, three-storey house, dated 1661, with cut-stone shouldered architrave to door opening having entablature and string course over and three-bay side elevations; renovated, c.1740; attached single-bay single-storey outbuilding to right. Recorded Monument CL041-068 Categories of special interest: Architectural, Interior, Unique



NIAH No.: N/A Structure: Railway Station Date: 1855-1865 In use as: Residence Additional Use: N/A Historical Use: Railway Station Rating: Local

RPS No.: 697

Name: Clarecastle Railway
Station
Area: Clarecastle
Townland: Skehanagh

NGR: 135676; 174559
Map: Volume 2
Map reference: I7

Summary description: Detached four-bay single-storey former railway station, c.1860, with flanking projecting gables. Monopitched side extensions with low pitched slate roofs. Stone, brick and rendered walls. Some original casement windows, high chimneys and blue Bangor slate roof. Ornate barge and eaves boards facing railway platform. Original stone boundary walls still intact. Small modern single-storey extension facing away from the railway line with low-pitched corrugated iron roof.

Categories of special interest: Architectural, Historical, Technical



Cloonlara Area

RPS No.: 102 NGR: 158720 ; 165993 Name: Church of the Mother of NIAH No.: 20405305 Map: Volume 2 Structure: Church Area: Cloonlara Map reference: I12 **Date:** 1841-1845 Townland: Cloghera

In use as: Church Summary description: Detached five-bay double-height Additional Use: N/A Catholic Church, dated 1843, on a cruciform plan with single-Historical Use: Church bay gable-fronted transepts to front and to rear, bellcote over Rating: Regional right gable end and single-bay sacristy to left side elevation, enovated, 1988.

Categories of special interest: Architectural, Interior,

Detail/Design

NGR: 163686; 163909 RPS No.: 270 Name: Coollisteige Castle NIAH No.: N/A Area: Cloonlara Map: Volume 2 Structure: Townland: Coollisteige Map reference: I12 Towerhouse Summary description: Detached three-bay four-storey Date: 15th-16th Century

McNamara towerhouse, in ruins, c.1450. Vaulted ceilings to ground and third floors. Repaired under Heritage Council and Clare County Council Grants 2007. Recorded Monument

Medieval Residence Categories of special interest: Architectural, Detail/Design,

Rating: Regional Materials, Setting

In use as: Not in use

Additional Use: N/A

In use as: Residence

Additional Use: N/A

Historical Use:

Rating: Regional

In use as: Church

Rating: Regional

Additional Use: N/A

Residence

Historical Use:

NGR: 162613 ; 163635 RPS No.: 079 Name: Cloonlara Glebe House **NIAH No.:** 20405303 Area: Cloonlara Map: Volume 2 Structure: House Townland: Cloonlara Map reference: I12 **Date:** 1800-1820

Summary description: Detached two-bay two-storey Glebe House, c.1810, on an L-shaped plan with three-bay two-storey return to rear having two-bay single-storey lean-to central bay:

re-fenestrated, c.1985.

Categories of special interest: Architectural, Interior, Setting

RPS No.: 119 Name: Cloonlara Church **NGR:** 162578 ; 163694 NIAH No.: 20405302 Area: Cloonlara Map: Volume 2 Structure: Church Townland: Cloonlara Map reference: I12 **Date:** 1810-1820

Summary description: Detached single-bay double-height gable-In use as: Church fronted single-cell Church of Ireland Church, c.1815, with two-Additional Use: N/A bay side elevations and diagonal stepped buttresses to rear Historical Use: Church elevation; renovated, c.1830, with single-bay two-stage cut-stone-Rating: Regional built crenellated entral tower added to front having corner pinnacles and single-bay single-storey projecting vestry added to left side elevation. Cut-stone piers with cast-iron gates and

Categories of special interest: Architectural, Detail/Design,

Streetscape/Setting, Materials

RPS No.: 143 Name: St. Senan's Church NGR: 162352 ; 163358 NIAH No.: 20405301 Area: Cloonlara Map: Volume 2 Structure: Church Townland: Cloonlara Map reference: I12 **Date:** 1868-1872

Summary description: Detached single-bay double-height gablefronted rubble stone-built single-cell Catholic Church, built 1870, with hood mouldings over lancet-arch openings, stepped Historical Use: Church buttresses, four-bay side elevations having single-bay twostage tower and broach spire to right and polygonal apse to rear

renovated internally, 1992.

Categories of special interest: Architectural, Interior,

Detail/Design, Streetscape/Setting, Materials











RPS No.: 083 NIAH No.: 20405404 Structure: House **Date:** 1760-1800 In use as: Not inhabited Additional Use: N/A Historical Use: Residence

Rating: Regional

Name: Doonass House **NGR:** 164884 ; 161840 Area: Cloonlara Map: Volume 2 Townland: Cloonlara Map reference: I12

Summary description: Detached three-bay two-storey house, c.1780, with single-bay recessed entral bay to centre having round-headed door opening, fanlight, tripartite window openings to ground floor and single-bay two-storey bowed section to left side elevation having tripartite window openings. Cut-stone piers with fluted friezes and moulded capping having cast-iror gates and railings. Fire damaged in 2009.



RPS No.: 521 NIAH No.: N/A Structure: Canal **Date:** 1770-1790 In use as: Canal Additional Use: N/A Historical Use: Canal Rating: Regional

Name: The Plassey/Errina Canal **NGR:** 163194 ; 164351 Map: Volume 2 Area: Cloonlara Townland: Coollisteige Map reference: I12

Categories of special interest: Architectural, Detail/Design

Summary description: Marked on the Clare Grand Jury Map 1787 and the 1st edition (1842) OS maps. Now forms part of the Lough Derg Walkway. Errina Canal runs from the Shannon to the northeast of Cloonlara for a distance of c.9km before re-entering the Shannon at Plassey to the northeast of Limerick City. The canal forms part of the Shannon Navigation System and was constructed c.1770 to bypass the falls at Castleconnell and Doonass (CRDS, 2006).

Categories of special interest: Architectural, Historical,

Γechnical



RPS No.: 522 NIAH No.: N/A Structure: Canal Lock Townland: Newtown **Date:** 1792

In use as: Lock Additional Use: N/A Historical Use: Canal

Lock

Rating: Regional

NGR: 162205 : 162290 Name: Newtown Lock Area: Cloonlara Map: Volume 2 Map reference: I12

Summary description: Only lock on the Errina Canal with date carved 1792. Used to raise or lower the level of the canal to accommodate boat passage. The lock is constructed of ashlar limestone blocks set in lime mortar. Gates have been removed. Single storey lock keeper's house adjacent with modern extension. Modern pedestrian bridge over canal also in situ.

Categories of special interest: Architectural, Historical,

Technical



RPS No.: 523 NIAH No.: N/A Structure: Bridge Date:1770-1780 In use as: Bridge Additional Use: N/A Historical Use: Bridge Rating: Regional

Name: Cloonlara Bridge NGR: 162839 ; 163576 Area: Cloonlara Map: Volume 2 Townland: Cloonlara Map reference: I12

Summary description: Cloonlara Bridge is located on the Errina Canal. Extensively repaired in 1975 as a replacement to the original bridge, which was constructed c.1770. Single arch limestone bridge built over canal. Constructed of ashlar limestone blocks with lime mortar in irregular courses. Soffits are constructed of ashlar limestone blocks.

Categories of special interest: Architectural, Historical, Technical



RPS No.: 524 NIAH No.: N/A Structure: Lock **Date:** 1770-1780 In use as: Lock Additional Use: N/A Historical Use: Lock Rating: Regional

Name: Cloonlara Lock **NGR:** 162999 : 163933 Area: Cloonlara Map: Volume 2 Townland: Cloonlara Map reference: I12

Summary description: Single chambered lock dating to c.1770. Categories of special interest: Architectural, Historical,

Technical



NIAH No.: N/A Structure: Bridge **Date:** 1770-1800 In use as: Bridge Additional Use: N/A Historical Use: Bridge Rating: Regional

RPS No.: 525

Name: Errina Bridge **NGR:** 164015 ; 164752 Map: Volume 2 Area: Cloonlara Townland: Coollisteige Map reference: I12

Summary description: Errina Bridge is a single arch bridge, constructed c.1770, carrying a local road over Errina Canal, which at this point was in a deep rock cut. Rubble limestone parapet walls with what appears to be small viewing apertures.

Categories of special interest: Architectural, Historical, Technical



RPS No.: 685 NIAH No.: N/A Structure: Lock **Date:** 1770-1790 In use as: Not in use Additional Use: N/A Historical Use: Lock Rating: Regional

Name: The Errina Lock/Canal **NGR:** 163545 ; 164615 Area: Cloonlara Map: Volume 2 Townland: Coollisteige Map reference: I12

Summary description: The lock at Errina was originally a triplechambered lock, constructed c.1770. The middle chamber was removed by William Chapman to form a double-chambered lock. The walls of the lock chamber are constructed of ashlar limestone. (CRDS, 2006)

Categories of special interest: Architectural, Historical,

Technical



Connolly Area

RPS No.: 206 Name: Friars Bridge NGR: 120292 ; 177958 NIAH No.: 20403206 Area: Connolly Map: Volume 2 Structure: Bridge **Townland:** Fermoyle Oughteragh Map reference: I7

Date: 1845-1847 Summary description: Single arch rubble stone road bridge over In use as: Bridge river dated 1846, with cut-stone voussoirs, piers and pyramidal Additional Use: N/A

Historical Use: Bridge Categories of special interest: Group, Setting, Materials

Rating: Regional



RPS No.: 203 NGR: 121286 ; 177364 Name: Drumanure Bridge Map: Volume 2 NIAH No.: 20403205 Area: Connolly Structure: Bridge Townland: Map reference: I7 **Date:** 1845-1847 Cloontabonniv/Drumanure

In use as: Bridge Summary description: Single arch rubble stone road bridge over Additional Use: N/A river, dated 1846, with cut-stone voussoirs, piers and pyramidal

Historical Use: Bridge

Rating: Regional Categories of special interest: Group, Setting, Materials



RPS No.: 139 Name: St. Michael's Church NGR: 120288 ; 176162 NIAH No.: 20403204 Area: Connolly Map: Volume 2 Structure: Church Townland: Connolly Map reference: I7 **Date:** 1860-1870 Summary description: Five-bay double-height In use as: Church

Church c.1860. Three-bay gable, with rose window with lancet relieving arch over. Diagonal stepped buttress and half Additional Use: N/A Historical Use: Church octagonal apse to rear.

Rating: Regional Categories of special interest: Architectural, Design/Detail,

Interior



Cooraclare Area

NGR: 103844 ; 162456

Map: Volume 2

Map reference: I10

NIAH No.: 20405703 Structure: Church **Date:** 1834-1838 In use as: Church Additional Use: N/A

Historical Use: Church

Rating: Regional

RPS No.: 170

Name: St. Senan's Church NGR: 104042 : 162208 Area: Cooraclare Map: Volume 2 **Townland:** Kilmacduane West Map reference: I10

Summary description: Detached five-bay double-height Catholic Church, built c.1836, on a T-shaped plan comprising single-bay gable-fronted projecting nave with four-centered arch door opening having moulded architrave and three-bay side elevations having two-bay transepts; renovated, c.1980.

Categories of special interest: Architectural, Interior,

Design/Detail

Area: Cooraclare

Name: Danganella House

Townland: Danganella East



RPS No.: 033 **NIAH No.:** 20404706 Structure: House **Date:** 1775-1825 In use as: Residence Additional Use: N/A Historical Use: Residence

Rating: Regional

Summary description: Detached three-bay two-storey house, c. 1800, with single-bay two-storey return to rear; renovated c. 1990. Carved cut-stone piers.

Categories of special interest: Architectural, Design/Detail

Materials

RPS No.: 301 NIAH No.: N/A **Date:** 1790 - 1810 In use as: Shed Additional Use: Historical Use: Outbuilding Rating: Regional

Name: Thatched Outbuilding **NGR:** 99921 ; 166176 Map: Volume 2 Area: Cooraclare Structure: Outbuilding Townland: Caherfeenick South Map reference: I6

Summary description: Detached two-bay, single-storey thatched outbuilding built c.1800. Rectangular in plan. Gabled rush roped roof having swept ridge and single line of liggers over eaves. Traditional eaves and verge. Whitewashed rubble stone walls. Square-headed door openings having timber lintels and timber plank doors. Single square-headed window opening to south gable wall with no window. Two rooms to interior with whitewashed interior rubble stone walls. Interior roof structure comprises timber A-frame with sawn couples at 1 meter. It is one of the few surviving roped reed roofs in County Clare.

Categories of special interest: Architectural, Detail/Design, Materials, Vernacular

NIAH No.: N/A Structure: House **Date:** 17th-18th century In use as: Residence Additional Use: N/A Historical Use: Residence Rating: Regional

RPS No.: 529

Name: Gower Hall NGR: 102660 : 160371 Area: Cooraclare Map: Volume 2 Map reference: I10 Townland: Gower

Summary description: 17th-18th century double pile two-storey three-bay house with unusual casement windows and hood mouldings.

Categories of special interest: Architectural, Detail/Design



Corofin Area

RPS No.: 197 NIAH No.: 20300302 Structure: Bridge Date:1760-1780 In use as: Bridge Additional Use: N/A Historical Use: Bridge Rating: Regional

Name: Corofin Bridge
Area: Corofin
Map: Volume 2
Map reference: I4


Summary description: Three arch stone road bridge over river, in good repair constructed of rubble limestone with coursed lime mortar joints. Limestone capping exists on parapets. Voussoirs are in excellent repair and are constructed of cut dressed limestone with cutwaters existing to south with cut ring stones over segmented arches. Cutwaters are in excellent condition and are also constructed of cut dressed limestone. Soffits are in good repair. This bridge passes over the River Fergus, which connects the lakes of Atedaun and Inchiquin. This bridge underwent significant repairs by Clare County Council 2005 using hydraulic lime.

Categories of special interest: Design/Detail, Materials, Setting,

Map: Volume 2

Technical

Graveyard



RPS No.: 247
NIAH No.: N/A
Structure: Church
Date: 12th century
In use as: Graveyard
Additional Use:

Area: Corofin

Townland: Rath

Summary description: Detached ruin of medieval Romanesque
Church with many ornate carved stones, underground vaults,
Romanesque Chancel arch and associated graveyard. Recorded

Name: St. Blathmac's Church and NGR: 127019; 185691

Graveyard Romanesque Chancel arch and associated Historical Use: Church Monument CL025-084.

Rating: Regional Categories of special interest: Architectural, Setting,

Archaeological, Design, Materials, Unique

RPS No.: 217 NIAH No.: 20401717 Structure: Bridge Date: 1760-1780

7 Name: Poplar Bridge NGR: 127124 ; 191115 Map: Volume 2 Map reference: I4 South

In use as: Bridge Summary de

Summary description: Two arch rubble stone humpback road bridge over river, c.1770, with cut-stone voussoirs.

Additional Use: N/A bridge over river, c.1770, with cut-stone voussoirs.

Historical Use: Bridge Categories of special interest: Architectural, Technical, Setting

Rating: Regional Materials

RPS No.: 259
NIAH No.: 20401714
Structure:
Towerhouse
Date: 1480-1580
In use as: Residence
Additional Use: N/A
Historical Use:
Medieval Residence
Rating: National

Name: Ballyportry Castle
Area: Corofin
Townland: Ballyporty

NGR: 129967; 190135
Map: Volume 2
Map reference: I4

Summary description: Detached single-bay four-storey rubble stone-built medieval O'Brien towerhouse, c.1530, with four-bay side elevations, base batter, ashlar quoins, lancet-arch apertures, battlemented roof parapet and machicolation; restored, 1961-1963. Contains remnants of medieval paintings on 2nd floor. Recorded Monument CL017-084.

Categories of special interest: Architectural, Historical, Interior,

Unique, Archaeological Feature



NIAH No.: N/A
Structure:
Towerhouse
Date: 15th century
In use as: Visitor
Centre
Additional Use: N/A
Historical Use:
Medieval Residence
Rating: Regional

RPS No.: 280

Name: Dysert O'Dea Castle
Area: Corofin
Townland: Dysert O'Dea

NGR: 128299; 185003
Map: Volume 2
Map reference: I4

Summary description: O'Dea towerhouse c.1460 (restored 1986), Banquet Hall (ruin). Detached three-bay four-storey towerhouse with adjoining 16th century ruined banqueting hall, vestiges of bawn survive. Bread ovens discovered during excavation 1995/1996. Recorded Monument CL025-095.

Categories of special interest: Architectural, Detail/Design,

Materials, Setting



RPS No.: 284 NIAH No.: N/A Structure: Castle and Crannog In use as: Not

Date: 14th-15th century inhabited

Additional Use: N/A Historical Use: Medieval Residence Rating: Local

Name: Inchiquin Castle **NGR:** 127163 ; 189639 Area: Corofin Map: Volume 2 **Townland:** Inchiquin Island Map reference: I4

Summary description: Remains of King Turlough's tower house and crannog/extended island. Cut-stone windows and staircase. Built by O'Quinn family c.1300. Excavated 1895 by Dr. George U. MacNamara. Recorded Monument CL017-059

Categories of special interest: Architectural, Detail/Design,

Materials, Setting



RPS No.: 504 NIAH No.: N/A Structure:

In use as: Not

House **Date:** 15th-16th century


Inhabited Additional Use: N/A Historical Use: Medieval Residence

Name: Inchiquin Castle NGR: 126968 ; 190051 Area: Corofin Map: Volume 2 Townland: Inchiquin Map reference: I4

Towerhouse and Manor Summary description: Remains of 15th century four-storey towerhouse in ruins with adjoining 16th century two-storey manor house on rocky outcrop at the shore of Inchiquin Lough, built in fortified bawn by O'Brien's. Recorded Monument CL017-057001.

Categories of special interest: Architectural, Detail/Design,

Materials, Setting



RPS No.: 505 NIAH No.: N/A Structure:

Rating: Regional

In use as: Not

Inhabited Additional Use: N/A Historical Use: Medieval Residence Rating: Regional

Name: Tir Mic Bran Castle NGR: 126246 : 188954 Area: Corofin Map: Volume 2 Map reference: I4 Townland: Adelphi

Towerhouse and Bawn **Summary description:** O'Brien towerhouse and bawn **Date:** 15th-16th century detached, only three walls survive. No vaults. Windows and doorways survive intact. The bawn walls and entrance gate remain as part of boundary to Adelphi House. Recorded Monument CL017-110.

Categories of special interest: Architectural, Detail/Design,

Materials, Setting, Archaeology



RPS No.: 135 NIAH No.: 20300305 Structure: Church **Date:** 1820-1824 In use as: Church Additional Use: N/A Historical Use: Church Rating: Regional

Name: St. Bridget's Church NGR: 128593 ; 188711 Area: Corofin Map: Volume 2 Townland: Corofin Map reference: I4

Summary description: Detached three-bay double-height coursed stone-built Catholic Church, dated 1822, on a Tshaped plan comprising single-bay gable-fronted projecting nave with bellcote over gable, four-centered-arch door opening having hood moulding over, tripartite lancet-arch window opening and three-bay side elevations having single-bay transepts; renovated and extended to rear, c.1995, comprising two-bay single-storey sacristy with archaeological fragment added. Cut-stone piers.

Categories of special interest: Architectural, Interior, Detail/Design, Archaeological Feature, Materials



RPS No.: 163 NIAH No.: N/A Structure: Church Date: 1860-1870 In use as: Church Additional Use: N/A

Historical Use: Church

Rating: Regional

Name: St. Mary's Church **NGR:** 126083 ; 187580 Area: Corofin Map: Volume 2 Map reference: I4 Townland: Roxton

Summary description: Four-bay, single-storey Catholic Church c.1870 built from rusticated ashlar stone, with angular buttresses, belfry and bell; rusticated gate piers. This replaced an earlier chapel at Ballykinnacorra.

Categories of special interest: Architectural, Design/Detail, Materials



RPS No.: 242 NIAH No.: N/A Structure: Church **Date:** 12th century

Name: Dysert O'Dea Church and NGR: 128157; 184760 Round Tower Area: Corofin Townland: Dysert O'Dea

Name: Clare Heritage Centre

Map: Volume 2 Map reference: I4

NGR: 128629 ; 188795

Map: Volume 2

In use as: Not in use Additional Use: Graveyard

Summary description: 12th century church and graveyard. Church detached multi-bay double-height c.1150, in Romanesque style, ornate doorway and chancel arch, with belfry. Recorded Historical Use: Church Monument CL025-091.

and Graveyard Categories of special interest: Architectural, Detail/Design Rating: National Materials, Setting, Unique/Rarity

Area: Corofin

RPS No.: 117 NIAH No.: 20300306 Structure: Church **Date:** 1710-1720 In use as: Heritage Centre

Additional Use:

Rating: Regional

Historical Use: Church

of Ireland Church and

Graveyard

Gravevard

Cross

Map reference: I4 Townland: Corofin Summary description: Detached single-bay double-height gable-fronted single-cell Church of Ireland Church, c.1715, with four-bay side elevations; renovated, 1829, with single-bay three-stage crenellated entral tower and broach spire added to

Categories of special interest: Architectural, Interior, Group,

front having pinnacles, diagonal stepped buttresses, lancet-arch door opening with hood moulding and single-bay single-storey projecting vestry added to left side elevation. Extended to left, 1979-1982, comprising two-bay single-storey flat-roofed wing to accommodate use as heritage centre. Graveyard to site with various cut-stone grave markers. Cut-stone piers.

Detail/Design, Streetscape/Setting



RPS No.: 250 NIAH No.: N/A Structure: High Cross Townland: Dysert **Date:** 12th century In use as: High Cross Additional Use: N/A Historical Use: High

Rating: National

Name: Dysert O'Dea High Cross NGR: 128291 ; 184791 Area: Corofin Map: Volume 2 Map reference: I4 Summary description: 12th century illuminated High Cross,

with Christ, St. Tola, geomorphic and geometric panels. Repaired 1683 and 1871, plinth inscriptions. Recorded Monument CL025-094.

Categories of special interest: Architectural, Detail/Design, Materials, Setting



RPS No.: 322 NIAH No.: N/A Structure: Kiln **Date:** 18th-19th century In use as: Not in use Additional Use: N/A Historical Use: Limekiln

Rating: Local

Name: Limekiln NGR: 128509 : 184636 Area: Corofin Map: Volume 2 Townland: Dysert Map reference: I4

Summary description: Lime burning kiln detached rubble stone, c.1780, with elliptical stone arch to face and stone firebox, earth amp to rear. In use until 1940.

Categories of special interest: Materials, Technical



RPS No.: 433 NIAH No.: 20401710 Structure: House **Date:** 1770-1790 In use as: Residence Additional Use: N/A Historical Use: Residence Rating: Regional

Name: Clifden House NGR: 126584:189137 Area: Corofin Map: Volume 2 Townland: Clifden Map reference: I4

Summary description: Detached seven-bay two-storey over basement house, built 1789 (The Other Clare Vol. 39), retaining original fenestration with limestone doorcase to centre comprising pair of Tuscan columns with entablature and cornice having round-headed niche over, re-roofed c. 1985; attached eight-bay single-storey stable range with half-dormer attic to right; renovated, c.1985, to accommodate residential use. Detached two-bay three-storey gable-fronted mill building; now ruinous. Cast-iron piers with wrought-iron gates. House restored 2009.

Categories of special interest: Design/Detail, Materials, Setting

RPS No.: 054 NIAH No.: 20402510 Structure: House Date: 1750-1790 In use as: Residence Additional Use: N/A Historical Use: Residence Rating: Regional RPS No.: 060 NIAH No.: N/A Structure: House Date: 1861 In use as: Not inhabited Additional Use: N/A Historical Use: Guest House	Name: Mollaneen House Area: Corofin Townland: Dysert Summary description: Detache stone-built house, c.1770, with cu floor openings and single-bay two- of rubble stone-built walled gar Categories of special interest: Ar Design/Detail Name: Synge's Lodge Area: Corofin Townland: Dysert O'Dea Summary description: Detached dated 1861. Constructed of ashla on rusticated stone plinth. Coat- door carved in Bathstone. Categories of special interest:	nt-stone voussoirs to ground story return to rear. Remains den. Fully restored 2007. chitectural, Setting, Materials, NGR: 128031; 184806 Map: Volume 2 Map reference: I4 I three-bay two-storey house r limestone with brick dressings-of-arms of Synge family over	
Rating: Regional RPS No.: 314 NIAH No.: N/A Structure: Well Date: Early Christian In use as: Holy Well Additional Use: N/A Historical Use: Holy Well Rating: Local	Materials, Setting Name: St. Tola's Well Area: Corofin Townland: Dysert Summary description: Early Cheller Colocal St. Tola, traditionally volume Day, March 19th. Recorded Mon Categories of special interest: Archaeological	visited for eye cures. Patron nument CL025-097.	
RPS No.: 064 NIAH No.: N/A Structure: House Date: 1780-1800 In use as: Residence Additional Use: N/A Historical Use: Residence Rating: Regional	Name: Moher Slated Cottage Area: Corofin Townland: Corofin Summary description: Singlemoher slate roof, c.1790. Categories of special inter Design/Detail		
RPS No.: 303 8 NIAH No.: N/A Structure: House Date: Mid 20th century In use as: Residence Additional Use: N/A Historical Use: Residence Rating: Regional	Name: Vigo Cottage Area: Corofin Townland: Corofin Summary description: Thatched with two-storey extension and bay Categories of special interest: Materials, Vernacular	windows.	
RPS No.: 432 NIAH No.: 20401712 Structure: House Date: 1800-1820 In use as: Residence Additional Use: N/A Historical Use: Residence Rating: Regional	Name: Adelphi House Area: Corofin Townland: Clifden Summary description: Detached part-raised basement house, c.1 central block having tripartite vadvanced end bays having relievelevation, bow window to right sistorey return to rear on an L-sh Detached two-bay single-storey goach house. Cut-stone piers medieval postern gate associated roof repairs carried out 2015. Categories of special inter Architectural	810, with three-bay recessed window openings, single bay ing arches, slate-hung left side de elevation and two-bay two-aped plan; re-roofed, c.1990. gable-fronted rubble stone-built with cast-iron gates. Late with a nearby castle. Further	

 $^{^{\}rm 8}$ RPS 303-Vigo Cottage subject to proposed deletion

RPS No.: 437
NIAH No.: 20300303
Structure: House
Date: 1780-1820
In use as: Residence
Additional Use: N/A
Historical Use:
Residence
Rating: Regional

Name: Richmond House
Area: Corofin
Townland: Corofin

NGR: 128617; 188626
Map: Volume 2
Map reference: I4

Summary description: Detached five-bay two-storey house with dormer attic, c.1790, with round-headed door opening to centre having granite ashlar block-and-star surround; renovated, c.1840, with prostyle diastyle Doric portico added to centre having moulded cornice. Detached four-bay two-storey rubble stone-built coach house with dormer attic, c.1790, with lunette window openings to first floor; extensively renovated and subdivided, c.1995, with square-headed door openings inserted to first floor approached by flights of steps to accommodate use as apartments. Re-roofed in 2016.

Categories of special interest: Architectural, Interior, Streetscape/Setting



RPS No.: 438
NIAH No.: 20300304
Structure: House
Date: 1660-1680
In use as: Residence
Additional Use: N/A
Historical Use: Market

Rating: Regional

Name: Market House
Area: Corofin
Townland: Corofin

NGR: 128570; 188695
Map: Volume 2
Map reference: I4

Summary description: End-of-terrace six-bay two-storey market house, built c.1670, on a cut-stone raised base on a corner site with round-headed openings to ground floor and two-bay side elevation; renovated and extended to rear, c.2005. Three front wall buttresses, built c.1750, removed 2005 to reveal original six arch openings. O'Brien Coat of Arms installed 1876. Categories of special interest: Architectural, Historical, Unique/Rarity, Streetscape/Setting



RPS No.: 237
NIAH No.: 20300313
Structure: Mausoleum
Date: 1800-1840
In use as: Grave
Additional Use: N/A
Historical Use: Grave
Rating: Regional

Name: Studdert Ma
Area: Corofin
Summary descript
granite ashlar may
entral bay to cent
flight of steps, insec

Name: Studdert Mausoleum
Area: Corofin

NGR: 128612; 188794
Map: Volume 2
Map reference: I4

Summary description: Freestanding single-bay single-storey granite ashlar mausoleum, c.1820, with single-bay recessed entral bay to centre having engaged pillars approached by flight of steps, inscribed plaque and stepped pyramidal roof. Categories of special interest: Architectural, Group, Materials Design/Detail



RPS No.: 436 NIAH No.: 20300301 Structure: House and Inn Name: P. Crowley's Pub
Area: Corofin
Map: Volume 2
Map reference: I4

Inn
Date: 1670-1690
In use as: Public
House and Residence
Additional Use: N/A
Historical Use: Pub
and Hotel "The
Queen's Head Inn"
Rating: Regional

Summary description: End-of-terrace six-bay two-storey public house, c.1680; renovated, c.1900, with timber pilaster pub front inserted to left ground floor having raised lettering and moulded cornice; re-roofed, c.1990; attached single-bay single-storey lean-to outbuilding to left. Rental of 1713 extant.

Categories of special interest: Architectural, Detail/Design, Streetscape/Setting



RPS No.: 435
NIAH No.: 20300308
Structure: House
Date: 1860-1880
In use as: Residence
Additional Use: N/A
Historical Use: Pub,
Shop and Residence
Rating: Regional

Name: Curtin's Pub
Area: Corofin
Townland: Main Street, Corofin

NGR: 128443; 188769
Map: Volume 2
Map reference: I4

Summary description: Terraced two-bay two-storey house, c.1870; renovated, c.1920, with timber pilaster pub front inserted to left ground floor having moulded cornice; pub front renovated, c.1985.

Categories of special interest: Architectural, Detail/Design, Streetscape/Setting



RPS No.: 317 **NGR:** 127337 ; 184765 Name: Synge's Proselytising NIAH No.: N/A School Map: Volume 2 Structure: School Area: Corofin Map reference: I4 Date: 1823 **Townland:** Dysert

Summary description: Two-storey five-bay proselytising school In use as: Not in use Additional Use: N/A built by local landlord, abandoned c.1830.

Historical Use: School Categories of special interest: Detail/Design, Historical

Rating: Local Materials, Setting

In use as: Store

Historical Use:

Rating: Regional

Workhouse

Additional Use: N/A

RPS No.: 434 Name: Corofin Union Workhouse NGR: 128950; 188726 NIAH No.: 20300314 Area: Corofin Map: Volume 2 Structure: Workhouse Townland: Kilvoydan Map reference: I4 **Date:** 1840-1850

Summary description: Detached fifteen-bay single-storey building, c.1845, originally part of larger Corofin Union Workhouse complex retaining original fenestration to left with moulded cornice and single-bay single-storey return to rear; now in use as store to left and derelict to right; remainder of workhouse demolished, post-1916.

Categories of special interest: Architectural, Historical, Group,

RPS No.: 530 Name: Bankyle House NGR: 127880 ; 189323 NIAH No.: N/A Area: Corofin Map: Volume 2 Map reference: I4 Structure: House Townland: Bankvle Date: Late 18th century Summary description: Late 18th century two-storey three-bay In use as: Residence house with a single-storey porch to the front door and flanked by

Additional Use: N/A single-bay single-storey wings. Two-storey return to the rear Historical Use: Advanced front central bay added late 19th century. Named Residence Springfield' on first edition OS map 1840. Rating: Regional

Categories of special interest: Architectural, Detail/Design

RPS No.: 225 NGR: 128071 : 187653 Name: Railway View NIAH No.: N/A Area: Corofin Map: Volume 2 Structure: House Townland: Ballykinnacorra South Map reference: I4 **Date:** 1888 Summary description: Detached four-bay one-and-a-half-

In use as: Residence storey stone gabled rendered house and former bar and shop, Additional Use: N/A built to serve the West Clare Railway Station. It has numerous Historical Use: Shop, associations with prominent figures from the War Bar and Residence Independence. Restored in 2007. Rating: Regional

Categories of special interest: Vernacular, Historical, Design,

Personality Association

RPS No.: 531 **NGR:** 128408 ; 190510 Name: Inchiquin House (Inchiquin Cottage) NIAH No.: N/A Map: Volume 2 Structure: House Area: Corofin Map reference: I4 **Date:** 1760 Townland: Killeen

In use as: Guesthouse Summary description: Two-storey five-bay slated hipped-roof Additional Use: N/A house with advanced porch with sloping roof to front door: two Historical Use: central chimneys. Original gateway, gates and outbuildings. Residence

Categories of special interest: Architectural, Detail/Design Rating: Regional

Name: Kells Bridge RPS No.: 532 NGR: 131527 ; 189415 NIAH No.: N/A Area: Corofin Map: Volume 2 Structure: Bridge **Townland:** Kells, Caherlough and **Map reference:** I4 Date: Late Medieval Rinneen

In use as: Bridge Summary description: Triple arch humpback stone road bridge Additional Use: N/A with cutwaters to the west side. Recorded Monument CL017-

Historical Use: Bridge

Rating: Regional Categories of special interest: Archaeological, Architectural,

Detail/Design













RPS No.: 533	Name: Former Railway Station	NGR: 128092 ; 187599
NIAH No.: N/A	House	Map: Volume 2
Structure: Station	Area: Corofin	Map reference: I4
House	Townland: Ballykinnacora South	
Date: 1870-1880	Summary description: A two-storey gabled slate-roofed two-	
In use as: Residential	bay station house with adjoini	ng single-storey gabled slate-
Additional Use: N/A	roofed building to the side. Renova	ted 1994, 2005 and 2016.
Historical Use: Station	Categories of special interest: Are	chitectural, Detail/Design
House		



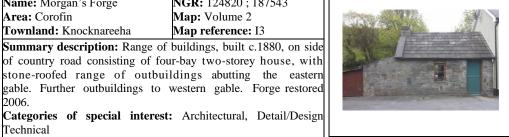
RPS No.: 534	Name: Morgan's Forge	NGR: 124820 ; 187543
NIAH No.: N/A	Area: Corofin	Map: Volume 2
Structure: Forge	Townland: Knocknareeha	Map reference: I3
Date: 1875-1885	Summary description: Range of	buildings, built c.1880, on side
In use as: Store	of country road consisting of fou	
Additional Use: N/A	stone-roofed range of outbuil	
Historical Use: Forge	gable. Further outbuildings to	
Rating: Regional	2006.	

Rating: Regional

Residence Rating: Regional

Additional Use: N/A Historical Use: Residence Rating: Regional

Rating: Regional



RPS No.: 535	Name: Applevale House	NGR: 125849 ; 187708
NIAH No.: N/A	Area: Corofin	Map: Volume 2
Structure: House	Townland: Applevale	Map reference: I4
Date: 1750-1770	Summary description: Ruined	two-storey five-bay detached
In use as: Not	house with rear return and	farmyard complex. Recorded
Inhabited	Monument CL025-002.	, ,
Additional Use: N/A Historical Use:	Categories of special interest: Ar	chitectural, Detail/Design



	·	·
RPS No.: 536	Name: Roxton House	NGR: 125993 ; 187448
NIAH No.: N/A	Area: Corofin	Map: Volume 2
Structure: House	Townland: Roxton	Map reference: I4
Date: 1740-1760 with	Summary description: Ruined	two-storey remains of house.
16th Century Gateway	Early 18th century with farmyard	
In use as: Not	late medieval gateway. Recorded	
Inhabited	Categories of special interest: Ar	



RPS No.: 537	Name: Riverstown Bridge	NGR: 126765;188758
NIAH No.: N/A	Area: Corofin	Map: Volume 2
Structure: Bridge	Townland: Bankyle	Map reference: I4
Date: 1750-1770	Summary description: Four arc	h bridge over river, c.1760,
In use as: Bridge	built of rubble limestone with	cut-stone voussoirs, cut waters
Additional Use: N/A	and parapet caps. Prior to cons	truction stepping-stones were
Historical Use: Bridge	used to cross the Fergus River,	known as "Cosa Tirime" (Dry-
Doting: Dogional	C 01 1 11 (D) (C)	



feet) hence the old name 'River Stone Bridge'.

Categories of special interest: Architectural, Detail/Design, Technical

74

Cratloe Area

NGR: 150279 ; 158774

Map: Volume 2

NIAH No.: N/A Structure: Towerhouse Date: 15th-16th Century In use as: Residence Additional Use: N/A Historical Use: Medieval Residence Rating: Regional

RPS No.: 272

NGR: 151118 : 159014 Name: Cratloe Keel Castle Area: Cratloe Map: Volume 2 Map reference: I12 Townland: Cratloe Keel

Summary description: Detached four-storey three-bay McNamara towerhouse, c.1460. Staircase section survives. 17th century farmhouse a later addition now ruined. Ongoing repairs to castle 2014-2016. Recorded Monument CL062-018

Categories of special interest: Architectural, Detail/Design

Materials, Setting

Area: Cratloe

Name: Cratloe More Castle

RPS No.: 273 NIAH No.: N/A Structure: Towerhouse In use as: Not Inhabited

Additional Use: N/A

Medieval Residence Rating: Regional

Historical Use:

Townland: Cratloe More Map reference: I12 Summary description: Large walled enclosure, in ruins, on Date: 15th - 16th Century bank of Shannon contains remains of small towerhouse/gate tower and the ruins of an 18th century cottage. Recorded Monument CL062-014.

Categories of special interest: Architectural, Detail/Design,

Materials, Setting



RPS No.: 274 NIAH No.: N/A Structure: Towerhouse

Name: Cratloemoyle Castle NGR: 151267 ; 159495 Map: Volume 2 Area: Cratloe **Townland:** Cratloemoyle Map reference: I12

Date: 15th-16th Century In use as: Not Inhabited

Summary description: McNamara towerhouse c.1450, detached three-storey four walls intact. 1st floor vault broken, evidence of 17th century farmhouse adjoins. Recorded Monument CL062-

Additional Use: N/A Historical Use: Medieval Residence Rating: Regional

Categories of special interest: Architectural, Detail/Design,

Materials, Setting



RPS No.: 080 NIAH No.: 20406209 Structure: House **Date:** 1600-1650 In use as: Residence Additional Use: N/A Historical Use: Residence Rating: Regional

Name: Cratloe Woods House NGR: 149990;159340 Area: Cratloe Map: Volume 2 Townland: Cratloe Map reference: I12

Summary description: Detached thirteen-bay two-storey long nouse, c.1625, with single-bay full-height gabled canted bowed projection to centre; extended to rear, c.1740, comprising five-bay two-storey lower return; renovated and extended to rear, 1844, comprising three-bay single-storey lean to return; renovated internally, c.1880. Detached seven-bay two-storey stable complex with dormer attic with single-bay single-storey recessed end bay with dormer attic to left; extensively renovated, c.1990, to accommodate residential use. Detached three-bay singlestorey gate lodge on an L-shaped plan with single-bay gabled projecting bay to left having single-bay single-storey gabled projecting porch to front. Recorded Monument CL062-030. Categories of special interest: Architectural Feature



RPS No.: 499 NIAH No.: N/A Structure: House **Date:** 1830 In use as: Residence Additional Use: N/A Historical Use: Residence

Rating: Local

NGR: 149493 ; 163622 Name: Heathmount Lodge Map: Volume 2 Area: Cratloe Townland: Heathmount Map reference: I12

Summary description: Single-storey three-bay gabled house, rear eturn 1830.

Categories of special interest: Architectural,

Design/Detail, Setting



RPS No.: 109 **NIAH No.:** 20406205 **Structure:** Church **Date:** 1789-1793

Date: 1789-1793
In use as: Church
Additional Use: N/A

Historical Use: Church Rating: National

Name: St. John's Church
Area: Cratloe

Townland: Cratloe

NGR: 148974; 160988

Map: Volume 2

Map reference: I11

Summary description: Detached five-bay single-storey single-cell Catholic Church, dated 1791, on a T-shaped plan with single-bay single-storey gabled projecting bay to centre, lancetarch openings having cut-stone doorcase possibly medieval to right and belicote over right gable end. Restored c.1990.

Categories of special interest: Architectural, Interior,

Detail/Design, Archaeological Feature



RPS No.: 688 NIAH No.: N/A Structure: Bridge Date: 1857

In use as: Railway
Bridge

Additional Use: N/A Historical Use: Bridge Rating: Local Reg No.: OBE 249

Name: Ballinphunta Bridge
Area: Cratloe
Townland: Ballinphunta

NGR: 147892; 162925
Map: Volume 2
Map reference: I11

Summary description: Narrow single arch rail over farm track bridge. Rubble splayed wing walls with rustic capping. Parapet removed and replaced with concrete wall and metal railings. Categories of special interest: Technical, Design, Materials



RPS No.: 689 NIAH No.: N/A Structure: Bridge Date: 1857 In use as: Railway

In use as: Railway Bridge Additional Use: N/A

Historical Use: Bridge Rating: Local Reg No.: OBE 102 Name: Brickhill Bridge
Area: Cratloe
Townland: Ballinphunta

NGR: 147889; 162925
Map: Volume 2
Map reference: I11

Summary description: Single elliptical arch rail over road bridge. Rusticated limestone, ashlar bridge with rusticated, drafted voussoirs, string courses at arch springers and under parapet. Rusticated limestone soffit, coursed rubble limestone wing walls with rustic capping stones. Part of parapet walls removed and replaced with concrete walls and metal railings. Categories of special interest: Technical, Design, Materials



RPS No.: 690 NIAH No.: N/A Structure: Bridge Date: 1857

In use as: Railway Bridge

Additional Use: N/A
Historical Use: Bridge

Rating: Local Reg No.: OBE 29 Name: Punchbowl Bridge
Area: Cratloe
Townland: Punchbowl

NGR: 152969; 160414
Map: Volume 2
Map reference: I12

Summary description: Single elliptical arch road over rail limestone bridge. Ashlar rusticated limestone voussoirs, abutments, string courses and parapet walls under half-barrel limestone capping. Memorial to War of Independence volunteers Capt. Michael Gleeson and Capt. Christopher McCarthy.

Categories of special interest: Technical, Design, Materials



RPS No.: 538
NIAH No.: N/A
Structure: House
Date: 19th Century
In use as: Residence
Additional Use: N/A
Historical Use:
Residence
Rating: Regional

Name: Ballymorris House
Area: Cratloe
Townland: Ballymorris

NGR: 147130; 159696
Map: Volume 2
Map reference: I11

Summary description: 19th century three-bay two-storey gable-ended house with a central front door. There are slightly lower two-storey, one-bay gabled wings on each side, and a one-and-a-half-storey lean-to along the length of the rear. There is a central two-storey return and a late nineteenth century porch protects the double top and side lit front door. The house was built on what was once an island. The old avenues looped to the left on approaching the house. A walled garden and yard adjoin the rear to the northwest.

Categories of special interest: Architectural, Detail/Design



RPS No.: 540 NIAH No.: N/A Structure: House **Date:** 1650-1750 In use as: Not Inhabited Additional Use: N/A Historical Use: Residence

Rating: Regional

Name: McNamara's Cottage **NGR:** 147925 ; 161755 Area: Cratloe Map: Volume 2 **Townland:** Ballinphunta Map reference: Ill

Summary description: Detached single-storey four-bay directentry originally thatched cottage, built c.1700. Rectangular in plan having extension to west. Pitched corrugated metal roof with three redbrick chimneystacks to both jamb and gable walls. Stone walled and lime rendered cottage. Square-headed window openings having remains of single and double sash windows. Square-headed door opening having original timber plank door. Interior in three rooms with hearth to central room. Central room has reed roof with decorative hazel fleeking scalloped to reed thatch. Timber planked ceilings to side rooms and extension. Hearth having crow stepped chimney hood with old riven beam, now tiled. Early decorative raised and fielded door to south and flat panelled door to north, with simple architraves. Categories of special interest: Architectural, Detail/Design



RPS No.: 541 NIAH No.: N/A Structure: House **Date:** 1830-1870 In use as: Residence Additional Use: N/A Historical Use: Residence Rating: Regional

Name: Woodside Cottage **NGR:** 147603 ; 161813 Area: Cratloe Map: Volume 2 Map reference: I11 **Townland:** Ballinphunta

Summary description: Detached four-bay one-and-a-half storey direct-entry thatched cottage, built c.1850. Rectangular in plan. Gabled reed roof having butt block ridge with three liggers. Two stone chimneys, one to gable end and one to jamb wall, both naving thatched aprons. Traditional eaves and verge. Pebble dashed walls with rendered plinth course. Extensive renovation completed 2012.

Categories of special interest: Architectural, Detail/Design,

Vernacular

Name: Cratloe Railway Station **NGR:** 148231 ; 161065 Map: Volume 2 House Area: Cratloe Map reference: Ill Townland: Brickhill West

Structure: Railway Station House Date: 1850-1860 In use as: Residence Additional Use: N/A Historical Use: Railway Station House

RPS No.: 542

NIAH No.: N/A

Summary description: Detached five-bay single-storey sandstone railway station, c.1854, with advanced gabled end bays, with brick dressings and chimneys. Slate roofed, wooden bracketed eaves and verges with decorated fascia and bargeboards. Sandstone boundary wall and platform.

Categories of special interest: Architectural, Detail/Design

Rating: Regional RPS No.: 543 Name: Cratloe Station Master's NGR: 148138 ; 161080 NIAH No.: N/A Map: Volume 2 House Structure: House Area: Cratloe Map reference: I11 **Date:** 1850-1860 Townland: Brickhill West

In use as: Residence Summary description: Detached two-bay two-storey gabled Additional Use: N/A former station master's house (c.1860) of local sandstone Historical Use: construction with brick dressings. Single central chimney Residence and single-storey lean-to extensions to both gables. Stone Rating: Regional boundary wall with piers and iron gate.

Categories of special interest: Architectural, Detail/Design



Crusheen Area

RPS No.: 151	1
NIAH No.: 20401801	A
Structure: Church	1
Date: 1820-1840	S
In use as: Church	C
Additional Use: N/A	b
Historical Use: Church	o
Rating: Regional	h

DDC No. 151

NGR: 139506 ; 187848 Name: St. Cronan's Church Area: Crusheen Map: Volume 2 Cownland: Crusheen Map reference: I4

Summary description: Detached three-bay double-height Catholic Church, c.1830, on a T-shaped plan comprising singlepay gable-fronted projecting nave with four-centered-arch door opening, bellcote over gable and three-bay side elevations having single-bay transepts; renovated, c.1920, with single-bay single-storey gabled projecting porches added to transepts; reroofed, c.1990. Cut-stone piers to front.

Categories of special interest: Architectural, Interior, Detail/Design, Streetscape/Setting



NIAH No.: 20401807 Structure: Church **Date:** 1840-1880 In use as: Church Additional Use: N/A

RPS No.: 114

NGR: 144400 ; 189561 Name: Church of the Immaculate Conception Map: Volume 2 Map reference: I4 Area: Crusheen Townland: Ballinruan

Summary description: Detached three-bay single-storey Catholic Church, c.1860, on an L-shaped plan with three-bay range to Historical Use: Church rear; extensively renovated, 1976, with chamfered corner porch Rating: Regional added.

Categories of special interest: Architectural, Interior



RPS No.: 482 NIAH No.: N/A Structure: House **Date:** 1760-1780 In use as: Residence Additional Use: N/A Historical Use: Residence Rating: Local

NGR: 143397 ; 192059 Name: Drumcore House Area: Crusheen Map: Volume 2 Townland: Drumcore Map reference: I4

Summary description: Two-storey four-bay hipped roof house

Categories of special interest: Design/Detail, Historical,

NGR: 140209 ; 189226

Map: Volume 2

Map reference: I4

Materials



RPS No.: 673 NIAH No.: N/A Structure: Bridge **Date:** 1857 In use as: Railway Bridge Additional Use: N/A Historical Use: Bridge

Rating: Local **Reg No.:** OBE 102 Summary description: Single arch rubble masonry limestone road over rail bridge. Elliptical arch, rusticated, drafted voussoirs. New concrete capping to raise parapet walls over coursed rubble limestone parapets.

Name: Gortaficka Bridge

Townland: Gortaficka

Area: Crusheen

Categories of special interest: Technical, Design, Materials,



Doolin Area

RPS No.: 200 Name: Doolin Bridge NGR: 107176 : 196667 NIAH No.: 20400825 Area: Doolin Map: Volume 2 Structure: Bridge Townland: Doolin Map reference: I3 **Date:** 1750-1800

Summary description: Twelve span trabeated rubble stone In use as: Bridge road bridge over river, c.1775, with cut-stone cutwaters, lintels Additional Use: N/A and limestone parapet walls.

Historical Use: Bridge Categories of special interest: Technical, Unique/Rarity, Setting Rating: Regional



RPS No.: 205 **NGR:** 107089 ; 196626 Name: Fisherstreet Bridge NIAH No.: 20400814 Area: Doolin Map: Volume 2 Structure: Bridge **Townland:** Doonmacfelim Map reference: I3

Date: 1840-1860 Summary description: Single arch coursed limestone road In use as: Bridge bridge over river, c.1850, with cut-stone voussoirs and castellated Additional Use: N/A oarapet walls.

Historical Use: Bridge Categories of special interest: Architectural, Technical, Rating: Regional

Streetscape/Setting, Materials

RPS No.: 219 Name: Roadford Bridge NGR: 108000 ; 197289 NIAH No.: 20400821 Area: Doolin Map: Volume 2 Structure: Bridge Townland: Teergonean Map reference: I3 **Date:** 1770-1790

Summary description: Six arch rubble stone road bridge over In use as: Road Bridge river, c.1780, with cut-stone voussoirs and cutwaters.

Categories of special interest: Technical, Materials, Setting

Additional Use: N/A Historical Use: Bridge Rating: Regional



RPS No.: 275 **NGR:** 106912 ; 195652 Name: Doonnagore Castle NIAH No.: 20400823 Map: Volume 2 Area: Doolin Structure: Round Townland: Doonnagore Map reference: I3 Towerhouse and Bawn Summary description: Freestanding single-bay three-storey Date: 1450-1550

rubble stone-built medieval O'Loghlen towerhouse, c.1500, on In use as: Residence a circular plan with base batter, battlemented roof parapet, Additional Use: N/A machicolation and conical roof, ruinous, 1916; extensively Historical Use: reconstructed c.1960. Rubble stone bawn enclosure. Cut-stone Medieval Residence piers to front with iron gates. Recorded Monument CL008-Rating: National 087001.

Categories of special interest: Architectural, Detail/Design,

Setting, Archaeological Feature

RPS No.: 002 Name: Stone slated Cottage **NGR:** 110894 ; 196708 NIAH No.: 20400813 Map: Volume 2 Area: Doolin Townland: Aughiska More Structure: House Map reference: I3 **Date:** 1840-1860

Summary description: Detached four-bay single-storey cottage now extensively renovated, advanced outbuildings to the gable ends, at right angle to long axis of moher slate roof house Restored 2009.

Categories of special interest: Architectural, Detail/Design,

Materials



RPS No.: 544 Name: Thatched Outbuilding **NGR:** 110909 ; 196713 NIAH No.: N/A Map: Volume 2 Area: Doolin Structure: House Townland: Carnaun Map reference: I3 **Date:** 1790-1810

Summary description: Detached two-bay single-storey thatched In use as: Outbuilding outbuilding, built c.1800 as a farm dwelling. Now used as ar

Additional Use: N/A outbuilding. Historical Use:

In use as: Not

Historical Use:

Rating: Regional

Additional Use: N/A

inhabited

Residence

Residence

Rating: Regional

Categories of special interest: Architectural, Detail/Design

Vernacular



RPS No.: 292 NIAH No.: 20401408 Structure: Tower Date: 1833-1837 In use as: Visitors

Centre Additional Use: N/A Historical Use:

Viewing Tower Rating: Regional Name: O'Brien's Tower NGR: 103898 ; 192288 Area: Doolin

Map: Volume 2 **Townland:** Lislorkan North Map reference: I3

Summary description: "Detached three-bay single-and-twostorey rubble stone-built gothic-style observation complex built c.1835, comprising single-bay two-storey to centre on circular plan with base batter, battlemented roof parapet. Single bay two-storey lower tower to left on a circular plan and single-bay single-storey battlement screen wall to right having segmental-headed door opening; renovated, c.1970". (NIAH, 2000). Assigned regional rating by NIAH. Set in newly grounds landscaped part of Cliffs as redevelopment. Restored 2010.

Categories of special interest: Architectural, Artistic, Historical



RPS No.: 545 NIAH No.: N/A Structure: House **Date:** 1800-1840 In use as: Shop Additional Use: N/A Historical Use: Residence

Rating: Regional

Name: The Sweater Shop NGR: 107067 : 196634 Area: Doolin Map: Volume 2 Townland: Doonmacfelim Map reference: I3

Summary description: End-of-terrace three-bay one-and-a-halfstorey direct-entry thatched cottage, built c.1800, now in use as sweater shop. Rectangular in plan with modern single-storey flat roofed extension to rear. Gabled reed roof having butt block ridge with three liggers. Projecting eyebrow dormers have decorative aprons. Rendered chimney stack to east. Traditional eaves and concrete coped gables. Cement rendered walls. Interior laid out as modern open plan shop.

Categories of special interest: Architectural, Detail/Design,

Vernacular



RPS No.: 546 NIAH No.: N/A Structure: Boathouse **Date:** 1915-1930 In use as: Coastguard

Station Additional Use: N/A Historical Use: Boathouse

Rating: Regional

Name: Irish Coastguard Doolin NGR: 105915 ; 197091 Unit Map: Volume 2 Area: Doolin Map reference: I3 Townland: Ballaghaline

Summary description: Detached single-bay single-storey gable-Fronted former boathouse, built c.1925. Pitched slate roof with clay ridge tiles. Stone kneelers to gable eaves. Roughly coursed cutstone walls. Blocked window opening to side elevation. Roller door to front gable with narrow loop opening above.

Categories of special interest: Architectural, Technical, Social

RPS No.: 547 NIAH No.: N/A Structure: House **Date:** 1790-1830 In use as: Residence Additional Use: N/A Historical Use: Residence

NGR: 107591 ; 197020 Name: Stone Slate Cottage Area: Doolin Map: Volume 2 Townland: Doolin Map reference: I3

Summary description: Detached three-bay single-storey cottage with gabled stone roof, two-bay single-storey lean-to shed. Chimneys at each gable end. Lean-to extension to rear. Stone slate roof.

Categories of special interest: Architectural, Vernacular, Detail/Design



RPS No.: 548 NIAH No.: N/A Structure: House **Date:** 1870-1890 In use as: Not Inhabited

Rating: Regional

Additional Use: N/A Historical Use: Residence Rating: Regional

Name: Stone Slate Cottage **NGR:** 107597 ; 196970 Area: Doolin Map: Volume 2 Townland: Doolin Map reference: I3

Summary description: Detached three-bay single-storey cottage, c.1880, attached two-bay single-storey rubble sandstone stonebuilt outbuildings to right and rear, all under Luogh stone slate. Original roof slates fixed with bog-deal pegs.

Categories of special interest: Architectural, Detail/Design,

Vernacular



RPS No.: 549 NIAH No.: N/A Structure: House **Date:** 1800-1840 In use as: Residence Additional Use: N/A Historical Use: Residence

Rating: Regional

Name: Stone Slate Cottage and **NGR:** 106864 ; 196726 Terrace Area: Doolin

Townland: Doonmacfelim

Map: Volume 2 Map reference: I3

Summary description: Terrace of single-storey cottages with single-bay end section with surviving stone slate roof. Rest of roof has been replaced with tiles. Exterior render has beer stripped revealing local stone rubble construction. Building shown on this site on 1st edition (1840) OS map.

Categories of special interest: Architectural, Detail/Design

Vernacular



RPS No.: 550 NIAH No.: N/A Structure: House **Date:** 1800-1840 In use as: Residence Additional Use: N/A Historical Use: Residence

Rating: Regional

Name: Stone Slate Cottage NGR: 107954 : 197223 Area: Doolin Map: Volume 2 **Townland:** Teergonean Map reference: I3

Summary description: Detached two-storey three-bay gable ended house with two-bay single-storey lean-to shed on NE side. Chimneys at gable ends, blue clay ridge tiles, lean-to extension to rear. Stone slate roof.

Categories of special interest: Architectural, Detail/Design,

Vernacular



RPS No.: 551 NIAH No.: N/A Structure: House **Date:** 1800-1840 In use as: Residence Additional Use: N/A Historical Use: Residence

Rating: Regional

Name: Stone Slate Cottage NGR: 107991 ; 197334 Area: Doolin Map: Volume 2 Map reference: I3 **Townland:** Teergonean

Summary description: Detached single-storey two-bay cottage of random rubble construction using local stone. Gables and rear elevation cement rendered. Cement coping. Chimney to rear. Building shown on this site on 1st edition (1840) OS Map. Previously thatched.

Categories of special interest: Architectural, Detail/Design,

Vernacular



RPS No.: 126 NIAH No.: 20400816 Structure: Church Date: 1821 In use as: Church Additional Use: N/A Rating: Regional

Name: Tooclae Church **NGR:** 108334 ; 198075 Area: Doolin Map: Volume 2 Map reference: I3 Townland: Ballyvoe

Summary description: Detached three-bay double-height Catholic Church, on a T-shaped plan comprising single-bay gable-fronted projecting nave with lancet-arch door opening Historical Use: Church having ogee hood moulding, trefoil window opening over, sixbay side elevations and single-bay transepts having single-bay single-storey lean-to porch to left; re-roofed, c.1990.

Categories of special interest: Architectural, Detail/Design,

Setting



Doonaha Area

RPS No.: 150
NIAH No.: 20406601
Structure: Church
Date: 1860-1880
In use as: Church
Additional Use: N/A
Historical Use: Church
Rating: Regional

Name: St. Criodan's Church
Area: Doonaha
Townland: Doonaha West

MGR: 88583; 153679
Map: Volume 2
Map reference: I9

Summary description: Detached three-bay double-height Catholic Church, c.1870, on a cruciform plan comprising single-bay gable-fronted projecting nave with bellcote over gable, four-bay side elevations having single-bay transepts and single-bay single-storey sacristy with dormer attic to rear; extensively renovated c.1980, with single-bay single-storey

flat-roofed projecting porch added to front.

Categories of special interest: Architectural, Interior,

Design/Detail, Materials

RPS No.: 032
Name: Costelloe's
NIAH No.: N/A
Structure: House
Date: 1850-1870

Name: Costelloe's
Area: Doonaha
Map: Volume 2
Map reference: 19
Summary description: Detached single-storey five-ba

Summary description: Detached single-storey five-bay stone rendered house of the mid 19th century with natural slate roof, three stone chimneys and outbuildings.

Categories of special interest: Design, Materials, Vernacular.



RPS No.: 229
NIAH No.: 20406603
Structure: Memorial
Date: 1920-1940
In use as: Memorial
Additional Use: N/A
Historical Use:
Memorial

Rating: Regional

In use as: Residence

Additional Use: N/A

Historical Use:

Residence **Rating**: N/A

Name: Eugene O'Curry Memorial NGR: 88553; 153690
Area: Doonaha Map: Volume 2
Townland: Doonaha West Map reference: I9

Summary description: Free standing monolith with two bronze inscribed plaques to commemorate Gaelic scholar and cartographer Eugene O'Curry.

Categories of special interest: Technical, Personality Association



RPS No.: 552 NIAH No.: N/A Structure: Quay Date: 1835-1845 In use as: Quay Additional Use: N/A Historical Use: Quay Rating: Regional Name: Querrin Quay
Area: Doonaha
Townland: Querrin

NGR: 92531; 154069
Map: Volume 2
Map reference: I9

Summary description: Three-sided projecting quay, built c.1840, constructed of cut-limestone blocks with large kerbstones still intact. Walls display base batter. Recessed iron ladder to east and south sides. A number of original limestone mooring posts still in-situ displaying domed top and tapered sides. Cast-iron mooring ring to east side. Surface is largely grassed with gravelled parking area. Picnic tables on west side.

Categories of special interest: Architectural, Historical,

Technical



RPS No.: 553
NIAH No.: N/A
Structure: Battery
Date: 1790-1810
In use as: Not in Use
Additional Use: N/A
Historical Use: Coastal
Artillery Battery
Rating: Regional

Name: Doonaha Battery
Area: Doonaha
Townland: Doonaha West

MGR: 88546; 152889
Map: Volume 2
Map reference: I9

Summary description: D-shaped battery surrounded by a dry moat with rectangular barracks to centre with remains of small structure to interior. The interior side of the dry moat walls are intact only and are constructed from local stone. They display a base batter. Walls of battery are constructed of coursed local stone with dressed limestone quoins and surrounds to openings. The walls display a base batter. A number of ordnance stones are visible, one at the gable of the adjacent house, one at the entrance way and one on the entrance avenue. Cut-stone limestone gate piers to entrance. Blown up 1950 to provide stone for housing, Kilkee. Recorded Monument CL066-037.

Categories of special interest: Architectural, Historical, Technical



Doonbeg Area

NGR: 97102 ; 165539

NGR: 92640 ; 162709

NGR: 96199;166564

Map: Volume 2

Map: Volume 2

Map: Volume 2

Map reference: I6

RPS No.: 201 NIAH No.: 20404701 Structure: Bridge **Date:** 1740-1760 In use as: Bridge Additional Use: N/A Historical Use: Bridge Rating: Regional

Name: Doonbeg Bridge NGR:97124:165497 Area: Doonbeg Map: Volume 2 **Fownland:** Doonbeg Map reference: I6

Summary description: Six arch rubble stone humpback road oridge over river, c.1750, with cut-stone voussoirs and triangular cutwaters. Under the bridge to the north is a little vaulted room known in folklore as Mary Belfast's House.

Categories of special interest: Architectural, Technical, Setting,

Materials



NIAH No.: N/A Structure: Towerhouse Date: 15th-16th Century In use as: Not inhabited

RPS No.: 276

Historical Use:

Medieval Residence Rating: Regional

Summary description: Towerhouse, detached 15th century of the McMahon's. Constructed from local flagstones and with seashell Additional Use: N/A

mortar, adjacent to river crossing. Recorded Monument CL047-Categories of special interest: Architectural, Detail/Design,

Name: Knocknagore House

Name: Doonmore Castle Area: Doonbeg

Name: Doonbeg Castle

Townland: Doonbeg

Area: Doonbeg

Materials, Setting

Area: Doonbeg



RPS No.: 035 NIAH No.: N/A Structure: House Date: 1810-1830 In use as: Residence Additional Use: N/A Historical Use: Residence

Townland: Knocknagore Map reference: I6 Summary description: Detached five-bay, two-storey house, c.1820 constructed local flagstone, with brick dressings in lime mortar. Repaired 2005.

Categories of special interest: Architectural, Design/Detail.

Materials



RPS No.: 277 NIAH No.: N/A Structure: Towerhouse

Historical Use:

Medieval Residence Rating: Regional

Rating: Local

Townland: Doonmore Map reference: I6 Summary description: Three-storey stone built towerhouse Date: 15th-16th Century built by McMahon, vaulted over ground floor & first floor. Situated at foot of Doonmore pier. Recorded Monument CL046-

In use as: Not inhabited Additional Use: N/A

Categories of special interest: Architectural, Detail/Design.

Materials, Setting



RPS No.: 554 NIAH No.: N/A Structure: House **Date:** 1760-1780 In use as: Residence Additional Use: N/A Historical Use: Residence Rating: Regional

Name: Doonmore House NGR: 96019 : 166443 Map: Volume 2 Area: Doonbeg Townland: Doonmore Map reference: I6

Summary description: Detached three-bay, two-storey house, c.1770, gable ended with projecting bow-shaped full height central bay under conical roof to front elevation and singlestorey rear return. House shown on Grand Jury Map, surveyed

Categories of special interest: Architectural, Detail/Design,

Technical



RPS No.: 556 NIAH No.: N/A Structure: Quay **Date:** 1800-1840 In use as: Part of retaining sea wall Additional Use: N/A Historical Use: Quay Rating: Regional

Name: Quay NGR: 96937 ; 166695 Area: Doonbeg Map: Volume 2 Townland: Killard Map reference: I6

Summary description: Section of rubble stone built retaining sea wall and remains of former Doonbeg pier, built c.1822, situated on east side of Doonbeg Bay. Remains of an old pier is situated at the north end of sea wall and is comprised of a short surviving section of eroded wall constructed from the local thin-bedded sandstone which is found outcropping in this area. The pier is marked on the first edition (1842) O.S. map as Quay.

Categories of special interest: Historical, Technical



RPS No.: 142 **NIAH No.:** 20404601 Structure: Church **Date:** 1868-1872 In use as: Church Additional Use: N/A Rating: Regional

NGR: 92625 ; 163696 Name: St. Senan's Church Area: Doonbeg Map: Volume 2 **Townland:** Carrowblough Map reference: 19

Summary description: Detached single-bay double-height gable-fronted single-cell Catholic Church, built 1870, with bellcote over gable and five-bay side elevations having single-Historical Use: Church bay single-storey advanced central confessionals; renovated, 1954, with three-bay single-storey flat-roofed projecting porch added to front and single-bay single-storey flat-roofed sacristy added to rear. Cut-stone piers with wrought-iron gates.

Categories of special interest: Architectural, Interior, Detail/Design



Ennis Area

RPS No.: 209 NGR: 130203 : 175378 Name: Inch Bridge **NIAH No.:** 20403309 Area: Ennis Map: Volume 2 Structure: Bridge Townland: Inch More Map reference: I7 **Date:** 1740-1780

Summary description: Five arch rubble stone road bridge over In use as: Bridge river, c.1760, with cut-stone voussoirs having keystones.

Additional Use: N/A Categories of special interest: Architectural, Technical, Setting,

Historical Use: Bridge Materials

Rating: Regional



RPS No.: 248 Name: Kilraghtis Old Church **NGR:** 138078 ; 182446 NIAH No.: N/A Map: Volume 2 Area: Ennis Structure: Church Townland: Ballymaconna Map reference: I7 Date: Medieval Summary description: Medieval Parish Church built of rubble

In use as: Not in Use limestone with double light, lancet east window. Recorded

Additional Use: N/A Monument CL026-051.

Historical Use: Church Categories of special interest: Architectural,

Rating: Regional Archaeological

In use as: Health

Historical Use:

Rating: Regional

Residence

Date: 1869

Rating: Local

Reg. No.: OBE 93

Reg. No.: OBE 91

Bridge

Bridge

Additional Use: N/A

Clinic

RPS No.: 044 NGR: 129860 ; 178415 Name: Bushypark House NIAH No.: 20403302 Area: Ennis Map: Volume 2 Townland: Bushypark Structure: House Map reference: I7 **Date:** 1760-1780

Summary description: Detached three-bay two-storey over part-raised basement house, c.1770, on an L-shaped plan with single-bay recessed entral bay to centre having segmental-headed door opening with timber pilaster doorcase and fanlight approached by flight of steps and two-bay two-storey return to rear with single-bay single-storey lean-to end bay; renovated, c.1990, to accommodate use as health clinic. Detached singlebay two-storey rubble stone-built summer house; renovated, c.1990, with single-bay single-storey projecting glazed porch

added to front. Cut-stone piers. Categories of special interest: Architectural, Interior,

RPS No.: 674 Name: Drumquin Bridge **NGR:** 536914 ; 682532 NIAH No.: N/A Area: Ennis Map: Volume 2 Structure: Bridge Townland: Drumquin Map reference: I7

Detail/Design

Summary description: Single arch rubble coursed ashlar-In use as: Railway limestone masonry road over rail bridge with advanced limestone buttresses each side of arch. High dry-stone approach walls. Additional Use: N/A Rusticated, drafted voussoirs. New concrete parapet capping. Historical Use: Bridge Rusticated ashlar parapet walls.

Categories of special interest: Technical, Design, Materials

RPS No.: 675 NGR: 536591 ; 682058 Name: Barefield Bridge NIAH No.: N/A Area: Ennis Map: Volume 2 Structure: Bridge Townland: Barefield Map reference: I7 **Date:** 1869

Summary description: Single arch ashlar rusticated limestone In use as: Railway road over rail bridge c.1869. Drafted, rusticated voussoirs Battered, dry limestone, buttress to west. Modern cast concrete

Additional Use: N/A parapet capping.

Historical Use: Bridge Categories of special interest: Technical, Design, Materials Rating: Local

RPS No.: 676 Name: Dulick Bridge **NGR:** 534498 ; 678764 NIAH No.: N/A Map: Volume 2 Area: Ennis Structure: Bridge Townland: Dulick Map reference: I7

Date: 1869 Summary description: Single arch rusticated limestone rail over In use as: Railway farm underpass. Rusticated ashlar drafted voussoirs, wing walls, Bridge spandrels and string course. Original parapets removed and Additional Use: N/A replaced with concrete walls and metal fence.

Historical Use: Bridge Categories of special interest: Technical, Design, Materials

Rating: Local













RPS No.: 184
NIAH No.: 20403315
Structure: Bridge
Date: 1820-1840
In use as: Bridge
Additional Use: N/A
Historical Use: Bridge
Rating: Regional

Name: Ballymacquiggan Bridge
Area: Ennis
Townland: Drumcliffe

NGR: 132598; 180464
Map: Volume 2
Map reference: I7

Summary description: Two arch, coursed stone bridge over river c.1830, with cut-stone voussoirs; partly reconstructed,

Additional Use: N/A c.1990, retaining original materials.

Historical Use: Bridge Categories of special interest: Architectural, Technical, Setting

RPS No.: 266
NIAH No.: N/A
Structure:
Towerhouse
Date: 1450-1500
In use as: Not in Use
Additional Use: N/A
Historical Use:
Medieval Residence
Rating: Ruin

Name: Castletown
Area: Ennis
Townland: Spancilhill
NGR: 138905; 179560
Map: Volume 2
Map reference: I7

Summary description: Detached three-bay double-height single-storey ruin of late medieval O'Brien towerhouse containing stone vault over first floor, intermural stairs and L-shaped garderobe wing. Recorded Monument CL034-014.

Categories of special interest: Architectural, Historical.

Technical, Unique, Detail, Setting, Archaeological Feature.



RPS No.: 526 NIAH No.: N/A Structure: Railway Bridge

Bridge **Date:** 1886-1890 **In use as:** Not in Use **Additional Use:** N/A **Historical Use:** Bridge

Name: West Clare Railway Bridge
NGR: 132863; 179514
Area: Ennis
Map: Volume 2
Map reference: I7
Summary description: Single span railway bridge over road,

Summary description: Single span railway bridge over road, built 1888, with broken coursed rock faced limestone retaining walls and rubble stone-built abutments; closed, 1961; iron overbridge removed 2002.

Categories of special interest: Materials, Technical, Detail



RPS No.: 498
NIAH No.: N/A
Structure: Bridge and cutting
Cutting
Townland: I

Rating: Local

Date: 1848
In use as: Bridge and
Cutting

Additional Use: N/A Historical Use: Bridge and Cutting

Rating: Regional

Name: Ballyhee Bridge and Cutting Map: Volume 2
Area: Ennis Map reference: I7

Townland: Drumcliff

Summary description: Deep rock cutting to accommodate land drainage scheme, carried out as famine relief scheme 1847-1848. Construction of enormous side dry stone walls and abutments. "One of the biggest public works schemes carried out during the famine in Ireland" Atlas of the Great Irish Famine, Cork University Press 2012.

Categories of special interest: Architectural, Historical, Technical, Unique, Design, Materials.



RPS No.: 154 NIAH No.: 20402601 Structure: Church Date: 1872-1876 In use as: Church Additional Use: N/A Historical Use: Church

Rating: Regional

Name: St. Flannan's Church
Area: Ennis
Townland: Barefield

NGR: 136162; 182214
Map: Volume 2
Map reference: I7

Summary description: Detached single-bay double-height gable-fronted single-cell Catholic Church, built 1874, on a raised site with four-centre-arch door openings having hood moulding over, approached by flight of steps, bellcote over gable, diagonal stepped buttresses and four-bay side elevations having single-bay single-storey projecting porch and sacristy to right; re-roofed and re-fenestrated, c.1985



RPS No.: 040 NIAH No.: N/A Structure: House Date: 19th Century In use as: Residence Additional Use: N/A Historical Use: Residence Rating: Regional Name: Ballygriffey House
Area: Ennis
NGR: 131799; 182796
Map: Volume 2
Map reference: I7

Categories of special interest: Architectural, Interior

Summary description: Detached five-bay two-storey early 19th century stone gabled farmhouse with wooden sliding sash windows and three chimneystacks, with outbuildings.

Categories of special interest: Materials, Vernacular

Architectural



RPS No.: 045
NIAH No.: 20403310
Structure: House
Date: 1740-1780
In use as: Hospital
Additional Use: N/A
Historical Use:
Residence
Rating: Regional

Name: Cahercalla House
Area: Ennis
Townland: Cahercalla More

NGR: 132655; 176209
Map: Volume 2
Map reference: I7

Summary description: Detached five-bay two-storey house, c.1760, with single-bay pedimented central breakfront having single-bay single-storey flat-roofed projecting porch with moulded cornice, consoled entablatures over ground floor openings, moulded architraves to first floor openings and consoled eaves; renovated and extended, 1953, comprising fourteen-bay three-storey flat-roofed wing to left and six-bay two-storey wing to right having single-bay single-storey gabled projection to front; now in use as hospital. Detached three-bay single-storey outbuilding with bipartite window openings. Recorded Monument CL026-053.

Categories of special interest: Architectural, Materials, Setting



RPS No.: 047 NIAH No.: N/A Structure: House Date: 1760-1780 In use as: Residence Additional Use: N/A Historical Use: Residence Rating: Regional Name: Edenvale House
Area: Ennis
Map: Volume 2
Townland: Edenvale
Map reference: I7

Summary description: Detached two-storey nine-bay hip-roofed country house c.1770, stone-rendered with plaster detailing including quoins, window surrounds, stringcourse and bracketed eaves. Advanced central three-bay single-storey porch. Extensive stable blocks to rear and mid 20th century four-bay Church. Underground caves. Renovated and extended early 21st century. Recorded Monument CL041-059.

Categories of special interest: Architectural, Historical, Setting, Materials, Design, Personality Association, Interior, Archaeological Feature.



RPS No.: 056
NIAH No.: N/A
Structure: House
Date: 17th Century
In use as: Residential
Additional Use: N/A
Historical Use:

Residence

Residence **Rating**: Regional

Rating: Regional

Name: New Park House
Area: Ennis
Townland: New Park

NGR: 135568; 178526
Map: Volume 2
Map reference: I7

Summary description: Detached 17th century two-storey five-bay double-pile rendered crenellated house with single-bay single-storey 19th century side wings. Associated with Tom Steel inventor, engineer and friend of Daniel O'Connell. Recorded Monument CL034-043.

Categories of special interest: Architectural, Historical, Design, Unique, Setting, Personality Association.



RPS No.: 039
NIAH No.: 20402515
Structure: House
Date: 1780-1820
In use as: Residence
Additional Use: N/A
Historical Use:

Name: Ballyallia House
Area: Ennis
Townland: Ballyallia

NGR: 134500; 181702
Map: Volume 2
Map reference: I7

Summary description: Detached five-bay two-storey house

c.1800 and associated structures.

Categories of special interest: Architectural, Setting, Group

IMAGE REMOVED ON REQUEST OF OWNER

RPS No.: 672 NIAH No.: N/A Structure: Handball Court Name: Wall of Old Ball Court
Area: Ennis
Townland: Clonroad More

NGR: 133573; 177418
Map: Volume 2
Map reference: I7

Date: 1830-1850 In use as: Boundary Summary description: Detached four meter high ashlar limestone and brick rear wall of former handball court, now used as rear yard to commercial property. Marked on 1855 Map as "Ball Court".

Wall
Additional Use: N/A
Historical Use: Wall
of former ball court
Rating: Local

Categories of special interest: Materials, Design, Technical



RPS No.: 696 9 NIAH No.: N/A **Structure:** Library **Date:** 1975 In use as: Public

Library

Additional Use: N/A

Rating: Local

Summary description: Single-storey building, steel space frame structure, extensive glazing, slate and masonry screen walls, steel framed covered entrance walkway. One of a suite of four

NGR: 133736 ; 177632

Map: Volume 2

Map reference: I7

companion structures in Clare.

Name: DeValera Library

Townland: Lifford

Historical Use: Library Categories of special interest: Architectural, Historical, Artistic,

'ultural

Area: Ennis



RPS No.: 702 NIAH No.: 20000001

Date: 1867 In use as: Monument Additional Use: N/A

Historical Use: Monument Rating: National

Name: O'Connell Monument NGR: 133846 ; 177462 Map: Volume 2 Area: Ennis Structure: Monument | Townland: Clonroad Beg Map reference: I7

> description: Limestone Monument to Summary O'Connell, erected 1867, c.20m in height, in the form of a Roman Doric column set on a square-plan, base having inset panels and surmounted with a limestone statue of a cloaked figure with raised hand facing up O'Connell Street. The statue stands on a drum decorated with a scroll of shamrocks. Set on the site of former 17th century courthouse, demolished 1852

> Categories of special interest: Architectural, Historical,

Personality Association, Rarity



RPS No.: 703 NIAH No.: 20000002 Structure: Bank Building **Date:** 1874 In use as: Shop Additional Use: N/A Historical Use: Bank Rating: Regional

Name: Carraig Donn **NGR:** 133808 ; 177479 Area: Ennis Map: Volume 2 Townland: Clonroad Beg Map reference: I7

Summary description: Terraced multi-bay three-storey former bank on corner site, built 1874, with ashlar limestone ground floor and red brick to upper floors, with moulded limestone string courses; entrance door in convex corner with curved windows over. Limestone dressings and segmental pediments to upper floor windows. Formerly Bank of Ireland. Recorded Monument No. CL033-082009

Categories of special interest: Architectural, Material, Setting,

Personality Association



RPS No.: 704 NIAH No.: 20000006 Structure: Bank Building **Date:** 1864 In use as: Bank Additional Use: N/A Historical Use: Bank Rating: Regional

Name: Bank of Ireland **NGR:** 133731 ; 177544 Map: Volume 2 Area: Ennis Map reference: I7 Townland: Lifford

Summary description: Detached five-bay two-storey ashlar limestone bank, built 1864, with advanced three-bay break-front. Entrance doors in side bays. Arcaded ground floor openings with billeted carved details, decorative carved capitals to columns. round-headed door openings having hiberno-romanesque carved dressings and details. Ashlar limestone coach house to rear.

Categories of special interest: Architectural, Detail, Material,

Setting, Personality Association




RPS No.: 705 NIAH No.: 20000007 Structure: House **Date:** 1860-1870 In use as: Offices Additional Use: N/A Historical Use: Residence Rating: Regional

Name: No. 1 Bank Place **NGR:** 133717 ; 177549 Map: Volume 2 Area: Ennis Townland: Lifford Map reference: I7

Summary description: End of terrace two-bay three-storey over pasement red and yellow brick Victorian house, c.1865, with ectangular plain bay-window to ground floor and basement and steps to raised ground floor with wrought-iron railings to

basement area, with coach house to rear.

Categories of special interest: Architectural, Setting, Group



⁹ RPS 696-DeValera Library subject to proposed deletion

RPS No.: 706 NIAH No.: 20000008 Structure: House **Date:** 1860-1870 In use as: Offices Additional Use: N/A Historical Use: Residence Rating: Regional

Name: No. 2 Bank Place **NGR:** 133711 ; 177554 Area: Ennis Map: Volume 2 Townland: Lifford Map reference: I7

Summary description: Terraced two-bay three-storey over basement red and yellow brick Victorian house, c.1865, with rectangular plain bay-window to ground floor and basement and steps to raised ground floor with wrought-iron railings to basement rea with coach house to the rear. Categories of special interest: Architectural, Setting, Group



RPS No.: 707 NIAH No.: 20000009 Structure: House **Date:** 1860-1870 In use as: Offices Additional Use: N/A Historical Use: Residence Rating: Regional

Name: No. 3 Bank Place **NGR:** 133706 ; 177557 Area: Ennis Map: Volume 2 Townland: Lifford Map reference: I7

Summary description: Terraced two-bay three-storey over pasement red and yellow brick Victorian house, c.1865, with ectangular plain bay-window to ground floor and basement, and steps to raised ground floor with wrought-iron railings to basement area with coach house to the rear.

Name: Retail Block

Categories of special interest: Architectural, Setting, Group



RPS No.: 708 NIAH No.: 20000010 Structure: House **Date:** 1860-1870 In use as: Offices Additional Use: N/A Historical Use: Residence

Name: No. 4 Bank Place **NGR:** 133700 ; 177562 Area: Ennis Map: Volume 2 Townland: Lifford Map reference: I7

Summary description: End of terrace two-bay three-storey over pasement red and yellow brick Victorian house, c.1865, with ectangular plain bay-window to ground floor and basement and steps to raised ground floor with wrought-iron railings to basement area, with coach-house to rear.

NGR: 133776 ; 177478

Categories of special interest: Architectural, Setting, Group



RPS No.: 709 NIAH No.: 2000015 Structure: Houses **Date:** 1875

Residences

Rating: Regional

Area: Ennis Map: Volume 2 Townland: Clonroad Beg Map reference: I7

Summary description: Terraced multi-bay two-and-three-storey block of commercial buildings, c.1875 with red brick façades In use as: Commercial Additional Use: N/A over shop fronts, with cornices and fascias, c.1920 extending from Historical Use: O'Connell Square to the Allied Irish Bank.

Categories of special interest: Architecture, Group, Materials

Rating: Regional Setting.

RPS No.: 710 NIAH No.: 2000016 Structure: Bank Building **Date:** 1926 In use as: Bank Additional Use: N/A Historical Use: Bank Rating: Regional

NGR: 133750 : 177486 Name: Allied Irish Bank Area: Ennis Map: Volume 2 Map reference: I7 Townland: Clonroad Beg

Summary description: Detached five-bay three-storey bank, built 1926, with arched ground floor openings, advanced end-bays, channelled limestone ground floor façade and panelled brickwork apper floors, carved limestone string-course and detailing.

Categories of special interest: Architectural, Materials, Setting, Personality Association



RPS No.: 711 NIAH No.: 2000017 Structure: Post Office **Date:** 1880-1900 In use as: Post Office Additional Use: Telephone Exchange, Sorting Office Historical Use: Post Office

Rating: Local

Name: Post Office NGR: 133700 ; 177529 Area: Ennis Map: Volume 2 Townland: Lifford Map reference: I7

Summary description: Terraced four-bay two-storey red brick post office, c.1890, with arched window openings. Single-storey red brick extension to right, c.1980, housing telephone exchange and two-storey red brick extension to rear, c.1985, housing offices

Categories of special interest: Architectural, Design, Setting.



Name: St. Columba's Parish RPS No.: 712 **NGR:** 133595 ; 177589 NIAH No.: 2000019 Church Map: Volume 2 Structure: Church Area: Ennis Map reference: I7 **Date:** 1871 Townland: Lifford

In use as: Church Additional Use: N/A Rating: Regional

In use as: Commercial

Additional Use: N/A

Historical Use: Bank

Rating: Regional

Historical Use:

Rating: Regional

Rating: Regional

Historical Use:

Rating: Regional

Residence

Residence

Buildings

Summary description: Detached asymmetrical plan French-Gothic Church, dated 1871, wide nave with polygonal apse, Historical Use: Church equally wide north aisle, bell tower on north side and Gothic entrance porch. Ashlar limestone pyramidal crypt in grounds. Prior to 1871 the Old Friary was used as the Church of Ireland.

Recorded Monument No. CL033-172

Categories of special interest: Architectural, Design, Materials.

Interior, Personality Association



NGR: 133649 ; 177603 RPS No.: 713 Name: Munster Group Office Map: Volume 2 NIAH No.: 2000020 Area: Ennis Structure: Bank Townland: Lifford Map reference: I7 Building **Summary description:** Detached five-bay two-storey **Date:** 1864

basement ashlar limestone Italianate-style bank, built 1864, with later advanced single-storey entrance porch with Gibbsian door surround at central bay, round-headed ground floor windows, egmental headed windows to upper floor with central keystones; later two-storey hip-roofed side entrance extension to right.

Categories of special interest: Architectural, Materials, Setting,

Personality Association



NGR: 133657 ; 177623 RPS No.: 714 Name: No. 6 Bindon Street NIAH No.: 2000022 Map: Volume 2 Area: Ennis Structure: House Townland: Lifford Map reference: I7 Date: 1832 Summary description: End-terrace two-bay four-storey over In use as: Offices Additional Use: N/A

basement red brick Georgian townhouse, built 1832, with pasement area to front with wrought-iron railings and yard to rear at lower garden level. Elaborate door-case under elliptical fanlight. Categories of special interest: Architectural, Materials, Group



RPS No.: 715 Name: No. 5 Bindon Street **NGR:** 133660 ; 177629 **NIAH No.:** 2000023 Map: Volume 2 Area: Ennis Structure: House Townland: Lifford Map reference: I7 **Date:** 1832 Summary description: Terraced two-bay four-storey over In use as: Offices basement red brick Georgian townhouse, built 1832, with Additional Use: N/A basement area to front with wrought-iron railings and yard to rear Historical Use: at lower garden level. Ornate door-case under elliptical fanlight. Residence Categories of special interest: Architectural, Materials, Group



RPS No.: 716 Name: No. 4 Bindon Street NGR: 133662 ; 177636 NIAH No.: 2000024 Map: Volume 2 Area: Ennis Structure: House Townland: Lifford Map reference: I7 **Date:** 1832 Summary description: Terraced two-bay four-storey In use as: Offices basement rendered Georgian townhouse, built 1832, with basement Additional Use: N/A area to front with wrought-iron railings and yard to rear at lower Historical Use: garden level. Stone hood mouldings over windows and ornate Residence loor-case under elliptical fanlight.



Rating: Regional Categories of special interest: Architectural, Design, Group RPS No.: 717 Name: No. 3 Bindon Street **NGR:** 133665 ; 177643 NIAH No.: 2000025 Map: Volume 2 Area: Ennis Structure: House Townland: Lifford Map reference: I7 **Date:** 1832 Summary description: Terraced two-bay four-storey over In use as: Residence basement rendered Georgian townhouse, built 1832, with basement Additional Use: N/A

area to front with wrought-iron railings and yard to rear at lower garden level. Stone hood mouldings over windows and ornate door-case under elliptical fanlight.

Categories of special interest: Architectural, Design, Group



RPS No.: 718
NIAH No.: 2000026
Structure: House
Date: 1834
In use as: Offices
Additional Use: N/A
Historical Use:
Residence
Rating: Regional

Name: No. 2 Bindon Street
Area: Ennis
Map: Volume 2
Map reference: I7

Summary description: Terraced two-bay four-storey over basement red brick Georgian townhouse, built 1834, with basement area to front with wrought-iron railings and yard to rear at lower garden level. Ornate door-case under elliptical fanlight. Categories of special interest: Architectural, Materials, Group



RPS No.: 719
NIAH No.: 2000027
Structure: House
Date: 1835
In use as: Office
Additional Use: N/A
Historical Use:
Residence
Rating: Regional

Name: No. 1/1a Bindon Street
Area: Ennis
Map: Volume 2
Map reference: I7

Summary description: Terraced two-bay four-storey over basement red brick Georgian townhouse, built 1835, with basement area to front with wrought-iron railings and yard to rear at lower garden level. Ground floor and basement bay-window to left with unusual 8 over 8 window. Limestone pedimented doorcase.

Categories of special interest: Architectural, Interior, Group,

Rarity



NIAH No.: 2000028 Structure: House Date: 1832-1840 In use as: Offices Additional Use: N/A Historical Use: Residence

Rating: Regional

RPS No.: 720

Name: No. 7 Bindon Street
Area: Ennis
Map: Volume 2
Map reference: I7

Summary description: End-terrace two-bay three-storey over basement red brick Georgian townhouse, built 1835, with wrought-iron railings to front basement area and rear yard. Ornate door-case

under elliptical fanlight

Categories of special interest: Architectural, Design, Group



RPS No.: 721 NIAH No.: 2000029 Structure: House Date: 1832-1840 In use as: Residence Additional Use: N/A Historical Use: Residence

Rating: Regional

RPS No.: 722

Name: No. 8 Bindon Street
Area: Ennis
Map: Volume 2
Map reference: I7

Summary description: Terraced two-bay three-storey over basement red brick Georgian townhouse, built 1835, with wrought-iron railings to front basement area and rear yard. Ornate door-case

under elliptical fanlight.

Categories of special interest: Architectural, Design, Group



NIAH No.: 2000030 Structure: House Date: 1832-1840 In use as: Offices Additional Use: N/A Historical Use: Residence

Rating: Regional

Name: No. 9 Bindon Street
Area: Ennis
Townland: Lifford

NGR: 133627; 177627
Map: Volume 2
Map reference: I7

Summary description: Terraced two-bay three-storey over basement red brick Georgian townhouse, built 1835, with wroughtiron railings to front basement area and rear yard. Ornate door-case under elliptical fanlight.

Categories of special interest: Architectural, Design, Group



RPS No.: 723
NIAH No.: 2000031
Structure: House
Date: 1832-1840
In use as: Offices
Additional Use: N/A
Historical Use:
Residence
Rating: Regional

Name: No. 10 Bindon Street
Area: Ennis
Map: Volume 2
Map reference: I7

Summary description: Terraced two-bay three-storey over basement red brick Georgian townhouse, built 1835, with wroughtiron railings to front basement area and rear yard. Ornate door-case under elliptical fanlight.

Categories of special interest: Architectural, Design, Group



RPS No.: 724 NIAH No.: 2000032 Structure: House **Date:** 1832-1840 In use as: Offices Additional Use: N/A Historical Use: Residence

Rating: Regional

Historical Use:

In use as: Offices and

Additional Use: N/A

Historical Use:

Boarding School Rating: Local

Residence and

Stores

Residence

Name: No. 11 Bindon Street **NGR:** 133634 ; 177639 Area: Ennis Map: Volume 2 Townland: Lifford Map reference: I7

Summary description: Terraced two-bay three-storey over basement red brick Georgian townhouse, built 1835, with wroughtron railings to front basement area and rear yard. Ornate door-case under elliptical fanlight.

Categories of special interest: Architectural, Design, Group



RPS No.: 725 Name: Bindon House, 12 Bindon NGR: 133637 : 177648 NIAH No.: 2000033 Street Map: Volume 2 Structure: House Area: Ennis Map reference: I7

Date: 1832-1840 Townland: Lifford In use as: Offices Additional Use: N/A

Summary description: End of terrace hip-roofed limestone threebay three-storey over basement building, c.1845, attached to end of red brick Georgian terrace. Plain lintelled limestone door-case. Walled yard to rear.

Rating: Regional Categories of special interest: Architectural, Materials, Setting



RPS No.: 726 Name: County Library HQ (Belle-NGR: 133634; 177703 NIAH No.: 2000334 view House) Map: Volume 2 Area: Ennis Structure: House Map reference: I7 Date: 1810-1830 Townland: Lifford

In use as: County Summary description: Detached three-bay two-storey house with Library HQ wo-storey rear return, c.1820. Coursed limestone rubble-built Additional Use: N/A with brick door and window dressings. Ornate door-case under Historical Use: arched fanlight. Former county surgeon's house, (attached to Residence former 18th century County Infirmary) now County Library Rating: Regional

Categories of special interest: Architectural, Materials, Setting.



RPS No.: 727 Name: Clare Care Offices **NGR:** 133706 ; 177689 NIAH No.: 2000037 Area: Ennis Map: Volume 2 Structure: House Townland: Lifford Map reference: I7 **Date:** 1800-1840

Headquarters.

Summary description: Detached four-bay three-storey rendered building now used as offices, c.1820. Originally called 'Greenlawn", during the 20th century this house was used as accommodation for students attending Colaiste Mhuire, Secondary School.

Categories of special interest: Architectural, Design, Setting.



RPS No.: 728 Name: Clare County Library **NGR:** 133734 ; 177656 NIAH No.: 2000041 Map: Volume 2 Gallery Structure: Church Area: Ennis Map reference: I7

Date: 1850-1860 Townland: Lifford Summary description: Gothic single-cell former Presbyterian **In use as:** Library church, c.1855, remodelled 1975 to house museum and Art Gallery

Additional Use: Gallery. Within the curtilage of the church is "The Manse" former Display Area residence of the rector's family. Now Local Studies Library.

Historical Use: Church Categories of special interest: Architectural, Design, Historical,

Rating: Regional Setting.

In use as: Hostel and

Additional Use: N/A

Historical Use:

Rating: Regional

Gentlemen's Clubhouse

Restaurant



RPS No.: 729 Name: The Rowan Tree NGR: 133843 ; 177660 NIAH No.: 2000050 Area: Ennis Map: Volume 2 Structure: House Map reference: I7 Townland: Clonroad Beg **Date:** 1780-1900

Summary description: Detached multi-bay three-and-two-storey irregular building of three periods, with wings at right angles to main elevation and large mid-nineteenth century bow-ended extension to river. Elaborate ballroom, staircase and windows. Some with internal shutters raised from under the floor. Restored

Categories of special interest: Architectural, Interior, Design.

Rarity, Setting



RPS No.: 730 Name: Maoin Ceoil (Erasmus **NGR:** 133673 ; 177803 NIAH No.: 2000057 Map: Volume 2 House) Structure: School Area: Ennis Map reference: I7 **Date:** 1775 Townland: Lifford In use as: Music Summary description: Detached five-bay three-storey School Additional Use:

basement gabled rendered college, c.1775 with massive chimneystacks, sash windows and three-light door-case to centre. Pediments added to ground floor window heads in 1940s. Entrance door reached by flight of stone steps. Original gates and piers. Erasmus Smith College Categories of special interest: Architectural, Historical, Interior,

Rating: Regional Unique, Rarity

Offices

Historical Use:

In use as: Courthouse

Additional Use: N/A

Historical Use:

Rating: National

Courthouse

RPS No.: 731 Name: Courthouse **NGR:** 133993 ; 177945 NIAH No.: 2000114 Area: Ennis Map: Volume 2 Structure: Courthouse Townland: Lifford Map reference: I7 Date: 1850-1855

Summary description: Detached multi-bay two-storey, square plan courthouse, c.1852, with pedimented ionic hexastyle portico reached by nine steps, surrounded by balustrade, end bays advanced, as are end bays of side elevation to form flanked tower effect. Replaced 17th century Courthouse formerly on O'Connell Square. Beside it stands "The Russian Gun", a cannon from the Crimean War presented to the town in gratitude for the contribution made by Ennis Town men in the war. Courthouse extensively restored 2005.

Categories of special interest: Architecture, Detail, Material,





RPS No.: 732 NIAH No.: 2000136 Structure: Memorial **Date:** 1860-1890 In use as: Monument Additional Use: N/A Historical Use: Monument Rating: Local

Name: Steele's Rock **NGR:** 133911 ; 177823 Area: Ennis Map: Volume 2 Townland: Lifford Map reference: I7

Summary description: Pile of large limestone boulders rising above the flow of the river close to the access steps, with three large painted shields with lion carved on each face. Erected c.1870 to the memory of "Honest Tom" Steele, landlord, inventor, engineer, soldier, author and staunch supporter of Catholic Emancipation. It is said that he spent much time sitting on this rock opposite Abbeyfield – the home of his beloved Miss Crowe. Categories of special interest: Historic, Personality Association



RPS No.: 733 NIAH No.: 2000139 Structure: House **Date:** 1740-1760 In use as: Army Reserve HQ Additional Use: N/A Historical Use: Residence, Police

Name: Abbeyfield House **NGR:** 133923 ; 177780 Area: Ennis Map: Volume 2 Map reference: I7 **Townland:** Clonroad Beg

Summary description: Detached three-bay three-storey Georgian house, c.1750, salient two-storey wing to right c.1820 having three-storey double pitched wings to the rear of the original house. Connecting bay to further three-storey section; two-storey extension c.1900 and outbuildings. Wall-walk over arched gate to left. Original gate-piers.

Barracks, Garda Station Categories of special interest: Architectural, Historical, Rating: Local

Personality Association.



RPS No.: 734 NIAH No.: 2000139 Structure: House **Date:**1860-1890 In use as: Medical Surgery and Residence Additional Use: N/A Historical Use: Residence Rating: Local

NGR: 133914 ; 177708 Name: Abbeyview House Area: Ennis Map: Volume 2 Townland: Clonroad Beg Map reference: I7

Summary description: Three-storey T-shaped Victorian house, 2.1875, with gabled breakfront on left wing and dormer on right.

Categories of special interest: Architectural, Setting



RPS No.: 735 NIAH No.: 2000140 Structure: Bridge **Date:** 1835 In use as: Bridge Additional Use: N/A Historical Use: Bridge Rating: Regional

Name: The Club Bridge **NGR:** 133875 ; 177673 Area: Ennis Map: Volume 2 Townland: Clonroad Beg Map reference: I7

Summary description: Single arch bridge with large rusticated voussoirs, c.1835. Original stone parapet has been replaced by cement piers and metal railing, c.1970. Replaced late medieval stone bridge on same site, shown on 1787 Grand Jury Map. Categories of special interest: Architectural, Technical



RPS No.: 736 NIAH No.: 2000141 Structure: House **Date:** 1550-1890 In use as: Bar and Restaurant

Additional Use: N/A Historical Use: Friary

Refectory and Dormitory Rating: Regional Name: The Cloister **NGR:** 133906 ; 177672 Area: Ennis Map: Volume 2 Townland: Clonroad Beg Map reference: I7

Summary description: Detached multi-bay two-storey former refectory and dormitory, built c.1550, with gable end addressing street, incorporating late medieval fabric of Franciscan Friary. Three-bay two-storey wing to north at slight angle, possibly eighteenth century in date, and having late nineteenth century three-bay single-storey wing. In use as coach factory in 1841. Now in use as restaurant and public house. Pitched 17th century slate roof. Rendered red brick chimneystacks. Ornate mullioned limestone windows on rear gable. Rendered façade with plaster quoins. Extensively renovated 2008 retaining 17th century roof and staircase. Recorded Monument No.: CL0033-082002

Categories of special interest: Architectural, Historical, Interior, Group, Unique, Detail, Archaeological, Materials



RPS No.: 737 NIAH No.: 2000143 Structure: Abbey **Date:** 1240-1820 In use as: Visitor Attraction

Additional Use:N/A **Historical Use:** Friary Church, Library, School and Hospital Rating: National

Name: The Old Friary **NGR:** 133920 ; 177643 Area: Ennis Map: Volume 2 Townland: Clonroad Beg Map reference: I7

Summary description: 13th century Franciscan Friary under care of OPW. National Monument consisting ruins of nave, transept, choir and central tower with later pinnacles. Ruins of cloister, sacristy and adjoining refectory and dormitory building (now restaurant). Nave re-roofed 2011. Built c.1240 by Donnchadh Cairbreach ÓBriain, King of Thomond. Recorded Monument No. CL033-082001

Categories of special interest: Architectural, Archaeological, Setting, Historical, Rarity



RPS No.: 738 NIAH No.: 2000144 Structure: House **Date:** 1658 In use as: Public House

Additional Use: N/A Historical Use:

Residence Rating: Local Name: Cruise's Bar NGR: 133905 ; 177596 Map: Volume 2 Area: Ennis Map reference: I7 Townland: Clonroad Beg

Summary description: Terraced three-bay three-storey house, dated 1658 and partially rebuilt 1994, divided in two, c.1730. New window openings replicate the originals in design and layout. Originally built by John Cruce, merchant. Recorded Monument No.: CL033-082002

Categories of special interest: Architectural, Historic, Setting, Archaeological, Personality Association



Date: 1600-1920 In use as: Hotel/Nightclub Additional Use: N/A Historical Use: Hotel

Rating: Local

building on corner site, with pilastered door-case on corner under wrought-iron balcony. Contains late medieval fabric. Mentioned in Joyce's Ulysses and JP Dunleavy's novels. Recorded Monument No.: CL033-082011

Summary description: End of terrace seven-bay four-storey hotel

Categories of special interest: Architectural, Setting, Historical, Personality Association.



RPS No.: 740 NIAH No.: 2000147 Structure: House Date: 1800-1820 In use as: Offices Additional Use: N/A Historical Use: Residence Rating: Local Name: 46 Abbey Street
Area: Ennis
NGR: 133883; 177637
Map: Volume 2
Map reference: I7

Summary description: End-of-terrace two-bay two-storey rendered house, c.1810, with carriage arch on left to shared courtyard with attached two-storey building. Carriage arch between rendered over. Single-storey flat-roofed office extension to street. Re-rendered 2011. May contain medieval fabric. Categories of special interest: Architectural, Historical, Group



RPS No.: 741
NIAH No.: 2000148
Structure: House
Date: 1780-1810
In use as: Residence
Additional Use: N/A
Historical Use:
Residence
Rating: Local

Name: 44 Abbey Street
Area: Ennis
NGR: 133881; 177621
Map: Volume 2
Map reference: I7

Summary description: Terraced four-bay two-storey Georgian house, c.1790 with ornate columned doorcase and elliptical fanlight over. May contain late medieval fabric. Original wroughtiron railings re-instated later in front garden wall. Remains of 16th century towerhouse in rear return. Contains an interesting concave ceiling over first floor room. Recorded Monument No. CL033-

Categories of special interest: Architectural, Group



RPS No.: 742 NIAH No.: 2000149 Structure: House Date: 1780-1800 In use as: Offices Additional Use: N/A Historical Use: Residence Rating: Local Name: 42 Abbey Street
Area: Ennis
NGR: 133877; 177607
Map: Volume 2
Map reference: I7

Summary description: Terraced three-bay two-storey Georgian house, c.1790 with central doorcase with elliptical fanlight over. Iron railings to front boundary wall. May contain late medieval fabric. Recorded monument no.:CL033-082008

Categories of special interest: Group, Detail, Design



RPS No.: 743
NIAH No.: 2000150
Structure: House
Date: 1700-1750
In use as: Public
House and Restaurant
Additional Use: N/A
Historical Use:

Residence **Rating**: Local Name: 40 Abbey Street
Area: Ennis
Map: Volume 2
Townland: Clonroad Beg
Map reference: 17

Summary description: End-of-terrace three-bay two-and-a-half-storey house, c.1730 with central gablet, sash windows with plaster hood mouldings; traditional style shop front to ground floor.

Extensively renovated in 2002.

Categories of special interest: Architectural, Group, Design



RPS No.: 744
NIAH No.: 2000151
Structure: House
Date: 1600-1650
In use as:
Commercial/Retail
Additional Use: N/A
Historical Use:
Residence
Rating: Regional

Name: 31, 33, 35 Abbey Street Area: Ennis Map: Volume 2
Townland: Clonroad Beg Map reference: I7

Summary description: Terrace of early seventeenth century rendered stone houses with double-diamond Jacobean chimneystack, currently divided into three units, with 19th and 20th century traditional shop fronts. Re-roofed c.1990. Recorded

Monument No.: CL033-082003

Categories of special interest: Architectural, Archaeological,

Historical, Unique, Rarity



RPS No.: 745 NIAH No.: 2000157 Structure: Shop and House

Date: 1750-1770
In use as: Shop
Additional Use: N/A
Historical Use: Shop
and House

Rating: Regional

Name: 19 Abbey Street
Area: Ennis
NGR: 133873; 177512
Map: Volume 2
Map reference: I7

Summary description: Terraced two-bay three-storey house, one pair with No. 17, c.1760, having shop front of late nineteenth century elements; and with inserted chrome lettering c.1940 in shop front, set forward from face building. Wooden sash windows over. Rare art-deco shop front. Renovated 2016.

Categories of special interest: Architectural, Design, Materials,

Group



RPS No.: 746 NIAH No.: 2000158 Structure: Shop and House **Date:** 1750-1770

In use as: Shop Additional Use: N/A Historical Use: Shop

and House Rating: Local Name: 17 Abbey Street **NGR:** 133868 ; 177503 Area: Ennis Map: Volume 2 **Townland:** Clonroad Beg Map reference: I7

Summary description: Terraced three-storey two-bay shop and house c.1760 with arched laneway adjoining with traditional bracketed shop front, renovated late 20th century, wooden sash windows overhead.

Categories of special interest: Architectural, Design, Streetscape



RPS No.: 747 NIAH No.: 2000159 Structure: Façade of Shop and House Date: 1750-1770 In use as: Shop Additional Use: N/A Historical Use: Shop and House

Rating: Local

Name: 13 Abbey Street **NGR:** 133861 ; 177494 Area: Ennis Map: Volume 2 Townland: Clonroad Beg Map reference: I7

Summary description: Façade of five-bay three-storey building, c.1760, with late nineteenth century Italianate plasterwork and ornate window surrounds. Wooden sash windows. Traditional style shop front to ground floor. Extensively renovated late 20th century. Categories of special interest: Architectural, Design, Streetscape



RPS No.: 748 NIAH No.: 2000162 Structure: Shop and

House **Date:** 1750-1770 In use as: Shop Additional Use: N/A Historical Use: Shop

and House Rating: Local

Name: 4 Abbey Street **NGR:** 133842 ; 177479 Map: Volume 2 Area: Ennis Townland: Clonroad Beg Map reference: I7

Summary description: Terraced two-bay three-storey over basement house and shop, c.1760, with traditional shop front to ground floor.

Categories of special interest: Architectural, Streetscape, Design



RPS No.: 749 NIAH No.: 2000163 Structure: Shop and House

Date: 1650-1700 In use as: Shop Additional Use: N/A Historical Use: Shop, House and Courthouse Rating: Regional

Name: 2 Abbey Street NGR: 133837 ; 177475 Map: Volume 2 Area: Ennis Townland: Clonroad Beg Map reference: I7

Summary description: End of terrace four-storey shop and house c.1670, having early twentieth shop front on ground floor with fine quatrefoils in caps of pilasters and residue of former 17th century courthouse, ashlar stonework showing on gable wall. May contain ate medieval fabric. This building and the old courthouse are shown in Turner's painting of "The arrival of the Mail coach" c.1820. Recorded Monument No.: CL033-082012

Categories of special interest: Architectural, Design, Streetscape



RPS No.: 750 NIAH No.: 2000167 Structure: Shop and House

Date: 1770-1800 In use as: Shop Additional Use: N/A **Historical Use:** Shop and House

Name: 6 Abbey Street **NGR:** 133831 ; 177499 Map: Volume 2 Area: Ennis Townland: Clonroad Beg Map reference: I7

Summary description: Terraced two-bay three-storey house, c.1785, with mid-nineteenth century façade including plaster parapet cornice, quoins and window surrounds. Traditional style shop front to ground floor, c.1985.

Categories of special interest: Architectural, Group



RPS No.: 751 NIAH No.: 2000172 Structure: Shop and House

Rating: Local

Date: 1870-1890 In use as: Shop Additional Use: N/A Historical Use: Shop

and House Rating: Local

NGR: 133856 ; 177519 Name: 16 Abbey Street Area: Ennis Map: Volume 2

Townland: Clonroad Beg Map reference: I7

Summary description: Terraced two-bay three-storey shop and house built c.1880 with polychromatic brick facade and early 20^t entury traditional wooden shop front containing cornice, brackets. pilasters and glazing mullions.

Categories of special interest: Architectural, Detail, Streetscape.



RPS No.: 752 NIAH No.: 2000170 Structure: Shop and House

Date: 1750-1800 In use as: Shop Additional Use: N/A

Historical Use: Shop

and House Rating: Local Name: 12 Abbey Street **NGR:** 133845 ; 177511 Area: Ennis Map: Volume 2

Townland: Clonroad Beg Map reference: I7 Summary description: Terraced two-bay three-storey house,

c.1775, with mid nineteenth century alterations to façade, ground

floor refurbished with traditional style shop front, c.1990. Categories of special interest: Architecture, Streetscape



RPS No.: 753 NIAH No.: 2000173 Structure: House and

Shop **Date:** 1840-1880 In use as: Public

House and Restaurant Additional Use: N/A Historical Use: Shop and House Rating: Local

Name: 18 Abbey Street **NGR:** 133860 ; 177525 Area: Ennis Map: Volume 2 Townland: Clonroad Beg Map reference: I7

Summary description: End of terrace two-bay three-storey red brick corner building, c.1860, with inset chamfered corner and early twentieth century ornate, timber shop front. Wooden sash windows over.

Categories of special interest: Architectural, Design, Streetscape



RPS No.: 754 NIAH No.: 2000177 Structure: Shop and

House

Date: 1850-1870 In use as: Shop Additional Use: N/A Historical Use: Shop and House

Rating: Local

Name: 28 Abbey Street Area: Ennis

Map: Volume 2 Map reference: I7 **Townland:** Clonroad Beg

Summary description: Terraced two-bay two-storey shop and house, c.1860, with simple early 20th century shop front. Sash windows over.

NGR: 133872 ; 177548

Categories of special interest: Group, Design



RPS No.: 755 NIAH No.: 2000203 Structure: Church **Date:** 1884-1888

In use as: Church Additional Use: N/A

Rating: Regional

Name: Our Lady's Franciscan **NGR:** 133946 ; 177495 Church Map: Volume 2 Map reference: I7 Area: Ennis Townland: Clonroad Beg

Summary description: Detached T-shaped plan church, c. 1885, with tower on west side, connected to Friary by arcade of lancet Historical Use: Church windows with carved label stops, main entrance to north echoed in smaller scale in side entrances. This church and friary replaced Franciscan Houses at Friary Lane and Lysaght's Lane during Penal times which in turn replaced the 13th century Friary on Abbey

Categories of special interest: Architectural, Detail, Materials,

Street.



RPS No.: 756 NIAH No.: 2000204 Structure: Friary **Date:** 1870-1880 In use as: Friary Additional Use: N/A Historical Use: Friary Rating: Regional

Name: The Friary NGR: 133928 ; 177477 Map: Volume 2 Area: Ennis Townland: Clonroad Beg Map reference: I7

Multi-bay description: three-storey Summary limestone L-shaped plan Friary adjoining Franciscan church to north, built 1877. Possibly incorporating parts of the 18th century Willow Bank House.

Categories of special interest: Architectural, Materials, Group



RPS No.: 757 NIAH No.: 2000227 Structure: House **Date:** 1740-1780 In use as: Residence Additional Use: N/A Historical Use: Residence Rating: Local

Name: Stamer Park NGR: 134017 ; 177607 Area: Ennis Map: Volume 2 Townland: Clonroad Beg Map reference: I7

Summary description: Detached three-bay two-storey stone house c.1760, with two-storey single-bay advanced central breakfront, blocking course over with lower two-storey return to rear. This house has many historical associations to the 1798 rebellion, Lords Mayor of Dublin, Napoleon Bonaparte etc. Recorded Monument No.: CL033-082017

Categories of special interest: Architectural, Historical, Design,

Personality Association.



Name: 7 O'Connell Street	NGR: 133819 ; 177421	
Area: Ennis	Map: Volume 2	
Townland: Clonroad Beg	Map reference: I7	
Summary description: Terrace	d two-bay four-storey house	
c.1770, a pair with house to left wi	ith residue of original door case	
to separate side entrance to upper	floors and traditional style shop	
front c.1930. May contain late medieval fabric.		
Categories of special interest: Architectural, Group, Detail		
Name: Memorial Plaque	NGR: 133789 ; 177404	
Area: Ennis	Map: Volume 2	
Townland: Clonroad Beg	Map reference: I7	
Summary description: Two-bay two-storey building, c.1875,		
possibly incorporating earlier fabric in use as store room; plaque		
possibly incorporating earlier fabri	ic in use as store room; plaque	
possibly incorporating earlier fabri on wall in Gaelic translates "Pr		
	ay for the Souls of the poor	
on wall in Gaelic translates "Pr	ay for the Souls of the poor cred Ministry here, where they	
on wall in Gaelic translates "Pr Brothers who carried out their Sa	ay for the Souls of the poor cred Ministry here, where they the Penal Laws". The plaque	
on wall in Gaelic translates "Pr Brothers who carried out their Sa- received shelter in the time of	ay for the Souls of the poor cred Ministry here, where they the Penal Laws". The plaque rs who served the Catholic poor	
	Area: Ennis Townland: Clonroad Beg Summary description: Terrace c.1770, a pair with house to left wito separate side entrance to upper ifront c.1930. May contain late med Categories of special interest: Are Name: Memorial Plaque Area: Ennis Townland: Clonroad Beg	





RPS No.: 760	Name: 4 Chapel Lane	NGR: 133746 ; 177399
NIAH No.: 2000287	Area: Ennis	Map: Volume 2
Structure: Shop and	Townland: Clonroad Beg	Map reference: I7
House	Summary description: Terraced	single-bay three-storey house,
Date: 1700-1750	c.1725, one of a pair with house	to left, having retail outlet on
In use as: Shop	ground floor with early twentieth	
Additional Use: N/A	this Lane was built between 1600 a	
Historical Use: Shop	Categories of special interest: Architectural, Group	
and House	g	
Rating: Regional		



RPS No.: 761	Name: J. Casey	NGR: 133736 ; 177407
NIAH No.: 200289	Area: Ennis	Map: Volume 2
Structure: House	Townland: Clonroad Beg	Map reference: I7
Date: 1720-1740	Summary description: One of a	pair of terraced two-bay three-
In use as: Shop	storey buildings, c.1730, upper	floors derelict, shop front in
A 3 30.0 3 TT 3 T/A	ground floor, c.1975.	•
Historical Use: Shop	Categories of special interest: Architectural, Group	
and House	2	•
Rating: Local		



RPS No.: 762	Name: Clune's	NGR: 133735 ; 177412
NIAH No.: 2000290	Area: Ennis	Map: Volume 2
Structure: Shop and	Townland: Clonroad Beg	Map reference: I7
House	Summary description: One of a	pair of terraced two-bay three-
Date: 1720-1740	storey buildings, c.1730, upper flo	oors derelict, simple shop front
In use as: Shop	in ground floor, c.1850. May conta	
Additional Use: N/A	Categories of special interest: Arc	chitectural, Group
Historical Use: Shop		•
and House		
Rating: Local		



RPS No.: 763 NIAH No.: 2000291

Structure: House and

Shop

Date: 1580-1620 In use as: Residence Additional Use: N/A Historical Use:

Residence/Commercial Rating: Regional

Name: 18 Parnell Street NGR: 133735 ; 177417 Area: Ennis Map: Volume 2 Townland: Clonroad Beg Map reference: I7

Summary description: End of terrace two-bay two-storey house with dormer attic, c.1600 with c.1900 shop front to ground floor and separate side entrance off Chapel Lane at rear of gable wall; severely bowed gable wall carrying massive triple diamond Jacobean, stone chimneystack of late 16th or early 17th century, was rebuilt in 2012. Many of the buildings in this street contain late medieval fabric. This house is reputed to have been the Catholic Bishop's Palace during the 18th century and early home of the opera singer Harriet Smithson, wife of French composer Hector Berlioz. In Nov. 2011 the gable was carefully dismantled for reconstruction revealing unique half-timbered internal walls Restored 2012. Recorded Monument No.: CL033-082005

Categories of special interest: Architectural, Archaeological.

Personality Association, Group, Rarity



RPS No.: 764 NIAH No.: 2000294 Structure: Shop and House

Date: 1600-1925 In use as: Shop Additional Use: N/A Historical Use: Shop

and House Rating: Local

Name: 24-26 Parnell Street **NGR:** 133718 ; 177415 Area: Ennis Map: Volume 2 Townland: Clonroad Beg Map reference: I7

Summary description: Originally a pair of terraced single-bay three-storey houses, c.1600, united c.1925, with traditional style shop front, c.1925, having residential accommodation over; stone chimneystack of early seventeenth century pattern indicating remnants of earlier fabric. Wooden shop front repaired 2011

Categories of special interest: Architectural, Interior, Group,

NGR: 133713 ; 177450

Map: Volume 2

Unique, Rarity



RPS No.: 765 NIAH No.: N/A

Hangers **Date:** 1600-1650

In use as: Ornamental Additional Use: N/A **Historical Use:** Stone

Door Hangers Rating: Local Name: Stone door-hanging eyes

Area: Ennis Structure: Stone Door Townland: Clonroad Beg

Map reference: I7 Summary description: Pair of late medieval stone door-hanging eyes on each side of door arch, indicating that Barrett's Lane dates from the 17th century or earlier. These stone eyes are rarely found in buildings constructed later than 1650.

Categories of special interest: Detail, Historical, Archaeological



RPS No.: 766 NIAH No.: 2000337 Structure: Shop and

House Date: 1600-1920 In use as: Shop Additional Use: N/A Historical Use: Shop

and House Rating: Local

NGR: 133785 ; 177449 Name: 2 High Street Area: Ennis Map: Volume 2 Townland: Clonroad Beg Map reference: I7

Summary description: Terraced two-bay three-storey over basement building, extensively rebuilt c.2005. Rear return contained 17th century stone window (displayed within). Also vestiges of former dormer window in attic. May contain earlier fabric, c.1600, traditional shop front c.1920 to ground floor.

Categories of special interest: Group



RPS No.: 767 NIAH No.: 2000340 Structure: Shop and House

Date: 1840-1880 In use as: Shop Additional Use: N/A Historical Use: Bank

Rating: Regional

Name: (Former) Irish Nationwide NGR: 133800 ; 177457 Map: Volume 2 Building Area: Ennis Map reference: I7

Townland: Clonroad Beg

Corner Summary description: multi-bay polychromatic brick building c.1860, renovated c.1930, with shop fronts to ground floor. These buildings were constructed to face a new street created to address the new Carroll's Bridge over the Fergus, c.1855.

Categories of special interest: Group, Design, Materials



RPS No.: 768 NIAH No.: 2000353 Structure: River Walls Area: Ennis Date: 1830-1840

Name: River Walls, Newbridge Road/Abbeyview

NGR: 133881 ; 177742 Map: Volume 2 Map reference: I7

In use as: River Walls Additional Use: N/A Historical Use: River

Walls

Wall

Rating: Local

Townland: Clonroad Beg

Summary description: Coursed ashlar limestone riverbank walls to banks of River Fergus, dated 1835. Incorporating limestone steps and former opening at Steele's Rock. Restored 2013. Categories of special interest: Architectural, Materials, Setting



RPS No.: 769 NIAH No.: 2000423 Structure: Stone Wall Date: 1830-1840 In use as: Stone Wall Additional Use: N/A Historical Use: Stone

Name: Carpark Wall, Bindon NGR: 133648 ; 177669 Street/Mill Road Map: Volume 2 Area: Ennis Map reference: I7 Townland: Lifford

Summary description: Section of rubble limestone retaining wall, c.1830, possibly incorporating fabric of earlier buildings with castellated top and various brick arched openings below; partially blocked up, c.1900. This site was substantially raised c.1830 to Rating: Regional provide basements for new Georgian houses on Bindon St. The ppenings likely give access to former cellars under the street.

Categories of special interest: Detail, Design



RPS No.: 770 NIAH No.: 2000290 Structure: Shop and House

Name: 9 Chapel Lane Area: Ennis Townland: Clonroad Beg

Map: Volume 2 Map reference: I7

NGR: 133729 ; 177370

Date: 1760-1780 In use as: Shop Additional Use: N/A Historical Use: Shop and House Rating: Local

Summary description: One of a pair of terraced single-bay threestorey houses, c.1775, with modern ground floor shop front having ender quoins above.

Categories of special interest: Architectural, Group, Streetscape



RPS No.: 771 NIAH No.: 20001035 Structure: Church **Date:** 1735-1775 Centre

Name: Community Centre NGR: 133750 ; 177383 Map: Volume 2 Area: Ennis Townland: Clonroad Beg Map reference: I7

Summary description: Terraced double-height L-shaped former **In use as:** Community parn church founded, c.1735, partially rebuilt, c.1790, in use until 1842, now used as community hall. Limestone gable with date Additional Use: N/A plaques facing Chapel Lane. Refurbished, c.1980. This was one of Historical Use: Penal he first urban Catholic churches built after the enactment of the Chapel penal laws of 1695. It was no longer required for religious worship Rating: Regional

after the building of the Cathedral, c.1842 Categories of special interest: Architectural, Cultural, Historical



RPS No.: 772 NIAH No.: N/A Structure: Shop and House

Name: 6 Chapel Lane

NGR: 133739 ; 177362 Area: Ennis Map: Volume 2 **Townland:** Clonroad Beg Map reference: I7 Summary description: Terraced two-bay two-storey house,

Date: 1750-1800 In use as: Shop Additional Use: N/A Historical Use: Shop

c.1775, with Victorian windows and late nineteenth century shop front.

and House Rating: Local Categories of special interest: Architectural, Group



RPS No.: 773 NIAH No.: 20001060 Structure: House **Date:** 1780-1820

In use as: Public

House

Name: 25 O'Connell Street **NGR:** 133816 ; 177355 Map: Volume 2 Area: Ennis Townland: Clonroad Beg Map reference: I7

Summary description: Terraced four-bay three-storey house and pub, c.1800, having ornate plaster architraves to openings, c.1875 and ground floor pub front, c.1900, to public house on the left and separate residential entrance to right.

Additional Use: N/A Historical Use: Public

Categories of special interest: Architectural, Group, Vernacular,

House, Shop and House Detail, Design

Rating: Local



RPS No.: 774 NIAH No.: 20001061 Structure: Shop and House **Date:** 1780-1820 In use as: Shop Additional Use: N/A Historical Use: Shop and House Rating: Local

Name: 23 O'Connell Street **NGR:** 133817 : 177370 Map: Volume 2 Area: Ennis Townland: Clonroad Beg Map reference: I7

Summary description: Terraced four-bay three-storey house, e.1800, a pair with house to left, with plain plastered façade and modern shop front at ground level, c.1980. Formerly Moran's Drapery.

Categories of special interest: Architectural, Group



RPS No.: 775 NIAH No.: 20001062 Structure: Shop and House Date: 1925-1930

Additional Use: N/A

Historical Use: Shop

In use as: Shop

and House

Rating: Local

Area: Ennis Townland: Clonroad Beg

Name: 19-21 O'Connell Street

NGR: 133819 ; 177379 Map: Volume 2 Map reference: I7

Summary description: Terraced two-bay two-storey retail outlet, c.1927 with original victuallers shop on ground floor and side entrance to living accommodation over, having pair of faceted pow-fronted oriel windows; shop front refurbished c.1980 Interesting victualler's porcelain tiles behind dry lining.

Categories of special interest: Architectural, Detail



RPS No.: 776 NIAH No.: 20001066

Structure: Chapel **Date:** 1895

In use as: Hotel Bar and Function Room Additional Use: N/A

Rating: Regional

NGR: 133898 ; 177392 Name: Temple Gate Hotel Area: Ennis Map: Volume 2 Map reference: I7 Townland: Clonroad Beg

Summary description: Double-height former Gothic Revival church, c.1895, originally part of convent, renovated as hotel entrance lobbies and function room, with some original interior

eatures retained.

Historical Use: Church Categories of special interest: Architectural, Interior, Group



RPS No.: 777 **NIAH No.:** 20001073 Structure: Gateway

Arch **Date:** 1760-1780 In use as: Gateway Additional Use: N/A

Historical Use: Gateway Rating: Local

Name: Ouinn's Bow Archway **NGR:** 133833 : 177372 Area: Ennis Map: Volume 2

Map reference: I7 Townland: Clonroad Beg

Summary description: Gateway arch, c.1780, having triple keystone and Gibbsian-style stone details to depressed, three centered arch resting on rusticated stone piers surmounted by low

Categories of special interest: Architectural



RPS No.: 778 NIAH No.: 20001075 Structure: Shop and

House

Date: 1600-1650 In use as: Public House and Restaurant Additional Use: N/A Historical Use: Shop

and House Rating: Regional

Name: 24 O'Connell Street NGR: 133850 ; 177362 Area: Ennis Map: Volume 2 Townland: Clonroad Beg Map reference: I7

Summary description: Formerly a five-bay two-storey building with dormer attics, now divided from neighbour to right, probably early 17th century. Façade re-modelled in late 19th century with subsequent renovations and late nineteenth century two-storey extensions along laneway to right. The partially hidden Jacobean double-diamond chimney on adjoining building helps date this pair of buildings to the late 16th or early 17th centuries.

Categories of special interest: Architectural, Interior, Group



RPS No.: 779 NIAH No.: 20001076 Structure: Shop and House

Date: 1600-1650 In use as: Shop Additional Use: N/A Historical Use: Shop and House

Rating: Regional

Name: 26 O'Connell Street NGR: 133842 ; 177354 Map: Volume 2 Area: Ennis Map reference: I7 Townland: Clonroad Beg

Summary description: Formerly a five-bay two-storey building with dormer attics, now divided from neighbour to left early 17th century, with late 19th century façade, re-modelled in late 19th century with subsequent renovations and Jacobean chimney endered. The partially hidden Jacobean double-diamond chimney on the gable helps date this pair of buildings to the late 16th or early 17th centuries.

Categories of special interest: Architectural, Group



RPS No.: 780 NIAH No.: 20001094 Structure: House **Date:** 1760-1780 In use as: Hotel Additional Use: N/A Historical Use: Hotel Rating: Regional

Rating: National

Historical Use: Presbytery Rating: Regional

Residence and Commercial Rating: Local

and House Rating: Local Name: The Old Ground Hotel **NGR:** 133807 ; 177229 Area: Ennis Map: Volume 2 Townland: Clonroad Beg Map reference: I7

Summary description: End of terrace, three-storey multi-bay 18th century town house, part of complex of Late Medieval, 17th, 18th, and 19th century two and three-storey buildings incorporating parts of former Town East Gate, complete late medieval towerhouse and former late medieval gaol, 18th century town house and former Town Hall. Partly in use as hotel since late 18th century. Recorded

Monument no.: CL033-082007

Categories of special interest: Architectural, Historical, Group,

Detail




Name: Cathedral of Saints Peter NGR: 133796 ; 177175 RPS No.: 781 NIAH No.: 20001095 and Paul Map: Volume 2 Structure: Cathedral Area: Ennis Map reference: I7 **Date:** 1831-1842 Townland: Clonroad Beg In use as: Church Summary description: T-shaped plan diocesan Cathedral Additional Use: N/A designed by Dominic Madden, built 1831-1842, with spire and

Historical Use: Church porches added in 1871 to designs by J.J McCarthy. Replaced Ennis RC chapel in Chapel Lane, built 1735.

Categories of special interest: Architectural, Interior, Personality

Association, Detail, Design



RPS No.: 782 Name: Parochial House **NGR:** 133821 ; 177125 NIAH No.: 20001096 Area: Ennis Map: Volume 2 **Structure:** Presbytery **Townland:** Clonroad Beg Map reference: I7 **Date:** 1870-1890 Summary description: Detached red brick two-storey multi-bay In use as: Parochial presbytery, c.1880, having yellow brick string courses and House

dressings; four-bay single-storey L-shaped plan extension to rear Additional Use: Parish houses parish office. Office

Categories of special interest: Architectural, Design, Setting



RPS No.: 783 Name: 70 Upper O'Connell Street NGR: 133757; 177137 Map: Volume 2 NIAH No.: 20001101 Area: Ennis Map reference: I7 Structure: Shop and Townland: Clonroad Beg House Summary description: Terraced six-bay two-storey public house, **Date:** 1880-1900 c.1890, with decorative plasterwork, architraves to openings In use as: Public c.1930, and former carriageway to left. House Categories of special interest: Group, Vernacular, Detail, Design Additional Use: N/A Historical Use:



RPS No.: 784 Name: 57 O'Connell Street **NGR:** 133790 ; 177263 NIAH No.: 20001120 Area: Ennis Map: Volume 2 Structure: Shop and Townland: Clonroad Beg Map reference: I7 House Summary description: Façade of terraced three-bay two-storey **Date:** 1750-1770 building, c.1760, with rubble-limestone stone wall and new shop In use as: Shop front. Totally refurbished internally in 1995. Additional Use: N/A Categories of special interest: Architectural, Material, Group Historical Use: Shop

RPS No.: 785 NIAH No.: 20001122 Structure: Shop and House **Date:** 1750-1770

In use as: Shop Additional Use: N/A Historical Use: Shop

and House Rating: Local

Name: 51 O'Connell Street NGR: 133798 ; 177281 Area: Ennis Map: Volume 2 Townland: Clonroad Beg Map reference: I7

Summary description: Terraced three-bay three-storey building, c.1760, with stone facade; with early 20th century shop front, enovated c.1985.

Categories of special interest: Architectural, Materials, Group



RPS No.: 786 NIAH No.: 20001129 Structure: Shop and

House **Date:** 1800-1840 In use as: Shop Additional Use: N/A Historical Use: Shop and House

Name: 39 O'Connell Street NGR: 133810 ; 177312 Area: Ennis Map: Volume 2 Townland: Clonroad Beg Map reference: I7

Summary description: Terraced two-bay two-storey house, c.1820, with dormer attic, late 19th century plasterwork to front wall and 20th century shop front; minor renovations c.1980.

Categories of special interest: Detail, Group.



RPS No.: 787 NIAH No.: N/A Structure: Dove-cote Date: 1750-1800

Rating: Local

In use as: Not in use Additional Use: N/A Historical Use: Dove-

cote Rating: Local Name: Dove-cote, Lower Market **NGR:** 133804 ; 177319 Map: Volume 2 Street Map reference: I7 Area: Ennis

Townland: Clonroad Beg

Summary description: Stone segmental-head arch, c.1770, recently plastered with rectangular opening over centre of arch; south-side of arch has five tiers of red brick forming three pigeon holes in each tier. Used as nest for pigeons to supply eggs and

Categories of special interest: Unique, Rarity



RPS No.: 788 NIAH No.: 20001170 Structure: House **Date:** 1860-1880 In use as: Commercial Additional Use: N/A

Historical Use: Shop and House

Rating: Local

NGR: 133741 ; 177099 Name: Darcy's Corner Map: Volume 2 Area: Ennis Townland: Clonroad Beg Map reference: I7

Summary description: Detached four-bay two-storey shop and house on corner site, c.1870, with late 19th century plasterwork and early 20th century shop front; Commercial on ground floor with office accommodation on first floor, two-storey return at rear with separate entrance. Formerly Darcy's Pub and house.

Categories of special interest: Architectural, Design, Detail



RPS No.: 789 NIAH No.: 20001220 Structure: Ballroom **Date:** 1950

In use as: Commercial Additional Use: N/A Historical Use: Dance Hall

Rating: Regional

NGR: 133947 ; 177089 Name: Station Road Map: Volume 2 Area: Ennis Townland: Clonroad Beg Map reference: I7

Summary description: Multi-bay two-storey former dance hall, built 1950, converted to furniture showrooms, with traditional style shop front c.1990; galleried dance hall intact as example of 1950 Ballroom of Romance. Part of 19th century Gaol walls (1815) ncorporated into wall fabric of ballroom.

Categories of special interest: Architectural, Technical,

Personality Association, Design, Detail.

Name: Bronze Sculpture

Area: Ennis



RPS No.: 790 NIAH No.: 200001255 Structure: Sculpture **Date:** 1970-1980 In use as: Sculpture Additional Use: N/A Historical Use: Sculpture

Rating: Local

Townland: Clonroad More Map reference: I7 Summary description: Small three-faced bronze unsigned culpture, c.1975, set on ashlar plinth, inspired by Percy French, 9th century song writer. Located at entrance to Ennis Railway Station.

Categories of special interest: Material, Detail, Design



NGR: 134250 ; 176998

Map: Volume 2

RPS No.: 791 NIAH No.: 20001257 Structure: Footbridge Date: 1860-1870 In use as: Footbridge Additional Use: N/A Historical Use: Footbridge

Rating: Local

Name: Iron Footbridge
Area: Ennis
NGR: 134330; 176890
Map: Volume 2
Map reference: I7

Summary description: Iron footbridge over double railway, supported on cast-iron columns having foliate capitals and open cast-iron steps, c.1865 located at Ennis Railway and Bus Station.

Categories of special interest: Detail, Design



RPS No.: 792 NIAH No.: 20001258 Structure: Warehouse Date: 1860-1870 In use as: Warehouse Additional Use: N/A Historical Use:

Warehouse and Engine

Shed

Rating: Local

Name: Stone Warehouse
Area: Ennis
NGR: 134340 ; 176905
Map: Volume 2
Map reference: I7

Summary description: Six-bay single-storey ashlar stone warehouse, c.1865, with extension to north, c.1930, and attached office building c.1950 located at Ennis Railway and Bus Station. Categories of special interest: Group, Materials, Technical



RPS No.: 793
NIAH No.: 20001259
Structure: Water
Column
Date: 1871
In use as: Water
column
Additional Use: N/A

Historical Use: Water supply to steam locomotives Rating: Local Name: Cast-Iron Water Column
Area: Ennis
Townland: Clonroad More
Summary description: Cast-iron water column, erected 1871

located at Ennis Railway and Bus Station.

Categories of special interest: Historical, Technical, Detail/

Design



RPS No.: 794 NIAH No.: 20001260 Structure: Railway

Name: Railway Station
Area: Ennis
Townland: Clonroad More

NGR: 134328; 176853
Map: Volume 2
Map reference: I7

Station
Date: 1860-1870
In use as: Railway
Station

Summary description: Single-storey railway station, c.1860, with station masters two-storey house attached to south end and storeroom, c.1890, placed at junction of station and house, located at Ennis Railway and Bus Station.

Additional Use: N/A Historical Use: Railway Station

Rating: Local

Categories of special interest: Architectural, Historical, Group



RPS No.: 795 NIAH No.: 20001387 Structure: Graveyard Date: 1860-1870 In use as: Graveyard Additional Use: N/A Historical Use: Graveyard Name: Mercy Convent Cemetery
Area: Ennis
Map: Volume 2
Map reference: I7

Summary description: Convent graveyard surrounded by limestone piers and cast-iron railings set on limestone plinth wall, c.1865. Cast-iron crosses as grave markers.

Categories of special interest: Historical, Cultural



RPS No.: 796 NIAH No.: 20001389 Structure: Public House

Rating: Regional

Name: Old Ground Bar
Area: Ennis
NGR: 133783; 177219
Map: Volume 2
Map reference: I7

Date: 1890-1910 In use as: Public House and Restaurant Additional Use: N/A Historical Use: Town

Gate

Summary description: Terraced three-bay two-storey commercial premises, c.1900, now part of hotel bar incorporates 16th, 17th and 18th fabric. Part of complex of late medieval and 16th, 18th and 19th century two and three-storey buildings incorporating parts of former town east gate, complete late medieval towerhouse and former late medieval gaol, 18th century town house and former Town Hall. Recorded Monument No.: CL033-082007

Rating: Regional Categories of special interest: Architectural, Archaeological,

Design



RPS No.: 797 NIAH No.: 20001390 Structure: Town Hall **Date:** 1550-1860 In use as: Restaurant Additional Use: N/A Historical Use: County

Gaol, Town Hall.

Cinema

Rating: Regional

Additional Use:

Administration

Rating: National

Historical Use: Town

Additional Use: N/A Historical Use: Nurse's Home Rating: Regional

Historical Use:

Historical Use: Chapel Rating: Regional

Hospital Rating: Regional

Kitchen

Building

NGR: 133804 ; 177258 Name: Town Hall Restaurant Area: Ennis Map: Volume 2 Townland: Clonroad Beg Map reference: I7

Summary description: Five-bay two-storey former county Gaol, c.1590 and Town Hall, c.1850, now in use as hotel restaurant, incorporating parts of flanking wall to former East Gate of Ennis Town. Gaol doorway extant. Recorded Monument No.: CL033-

082007

Categories of special interest: Architectural, Archaeological,

Design, Streetscape



RPS No.: 798 Name: Old Ground Hotel NGR: 133824 ; 177241 NIAH No.: 20001391 Area: Ennis Map: Volume 2 Structure: Townland: Clonroad Beg Map reference: I7 Towerhouse Summary description: Former three-or-four-storey Towerhouse, **Date:** 1550-1650 with stone vaults over ground and first floors, adjoining the former In use as: Hotel

Late Medieval town gaol, c.1590, and town East Gate. Probably incorporating fabric of earlier buildings, now part of hotel complex. Contains Fireplace 1553 taken from the stair tower of Learnaneh Castle in the early 20th century. Recorded Monument

No.: CL033-082007

Categories of special interest: Architectural, Archaeological,

Historical



RPS No.: 799 Name: County Hospital Nurses' **NGR:** 133777 ; 178142 NIAH No.: 20002017 Home Map: Volume 2 Structure: Nurses Area: Ennis Map reference: I7 Home Townland: Lifford

Date: 1935-1940 Summary description: Two-storey nurses' home c.1940, having In use as: Hospital three-bay central breakfront with stepped pediment and lower Administration single-bay extension to rear.

Building

Categories of special interest: Architectural, Group.



RPS No.: 800 Name: County Hospital NGR: 133806 ; 178207 NIAH No.: 20002018 Area: Ennis Map: Volume 2 Structure: Hospital Townland: Lifford Map reference: I7 **Date:** 1935-1940 Summary description: Detached two-storey County Hospital,

In use as: Hospital c.1940, on U-shaped plan having five-bay three-storey central

Additional Use: N/A entrance and further extensions to rear.

Categories of special interest: Architectural, Group



RPS No.: 801 Name: County Hospital Chapel NGR: 133796 ; 178221 NIAH No.: 20002019 Map: Volume 2 Area: Ennis Structure: Chapel Townland: Lifford Map reference: I7 **Date:** 1935-1940 Summary description: Single-storey chapel to rear of County In use as: Not in use Hospital, c. 1940. Additional Use: N/A Categories of special interest: Architectural, Group



RPS No.: 802 NIAH No.: 20002020 Structure: Hospital Building Date: 1935-1940 In use as: Outbuildings/Stores/

Additional Use: N/A Historical Use: Hospital Buildings Rating: Regional

Laboratory

Name: County Hospital Ancillary
Buildings
Map: Volume 2
Area: Ennis
Townland: Lifford

NGR: 133761; 178238
Map: Volume 2
Map reference: I7

Summary description: Single-storey hospital ancillary building and boiler house, c.1940, with six-bay two-storey extension added

to south-west, c. 1960.

Categories of special interest: Architectural, Group



RPS No.: 803 NIAH No.: 20002022 Structure: Mortuary Building Date: 1935-1940 In use as: Offices

Additional Use: N/A Historical Use: Mortuary Rating: Regional Name: County Hospital Mortuary
Area: Ennis
Map: Volume 2
Map reference: I7

Summary description: Single-storey mortuary, c.1940, with

blind advanced end bays to either side of entrance.

Categories of special interest: Architectural, Group



RPS No.: 804 NIAH No.: 20002075 Structure: Hospital Date: 1840-1842 In use as: Hospital Unit Name: St. Senan's Unit
St. Joseph's Hospital
Area: Ennis
Townland: Lifford

NGR: 134167; 178407
Map: Volume 2
Map reference: I7

Unit
Additional Use: N/A
Historical Use: Fever
Hospital of Workhouse
Rating: Local

Summary description: Surviving single-storey section of former Fever Hospital, formerly Ennis Union Workhouse, c.1841; now housing special care services, with single-storey extension to front and connecting entrance bay, c.1980. This building and some boundary walls are the only surviving vestiges of the Ennis Union Workhouse. Demolished c.1970.

Categories of special interest: Architectural, Historical



RPS No.: 805
NIAH No.: 20002078
Structure: House
Date: 1860-1890
In use as: Residence
Additional Use: N/A
Historical Use:
Residence
Condition: Good

Area: Ennis

Townland: Lifford

Map reference: I7

Summary description: Detached two-storey L-shaped plan
Victorian house, c.1875, with later porch extension to front, and

NGR: 134208 ; 178130

NGR: 134396 ; 178511

single-storey extension to side.

Categories of special interest: Architectural, Design

Name: Gleneagles

RPS No.: 806
NIAH No.: 20002120
Structure: Graveyard
Date: 1829-1839
In use as: Not in use
Additional Use: N/A
Historical Use:
Graveyard

Rating: Local

Rating: Local

Name: Graveyard, St. Senan's
Road
Area: Ennis
Townland: Lifford

NGR: 134193; 178504
Map: Volume 2
Map reference: I7

Summary description: Disused graveyard, c.1835, surrounded by low rubble stone wall with ashlar lancet arched entrance; stile inserted in archway at unknown date. Some burials of mid 19th century and remains of stone vault.

Categories of special interest: Historical, Cultural

Name: Corravorrin Graveyard



RPS No.: 807
NIAH No.: 20002122
Structure: Graveyard
Date: Medieval
In use as: Graveyard
Additional Use: N/A
Historical Use:
Graveyard

Rating: Local

Area: Ennis

Townland: Lifford

Map: Volume 2

Map reference: I7

Summary description: Medieval graveyard surrounded by rubble stone wall, still in use; gravestones date from mid-to-late 19th

century with other smaller stones partly buried or fallen. Recorded Monument No.: CL033-084

Categories of special interest: Historical, Cultural



RPS No.: 808 NIAH No.: 20002153 Structure: Piers and Gates **Date:** c. 1870

In use as: Piers and

Gates Additional Use: N/A

Historical Use: Piers and Gates Rating: Local

Name: Gleneagles **NGR:** 134198 ; 178144 Area: Ennis Map: Volume 2 Townland: Lifford Map reference: I7

Summary description: Piers and gates at Gleneagles House. Categories of special interest: Historical, Detail, Design



RPS No.: 809 Name: Knockanoura Castle NIAH No.: 20003065 Remains Map: Volume 2 Structure: Castle Site Area: Ennis Map reference: I7

Townland: Knockanoura **Date:** 1400-1600 In use as: Not Summary description: Vestiges of former house or castle, dating

inhabited between 1400-1600

Additional Use: N/A Historical Use:

Rating: Local

RPS No.: 810

Date: 1870-2009

NIAH No.: 20004006

NGR: 134897 ; 178467

Categories of special interest: Archaeological, Historical

Residence

Name: River Wall, Wood Quay NGR: 133661 ; 177467 Area: Ennis Map: Volume 2 Structure: River Wall Townland: Cloghleagh Map reference: I7

Summary description: Wall of riverbank with limestone coping In use as: River Wall over coursed rubble-limestone wall, c.1885, re-constructed and

Additional Use: N/A raised as part of flood relief scheme 2009. Historical Use: River Categories of special interest: Materials, Setting

Wall Rating: Local

NIAH No.: 20004012

RPS No.: 811

Stores

Rating: Local

Additional Use: N/A

Historical Use:

Name: Corn stores, Cornmarket NGR: 133450 ; 177504 Map: Volume 2 Street Area: Ennis Map reference: I7

Structure: Corn Store **Date:** 1820-1840 Townland: Cloghleagh

In use as: Apartment Summary description: Apartment complex, constructed 1997, Complex comprising new five-storey block flanked by two renovated six-Additional Use: N/A storey corn stores, c.1830, forming U-shaped plan.

Historical Use: Corn Categories of special interest: Architectural, Group, Detail,

Setting.

RPS No.: 812 **NGR:** 133409 ; 177576 Name: Waterville Area: Ennis Map: Volume 2 NIAH No.: 20004018 Structure: House Townland: Cloghleagh Map reference: I7

Date: 1810-1830 Summary description: Detached three-storey town house, c.1820

In use as: Residence fronting River Fergus.

Categories of special interest: Architectural, Setting

Residence Rating: Regional RPS No.: 813 **NGR:** 133392 ; 177696 Name: Stone Bridge Causeway, NIAH No.: 20004024 Mill Road Map: Volume 2 Structure: Bridge Area: Ennis Map reference: I7

Townland: Cloghleagh **Date:** 1820-1840 Summary description: Stone bridge causeway, c.1830 across In use as: Bridge Additional Use: N/A River Fergus containing three semi-circular arches, two closed, Historical Use: Bridge feeding water to mill race and former upstream mill building. Rating: Regional

Categories of special interest: Historical, Technical, Group,

Design.











RPS No.: 814 Name: Stone Bridge Causeway, NIAH No.: 20004024 Mill Road Structure: Bridge Area: Ennis **Date:** 1820-1840 Townland: Cloghleagh In use as: Bridge Additional Use: N/A

NGR: 133399 ; 177736 Map: Volume 2 Map reference: I7

Summary description: Stone bridge causeway, c.1830 across River Fergus containing a segmental arch and a small semi-circular arch, which was part of the water management system of the former mill buildings.

Categories of special interest: Historical, Technical, Group,

Rating: Regional Detail,

Historical Use: Part of

system of River Fergus

Water management



RPS No.: 815 Name: Mill Race NGR: 133435 ; 177697 Map: Volume 2 NIAH No.: 20004024 Area: Ennis Structure: Mill Race Townland: Cloghleagh Map reference: I7 **Date:** 1820-1840 Summary description: Cut-stone mill race, c.1830, with wood In use as: Public and iron waterwheel being remaining part of Ennis Corn Mill, Amenity Area Later Whiting Mill), demolished, c.1980; recently redeveloped as Additional Use: N/A an amenity area. Restored 2015. Recorded monument no.: CL033-

Categories of special interest: Historical. Technical, Group,

Rating: Regional Design



RPS No.: 816 NIAH No.: 20004028 Structure: Weir and Fish Pass **Date:** 1850-1860 In use as: Not in use Additional Use: N/A Historical Use: Weir and Fish Pass Rating: Regional

Historical Use: Mill

Race

Name: Fish Pass and Weir **NGR:** 133370 ; 177737 Area: Ennis Map: Volume 2 Townland: Cloghleagh Map reference: I7

Summary description: Cut-stone weir with fish pass and double

sluice gates, c.1857.

Categories of special interest: Technical, Group, Design



RPS No.: 817 NIAH No.: 20004029 Structure: Bridge **Date:** 1857 In use as: Bridge Additional Use: N/A Historical Use: Bridge Rating: Regional

Name: Mill Road Bridge NGR: 133390 ; 177738 Area: Ennis Map: Volume 2 Map reference: I7 Townland: Cloghleagh

Summary description: Single span rusticated cut-stone road bridge over River Fergus, dated 1857, widened 1992, with single span reinforced concrete section refaced with original stonework. Categories of special interest: Technical, Detail, Setting



RPS No.: 818 NIAH No.: 20004033 Structure: Corn store **Date:** 1780-1800 In use as: Shops and

Name: Three-Storey Corn Store, **NGR:** 133384 ; 177577 Map: Volume 2 Cornmarket Street Map reference: I7 Area: Ennis **Townland:** Cloghleagh

Apartments Additional Use: N/A Historical Use: Corn Summary description: Three-bay three-storey warehouse,

store Rating: Local

RPS No.: 819

Rating: Local

2.1790, with original features of façade retained; building refurbished to accommodate retail outlet opening off yard to side. Categories of special interest: Architectural, Historical



NIAH No.: 20004035 Structure: Warehouse **Date:** 1780-1800 In use as: Not in use Additional Use: N/A

Area: Ennis Map reference: I7 Townland: Cloghleagh Summary description: Three-bay two-storey former corn store

Historical Use: Corn Store

with concrete two-storey extension to rear and yard north, enclosed by 2.5m high limestone coursed rubble stone wall, c.1790.

Categories of special interest: Architectural, Historical

Name: Two-Storey Corn Store,

Cornmarket Street



NGR: 133398 ; 177548 Map: Volume 2

RPS No.: 820 Name: Four-Storey Corn Stores, NIAH No.: 20004037 Cornmarket Street Structure: Corn stores Area: Ennis **Date:** 1800-1830 In use as: Residential and Retail

Additional Use: N/A

Historical Use: Corn

Rating: Regional

Historical Use:

Historical Use: Gates Rating: Local

Historical Use:

Rating: Regional

Rating: Regional

Residence Rating: Local

Stores Rating: Local

NGR: 133412 ; 177501 Map: Volume 2 Map reference: I7 Townland: Cloghleagh

Summary description: Four-bay four-storey warehouse early nineteenth century, renovated, 1890, with further refurbishment c.1980, when converted to retail outlet and office accommodation. Categories of special interest: Architectural, Group, Cultural



RPS No.: 821 Name: Maid of Erin Statue **NGR:** 133443 ; 177775 NIAH No.: 20004046 Area: Ennis Map: Volume 2 Townland: Cloghleagh Map reference: I7 Structure: Statue **Date:** 1881 Summary description: Statue of Maid of Erin, erected 1881, In use as: Statue relocated from nearby to present site 1996. Robed female figure Additional Use: N/A set on Doric column on plinth with intertwined shamrocks around Historical Use: Statue

drum. Erected to commemorate Manchester Martyrs. Categories of special interest: Architectural, Historical, Setting

RPS No.: 822 **NGR:** 133483 ; 177858 Name: Ashfield House NIAH No.: 20004065 Map: Volume 2 Area: Ennis Structure: House Townland: Lifford Map reference: I7 **Date:** 1780-1800 Summary description: Detached three-bay two-storey house, In use as: Residence c.1790, set in its own grounds with former stable building in Additional Use: N/A enclosed rear yard.

Categories of special interest: Architectural, Design



RPS No.: 823 Name: Ashfield House Entrance **NGR:** 133456 ; 177796 NIAH No.: 20004066 Area: Ennis Map: Volume 2 Map reference: I7 Structure: Gates Fownland: Lifford **Date:** 1780-1800 Summary description: Ornate cast-iron entrance gates on ashlar In use as: Gates imestone piers, c.1790, on approach to Ashfield House. Additional Use: N/A

Categories of special interest: Detail, Materials, Design



RPS No.: 824 Name: Westbourne House NGR: 133368 ; 177978 NIAH No.: 20004067 Map: Volume 2 Area: Ennis Structure: House Townland: Lifford Map reference: I7 **Date:** 1856 Summary description: Detached five-bay two-storey L-shaped In use as: Bishops Residence

plan Italianate residence, built 1856, with entrance portico and two gabled breakfronts on façade and ashlar water tower. Limestone Additional Use: N/A boundary walls and ashlar gate piers. Originally built by the Bannatine Family who were involved in the corn trade in Ennis Merchant's Residence and Limerick. Entrance piers repaired 2012.

Categories of special interest: Architectural, Detail, Personality

Association.



RPS No.: 825 Name: Westbourne Gates NGR: 133397; 177873 **NIAH No.:** 20004068 Area: Ennis Map: Volume 2 Structure: Gates Townland: Lifford Map reference: I7 **Date:** 1850-1870

Summary description: Set of ornate cast-iron gates on ashlar In use as: Gates piers c.1856, set in coursed limestone rubble wall with squared Additional Use: N/A coping stones at Cusack Road. Gates and piers repaired in 2012. Historical Use: Gates

Categories of special interest: Materials Detail, Design



RPS No.: 826 NIAH No.: 20004069 Structure: Bridge **Date:** 1840-1860

Additional Use: N/A

Historical Use: Bridge Rating: Local

In use as: Bridge

Name: Victoria Bridge Area: Ennis Townland: Lifford

NGR: 133284 ; 177934 Map: Volume 2 Map reference: I7

Summary description: Single arch cut-limestone bridge over

River Fergus, c.1845.

Categories of special interest: Technical, Detail, Design

RPS No.: 827 NIAH No.: 20004182 Structure: Mill Yard **Date:** 1810-1830 In use as: N/A Additional Use: N/A Historical Use: Mill

Name: Amenity Scheme Area: Ennis Townland: Cloghleagh

NGR: 133407 ; 177709 Map: Volume 2 Map reference: I7

Summary description: Amenity scheme in three sections incorporating millrace, water wheel and island building. (Former mills paymaster's office and house c.1820.) House renovated c.1990 as offices. Recorded Monument No.: CL033-138001 Categories of special interest: Design, Materials, Historical



RPS No.: 828 NIAH No.: 20005019 Structure: House and

Rating: Regional

Shop Date: 1860-1880

In use as: Public House

Additional Use: N/A Historical Use: Shop

and House Rating: Local

Name: 78 Parnell Street **NGR:** 133524 ; 177372 Map: Volume 2 Area: Ennis Townland: Cloghleagh Map reference: I7

Summary description: End of terrace three-bay two-storey building, c.1875, with pub premises extending back into large guest house, c.1975, on side laneway with detached residential house in yard to rear. Traditional wooden pub front.

Categories of special interest: Vernacular, Design, Streetscape



RPS No.: 829 NIAH No.: 20005024 Structure: House and

Shops Date: 1800-1840 In use as: Shop Additional Use: N/A Historical Use: House

and Shops Rating: Local

Name: 68 Parnell Street NGR: 133579; 177385 Area: Ennis Map: Volume 2 Townland: Cloghleagh Map reference: I7

Summary description: A pair of terraced four-bay two-storey houses and shops c.1820, with replicated late nineteenth century timber shop front. Formerly Spellissey's shop and house. Former nome of Sean Spellissy (Author and Historian). May contain medieval fabric.

Categories of special interest: Streetscape, Group, Vernacular



RPS No.: 830 NIAH No.: 20005032 Structure: Headstone Memorial

Date: 1828 In use as: Memorial Additional Use: N/A Historical Use:

Headstone Rating: Local

NGR: 133582 ; 177269 Name: Gravestone (1828) Area: Ennis Map: Volume 2 Townland: Drumbiggle Map reference: I7

Summary description: Memorial stone inserted in wall inscribed Jane Percy died Oct 7th 1828 Aged 1". Origin was probably ormer graveyard on opposite side of the street known as Garrán na Cille:

Categories of special interest: Historical, Rarity



RPS No.: 831 NIAH No.: 20005050 Structure: House and

Shop Date: 1890-1910 In use as: Shop

Additional Use: N/A Historical Use: House and Shop

Rating: Local

Name: 9 Carmody Street

NGR: 133512 ' 177257 Area: Ennis Map: Volume 2 Map reference: I7 **Townland:** Clonroad Beg

Summary description: Terraced two-bay two-storey house, c.1900, with original wooden early 20th century shop front and sash windows.

Categories of special interest: Group, Vernacular



RPS No.: 832 NIAH No.: 20005050 Structure: House and Shop **Date:** 1890-1910

In use as: Residence

Additional Use: N/A

NIAH No.: 20005050

Structure: House and

In use as: Residence

Additional Use: N/A Historical Use: House

Date: 1890-1910

Name: 3 Carmody Street Area: Ennis Townland: Clonroad Beg **NGR:** 133496 ; 177288 Map: Volume 2 Map reference: I7

Summary description: Terraced two-bay two-storey house and shop, c.1900, with original early 20th century wooden shop front and sash windows. Categories of special interest: Group, Design, Materials



Historical Use: House and Shop Rating: Local

RPS No.: 833

Shop

and Shop Rating: Local

House

Name: 2 Carmody Street NGR: 133492 ; 177293 Area: Ennis Map: Volume 2 Townland: Clonroad Beg Map reference: I7

Summary description: Terraced two-bay two-storey house and shop, c.1900, with original early 20th century shop front. Categories of special interest: Group, Design, Materials



RPS No.: 834 **NIAH No.:** 20005063 Structure: Shop and

Date: 1860-1880

In use as: Shop

and House

Name: Guerin's Shop Building Area: Ennis Townland: Cloghleagh

Map: Volume 2 Map reference: I7 Summary description: Semi-detached two-storey stone shop and house on corner site, c.1870, with traditional style timber shop front on ground floor and extension to rear, c.1980. Historically associated with Johnny Patterson's 19th century song "The Stone

NGR: 133462 ; 177373

Outside Dan Murphy's Door" Categories of special interest: Historical, Association.



Rating: Local **RPS No.:** 835 NIAH No.: 20005064

Additional Use: N/A

Historical Use: Shop

Name: Jostle Stone at Guerins **NGR:** 133458 ; 177375 Area: Ennis Map: Volume 2 Map reference: I7

Structure: Jostle stone Townland: Cloghleagh **Date:** 1840-1880 In use as: Jostle Stone Additional Use: N/A Historical Use: Corner Door" protection from horse-

Summary description: Chamfer-edged cut limestone jostle-stone on corner of building, c.1870. Historically associated with Patterson's 19th century song "The Stone Outside Dan Murphy's

car hubs

Categories of special interest: Historical, Vernacular



RPS No.: 836 NIAH No.: 20005067 Structure: Shop and

Rating: Local

NGR: 133453 ; 177394 Name: Cornmarket Street Area: Ennis Map: Volume 2 Townland: Cloghleagh Map reference: I7

Date: 1800-1840 In use as: Commercial Office

Summary description: Semi-detached four-bay three-storey house and shop c.1820, renovated, c.1900 and 1950, now with raditional style pub front, c. 1980. Restored and re-roofed c.2004. Categories of special interest: Architectural, Streetscape, Design



Additional Use: N/A Historical Use: House and Shop Rating: Local

NIAH No.: 20005069

RPS No.: 837

Name: Buttermarket at Simm's NGR: 133411 ; 177286 Map: Volume 2 Lane Area: Ennis Map reference: I7 Townland: Cloghleagh

Market **Date:** 1860-1865 In use as: County Council Offices Additional Use: Function Rooms

Rating: Local

Structure: Butter

Summary description: Former butter market 1862 with remains of early 19th century walls and mid 19th century buildings with 20th century modifications and extensions with stone gate piers and perimeter walls; formerly used as joinery. Now in use as Ennis Civic offices. Due to the massive and lucrative export trade in Historical Use: Joinery butter from Ennis during the 18th and 19th centuries it became necessary to build a dedicated butter market. A butter scale

(firkin crane) had been in place in Market Street since 1795. Categories of special interest: Architectural, Design, Cultural



RPS No.: 838 **NIAH No.:** 20007002 Structure: House **Date:** 1815-1835 In use as: Residence Additional Use: Military Barracks Historical Use: Part of Fever Hospital

Rating: Regional

and bastions

In use as: N/A

Historical Use:

Sheds Rating: Local

Railway Ancillary

Name: Avondale House **NGR:** 133490 ; 176714 Area: Ennis Map: Volume 2 Townland: Clonroad Beg Map reference: I7

Summary description: Seven-bay two-storey building, originally part of a fever hospital, c.1825, in use as a military barracks until 1911, with bow ended, stone, cantilevered staircase and pedimented projecting porch, retaining original roof and sash windows. The adjoining house was restored c.2007 by Ennis Town Council as residential units.

Categories of special interest: Architectural, Historical, Interior,

Group, Rarity



RPS No.: 839 Name: Former Guard House of **NGR:** 133443 ; 176722 NIAH No.: 20007003 Military Barracks Map: Volume 2 Structure: Guard Area: Ennis Map reference: I7 Townland: Clonroad Beg House **Date:** 1840-1870 Summary description: End of terrace, two-bay, single-storey, In use as: Residence former guard house and corner bastion of former barracks, c.1860, Additional Use: N/A

now residence, with single-storey extension to west, c.1980. **Historical Use:** Guard Categories of special interest: Architectural, Historical, Group

House Rating: Local RPS No.: 840 NGR: 133456 ; 176788 Name: Barrack's Wall and

NIAH No.: 20007004 Map: Volume 2 Bastions Structure: Boundary Area: Ennis Map reference: I7 Wall Townland: Clonroad Beg

Date: 1815-1835 Summary description: Cut-limestone, coursed wall of former In use as: N/A military barracks, c.1825, flanked by bastion at either end, Additional Use: N/A incorporating flight of stone steps. Northern bastion surmounted Historical Use: by limestone sculpture of pensive soldier. Also rear boundary

walls. The complex was originally built as a fever hospital but Military barrack's wall converted in the mid 19th century to a military barracks.

Rating: Regional Categories of special interest: Historical, Group, Technical,

Rarity, Design.

RPS No.: 841 Name: Engine Sheds NGR: 134337 ; 176789 NIAH No.: 20008011 Area: Ennis Map: Volume 2 Structure: Engine Townland: Clonroad More Map reference: I7 sheds Summary description: Detached double-height gable fronted **Date:** 1860-1870

stone engine repair sheds c.1860 located at Ennis Railway Station; extensively altered c.1980, with single-storey building to rear Additional Use: N/A

supporting water tank.

Categories of special interest: Architectural, Technical,

Historical, Group



RPS No.: 842 Name: Site of Engine Turntable **NGR:** 134336 ; 176823 NIAH No.: 20008013 Map: Volume 2 Area: Ennis Structure: Engine Townland: Clonroad More Map reference: I7 Turntable Summary description: Extant remains of railway engine **Date:** 1860-1870 turntable, c.1865, having cut-limestone kerbing located at Ennis In use as: Mast Site Railway Station. Filled in c.1995 as base for communications Additional Use: N/A

mast. Still surviving under gravel. Historical Use: Engine Categories of special interest: Historical, Technical

Turntable Condition: N/A Rating: Local



RPS No.: 843 NIAH No.: 20008139 Structure: College **Date:** 1878-1881 In use as: Secondary School Additional Use:

Name: St. Flannan's College Area: Ennis Townland: Clonroad Beg

NGR: 133772 ; 176248 Map: Volume 2 Map reference: I7

description: Detached multi-bay three-storey Summary institutional neo-gothic U-plan college building, c.1880, with entral storey having gabled dormer rose windows and tower, hree-bay gabled breakfronts at each end of façade. Ancillary buildings, boundary walls, piers and gates. Extensively restored and chimneys reinstated 2008. Categories of special interest: Architectural, Historical, Interior



Rating: Regional RPS No.: 844 NIAH No.: N/A

Historical Use:

Diocesan College

Offices

Name: Post Office Lane Area: Ennis Townland: Clonroad Beg **NGR:** 133870 ; 177560 Map: Volume 2 Map reference: I7

Structure: House **Date:** 1730-1770 In use as: Shop Additional Use: N/A Historical Use: Residence

Rating: Local

Summary description: Terraced two-storey two-bay stone house, c.1750 with original six-over-six sash windows, original pitched, praced and ledged front door and stone eaves course. Converted to commercial use 2016.

Categories of special interest: Setting, Materials



RPS No.: 845 **NIAH No.:** 20403313 Structure: Hospital **Date:** 1864-1872 In use as: Not in use Additional Use: N/A Historical Use: Psychiatric Hospital Rating: Regional

Name: Our Lady's Hospital NGR: 134116 ; 179241 Area: Ennis Map: Volume 2 Townland: Lifford Map reference: I7

Summary description: Detached thirty-three-bay three-storey over basement limestone ashlar hospital, completed 1868 on a symmetrical plan comprising five-bay projecting central block having single-bay four-storey advanced central tower with granite Tuscan doorcase. Fourteen-bay recessed flanking wings having three-bay projecting bays, end bays and single-bay four-storey towers to rear; extended to rear c.1900, comprising pair of five-bay two-storey returns with dormer attics having two-storey halfoctagonal projecting end bays. Detached two-bay single-storey rusticated limestone gate lodge with single-bay canted bay window to left, segmental headed door opening to right and three-bay side elevations. Cut-stone piers. Detached five-bay double height chapel 1930, on a T-shaped plan comprising to centre, giant pilaster and three-bay side elevations having two-bay transepts. The former hospital complex including ancillary buildings, water tower and boundary walls are designated an Architectural Conservation Area.

Categories of special interest: Architectural, Interior, Materials



RPS No.: 846 NIAH No.: 2000 Structure: Stone Plaque

Name: Stone Plaque in Paddy Power Bookmakers Area: Ennis Townland: Clonroad Beg

NGR: 133842 : 177503 Map: Volume 2 Map reference: I7

Date: 1661 In use as: Plaque Additional Use: N/A Rating: Local

Summary description: Stone Plaque commemorating former house on this site. Plaque reads: "James MacNemara built this House. Anno Domini 1661". Plaque discovered on front façade Historical Use: Plaque under plaster when the house and shop was being demolished c.1990.

> Categories of special interest: Historical, Rarity, Archaeological Feature



NIAH No.: N/A Structure: Bridge **Date:** 1740-1780 In use as: Bridge Additional Use: N/A Historical Use: Bridge

Rating: Regional

RPS No.: 847

Name: Claureen Bridge **NGR:** 132828 ; 178108 Map: Volume 2 Area: Ennis Map reference: I7 Townland: Cloghleagh Summary description: Three arch rubble stone road bridge over river, c.1760, with cut-stone voussoirs and triangular cutwaters.

Bridge marked on Pelhams Grand Jury Map (published 1787)

Concrete buttresses to carry iron water pipe.

Categories of special interest: Architectural, Technical



RPS No.: 848
NIAH No.: N/A
Structure: Flour Mill,
Mill race and Bridge
Date: 18th Century
In use as: Not in use
Additional Use: N/A
Historical Use: Flour
Mill, Mill Race and
Bridge
Rating: Regional

Name: Gaurus Flour Mill
Area: Ennis
Townland: Newpark

NGR: 135998; 178272
Map: Volume 2
Map reference: 17

Summary description: Detached 18th century two-storey two-bay derelict flour mill comprised of rubble stone walls with Killaloe slate roof. Cut-stone mill race/head race (now filled in) directly south of bridge. Remains of stone axle shaft grooves to mill race. Bridge is comprised of a single arch rubble stone bridge with cut-stone arch. Parapet wall with upright stone coping. Parapet wall shows a number of concrete repairs. Metal plate with the letters AV on it has been inserted into the north parapet wall. Bridge marked on 1787 Grand Jury Map. Flour mill and Gaurus Bridge on 1st edition (1842) OS map. No longer marked as mill on 1920 OS map, suggesting that mill had fallen into disuse at an early date, however Gaurus Bridge is still marked.

Categories of special interest: Historical, Architectural,



RPS No.: 849 NIAH No.: N/A Structure: Spa Well Houses Technical

Name: Coor Spa Wells,
Area: Ennis
Map: Volume 2

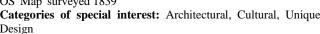
Townland: Coor
Map reference: I7

Houses
Date: Early 19th
Century
In use as: Not in use
Additional Use: N/A
Historical Use: Spa

Well Houses

Rating: Regional

Summary description: Coor Spa wells near Beechpark House. Dressed limestone ashlar spa wells, one dated May 1825 with inscribed lintel and vaulted roof set into rock face. Well now filled up. Situated directly opposite is a derelict three-bay singlestory stone gabled well keeper's house with Killaloe slate roof and single chimney. Adjacent to the above well is another crude rubble stone well covered by a large crude lintel set into rock face obscured by dense vegetation. Marked on 1st edition OS Map surveyed 1839





RPS No.: 850
NIAH No.: N/A
Structure: House
Date: 17th Century
In use as: Residence
Additional Use: N/A
Historical Use:
Residence
Rating: Regional

Name: Glencairn House
Area: Ennis
Townland: Cloghleagh

NGR: 132663; 177521

Map: Volume 2

Map reference: I7

Summary description: Two-storey five-bay gable-ended house, c.1680 with a central porch-protected front door. One-and-a-half-storey lean-to wing attached to the west end and a small return to the rear. Yard and utility buildings to west and southwest. There is a walled garden and a miniature three-bay gate lodge on the east side of the entrance gate. Marked on 1st edition OS map and is named Hermitage. The house is also an archaeological Monument. RMP site (CL033-081) 17th century house. Repaired c.2005 Recorded Monument No.: CL033-081 Categories of special interest: Architectural, Archaeological,



RPS No.: 851
NIAH No.: N/A
Structure: House
Date: 1710-1715
In use as: Residence
Additional Use: N/A
Historical Use:
Residence
Rating: Regional

Name: Cranagher House
Area: Ennis
Townland: Cranagher

NGR: 140608; 180200
Map: Volume 2
Map reference: 17

Summary description: Single-storey six-bay L-shaped long-house, built c.1712 with projecting gable fronted front door. Outbuildings and belfry. House restored in 2009.

Categories of special interest: Architectural, Design, Cultural,

Historical

Historical



Ennistymon Area

RPS No.: 358 NIAH No.: 20300240 Structure: Bank,

House

Date: 1860 - 1880 In use as: Bank Additional Use: N/A Historical Use: Bank Rating: Regional

Name: Bank of Ireland **NGR:** 113182 ; 188540 Area: Ennistymon Map: Volume 2 Map reference: I3 **Fownland:** Ennistymon

Summary description: Terraced three-bay three-storey bank, c.1870, retaining original fenestration to upper floors with segmental-headed openings to ground floor having moulded architraves and consoled cornice; ground floor renovated and refenestrated, c.1990.

Categories of special interest: Architectural. Group.

Detail/Design, Streetscape/Setting, Materials



RPS No.: 212 NIAH No.: 20402401 Structure: Bridge **Date:** 1760 - 1780 In use as: Bridge Additional Use: N/A Historical Use: Bridge Rating: Regional

NGR: 117029 ; 184862 Name: Moananagh Bridge Map: Volume 2 Area: Ennistymon Townland: Moanreel South Map reference: I3

Summary description: Four arch stone road bridge in good epair. Constructed of rubble limestone with coursed lime mortar joints. Some damage to approach wall to the northwest. Concrete capping exists on north parapets. Voussoirs in good repair with stepped cutwaters existing to south with cut ring stones over segmented arches. Soffits are in good repair with no evidence of render. Interesting animal passage exists to the eastern end. Categories of special interest: Architectural, Historical,

Technical



RPS No.: 373 NIAH No.: 20300211 Structure: Bridge **Date:** 1750 - 1770 In use as: Bridge Additional Use: N/A Historical Use: Bridge

Rating: Regional

Name: Ennistymon Bridge **NGR:** 113056 ; 188340 Area: Ennistymon Map: Volume 2 Townland: Ennistymon Map reference: I3

Summary description: Seven arch rubble stone road bridge over river, c.1760, with cut-stone voussoirs and triangular

utwaters.

Categories of special interest: Architectural, Technical,

Streetscape/Setting, Materials



RPS No.: 149 NIAH No.: 20402402 Structure: Church **Date:** 1844 - 1848 In use as: Church Additional Use: N/A Historical Use: Church Rating: Regional

Name: St. Columba's Church NGR: 116747 ; 187001 Area: Ennistymon Map: Volume 2 Townland: Teerleheen Map reference: I3

Summary description: Detached four-bay double-height single-cell Catholic Church, dated 1846, with bellcote over left gable end, single-bay single-storey gabled projecting porch to front, pinnacle over right gable end and single-bay singlestorey lean-to sacristy to right side elevation; renovated, c.1985. Categories of special interest: Architectural, Interior,

Detail/Design



RPS No.: 364 NIAH No.: 20300230 Structure: Church **Date:** 1953 In use as: Church Additional Use: N/A

Rating: Regional

Name: Church of the Blessed NGR: 112921 ; 188298 Map: Volume 2 Virgin Mary and St. Michael Map reference: I3 Area: Ennistymon **Townland:** Ennistymon

Summary description: Detached three-bay double-height gablefronted Catholic Church, built c.1953, with double central Historical Use: Church breakfront, single-bay four-storey bell tower to right having single-bay single-storey flat-roofed bowed baptistery and eight-bay side elevations having eight-bay single-storey flatcoofed side aisle to right. Replaced Parish church of 1830's.

Categories of special interest: Architectural, Interior, Detail/Design, Streetscape/Setting

NIAH No.: 20300201 Structure: Church **Date:** 1828 - 1832 In use as: Teach Ceoil Additional Use: N/A Historical Use: Church Rating: Regional

RPS No.: 393

Name: St. Andrew's Church **NGR:** 113110 ; 188735 Area: Ennistymon Map: Volume 2 Townland: Ennistymon Map reference: I3

Summary description: Detached three-bay double-height coursed stone-built Gothic-style single-cell Church of Ireland Church, dated 1830, with pinnacles over gable ends and single-bay double-height projecting entral bay to centre having lancet-arched door opening with hood moulding, diagonal buttresses and crenellated octagonal bell tower over with pinnacles; clock added to tower, c. 1900; converted to use as hall, 1989. Cut-stone piers.

Categories of special interest: Architectural, Interior,

Detail/Design, Streetscape/Setting, Materials



RPS No.: 376 NIAH No.: 20300224 **Date:** 1790 - 1810 In use as: Art Gallery Additional Use: N/A Historical Use: Courthouse Rating: Regional

NGR: 113190 ; 188511 Name: Courthouse Gallery Area: Ennistymon Map: Volume 2 Map reference: I3 Structure: Courthouse Townland: Ennistymon

Summary description: Detached five-bay single-storey rubble stone-built courthouse, c.1800, with three-bay recessed block and single-bay advanced end bays having round-headed openings single-bay single-storey recessed entral bay to right and possibly originally having entral bay to centre; now in use as art gallery. Categories of special interest: Architectural, Detail/Design,

Streetscape/Setting



RPS No.: 378 NIAH No.: 20300251 Structure: Gateway **Date:** 1840 - 1844 In use as: Gateway Additional Use: N/A Historical Use: Gateway Rating: Regional

NGR: 111497 ; 188075 Name: Gateway at Ennistymon Community Hospital Map: Volume 2 Area: Ennistymon Map reference: I3 Townland: Cloonaveige

Summary description: Gateway to former Ennistymon Union Workhouse complex, built 1842, comprising three tooled limestone ashlar piers with sandstone capping having squareheaded pedestrian gateway to left and coursed Liscannor stonebuilt boundary walls; workhouse demolished, c.1925; boiler room remains. Now in use as gateway to community hospital. Categories of special interest: Historical, Group, Materials



RPS No.: 009 NIAH No.: 20300229 Structure: House and Castle **Date:** 1450 - 1764 In use as: Hotel Additional Use: N/A

Historical Use:

Rating: National

Residence

Name: Falls Hotel NGR: 112771 : 188516 Area: Ennistymon Map: Volume 2 Townland: Castlequarter Map reference: I3 Summary description: Detached seven-bay two-storey over

basement rubble stone-built house, c.1764, with single-bay pedimented central breakfront having round-headed door opening and lunette window opening to pediment; extensively renovated and extended to rear, c.1995, comprising thirteen-bay three-storey return with dormer attic; extended to left, 1997, now in use as hotel. Building incorporates parts of Ennistymon Castle, 15th century Towerhouse of the O'Connors. Recorded Monument CL015-101.

Categories of special interest: Architectural, Detail/Design, Materials, Archaeological



RPS No.: 028 NIAH No.: N/A Structure: House **Date:** 19th Century In use as: Residence Additional Use: N/A Historical Use: Residence Rating: Local

Name: Organ's Cottage Area: Ennistymon Townland: Ballagh West

NGR: 117250 ; 189905 Map: Volume 2 Map reference: I3



Summary description: Single-storey four-bay stone 19th century slated house with sash windows and a pair of central chimneys renovated 2004.

Categories of special interest: Architectural, Vernacular

RPS No.: 357 Name: Armstead NIAH No.: 20300213 Structure: House and Shop Date: 1800-1840 In use as: Not in use

NGR: 113023 : 188299 Area: Ennistymon Map: Volume 2 Townland: Bogbere Map reference: I3

Summary description: Detached five-bay two-storey house, c.1820, with two-bay side elevations; renovated and extended o rear, c.1900, comprising two-bay two-storey lean-to return with pair of timber pilaster shop fronts inserted to ground floor and to side elevation having moulded cornices.

Categories of special interest: Architectural, Interior,

Rating: Regional Streetscape/Setting



RPS No.: 507 NIAH No.: N/A Structure: House Date: 19th Century In use as: Residence Additional Use: N/A Historical Use:

Additional Use: N/A

Historical Use: House

and Shop

Residence Rating: Regional

NGR: 120553 : 190172 Name: Queally's House Area: Ennistymon Map: Volume 2 **Townland:** Kylemore Map reference: I3

Summary description: Single-storey four-bay, 19th century, stone rendered cottage.

Categories of special interest: Architectural, Vernacular



RPS No.: 516 NIAH No.: N/A Structure: House **Date:** 1750-1790 In use as: Residence Additional Use: N/A Historical Use: Residence Rating: Local

Name: Ballingaddy House **NGR:** 112732 ; 190676 Area: Ennistymon Map: Volume 2 Townland: Ballingaddy Map reference: I3 Summary description: Single-storey three-bay 18th century

nouse with historic moher slate roof.

Categories of special interest: Architectural, Historical,

Materials



RPS No.: 488 NIAH No.: N/A Structure: House **Date:** 1840-1860 In use as: Residence Additional Use: N/A Historical Use:

Residence

Rating: Regional

Name: Moher Slated House **NGR:** 117301 ; 186876 Area: Ennistymon Map: Volume 2 Townland: Cullenagh Map reference: I3

Summary description: Detached four-bay two-storey gabled stone house c.1850 with moher slate roof and central gablet

restored 2002.

Categories of special interest: Architectural, Design/Detail,

Vernacular, Materials



RPS No.: 390 NIAH No.: 20300226 Structure: Paving **Date:** 1860-1880 In use as: Footpath Additional Use: N/A Historical Use:

Footpath/Paving Rating: Regional Name: Paving, Newtown **NGR:** 113083 ; 188430 Map: Volume 2 Area: Ennistymon Townland: Ennistymon Map reference: I3

Summary description: Section of limestone flagged paving

c.1870, with concrete bollard.

Categories of special interest: Streetscape/Setting, Materials



RPS No.: 356 NIAH No.: 20300227 Structure: House,

Area: Ennistymon Shop and Bar Townland: Ennistymon Date: 1840-1880

Healy)

NGR: 113095 ; 188322 Name: Pot Duggan (formerly A. Map: Volume 2 Map reference: I3

In use as: Residence/Bar Additional Use: N/A Historical Use: House.

Shop and Bar

Rating: Regional

Summary description: Detached two-bay two-storey over basement house with dormer attic, c.1860, with segmental-headed carriageway to left; renovated, c.1900, with timber pilaster shop front inserted to ground floor having moulded cornice; reroofed, c.1995 and renovated 2017.

Categories of special interest: Architectural, Detail/Design. Streetscape/Setting

RPS No.: 360 NIAH No.: 20300221 Structure: House and Shop

Date: 1780-1800 In use as: House and

Shon

Additional Use: N/A Historical Use: House

and Shop Rating: Regional

Name: Byrne's **NGR:** 113117 ; 188543 Area: Ennistymon Map: Volume 2 **Townland:** Ennistymon Map reference: I3

Summary description: Terraced two-bay three-storey stone roofed house, c.1790; renovated, c.1900, with timber pilaster oub front inserted to ground floor having entablature. Renovated

Categories of special interest: Architectural, Interior,

Detail/Design, Streetscape/Setting



RPS No.: 361 **NIAH No.:** 20300238 Structure: House and

Shop **Date:** 1820-1860 In use as: House and

Shop Additional Use: N/A Historical Use: House

and Shop Rating: Regional

NGR: 113141 ; 188522 Name: SPS Podiatry Area: Ennistymon Map: Volume 2 Townland: Ennistymon Map reference: I3

Summary description: Terraced two-bay three-storey building, c.1840, retaining original fenestration to upper floors; renovated, c.1900, with timber pilaster shop front nserted to ground floor having moulded cornice. Renovated 2016

Categories of special interest: Architectural, Detail/Design,

Streetscape/Setting, Materials



RPS No.: 362 NIAH No.: 20300202 Structure: House Date: 1860-1880 In use as: Residence Additional Use: N/A Historical Use: House

and Shop

Rating: Regional

Name: O'Loghlin NGR: 113131 ; 188651 Area: Ennistymon Map: Volume 2 **Townland:** Ennistymon Map reference: I3

Summary description: Terraced two-bay three-storey house c.1870, renovated, c.1998, with bay window inserted to ground floor. Reroofed c.1985. One of a pair.

Categories of special interest: Architectural,

Streetscape/Setting



RPS No.: 365 NIAH No.: 20300205 Structure: House and Shop

Date: 1890-1910 In use as: Residence Additional Use: N/A Historical Use: House

and Shop Rating: Regional

NGR: 113113 ; 188611 Name: O'Brien's Area: Ennistymon Map: Volume 2 Map reference: I3 Townland: Ennistymon

Summary description: End-of-terrace two-bay three-storey house, c.1900, on a corner site with red and vellow brick façade having shop front to ground floor, segmental-headed window openings over, single-bay side elevation and two-bay hree-storey flat-roofed return to rear; renovated and extended to ear. c.1970.

Categories of special interest: Architectural, Streetscape/Setting,

Materials



RPS No.: 366 NIAH No.: 20300207 Structure: House and

Shop **Date:** 1780-1800 In use as: Restaurant Additional Use: N/A Historical Use: House

and Shop Rating: Regional

Name: An Teach Bia NGR: 113076 ; 188526 Area: Ennistymon Map: Volume 2 **Townland:** Ennistymon Map reference: I3

Summary description: End-of-terrace single-bay two-storey house with dormer attic, c.1790, on a corner site with two-bay side elevation; renovated c.1900, with timber pilaster shop front inserted to ground floor having raised lettering and moulded cornice. Restored 2015.

Categories of special interest: Architectural, Interior, Group,

Streetscape/Setting



RPS No.: 367 NIAH No.: 20300245 Structure: House and Shop Date: 1860-1880

In use as: Public House and Residence Additional Use: N/A Historical Use: House

and Shop Rating: Regional Name: Cooley's House NGR: 113076 ; 188513 Map: Volume 2 Area: Ennistymon Townland: Ennistymon Map reference: I3

Summary description: Terraced single-bay three-storey rubble stone-built house, c.1870, retaining original fenestration to apper floors; renovated, c.1920, with timber pilaster pub front inserted to ground floor having moulded cornice.

Categories of special interest: Architectural, Detail/Design,

Streetscape/Setting, Materials



RPS No.: 368 NIAH No.: 20300219 Structure: House and Shop

Date: 1860 - 1880 In use as: Commercial Additional Use: N/A Historical Use: House

and Shop Rating: Regional

Name: O'Connor's **NGR:** 113081 ; 188567 Area: Ennistymon Map: Volume 2 Map reference: I3 **Townland:** Ennistymon

Summary description: Terraced two-bay two-storey house, c.1870, on a corner site with three-bay side elevation; renovated, c.1900, with timber pilaster shop front inserted to eft, ground floor having moulded cornice; renovated, c.2003. Categories of special interest: Architectural, Streetscape/Setting



RPS No.: 369 NIAH No.: 20300217 Structure: House and

Shop **Date:** 1860-1880 In use as: Public House and Residence Additional Use: N/A Historical Use: House

and Shop Rating: Regional

NGR: 113107 ; 188499 Name: Daly's Area: Ennistymon Map: Volume 2 **Townland:** Ennistymon Map reference: I3

Summary description: Terraced single-bay three-storey house with dormer attic, c.1870, with moulded architraves to openings and consoled cornice; renovated, c.1900, with timber pilaster shop front inserted to ground floor having consoles and noulded cornice; renovated, c.1985, with dormer attic added. Categories of special interest: Architectural,

Streetscape/Setting

RPS No.: 370 NIAH No.: 20300220 Structure: House and Shop

Date: 1860-1880 In use as: Commercial Additional Use: N/A Historical Use: House

and Shop Rating: Regional

NGR: 113082 ; 188580 Name: Beauty Salon Area: Ennistymon Map: Volume 2 Map reference: I3 **Townland:** Ennistymon

Summary description: Terraced two-bay three-storey house with dormer attic, c.1870, with single-bay canted oriel window to first floor, string course, moulded architraves to openings and consoled cornice; renovated c.1890, with timber pilaster shop front inserted to ground floor; renovated c.1985.

Categories of special interest: Architectural, Detail/Design,

Streetscape/Setting



RPS No.: 371 NIAH No.: 20300244 **Structure:** House and **Townland:** Ennistymon Shop

Date: 1840-1860 In use as: Commercial

Additional Use: N/A

and Shop Rating: Regional

Name: Garrihy's **NGR:** 113099 ; 188454 Area: Ennistymon Map: Volume 2 Map reference: I3

Summary description: Terraced single-bay two-storey building, c.1850, with moulded architraves to openings and consoled cornice; renovated and re-fenestrated, c.1980, with ground floor re-modeled to accommodate commercial use.

Historical Use: House Categories of special interest: Architectural,

Detail/Design, Streetscape/Setting



RPS No.: 372 NIAH No.: 20300248 Structure: House and

Shop **Date:** 1927 (dated) In use as: Residence Additional Use: N/A Historical Use: House

and Shop Rating: Regional

Name: M. Devitt's NGR: 113102 ; 188415 Map: Volume 2 Area: Ennistymon Townland: Ennistymon Map reference: I3

Summary description: End-of-terrace three-bay two-storey building with dormer attic, 1927 (dated), with timber panelled pilaster shop front to ground floor having curved display windows, consoles, moulded cornice, segmental-headed window openings over with render façade enrichments including architraves, keystones, quoined piers, frieze, two-bay side elevations and two-bay two-storey return to rear; re-roofed, c.1995, with dormer attic. Renovated 2005.

Categories of special interest: Architectural, Detail/Design, Streetscape/Setting, Materials



RPS No.: 374 NIAH No.: 20300242 Structure: House and Shop

Area: Ennistymon Townland: Ennistymon

Name: Ennistymon Medical

NGR: 113107 ; 188518 Map: Volume 2 Map reference: I3

Group,

Date: 1840-1880 In use as: Medical Centre

Additional Use: N/A

Historical Use: House

and Shop

Summary description: Terraced three-bay three-storey building

with dormer attic, c.1860, retaining original fenestration with

moulded architraves to openings and consoled cornice; renovated, c.1985, with replacement timber pilaster shop front inserted to ground floor having moulded cornice.

Categories of special interest: Architectural,

Rating: Regional Detail/Design, Streetscape/Setting, Materials



RPS No.: 377 NIAH No.: 20300206 Structure: House and

Name: Conway's NGR: 113105 ; 188543 **Area:** Ennistymon Map: Volume 2 Townland: Ennistymon Map reference: I3

Shop **Date:** 1850-1870 In use as: Shop Additional Use: N/A

Summary description: Terraced single-bay three-storey house with dormer attic, c.1860; renovated, c.1940, with render pilaster shop front inserted to ground floor having raised ettering and moulded cornice; renovated 2001.

Historical Use: House and Shop

Rating: Regional

Categories of special interest: Architectural, Group,

Streetscape/Setting



RPS No.: 379 **NIAH No.:** 20300234 Structure: House **Date:** 1860-1880 In use as: Residence Additional Use: N/A Historical Use: Residence

Rating: Regional

NGR: 113131 ; 188644 Name: H. Maloney's Map: Volume 2 **Area:** Ennistymon Townland: Ennistymon Map reference: I3

Summary description: End-of-terrace two-bay three-storey house with dormer attic, c.1870, retaining original fenestration with single-bay single-storey canted bay window to right ground

Categories of special interest: Architectural, Interior, Group,

Streetscape/Setting, Materials



RPS No.: 380 NIAH No.: 20300223 Structure: House and Shop

Date: 1780-1800 In use as: Residence Additional Use: N/A Historical Use: House

and Shop Rating: Regional

Name: Connole's NGR: 113130 : 188521 Area: Ennistymon Map: Volume 2 **Townland:** Ennistymon Map reference: I3

Summary description: Terraced two-bay three-storey house, c.1790; renovated, c.1890, with left ground floor remodeled to accommodate commercial use having tripartite window openings; ground floor reconverted to residential use.

Categories of special interest: Architectural, Streetscape/Setting,

Materials



RPS No.: 381 NIAH No.: 20300208 Structure: House and **Date:** 1820-1840

Name: Richardson's Area: Ennistymon Townland: Ennistymon

Map reference: I3 Summary description: Terraced single-bay two-storey house, c.1830; renovated, c.1880, with timber pilaster shop front inserted to ground floor having moulded cornice. Renovated

NGR: 113099 ; 188449

Map: Volume 2

Additional Use: N/A Historical Use: House and Shop

Rating: Regional

In use as: Commercial

2005.

Categories of special interest: Architectural, Group. Streetscape/Setting



RPS No.: 382 NIAH No.: 20300247 Structure: House and

Shop

Date: 1820-1860 In use as: Shop and Residence

Additional Use: N/A Historical Use: House and Shop

NIAH No.: 20300239

Structure: House and

Historical Use: House

In use as: Residence

Additional Use: N/A

Historical Use: House

Rating: Regional

Date: 1850-1870

Rating: Regional

Market

Additional Use: N/A

Historical Use: Butter

In use as: Commercial

Additional Use: N/A

Historical Use:

Rating: Regional

Residence

Date: 1850-1870

In use as: Shop Additional Use: N/A

and Shop

and Shop

Rating: Regional

RPS No.: 384

Shop

Name: James Devitt Hardware NGR: 113100 : 188460 Area: Ennistymon Map: Volume 2 **Townland:** Ennistymon Map reference: I3

Summary description: Terraced two-bay three-storey building with dormer attic, c.1840, with segmental-headed openings to upper floors; renovated, c.1890, with render façade enrichments added including full-height pilasters to upper floors, moulded architraves to openings and moulded cornice; renovated, c.1910, with timber pilaster shop front inserted to ground floor having curved display windows, consoles and moulded cornice.

Categories of special interest: Architectural, Interior, Group, Detail/Design, Streetscape/Setting, Materials

Name: The Salmon Bookshop NGR: 113175 ; 188540 Area: Ennistymon Map: Volume 2 Townland: Ennistymon Map reference: I3

Terraced Summary description: two-bay building, c.1860, retaining original fenestration to upper floors; renovated, c.1900, with timber pilaster shop front inserted to ground floor having consoles and moulded cornice; reroofed, c.1990, with shop front renovated.

Categories of special interest: Architectural, Interior,

Rating: Regional Detail/Design, Streetscape/Setting, Materials

RPS No.: 385 Name: Honan's NGR: 113108 ; 188580 NIAH No.: 20300236 Area: Ennistymon Map: Volume 2 Structure: House and **Townland:** Ennistymon Map reference: I3 Shop Summary description: Terraced two-bay three-storey **Date:** 1820-1860

building, c.1890, with timber pilaster shop front inserted to ground floor having consoles, moulded cornice and render façade enrichments over including moulded architraves to openings and consoled cornice; re-fenestrated, c.1995.

Categories of special interest: Architectural, Detail/Design,

Streetscape/Setting, Materials

RPS No.: 386 Name: Market House **NGR:** 513063 ; 688701 NIAH No.: 20300203 Area: Ennistymon Map: Volume 2 Structure: Market Townland: Ennistymon Map reference: I3 House

Summary description: Detached five-bay double-height former butter market, c.1860, with pair of round-headed door openings In use as: Commercial having gablets over with oculi; partly re-fenestrated, c.1985, to accommodate commercial use. Renovated 2005 and 2014.

Categories of special interest: Architectural, Interior,

Streetscape/Setting

Name: Michael A Nagle RPS No.: 387 NGR: 113193 ; 188539 NIAH No.: 20300241 **Area:** Ennistymon Map: Volume 2 Map reference: I3 Structure: House **Townland:** Ennistymon **Date:** 1860-1880

Summary description: Terraced five-bay two-storey building, c.1870, with round-headed openings to ground floor having moulded architraves, segmental-headed integral carriageway to ight and segmental-headed panel to first floor; re-roofed, c.1990; now in use as offices. Renovated 2006.

Categories of special interest: Architectural, Detail/Design,

Streetscape/Setting, Materials











RPS No.: 391 NIAH No.: 20300215 Structure: House and

Shop

Date: 1840-1860 In use as: House and

Shop

Additional Use: N/A Historical Use: House

and Shop

Rating: Regional

Name: Walls **NGR:** 113106 ; 188477 Area: Ennistymon Map: Volume 2 Map reference: I3 **Townland:** Ennistymon

Summary description: Terraced two-bay three-storey house with dormer attic, c.1850, with render shopfront to ground floor having segmental-headed openings; renovated, c.1990, with dormer attic added. Detached three-bay two-storey rubble stone-built outbuilding with elliptical-headed carriageway to ground floor and square-headed door opening to first floor having gablet over.

Categories of special interest: Architectural, Streetscape/Setting,

Materials



RPS No.: 394 **NIAH No.:** 20300243 Structure: House and

Shop Date: 1840-1880

In use as: Restaurant Additional Use: N/A Historical Use: House and Shop

Rating: Regional

Name: Ginger Lou's Restaurant **NGR:** 113106 ; 188508 Area: Ennistymon Map: Volume 2 Townland: Ennistymon Map reference: I3

Summary description: Terraced three-bay three-storey building with dormer attic, c.1860, retaining original fenestration with moulded architraves to openings and consoled cornice, enovated, c.1930, with timber pilaster shop front inserted to ground floor having cast-iron pillars; reroofed, c.1990, renovated 2004

Categories of special interest: Architectural, Group, Personality Association, Detail/Design, Streetscape/Setting, Materials



RPS No.: 388 NIAH No.: 20300237 Structure: Houses

Date: 1870-1890 In use as: Residence (on left) and Shop (on

right) Additional Use: N/A

Historical Use: House and Shop

Rating: Regional

Name: O'Domhnallain's and NGR: 113061 ; 188557 House beside Market Place Map: Volume 2 Map reference: I3 Area: Ennistymon Townland: Ennistymon

Summary description: Pair of semi-detached single-bay twostorey houses with half-dormer attics, c.1880, retaining original fenestration to right upper floors; house to right enovated, c.1940, with timber pilaster shop front inserted to ground floor having dentilated cornice; house to left refenestrated, c.1980.

Categories of special interest: Architectural, Group, Detail/Design, Streetscape/Setting, Materials



RPS No.: 359 NIAH No.: 20300210

Shops **Date:** 1820-1840 In use as: Uninhabited Additional Use: N/A Historical Use: Houses

and Shops Rating: Regional

Name: Blake and Linnane NGR: 113090 ; 188346 Area: Ennistymon Map: Volume 2 Map reference: I3 Structure: Houses and Townland: Ennistymon

> Summary description: Pair of semi-detached two-bay twostorey houses, c.1830, on a corner site with single-bay side elevations; individually renovated, c.1890, with timber pilaster shop fronts inserted to ground floor having moulded cornices; house to left extended to rear, c.1910, comprising hree-bay single-storey return; house to right extended to rear, c.1920, comprising five-bay two-storey return with singlebay single-storey flat-roofed cantilevered projecting bay to first floor; now disused to ground floor. Linnane's re-roofed

> Categories of special interest: Architectural, Streetscape/Setting, Materials



RPS No.: 363 NIAH No.: 20300214 Structure: House and

Shop Date: 1820-1840 In use as: Shop and

Residence Additional Use: N/A Historical Use: House

and Shop Rating: Regional

NGR: 113109 ; 188368 Name: Carrigg's Map: Volume 2 Area: Ennistymon Map reference: I3 Townland: Ennistymon

Summary description: Terraced two-bay three-storey house, c.1830, on a corner site with two-bay side elevation; renovated, c.1900, with two-bay single-storey lean-to lower end-bay with dormer attic added to front with timber pilaster oub front inserted to ground floor side elevation having moulded cornice; re-fenestrated, c.1990.

Categories of special interest: Detail/Design, Streetscape/Setting



RPS No.: 383 NIAH No.: 20300212 Structure: House and

Shop

Date: 1840-1860 In use as: Public House

Additional Use: N/A Historical Use: House

and Shop Rating: Regional

Name: James Griffin's Pub **NGR:** 113020 ; 188335 Area: Ennistymon Map: Volume 2 **Townland:** Ennistymon Map reference: I3

Summary description: Detached four-bay two-storey house, c.1850, with timber pilaster pub front inserted to left ground floor having moulded cornice; pub front refenestrated, c.1970; re-fenestrated, c.1995.

Categories of special interest: Architectural, Streetscape/Setting



RPS No.: 375 NIAH No.: 20300216 Structure: House and

Shop **Date:** 1860-1880 In use as: Public House and Residence

Additional Use: N/A Historical Use: House and Shop Rating: Regional

NGR: 113076 ; 188499 Name: Eugene's **Area:** Ennistymon Map: Volume 2 Townland: Ennistymon Map reference: I3

Summary description: Terraced single-bay three-storey building, c.1870, originally two-storey; renovated, c.1900, with imber pilaster pub front inserted to ground floor having moulded cornice; renovated, c.1985, with recessed top floor added.

Categories of special interest: Detail/Design, Streetscape/Setting



RPS No.: 389 NIAH No.: 20300228 Structure: House and

Shop **Date:** 1860-1880 In use as: Residential Additional Use: N/A Historical Use: House

and Shop Rating: Regional

Name: O'hEaghrain **NGR:** 113076 ; 188494 Area: Ennistymon Map: Volume 2 Map reference: I3 **Townland:** Ennistymon

Summary description: Terraced two-bay three-storey house, c.1870, with single-bay canted oriel window to first floor and dentilated cornice; renovated, c.1900, with timber pilaster pub front inserted to ground floor having consoles and moulded cornice; renovated, c.1985.

Categories of special interest: Architectural, Streetscape/Setting



RPS No.: 695 10 NIAH No.: N/A **Structure:** Library **Date:** 1970's In use as: Public

Library

Additional Use: N/A

Rating: Local

Name: Ennistymon Library **NGR:** 113036 ; 188496 Map: Volume 2 **Area:** Ennistymon Map reference: I3 **Townland:** Ennistymon

Summary description: Single-storey building, steel space frame structure, extensive glazing, slate and masonry screen walls, steel framed covered entrance walkway. One of a suite of four companion structures in Clare.

Historical Use: Library Categories of special interest: Architectural, Historical, Artistic,

Cultural



RPS No.: 557 NIAH No.: N/A Structure: Mill **Date:** 1650-1850 In use as: Outbuilding Additional Use: N/A Historical Use: Mill

House Rating: Regional

Name: Derry Mill NGR: 111506 ; 191221 Area: Ennistymon Map: Volume 2 Townland: Caherderry Map reference: I3

Summary description: Former two-storey two-bay mill house with remains of mill race to west side, now in use as an outbuilding, multi-period building, used as Cloth Mills and also as Derry mill (corn). Pitched slate roof with Bitumen repairs. Plastic rainwater goods. Rubble sandstone walls with square-headed openings with timber sash windows with concrete sills and timber battened door. The interior is full height with split level floor to west side, with first floor rear doorway giving access to higher exterior ground level. Head-race appears to be blocked off and only timber shaft of mill wheel now remains. Tail-race appears to be culverted and continues south towards stream. A four-bay single-storey cottage with attic and outbuildings. Recorded Monument CL015-067.

Categories of special interest: Architectural, Historical, Archaeological, Technical



123

¹⁰ RPS 695-Tim Murphy subject to proposed deletion

RPS No.: 558 NIAH No.: N/A Structure: Railway Bridge

Date: 1870-1885 In use as: Not in use Additional Use: N/A Historical Use: Bridge

Rating: Regional

Name: Cullenagh Bridge **NGR:** 116481 ; 186605 Area: Ennistymon Map: Volume 2 Townland: Cullenagh Map reference: I3

Summary description: West Clare Railway bridge. Steel and concrete railway bridge c.1880 on rusticated stone abutments. Categories of special interest: Architectural, Detail/Design

Technical



RPS No.: 559 NIAH No.: N/A Structure: House **Date:** 1840-1880 In use as: Residence Additional Use: N/A Historical Use: Residence

Rating: Regional

Summary description: Single-storey three-bay stone built cottage under stone slated roof. Sash windows and small return to rear Restored 2009

NGR: 113116 ; 188874

Map: Volume 2

Map reference: I3

Categories of special interest: Architectural, Cultural,

Vernacular

Name: Anderson's Cottage

Area: Ennistymon

Townland: Sroohill



RPS No.: 392 NIAH No.: 20300218 Structure: House and Shop

Date: 1804 In use as: Shop and Residence

Additional Use: N/A Historical Use: House and Shop

Rating: Regional

NGR:113106 ; 188526 Name: Stack's Map: Volume 2 Area: Ennistymon **Townland:** Ennistymon Map reference: I3

Summary description: End-of-terrace single-bay three-storey house with dormer attic on a corner site with moulded architraves top openings, consoled cornice and two-bay side elevation. Original structure was single storey and was renovated and extended to rear, 1910, comprising two-bay two-storey ower return with timber pilaster pub front inserted to ground floor having moulded cornice; renovated, c.2005.

Categories of special interest: Architectural,

Detail/Design, Streetscape/Setting



RPS No.: 609 NIAH No.: N/A Structure: House **Date:** 1840-1880 In use as: Residence Additional Use: N/A Historical Use: Residence Rating: Regional

Name: Stone Slate Cottage NGR: 115758 ; 188045 Map: Volume 2 Area: Ennistymon Townland: Carrownaclogh Map reference: I3

Summary description: Originally a three-bay single-storey house with stone-slate gabled roof and a central chimney. Advanced sloping flat roof porch to front door under moher flags. Later extension incorporated to right: now appears as four-bay. A range of stone buildings to the rear, some under moher flags.

Categories of special interest: Architectural, Detail/Design Materials



Feakle Area

RPS No.: 182	Name: Aughadereen Bridge NGR: 158161; 189582		
NIAH No.: 20402004	Area: Feakle Map: Volume 2		
Structure: Bridge	Townland: Carracloon Map reference: I5		
Date: 1840-1860	Summary description: Four arch stone bridge over river,		
In use as: Bridge	c.1850, with arches of differing heights, form and date; parapet		
Additional Use: N/A	walls rebuilt c.1995.		
Historical Use: Bridge	Categories of special interes	st: Architectural, Technical,	
Doting: Degional	N. () 1	,	



RPS No.: 111	Name: Church of St. Mary	NGR: 156552 ; 186392
NIAH No.: 20102815	Area: Feakle	Map: Volume 2
Structure: Church	Townland: Feakle	Map reference: I5
Date: 1826	Summary description: Three-l	bay double-height cruciform
In use as: Church	Catholic Church dated 1826. C	Gable-fronted projecting nave,
Additional Use: N/A	with bellcote over. Renovated 19	984. Rusticated gate piers with
Historical Use: Church	cast-iron railings and gates.	
Rating: Regional	Categories of special interest: Ar	chitectural, Interior, Personality

Materials

Detail/Design

Rating: Regional

Rating: Regional

Rating: Regional

Residence

Rating: Regional



Rating: Regional	Categories of special interest: Architectural, Interior, Personality Association, Design, Setting		
RPS No.: 177	Name: Graveyard	NGR: 157125 ; 186735	
NIAH No.: 20402816	Area: Feakle Map: Volume 2		
Structure: Graveyard	Townland: Feakle	Map reference: I5	
Date: 1821-1825	Summary description: Graveyard to former Church of Ireland		
In use as: Graveyard	Church with various cut-stone grave markers and mausolea,		
Additional Use: N/A	c.1823. Cut-stone piers with wrought-iron gates and railings		
Historical Use: Church having finials. Church of Ireland Church built 1823, now			
and Graveyard	demolished. Recorded Monument CL028-023.		

Categories of special interest: Architectural, Historical,



	Č		
	1		
RPS No.: 560	Name: The Lodge	NGR: 1159063 ; 186893	
NIAH No.: N/A	Area: Feakle	Map: Volume 2	
Structure: House	Townland: Garraun	Map reference: I5	
Date: 1895-1920	Summary description: 19th ce	entury three-bay hipped-room	
In use as: Residence	former hunting lodge with a single-storey front elevation and		
Additional Use: N/A	two-storey rear elevation with a two-storey rear return. Restored		
Historical Use:	2008	,	
Hunting Lodge	Categories of special interest: Architectural, Detail/Design		
Rating: Regional	1	, ,	



RPS No.: 561	Name: Former Patterson's Cottage NGR: 155425; 183791		
NIAH No.: N/A	Area: Feakle	Map: Volume 2	
Structure: House	Townland: Kilbarron	Map reference: I5	
Date: 1800-1840	Summary description: Remains	of ruined four-bay cottage,	
In use as: Not in use	comprising base of walls a	and portion of two gables.	
Additional Use: N/A	Personality association: Johnny F	Patterson, famous 19th century	
Historical Use:	circus clown, music hall singer and	d song writer. Ruin conserved	
Residence	2009	<u>c</u>	



	Personality Association		
RPS No.: 562	Name: Caher House	NGR: 155551 ; 191103	
NIAH No.: N/A	Area: Feakle	Map: Volume 2	
Structure: House	Townland: Caher Rice	Map reference: I5	
Date: 1840-1880	Summary description: Mid to late 18th century three-bay two-		
	storey Killaloe slated hip-roofed house, with overhanging eaves.		
	Two-storey extension to rear. House rendered. Central door to		
	front with paneled sides and fan-light over. Stone built stables		



house on lough shore. Restored 2006 Categories of special interest: Architectural, Detail/Design Social

with bellcote to rear, and enclosed farmyard. Also stone-built boat

Categories of special interest: Architectural, Detail/Design

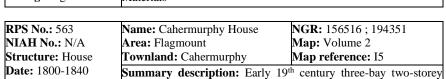
Flagmount Area

RPS No.: 187	Name: Bleach Bridge	NGR: 157038 ; 195712
NIAH No.: 20401302	Area: Flagmount	Map: Volume 2
Structure: Bridge	Townland: Island More	Map reference: I5
D 4 1000 1000	G 7 4 4 G1 1	

Date: 1820-1860 Summary description: Single arch cut-stone road bridge over In use as: Bridge river, c.1840, with cut-stone voussoirs and coursed limestone Additional Use: N/A parapet walls.

Historical Use: Bridge Categories of special interest: Architectural, Technical,

Rating: Regional Materials

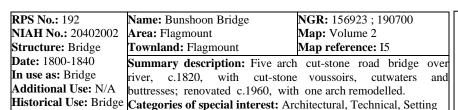


In use as: Residence slated hipped-roof stone house with rear slated gabled return with Additional Use: N/A gable chimney: overlooking Lough Graney. Two central Historical Use: chimneys. Re-roofed 2008

Residence Categories of special interest: Architectural, Vernacular, Detail/

Rating: Regional Design

Rating: Regional









Inagh Area

RPS No.: 208 Name: Inagh Bridge NGR: 120838 ; 181295 **NIAH No.:** 20403203 Area: Inagh Map: Volume 2 Structure: Bridge Townland: Inagh Map reference: I3

Date: 1780-1800 Summary description: Three arch rubble stone road bridge In use as: Bridge over river, c.1790, with cut-stone voussoirs and cutwaters. Additional Use: N/A Categories of special interest: Architectural, Technical, Setting, Historical Use: Bridge Materials

Rating: Regional

Historical Use:

Residence Rating: Regional

RPS No.: 115 Name: Church of the Immaculate NGR: 120824 ; 181193 NIAH No.: 20403201 Conception Map: Volume 2 Structure: Church Map reference: I3 Area: Inagh **Date:** 1850-1860 Townland: Inagh

In use as: Church Summary description: Detached five-bay double-height single-Additional Use: N/A cell Catholic church, built 1858, with pseudo four-centered-Historical Use: Churcharch door to centre having round-headed niche over, renovated Rating: Regional c.1940. Cut-stone piers.

> Categories of special interest: Architectural,

Detail/Design

RPS No.: 564 Name: Fahy's Cottage NGR: 114151 ; 182732 Map: Volume 2 NIAH No.: N/A Area: Inagh Structure: House Map reference: I3 Townland: Knockatullaghaun **Date:** 1800-1850 Summary description: Four-bay single-storey 19th century house In use as: Residence with Moher slate roof. Original condition throughout. Additional Use: N/A

Categories of special interest: Architectural, Vernacular, Detail/Design, Materials





Kilbaha Area

RPS No.: 226 NIAH No.: 20407102 Structure: Pier Date: 1800-1840 In use as: Pier Additional Use: N/A Historical Use: Pier Rating: Regional

Name: Kilbaha Pier NGR: 73833 : 147958 Area: Kilbaha Map: Volume 2 Map reference: I9 Townland: Kilbaha North

Summary description: Rubble stone-built pier, c.1822, stone steps to harbour, rubble stone-built storm wall and cutstone bollards; renovated c.1995. South side of pier displays battered base constructed from roughly coursed sandstone blocks with inset ladders. Concrete walkway with two rough upright mooring posts still in situ. Marked on 1st edition OS Map. Phases of construction are visible at the north end of the pier.



RPS No.: 565 NIAH No.: N/A Structure: Folly **Date:** 1830-1870 In use as: Not in use Additional Use: N/A Historical Use: Library Rating: Regional

Name: Doondalhen Turret **NGR:** 73774 : 147608 Area: Kilbaha Map: Volume 2 Map reference: 19 Townland: Kilbaha South

Categories of special interest: Architectural, Technical

Summary description: Octagonal folly built c.1850 situated on cliff edge once associated with Doondalhen House. Folly is comprised of single-storey octagonal crennelated tower with narrow passageway giving access to tower via flight of cut-stone steps. Flagstone roof originally to tower (now broken). Rubble stone walls of local sandstone with remains of lime render surviving in places especially to interior. Square headed openings, some blocked flag floors, largely intact to interior. The small folly known as the Turret is dramatically situated on a cliff edge over looking the Shannon Estuary.

NGR: 68921 ; 147172

Categories of special interest: Architectural, Historical



RPS No.: 566 NIAH No.: N/A Structure: Lookout

Name: Emergency Period Lookout Post Area: Kilbaha Townland: Kilbaha South

Map: Volume 2 Map reference: 19

Date: 1941-1943 Summary description: Former freestanding concrete Emergency In use as: Not in use period lookout post, built c.1942. Only concrete foundations Additional Use: N/A survive with fragments of concrete walls. Historical Use: Categories of special interest: Architectural, Detail/Design

RPS No.: 337 NIAH No.: 20407103 Structure: House **Date:** 1860-1880

Lookout Post Rating: Local

Centre

Name: Light Keeper's House at **NGR:** 68996 ; 147186 Map: Volume 2 Loop Head Area: Kilbaha Map reference: I9 Townland: Kilbaha South

In use as: Visitors 'Detached three-bay, description: two-storey Summary lighthouse keeper's cottage, c.1870, with single-storey gabled Additional Use: N/A projecting porch to centre and single-bay single-storey flat-Historical Use: roofed end bay to right. Detached five-bay single-storey flat-Lightkeepers House roofed radio station, c.1960, comprising three-bay central block Rating: Regional with single-bay recessed end bay' (NIAH, 2000), currently in use as operation aid to navigational facilities.

Categories of special interest: Architectural, Historical, Technical



RPS No.: 338 NIAH No.: 20407104 Structure: House **Date:** 1850-1870 In use as: Partial Visitor Centre Additional Use: N/A Historical Use: Lightkeepers House

Rating: Regional

Name: Light Keeper's House at NGR: 68976 ; 147186 Loop Head Map: Volume 2 Area: Kilbaha Map reference: I9 Townland: Kilbaha South

Summary description: 'Pair of semi-detached three-bay, twostorey lighthouse keeper's houses, c.1855, on a U-shaped plan with three-bay single-storey central lookout monitor to attic and two-bay two-storey returns to rear. Group of detached twobay single-storey rubble stone built outbuildings incorporating fabric of earlier lighthouse, c.1700' (NIAH, 2000).

Categories of special interest: Architectural, Historical, Technical



RPS No.: 339 NIAH No.: 20407101 Structure: Lighthouse Townland: Kilbaha South **Date:** 1852-1856 In use as: Operational

Historical Use: Lighthouse Rating: Regional Name: Loop Head Lighthouse **NGR:** 68980 ; 147204 Area: Kilbaha Map: Volume 2 Map reference: I9

'Detached single-bay four-storey Summary description: lighthouse, built c.1854, on a circular plan with base batter and Lighthouse with Visitor consoled cantilevered stone walkway having metal-framed glazed Access lantern over' (NIAH, 2000). Assigned Regional rating by Additional Use: N/A NIAH. A small outbuilding beside the lighthouse has a vaulted roof is suggestive of an early date and may represent the vestiges of the original 1670's lighthouse. Recorded Monument CL071-002.

Categories of special interest: Architectural, Interior, Group, Setting



Kilfenora Area

RPS No.: 287
NIAH No.: N/A
Structure:
Towerhouse
Date: 16th and 17th
Century
In use as: Not
inhabited
Additional Use: N/A

Historical Use: Medieval Residence Rating: National Name: Leamaneh Castle
Area: Kilfenora
Townland: Leamaneh

NGR: 123491; 193572
Map: Volume 2
Map reference: I3

Summary description: Detached manor house dated 1643 comprising ruin of stair section of 15th century tower house with later 17th century, Dutch-gabled manor house attached. Associated with Máire Ruadh O'Brien. Recorded Monument CL016-032. Categories of special interest: Architectural, Detail/Design,

Materials, Setting, Unique/Rarity



RPS No.: 124
NIAH No.: 20401605
Structure: Cathedral
Date: 1170-1200
In use as: Partial
Visitor Centre
Additional Use: N/A
Historical Use:
Cathedral
Rating: National

Name: Kilfenora Cathedral
Area: Kilfenora

NGR: 118324; 193981

Map: Volume 2

Map reference: I3

Summary description: Detached single-bay double-height crow-stepped gable-fronted medieval Church of Ireland Cathedral, built c.1180, incorporating fabric of earlier buildings with bellcote over gable having corner finials, reconstructed c.1850; reroofed, c.1970; chancel and vestry now ruinous. Partially restored 2006. Recorded Monument CL016-015.

Categories of special interest: Architectural, Historical, Interior,

Setting, Archaeological Feature



RPS No.: 251
NIAH No.: N/A
Structure: High Cross
Date: 12th Century
In use as: High Cross
Additional Use: N/A
Historical Use: High
Cross

Name: Kilfenora High
Area: Kilfenora
Townland: Kilfenora
Summary descriptio
graveyard dating fro
was taken to Killalo
century. Recorded Mo
Categories of special

Rating: National

Name: Kilfenora High Cross
Area: Kilfenora

NGR: 118475; 193718
Map: Volume 2
Map reference: I3

Summary description: Group of high crosses in Cathedral graveyard dating from the 12th century. One of the crosses was taken to Killaloe Church of Ireland Cathedral in the 19th century. Recorded Monument CL016-015.

Categories of special interest: Architectural, D

etail/Design, Materials, Setting



RPS No.: 005
NIAH No.: 20400903
Structure: House
Date: 1790-1810
In use as: Residence
Additional Use: N/A
Historical Use:
Residence
Rating: National

Name: Ballykeel House
Area: Kilfenora
Townland: Ballykeel South

NGR: 117817; 194824
Map: Volume 2
Map reference: I3

Summary description: Detached five-bay two-storey over basement house, c.1800, with three-bay full-height bowed section to centre of both facades having prostyle diastyle Tuscan portico to entrance front approached by curved flight of steps and tripartite window openings to garden front; reroofed and partly re-fenestrated, c.1990. Detached single-bay two-storey gable-fronted outbuilding with pinnacles and eight-bay side elevations. Detached four-bay single-storey byre with segmental-headed openings; now ruinous. Gateway to front comprising four cutstone piers with curved walls and pair of square-headed pedestrian gates.

Categories of special interest: Architectural, Interior, Detail/Design



RPS No.: 006
NIAH No.: 20400905
Structure: House
Date: 1800-1820
In use as: Residence
Additional Use: N/A
Historical Use:
Residence
Rating: Regional

Name: Ballyshanny House
Area: Kilfenora
Townland: Ballyshanny

NGR: 118703; 195013

Map: Volume 2

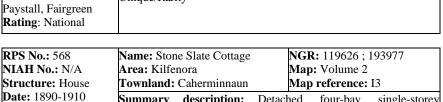
Map reference: I3

Summary description: Detached three-bay two-storey house with stone slate roof, c.1810, with two-bay single-storey flanking wings; renovated internally, c.1850; renovated, c.1960, with single-bay single-storey flat-roofed projecting glazed porch added to front; re-fenestrated, c.1985. Cut-stone piers with cast-iron gates.

Categories of special interest: Architectural, Interior, Detail/Design



RPS No.: 010 Name: Fanta Deanery **NGR:** 117151 ; 194566 NIAH No.: 20400904 Area: Kilfenora Map: Volume 2 Structure: House Townland: Fanta Glebe Map reference: I3 **Date:** 1813 Summary description: Detached three-bay two-storey Glebe In use as: Not in use House with stone slate roof, retaining original aspect with Additional Use: N/A single-bay single-storey cut-stone-built flat-roofed projecting Historical Use: porch to centre, slate-hung side elevations and single-bay single-Residence storey return to rear. Cut-stone piers with iron gates. Constructed Rating: Regional 1813 (Lewis). Recorded Monument No.: CL009-087 Categories of special interest: Architectural, Interior. Detail/Design NGR: 119258 ; 194412 RPS No.: 013 Name: Hollywell House NIAH No.: 20400902 Area: Kilfenora Map: Volume 2 Structure: House Townland: Maryville Map reference: I3 **Date:** 1780-1800 Summary description: Detached five-bay two-storey house, In use as: Residence 2.1790, possibly originally three-storey with Venetian door Additional Use: N/A ppening to centre having block-and-start surround and four-bay Historical Use: wo-storey return to rear; top floor possibly removed, c.1910. Residence Detached four-bay single-storey rubble stone-built outbuilding; Rating: Regional reroofed, c.1920. Cut-stone piers with moulded capping. Categories of special **interest:** Architectural, Detail/Design, Materials RPS No.: 491 Name: Nagles **NGR:** 119176 ; 194898 NIAH No.: N/A Area: Kilfenora Map: Volume 2 Structure: House Townland: Ballykerin Map reference: I3 **Date:** 1790-1810 Summary description: Two-storey three-bay gabled moher-In use as: Residence slated house, c.1800. Renovated 2007. Additional Use: N/A Categories of special interest: Materials, Design, Setting Historical Use: Residence Rating: Local RPS No.: 503 NGR: 116790 ; 192062 Name: Forgaard's Cottage NIAH No.: N/A Area: Kilfenora Map: Volume 2 Structure: House Townland: Doon Map reference: I3 **Date:** 1840-1860 Summary description: Single-storey four-bay moher-slated stone In use as: Residence cottage c.1850 with outbuildings, restored 2003. Additional Use: N/A Categories of special interest: Materials, Design, Setting Historical Use: Residence Rating: Local RPS No.: 490 Name: Pay-stall **NGR:** 118487 ; 194139 NIAH No.: N/A Area: Kilfenora Map: Volume 2 Map reference: I3 Structure: Platform Townland: Kilfenora **Date:** 1740-1760 Summary description: Oval crenellated rendered stone platform In use as: Platform associated with livestock fairs in Kilfenora. Restored c.2004. Additional Use: N/A Categories of special interest: Detail/Design, Materials, Setting. Historical Use: Unique/Rarity



NIAH No.: N/A
Structure: House
Date: 1890-1910
In use as: Not
inhabited
Additional Use: N/A
Historical Use:

Area: Kilfenora
Townland: Caherminnaun
Map: Volume 2
Map reference: I3
Summary description: Detached four-bay single-storey rendered house with stone roof and advanced flat-roofed porch extension to rear, built c.1900; two central chimneys. Remains of sash windows under square heads.

Categories of special interest: Architectural Detail/Design

Residence

Rating: Local

Categories of special interest: Architectural, Detail/Design, Vernacular



RPS No.: 569 NIAH No.: N/A Structure: Weighbridge House **Date:** 1880-1920 In use as: Not in use Historical Use: For


Additional Use: N/A weighing agricultural

produce Rating: Regional Name: Weighbridge House **NGR:** 118370 ; 193954 Area: Kilfenora Map: Volume 2 Townland: Kilfenora Map reference: I3

Summary description: Small detached single-bay single-storey lean-to former weighbridge, built c.1910. Stone slate roof with concrete ridge.

Categories of special interest: Architectural, Historical, Social,

Technical



RPS No.: 144 NIAH No.: 20401606 Structure: Church **Date:** 1831

In use as: Church Additional Use: N/A Historical Use: Church renovated, c.1980.

Rating: Regional

NGR: 121629 ; 190782 Name: St. Attracta's Church Area: Kilfenora Map: Volume 2 Townland: Inchovea Map reference: I3

Summary description: Detached three-bay double-height single-cell Catholic Church, with bellcote over left gable end, polygonal chancel to right and sacristy to rear; extensively

Categories of special interest: Architectural, Interior,

Detail/Design

Area: Kilfenora

Name: St. Fachanan's Church

NGR: 118172 Map: Volume 2

double-height

RPS No.: 152 **NIAH No.:** 20401601 Structure: Church **Date:** 1820-1840 In use as: Church Additional Use: N/A

Rating: Regional

Townland: Kilfenora Map reference: I3 Summary description: Detached three-bay Catholic Church, on a cruciform plan comprising single-bay gable-fronted projecting nave with bellcote over gable, rose Historical Use: Church window, single-bay single-storey gabled projecting porch to front, three-bay side elevations having single-bay transepts and single-

bay chancel to rear with two-bay single-storey flat-roofed sacristy; partly remodeled internally, 1988; reroofed, 1996. Re-rendered in

Categories of special interest: Architectural, Interior, Streetscape/Setting



Kilkee Area

RPS No.: 398 NIAH No.: 20301001 Structure: Bank Date: 1880-1900 In use as: Residence Additional Use: N/A Historical Use: Bank Rating: Regional

Name: Former Allied Irish Bank NGR: 88641 ; 159921 Area: Kilkee Map: Volume 2 Map reference: I9 Townland: Kilkee

Summary description: Detached three-bay two-storey part-raised basement red brick bank, c.1890, with two-bay wo-storey advanced bay to left having single-bay full-height canted bay window, square-headed door opening with limestone ashlar consoled scrolled pediment approached by flight of steps and single-bay recessed end bay to right; re-fenestrated c.1995. Categories of special interest: Architectural, Interior,

Detail/Design, Streetscape/Setting



RPS No.: 305 NIAH No.: N/A Structure: House **Date:** 19th Century In use as: Residence Additional Use: N/A Historical Use:

Residence

Rating: Regional

NGR: 85012 ; 156606 Name: Thatched Cottage near Map: Volume 2 Cross Map reference: 19 Area: Kilkee Townland: Cross Summary description: Detached single-storey four-bay thatched

house with single-storey single-bay thatched outbuilding at right angles.

Categories of special interest: Architectural, Detail/Design.

Materials, Vernacular

RPS No.: 399 **NIAH No.:** 20301002 Structure: Bank Date: 1870-1890 In use as: Bank Additional Use: N/A Historical Use: Bank Rating: Regional

Name: Bank of Ireland NGR: 88591 : 159873 Area: Kilkee Map: Volume 2 Townland: Kilkee Map reference: 19

Summary description: Detached seven-bay two-storey bank, c.1880, on a corner site with three-bay recessed central block, wo-bay advanced end bays, two-bay side elevations and single-bay two-storey flat-roofed return to rear; re-fenestrated c.1990.

Categories of special interest: Architectural, Interior,

Streetscape/Setting



RPS No.: 511 NIAH No.: 20301009 Structure: Boathouse In use as: Boathouse

Name: East End Boathouse NGR: 88496 : 160422 Area: Kilkee Map: Volume 2 Townland: Dough Map reference: 19

Date: Late 19th Century Summary description: 'Detached single-bay single-storey gablefronted boathouse, c.1890, originally with segmental-headed door Additional Use: N/A opening and four-bay side elevations; renovated c.1940, opening Historical Use: remodelled to accommodate commercial use and use as store' Boathouse NIAH, 2000). Section of cobbling survives to front of boathouse. Rating: Regional The cobbling is composed of the local Namurian sandstone laid in narrow horizontal strips. This may reflect the earlier surface of the slipway.

Categories of special interest: Architectural, Cultural, Technical



RPS No.: 481 NIAH No.: 20301012 Structure: Church **Date:** 1860-1880 In use as: Church Additional Use: N/A Historical Use: Church Rating: Local

Name: Church at Geraldine Place NGR: 88041; 159694 Area: Kilkee Map: Volume 2 Townland: Kilkee Map reference: 19

Summary description: Detached three-bay single-storey gablefronted single-cell Methodist Church, c.1870, with single-bay single-storey gabled projecting porch to centre approached by flight of steps having oculus over and three-bay side elevations; renovated, c.1995. Cast-iron piers with cast-iron gates and ailings.

Categories of special interest: Architectural, Detail/Design, Streetscape/Setting



RPS No.: 410 NIAH No.: 20301011 Structure: Church Date: 1840-1850 In use as: Church Additional Use: N/A Historical Use: Church

Rating: Regional

Name: St. James's Church
Area: Kilkee
NGR: 88446; 159610
Map: Volume 2
Map reference: I9

Summary description: Detached three-bay double-height gable-fronted coursed rubble stone-built single-cell Church of Ireland Church, c.1845, with bellcote over gable, single-bay single-storey gabled projecting porch to front, diagonal stepped buttresses, four-bay side elevations and single-bay recessed entral bay to rear. Rubble stone boundary walls with aedicule having crenellated roof parapet and central urn finial. Cast-iron piers, c.1935, with cast-iron gates.

Categories of special interest: Architectural, Detail/Design,

Streetscape/Setting, Materials

RPS No.: 238
NIAH No.: N/A
Structure: Oratories
Date: Early Christian
In use as: Not in use
Additional Use: N/A
Historical Use:

Oratory **Rating**: Local Name: Bishop's Island
Area: Kilkee

Townland: Bishop's Island

NGR: 85610; 159430

Map: Volume 2

Map reference: I9

Summary description: Early Christian Oratories situated on inaccessible sea stack in the Atlantic. Recorded Monument CL055-004001-004

Categories of special interest: Architectural, Setting, Historical



RPS No.: 402 NIAH No.: 20301022 Structure: House Date: 1840-1850 In use as: Residence Additional Use: N/A Historical Use: Residence

Rating: Regional

RPS No.: 395

Name: Clifton
Area: Kilkee
NGR: 88042; 160108
Map: Volume 2
Townland: Kilkee
Map reference: I9

Summary description: Semi-detached four-bay two-storey house, c.1845, on a corner site retaining original aspect with elliptical-headed door opening having timber pilaster door case, fanlight, moulded architraves to openings having keystones and two-bay side elevation. Restored 2011

Categories of special interest: Architectural, Streetscape/Setting,

Materials



NIAH No.: 20301025 Structure: House Date: 1860-1900 In use as: Residence Additional Use: N/A Historical Use: Residence

Rating: Regional

Name: 2 Lower McDonnell
Terrace
Area: Kilkee
Townland: Kilkee

NGR: 87918; 160138
Map: Volume 2
Map reference: I9

Summary description: Terraced two-bay two-storey house c.1880, retaining original aspect with single-bay single-storey flat-roofed projecting porch to left having moulded cornice, single-bay canted oriel window over and single-bay full-height canted bay window to right; one of six.

Categories of special interest: Architectural, Group,

Streetscape/Setting, Materials



RPS No.: 396 NIAH No.: 20301023 Structure: House Date: 1845-1847 In use as: Residence Additional Use: N/A Historical Use: Residence

Rating: Regional

Name: 3 Clifton Terrace
Area: Kilkee
Townland: Kilkee

NGR: 88065; 160088
Map: Volume 2
Map reference: 19

Summary description: Detached three-bay two-storey house, built 1846, retaining original aspect with elliptical-headed door opening to centre having timber pilaster door case and fanlight approached by flight of steps. Cut-stone octagonal piers with cast-iron gates.

Categories of special interest: Architectural, Detail/Design,

Streetscape/Setting, Materials



RPS No.: 400
NIAH No.: 20301014
Structure: House
Date: 1860-1900
In use as: Residence
Additional Use: N/A
Historical Use:
Residence
Rating: Regional

Name: Bayview House
Area: Kilkee
NGR: 87872; 159825
Map: Volume 2
Map reference: I9

Summary description: Detached three-bay two-storey house, c.1880, with segmental-headed door opening to centre having timber pilaster door case and fanlight, consoled eaves and single-bay single-storey recessed end bay to left; re-roofed, c.1990.

Categories of special interest: Architectural, Streetscape/Setting



RPS No.: 397 NIAH No.: 20301026 Structure: House **Date:** 1860-1880 In use as: Residence Additional Use: N/A Historical Use: Residence Rating: Regional

NGR: 88138 ; 159784 Name: 8 Marine Parade Area: Kilkee Map: Volume 2 Townland: Kilkee Map reference: 19

Summary description: Terraced five-bay single-storey house, c.1870, retaining original aspect with elliptical-headed door opening to centre having timber pilaster door case and hood moulding over, single-bay single-storey flanking canted bay windows and square-headed window openings to end bays having hood mouldings over; one of eight.

Categories of special interest: Architectural,

Streetscape/Setting, Materials

Name: Bernadette House

Area: Kilkee

Townland: Kilkee

NGR: 88821 ; 159917 Map: Volume 2 Map reference: 19

NGR: 88513 ; 159786

Map: Volume 2

Map reference: 19

NIAH No.: 20301008 Structure: House **Date:** 1840-1860 In use as: Post Office and Residence Additional Use: N/A Historical Use: Residence Rating: Regional

Historical Use:

Rating: Regional

RPS No.: 409

NIAH No.: 20301021

In use as: Residence

Additional Use: N/A

Structure: House

Date: 1840-1850

Historical Use:

Rating: Regional

Residence

Residence

RPS No.: 401

Summary description: End-of-terrace four-bay two-storey house, 2.1850, with moulded architraves to openings and single-bay side elevations; renovated, c.1920, with render pilaster shop front nserted to left ground floor having consoles with Celtic motifs and moulded cornice; now disused to left ground floor. Restored

Categories of special interest: Architectural, Vernacular,

Streetscape/Setting, Materials

RPS No.: 408 Name: Myles' Creek Guesthouse NIAH No.: 20301004 Area: Kilkee Structure: House Townland: Kilkee **Date:** 1880-1900 In use as: Guest House Additional Use: N/A

Summary description: End-of-terrace four-bay two-storey house, c.1890, with single-bay full-height canted bay windows to left, segmental-headed door opening with timber pilaster door case, timber pilaster shop front to right, ground floor having moulded cornice with single-bay canted oriel windows over and two-bay two-storey return to rear; re-roofed, c.1995, to accommodate use as guesthouse.

Categories of special interest: Architectural, Detail/Design,

Streetscape/Setting, Materials

Name: Sykes House **NGR:** 88067 : 160103 Area: Kilkee Map: Volume 2 Townland: Kilkee Map reference: I9

Summary description: Detached three-bay two-storey house, c.1845, on a corner site retaining original aspect with ellipticalneaded door opening having timber pilaster doorcase, moulded architraves to openings, two-bay side elevations and four-bay two-storey lower return to rear.

Categories of special interest: Architectural, Streetscape/Setting,

Materials

RPS No.: 411 NIAH No.: N/A Structure: House **Date:** 1830-1840 In use as: Residence Additional Use: N/A Historical Use: Residence Rating: Local

Historical Use:

Rating: Regional

Residence

Name: West End House NGR: 88022 ; 159919 Area: Kilkee Map: Volume 2 Townland: Kilkee Map reference: 19

2.1835, with segmented arched fanlight over door with two sideights. Associated with Ms. Charlotte Brontë, English writer.

Summary description: End of terrace two-storey four-bay house, Categories of special interest: Historical, Literary Association

NGR: 87902 ; 159883

Map: Volume 2

Map reference: 19

RPS No.: 404 Name: Rose Lodge NIAH No.: 20301017 Area: Kilkee Structure: House Townland: Kilkee **Date:** 1840-1860 In use as: Residence Additional Use: N/A

Summary description: Semi-detached three-bay two-storey over pasement house, c.1850, with round-headed door opening to ight having timber pilaster doorcase and fanlight approached by flight of steps and moulded architraves to openings.

Categories of special interest: Architectural, Artistic













RPS No.: 407 NIAH No.: 20301024 Structure: Houses **Date:** 1800-1840 In use as: Residences Additional Use: N/A Historical Use: Residences Rating: Regional

NGR: 88056 ; 160022 Name: Pair of Houses, West End Area: Kilkee Map: Volume 2 Townland: Kilkee Map reference: 19

Summary description: Pair of semi-detached three-bay twostorey houses, c.1820, with segmental-headed door openings having timber pilaster door cases, tripartite window openings over and moulded architraves to openings having keystones; house to right re-fenestrated, c.1995.

Categories of special interest: Architectural, Streetscape/Setting,

Materials



RPS No.: 403 NIAH No.: 20301006 Structure: Railway Station **Date:** 1891-1893 In use as: Residence Additional Use: N/A Historical Use: Railway Station Rating: Regional

Name: Former Railway Station **NGR:** 88805 ; 159689 Area: Kilkee Map: Volume 2 Townland: Kilkee Map reference: 19

Summary description: Detached seven-bay one and a half-storey railway station, built c. 1892, with pair of single-bay singlestorey flat-roofed projecting porches, seven-bay single-storey lean-to canopy over platform to front with cast-iron columns, brackets and two-bay single-storey flat-roofed lower return to rear; renovated and extended to left, c.1970, comprising two-bay single-storey flat-roofed lower end bay to accommodate residential

Categories of special interest: Architectural, Historical,

Streetscape/Setting



RPS No.: 406 **NIAH No.:** 20301003 Structure: Shop and House

Date: 1860-1880 In use as: Shop Additional Use: N/A Historical Use: Shop

and House Rating: Regional

Name: Nolan's NGR: 88557 : 159832 Area: Kilkee Map: Volume 2 Townland: Kilkee Map reference: I9

Summary description: Terraced four-bay two-storey house, c.1870, with render tiled pilaster shop front to ground floor having consoles with Celtic motifs, moulded cornice and facade enrichments over including continuous hood moulding over segmental-headed window openings; shop front re-fenestrated, .1985.

Categories of special interest: Architectural, Streetscape/Setting,

Materials



RPS No.: 570 NIAH No.: N/A Structure: Well house **Date:** 1770-1790 In use as: Well Additional Use: N/A Historical Use: Spa Well House

Rating: Regional

NGR: 86410 : 158854 Name: Foohagh Spa Well Map: Volume 2 Area: Kilkee Townland: Foohagh Map reference: 19

Summary description: Detached single-bay single-storey square stone built spa well house, c.1780. Originally slated and externally rendered with castellated top. Recorded Monument CL055-006.

Repaired 2012

Categories of special interest: Architectural, Detail/Design,

NGR: 88486 ; 159818

Map: Volume 2

Map reference: I9

Technical



RPS No.: 571 NIAH No.: N/A Structure: Cinema **Date:** 1940-1960

Arcade Additional Use: N/A Historical Use:

Cinema Rating: Regional

Name: Arcadia Cinema Façade and Entrance Lobby

Area: Kilkee Townland: Kilkee

In use as: Amusement Summary description: Terraced multiple-bay three-storey cinema, built c.1950, comprising rendered façade with stepped pow-shaped central bay. Currently in use as an amusement arcade. Square-headed windows. Only Facade and Entrance lobby are Protected Structures.

> Categories of special interest: Architectural, Detail/Design, Historical



RPS No.: 572 NIAH No.: N/A Structure: Band Stand **Date:** 1930-1950 In use as: Band Stand Additional Use: N/A

Historical Use: Band Stand

Rating: Regional

NGR: 88353 ; 159772 Name: Band Stand Area: Kilkee Map: Volume 2 Townland: Kilkee Map reference: 19

Summary description: Octagonal in plan freestanding bandstand, built c.1940. Felted octagonal roof capped with a cast-iron spike. This former bandstand is of architectural and technical merit. It is also of social and cultural interest reflecting the pastimes and entertainment of this seaside resort. Repaired 2014

Categories of special interest: Architectural, Detail/Design,

Technical



RPS No.: 573 NIAH No.: N/A Structure: Shop and House

Date: 1850-1870 In use as: Residence Additional Use: N/A Historical Use:

Residence and Public House

Rating: Regional

Name: Murphy's Bar NGR: 88785 : 160031 Area: Kilkee Map: Volume 2 Townland: Kilkee Map reference: 19

Summary description: Terraced three-bay two-storey gabled house, c.1860, with rendered pub front to ground floor still intact. Pitched Killaloe slate roof and rendered walls with rendered quoins and ornate rendered window surrounds. Renovated 2016.

Categories of special interest: Architectural, Detail/Design,

Social



RPS No.: 574 NIAH No.: N/A Structure: House **Date:** 1900-1920 In use as: Residence Additional Use: N/A Historical Use: Residence Rating: Regional

Name: Parochial House **NGR:** 88706 ; 159744 Map: Volume 2 Area: Kilkee Townland: Kilkee Map reference: 19

Summary description: Three-bay two-storey hipped roof house, built c.1910. Rendered walls and modern porch to front elevation Categories of special interest: Architectural, Detail/Design

RPS No.: 308 NIAH No.: 20301005 Structure: Gate Piers **Date:** 1830-1840 In use as: Gate Piers Additional Use: N/A Historical Use: Gate Piers

Rating: Local

RPS No.: 576

Name: Chapel Gate Piers and NGR: 88753 ; 159795 Boundary Wall Map: Volume 2 Area: Kilkee Map reference: 19 Townland: Kilkee

Summary description: Square profile cut limestone gate piers pedded in lime mortar with plain square single-stone caps c. 1835 and adjoining rubble stone boundary wall. Piers repaired

Categories of special interest: Architectural, Streetscape/Setting,

Materials




NIAH No.: N/A Structure: Sea Wall and Promenade Date: 1845-1865 In use as: Sea Wall and Promenade Additional Use: N/A Historical Use: Sea Wall and Promenade Rating: Regional

Name: Seawall and Promenade at NGR: 88598; 160012 Map: Volume 2 Strandline Area: Kilkee Map reference: 19 Townland: Dough

Summary description: Stone built seawall of local thin bedded sandstone built as famine relief scheme with later sections of epair evident. Walls are constructed from roughly coursed cut sandstone blocks. A now blocked arched opening at the northern end of the wall displays cut-stone voussoirs and there is a section of rock faced cut-sandstone walls near the slipway with a flight of inset cut-sandstone steps nearby (just below Wellington Square). The wall to the road appears to be later than the sea wall and is constructed from uncoursed rubble stone with large sandstone blocks laid as coping. During the 20th century much of the central section of the seawall was added to forming a promenade and green spaces. This later section also displays rubble stone walls with a base batter. Badly damaged in storm 2014 - repaired 2015/2016.

Categories of special interest: Architectural, Historical, Social, **Fechnical**



RPS No.: 577 NIAH No.: N/A Structure: Slipway Date: 1880-1920 In use as: Not in use Additional Use: N/A Historical Use:

Slipway

Rating: Regional

Name: Former Slipway
Area: Kilkee
Townland: Farrihy

NGR: 90643; 163814
Map: Volume 2
Map reference: I9

Summary description: Slipway, built c.1900, extending steeply from rocky shoreline down to sea on south side of Farrihy Bay. Comprising finely built sidewalls of coursed rock-faced sandstone which display a battered base. Section of north face of wall largely concrete rendered. Inner face of walls composed of uncoursed random rubble, Remains of lime and later concrete pointing survive in places. The walkway is infilled with rubble made up of the local sandstone which has the remains of a concrete rendered walkway. Walkway is largely eroded away. Sidewalls measure approx. 0.60m thick. Slipway itself measures 4.9m wide by approximately 40m long. This slipway is located in a visually stunning location overlooking Farrihy Bay. The seashore in this area is comprised of exposed beds of sandstone rising at an angle from the ground. This stone probably provided the building stone for the slipway.

Categories of special interest: Architectural, Detail/Design



RPS No.: 578 NIAH No.: N/A Structure: Slipway Date: 1880-1920 In use as: Slipway Additional Use: N/A Historical Use:

Historical Use: Slipway Rating: Regional Name: Marine Parade
Area: Kilkee
Townland: Kilkee Upper

NGR: 88095; 159874
Map: Volume 2
Map reference: I9

Summary description: Stone slipway, built c.1900, leading steeply from roadside down to beach. Constructed from local thinbedded sandstone with sidewalls of coursed rock-faced sandstone blocks with kerb-stones comprised of long narrow upright sections also rock-faced. Cobbling still intact to surface consists of narrow lengths of worn sandstone. Some later concrete pointing visible in places. A modern aluminum railing is fitted on one side of the slipway. The slipway is flanked on either side by the sea wall, which also displays rock-facing. This slipway is not marked on the first edition (1842) O.S. map. It is marked *Slip* on the revised 1915 O.S. map.

Categories of special interest: Architectural, Detail/Design



RPS No.: 579 NIAH No.: N/A Structure: Sea Baths Date: 1940-1980 In use as: Sea Baths Additional Use: N/A Historical Use: Sea Baths

Baths **Rating**: Local Name: Sea Baths
Area: Kilkee
Townland: Kilkee Upper

NGR: 87777; 160224
Map: Volume 2
Map reference: I9

Summary description: Bathing area comprising two flat-roofed rectangular in plan former changing rooms, built c.1960, now boarded up. Area is accessed from a small opening in the wall on MacDonald Terrace and a small flight of cut-stone steps which lead to former changing facilities and later concrete steps. Like the nearby Pollock Holes it probably has a long tradition of use predating the construction of the changing facility, as evidenced by stone steps leading down from the opening in wall on MacDonald Terrace.

Categories of special interest: Social, Technical



Kilkishen Area

	IXIIKI	isiicii Al ca	
RPS No.: 081 NIAH No.: N/A Structure: House Date: 1799 In use as: Not inhabited Additional Use: N/A Historical Use: Residence Rating: Local	Name: Cullaun Castle Area: Kilkishen Townland: Cullaun Summary description: Ruinous over basement house, dated 1799 three-bay bow-front. Tri-partite s Associated with Tom Steele, inve universal suffrage. Categories of special interest: Materials	with cut-stone dressings, and tone windows to ground floor. entor, engineer and supporter of	
RPS No.: 315 NIAH No.: N/A Structure: Turret/Gazebo Date: 1790 In use as: Not in use Additional Use: N/A Historical Use: Turret/Gazebo Rating: Local	Name: Steele's Turret Area: Kilkishen Townland: Cullane Summary description: Turret/g octagonal stone viewing tower on e Cullaun. Associated with Tom Ste friend of Daniel O'Connell. Categories of special interest: Materials, Setting, Technical	elevated site over looking Lough ele inventor, Philanthropist and	
RPS No.: 285 NIAH No.: N/A Structure: Towerhouse Date: 15 th -16 th Century In use as: Not in use Additional Use: N/A Historical Use: Medieval Residence Rating: Regional		1980's. Recorded Monument	
RPS No.: 125 NIAH No.: 20404304 Structure: Church Date: 1809-1813 In use as: Cultural Centre Additional Use: N/A Historical Use: Church Rating: Regional	Townland: Kilkishen Summary description: Detached fronted rubble stone-built sing Church, dated 1811, with sing	le-cell Church of Ireland gle-bay three-storey crenellated stepped buttresses and two-bay vated, re-developed and opened	
RPS No.: 352 NIAH No.: 20404306 Structure: Gate and Piers Date: 1750-1770 In use as: Gateway Additional Use: N/A Historical Use: Gate and Piers Rating: Regional	Name: Kilkishen House Entrance Gate and Piers Area: Kilkishen Townland: Kilkishen Demesne Summary description: Gateway comprising four cut-stone paneled having cast-iron gates and railings. Categories of special interest: De	l piers with segmental capping	
RPS No.: 082 NIAH No.: 20403518 Structure: House Date: 1780-1820 In use as: Residence Additional Use: N/A Historical Use:	Name: Derrymore House Area: Kilkishen Townland: Derrymore East Summary description: Detached c.1800; renovated, c.1940; extend single-bay two-storey flat-roofed cast-iron gates.	led to rear, c.1970, comprising	



Categories of special interest: Architectural, Detail/Design

Rating: Regional

Residence

cast-iron gates.

RPS No.: 076 NIAH No.: 20404312 Structure: House **Date:** 1800-1840 In use as: Not inhabited Additional Use: N/A Historical Use: Residence Rating: Regional

Name: Belvoir House **NGR:** 150663 ; 170868 Area: Kilkishen Map: Volume 2 **Townland:** Belvoir Demesne Map reference: I8

Summary description: Remains of detached five-bay twostorey over basement sandstone-built Gothic-style house with dormer attic, c.1820, with projecting porch to centre having corner pinnacles, hood mouldings over openings and gable over central bay; burnt 1880; now ruinous. Detached rubble stonebuilt single-cell Lady's Chapel, built 1862-1863, with lancet-arch openings, stepped buttresses, bellcote over right gable end and three-bay single-storey crenellated connecting screen wall to left on an L-shaped plan with lancet-arch openings and gable. Group of detached outbuildings, c.1840, about a courtyard comprising; nine-bay two-storey stable building with half dormer attic with round-headed integral carriageway and lunette window openings; now in residential use; three-bay two-storey house retaining original fenestration: single-bay double-height building with elliptical-headed integral carriageway. Gateway, c.1849, comprising four cut-stone piers with cornice, pyramidal capping and curved walls having stile to right.

Categories of special interest: Architectural, Internal, Group, Personality Association, Design, Setting, Materials



RPS No.: 087 NIAH No.: N/A Structure: House **Date:** 1730-1750 In use as: Not in use Additional Use: N/A Historical Use: Residence

Rating: National

Name: Kilkishen House NGR: 148707 : 172516 Area: Kilkishen Map: Volume 2 Map reference: I8 Townland: Kilkishen

Summary description: Two-storey seven-bay house c.1740, outbuildings and gate lodge. House contains oval ballroom, ornate plaster ceilings and elliptical cut stone door case.

Categories of special interest: Architectural, Design, Internal,

Materials



RPS No.: 497 NIAH No.: N/A Structure: House **Date:** 1870-1890 In use as: Residence Additional Use: N/A Historical Use:

Name: Murphy's **NGR:** 149510 ; 173029 Area: Kilkishen Map: Volume 2 Townland: Kilkishen Map reference: I8

Summary description: Terraced three-bay two-storey gabled

house, c.1880.

Categories of special interest: Setting, Design/Detail,

Materials, Vernacular



Rating: Local RPS No.: 580 NIAH No.: N/A Structure: House

Date: 1780-1800

Additional Use: N/A Historical Use: Residence Rating: Regional

In use as: Not

inhabited

Residence

Name: Sunville House NGR: 149537 ; 173480 Area: Kilkishen Map: Volume 2 Townland: Teeronea Map reference: I8

Summarydescription: Two-storey five-bay hipped-roof Georgian

country house, c.1790, now derelict.

Categories of special interest: Architectural, Detail/Design



RPS No. 698 NIAH No.: N/A Structure: Forge /Smithv

Name: The Old Forge Area: Kilkishen Townland: Clonlea

Map: Volume 2 Map reference: I8 Summary description: Detached roadside two-bay single-storey

NGR: 149778 ; 173210

Date: 1810-1830 In use as: Store Additional Use: N/A Historical Use: Forge Rating: Local

rubble-built limestone former forge, c.1820. Built into raised field to rear. Corrugated iron roof. Metal door and window shutter. Template for iron wheel tyre in adjoining yard. Shown on 1840 1s edition OS Map

Categories of special interest: Materials, Cultural, Streetscape.



NGR: 149802 ; 173189.99 **Map:** Volume 2 NIAH No.: N/A Cottage Map reference: I8 Structure: House Area: Kilkishen **Date:** 1800-1840 Townland: Clonlea In use as: Store Summary description: Detached roadside three-bay single-storey Additional Use: N/A Historical Use: gabled rubble built limestone former dwelling, historically associated with the adjacent forge, c1820. Brick relieving arches Residence Rating: Local and gable chimneys. Natural slate roof damaged to rear. Shown on 1840 1st Edition Ordnance Survey Map. Categories of special interest: Materials, Cultural, Streetscape

Name: The Old Blacksmith's

RPS No. 699



Killadysert Area

RPS No.: 164 NIAH No.: 20301107 Structure: Church Date: 1827-1831 In use as: Church

Name: St. Michael's Church Area: Killadysert Townland: Killadysert

NGR: 125094 ; 158465 Map: Volume 2 Map reference: Ill

Additional Use: N/A Historical Use: Church Rating: Regional

Summary description: Detached five-bay double-height coursed cut-stone-built Gothic-style Catholic Church, dated 1829, on a T-shaped plan comprising single-bay gable-fronted projecting nave with bellcote over gable, four-centered arch door opening having hood moulding over, corner pinnacles and three-bay side elevations having two-bay transepts; renovated, c.1985. Detached

single-bay single-storey outbuilding. Cut-stone piers.

Categories of special interest: Architectural,

Streetscape/Setting



RPS No.: 446 NIAH No.: 20406901 Structure: House **Date:** 1760-1780 In use as: Not in use Additional Use: N/A Historical Use: Residence, Convent and School Rating: National

Name: Cahiracon House **NGR:** 123189 ; 154995 Area: Killadysert Map: Volume 2 Townland: Čahiracon Map reference: I11

Summary description: Detached five-bay three-storey basement Georgian house, c.1770, with single-bay single-storey flat-roofed limestone ashlar projecting ionic porch to centre approached by curved flight of steps having dentilated cornice and balustrade; renovated and extended, 1873, comprising threebay two-storey over basement flanking wings with single-bay full-height limestone canted bay windows having dentilated sill course, single-bay single-storey lean-to conservatory to left with bowed end and two-bay, single-storey end bay to right; extended to rear, c.1990, comprising five-bay single-storey return to accommodate use as convent and school. Detached five-bay single-storey limestone ashlar gate lodge with single-bay pedimented central breakfront having round headed recessed central bays to corners having Doric pillars and consoled eaves, cut-stone pillar piers with pediments having cast-iron gates and

Categories of special interest: Architectural, Historical



RPS No.: 448 **NIAH No.:** 20301108 **Structure:** Shop and House

Date: 1880-1900 In use as: Shop and

House

Additional Use: Shop and House

Historical Use: N/A Rating: Regional

Name: J. O'Dea NGR: 125141 ; 158526 Area: Killadysert Map: Volume 2 Map reference: I11 Townland: Killadysert

Summary description: Terraced two-bay two-storey house, c.1890, with timber shop front to ground floor having consoles, raised lettering, moulded cornice and render façade enrichments over including moulded architraves to segmental-headed openings. Categories of special interest: Architectural, Detail/Design,

Streetscape/Setting, Materials



RPS No.: 449 **NIAH No.:** 20301112 Structure: Shop and

House **Date:** 1880-1900 In use as: Shop and

House

Additional Use: N/A Historical Use: Shop

and House Rating: Regional

Name: Treasures @ Grace's NGR: 125109 : 158527 Area: Killadysert Map: Volume 2 **Townland:** Killadysert Map reference: Ill

Summary description: Terraced two-bay two-storey house, c.1890, with timber panelled pilaster shop front to ground floor having moulded cornice and render façade enrichments over, including moulded architraves to openings having fielded keystones; shop front partly re-fenestrated, c.1980.

Categories of special interest: Architectural, Vernacular, Detail/Design, Streetscape/Setting, Materials



RPS No.: 450 NIAH No.: 20301113 Structure: House **Date:** 1860-1880 In use as: Residence Additional Use: N/A Historical Use: Residence Rating: Regional

Name: The Grove **NGR:** 125131 ; 158386 Area: Killadysert Map: Volume 2 **Townland:** Killadysert Map reference: Ill

Summary description: Detached three-bay single-storey rubble stone-built house with half-dormer attic, c.1870, with singlepay single-storey gabled projecting glazed porch to centre, pipartite window openings to ground floor and round-headed openings to half-dormer attic having gablets over; extended to rear, c.1995, comprising three-bay single-storey replica return with half-dormer attic. Restored 2003.

Categories of special interest: Architectural, Streetscape/Setting,

NGR: 125340 ; 158207

Map: Volume 2

Materials

Labasheeda Road



RPS No.: 236 NIAH No.: 20301107 Structure: Mausoleum Area: Killadysert **Date:** 1836-1838 In use as: Grave Additional Use: N/A

Historical Use:

Rating: Regional

Mausoleum

Map reference: I11 **Townland:** Killadysert Summary description: Freestanding single-bay single-storey

Name: Scott Mausoleum (off)

gable-fronted limestone ashlar mausoleum dated 1837, with ound-headed door opening having neo-Egyptian architrave, engraved Doric columns having pediment over and singlebay rubble stone-built side elevations having limestone ashlar corner piers.

Categories of special interest: Architectural, Personality

Association



RPS No.: 312 NIAH No.: 20405915 Structure: Watertower **Date:** 1830-1870 In use as: Farmyard Additional Use: N/A Historical Use: Watertower Rating: Regional

NGR: 124409 ; 159913 Name: Ballyleaan Watertower Area: Killadysert Map: Volume 2 Townland: Ballyleaan Map reference: Ill

Summary description: Detached single-bay two-storey rubble stone-built watertower, c.1850, with cut-stone quoins; renovated c.1920. Group of detached two-bay single-storey rubble stonebuilt outbuildings, c.1850, forming courtyard; now ruinous and in use as farmyard.

Categories of special interest: Technical, Setting, Materials



RPS No.: 234 NIAH No.: 20301109 Structure: Memorial **Date:** 1960-1970 In use as: Memorial Additional Use: N/A Historical Use: Memorial

Rating: Regional

Name: Peadar Mac Fhlannchadha NGR: 125109; 158615 Memorial Map: Volume 2 Area: Killadysert Map reference: Ill Townland: Killadysert

Summary description: Freestanding limestone ashlar memorial, c.1965, comprising channeled pedestal on a stepped base having bronze bust over.

Categories of special interest: Detail/Design, Personality

Association



RPS No.: 669 NIAH No.: N/A Structure: Lighthouse Area: Killadysert **Date:** 1840-1860 **In use as:** Lighthouse Additional Use: N/A Historical Use:

NGR: 130846 ; 155926 Name: Beeves Rock Lighthouse, Map: Volume 2 Shannon Estuary Map reference: Ill Townland: N/A

Summary description: Detached cylindrical stone lighthouse e.1851, rising from centre of roof of single-storey five-bay ightkeeper's house and offices on rock, fortified by high masonry wall, in the Shannon Estuary, near Killadysert. Categories of special interest: Materials, Design, Technical



RPS No.: 581 NIAH No.: N/A Structure: House **Date:** 1860-1880 In use as: Not inhabited Additional Use: N/A Historical Use:

Lighthouse

Rating: Regional

Name: Lacknashinnagh House Area: Killadysert **Townland:** Lacknashinnagh

Map reference: I11 Summary description: A two-storey five-bay slated gabled roof house windows to gable wall. Once the property of the

NGR: 126643 : 159130

Map: Volume 2

Bianconi's of stage coach fame. The owner once had a railway ine from the Estuary to this house to unload his ships.

Categories of special interest: Architectural, Detail/Design, Technical



Residence Rating: Regional

RPS No.: 582 NIAH No.: N/A Structure: Quay **Date:** 1835-1840 In use as: Quay Additional Use: N/A Historical Use: Quay Rating: Regional

Name: Killadysert Quay **NGR:** 125618 ; 158144 Map: Volume 2 Area: Killadysert Townland: Killadysert Map reference: I11

Summary description: Killadysert Pier is situated within the Shannon Estuary and is referred to in Lewis' Topographical Dictionary of Ireland 1837 as in the process of an application to the Board for improvement. The pier is constructed of dressed cut ashlar limestone blocks in regular fashion. New concrete steps have been constructed extending down from quay to slipway. Quay has been subject to modernization in recent years and has been resurfaced on top. Two mooring posts and seven mooring rings are also in situ. Two metal ladders also exist.

Categories of special interest: Architectural, Historical,

Technical



Killaloe Area

RPS No.: 153 NIAH No.: 20300803 Structure: Cathedral Date: 1150-1250 In use as: Church Additional Use: N/A Historical Use: Church Rating: National

NGR: 170440 : 172863 Name: St. Flannan's Cathedral Area: Killaloe Map: Volume 2 Townland: Killaloe Map reference: I8

Summary description: Detached three-bay double-height rubble stone-built medieval Church of Ireland Cathedral, c.1200, on a cruciform plan comprising single-bay gable-fronted projecting nave with lancet-arch door opening having moulded ashlar architrave, four-bay side elevations having buttresses, single-bay transepts, single-bay chancel and single-bay three-storey crenellated central tower over crossing originally two-storey on a square-plan; renovated, c.1780, with top floor added to tower. Cut-stone piers with moulded capping having corn-cup finials. Recorded Monument CL045-033006.

Categories of special interest: Architectural, Interior, Detail/Design, Streetscape/Setting, Archaeological Feature



NIAH No.: 20300803 Structure: Bridge **Date:** 1750-1770 In use as: Bridge Additional Use: N/A Historical Use: Bridge Rating: National

RPS No.: 210

Name: Killaloe Bridge NGR: 170414 : 173036 Area: Killaloe Map: Volume 2 Townland: Killaloe Map reference: I8

Summary description: Thirteen arch rubble stone bridge over river with cut-stone voussoirs, triangular cutwaters and ashlar bullnose coping, containing medieval fabric. Renovated c.1960, with arch remodeled and cut-stone plaques inserted. Recorded Monument CL045-033001

Categories of special interest: Architectural, Interior, Detail/Design, Streetscape/Setting, Archaeological Feature



RPS No.: 161 **NIAH No.:** 20403701 Structure: Church **Date:** 1790-1810 In use as: Church Additional Use: N/A Historical Use: Church Rating: Regional

Name: St. Mary's Church **NGR:** 166967 ; 180239 Area: Killaloe Map: Volume 2 Townland: Ballylaghnan Map reference: I8

Summary description: Detached five-bay double-height Catholic Church, c.1800, on a T-shaped plan comprising single-bay double-height gable-fronted projection to centre having two-bay single-storey recessed end bays; renovated c.1990 and 2000 retaining original fenestration

Categories of special interest: Architectural. Interior. Detail/Design, Materials



RPS No.: 133 NIAH No.: 20404516 Structure: Church **Date:** 1907-1911 In use as: Church Additional Use: N/A Rating: Regional

Name: Sacred Heart Church **NGR:** 167849 ; 172073 Area: Killaloe Map: Volume 2 Townland: Garraunboy Map reference: I8

Summary description: Detached three-bay double-height gable-fronted Romanesque-style single-cell Catholic Church, dated 1909, with rose window, bellcote over gable and five-Historical Use: Church bay side elevations having two-bay single-storey sacristy projection to left and single-bay chancel to rear.

Categories of special interest: Architecture, Interior, Design



RPS No.: 155 NIAH No.: 20300806 Structure: Church Date: 1835-1839 In use as: Church Additional Use: N/A Rating: National

NGR: 170065 ; 172927 Name: St. Flannan's Church Area: Killaloe Map: Volume 2 Townland: Killaloe Map reference: I8

Summary description: Detached five-bay double-height Catholic Church, built 1837, on a T-shaped plan on an island site comprising three-bay gable-fronted projecting nave with Historical Use: Church four-bay side elevations having single-bay transepts; renovated, c.1985. Freestanding single-bay single-storey gable-fronted rubble stone-built, stone-roofed, early-Christian oratory removed from the River Shannon in 1929.

> Categories of special interest: Architectural, Interior, Personality Association, Streetscape/Setting, Archaeological Feature



RPS No.: 442 11 NIAH No.: 20300811 Structure: Courthouse Townland: Killaloe **Date:** 1820-1840 In use as: Not in use Additional Use: N/A

Historical Use:

Rating: Regional

Courthouse

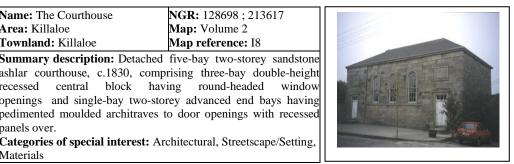
Cross

Name: The Courthouse **NGR:** 128698 ; 213617 Area: Killaloe Map: Volume 2

Map reference: I8 Summary description: Detached five-bay two-storey sandstone ashlar courthouse, c.1830, comprising three-bay double-height recessed central block having round-headed openings and single-bay two-storey advanced end bays having

nanels over Categories of special interest: Architectural, Streetscape/Setting,

Materials



RPS No.: 252 NIAH No.: N/A **Structure:** High Cross **Date:** 12th Century In use as: High Cross Additional Use: N/A Historical Use: High

Rating: National

Name: Killaloe High Cross **NGR:** 170419 ; 172872 Area: Killaloe Map: Volume 2 Townland: Killaloe Map reference: I8

Summary description: High Cross in Church of Ireland Graveyard taken during the 19th century from Kilfenora Cathedral grounds. Recorded Monument CL045-033-009. Categories of special interest: Architectural, Detail/Design,

Materials



RPS No.: 439 NIAH No.: 20300807 Structure: House **Date:** 1790-1810 In use as: Residence Additional Use: N/A Historical Use: Residence

Rating: Regional

Name: Abbey House NGR: 170423 : 172787 Area: Killaloe Map: Volume 2 Townland: Killaloe Map reference: I8

Summary description: Detached three-bay two-storey house, c.1800, with tripartite window openings single-bay singlestorey recessed end bay to right and pair of three-bay two-storey eturns to rear; renovated and extended to rear, c.1985. comprising two-bay two-storey flat-roofed return with single-bay single-storey flat-roofed projecting glazed porch added to front. Detached two-bay two-storey rubble stone-built outbuilding. Cutstone piers.

Categories of special interest: Architectural, Interior, Detail/Design, Streetscape/Setting, Materials



RPS No.: 441 NIAH No.: 20404514 Structure: House **Date:** 1769-1781 In use as: Residence Additional Use: N/A Historical Use: Bishop's Residence Rating: Regional

Name: Clarisford Palace **NGR:** 170306 ; 171942 Area: Killaloe Map: Volume 2 Townland: Moys Map reference: I8

Summary description: Detached five-bay three-storey part-raised basement Bishop's Palace, built 1771-1779, with pedimented prostyle diastyle Tuscan portico to centre approached by curved flight of steps having tripartite window opening over and three-bay side elevations; reroofed, c.1875, with dentilated eaves; now in residential use. Detached six-bay two-storey rubble stone-built outbuilding; now in residential use. Cast-iron piers with iron gates. Restored 2009.

Categories of special interest: Architectural, Interior, Group, Detail/Design, Materials



RPS No.: 445 NIAH No.: 20404508 Structure: House **Date:** 1820-1830 In use as: Residence Additional Use: N/A Historical Use: Residence Rating: Regional

NGR: 170297 ; 172724 Name: The Deanery Area: Killaloe Map: Volume 2 Townland: Killaloe Map reference: I8

Summary description: Detached three-bay two-storey sandstonebuilt deanery, c.1825, on an L-shaped plan with round-headed door opening to centre having timber pilaster door case, fanlight and three-bay two-storey return to rear.

Categories of special interest: Architectural, Materials



¹¹ RPS 442-The Courthouse, Killaloe is subject to proposed modification

RPS No.: 440 NIAH No.: 20404510 Structure: Gateway and Lodge

Name: Ballyvalley House Gate and Lodge Area: Killaloe

NGR: 169283 ; 173913 Map: Volume 2 Map reference: I8

Date: 1780-1820 In use as: Gateway and

Additional Use: N/A Historical Use:

Lodge

Townland: Ballyvalley

Summary description: Gateway to Ballyvalley House, c.1800, comprising four cut-stone piers with moulded capping, globe finials and curved walls having square-headed pedestrian gates with keystones. Detached three-bay single-storey gate lodge,

c.1820, with lancet-arched openings.

Gateway and Lodge Categories of special interest: Detail/Design, Setting Rating: Regional



RPS No.: 443 NIAH No.: 20300801 Structure: Shop and

House Date: 1840-1860 In use as: Public House and Residence Additional Use: N/A Historical Use: Shop

and House Rating: Regional

Name: E. Richardson **NGR:** 170196 ; 172939 Area: Killaloe Map: Volume 2 Townland: Killaloe Map reference: I8

Summary description: Terraced seven-bay two-storey house, c.1850, with square-headed integral carriageway to left ground floor and moulded architraves to openings; renovated, e.1900, with timber pilaster pub front inserted to right ground floor having raised lettering and moulded cornice; partly refenestrated, c.1990.

Categories of special interest: Architectural, Detail/Design,

Streetscape/Setting



RPS No.: 444 NIAH No.: 20300802 Structure: Shop and House

Date: 1840-1860 In use as: Commercial Additional Use: N/A Historical Use: Shop

and House Rating: Regional

NGR: 170327 ; 172927 Name: John Crotty Italian Warehouse Map: Volume 2 Area: Killaloe Map reference: I8 Townland: Killaloe

Summary description: Terraced five-bay two-storey level house, c.1850, on a corner site with moulded architraves to openings to right and six-bay side elevations having segmentalheaded integral carriageway; renovated, c.1900, with timber pilaster shop fronts inserted to ground floor having consoles, raised lettering and moulded cornices; partly re-roofed, c.1990. Shop front restored 2001.

Categories of special interest: Architectural, Detail/Design,

Streetscape/Setting



RPS No.: 089 NIAH No.: N/A Structure: House **Date:** 19th Century In use as: Residence Additional Use: N/A Historical Use: Residence

Rating: Local

NGR: 167372 ; 176790 Name: Two Mile Gate Cottage Area: Killaloe Map: Volume 2 Townland: Ballycuggeran

Map reference: I8 Summary description: Single-storey four-bay 19th century

cottage with local slate roof.

Categories of special interest: Materials, Vernacular, Setting.



RPS No.: 583 NIAH No.: N/A Structure: Pier Head and Dry Dock **Date:** 1780-1800 In use as: Pier Additional Use: N/A Historical Use: Boat

Repairs Rating: Regional Name: Pier Head and Dry Dock **NGR:** 169765 ; 173282 Area: Killaloe Map: Volume 2 Map reference: I8 Townland: Knockyclovaun

Summary description: "The pier head, dating to c.1790, is located at the northern end of the Killaloe canal and is constructed of square limestone blocks. To the immediate north of this is a dry dock used for boat repairs". Cast-iron mooring rings and mooring posts to quay walls. Kerbstones still intact. Lock gates give access to dry dock. Small corrugated iron pump, house adjacent to lock. It's cut-stone construction, lock gates and dry-docks display the technical skills and expertise of the time.

Categories of special interest: Architectural, Detail/Design,

Technical



RPS No.: 584 NIAH No.: N/A Structure: House **Date:** 1780-1820 In use as: Store House Additional Use: N/A Historical Use: Residence Rating: Regional

Name: Johnson's House **NGR:** 169808 ; 173209 Area: Killaloe Map: Volume 2 Townland: Knockyclovaun Map reference: I8

Summary description: Detached seven-bay single-storey house, built c.1820, with hipped Killaloe slate roof. Painted rubble stonewalls (sandstone and limestone). Bounded by rubble stonewalls. This structure is of architectural, historic and social interest due to its association with the Killaloe Canal and Dry dock complex. It still retains much of its original fabric and despite its present use as a storehouse, is still an attractive structure. Categories of special interest: Architectural, Detail/Design

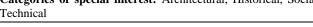


RPS No.: 585 NIAH No.: N/A Structure: Canal **Date:** 1780-1800 In use as: Canal Additional Use: N/A Historical Use: Canal Rating: Regional

NGR: 169875 ; 173219 Name: Canal Area: Killaloe Map: Volume 2 Townland: Knockyclovaun Map reference: I8

Summary description: The Killaloe Canal runs parallel to the Shannon from a point immediately to the north of Killaloe Bridge. Part of the Shannon Navigation Scheme and was constructed c.1790 to bypass the falls and eel weirs at Killaloe. The canal is stone-lined and has three locks (Killaloe Lock, Moys Lock and Cussane Lock). The southern section was flooded in 1929 as part of the Shannon Hydro-electric Scheme including Cussane Lock Structures such as goods sheds, slipways, cranes, mooring posts, locks and cast-iron mooring rings are still intact.

Categories of special interest: Architectural, Historical, Social,





RPS No.: 586 NIAH No.: N/A Structure: Bridge **Date:** 1780-1800 In use as: Bridge Additional Use: N/A Historical Use: Bridge Rating: Regional

Name: Lock Bridge NGR: 169797 ; 173270 Area: Killaloe Map: Volume 2 Townland: Shantraud Map reference: I8

Summary description: "Killaloe Lock was constructed mmediately to the north of Killaloe Bridge, c.1790. Ashlar imestone walls to chamber. The lock-keepers house, which formally stood on the piece of ground between the canal and the oridge was demolished in the early 1990's and is now the location of the Heritage Centre." (CRDS 2006, 26). Cut-stone arched road bridge over canal.

Categories of special interest: Architectural, Historical, Social, Technical



RPS No.: 587 NIAH No.: N/A Structure: Slipway and Quay **Date:** 1780-1800 In use as: Not in use Additional Use: N/A Historical Use: Slipway and Quay Rating: Regional

Name: Slipway and Quay NGR: 170534 : 172628 Area: Killaloe Map: Volume 2 Townland: Shantraud Map reference: I8

Summary description: Former slipway and canal quay, built c.1790, on west side of canal, now no longer in use. Slipway was used to hoist boats up to dry dock for repair and quay was used for unloading and loading of goods. Rubble stonewalls to slipway with set of steps. Three rails to slipway with cradle to allow barges to be pulled out of water for repair etc., two capstans to upper quay edge of slipway hoisted boats out. Cut-stone quay walls with cranes running on two rails to north of slipway.

Categories of special interest: Architectural, Social, Technical, Historical



RPS No.: 588 NIAH No.: N/A Structure: Bridge **Date:** late 18^{th} – Early 19th Century In use as: Bridge Additional Use: N/A Historical Use: Bridge Rating: Regional

NGR: 167539 ; 169221 Name: Ardcloony Bridge Area: Killaloe Map: Volume 2 Townland: Ardcloony Map reference: I8

Summary description: Double arched road bridge over Ardcloony River, late 18th – Early 19th century. Constructed of dressed limestone voussoirs on dressed cutwaters with crudely dressed stone spandrel and parapets. Square piers to parapet stops. Marked on the 1st edition (1842) OS map and 2nd edition (1938) OS map.

Categories of special interest: Architectural, Historical



Killimer Area

RPS No.: 169
NIAH No.: 20406719
Structure: Church
Date: 1820-1840
In use as: Church
Additional Use: N/A
Historical Use: Church
Rating: Regional

Name: St. Imy's Church
Area: Killimer
Map: Volume 2
Map reference: I10

Summary description: Detached five-bay double-height Catholic Church, c.1830, on a cruciform plan comprising single-bay gabled-fronted projecting nave with single-bay single-storey gabled projecting porch to front having rose window over, three-bay side elevations having two-bay transepts and single-bay single-storey sacristy to rear; renovated, c.1970, with two-bay single-storey flat-roofed toilet block added to rear; re-fenestrated, c.1995.

Categories of special interest: Architectural, Interior, Vernacular, Setting



RPS No.: 036 NIAH No.: 20406801 Structure: House Date: 1790-1810 In use as: Residence Additional Use: N/A Historical Use: Residence Rating: Regional Name: Oaklands
Area: Killimer
Map: Volume 2
Map reference: I10

Summary description: Detached five-bay single-storey house, c.1800, with segmental-headed door opening to centre retaining original timber pilaster door case and fanlight. Originally with pair of two-bay two-storey wings to rear; renovated, c.1980, with interior partly remodeled and wings removed; re-fenestrated, 1997.

Categories of special interest: Architectural, Detail/Design



RPS No.: 034 NIAH No.: N/A Structure: House Date: 1450-1490 and 1790-1810

Name: Donogrogue House
Area: Killimer
Townland: Donogrogue

NGR: 105412; 153332

Map: Volume 2

Map reference: I10

Date: 1450-1490 and 1790-1810 c.:
In use as: Residence Additional Use: N/A Historical Use:
Residence Se

Summary description: Detached four-bay two-storey house, c.1800, incorporating 15th century towerhouse of the McMahon's of Clonderlaw. Comprising gothic door case, battered base and loops in attic. Recorded Monument CL067-058.

Categories of special interest: Historical, Archaeological,

Setting, Unique



RPS No.: 483
NIAH No.: N/A
Structure: House
Date: 1770-1790
plaque date: 1837
In use as: Residence
Additional Use: N/A
Historical Use:
Residence
Rating: Regional

Rating: Regional

Name: Besborough House
Area: Killimer
Townland: Poulnadaree

NGR: 105975; 152151
Map: Volume 2
Map reference: I10

Summary description: Detached three-story five-bay stone rendered country house of various periods, with possible 18th century fabric. Date stones of 1832 and 1873 existing. Modified in the late 19th century. Two-storey rear return and outbuildings. **Categories of special interest:** Architectural, Detail, Setting



RPS No.: 589 NIAH No.: N/A Structure: Quay Date: 1835-1842 In use as: Quay Additional Use: N/A Historical Use: Quay Rating: Regional Name: Knock Quay
Area: Killimer
Townland: Knock

NGR: 109811; 153725
Map: Volume 2
Map reference: I10

Summary description: Three sided projecting quay constructed of limestone (dressed) in regular courses, with cement plaster covering to the top and covered down the centre with grass. Stone steps and mooring posts also intact. Some original kerbstones remain built in sections; end section comprises of ashlar limestone blocks constructed in regular fashion. Middle section constructed of limestone rubble with concrete repairs. Original paving has been covered in concrete but kerbstones remain on end section. Three mooring posts in situ. Second pier has four concrete mooring posts and metal ladder with iron railing to the front section. Concrete bottom layer with limestone rubble with cement plaster. Concrete paving and loose stone on top.

Categories of special interest: Architectural, Historical

Killinaboy Area

RPS No.: 255 NIAH No.: N/A Structure: Bawn **Date:** 16th century In use as: Not in use Additional Use: N/A Historical Use: Fortified House Rating: Regional

Name: An Cabhail Mhór **NGR:** 126960 ; 191352 Area: Killinaboy Map: Volume 2 Map reference: I4 **Townland:** Killinaboy

Summary description: Detached fortified stone bawn in ruins containing gothic gateway, square corner turrets and gable of 16th century house. Associated with the Blood family, Deans of Kilfenora. Recorded Monument CL017-056.

Categories of special interest: Architectural, Detail/Design,

Materials, Setting

RPS No.: 160 NIAH No.: 20401715 Structure: Church **Date:** 1840-1860 In use as: Garage Additional Use: N/A Historical Use: Church Rating: Regional

NGR: 127453 ; 191779 Name: St. Joseph's Church Map: Volume 2 Area: Killinabov Townland: Bunnanagat South Map reference: I4

Summary description: Detached three-bay double-height single-cell Catholic Church, c.1850, with bellcote over left gable end, lancet-arch window openings and single-bay singlestorey recessed porch to right gable end; altered, c.1975, with square-headed integral carriageway inserted to accommodate use as garage.

Categories of special interest: Architectural, Design, Material



RPS No.: 528 NIAH No.: N/A Structure: Stable Complex, Gates and Walls

Additional Use: N/A Historical Use: Farm Rating: Regional

Name: Elmvale NGR: 125736 ; 191795 Map: Volume 2 Area: Killinabov **Townland:** Killinaboy Map reference: I4

Summary description: Ruined stable complex, entrance gates and garden masonry walls of former Elmvale House, demolished **Date:** 1730-1750 1950's. New house now occupies site. In use as: Gates

Categories of special interest: Architectural, Setting



RPS No.: 049 NIAH No.: 20401003 Structure: House **Date:** 1840-1880 In use as: Residence Additional Use: N/A Historical Use: Residence Rating: Regional

NGR: 130865 ; 195987 Name: Glenquin House Area: Killinabov Map: Volume 2 Townland: Poulnalour Map reference: I4

Summary description: Detached three-bay two-storey house, c.1860, retaining original aspect with elliptical-headed door opening to centre and two-bay two-storey return to rear; attached single-bay single-storey outbuilding to rear. Cast-iron piers with cast-iron gates and railings. Associated with TV series, "Fr. Ted".

Categories of special interest: Architectural, Personality Association, Detail/Design



RPS No.: 240 NIAH No.: 20401723 Structure: Church Date: 1450-1550 In use as: Not in use Additional Use: N/A Historical Use: Church Rating: Regional

NGR: 127601 : 190895 Name: Coad Church Map: Volume 2 Area: Killinabov Map reference: I4 Townland: Coad

Summary description: Remains of detached three-bay singlestorey rubble stone-built single-cell Church, c.1500, with base batter and ogee-headed openings; renovated, c.1750, with cutstone bellcote inserted over left gable end; ruinous, pre-1916. Graveyard to site with various cut-stone grave markers and mausolea, c.1750-present. Cut-stone piers with wrought-iron Associated with Maire Ruadh O'Brien. Recorded Monument CL017-066.

Categories of special interest: Architectural, Detail/Design, Materials, Setting



RPS No.: 506 Name: Moravian Church **NGR:** 126297 ; 191217 NIAH No.: 20401720 Area: Killinaboy Map: Volume 2 Map reference: I4 Structure: Church Townland: Crossard **Date:** 1792-1796 Summary description: Remains of detached three-bay single-In use as: Not in use storey rubble stone-built Moravian Church, dated 1794, originally with round-headed openings; ruinous. Recorded Additional Use: N/A Historical Use: Church

Monument CL017-054.

Rating: Local

Additional Use: N/A

Historical Use: Residence Rating: Local



RPS No.: 253	Name: Killinaboy Tau Cross	NGR: 125164 : 192443
NIAH No.: N/A	(Replica)	Map: Volume 2
Structure: T-shaped	Area: Killinaboy	Map reference: I3
_	Townland: Roughan	wap reference: 15
cross Date: 20 th century	Summary description: Replica	of T-shaped (Tau) cross
In use as: Tau Cross	original now in Corofin Herita	
Additional Use: N/A	indicating extent of church lar	
		F

Historical Use: Land facing upwards. On the site of original cross. Recorded

Categories of special interest: Architectural, Historical, Group



Marker	Monument CL016-052.		
Rating: Local	Categories of special interest: Historic, Detail/Design, Setting		
RPS No.: 059	Name: Roughan House	NGR: 125839 ; 192470	
NIAH No.: N/A	Area: Killinaboy	Map: Volume 2	
Structure: House	Townland: Roughan Hill	Map reference: I3	
Date: 1850-1870	Summary description: Two-storey three-bay house with central		
In use as: Residence	side-lit doorway and fanlight mid 19 th century, restored 2005.		

Categories of special interest: Design, Setting, Materials



RPS No.: 246	Name: Killinaboy Old Church and	NGR: 127117 ; 191571	
NIAH No.: N/A	Round Tower	Map: Volume 2	
Structure: Church	Area: Killinaboy	Map reference: I4	
Date: Early Christian	Townland: Killinaboy		
and Medieval	Summary description: Early Ch	nristian and Medieval Church	
In use as: Graveyard	with Sile na gCíg over south doorway and advanced Cross of		
Additional Use:	Lorraine on exterior of west	gable. Base of 12th century	
Graveyard	round tower to north. Recorded	Monument CL017-020.	
Historical Use: Church Categories of special interest: Architectural, Detail/Design,			
Rating: National	Materials, Setting	-	



Kilmaley Area

RPS No.: 105 NIAH No.: 20404001 Structure: Church Date: 1842-1846 In use as: Church Additional Use: N/A

Name: St. John's Church NGR: 125292 ; 174857 Area: Kilmaley Map: Volume 2 Map reference: I7 Townland: Kilmaley

Summary description: Detached three-bay double-height Catholic Church, built c.1844, on a T-shaped plan comprising single-bay gable-fronted projecting nave with three-bay side Historical Use: Church elevations having single-bay transepts; renovated, 1903; Rating: Regional renovated c.1965, with single-bay two-storey gabled projecting porch added to front having concrete canopy over entrance to

right side elevation; renovated, 1989.

Categories of special interest: Architectural, Personality

Association, Setting



Kilmihil Area

RPS No.: 140 NIAH No.: 20404802 Structure: Church Date: 1832-1836

Area: Kilmihil Townland: Kil Summary de In use as: Church Additional Use: N/A

Rating: Regional

NGR: 110839 ; 164284 Name: St. Michael's Church Map: Volume 2 Map reference: I6 Townland: Kilmihil

Summary description: Detached five-bay double-height Catholic Church, dated 1834, on a cruciform plan comprising single-bay gable-fronted projecting nave with single-bay three-Historical Use: Church storey tower to front, three-bay side elevations having two-bay transepts and two-bay two-storey sacristy to rear with lancetarch niche to gable end; renovated, c.1990.

Categories of special interest: Architectural, Interior, Detail/Design



Kilmurry (Sixmilebridge) Area

RPS No.: 296 NIAH No.: N/A Structure: Towerhouse **Date:** 14th-15th century In use as: Not in use

Historical Use:

Additional Use: N/A

Medieval Residence

Rating: Regional

Name: Rossroe Castle NGR: 145003 ; 169581 Area: Kilmurry Map: Volume 2 Townland: Rossroe Map reference: I8

Summary description: Detached 15th century three-storey McNamara towerhouse, vaulted over ground and second floors with entrance door at first floor level. Recorded Monument CL042-119.

Categories of special interest: Architectural, Detail/Design,

Materials, Setting



RPS No.: 302 NIAH No.: N/A Structure: House **Date:** 19th Century Name: House - close to Rossroe Castle Area: Kilmurry Townland: Rossroe

NGR: 145106 ; 169504 Map: Volume 2 Map reference: I8

In use as: Residence Additional Use: N/A Historical Use:

Summary description: Detached single-storey four-bay stone rendered cottage of mid 19th century with thatched roof and brick

Residence Categories of special interest: Architectural, Detail/Design. Rating: Regional

Materials, Vernacular



RPS No.: 590 NIAH No.: N/A Structure: House **Date:** 1820-1860 In use as: Residence Additional Use: N/A Historical Use: Residence Rating: Local

Name: Rossroe House **NGR:** 145098 ; 168016 Area: Kilmurry Map: Volume 2 Townland: Rossroe Map reference: I8

Summary description: Three-bay two-storey slated hipped roof nouse, c.1840, with central door, fanlight over and wood side panels. Two-storey central return to rear. Re-roofed 1999; two central chimneys. New flat roof single-storey extension to side. Stone gate piers with wrought-iron gates and secondary wrought-iron gates on modern piers.

Categories of special interest: Architectural, Detail/Design





RPS No.: 591 NIAH No.: N/A Structure: Towerhouse **Date:** 1450-1495 In use as: Residence Additional Use: N/A Historical Use: Medieval Residence Rating: Regional

Name: Mountcashel Castle NGR: 147615 ; 168891 Area: Kilmurry Map: Volume 2 Townland: Mountcashel Map reference: I8

Summary description: 15th century McNamara towerhouse vaulted over ground and second floor. Recorded Monument CL043-085. Restored 1960's.

Categories of special interest: Architectural, Detail/Design



Kilmurry McMahon Area

RPS No.: 592
NIAH No.: N/A
Structure: House
Date: 1580-1780
In use as: Not inhabited
Additional Use: N/A
Historical Use:

Name: Clonderlaw House
Area: Kilmurry McMahon
Townland: Clonderlaw
Map: Volume 2
Map reference: I10
Summary description: Early 18th century house with ornate ceilings and the remains of a 16th/17th century building in the basement. Recorded Monument CL068-059.

Categories of special interest: Architectural, Detail/Design

Residence Rating: Regional



Kilnamona Area

RPS No.: 158 NIAH No.: 20403305 Structure: Church Date: 1840-1844 In use as: Church Additional Use: N/A Historical Use: Church

Rating: Regional

Name: St. Joseph's Church
Area: Kilnamona
Map: Volume 2
Townland: Kilnamona
Map reference: I7

Summary description: Detached single-bay double-height gable-fronted single-cell Catholic Church, built 1842, with three-bay side elevations; renovated, 1969, with single-bay single-storey gabled projecting porch added to front and single-bay single-storey projecting sacristy added to rear. Cut-stone piers. Externally rendered 2004.

Categories of special interest: Architectural, Interior, Personality

Association, Detail/Design



RPS No.: 517
NIAH No.: N/A
Structure:
Towerhouse
Date: 15th century
In use as: Not in use
Additional Use: N/A
Historical Use:
Medieval Residence
Rating: Regional

Name: Shallee Towerhouse
Area: Kilnamona
Townland: Shallee

NGR: 128867; 179407
Map: Volume 2
Map reference: I7

Summary description: Ruin of detached four-storey O'Brien towerhouse on elevated site, vaulted over ground and second floor, remains of parapet at wall-walk level, with remains of narrow bawn wall. Recorded Monument CL033-015.

Categories of special interest: Architectural, Historical, Setting



Kilrush

RPS No.: 346 NIAH No.: N/A Structure: Coastal Artillery Battery **Date:** 1790-1810 In use as: Not in use Additional Use: N/A

Artillery Battery

Rating: Regional

Name: Scattery Island Fort and Battery Area: Kilrush


NGR: 97164 ; 151527 Map: Volume 2 Map reference: I10

Townland: Scattery Island

Summary description: D-shaped coastal artillery surrounded by a dry moat. A rectangular blockhouse protects the rear of the battery. On the roof of the battery were two 6"howitzer

Historical Use: Coastalguns. The remains of a later concrete rendered rubble stone gate house with a stone slipway. The dry moat is constructed from battered walls of coursed local sandstone. A drawbridge, the pulleys of which are still visible today, originally provided access to the barracks building. Above the entrance wall of the barracks is a rectangular structure with ashlar limestone walls and splayed gun loop openings. Internally a barrel-vaulted roof is visible, the remains of a wooden floor, now falling in, is also visible. Internally the remains of the magazine and well are also visible. The battery is situated at the southern end of Scattery Island. Recorded Monument CL067-024.

Categories of special interest: Architectural, Historical, Social, Technical



RPS No.: 186 NIAH No.: 20405629 Structure: Bridge **Date:** 1790-1810 In use as: Bridge Additional Use: N/A Historical Use: Bridge Rating: Regional

Name: Blackweir Bridge NGR: 92555 ; 158482 Area: Kilrush Map: Volume 2 Townland: Garraun Map reference: 19

Summary description: Five arch rubble stone hump-back road bridge over river estuary, c.1800, with cut-stone voussoirs and rubble stone buttresses having cut-stone quoins.

Categories of special interest: Architectural, Technical, Setting,

Materials



RPS No.: 171 NIAH No.: 20405704 Structure: Church **Date:**1960-1962 In use as: Church Additional Use: N/A Historical Use: Church

Name: St Senan's Church **NGR:** 105492 ; 156942 Area: Kilrush Map: Volume 2 Townland: Knockerry West Map reference: I10

Summary description: Detached three-bay double-height gable-fronted single-cell Catholic Church dated 1961, with canopy over entrance, nine-bay side elevations having buttresses and single-bay single-storey sacristy projection to right.

Categories of special interest: Architectural, Technical,

Personality Association, Detail/Design



RPS No.: 486 NIAH No. N/A Structure: House **Date:** 1790-1810 In use as: Not inhabited Additional Use: N/A Historical Use:

Rating: Regional

Residence

Rating: Regional

Name: Master Gunner's House NGR: 97202 ; 151527 Map: Volume 2 Area: Kilrush Map reference: I10 Townland: Scattery Island

Summary description: Detached former master gunners house, built c.1800, now derelict. Some demolition to north side apparent. South elevation consists of a gable-fronted section with an artificial slate roof section to west side still remaining. Roof n poor condition. Outbuildings appear to have been located to north/rear of building. Rubble stone boundary walls to site. RMP No.: CL067-024

Categories of special interest: Architectural, Historical,

Technical



RPS No.: 872 NIAH No.: 20301233 Structure: Mausoleum Townland: Kilrush **Date:** 1872-1874 In use as: Mausoleum Additional Use: N/A Historical Use: Mausoleum

Rating: Regional

NGR: 99977 ; 154941 Name: Vandeleur Mausoleum Map: Volume 2 Area: Kilrush Map reference: I10

Summary description: Freestanding three-bay single-storey limestone ashlar neo-Norman mausoleum, built 1873, with blind arcade having engaged columns, roundel over, clustered corner columns and five-bay side elevations having blind arcade.

Categories of special interest: Architectural, Design, Materials



RPS No.: 485 NIAH No. N/A Structure: House **Date:** 1865-1870

Area: Kilrush

Townland: Scattery Island

Name: Lighthouse Keeper's

NGR: 97207 ; 151589 Map: Volume 2 Map reference: I10

In use as: Residence Additional Use: N/A Historical Use: Residence Rating: Regional

Summary description: Detached three-bay, single-storey former lighthouse keeper's cottage with rear return and outbuildings to rear yard, built c.1868. Pitched slate roof with ashlar limestone chimneystacks and coping yellow clay chimney pots, clay ridge tiles displaying scrolled motif. Coursed sandstone walls with ashlar limestone surrounds to square-headed openings. Stepped limestone quoins. Double timber sash windows to window openings and timber battened door with glazed light. Flagstone yard to front and rear, front yard enclosed by sandstone rubble stonewall surmounted by limestone coping with cast-iron pedestrian gateway. Two additional gates to rear and side comprised of both cast and wrought iron. Rear yard with singlestorey outbuildings of similar style of construction to house but displaying brick surrounds to openings. Slate water tank, no longer in use, to rear yard. Good views of battery from rear. RMP No. CL067-024

Categories of special interest: Architectural, Historical, Social, Technical



RPS No.: 484 NIAH No.: N/A **Date:** 1870-1875 **In use as:** Lighthouse Additional Use: N/A Historical Use: N/A

Rating: Regional

Name: Scattery Island Lighthouse NGR: 97220; 151517 Area: Kilrush Map: Volume 2 Structure: Lighthouse Townland: Scattery Island Map reference: I10

Summary description: Free-standing single-bay two-stage light house, built c.1872, on a circular plan, with single-bay single-stage glazed lantern. Painted tapered cap to lantern. Moulded cornice to op stage supporting platform with cast-iron railings. Painted coursed cut-stone walls to tower forming tapered shaft. Limestone ashlar plinth and door surround. Square-headed window openings with timber sash windows. Situated on southern end of Scattery Island adjacent to Napoleonic Battery (RPS: 346, RMP CL067-024) and light house keeper's cottage (RPS: 485). The light was first established on the 1st of December 1872, replacing a simple ron framework which was destroyed by a storm in 1868, when nearly completed.

Categories of special interest: Architectural, Interior, Group, Setting, Technical



RPS No.: 324 NIAH No.: 20405701 Structure: Railway station

Date: 1891-1893 In use as: Visitor

Centre

Additional Use: N/A Historical Use: Railway Station Rating: Local

Name: Moyasta Station NGR: 96160 ; 158514 Area: Kilrush Map: Volume 2 Townland: Moyasta Map reference: I10

Summary description: Detached four-bay single-storey railway station, built c.1892, on an L-shaped plan with single-bay singlestorey return to rear; renovated and extended to rear, c.1990, comprising single-bay single-storey flat-roofed return to accommodate use as heritage centre. Detached single-bay single-storey rubble stone-built outbuilding with cut-stone voussoirs and keystone.

Categories of special interest: Architectural, Historical



RPS No.: 593 NIAH No.: Structure: House **Date:** 1880-1900 In use as: Residence Additional Use: N/A Historical Use: Residence Rating: Regional

Name: Brew's House **NGR:** 100930 ; 157742 Map: Volume 2 Area: Kilrush Map reference: I10 Townland: Ballykett

Summary description: Detached three-bay two-storey house with hipped roof, built c.1892. Medieval fish pond, garden walls and vaulted tunnel, near site of castle. Restored 2010. Categories of special interest: Architectural, Historical



RPS No.: 852 NIAH No.: 20301202

Structure:

Warehouse/Corn store Date: 1865-1875 In use as: Residences Additional Use: N/A Historical Use: Warehouse/Corn store Rating: Regional

Date: 1860-1880

Rating: Regional

Shop

and Shop

In use as: House and

Additional Use: N/A

Historical Use: House

Name: A Ryan and Son NGR: 99507 ; 155078 Area: Kilrush Map: Volume 2 Townland: Kilrush Map reference: I10

Summary description: Terraced four-bay four-storey warehouse, built c.1870, comprising three-bay block with gabled single-bay block to right hand side. Pitched slate roofs with cast-iron rainwater goods. Rubble stone walls with cut-stone quoins, castron tie plates and render name fascia with raised lettering below first floor openings. Restored c.2005

Categories of special interest: Cultural, Streetscape, Setting,

Materials.

RPS No.: 853 Name: P Keating NGR: 99629 ; 155020 Map: Volume 2 NIAH No.: 20301222 Area: Kilrush Map reference: I10 Structure: House and Townland: Kilrush Shop

Summary description: Terraced three-bay two-storey over basement house, built c.1870, with shop front to ground floor. Pitched artificial slate-roof. Rendered walls with quoins and moulded architraves to 1st floor. Shop front comprising chamfered oilasters flanking timber panelled doors with over lights and imber fixed windows, having moulded consoles, fascia and moulded cornice above. Segmental-arched openings with timber sliding sash windows to 1st floor, timber panelled shutters to interior.

Categories of special interest: Architectural, Streetscape/Detail

RPS No.: 854 NIAH No.: 20406732 Structure: Pier **Date:** 1750-1840 In use as: Pier Additional Use: N/A Historical Use: Pier

NGR: 98552 ; 154016 Name: Cappagh Pier Area: Kilrush Map: Volume 2 Townland: Cappagh Map reference: I10

Summary description: Ashlar pier, c.1760, with additions from early 1800s, with cut limestone steps and slipway to harbour and cut-stone parapet wall, having cut-stone inset steps.

Categories of special interest: Technical, Setting, Materials



RPS No.: 855 NIAH No.: 20301203 Structure: Pair of Corn Stores **Date:** 1790-1820 In use as: Shop and Residences

Rating: Regional

Additional Use: N/A Historical Use:

Warehouse and Corn Store

Rating: Regional

Name: John Street Corn Store NGR: 99507 : 155106 Area: Kilrush Map: Volume 2 Townland: Kilrush Map reference: I10

Summary description: Semi-detached double gable-fronted sixbay four-storey former corn store, built c.1810, with eight-bay side elevations. Rubble stone walls. Restored c.2005 for residential and commercial use.

Categories of special interest: Architectural, Streetscape, Setting,

Materials



RPS No.: 856 NIAH No.: 20301209 Structure:

Schoolhouse **Date:** 1860-1890 In use as: Community

Centre

Additional Use: N/A Historical Use: Schoolhouse Rating: Regional

NGR: 99300 : 155148 Name: Community Centre Area: Kilrush Map: Volume 2 Map reference: I10 Townland: Kilrush

Summary description: Detached five-bay single-storey rubble stone-built schoolhouse, c.1875, with single-bay single-storey gable projecting porch to front and single-bay two-storey gabled advanced end bay to left; renovated and extended to rear, c.1980; comprising four-bay two-storey return with single-bay singlestorey lean-to projecting bay to left and two-bay two-storey chamfered entral bay to right, having flat-roofed timber canopy over entrance. Chamfered stone sills and lintels to replacement windows, in tripartite arrangement to main block, and in bipartite arrangement to gabled bay and porch. Rubble stone boundary walls with cut-stone gate piers to site. Now in use as a community

Categories of special interest: Architectural, Streetscape, Setting, Materials



RPS No.: 857
NIAH No.: 20301210
Structure: School
Date: 1930-1940
In use as: Adult
Education Centre
Additional Use: N/A
Historical Use:
Vocational School

Rating: Regional

Name: Limerick and Clare
Education and Training Board
Area: Kilrush
Townland: Ballyurra

NGR: 99426; 155571
Map: Volume 2
Map reference: I10

description: Detached Summary seven-bay vocational school, c.1935, with central three-bay block stepped pedimented recessed central block having open internal porch to ground floor, tripartite window opening to first floor and two-bay two-storey advanced end bays having moulded architraves to openings. Flat roof with parapet and pediment. Rendered walls with moulded architraves to ground floor and having lintel over first floor openings, render panel with lettering between ground and first floors. Pediment over central tripartite opening to first floor. Timber half glazed double leaf doors flanked by sidelights. Timber sliding sash windows. Retaining interior features. Rendered boundary walls with wrought-iron gates and railings to site, now in use as a training centre. The site contains remnants of the boundary walls of Kilrush Union Workhouse. Categories of special interest: Architectural, Interior



RPS No.: 858
NIAH No.: 20301225
Structure: Pair of
Warehouses/Corn
Stores
Date: 1800-1840
In use as: Residences
and Offices
Additional Use: N/A
Historical Use: Corn

Store and Steam

Powered Corn Mill

Rating: Regional

Name: Quay Mills
Area: Kilrush
Map: Volume 2
Townland: Kilrush
Map reference: I10
Summary description: Originally a pair of gable-fronted three-

Summary description: Originally a pair of gable-fronted threebay five-and-six-storey former mills, built c.1820, with thirteenbay side elevations and castellated parapets. Six-bay two-storey infill block to centre, c.1870. Attached single-bay single-storey battlemented screen walls to left and right. Pitched slate roofs with rubble stone crenellated parapets. Redeveloped in 2007 as apartments, offices and commercial units.

Categories of special interest: Architectural, Group, Streetscape,

Setting, Materials



RPS No.: 859
NIAH No.: 20301226
Structure: House
Date: 1800-1840
In use as: Residence
Additional Use: N/A
Historical Use:
Residence
Rating: Regional

Name: Glynn's House
Area: Kilrush
NGR: 99223; 154932
Map: Volume 2
Map reference: I10

Summary description: End-of-terrace two-bay three-storey house, built c.1820, with bay window and canopy to ground floor. Rendered chimneystacks and moulded parapet to roof. Carved timber consoles to hipped canopy. Rendered walls with rendered quoins, decorative frieze to eaves and moulded render architraves to upper floor openings. Segmental arched door opening having lonic columns flanking timber panelled door with moulded lintel and fanlight above, approached by flight of steps. Wrought-iron railings to site, re-fenestrated, c.1995.

Categories of special interest: Architectural, Group, Streetscape,

Setting



RPS No.: 860 NIAH No.: 20301227 Structure: Hotel Date: 1800-1840 In use as: Residence Additional Use: N/A Historical Use: Hotel/Orphanage/ Monastery Rating: Regional Name: The Monastery
Area: Kilrush
NGR: 99231; 154934
Map: Volume 2
Map reference: I10

Summary description: Terraced three-bay four-storey former hotel, built c.1820, subsequently used as Sisters of Mercy orphanage, Christian Brothers School in 1874 and now in use as private house. Rendered chimneystack and moulded roof parapet. Cut-limestone walls with string course to ground floor. Rendered walls with rendered quoins, decorative frieze and architraves to upper floors. Decorative render pediment over central first floor opening. Round-headed opening with timber panelled door and plain fanlight. Timber sliding sash windows. Cast-iron railings to site, re-fenestrated c.1995. Former Internet Bureau.

Categories of special interest: Architectural, Interior, Group, Setting, Streetscape



RPS No.: 861
NIAH No.: 20301208
Structure: Convent
Date: 1855-1865
In use as: Not in use
Additional Use: N/A
Historical Use: School
and Convent

Rating: Regional

Name: The Old Convent
Area: Kilrush
Townland: Kilrush
NGR: 99270; 155293
Map: Volume 2
Map reference: I10

Summary description: Detached ten-bay three-storey over basement rubble stone-built former convent, built c.1860 to design by J.J. McCarthy. Comprising seven-bay central block, flanked by gabled breakfront to left hand side and gabled projecting chapel to right hand side. Gabled two-bay recessed block to left hand side. Seven-bay two-storey return. Detached six-bay two-storey school, built c.1900, with single-bay advanced end bays and recessed single-bay to left. Pitched slate roofs with cut-stone bellcote, chimneystacks, gable copings and cast-iron rainwater goods. Snecked limestone walls with cut-stone plinth and quoins. Pointed arch opening with haunched doorcase, carved and cut-stone dressings, sidelights, divided fanlight and timber matchboard double leaf doors with wrought-iron strap hinges, approached by flight of steps. Trefoil-headed openings to first floor, haunched openings to ground and second floors, with cut-limestone dressings



Categories of special interest: Architectural, Interior, Streetscape, Setting, Materials

and timber sliding sash windows. Retaining interior features. Segmental arched cut-limestone gate with cross finial above, set in

RPS No.: 862 NIAH No.: N/A Structure: House and Name: Crotty's Bar and Restaurant Area: Kilrush Townland: Kilrush

dressed stone walls having cut-stone copings.

NGR: 99543 ; 155106 Map: Volume 2 Map reference: I10

Shop **Date:** 1800-1820 **In use as:** Public
House and Restaurant

Summary description: End of terrace three-bay three-storey gabled rendered stone-built house and shop on corner site, c.1810, with mid 20th century render shop front to ground floor, sash windows, ornate window-surrounds with key-stones and render quoins. Associated with the late Mrs. Crotty, traditional musician. Categories of special interest: Architectural, Streetscape, Design,

Historical Use: House

House

Additional Use: Guest

Personality Association.



and Shop **Rating**: Regional

RPS No.: 863

Name: Former Bank
Area: Kilrush
NGR: 99603; 155013
Map: Volume 2
Map reference: I10

NIAH No.: 20301206 Structure: Bank Date: 1920-1930 In use as: Residence Additional Use: N/A Historical Use: Bank/Offices Rating: Regional

Summary description: Terraced three-bay three-storey coursed limestone-built bank, c.1925, with chamfered ground floor openings, moulded architraves to first floor openings having entablatures, string course and pedimented roof parapet; refenestrated c.1995.

Categories of special interest: Architectural, Interior, Streetscape, Setting. Materials



RPS No.: 864
NIAH No.: 20301204
Structure: Memorial
Date: 1902-1904
In use as: Memorial
Additional Use: N/A
Historical Use:
Memorial

Rating: Regional

Name: Manchester Martyrs
Monument
Area: Kilrush
Townland: Kilrush

NGR: 99541; 155041
Map: Volume 2
Map reference: I10

Summary description: Freestanding limestone cut-stone Hiberno-Romanesque style memorial, erected 1903, comprising cut-stone plinth, two-tier arcaded pedestal with plain and barley sugar columns, surmounted by carved limestone statue. Inset plaques to lower section of pedestal and low relief portraits to upper section of pedestal. Plaques inscribed in English, Irish and French. Celtic strap work to column capitals. Surrounded by cut-stone plinth with hooped railings.

Categories of special interest: Personality Association, Detail Design, Setting, Streetscape



RPS No.: 865 NIAH No.: N/A Structure: House **Date:** 1660-1700 In use as: Residence Additional Use: N/A Historical Use: Residence

Rating: Regional

Name: Broomhill House **NGR:** 99369 ; 155775 Area: Kilrush Map: Volume 2 Townland: Ballyurra Map reference: I10

Summary description: Detached five-bay two-storey stone gabled house, c.1680, with later alterations. A pair of three-light bay windows to ground floor and 20th century central porch with flat roof. Single-storey return to rear. Restored 2005.

Categories of special interest: Archaeological, Design, Materials



RPS No.: 866 **NIAH No.:** 20301223 Structure: House and

Name: O'Sullivan's Area: Kilrush Townland: Kilrush

NGR: 99662 : 155018 Map: Volume 2 Map reference: I10

Shop **Date:** 1790-1810 In use as: House and Summary description: Terraced two-bay three-storey house, c.1800, with moulded architraves to openings; renovated, c.1900, with timber pilaster shop front inserted to ground floor having raised lettering and moulded cornice.

Shon Additional Use: N/A **Historical Use:** House

Rating: Regional

Categories of special interest: Architectural, Interior, Streetscape,

and Shop





RPS No.: 867 NIAH No.: 20301221 Structure: House and

Name: Saunders Area: Kilrush Townland: Kilrush

NGR: 99645 ; 155018 Map: Volume 2 Map reference: I10

Shop Date: 1790-1810 In use as: House and

Summary description: Terraced three-bay two-storey over basement house, c.1800, with moulded architraves to openings; renovated, c.1900, with timber pilaster shop front inserted to ground floor having consoles, raised lettering and moulded cornice; renovated internally, c.1990, retaining original materials. Categories of special interest: Architectural, Interior, Detail,

Shop Additional Use: N/A **Historical Use:** House

Design, Streetscape.

and Shop Rating: Regional




RPS No.: 868 NIAH No.: 20301207 Structure: Church **Date:** 1830-1850 In use as: Church Additional Use: N/A Rating: Regional

NGR: 99298 ; 155089 Name: St. Senan's Church Area: Kilrush Map: Volume 2 Townland: Kilrush Map reference: I10

Summary description: Detached three-bay double-height rubble stone-built Catholic Church, c.1839, on a cruciform plan comprising single-bay gable-fronted projecting nave with single-Historical Use: Church bay single-storey gabled projecting Romanesque porch to front having rose window over, four-bay side elevations having singlebay single-storey flat roofed crenellated side chapel to left, singlebay transepts and two-bay single-storey double-gable-fronted sacristy to rear; renovated, c.1860, with single-bay four-storey bell tower and octagonal spire added to front having corbelled table; remodelled, c.1900; renovated, c.1990, with single-bay singlestorey projecting porches added to transepts having glazed links Restored 2006.

> Categories of special interest: Architectural, Interior, Personality Association, Design, Detail, Streetscape, Setting, Materials.



RPS No.: 869 NIAH No.: 20301211 Structure: Church **Date:** 1811-1815 In use as: Music

Name: An Teach Ceoil, St. Senan's Area: Kilrush

Townland: Kilrush

NGR: 99982 : 154994 Map: Volume 2 Map reference: I10

Centre Additional Use: N/A Historical Use: Church Rating: Regional

Summary description: Detached four-bay double-height rubble stone-built single-cell Church of Ireland Church, dated 1813, with single-bay single-storey lean-to vestry to rear, renovated, c.1840, with single-bay three-stage crenellated entral tower added to right side elevation having lancet-arch door opening, hood mouldings and corner pinnacles. Graveyard to site with various cut-stone grave markers and mausolea. Cut-stone piers with cast-iron gates and gas lamp holder.

Categories of special interest: Architectural, Materials, Cultural, Setting.



RPS No.: 870 NIAH No.: 20301224 Structure: Courthouse Townland: Kilrush **Date:** 1820-1840

In use as: Courthouse Additional Use: N/A Historical Use: Courthouse Rating: Regional

Name: The Courthouse NGR: 99819 ; 155011 Area: Kilrush Map: Volume 2 Map reference: I10

Summary description: Attached four-bay two-storey Courthouse, built c.1830, with central round-headed door opening and sevenbay two-storey return. Hipped artificial slate roof with rendered parapet having cut-stone copings and eaves cornice. Rendered walls with cut-stone quoins and moulded limestone architraves to first floor openings. Gibbsian surround and timber panelled double leaf doors to round-headed door opening. Segmental-arched door opening with timber paneled door and over light. Segmentalarched openings to ground floor and square-headed openings to first floor with timber casement windows.

Categories of special interest: Architectural, Setting, Streetscape, Materials.



RPS No.: 871 **NIAH No.:** 20406716 Structure: Boundary

Wall and Tower **Date:** 1770-1790 In use as: Residential Complex

Additional Use: N/A Historical Use: Signal Tower and Barracks Rating: Regional

Name: The Square, Tower and **NGR:** 98980 ; 154213 Walls Map: Volume 2 Map reference: I10 Area: Kilrush

Townland: Cappagh

Summary description: Detached single-bay three-storey rubble stone-built Revenue Tower, c.1780, on a square plan with base batter, hood mouldings over openings and battlemented roof parapet; originally part of barracks complex; remainder of complex demolished, c.1995. Original boundary wall with Guard Towers and Entrance Gate remain.

Categories of special interest: Architectural, Historical, Setting, Streetscape, Materials.



RPS No.: 873 NIAH No.: 20301212 Structure: Vandeleur

Estate **Date:** 1806-1810

In use as: Amenity Park

Additional Use: N/A Historical Use: Country Estate Rating: Regional

Name: Vandeleur Estate NGR: 100430 : 155029 Area: Kilrush Map: Volume 2 **Townland:** Feagarroge Map reference: I10

Summary description: Remains of Kilrush House/Vandeleur Estate, built 1808, comprising: Terret Lodge, stone bridge, gateway with four limestone ashlar piers having neo-Egyptianstyle paneled piers and cast-iron gates. Gateway with six cut-stone piers having rubble-stone built curved walls and cast-iron gates Kilrush House burned 1897. Demolished mid 20th century.

Categories of special interest: Architecture, Setting, Materials



RPS No.: 874 NIAH No.: 20301230 Structure:

Warehouse/Corn mill **Date:** 1780-1820 In use as: Office and Residences

Additional Use: N/A Historical Use: Warehouse/Corn mill Rating: Regional

Name: Warehouse/Corn Mill NGR: 99251 : 154953 Area: Kilrush Map: Volume 2 Townland: Kilrush Map reference: I10

Summary description: End of terrace two-bay five-storey gablefronted rubble-stone warehouse c.1800, on corner site with twelvebay side elevation with nine-bay four-storey return to rear. Refurbished as residential and office units 2005.

Categories of special interest: Architecture, Streetscape Industrial



RPS No.: 875 NIAH No.: 20301204 Structure: House

Date: 1806-1810 In use as: Town Hall and Civic Offices Additional Use: N/A

House

Rating: Regional

Name: The Market House **NGR:** 99566 ; 155076 Area: Kilrush Map: Volume 2 Townland: Kilrush Map reference: I10

Summary description: Detached four-bay two-storey market house, dated 1808, on a H-shaped plan with single-bay full-height advanced end bays, coursed cut-stone ground floor having roundneaded arcade with keystones, modern, cantilevered balustraded Historical Use: Market balcony to first floor and Dutch gabled clock to centre; in use as Town Hall, 1885; extensively renovated, c.1990, to accommodate Local Authority Offices and Heritage Centre. Partly re-fenestrated to ground floor 2011.

> Categories of special interest: Architectural, Design, Setting, Streetscape



RPS No.: 876 NIAH No.: 20301212 Structure: Stable Block **Date:** 1800-1820

Name: The Stables, Vandeleur **NGR:** 100362 ; 154855 Map: Volume 2 Estate Area: Kilrush Map reference: I10 Townland: Feagarroge

Walled

Gardens

description:

In use as: Reception & Restaurant Additional Use:

quadrangular range of two-storey multi-bay farmyard and stable buildings, some restored for various uses, including Reception and Restaurant Buildings. Brick arched bell-cote over arched gateway Training centre Categories of special interest: Design, Setting, Materials Historical Use: Stables and Farm Building Rating: Regional

Summary



RPS No.: 877 NIAH No.: 20301212 Structure: Gate Lodge Area: Kilrush and Gates

Vandeleur Estate Townland: Kilrush

Name: The Gate Lodge and Gates, NGR: 100532; 155280 Map: Volume 2 Map reference: I10

Date: 1806-1810 In use as: Not in use Additional Use: N/A Historical Use: Residence and Gates Rating: Regional

Summary description: Detached three-bay single-storey coursed rubble stone-built gate lodge with single-bay single-storey limestone ashlar gabled projecting porch to centre having singlebay flanking open verandas with limestone ashlar octagonal columns and two-bay side elevations situated east of Kilrush Town. Elaborate 18th Century gate piers, wrought-iron gates and ailings. Repaired 2015.

Categories of special interest: Architectural, Design, Setting



RPS No.: 878 NIAH No.: N/A Structure: Limekilns **Date:** 1760-1780 In use as: Not in use Additional Use: N/A Historical Use: Limekilns

Rating: Regional

Name: The Limekilns NGR: 99728 ; 155494 Map: Volume 2 Area: Kilrush Townland: Ballymacurtaun Map reference: I10

Summary description: Pair of former industrial Lime-kilns used to burn limestone to produce lime for use in the building industry and to improve grassland fertility. Built c.1770, Shown on 1839 OS Map. Extended 1870s. Limestone quarried on site for building stone and lime. Area still known as "The Cut".

Categories of special interest: Design, Cultural, Technical



RPS No.: 879 NIAH No.: 20406731 Structure: Engine Turntable Site Date: 1880-1900 In use as: Not in use Additional Use: N/A Historical Use: Locomotive Pier and Wagon Turntable Rating: Local

Name: The Engine Turntable Site NGR: 98571; 154049 Map: Volume 2 at Cappagh Pier Map reference: I10 Area: Kilrush Townland: Cappagh

Summary description: Section of limestone paving in a circular plan marking the site of the former manually operated, engine urntable c.1890, designed to turn West Clare Railway locomotives and wagons through 90 degrees to continue to the Pier Head at Cappagh to load and unload cargo and export farm produce.

Categories of special interest: Design, Setting, Technical,

Historical



RPS No.: 880 NIAH No.: N/A Structure: House **Date:** 1760-1780 In use as: Residence Additional Use: N/A Historical Use: Residence

Rating: Regional

Name: Bonnie Doon House NGR: 99541 ; 154992 Area: Kilrush Map: Volume 2 Townland: Kilrush Map reference: I10

Summary description: Detached double-pile two-storey over pasement three-bay gabled stone rendered house, c.1770, with Wyatt windows and elaborate wooden doorcase with leaded elliptical fanlight and leaded sidelights, facing south over the river, with back to the town. Rear return with 1st floor ballroom. Outbuildings to rear, boundary walls, gate-piers and cast iron gates. This important Georgian Country House may pre-date most of the town of Kilrush.

Categories of special interest: Architectural, Historical, Design, Setting



RPS No.: 881 NIAH No.: N/A Structure: House **Date:** 1800-1820 In use as: Not inhabited Additional Use: N/A

Historical Use: Estate

Manager's Residence

Rating: Regional

Name: Estate Cottage **NGR:** 100305 ; 155488 Area: Kilrush Map: Volume 2 Townland: Kilrush Map reference: I10

Summary description: Detached three-bay single-storey with loft, gabled rendered estate cottage c.1810 with hood mouldings, renellated side wing-walls and cottage-ornee wooden front porch.

Now disused.

Categories of special interest: Architectural, Cultural, Design, Materials



RPS No.: 882 NIAH No.: N/A Structure: House **Date:** 1770-1790; 1850-1870 In use as: Not inhabited

Additional Use: N/A

Historical Use:

Residence Rating: Local Name: Leadmore House NGR: 98843 ; 155755 Area: Kilrush Map: Volume 2 Townland: Leadmore Map reference: I10

Summary description: Detached three-bay two-storey stone rendered hip-roofed house, c.1860, incorporating fabric of earlier house, with single-storey pitched roof porch to front, outbuildings and garden walls. The house adjoins a recorded monument, nedieval ringfort.

Categories of special interest: Architecture, Design, Historical



RPS No.: 883 NIAH No.: N/A Structure: House **Date:** 1840-1860 In use as: Residence Additional Use: N/A Historical Use: Residence and Barber Shop

Rating: Local

NGR: 99756 ; 155041 Name: House of the late Joe Hawes Map: Volume 2 Area: Kilrush Map reference: I10 Townland: Kilrush

Summary description: Terraced two-storey stone rendered house c.1850. The former home and place of work of the late Joe Hawes from 1927 to 1972. Mr Hawes was a soldier in the Connaught Rangers Regiment who organised a mutiny in India in 1920 when he heard that the "Black and Tans" had committed atrocities in West Clare. He was sentenced to death but the sentence was later commuted. The Connaught Rangers regiment was disbanded.

Categories of special interest: Streetscape, Personality

Association



RPS No.: 884 NIAH No.: N/A Structure: Railway Station

Name: Station House NGR: 99082 : 154900 Area: Kilrush Townland: Kilrush

Map: Volume 2 Map reference: I10 Summary description: Detached multi-bay one-and-a-half-storey

gabled red-brick building, c.1885, formerly used as West Clare

Railway Station. Refurbished to serve residential use. Categories of special interest: Historical, Design, Technical



Date: 1880-1890 In use as: Residence Additional Use: N/A Historical Use: Railway Station Rating: Regional

RPS No.: 885

NIAH No.: N/A

Structure: Pumps

In use as: Not in use

Additional Use: N/A

Historical Use: Water

Date: 1880-1900

Rating: Local

Rating: Local

Pumps

Name: Two Cast-Iron Pumps NGR: 99050 ; 154224 and Area: Kilrush 98779 : 154113 Townland: Cappagh Map: Volume 2 Map reference: I10

Summary description: Cast-iron freestanding Victorian force oumps c.1890. Painted blue at roadside, Cappagh. Originally

supplied public drinking water to local residents. Categories of special interest: Technical, Cultural, Streetscape



RPS No.: 887 NIAH No.: N/A Structure: House **Date:** 1770-1790 In use as: Residences Additional Use: N/A Historical Use: Residence

Name: Cappagh House NGR: 98560 ; 154138 Area: Kilrush Map: Volume 2 Townland: Cappagh Map reference: I10

Summary description: Detached three-bay three-storey gabled stone semi-rendered Country House, c.1780, overlooking Shannon Estuary, with later two-bay two-storey crennelated extension to left. Presently sub-divided with varied finishes to façade.

Categories of special interest: Design, Historical, Setting



RPS No.: 886 Name: West Clare Railway NGR: 98723 ; 154819 NIAH No.: N/A Engine House Map: Volume 2 Structure: Outbuilding Area: Kilrush Map reference: I10

Date: 1880-1890 Townland: Leadmore West

In use as: Store Summary description: Detached single-storey multi-bay stone Additional Use: N/A gabled engine shed with slate roof and brick dressings around Historical Use: Engine windows. Gable arched openings. Used for storage and repairs to Repair Shop West Clare Railway Engines 1885 to 1961. Now used as store. Rating: Local Categories of special interest: Historical, Cultural, Technical



RPS No.: 888 NIAH No.: N/A Structure: Distillery and Ouay **Date:** 1790-1830 In use as: Storage yard Additional Use: N/A Quay and Distillery Rating: Regional

NGR: 98624 ; 154744 Name: Distillery and Quay Area: Kilrush Map: Volume 2 Map reference: I10 Townland: Leadmore West

Summary description: Remains of former distillery and quay (west of former Custom House and Quay), built c.1810, comprising rubble stone boundary walls to former distillery with arched entrance and remains of rubble stone distillery buildings. Historical Use: Export Cobbled yard to front still largely intact. Complex and quay shown on 1st Edition OS Map (1839). Quay built of local stone. Categories of special interest: Historical, Cultural, Technical



Kilshanny Area

RPS No.: 145 NIAH No.: 20401501 Structure: Church **Date:** 1891-1895 In use as: Church Additional Use: N/A Historical Use: Church

Rating: Regional

Name: St. Augustine's Church NGR: 112709 ; 192983 Area: Kilshanny Map: Volume 2 Townland: Carroweragh Map reference: I3

Summary description: Detached four-bay double-height Catholic Church, built 1893, on a T-shaped plan comprising two-bay gable-fronted projecting nave with bellcote over gable, single-bay single-storey gabled projecting porch to front and six-bay side elevations having single-bay transept to right and single-bay single-storey recessed sacristy to left; reroofed, c.1985.

Cut-stone piers with cast-iron gates. Repaired 2007.

Categories of special interest: Architectural, Interior

RPS No.: 297 NIAH No.: N/A Structure: Towerhouse **Date:** 15th – 16th Century

Additional Use: N/A

Historical Use: Medieval Residence Rating: Regional

NGR: 114766 ; 194062 Name: Smithstown Castle Area: Kilshanny Map: Volume 2 Townland: Ballynagowan Map reference: I3

four-storey Summary description: Detached Towerhouse, vaulted over ground and second floors, extensively renovated as dwelling in the 1990s. Recorded Monument In use as: Guest CL015-034. Accommodation

Categories of special interest: Architectural, Detail/Design,

Materials, Setting



RPS No.: 594 NIAH No.: N/A Structure: House **Date:** 1800-1840 In use as: Outbuilding Additional Use: N/A Historical Use: Post Office and Residence Rating: Local

NGR: 112719 ; 192686 Name: Old Post Office Area: Kilshanny Map: Volume 2 Townland: Derreen Map reference: I3

Summary description: Derelict five-bay single-storey house with three central brick chimneys, sash windows and Welsh slate roof. Later garage inserted to center, Moher slated outbuildings to rear.

Categories of special interest: Cultural, Design, Vernacular,

Materials



Labasheeda Area

RPS No.: 447 NIAH No.: 20406902 Structure: House Date: 1870-1890 In use as: Residence Additional Use: N/A Historical Use: Residence Rating: Regional

NGR: 118470 : 153097 Name: Erribul House Area: Labasheeda Map: Volume 2 Townland: Erribul Map reference: I10

Summary description: Detached three-bay single-storey house c.1880, on an L-shaped plan with single-bay single-storey gabled projecting porch to front, two-bay return to rear and originally having plaque with inscribed Leconfield initial; extensively renovated c.1975. Detached thirteen-bay singlestorey rubble stone-built outbuilding about a courtyard with elliptical-headed integral carriageways; partly reroofed c. 1975. Categories of special interest: Architectural, Historical, Social



RPS No.: 345 NIAH No.: 20406805 Structure: Coastal Artillery Battery and

Name: Kilkerin Fort and Battery Area: Labasheeda Townland: Lakyle North

NGR: 109436 ; 150650 Map: Volume 2 Map reference: I10

Fort Date: 1790-1830 In use as: Not in use Additional Use: N/A Artillery Battery and

Rating: Regional

Fort

Summary description: "Detached six-bay single-storey over basement limestone ashlar coastal artillery battery c.1810 with moat, base batter, gun loops and magazine, detached four-bay single-storey barracks with moat and base batter" Well preserved d-shaped battery consisting of a strong three-storey building Historical Use: Coastal surrounded by a sunken rampart trench. The main stone building measures 18m by 11.6m and is built of solid dressed limestone. Its entrance door on 1st floor of west wall leads to two rooms containing fireplaces. Spiral stone stairs leads to roof level with the roof having a large shelter wall with two circular iron runners with central erect iron bars at each end acting as additional fortification. Chimney is located on east side of roof. Sunken stone lined rampart trench runs from north to south from the main block, eventually forming a d-shaped plan. The thick rampart wall

is from circa 6m to 9m thick, circa 2m high internally and circa 3m to 4m high externally. The trench is 4m to 5m wide and 3m to 4m deep externally. The compound measures 36m to 42m internally. Recorded Monument CL068-046.

Categories of special interest: Architectural, Historical, Technical



RPS No.: 134 NIAH No.: 20405904 Structure: Church Date: 1860-1870 In use as: Church Additional Use: N/A

Rating: Regional

NGR: 117772 ; 156065 Name: St. Benedict's Church Area: Labasheeda Map: Volume 2 Townland: Coolmeen Map reference: I10

Summary description: Detached three-bay double-height Catholic Church, c.1865, on a T-shaped plan comprising singlepay gable-fronted projecting nave with three-bay side elevations Historical Use: Church having single-bay transepts; extensively renovated, c.1985; refenestrated, c.1995; attached three-bay two-storey Parochial house, dated 1872, to right on an L-shaped plan with single-bay full-height gabled projecting end bay to right having single-bay single-storey canted bay window; re-fenestrated, c.1995.

Categories of special interest: Architectural, Personality Association, Unique/Rarity



RPS No.: 029 NIAH No.: 20406808 Structure: House **Date:** 1780-1820 In use as: Residence Additional Use: N/A Historical Use:

Residence

Rating: Regional

Name: Ballyartney House **NGR:** 115247 ; 154144 Area: Labasheeda Map: Volume 2 Map reference: I10 Townland: Ballvartnev

Summary description: Detached three-bay two-storey doublepile house with dormer attic, c.1800, retaining original aspect and possibly incorporating fabric of earlier building, c.1680, with round-headed door opening to centre having timber pilaster doorcase and fanlight, bipartite window openings and single-bay single-storey lean-to projecting porch to right side elevation. Detached four-bay single-storey rubble stone-built outbuilding with elliptical-headed integral carriageway. Cutstone and cast-iron piers with wrought-iron gates. Recorded Monument CL068-020.

Categories of special interest: Architectural, Detail/Design,



Lehinch Area

RPS No.: 451 NIAH No.: 20300404 Structure: House **Date:** 1840-1860 In use as: Hotel Additional Use: N/A Historical Use: Commercial Rating: Regional

Name: Claremont Hotel NGR: 109554 : 187540 Area: Lehinch Map: Volume 2 Townland: Lehinch Map reference: I3

Summary description: Terraced ten-bay three-storey hotel, c.1850, originally two-storey on a corner site with consoled concrete canopy over entrance, moulded architraves to openings, moulded cornice and three-bay side elevations; renovated and extended, c.1985, with top floor added and twobay three-storey return added to rear.

Categories of special interest: Architectural, Detail/Design,

Streetscape/Setting



NIAH No.: 20402309 Structure: House **Date:** 1760-1780 In use as: Guest accommodation Additional Use: N/A Historical Use: Residence Rating: Regional

RPS No.: 016

Name: Mov House **NGR:** 109311 ; 186066 Area: Lehinch Map: Volume 2 Townland: Carrowgar Map reference: I3

Summary description: Detached five-bay single-storey house, c.1770, on a H-shaped plan comprising three-bay recessed central block with single-bay gabled projecting end bays having canted pay windows to both facades; renovated, c.1860, with three-bay single-storey lean-to veranda added to front and single-bay threestorey Italianate tower added to rear having consoled cornice. Detached single-bay single-storey gable-fronted coach house.

Cut-stone piers with cast-iron gates.

Categories of special interest: Architecture, Design, Setting



RPS No.: 213 NIAH No.: 20401509 Structure: Bridge **Date:** 1760-1800 In use as: Bridge Additional Use: N/A Historical Use: Bridge Rating: Regional

Name: New Bridge **NGR:** 110608 ; 190157 Area: Lehinch Map: Volume 2 Map reference: I3 Townland: Killaspuglonane

Summary description: Three arch stone road bridge over river, c.1780, with cut-stone voussoirs and double keystones; partly remodelled, c.1985, to accommodate pipes in concrete

asing.

Categories of special interest: Architectural, Technical,

Materials



RPS No.: 519 NIAH No.: N/A Structure: House **Date:** 1800-1820 In use as: Residence Additional Use: N/A Historical Use: Residence Rating: Regional

Name: Clairville NGR: 109525 ; 187531 Map: Volume 2 Area: Lehinch Map reference: I3 Townland: Lehinch

Summary description: End of terrace three-bay two-storey house dating to c.1810. Façade is ruled and lined cement render with plaster quoins. Stone roof still intact with clay ridge tiles and cement rendered coping. Windows are replacement wooden sliding sash windows. New rear return has natural slate rather than stone slate. Building shown on site since 1st Ed. 1840) map (Halpin 2003, 100). Restored 2002.

Categories of special interest: Cultural, Social, Materials, Detail



RPS No.: 453 NIAH No.: 20300401 Structure: House **Date:** 1860-1880 In use as: Residence House

Historical Use:

Rating: Regional

Residence

NGR: 109524 ; 187744 Name: P. Frawley Area: Lehinch Map: Volume 2 Townland: Lehinch Map reference: I3

Summary description: End-of-terrace six-bay nouse, c.1870; renovated, c.1900, with timber fluted pilaster pub Additional Use: Public front inserted to left ground floor having raised lettering and entablature

Categories of special interest: Architectural, Interior, Vernacular,

Detail/Design, Streetscape/Setting



RPS No.: 216 NIAH No.: 20401503 Structure: Bridge **Date:** 1834-1838 In use as: Bridge

Additional Use: N/A

Name: O'Brien's Bridge Area: Lehinch Townland: Dough

NGR: 109115 ; 189312 Map: Volume 2 Map reference: I3

Summary description: Three arch cut-stone road bridge over

river estuary dated 1836, with cut-stone voussoirs, paired pilasters and ashlar cut-waters.



Historical Use: Bridge Categories of special interest: Architectural, Technical, Rating: Regional

Streetscape/Setting



RPS No.: 595 NIAH No.: N/A Structure: House **Date:** 1890-1910 In use as: Residence Additional Use: N/A Historical Use: Residence Rating: Regional

Name: Fr. Frawley's Cottage **NGR:** 107635 ; 194115 Area: Lehinch Map: Volume 2 **Townland:** Doonnagore Map reference: I3

Summary description: End-of-terrace four-bay single-storey former quarry workers cottage, built c.1900. Pitched stone slate roof, probably Doonnagore Stone, clay and replacement ridge tiles. Rendered coping to gable end and concrete pointing to roof. Smooth rendered concrete walls with square headed openings with flagstone sills to windows. Concrete path to front door. Rubble stone boundary wall and replacement pedestrian gate.

This was a former quarry workers cottage.

Categories of special interest: Historical, Cultural, Social



RPS No.: 596 NIAH No.: N/A Structure: Railway

Bridge Date: 1875-1885 In use as: Not in use

Additional Use: N/A Historical Use: Rail

Bridge

Rating: Regional

Name: Crag Bridge NGR: 109508; 185947 Area: Lehinch Map: Volume 2 Townland: Moy Map reference: I3

Summary description: This West Clare railway bridge consists of an iron deck on rusticated stone abutments. Built c.1880. Categories of special interest: Historical, Cultural, Social,

Technical



RPS No.: 597 NIAH No.: N/A Structure: Towerhouse **Date:** 1450-1550 In use as: Not in use Additional Use: N/A Historical Use: Medieval Residence Rating: Regional

Name: Dough Castle **NGR:** 109350 ; 189243 Map: Volume 2 Area: Lehinch Townland: Dough Map reference: I3

Summary description: Detached five-storey ruined O'Connor towerhouse, built on raised height overlooking the sea, built of local flagstones, no evidence of stone vault suggesting 16th century date. Original loops widened for modern windows, only portions of three walls survive. Recorded Monument CL015-089. Categories of special interest: Architectural, Detail/Design,

Historical



NIAH No.: N/A Structure: House and Townland: Lehinch Shop **Date:** 1845-1855 In use as: Not in use Additional Use: N/A

RPS No.: 598

Historical Use: Residence and

Commercial Rating: Regional Name: Kettlers House and Shop **NGR:** 109546 ; 187725 Map: Volume 2 Area: Lehinch Map reference: I3

Summary description: Terraced two-storey three-bay building, built c.1850. Stone slate roof, slates are cement pointed. Chimneys at both gable ends and coping are cement rendered. Façade has a ruled and lined cement render. Building shown on Griffith's Valuation (1855) map (Halpin 2003, 96). Not shown on 1st edition (1842) map.

Categories of special interest: Architectural, Detail/Design,

Materials



RPS No.: 600 NIAH No.: N/A Structure: Sea Wall **Date:** 1800-1840 In use as: Sea Wall Additional Use: N/A Historical Use: Sea

Wall Rating: Regional Name: Sea Wall **NGR:** 109442 ; 187668 Area: Lehinch Map: Volume 2 Townland: Dough Map reference: I3

Summary description: One of the two surviving sections of sea wall displaying battered base at Lehinch promenade. This surviving section is located between O'Looney's Pub and the Celtic T-shirt shop. It consists of three construction styles roughly coursed and roughly squared sandstone blocks, coursed cut sandstone blocks with one section displaying vertically laid long sandstone blocks. Shown on 1st edition OS map. This fragment of earlier sea wall represents an interesting survival.

Categories of special interest: Architectural, Historical, Γechnical



RPS No.: 162 Name: St. Flannan's Church NIAH No.: 20402308 Area: Lehinch Structure: Church **Townland:** Moy Beg

Map reference: I3 Date: 1860-1880
In use as: Church
Additional Use: N/A
Historical Use: Church
Rating: Regional
Ration: Regional

In use as: Church
Categories of special interest: Design, Materials, Settings

NGR: 109915 ; 184665

Map: Volume 2



Liscannor Area

RPS No.: 620 NIAH No.: N/A Structure: House Date: 1820-1850 In use as: Residence Additional Use: N/A Historical Use: Residence Rating: Local

NGR: 102405 : 188995 Name: Stone Slate Cottage Area: Liscannor Map: Volume 2 Map reference: I3 Townland: Kilconnell

Summary description: Four-bay single-storey detached house, built c.1840, with stone roofed outbuildings to rear. Moher stone slate roof with pointing, clay ridge tiles, plastic guttering, and concrete rendered chimneystacks. Smooth rendered concrete walls. Garden bounded by rendered wall with pedestrian gate. Categories of special interest: Architectural, Detail/Design,

Materials



RPS No.: 623 NIAH No.: N/A Structure: House **Date:** 1800-1840 In use as: Residence Additional Use: N/A Historical Use: Residence

Name: Stone Roofed Cottage NGR: 105253 : 188388 Area: Liscannor Map: Volume 2 Map reference: I3 Townland: Cloghaundine

Summary description: Single-storey four-bay cottage, built c.1820, with later flat-roofed porch to front. Rendered walls with replacement timber casement windows, lean-to shed and garage to side. Front garden bounded by a fence of upright flags.

Categories of special interest: Architectural, Detail/Design

Rating: Regional **RPS No.:** 625 Name: Stone Roofed Outbuildings NGR: 102350; 189026 NIAH No.: N/A Area: Liscannor Map: Volume 2 Map reference: I3 Structure: Townland: Hags Head Outbuildings

Summary description: Former single-storey four-bay cottage c.1820 now in use as outbuilding to side and barn forming yard. Pitched stone slate roofs pointed with clay ridge tiles. Rendered painted walls. Roof system to outbuilding displays trenched pulins colled trusses set into sidewalls with rafters above set into timber wall plate. Former quarry to rear.

Rating: Regional Categories of special interest: Architectural, Detail/Design



RPS No.: 288 NIAH No.: N/A Structure: Towerhouse **Date:** 15th – 16th Century

Date: 1800-1840

In use as: Sheds

Historical Use:

Residence

Additional Use: N/A

In use as: Not in use Additional Use: N/A Historical Use: Medieval Residence

Rating: Local

Name: Liscannor Castle **NGR:** 106312 ; 188058 Map: Volume 2 Area: Liscannor Townland: Liscannor Map reference: I3

Summary description: Remains of four-storey O'Connor towerhouse, built of local limestone, main section collapsed, Recorded Monument CL015-078.

Categories of special interest: Architectural, Detail/Design,

Materials, Setting



RPS No.: 146 NIAH No.: 20401507 Structure: Church **Date:** 1856-1860 In use as: Church Additional Use: N/A Historical Use: Church Rating: Regional

Name: St. Brigid's Church **NGR:** 106356 : 188302 Map: Volume 2 Area: Liscannor Townland: Liscannor Map reference: I3

Summary description: Detached four-bay double-height single-cell Catholic Church, dated 1858, with single-bay singlestorey cut-stone built gabled projecting porch to centre having quoins; extended to rear, c.1985, comprising three-bay singlestorey flat-roofed sacristy with gabled central bay. Graveyard to site with various cut-stone grave markers. Cut-stone octagonal piers with moulded capping and cast-iron gates.

Categories of special interest: Architectural, Detail/Design,

Interior



RPS No.: 232 NIAH No.: 20401402 Structure: Monument Date: 1852-1854 In use as: Monument Additional Use: N/A Historical Use: Monument Rating: Regional

NGR: 104413 ; 189912 Name: O'Brien Monument Area: Liscannor Map: Volume 2 Townland: Derreen Map reference: I3

Summary **description:** Freestanding limestone monument, erected 1853, comprising fluted Doric column with urn on a square pedestal having quoins and inscribed plaques.

Categories of special interest: Architectural, Group, Personality Association



RPS No.: 021 NIAH No.: 20401405 Structure: Gateway

and Piers

Date: 1780-1820

In use as: Entrance
Additional Use: N/A
Historical Use:

Gateway and Piers

Rating: Regional

Name: Birchfield House Estate
Area: Liscannor
Townland: Beaghy

NGR: 104976; 189258
Map: Volume 2
Map reference: I3

Summary description: Gateway, c.1800, comprising four cutstone piers with curved rubble stone-built walls having pair of square-headed pedestrian gates and cast-iron double gates. Detached three-bay single-storey gate lodge, c.1800, with segmental-headed opening; now ruinous. Remains of detached five-bay two-and-three-storey rubble stone-built Gothic-style house, c.1800, on a symmetrical plan with a pair of octagonal corner turrets; now ruinous. Group of detached multiple-bay single-storey outbuildings, now ruinous.

Categories of special interest: Architectural, Group, Setting,

Detail/Design



RPS No.: 353
NIAH No.: 20401401
Structure: Gate Lodge
Date: 1800-1820
In use as: Residence
Additional Use: N/A

Historical Use:

Rating: Regional

Residence

Name: Gate Lodge Seamount
House
Area: Liscannor

Townland: Liscannor

NGR: 105876; 188570

Map: Volume 2

Map reference: I3

Summary description: Detached three-bay single-storey gate lodge, c.1810, retaining original aspect with single-bay gabled advanced entral bay to centre, hood mouldings over openings and canted bay windows to right side elevation. Gateway opposite comprising eight cut-stone piers with curved walls and cast-iron gates and railings.

Categories of special interest: Architectural, Detail/Design



RPS No.: 224
NIAH No.: 20401506
Structure: Harbour
Date: 1750-1790
In use as: Harbour
Additional Use: N/A
Historical Use:
Harbour

Rating: Regional

Name: Liscannor Harbour
Area: Liscannor
Townland: Liscannor

NGR: 106828; 188299
Map: Volume 2
Map reference: I3

Summary description: "Harbour with cut-stone built enclosing piers, c.1775 & 1880, having cast-iron gas lamp standards, renovated 1997" (NIAH, 2000). Assigned regional rating by NIAH. The harbour is constructed in a number of phases. It is first marked as new pier on Pelhams map of 1780. The earliest phase dates to the late 18th century. Harbour comprised of two piers enclosing a central basin with three slipways to NW end. The interior walls are comprised of ashlar sandstone walls with base batter, ashlar kerbstones and weathered sandstone mooring posts. Stepped sandstone parapet wall, cobbled walkway and inset stone steps to south pier. Cast-iron and limestone mooring posts and remains of two cast-iron lamp standards (c.1911) also to south pier. Some concrete pointing/repairs to south pier walkway and parapet walls. North pier largely composed of ashlar walls to interior with inappropriate concrete repairs to end section. Walkway is tarmaced and concreted over. Two slipways are concreted over, one cobbled surface still intact. Marked Quay on 1842 Ordnance Survey map, marked Quay & Harbour on 1916 Ordnance Survey map. Badly damaged in storm 2014. Repaired in 2016. Recorded Monument No.: CL015-080

Categories of special interest: Architectural, Historical,

Technical



NIAH No.: 20401403 Structure: Schoolhouse Date: 1840-1850 In use as: Residence Additional Use: N/A Historical Use: National School Rating: Regional

RPS No.: 022

Name: St. Brigid's School
Area: Liscannor
Townland: Derreen

NGR: 104235; 189622
Map: Volume 2
Map reference: I3

Summary description: Detached five-bay single-storey schoolhouse with dormer attic, c.1845, on a H-shaped plan with three-bay recessed entral bay to centre having veranda with gablet and single-bay gabled advanced end bays with canted bay windows having hood mouldings; extensively renovated and subdivided, c.1990, to accommodate use as two separate houses with single-bay single-storey gabled projecting porches added to rear and dormer attic added. Detached five-bay single-storey outbuilding. Restored 2002.

Categories of special interest: Architectural, Detail



RPS No.: 343 NIAH No.: 20401409 Structure: Signal

Tower

Date: 1800-1820 In use as: Not in use Additional Use: N/A Historical Use: Signal

Tower

Rating: Regional


Name: Hags Head Signal Tower NGR: 101365 : 189583 Area: Liscannor Map: Volume 2 Townland: Ballylaan Map reference: I3

Summary description: "Free-standing single-bay two-storey rubble stone-built signal tower, c.1810, on a square plan; now ruinous" (NIAH, 2000). Remains of stone slates to roof. Constructed from local thin-bedded sandstone with cut-stone stepped quoins to upper part of building. Lower quoin stones have been robbed out. Bartizan to west wall and Machicolations to NE and SE corners. Fireplaces to interior of east wall. Floors are collapsed to interior. Recorded Monument CL014-010.

Technical

Categories of special interest: Architectural, Historical,

NGR: 103181 ; 188754 Map: Volume 2



RPS No.: 329 NIAH No.: 20401406 Structure: Well **Date:** 1820-1840 In use as: Holy Well

Additional Use: N/A Historical Use: Holy

Well

Rating: Regional

Name: St. Brigid's Well **NGR:** 104453 ; 189950 Area: Liscannor Map: Volume 2 Townland: Derreen Map reference: I3

Summary description: Holy Well, c.1830. Detached single-bay single-storey lean-to building, filled with statues, pictures and various offerings. Restored 2004. Recorded Monument CL014-

Categories of special interest: Interior, Unique/Rarity, Setting,

Vernacular, Archaeological Feature



RPS No.: 310 NIAH No.: 20401404 Structure: Well House Townland: Ardnacraa **Date:** 1810-1820 In use as: Well House Additional Use: N/A

Historical Use: Well House

Rating: Local

Name: Well House **NGR:** 104533 ; 190372 Area: Liscannor Map: Volume 2 Map reference: I3

Summary description: Detached single-storey cut-stone singlebay well house c.1820 with lancet stone gothic door case, with plaque over and a crenellated parapet with central finial. Repaired by Follies Trust 2016

Categories of special interest: Architectural, Detail/Design,

Materials, Setting

Name: Moher House

Area: Liscannor



RPS No.: 601 NIAH No.: N/A Structure: House **Date:** 1750-1800 In use as: Residence Additional Use: N/A Historical Use: Residence

Rating: Regional

Townland: Shinaunagh

largely intact interior with flagstone floor. Previously thatched (Hugh Weir 1999 ed)

Map reference: I3 Summary description: Detached two-storey five-bay farmhouse with stone slate gabled roof, built c.1776 with a later flatroofed porch lean-to shed to side and single-storey lean-to extension to rear. Farmyard and outbuildings to rear. Roof steeply sloped with chimneys to end gables. Flagstone sills,

Categories of special interest: Architectural, Detail/Design



RPS No.: 602 NIAH No.: N/A Structure: House **Date:** 1890-1910 In use as: Residence Additional Use: N/A Historical Use: Residence Rating: Regional

Name: Ballylaan **NGR:** 102005 ; 188665 Map: Volume 2 Area: Liscannor Townland: Ballylaan Map reference: I3

Summary description: Single-storey four-bay detached cottage, built c.1900, with flat roof extension to rear and outbuildings to rear farmyard. Moher stone slate roof with pointing to slates. Two rendered chimneystacks, clay ridge tiles and cast-iron rain water goods. Smooth rendered walls. Square headed openings with replacement timber windows and doors. Front yard is bounded by a low concrete wall. Fronted door flanked by protruding overhanging ledge with angled supports. House is first marked on 1916 Ordnance Survey map.

Categories of special interest: Architectural, Detail/Design, Cultural



RPS No.: 607 NIAH No.: N/A Structure: House Date: 1800-1840 In use as: Residence Additional Use: N/A Historical Use: Residence Name: Stone Slate Cottage
Area: Liscannor
Townland: Ballysteen

NGR: 104454; 189965
Map: Volume 2
Map reference: I3

Summary description: Single-storey four-bay detached cottage with stone roof, built c.1820 with lean-to sheds abutting the right-hand gable. Recorded Monument CL014-021.

Categories of special interest: Architectural, Detail/Design,

Materials



RPS No.: 603 NIAH No.: N/A Structure: House Date: 1800-1840 In use as: Retreat

Additional Use: N/A

Historical Use:

Rating: Regional

Residence

Rating: Regional

Name: Moher Lodge
Area: Liscannor
Townland: Kineilty

NGR: 103698; 189128
Map: Volume 2
Map reference: I3

Summary description: Built c.1800 in two phases. 1st phase: single-storey three-bay gabled-ended cottage with stone slate roof and impressive roof system. 2nd phase: two-storey two-bay gable-ended extension. A range of outbuildings survives to northwest; a single stone-roofed outbuilding survives to the north, restored c. 2012.

Categories of special interest: Architectural, Detail/Design,

Social



RPS No.: 604 NIAH No.: N/A Structure: House Date: 1810-1830 In use as: Residence Additional Use: N/A Historical Use: Residence Rating: Regional Name: Stone Slate Cottage
Area: Liscannor
Townland: Ardnacraa

NGR: 104205; 190035
Map: Volume 2
Map reference: I3

Summary description: Four-bay single-storey, detached cottage, built c.1820. Lean-to outbuilding to rear garden and range of outbuildings to side. Pointed stone slate roof with clay ridge tiles and rendered chimneystack. Flagged front yard. Upright flag boundary to field to north. Interestingly there are no openings to the rear elevation. The house is shown on the 1842 and 1916 Ordnance Survey maps.

Categories of special interest: Architectural, Historical, Social,

Materials



RPS No.: 605 NIAH No.: N/A Structure: Cottage Date: 1800-1840 In use as: Not in use Additional Use: N/A Historical Use: Residence Rating: Regional Name: Stone Slate Cottage
Area: Liscannor
Townland: Ballylaan

NGR: 101965; 188895
Map: Volume 2
Map reference: I3

Summary description: Single-storey four-bay detached cottage, built c.1820, now derelict. Remains of flat-roofed extension to rear, with remains of stone roofed outbuildings situated a short distance to the west. Moher slate roof with remains of pointing visible, rendered coping and clay ridge tiles. Rendered chimneystacks with concrete finials to ridge ends. Double course of stone slates to eaves and the remains of cast-iron guttering. Smooth rendered walls with square-headed openings with the remains of timber sash windows. Garden to front bounded by random rubble wall of local stone. Marked on the 1842 and 1916 Ordnance Survey maps.

Categories of special interest: Architectural, Detail/Design,

Materials



RPS No.: 606
NIAH No.: N/A
Structure: House
Date: 1800-1840
In use as: Residence
Additional Use: N/A
Historical Use:
Residence
Rating: Local

Name: Stone Slate Cottage
Area: Liscannor
Townland: Ballymaclinaun

NGR: 103962; 188547
Map: Volume 2
Map reference: I3

Summary description: Single-storey three-bay farmhouse, built c.1820, with lean-to shed to side. Pitched moher flag stone roof. Rendered walls, gable-fronted porch. This house still retains its original scale and form.

Categories of special interest: Cultural, Social, Materials



RPS No.: 610
NIAH No.: N/A
Structure: House
Date: 1880-1920
In use as: Residence
Additional Use: N/A
Historical Use:
Residence
Rating: Regional

Name: Stone Slate Cottage
Area: Liscannor
Townland: Derreen

NGR: 104215; 190075
Map: Volume 2
Map reference: I3

Summary description: Four-bay single-storey detached cottage with lean-to outbuilding and associated outbuildings to side, built c.1900. One outbuilding to west side of house is shown on 1842 Ordnance Survey map. Stone-slate roof to outbuildings and cottage. Cottage roof is pointed and the slates appear to be locally quarried as they display mollusc trails. Rendered chimneystack with clay ridge tiles and rendered coping. Double course of slates at eaves. Painted, smooth rendered walls. Square headed openings with replacement timber windows and doors. Interestingly there are no openings to rear elevation Flagged front yard. Rubble boundary walls. House and outbuildings marked on 1916 Ordnance Survey Map.

Categories of special interest: Architectural, Detail/Design, Vernacular, Materials



RPS No.: 611
NIAH No.: N/A
Structure: House
Date: 1860-1900
In use as: Not in use
Additional Use: N/A
Historical Use:
Residence
Rating: Regional

Name: Stone Slate Cottage
Area: Liscannor
Townland: Derreen

NGR: 103735; 190355
Map: Volume 2
Map reference: I3

Summary description: Four-bay single-storey detached cottage, built c.1880, now derelict. Lean-to outbuilding to eastern side gable and detached lean-to outbuilding adjacent western end of house. Moher stone roof with double course at eaves. Concrete pointing to roof, clay ridge tiles. Single rendered chimneystack and rendered coping to gable ends. Smooth rendered walls. Square-headed openings with replacement timber windows and door. Original interior largely intact and displays flag floors of impressive size. Rubble stone outbuildings. Flagstone front yard bound by rubble stone walls. House is not shown on 1842 Ordnance Survey map as road was not built at that time; however, it is shown on 1916 map. Constructed from local stone that features throughout. A quarry is situated opposite the house.

Categories of special interest: Architectural, Detail/Design, Vernacular, Materials



RPS No.: 612 NIAH No.: N/A Structure: House Date: 1800-1840 In use as: Not in use Additional Use: N/A Historical Use: Residence Rating: Regional Name: Stone Slate Cottage
Area: Liscannor
Townland: Kineilty

NGR: 103175; 189935
Map: Volume 2
Map reference: I3

Summary description: Four-bay single-storey detached cottage, built c.1820. Flat-roofed porch to front door with outbuildings to side gable and to rear yard. Stone-slate roof with pointing to slates and double course of slates at eaves, clay ridge tiles, rendered chimneystacks and rendered coping to gable ends. Smooth rendered walls. Square-headed openings with replacement timber sash windows. Shown on the 1842 and 1916 Ordnance Survey Mans.

Categories of special interest: Architectural, Detail/Design, Vernacular, Materials



NIAH No.: N/A Structure: Lookout Post Date: 1941-1943 In use as: Not in use Additional Use: N/A Historical Use: Lookout Post Rating: Regional

RPS No.: 613

Name: Emergency Period
Lookout Post
Area: Liscannor
Townland: Hag's Head

NGR: 101216; 189585
Map: Volume 2
Map reference: I3

Summary description: Former freestanding concrete Emergency period lookout post, built c.1942. Only concrete foundations survive with fragments of concrete walls to ground. Built beside a former signal tower (1810).

Categories of special interest: Architectural, Detail/Design



RPS No.: 614 NIAH No.: N/A **Structure:** Boathouse **Date:** 1840-1850 In use as: Residence Additional Use: N/A

Boathouse Area: Liscannor Townland: Liscannor

Materials

Name: Liscannor Old Coastguard NGR: 106710; 188366 Map: Volume 2 Map reference: I3

Historical Use: Boathouse Rating: Regional

Summary description: Detached single-bay two-storey gablefronted former boathouse, constructed c.1845 replacement corrugated roof with concrete coping and rubble stone chimneystack with some render surviving in places. Rubble stone walls of local thin-bedded Namurian sandstone displaying large cut quoin stones. Square-headed opening to front gable with timber lintel. Square-headed door opening to second-storey with timber battened door. Flagged yard to front. Shown on 1916 Ordnance Survey Map. Renovated 2016 for residential use.

Categories of special interest: Architectural, Historical,



RPS No.: 615 NIAH No.: N/A Outbuilding **Date:** 1780-1800 In use as: Not in use Additional Use: N/A

Historical Use: Farm

Complex Rating: Regional

NGR: 105793 : 188512 Name: Seamount House Estate Map: Volume 2 Area: Liscannor Structure: House and **Townland:** Cloghaundine Map reference: I3

Summary description: Crennelated stables/outbuildings courtyard (c.1790) and gates. House ruined.

Categories of special interest: Architectural, Detail/Design



RPS No.: 616 NIAH No.: N/A **Date:** 1800-1840 In use as: Outbuilding Additional Use: N/A Historical Use: Outbuildings Rating: Regional

Name: Old Quay Cottage **NGR:** 106575 ; 188305 Map: Volume 2 Area: Liscannor Structure: Outbuilding Townland: Liscannor Map reference: I3

> Summary description: Detached one-and-a-half-storey three-bay outbuilding with lean-to shed abutting west gable, built c.1820. Constructed of roughly coursed local sandstone. Moher stone-slate roof has cement rendered coping and ten courses of slates (including double course at eaves); slates measure approx. half inch thick. Situated on laneway off main street leading down to harbour (Halpin 2003, 103). Marked on 1842 and 1916 Ordnance Survey map.

Categories of special interest: Cultural, Social, Materials



RPS No.: 617 NIAH No.: N/A Structure: House **Date:** 1800-1840 In use as: Residence Additional Use: N/A Historical Use: Residence Rating: Local

Name: Stone Slate Cottage **NGR:** 102155 ; 189025 Area: Liscannor Map: Volume 2 Townland: Kilconnell Map reference: I3

Summary description: Four-bay single-storey detached cottage, built c.1820. Briars to front blocking entrance. Stone-slate roof of local Moher Stone. Some pointing visible to roof. Rendered coping to gable ends. Cast-iron rainwater goods. Smooth rendered walls. Complex of outbuildings to west, most of which are stone slated. Shown on the 1842 and 1916 Ordnance Survey maps.

Categories of special interest: Architectural, Detail/Design,

Materials



RPS No.: 618 NIAH No.: N/A Structure: House **Date:** 1880-1920 In use as: Residence Additional Use: N/A Historical Use: Residence Rating: Local

Name: Stone Slate Cottage **NGR:** 102445 ; 188995 Area: Liscannor Map: Volume 2 Townland: Kilconnell Map reference: I3

Summary description: A five-bay single-storey detached cottage, built c.1900. Range of lean-to outbuildings to side. Stone roof of local Moher Stone to house and one of the outbuildings. Stone roof is pointed with double course at eaves and clay ridge tiles. Concrete rendered chimneystacks with cast-iron rainwater goods to house and plastic gutters to outbuildings. Concrete smooth rendered walls. Front garden bounded by rubble stonewall, partially painted with pedestrian gate and with gate piers surmounted by buoys. Gate flanked by rotary quern stones set into the wall flagstones to yard. First marked on 1916 Ordnance Survey map.

Categories of special interest: Architectural, Detail/Design, Materials



RPS No.: 619
NIAH No.: N/A
Structure: House
Date: 1800-1840
In use as: Residence
Additional Use: N/A
Historical Use:
Residence
Rating: Local

Name: Stone Slate Cottage
Area: Liscannor
Townland: Kilconnell

NGR: 102415; 188995
Map: Volume 2
Map reference: I3

Summary description: Four-bay single-storey detached cottage, built c.1820. Lean-to shed to gable end and detached outbuilding to rear. Mix of Moher slate and smoother stone slate to roof which has a modern skylight. Double course of slates at eaves, pointing to slates and plastic rain water goods. Square-headed openings with replacement timber doors and windows. Smooth rendered concrete walls. Rubble stone enclosing wall to garden. Marked on the 1842 and 1916 Ordnance Survey maps.

Categories of special interest: Architectural, Detail/Design,



RPS No.: 621 NIAH No.: N/A Structure: House Date: 1916-1935 In use as: Residence Additional Use: N/A Historical Use: Residence Rating: Local Materials

Name: O'Donnell's
Area: Liscannor
Townland: Liscannor

NGR: 106782; 188482
Map: Volume 2
Map reference: I3

Summary description: Semi-detached three-bay two-storey house, built c.1925, with Moher stone-slate roof and outbuildings to rear. Cement rendered coping to roof, ten courses of stone slates include a double eaves course, concrete pointing to slates. Cement rendered façade. Range of single-storey lean-to rubble stone built sheds to rear, now derelict, some with stone slate roof still intact. Roofed with thick stone slate up to 1½" to 2" thick. Set back slightly from road. (Halpin 2003, 103). Not marked on 1916 Ordnance Survey map. Restored 2009.

Categories of special interest: Architectural, Detail/Design, Materials



RPS No.: 622
NIAH No.: N/A
Structure: House
Date: 1800-1840
In use as: Residence
Additional Use: N/A
Historical Use:
Residence
Rating: Local

Name: Stone Slate House
Area: Liscannor
Townland: Ballymaclinaun

NGR: 104402; 188141
Map: Volume 2
Map reference: I3

Summary description: Detached three-bay two-storey house, built c.1820, with rear return renovated in 2002 and stone roof replaced with new stone roof, lime render also applied at this time. New timber sash window and timber battened door. Front garden bounded by rubble stonewalls of siliceous sandstone with wrought-iron pedestrian gate.

Categories of special interest: Architectural, Detail/Design, Materials



RPS No.: 624
NIAH No.: N/A
Structure: House
Date: 1800-1840
In use as: Residence
Additional Use: N/A
Historical Use:
Residence
Rating: Regional

Name: Stone Slate Cottage
Area: Liscannor
Townland: Ballylaan

NGR: 101995; 188945
Map: Volume 2
Map reference: I3

Summary description: Single-storey four-bay detached cottage, built c.1820, with stone roof and single-storey lean-to shed with corrugated roof. Moher stone roof to cottage, with pointed slates and concrete rendered chimneystack. Smooth rendered concrete walls. Concrete sills to windows. Concrete path to front of house. Rubble stone boundary to front garden. Shown on 1842 and 1916 Ordnance Survey Map.

Categories of special interest: Architectural, Detail/Design, Materials



RPS No.: 608
NIAH No.: N/A
Structure: House
Date: 1910-1950
In use as: Not in use
Additional Use: N/A
Historical Use:
Residence
Rating: Regional

Name: Stone Slate Cottage
Area: Liscannor
Townland: Caherycahill

NGR: 105851; 189125
Map: Volume 2
Map reference: I3

Summary description: Detached single-storey four-bay cottage, built c.1920. Stone-slate roof to house still intact. Smooth rendered walls and timber casement windows.

Categories of special interest: Architectural, Detail/Design,

Materials



RPS No.: 018
NIAH No.: 20401504
Structure: House
Date: 1750-1800
In use as: Residence
Additional Use: N/A
Historical Use:
Residence
Rating: Regional

Name: Sandfield Lodge
Area: Liscannor
Townland: Knocknaraha

NGR: 108282; 190162
Map: Volume 2
Map reference: I3

Summary description: Detached five-bay single-storey house, c.1775, originally three-bay with round headed door opening to centre and two-storey rear elevation; extended, c.1820, comprising single-bay single-storey end bays; renovated, c.1880, with three-bay single-storey open arcaded porch added to front; renovated and re-fenestrated, c.1990.

Categories of special interest: Architectural, Interior, Personality

Association



Lisdoonvarna Area

NIAH No.: N/A Structure: Towerhouse and Bawn Date: 15th-16th Century In use as: Not in use Additional Use: N/A Historical Use: Medieval Residence Rating: Regional

RPS No.: 256

Name: Ballinalacken Castle
Area: Lisdoonvarna
Townland: Ballinalacken

Map: Volume 2
Map reference: I1

Towerhouse and Bawn **Summary description:** Detached ruined four-storey O'Brien **Date:** 15th-16th Century towerhouse, almost complete with ornate 17th century fireplaces, bawn and bawn gate house on cliff-top site. Recorded **Additional Use:** N/A Monument CL008-032.

Categories of special interest: Architectural, Detail/Design,

Materials, Setting



RPS No.: 221
NIAH No.: 20300111
Structure: Bridge
Date: 1840-1860
In use as: Bridge
Additional Use: N/A
Historical Use: Bridge
Rating: National

Name: Spectacle Bridge
Area: Lisdoonvarna
Townland: Lisdoonvarna

NGR: 112345; 197912
Map: Volume 2
Map reference: I1

Summary description: Single arch coursed stone road bridge over gorge, c.1850, with cylindrical void over arch, ashlar voussoirs and splayed piers.

Categories of special interest: Architectural, Technical,

Unique/Rarity, Setting



RPS No.: 141
NIAH No.: 20400901
Structure: Church
Date: 1850-1870
In use as: Church
Additional Use: N/A
Historical Use: Church
Rating: Regional

Name: St. Mochua's Church
Area: Lisdoonvarna
Townland: Noughaval

NGR: 120783; 196750
Map: Volume 2
Map reference: I3

Summary description: Detached two-bay double-height gable-fronted single-cell Catholic Church, built 1862, with single-bay single-storey gabled projecting porch to front, bellcote over gable and six-bay side elevations having single-bay single-storey advanced confessional and projecting sacristy to right with three-stage chimneystack; originally sited at Ballyvaughan; dismantled and reconstructed on present site, 1943; renovated and re-fenestrated 1998.

Categories of special interest: Architectural, Interior, Setting



RPS No.: 325 NIAH No.: 20400909 Structure: Market Stone Name: Noughaval Market Stone
Area: Lisdoonvarna
Townland: Noughaval

NGR: 120806; 196774
Map: Volume 2
Map reference: I3

Date: 1700-1750 **In use as:** Market

Summary description: Single free-standing Market stone, dressed limestone column on square plinth.

Stone
Additional Use: N/A

Categories of special interest: Historical, Unique/Rarity,

Historical Use: Market

Rating: Regional

Detail/Design, Setting



RPS No.: 281
NIAH No.: N/A
Structure:
Towerhouse
Date: 15th-16th century
In use as: Not in use
Additional Use: N/A
Historical Use:
Medieval Residence

Rating: Local

Name: Faunarooska Castle
Area: Lisdoonvarna
Townland: Faunarooska

NGR: 114342; 205278
Map: Volume 2
Map reference: I1

Summary description: Ruined remains of circular O'Loghlen towerhouse, once vaulted over ground and second floor. Intermural stone stairs. Bawn intact. Collapsed in 1990s. Recorded Monument CL004-016.

Categories of special interest: Architectural, Detail/Design,

Materials, Setting



RPS No.: 456 NIAH No.: 20300109 Structure: Hotel **Date:** 1855-1865 In use as: Hotel Additional Use: N/A Historical Use: Hotel Rating: Regional

Name: The Royal Spa Hotel **NGR:** 113496 ; 198304 Area: Lisdoonvarna Map: Volume 2 Townland: Lisdoonvarna Map reference: I1

Summary description: Terraced eight-bay two-storey rubble stone-built hotel, c.1860, with elliptical-headed door opening, hree-bay single-storey return and originally having polygonal powed section to rear; renovated and extended to rear, c.1995. comprising four-bay two-storey return.

Categories of special interest: Architectural, Interior,

Streetscape/Setting



RPS No.: 480 NIAH No.: N/A Structure: House **Date:** 1840-1860 In use as: Residence Additional Use: N/A Historical Use: Residence Rating: Local

Name: Goldfinch Lodge **NGR:** 113913 ; 197782 Map: Volume 2 Area: Lisdoonvarna Townland: Lisdoonvarna Map reference: I1

Summary description: Two-storey five-bay gabled house, c.1850, with white-washed rendered walls and three large

chimneys. Repaired 2004.

Categories of special interest: Design, Materials, Setting



RPS No.: 004 NIAH No.: 20400818 Structure: House Date: 1835-1845 In use as: Hotel Additional Use: N/A Historical Use: Residence Rating: Regional

Name: Ballinalacken House Hotel NGR: 110314 ; 200326 Area: Lisdoonvarna Map: Volume 2 Townland: Ballinalacken Map reference: I1

Summary description: Detached three-bay single-storey over basement house, c.1840, with single-bay bowed section to centre, octagonal projecting end bay to right having pedimented openings and two-bay return to rear having canted bay window; renovated and extended to rear, c.1985, comprising seven-bay single-storey wing on an L-shaped plan to accommodate use as hotel. Cut-stone piers with iron gates and

Categories of special interest: Architectural, Interior, Detail/Design, Setting



RPS No.: 262 NIAH No.: N/A Structure: Schoolhouse

Name: Cabhail Ti Breac NGR: 118908 ; 199705 Area: Lisdoonvarna Map: Volume 2 Townland: Lisdoonvarna Map reference: I1

Date: 16th-17th Century In use as: N/A Additional Use: N/A Historical Use: Schoolhouse Rating: National

Summary description: Detached late 16th century five-bay single-storey stone, Brehon Law School with hooded mullioned windows, gothic doorcase and large central fireplace associated with O'Davoren law school. Two phases of archaeological investigation have been completed, he last in 2008. Recorded Monument CL009-001009.

Categories of special interest: Architectural, Detail/Design,

Materials, Setting, Unique/Rarity



RPS No.: 455 NIAH No.: 20300107 Structure: House **Date:** 1840-1860 In use as: Residence Additional Use: N/A Historical Use: Residence Rating: Regional

Name: McInerney's **NGR:** 113585 ; 198347 Map: Volume 2 Area: Lisdoonvarna Map reference: I1 **Townland:** Lisdoonvarna

Summary description: Mid-terrace five-bay two-storey house, c.1850, with round-headed door opening to centre; renovated, c.1900, with render shop front inserted to right ground floor naving segmental-headed window opening and enrichments added including hood mouldings over openings; reroofed, c.1985.

Categories of special interest: Architectural, Detail/Design, Streetscape/Setting



RPS No.: 457 ¹² **NIAH No.:** 20300108 Structure: Spa Buildings **Date:** 1880-1900 In use as: Spa Additional Use: N/A Historical Use: Spa Buildings Rating: Regional

Name: The Spa **NGR:** 113554 ; 197939 Area: Lisdoonvarna Map: Volume 2 Townland: Lisdoonvarna Map reference: I1

Summary description: Group of detached spa buildings comprising: five-bay single-storey pump house, c.1890, with hree-bay recessed central block having gablet and single-bay gabled end bays with round-headed openings having hood mouldings over: three-bay two-storey bath house, c.1940, with full-height pilaster strips and lattice roof parapet: three-bay single-and-two-storey ancillary buildings, c.1975.

Categories of special interest: Architectural, Interior.

NGR: 109790 ; 200962

Streetscape/Setting



RPS No.: 626 NIAH No.: N/A Structure: Schoolhouse **Date:** 1840 In use as: Not in use Additional Use: N/A Historical Use: School Materials

Rating: Regional

Area: Lisdoonvarna Map: Volume 2 Townland: Cloughan Map reference: I1 Summary description: Five-bay single-storey school house dated

1840 with central pedimented porch under bellcote. Natural slate roof and sash windows.

Name: Ballynalacken School

Categories of special interest: Architectural, Detail/Design.



RPS No.: 627 NIAH No.: N/A Structure: House **Date:** 1800-1840 In use as: Not in use Additional Use: N/A Historical Use: Residence

Rating: Local

Name: Stone Slate Cottage **NGR:** 116410 ; 197192 Area: Lisdoonvarna Map: Volume 2 Townland: Ballygastell Map reference: I3

Summary description: Detached single-storey four-bay cottage with stone roof, built circa 1820, with stone slate roof and lean-to stone slate outbuildings.

Categories of special interest: Architectural, Detail/Design



RPS No.: 628 NIAH No.: N/A Structure: Hall **Date:** 1910-1920 In use as: Theatre and Community Hall Additional Use: N/A Historical Use: Town Hall

Rating: Regional

Name: Lisdoonvarna Pavilion **NGR:** 113327 ; 197955 Area: Lisdoonvarna Map: Volume 2 Townland: Rathbaun Map reference: I1

Summary description: Multiple-bay double-height steel and corrugated iron gabled Town/Village hall, c.1912. Built in kit form by Harland & Wolfe, Belfast for export to the "colonies", known locally as the "Pavilion". Restored 2008

Categories of special interest: Architectural, Detail/Design,

Materials



RPS No.: 629 NIAH No.: N/A Structure: House **Date:** 1860-1880 In use as: Not in use Additional Use: N/A Historical Use: Residence Rating: Regional

NGR: 113628 ; 197941 Name: Maiville House Area: Lisdoonvarna Map: Volume 2 Townland: Knockaunvickteera Map reference: I1

Summary description: Three-bay two-storey architect-designed Victorian Gothic House, c.1870. Built as residence for consultant doctor for Lisdoonvarna Spa. Roof repaired 2006.

Categories of special interest: Architectural, Detail/Design



RPS No.: 175 NIAH No.: 20400820 Structure: Church **Date:** 1850-1870 In use as: Church Additional Use: N/A Historical Use: Church Rating: Regional

NGR: 115556 ; 199741 Name: Toovaghera Church Area: Lisdoonvarna Map: Volume 2 Townland: Kilmoon West Map reference: I1

Summary description: Detached five-bay double-height limestone ashlar single-cell Catholic Church, c.1860, with singlebay single-storey gable projecting porch to front and single-bay recessed chancel to right gable end; reroofed and re-fenestrated, c.1990. Graveyard to site with various cut-stone grave markers Cut-stone piers to front.

Categories of special interest: Architectural, Interior,

Detail/Design, Materials



¹² RPS 457-The Spa is subject to proposed modification

RPS No.: 630 NIAH No.: N/A Structure: House **Date:** 1790-1850 In use as: Residence Additional Use: N/A Historical Use: Residence Rating: Regional

Name: Primrose Cottage **NGR:** 108302 ; 195749 Area: Lisdoonvarna Map: Volume 2 Map reference: I3 Townland: Cronagort

Summary description: Detached four-bay one-and-a-half-storey direct-entry cottage, built c.1800. Rectangular in plan with flat oof extension to rear and Liscannor stone outbuilding abutting to south. Gabled reed roof having new thatch laid over old. Butt ridge having three liggers. Two rendered chimneystacks to jamb walls with thatched aprons. Projecting rendered cornice with thick set eaves and concrete coped gables. Cement rendered walls. Squareheaded window openings having rendered surrounds and stone sills with 2/2 timber sash.

Categories of special interest: Architectural, Detail/Design,

Vernacular



RPS No.: 121 NIAH No.: 20300105 Structure: Church **Date:** 1868 In use as: Church Additional Use: N/A Rating: Regional

Name: Corpus Christi Church **NGR:** 113489 ; 198470 Area: Lisdoonvarna Map: Volume 2 Townland: Rathbaun Map reference: I1

Summary description: Detached single-bay double-height gable-fronted rubble stone-built Gothic-style Catholic Church, with single-bay two-storey canted projecting bay to front, Historical Use: Church single-bay four-storey central tower and spire to left and eight-bay side elevations having single-bay single-storey projecting sacristy and chapel to left; renovated, c.1940, with canted bay to front remodeled to accommodate use as porch.

> Categories of special interest: Architectural, Interior, Personality Association, Detail/Design, Streetscape/Setting



Meelick Area

RPS No.: 157 NGR: 154468 ; 160654 Name: St. John the Baptist's NIAH No.: N/A Church Map: Volume 2 Structure: Church Area: Meelick Map reference: I12 **Date:** 1840-1860 Townland: Meelick

In use as: Church Summary description: Six-bay single-storey cruciform Catholic

Additional Use: N/A Church c.1850

Historical Use: Church Categories of special interest: Architectural, Detail, Setting

Rating: Local

In use as: Railway

Rating: Regional

Residence Rating: Regional

Additional Use: N/A

Historical Use: Bridge Rating: Local

Bridge

RPS No.: 691 **NGR:** 553320 : 660468 Name: Stonepark Bridge NIAH No.: N/A Area: Meelick Map: Volume 2 Structure: Bridge Townland: Meelick Map reference: I12 **Date:** 1857 Summary description: Single elliptical arch rail over road

In use as: Railway ashlar limestone bridge with rusticated drafted limestone Bridge voussoirs, stringcourses and capping stones. Brick soffit. Additional Use: N/A Limestone parapets replaced with reconstituted concrete walls.

Historical Use: Bridge Original rusticated capping stones over. Rating: Local

Categories of special interest: Technical, Design, Materials

RPS No.: 692 **NGR:** 554773 ; 660063 Name: Pass Bridge NIAH No.: N/A Area: Meelick Map: Volume 2 Structure: Bridge Townland: Pass Map reference: I12 **Date:** 1857

Summary description: Single arch rusticated limestone road over rail bridge with ashlar rusticated drafted abutments

voussoirs, parapet walls and capping stones.

Categories of special interest: Technical, Design, Materials

RPS No.: 631 Name: Meelick Bridge **NGR:** 154196 ; 159445 NIAH No.: N/A Area: Meelick Map: Volume 2 Structure: Bridge Townland: Clonconane Map reference: I12 **Date:** 1800-1840 Summary description: Two arch ashlar stone bridge with In use as: Bridge

central cutwater cut-ring-stones and cut-stone parapet.

Additional Use: N/A Categories of special interest: Architectural, Detail/Design Historical Use: Bridge

RPS No.: 632 Name: Thatched Cottage **NGR:** 153272 ; 160384 NIAH No.: N/A Area: Meelick Map: Volume 2 Structure: House Townland: Punchbowl Map reference: I12 **Date:** 1800-1840 Summary description: Detached four-bay single-storey thatched

In use as: Residence cottage, built c.1800, as part of a farm complex.

Additional Use: N/A Categories of special interest: Architectural, Detail/Design, Historical Use:

Vernacular

RPS No. 701 NGR: 153587 ; 159654 Name: Meelick Post Box NIAH No.: None Area: Meelick Map: Volume 2

Map reference: I12 Structure: Post Box Townland: Gortgarraun **Date:** 1870-1890 Summary description: Ornate cast-iron Victorian Post box set in In use as: Post Box stone wall, dating from the 1870s. The emblem SE (Saorstat Additional Use: N/A Eireann) has been cast into the metal door c.1922. The letters VR Historical Use: Post

Victoria Regina) with crown are on top over the cast metal hood Box with Post Office in high relief letters. Rating: Local

Categories of special interest: Design, Material, Historical,

Cultural













Miltown Malbay Area

RPS No.: 181 NGR: 107452 ; 175212 Name: Aghy Bridge **NIAH No.:** 20403103 Area: Miltown Malbay Map: Volume 2 Structure: Bridge Townland: Knockanalban Map reference: I6

Date: 1780-1820 Summary description: Two arch rubble stone-built road bridge In use as: Bridge over river, c.1800, with cut-stone voussoirs and triangular Additional Use: N/A cutwaters; repaired c.1990.

Historical Use: Bridge Categories of special interest: Architectural, Technical, Setting

Rating: Regional

RPS No.: 179 Name: Graveyard **NGR:** 105591 ; 179008 NIAH No.: 20300609 Area: Miltown Malbay Map: Volume 2 Structure: Graveyard Map reference: I6 Townland: Leagard South **Date:** 1800-1804

Summary description: Graveyard to former Church of Ireland Church, built c.1802, with pair of freestanding single-bay Additional Use: N/A single-storey gabled-fronted limestone ashlar mausolea having Historical Use: Church cross finials and various cut-stone grave markers; church renovated, c.1840; demolished c.1985.

Rating: Regional Categories of special interest: Architectural, Setting

In use as: Graveyard

Site with Graveyard

In use as: Shop and

Additional Use: N/A

Historical Use:

Rating: Regional

Residence

RPS No.: 222 Name: Stackpoole's Bridge NGR: 104580 ; 177043 NIAH No.: 20403027 (South) Map: Volume 2 Structure: Bridge **Area:** Miltown Malbay Map reference: I6 **Date:** 1811 **Townland:** Knockloskeraun

In use as: Bridge Summary description: Two arch rubble stone-built hump-back Additional Use: N/A oad bridge over river, c.1820, with cut-stone Historical Use: Bridge triangular cutwaters and pedestrian refuge to centre.

Rating: Regional Categories of special interest: Architectural, Technical, Setting

RPS No.: 459 NGR: 105650 ; 179128 Name: M. Lynch NIAH No.: 20300605 Area: Miltown Malbay Map: Volume 2 Map reference: I6 Structure: House **Townland:** Miltown Malbay **Date:** 1880-1900

Summary description: End-of-terrace two-bay house, c.1890, with two-bay side elevation and render façade enrichments including quoins, frieze and nameplates; renovated, c.1970, with ground floor remodeled accommodate commercial use; re-fenestrated, c.1985.

Categories of special interest: Architectural, Detail/Design,

Streetscape/Setting

NGR: 106623 ; 175423 RPS No.: 189 Name: Kildeema Bridge **NIAH No.:** 20403102 Area: Miltown Malbay Map: Volume 2 Structure: Bridge Townland: Kildeema South Map reference: I6 **Date:** 1820-1860

Summary description: Single arch hump-back stone road bridge In use as: Bridge over river, built c.1840, with cut-stone voussoirs. Repaired Additional Use: N/A

Historical Use: Bridge Categories of special interest: Architectural, Technical Rating: Regional

RPS No.: 202 NGR: 109371 ; 176767 Name: Doonsallagh Bridge NIAH No.: 20403106 Area: Miltown Malbay Map: Volume 2 Structure: Bridge Townland: Knockbrack Map reference: I6 **Date:** 1800-1840 Summary description: Single arch coursed stone-built road

In use as: Bridge bridge over river, c.1820, with cut-stone voussoirs and inscribe Additional Use: N/A benchmark; repaired c. 1990.

Historical Use: Bridge Categories of special interest: Architectural, Technical

Rating: Regional













RPS No.: 207 NIAH No.: 20403108 Structure: Bridge **Date:** 1870-1874 In use as: Bridge Additional Use: N/A

Name: Honan's Bridge NGR: 107118 : 178154 Area: Miltown Malbay Map: Volume 2 **Townland:** Glendine South Map reference: I6

Summary description: Single arch rubble stone-built road bridge over river, dated 1872, with inscribed cut-stone plaque Extensively over-grown.

Historical Use: Bridge Categories of special interest: Architectural, Technical Rating: Regional Personality Association, Setting



RPS No.: 527 NIAH No.: N/A Structure: Bridge Date: 1880-1890 In use as: Not in use Additional Use: N/A Historical Use:

Railway Bridge Rating: Local

Name: West Clare Railway Bridge NGR: 105384; 181943 Area: Miltown Malbay Map: Volume 2 Townland: Rineen Map reference: I3

Summary description: Single arch, stone railway bridge and embankment associated with the former West Clare Railway

Categories of special interest: Technical, Design, Materials



RPS No.: 112 NIAH No.: 20300601 Structure: Church Date: 1837-1841 In use as: Church Additional Use: N/A Historical Use: Church Rating: Regional

NGR: 105739 ; 179512 Name: Church of St. Joseph Map: Volume 2 Area: Miltown Malbay Townland: Miltown Malbay Map reference: I6

Summary description: Detached five-bay double-height rubble stone-built Catholic Church, built 1839 on a cruciform plan comprising single-bay gabled projecting nave with four-bay side elevations having two-bay transepts with single-bay single-storey gabled projecting porches; renovated, 1861, with single-bay two-stage entral tower added to front having fourcentered-arch door opening, diagonal stepped buttresses and corner pinnacles; renovated, 1863, with broach spire added to tower; renovated, c.1985. Pair of freestanding cut-stone stoups. Cut-stone piers with moulded pyramidal capping. Replaced earlier church on site.

Categories of special interest: Architectural, Interior, Personality Association, Detail/Design, Streetscape/Setting



RPS No.: 180 NIAH No.: N/A Structure: Church **Date:** 1925-1930 In use as: Church Additional Use: N/A Rating: Local

NGR: 104306 : 178273 Name: Christ Church Area: Miltown Malbay Map: Volume 2 Map reference: I6 Townland: Leagard South

Summary description: c.1927 Church of Ireland Church. Church constructed of mass concrete, with clay tiled roof and spire. Built to replace earlier church in Miltown Malbay Historical Use: Church which burned in 1922. Spire repaired 2014

Categories of special interest: Materials, Design, Setting,

Technical, Architectural



RPS No.: 024 NIAH No.: 20403010 Structure: House **Date:** 1830-1850 In use as: Residence Additional Use: N/A Historical Use: Residence Rating: Regional

Name: Fulford House NGR: 104642 ; 178359 Area: Miltown Malbay Map: Volume 2 Townland: Leagard South Map reference: I6

Summary description: Detached five-bay two-storey house, c.1840, with single-bay single-storey flat roofed projecting porch to centre having moulded cornice and roof parapet; enovated, c.1985, with single-storey double garage added to

Categories of special interest: Architectural, Interior



RPS No.: 458 NIAH No.: 20300606 Structure: House and Shop

Date: 1880-1900 In use as: House and

Additional Use: N/A Historical Use: House and Shop Rating: Regional

Name: D. MacCruitin **NGR:** 105679 ; 179148 Area: Miltown Malbay Map: Volume 2 **Townland:** Miltown Malbay Map reference: I6

Summary description: Terraced two-bay two-storey house, c.1890, with moulded architraves to openings; renovated, c.1930, with render pilaster shop front inserted to ground floor having consoles, raised lettering and moulded cornice.

Categories of special interest: Architectural, Detail/Design,

Streetscape/Setting



RPS No.: 460 NIAH No.: 20300608 Structure: Railway Station **Date:** 1886-1888

In use as: Guesthouse Additional Use: N/A Historical Use: Railway Station Rating: Regional

Detail/Design

Name: Station House **NGR:** 105359 : 179720 Area: Miltown Malbay Map: Volume 2 **Townland:** Cloonbony Map reference: I6

Summary description: Detached seven-bay single-and-twostorey railway station complex, built c.1887, comprising threebay two-storey station master's house to left on an L-shaped plan with two-bay two-storey return to rear and four-bay single-storey station to right having six-bay single-storey flat-roofed canopy over platform to front with cast-iron columns and brackets; refenestrated, c.1995, now in use as guesthouse. Repaired 2003. Categories of special interest: Architectural, Historical,



RPS No.: 512 NIAH No.: N/A Structure: House Date: 1820-1860 In use as: Residence Additional Use: N/A Historical Use:

Auxiliary Work House Rating: Local

Name: Former Workhouse **NGR:** 105276 ; 178015 Area: Miltown Malbay Map: Volume 2 Map reference: I6 Townland: Poulawillin

Summary description: Detached two-storey three-bay stone nouse, c.1840, formerly used as auxiliary workhouse during the famine years.

Categories of special interest: Design, Materials, Historical



RPS No.: 633 NIAH No.: N/A Structure: House **Date:** 1800-1840 In use as: Residence Additional Use: N/A Historical Use: Residence Rating: Regional

NGR: 103982 ; 181903 Name: Freagh Castle Map: Volume 2 **Area:** Miltown Malbay Townland: Freaghcastle Map reference: I3

Summary description: Detached three-bay two-storey hipped oof L-shaped house, built c.1800, with full height castellated porch to front elevation displaying carved limestone pinnacles One range of stable courtyard roofed with moher slates Carved gate piers.

Categories of special interest: Architectural, Detail/Design



RPS No.: 635 NIAH No.: N/A Structure: Church, Graveyard and Holy Well

Date: 15th Century In use as: Graveyard Additional Use: N/A

and Graveyard Rating: Regional

NGR: 108119 ; 181541 Name: Kilfarboy Church, Graveyard and Holy Well Map: Volume 2 Area: Miltown Malbay Map reference: I3 **Townland:** Kilfarboy

Summary description: Ruined church largely dating from the 15th century, though large stones on the lower masonry courses suggests that it incorporates parts of an older structure. Repairs carried out by Clare County Council 2008 Historical Use: Church and 2010. Recorded Monument CL031-008001.

Categories of special interest: Architectural, Detail/Design



RPS No.: 636 NIAH No.: N/A **Structure:** Boathouse Date: 1790-1830 In use as: Not in use Additional Use: N/A Historical Use: Boathouse Rating: Regional

Name: Former Boat House **NGR:** 103375 ; 181495 Area: Miltown Malbay Map: Volume 2 Map reference: I3 Townland: Freaghcastle

Summary description: Detached single-bay single-storey former boat house, built c.1810, now in ruins. Appears to have had a slate roof which was then replaced with a stone slate roof of thin sandstone flags, a number of which are still in situ at eaves level. Broken fragments of glazed terracotta ridge tiles to interior. Evidence of mortar bedding to slates and stone slates. Unusual to find limestone in this area. Both limestone kneelers appear to be reused window jambs possibly originating from the now demolished 15th century Freagh Castle. No associated slipway or pier visible, immediately north of the boathouse is a stream leading down to a stony beach and narrow inlet. Boathouse is marked and named *Boat Ho*' on the first edition (1842) O.S. Map. Recorded Monument CL030-002.

Categories of special interest: Architectural, Archaeological, Historical



RPS No.: 637 Name: Former National School **NGR:** 111902 ; 178420 NIAH No.: N/A Area: Miltown Malbay Map: Volume 2 Structure: School Townland: Letterkelly Map reference: I6 **Date:** 1862 Summary description: Detached four-bay single-storey former In use as: Not in use National school dated 1862 with sash windows and natural slate Additional Use: N/A roof, now derelict. Historical Use: Former Categories of special interest: Architectural, Detail/Design,

Cultural



RPS No.: 638
NIAH No.: N/A
Structure: House
Date: 1820-1860
In use as: Residence
Additional Use: N/A
Historical Use:
Residence
Rating: Regional

National School

Rating: Regional

Name: Stone Slate Cottage
Area: Miltown Malbay
Townland: Miltown Malbay
Map: Volume 2
Map reference: I6

Summary description: Terraced three-bay single-storey cottage, c.1840, with square heads and timber sash windows, rendered walls and stone slate roof, dipping in places.

Categories of special interest: Architectural, Detail/Design



Mountshannon Area

RPS No.: 130 NIAH No.: 20300504 Structure: Church **Date:** 1800-1820 In use as: Store Additional Use: N/A Historical Use: Church/School Rating: Regional

NGR: 171286 ; 186862 Name: Church Area: Mountshannon Map: Volume 2 Map reference: I5 Townland: Mountshannon

Summary description: End-of-terrace three-bay single-storey single-cell Methodist Church, c.1810, with lancet-arch openings; renovated, 1886; formerly in use as Church of Ireland school, 1914-1932; now in use as store. Wrought-iron gates and railings. Categories of special interest: Architectural, Historical,

Detail/Design, Streetscape/Setting

RPS No.: 147 NIAH No.: 20300505 Structure: Church **Date:** 1770-1790 In use as: Church Additional Use: Graveyard

Name: St. Caimin's Church NGR: 171330 ; 186900 Man: Volume 2 Area: Mountshannon Townland: Mountshannon Map reference: I5

Historical Use: Church Rating: Regional

Summary description: Detached four-bay double-height rubble sandstone-built Church of Ireland Church, built c . 1789, with lancet-arch openings; renovated, c.1831, with single-bay three-storey crenellated entral tower added to left side elevation having corner pinnacles and single-bay single-storey lean-to vestry added to rear; refenestrated, c.1985. Graveyard to site with various cut-stone grave markers and mausolea. Wrought-iron piers with wrought-iron gates and railings. Reroofed 2004.

Categories of special interest: Architectural, Detail/Design,

Streetscape/Setting

RPS No.: 464 NIAH No.: 20300502 Structure: House **Date:** 1900-1910 In use as: Residence Additional Use: N/A Historical Use: Residence Rating: Regional

Name: The Old Rectory NGR: 171177 : 186687 Area: Mountshannon Map: Volume 2 Townland: Mountshannon Bay Map reference: I5

Summary description: Detached four-bay two-storey red brick rectory, c.1905, on a T-shaped plan with single-bay two-storey hipped gabled projecting porch to centre having gablet over, twobay two-storey recessed bay to right, single-bay single-storey canted bay window to left side elevation and single-bay two-storey return to rear; renovated and extended to rear, c.1990, comprising two-bay two-storey flat-roofed lower block and single-bay two-storey lower return having single-bay singlestorey lean-to entral bay; now in private residential use. Detached four-bay single-storey outbuilding. Rubble stone piers. Categories of special interest: Architectural, Detail/Design



RPS No.: 462 **NIAH No.:** 20300503 Structure: Market House

Date: 1735-1745 In use as: Not in use Additional Use: N/A

House Rating: Regional Name: Market House **NGR:** 171290 ; 186836 Area: Mountshannon Map: Volume 2 Townland: Mountshannon Map reference: I5

Summary description: Detached three-bay two-storey rubble stone-built market house, c.1740, on a corner site with gabled central bay, single-bay side elevations and originally with open arcade to ground floor having round-headed arches; renovated, Historical Use: Market c.1920, with arcade remodelled; attached single-bay single-storey elliptical-headed carriageway to left having cut-stone voussoirs Restored 2009.

> Categories of special interest: Architectural, Historical, Streetscape/Setting



RPS No.: 463 NIAH No.: 20300510 Structure: Schoolhouse Date: 1845-1847 In use as: Residence Additional Use: N/A Historical Use: Schoolhouse

Rating: National

NGR: 170442 ; 186911 Name: Old Schoolhouse Area: Mountshannon Map: Volume 2 Townland: Cappaduff Map reference: I5

Summary description: Detached five-bay single-storey rubble stone-built schoolhouse with dormer attic, dated 1846, on a U-shaped plan comprising three-bay recessed central block with ogee-headed door opening to centre having hood moulding over, single-bay gabled projecting end bays with entral bays to side elevations having keystones and hood mouldings over window openings; renovated, c.1980, to accommodate residential use. Restored 2010.

Categories of special interest: Architectural, Detail/Design, Setting, Materials



Mullagh Area

RPS No.: 106
NIAH No.: 20403801
Structure: Church
Date: 1842-1846

Name: St. Mary's Church
Area: Mullagh
Townland: Finnore More
Map reference: I6

Summary description: Detached five-hay double-height Company description.

Date: 1842-1846
In use as: Church
Additional Use: N/A
Historical Use: Church
Rating: Regional

Summary description: Detached five-bay double-height Catholic Church, built c.1844, on a T-shaped plan comprising single-bay gable-fronted projecting nave with four-bay side elevations having two-bay transepts with single-bay single-storey gabled projecting porches; renovated 1973.

Categories of special interest: Architectural, Interior, Setting



RPS No.: 131
NIAH No.: N/A
Structure: Church
Date: 1863-1867
In use as: Church

Name: Church of the Most Holy
Redeemer
Area: Mullagh
Townland: Coor West
Summary description: Detached single-bay double-height gable-

Additional Use: N/A fronted Catholic Church, dated 1865 with four-bay side Historical Use: Church elevations having buttresses to right; extensively renovated, 1978, with single-bay single-storey projecting porch added to front and two-bay single-storey sacristy added to right.

Categories of special interest: Architectural, Interior, Design



Newmarket-on-Fergus Area

RPS No.: 316 NIAH No.: 20404218 Structure: Belvedere Date: 1730-1750 In use as: Belvedere Additional Use: N/A Historical Use: Belvedere

Rating: Regional

Name: Dromoland Belvedere
Area: Newmarket-on-Fergus
Townland: Ballyconneely

NGR: 138172; 170113

Map: Volume 2

Map reference: I7

Summary description: Freestanding single-bay double-height over part-raised basement belvedere, c.1740, on an octagonal plan with moulded architraves to openings, moulded cornice over and obelisk to apex; restored 2000.

Categories of special interest: Architectural, Interior, Group,

Setting, Materials



RPS No.: 268
NIAH No.: N/A
Structure:
Towerhouse
Date: 1590-1610
In use as: Not in use
Additional Use: N/A
Historical Use:
Medieval Residence
Rating: Regional

Name: Clenagh Castle
Area: Newmarket-on-Fergus
Townland: Clenagh

NGR: 136566; 165047

Map: Volume 2

Map reference: I7

Summary description: A large rectangular 16th century towerhouse, vaulted over the ground floor only with remains of impressive 17th century fireplaces, mullioned windows and a well in the ground floor. There are vestiges of an enclosing bawn wall surrounding the complex. An important example of a large McMahon towerhouse with rare Sile na gCig inscribed on a stone beside the main entrance door. The harp of Brian Boru, now housed in Trinity College hung on the walls of Clenagh Tower House for over a century. It was presented as part of a dowry to Turlough McMahon of Clenagh on his marriage to Lady Eleanor de Burgh, daughter of Ulick de Burgh who was created 1st Earl of Clanrickard by Henry VIII in 1543. Recorded Monument CL051-052.

Categories of special interest: Architectural, Archaeological, Technical, Historical, Personality Association, Cultural



RPS No.: 502 NIAH No.: 20405111 Structure: Church Date: 1760-1780 In use as: Church Additional Use: N/A Historical Use: Church Rating: Regional

Name: Kilnasoolagh Church
Area: Newmarket-on-Fergus
Townland: Kilnasoolagh

NGR: 138734; 168065

Map: Volume 2

Map reference: I7

Summary description: Detached five-bay double-height cutstone Church of Ireland Church, c.1770, with lancet-arch openings, diagonal stepped buttresses, pinnacles, single-bay three-storey battlemented entral tower and spire to left gable end and single-bay single-storey vestry projection to rear. Graveyard to site with various cut-stone grave markers and mausolea, c.1870 – present. Freestanding gable-fronted cut-stone lynch gate, erected 1931, with round-headed opening and inscribed plaques. Gateway, c.1760, comprising cut-stone piers with round-headed opening having pediment over, wrought-iron gates and rubble stone-built boundary walls. Recorded Monument No.: CL051-01901

Categories of special interest: Architectural, Interior, Group, Personality Association, Detail/Design, Setting, Materials



RPS No.: 074
NIAH No.: 20405104
Structure: House
Date: 1800-1820
In use as: Residence
Additional Use: N/A
Historical Use:
Residence
Rating: Regional

Name: Ballycar House
Area: Newmarket-on-Fergus
Townland: Ballycar

NGR: 141494; 167962
Map: Volume 2
Map reference: I7

Summary description: Detached three-bay, single-storey house c.1810, built over basement; with single-bay single-storey projecting porch to center, consoled eaves and three-bay three-storey return to rear possibly incorporating fabric of earlier building. Cut-stone paneled piers with stile and wrought-iron gates.

Categories of special interest: Architectural, Interior, Personality Association, Detail/Design, Materials



RPS No.: 278 NIAH No.: 20404216 Structure: Castle **Date:** 1830-1840 In use as: Hotel Additional Use: N/A Historical Use: Residence Rating: National

Name: Dromoland Castle **NGR:** 138930 ; 170628 **Area:** Newmarket-on-Fergus Map: Volume 2 **Townland:** Dromoland Map reference: I7

Summary description: Detached six-bay two-storey limestone ashlar Gothic Revival-style mansion, c.1835, with singlebay two-storey advanced bay to left having single-bay fullheight canted bay windows, single-bay two-storey flat-roofed projecting porch, single-bay three-storey circular tower to right, six-bay side elevations having two-bay four-storey square tower to left and six-bay three-storey return to rear having three-bay single-storey flat-roofed projecting porch approached by flight of steps with single-bay two-storey polygonal turret over; renovated, 1962, for use as hotel. Detached multiple-bay two-storey outbuilding. Detached four-bay single-storey gate lodge with pedimented prostyle tetrastyle Doric portico to right. Cut-stone piers with fluted friezes and cast-iron gates Categories of special interest: Architectural, Interior, Personality Association, Detail/Design, Setting, Archaeological Feature



RPS No.: 279 NIAH No.: N/A Structure: Towerhouse Date: 15th–16th century In use as: Not in use Additional Use: N/A

Historical Use:

Rating: Regional

Medieval Residence

Name: Drumline Castle **NGR:** 142897 ; 164771 **Area:** Newmarket-on-Fergus Map: Volume 2 Townland: Drumline Map reference: I7

Summary description: Detached four-storey ruined McNamara towerhouse, vaulted over ground and second floors with remains of gable and cut-stone head set into wall. Recorded Monument CL051-099.

Categories of special interest: Architectural, Detail/Design,

Materials, Setting



RPS No.: 290 NIAH No.: N/A Structure: Towerhouse

NGR: 140320 : 170728 Name: Mooghaun South Castle **Area:** Newmarket-on-Fergus Map: Volume 2 Map reference: I7 Townland: Mooghaun South

Date: 15th-16th century In use as: Residence Additional Use: N/A Historical Use: Medieval Residence

Summary description: Detached four-storey McNamara towerhouse, vaulted over ground and second floors with machicolation over front entrance door. Remains of bawn, tower house restored as residence in 1960s. Recorded Monument CL042-072.

Categories of special interest: Architectural, Detail/Design, Materials, Setting

RPS No.: 294 NIAH No.: N/A Structure: Tower

Rating:


NGR: 140320 ; 170728 Name: Rathlaheen Castle **Area:** Newmarket-on-Fergus Map: Volume 2 Townland: Rathlaheen Map reference: I7

house **Date:** 15th-16th century In use as: Not in use Additional Use: N/A Historical Use: Medieval Residence Rating: Regional

Summary description: Detached ruined four-storey McNamara towerhouse, vaulted over ground and second floors. Associated with the "Ralahine Commune" of the 1830's. Recorded Monument CL051-040.

Categories of special interest: Architectural, Detail/Design,

Materials, Setting



NIAH No.: N/A Structure: Towerhouse **Date:** 15th-16th century In use as: Not in use Additional Use: N/A Historical Use: Medieval Residence Rating: Regional

RPS No.: 295

NGR: 146675 ; 162894 Name: Rossmanagher Castle **Area:** Newmarket-on-Fergus Map: Volume 2 **Townland:** Rossmanagher Map reference: Ill

Summary description: Detached ruin of a three-storey McNamara towerhouse, vaulted over ground floor with intac gables at roof level. Recorded Monument CL052-050.

Categories of special interest: Architectural, Detail/Design

Materials, Setting



RPS No.: 299 NIAH No.: N/A Structure: Towerhouse Date: 15th-16th century In use as: Not in use Additional Use: N/A Historical Use:

Name: Urlanbeg Castle **Area:** Newmarket-on-Fergus Townland: Urlanbeg

NGR: 138474 ; 166428 Map: Volume 2 Map reference: I7

Summary description: Detached ruin of a small McMahon towerhouse containing ground floor under vaulted ceiling with window embrasures. Recorded Monument CL051-017.

Categories of special interest: Architectural, Detail/Design

Materials, Setting



RPS No.: 300 NIAH No.: N/A Structure:

Medieval Residence Rating: Local

> Name: Urlanmore Castle **Area:** Newmarket-on-Fergus Townland: Urlanmore

NGR: 138247 ; 166308 Map: Volume 2 Map reference: I7

Towerhouse and Bawn **Date:** 15th-16th century In use as: Not in use Additional Use: N/A Historical Use: Medieval Residence

Rating: Local

Summary description: Mound of masonry rubble indicating site of a three-storey towerhouse of McMahon's, which once contained wall paintings. Tower completely collapsed in the 1990's. Recorded Monument CL051-014.

Categories of special interest: Architectural, Detail/Design,

Materials, Setting



RPS No.: 090 NIAH No.: 20405102 Structure: House **Date:** 1820-1860 In use as: Residence Additional Use: N/A Historical Use: Residence Rating: Regional

NGR: 139722 ; 168176 Name: Newmarket House **Area:** Newmarket-on-Fergus Map: Volume 2 **Townland:** Newmarket-on-Fergus **Map reference:** I7

Summary description: Detached three-bay two-storey house, c.1840, with two-bay pedimented central breakfront having limestone ashlar pilaster doorcase, lunette to pediment and singlebay two-storey recessed end bay to right; renovated, c.1990, with single-bay single-storey conservatory added to left side elevation. Detached three-bay single-storey gate lodge; now derelict. Cutstone piers with pyramidal capping having cast-iron gates. Outbuildings restored 2007.

Categories of special interest: Architectural, Detail/Design,

Other, Materials



NIAH No.: 20405103 Structure: Schoolhouse **Date:** 1836-1838 In use as: Residence Additional Use: N/A Historical Use: Schoolhouse

RPS No.: 085

NGR: 139722 ; 168058 Name: Former School Map: Volume 2 **Area:** Newmarket-on-Fergus Townland: Newmarket-on-Fergus Map reference: I7

Summary description: Terraced four-bay two-storey coursed limestone schoolhouse, dated 1835; reroofed and renovated,

Categories of special interest: Architectural, Streetscape/Setting,

Materials



RPS No.: 682 Structure: Bridge **Date:** 1857 In use as: Railway

Rating: Regional

Name: Clancy's Bridge **Area:** Newmarket-on-Fergus **Townland:** Caherscooby

NGR: 113327 : 197955 Map: Volume 2 Map reference: I7

Bridge Additional Use: N/A Historical Use: Bridge Rating: Local

Summary description: Single arch rusticated ashlar limestone oad over rail bridge with heavy, rusticated drafted voussoirs and string courses at arc springers and under parapet. limestone parapet under, rusticated cow-and-calf capping. Categories of special interest: Technical, Design, Materials



RPS No.: 683 NIAH No.: N/A Structure: Bridge **Date:** 1857

Reg. No.: OBE 54

Name: Poulbaun Bridge Area: Newmarket-on-Fergus Townland: Granaghan Beg

NGR: 141416 ; 170194 Map: Volume 2 Map reference: I7

In use as: Railway Bridge

Summary description: Single arch rusticated ashlar limestone oad over rail bridge, with rusticated drafted voussoirs, and brick soffit. Crude heavy stringcourse under rusticated limestone parapet with half barrel limestone capping.

193

Additional Use: N/A Rating: Local

Reg No.:N/A

Historical Use: Bridge Categories of special interest: Technical, Design, Materials



RPS No.: 684 NIAH No.: N/A Structure: Bridge **Date:** 1857 In use as: Railway Bridge Additional Use: N/A

Rating: Local Reg No. : OBE 50 Name: Rathlaheen Bridge **Area:** Newmarket-on-Fergus Townland: Rathlaheen

NGR: 143126 ; 167606 Map: Volume 2 Map reference: I7

Summary description: Single elliptical arch road over rail bridge. Rusticated drafted ashlar limestone abutments, voussoirs, and spandrels. Robust stringcourse under limestone parapets

with half-barrel limestone capping. Brick soffit. Historical Use: Bridge Categories of special interest: Technical, Design, Materials



RPS No.: 694 NIAH No.: N/A **Structure:** Library **Date:** 1970's In use as: Library Additional Use: N/A

Rating: Local

Name: William Smith O'Brien Library **Area:** Newmarket-on-Fergus Townland: Newmarket

NGR: 539390 ; 668143 Map: Volume 2 Map reference: I7

NGR: 143105 ; 165007

Summary description: Single-storey building, steel space frame structure, extensive glazing, slate and masonry screen walls, steel Historical Use: Library framed covered entrance walkway. One of a suite of four companion structures in Clare.

Categories of special interest: Architectural, Historical, Artistic,

Cultural

Name: Heffernan's



RPS No.: 639 NIAH No.: N/A Structure: House **Date:** 1810-1840 In use as: Residence Additional Use: N/A Historical Use: Residence

Rating: Regional

Map: Volume 2 **Area:** Newmarket-on-Fergus Townland: Drumline Map reference: I7 Summary description: Early 19th century detached four-bay

single-storey gabled cottage with thatched roof. Rendered walls cob walls). Timber sash and casement windows. Outbuildings to site. Restored 2008.

Categories of special interest: Architectural, Detail/Design,

Materials



RPS No.: 640 NIAH No.: N/A Structure: Towerhouse Date: 1450-1490 In use as: Not in use Additional Use: N/A Historical Use: Medieval Residence Rating: Regional

NGR: 142694 ; 169282 Name: Granaghan More Castle **Area:** Newmarket-on-Fergus Map: Volume 2 **Townland:** Granaghan More Map reference: I7

Summary description: Ruined 15th century towerhouse. Only ground floor remaining with vestiges of porters lodge, circular stair, door cases and window embrasures. In the front garden of Granaghan house, on lake shore. Recorded Monument CL042-

Categories of special interest: Architectural, Detail/Design



RPS No.: 641 NIAH No.: N/A Structure: Footpath **Date:** 1770-1880 In use as: Footpath Additional Use: N/A Historical Use: Footpath Rating: Regional

Name: Footpath NGR: 138803 : 168043 & **Area:** Newmarket-on-Fergus 139021; 168299 Map: Volume 2 **Townland:** Kilnasoolagh Map reference: I7

Summary description: 18th century limestone kerbed footpath from Kilnasoolagh Church to Newmarket-on-Fergus.

Categories of special interest: Architectural, Detail/Design,

Cultural



NIAH No.: N/A Structure: House **Date:** 1860-1880 In use as: Residence Additional Use: N/A Historical Use: Railway Station Rating: Regional

RPS No.: 642

NGR: 142126 ; 168573 Name: Newmarket-on-Fergus Map: Volume 2 Railway Station Area: Newmarket-on-Fergus Map reference: I7

Townland: Ballycar

Summary description: Three-bay slated gable building two-storey and one-storey bays with flat roof extension to side. Plaster hood-mouldings over windows.

Categories of special interest: Architectural, Detail/Design,

Technical



RPS No.: 643 NIAH No.: N/A Structure: Estate Date: 1750-1870 In use as: Nursing Home

Additional Use: N/A Historical Use: Residence/Convent Rating: Regional Name: Carrigoran Estate
Area: Newmarket-on-Fergus
Townland: Carrigoran

NGR: 138867; 167247

Map: Volume 2

Map reference: I7


Summary description: Remains of Carrigoran estate, comprising:

1. Detached three-bay single-storey gate lodge and gateway c.1750: limestone ashlar panelled piers with segmental capping and cast-iron gates and railings.

Ancillary Building: detached six-bay two-storey building formerly in use as a convent.

 Gate Lodge: detached three-bay two-storey cut-stone-built gate-lodge c.1860. Limestone ashlar piers with fluted friezes, moulded cornices having globe lamps over and cast-iron railings.

Carrigoran House was built c.1750 & was demolished post 1980. Categories of special interest: Architectural, Detail/Design



RPS No.: 264
NIAH No.: N/A
Structure:
Towerhouse
Date: 1480-1800
In use as: Visitor
Accommodation
Additional Use: N/A
Historical Use:
Medieval Residence
Rating: Regional

Name: Castlefergus Castle
Area: Newmarket-on-Fergus
Townland: Castlefergus

NGR: 138790; 172616

Map: Volume 2

Map reference: I7

Summary description: Detached two-bay six-storey late medieval McNamara towerhouse with unusual intermural corridors c.1490. Extensively renovated in the late 20th century with single-storey single-bay annex adjoining. Remains of bawn extant. Recorded Monument CL042-059. Repaired 2014

Categories of special interest: Architectural, Historical, Detail, Unique, Archaeological Feature.



RPS No. 700 NIAH No.: None Structure: Post Box Date: 1870-1890 In use as: Post Box Additional Use: N/A Historical Use: Post Box

Rating: Local

Name: Rathlaheen Post Box
Area: Newmarket-on-Fergus
Townland: Rathlaheen South

NGR: 143221; 166684
Map: Volume 2
Map reference: I7

Summary description: Ornate cast-iron Victorian Post box set in stone and brick inclined pier, dating from the 1870s.

The letters VR (Victoria Regina) with crown are on top over the cast metal hood with Post Office in high relief letters.

Categories of special interest: Design, Material, Historical, Cultural



O'Briensbridge Area

RPS No.: 094
NIAH No.: 20404517
Structure: House
Date: 1760-1800
In use as: Residence
Additional Use: N/A
Historical Use:
Residence
Rating: Regional

Name: Ross House
Area: O'Briensbridge
Townland: Ross

NGR: 166958; 169159
Map: Volume 2
Map reference: I8

Summary description: Detached five-bay two-storey house, c.1780, retaining original aspect with timber pilaster doorcase to centre; attached seven-bay two-storey outbuilding to rear on an L-shaped plan with lunette window openings to first floor. Detached two-bay single-storey gate lodge; now derelict. Rusticated cut-stone piers with wrought-iron gates. Restored 2008. Categories of special interest: Architectural, Detail/Design, Materials



RPS No.: 644
NIAH No.: N/A
Structure: House
Date: 1820-1830
In use as: Residence
Additional Use: N/A
Historical Use:
Barracks
Rating: Regional

Name: Old Stonebridge House
Area: O'Briensbridge
Townland: O'Briensbridge

NGR: 166365; 167003

Map: Volume 2

Map reference: I8

Summary description: Detached seven-bay two-storey house, c.1825, with single-bay single-storey projecting porch to centre, formerly in use as a Garda Barracks c.1939.

Categories of special interest: Architectural, Detail/Design



RPS No.: 215
NIAH No.: 20405402
Structure: Bridge
Date: 1695 and 1770
In use as: Bridge
Additional Use: N/A
Historical Use: Bridge
Rating: Regional

Name: O'Brien's Bridge
Area: O'Briensbridge
Townland: O'Briensbridge

NGR: 166365; 166896
Map: Volume 2
Map reference: I8

Summary description: Twelve arch stone road bridge in excellent repair. Constructed of cut dressed limestone arranged in an irregular fashion. Rubble limestone with coursed lime mortar joints. Bridge has undergone various stages of repair. Limestone slab capping exists on parapet walls. Voussoirs in good repair with cutwaters existing and cut-ring stones over segmented arches. Soffits are in good repair with no evidence of render. Capstan still in evidence. Recorded Monument CL054-004.

Categories of special interest: Architectural, Historical, Technical



O'Callaghan's Mills Area

RPS No.: 508
NIAH No.: N/A
Structure: Corn Mill
Date: 1820-1950
In use as: Not in use
Additional Use: N/A
Historical Use: Corn
Mill
Rating: Regional

Name: Old Mill and Wheel
Area: O'Callaghan's Mills
Townland: O'Callaghan's Mills
Map: Volume 2
Map reference: I8

Summary description: Former six-bay two-storey watermill, wheel and machinery. Marked on the 1842 Ordnance map as Corn and Tuck Mill and on the 1921 Ordnance maps as Corn Mill. Roof is no longer in existence but walls are in fair condition and are constructed of cut-limestone blocks with square-headed openings however windows have been removed. Chimneystacks are apparent and are constructed of red brick. Large squared opening on the northern section of the side elevation in good repair.

Categories of special interest: Architectural, Historical





Ogonnelloe Area

RPS No.: 101 Name: Church NGR: 168958 ; 178981 NIAH No.: 20403705 Area: Ogonnelloe Map: Volume 2 Structure: Church Townland: Rahena Beg Map reference: I8

Date: 1860-1870 Summary description: Five-bay single-storey former Church of In use as: Residence Ireland church, dormer attic, c.1860, with three-storey tower. Additional Use: N/A Renovated c.1985 to accommodate residential use.

Historical Use: Church Categories of special interest: Architectural, Historical, Group, Rating: Regional

Personality Association, Materials

RPS No.: 095 Name: Tinerana House **NGR:** 169763 ; 179430 **NIAH No.:** 20403702 Map: Volume 2 Area: Ogonnelloe Structure: House Townland: Islandcosgry Map reference: I8 **Date:** 1840-1880 Summary description: Detached eight-bay two-storey over

In use as: Residence pasement house with dormer attic, c.1860, incorporating fabric Additional Use: N/A of earlier building with two-bay projection to left; renovated, Historical Use:

Residence

Date: 1780-1820

Historical Use:

Rating: Regional

NIAH No.: N/A

Box

In use as: Not in use

Additional Use: N/A

Boathouse and Quay

Categories of special interest: Architectural, Technical, Interior, Rating: Regional

Group, Personality Association, Materials

RPS No.: 228 Name: Tullies Harbour **NGR:** 169401 ; 179088 Map: Volume 2 NIAH No.: N/A Area: Ogonnelloe **Structure:** Boathouse Townland: Rahena Beg Map reference: I8 and Ouav

Summary description: Detached square in plan two-storey single-bay tower and associated u-shaped quay, built c.1800. Pitched pointed slate roof with scalloped slates. Rubble stonebuilt single chimney to roof. Rubble stonewalls with remains of rough cast render timber framed windows to tower. U-shaped harbour is silted up. Quay walls and parapet walls are rubble stone built with evidence of render still in place. Parapet wall capped with flagstones. Flagstones to walkway. Quay is no longer in use and is in need of repair. Two sets of cut-stone steps to quay and cast-iron mooring ring. It is in the grounds of a protected structure, Tinerana House (RPS 095).

Categories of special interest: Architectural, Historical, Social,

Map: Volume 2

Technical

RPS No.: 645 Name: Victorian Post Box, Walls NGR: 168942 : 179143

embossed crown.

of Tinerana House and Entrance Structure: Post Box Map reference: I8 Gates Date: 1840-1901 Area: Ogonnelloe

In use as: Post Box Townland: Tinerana Additional Use: N/A Summary description: Wall-mounted post box with raised Historical Use: Post cast-iron lettering Post Box to letter opening. Letters VR and

Rating: Local Categories of special interest: Architectural, Detail/Design,

Technical

RPS No.: 646 Name: Castlebawn Castle **NGR:** 167690 ; 183197 NIAH No.: N/A Area: Ogonnelloe Map: Volume 2

Structure: Townland: Carrowena Map reference: I5 Summary description: 16th century MacNamara towerhouse Towerhouse **Date:** 1540-1595 situated on an island immediately south of Carrowena townland. In use as: Visitors Only three walls survived in 1990 after it was blown down by a Centre company of field artillery from Limerick barracks in the 1830's.

Additional Use: N/A It is now open to the public. Restored 2004. Historical Use: Monument CL029-019

Medieval Residence Rating: Regional

Categories of special interest: Architectural, Detail/Design











Parteen Area

RPS No.: 166
NIAH No.: 20406304
Structure: Church
Date: 1820-1860
In use as: Not in use
Additional Use: N/A
Historical Use: Church
Rating: Regional

Name: St. Patrick's Church
Area: Parteen
Townland: Garraun

NGR: 157900; 160206

Map: Volume 2

Map reference: I12

Summary description: Detached five-bay single-storey singlecell Church of Ireland Church, c.1840, with three-stage crenellated tower and spire to left and single-bay recessed sacristy to right gable end; steps down to small below ground area, possibly for coal, now disused. The spire was rebuilt in the last five years. Within the private grounds of Parteenalax House. Restored 2007.

House. Restored 2007.

Categories of special interest: Architectural, Group, Materials



RPS No.: 311 NIAH No.: 20405308 Structure:

Hydroelectric Power Station

Date: 1924-1930
In use as:
Hydroelectric Power

Station **Additional Use:** N/A

Historical Use: Hydroelectric Power Station

Ration
Rating: National

Name: Ardnacrusha Power Station NGR: 158603; 161745
Area: Parteen Map: Volume 2
Townland: Ardnacrusha Map reference: I12

Summary description: Hydroelectric Power Station complex, built 1925-1929, comprising: Detached twelve-bay six-storey Germanic-style power station with double attic over river with nine-bay two-storey flat-roofed projecting wing to front, two-bay advanced bay to left and four-bay side elevation; interior completed, c.1940-1950; partly re-fenestrated, c.1985; three turbines replaced, 1993-1997; attached twenty-bay three-storey flat-roofed dam/sluice house to rear on a T-shaped plan with four penstock tubes: Single-arch cast-concrete road bridge over river with pair of cast-concrete pylons (one of four bridges over canal) Pair of detached four-and six-bay three-storey flat-roofed weirs over river: Group of detached three-bay single-storey flat-roofed outbuildings.

Categories of special interest: Architectural, Historical, Technical, Interior, Group, Setting, Materials



RPS No.: 168 NIAH No.: 20406301 Structure: Church Date: 1840-1860 In use as: Church Additional Use: N/A Historical Use: Church

Rating: Regional

Name: St. Patrick's Church
Area: Parteen

NGR: 158420; 160642

Map: Volume 2

Map reference: I12

Summary description: Detached single-bay double-height gable-fronted coursed stone-built single-cell Catholic Church, c.1850, with bellcote over gable, four-bay side elevations and single-bay chancel to rear; renovated, c.1985, with two-bay single-storey flat-roofed projecting porch and sacristy added to front. Categories of special interest: Architectural, Interior, Materials



RPS No.: 092 NIAH No.: 20406303 Structure: House Date: 1900-1902 In use as: Residence Additional Use: N/A Historical Use: Residence

Rating: Regional

Name: Parteenalax House
Area: Parteen
Townland: Garraun

NGR: 157959; 160218
Map: Volume 2
Map reference: I12

Summary description: Detached four-bay single-storey cutstone house, built 1901, with recessed entrance bay having portico, canted bay window to rear and segmental-vaulted roof; reroofed, c.1990.

Categories of special interest: Architectural, Technical, Group, Personality Association, Unique/Rarity, Detail/Design, Setting, Materials



RPS No.: 647
NIAH No.: N/A
Structure: Canal Lock
Date: 1760-1780
In use as: Lock
Additional Use: N/A
Historical Use: Canal
Lock
Rating: Regional

Name: Annabeg Lo
Area: Parteen
Townland: Gilloge
Summary descript
constructed c.1770.
the most southerly forms part of the Sh
to bypass the falls at
Categories of Si

Name: Annabeg Lock
Area: Parteen
Townland: Gilloge

NGR: 160876; 158800
Map: Volume 2
Map reference: I12

Summary description: Ashlar limestone locks chamber, constructed c.1770. No longer with lock gates. Annabeg Lock is the most southerly of the locks on the Errina Canal. The canal forms part of the Shannon Navigation and was constructed c.1770 to bypass the falls at Castleconnell and Doonass (CRDS, 2006). Categories of special interest: Architectural, Historical,

Technical



RPS No.: 093 NIAH No.: 20406302 Structure: House **Date:** 1760-1770 In use as: Residence Additional Use: N/A Historical Use: Residence Rating: Regional

Name: Quinnsborough House **NGR:** 157550 ; 160368 Area: Parteen Map: Volume 2 Townland: Parteen Map reference: I12

Summary description: Detached three-bay two-storey house, c.1765, with limestone ashlar tri-partite doorcase to centre approached by flight of steps; extensively renovated, c.1850, with single-bay two-storey canted bay windows added to end bays; refenestrated, c.1990. Pair of detached two-bay two-storey pavilion blocks with lunette window openings to first floor and three-bay single-storey linking screen walls having round-headed niches and limestone square-headed pedestrian gateways. Detached singlebay single-storey gate lodge with pedimented prostyle diastyle portico, single-bay single-storey bow windows to side elevations and single-bay single-storey recessed end to left. Cut-stone panelled piers with curved walls and cast-iron gates.

Categories of special interest: Architectural, Historical, Design,

Materials, Setting



RPS No.: 648 NIAH No.: N/A Structure: Bridge **Date:** 1760-1780 In use as: Bridge Additional Use: N/A Historical Use: Bridge Rating: Regional

Name: Gilloge Bridge NGR: 161380 ; 159508 Area: Parteen Map: Volume 2 Townland: Gilloge Map reference: I12

Summary description: Single arch limestone bridge built over canal c.1770. Constructed of ashlar limestone with squared rubble imestone parapet walls and voussoirs. Soffits are constructed of ashlar limestone. A narrow towpath runs under the east side of the oridge and an earthen embankment runs along the west side of the canal. The canal forms part of the Shannon Navigation and was constructed to bypass the falls at Castleconnell and Doonass (CRDS, 2006).

Categories of special interest: Architectural, Historical, Technical



RPS No.: 649 NIAH No.: N/A Structure: Bridge **Date:** 1760-1780 In use as: Bridge Additional Use: N/A Historical Use: Bridge Rating: Regional

NGR: 157409 ; 159783 Name: Quinspool Bridge Area: Parteen Map: Volume 2 **Townland:** Quinspool South Map reference: I12

Summary description: 18th century road bridge comprised of a single narrow arch with parapet wall. There is a large stone plaque, commemorating an earlier bridge, stating in Latin that it was erected by the citizens and Mayor of Limerick City in the year 1635. The translation of the stone plaque (the last figure is defaced) reads as follows; "Peter Creagh, son of Andrew, Mayor of Limerick, had this bridge and street made at the expense of the city of Limerick, the year of Our Lord 1635". ("Irish Stone Bridges, History and Heritage", O'Keefe and Simington, 1991 p.78) Although the present bridge may not be the one built in 1635 it nevertheless is of great historic and architectural significance. Site of bridge is a Recorded Monument CL063-007. Categories of special interest: Architectural, Historical,



RPS No.: 650 NIAH No.: N/A Structure: Bridge **Date:** 1780-1800 In use as: Bridge Additional Use: N/A Historical Use: Bridge Rating: Regional

NGR: 159402 ; 162427 Name: Blackwater Bridge Area: Parteen Map: Volume 2 Townland: Parkroe Map reference: I12

Summary description: Late 18th century cut-limestone road bridge comprising single arch over the River Blackwater with ashlar voussoirs, spandrels and parapets.

Categories of special interest: Architectural, Detail/Design



RPS No.: 652 NIAH No.: N/A Structure: Post Box **Date:** 1840-1901 In use as: Post Box

Additional Use: N/A

Name: VR Post Box NGR: 158470 ; 160712 Area: Parteen Map: Volume 2 Townland: Parteen Map reference: I12

Summary description: Victorian cast-iron post box set in a boundary wall opposite Browne's Pub, Parteen. Foundry name H

& C Smith Cork at base of box.

Technical

Historical Use: Post ox Categories of special interest: Architectural, Historical

Rating: Regional



RPS No.: 653 NIAH No.: N/A Structure: House Date: 1770-1840 In use as: Residence Additional Use: N/A Historical Use: Residence Rating: Regional Name: Castlebank House
Area: Parteen
Townland: Castlebank

NGR: 158073; 161399
Map: Volume 2
Map reference: I12

Summary description: "An irregular stone faced, gabled breakfront house with central front door situated in a gabled breakfront, facing west. This incorporates an earlier house, and a wide fan and side lights, doorway leads from the porch into the main hallway. To the south a double pile gable-end gives two bays with one-storey bay windows with lean-to roofs." Hugh Weir – 'Houses of Clare' 1990. Extensive outbuildings form a quadrangle. Window and door openings are brick while the main structures are built of cut-stone. A Stone Shield dated 1578 possibly from the Earl of Thomond's Castle is set into a gable wall. Recorded Monument CL063-010.

Categories of special interest: Architectural, Historical



RPS No.: 084
NIAH No.: N/A
Structure:
Schoolhouse
Date: 19th Century
In use as: Residential
Additional Use: N/A
Historical Use: Former
National School and
Community Hall
Rating: Local

Name: Former National School
Area: Parteen
Map: Volume 2
Map reference: I12

Summary description: 19th century single-storey six-bay gabled

National School, now private residence

Categories of special interest: Design, Materials, Setting,

Cultural



RPS No.: 193 NIAH No.: 20405401 Structure: Bridge Date: 1820-1840 In use as: Bridge Additional Use: N/A Historical Use: Bridge Rating: Regional

Name: Athlunkard Bridge
Area: Parteen
Townland: Athlunkard

NGR: 158838; 159047

Map: Volume 2

Map reference: I8

Summary description: Five arch road bridge over the river Shannon completed c.1830, funded through the Directors General of Inland Navigation. The parapet walls are constructed of squared limestone masonry with a projecting string course. The five arches are segmented and have dressed stone voussoirs and keystones. The bridge has rounded cutwaters. The piers and soffits are constructed of square limestone blocks with a projecting string course. The bridge was initially tolled after construction but only for a short period. The toll house is still in existence on the west side of the bridge.

Categories of special interest: Architectural, Historical, Technical



Quilty Area

Map: Volume 2

RPS No.: 198 Name: Creegh Bridge NGR: 103419 ; 166865 NIAH No.: 20404705 Area: Quilty Map: Volume 2 Structure: Bridge Townland: Creegh Map reference: I6 **Date:** 1800-1840

Summary description: Three arch rubble stone hump-back road In use as: Bridge oridge over river, c.1820, with rubble stone voussoirs and Additional Use: N/A triangular cutwaters. Historical Use: Bridge Categories of special interest: Architectural, Technical,

Rating: Regional Streetscape/Setting, Materials

Area: Quilty

NIAH No.: 20404704

Century

Tower

Rating: Regional

In use as: N/A

Historical Use:

Additional Use: N/A

Medieval Residence Rating: National

RPS No.: 138 Name: St. Mary's Church **NGR:** 103493 ; 167018

Structure: Church Townland: Creegh Map reference: I6 **Date:** 1856-1863 Summary description: Detached three-bay double-height In use as: Church Catholic Church, built 1861, on a T-shaped plan comprising Additional Use: N/A single-bay gable-fronted projecting nave with breakfront entral Historical Use: Church bay having render mouldings and four-bay side elevations with Rating: Regional single-bay transepts.

Categories of special interest: Architectural, Interior,

Detail/Design

RPS No.: 298 Name: Tromra Castle **NGR:** 100753 ; 173255 NIAH No.: N/A Area: Quilty Map: Volume 2 Structure: Townland: Tromra Map reference: I6 Towerhouse Summary description: Detached ruin of a four-storey flagstone **Date:** 15th – 16th

towerhouse, vaulted over ground and second floors with cutlimestone window dressings, intermural staircase and roof-access ower. Recorded Monument CL038-006.

Categories of special interest: Archaeological, Detail/Design,

Materials, Setting, Unique/Rarity

RPS No.: 097 Name: Blessed Virgin Mary Star NGR: 101523 : 174738 NIAH No.: 20403802 of the Sea Church Map: Volume 2 Structure: Church Area: Ouilty Map reference: I6 **Date:** 1907-1911 Townland: Quilty

In use as: Church Summary description: Detached four-bay single-storey Hiberno-Additional Use: N/A Romanesque Catholic Church, dated 1909, on a T-shaped plan Historical Use: Churchwith two-bay gable-fronted transepts to front and to rear, Rating: Regional round tower porch and round apse to right side elevation; renovated, c.1985, with single-bay recessed end bay added to left. Built by subscription from town in Brittany, following the rescue

of the crew of the "Leon" during a storm by Quilty fishermen

Categories of special interest: Architectural, Historical, Interior, Detail/Design

Name: Signal Tower RPS No.: 654 NGR: 96725 : 174428 NIAH No.: N/A Area: Quilty Map: Volume 2 Structure: Signal Map reference: I6 **Townland:** Mutton Island

Tower Summary description: Freestanding single-bay two-storey **Date:** 1800-1820 rubble-stone-built former Napoleonic signal tower, c.1810, on a In use as: Not in use square plan. Now in ruins. Enclosed by a high rubble stone Additional Use: N/A

Historical Use: Signal Categories of special interest: Architectural, Detail/Design,

Historical









RPS No.: 656 NIAH No.: N/A Structure: Sea Wall Date: 1890-1930 In use as: Sea Wall Additional Use: N/A Historical Use: Sea

Wall

Rating: Regional

Name: Storm Wall
Area: Quilty
NGR: 101898; 175039
Map: Volume 2
Map reference: I6

Summary description: Rubble stone sea wall, built c.1910 of local thin-bedded sandstone, built to rough courses, displaying base batter. Rubble stone parapet wall faced with 'crazy paving' with concrete coping to SE/street side. Concrete slipway to NE/end of sea wall with remnants of original cobbled surface visible on south side.

Categories of special interest: Architectural, Cultural, Social,

Technical



RPS No.: 657 NIAH No.: N/A Structure: Pier Date: 1820-1844 In use as: Pier Additional Use: N/A Historical Use: Pier Rating: Regional Name: Seafield Pier
Area: Quilty
NGR: 99609; 174162
Map: Volume 2
Map reference: I6

Summary description: Stone-built pier, originally built c.1820, but with later additions and repairs spanning 1822 to date. South side of pier displays battered base and constructed from roughly coursed sandstone blocks with inset stone steps. Concrete slipway to south side of pier. Work has been recently carried out to the pier includes a concrete parapet wall, concrete extension and breakwater to north side of pier. Concrete walkway with cast-iron mooring posts, aluminum mooring rings and inset ladder to pier. Cast-iron mooring post appears to read 'Ross & Walpole 1886, Dublin'. An iron rail runs along pier edge.

Categories of special interest: Architectural, Technical



Quin Area

RPS No.: 269 NIAH No.: N/A Structure: Towerhouse **Date:** 15th – 16th Century

In use as: Not in use Additional Use: N/A

Historical Use: Residence Rating: Regional

NGR: 142158 ; 178491 Name: Clooney Castle Area: Quin Map: Volume 2 Townland: Clooney Map reference: I7

Summary description: Towerhouse ruined remains. Detached hree-bay originally four-storey within grounds of Clooney House. Only ground floor survives. Recorded Monument CL053-

Categories of special interest: Architectural, Detail/Design,

Materials, Setting



RPS No.: 249 NIAH No.: N/A Structure: Abbey Date: 13th and 15th

Century In use as: Not in use Additional Use: N/A Historical Use: Abbey

Rating: National

Name: Quin Franciscan Abbey NGR: 141867 ; 174561 Map: Volume 2 Area: Ouin Townland: Quin Map reference: I7

Summary description: Detached almost perfect ruin of 15th century Franciscan friary built by the McNamara's on the ruined emains of the 13th century Norman Castle, incorporating much of the castle's masonry fabric. Recorded Monument CL042-

Materials, Setting, Archaeological

Categories of special interest: Architectural, Detail/Design,

NGR: 20404210 Name: Quin Bridge Area: Ouin Map: Volume 2

RPS No.: 218 NIAH No.: 20404210 Structure: Bridge **Date:** 1760-1780 In use as: Bridge Additional Use: N/A Rating: Regional

Townland: Quin Map reference: I7 Summary description: Three arch rubble stone hump-back road bridge over river, c.1770, with cut-stone voussoirs, keystones and triangular cutwaters; repairs 1997.

Historical Use: Bridge Categories of special interest: Architectural, Technical,

Streetscape/Setting



RPS No.: 286 NIAH No.: 20404217 Structure:

Towerhouse **Date:** 1460-1470 In use as: Visitors

Centre Additional Use: N/A

Historical Use: Residence Rating: National

NGR: 143938 ; 171714 Name: Knappogue Castle Area: Ouin Map: Volume 2 Townland: Quin Map reference: I7

Summary description: Detached four-bay three-storey rubble stone-built McNamara towerhouse, c.1465, on a square plan with base batter, mullioned window openings, corner machicolation and battlemented roof parapet; renovated and extended, 1855, comprising seven-bay single-storey wing with two-bay two-storey end bay to right and battlemented roof parapet; renovated, 1969, to accommodate use as restaurant and private residence. Detached two-bay single-storey gate lodge, c.1855, with consoled eaves. Limestone ashlar lancet arch gateway with battlemented parapet having machicolation. Walled garden open to public. Circular Gothic turret at West Gate. Recorded Monument CL042-086.

Categories of special interest: Architectural, Interior, Archaeological Feature, Materials



RPS No.: 136 NIAH No.: 20404214 Structure: Church Date: 1276-1280 In use as: Not in use Additional Use: N/A Historical Use: Church Rating: Regional

Name: St. Finghin's Church NGR: 141758 ; 174533 Map: Volume 2 Area: Ouin Map reference: I7 Townland: Quin

Summary description: Remains of detached four-bay singlestorey rubble stone-built single-cell medieval Church, dated 1278, with single-bay three-storey crenellated turret to left gable end; now ruinous. Cut-stone piers, c.1790, with cast-iron gates, built by Anglo-Normans to serve Quin Castle, now Quin Friary ruin. Recorded Monument CL042-027.

Categories of special interest: Architectural, Archaeological Feature, Detail, Setting

RPS No.: 348 NIAH No.: 20404219 Structure: Gates and

Date: 1830-1850 In use as: Gates and

Additional Use: N/A Historical Use: Gates

and Pier Rating: Regional Name: Gates and Pier **NGR:** 143949 ; 172037 Area: Ouin Map: Volume 2 Townland: Knappogue Map reference: I7

Summary description: Rear gateway to Knappogue Castle, c.1840, comprising pair of tapered cut-stone panelled piers with moulded cornice, domed capping, inscriptions, cast-iron gates and rubble stone-built boundary walls having squareneaded pedestrian gateway to left.

Categories of special interest: Group, Unique/Rarity,

Detail/Design, Setting



RPS No.: 063 NIAH No.: 20403401 Structure: House **Date:** 1775-1825 In use as: Residence Additional Use: N/A Historical Use: Residence Rating: Regional

Name: Toonagh House **NGR:** 143988 ; 177642 Area: Quin Map: Volume 2 Townland: Toonagh Map reference: I7

Summary description: Detached four-bay two-storey house, c.1800; refenestrated, c.1995. Detached single-bay single-storey gable-fronted rubble stone-built dovecote with segmental-headed door opening; possibly formerly in use as mill building; now ruinous. Single arch cut-stone bridge over stream with cut-stone voussoirs and pyramidal coping.

Categories of special interest: Detail/Design, Setting



RPS No.: 323 NIAH No.: 20404209 Structure: Milestone **Date:** 1827-1829 In use as: Milestone Additional Use: N/A Historical Use: Milestone Rating: Regional

Name: Milestone NGR: 141663 ; 174602 Area: Ouin Map: Volume 2 Townland: Quinville South Map reference: I7

Summary description: Freestanding limestone ashlar milestone

with inscription dated 1828.

Categories of special interest: Unique/Rarity



RPS No.: 313 NIAH No.: N/A Structure: Watertower Townland: Corbally **Date:** 1825 In use as: Not in use

Additional Use: N/A Historical Use: Watertower Rating: Regional

Name: Corbally Watertower **NGR:** 143197 ; 177692 Map: Volume 2 Area: Ouin Map reference: I7

Summary description: Detached stone built single-bay threestorey watertower with crenulated parapet. Built to serve nearby Corbally House, remains of cast-iron tank and piping nearby. Categories of special interest: Architectural, Detail/Design,

Materials, Technical



RPS No.: 058 NIAH No.: N/A Structure: House **Date:** 1780-1820 In use as: Residence Additional Use: N/A Historical Use: Residence

Name: Quinville Abbey NGR: 141513 ; 175247 Area: Ouin Map: Volume 2 Townland: Quinville Map reference: I7

Summary description: 18th/19th century three-storey five-bay Gothicised house with side advanced single-bay three-storey gabled bays and breakfronts, incorporating mullioned neo-Tudor windows. hood-mouldings and string-courses. chimneystacks and gable-finials.

Categories of special interest: Design, Architectural, Setting, Details, Materials



NIAH No.: N/A Structure: Towerhouse **Date:** 15th – 16th Century

RPS No.: 271

Rating: National

In use as: Visitor Centre

Additional Use: N/A Historical Use: Residence Rating: Regional

NGR: 146532 ; 173591 Name: Craggaunowen Castle Area: Ouin Map: Volume 2

Townland: Craggaunowen Map reference: I8 Summary description: Detached restored four-storey McNamara

towerhouse with vaulted ceilings over ground and second floor. Now re-roofed and housing museum. Recorded Monument CL043-018.

Categories of special interest: Architectural, Detail/Design,

Materials, Setting



RPS No.: 405 NIAH No.: N/A Structure: Towerhouse **Date:** 1480-1520 **In use as:** Not in use Additional Use: N/A Historical Use: Residence Rating: Local

Name: Danganbrack Castle **NGR:** 142689 ; 174846 Area: Ouin Map: Volume 2 **Townland:** Danganbrack Map reference: I7

Summary description: Ruined, late 15th century McNamara towerhouse, situated on the south bank of the Rine River near the village of Quin. The four walls are surmounted by steep gables, copped with massive masonry chimneys. The tops of the corner walls carry round bartizans resting on stone corbels set into the masonry not unlike Scottish baronial towerhouses. The walls are supported on a wide plinth, built on underlying bedrock. Recorded Monument No. CL034-138.

Categories of special interest: Materials, Design, Archaeological,

Historical



RPS No.: 680 NIAH No.: N/A Structure: Bridge **Date:** 1857

In use as: Railway Bridge

Additional Use: N/A Rating: Local Reg. No.: OBE 56

Name: Aylecotty Bridge NGR: 140876 ; 172523 Area: Ouin Map: Volume 2 **Townland:** Aylecotty Map reference: I7

Summary description: Single arch road over rail bridge. Rusticated ashlar limestone bridge with rusticated drafted voussoirs. Rubble limestone parapets with rusticated limestone capping over.

Historical Use: Bridge Categories of special interest: Technical, Design, Materials



RPS No.: 681 NIAH No.: N/A Structure: Bridge **Date:** 1857

In use as: Railway Bridge

Additional Use: N/A Historical Use: Bridge Rating: Local

Reg. No.: OBE55

NGR: 141153 ; 171580 Name: Mooghaun Bridge Area: Quin Map: Volume 2 Townland: Mooghaun North Map reference: I7

Summary description: Single arch skewed rubble limestone road bridge over rail with rusticated drafted voussoirs and rusticated limestone parapet with cow-and-calf capping. Near the site of the great Mooghaun Bronze Age Gold Find, 1854. Categories of special interest: Technical, Design, Materials





RPS No.: 658 NIAH No.: N/A Structure: House **Date:** 1740-1760 In use as: Not in use Additional Use: N/A Historical Use: Residence and Hotel Rating: Regional

Name: Ballykilty Manor **NGR:** 141084 ; 173188 Area: Quin Map: Volume 2 Townland: Ballykilty Map reference: I7

Summary description: Early 18th century detached two-storey hip-roofed three-bay double-pile house with later, advanced Victorian two-storey single-bay gabled central breakfront, including open columned porch approached by steps. Extensive farm outbuildings arranged in a rectangular courtyard to the rear. In the kitchen is a large early 17th century stone lintel fireplace inscribed, probably removed from nearby Danganbrack Castle. Curtilage includes stone garden walls, a stone funerary monument to the right and extensive formally laid-out parkland and trees. Recorded Monument CL042-023.

Categories of special interest: Architectural, Detail/Design, Archaeological

NGR: 141708 ; 176879

Map: Volume 2

Map reference: I7



RPS No.: 659 NIAH No.: N/A Structure: Silver and Lead Mines **Date:** 1834-1840 **In use as:** Not in use Additional Use: N/A Historical Use: Mine

Rating: Regional

Name: Ballyhickey Silver and Lead Mines Area: Quin

Townland: Ballyhickey

Summary description: Former mainly "open cast" complex, dating to c.1834-1840, comprising rubble stone and brick chimneystack, built c.1837 and rubble stone ruin of engine house. The open pit survives from which the very rich, but restricted, pod like ore-body was mined. This mine was operated by John Taylor and Co. and was believed to be one of the richest and most important mines in County Clare.

Categories of special interest: Architectural, Historical, Technical



RPS No.: 660 NIAH No.: N/A Structure: House Date: 1740-1760 In use as: Residence Additional Use: N/A Historical Use:

Residence Rating: Local Name: Corbally House
Area: Quin
Map: Volume 2
Map reference: I7

Summary description: Two-storey five-bay 18th century house

with a two-storey rear return.

Categories of special interest: Architectural, Detail/Design



RPS No.: 661
NIAH No.: N/A
Structure: House
Date: 1650-1670
rebuilt 1855-1865
In use as: Not in use
Additional Use: N/A
Historical Use:
Residence
Rating: Local

Name: Clooney House
Area: Quin
Map: Volume 2
Townland: Clooney
Map reference: I7

Summary description: Detached ruin of two-storey house over basement c.1860, built on footings of former 17th century house, originally hipped roof under slate with one central and two gable chimneys; with framing, a pedimented one-bay break-front with Venetian window over, pillared projecting porch with central fan lit front door: segmental-headed windows to first floor. Rear yard with well and pump leads to one-and-two-storey ashlar stone outbuildings. A brick-lined interior stone-built walled-garden beyond, further outbuildings to rear. Two gate lodges, one ashlar stone under slated hip-roof; the other brick/stone with slated gable roof. Associated fields are accessed by ashlar stone piers with wrought-iron gates. Recorded Monument CL034-086.

Categories of special interest: Design, Materials, Architecture,

Archaeological



RPS No.: 041
NIAH No.: 20404208
Structure: House
Date: 1840-1870
In use as: Residence
Additional Use: N/A
Historical Use:
Residence
Rating: Regional

Name: Ballyhannon House
Area: Quin
Map: Volume 2
Map reference: I7

Summary description: Detached three-bay two-storey house, c.1860, on an L-shaped plan with elliptical-headed door opening to centre having fanlight, dentilated eaves and single-bay two-storey recessed lower wing to right. Group of detached two-bay single-storey outbuildings. Cut-stone piers with moulded capping having cast-iron gates and railings.

Categories of special interest: Architectural, Materials, Setting



RPS No.: 055
NIAH No.: 20403402
Structure: House
Date: 1780-1800
In use as: Store
Additional Use: N/A
Historical Use:
Residence
Rating: Regional

Name: Moyriesk House
Area: Quin
Map: Volume 2
Townland: Moyriesk
Map reference: I7

Summary description: Remains of detached three-bay two-storey house, c.1790, originally part of larger building with cut-stone doorcase to centre, red brick upper floors having limestone string course, dentiled cornice and two-bay side elevations; now derelict and in use as a store, walled gardens nearby Categories of special interest: Architectural, Materials, Design



RPS No.: 514
NIAH No.: N/A
Structure: House
Date: Early 19th
Century
In use as: Residence
Additional Use: N/A
Historical Use:
Residence
Rating: Regional

Name: Wood House
Area: Quin
NGR: 139930; 178388
Map: Volume 2
Map reference: I7

Summary description: Detached early 19th century three-bay two-storey gabled ended rendered vernacular farmhouse with gable chimneys, natural slate roof, sash windows and single-bay, two-storey central, gabled breakfront. Small one-storey one-bay wing to the west. Recently restored. Former residence of the parish priests of Doora and Barefield parishes. Restored 2007.

Categories of special interest: Architectural, Unique, Vernacular, Design, Materials



RPS No.: 321 NIAH No.: N/A Structure: House and Chimney Date: 1775

Date: 1775
In use as: Not in use
Additional Use: N/A

Historical Use: House and Chimney Rating: Regional

Name: Silvermine
Area: Quin
Townland: Kilbreckan

NGR: 139928; 176068
Map: Volume 2
Map reference: I7

Summary description: Remains of former engine house and chimney of late 18th century Kilbreckan silver mine.

Categories of special interest: Architectural, Detail/Design,

Materials, Technical



RPS No.: 038 NIAH No.: 20404207 Structure: Railway

Station **Date:** 1858-1861

In use as: Residence
Additional Use: N/A
Historical Use:
Railway Station
Rating: Regional

Name: Ardsollus Former Railway
Station
Area: Quin

NGR: 140196; 172981
Map: Volume 2
Map reference: 17

Townland: Ballyhannon

Summary description: Detached three-bay single-storey coursed stone-built railway station with dormer attic, built 1859, with single-bay gabled projecting bay to left and single-bay gabled end-bay to right; renovated and extended, c.1990, comprising single-bay single-storey flat-roofed end-bay to left, three-bay single-storey flat-roofed recessed wing to right with single-bay single-storey flat roofed projecting porch added to front having lancet-arch opening. Rubble stone piers.

Categories of special interest: Architectural, Historical,

Materials



Ruan Area

RPS No.: 173 NIAH No.: 20405201 Structure: Church **Date:** 1908-1912 In use as: Church Additional Use: N/A Historical Use: Church Rating: Regional

NGR: 133431 ; 186820 Name: St. Mary's Church Area: Ruan Map: Volume 2 Townland: Ruan Map reference: I4

Summary description: Detached five-bay double-height Catholic Church, dated c.1910, on a cruciform plan comprising three-bay gable-fronted projecting nave with tripartite window opening having lancet relieving arch, two-stage entral tower to left having stepped buttresses and octagonal sprocketed spire and six-bay side elevations having two-bay transepts; renovated, c.1990, with three-bay single-storey leanto sacristy added to left transept and two-bay single-storey projecting porch added to right transept. Cut-stone piers. Restored

Categories of special interest: Architectural, Interior, Personality



RPS No.: 489 NIAH No.: N/A Structure: House **Date:** 1870-1890 In use as: Residence Additional Use: N/A Historical Use: Residence Rating: Local

Name: Thornville House NGR: 132331 : 189137 Area: Ruan Map: Volume 2 Map reference: I4 Townland: Ruan

Summary description: Two-storey L-shaped three-bay house e.1880 with natural slate roof and sash windows. The site contains many outbuildings. House restored c.2006.

Categories of special interest: Design, Materials, Setting



NIAH No.: 20402505 Structure: Mausoleum Townland: Ruan **Date:** 1870-1890 In use as: Mausoleum/Grave Additional Use: N/A Historical Use: Mausoleum

Rating: Regional

RPS No.: 230

Name: Kelly Mausoleum NGR: 133748 ; 186591 Area: Ruan Map: Volume 2 Map reference: I4

Summary description: Freestanding single-bay single-storey ashlar underground mausoleum, c.1880, with shouldered door opening having limestone memorial over, comprising square pedestal with stepped buttresses, corner pinnacles and inscribed plaques having octagonal turret over. Cut-stone piers with cutstone walls having cast-iron gates and railings.

Categories of special interest: Architectural, Personality

Association, Setting



RPS No.: 233 NIAH No.: 20402502 Structure: Mausoleum Townland: Ruan **Date:** 1850-1860 In use as: Mausoleum/Grave Additional Use: N/A Historical Use: Mausoleum Rating: Regional

Name: O'Loghlen Mausoleum **NGR:** 133471 ; 186810 Area: Ruan Map: Volume 2 Map reference: I4

Summary description: Freestanding single-bay single-storey gable-fronted limestone ashlar neo-Egyptian style mausoleum, c.1855, with splayed corner piers, carved plaques, moulded cornice, finials over gables and three-bay side elevations.

Categories of special interest: Architectural, Personality

Association, Design, Unique



RPS No.: 257 NIAH No.: N/A **Date:** 14th Century In use as: Not in use Additional Use: N/A Historical Use: Medieval Residence Rating: National

Name: Ballycarroll Castle **NGR:** 135375 ; 185048 Map: Volume 2 Area: Ruan Structure: Hall House Townland: Ballycarroll Map reference: I4

> Summary description: 14th century two-storey O'Brien Hall House with vaulted ceilings over ground floor and single room overhead. Carved stone head set into wall. Recorded Monument CL025-172.

> Categories of special interest: Architectural, Detail/Design,

Materials, Setting, Unique/Rarity



RPS No.: 333 Name: Tullagh O'Dea Ringfort **NGR:** 132075 ; 187642 NIAH No.: N/A and Inauguration Place Map: Volume 2 Structure: Ringfort Area: Ruan Map reference: I4 and Well Townland: Tullyodea Summary description: Vestiges of large circular earthen fort, Date: Medieval In use as: Not in use field system and earth works surrounding a stone lined well on Additional Use: N/A the summit of a hillock. Once the inauguration site of the O'Dea chiefs. Numerous earthworks in surrounding fields. Historical Use:

Setting, Technical

Inauguration Place of

Additional Use: N/A

Additional Use: N/A

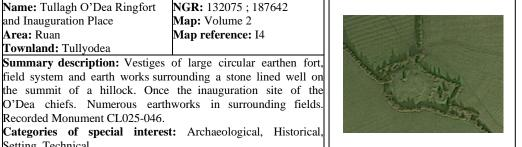
Rating: Regional

Historical Use: National School Rating: Regional

O'Dea Chieftains

Rating: Local

Hall



RPS No.: 662	Name: Old National School	NGR: 130393 ; 182632
NIAH No.: N/A	Area: Ruan	Map: Volume 2
Structure:	Townland: Toonagh	Map reference: I4
Schoolhouse	Summary description: Detached	three-bay two-storey stone
Date: 1840-1850	gabled mock Tudor national school	ol, dated c.1845, with limestone
In use as: Community	hood mouldings over windows a	nd pediment gablet with brick

Recorded Monument CL025-046.

oculus to centre.

Categories of special interest: Architectural, Detail/Design



RPS No.: 214	Name: Drumconora Bridge	NGR: 134323 ; 183297	
NIAH No.: 20402516	Area: Ruan	Map: Volume 2	
Structure: Bridge	Townland: Drumconora	Map reference: I4	
Date: 1660-1800	Summary description: Three arch rubble stone hump-back ro		
In use as: Bridge	bridge over river, with cut-sto	one voussoirs and triangu	

road bridge over river, with cut-stone voussoirs and triangular cutwaters. Dated plaque set into wall 1663. Recorded Monument Historical Use: Bridge CL025-233.

Categories of special interest: Architectural, Technical, Setting



RPS No.: 258	Name: Ballygriffey Castle	NGR: 132171 ; 182952	
NIAH No.: N/A	Area: Ruan	Map: Volume 2	
Structure:	Townland: Ballygriffey	Map reference: I4	
Towerhouse	Summary description: Detached ruin of two-bay five-storey		
Date: 1450-1500	late medieval O'Griffey towerhouse with cut-stone doorway,		
In use as: Not in use	windows and staircase. Secret room in ground floor. Once the		
Additional Use: N/A	home of the O'Griffey clan. Recorded Monument CL025-203001.		
Historical Use:	Categories of special interest: Architectural, Historical, Interior,		
Medieval Residence	Unique, Detail, Setting, Archaeological Feature		
Rating: Regional	3, 3, 3, 3, 3, 3, 3, 3, 3, 3, 3, 3, 3, 3	6	



Scarriff Area

RPS No.: 220 Name: Scarriff Bridge NGR: 164178 : 184277 NIAH No.: 20402802 Area: Scarriff Map: Volume 2 Map reference: I5 Structure: Bridge Townland: Scarriff **Date:** 1840-1880

Summary description: Single arch irregular coursed limestone In use as: Bridge road bridge over river, c.1860, with cut-stone voussoirs.

Additional Use: N/A Categories of special interest: Architectural, Technical,

Historical Use: Bridge Streetscape/Setting Rating: Regional

Building

House

House

and House

Historical Use: Weigh

Rating: Regional

Date: 1860-1880

In use as: Public

Rating: Regional

Additional Use: N/A

Historical Use: Shop

RPS No.: 116 Name: Church of the Sacred Heart NGR: 164286 ; 185009 NIAH No.: 20402804 Area: Scarriff Map: Volume 2 Structure: Church Map reference: I5 Townland: Fossa Beg

Date: 1820-1840 Summary description: Cruciform six-bay single-storey Catholic In use as: Church Church c.1830, with single-bay three-storey ashlar limestone Additional Use: N/A ower to front with crenellated parapet.

Historical Use: Church Categories of special interest: Architectural, Interior, Personality

Rating: Regional Association, Detail/Design, Streetscape/Setting

RPS No.: 465 Name: Scarriff Weigh House **NGR:** 164269 ; 184525 NIAH No.: 20402801 Area: Scarriff Map: Volume 2 Structure: Weigh Townland: Scarriff Map reference: I5 House

Summary description: Freestanding single-bay single-storey Date: 1850-1860 coursed sandstone market weigh house, c.1855, on a polygonal In use as: Community plan with limestone dressings; renovated c.1990, to accommodate

community services. Additional Use: N/A

Categories of special interest: Architectural, Streetscape/Setting

RPS No.: 467 Name: The Harbour Bar NGR: 164230 ; 184434 NIAH No.: 20402803 Area: Scarriff Map: Volume 2 Structure: Shop and Townland: Scarriff Map reference: I5 House

Summary description: End-of-terrace three-bay building, c.1870, with single-bay side elevation and two-bay two-storey return to rear; renovated, c.1930, with render pilaster pub front inserted to ground floor having consoles, shouldered architrave to door opening to right and façade enrichments over, including 'honey comb' quoins; re-fenestrated, 1990

Rating: Regional Categories of special interest: Architectural, Vernacular,

Detail/Design, Streetscape/Setting

RPS No.: 334 Name: Watertower NGR: 163718 ; 184417 NIAH No.: 20402806 Area: Scarriff Map: Volume 2 Structure: Watertower Townland: Scarriff Map reference: I5

Date: 1840-1880 **Summary description:** Freestanding two-bay six-storey rubble In use as: N/A stone-built watertower, c.1860, with base batter and Additional Use: N/A battlemented roof parapet; now ruinous, associated with Scarriff Historical Use: Workhouse.

Watertower

Categories of special interest: Architectural, Setting, Materials











Shannon Area

RPS No.: 328 NIAH No.: 20406201 **Structure:** Airport Terminal **Date:** 1940-1950 In use as: Airport

Terminal Additional Use: N/A Historical Use: Airport

Terminal

Rating: Regional

Name: Shannon Airport Terminal NGR: 137943; 160418 Area: Shannon Map: Volume 2 Map reference: I11 **Townland:** Rineanna South

Summary description: Shannon Airport complex comprising: The exterior of the semi-detached four-bay two-storey flat roofed departures building, c.1960.

Detached multi-bay single-storey oratory, c.1945, on a T-shaped olan, comprising three-bay projecting nave with tetrastyle, pedimented portico, four-bay side elevations and four-bay ransepts, now in use as storage depot.

Air Traffic Control Centre, c.1964 incorporating single-bay sixstorey control tower, c.1970 with platform to sixth floor, having cantilevered control room over.

Multi-bay single-storey flat-roofed building, c.1945 known as The Social Club" or "The Camp Bar".

Categories of special interest: Architectural, Historical, Group

RPS No.: 104 NIAH No.: 20405109 Structure: Church **Date:** 1840-1860 In use as: Church Additional Use: N/A

Townland: Carrigerry Map reference: I11 Summary description: Detached single-bay double-height single-cell Catholic Church, c.1850, with bellcote over gable. four-centered-arch door having moulded architrave and three-

NGR: 137365 ; 163425

Map: Volume 2

Historical Use: Church bay side elevations; renovated 1987.

Name: St. Connaire's Church

Area: Shannon

Categories of special interest: Architectural, Interior



shannon Air

RPS No.: 693 13 NIAH No.: N/A Structure: Library **Date:** 1970's In use as: Public

Rating: Regional

Library Additional Use: N/A

Rating: Local

Name: Sean Lemass Library NGR: 140573 ; 162310 Area: Shannon Map: Volume 2 **Townland:** Tullyglass Map reference: I11

Summary description: Single-storey building, steel space frame structure, extensive glazing, slate and masonry screen walls, steel framed covered entrance walkway. One of a suite of four companion structures in Clare.

Historical Use: Library Categories of special interest: Architectural, Historical, Artistic,

Cultural



RPS No.: 663 NIAH No.: N/A Structure: House **Date:** 1840-1860 In use as: Café Additional Use: N/A Historical Use: Residence Rating: Regional

Name: Murphy's Cottage NGR: 140930 ; 162635 Map: Volume 2 Area: Shannon Townland: Tullyvarraga Map reference: I11

Summary description: Detached four-bay single-storey directentry thatched cottage, built c.1850, renovated c.1950, now in use as a café. Rectangular in plan with lean-to located to east side. Gabled reed roof having decorative swept block ridge. Central stone chimney to jamb wall. Traditional eaves and coped gable. Local information has it that this structure was originally one of twelve thatched cottages in the area.

Categories of special interest: Architectural, Detail/Design,

Vernacular



RPS No.: 664 NIAH No.: N/A Structure: House **Date:** 1800-1840 **In use as:** Not in use Additional Use: N/A Historical Use: Residence Rating: Local

Name: Hastings' Cottage **NGR:** 141363 ; 161157 Map: Volume 2 Area: Shannon Townland: Tullyvarraga Map reference: I11

Summary description: The remains of a former detached foursingle-storey cob-built thatched cottage c.1820 at Illaunmanagh Point, Shannon. The house was used during the War of Independence as the prison of British Brigadier General Lucas captured by the IRA and later released.

Categories of special interest: Architectural, Historical, Materials, Personality Association.



212

¹³ RPS 693-Sean Lemass Library is subject to proposed deletion

Sixmilebridge Area

RPS No.: 468 NIAH No.: 20300907 Structure: House **Date:** 1800-1840

Additional Use: N/A Historical Use: Garda

Barracks

Rating: Regional

NGR: 147761 ; 165782 Name: Credit Union Map: Volume 2 Area: Sixmilebridge **Townland:** Sixmilebridge Map reference: I8

Summary description: End-of-terrace three-bay two-storey In use as: Credit Union house with dormer attic, c.1820, on a corner site with roundheaded door opening to centre having timber pilaster doorcase and fanlight approached by flight of steps, tripartite window opening over, single-bay oblique side elevation and single-bay two-storey return to rear; formerly in use as Garda Barracks; extensively renovated, c.1995, to accommodate use as Credit

Categories of special interest: Architectural, Streetscape/Setting,

Materials



RPS No.: 132 NIAH No.: 20405105 Structure: Church **Date:** 1800-1840 In use as: Church

Additional Use: N/A Rating: Regional

Name: Our Lady of the Wells **NGR:** 143405 : 163216 Map: Volume 2 Church Area: Sixmilebridge Map reference: Ill Townland: Clonmoney West

Summary description: Detached three-bay Catholic Church, c.1820, on a T-shaped plan comprising single-Historical Use: Church bay gable-fronted projecting nave with bellcote over gable, single-bay single-storey limestone-built gabled projecting porch to front having diagonal stepped buttresses and three-bay elevations having single-bay transepts; extensively renovated, c.1985 with single-bay single-storey gabled projecting porches added to transepts and two-bay single-storey sacristy with dormer attic added to rear. Limestone ashlar and cast-iron piers with moulded capping having cast-iron gates and railings.

> Categories of special interest: Architectural, Detail/Design, Archaeological Feature

RPS No.: 199 NIAH No.: 20405216

Structure: Bridge and Area: Sixmilebridge

Toll Gates **Date:** 1784-1794 In use as: Bridge Additional Use: N/A Historical Use: Bridge and Toll Gates Rating: Regional

Name: D'Esterre Bridge and Toll NGR: 147371; 162870 Gates Map: Volume 2 Map reference: Ill **Townland:** Rossmanagher

Summary description: Single arch hump-back stone road bridge. Constructed of rubble limestone with coursed lime mortar joints. Vertical limestone capping exists on sections of parapets with dressed cut-limestone horizontal capping to centre. Cutstone voussoirs in good repair where visible and cutwaters exist. Two free-standing single-bay two-storey toll houses exist c.20m from the bridge (CL052-074). They are built on a square plan with crow-stepped roof parapet walls. Restored in recent years. The bridge and the tollhouses were built by Henry Vassall D'Esterre to toll boats travelling up the Owenagarney River. Two large limestone plaques located in parapet walls state that the bridge was built by Henry D'Esterre in 1784 at his own expense. Recorded Monument CL052-074. Repaired 2003.

Categories of special interest: Architectural, Social, Historical, Technical, Unique



RPS No.: 496 NIAH No.: N/A Structure: Bridge **Date:** 1730 In use as: Bridge

Additional Use: N/A Historical Use: Bridge Rating: Regional

Name: The Bridge NGR: 147831 ; 165896 Map: Volume 2 Area: Sixmilebridge Townland: Sixmilebridge Map reference: I8

Summary description: Three arch stone road bridge in good repair. Various stages of repair are evident. Constructed of rubble limestone with coursed lime mortar joints. Voussoirs in good repair with rounded cut-waters existing to south with cutring stones over segmented arches. Soffits are in good repair with significant evidence of rendering. Parapet walls appear to be original.

Categories of special interest: Architectural, Historical, Technical



RPS No.: 110 NIAH No.: 20300908 Structure: Church **Date:** 1810-1814

Area: Sixmilebridge **Townland:** Sixmilebridge

Name: Saints Mary and Finaghta's NGR: 147657; 165884 Map: Volume 2 Map reference: I8

In use as: Church Additional Use: N/A Historical Use: Church Rating: Regional

description: Detached five-bay Summary Catholic Church, dated c.1812, on a T-shaped plan comprising single-bay gable-fronted projecting nave with bellcote over gable and four-bay side elevations having two-bay transepts; extensively renovated and extended to rear, 1979, comprising

single-bay single-storey lean-to chancel. Categories of special interest: Architectural, Interior, Personality

Association

Church



RPS No.: 123 NIAH No.: 20300909 Structure: Church **Date:** 1808-1812

Area: Sixmilebridge Townland: Sixmilebridge Summary description: Detached single-bay double-height gable-

Name: Kilfinaghty Public Library NGR: 147743; 165934 Map: Volume 2 Map reference: I8


In use as: Public Library Additional Use: N/A

Rating: Regional

fronted single-cell Church of Ireland Church dated 1810, with single-bay three-stage crenellated entral tower to front having corner pinnacles and four-bay side elevations having round-Historical Use: Church headed openings with cut-stone voussoirs and keystones. Extensive renovation in 1999 for use as public library. Graveyard to site with various cut-stone grave markers and mausolea.

Cut-stone gateway with elliptical-headed opening approached by flight of steps having inscribed plague over, now in use as public library. Recorded Monument CL052-016.

Categories of special interest: Architectural, Unique/Rarity, Detail/Design, Streetscape/Setting



RPS No.: 128 NIAH No.: 20300903 Structure: Church Date: 1856-1860 In use as: Church Additional Use: N/A Historical Use: Church

Rating: Regional

Name: Little Church of Cratloe **NGR:** 147911 ; 165719 **Area:** Sixmilebridge Map: Volume 2 **Townland:** Sixmilebridge Map reference: I8

Summary description: Detached single-bay double-height gable-fronted coursed rubble stone-built single-cell Catholic Church, dated c.1858, with single-bay single-storey gabled projecting porch to front, four-bay side elevations, bellcote over rear gable and two-bay single-storey lean-to sacristy to rear having limestone ashlar chimneystack; renovated, 1986, with porch remodeled.

Categories of special interest: Architectural, Interior, Personality Association, Setting, Materials



RPS No.: 075 NIAH No.: 20405106 Structure: House **Date:** 1780-1820 In use as: Residence Additional Use: N/A Historical Use: Residence Rating: Regional

Name: Ballycuneen House **NGR:** 143168 ; 163775 Area: Sixmilebridge Map: Volume 2 Townland: Drumline Map reference: I11

Summary description: Detached three-bay two-storey over pasement house, c.1800, with single-bay central breakfront having segmental-headed door opening with limestone ashlar pilaster doorcase and fanlight approached by flight of steps and single-bay two-storey return to rear, restored 2008. Categories of special interest: Architectural, Interior



RPS No.: 096 NIAH No.: 20405201 Structure: House **Date:** 1790-1810 In use as: Residence Additional Use: N/A Historical Use: Residence Rating: Regional

Name: Walton Lodge NGR: 146176 ; 167798 Area: Sixmilebridge Map: Volume 2 Townland: Ballysheen Beg Map reference: I8

Summary description: Detached three-bay two-storey house, c.1800, on an L-shaped plan with round-headed door opening to centre having fanlight approached by flight of steps and two-bay wo-storey return to rear; extensively renovated and extended to rear, c.1985, comprising single-bay two-storey end bay; now in use as guesthouse. Detached single-bay two-storey rubble stonebuilt outbuilding; now derelict. Freestanding carved limestone tomb with globe finials. Freestanding carved granite 'chair' with inscriptions and crest. Cut-stone piers with orb finials having castiron gates, re-fenestrated 2008.

Categories of special interest: Detail/Design



RPS No.: 306 NIAH No.: 20405108 Structure: House **Date:** 1850-1870 In use as: Residence Additional Use: N/A Historical Use: Residence

Rating: Regional

Name: Thatched Cottage **NGR:** 142895 ; 163116 Area: Sixmilebridge Map: Volume 2 **Townland:** Hurler's Cross Map reference: I11

Summary description: Detached four-bay single-storey thatched cottage c.1860, renovated 1985 with channeled architraves added to openings.

Categories of special interest: Architectural, Detail/Design.

Materials, Vernacular



RPS No.: 469 NIAH No.: 20300905 Structure: House **Date:** 1730-1770 In use as: Residence Additional Use: N/A Historical Use: Residence

Rating: Regional

Name: Ieverstown House NGR: 147896 ; 165909 Area: Sixmilebridge Map: Volume 2 Townland: Fairgreen Map reference: I8

Summary description: Detached mid 18th century five-bay wo-storey house with dormer attic, on a corner site with singlebay side elevation and two-bay two-storey return to rear; attached single-bay single-storey outbuilding to rear.

Categories of special interest: Architectural, Streetscape/Setting,

Materials



RPS No.: 492 NIAH No.: N/A Structure: House **Date:** 1760-1780 In use as: Residence Additional Use: N/A Historical Use: Residence Rating: Regional

Name: Deerpark House **NGR:** 144873 ; 163802 Area: Sixmilebridge Map: Volume 2 Townland: Deerpark Map reference: I11

Summary description: Detached two-storey three-bay Georgian country house of c.1770 with tripartite central window over fanlit entrance doorcase. L-shaped with rear return and extensive outbuildings to rear. Restored 2003.

Categories of special interest: Design, Materials, Technical.



RPS No.: 493 **NIAH No.:** 20300910 Structure: Houses **Date:** 1840-1880 In use as: Shops and Houses

Name: Garna House NGR: 147801 ; 165901 Area: Sixmilebridge Map: Volume 2 Map reference: I8 Townland: Sixmilebridge

Summary description: Pair of semi-detached three-and-fivebay two-storey houses, c.1860, with segmental-headed integral carriageway to left ground floor; extensively renovated, c.2001, with ground floor converted to commercial use.

Categories of special interest: Architectural, Vernacular,

Streetscape/Setting



Additional Use: N/A Historical Use: Residence and Commercial Rating: Local RPS No.: 494

NIAH No.: 20300906

Structure: House

Date: 1730-1740

Historical Use:

Rating: Local

Residence

Centre

In use as: Medical

Additional Use: N/A

Name: Waterside Medical Centre NGR: 147870; 165909 **Area:** Sixmilebridge Map: Volume 2 Townland: Sixmilebridge Map reference: I8

Summary description: End-of-terrace four-bay two-storey house, dated c.1733, on a corner site with single-bay side elevation; extensively renovated 1997, with timber pilaster shop front inserted to right, ground floor having moulded cornice. Originally two buildings. External cut-stone date plaque (Georges

St. 1733).

Categories of special interest: Architectural, Group,

Streetscape/Setting

Name: Market House



RPS No.: 495 NIAH No.: 20300911 Structure: Market House

Area: Sixmilebridge Townland: Sixmilebridge NGR: 147950 ; 165878 Map: Volume 2 Map reference: I8

Date: 1732-1734 In use as: Auction Rooms

Summary description: Detached four-bay two-storey double crow-stepped gable-fronted Market House, dated c. 1733 retaining ground-headed limestone ashlar doorcase having cut-stone voussoirs and keystone. Converted to dance hall e.1950's and to auction room c.1990s. Internal cut-stone date plaque (Market House 1733).

Additional Use: N/A Historical Use: Market

Categories of special interest: Detail/Design

House

Rating: Regional

RPS No.: 470 NIAH No.: 20300904 Structure: House **Date:** 1730-1740

In use as: Public House

Additional Use: N/A Historical Use:

Residence Rating: Regional Name: The Old House Bar **NGR:** 147901 ; 165858 Area: Sixmilebridge Map: Volume 2 **Townland:** Sixmilebridge Map reference: I8

Summary description: Detached three-bay two-storey house, dated c.1733, on a corner site with gablets over first floor openings, two-bay side elevation and two-bay two-storey return o rear; renovated, c.1960, with pair of timber pilaster pub fronts nserted to ground floor having dentilated cornices. Renovated and extended to rear, c.1980, comprising single-bay two-storey flat-roofed return; re-fenestrated, c.1985, with timber gabled canopy inserted over entrance, restored 2001. External cutstone date plaque (Orange St. 1733)

Categories of special interest: Group, Streetscape/Setting



RPS No.: 471 NIAH No.: 20300902 Structure: House **Date:** 1730-1740

In use as: Public House

Additional Use: N/A Historical Use: Residence Rating: Regional

Name: The Riverside Inn **NGR:** 147880 ; 166019 Area: Sixmilebridge Map: Volume 2 Map reference: I8 **Townland:** Sixmilebridge

Summary description: Detached three-bay single-storey house with half-dormer attic dated c . 1733, on a corner site side elevation and two-bay single-storey single-bay return with half-dormer attic to rear; renovated and extended to rear, c.1920, comprising two-bay single-storey lower return with pair of render pilaster pub fronts inserted to ground floor, having moulded cornice and render façade enrichments over including moulded architraves to window openings. Genestrated c.1985, restored 2000. External cut-stone plaque

Categories of special interest: Group, Vernacular, Detail/Design,

NGR: 148553 ; 166264

Map: Volume 2

Map reference: I8

Streetscape/Setting

Name: Mount Ievers

Area: Sixmilebridge

Townland: Sixmilebridge



RPS No.: 088 NIAH No.: 20300912 Structure: House **Date:** 1728-1739 In use as: Residence Additional Use: N/A

Historical Use: Residence

Rating: National

Summary description: Detached seven-bay, three-storey over raised basement Georgian house, built 1730-1737, retaining original aspect with limestone ashlar facade having moulded doorcase with consoles and entablature, lugged architraves to window openings and red brick rear elevation having limestone ashlar doorcase with consoles and entablature approached by flight of steps. Detached eight-bay single-storey outbuilding with round-headed integral carriageway and moulded architraves to openings having keystones. Red brick piers with ball finials having pedimented round-headed flanking niches and bellcote. Recorded Monument CL052-023.

Categories of special interest: Architectural, Artistic, Historical, Social



RPS No.: 686 NIAH No.: N/A Structure: Bridge **Date:** 1857 In use as: Railway

Bridge Additional Use: N/A Historical Use:

Railway Bridge Rating: Local Reg No.: OBE 48

NGR: 101898 ; 175039 Name: Rath Bridge Area: Sixmilebridge Map: Volume 2 **Townland:** Sixmilebridge Map reference: I7

Summary description: Single elliptical arch rusticated drafted limestone road bridge over rail. Rustic string course over arch, ashlar limestone parapets with half barrel capping. Brick soffit. Lately repointed with lime mortar.

Categories of special interest: Technical, Design, Materials



RPS No.: 687 NIAH No.: N/A Structure: Bridge **Date:** 1857

In use as: Railway

Bridge Additional Use: N/A Historical Use:

Railway Bridge Rating: Local Reg No.: OBE 47

Name: Feenagh Bridge **Area:** Sixmilebridge **Townland:** Feenagh (Wilson)

Summary description: Single arch rusticated rubble road over rail bridge with rusticated, drafted voussoirs, abutments and string course. Rubble limestone parapets with half-barrel Stone soffit. concrete capping.

Categories of special interest: Technical, Design, Materials



NGR: 145578 ; 166206

Map: Volume 2

Map reference: I8

RPS No.: 666 NGR: 143175 ; 162792 Name: Water Pump Area: Sixmilebridge Map: Volume 2 NIAH No.: N/A Structure: Water Townland: Clonmoney West Map reference: I11 Pump **Date:** 1860-1890 Summary description: Freestanding cast-iron "cow-tail" water pump, erected c.1875, now disused. Bounded by a rubble-stone In use as: N/A Additional Use: N/A Categories of special interest: Architectural, Detail/Design, Historical Use: Water Technical

Pump

Rating: Regional

RPS No.: 665



RPS No.: 454	Name: Ballintlea House and Mills	NGR: 147873 ; 164311		
NIAH No.: N/A	Area: Sixmilebridge	Map: Volume 2		
Structure: House	Townland: Ballintlea North	Map reference: I11		
Date: 1690-1760	Summary description: Ballintlea	Lodge and oil mills, dating to		
In use as: Residence	the late 17th and 18th century, consists of 18th century country			
Additional Use: N/A	house of two-storeys with slated west gable and ruins of oil mills			
Historical Use:	in use from the mid 17th Century	. Recorded Monument CL052-		
Residence and Mill	056 & 057.			
Rating: Regional	Categories of special interest:	Architectural Detail/Design.		

Technical



NIAH No.: N/A	Church	Map: Volume 2	
Structure: Church	Area: Sixmilebridge	Map reference: I8	
Date: 1650-1660	Townland: Oatfield		
In use as: Church	Summary description: A single-si	torey five-bay T-shaped chapel.	
Additional Use: N/A	Originally built in an L-shape, c.1655, two transepts were added,		
Historical Use: Church possibly in the early 1840's. There is a bellcote over the central			
Rating: Regional	gable. Recorded Monument CL052-043. Formerly known as St.		
	Peter's Church. Restored 2013		
	Categories of special interest: Arc	chitectural, Detail/Design	

NGR: 154288 ; 167235

Name: St. Vincent de Paul's



Spanish Point Area

NGR: 103598 ; 178055

RPS No.: 185 NIAH No.: 20403022 Structure: Bridge **Date:** 1822-1826 In use as: Bridge Additional Use: N/A Historical Use: Bridge Rating: Regional

NGR: 103725 ; 177124 Name: Bealaclugga Bridge Area: Spanish Point Map: Volume 2 **Townland:** Spanish Point Map reference: I6

Summary description: Single arch limestone ashlar road bridge over river, built c.1824, with lancet-arch ashlar abutments, voussoirs, pier and parapet walls having mock loopholes. Restored 2012.

Categories of special interest: Architectural, Technical, Setting,

Materials

Name: Gate Piers



RPS No.: 354 NIAH No.: N/A Structure: Gate Piers

Historical Use: Gate

Rating: Local

Area: Spanish Point Map: Volume 2 Townland: Leagard South Map reference: I6 **Date:** 1790

Summary description: Double-height and single-height rubble-In use as: Gate Piers tone circular rendered gate piers with crenellated parapets and Additional Use: N/A mock loop-holes.

Categories of special interest: Architectural, Detail/Design,

Materials, Streetscape/Setting



RPS No.: 019 NIAH No.: 20403012 Structure: House **Date:** 1860-1880 In use as: Residence Additional Use: N/A Historical Use: Coastguard Station

Rating: Regional

NGR: 102730 ; 178332 Name: Atlantic Lodge Area: Spanish Point Map: Volume 2 Townland: Breaffy South Map reference: I6

Summary description: 'Detached three-bay, two-storey former coastguard station c.1870, with single-bay advanced end-bay to eft having single-bay full height canted bay window, two-bay, single-storey projecting glazed porch and three-bay single-storey return to rear, partly refenestrated c.1990; now in residential use (NIAH 2000). According to owners, the rear return was the earliest part of the house and probably formed part of the coastguard station. A carved stone in the garden, now broken commemorates the death of D.P. Griffith & J. Griffith in October 1890. This may date to the time of the coastguard station. The first edition (1842) map shows two unnamed structures at this location. The house is named Atlantic Lodge on the 1914 O.S. man.

Categories of special interest: Architectural, Historic





RPS No.: 020 NIAH No.: 20403016 Structure: House **Date:** 1800-1840 In use as: Residence Additional Use: N/A Historical Use: Residence

Rating: Regional

Name: Billowville NGR: 103012 ; 178226 **Area:** Spanish Point Map: Volume 2 Map reference: I6 Townland: Breaffy South

Summary description: Detached three-bay two-storey house, c.1820, with single-bay full-height bowed section to centre; renovated, c.1995, with five-sided single-storey flat-roofed projecting porch added to centre; in use as holiday accommodation for religious order.

Categories of special interest: Architectural, Detail, Design



RPS No.: 025 NIAH No.: 20403017 Structure: House **Date:** 1820-1840 In use as: Residence Additional Use: N/A Historical Use: Residence Rating: Regional

Name: Mother McAuley House NGR: 103339 ; 178561 Area: Spanish Point Map: Volume 2 Townland: Leagard South Map reference: I6

Summary description: Detached five-bay two-storey house, e.1830, with three-bay central breakfront having single-bay single-storey flat-roofed projecting porch to centre with moulded cornice, hood mouldings over openings, two-bay side elevations and single-bay two-storey return to rear; renovated and extended, c.1940, comprising twenty-seven-bay single-storey flat-roofed wing to right and three-bay single-storey return to rear; re-fenestrated, c.1995. Render piers with decorative panels and moulded capping. Shown on 1839 OS map as "Sea View"



RPS No.: 027 NIAH No.: 20403025 Structure: House **Date:** 1815-1835 In use as: Not inhabited Additional Use: N/A Historical Use: Residence Rating: Regional

Name: The Retreat **NGR:** 103683 ; 177855 **Area:** Spanish Point Map: Volume 2 Townland: Leagard South Map reference: I6

Summary description: Detached four-bay single-storey house, c.1825, originally thatched on an L-shaped plan about a courtyard with single-bay single-storey gabled projecting porch to front and three-bay return to rear having single-bay single-storey over partraised basement tower with base batter, battlemented roof parapet and corner turret; re-roofed, c.1920; abandoned, post-1986; now derelict. Gateway, c.1825, comprising four circular piers with cross-shaped apertures, battlemented capping, battlemented boundary walls and wrought-iron gate.

Categories of special interest: Architectural, Group, Personality Association, Detail/Design, Setting



RPS No.: 026 **NIAH No.:** 20403019 Structure: House Date: 1860-1880 In use as: Residence Additional Use: N/A Historical Use: Residence Rating: Regional

Name: Stella Maris **NGR:** 103549 ; 177868 **Area:** Spanish Point Map: Volume 2 Townland: Leagard South Map reference: I6

Summary description: Detached three-bay single-storey house, c.1870, with single-bay recessed entral bay to centre and four-bay side elevations; renovated and extended, c.1920, comprising three-bay two-storey recessed wing to right and three-bay single-storey flat-roofed return to rear; renovated,

Categories of special interest: Architectural, Detail/Design,

Setting



RPS No.: 223 NIAH No.: N/A Structure: House **Date:** 1780-1800 In use as: Residence Additional Use: N/A Historical Use: Residence Rating: Regional

NGR: 104151 ; 180287 Name: Belmont House Area: Spanish Point Map: Volume 2 Townland: Fintra Beg Map reference: I6

Summary description: Detached two-storey three-bay slated hip roofed house, built c.1790. Hipped canted-bay porch to front door. Derelict gate lodge at entrance under moher slate

Categories of special interest: Architectural, Detail/Design,

Historical



Tuamgraney Area

RPS No.: 159 NIAH No.: 20402807 Structure: Church Date: 1860-1880 In use as: Church Additional Use: N/A

Rating: Regional

Name: St. Joseph's Church NGR: 163524 ; 183049 Area: Tuamgraney Map: Volume 2 Townland: Tuamgraney Map reference: I5

Summary description: Detached single-bay double-height gable-fronted single-cell Catholic Church, c.1870, with bellcote over gable, single-bay single-storey gabled advanced porch to Historical Use: Church front, corner pinnacles, five-bay side elevations having stepped buttresses and single-bay chancel to rear; renovated and extended to right, c.1990, comprising four-bay single-storey projecting sacristy wing. Cut-stone piers with pyramidal capping and castiron gate.

Categories of special interest: Architectural, Interior,

Streetscape/Setting, Materials

RPS No.: 122 NIAH No.: 20402809 Structure: Church **Date:** 950-1000 In use as: Church Additional Use: Museum

Name: St. Cronan's Church NGR: 163738 ; 182965 Area: Tuamgranev Map: Volume 2 **Townland:** Tuamgraney Map reference: I5

Historical Use: Church Rating: National

Summary description: Detached single-bay double-height gable-fronted stone-built single-cell Church, built pre-969; renovated c.1002; comprising three-bay double-height nave with bellcote inserted over gable; now partly in use as Church of Ireland. Graveyard to site with various cut-stone grave markers and mausolea. Repaired 2008. Recorded Monument CL028-058001.

Categories of special interest: Architectural, Interior, Group, Personality Association, Setting, Archaeological Feature,

Materials



RPS No.: 327 NIAH No.: 20402903 Structure: Estate Buildings **Date:** 1840-1860 In use as: Entrance Additional Use: N/A Historical Use: Estate Buildings

Rating: Regional

NGR: 165815 ; 183031 Name: Raheen Estate Area: Tuamgranev Map: Volume 2 Townland: Raheen Map reference: I5

Summary description: Remains of Raheen Estate, c.1850, comprising: Detached five-bay two-storey rubble stone-built stable building with elliptical-headed integral carriageway. Freestanding furnace; ruinous, pre-1920. Detached three-bay single-storey coursed sandstone-built gate lodge. Cut-stone channeled piers with consoles, moulded capping and coursed cutstone built crenellated boundary walls. Raheen (Manor) House demolished post-1920.

Categories of special interest: Architectural, Group, Personality Association, Detail/Design, Setting, Materials



RPS No.: 066 NIAH No.: 20402808 Structure: House Date: 1790-1810 In use as: Guesthouse Additional Use: N/A Historical Use:

Rectory Rating: Regional Name: Brook Lawn House NGR: 163337 : 182938 Area: Tuamgraney Map: Volume 2 Map reference: I5 Townland: Tuamgraney

Summary description: Detached three-bay two-storey rectory, c.1800, with round-headed door opening to centre and two-bay two-storey return to rear, possibly incorporating fabric of earlier building having single-bay single-storey flat-roofed projection to right; converted to residential use 1920; partly refenestrated, c.1990: now in use as guesthouse.

Categories of special interest: Architectural, Interior



RPS No.: 466 NIAH No.: 20402818 Structure: Workhouse Date: 1840-1850 In use as: Not in use Additional Use: N/A Historical Use: Workhouse Rating: Regional

Name: Scarriff Union Workhouse NGR: 163940; 183889 Area: Tuamgranev Map: Volume 2 Townland: Drewsborough Map reference: I5

Summary description: Group of detached cut-stone structures originally part of Scarriff Union Workhouse complex, c.1845, comprising: two-bay single-storey lodge in use as an outbuilding: single-bay two-storey gable-fronted building; now ruinous: section of boundary wall and entrance piers with wall-mounted cast-iron letter box, c.1885.

Categories of special interest: Architectural, Historical, Group, Unique/Rarity, Materials



RPS No.: 227 NIAH No.: N/A Structure: Quay **Date:** 1840-1860 In use as: Dock Additional Use: N/A Historical Use: Quay Rating: Regional

Name: Scarriff Dock **NGR:** 164434 ; 184005 Area: Tuamgraney Map: Volume 2 **Townland:** Drewsborough Map reference: I5

Summary description: "Cut-stone quay wall, c.1850 with castiron bollards and crane; renovated c.1985" (NIAH 28:5). Cutstone quay limestone wall displaying rough tooling and pointed with concrete kerbstones still largely visible. Three limestone mooring posts with tapered bases and rough tooling also in situ. Modern cast-iron moorings bolted to quay edge. Mooring pontoon to north end of quay. Nine cast concrete jetties with timber walkways separated from stone quay wall. Iron crane to quayside, walkway largely paved and area is landscaped with benches and parking area. Waterways Ireland building to south end of original quay. Restored 2004. Categories of special interest: Architectural, Social, Technical



RPS No.: 500 NIAH No.: N/A Structure: Store **Date:** 1840-1860 In use as: Store Additional Use: N/A Historical Use: Workhouse Store Rating: Local

Name: The Store NGR: 163969 : 183929 Area: Tuamgraney Map: Volume 2 Map reference: I5 **Townland:** Drewsborough

Summary description: One-and-a-half-storey, three-bay gabled store c.1850 associated with the former Scarriff Union Workhouse, which was demolished in the 20th century. Categories of special interest: Historical, Design, Materials.



RPS No.: 501 NIAH No.: N/A Structure: Mortuary **Date:** 1840-1860 In use as: Not in use Additional Use: N/A Historical Use: Mortuary

Rating: Local

Name: The Coffin House NGR: 163996 : 183965 Area: Tuamgraney Map: Volume 2 **Townland:** Drewsborough Map reference: I5

Summary description: Single-storey single-bay stone ruin of old coffin house or mortuary associated with the Scarriff Union Workhouse c.1850.

Categories of special interest: Historical, Design, Materials



RPS No.: 355 NIAH No.: 20402812 Structure: Gate Lodge Townland: Raheen **Date:** 1800-1840 In use as: Residence Additional Use: N/A Historical Use: Gate Lodge

Rating: Regional

Name: Raheen Lodge NGR: 165813 ; 182251 Map: Volume 2 Area: Tuamgraney Map reference: I8 Summary description: Detached single-bay single-storey

limestone ashlar gate lodge, c.1820, on a polygonal plan; renovated and extended to rear, c.1985, comprising two-bay twostorey return with advanced open porch added to front. Moulded limestone ashlar piers with rubble stone-built curved walls having crenellations and cast-iron gates.

Categories of special interest: Architectural, Unique/Rarity, Detail/Design, Setting



RPS No.: 332 NIAH No.: 20402819 Structure: Burial Ground **Date:** 1845-1852

Name: Famine Memorial Park **NGR:** 162697 ; 182644 Area: Tuamgranev Map: Volume 2 Townland: Callahy Map reference: I5

In use as: Public Amenity Additional Use: N/A Summary description: Scarriff Union Workhouse Burial Ground, used 1845-1852, with various cut-stone grave markers; now in use as famine memorial park. Freestanding circular millstone, c.1865; inscribed plaque added, 1995. Freestanding east-iron soup pot, c.1840.

Historical Use: Burial

Categories of special interest: Historical, Group, Setting

Ground Rating: Local



RPS No.: 254 NIAH No.: N/A Structure: Cross-slabs Townland: Tuamgraney Date: Medieval In use as: Grave Markers Additional Use: N/A

Historical Use: Grave

Markers Rating: Regional Name: Tuamgraney Cross-slabs **NGR:** 163732 ; 182956 Area: Tuamgraney Map: Volume 2 Map reference: I5

Summary description: Two recumbent medieval stone grave

markers in Church of Ireland graveyard at the rear of the

Heritage Centre, Tuamgraney.

Categories of special interest: Architectural, Streetscape/Setting



RPS No.: 293 NIAH No.: 20402810 Structure: Towerhouse

Name: O'Grady's Towerhouse **NGR:** 163717 ; 183005 Map: Volume 2 Area: Tuamgraney Map reference: I5 **Townland:** Tuamgraney

Date: 1500-1600 In use as: Not in use Additional Use: N/A Historical Use:

Summary description: Freestanding single-bay three-storey irregular coursed stone-built medieval towerhouse, c.1550, on an orthogonal plan with base batter, two-bay side elevations machicolation and originally having battlemented roof parapet Recorded Monument CL028-058003.

Residence Rating: National Archaeological Feature, Materials

Categories of special interest: Architectural, Historical, Group



RPS No.: 137 NIAH No.: N/A Structure: House **Date:** 1770-1780 In use as: Residence Additional Use: N/A Historical Use: Residence Rating: Regional

Name: Ballyvannan House NGR: 162459 ; 182050 Area: Tuamgraney Map: Volume 2 Townland: Ballyvannan Map reference: I8

Summary description: Detached L-shaped two-storey hippedoof house, built c.1775 with central fanlit front door.

Outbuildings and coach-house to side.

Categories of special interest: Architectural, Detail/Design



RPS No.: 651 NIAH No.: N/A Structure: Limekiln Date: 1890-1910 In use as: Not in use Additional Use: N/A Historical Use: Limekiln

Rating: Regional

Name: Limekiln **NGR:** 163815 ; 182902 Map: Volume 2 Area: Tuamgraney Townland: Ballyquin Map reference: I5

Summary description: Single-bay detached single-storey stonebuilt limekiln, c.1900 with brick fire-box and flue. Sloped delivery passage to rear level with top. Recently conserved and pointed. This is a fine example of a small industrial limekiln used during the 18th/19th centuries to produce lime by burning limestone for the agricultural and construction industries. Restored 2013.



RPS No.: 091 NIAH No.: N/A Structure: House **Date:** 1920-1940 In use as: Residence Additional Use: N/A Historical Use: Residence Rating: Regional

Name: Drewsborough House **NGR:** 163496 ; 183456 Map: Volume 2 Area: Tuamgranev **Townland:** Drewsborough Map reference: I5

Categories of special interest: Cultural, Technical, Design

Summary description: Early 20th century architect-designed house, c.1930, on the grounds of an earlier 18th century house. Comprised of a detached two-storey three-bay house with numerous architectural features of note e.g. pedimented stone doorcase, cut-stone sills, timber sash windows. Former home of Edna O'Brien, author.

Categories of special interest: Architectural, Detail/Design, Personality Association



RPS No.: 655 NIAH No.: N/A Structure: House **Date:** 1910-1930 In use as: Residence Additional Use: N/A Historical Use: Residence

Rating: Local

Name: Ballyquin House NGR: 164745 ; 182529 Map: Volume 2 Area: Tuamgraney Map reference: I5 **Fownland:** Ballyquin

Summary description: Detached three-bay two-storey slated hipped roof house, with pitched portico over main central door. Rear return.



Tubber Area

NIAH No.: N/A Structure: Towerhouse In use as: Not in use Additional Use: N/A Historical Use: Medieval Residence

Rating: Regional

RPS No.: 265

Name: Moyhree Castle NGR: 137861 ; 190261 Area: Tubber Map: Volume 2 Map reference: I4 Townland: Moyhree

Summary description: Detached ruin of an almost perfect Date: 15th-16th Century O'Brien four-storey towerhouse, vaulted over ground and second floors, within bawn containing round corner turrets. Recorded Monument CL018-012.

Categories of special interest: Architectural, Detail/Design,

Materials, Setting



RPS No.: 165 NIAH No.: 20401805 Structure: Church Date: 1840-1860 In use as: Church Additional Use: N/A Rating: Regional

Name: St. Michael's Church NGR: 139982 ; 193577 Area: Tubber Map: Volume 2 Townland: Creggauny-Cahill Map reference: I4

Summary description: Detached single-bay double-height gable-fronted single-cell Catholic Church, c.1850, with bellcote over gable, single-bay single-storey flat-roofed projecting porch Historical Use: Church to front, four-bay side elevations and two-bay two-storey sacristy to rear; re-roofed and partly re-fenestrated, c.1985. Categories of special interest: Architectural, Interior



RPS No.: 244 NIAH No.: N/A Structure: Church Date: Early Christian and Medieval In use as: Not in use

Additional Use: N/A

Rating: Local

Name: Kilkeedy Old Church NGR: 137204 : 194604 Map: Volume 2 Area: Tubber Townland: Kilkeedy Map reference: I4

Summary description: Early Christian and Medieval ruined parish church. Recorded Monument CL011-022.

Categories of special interest: Architectural,

Archaeological Historical Use: Church



RPS No.: 050 NIAH No.: 20401104 Structure: Shop and

House

Date: 1880-1900

In use as: Public

House Additional Use: N/A Historical Use:

Thatched Post Office Rating: Regional

NGR: 140253 ; 194289 Name: O'Grady's Area: Tubber Map: Volume 2 Townland: Carrowcraheen Map reference: I4

Summary description: Detached four-bay two-storey building, c.1890, originally two-bay two-storey thatched post office; renovated and extended to right, c.1940, with render pub front inserted to left ground floor having "twig" lettering; extended to right, c.1970, with two-bay single-storey annex added to left; e-fenestrated, c.1990; attached single-bay single-storey flatroofed garage, c.1970, to right.

Categories of special interest: Architectural, Group, Vernacular, Detail/Design



Tulla Area

RPS No.: 051 NIAH No.: 20402605 Structure: Schoolhouse **Date:** 1928-1930 In use as: Residence

Additional Use: N/A Historical Use:

National School Rating: Local

Name: Former National School NGR: 144690 ; 182949 Area: Tulla Map: Volume 2 Townland: Maghera Map reference: I7

Summary description: Detached four-bay single-storey national school dated 1929, on a T-shaped plan with two-bay gabled projection to centre having single-bay recessed end bays; now in residential use. Restored 2006.

Categories of special interest: Architectural, Design, Materials



RPS No.: 351 NIAH No.: N/A Structure: Gate Lodge Date: 1820-1830 In use as: Residence Additional Use: N/A Historical Use: Gate

Lodge Rating: Local

Name: Derrymore Gate Lodge NGR: 154793 ; 179168 Area: Tulla Map: Volume 2 Townland: Clogher Map reference: I8

Summary description: Former gate lodge, piers and walls. Detached three-bay single-storey classical design c.1820. Square plan with ornate Roman portico, restored 2001.

Categories of special interest: Architectural, Detail/Design,

Materials



RPS No.: 067 NIAH No.: 20406301 Structure: House **Date:** 1760-1780 In use as: Outbuildings Additional Use: N/A Historical Use: Residence Rating: Regional

Name: Derrymore House **NGR:** 155418 ; 179654 Map: Volume 2 Area: Tulla Townland: Clogher Map reference: I8

Summary description: Detached five-bay two-storey part-rubble stone-built farm building, c.1770, incorporating fabric of earlier building, c.1650, and originally servants' wing to larger house; renovated and extended to front, c.1965, comprising four-bay single-storey lean-to projecting bay with pair of open internal porches, main house demolished 1937. Detached sixteen-bay two-storey rubble stone-built outbuilding, c.1820, on a stepped plan with pair of segmental-headed carriageways, oculi to right first floor and single-bay single-storey crenellated connecting screen wall to left. Detached eight-bay two-storey coursed stonebuilt barrel-roofed outbuilding, c.1820, with segmental-headed integral carriageway; reroofed c.1976, to right and now derelict to left. Stables renovated 2008

Categories of special interest: Architectural, Group, Setting, Materials

NGR: 150970 ; 180453

Map: Volume 2



NIAH No.: N/A Structure: Towerhouse In use as: N/A Additional Use: N/A Historical Use: Medieval Residence

RPS No.: 282

Rating: Local

Map reference: I8 Townland: Garruragh Summary description: Detached ruin of former four-storey Date: 15th-16th Century McNamara towerhouse reduced to two-storeys during the 18th century and converted to dwelling house. Recorded Monument CL035-028.

Categories of special interest: Architectural, Detail/Design.

Materials, Setting

Name: Garruragh Castle

Area: Tulla



RPS No.: 065 NIAH No.: N/A Structure: House **Date:** 1780-1820 In use as: Residence Additional Use: N/A Historical Use: Residence

Rating: Regional

Name: Affick House NGR: 147142 ; 182229 Map: Volume 2 Area: Tulla Townland: Affick Map reference: I8

Summary description: Late 18th or early 19th century detached five-bay single-storey house with hipped roof and original plaster and windows. Remains of gate piers and outbuildings. The place of employment of "Biddy Earley".

Categories of special interest: Architectural, Detail/Design,

Vernacular



RPS No.: 671 Name: Kiltanon Gates and Gate **NGR:** 147022 ; 180823 NIAH No.: N/A Map: Volume 2 Structure: Gates Area: Tulla Map reference: I8 **Date:** 1770-1790 Townland: Kiltanon In use as: Gates and Summary description: Low ashlar limestone entrance walls with Piers original wrought-iron gate piers, railings and gates c.1780.

Historic, Setting

Materials, Setting

Additional Use: N/A

Historical Use: Gates

and Piers Rating: Regional

Rating: Local

Additional Use: N/A

Historical Use: Caves

Rating: Regional

Rating: Regional

Graveyard

Rating: Regional

NGR: 146332 ; 180656 RPS No.: 289 Name: Miltown/Ballymullen NIAH No.: N/A Map: Volume 2 Castle Structure: Area: Tulla Map reference: I8 Towerhouse Townland: Ballymullen

Date: 15th-16th Century Summary description: Remains of ruined McNamara four-In use as: Not in use storey towerhouse, vaulted over two floors. Built in two Additional Use: N/A sections, one of which collapsed in the 1980s. Recorded Historical Use: Monument CL035-005. Medieval Residence Categories of special interest: Architectural, Detail/Design,



Name: Toomeen Caves RPS No.: 331 NGR: 146448 : 180943 NIAH No.: N/A Area: Tulla Map: Volume 2 Structure: Caves Map reference: I8 Townland: Toomeen **Date:** Pre-historic Summary description: Series of underground caves and caverns In use as: Not in use

containing shallow river with remains of manmade steps and safety railings from 18th and 19th centuries.

Categories of special interest: Design, Materials, Technical,

Categories of special interest: Unique/Rarity, Setting, Historic



RPS No.: 127 Name: Knockjames Church NGR: 148150 ; 184327 Map: Volume 2 NIAH No.: 20402702 Area: Tulla Structure: Church Townland: Knockjames Map reference: I4 **Date:** 1840-1880 Summary description: Detached three-bay double-height In use as: Church gable-fronted Catholic Church, c.1860, with three-bay side Additional Use: N/A elevations and two-bay single-storey sacristy to left; renovated, Historical Use: Church c.1985.



RPS No.: 129 NGR: 144584 ; 182461 Name: Maghera Church NIAH No.: 20402604 Area: Tulla Map: Volume 2 Structure: Church Townland: Maghera Map reference: I7 **Date:** 1920-1930 Summary description: Detached single-bay double-height gable-

In use as: Church fronted single-cell Catholic Church, c.1925, retaining original Additional Use: N/A aspect with bellcote over gable, stepped buttresses, five-bay side Historical Use: Church elevations having single-bay single-storey projecting sacristy to Rating: Regional right and half-octagonal apse to rear.

Categories of special interest: Architectural, Design, Materials

Categories of special interest: Historical, Streetscape/Setting

Categories of special interest: Architectural, Interior, Design



RPS No.: 178 Name: Graveyard, Kilkishen Road NGR: 148754 ; 179810 NIAH No.: 20300715 Area: Tulla Map: Volume 2 Map reference: I8 **Structure:** Graveyard Townland: Tulla **Date:** 1810-1814 Summary description: Graveyard to former Church In use as: Graveyard Ireland Church, built 1812, with various cut-stone grave Additional Use: N/A markers and mausolea, c.1800-1995; church demolished. Cut-Historical Use: stone diagonal piers with cast-iron gates.



RPS No.: 071 NIAH No.: 20403517 Structure: House **Date:** 1870-1880 In use as: Residence Additional Use: N/A Historical Use: Residence Rating: Regional

Name: Tyredagh Spa House **NGR:** 148856 ; 175679 Area: Tulla Map: Volume 2 **Townland:** Ballyblood Map reference: I8

Summary description: Detached three-bay single-storey house with dormer attic, built c.1879, with single-bay gabled projecting entral bay to centre; renovated and extended to right, c.1990. comprising single-bay single-storey gable-fronted projection with dormer attic having lean-to open porch to left side elevation; attached four-bay single-storey outbuilding to left.

Categories of special interest: Architectural, Setting, Materials



RPS No.: 477 NIAH No.: 20300706 Structure: House **Date:** 1840-1880 In use as: Residence Additional Use: N/A Historical Use: Residence Rating: Regional

Name: Tulla House **NGR:** 149135 ; 179670 Area: Tulla Map: Volume 2 Townland: Tulla Map reference: I8

Summary description: Detached three-bay single-storey house with dormer attic, c.1860, possibly originally a presbytery on an L-shaped plan with elliptical-headed door opening to centre having timber panelled pilaster doorcase, tripartite window openings to ground floor, bipartite window openings to rear elevation and single-bay two-storey return to rear; renovated, c.1995, with dormer attic added. Cut-stone piers with moulded pyramidal capping.

Categories of special interest: Architectural, Interior, Materials



RPS No.: 473 NIAH No.: 20300711 Structure: House and Townland: Tulla Shop

Date: 1880-1900 In use as: Residence Additional Use: N/A

and Shop Rating: Regional

Name: House and Shop **NGR:** 149130 ; 179798 Map: Volume 2 Area: Tulla Map reference: I8

Summary description: Detached three-bay two-storey house, c.1890, with timber pilaster shopfront to left ground floor having consoles, moulded cornice, 'twig' lettering and façade enrichments over including string course, moulded architraves Historical Use: House to openings with vermiculated keystones and panels and paired fluted pilasters; renovated and extended to rear, c.1985, comprising single-bay two-storey flat-roofed return.

Categories of special interest: Architectural, Vernacular, Detail/Design, Streetscape/Setting



RPS No.: 472 NIAH No.: 20300701 Structure: Market House

Date: 1841-1845 In use as: Public Library

Additional Use: N/A Historical Use: Market

House

Rating: Regional

Name: Branch Library **NGR:** 149127 ; 179839 Area: Tulla Map: Volume 2 Townland: Tulla Map reference: I8

Summary description: Detached three-bay single-storey cutstone built market house, dated c.1843, with elliptical-headed openings having cut-stone voussoirs and gablet over central pay; renovated and extended to right, c.1990, comprising ingle-bay single-storey flat-roofed recessed end bay accommodate use as library.

Categories of special interest: Architectural, Detail/Design,

Streetscape/Setting



RPS No.: 120 NIAH No.: N/A Structure: Convent **Date:** 1883

In use as: Community Centre

Additional Use: N/A Historical Use:

Convent Rating: Regional Name: Cnoc na Gaoithe **NGR:** 149080 ; 179723 Area: Tulla Map: Volume 2 Townland: Tulla Map reference: I8

Summary description: Detached seven-bay two-storey slated gable roof convent with four central chimneys. Small glazed extension to front. Segmental window heads and matching door nead. Plaque over entrance door 1883. Former Convent of Mercy House now 'Cnoc na Gaoithe' - the Tulla Comhaltas Cultural



RPS No.: 474 NIAH No.: 20300704 Structure: Market House **Date:** 1760-1780

In use as: Shop and House

Additional Use: N/A Historical Use: Royal Irish Constabulary

Barracks Rating: Regional Name: Market House NGR: 149154 ; 179771 Area: Tulla Map: Volume 2 Map reference: I8 Townland: Tulla

Summary description: Terraced four-bay two-storey building, c.1770, originally a market house with round-headed openings to ground floor having cut-stone voussoirs, consoled keystones and anlights to left; in use as Royal Irish Constabulary Barracks 1919; renovated, c.1990.

Categories of special interest: Architectural, Streetscape/Setting



RPS No.: 475 NIAH No.: 20300723 Structure: Stable Complex

Date: 1800-1840 In use as: Artist's Workshops

Additional Use: N/A Historical Use: Stable Complex

Rating: Regional

Name: Stable Complex **NGR:** 148691 ; 179797 Map: Volume 2 Area: Tulla Townland: Tulla Map reference: I8

Summary description: Detached eight-bay single-storey coursed cut-stone built stable complex, c.1820 on a U-shaped plan with six-bay recessed central block having elliptical-headed carriageways with cut-stone voussoirs and single-bay projecting end bays having entral bays to side elevations; restored 2007 and opened as artist's workshops.

Categories of special interest: Architectural, Group, Design



RPS No.: 479 NIAH No.: N/A Structure: Gates Date: c.1740 In use as: Gates Additional Use: N/A Historical Use: Gates Rating: Regional

NGR: 145059 ; 180547 Name: Newgrove Gates Area: Tulla Map: Volume 2 Map reference: I7 **Townland:** Newgrove

Summary description: Ashlar limestone octagonal gate piers and entrance wall to former Newgrove House, Tulla, with original wrought-iron gates and railings.

Categories of special interest: Architectural, Detail/Design,

Fechnical



RPS No.: 476 NIAH No.: 20300712 Structure: Courthouse Townland: Tulla **Date:** 1836-1840 In use as: Community Centre

Additional Use: N/A Historical Use: Courthouse Rating: Regional

Name: The Courthouse **NGR:** 149039 ; 179875 Map: Volume 2 Area: Tulla Map reference: I8

Summary description: Detached five-bay two-storey coursed cut-stone courthouse, dated 1838, with three-bay double-height recessed central block having round-headed window openings, pedimented clock to parapet to centre, single-bay two-storey advanced entral bays with square-headed door openings having recessed panels over, three-bay side elevations and two-bay single-storey lean-to return to rear; partly re-fenestrated, c.1990. Categories of special interest: Architectural, Streetscape/Setting,

Materials



RPS No.: 634 NIAH No.: 20403525 Structure: House **Date:** 1840-1890 In use as: Residence Additional Use: N/A Historical Use: Residence Rating: Regional

Name: Cloonteen House NGR: 147451 ; 179181 Map: Volume 2 Area: Tulla Map reference: I8 Townland: Cloonteen

Summary description: Detached four-bay single-and-two-storey nouse with dormer attic, built c.1845. Comprises two-bay twostorey block with two-bay single-storey wing with dormer attic. Detached multi-bay single-storey rubble stone built outbuildings c.1875. Detached three-bay single-storey lodge



RPS No.: 599 14
NIAH No.: N/A
Structure: House
Date: 1770-1790
In use as: Residence
Additional Use: N/A

Name: Nixon's Cottage
Area: Tulla
Map: Volume 2
Map reference: 18
Summary description: Three-bay two-storey formally designed house, built c.1782. Single-bay lean-to extension to the rear.
Largely unaltered and in almost original condition since 1782.

Historical Use:

Historical Use: Workhouse Wall Rating: Regional

Residence Rating: Regional



RPS No.: 575	Name: Boundary Walls of former NGR: 150333; 180000			
NIAH No.: N/A	Tulla Workhouse	Map: Volume 2		
Structure: Workhouse	Area: Tulla	Map reference: I8		
Wall	Townland: Garruragh	_		
Date: 1840-1860	Summary description: Coursed	limestone wall, cappings and		
In use as: Field	gate-piers of old workhouse (demolished).			
	Categories of special interest: Architectural, Detail/Design			
Additional Use: N/A				

Categories of special interest: Architectural, Detail/Design



RPS No.: 539	Name: St. Mochulla's Church NGR: 149271; 179854			
NIAH No.: N/A	Area: Tulla	lla Map: Volume 2		
Structure: Church	Townland: Tulla Map reference: I8			
Date: 1706	Summary description: Detached	d stone former Church of		
	Ireland church with chancel arch			
A 7 70.00 7 TT	funerary monuments; repaired 2	•		
	CL035-022.			
Historical Use: Church Categories of special interest: Architectural, Detail/Design				
Rating: Regional				



-

 $^{^{\}rm 14}$ RPS 599-Nixon's Cottage is subject to proposed modification

Whitegate Area

RPS No.: 069
NIAH No.: 20402158
Structure: House
Date: 1870-1890
In use as: Residence
Additional Use: N/A
Historical Use: Royal
Irish Constabulary
Barracks

Rating: Regional

Name: Furnace
Area: Whitegate
Townland: Gweeneeny

NGR: 174819; 188341
Map: Volume 2
Map reference: I5

Summary description: Detached three-bay two-storey rubble stone-built Royal Irish Constabulary Barracks, c.1880, retaining original aspect with round-headed door opening to centre; now in residential use. Cut-stone circular piers with moulded capping

Categories of special interest: Architectural, Detail/Design,

Materials



RPS No.: 176 NIAH No.: 20402151 Structure: Church Date: 1870-1880 In use as: Commerical Additional Use: N/A Historical Use: Church Rating: Regional

Name: Whitegate Furniture
Area: Whitegate
Townland: Whitegate

NGR: 174958; 188927
Map: Volume 2
Map reference: I5

Summary description: Detached single-bay double-height gable-fronted single-cell Catholic Church, c.1875, with four-bay side elevations, bellcote over rear gable and single-bay single-storey lean-to sacristy to rear; deconsecrated and extended to left, c.1970, comprising single-bay double-height gable-fronted replica with six-bay side elevations to accommodate use as factory.

Categories of special interest: Architectural, Interior, Setting



RPS No.: 070 NIAH No.: 20402157 Structure: House Date: 1800-1840 In use as: Residence Additional Use: N/A Historical Use: Residence

Rating: Regional

Name: Meelick House
Area: Whitegate
Townland: Meelick

NGR: 175317; 187396
Map: Volume 2
Map reference: I5

Summary description: Detached five-bay two-storey house c.1820, with limestone plaster doorcase to center having entablature and render, giant pilasters to façade; reroofed, c.1925; reroofed and renovated, c.1970. Detached single-bay single-storey gable-fronted rubble stone-built outbuilding on an L-shaped plan with round-headed opening; renovated, c.1970. Cut-stone piers with stile. Restored 2004.

Categories of special interest: Architectural, Artistic



RPS No.: 520 NIAH No.: N/A Structure: House Date: 1770-1780 In use as: Residence Additional Use: N/A Historical Use:

Residence Rating: Regional Name: Williamstadt House
Area: Whitegate
Townland: Williamstadt

NGR: 177083; 188331
Map: Volume 2
Map reference: I5

Summary description: Three-bay two-storey hip-roofed house

with two-storey return. Dated 1774, restored c.2004.

Categories of special interest: Design, Architectural, Setting



RPS No.: 426 NIAH No.: N/A Structure: Post Box Date: 1921-1945 In use as: Post Box Additional Use: N/A Historical Use: Post

Rating: Regional

Name: Post Box
Area: Whitegate
Townland: Whitegate

NGR: 174881; 188385
Map: Volume 2
Map reference: I5

Summary description: Wall-mounted post box with raised cast-iron lettering Post Box to letter opening. Door has raised

circle with letters SE with a harp above.

Categories of special interest: Architectural, Detail/Design,

Technical



RPS No.: 350 NIAH No.: N/A Structure: Pier Date: 1820-1840 In use as: Pier Additional Use: N/A Historical Use: Pier Rating: Regional Name: Williamstown Harbour
Area: Whitegate
NGR: 178185; 188416
Map: Volume 2
Map reference: 15

Summary description: "The Harbour at Williamstown was constructed by the Inland Steam Company c. 1829. The pier is constructed of square rubble limestone and crenellations have been added to its eastern end. The company also constructed a hotel to the west of the harbour which closed in the 1860s when the steamers ceased to use the Shannon". The inner harbour was substantially altered and enlarged in the 1970s. Very little if any original material survives from this period. Late 19th century pier built after original harbour is still intact. Built of squared rubble limestone. Pointing has eroded away some kerbstones at west end of pier but still visible otherwise. Masked by later concrete repairs. Parapet wall of rubble stone to east end with later mass concrete extension of wall to southeast side of pier and later mass concrete crenellations. Two floating pontoons to north west side of pier walkway covered in grass to west end and largely graveled to east end. No steps visible to main pier. Steps still intact at west end of pier. Corrugated iron boathouse at entrance to harbour possibly that which is shown on the 1920s OS map.





COMHAIRLE | CLARE
CONTAE AN CHLÁIR | COUNTY COUNCIL

Áras Contae an Chláir New Road, Ennis County Clare V95 DXP2 www.clarecoco.ie