Revised: 5 August 2020

Modelled distributions and conservation priorities of wild sorghums (*Sorghum* Moench)

Harry Myrans¹ | Maria V. Diaz² | Colin K. Khoury^{2,3,4} | Daniel Carver^{4,5} | Robert J. Henry⁶ | Roslyn Gleadow^{1,6}

¹School of Biological Sciences, Monash University, Clayton, Vic., Australia ²International Center for Tropical

Agriculture (CIAT), Cali, Colombia ³Department of Biology, Saint Louis University, St. Louis, MO, USA

⁴National Laboratory for Genetic Resources Preservation, United States Department of Agriculture, Agricultural Research Service, Fort Collins, CO, USA

⁵Natural Resource Ecology Laboratory, Colorado State University, Fort Collins, CO, USA

⁶Queensland Alliance for Agriculture and Food Innovation, The University of Queensland, St. Lucia, Qld, Australia

Correspondence

Harry Myrans, School of Biological Sciences, Monash University, Wellington Rd, Clayton, Vic., Australia. Email: harry.myrans@monash.edu

Funding information

Centro Internacional de Agricultura Tropical; Australian Research Council, Grant/Award Number: DP180101011

Abstract

Aim: To fill knowledge gaps regarding the distributions, ecogeographic niches and conservation status of sorghum's wild relatives (*Sorghum* Moench).

Location: The study covered the potential native ranges of wild *Sorghum* taxa worldwide, including Australia, New Guinea, Asia, Africa and Central America.

Methods: We modelled the distributions of 23 wild *Sorghum* taxa, characterized their ecogeographic niches, assessed their conservation status both ex situ and in situ and performed preliminary threat assessments.

Results: Three taxa were categorized as "high priority" for further conservation based on their ex situ and in situ assessments, with a further 19 as "medium priority" and only one as "low priority". The preliminary threat assessment indicated that 12 taxa may be Endangered, four Vulnerable and four Near Threatened. The taxa fill a wide range of climatic niches, both across and within taxa, including temperatures and precipitation.

Main conclusions: Taxon richness hotspots, especially in northern Australia, represent hotspots for conservation action, including further seed collection and habitat protection, with *Sorghum macrospermum* E. D. Garber being the highest priority for increased in situ protection. Outside Australia, *Sorghum propinquum* (Kunth) Hitchc. stands out for further ex situ conservation, especially given its close relationship to the crop.

KEYWORDS

biodiversity conservation, crop wild relatives, food security, plant genetic resources, sorghum, species distribution modelling

1 | INTRODUCTION

1.1 | Crop wild relatives

Crop wild relatives (CWR) are the close genetic relatives of domesticated crops, including their progenitors. In addition to providing unique ecosystem functions and biotic interactions in their native environments, CWR represent key sources of genetic material for introduction into crop lines through plant breeding. The use of CWR by agricultural scientists has become regular practice since the 1940s (Meilleur & Hodgkin, 2004), and has contributed to the development of new lines of many globally important crops (Dempewolf et al., 2017; Hajjar & Hodgkin, 2007). Recently, CWR have been included in the tools used to increase the range of conditions in which

This is an open access article under the terms of the Creative Commons Attribution License, which permits use, distribution and reproduction in any medium, provided the original work is properly cited.

 $\ensuremath{\mathbb C}$ 2020 The Authors. Diversity and Distributions published by John Wiley & Sons Ltd.

Diversity and Distributions

crops can be grown, as well as bolstering adaptability to changing climatic conditions and pathogens (Dempewolf et al., 2017). The importance of these plants for future crop development is highlighted by their specific inclusion as conservation priorities in the Convention on Biological Diversity's Aichi Biodiversity Target 13 and the United Nations' Sustainable Development Goals (Target 2.5; United Nations, 2019); and the Convention on Biological Diversity's Aichi Biodiversity Targets (Target 13; CBD, 2019), Global Strategy for Plant Conservation (GSPC; CBD, 2010) and upcoming Post-2020 Biodiversity Framework (CBD, 2020).

Despite their current and potential value, many CWR are threatened by habitat loss and degradation (Fischer & Lindenmayer, 2007; Kell et al., 2011), invasive species (Díaz et al., 2006; Ford-Lloyd et al., 2011) and climate change (Jarvis, Lane, et al., 2008). A variety of CWR conservation efforts are forming a response (Khoury, Greene, et al., 2019), both ex situ (in botanic gardens and seed banks) and in situ (in protected areas). A lack of representativeness of species and their intraspecific diversity has been recognized in genebanks (Castañeda-Álvarez et al., 2016) and in protected areas (Heywood et al., 2007; Khoury, Amariles, Soto, Diaz, Sotelo, Sosa, Ramírez-Villegas, Achicanoy, Velásquez-Tibatá, et al., 2019; Maxted et al., 2013).

1.2 | Domesticated sorghum

Here, we refer to domesticated sorghum as the many varieties of the species Sorghum bicolor (L.) Moench, including the cultivated varieties of the crop's progenitor, S. bicolor subsp. verticilliflorum (Steud.) de Wet ex Wiersema & J. Dahlb. (also known as Sorghum arundinaceum [Desv.] Stapf). Sorghum was domesticated in eastern Africa around 5,000 years ago as a source of grain for human consumption (Fuller & Stevens, 2018). Today, it is grown on every inhabited continent and is the fifth-most important cereal crop globally in terms of tons produced (FAO, 2019). Its predominant use remains human consumption, especially as a grain in sub-Saharan Africa, with its ability to grow without fertilizer being advantageous in subsistence systems (Hadebe et al., 2017). There is also widespread use of sorghum in the production of syrup and alcoholic beverages, and a growing market for gluten-free products (Aruna & Visarada, 2019). In developed countries, its major use is as animal feed, with pigs and chickens fed on the grain and cattle fed on the stem and leaves (Ronda et al., 2019). Sorghum is also grown for bioethanol production, with yield per hectare generally equalling that of maize and exceeding it under dry conditions (Putnam et al., 1991). One of sorghum's most notable agronomic traits is its superior drought and heat tolerance compared with other cereals (Dai, 2013; Hadebe et al., 2017; Rosenow & Clark, 1981).

Like many domesticated crops, sorghum exhibits genetic uniformity as a result of intensive selection for traits such as drought resistance and yield (Doebley et al., 2006). Sorghum diversification breeding with CWR has not advanced as far as in other major cereal crops, in part due to incompatibility constraints (Hodnett et al., 2005). Fortunately, the introgression of traits from CWR into sorghum has recently become more achievable with the advent of *S. bicolor* lines, which do not arrest the growth of pollen tubes of other species (Kuhlman et al., 2010). Hybrids have since been made by crossing *S. bicolor* with *Sorghum macrospermum* E. D. Garber (Kuhlman et al., 2010), and also with sugarcane (*Saccharum* L.) spp. (Hodnett et al., 2010). Genetic modification research in sorghum has also advanced due to the development of new transformation techniques with success rates of up to 20.7% (Liu & Godwin, 2012), compared with just 0.286% in the first published attempts (Casas et al., 1993). This progress potentially allows a greater use of wild *Sorghum* Moench (and other genera), which cannot be crossed with the crop using conventional techniques.

1.3 | Sorghum's wild relatives

The genus Sorghum is currently considered to contain 22 wild taxa, whose collective range extends from Australia to the Pacific Islands, Southeast, East and South Asia, Central America and much of sub-Saharan Africa (Table 1). Seventeen wild taxa are native to Australia, with 13 being endemic, even though the crop itself was domesticated in Africa (Dillon, Shapter et al., 2007). Despite having a negligible contribution to the domestication of globally important crops (Khoury et al., 2016), Australia's proximity to Asia and the Pacific Islands has engendered a surprising diversity of CWR, including those of sorghum, bananas and rice (Norton et al., 2017). The majority of Australian Sorghum taxa are located in the northern, monsoonal region of the country (Andrew & Mott, 1983; Lazarides et al., 1991), mainly occurring in the Northern Territory, Western Australia and Queensland. Sorghum trichocladum (Rupr. ex Hack.) Kuntze is the only species native to the Americas, with a distribution between southern Mexico and Honduras. The five remaining taxa are distributed across Africa and Asia, including the two taxa most closely related to domesticated sorghum-S. bicolor subsp. verticilliflorum and Sorghum propinguum (Kunth) Hitchc.-which respectively have broad distributions across sub-Saharan Africa and eastern Asia.

Most wild *Sorghum* taxa are able to adapt to a range of edaphic conditions and collectively cover a broad range of habitats, including rocky slopes, sand dunes, grasslands and forests (Lazarides et al., 1991). This suggests that the CWR might contain high levels of genetic variation across populations.

Various traits of sorghum's CWR have already been identified as potentially useful for introduction into *S. bicolor*, including resistance to pests such as sorghum shoot fly and spotted stem borer (Kamala et al., 2009; Venkateswaran, 2003), resistance to sorghum downy mildew (Kamala et al., 2002) and low cyanogenic glucoside concentrations (Cowan et al., 2020; Table 2). There is interest in expanding sorghum's environmental tolerance, especially tolerance to colder climates (Fiedler et al., 2016; Yu & Tuinstra, 2001), which could potentially be achieved through the use of CWR from colder environments such as *Sorghum leiocladum* (Hack.) C. E. Hubb. Wild *Sorghum* taxa native to the Katherine Region in northern Australia TABLE 1 Wild Sorghum Moench taxa and their subgenera, gene pool classifications, longevity, ranges and conservation designations

		0 .0	•	U U	
Taxon	Subgenus	Gene pool ^a	Longevity	Native range	Conservation designation ^b
Cleistachne sorghoides Benth.	N/A	3	Annual	Eastern Africa and India	N/A
Sorghum amplum Lazarides	Stiposorghum	3	Annual	Western Australia	N/A
Sorghum angustum S. T. Blake	Stiposorghum	3	Annual	Northeast Queensland, Australia	RL–Least Concern
Sorghum bicolor (L.) Moench subsp. verticilliflorum (Steud.) de Wet ex Wiersema & J. Dahlb.	Eusorghum	1	Annual	Africa	N/A
Sorghum brachypodum Lazarides	Stiposorghum	3	Annual	Kakadu National Park, Australia	ALA-Least Concern
Sorghum bulbosum Lazarides	Stiposorghum	3	Annual	Northern Australia	ALA-Least Concern
Sorghum ecarinatum Lazarides	Stiposorghum	3	Annual	Northern Australia	ALA-Least Concern
Sorghum exstans Lazarides	Stiposorghum	3	Annual	Northern Territory, Australia	ALA-Least Concern
Sorghum grande Lazarides	Parasorghum	3	Perennial	Northern Australia	ALA-data deficient
Sorghum interjectum Lazarides	Stiposorghum	3	Annual/ Perennial	Northern Australia	RL–Least Concern
Sorghum intrans F. Muell. ex Benth.	Stiposorghum	3	Annual	Northern Territory, Australia	ALA–Least Concern
Sorghum laxiflorum F. M. Bailey	Heterosorghum	3	Annual	Northern Australia and Papua New Guinea	ALA—Least Concern
Sorghum leiocladum (Hack.) C. E. Hubb.	Parasorghum	3	Perennial	Eastern Australia	ALA—Least Concern (NT), Endangered (VIC)
Sorghum macrospermum E. D. Garber	Chaetosorghum	3	Annual	Northern Territory, Australia	ALA-Near Threatened
Sorghum matarankense E. D. Garber & Snyder	Parasorghum	3	Annual	Northern Territory, Australia	ALA–Least Concern
Sorghum nitidum (Vahl) Pers.	Parasorghum	3	Perennial	Queensland (Australia), New Guinea, Southeast Asia, and the Indian subcontinent	N/A
Sorghum plumosum (R. Br.) P. Beauv.	Stiposorghum	3	Perennial	Northern Australia and Indonesia	ALA-Least Concern
Sorghum propinquum (Kunth) Hitchc.	Eusorghum	1	Perennial	Southern India, Sri Lanka, southern China, Taiwan, and Southeast Asia	N/A
Sorghum purpureosericeum (Hochst. ex A. Rich.) Schweinf. & Asch.	Parasorghum	3	Annual	India, the Sahel, and east and west tropical Africa	RL–Least Concern

3

Diversity and Distributions

TABLE 1 (Continued)

Taxon	Subgenus	Gene pool ^a	Longevity	Native range	Conservation designation ^b
Sorghum stipoideum (Ewart & Jean White) C. A. Gardner & C. E. Hubb.	Stiposorghum	3	Annual	Northern Australia	RL–Least Concern
Sorghum timorense (Kunth) Büse	Parasorghum	3	Annual	Northern Australia and Timor	ALA-Least Concern
Sorghum trichocladum (Rupr. ex Hack.) Kuntze	Parasorghum	3	Perennial	Central America	N/A
Sorghum versicolor Andersson	Parasorghum	3	Annual	Eastern and southern Africa	N/A

^a Gene pool classifications of sorghum's CWR according to GRIN-Global (USDA ARS NPGS, 2020).

^bConservation designations as per the IUCN Red List of Threatened Taxon according to the IUCN (RL; IUCN, 2019b) or the Atlas of Living Australia (ALA; Atlas of Living Australia, 2019).

TABLE 2Published potential (P) and confirmed (C) uses ofSorghum Moench CWR in crop improvement

Trait	Таха
Resistance to sorghum shoot fly (P)	Parasorghum, Stiposorghum, S. macrospermum and S. laxiflorum (Kamala et al., 2009; Venkateswaran, 2003)
Resistance to spotted stem borer (P)	Parasorghum and Stiposorghum (Venkateswaran, 2003)
Resistance to egg laying by sorghum midges (P)	S. angustum, S. amplum and S. bulbosum (Sharma & Franzmann, 2001)
Resistance to sorghum downy mildew (P)	Parasorghum, Stiposorghum, S. macrospermum and S. laxiflorum (Kamala et al., 2002)
Lowered cyanogenic glucoside concentrations (P)	Parasorghum, Stiposorghum, S. macrospermum and S. laxiflorum (Cowan et al., 2020)
Yield (C)	S. bicolor subsp. verticilliflorum and S. propinquum (Jordan et al., 2004; Wooten, 2001)
Perennialism (C)	S. halepense (Cox et al., 2002; Dweikat, 2005)
Height (C)	S. propinquum (Wooten, 2001)
Early seed development (C)	S. propinquum (Wooten, 2001)

have also historically been used as food sources by Dagoman people (Arndt, 1961), showing that they are already palatable and may even show promise as new crops themselves. Unfortunately, much about the life history and conservation status of sorghum's wild relatives has not yet been documented (Ananda et al., 2020).

This study aims to provide a further understanding of the ecogeographic adaptations, distributions and conservation status of wild sorghums. To do this, we characterized the climatic and topographic niches of wild *Sorghum* taxa, calculated species distribution models using occurrence information combined with climatic and topographic data, used these models to assess the current conservation of wild *Sorghum* taxa both ex situ and in situ and conducted preliminary threat assessments for the taxa.

2 | METHODS

2.1 | Study taxa

In this paper, we analysed the distribution and conservation status of all 22 known wild taxa of the genus Sorghum as listed by USDA ARS NPGS (2020; Table 1). Landraces of domesticated sorghum, referred to as "wild" by some authors (Mace et al., 2013), were not included. Cleistachne sorghoides Benth. was included as part of the genus in this study due to molecular evidence placing it within the Sorghum clade (Dillon, Lawrence, et al., 2007; Liu et al., 2014; Sun et al., 1994), despite its nomenclature not yet reflecting this evidence (Table 1). The study included wild individuals of S. bicolor subsp. verticilliflorum, but not the domesticated subspecies of S. bicolor or S. bicolor hybrids: Sorghum halepense (L.) Pers., Sorghum \times almum Parodi and S. bicolor nothosubsp. drummondii (Steud.) de Wet ex Davidse, all of which were produced through hybridization of domesticated sorghum with wild taxa. Sorghum halepense is commonly found beyond its native range and is considered a noxious weed in many regions (Holm et al., 1977), compounding its lack of suitability for this study.

Sorghum bicolor subsp. verticilliflorum and S. propinquum are considered part of sorghum's primary gene pool, with all other taxa being in the tertiary gene pool (Harlan & de Wet, 1971; USDA ARS NPGS, 2020; Table 1). Taxonomic names were standardized as per USDA ARS NPGS (2020).

2.2 | Occurrence data

Occurrence data were compiled from the Global Biodiversity Information Facility (GBIF; GBIF, 2019), the Smithsonian Collections (Smithsonian, 2020) and the Crop Wild Relative Occurrence Database (Global Crop Diversity Trust, 2019a). Ex situ conservation occurrence data were compiled from the Genesys Plant Genetic Resources portal (Genesys-PGR; Global Crop Diversity Trust, 2019b), from the GRIN-Global portal of the USDA National Plant Germplasm System (GRIN-Global; USDA ARS NPGS, 2020) and through direct communication with the Australian Grains Genebank. Duplicates in the databases, as well as records listed as grown in institutes, farms or home gardens, were removed.

Records were then either classified as "G" (for ex situ records sourced primarily from genebanks) or "H" (for reference records sourced mostly from herbaria). For GBIF data, all records listed as "living specimen" were labelled G, with other categories (observation, literature, preserved specimen, human observation, machine observation, material sample and unknown) labelled H. All records from Genesys-PGR and the Australian Grains Genebank were labelled G. Active and inactive records in GRIN-Global were labelled G and H, respectively. G occurrences that had detailed locality information but no coordinates were georeferenced by hand in Google Maps (Google, 2019) in order to maximize the completeness of the G dataset. Occurrence records were then uploaded to ArcMap version 10.6.1 (Esri, 2018), with occurrences either corrected or removed if they were located in water or clearly incorrect locations. The final occurrence dataset is available in Appendix S1 in Supporting Information.

2.3 | Species distribution modelling

Species distribution models were created using the maximum entropy (MaxEnt) algorithm (Phillips et al., 2006, 2017) in the R package "dismo" (Hijmans, Phillips, et al., 2017). Following Khoury, Amariles, Soto, Diaz, Sotelo, Sosa, Ramírez-Villegas, Achicanoy, Velásquez-Tibatá, et al. (2019), models were produced using 26 ecogeographic variables (Table S2.1 in Supporting Information), including 19 bioclimatic variables, solar radiation, water vapour pressure and wind speed, all of which were derived from WorldClim 2.0 (Fick & Hijmans, 2017). For the final three variables, we produced annual values by calculating the median across monthly values. We also included altitude, which was compiled from the CGIAR-CSI dataset based on NASA Shuttle Radar Topography Mission data (Jarvis, Reuter, et al., 2008); and slope and aspect, which were calculated from the altitude data using the terrain function in the R package "raster" (Hijmans, 2017). All ecogeographic variables were processed at a 2.5-arc-minute spatial resolution (approximately 5 km² at the equator). The ecogeographic variables used in MaxEnt models were selected separately for each taxon using the R package "VSURF" (Genuer et al., 2019). Variables were ranked in order of impact on model performance, and every variable that made no measurable impact was removed. The remaining variables were tested for Pearson's correlation with other variables, and any variable with a correlation coefficient greater than 0.7 or less than -0.7 with any variable more important than itself was removed. This process was repeated until there were no pairs of variables within the five most Diversity and Distributions -WILEY

important variables with a coefficient greater than 0.7 or less than -0.7.

For each taxon, a spatial background was created based on the boundaries of the ecoregions in which taxon occurrences were located (Olson et al., 2001). Pseudoabsence numbers were then created in proportion to the area of the taxon's spatial background, with a maximum of 5,000 pseudoabsences. Ten replicate models were produced for each taxon using the MaxEnt algorithm (K = 10), using linear, guadratic, hinge and product features, with a regularization parameter $\beta = 1.0$. The median of these replicates formed the final MaxEnt model. Median models were evaluated using three measures: area under the receiver operating characteristic curve (AUC); standard deviation of the AUC across replicates (SDAUC); and the proportion of the potential distribution model with a standard deviation above 0.15 (ASD15). For a model to be considered accurate, each of the following criteria must be met: AUC \geq 0.7: SDAUC < 0.15: and ASD15 ≤ 10%. Lastly, MaxEnt models were thresholded using the maximum sum of sensitivity and specificity (Liu et al., 2005, 2013). Models were clipped as required to the extent of the taxon's spatial background.

2.4 | Ecogeographic characterization

Ecogeographic predictor data, at a resolution of 2.5 arc minutes for the 26 ecogeographic variables from the WorldClim 2.0 and CGIAR-CSI datasets, were extracted for all georeferenced records for all taxa (Appendix S1 in Supporting Information). These data were used to characterize taxa in terms of their potential ecogeographic niches for each variable. We also assessed the representation of these niches in ex situ conservation by comparing the distributions of a taxon's G occurrences within its full spread of occurrences.

2.5 | Conservation gap analysis

The ex situ and in situ conservation of each taxon was assessed following Khoury, Carver, Barchenger, et al. (2020) and Khoury, Carver, Kates, et al. (2020), with four scores calculated for both ex situ and in situ schemes. All scores had a scale of 0–100, with 0 representing extremely poor conservation, and 100 representing complete conservation.

The first ex situ score was the sampling representativeness score (SRS_{ex}) , which is the ratio of G occurrences to H occurrences. Unlike the other scores, SRS_{ex} takes into account both georeferenced and non-georeferenced G occurrences. The second ex situ score was the geographic representativeness score (GRS_{ex}) . To calculate this score, 50-km-radius buffers were created around each G occurrence. GRS_{ex} is the percentage of the taxon's thresholded distribution model that is covered by these G occurrence buffers. The third ex situ score was the ecological representativeness score (ERS_{ex}) . This score made use of a raster layer, which divides the terrestrial world into 867 ecoregions (Olson et al., 2001), as well as the buffers around G occurrence. ERS_{ex}

6 WILEY Diversity and Distributions

is the percentage of ecoregions included in the taxon's distribution model that feature at least once in the taxon's G occurrence buffers.

The first in situ score was the sampling representativeness score (SRS_{in}), which is the percentage of total occurrences that lie inside the protected areas marked as "designated," "inscribed" or "established" in the World Database of Protected Areas (IUCN, 2019a). The second in situ score was the geographic representativeness score (GRS_{in}), which is the percentage of the taxon's entire thresholded distribution model of that overlaps with the protected area layer. The third in situ score was the ecological representativeness score (ERS_{in}), which is the percentage of ecoregions included in the taxon's thresholded distribution model that are featured in the overlap between the thresholded model and protected area layer.

Final scores for ex situ (FCS_{ex}) and in situ (FCS_{in}) conservation were calculated by taking the mean of the three ex situ scores and the mean of the three in situ scores, respectively. A final combined conservation score for the taxon (FCSc) was then calculated by taking the mean of FCS_{ev} and FCS_{in}. All FCS scores had a scale of 0-100 and were further categorized where FCS < 25 signifies a high-conservation-priority (HP) taxon, $25 \le FCS \le 50$ medium-priority (MP) taxon and $50 \le FCS \le 75$ low-priority (LP) taxon, and $75 \le FCS \le 100$ signifies that the taxon may be considered sufficiently conserved (SC).

2.6 Preliminary threat assessment

To complement the conservation gap analysis, we also used the occurrence datasets to calculate two metrics adapted from the IUCN Red List criteria (IUCN Standards & Petitions Committee, 2019): the extent of occurrence (EOO) and area of occupancy (AOO). EOO estimates how widespread a taxon is by creating the shortest possible continuous boundary encompassing all occurrence points and calculating the area inside the boundary. AOO estimates the area within the EOO, which is actually occupied by a taxon by calculating the minimum number of 2 km × 2 km grids required to cover all occurrence points. These calculations were performed using the R package "redlistr" (Lee et al., 2019). Taxa were categorized using both metrics, whereby a taxon is Critically Endangered when EOO $< 100 \text{ km}^2$ or AOO < 10 km²; Endangered when 100 km² < EOO < 5,000 km² or $10 \text{ km}^2 < \text{AOO} < 500 \text{ km}^2$; Vulnerable when 5,000 km² < EOO < 20,000 km^2 or 500 km^2 < AOO < 2,000 km^2 ; Near Threatened when $20,000 \text{ km}^2 > \text{EOO} < 45,000 \text{ km}^2 \text{ or } 2,000 \text{ km}^2 < \text{AOO} < 4,500 \text{ km}^2$; and Least Concern when EOO \geq 45,000 km² and AOO \geq 4,500 km² (IUCN Standards & Petitions Committee, 2019). While these metrics do not provide the full set of criteria needed for classification on the Red List, they offer indications of the threat status of each taxon.

RESULTS 3

A total of 13,846 H records and 654 G records (of which 540 had coordinates) were compiled for analysis, with taxon occurrence numbers ranging from 40 records for S. macrospermum to 4,208 records for Sorghum plumosum (R. Br.) P. Beauv. All taxa had adequate occurrences for distribution modelling (van Proosdij et al., 2016), and all models passed the evaluation criteria (Table S2.3 in Supporting Information).

3.1 **Taxon distributions**

The predicted range of wild Sorghum includes eastern and northern Australia, South, Southeast and East Asia, Papua New Guinea, Central America and much of sub-Saharan Africa (Figure 1). The primary gene pool, despite consisting of just two taxa, covers much of this range, with S. bicolor subsp. verticilliflorum distributed across much of sub-Saharan Africa and S. propinguum extending from southern China to New Guinea (Appendix S3 in Supporting Information). The tertiary gene pool is also extremely widespread, with taxon density at its greatest in northern Australia, peaking at 11 taxa in some 5 km² cells in the Katherine Region, Northern Territory. Other regions contain much lower levels of tertiary gene pool taxon richness, including Central America with one taxon (S. trichocladum) and Africa with just three taxa (C. sorghoides, Sorghum purpureosericeum [Hochst. ex A. Rich.] Schweinf. & Asch. and Sorghum versicolor Andersson).

The most widespread taxon is Sorghum nitidum (Vahl) Pers., whose distribution model covers much of eastern Asia, ranging latitudinally from central Japan to southeast Australia and extending as far west as Pakistan. This was reflected in S. nitidum having the largest EOO of the tested taxa (34,403,804 km²). The least widespread taxon is S. macrospermum, which is limited to a small section of the Katherine Region, and has an EOO of just 400 km².

3.2 | Ecogeographic characterization

Regarding ecogeographic niches, substantial variation was found between taxa. The CWR able to survive in the most extreme climatic niches, measured by median of occurrences, included the following: Sorghum bulbosum Lazarides, Sorghum matarankense E. D. Garber & Snyder and Sorghum timorense (Kunth) Büse with the highest maximum temperatures in the warmest month of the year; S. leiocladum, S. nitidum and S. versicolor with the lowest minimum temperatures in the coldest month; Sorghum amplum Lazarides and Sorghum exstans Lazarides with the highest precipitation in the wettest month; and all taxa but Sorghum angustum S. T. Blake and S. propinguum having occurrences in sites with no precipitation in the driest month. Sorghum leiocladum was also of note due to its median value for annual mean temperature of 15.19°C, the only taxon with a value below 20°C and with just three other taxa having medians below 25°C (Figures S2.1 and S2.2 in Supporting Information).

Conservation gap analysis 3.3

The majority of sorghum taxa (19 out of 23) were determined to be medium priorities overall for further conservation action, with

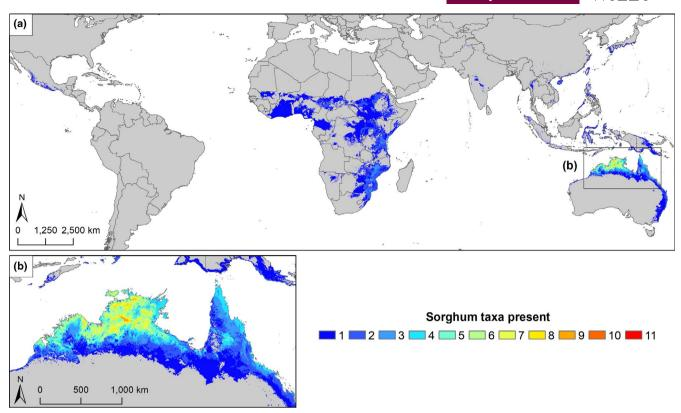

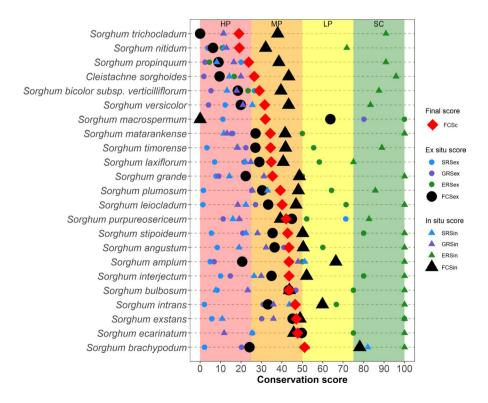


FIGURE 1 Predicted taxonomic richness map combining the 23 wild *Sorghum* Moench species distribution models in (a) the genus' entire native range and (b) northern Australia. Warmer colours indicate greater numbers of taxa potentially coexisting in the same areas





Taxon	Total records	Total G records	SRS _{ex}	GRS _{ex}	ERS _{ex}	FCS _{ex}	SRS _{in}	GRS _{in}	ERS _{in}	FCS _{in}	FCSc	Priority category	Red List category recommendation
Cleistachne sorghoides	66	6	10.00	1.84	16.67	9.50	14.29	19.91	95.83	43.34	33.69	МР	EN
Sorghum amplum	43	2	4.88	6.88	50.00	20.59	51.16	47.90	100.00	66.35	43.47	МР	EN
Sorghum angustum	142	11	8.40	40.98	60.00	36.46	19.01	32.22	100.00	50.41	43.43	МР	EN
Sorghum bicolor subsp. verticilliflorum	857	180	26.59	5.33	23.44	18.45	13.15	17.85	87.50	39.50	28.98	МР	μ
Sorghum brachypodum	139	ო	2.21	20.20	50.00	24.14	82.01	52.21	100.00	78.07	51.1	LP	EN
Sorghum bulbosum	288	22	8.27	46.82	75.00	43.36	7.64	23.27	100.00	43.64	43.5	МР	VU
Sorghum ecarinatum	59	12	25.53	48.56	75.00	49.70	25.42	11.72	100.00	45.72	47.71	МР	EN
Sorghum exstans	74	4	5.71	30.13	100.00	45.28	10.81	35.85	100.00	48.89	47.09	МР	EN
Sorghum grande	42	з	7.69	9.17	50.00	22.29	14.29	31.21	100.00	48.50	35.39	МР	EN
Sorghum interjectum	220	20	10.00	14.76	80.00	34.92	26.36	29.85	100.00	52.07	43.5	МΡ	٧U
Sorghum intrans	1927	40	2.12	30.79	66.67	33.19	43.63	35.85	100.00	59.83	46.51	МР	NT
Sorghum laxiflorum	391	26	7.12	21.50	58.33	28.98	22.11	24.75	75.00	40.62	34.8	МР	VU
Sorghum leiocladum	2,679	36	1.36	27.14	71.43	33.31	22.36	18.38	100.00	46.91	40.11	МΡ	LC
Sorghum macrospermum	40	4	11.11	80.14	100.00	63.75	0.00	0.00	0.00	0.00	31.88	МΡ	EN
Sorghum matarankense	80	11	15.94	15.46	50.00	27.13	11.54	13.11	100.00	41.55	34.34	МР	EN
Sorghum nitidum	506	18	3.69	4.31	10.87	6.29	11.53	12.88	71.74	32.05	19.17	НP	٧U
Sorghum plumosum	4,208	67	1.62	25.29	64.29	30.40	32.94	25.50	85.71	48.05	39.22	МΡ	LC
Sorghum propinquum	42	7	20.00	2.41	4.55	8.98	8.11	16.43	90.91	38.48	23.73	ЧÞ	EN
Sorghum purpureosericeum	162	67	71.28	11.26	52.17	44.90	16.00	19.11	82.61	39.24	42.07	MP	EN
Sorghum stipoideum	1,013	53	5.52	20.90	80.00	35.47	22.41	28.04	100.00	50.15	42.81	МР	NT
Sorghum timorense	1,279	41	3.31	22.37	55.56	27.08	18.42	18.03	88.89	41.78	34.43	МР	NT
Sorghum trichocladum	52	0.00	0.00	0.00	0.00	0.00	11.54	11.31	90.91	37.92	25.56	МР	EN
Sorghum versicolor	192	21	12.28	4.11	43.33	19.91	25.56	20.93	83.33	43.27	31.59	МР	٧U
<i>Note:</i> Results of the conservation assessments within each strategy (sampling representativeness score ex situ [SRS _{ex}], geographic representativeness score ex situ [GRS _{ex}] and ecological representativeness score in situ [ERS _{in}], geographic representativeness score in situ [GRS _{ex}], and sampling representativeness score in situ [SRS _{ex}], geographic representativeness score in situ [GRS _{ex}], and sampling representativeness score in situ [SRS _{ex}], geographic representativeness score in situ [GRS _{ex}], and scological representativeness score in situ [ERS _{in}] and ecological representativeness score in situ [FRS _{in}] are displayed. The final conservation score combined (FCSc) is the average of the final ex situ (FCS _{ex}) and in situ (FCS _{in}) scores. The FCSc is used to categorize taxa for further conservation action: high priority (HP, FCSc < 25), medium priority (MP, 25 s FCSc < 50), low priority (LP, 50 s FCSc < 75), and sufficiently conserved (SC, FCSc ≥ 75). Red List category recommendations are based on extent of occurrence (EOO) and area of occupancy (AOO). Red List categories: Critically Endangered (CR), Endangered (EN), Vulnerable (VU), Near Threatened (NT) and Least Concern (LC).	ation assessi : situ [ERS _{ex}]; iervation sco dium priority of occupancy	ments within ∈ and sampling re combined (I (MP, 25 ≤ FC: (AOO). Red L	each strategy representat FCSc) is the Sc < 50), low ist categorie	y (sampling re iveness score average of th , priority (LP, is: Critically E	npling representativeness score ex situ [SRS _{ex}], geographic representativeness score ex situ [GRS _{ex}] and ec ess score in situ [SRS _{In}], geographic representativenus score in situ [GRS _{in}] and ecological representativenus of the final ex situ (FCS _{ex}) and in situ (FCS _{in}) scores. The FCSc is used to categorize taxa for further convirty (LP, 50 \leq FCSc < 75), and sufficiently conserved (SC, FCSc \geq 75). Red List category recommendations. itically Endangered (CR), Endangered (EN), Vulnerable (VU), Near Threatened (NT) and Least Concern (LC)	ness score e. J, geographi. (FCS _{ex}) and 75), and suff :R), Endangei	x situ [SRS _{e,} c representa in situ (FCS iciently con red (EN), Vu	x], geograph ativeness sc in) scores. Th served (SC, ilnerable (VU	ic representa ore in situ [GI ne FCSc is us FCSc ≥ 75). R U), Near Thre	tiveness scc XS _{in}] and ecc ed to catego ted List cate atened (NT)	ore ex situ [G ological repre- orize taxa for gory recomm	RS _{ex}] and ecolors sentativeness further conserent nendations are oncern (LC).	ppling representativeness score ex situ [SRS _{ex}], geographic representativeness score ex situ [GRS _{ex}] and ecological ss score in situ [ERS _{in}]) geographic representativeness score in situ [ERS _{in}]) use of the final ex situ (FCS _{ex}) and in situ (FCS _{in}) scores. The FCSc is used to categorize taxa for further conservation action: high rity (LP, 50 \leq FCSc < 75), and sufficiently conserved (SC, FCSc \geq 75). Red List category recommendations are based on extent of tically Endangered (CR), Endangered (EN), Vulnerable (VU), Near Threatened (NT) and Least Concern (LC).

 TABLE 3
 Conservation gap analysis results per wild Sorghum Moench taxon

MYRANS ET AL.

three taxa being high priorities (*S. nitidum*, *S. propinquum* and *S. trichocladum*), and just one taxon low priority (*Sorghum brachypodum* Lazarides). FCSc results ranged from 18.96 to 51.10 (Figure 2; Table S2.2 in Supporting Information).

The range in comprehensiveness of ex situ conservation was greater than that of FCSc, with FCS_{ex} varying from 0 to 63.75. Nine taxa were classified as high priorities for ex situ conservation, with 13 taxa being of medium priority, and one (*S. macrospermum*) low priority (Figure 2).

The range in comprehensiveness of in situ conservation was also greater than that of FCSc, with FCS_{in} ranging from 0 to 78.07. Within taxa, FCS_{in} values were generally greater (i.e. indicating a better current state of conservation) than corresponding FCS_{ex} values, with *S. macrospermum* (whose FCS_{in} was 0) being the only taxon not following this trend. Only *S. macrospermum* was classified as a high priority for in situ conservation, with 16 taxa being classified as medium priorities, five as low priorities and one (*S. brachypodum*) as sufficiently conserved (Figure 2).

The preliminary threat assessment indicated that *S. leiocladum* and *S. plumosum* may be considered to be listed as Least Concern; *S. bicolor* subsp. verticilliflorum, Sorghum intrans F. Muell. ex Benth., Sorghum stipoideum (Ewart & Jean White) C. A. Gardner & C. E. Hubb. and *S. timorense* as Near Threatened; *S. bulbosum, Sorghum interjectum* Lazarides, Sorghum laxiflorum F. M. Bailey, *S. nitidum* and *S. versicolor* as Vulnerable; and the remaining 12 taxa as Endangered (Table 3).

4 | DISCUSSION

4.1 | General patterns

As has been found in other clades (Khoury, Carver, Barchenger, et al., 2020; Lebeda et al., 2019), *Sorghum*'s in situ conservation scores were generally higher than corresponding ex situ scores. This indicates the potential value of in situ conservation to CWR protection, with the possibility for many taxa to be protected by a single well-placed protected area (Maxted et al., 2013). This is, of course, subject to field verification of taxon presences and sound protected area management (Svancara et al., 2005). Despite occurring within a protected area, without monitoring and management plans a taxon is Vulnerable (Mason et al., 2015; Pressey et al., 2015).

Predictably, national genebanks (with the exception of the Millennium Seed Bank) primarily store germplasm of wild *Sorghum* taxa native to their own regions. For example, the Australian Grains Genebank does not have more than seven different accessions of any *Sorghum* taxon that is not native to Australia, even in the case of *S. bicolor* subsp. *verticilliflorum*. While this trend is understandable, increased sharing of germplasm between genebanks, while avoid-ing excessive duplication, could aid in increasing the efficiency with which it can be distributed to local crop developers and researchers in each region, maximizing the genetic diversity available to them.

Diversity and Distributions -WILEY

Although gap analysis scores were calculated across taxa in a consistent manner, potential spatial biases in the underlying datasets (Beck et al., 2014) could have affected distribution models and therefore taxon gap analysis scores to varying degrees. To mitigate this challenge, taxa are separated based on native region in the remainder of the discussion. Species native to Africa and Asia were lumped due to multiple taxa having distributions in both continents.

The preliminary threat assessments of thirteen taxa did not match their current Red List determination (Table 3). While this might potentially suggest a need for revisions of the categorization of these taxa, our primary assessment did not include additional steps, including change over time analyses and expert discussion, which are incorporated into official Red List assessments. Our assessments were solely based on EOO and AOO, with AOO determining the overall categorization for every *Sorghum* taxon (Table S2.4 in Supporting Information), despite AOO's potential to greatly underestimate true range size (Sheth et al., 2012).

4.2 | African and Asian taxa

Of the taxa native to Africa and Asia, only *S. propinquum* was classified a high-priority taxon for further conservation, with every other taxon being medium priorities. *Sorghum propinquum*'s relatively low ex situ conservation score for the region (8.98) is especially concerning due to this species being in domesticated sorghum's primary gene pool. The other taxon in sorghum's primary gene pool, *S. bicolor* subsp. *verticilliflorum*, had a slightly higher ex situ conservation score (18.45), which potentially reflects the taxon's great historical use in sorghum breeding as the crop's progenitor, but again highlights room for improvement in the protection of this taxon.

4.3 | Australian taxa

No endemic Australian Sorghum taxa were listed as high priorities for further conservation overall. There is, however, room for improvement. Three of these taxa were considered high priorities for further ex situ conservation: S. amplum, Sorghum grande Lazarides and, despite it having the best FCSc score in the genus, S. brachypodum. These low ex situ scores are unsurprising considering that these taxa had just two, three and three G accessions, respectively. Further seed collection efforts would improve protections of these taxa, with the geographic priorities for further collection of S. grande and S. brachypodum centred in the Katherine Region. This region has the greatest predicted richness of Sorghum taxa in the world (Figure 1), meaning further seed collection there could be an efficient means by which to improve ex situ conservation across the tertiary gene pool. In terms of priorities for in situ conservation, S. macrospermum was the only taxon with a high-priority FCS_{in}, as none of its narrow distribution lie within a protected area. This is worrying, especially with its EOO corresponding to a potential Endangered Red List status. However, its low-priority FCS_{ex} score somewhat mitigates this -WILEY Diversity and Distributions

issue, with much of its estimated intraspecific genetic diversity already safeguarded in genebanks. These results generally support the recommendations of Norton et al. (2017) for enhanced ex situ conservation of wild Australian *Sorghum* taxa.

Non-endemic Sorghum species native to Australia (S. laxiflorum, S. nitidum, S. plumosum and S. timorense) were generally classified as medium priorities for further conservation, with the exception of S. nitidum, a high-priority species. One possible reason for S. nitidum's low FCS_{ex} score (6.29) is the concentration of reported G accessions coming from Australia—eight out of the 14 georeferenced G accessions for the taxon come from the country, despite the taxon also having occurrences in ten other nations. It is unclear whether seeds have not been collected from these countries, or whether collections have simply not been reported on openly accessible databases. Areas such as the Ryukyu Islands and coastal Taiwan could be good targets for future seed collections due to their accessibility and relatively small areas (compared with rural areas of China and Papua New Guinea, for example).

Future attempts to increase in situ protection for Australian *Sorghum* species would be most efficient in the taxon-rich Katherine Region. *Sorghum macrospermum* and *S. nitidum*—the taxa with the two lowest FCS_{in} scores of the Australian *Sorghum* species—are both native to this region.

4.4 | Central American taxa

Sorghum trichocladum is the only taxon in the genus native to the Americas, as well as being the only one currently without any ex situ germplasm accessions documented on openly accessible platforms. It is currently unclear whether there is indeed no germplasm available for this species in genebanks, or whether collections have not yet been identified or reported. Fortunately, *S. trichocladum*'s distribution model significantly overlaps current protected areas, though field verification is needed to confirm these distributions. Its ERS_{in} score of 90.91 is particularly positive and suggests that in situ protections may be well distributed across the different ecoregions in which the species is found.

4.5 | Challenges and limitations

There exist several limitations regarding the calculation and use of species distribution models, which should be acknowledged when considering the results of this study. Firstly, there are inevitable gaps in occurrence datasets for taxa that have not been fully sampled. This can lead to the exclusion of some areas of actual ranges in distribution models if these areas are not represented in available datasets. Also, gaps in georeferencing data also could have affected model accuracy, as well as influencing conservation scores. Secondly, spatial bias towards roadsides and other areas of human activity can impact models built from presence-only data (Hijmans, 2012). These issues are commonplace when using openly available occurrence

datasets, but we attempted to mitigate them by producing ten replicate models for each taxon using different random splits between testing and training data. Models were also made more conservative by limiting taxon backgrounds to ecoregions in which taxon occurrence data existed. As mentioned, spatial biases and data availability issues generally affect data from developing countries more than developed ones, potentially leading to inconsistencies in the accuracy of underlying data from the different regions Sorghum is native to (Beck et al., 2014). A final limitation is that our models took 26 ecogeographic variables into account, but did not include some other factors that influence taxon distributions, including biotic interactions, edaphic variables and recent habitat degradation. The 2.5-arcminute spatial resolution used can also lead to some microclimatic conditions within grid cells being overlooked, as well as models potentially being too general in their determinations of "presence" of a species within an environmentally heterogeneous cell. For these reasons, our distribution models should be considered planning tools to guide explorations for confirmation in the field, and not definitive guides of where a taxon is and is not present.

Additionally, there has been debate over the monophyletic status of *Sorghum*, as well as over which species belong in this genus (e.g. Dillon, Lawrence, et al., 2007; Hawkins et al., 2015; Kellogg, 2013; Spangler, 2003). For this reason, our knowledge about these CWR, in terms of conservation and use in crop improvement, should continue to be updated according to the most recent classifications of *Sorghum* taxa. Readers should also be aware of changing data regarding the distributions of taxa (whether they are extirpated in an area, or found in previously unknown areas) and consider our study in the light of these developments.

4.6 | Future directions

Due to the presence of S. bicolor subsp. verticilliflorum and S. propinquum, from sorghum's primary gene pool, in Africa and Asia, respectively, it is particularly important that further ex situ Sorghum conservation efforts are made in these regions. It remains unclear whether these taxa's respective categorizations as medium and high priorities for further conservation are mainly due to uncomprehensive efforts or online datasets not being as comprehensive as they are elsewhere. Regardless, improvement of the germplasm collections available to breeders and researchers is vital to current crop improvement efforts. Due to the immense difficulty of producing comprehensive, unbiased occurrence datasets across the genus, conservationists must act urgently, using knowledge already available, in order to ensure the persistence of CWR and their intraspecific diversity before populations decline further. The loss of CWR through extinction and extirpation is a constant threat with irreversible consequences. Further delay of conservation action to prevent these outcomes would be unwise.

In addition to further ex situ and in situ conservation efforts, there remain various actions that could be taken to maximize the value of sorghum's wild relatives to agriculture. Firstly, although

Diversity and Distributions

improvements to the breeding process and genetic modification in sorghum have recently occurred, continued advances in the gene introgression process and increased acceptance of genetically modified crops by regulatory bodies and the public would help to maximize the simplicity of the process, and would consequently allow more widespread use of wild Sorghum (and any other) taxon in crop development. Increased distribution of knowledge and resources (such as S. bicolor plants that allow cross-species hybridization and ex situ germplasm accessions from different regions) between researchers, crop developers and farmers would also allow faster progress in sorghum improvement. Current knowledge about the general biology of these CWR is limited (Table 2). It is vital that further research, particularly on the physiology of sorghum's CWR and their responses to environmental conditions, is conducted in order to allow a better understanding of which CWR might be useful in sorghum improvement.

ACKNOWLEDGEMENTS

The authors thank the botanists, taxonomists, plant collectors, geospatial scientists and genetic resource professionals who compiled and made available the occurrence and ecogeographic information used in this analysis. This research was supported by the ARC Discovery Project DP180101011 to RJH and RG and the International Center for Tropical Agriculture. HM was supported by a Monash University Research Training Stipend and a Tim Healey Memorial Scholarship from the AW Howard Memorial Trust.

PEER REVIEW

The peer review history for this article is available at https://publo ns.com/publon/10.1111/ddi.13166.

DATA AVAILABILITY STATEMENT

Occurrence data, processed ecogeographic data, and interactive taxon-level modelling and conservation status results and metrics are provided in the Supporting Information. Associated ecogeographic and spatial input data are available through open access repositories (Khoury, Amariles, Soto, Diaz, Sotelo, Sosa, Ramírez-Villegas, Achicanoy, Castañeda-Álvarez, et al., 2019). All code implemented in the analysis is available at: https://github.com/dcarver1/cwrSDM.

ORCID

Harry Myrans b https://orcid.org/0000-0003-2690-6188 Colin K. Khoury b https://orcid.org/0000-0001-7893-5744

REFERENCES

- Ananda, G. K. S., Myrans, H., Norton, S. L., Gleadow, R., Furtado, A., & Henry, R. J. (2020). Wild sorghum as a promising resource for crop improvement. *Frontiers in Plant Science*, 11(1108). https://doi. org/10.3389/fpls.2020.01108
- Andrew, M. H., & Mott, J. J. (1983). Annuals with transient seed banks: The population biology of indigenous Sorghum species of tropical north-west Australia. Australian Journal of Ecology, 8(3), 265–276. https://doi.org/10.1111/j.1442-9993.1983.tb01324.x

- Arndt, W. (1961). Indigenous Sorghum as food and in myth: The Tagoman Tribe. Oceania, 32(2), 109–112. https://doi. org/10.1002/j.1834-4461.1961.tb01745.x
- Aruna, C., & Visarada, K. (2019). Sorghum grain in food and brewing industry. In C. Aruna, K. Visarada, B. V. Bhat, & V. A. Tonapi (Eds.), Breeding Sorghum for diverse end uses (pp. 209–228). Cambridge: Woodhead Publishing.

Atlas of Living Australia. (2019). Atlas of Living Australia.

- Beck, J., Böller, M., Erhardt, A., & Schwanghart, W. (2014). Spatial bias in the GBIF database and its effect on modeling species' geographic distributions. *Ecological Informatics*, 19, 10–15. https://doi. org/10.1016/j.ecoinf.2013.11.002
- Casas, A. M., Kononowicz, A. K., Zehr, U. B., Tomes, D. T., Axtell, J. D., Butler, L. G., Bressan, R. A., & Hasegawa, P. M. (1993). Transgenic sorghum plants via microprojectile bombardment. Proceedings of the National Academy of Sciences of the United States of America, 90(23), 11212–11216. https://doi.org/10.1073/pnas.90.23.11212
- Castañeda-Álvarez, N. P., Khoury, C. K., Achicanoy, H. A., Bernau, V., Dempewolf, H., Eastwood, R. J., Guarino, L., Harker, R. H., Jarvis, A., Maxted, N., Müller, J. V., Ramirez-Villegas, J., Sosa, C. C., Struik, P. C., Vincent, H., & Toll, J. (2016). Global conservation priorities for crop wild relatives. *Nature Plants*, 2(4), 16022. https://doi.org/10.1038/ nplants.2016.22
- CBD. (2010). Global Strategy for Plant Conservation: The targets 2011– 2020. Paper presented at the Conference of the Parties to the Convention on Biological Diversity, Tenth Meeting, 18–29 October, Nagoya.
- CBD. (2019). Aichi Biodiversity Targets. Retrieved from https://www.cbd.int/sp/targets/
- CBD. (2020). Preparations for the Post-2020 Biodiversity Framework. Retrieved from https://www.cbd.int/conferences/post2020
- Cowan, M. F., Blomstedt, C. K., Norton, S. L., Henry, R. J., Møller, B. L., & Gleadow, R. (2020). Crop wild relatives as a genetic resource for generating low-cyanide, drought-tolerant Sorghum. *Environmental and Experimental Botany*, *169*, 103884. https://doi.org/10.1016/j.envex pbot.2019.103884
- Cox, T. S., Bender, M., Picone, C., Van Tassel, D. L., Holland, J. B., Brummer, E. C., Zoeller, B. E., Paterson, A. H., & Jackson, W. (2002). Breeding perennial grain crops. *Critical Reviews in Plant Sciences*, 21(2), 59–91. https://doi.org/10.1080/0735-260291044188
- Dai, A. (2013). Increasing drought under global warming in observations and models. *Nature Climate Change*, 3(1), 52. https://doi.org/10.1038/ nclimate1633
- Dempewolf, H., Baute, G., Anderson, J., Kilian, B., Smith, C., & Guarino, L. (2017). Past and future use of wild relatives in crop breeding. *Crop Science*, 57(3), 1070–1082. https://doi.org/10.2135/crops ci2016.10.0885
- Díaz, S., Fargione, J., Chapin, F. S. III, & Tilman, D. (2006). Biodiversity loss threatens human well-being. *PLoS Biology*, 4(8), e277. https://doi. org/10.1371/journal.pbio.0040277
- Dillon, S. L., Lawrence, P. K., Henry, R. J., & Price, H. J. (2007). Sorghum resolved as a distinct genus based on combined ITS1, ndhF and Adh1 analyses. *Plant Systematics and Evolution*, 268(1–4), 29–43. https:// doi.org/10.1007/s00606-007-0571-9
- Dillon, S. L., Shapter, F. M., Henry, R. J., Cordeiro, G., Izquierdo, L., & Lee, L. S. (2007). Domestication to crop improvement: Genetic resources for Sorghum and Saccharum (Andropogoneae). *Annals of Botany*, 100(5), 975–989. https://doi.org/10.1093/aob/mcm192
- Doebley, J. F., Gaut, B. S., & Smith, B. D. (2006). The molecular genetics of crop domestication. *Cell*, 127(7), 1309–1321. https://doi. org/10.1016/j.cell.2006.12.006
- Dweikat, I. (2005). A diploid, interspecific, fertile hybrid from cultivated sorghum, Sorghum bicolor, and the common Johnsongrass weed Sorghum halepense. Molecular Breeding, 16(2), 93–101. https://doi. org/10.1007/s11032-005-5021-1

FAO. (2019). FAOSTAT Statistical Database.

- Fick, S. E., & Hijmans, R. J. (2017). WorldClim 2: New 1-km spatial resolution climate surfaces for global land areas. *International Journal* of Climatology, 37(12), 4302–4315. https://doi.org/10.1002/ joc.5086
- Fiedler, K., Bekele, W. A., Matschegewski, C., Snowdon, R., Wieckhorst, S., Zacharias, A., & Uptmoor, R. (2016). Cold tolerance during juvenile development in sorghum: A comparative analysis by genomewide association and linkage mapping. *Plant Breeding*, 135(5), 598–606. https://doi.org/10.1111/pbr.12394
- Fischer, J., & Lindenmayer, D. B. (2007). Landscape modification and habitat fragmentation: A synthesis. *Global Ecology and Biogeography*, 16(3), 265–280. https://doi.org/10.1111/j.1466-8238.2007.00287.x
- Ford-Lloyd, B. V., Schmidt, M., Armstrong, S. J., Barazani, O. Z., Engels, J., Hadas, R., Hammer, K., Kell, S. P., Kang, D., Khoshbakht, K., Li, Y., Long, C., Lu, B.-R., Ma, K., Nguyen, V. T., Qiu, L., Ge, S., Wei, W., Zhang, Z., & Maxted, N. (2011). Crop wild relatives—Undervalued, underutilized and under threat? *BioScience*, *61*(7), 559–565. https:// doi.org/10.1525/bio.2011.61.7.10
- Fuller, D. Q., & Stevens, C. J. (2018). Sorghum domestication and diversification: A current archaeobotanical perspective. In A. M. Mercuri, A. C. D'Andrea, R. Fornaciari, & A. Höhn (Eds.), *Plants and people in the African past* (pp. 427–452). Springer.

GBIF. (2019). Global Biodiversity Information Facility.

- Genuer, R., Poggi, J.-M., Tuleau-Malot, C., & Genuer, M. R. (2019). Package 'vsurf'. Pattern Recognition Letters, 31(14), 2225–2236.
- Global Crop Diversity Trust. (2019a). Crop Wild Relative Global Occurrence Database.
- Global Crop Diversity Trust. (2019b). Genesys Plant Genetic Resources Portal.
- Hadebe, S., Modi, A., & Mabhaudhi, T. (2017). Drought tolerance and water use of cereal crops: A focus on Sorghum as a food security crop in sub-Saharan Africa. *Journal of Agronomy and Crop Science*, 203(3), 177–191. https://doi.org/10.1111/jac.12191
- Hajjar, R., & Hodgkin, T. (2007). The use of wild relatives in crop improvement: A survey of developments over the last 20 years. *Euphytica*, 156(1-2), 1-13.
- Harlan, J. R., & de Wet, J. M. (1971). Toward a rational classification of cultivated plants. *Taxon*, 20(4), 509–517. https://doi. org/10.2307/1218252
- Hawkins, J. S., Ramachandran, D., Henderson, A., Freeman, J., Carlise, M., Harris, A., & Willison-Headley, Z. (2015). Phylogenetic reconstruction using four low-copy nuclear loci strongly supports a polyphyletic origin of the genus Sorghum. *Annals of Botany*, 116(2), 291–299.
- Heywood, V., Casas, A., Ford-Lloyd, B., Kell, S., & Maxted, N. (2007). Conservation and sustainable use of crop wild relatives. *Agriculture, Ecosystems & Environment*, 121(3), 245–255. https://doi. org/10.1016/j.agee.2006.12.014
- Hijmans, R. J. (2012). Cross-validation of species distribution models: Removing spatial sorting bias and calibration with a null model. *Ecology*, 93(3), 679–688. https://doi.org/10.1890/11-0826.1
- Hijmans, R. J., Phillips, S., Leathwick, J., Elith, J., & Hijmans, M. R. J. (2017). Package 'dismo'. Circles, 9(1), 1–68.
- Hijmans, R. (2017). Raster: Geographic data analysis and modeling. R package version 2.6-7. https://CRAN.Rproject.org/package=raster
- Hodnett, G. L., Burson, B. L., Rooney, W. L., Dillon, S. L., & Price, H. J. (2005). Pollen-pistil interactions result in reproductive isolation between Sorghum bicolor and divergent Sorghum species. Crop Science, 45(4), 1403–1409.
- Hodnett, G. L., Hale, A. L., Packer, D. J., Stelly, D. M., Da Silva, J., & Rooney, W. L. (2010). Elimination of a reproductive barrier facilitates

intergeneric hybridization of Sorghum bicolor and Saccharum. Crop Science, 50(4), 1188–1195.

Holm, L. G., Plucknett, D. L., Pancho, J. V., & Herberger, J. P. (1977). The world's worst weeds. Honolulu: University Press of Hawaii.

IUCN. (2019a). World Database of Protected Areas.

- IUCN. (2019b). The IUCN Red List of Threatened Species.
- IUCN Standards and Petitions Committee. (2019). Guidelines for Using the IUCN Red List Categories and Criteria. Retrieved from http:// cmsdocs.s3.amazonaws.com/RedListGuidelines.pdf
- Jarvis, A., Lane, A., & Hijmans, R. (2008). The effect of climate change on crop wild relatives. Agriculture, Ecosystems & Environment, 126(1-2), 13-23. https://doi.org/10.1016/j.agee.2008.01.013
- Jarvis, A., Reuter, H., Nelson, A., & Guevara, E. (2008). Hole-filled seamless SRTM Data V4: International Centre for Tropical Agriculture (CIAT). Retrieved from http://srtm.csi.cgiar.org
- Jordan, J., Butler, D., Henzell, B., Drenth, J., & McIntyre, L. (2004). Diversification of Australian sorghum using wild relatives. Paper presented at the New Directions for a Diverse Planet: Proceedings of the 4th International Crop Science Congress, Brisbane, Australia.
- Kamala, V., Sharma, H., Manohar Rao, D., Varaprasad, K., & Bramel, P. (2009). Wild relatives of sorghum as sources of resistance to sorghum shoot fly, *Atherigona soccata*. *Plant Breeding*, 128(2), 137–142.
- Kamala, V., Singh, S., Bramel, P., & Rao, D. M. (2002). Sources of resistance to downy mildew in wild and weedy sorghums. *Crop Science*, 42(4), 1357–1360. https://doi.org/10.2135/cropsci2002.1357
- Kell, S., Maxted, N., & Bilz, M. (2011). European crop wild relative threat assessment: Knowledge gained and lessons learnt. In N. Maxted, M. E. Dulloo, B. V. Ford-Lloyd, L. Frese, J. Iriondo, & M. A. A. Pinheiro de Carvalho (Eds.), Agrobiodiversity conservation securing the diversity of crop wild relatives and landraces (pp. 218–242). : CAB International.
- Kellogg, E. A. (2013). Phylogenetic relationships of Saccharinae and Sorghinae. In A. H. Paterson (Ed.), *Genomics of the Saccharinae* (pp. 3–21). New York, NY: Springer.
- Khoury, C. K., Achicanoy, H. A., Bjorkman, A. D., Navarro-Racines, C., Guarino, L., Flores-Palacios, X., Engels, J. M. M., Wiersema, J. H., Dempewolf, H., Sotelo, S., Ramírez-Villegas, J., Castañeda-Álvarez, N. P., Fowler, C., Jarvis, A., Rieseberg, L. H., & Struik, P. C. (2016). Origins of food crops connect countries worldwide. *Proceedings of the Royal Society B: Biological Sciences, 283*(1832), 20160792. https:// doi.org/10.1098/rspb.2016.0792
- Khoury, C. K., Amariles, D., Soto, J. S., Diaz, M. V., Sotelo, S., Sosa, C. C., Ramírez-Villegas, J., Achicanoy, H. A., Castañeda-Álvarez, N. P., León, B., & Wiersema, J. H. (2019). Data for the calculation of an indicator of the comprehensiveness of conservation of useful wild plants. *Data in Brief*, 22, 90–97. https://doi.org/10.1016/j.dib.2018.11.125
- Khoury, C. K., Amariles, D., Soto, J. S., Diaz, M. V., Sotelo, S., Sosa, C. C., Ramírez-Villegas, J., Achicanoy, H. A., Velásquez-Tibatá, J., Guarino, L., León, B., Navarro-Racines, C., Castañeda-Álvarez, N. P., Dempewolf, H., Wiersema, J. H., & Jarvis, A. (2019). Comprehensiveness of conservation of useful wild plants: An operational indicator for biodiversity and sustainable development targets. *Ecological Indicators, 98*, 420–429. https://doi.org/10.1016/j.ecolind.2018.11.016
- Khoury, C. K., Carver, D., Barchenger, D. W., Barboza, G. E., van Zonneveld, M., Jarret, R., & Mercer, K. (2020). Modelled distributions and conservation status of the wild relatives of chile peppers (Capsicum L.). *Diversity and Distributions*, 26(2), 209–225. https://doi. org/10.1111/DDI.13008
- Khoury, C. K., Carver, D., Kates, H. R., Achicanoy, H. A., van Zonneveld, M., Thomas, E., & Reitsma, K. (2020). Distributions, conservation status, and abiotic stress tolerance potential of wild cucurbits (Cucurbita L.). *Plants, People, Planet, 2*(3), 269–283. https://doi.org/10.1002/ ppp3.10085

Diversity and Distributions

- Khoury, C. K., Greene, S. L., Krishnan, S., Miller, A. J., & Moreau, T. (2019). A road map for conservation, use, and public engagement around North America's crop wild relatives and wild utilized plants. *Crop Science*, 59(6), 2302–2307. https://doi.org/10.2135/crops ci2019.05.0309
- Kuhlman, L. C., Burson, B. L., Stelly, D. M., Klein, P. E., Klein, R. R., Price, H., & Rooney, W. L. (2010). Early-generation germplasm introgression from Sorghum macrospermum into sorghum (*S. bicolor*). *Genome*, 53(6), 419–429.
- Lazarides, M., Hacker, J., & Andrew, M. (1991). Taxonomy, cytology and ecology of indigenous Australian sorghums (Sorghum Moench: Andropogoneae: Poaceae). Australian Systematic Botany, 4(4), 591– 635. https://doi.org/10.1071/SB9910591
- Lebeda, A., Křístková, E., Kitner, M., Majeský, Ľ., Doležalová, I., Khoury, C. K., Widrlechner, M. P., Hu, J., Carver, D., Achicanoy, H. A., & Sosa, C. C. (2019). Research gaps and challenges in the conservation and use of North American wild lettuce germplasm. *Crop Science*, 59(6), 2337–2356. https://doi.org/10.2135/crops ci2019.05.0350
- Lee, C. K., Keith, D. A., Nicholson, E., & Murray, N. J. (2019). Redlistr: Tools for the IUCN Red Lists of ecosystems and threatened species in R. *Ecography*, 42(5), 1050–1055. https://doi.org/10.1111/ ecog.04143
- Liu, C., Berry, P. M., Dawson, T. P., & Pearson, R. G. (2005). Selecting thresholds of occurrence in the prediction of species distributions. *Ecography*, 28(3), 385–393. https://doi.org/10.1111/j.0906-7590.2005.03957.x
- Liu, C., White, M., & Newell, G. (2013). Selecting thresholds for the prediction of species occurrence with presence-only data. *Journal of Biogeography*, 40(4), 778–789. https://doi.org/10.1111/jbi.12058
- Liu, G., & Godwin, I. D. (2012). Highly efficient sorghum transformation. Plant Cell Reports, 31(6), 999–1007. https://doi.org/10.1007/s0029 9-011-1218-4
- Liu, Q., Liu, H., Wen, J., & Peterson, P. M. (2014). Infrageneric phylogeny and temporal divergence of Sorghum (Andropogoneae, Poaceae) based on low-copy nuclear and plastid sequences. *PLoS One*, *9*(8). https://doi.org/10.1371/journal.pone.0104933
- Mace, E. S., Tai, S., Gilding, E. K., Li, Y., Prentis, P. J., Bian, L., Campbell,
 B. C., Hu, W., Innes, D. J., Han, X., Cruickshank, A., Dai, C., Frère,
 C., Zhang, H., Hunt, C. H., Wang, X., Shatte, T., Wang, M., Su, Z.,
 ... Wang, J. (2013). Whole-genome sequencing reveals untapped
 genetic potential in Africa's indigenous cereal crop sorghum.
 Nature Communications, 4, 1–9. https://doi.org/10.1038/ncomm
 s3320
- Mason, S. C., Palmer, G., Fox, R., Gillings, S., Hill, J. K., Thomas, C. D., & Oliver, T. H. (2015). Geographical range margins of many taxonomic groups continue to shift polewards. *Biological Journal of the Linnean Society*, 115(3), 586–597. https://doi.org/10.1111/bij.12574
- Maxted, N., Ford-Lloyd, B. V., & Hawkes, J. G. (2013). Plant genetic conservation: The in situ approach. Springer Science & Business Media.
- Meilleur, B. A., & Hodgkin, T. (2004). In situ conservation of crop wild relatives: Status and trends. *Biodiversity & Conservation*, 13(4), 663–684. https://doi.org/10.1023/B:BIOC.0000011719.03230.17
- Norton, S. L., Khoury, C. K., Sosa, C. C., Castañeda-Álvarez, N. P., Achicanoy, H. A., & Sotelo, S. (2017). Priorities for enhancing the ex situ conservation and use of Australian crop wild relatives. *Australian Journal of Botany*, 65(8), 638–645. https://doi.org/10. 1071/BT16236
- Olson, D. M., Dinerstein, E., Wikramanayake, E. D., Burgess, N. D., Powell, G. V. N., Underwood, E. C., & Kassem, K. R. (2001). Terrestrial Ecoregions of the World: A New Map of Life on Earth: A new global map of terrestrial ecoregions provides an innovative tool for conserving biodiversity. *BioScience*, 51(11), 933–938. https://doi. org/10.1641/0006-3568(2001)051[0933:Teotwa]2.0.Co;2

- Phillips, S. J., Anderson, R. P., Dudík, M., Schapire, R. E., & Blair, M. E. (2017). Opening the black box: An open-source release of Maxent. *Ecography*, 40(7), 887–893. https://doi.org/10.1111/ecog.03049
- Phillips, S. J., Anderson, R. P., & Schapire, R. E. (2006). Maximum entropy modeling of species geographic distributions. *Ecological Modelling*, 190(3-4), 231-259. https://doi.org/10.1016/j.ecolm odel.2005.03.026
- Pressey, R. L., Visconti, P., & Ferraro, P. J. (2015). Making parks make a difference: Poor alignment of policy, planning and management with protected-area impact, and ways forward. *Philosophical Transactions* of the Royal Society B: Biological Sciences, 370(1681), 20140280.
- Putnam, D. H., Lueschen, W. E., Kanne, B. K., & Hoverstad, T. R. (1991). A comparison of sweet sorghum cultivars and maize for ethanol production. *Journal of Production Agriculture*, 4(3), 377–381. https://doi. org/10.2134/jpa1991.0377
- Ronda, V., Aruna, C., Visarada, K., & Bhat, B. V. (2019). Sorghum for animal feed. In C. Aruna K. Visarada B. V. Bhat & V. A. Tonapi (Eds.), *Breeding Sorghum for diverse end uses* (pp. 229–238). Cambridge: Woodhead Publishing.
- Rosenow, D. T., & Clark, L. E. (1981). Drought tolerance in sorghum. p. 18-31. HD Loden and D. Wilkinson (ed.) Proc. 36th Annu. Corn and Sorghum Industry Res. Conf. Chicago, IL. 9-11 Dec. 1981. Am. Seed Trade Assoc., Washington, DC. Paper presented at the Drought tolerance in sorghum. p. 18-31. In HD Loden and D. Wilkinson (ed.) Proc. 36th Annu. Corn and Sorghum Industry Res. Conf. Chicago, IL. 9-11 Dec. 1981. Am. Seed Trade Assoc., Washington, DC.
- Sharma, H., & Franzmann, B. (2001). Host-plant preference and oviposition responses of the sorghum midge, Stenodiplosis sorghicola (Coquillett)(Dipt., Cecidomyiidae) towards wild relatives of sorghum. *Journal of Applied Entomology*, 125(3), 109–114.
- Sheth, S. N., Lohmann, L. G., Distler, T., & Jiménez, I. (2012). Understanding bias in geographic range size estimates. *Global Ecology and Biogeography*, 21(7), 732–742. https://doi. org/10.1111/j.1466-8238.2011.00716.x

Smithsonian. (2020). Smithsonian Collections.

- Spangler, R. E. (2003). Taxonomy of Sarga, Sorghum and Vacoparis (Poaceae: Andropogoneae). Australian Systematic Botany, 16(3), 279– 299. https://doi.org/10.1071/SB01006
- Sun, Y., Skinner, D., Liang, G., & Hulbert, S. (1994). Phylogenetic analysis of Sorghum and related taxa using internal transcribed spacers of nuclear ribosomal DNA. *Theoretical and Applied Genetics*, 89(1), 26–32. https://doi.org/10.1007/BF00226978
- Svancara, L. K., Brannon, J. R., Scott, M., Groves, C. R., Noss, R. F., & Pressey, R. L. (2005). Policy-driven versus evidence-based conservation: A review of political targets and biological needs. *BioScience*, 55(11), 989-995. https://doi.org/10.1641/0006-3568(2005)055[0989:PVECAR]2.0.CO;2

United Nations. (2019). Goal 2: Zero Hunger.

- USDA ARS NPGS. (2020). GRIN-Global.
- van Proosdij, A. S., Sosef, M. S., Wieringa, J. J., & Raes, N. (2016). Minimum required number of specimen records to develop accurate species distribution models. *Ecography*, 39(6), 542–552. https://doi. org/10.1111/ecog.01509
- Venkateswaran, K. (2003). Diversity analysis and identification of sources resistant to downy mildew, shoot fly and stem borer in wild sorghums. PhD thesis, Osmania University. Retrieved from http://oar.icris at.org/5472/1/T-63292.pdf
- Wooten, D. R. (2001). The use of Sorghum propinquum to enhance agronomic traits in sorghum PhD thesis, Texas A&M University. Retrieved from http://hdl.handle.net/1969.1/ETD-TAMU-2001-THESIS-W47
- Yu, J., & Tuinstra, M. R. (2001). Genetic analysis of seedling growth under cold temperature stress in grain sorghum. *Crop Science*, 41(5), 1438– 1443. https://doi.org/10.2135/cropsci2001.4151438x

-WILEY- Diversity and Distributions

BIOSKETCH

Harry Myrans is a PhD student at Monash University studying sorghum's crop wild relatives, with a particular interest in their physiology and how they could be used to mitigate problems related to cyanogenesis in forage sorghum. The co-authors on this article comprise biogeographers, genetic resource professionals and plant physiologists.

Author contributions: H.M., C.K.K. and R.G. conceived the research; H.M. compiled and processed occurrence data; M.V.D., C.K.K. and D.C. developed the methodologies and compiled and processed ecogeographic predictor and conservation analysis data; H.M. and M.V.D. performed the analyses; H.M. analysed the results and wrote the article; and all authors edited the article and approved the manuscript before submission.

SUPPORTING INFORMATION

Additional supporting information may be found online in the Supporting Information section.

How to cite this article: Myrans H, Diaz MV, Khoury CK, Carver D, Henry RJ, Gleadow R. Modelled distributions and conservation priorities of wild sorghums (*Sorghum* Moench). *Divers Distrib.* 2020;00:1–14. <u>https://doi.org/10.1111/</u> ddi.13166