

Available online at www.sciencedirect.com







The 2nd International Geography Symposium GEOMED2010

Plant species microendemism, rarity and conservation of pseudo - alpine zone of Kazdaği (Mt. Ida) national park - Turkey

Munir Ozturk^a*, Ismet Uysal^b, Ersin Karabacak^b, Sezgin Celik^c

^aEge University, Botany Department, Bornova, Izmir, Turkey.

^bCanakkale Onsekiz Mart University, Faculty of Science & Arts, Biology Dept., Canakkale-Turkey.

^cKırıkkale University, Faculty of Education, Depart. of Elementary Education, Kırıkkale, Turkey.

Abstract

Kazdag (Mt. Ida) forms a natural border between the Provinces of Canakkale and Balikesir in the north-western part of Turkey. It was declared as National Park in 1993 because of its rich plant cover, a restricted zone of Abies nordmanniana ssp. equi-trojani forest, natural beauty and mythology. The pseudo-alpine zone consists of 189 specific and infraspecific taxa of vascular plants. A total of 55 endemic taxa (29.10%) were recorded from this area. Out of these 22 (40%) taxa are restricted only to this area, and 5 taxa are non-endemic but rare in Turkey. In this paper, habitat characteristics, conservation strategies and management of these taxa are given. Our investigations revealed that, out of 55 taxa, 12 are critically endangered (CR), 10 endangered (EN), 11 vulnerable (VU), 9 not threatened (NT) and 18 with lower risk (LC). Although Hieracium idae, Dianthus arpadianus var. trojanus, Minuartia garckeana and Paronychia sintenisii are recorded as data deficient (DD) category in IUCN criteria, these taxa are transferred to CR category.

© 2011 Published by Elsevier Ltd. Open access under CC BY-NC-ND license.

Selection and/or peer-review under responsibility of The 2nd International Geography Symposium-Mediterranean Environment

Keywords: Conservation, critically endangered plants, endemism, Ida, Kazdag, Turkey

1. Introduction

All floristic studies undertaken in Turkey depict that biodiversity hotspots are of global priority for conservation due to their species richness and ratio of endemism. WWF has published the report which includes 122 important plant areas (OBA) whereas nature association (DD) has identified 305 key biodiversity areas (KB) on the basis of endemism in Turkey [6, 37] Kazdağı (Mt. Ida) situated in north-west Anatolian part of Turkey is one among these important nature areas. It lies between 39° 42' N latitudes and 26° 51' E longitudes. The highest peaks are Karatas hill (1774 m), Cilbak (1765 m) and Sarikiz (1720 m) [49] (Fig.1). The mountain forms a natural border between the Marmara and Aegean Regions, but phytogeographically it occupies the transition zone between Euro-Siberian and Mediterranean, with Irano-Turanian impacts in some areas. The summit of this mountain is called Karatas peak, which experiences a Mediterranean climate with an average temperature of 14.88 °C, the highest average temperature

^{*} Corresponding author. Tel.: 00-90-535-3098104; fax: none E-mail address: munirozturk@gmail.com

being 30.9 °C and the lowest -6.7 °C, and annual precipitation is 1500 mm m⁻² [33]. The precipitation regime is typical Mediterranean type with rainy winters. The aridity period is between June and September.

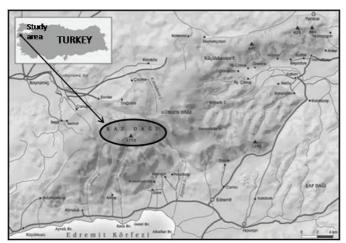


Fig. 1. Map showing the location of Kazdağı.

Kazdağı is a doubly plunging, NE-SW trending anticlinorium as a geological and geomorphological entity. Geologically it is composed of mainly high degree metamorphosed basement and sedimentary cover rocks. The metamorphic basement rocks are represented by gneiss, amphibolites, schist, marble, metaophiolite, migmatite and metagranites. The metamorphic rocks here are in the tectonic contact with Permian to Miocene sedimentary rocks and are intruded by the Oligo-Miocene granitoids. Pliocene and younger sedimentary rocks cover all these units with an unconformity. The mountain has attained its

present morphology after Miocene time, which got uplifted as metamorphic core complex by detachment faults (Fig. 2) [30].

The summit is windswept and bare with a relatively low tree-line due to exposure, but the slopes are at the edge of mild Mediterranean and colder continental climate zones, which hold a wealth of endemic flora, marooned here after the Ice Age. The climate at lower altitudes is hot and dry in the deforested landscape. The forests on the upper slopes consist mainly of Turkish Fir (*Abies nordmanniana* ssp. *equi-trojani*), which is mentioned as a distinct species *Abies equi-trojani* by some workers. The wood used for making Trojan horse is said to have been cut from these firs, but real evidence is lacking [49]. The presence of these unique fir forests has been the main reason for the declaration of south side of Kazdağı as a national park in 1993 [32]. From 1998 onwards much work has been done in the area. One of these studies is related to the project entitled "In Situ Conservation of Genetic Diversity in Turkey and in situ Gene Management Zones (GMZS)" supported by World Bank Global Environment Facility (GEF) [52].

The mountain is floristically included in the grid-square B1 [10]. Many investigators starting from the year 1779 have collected plants from this area [13]. The ecology and vegetation of the area too has attracted the attention of many workers [1,2,3,7, 14,15,16,17, 18, 23,24,31,35,36,48,51,54,55,57,59,60].

2. Ethnology of Kazdağı

There are actually two mountains with the same name in the Mediterranean, first one on the Island of Crete (Greece) known as "Mount Ida" the legendary birthplace of the king of the ancient gods and sacred to the goddess Rhea, with a cave in which Zeus was reared. The second one is Kazdağı (Mount Ida-Mount of Goddess) the mountain, in the environs of ancient TROY-northwest Anatolia and both are recorded as sacred. The mountain is known as one of the oldest settlements from antique period, a cradle of rich and poetic myths, with 1001 springs amidst the lush green plant cover. Famous legendary person Paris was brought up here, fell in love with the nymph Oinone here. First beauty competition in the world was held here and Aphrodite was declared as the most beautiful woman. Mythologically after the decision of Zeus three goddesses Hera, Athena and Aphrodite were led by Hermes to Mount Ida (near Troy) in order to be judged by Paris. It is the place where the marriage ceremony of beautiful sea mermaid Thetis and Peleus took place and here Aphrodite won the apple of Eris, Paris the hand of Helen and World the Trojan Wa r [9].

The mountain in Turkey was inhabited by nomadic Turkmen and Yoruk tribes who immigrated to Anatolia after 1071. The Turkmen tribes also consider it as a sacred mountain. Some stories are narrated regarding the Turkmen shepherd Baba Cilbak, his daughter Sarikiz (Golden Maiden) and the goose, who were living in the village of Gure near Edremit. The summit Sarikiz Peak is named after the daughter and the place where her father died is called Baba Dagi. Every year in the third week of August a special ceremony is organized here by the nomadic Turkmen tribes. The visitors come to the open tomb, light candles, write in the tomb's notebook or collect small wish stones around the tomb [8].

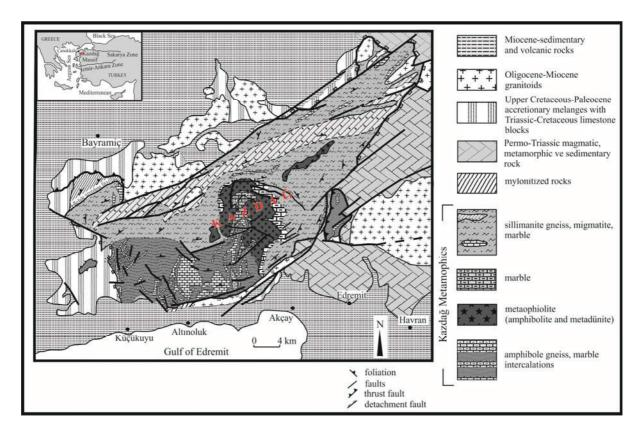


Fig. 2. Map showing geological features of Kazdağı (Duru et al, 2004).

3. Methods

The pseudo-alpine zone was visited on seasonal basis between 2003-2009 and specimens were collected. These were dried and are deposited at the Canakkale Onsekiz Mart University Herbarium of Biology Department. The specimens were identified with the help of Flora of Turkey and the East Aegean Islands [11,12] and Flora Europaea [53]. For re-evaluation of threat status of taxa ecological and geographical data was collected and compared with the Red List criteria [20, 28]. The author abbreviations were scanned in the International Plant Names Index (http://www.ipni.org) and Authors of Plant Names [5].

4. Results

Phytogeographically Turkey occupies an important position in the world from the viewpoint of plant genetic resources and genetic diversity. It is a meeting place for the two Centres of Diversity and Origin; the Near East and the Mediterranean which overlap here. This location together with a great variety of geomorphologic, topographical and climatic features is responsible for its large diversity of habitats and richness of plants vis-à-vis their endemism. The number of taxa lies around 8745, with 3300 endemics [19,40,41]. Very recently about 1.000 new taxa have been listed by Guner et al. [27]. According to the "In-Situ Protection of Genetic Resources Project" which aims at the protection of wild relatives of cultivated plants as important sources from the point of view of global dimension the forest areas have received a special attention. One of these areas is Kazdağı due to its rich plant diversity and endemism [56]. This mountain is the gene centre of West Anatolian region. The endemic and rare taxa have been preserved on different geological massifs and especially in the pseudo alpine zone. Our obervations and the papers published on this mountain reveal that nearly 800 vascular plant taxa belonging to 101 families show distribution on this mountain. The high mountain vegetation comprises of four plant communities depending on rock types. The pseudo-alpine zone of this mountain is a composite of high-altitude enclaves.



Fig. 3. Some endemic and rare plants and their habitats on Kazdağı. A. Siliceous pasture, B. Calcareous rocks, C. Matthiola trojana, D. Asperula sintenisii, E. Thymus pulvinatus, F. Hypericum kazdaghense, G. Sideritis trojana, H. Armeria trojana, I. Achillea frasii var. trojana, J. Centaurea athoa, K. Allium kurtzianum, L. Linum boissieri (Photos: E. Karabacak).

In all 189 specific and infraspecific taxa of vascular plants belonging to 132 genera and 52 families were collected from the pseudo-alpine zone. The number of endemics in this zone is 55 with a ratio of 29.10 percent and 22 of these (40 %) are completely restricted to this area. Our plant collection trips in the area since 1988 revealed that these taxa are spread over different habitats like rocky slopes, calcareous grassland, sub-alpine grassland, calcareous peaks, calcareous slopes, calcareous rocks, mountain rocks, mountain grassland, mountain step, mountain slopes, moss covered areas, forest clearings, alpine grasslands, gravels, rocky scrubs, under forest, coppices, watersides, siliceous rocks, rocky grassland, pastures, scrubby slopes, and siliceous slopes. A major number of taxa is found on schist and calcareous rocks covered by non-calcareous brown forest soil [31]. Although ratio of endemism is lower than general flora of Turkey (34%), it is higher than overall floral endemism in West Anatolia. The red list categories of the endemic and non-endemic rare species according to IUCN [28] are given in table 1. The table shows that out of 55 taxa 12 are critically endangered (CR), 10 endangered (EN), 11 vulnerable (VU), 9 not threatened (NT) and 18 with lower risk (LC). Although *Hieracium idae*, *Dianthus arpadianus* var. *trojanus*, *Minuartia garckeana* and *Paronychia sintenisii* are recorded as data deficient (DD) category in IUCN criteria, these taxa are transferred to CR category (Table 2).

 Table 1. Endemic and rare plant list pseudo-alpine zone in Kazdağı Mountain (asterisk (*) is given as non-endemic but rare taxa)

Plant Name	Family	Pattern	IUC	Habitat and substrate
Abies nordmanniana (Stev.) Spach subsp. equi-trojani	Pinaceae	Tree	NT	Forest
Acer hyrcanum Fisch. & Mey. subsp. keckianum (Pax.)	Aceraceae	Tree	NT	Coppices
Achillea fraasii Sch.Bip. var. troiana Heimerl	Asteraceae	Herbaceous	CR	Calcareous rocks
Achillea nobilis L. subsp. sipylea (O.Schwarz) Bässler	Asteraceae	Herbaceous	NT	Calcareous rocks
Alchemilla hirsutiflora (Buser) Rothm.	Rosaceae	Herbaceous	VU	Forest and waterside
Allium kurtzianum Asch. & Sint. ex Kollmann	Alliaceae	Bulbous	EN	Mountain slopes
Allium phrygium Boiss.	Alliaceae	Bulbous	LC	Mountain steppe
Allium sibthorpianum Schult.f.	Alliaceae	Bulbous	LC	Calcareous rocks
Armeria trojana Bokhari & Quézel	Plumbaginaceae	Herbaceous	EN	Siliceous rocks
Asperula sintenisii Asch. ex Bornm.	Rubiaceae	Sub-scrub	EN	Siliceous rocks
Astragalus heldreichii Boiss.	Fabaceae	Scrub	VU	Rocky grassland
Astragalus idae Sirjaev	Fabaceae	Scrub	VU	Alpine grassland, rocks
Asyneuma rigidum (Willd.) Grossh. subsp.	Campanulaceae	Herbaceous	LC	Rocky slopes, pastures
Asyneuma virgatum (Labill.) Bornm. subsp.	Campanulaceae	Herbaceous	LC	Rocks
Bromus sipyleus Boiss.	Poaceae	Herbaceous	EN	Scrubby slopes
Carduus nutans L. subsp. falcato-incurvus P.H.Davis	Asteraceae	Herbaceous	NT	Calcareous rocks
Carduus nutans L. subsp. trojanus P.H.Davis	Asteraceae	Herbaceous	NT	Calcareous rocks
Carex distachya Desf. subsp. phyllostachioidea	Cyperaceae	Herbaceous	VU	Pastures
*Centaurea athoa DC.	Asteraceae	Herbaceous	VU	Siliceous slopes
Centaurea odyssei Wagenitz	Asteraceae	Scrub	CR	Calcareous rocks
Cirsium steirolepis Petrak	Asteraceae	Herbaceous	CR	Mountain forest
Crocus gargaricus Herb. subsp. gargaricus	Iridaceae	Bulbous	NT	Grassland, forest
Dianthus anatolicus Boiss.	Caryophyllaceae	Herbaceous	LC	Rocky slopes and pastures
Dianthus arpadianus Ade & Bornm. var. trojanus	Caryophyllaceae	Herbaceous	CR	Calcareous rocks
Dianthus erinaceus Boiss. var. alpinus Boiss.	Caryophyllaceae	Herbaceous	VU	Rocky slopes
*Doronicum austriacum Jacq.	Asteraceae	Herbaceous	VU	Rocky grassland
Euphorbia anacampseros Boiss. var. anacampseros	Euphorbiaceae	Herbaceous	LC	Mountain slopes
Ferulago idaea Ozhatay & E.Akalın	Apiaceae	Herbaceous	CR	Siliceous rocks
Festuca ustulata (Hack. ex St.Yves) MarkgrDann.	Poaceae	Herbaceous	EN	Sub-alpine pastures
Hieracium idae (Zahn) Sell & C.West	Asteraceae	Herbaceous	CR	Rocks
Hypericum kazdaghense Y.Gemici & E.Leblebici	Clusiaceae	Herbaceous	EN	Siliceous rocks and pastures
Jasione idaea Stoj.	Campanulaceae	Herbaceous	VU	Rocky slopes
Linum hoissieri Asch. & Sint. ex Boiss	Linaceae	Herbaceous	EN	Calcareous rocks
Matthiola trojana Dirmenci, Satıl & Tümen	Brassicaceae	Herbaceous	CR	Calcareous rocks
Minuartia anatolica (Boiss.) Woron var. anatolica	Caryophyllaceae	Herbaceous	LC	Mountain rocks
*Minuartia garckeana (Asch. & Sint. Ex Boiss.) Mattf.	Caryophyllaceae	Herbaceous	CR	Micaceous gravel
Minuartia juressi subsp. asiatica	Caryophyllaceae	Herbaceous	LC	Rocky slopes
Muscari bourgaei Baker	Hyacinthaceae	Bulbous	LC	Calcareous rocks and mountain pas
Nepeta sibthorpii Benth. Subsp. tumeniana Dirmenci	Lamiaceae	Herbaceous	CR	Rocky slopes
Papaver strictum Boiss. & Bal.	Papaceraceae	Herbaceous	NT	Limestone rocks
Paronychia chionaea Boiss. subsp. chionaea var.	Caryophyllaceae	Herbaceous	EN	Rocky slopes
*Paronychia sintenisii Chaudhri	Caryophyllaceae	Herbaceous	CR	Rocky slopes
Picris olympica Boiss.	Asteraceae	Herbaceous	LC	Mountain slopes, alpine pastures
Pterocephalus pinardii Boiss.	Dipsacaceae	Herbaceous	LC	Calcareous mountain slopes
Ranunculus dissectus M.Bieb. subsp. sibthorpii	Ranunculaceae	Rhizomatous	LC	Alpine pastures, limestone rocks
Saponaria chlorifolia Kunze	Caryophyllaceae	Herbaceous	LC	Rocky slopes
		Herbaceous	VU	
*Saxifraga sancta Gris.	Saxifragaceae			Calcareous peaks
Secale cereale L. var. ancestrale (Zhuk.) Kit Tan	Poaceae	Herbaceous	VU	Calcareous pastures

Sedum lydium Boiss.	Crassulaceae	Succulent	LC	Rock with covered moss
Senecio castagneanus DC.	Asteraceae	Herbaceous	LC	Rocky slopes, forest clearing
Sideritis trojana Bornm.	Lamiaceae	Herbaceous	CR	Calcareous slopes
Silene bolanthoides Quézel , Contandr. &	Caryophyllaceae	Herbaceous	EN	Alpine grassland
Silene sipylea O.Schwarz	Caryophyllaceae	Herbaceous	VU	Calcareous slopes
Stachys cretica L. subsp. smyrnaea Rech.f.	Lamiaceae	Herbaceous	LC	Calcareous rocks
Thymus cherlerioides Vis. var. cherlerioides	Lamiaceae	Scrub	NT	Gravels and rocks
Thymus pulvinatus Celak.	Lamiaceae	Scrub	CR	Calcareous rocks
Thymus sipyleus Boiss. subsp. sipyleus var. sipyleus	Lamiaceae	Scrub	LC	Rocky slopes
Verbascum scamandri Murb.	Scrophulariaceae	Herbaceous	EN	Mountain slopes
Veronica caespitosa Boiss. var. caespitosa	Scrophulariaceae	Woody herb	LC	Calcareous rocks
Veronica elmaliensis M.Fischer	Scrophulariaceae	Herbaceous	NT	Rocky scrubs

Table 2. The number of taxa omn the basis of data published in the red list

	Red list cate	Red list categories						
	CR	EN	VU	NT	LC			
Endemic	10	10	8	9	18			
Non-endemics	2	-	3	-	-			

Many endemics show a restricted distribution flourishing only on this mountain, notable among these are Allium kurtzianum, Armeria trojana, Asperula sintenisii, Astragalus idae, Festuca ustulata, Hieracium idea, Hypericum kazdaghense, Jasione idaea, Sideritis trojana, Ferulago idaea, Centaurea odyssei, Matthiola trojana, and Nepeta sibthorpii ssp. tumeniana. Some rare but non endemic taxa too are found to grow only here in Turkey for example; Centaurea athoa and Saxifraga sancta (Fig. 3). The economically important medicinal, aromatic and ornamental plants growing around the summit area of Kazdağı are Armeria trojana, Dianthus erinaceus ssp. alpina, Sideritis trojana, Micromeria juliana, Salvia tomentosa, Stachys cretica ssp. smyrnaea, and Thymus species [50].

The critically endangered (CR) taxa like Achillea fraasii var. troiana, Centaurea odyssei, Ferulago idaea, Hieracium idae, Matthiola trojana, Nepeta sibthorpii ssp. tumeniana, Sideritis trojana and Thymus pulvinatus are found on narrow fields and restricted habitats (Table 1). Out of these, Sideritis trojana (Sarikiz Sage) and Thymus pulvinatus (Kazdağı thyme) are overexploited by the public as herbal teas [2,58]. Sideritis trojana is widely used by the locals for the treatment of throat-ache and cold. Likewise, Thymus pulvinatus "curative thyme" is used as medicinal plant and populations are destroyed by severe collections [4].

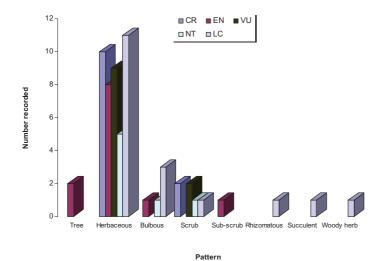


Fig. 4. The plant forms in the study area and their status in the red data book.

The number of plant forms and their risk categories are presented in Fig. 4. Most of the plants (nearly 72 %) collected from the study area are herbaceous. In general one tenth are shrubs, 8 percent bulbous, 3 percent trees and 1.7 percent semi-shrubs, 1.7 percent rhizomatous, 1.7 percent succulents and 1.7 percent woody herbs. Nearly two thirds of herbaceous taxa prefer calcareous rocks, slopes, peaks, pastures, mountain and rocky slopes, clearings, and scrub areas. There are 4 CR, 3 NT, 3 VU, 2 LC and 1 EN taxa found on calcareous habitats and 6 LC, 3 CR, 3 VU,

1 EN, and 1 NT on other ones (total 14). Bulbous plants differ from herbaceous, shrubs and semi-shrubs in terms of their places on the red list regardless of their habitat. Although 10 plants are under CR and 9 under VU categories, 11

plants under LC category are among herbaceous plants and 2 under CR and 2 under VU categories are under shrubs and semi-shrubs (Table 1). No bulbous plants were recorded under VU and CR categories, possibly indicating that bulbous plants have more successful adaptive strategies and are more successful against the biotic pressures as well as changing environments on this mountain. Rhizomatous, woody herbs, succulent plants and trees examined were all found to be either not threatened (NT) or come under lower risk (LC).

5. Conclusions

Many papers have been published on the sustainable use of our plant diversity in Turkey [21, 22, 25, 26, 34, 38, 39,40,41,42,43,44,45,46,47,61]. Kazdagi, with its historical past, botanical and ethnobotanical richness is a strong candidate for ecotourism. The mountain is recorded as "Important Plant Area (IPA)" by Planta Europa and WWF. However, several factors are threatening the area such as; summer houses, tourism, expansion of agricultural areas, excessive grazing, collection of wild plants for export, afforestation, fire. Every year in August large number of people come to this mountain during Turkmen Ceremony and most of them collect medicinal, endemic and rare species unconsciously which has adverse affects on the plant diversity [8].

As stressed by Satıl et al as [51] well; in order to protect the existing biodiversity there is a need for in-situ protection methods, attempts should be made to bring down the grazing pressures in the area, local people should be involved in this process, voluntary cooperation of the civilian community is very important for success, there is an immediate need for educating residents living close to the in situ preservation area, although this area has been designated as a pilot region, it still requires special protection and support through ex-situ conservation methods. In order to protect the critically endangered (CR) taxa found on narrow fields and restricted habitats, together with the medicinal plants and populations which are destroyed by severe collections, most important step is zonation of Park area and clearcut demarcation of protection zones encircled by buffer zones. Ther is great need for studies like population ecology of species facing threat and preparation of a computerised data base with regular updating programme. For eco-tourism and celebration of Turkmen festival in an eco-friendly manner footpaths should be constructed for visitors and signs hanged depicting caution measures. The information should be given to the visitors coming to this region and locals educated about the value of rich plant diversity of this area. All this will be successful only if an active participation from local communities and NGO representatives is acheived in this protection programme. The conservation approaches must coincide with changing cultural attitudes that value native species and landscapes as a source of identity and spiritual significance. In the past native landscapes and species were mostly confined to remote situations, but recent decades have seen people protecting native species in their own communities [29]. For this reason, some of the endemic and rare plant species have been transferred for ex-situ conservation to Canakkale Onsekiz Mart University, Rock Garden of Biology Department. Seed bank is being established by making seasonal collections from the wild. There is also a need for the establishment of two centres around siliceous and limestone rocks for in-situ conservation in the area in order to protect their essential floral elements.

Acknowledgements

Our special thanks go to the Management group of Kazdag National Park for their full cooperation during our field trips.

References

- [1] Akalın, E., Pimenov, M.G., (2004), Ferulago trojana (Umbelliferae), A new species from western Turkey. Botanical Journal of the Linnean Society, 146: 499–504.
- [2] Baser, K.H.C. Satıl, F., Tumen, G., (2001 a), Thymus pulvinatus Celak. The KaracaArboretum Magazine 6(1): 39-42.
- [3] Baser, K.H.C., Satıl, F., Tumen, G., (2001 b), Sideritis athoa Papanikolau & Kokkini. The Karaca Arboretum Magazine 6(1): 35-38.
- [4] Baser, K.H.C., (2009), Most Widely Traded Plant Drugs of Turkey. In: Traditional and Alternative Medicine-Research & Policy Perspectives (Eds.: Tuley De Silva et al.), Chapter 46: 443-454, NAM-Daya Publ. House, Delhi-India.
- [5] Brummit, R.K., Powel C.E., (1992), Authors of Plant Names. London, UK: Royal Botanic Garden, Kew.
- [6] Celik, A., Baslar, S., Guvensen, A., Ozturk, M., (2003), Role of National Parks in TURKEY-A Case Study from Dilek Peninsula-Great Menderes Delta National Park. Pakistan Journal of Botany 35(5): 641-658.
- [7] Celik, S., Uysal, I., Menemen, Y., (2005), Centaurea species in Turkey (A): Centaurea odyssei Wagenitz (Asteraceae) in Kazdağı (Mt. Ida) National Park. Journal of Biodiversity Science and Management. 1: 113-120.
- [8] Celik, S., Karabacak, E., Uysal, I., (2008), Plants Collected from Mythological Kazdağı (Mt.Ida) National Park, West Turkey by Turkmens and their Folk, Cultural and Social Uses. *European Journal of Scientific Research*. 19(4): 835-843.

- [9] Cook, J. M., (1973), The Troad, An archaeological and topographical study. Oxford Univ. Press., 443 pp.
- [10] Davis, P.H. (ed), (1965), Flora of Turkey and the East Aegean Islands (Vols 1). Edinburgh, Scotland: Edinburgh Univ. Press.
- [11] Davis, P.H. (ed), (1965-1985), Flora of Turkey and the East Aegean Islands (Vols 1-9). Edinburgh, Scotland: Edinburgh Univ. Press.
- [12] Davis, P.H., Mill, R.R., Tan, K. (eds.), (1988), Flora of Turkey and the East Aegean Islands (Vol.10) (supplement 1). Edinburgh, Scotland: Edinburgh Univ. Press.
- [13] Demiriz, H., (1993), An annotted bibliyography of Turkish flora and vegetation, Tubitak Yayınları, Ankara, 670 pp.
- [14] Dirmenci, T., (2005), A new subspecies of Nepeta (Lamiaceae) from Turkey. Botanical Journal of the Linnean Society, 147: 229-233.
- [15] Dirmenci, T., Satil, F., Tumen, G., (2004), Kazdağı Milli Parkı'nın bazı endemik ve nadir türleri. XVII. Ulusal Biyoloji Kongresi, 21-24 Haziran 2004, p. 102, Adana.
- [16] Dirmenci, T., Satil, F., Tumen, G., (2005), A New Records for the Flora of Turkey: *Iberis saxatilis* L. (Brassicaceae). Turkish Journal of Botany 29: 471-474.
- [17] Dirmenci, T., Satil, F., Tumen, G., (2006), A new species of *Matthiola R.Br.* (Brassicaceae) from Turkey. Botanical Journal of the Linnean Society 151: 431-435.
- [18] Efe, R., Soykan, A., Sonmez, S., Curebal, I., (2010), Edremit'in Anitsal ve Korunmaya Deger Agaclari. Edremit Belediyesi, Kultur Yayinlari:5, 405 pp.
- [19] Ekim, T., (2009), The Rare and Endemics of Turkey. Turkiye Is Bankasi Kultur Yayinlari: 13837, 537 pp.
- [20] Ekim, T., Koyuncu, M., Vural, M., Duman, H., Aytac, Z., Adıguzel, N., (2000), Red Data Book of Turkish Plants. Van, Turkey: Turkish Association for the Conservation of Nature and Van Centennial University, 246 pp.
- [21] Erdem, U., Ozturk, M., Ozdemir, F., Sayar, A., Katagan, T., (1995), Conservation of ecological diversity in Turkey. OKEANOS'95 Colloquue, Sci. Int., Montpellier-France, 167-171.
- [22] Feoli, E., Giacomich, P., Mignozzi, K., Ozturk, M., Scimone, M., (2003), Monitoring desertification risk with an index integrating climatic and remotely-sensed data: An example from the coastal area of Turkey. Management of Environmental Quality: An Intern. Journal, 14(1): 10-21.
- [23] Gemici, Y., Acar, I., Gork, G., Leblebici, E., (1998 a), Contributonsa À L'Étuda de la flore du Kazdag (Balikesir) I. Journal of Faculty of Science Aegean University Ser B 15(2): 1-16.
- [24] Gemici, Y., Secmen, O., Gork, G., Acar, I., Ozel, N., (1998 b), Plant diversity on Kazdaglari (Mt. Ida). In: The Proceedings of International Symposium on in situ Conservation of Plant Genetic Diversity, Eds.: Zincirci, N., Z. Kaya, Y. Anikster and Adams, W.T., Turkey, pp. 281-288, Ankara, Turkey: Central Research Institute for Field Crops Publication.
- [25] Gucel, S.,Ozkan, K.,Celik, S.,Yucel, E., Ozturk, M., (2008), An Overview of the Geobotanical Structure of Turkish *Pinus sylvestris* and *Carpinus betulus* Forests. Pakistan Journal of Botany, 40(4): 1497-1520.
- [26] Guleryuz, G., Ozturk, M., (2010), Nitrogen mineralization in a high altitude ecosystem in the Mediterranean phytogeographical region of Turkey. The Journal of Environmental Biology- 31(4/5)10: 503-514.
- [27] Guner, A., Ozhatay, N., Ekim, T., Baser, K.H.C. (eds.), (2000), Flora of Turkey and East Aegean Islands (Vol. 11) (supplement 2). Edinburgh, Scotland: Edinburgh Univ. Press.
- [28] IUCN, (2001), The IUCN Red List Categories and Criteria Version 3.1 [WWW document]. URL.http://www.iucn.org/themes/ssc/redlists/RLcats2001booklet.html.
- [29] Jay, M., (2005), Recent changes to conservation of New Zealand's native biodiversity. New Zealand Geographer 61: 131-138.
- [30] Duru, M., Pehlivan, S., Sentürk, Y., Yavas, F. & Kar, H. (2004). New Results on the Lithostratigraphy of the Kazdağ Massif in Northwest Turkey. *Turkish Journal of Earth Sciences* 13: 177-186.
- [31] Karabacak, E., Uysal, I., Oner, S., (2006), Flora of Kazdag (Mt. Ida) pseudo-alpine zone, Turkey. Sofia, Bulgaria: IV Balkan Botanical Congress in Sofia, Scientific Area B, No. 55.
- [32] Kaya, Z., Kun, E., Guner, A., (1998), National plan for in situ conservation of plant genetic diversity in Turkey. In: The proceedings of International Symposium on in situ Conservation of Plant Genetic Diversity, eds.: Zencirci, Z., Kaya, Z., Anikster, Y. & Adams, W.T., pp 33-47. Ankara, Turkey: Central Research Institute for Field Crops Publication.
- [33] Koc, T., (2003), The condition report of Canakkale Residential 2003. (Finished, Project Coordinator). Canakkale, Turkey: Canakkale Local Agenda 21 and Canakkale municipality Canakkale (in Turkish).
- [34] Nurlu, E., Erdem, U., Ozturk, M., Guvensen, A., Turk, T., (2008), Landscape, Demographic Developments, Biodiversity and Sustainable Land Use Strategy: A Case Study on Karaburun Peninsula, Izmir, Turkey, In: Use of Landscape Sciences for The Assessment of Environmental-Security, Petrosillo, I. et al. (eds.), Springer, The Netherlands, pp.357-368.
- [35] Ozel, N., (1999), Phytosociologic and phytoecologic studies on forest vegetation in Kazdaglari. Izmir, Turkey: Ege Forestry Research Institute Technical Bulletin No: 11.
- [36] Ozhatay, N., Akalın, E., (2000), A new species of *Ferulago* W.Koch (Umbelliferae) from North-West Turkey. Botanical Journal of the Linnean Society 133: 535-542.
- [37] Ozhatay, N., Byfield, A., Atay, S., (2003), The Important Plant Areas of Turkey, WWF Turkey, 88 pp.
- [38] Ozturk, M., Yucel, E., Yarci, C., Celik, A., Aksoy, A., (1998), Plant diversity in the Turkish black sea region and strategies for its conservation. NATO-ARW, Batumi-Georgia, Kluwer Acad. Publ., (Eds. V.Kotlyakov, M. Uppenbrink, V.Metreveli), pp. 155-173.
- [39] Ozturk, M., Ergin, M., Akçiçek, E., (2006), Ecology, Sustainability, and Stewardship. Proc. of the 13th IAS Science Conference on "Energy for Sustainable Development" and "Science for the Future of the Islamic World and Humanity," Kuching/Sarawak, Malaysia (2003) (Eds. Ergin, M. & Zou'bi, M.R.). Islamic World Academy of Sciences (IAS). National Printing Press, Amman, Jordan, pp. 261-278.
- [40] Ozturk, M., Celik, A., Guvensen, A., Hamzaoglu, E., (2008 a), Ecology of tertiary relict endemic *Liquidambar orientalis* Mill. forests. Forest Ecology and Management, 256: 510-518.
- [41] Ozturk, M., Gucel, S., Sakcali, S., Gork, C., Yarci, C., Gork, G., (2008 b), An overview of plant diversity and land degradation interactions in the eastern Mediterranean. Chapter 15, In: Natural Environment and Culture in the Mediterranean Region (Eds. Efe et al.), Cambridge Scholars Publ., UK, pp: 215-239.

- [42] Ozturk, M., Okmen, M., Guvensen, A., Celik, A., Gucel, S., (2010 a), Land Degradation, Urbanisation and Biodiversity in the Gediz Basin-Turkiye. In: "ULE-2009"-International Workshop on Urbanisation, Land Use, Land Degradation and Environment, Denizli, Turkey, (Eds.Ozturk etal.) NAM Book.
- [43] Ozturk, M., Gucel, S., Altundag, E., Celik, S., (2010 b), Turkish Mediterranean medicinal plants in the face of climate change. In: Medicinal Plants in Changing Environment (Eds. Ahmad et al.), Capital Publishing Company, New Delhi, India, Chapter 5, pp: 50-71.
- [44] Ozturk, M., Gucel, S., Kucuk, M., Sakcali, S., (2010 c), Forest, Climate Change & Forest Fires in the Mediterranean Region of Turkey. Journal of Environmental Biology-Special Issue, 31: 1-9.
- [45] Ozturk, M., Dogan, Y., Doulis, A., Sakcali, S., Karam, F., (2010 d), Ecophysiological responses of some maquis (*Ceratonia sisliqua L., Olea oleaster* Hoffm. & Link, *Pistacia lentiscus L.* and *Quercus coccifera L.*) plant species to drought in the east Mediterranean. Journal of Environmental Biology-Special Issue, 31: 233-245.
- [46] Ozturk, M., Celik, A., Yarci, C., Aksoy, A., Feoli, E., (2002), An overview of plant diversity, land use and degradation in the Mediterranean region of Turkey. Environmental Management & Health, 13(5): 442-449.
- [47] Ozturk, M., Kebapci, U., (2005), Biodiversity & Conservation: Past, Present and Future. Xth EURECO-European Ecological Congress, 8-13 November, Kusadasi, p. 9.
- [48] Pamukcuoglu, A., (1976), Kazdaglari'nin Bitki Cografyası Uzerinde Incelemeler. Ataturk Univ. Yay No: 342, Fen Fak. Yay. No: 38, Ankara.
- [49] Rix, M., (2002), Wild about Ida: the glorious flora of Kaz Dagi and the Vale of Troy. Cornucopia 26.
- [50] Sacli, S., Akalin E., (2001), Preliminary Ethnobotanical Study From Kaz Dağı (Balikesir/Canakkale) I: Uses And Vernacular Names, Turkey-J. Fac. Pharm., 34 (2): 9-16.
- [51] Satıl, F., Dirmenci, T., Tumen, G., (2006) Classification of Priority Conservation Areas in Kazdağı National Park and Their Important Plants, Kazdağları II. Ulusal Sempozyumu Bildirileri, (Ed. Salih Sonmezisik), pp. 391-401, 22-25 Haziran 2006, Çanakkale.
- [52] Tan, A., (1998), Current Status of Plant Genetic Resources Conservation in Turkey. In: International Symposium on In situ Conservation of Plant genetic Diversity, eds. N. Zencirci, N., Kaya, Z., Anikster, Y. & Adams, W.T., pp. 5-16. Turkey: Central Research Institute for Field Crops.
- [53] Tutin, T.G., Heywood, V.H., Burges, N.A., Valentine, D.H., Walters, S.M., Webb, D.A., (1964-1980), Flora Europaea (Vols.1-5), Cambridge Univ. Press, Cambridge, UK.
- [54] Uysal, I., (1992), Kazdağı (B1 Balıkesir) Endemik bitkileri üzerinde araştırmalar I. Allium flavum L. ssp. flavum var. minus Boiss. ve Muscari latifolium Kirk. Doğa Turk J Bot, 16: 299-310.
- [55] Uysal, I., (1999), Morphological, anatomical and ecological studies on two Turkish Endemic species collected from Kazdağı (B1 Balıkesir) Allium sibthorpianum Schultes & Schultez fil. and Allium reuterianum Boiss. Turk J Bot. 23(2): 137-149.
- [56] Uysal, I., (2010), An overview of plant diversity of Kazdağı (Mt.Ida) Forest National Park, Turkey. Journal of Environmental Biology, 31: 141-147
- [57] Uysal, I., Ozturk, M., Pirdal, P., (1991 a), Morphology, anatomy and ecology of endemic species, *Sideritis trojana* Bornm. Doga-Tr. J. of Botany 15: 371-379.
- [58] Uysal, I., Ozturk, M., (1991 b), *Digitalis trojana* Ivan Endemik Turunun Morfolojisi, Anatomisi ve Ekolojisi. Anadolu Univ. Fen-Edeb. Fak. Derg., 3(1): 63-61.
- [59] Uysal, I., Yucel, E., Pirdal, M., Ozturk, M., (1999), Environmental dilemma and principles of environmental science. Ekoloji 8,31,9-13.
- [60] Yaltırık, F., (1973), A review of the Chronological Variation in the Taxonomy of the *Abies equi-trojani*. Kazdağı Göknarı ve Türkiye Florası Uluslararası Simpozyum Bildirileri, p. 29-36, İstanbul.
- [61] Yucel, E., Asan, Z., Oz, M., Ozturk, M., (1998), Studies on the determination of recreational demand value for some recreation areas inside the forest in Eskisehir. Ekoloji, 7(26): 21-26.