



In accordance with Federal civil rights law and U.S. Department of Agriculture (USDA) civil rights regulations and policies, the USDA, its agencies, offices, and employees, and institutions participating in or administering USDA programs are prohibited from discriminating based on race, color, national origin, religion, sex, gender identity (including gender expression), sexual orientation, disability, age, marital status, family/parental status, income derived from a public assistance program, political beliefs, or reprisal or retaliation for prior civil rights activity, in any program or activity conducted or funded by USDA (not all bases apply to all programs). Remedies and complaint filing deadlines vary by program or incident.

Persons with disabilities who require alternative means of communication for program information (e.g., Braille, large print, audiotape, American Sign Language, etc.) should contact the responsible Agency or USDA's TARGET Center at (202) 720-2600 (voice and TTY) or contact USDA through the Federal Relay Service at (800) 877-8339.

To file a program discrimination complaint, complete the USDA Program Discrimination Complaint Form, AD-3027, found online at https://www.ascr.usda.gov/complaint_filing_cust.html and at any USDA office or write a letter addressed to USDA and provide in the letter all of the information requested in the form. To request a copy of the complaint form, call (866) 632-9992. Submit your completed form or letter to USDA by: (1) mail: U.S. Department of Agriculture, Office of the Assistant Secretary for Civil Rights, 1400 Independence Avenue, SW, Washington, D.C. 20250-9410; (2) fax: (202) 690-7442; or (3) email: program.intake@usda.gov.

USDA is an equal opportunity provider, employer, and lender.

El Yunque National Forest

and Luquillo Experimental Forest

Atlas

Maya Quiñones Isabel K. Parés William A. Gould Grizelle González Kathleen McGinley Pedro Ríos JUNE 2018











Authors

MAYA QUIÑONES is a geographer and cartographer, U.S. Department of Agriculture (USDA), Forest Service, International Institute of Tropical Forestry, Río Piedras, PR. Role: cartography, research, writing, analysis, graphic design, and translation.

Email: mquinones@fs.fed.us

ISABEL K. PARÉS RAMOS is an environmental scientist, geographer, and urbanist for Urbánica, P.C., and is the Coordinator of the USDA Caribbean Climate Hub, Forest Service, International Institute of Tropical Forestry, Río Piedras, PR. Role: graphic design, research, cartography, analysis, writing, and translation.

Email: iparesramos@fs.fed.us

WILLIAM A. GOULD is a research ecologist, USDA Forest Service, International Institute of Tropical Forestry, Río Piedras, PR, and is Director of the USDA Caribbean Climate Hub. Role: conception and writing. Email: wgould@fs.fed.us

GRIZELLE GONZÁLEZ is the project leader, Research and Development Unit, USDA Forest Service, International Institute of Tropical Forestry, Río Piedras, PR, and is an adjunct professor, Department of Biology and Department of Environmental Sciences, University of Puerto Rico. She is director of the Sabana Field Research Station in Luquillo, PR, and is principal investigator of the Luquillo Long Term Ecological Research Program and the Luquillo Critical Zone Observatory. Role: science research lead. Email: ggonzalez@fs.fed.us

KATHLEEN McGINLEY is a research social scientist, USDA Forest Service, International Institute of Tropical Forestry, and is an adjunct professor, Department of Forestry and Environmental Resources, North Carolina State University, Raleigh, NC. Role: social science research, analysis, and writing. Email: kmcginley@fs.fed.us

PEDRO RÍOS is a biological scientist and team leader of the Management and Ecosystems Plan for the El Yunque National Forest, USDA Forest Service, Río Grande, PR. Role: forest management lead. Email: prios@fs.fed.us

El Yunque National Forest Atlas

U.S. Department of Agriculture, Forest Service International Institute of Tropical Forestry Jardín Botánico Sur 1201 Calle Ceiba, Río Piedras, Puerto Rico 00926-1119 T: (787) 766-5335 F: (787) 766-6302



General Technical Report IITF-GTR-47 April 2018

Contents

Acknowledgments	5		
Preface	6		
INTRODUCTION	8	CHAPTER 4 — PEOPLE	39
Driving directions to the forest	10	Municipalities and other protected areas	40
Timeline	12	Population	41
Forest facts	14	Socioeconomic statistics	43
Ecosystem services	17		
0	10	CHAPTER 5 — RESEARCH	
CHAPTER 1 — LAND	19	AND MANAGEMENT Research Designated areas Infrastructure	4
Topography	20		46
Landforms	21		47
Geology	22		48
Soils	24		40
Land Cover	26	OLIA DIED O DEODEATION	_
		CHAPTER 6 — RECREATION	5.
CHAPTER 2 — WATER	27	Opening hours and contact information	52
Hydrography	28	Recreation areas	53
Water resources	30	Recreation corridor along PR-191	54
		Hiking Trails	55
CHAPTER 3 — PLANTS AND ANIMALS	31		
Vegetation	32	References	57
Vertebrate animals	36	Glossary	61
Species of conservation concern	37	Abbreviations	63

Acknowledgments

The beautiful photographs found throughout this atlas were intrinsic to the design process and bringing El Yunque to life. Our thanks go out to the photographers who graciously shared their art with us. These include Gerald "Jerry" Bauer, Luis Andrei Muñoz, Gary Potts, Joel A. Mercado Díaz, the Baker Family, María M. Rivera, Carlos Estrada, Federico Moscoso Cintrón, and Omar Pérez-Reyes.

We also thank José "Pepe" Ortega, Frank H. Wadsworth, and Luis A. Rivera for taking the time to meet with us and share their knowledge about the history, biology, and layout of the forest. Their input through interviews and personal communications was invaluable to the production of this atlas.

Our thanks go out to the authors of the quotes that begin each chapter; Marixa Maldonado for helping translate the text to Spanish; Sylvia Zavala Trías for her comments and suggestions on various draft versions and editing the Spanish translation; Enrique Martín Brea and Sandra Soto Bayó for their editorial comments on the Spanish version; Yaira Sofía Quiñones for helping with the front cover design; Ariel E. Lugo, Tamara Heartsill Scalley, Gary Potts, Alejandro Torres, Raymond Feliciano, Christian Torres Santana, Carlos Domínguez Cristóbal, and Peter L. Weaver for their insights and answering our questions; and Thomas J. Vázquez and Michael Hermann for their comments and suggestions on the cartographic design. We greatly appreciate all their support and enthusiasm.

The Library at the International Institute of Tropical Forestry and its librarian, Gisel Reyes, were instrumental in providing us books and literature for our research and assisting us with the publication process, as were Frank Vanni, Keith D. Routman, and everyone in the Communications and Applications Program at the Pacific Northwest Research Station.

Much of the research summarized here was performed under grants DEB-0218039 and 1239764 from the National Science Foundation to the Institute of Tropical Ecosystem Studies, University of Puerto Rico, and the United States Department of Agriculture, Forest Service, International Institute of Tropical Forestry as part of the Long-Term Ecological Research Program in the Luquillo Experimental Forest. Support for the printing and development of this atlas was provided by USDA Forest Service Research and Development, USDA Caribbean Climate Hub, El Yunque National Forest, Caribbean Landscape Conservation Cooperative, State and Private Forestry, and Region 8 Biological and Physical Resources Program.

Thank you to the reviewers who offered their time to help improve this atlas. Finally, we thank all the scientists, technicians, administrators, and foresters who dedicate their lives to the study and management of El Yunque National Forest and the Luquillo Experimental Forest. They have helped broaden the science and management of tropical forests and have enlightened us about this very special place in the Puerto Rican culture.

All research at the International Institute of Tropical Forestry is done in collaboration with the University of Puerto Rico.

Preface

El Yunque National Forest Atlas is a collaborative effort by the International Institute of Tropical Forestry and El Yunque National Forest to provide upto-date maps and analyses of spatial information of an important natural reserve in Puerto Rico and the only tropical forest in the National Forest System of the United States.

El Yunque National Forest Atlas serves as a companion tool to the El Yunque National Forest 2014 Forest Plan Assessment Report, Phase One, under the U.S. Department of Agriculture (USDA), Forest Service 2012 Planning Rule. The assessment documents current ecological, socioeconomic, and cultural conditions of the forest and the surrounding landscape, as part of the El Yunque National Forest management plan revision process, which will establish requirements and constraints to make management decisions within the forest. The El Yunque National Forest 2014 Forest Plan Assessment Report is available at: https://go.usa.gov/cS5Tk.

This atlas visually summarizes information about El Yunque and the land where it rests, the water that flows from its peaks and the animals and plants that call it home; social and economic data from the municipalities that harbor it; management and research activities within the forest, and recreation and tourism activities available to visitors. The geographic information mapped in this atlas represents the latest available data as of March 2016. We used a numbered reference system, in which the information throughout the atlas has superscripted numbers that corresponds to the references listed in the references section, starting on page 57.

The information presented herein is based on the best available science as compiled by the authors and the El Yunque National Forest Management Plan Interdisciplinary Team, a group of professional scientists, foresters, and managers who were convened to work on the management plan revision process and the 2014 Forest Plan Assessment Report. Following, is a list of the contributors to the El Yunque National Forest 2014 Forest Plan Assessment Report.

El Yunque National Forest 2014 Assessment Report Contributors

Name, role, and affiliation

Interdisciplinary Team

- Alejandro Torres, cultural resources, Centro para la Conservación del Paisaje (CCP)
- Alexis Dragoni, hydrology, CCP
- Carmen Guerrero, planning, Iniciativa Para Un Desarrollo Sustentable (IDS)
- · Carolyn Krupp, public affairs, USDA Forest Service
- Edgardo González, forest management, CCP
- Emrys Treasure, climate change, Template for Assessing Climate Change Impacts and Management Options
- Federico Moscoso Cintrón, public engagement, CCP
- Felipe Cano, wildlife biology, USDA Forest Service
- Grizelle González, research and science lead, USDA Forest Service
- Administrative support
- Delia Gómez, administrative support, USDA Forest Service
- Elba García, administrative support, USDA Forest Service
- Ivette Martínez, financial budget officer, USDA Forest Service
- Lucy Cruz, executive assistant to the Forest Supervisor, USDA Forest Service
- Maple Taylor, writer/editor, USDA Forest Service
- Scientific support
- Christian Torres Santana, forest health, USDA Forest Service
- Isabel Parés, cartographic support, Urbánica

- José Ortega, recreation program, USDA Forest Service
- Kathleen McGinley, social science research, USDA Forest Service
- Lisa Jennings, natural resources, USDA Forest Service
- Luis A. Rivera, forestry, USDA Forest Service
- Luis Jorge Rivera Herrera, planning, IDS
- Nicole Hills, landscape architecture, USDA Forest Service
- Pedro Ríos, ecosystem management and planning team leader, USDA Forest Service
- Sharon Meléndez, archaeology, CCP
- Tinelle Bustam, recreation, USDA Forest Service
- William Jones, geographic information systems (GIS), USDA Forest Service
- Marian Rodríguez, administrative support, contractor
- Michelle Ramos Morales, administrative support, contractor
- Rosa Ávila, budget officer, USDA Forest Service
- Yiraliz Rivera, administrative support, contractor
- Maya Quiñones, GIS and cartographic support, USDA Forest Service
- William A. Gould, ecology research support, USDA Forest Service

INTRODUCTION



ELYUNQUE National Forest, also designated as the Luquillo Experimental Forest, represents many things to many people. It is the easternmost, southernmost, wettest, most biologically diverse forest in the National Forest System of the United States. It has been recognized as a source of forest resources since the days of the Spanish Crown, and as a cultural resource since indigenous people inhabited Puerto Rico. In this atlas we present some of the most recently developed spatial information about El Yunque National Forest and surrounding lands.

The peaks of the Luquillo Mountains where the forest grows, reach heights of just over 1000 meters, and rising air masses release abundant rainfall from moisture-laden trade winds arriving from the east. In the short distance from the coast to the peaks, annual rainfall increases fourfold. Cloud forests rich in endemic species inhabit the

peaks and streams flow down all sides of the mountains, bringing clean water to the people of Puerto Rico and connecting the land and sea environments. Fish and shrimp spawning in the sea live in the mountain streams. Birds, bats, coquís, and boas call the mountains home. Most of the oldest primary forest remnants of Puerto Rico are found in these mountains at higher elevations, with novel secondary forest stands in the lowlands. Together, they house more tree species than all the other national forests and grasslands combined.

The forest is a source of recreation, research, and ecosystem services for the people of Puerto Rico, the Caribbean, and the world. This atlas maps the history, land and water resources, habitats and wildlife, and human uses of the forest so that managers, researchers, visitors, and neighbors have a shared vision of the value of El Yunque National Forest.

How to get to El Yunque from the Luis Muñoz Marín International Airport in San Juan, Puerto Rico







- Exit main airport road (PR-17) and enter the Román Baldorioty de Castro highway (PR-26) toward the east.
- The highway will merge into highway PR-66 (toll road).
- Continue on PR-66 until it ends on an intersecton with PR-3 Avenue. Turn right (east).
- Stay on PR-3 for approximately 6.3 km.
- Turn right into Triunfo street until it ends at Principal Street (PR-955).
- Here, turn right and take your first left to PR-191— it's a very short distance between turns.
- Continue on PR-191 until you reach the forest. Near the entrance to the forest you will find the El Portal Visitor Center to your right.

Enjoy the forest and all its wonders!





El Yunque National Forest (1876 –2017)¹

President Theodore Roosevelt establishes the Luquillo Forest Reserve.

The Sabana River valley was heavily timbered.

1903

First mahogany plantations.

The Puerto Rican parrot population is estimated at 2,000 birds.

1931

Additional land surrounding El Yunque is purchased.

La Mina Recreation Area opens.

1935

The USDA Forest Service Tropical Forest Experimental Station (later known as the International Institute of Tropical Forestry) is established in Río Piedras

1939

The Forest Highway (PR-191) and El Verde Research Station are completed and long-term research plots begin.

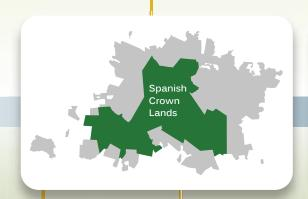
Wartime needs boost El Yunque timber sales for charcoal production.

1940-1943

••

852 ha (2,105 acres) of the Mameyes River valley is designated as the Baño de Oro Research Area.

1949









1876

King of Spain Alphonso XII proclaims 10 000 ha (24,710 acres) of forested land in the Luquillo Mountains as a forest reserve. 1905

The USDA publishes its first detailed report about the forest and its resources.

1932

First National Forest Policy Statement acquisition of 20 234 ha (50,000 acres) of forest across the island. 1934-1948

Puerto Rico's forests:

- Estimates show only 6% of Puerto Rico to be forested.
- Major reforestation program begins.
- 1589 ha (3,926 acres) of land inside El Yunque are reforested
- The Civilian Conservation Corps (CCC) constructs 105 km of roads, 80 km of trails, towers, picnic areas, cabins, a fish hatchery, swimming pools, and a restaurant in forests across the island.
- 60 million trees are given to island farmers.

1946

Gold mining on the Mameyes River inside the forest is abandoned. 1953

Low demand stops timber extraction for charcoal production. An arboretum of more than 100 tropical tree species is established.

1961

The Puerto Rican parrot (*Amazona* vittata) is listed as an endangered species; an estimated 13 parrots remain in the wild. Formal research efforts to save the parrot begin.

to save the parrot begin. the 1968

The elfin woods warbler (*Dendroica angelae*), a bird endemic to Puerto Rico, is discovered at high elevations in the forest.

1971

El Portal Center exhibit opens to promote public education and forest conservation.

The forest Land and Resource Management Plan is approved.

1996-1997

The Luquillo Critical Zone Observatory (LCZO) is established within El Yunque.

2009

New management plan in final revision process.

2017





Photo by Jerry Bauer





1956

The forest is designated the Luquillo Experimental Forest to recognize the growing importance of research.

1963

Yokahú Observation Tower opens.

Juan A. Rivero discovers Eleutherodactylus hedricki, a new species of coquí tree frog.

The white-necked crow is last seen.

1976

The forest is designated as a biosphere reserve by the United Nations.

1988

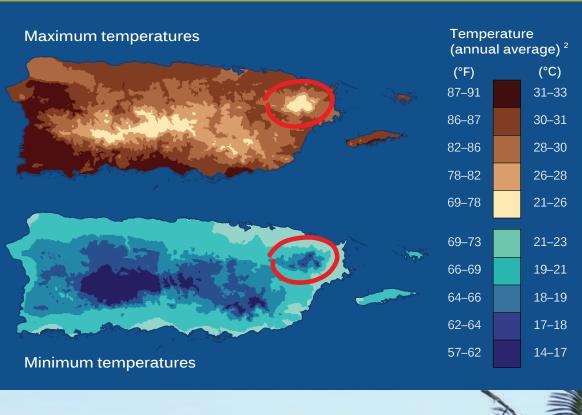
The Long Term Ecological Research (LTER) program begins in collaboration with the University of Puerto Rico.

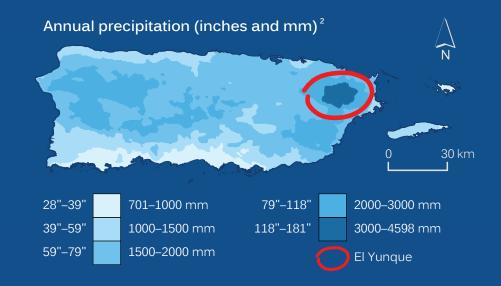
2002

The Icacos, La Mina, and Mameyes Rivers are designated as "Wild and Scenic Rivers." 2005

El Toro Wilderness Area is established. 2012

A revised forest management plan starts to be developed based on the best available science and input from the public.





El Yunque as a national forest in the National Forest System of the U.S. 3, 4, 5

- El Yunque is the only tropical forest in the National Forest System of the United States.
- It is the only U.S. national forest to be designated an experimental forest in its entirety.
- It is the only U.S. national forest located on an island.
- It has the highest percentage of wilderness area (35%).
- It has high biodiversity, with 225 native tree species and 164 vertebrate species documented.
- It is the rainiest of all the U.S. national forests.

Climate conditions in El Yunque National Forest³

Climate

Rainfall (annual)

Rainfall record

Temperature (average)

Temperature extremes

Hurricanes

(including hurricanes Irma and María of 2017) Tropical maritime

3860 mm (152 inches) average for the whole forest; increases with elevation


485 mm (19 inches) recorded on May 19, 1969, on Pico del Este

72 °F (22 °C) in the winter to 86 °F (30 °C) in the summer

Minimum = 52 °F (11 °C)

Maximum = 87 °F (32 °C) 16 are documented to have

passed near or over the mountains since 1738



2007-present

El Yunque National Forest quick facts

Fauna³ 164 animal species (24 endemic) (vertebrates) Birds = 107 species

> Reptiles = 19 species Mammals = 16 species Amphibians = 15 species

Fish = 7 species

Flora 3 More than 1,000 different plant species

225 native tree species (vegetation)

> 60 are endemic to Puerto Rico 8 are endemic to the Luquillo Mountains

636 native flora species

Tallest trees Dacryodes excelsa and Manilkara bidentata >30 meters Oldest trees 3

Cyrilla racemiflora and Magnolia splendens ≈1,000 years

Hydrology³ Ten rivers and seven watersheds within the forest limits

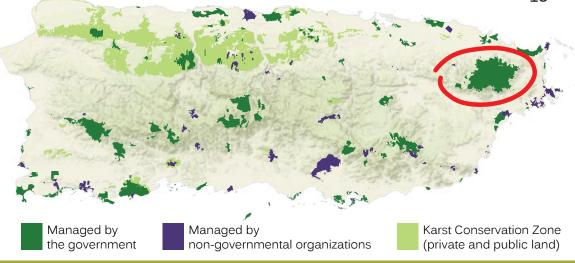
11 migratory species of shrimp live in the forest streams

35 intakes on forest streams supply water for about 750,000 people

Elevations range from 120 to 1074 meters above sea level Topography 3 Five peaks have an elevation of more than 1000 meters

Uplifted Cretaceous marine volcaniclastic rocks and

Tertiary quartz diorite intrusive rocks



Protected Areas of Puerto Rico⁶

Area and other measurements: 7

- √ 11 540 ha (28,516 acres)—total area
- 122 km (76 miles)—perimeter
- 53 km (33 miles)—roads
- 30 km (19 miles)—recreational trails
- 1.1 million visits per year


OFFICIAL NAME 3, 8, 9 YEAR Yukiyú by the Taíno Indians <1500 Sierra de Luquillo 1885-1898 Luquillo Forest Reserve 1903-1907 Luquillo National Forest 1907-1935 1935-2007 Caribbean National Forest

El Yunque National Forest

Physiography of Puerto Rico 10

Geology³





El Yunque National Forest Ecosystem Services

Ecosystem Services are commonly defined as benefits humans obtain from nature. The Millennium Ecosystem Assessment, 11 a 4-year United Nations assessment of the condition and trends of the world's ecosystems, categorizes ecosystem services as:

Provisioning services Provide food, fresh water, fuel, fiber, and other goods.

Regulating services

Processes that help regulate the climate, air quality, water amount and quality, disease and plant production through pollination, among others.

Cultural services

Nonphysical benefits to humans such as science and education, aesthetic, recreation, spiritual and historical values.

Supporting services

Processes that support the ecosystems and habitats that provide us with these services such as soil formation, nutrient cycling, and genetic diversity.

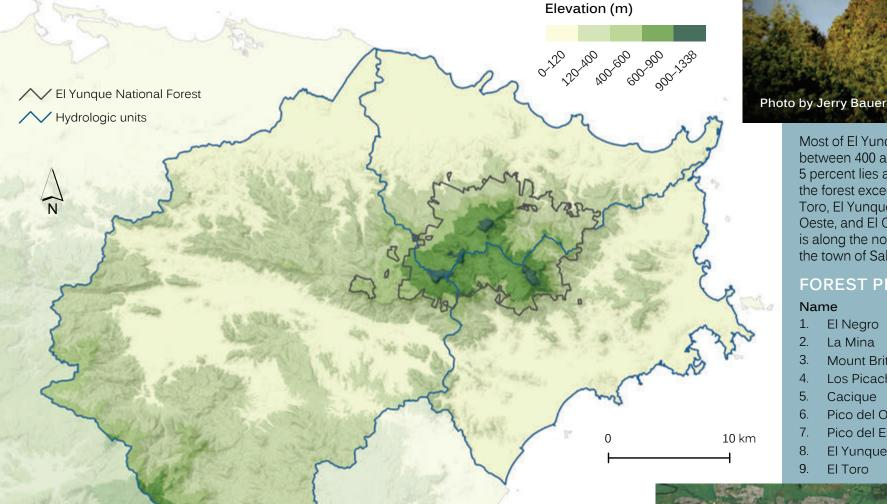
El Yunque National Forest provides a variety of ecosystem services—including clean air, fresh water, and recreation—that are essential to the well-being of people in communities surrounding the forest and beyond.¹² Many of these goods and services are traditionally viewed as free benefits to society, or "public goods"—wildlife habitat and diversity, watershed services, carbon storage, and scenic landscapes, for example. Lacking a formal market, these natural assets are traditionally absent from society's balance sheet; their critical contributions are often overlooked in public, corporate, and individual decisionmaking. When our forests are undervalued, they are increasingly susceptible to development pressures and conversion. Recognizing forest ecosystems as natural assets with economic and social value can help promote conservation and more effective decisionmaking.

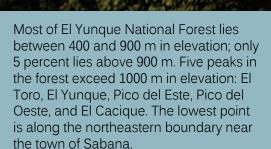
CHAPTER 1—LAND



TOPOGRAPHY

Elevation and peaks of El Yunque





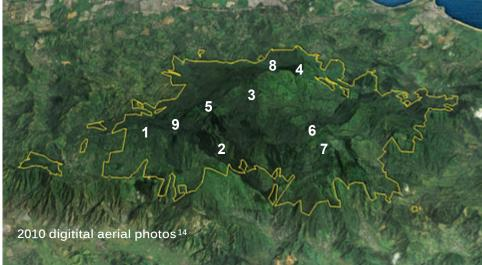
FOREST PEAKS 3

Na	me	Elevation (m)
1.	El Negro	750
2.	La Mina	931
3.	Mount Britton	941
4.	Los Picachos	968
5.	Cacique	1020
6.	Pico del Oeste	1025
7.	Pico del Este	1051
8.	El Yunque	1065
9.	El Toro	1074

Climate at the peaks

El Yunque National Forest is situated in the Luquillo Mountains, which rise from the coast to over 1000 m above sea level. El Toro Peak (1074 m) is the highest point within the forest. Many environmental gradients reach their extreme values at the mountain summits, such as the highest wind speeds, lowest air temperatures, lowest incoming sunlight, highest rainfall, and lowest oxygen concentrations in the soil. 3, 7, 13

Moist air from the trade winds arriving from the Atlantic Ocean cools and condenses as it rises up the steep mountain slopes, resulting in the mountain peaks being cloaked in cloud cover most of the time. February and March are the months when the peaks are most likely to be free of clouds.3 The continuous rainfall at the peaks transforms into the headwaters for six major rivers: Río Espíritu Santo, Río Grande de Loíza, Río Blanco, Río Mameyes, Río Fajardo, and Río Sabana.



LANDFORMS

The shape of the forest

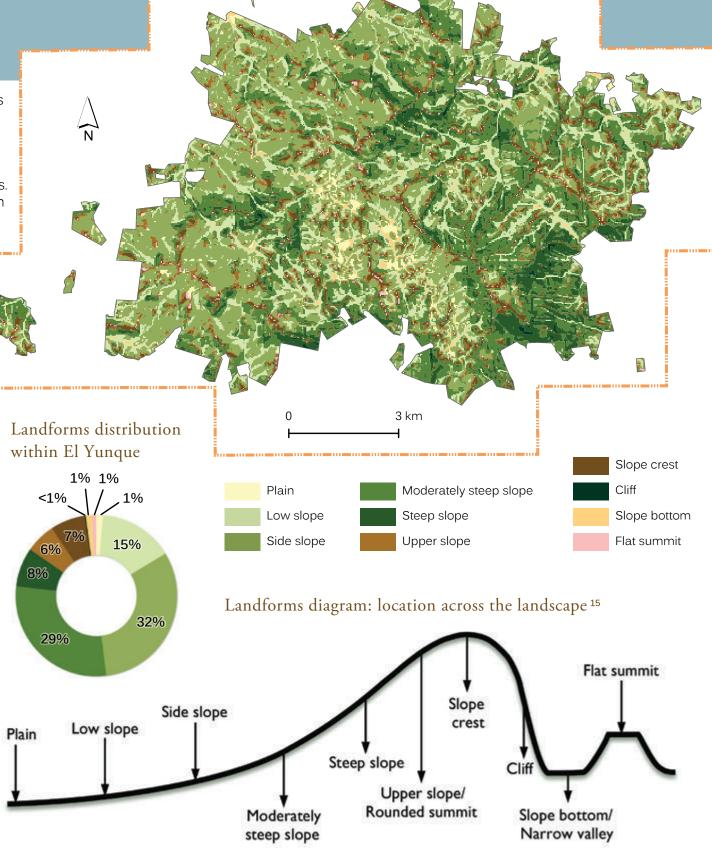
Landforms characterize the topography of the Earth's surface. Twelve landforms have been mapped for Puerto Rico, ten of which are found within El Yunque National Forest. ¹⁵ The rugged terrain of the Luquillo Mountains, where the forest is located, is mainly formed by slopes that range from low to steep angles. Flat terrain is rare in the forest, and comes in the form of plains, slope bottoms, and flat summits.

Human settlement, including past agriculture and tree planting at lower elevations, has imposed changes on the El Yunque landscape since the early 1800s.³ However, most of the terrain above 600 m in elevation escaped human intervention because of inaccessible steep slopes and heavy rainfall levels.¹⁶



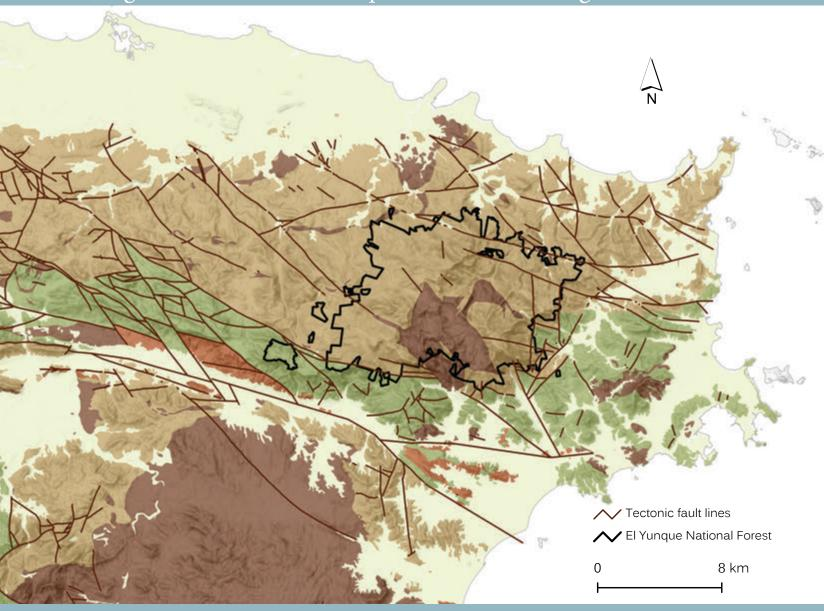
LANDSLIDES 3

More than half of the landslides in Puerto Rico are caused by intense rains and winds associated with disturbances such as hurricanes, tropical storms, and tropical depressions. In El Yunque National Forest, the greatest number of landslides occur between 600 and 800 m in elevation. Most of these occur during the hurricane season from June through October.



GEOLOGY

Geologic terranes of El Yunque and surrounding lands



Geology of Puerto Rico 17

Puerto Rico is a volcanic island. The oldest geologic formations, found in the southwestern side of the island, date back to the late Jurassic period 150 million years ago. Over half of Puerto Rico is formed by igneous and metamorphic rocks from volcanic activity that lasted from the late Jurassic period to the Eocene epoch. Tectonic movement rotated, arched, sank, and uplifted the land masses, further defining the complex terranes and creating the

tectonic fault lines found across the island today. Large deposits of marine sediments and alluvium are found along the north, coastal regions, and valleys of Puerto Rico; the product of weathering and erosion processes and tectonic history.

Most of El Yunque lies over marine volcaniclastic and intrusive igneous rocks from the Cretaceous and Tertiary periods.

Geologic terranes 17

Nonvolcaniclastic

Rock deposits of biogenic material and other rocks without volcanic material. In Puerto Rico, this terrane consists of superficial deposits of alluvium, beach and swamp deposits, landslide areas, artificial fill, and fault breccia—rocks formed by tectonic forces from broken fragments of minerals and other rocks.

Alteration

Areas made of metamorphic rocks of volcanic origin or hydrothermally altered rocks of unknown origin. Hydrothermal alteration occurs when hot water changes the chemical composition of a rock. In Puerto Rico, altered rocks are widespread and represent many different levels of alteration intensity.

Intrusive

Areas made of intrusive rocks. Intrusive rocks are igneous rocks made of hardened magma that form below the surface. In Puerto Rico, copper, gold and other economically valuable metals and minerals are found in intrusive terranes.

Submarine basalt and chert

Areas of basalt rock that formed from rapid cooling lava under the ocean and chert sedimentary rocks. In Puerto Rico, chert is found in association with basalt.

Volcaniclastic

Areas of rock formed from magma erupted from a volcano. In Puerto Rico, most of the volcaniclastic terrane originates from the eruption of underwater volcanoes during the Cretaceous period. Small deposits of volcaniclastic rocks formed above water are also present in the island.

GEOLOGY

El Yunque National Forest geologic formations 17

Early Cretaceous

Daguao Formation
Interbedded volcanic rocks,
sandstone and crystal formations
from consolidated volcanic ash.

Figuera Lava
Volcanic rocks interlayered with other volcanic rocks, submarine volcanic rocks, sandstone, and siltstone.

Fajardo Formation
Sedimentary rocks made of consolidated ash, with larger pieces of volcanic rock interbedded with sandstone and cherty siltstone.

Tabonuco Formation
Fine to coarse grained calcareous—
containing calcium carbonate—
volcanic sandstone and mudstone
with minor volcanic rock pieces.

Klo

Late Cretaceous

Hato Puerco Formation
Sedimentary rocks, like sandstone
and mudstone, made up of volcanic
rock pieces and minerals.

Volcanic rocks, submarine volcanic rocks and glass, and volcanic sandstone and mudstone.

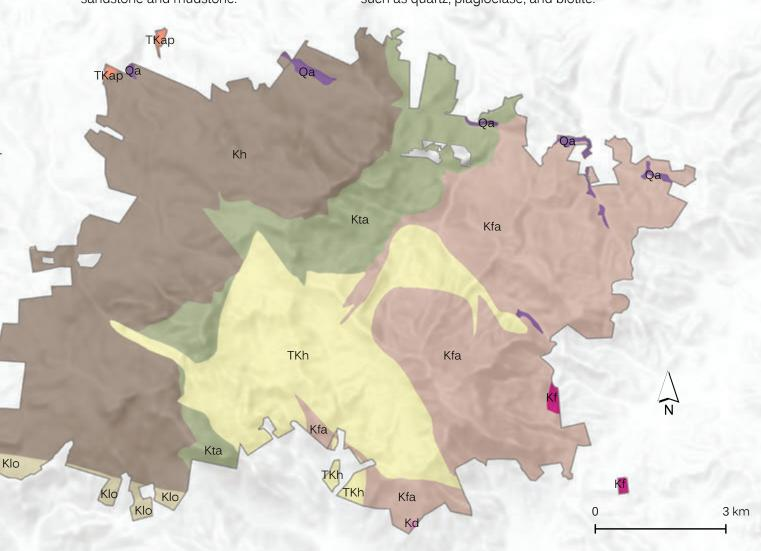
Augite andesite porphyry

Volcanic rocks, igneous rocks with
large-grained crystals, and the minerals
augite and plagioclase.

Hornblende quartz-diorite
Igneous plutonic rocks that formed beneath
the earth's surface. It also contains minerals
such as quartz, plagioclase, and biotite.

Quaternary

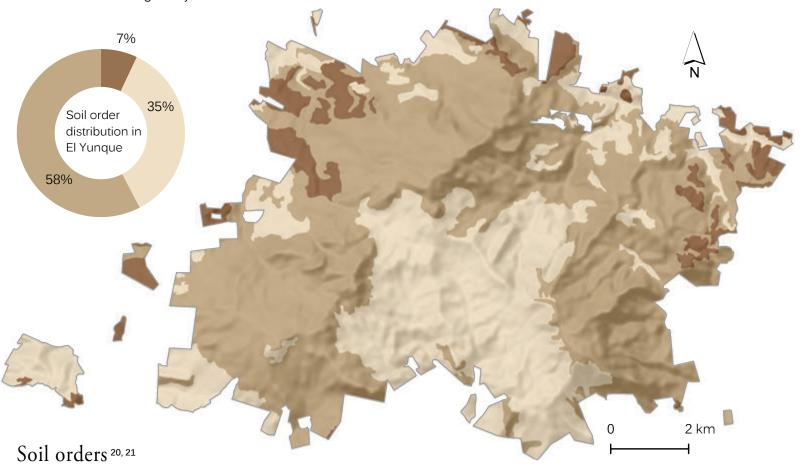
Alluvium
Unconsolidated
sand and gravel.



SOILS Soil orders

The soils of El Yunque National Forest are classified into three soil orders. ¹⁸ Soil orders are the top rank within the U.S. Department of Agriculture (USDA) Soil Taxonomy classification system developed by the USDA and the National Cooperative Soil Survey. Twelve soil orders are described globally, of which ten occur in Puerto Rico. ¹⁹

Soil orders classify global soils according to their horizons and soil-forming processes. ²⁰ Soil horizons are horizontal layers found within the soil, the product of these soil-forming processes, and hence reveal information about the history and characteristics of the soil.





These soils cover 8% of the world's ice-free land surface. They develop in humid climates from intense weathering and leaching processes. In El Yunque, ultisols form on weathered porous rocks and unconsolidated sediment deposits and generally have a low nutrient content with organic matter limited to the upper portion of the soils.

Inceptisols

These are the most common soils in the world, covering 17% of the world's ice-free land surface. They develop in a wide range of climates and exhibit a wide range of characteristics. In El Yunque, inceptisols are weakly developed and are mostly found on unconsolidated sediment deposits shallow to bedrock.

Oxisols

These highly weathered soils cover 8% of the world's ice-free land surface and develop in humid climates, characteristically in tropical and subtropical regions. Most oxisols are low in fertility and tend to have high permeability and resistance to compaction. In El Yunque, oxisols are found on geomorphologically stable surfaces.



Soils in El Yunque

In El Yunque National Forest, scientists have described 23 soil types and complexes—soils made from a combination of two or more soil types. 3, 21, 22

Soils form as a result of the effects of climate, living organisms, topographic relief, and time on the rocks and parent material of an area.²⁰ The dominant parent materials found in El Yunque are igneous and volcanic rocks, which are strongly influenced by the climate, especially rainfall, and the steep topography of the area.²¹

Other factors that influence soil properties in El Yunque include landslides, hurricanes, global wind patterns, Saharan dust, proximity to the coast, and the vegetation communities that grow in the forest. ²¹ Land use history also affects the soils of El Yunque, especially in the lower slopes, where past agriculture and grazing activities have caused soil erosion and degradation.³

SOILS Hydric soils

Hydric soils form in water-saturated or flooded areas, in which anaerobic conditions develop within the soil. These conditions alter the biological and chemical reactions in the soil, creating unique properties where only specialized plants and microorganisms can survive. Hydric soils, hydrophytic vegetation, and wetland hydrology are the three essential characteristics of wetlands.²²

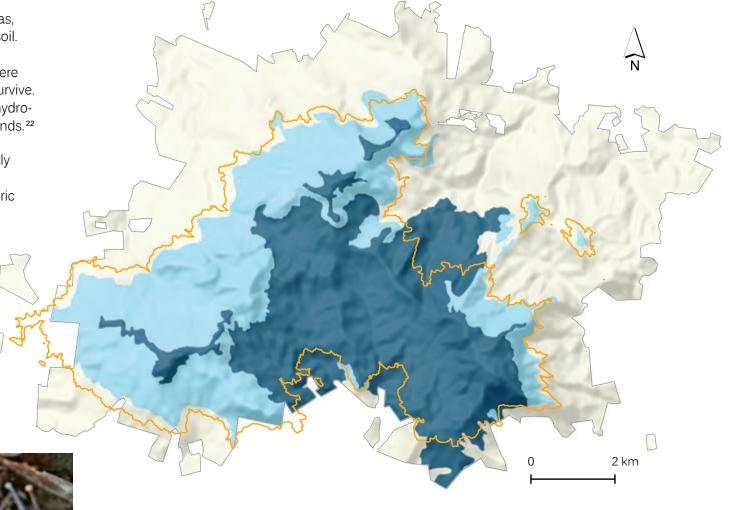
Half of El Yunque's surface is covered by dominantly or partially hydric soils. ²² Partially hydric soils have hydric non-dominant components. Most of the hydric soils are found near the peaks at over 600 m in elevation. This is the approximate elevation where clouds form in El Yunque. ^{3,7}

600 m elevation contour

Nonhydric soils

Partially hydric soils

Dominantly hydric soils





oto by Jerry Bauer

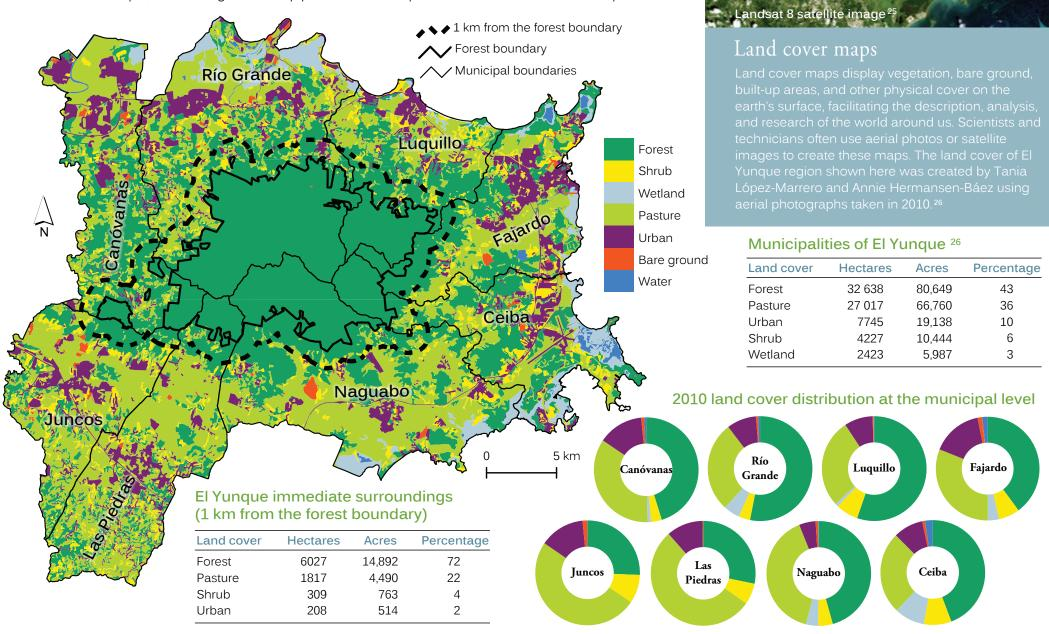
The strongly weathered soils of El Yunque lose plantessential nutrients, such as calcium and phosphorus, through the intense leaching caused by the heavy regular rainfall on the steep topography.²¹ However, after decades of research at El Yunque National Forest, it was found that the clouds that arrive to the Luquillo Mountains are laden with marine aerosols, dust, ash, and pollution, which influence and supplement the nutrients and chemicals in the soil. ^{21, 23, 24} The African Saharan dust in particular provides vital geochemical constituents to the soils of the Luquillo Mountains and contributes to the fertility of the El Yunque ecosystems.^{23, 24} Dust from the Sahara-Sahel region in Africa is transported to the American tropics by the trade winds; in Puerto Rico, seasonal peaks occur in June and July.^{23, 24} In some areas of El Yunque National Forest, Saharan dust is mixed into the soil profile to over one meter deep.²¹


LAND COVER

El Yunque surroundings in 2010

El Yunque National Forest provides a variety of ecosystem goods and services, such as clean air, water, biodiversity, and recreation. The availability of these ecosystem services is influenced not just by the conservation of trees and other natural habitats inside the forest, but by how the land surrounding the forest is used. For example, surrounding forests help protect

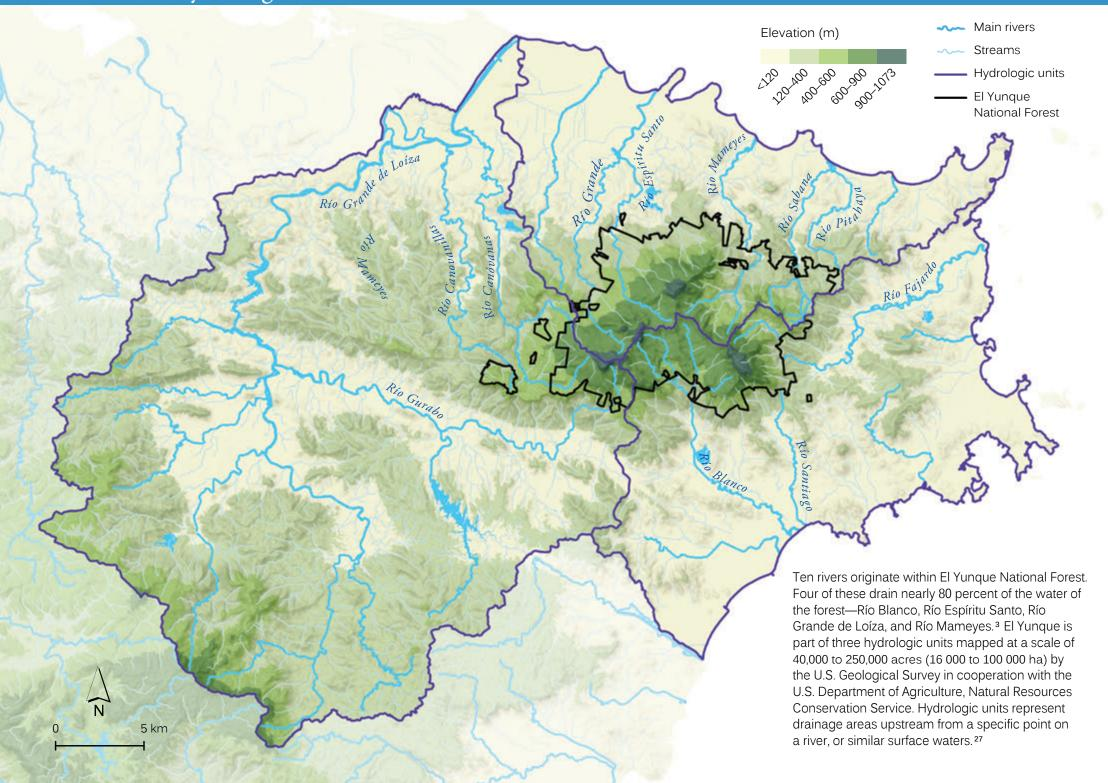
watersheds from soil erosion, serve as filters to produce clean water, and provide habitat and food for El Yunque's fauna. ¹² The conservation of these areas is especially important for animals that move from the coast to the mountains and back throughout their life cycles, such as the freshwater shrimps that live in the waters of El Yunque.





HYDROGRAPHY

Rivers and hydrologic units



RIVER MORPHOLOGY

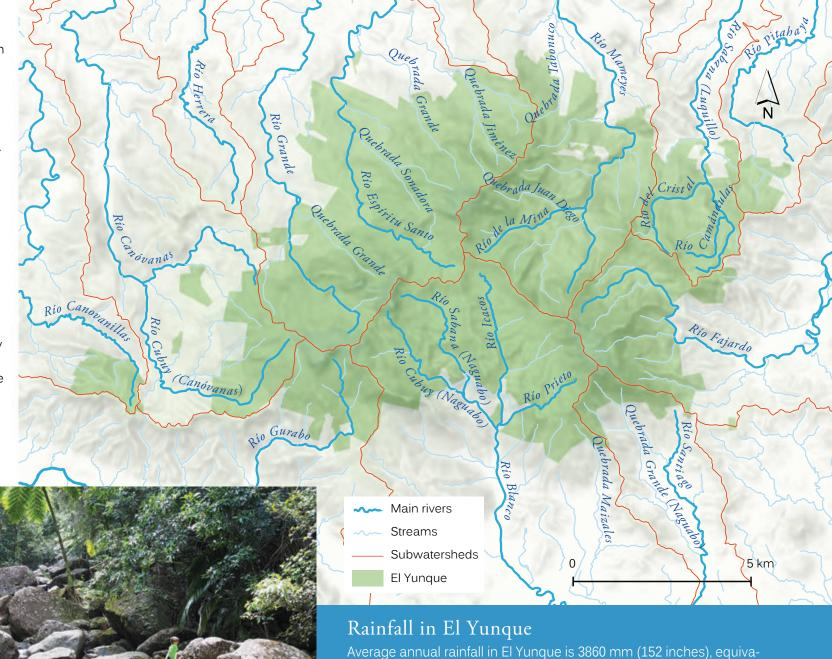
The shape of the rivers inside El Yunque

The rivers in El Yunque National Forest are characterized by deep and narrow banks with clear crystalline water and an accumulation of large boulders. The streams flow through long profiles of steep elevational gradients, over waterfalls and rapids of exposed bedrock and boulders, moving downstream to wider valleys, where boulders become smaller and more scattered.28 Typical of mountainous regions across the Caribbean Greater Antilles, the steep hillsides, high annual rainfall, periodic short-duration high-magnitude rainfall events caused by storms and hurricanes, and volcanic bedrock are the prime factors that influence the shape and behavior of the rivers in the Luquillo Mountains where the forest grows.28

The high rainfall and steep topography also create dangerous river flash floods, in which large volumes of floodwater are carried downhill at high velocity within minutes to hours after rainstorms. 3, 28 Rainfall events at the top of the mountains can cause flash floods in the lower slopes without warning.

Quebrada Sonadora,

Photo by Gary Potts



lent to over 100 billion gallons of water per year. 3.4 Some areas in the uppermost cloud forest receive more than 5000 mm (200 inches) annually.4 It usually rains the most during spring and autumn. On

average, 60-65% of the rainfall in the forest turns into stream runoff,

while 35–40% is lost through evapotranspiration. 3,7

WATER RESOURCES

Water extraction and use

Water for public consumption is an important service provided by El Yunque National Forest. Forest cover is associated with suitable water conditions for ecosystem processes and consumption, while bare ground and built-up areas increase sedimentation and flash floods, and contribute to lower water quality.²⁹

The water that runs through El Yunque's rivers is documented as the cleanest on the island with high-quality conditions. ^{7, 29} In 2014, Puerto Rico had 3.5 million inhabitants, of which about 20% depend on the water El Yunque National Forest supplies. ^{7, 29}

DID YOU KNOW?

On a typical day, over half of all water flowing from the forest is extracted for municipal use and human consumption.³ Based on the cost paid by consumers, the water extracted from the streams that flow from the Luquillo Mountains is worth about \$25 million per year.⁷

Regulatory agencies 7

Water quality

- ♦ Puerto Rico Environmental Quality Board
- ♦ U.S. Environmental Protection Agency

Extraction (regulation)

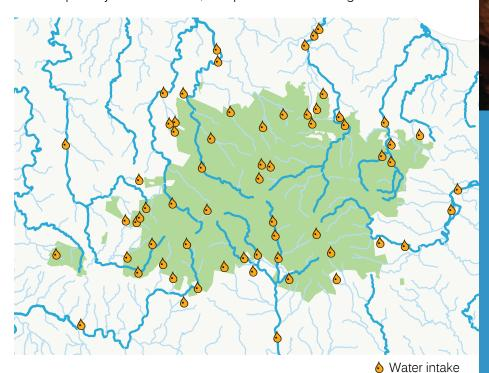
 Puerto Rico Department of Natural and Environmental Resources

Extraction (monitoring)

♦ U.S. Geological Survey (USGS)

Water intakes

In 2004, there were 34 intakes withdrawing over 66 million gallons of water per day from the forest, compared to 51 million gallons in 1994.³⁰



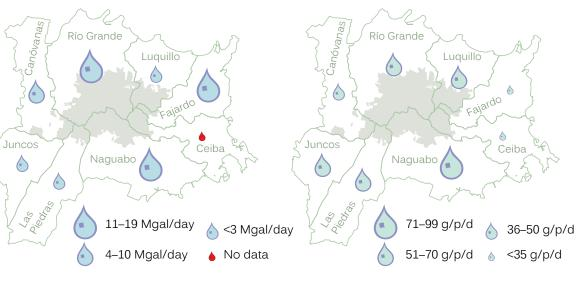


Freshwater Shrimp

Shrimp account for 95% of the biomass living in the rivers and streams of El Yunque. ³² These tiny crustaceans are important decomposers, breaking down leaves and algae and contributing to the health of aquatic ecosystems. ^{3,32} Shrimp migrate upstream to the Luquillo Mountains from coastal waters where they hatch. Dams and water intakes break stream connectivity, affecting shrimp migration. However, intakes like the one installed in Río Mameyes are especially designed to alter the river channel less than low-head dams and have minimal effect on migratory aquatic species. ³

Water withdrawals in 2010 31

Water for domestic use in 2010 31



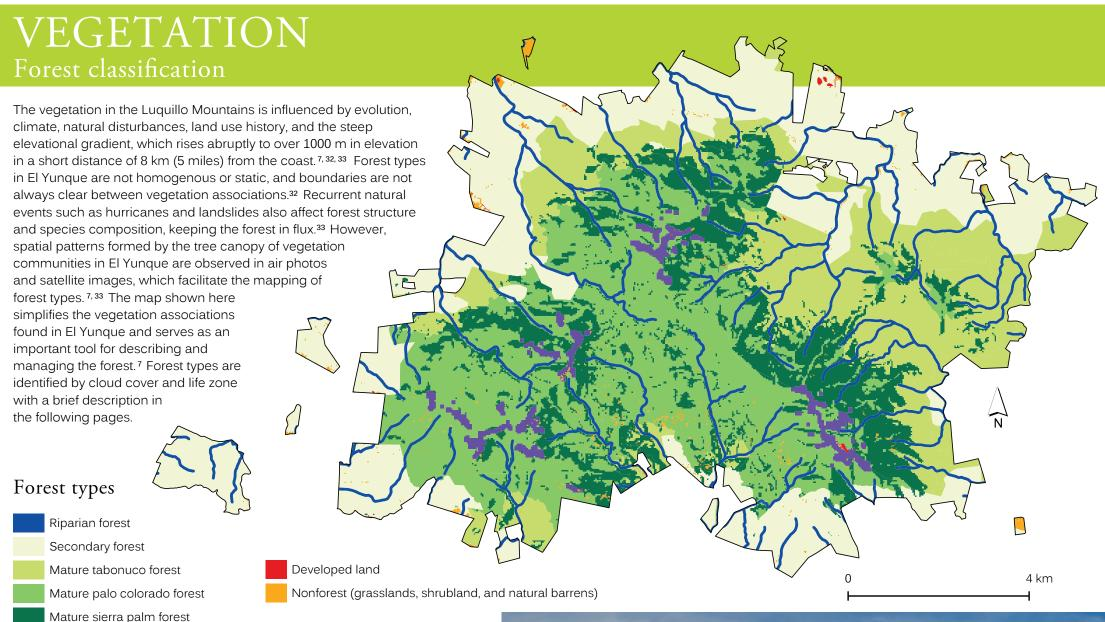
Water-use data for 2010 from the National Water Information System from the USGS ³¹ reports that water withdrawals in Puerto Rico totaled 677 million gallons per day (Mgal/day), of which 230 Mgal/day were for domestic use. In the municipalities that encompass El Yunque, withdrawals totaled 58 Mgal/day, while domestic use totaled 15 Mgal/day; domestic use ranged from 26–99 gallons per person per day (g/p/d). ³¹

Photo by Gary Potts

CHAPTER 3—PLANTS AND ANIMALS

"El Yunque is tropical forest beauty. To me it is also tropical forestry. To protect its soil and water quality, it resisted surrounding deforestation. More than half is left natural. Its watershed area was doubled and successfully reforested, testing diverse tropical trees. Terrestrial and aquatic fauna have been retained. It trained more than 200 forestry students from other tropical countries. Long-time tree measurements exposed growth rates and wood volume per tree. Then, the trees showed me the capability of maturing timber (or restoring forests) in half the time of unmanaged forests."

—Frank H. Wadsworth, forester and conservationist, former director of the Institute of Tropical Forestry



CLIMATE CHANGE AND THE FOREST

Mature Tabebuia/Eugenia forest

The effects of climate change on a tropical forest ecosystem such as El Yunque are complex and are still being studied. 7, 34 Records show decreasing rainfall totals and increasing temperatures over the last century in the Luquillo Mountains. 34 Furthermore, statistical models of future climate for Puerto Rico predict an increase in temperatures of 4° to 9° Celsius, declines in rainfall, and an increase in drought intensity and extremes by the end of this century. 35 In general, climate change has the potential to transform El Yunque's forest structure and function, altering its species composition and distribution along the elevational gradient. 34

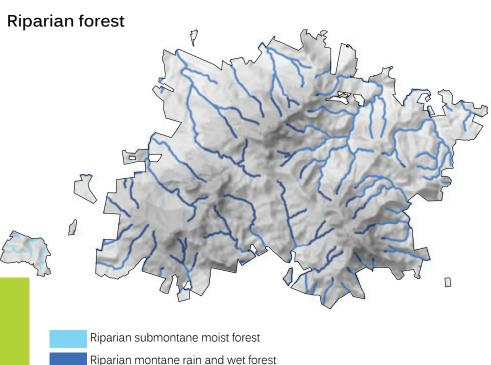




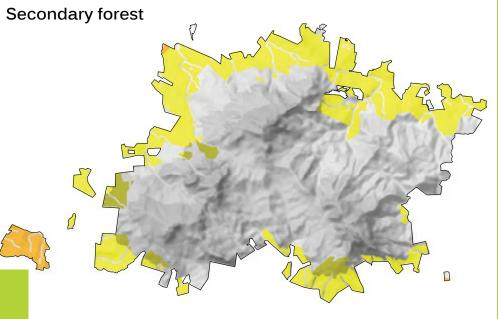
The riparian zone is located at the interface between the land and river or stream. The vegetation in these areas is similar to surrounding slopes. For management purposes, the riparian forests within El Yunque National Forest are defined at 100 feet (30.48 m) from each river or stream bank.⁷



Secondary forests are the result of forest regeneration following human disturbance and deforestation of forest ecosystems. These new forests have a different species composition than the original forest cover, often including a combination of introduced and native species forming novel communities that are adapted to anthropogenic environmental conditions. The secondary forest found in El Yunque National Forest is the result of reforestation of agricultural land and the planting of commercial timber tree species, mainly mahogany, during the 1930s and 1960s.




Riparian montane rain and wet cloud forest



Secondary submontane moist forest

Secondary montane wet forest

Secondary montane wet cloud forest




The forest types—altitude, moisture and the clouds

The main forest types found in El Yunque are further defined by their location within the forest.

Frequent cloud cover over the vegetation in the mountains affects the structure of the forest stands. In El Yunque, clouds form at approximately 600 m in elevation, hence forest types above this elevation are classified as cloud forest.⁷

The ecological life zones describe broad bioclimatic units that bear a close relationship to natural and biologically meaningful landscapes.³⁷ These were developed using the Holdridge model, in which precipitation and biotemperature data are used to delineate the zones, which are then classified based on latitudinal region, altitudinal belt, and humidity province. The ecological life zones of El Yunque help subdivide the forest types into moist, wet, or rain, and montane or submontane.7

Elevation (meters)



Distribution of forest types by elevation 32, 33

1. RIPARIAN FOREST: Seen across all elevations, this forest type is found along rivers and streams.

2. SECONDARY FOREST:

Historical records report timber plantation plots located at 180 m to 600 m; however, planted areas from historical maps range in elevation from 50 m to 800 m.

3. TABONUCO FOREST: lies between 150 m and 700 m in elevation. Dominant tree species are *Dacryodes excelsa*, tabonuco, and *Sloanea berteriana*, motillo.

4. PALO COLORADO FOREST:

named after the palo colorado tree, *Cyrilla racemiflora*, it is located between 600 m and 1000 m, mostly on saturated soils.

5. SIERRA PALM FOREST:

composed mainly of sierra palm, *Prestoea montana*. This forest type can be found above elevations of 450 m, mostly on steep slopes and saturated soils.

6. TABEBUIA/EUGENIA

WOODLAND: occurs on the highest mountain peaks above 900 m. Derives its name from two of its most abundant tree species: *Tabebuia rigida* and *Eugenia borinquensis*. Shrubs, mosses, epiphytes, and sierra palm are also common within this forest type.



Tabonuco forest

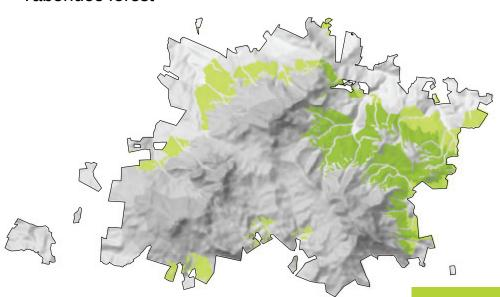


Photo by Jerry Bauer

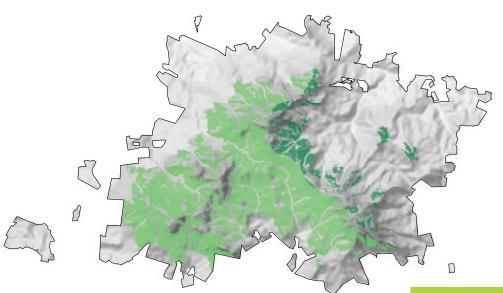
forcest is dominated by tall troop with caponing that reach

The tabonuco forest is dominated by tall trees with canopies that reach heights of about 30 m (98 feet), and woody vines.³² This forest type holds more than 80 tree species.³³ The tabonuco rain forest within the subtropical rain forest life zone is characterized by an abundance of rainfall with an estimated annual runoff of 3400 mm (130 inches), more than twice the annual rainfall received by most areas in the world.⁷

Mature tabonuco montane wet forest

Mature tabonuco montane rain forest

Palo colorado forest



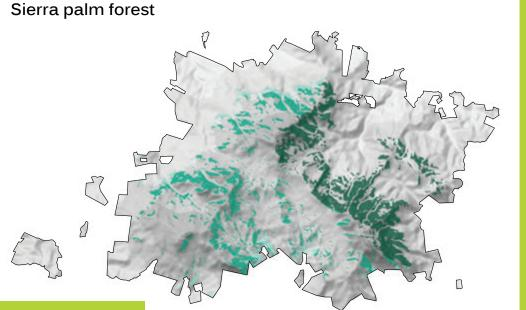
Mature palo colorado montane wet cloud forest

Mature palo colorado montane rain cloud forest



The palo colorado forest has tree canopies that reach about 15 m (50 feet) in height.³ Sixty-five tree species have been recorded in this forest type, with 10 species accounting for over 70% of the total count.³ Tree species distribution varies according to topography and aspect, with different species dominating the ravines, ridges, and slopes.³ On the forest floor, bromeliads, root mats, and exposed soil are common.





Mature sierra palm montane wet forest

Mature sierra palm montane wet cloud forest

Mature sierra palm montane rain cloud forest

The sierra palm forest, also known as palm brakes, is dominated by sierra palm, *Prestoea montana*, which typically accounts for over half of its total tree count.³ The palm canopies can reach 15 m (50 feet) in height and tend to survive hurricanes very well.^{3, 32} Tree species from surrounding forest types can be found among the predominant palms; and sparse grasses or rocks cover the ground. Palm fruits are part of the basic diet of the Puerto Rican parrot.^{3,7}

Tabebuia/Eugenia elfin woodland

Photo by Joel A. Mercado Díaz

The *Tabebuia/Eugenia* elfin woodland, also known as dwarf forest, occupies the mountain peaks of El Yunque where the combination of low temperatures, high humidity and rainfall, high winds, and almost constant cloud cover create habitat conditions that slow and stunt tree growth. Fewer species have adapted to survive on the exposed summits, with only

four accounting for 70% of this forest type: *Tabebuia rigida*, *Eugenia borinquensis*, *Ocotea spathulata*, and *Cyathea bryophila*. The tree canopies typically range from 1 to 6 m in height. This forest type shelters 20 endemic tree species and protects the highest slopes and summits from erosion. Tree trunks here are seldom straight. ^{3, 33}

Mature Tabebuia/Eugenia elfin woodland montane wet cloud forest

Mature Tabebuia/Eugenia elfin woodland montane rain cloud forest

Puerto Rico's forest history at a glance

Puerto Rico's forests, abundant across the entire island on the arrival of the Europeans in the 16th century, were converted to pastures and cropland, and its trees were used for timber and charcoal. By the late 1940s, only about 6% of Puerto Rico's land area had any forest left, making it "one of the most severely deforested and eroded regions in the world." 38

A combination of socioeconomic changes, the abandonment of agriculture, migration from the countryside to the cities and to the United States, reforestation and silvicultural campaigns by the government, natural forest regeneration, and the establishment of a tropical forestry research station allowed and encouraged forest regeneration across the country. ³⁹ As of 2009, Puerto Rico's forests covered 55% of its territory. ⁴⁰

El Yunque National Forest, unique among Puerto Rico's forests, holds some of the few remnants of primary or 'virgin' forest in the island—forest that has not been greatly disturbed and therefore has kept its original structure and species composition. ¹⁶

Elevation (meters)

> 1000 800–1000 600–800 300–600 100–300 < 100



VERTEBRATE ANIMALS

Biodiversity

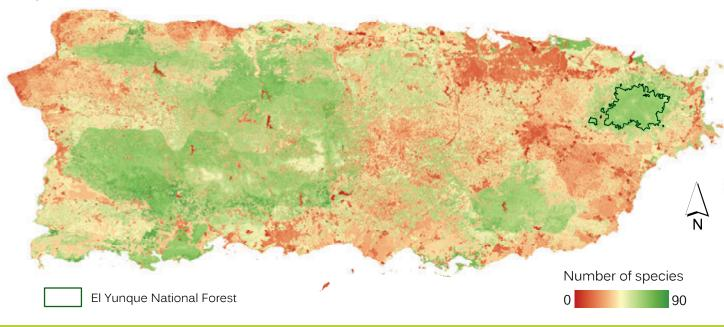
El Yunque harbors 164 vertebrate species, of which 157 are terrestrial and 7 are aquatic.⁷

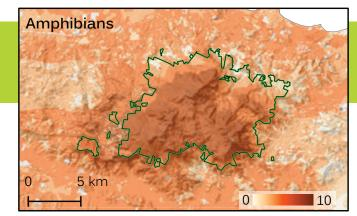
VERTEBRATES	SPECIES	DESCRIPTION 3
Birds	107	61 resident (54 native & 7 introduced) + 46 migratory
Reptiles	19	1 endemic + 18 natives 11 lizards + 3 geckos (1 introduced) + 5 snakes
Mammals	16	11 native bats + 5 introduced species
Amphibians	15	14 native frogs (13 endemic) + 1 introduced
Fish	7	6 native + 1 introduced

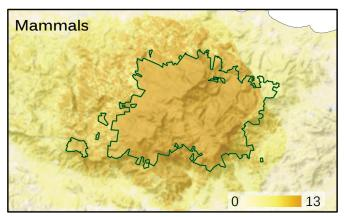
NUMBER OF

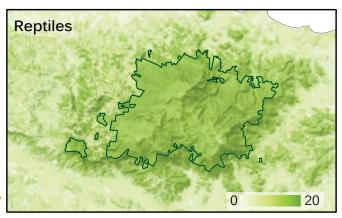
El Yunque National Forest is home to many plants and animals, including endangered and endemic species—species only found in Puerto Rico or the Caribbean region. These maps show the species richness of Puerto Rico's and El Yunque National Forest's vertebrate land animals. **Species richness** refers to the number of different kinds of animals or plants that call a place home. The species richness maps were created by modelling the habitats—natural home environment—of 202 vertebrate land animals that live in all of Puerto Rico, including 18 amphibians, 123 birds, 14 mammals, and 47 reptiles. ⁴¹

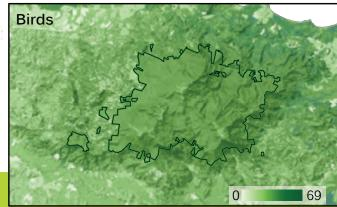
Species richness of vertebrate land animals 41











FOREST FACT: Snakes are common but rarely seen in El Yunque; the largest is the Puerto Rican Boa, which can grow up to 90 inches (2.25 meters). The forest is a wildlife refuge and hunting is not allowed.

SPECIES OF CONSERVATION CONCERN


Plants

El Yunque National Forest is a complex ecosystem that fosters life from a wide range of species, from hundreds of tree species ^{7,33} and over 160 vertebrate species, ⁷ to nearly 200 lichens, ⁴² and thousands of fungi and invertebrate species, ^{43,44} some of which are vulnerable or endangered. A species is considered endangered when its individual numbers are sufficiently low as to be in immediate danger of disappearing completely.

Forest managers identify species for which there is substantial concern about their capability to persist over the long term in order to make management decisions that help these species survive; these are called species of conservation concern.⁷

LICHENS 42

Lichens are symbiotic organisms in which a fungus and an alga species, or a fungi and cyanobacteria species, associate to form a distinct vegetative structure. Symbiosis refers to an interdependent relationship between two or more organisms. Lichens are commonly found on tree trunks and branches, rocks, and on the ground but can colonize every type of substrate. Lichens grow in many colors and shapes.



El Yunque National Forest Plant species of conservation concern⁷

SCIENTIFIC NAME

COMMON NAME

Herbs

Justicia martinsoniana Pilea multicaulis Pilea yunquensis Puerto Rico water-willow Luquillo mountain clearweed mountain clearweed

Orchids

Brachionidium ciliolatum
Brachionidium parvum
Lepanthes caritensis
Lepanthes dodiana
Lepanthes eltoroensis
Lepanthes selenitepala
Lepanthes stimsonii
Lepanthes woodburyana
Lepanthes veleziana

hairy cup orchid small brachionidium Carite babyboot orchid island babyboot orchid Luquillo mountain babyboot orchid mountain babyboot orchid Stimson's Lepanthes orchid Woodbury's babyboot orchid Puerto Rico babyboot orchid

Shrubs or small trees

Brunfelsia lactea Brunfelsia portoricensis Callicarpa ampla Cybianthus sintenisii Eugenia stahlii Eugenia eggersii Eugenia haematocarpa Ilex obcordata Marlierea sintenisii Solanum woodburyi Urera chlorocarpa Varronia wagnerorum Miconia foveolata Ternstroemia heptasepala Ternstroemia subsessilis Xylosma schwaneckeana

jazmin de monte jazmin portoricensis capa rose Puerto Rico ridgerunner quayabota palo de murta uvillo cuero de sapo beruquillo Woodbury's nightshade ortiga Luquillo mountain manjack camasey saintedwood el yunque colorado palo de candela

Terrestrial plants

Lindsaea stricta

smallstalk necklace fern

Vines

Gonocalyx portoricensis Miconia pachyphylla Puerto Rico brittleleaf camasey racimoso



COMMON NAME

Lichens on a rock Photo by Joel A. Mercado Díaz

Trees

Ardisia luquillensis Banara portoricensis Calyptranthes luquillensis Calyptranthes woodburyi Coccoloba rugosa Conostegia hotteana Eugenia boringuensis Garcinia portoricensis Laplacea portoricensis Magnolia splendens Maytenus elongata Miconia pycnoneura Morella holdrigeana Pleodendron macranthum Psidium sintenisii Ravenia urbanii Styrax portoricensis Symplocos lanata Ternstroemia luquillensis Ternstroemia stahlii

mameyuelo caracolillo Luquillo forest lidflower Woodbury's lidflower ortegon camasey peludo Iimoncillo palo de cruz maricao verde laurel sabino cuero de sapo camasev palo de cera chupacallos hoja menuda tortugo prieto palo de jazmín níspero cimarrón palo colorado palo de buey

El Yunque National Forest has been well studied, but its vast richness in such a small area still has secrets to uncover. In 2014, 12 new species and two new genera of lichens previously unknown to science were discovered inside El Yunque. 45

SPECIES OF CONSERVATION CONCERN

Animals



DID YOU KNOW?

The coquí tree frogs are an endemic species to the island of Puerto Rico. Unlike many amphibians, they are born into small adult frogs straight from the eggs with no tadpole stage within their development. The male coquís protect the eggs until several days after the frogs hatch.⁷



El Yunque National Forest Animal species of conservation concern⁷

SCIENTIFIC NAME

COMMON NAME

Amphibians

Eleutherodactylus eneidae
Eleutherodactylus karlschmidti
Eleutherodactylus unicolor
Eleutherodactylus locustus
Eleutherodactylus richmondi
Eleutherodactylus gryllus
Eleutherodactylus hedricki
Eleutherodactylus portoricensis
Eleutherodactylus wightmanae

mottled coquí web-footed coquí burrow coquí warty coquí ground coquí cricket coquí tree-hole coquí Puerto Rican coquí wrinkled coquí

Aquatic species

Anguilla rostrata
Awaous banana
Dormitor maculatus
Eleotris pisonis
Gobiomorus dormitor
Macrobrachium carcinus
Macrobrachium crenulatum

American eel
river goby
fat sleeper
spinycheek sleeper
bigmouth sleeper
river shrimp
bocú shrimp

Birds

Accipiter striatus venator Amazona vittata Buteo platypterus brunnescens Falco peregrinus Icterus dominicensis Setophaga angelae Setophaga caerulescens Puerto Rican sharp-shinned hawk Puerto Rican parrot broad-winged hawk peregrine falcon black-cowled oriole elfin woods warbler black-throated blue warbler

Mammals

Stenoderma rufum

red fig-eating bat


Reptiles

Anolis cuvieri Anolis occultus Chilabothrus inornatus Puerto Rican giant anole Puerto Rican pygmy anole Puerto Rican boa



DID YOU KNOW?

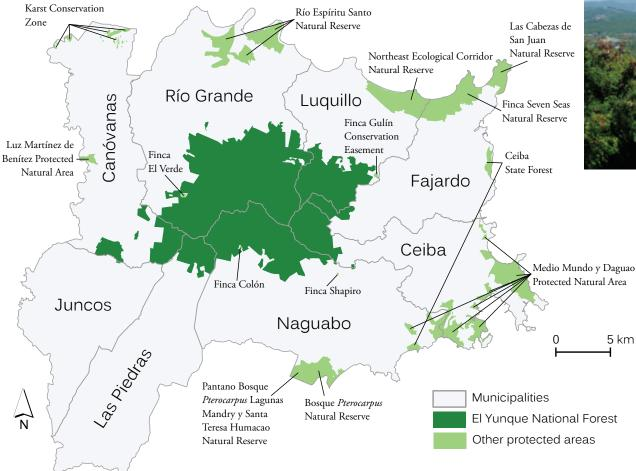
The Puerto Rican parrot, also known as Iguaca, was listed as an endangered species in 1968. Only an estimated 13 individuals were living in the wild by 1976. In 2015 the Puerto Rico Department of Natural and Environmental Resources reported the parrot population, including captive birds in the aviaries, at an estimated 500 individuals. 46

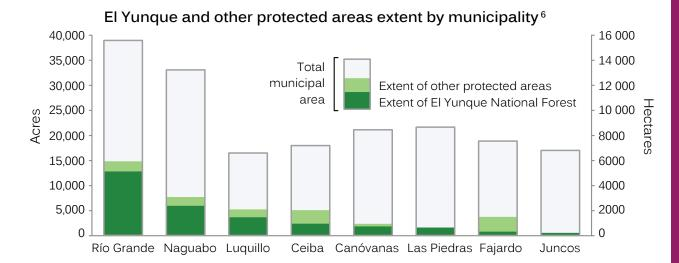


"El Yunque is a blessing for Puerto Rico. Its oxygen, clean water, fresh air, recreation areas, flora and fauna are unique in the world. I have the privilege of living near and see and delight in its enchantments every day. I hope that people today and future generations take care of the forest, so that we can forever enjoy its greatness."

—Richard Washburn, Naguabo community leader

EL YUNQUE REGION Municipalities and other protected areas





View of El Yunque National Forest from Las Cabezas de San Juan, Fajardo (with the Northeast Ecological Corridor Nature Reserve in the foreground).



El Yunque National Forest stretches across eight municipalities in northeastern Puerto Rico that total just over 75 270 ha (186,000 acres). At 11 540 ha (28,516 acres), El Yunque comprises about 15% of their combined area. Other protected areas in the region account for 4157 ha (10,273 acres), 5.5% of the total area. Together, these municipalities accommodated a growing population and an increasing percentage of Puerto Rico's total population through the early 2000s. Yet, following an island-wide trend, population growth in the region began declining by about 2010 as an increasing number of people emigrated off the island, many in response to the economic situation, and as birth rates declined (e.g., 1990: 18.87 live births/1,000 persons; 2010: 11.34 live births/1,000 persons).47

Population in El Yunque region

According to the U.S. Census Bureau, 47 the population in the eight municipalities surrounding the forest totaled 271,778 persons in 2014, down by more than 6,500 persons since 2010. Between 2010 and 2014, Naguabo was the only municipality in the region with continued population growth (0.16 %/year), while Fajardo and Ceiba saw the region's highest rates of population loss (-1.99%/year, -1.88 %/year, respectively). The age structure of the regional population also has changed quite dramatically in recent years, having exhibited a pyramidal shape indicative of a growing population through the end of the 20th century, but shifting to a more conical and increasingly top-heavy shape by 2014, indicative of a shrinking population as the percentage of people in older, post-reproductive age groups increases, while those in younger age groups contracts.

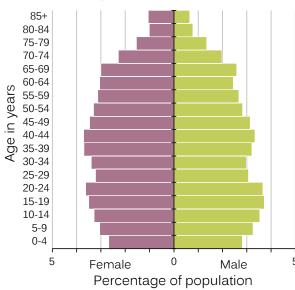
POPULATION

Distribution and change

Population by age and gender El Yunque region

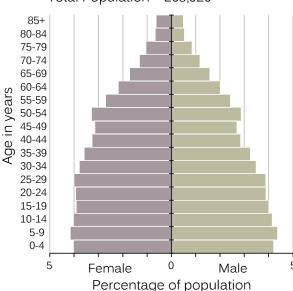
2014

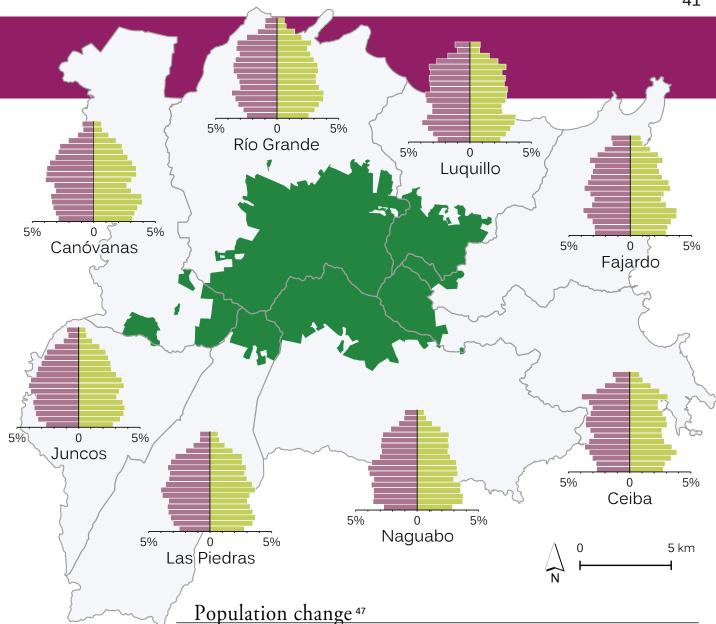
Total Population = 271,778



2000

Total Population = 268,920





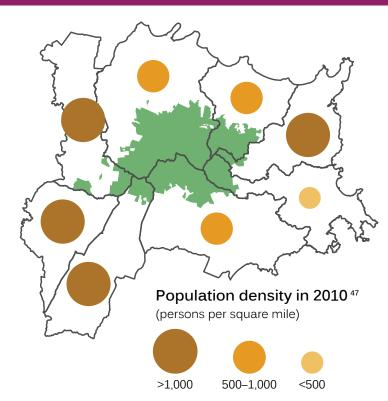
Total population Change 2010-2014 1990 2000 2010 2014 Net % Canóvanas 36,816 43.335 47,648 47,457 -191 -0.40 Ceiba 18,004 13,631 12,607 17,145 -1,024-7.51 36,882 36,993 -7.96 Fajardo 40,712 34,049 -2,944Juncos 30,612 36,452 40,290 40,102 -188 -0.47 Las Piedras 27,896 34,485 38,675 38,671 -4 -0.01 Luquillo 18,100 19,817 20,068 19,338 -730 -3.64 Naguabo 22,620 23,753 26,720 26,886 166 0.62 Río Grande 45,648 52,362 54,304 52,668 -1,636 -3.01 235,719 268,920 278,329 271,778 -6,551 -2.35 Total region Puerto Rico 3,522,037 3,808,610 3,725,789 3,548,397 -177,392 -4.76

POPULATION

Density and urbanization

Population density around El Yunque increased throughout much of the 20th century, reaching 955 persons/mi² (369 pers./km²) by 2010; ranging from 470 pers./mi² (182 pers./km²) in Ceiba to 1,521 pers./mi² (587 pers./km²) in Juncos. Given the associated density in residential, commercial, and other built-up areas, 96% of the regional population was classified as "urban" by the U.S. Census Bureau in 2010, up from 37% in 1970.47

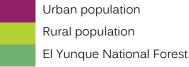
With decreases in the population around El Yunque since about 2010, population densities have decreased as well, but remain among the highest in the world. For example, while the lowest in the region, Ceiba's population density in 2010 still ranked higher than two thirds of the world's sovereign nations. ⁴⁸

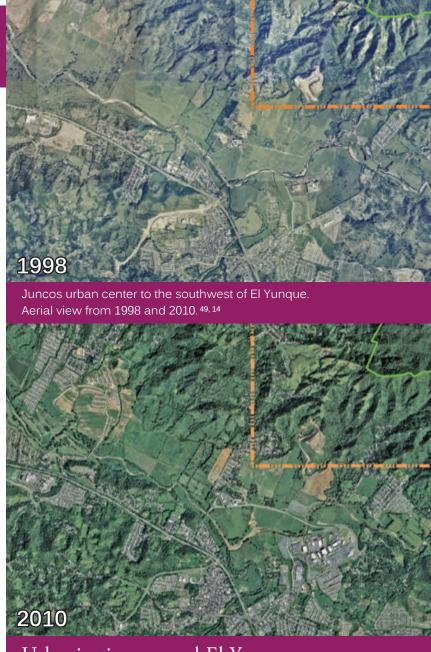




	Μι
	Ca
	Ce
	Faj
es se man have	Jur
Jan Jan Marie	Las
	Luc
	Na Ríc
	Re
	-
3 / W	Pu

Municipalities	Urban	Rural	Total
Canóvanas	46,563	1,085	47,648
Ceiba	12,021	1,610	13,631
Fajardo	36,209	784	36,993
Juncos	38,995	1,295	40,290
Las Piedras	37,734	941	38,675
Luquillo	18,289	1,779	20,068
Naguabo	24,481	2,239	26,720
Río Grande	52,916	1,388	54,304
Region	267,208	11,121	278,329
Puerto Rico	3,493,256	232,533	3,725,789





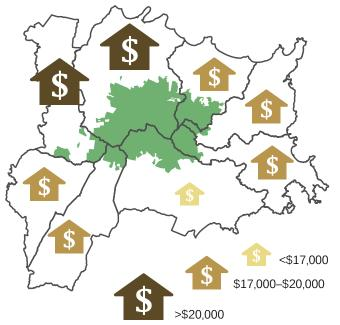
Urbanization around El Yunque

As the population and landscape surrounding El Yunque are increasingly urbanized and built up, there is concurrent loss of green space, disruption of hydrological systems, introduction of nonnative species, and interruption of nutrient cycles, which collectively result in changes in the benefits and services that forests provide.⁷ Between 1998 and 2010, studies show that built-up areas increased by 1334 ha (3,297 acres) in the eight municipalities that shelter El Yunque, with Juncos having the highest percentage of change.⁵⁰

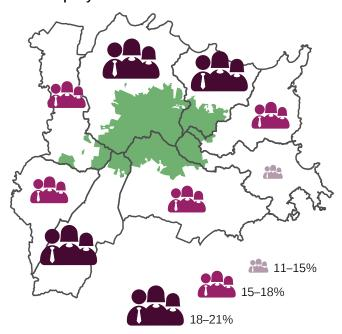
SOCIOECONOMIC STATISTICS

Income, unemployment, and housing in El Yunque region

Median household income in 2010



Unemployment rate in 2010



In 2010, the majority of jobs in the region were in "education, health, and social services" (21%), followed by "retail trade" (13%), "manufacturing" (12%) and "arts, entertainment, recreation, and accommodations" (10%), all of which increased over the 2000 U.S. Census rates, except manufacturing, which declined by 3%.⁷

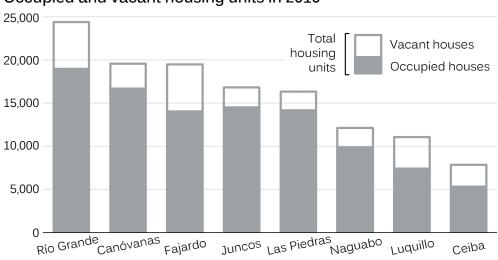
Per capita income in the municipalities surrounding El Yunque ranged from \$7,548 in Naguabo to \$10,506 in Luquillo in 2010. Median household income ranged from \$15,250 in Naguabo to \$21,934 in Canóvanas. Unemployment in the civilian labor force was about 17% in 2010. However, the percentage of the population actively seeking employment that year was significantly lower than in the United States (48% vs. 65%). Income, employment, and many other socioeconomic factors have been influenced by the economic crisis affecting Puerto Rico since the mid-2000s.

In 2010, about 44% of the regional population was living below the poverty level as defined by the U.S. Census Bureau.⁴⁷ Fairly significant intraregional differences existed, with Fajardo and Río Grande having the lowest poverty rates (42%), while Naguabo had the highest poverty rate (53%). In 2010, children (younger than 18) made up a disproportionate share of the poor, representing less than 25% of the total regional population, but more than 33% of those living in poverty.

Income and unemployment in 2010 47

Municipalities	Per capita income	Median household income	Unemployed civilian labor force	Total population living below poverty level	Children (<18 yrs) living below poverty level
Canóvanas	\$9,852	\$21,934	15.3%	42.5%	52.6%
Ceiba	\$9,658	\$18,461	11.7%	43.1%	52.6%
Fajardo	\$9,949	\$19,803	17.6%	42.1%	54.6%
Juncos	\$8,968	\$17,694	15.9%	47.3%	55.6%
Las Piedras	\$9,078	\$17,680	18.6%	47.5%	56.6%
Luquillo	\$10,506	\$19,672	21%	44.9%	63.5%
Naguabo	\$7,548	\$15,250	15.4%	52.6%	64.7%
Río Grande	\$10,049	\$20,850	19.3%	42.1%	53.3%
Puerto Rico	\$10,355	\$18,791	16.7%	45.2%	56.3%

Occupied and vacant housing units in 2010 51



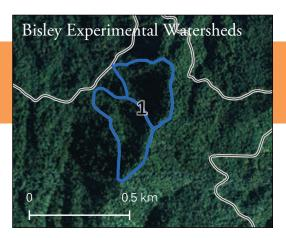


RESEARCH

Sites and plot network

El Yunque National Forest is a living research laboratory. Designated the Luquillo Experimental Forest in 1956, it has provided an array of useful information on local climate, geology, soils, water resources, flora, fauna, and ecology for over a century. In 1988, the National Science Foundation began the Long Term Ecological Research Program and established long-term research sites in the forest. Today, over 1,000 scientific publications have been written based on the research done in El Yungue. 32





Main research sites

- 1. Bisley Experimental Watersheds
- 2. Caracoles Arboretum
- 3. Catalina
- 4. El Verde Field Research Station
- 5. Guzmán plantation
- 6. Harvey plantation
- 7. Iguaca Aviary
- 8. Pico del Este
- 9. Pico del Oeste
- 10. Río Grande 3
- 11. Sabana 4
- 12. Sabana 8
- 13. Sabana Field Research Station

Research areas Bisley Experimental Watersheds ✓ El Verde Research Area // Luquillo Forest Dynamic Plot Luquillo Experimental Forest Research plots /// Trails Roads

STATION DESCRIPTION 3, 7, 52

Closed road

🎮 Proclamation area

Watersheds

Bisley Since the 1980s, two adjacent watersheds totaling Experimental 13 ha (32 acres) in the northern part of the forest were designated as Long-Term Experimental Watersheds for the study of climate, water resources, nutrient cycling, flora, and fauna. Ozone monitoring in the site started in 2008. The site has two walk-up canopy towers, climate stations, three stream gages, throughfall and litter collectors, permanent ecological study plots, and areas designated for aquatic research.

Iguaca Managed by the U.S. Fish and Wildlife Service, the Iguaca Aviary Aviary sits on half a hectare (1.2 acres) of land at 550 m elevation since 1972. It is one of two aviaries in Puerto Rico that house the endangered Puerto Rican parrot (Amazona vittata). Its breeding program has enabled the transfer of Puerto Rican parrots back into the wild and between aviaries, increasing both the wild and aviary populations.

Station Luquillo **Forest Dynamics** Plot

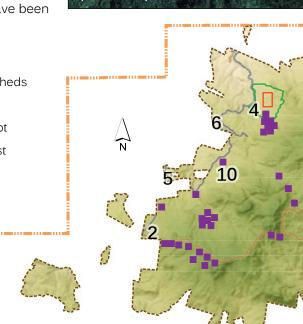
El Verde Scientific research in El Verde began in the 1940s, Research focusing on forest dynamics, and later in the 1960s on stream ecology, hydrology, and ecosystem processes. Most current research is conducted by the Luquillo Long-Term Ecological Research program. Some of the facilities were constructed in the 1930s and are considered of historic value. In 1990, the Luquillo Forest Dynamics Plot was established near El Verde Station, covering 16 ha (39.5 acres), with elevations from 333 to 428 m

3 km

Research Station

Sabana The station is located at 265 m in elevation within a small community on the outskirts of the forest near the Bisley Experimental Watersheds. It holds facilities for water analyses and a mycology—the study of fungi laboratory, plus living quarters for visiting researchers.





DESIGNATED AREAS

Description and management

Baño de Oro Research Natural Area (1949)³

Federal research natural areas are predominantly natural tracts of land with little human influence, preserved for scientific and educational purposes. Designated in 1949, this area covers 745 ha (1,841 acres). This area is one of the wettest in the forest and provides habitat for at least 40 bird species. Total relief is 780 m, ranging from 245 m along the Mameyes River in the north to 1025 m in Pico del Oeste in the south.

Designated by the U.S. Congress as a wilderness area in 2005 under the Wilderness Act of 1964, El Toro Wilderness Area is the largest undisturbed stretch of land in Puerto Rico, measuring over 4150 ha (10,254 from human activity that remains in its original "wild" state. The Wilderness Act aims to conserve the primeval character and influence of these areas for public enjoyment in perpetuity. Named after the highest peak in the Luquillo Mountains, elevations here range from 370 m to 1074 m; the headwaters of 10 streams that supply water to surrounding communities flow from its peaks.

acres). Wilderness refers to land with minimal impact

Photo by Jerry Bauer

FOREST FACT



Wild and Scenic Rivers (2002) 53

~~~ Rivers

🎢 Proclamation area Forest boundary

Designated areas Baño de Oro

Wild & Scenic Rivers Río Icacos

Río Mameyes

Río La Mina

El Toro Wilderness

The U.S. Congress designated portions of the rivers Río Mameyes, Río de la Mina, and Río Icacos as National Wild and Scenic Rivers in 2002 for their unique scenic, recreational, geologic, fish and wildlife, historic, and cultural values. These are the only tropical rivers in the National Wild and Scenic River System. Portions of the rivers under this designation are classified as wild, scenic, or recreational, each with its own level of protection, but in general preserving them in their natural freeflowing condition, and accessible mostly by trail. The zones around the rivers are also protected, kept in primitive condition, free of structures or modifications of the landscape. They serve as undisturbed habitat for many species.

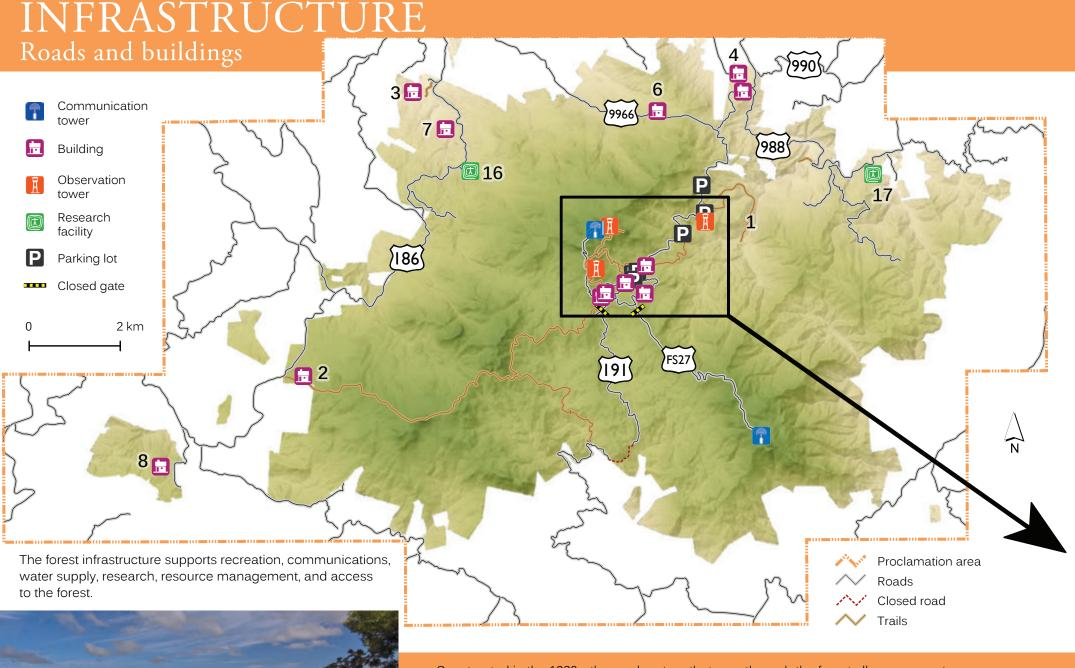
| RIVER       | CLASSIFICATION               | LENGTH <sup>54</sup>                                           |
|-------------|------------------------------|----------------------------------------------------------------|
| Río Mameyes | Wild<br>Scenic<br>Recreation | 1.6 miles (2.6 km)<br>1.4 miles (2.3 km)<br>1.0 miles (1.6 km) |
| Río La Mina | Scenic<br>Recreation         | 1.2 miles (1.9 km)<br>0.9 miles (1.4 km)                       |
| Río Icacos  | Scenic                       | 2.3 miles (3.7 km)                                             |

### Proclamation Area (1950) 7

The proclamation area is a legal delimitation. The USDA Forest Service is permitted to buy land inside this area to incorporate into the El Yunque National Forest.



El Portal Visitor Center, Photo by Jerry Bauer



Constructed in the 1930s, the road system that runs through the forest allows access to resources and communication sites and is essential for recreational, administrative, and research uses. There are about 33 miles (53 km) of roads within the forest. Intense maintenance is needed on many of the roads because of weather conditions in the Luquillo Mountains. Gates on some roads control vehicular access according to road conditions or to limit use for official business and rescue efforts. The forest has a total of 454 parking spaces. There are 18.8 miles (30 km) of recreational trails and 12 miles (19 km) of administrative trails. All trails are restricted to foot traffic (hiking) only. Horses, motorcycles, and mountain bikes are not allowed within the forest.

A section of road PR-191 in the south side of the forest has been closed since a landslide destroyed it in 1981.

### Label Buildings


- 1. Catalina (FS Headquarters)
- 2. Cienaga Alta house
- 3. Eliza Colberg Camp
- 4. El Portal Visitors Center
- 5. El Yunque Pavilion
- 6. Iguaca Aviary
- 7. Job Corps Camp
- 8. La Condesa School
- 9. La Mina barracks and old aviary
- 10. La Mina fish hatchery
- 11. Molindero cottages
- 12. Stone house

### **Observation towers**

- 13. El Yunque tower
- 14. Mount Britton tower
- 15. Yokahú tower

### Research facilities

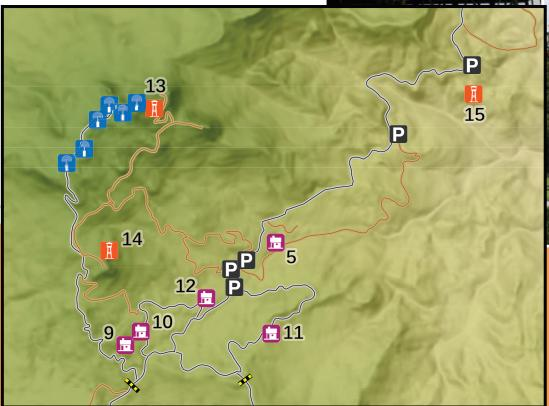
- 16. El Verde Field Station
- 17. Sabana Field Research Station







1760






### INTERNATIONAL INSTITUTE OF TROPICAL FORESTRY

The International Institute of Tropical Forestry is a USDA Forest Service research development and technology transfer institute located in Río Piedras, Puerto Rico. Created in 1939 in cooperation with the University of Puerto Rico, the Institute has long been a leader in tropical forestry research, technology transfer, and technical assistance throughout the world. Through its research the Institute has contributed invaluable information about El Yunque National Forest. The mission of the Institute includes to develop and disseminate knowledge that contributes to the conservation of tropical forests, wildlife, and watersheds.



# RECREATION

Opening hours and closures



Enjoying nature is one of the most satisfying recreational activities to connect people with their natural environment. There are few places that can be compared with a tropical rainforest. It's no wonder why people want to protect and enjoy such a special place. With over 600,000 visitors and 1.1 million site visits a year, El Yunque National Forest offers numerous recreation opportunities like hiking trails, guided tours, a visitor center, sheltered picnic areas, and lookout towers. The recreation opportunities provided by the forest's picnic areas, scenic vistas, trails, and streams continue to be scarce and valuable resources to both local and international visitors.

Opens daily from 7:30 a.m. to 6:00 p.m.

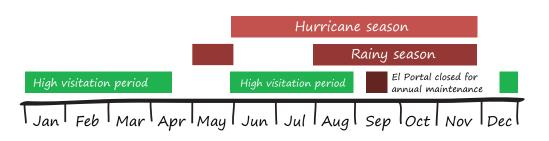
Telephone: (787) 888-1880

Website: https://www.fs.usda.gov/elyungue

@ElYunqueNF

### TEMPORARY CLOSURES

The forest is closed on the 25th of December and El Portal Visitors Center closes for annual maintenance and repairs for two weeks in September. The forest may be closed for safety reasons and to ensure the welfare of its visitors, but these closures tend to be of short duration and only happen sporadically during the year. Flash floods and hurricanes are important weather events that can cause dangerous conditions in the forest. These events are closely monitored and the forest is closed when conditions become dangerous or when Puerto Rico is under a tropical storm or hurricane watch or warning. Flash flood events are more common during the forest's rainy season from August through November, while the hurricane season runs from June 1st to November 30th.

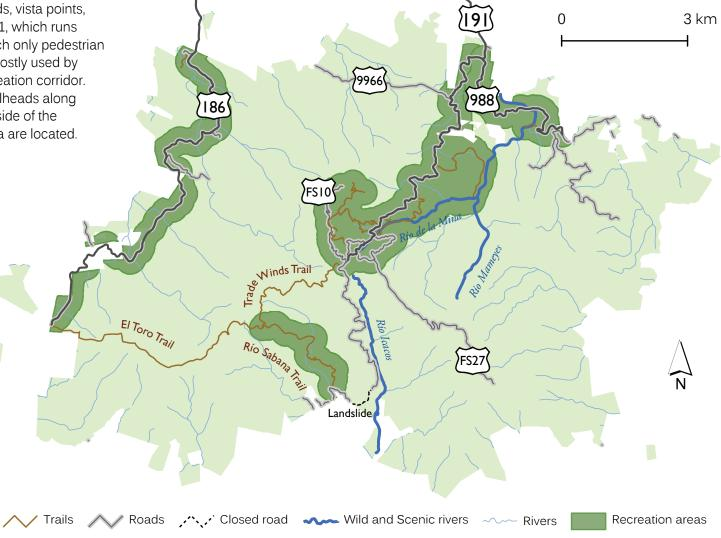


# RECREATION

# Roads, trails, and recreation areas

The visitor and information centers and most trailheads, vista points, and observation towers are located along road PR-191, which runs north to south and ends at a closed gate beyond which only pedestrian access is permitted. Other recreation opportunities, mostly used by the local community, are found outside the main recreation corridor. These include the Puente Roto River crossing and trailheads along PR-988, PR-186 to the west, and PR-191 on the south side of the forest, where the Río Sabana trailhead and picnic area are located.





### Protect the forest

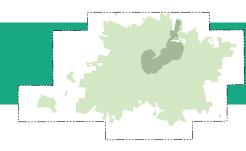
To protect the biodiversity and natural richness that make El Yunque National Forest special, hunting and fishing activities are forbidden within the forest, and no trails are available for off-road vehicles or horseback riding. Bicycles are allowed only on paved roads. Along the Wild and Scenic rivers, no cooking or sound equipment is allowed. Visitors are asked to "Leave No Trace" and to pack out all trash when they leave the forest.



# RECREATION CORRIDOR

along PR-191





The main entrance of El Yunque National Forest is located on road PR-191 travelling from the north, followed by the El Portal Visitor Center, numerous hiking trails, and parking and picnic areas. Signs at each trailhead show the difficulty level of each trail. The Palo Colorado Visitor Center is located near the end of the road with parking, picnic areas, various trailheads nearby, and an information desk. A gate marks the end of the road, beyond which only pedestrian access is allowed.

### El Portal Visitor Center

El Portal Visitor Center, constructed in 1996, was especially designed to integrate into the surrounding forest landscape with minimal impact. El Portal houses a theater where an orientation film is featured, an information desk, souvenir store, food stand, and interactive interpretive exhibits. Currently, as this publication goes to press, the entrance cost to El Portal is \$4 for adults (16 to 59 years), \$2 for seniors (over 60 years), and free for anyone under 15 years. No fees are currently charged for entrance to any of the other facilities in the forest.



# El Yunque Hiking Trails

### Trail name Length (one way) Difficulty level

### Trailheads inside the Recreation Corridor along PR-191


| Angelito           | 0.2 miles (0.4 km) | easy      |
|--------------------|--------------------|-----------|
| La Coca            | 1.8 miles (2.9 km) | difficult |
| Big Tree           | 0.9 miles (1.4 km) | moderate  |
| La Mina            | 0.7 miles (1.1 km) | difficult |
| Caimitillo         | 0.4 miles (0.6 km) | moderate  |
| El Yunque          | 2.6 miles (4.2 km) | difficult |
| Baño de Oro        | 0.3 miles (0.5 km) | easy      |
| Mount Britton      | 0.8 miles (1.3 km) | difficult |
| Mount Britton Spur | 0.3 miles (0.5 km) | moderate* |
| Los Picachos       | 0.2 miles (0.3 km) | moderate* |
| Tradewinds         | 4.3 miles (6.9 km) | difficult |

### Trailheads outside the Recreation Corridor

El Toro 2.3 miles (3.8 km) difficult Río Sabana 2.2 miles (3.6 km) difficult Hiking trails in El Yunque vary in length and difficulty. The difficulty level is generally based on the trail width, surface and condition, steepness of grades, gain and loss of elevation, and the amount and kinds of natural barriers that may be encountered during the hike. <sup>7</sup>

Supplies like food and water should be taken along, especially on longer trails. There are no kiosks or vending machines on the trails.

Many trails lead to beautiful waterfalls and hidden ponds, like the Big Tree Trail, Angelito Trail, and La Coca Trail, and to breathtaking vistas from atop the mountains, like El Toro Trail, Tradewinds Trail, El Yunque Trail, and Los Picachos Trail. 55



### Camping in El Yunque

There are no camping facilities in the forest. However, primitive camping is allowed by special permit. Primitive camping refers to camping in wild natural areas with no facilities or infrastructure. Special permit forms should be submitted at least two weeks in advance. The camping permit and the El Yunque National Forest camping policies can be found at <a href="http://www.fs.usda.gov/elyunque">http://www.fs.usda.gov/elyunque</a>



<sup>\*</sup>Trailhead only accessible through other trails with different difficulty levels.



# References

- 1. U.S. Department of Agriculture, Forest Service. [N.d.]. Centennial timeline summary. https://www.fs.usda.gov/detail/elyunque/aboutforest/?cid=fsbdev3\_042983. (25 November 2014).
- 2. Daly, C.; Helmer, E.H.; Quiñones, M. 2003. Mapping the climate of Puerto Rico, Vieques and Culebra. International Journal of Climatology. 23: 1359–1381.
- 3. Weaver, P. L. 2012. The Luquillo Mountains: forest resources and their history. Gen. Tech. Rep. IITF-44. Río Piedras, PR: U.S. Department of Agriculture Forest Service, International Institute of Tropical Forestry. 159 p.
- Miller, G.L.; Lugo, A.E. 2009. Guide to the ecological systems of Puerto Rico. Gen. Tech. Rep. IITF-GTR-35. Río Piedras, PR: U.S. Department of Agriculture, Forest Service, International Institute of Tropical Forestry. 437 p.
- 5. Bosworth, D. 2003. El Yunque: a century of leading the way. El Yunque, Puerto Rico. https://www.fs.fed.us/speeches/el-yunque-century-leading-way. (24 June 2016).
- Caribbean Landscape Conservation Cooperative Protected Areas
   Conservation Action Team. 2015. Puerto Rico protected areas database.
   December 2015 version [GIS data]. San Juan, PR. http://caribbeanlcc.org/puerto-rico-protected-areas-cat-data-download/. (23 June 2016).
- 7. U.S. Department of Agriculture, Forest Service. 2014. Forest plan assessment. Río Grande, PR: El Yunque National Forest. https://www.fs.usda.gov/detail/elyunque/landmanagement/planning/?cid=stelprdb5411336. (23 June 2016).
- Álvarez Nazario, M. 1977. El influjo indígena en el español de Puerto Rico.
   San Juan, Puerto Rico: La Editorial de la Universidad de Puerto Rico. 191 p.

- De Guillerna y de las Heras, C. 1885. Informes sobre Montería Forestal.
   Archivo General de Puerto Rico. Fondo: Obras Públicas. Serie: Propiedad Pública. Caja 315.
- 10. Quiñones, M.; Gould, W.A.; Castro-Prieto, J.; Martinuzzi, S. 2013. Spatial analysis of Puerto Rico's terrestrial protected areas. [1:240 000] IITF-RMAP-03. Río Piedras, PR: U.S. Department of Agriculture, Forest Service, International Institute of Tropical Forestry.
- **11.** Hassan, R.; Scholes, R.; Ash, N., eds., 2005. Ecosystems and human well-being: current state and trends. Vol. 1. Washington, DC: Island Press. 23 p.
- **12.** López-Marrero, T.; Hermansen-Báez, L.A. 2011. El Yunque Ecosystem Services: A Participatory Research Approach. [Fact sheet]. Gainesville, FL. USDA Forest Service, Southern Research Station. 4 p.
- 13. González, G.; Willig, M.R.; Waide, R.B., eds. 2013. Ecological gradient analyses in a tropical landscape. Ecological Bulletin 54: 13–20.
- **14. U.S. Army Corps of Engineers. 2010.** Puerto Rico 2010 digital orthophotos [Aerial photographs]. St. Louis, MO.
- 15. Martinuzzi, S.; Gould, W.A.; Ramos González, O.M.; Edwards, B.E. 2007.

  Development of a Landforms Model for Puerto Rico and its Application for Land Cover Change Analysis. Caribbean Journal of Science. 43(2): 161-171.
- **16.** Lugo, A.E. 1994. Preservation of primary forests in the Luquillo Mountains, Puerto Rico. Conservation Biology. 8(4): 1122–1131.
- 17. Bawiec, W.J., ed. 1999. Geology, geochemistry, geophysics, mineral occurrences and mineral resource assessment for the Commonwealth of Puerto Rico. Open-File Report 98-038. Reston, VA: U.S. Department of the Interior, Geological Survey. https://pubs.usgs.gov/of/1998/of98-038/. (23 June 2016).

- 18. Nauman, R.; Dangermond, M.; Frye, C. 2015. Esri's SSURGO 2014 map units for the eastern Puerto Rico Subbasin. SSURGO Downloader 2014. ESRI Application. https://www.arcgis.com/home/item. html?id=4dbfecc52f1442eeb368c435251591ec. (8 February 2016).
- 19. Mount, H.R.; Lynn, W.C. 2004. Soil survey laboratory data and soil descriptions for Puerto Rico and the U.S. Virgin Islands. Soil Survey Investigations Report No. 49. Lincoln, NE: U.S. Department of Agriculture, Natural Resources Conservation Service, National Soil Survey Center. 706 p.
- 20. Soil Survey Staff. 1999. Soil taxonomy: a basic system of soil classification for making and interpreting soil surveys. 2nd ed. Agric. Handb. 436. Washington, DC: U.S. Department of Agriculture, Natural Resources Conservation Service. 886 p.
- 21. Ping, C.L.; Michaelson, G.J.; Stiles, C.A.; González, G. 2013. Soil characteristics, carbon stores, and nutrient distribution in eight forest types along and elevation gradient, eastern Puerto Rico. Ecological Bulletins. 54: 67–86.
- **22. Soil Survey Staff. 2016.** Web soil survey [Database]. Washington, DC: U.S. Department of Agriculture, Natural Resources Conservation Service. https://websoilsurvey.nrcs.usda.gov/. (March 2016).
- 23. Stallard, R.F. 2012. Atmospheric inputs to watersheds of the Luquillo Mountains in Eastern Puerto Rico. In: Murphy, S.F.; Stallard, R.F., eds. Water quality and landscape processes of four watersheds in eastern Puerto Rico. Professional Paper 1789. Reston, VA: U.S. Department of the Interior, Geological Survey: 89–112.
- McClintock, M.A.; Brocard, G.; Willenbring, J.; Tamayo, C.; Porder.
   S.; Pett-Ridge, J.C. 2015. Spatial variability of African dust in soils in a montane tropical landscape in Puerto Rico. Chemical Geology. 412: 69–81.
- 25. U.S. Geological Survey. 2014. Landsat 8 OLI Image, Path 4 Row 47 July 29th 2014 [Satellite Image]. Sioux Falls, SD. https://earthexplorer.usgs.gov/. (3 April 2015).

- **26.** López-Marrero, T.; Hermansen-Báez, L.A. 2011. Land cover within and around El Yunque National Forest. [Fact sheet]. Gainesville, FL: U.S. Department of Agriculture, Forest Service, Southern Research Station. 4 p.
- 27. U.S. Geological Survey in cooperation with the U.S. Department of Agriculture, Natural Resources Conservation Service. 2002. Hydrologic unit boundaries for Puerto Rico [GIS data]. Shapefile format. San Juan, PR. https://datagateway.nrcs.usda.gov/. (29 April 2014).
- 28. Ahmad, R; Scatena, F.N.; Gupta, A. 1993. Morphology and sedimentation in Caribbean montane streams: examples from Jamaica and Puerto Rico. Sedimetary Geology. 85: 157–169.
- 29. Heartsill Scalley, T.; López-Marrero, T. 2014. Land-cover composition, water resources and land management in the watersheds of the Luquillo Mountains, northeastern Puerto Rico. Caribbean Geography. 19: 43–68.
- 30. Crook, K.E.; Scatena, F.N.; Pringle, C.M. 2007. Water withdrawn from the Luquillo Experimental Forest, 2004. IITF-GTR-34. Río Piedras, PR: U.S. Department of Agriculture, Forest Service, International Institute of Tropical Forestry. 26 p.
- **31. Barber**, **N.L. 2014**. Summary of estimated water use in the United States in 2010. Fact Sheet 2014–3109. Reston, VA: U.S. Department of the Interior, Geological Survey. 2 p.
- 32. Harris, NL.; Lugo, A.E.; Brown, S.; Heartsill Scalley, T., eds. 2012.
  Luquillo Experimental Forest: research history and opportunities. EFR-1.
  Washington, DC: U.S. Department of Agriculture, Forest Service. 152 p.
- **33.** Weaver, P.L.; Gould, W.A. 2013. Forest vegetation along environmental gradients in northeastern Puerto Rico. Ecological Bulletins. 54: 43–65.
- 34. Waide, R.B.; Comarazamy, D.E.; González, J.E.; Hall, C.A.S.; Lugo, A.E.; Luvall, J.C.; Murphy, D.J.; Ortiz-Zayas, J.R.; Ramírez-Beltran, N.D.; Scatena, F.N.; Silver, W.L. 2013. Climate variability at multiple spatial and temporal scales in the Luquillo Mountains, Puerto Rico. Ecological Bulletins. 54: 21–41.

- 35. Henareh Khalyani, A.; Gould, W.A.; Harmsen, E.; Terando, A.; Quiñones, M.; Collazo, J.A. 2016. Climate change implications for tropical islands: interpolating and interpreting statistically downscaled GCM projections for management and planning. Journal of Applied Meteorology and Climatology. 55: 265–282.
- **36.** Lugo, A.E. 2009. The emerging era of novel tropical forests. Biotropica. 41(5): 589–591.
- 37. Ewel, J.J.; Whitmore J.L. 1973. The ecological life zones of Puerto Rico and the U.S. Virgin Islands. Res. Pap. No. ITF-18. Rio Piedras, PR: U.S. Department of Agriculture, Forest Service, International Institute of Tropical Forestry. 72 p.
- **38. Birdsey, RA.; Weaver, PL. 1982.** The forest resources of Puerto Rico. Resour. Bull. SO-85. New Orleans, LA: U.S. Department of Agriculture, Forest Service, Southern Forest Experiment Station. 65 p.
- **39. Domínguez Cristóbal, C.M. 2000.** Panorama Histórico Forestal de Puerto Rico. San Juan, PR: La Editorial de la Universidad de Puerto Rico. 680 p.
- **40. Brandeis, T.J.; Turner, J.A. 2013.** Puerto Rico's Forests, 2009. Resour. Bull SRS-191. Asheville, NC: U.S. Department of Agriculture Forest Service, Southern Research Station. 85 p.
- 41. Gould, W.A.; Alarcón, C.; Fevold, B.; Jiménez, M.E.; Martinuzzi, S.; Potts, G.; Quiñones, M.; Solórzano, M.; Ventosa, E. 2008. The Puerto Rico Gap Analysis Project. Volume 1: Land cover, vertebrate species distributions, and land stewardship. Gen. Tech. Rep. IITF-GTR-39. Río Piedras, PR: U.S. Department of Agriculture, Forest Service, International Institute of Tropical Forestry. 165 p.
- 42. Mercado-Díaz, J.A.; Gould, W.A.; González, G.; Lücking, R. 2015. Lichens in Puerto Rico: an ecosystem approach. Gen. Tech. Rep. IITF-GTR-46. San Juan, PR: U.S. Department of Agriculture, Forest Service, International Institute of Tropical Forestry. 90 p.

- 43. Cantrell, S.A.; Lodge, J.D.; Cruz, C.A.; García, L.M.; Pérez-Jiménez, J.R.; Molina, M. 2013. Differential abundance of microbial functional groups along the elevation gradient from the coast to the Luquillo Mountains. Ecological Bulletins. 54: 87–100.
- 44. Richardson B.A.; Richardson, M.J. 2013. Litter-based invertebrate communities in forest floor and bromeliad microcosm along an elevational gradient in Puerto Rico. Ecological Bulletins. 54: 101–115
- **45.** Mercado-Díaz, J.A.; Lücking, R.; Parnmen, S. 2014. Two new genera and twelve new species of Graphidaceae from Puerto Rico: a case for higher endemism of lichenized fungi in islands of the Caribbean. Phytotaxa. 189 (1): 186–203.
- 46. Quiles, C.D.M. 2015. Bosque estatal de Maricao recibe grupo de cotorras puertorriqueñas. El Nuevo Día. (August 13). http://www.elnuevodia.com/ciencia/ciencia/nota/bosqueestataldemaricaorecibegrupodecotorraspuertorriquenas-2086118/. (1 February 2016).
- **47. U.S. Department of Commerce, Census Bureau. 2016.** American fact finder [Database]. Washington, DC: American Community Survey Office. https://factfinder.census.gov/. (4 March 2016).
- **48. United Nations. 2013.** World population prospects: the 2012 revision. New York: Department of Economic and Social Affairs, Population Division.
- **49.** Centro de Recaudación de Ingresos Municipales de Puerto Rico. 1998. Fotos aéreas de Puerto Rico del 1998. [Aerial photographs]. San Juan, PR.
- **50. López-Marrero, T.; Hermansen-Báez, L.A. 2011.** Expansion of urban land cover around El Yunque National Forest. [Fact sheet]. Gainesville, FL: U.S. Department of Agriculture, Forest Service, Southern Research Station. 4 p.
- **51. U.S. Department of Commerce, Census Bureau. 2012.** Puerto Rico: 2010, Summary Population and Housing Characteristics. CPH-1-53. New York: 475 p.
- 52. Earnhardt, J.; Valentin-Velez, J.; Valentin, R.; Long, A.; Lynch, C.; Schowe, K. 2014. The Puerto Rican parrot reintroduction program: sustainable management of the aviary population. Zoo Biology. 33(2): 89–98.

- 53. U.S. Department of Agriculture, Forest Service. [N.d.]. Wild and Scenic Rivers and proposed wilderness area. Rio Grande, PR: El Yunque National Forest. https://www.fs.usda.gov/detailfull/elyunque/home/%3Fcid%3Dfsbdev3\_042977. (23 June 2016).
- **54. Cruz, P. 2010.** Caribbean National Forest Wild and Scenic Rivers comprehensive river management plan. Atlanta, GA: U.S. Department of Agriculture, Forest Service, Southern Region. 50 p.
- **55.** Puerto Rico Day Trips. 2008. Hike the El Yunque Trail to the Top of the rain forest. http://www.puertoricodaytrips.com/hike-the-el-yunque-trail/. (4 May 2014).
- **56.** Convention on Biological Diversity. [N.d.]. Article 2: use of terms. Montreal, Quebec, Canada. https://www.cbd.int/convention/articles/default.shtml?a=cbd-02. (24 July 2015).
- 57. The Wilderness Act of 1964. Public Law 88-577 (16 U.S. C. 1131-1136).

# Glossary

Alluvium—Sediment deposits of sand, gravel, and clay product of flowing water.

Anthropogenic—Caused or produced by human activity.

Aviary—A large enclosure to hold birds.

**Biodiversity**—The Convention on Biological Diversity, established by the United Nations, defines biodiversity as "the variability among living organisms from all sources including, inter alia, terrestrial, marine and other aquatic ecosystems and the ecological complexes of which they are a part; this includes diversity within species, between species, and of ecosystems." <sup>56</sup>

Biogenic—The product of living organisms.

Endemic—Refers to species that are unique to a geographical area.

**Endangered species**—Species in immediate danger of disappearing completely—becoming extinct.

**Fault breccia**—Rocks formed by tectonic forces from broken fragments of minerals and other rocks

**Habitat**—A place where a species lives.

Hydric soils—The National Technical Committee for Hydric Soils (NTCHS) defines hydric soils as "soils that formed under conditions of saturation, flooding, or ponding long enough during the growing season to develop anaerobic conditions in the upper part (Federal Register 1994). These soils, under natural conditions, are either saturated or inundated long enough during the growing season to support the growth and reproduction of hydrophytic vegetation." <sup>22</sup>

Hydrophytic plants—Plants adapted to aquatic conditions.

**Intrusive rocks**—Igneous rocks made of hardened magma that form below the surface.

**Ecosystem**—The Convention on Biological Diversity defines ecosystem as "a dynamic complex of plant, animal, and micro-organism communities and their non-living environment interacting as a functional unit." <sup>56</sup>

Ecosystem services—Benefits that humans obtain from nature.

Land cover—The physical material on top of the Earth's surface.

Landforms—Shapes that describe the topography of the Earth's surface.

Life zones—Broad bioclimatic units that bear a close relationship to natural and biologically meaningful landscapes. These were developed using the Holdridge model, in which precipitation and biotemperature data are used to delineate the zones, which are then classified based on latitudinal region, altitudinal belt, and humidity province.<sup>37</sup>

**Lichens**—Symbiotic organisms composed of both fungi and algae, or fungi and cyanobacteria.

Municipality—A political administrative subdivision used in Puerto Rico.

Mycology—The study of fungi or mushrooms, yeasts, and molds.

**Primary forest**—Forest that has not been anthropologically disturbed and has kept its original natural vegetation structure and species composition. Also called virgin forest.

**Ravine**—Steep-sided valley smaller than a canyon, typically the result of erosion by running water.

Riparian—Related to rivers and their immediate surroundings.

**Secondary forest**—Forest areas that have regrown after significant removal of its original vegetation so as to alter its original species composition.

Silviculture—The practice of planting and controlling the growth and composition of a forest. Silviculture is used for managing forests for timber production, wildlife, water, recreation, and aesthetics, among other uses or combination thereof.

Soil complex—Soil mapping unit made of two or more types of soils.

**Species**—A distinct group of living organisms that are capable of breeding among themselves.

**Species richness**—The number of different kinds of animals or plants that call a space home.

Symbiosis—An interdependent relationship between two or more species.

**Trade winds**—Global wind currents that prevail in the tropics and subtropics worldwide, blowing from the northeast in the northern hemisphere and the southeast in the southern hemisphere.

Trailhead—The place where a hiking trail begins.

**Topography—**The shape and features of the planet's surface.

Wilderness—Land protected under The Wilderness Act of 1964 (Public Law 88–577), which defines wilderness as "an area where the earth and its community of life are untrammeled by humans, where humans themselves are a visitor who does not remain; [and] an area of undeveloped U.S. federal land retaining its primeval character and influence, without permanent improvements or human habitation, which is protected and managed so as to preserve its natural conditions." <sup>57</sup>

# Abbreviations

```
°C — degrees in Celsius
°F — degrees in Fahrenheit
g/p/d — gallons per person per day
ha — hectares, a measurement of area. One hectare is equivalent to 2.47 acres.
km — kilometer
m — meter
Mgal/day — million gallons per day
mm — millimeters
pers. — persons
PR — Puerto Rico
UNESCO — United Nations Educational, Scientific, and Cultural Organization
U.S. — United States
USDA — United States Department of Agriculture
yr — year
```