JNCC Report No. 404

Saxicolous lichen and bryophyte communities in Upland Britain

Alan Orange¹

January 2009

¹Department of Biodiversity and Systematic Biology, National Museum of Wales, Cardiff CF10 3NP.

Saxicolous lichen and bryophyte communities in Upland Britain
This report should be cited as:
Orange, A., (2008) Saxicolous lichen and bryophyte communities in Upland Britain. <i>JNCC Report</i> No: 404.
This report has been published under the auspices of the JNCC Uplands Lead Co-ordination Network on behalf of the country nature conservation agencies involved. It makes an important contribution to our knowledge and classification of lichen and bryophyte communities found in the Uplands of the UK and complements 'An Illustrated Guide to British Upland Vegetation' (Averis <i>et al</i> , 2004) JNCC, Peterborough.
The project work, under the title "Survey and Evaluation of the Status and Importance of Saxicolous Lichens and Bryophyte Assemblages Associated with N2K Chasmophytic and Scree Habitats on cSAC" (Contract No KI0106), was jointly funded by Natural England, Countryside Council for Wales and Scottish Natural Heritage.

Contents

1.		Introduction	7
	1.1	Annex I habitats	8
2.		Methods	9
	2.1	Site selection	
	2.2	Field methods	.12
	2.3	Analysis	.13
	2.4	Data archive	.51
3.		Results	.52
	3.1	General	
	3.2	Key to saxicolous lichen and bryophyte communities	.60
	3.3	Communities on siliceous rock	
	3.3.1	SS A1 Rhizocarpon geographicum-Fuscidea lygaea community (Table 6)	.76
	3.3.2	SS A2 Rhizocarpon geographicum-Miriquidica leucophaea community (Tab 7)	
	3.3.3	SS A3 Lecanora gangaleoides-Fuscidea cyathoides community (Table 8)	
	3.3.4	SS B1 Fuscidea kochiana-F. intercincta community (Table 9)	
	3.4.5	SS B2 Fuscidea praeruptorum-F. cyathoides community (Table 10)	
	3.3.6	SS B3 Fuscidea lygaea-Porpidia tuberculosa community (Table 11)	
	3.3.7	SS C1 Pertusaria corallina-P. pseudocorallina community (Table 12)	
	3.3.8	SS D1 Porpidia tuberculosa-Rhizocarpon reductum community (Table 13)	
	3.3.9	SS D2 Acarospora sinopica-Rhizocarpon oederi community (Table 14)	
	3.3.10	SS D3 Acarospora fuscata-A. nitrophila community (Table 15)	
	3.3.11	SS D4 <i>Lecidea lithophila</i> community (Table 16)	
	3.3.12	SS D5 Porpidia macrocarpa-P. striata community (Table 17)	
	3.3.13	SS D6 Porpidia irrigua-Rhizocarpon lavatum community (Table 18)	
	3.3.14	SS D7 <i>Ainoa mooreana-Marsupella emarginata</i> community (Table 19)	
	3.3.15	SS D8 <i>Porpidia tuberculosa</i> community (Table 20)	
	3.3.16	SS D9 Lecidea promixta-Trapelia involuta community (Table 21)	
	3.3.17	SS E1 Andreaea rupestris-Ionaspis odora community (Table 22)	
	3.3.18	SS E2 Andreaea rupestris-Stereocaulon vesuvianum community (Table 23).	
	3.3.19	SS E3 Andreaea rupestris-Gymnomitrion community (Table 24)	
	3.3.20	SS F1 Rhizocarpon geographicum-Umbilicaria cylindrica community (Table	
	3.3.20	25)	
	3.3.21	SS F2 <i>Parmelia saxatilis-P. omphalodes</i> community (Table 26)	
	3.3.22	SS F3 Xanthoparmelia conspersa community (Table 27)	
	3.3.23	SS F4 Lasallia pustulata community (Table 28)	
	3.3.24	SS F5 <i>Umbilicaria deusta</i> community (Table 29)	
	3.3.25	SS F6 Campylopus flexuosus-Barbilophozia floerkei community (Table 30).	
	3.3.26	SS F7 Racomitrium fasciculare-R. heterostichum community (Table 31)	
	3.3.27	SS F8 Frullania tamarisci-Schistidium strictum community (Table 32)	
	3.3.28	SS H1 Candelariella coralliza-Aspicilia caesiocinerea community (Table 33)	
	3.3.20	55 111 Canaciarietta Corattiza-Aspictita Caesiocinerea Community (Table 55)	
	3.3.29	SS I1 Trentepohlia iolithus community (Table 34)	
	3.3.29	SS K1 Lecanora ecorticata community (Table 35)	
	3.3.30	SS K2 Lepraria incana-Cystocoleus ebeneus community (Table 36)	
	3.3.32	SS K3 Lecanactis latebrarum community (Table 37)	
	3.3.33	SS K4 Lepraria humida-Diplophyllum albicans community (Table 38)	
	3.3.34	SS K5 Opegrapha gyrocarpa-Enterographa zonata community (Table 39)	128

3	.3.35	SS K6 Tylothallia biformigera-Opegrapha gyrocarpa community (1able 40)	
2	.3.36	SS K7 Coccotrema citrinescens-Porpidia tuberculosa community (Table 41)	
	.3.37	SS K7 Coccorrena curmescens-Forpiata tuberculosa community (Table 41) SS K8 Lecanora orosthea-Enterographa zonata community (Table 42)	
	.3.38	SS K9 Lecanora orosinea-Enterographa zonata community (Table 42)	
	.3.39	SS K10 Psilolechia leprosa community (Table 44)	
	.3.40		
	.3.40	SS L1 Andreaea rothii-Porpidia irrigua community (Table 45)	
	.3.41	SS L2 Racomitrium aquaticum community (Table 46)	
		SS M1 Andreaea alpina-Marsupella emarginata community (Table 47)	
3	.3.43	SS N1 Amphidium mougeotii-Anoectangium aestivum community (Table 48)	
3	.3.44	SS N2 Blindia acuta-Amphidium mougeotii community (Table 49)	
	.3.45	SS N3 Grimmia torquata community (Table 50)	
	.3.46	SS O1 <i>Pellia epiphylla-Mnium hornum</i> community (Table 51)	
	.3.47	SS O2 <i>Philonotis fontana-Scapania undulata</i> community (Table 52)	
	.3.48	SS P1 <i>Diplophyllum albicans-Hypnum jutlandicum</i> community (Table 53)	
	.3.49	SS P2 <i>Hypnum jutlandicum-Mnium hornum</i> community (Table 54)	
	.3.50	SS P3 <i>Mylia taylorii-Racomitrium lanuginosum</i> community (Table 55)	
		S Q1 Racomitrium lanuginosum community (Table 56)	
	.3.52	SS T1 Ramalina siliquosa-R. subfarinacea community (Table 57)	
	.3.53	SS U1 Isothecium myosuroides-Sphaerophorus globosus community (Table	
			,
3	.3.54	SS V1 Staurothele succedens-Thelidium papulare community (Table 59)	
3	.3.55	SS W1 Dermatocarpon intestiniforme-Collema flaccidum community (Table	
		60)	
3	.3.56	SS X1 Blindia acuta-Racomitrium ellipticum community (Table 61)	214
3.4		Communities on limestone and highly calcareous siliceous rock	
3	.4.1 SL	1 Caloplaca saxicola-Lecanora albescens community (Table 62)	216
3	.4.2	SL 2 Dirina massiliensis-Caloplaca saxicola community (Table 63)	218
3	.4.3	SL 3 Botryolepraria lesdainii-Leproplaca chrysodeta community (Table 64)	219
3	.4.4	SL 4 Lepraria nivalis community (Table 65)	221
3	.4.5	SL 5 Aspicilia calcarea-Caloplaca citrina agg. community (Table 66)	223
3	.4.6	SL 6 Aspicilia calcarea-Caloplaca flavescens community (Table 67)	224
3	.4.7	SL 7 Caloplaca citrina community (Table 68)	227
3	.4.8	SL 8 Syntrichia intermedia-Homalothecium sericeum community (Table 69)	229
3	.4.9	SL 9 Phaeophyscia orbicularis-Xanthoria parietina community (Table 70)	231
3	.4.10	SL 10 Caloplaca decipiens-Xanthoria calcicola community (Table 71)	233
3	.4.11	SL 11 Protoblastenia rupestris-Verrucaria baldensis community (Table 72)	234
3	.4.12	SL 12 Schistidium crassipilum-Collema fuscovirens community (Table 73).	243
3	.4.13	SL 13 Hymenelia prevostii-Porina linearis community (Table 74)	
	.4.14	SL 14 Gyalecta jenensis-Opegrapha dolomitica community (Table 75)	
	.4.15	SL 15 Hymenelia epulotica-Opegrapha rassalensis community (Table 76)	
	.4.16	SL 16 Hypnum lacunosum-Tortella tortuosa community (Table 77)	
	.4.17	SL 17 Homalothecium sericeum-Porella platyphylla community (Table 78).	
	.4.18	SL 18 Neckera crispa-Scapania aspera community (Table 79)	
3	.4.19	SL 19 Trichostomum brachydontium-Eurhynchium hians community (Table	
	.4.20	SL 20 Lempholemma cladodes - L. botryosum community (Table 81)	
		L 21 Seligeria trifaria community (Table 82)	
3	4.22	SI, 22 Metamelaena umbonata-Porina linearis community (Table 83)	268

3.4.23	SL 23 Porina linearis-Belonia nidarosiensis community (Table 84)	269
3.4.24	SL 24 Lepraria eburnea community (Table 85)	271
3.4.25	SL 25 Ctenidium molluscum community (Table 86)	273
3.4.26	SL 26 Gymnostomum aeruginosum community (Table 87)	
3.4.27	SL 27 Conocephalum conicum - Gymnostomum aeruginosum community	
	(Table 88)	275
3.5	Communities of Annex I Habitats	278
3.5.1	Siliceous scree of the montane to snow levels	279
3.5.2	Calcareous and calcschist screes of the montane to alpine levels	282
3.5.3	Siliceous rocky slopes with chasmophytic vegetation	284
3.5.4	Calcareous rocky slopes with chasmophytic vegetation	288
3.5.5	Limestone pavements	288
4	Discussion	289
4.1	Analysis and delimitation of communities	289
4.2	Conservation importance of upland communities	292
4.3	Management	295
4.4	Further work	297
5.	Acknowledgements	298
6.	References	299
Appendix 1	1 List of species recorded during the survey	301
Lichens	301	
Bryophy	tes	311
Algae	317	
Vascular	plants	317
References	for Appendix 1:	321
Appendix 2	2:Amalgamation of species used during TWINSPAN analysis	322

Summary

Phytosociological data were collected to describe the terrestrial lichen and bryophyte vegetation of rock or saxicolous habitats within 14 Special Areas of Conservation (SAC) within upland Britain, with special reference to four saxicolous habitats listed in Annex I of the EU Habitats Directive. Additional data were available from other surveys within upland Britain, giving a total of 1539 relevés available for analysis. Data were analysed using TWINSPAN, combined with manual sorting. A total of 83 communities were distinguished, including 56 on siliceous rock and 27 on limestone. A description and floristic table is provided for each community, along with a key for the placement of individual relevés is provided. As is commonly experienced in phytosociological work, delimitation of communities was not straightforward; this was attributed to the existence of variation in composition of vegetation in response to many independent environmental variables, precluding a simple system of classification. Despite these problems, the classification proposed is a major advance on earlier phytosociological knowledge of the lower plant communities of the British uplands.

The two Annex I scree habitats are easily defined by their physical structure, and include fine screes, block screes, and stony ground on ridges and summits. Siliceous screes are a major saxicolous habitat, as 29 of the 56 communities delimited on siliceous rock occurred here at least once, including a small number of communities mainly confined to this habitat. Limestone screes were of less significance than siliceous screes when compared to bedrock, with no communities largely confined to limestone scree, although a number of species preferred this habitat to bedrock.

The two Annex I habitats comprising 'rocky slopes with chasmophytic vegetation' can only be defined by the presence within them of stands of vegetation considered to be chasmophytic. Chasmophytic cryptogamic vegetation can in part be defined as stands restricted to fissures, but the same communities can often be found on more open areas of rock which provide some of the conditions found in fissures (such as shelter from direct rainfall). A definition of these Annex I habitats using a combination of physical features of the site, and presence of characteristically 'chasmophytic' communities, whether or not in discrete fissures, seems the best approach.

The British uplands have two groups of lichen species of outstanding conservation interest:

1) species of western oceanic areas and 2) species of calcareous rock at high altitudes. The most characteristically oceanic of the communities delimited in the present study are SS E1 on siliceous rock and SL 15 on limestone. Samples from high altitude calcareous rocks were few in the present survey, but Community SS X1 from Eryri, the Ben Nevis range and Beinn Heasgarnich includes some examples.

Most of the samples recorded were from treeless, grazed upland sites. A cessation of grazing in these areas would be a potential concern, likely to result in shading or engulfment of rocks by vascular plant vegetation or robust bryophytes. Recreational pressures are also known to be a potential threat in some upland habitats.

1. Introduction

The lichen and bryophyte flora of rock habitats in Great Britain is well known, but the phytosociology of the communities in which they occur is poorly known. Floristic publications treating the flora of individual sites or regions often contain lists of species which are characteristic of particular habitats or microhabitats, but there are very few publications which attempt to define communities by gathering original data and using phytosociological methods. Orange (2002) reviewed the sparse literature relating to rock communities in Britain. James *et al* (1977) gave a valuable overview of lichen communities in Britain; they listed seven associations on limestone and 23 associations (with mention of some additional 'noda') on siliceous rock (excluding freshwater and maritime rock). This publication is still the standard reference for lichen communities in Britain; the overview of communities is apparently largely based on the considerable field experience of the authors, and few original data in the form of relevés were presented. While British lichenologists have often used the names of epiphytic communities, saxicolous communities have been much more rarely referred to by name in survey work.

A number of workers have collected a limited amount of lichen relevé data during surveys, including Pentecost (1980) and McCarthy (1983) but these studies were limited in scope and not primarily designed to produce a system of named communities. Fryday (2001a) studied the lichens of snow-beds by means of relevés, but again did not intend to produce a widely applicable classification of communities. Averis (1998a) gave a classification of bryophyte-dominated vegetation in Scottish Highland woodlands; other bryophyte-dominated assemblages have been mentioned in single-site survey reports including Averis (1998b, 2000) and Averis & Averis (1999). In contrast to the situation in lower plant-dominated vegetation, vegetation dominated by vascular plants is well covered by the National Vegetation Classification (NVC) (Rodwell 1991-2000), which provides a framework for the classification of the vegetation of all major habitats and regions within Great Britain, and which is based on original analyses of large numbers of vegetation samples. Saxicolous cryptogams are largely excluded from this work, but the communities OV39 and OV40 partially cover bryophyte-rich crevice communities.

The present work aims to improve our knowledge of the lichen and bryophyte communities of rock habitats in upland Great Britain, with particular regard to certain habitats, which have importance in nature conservation legislation. The work had the following main objectives:

- 1. To describe the lower plant assemblages of Annex I rock habitats in selected sites, which are Special Areas of Conservation (SACs).
- 2. To provide a preliminary classification of the lower plant communities of rock habitats in upland Britain (excluding freshwater habitats).

These objectives were achieved by extensive sampling of rock habitats, using phytosociological methods, within selected SACs. Those visited were, in Wales: Brecon Beacons, Cadair Idris, Eryri and Berwyn and South Clwyd Mountains; in Scotland: Ben Heasgarnich, Ben Lui, Ben Nevis, Glen Coe, Inchnadamph, Strath and Rassal, and in England: South Pennine Moors, Peak District Dales, Ingleborough Complex, Lake District High Fells and North Pennine Moors (Table 1, Figures 1-37). Approximately 1500 relevés were recorded. Following analysis, 83 communities were recognized. Some of these communities can be identified with vegetation units previously reported for Britain, but many

are newly recognized. The results of the survey represent a significant advance in knowledge of upland saxicolous vegetation.

1.1 Annex I habitats

The EU Habitats Directive requires the establishment of a Europe-wide system of Special Areas of Conservation (SAC), which will make a significant contribution to the conservation of certain habitat types and species, which are considered to be most in need of conservation in Europe. These habitats and species are listed in Annexes I and II respectively, of the Habitats Directive (McLeod *et al*, 2005).

The vegetation of most of the Annex I habitats is covered by the NVC, but five upland rock habitats were considered to have significant importance for lower plants, growing in communities not covered or inadequately covered by the NVC. These habitats, with their code numbers, are:

H8110	Siliceous scree of the montane to snow levels (Androsacetalia alpinae and
	Galeopsietalia ladani)
H8120	Calcareous and calcshist screes of the montane to alpine levels (<i>Thlaspietea</i>
	rotundifolii)
H8210	Calcareous rocky slopes with chasmophytic vegetation
H8220	Siliceous rocky slopes with chasmophytic vegetation
H8240	Limestone pavements

2. Methods

2.1 Site selection

Surveys of 14 SACs (Table 1) were required by the contract. All these sites are within upland Britain in the sense of Averis *et al* (2004), i.e. within those parts of Britain with an Index of Climatic Severity of 0.15 or more (Averis *et al*, 2004: Figs. 1 and 6), and including high ground in south-west England, much of Wales, north-west England and the Southern Uplands of Scotland (but excluding the coastal zones), and most of the Scottish Highlands apart from the eastern coastal strip. Sites covered a range from low to high altitudes, and a variety of climatic conditions (Table 2). Within each SAC, suggested areas for survey where the relevant Annex I habitats were likely to occur were indicated on maps supplied by the client. At most sites a number of localities were specified except for South Pennine Moors SAC where only one locality was specified. It was usually not possible to visit all the suggested localities due to lack of time. Sometimes, additional localities were visited.

Significant numbers of additional samples were collected by the writer from additional sites, not part of the contract, or were derived from earlier surveys by the author, and were incorporated into the analysis. These additional sites (Carn Ingli, Beinn Heasgarnich and Inchnadamph) are also listed in Table 1. A small number of additional samples recorded during the period of the contract, often only one or a few per locality, has also been included in the analysis, but are not listed in Table 1.

Table 1: Main sites from which samples are available

Country/Site	Special Area of Conservation	Vice-county	Hectads	Rock type	Number of samples	Site code	Recorded as part of present contract
Wales					_		
Brecon Beacons	Brecon Beacons	42	22/92, 32/02	Siliceous	94	BB	Yes
Carn Ingli SSSI	-	45	22/03	Siliceous	64	-	No
Cadair Idris	Cadair Idris	48	23/71	Siliceous	86	CI	Yes
Eryri	Eryri	49	23/65, 66, 76	Siliceous	220	Е	Part (87 samples)
Berwyn (Mynydd Eglwyseg)	Berwyn and South Clwyd Mountains	50	33/24	Limestone	74	BE	Yes
Various	-	41-43, 45-49	Various	Siliceous	52	-	No
England							
Leek Moors SSSI	South Pennine Moors	39	33/96, 43/06	Siliceous	51	LM	Yes
Derbyshire Dales	Peak District Dales	57	43/15, 16, 17	Limestone	102	DD	Yes
Ingleborough	Ingleborough Complex	64	34/77	Limestone	86	ING	Yes
Lake District	Lake District High Fells	69, 70	35/10, 11, 12, 20, 21, 31	Siliceous	183	LD	Yes
Lake District	-	69	34/29	Siliceous	1	-	No
Northern Pennines	North Pennine Moors	69, 70	35/62, 63, 72, 73, 82	Siliceous, Limestone	125	NP	Yes
Scotland							
Beinn Heasgarnich	Ben Heasgarnich	88	27/43	Siliceous	51	BH	No
Ben Nevis	Ben Nevis	97	27/16, 17	Siliceous	70	BN	Yes
Glen Coe	Glen Coe	98	27/15	Siliceous	60	GC	Yes
Ben Lui	Ben Lui	98	27/22	Siliceous	59	BL	Yes
Strath	Strath	104	18/51, 62	Limestone	56	ST	Yes

Rassal	Rassal	105	18/84	Limestone	65	R	Yes
Inchnadamph	Inchnadamph	108	29/21, 22	Limestone	37	INC	No
Various	-	88, 104, 105	Various	Siliceous	3	-	No
Total number of samples					1539		

Table 2: Climate of sites*

Site	January	July mean	Annual rainfall (mm)	Wet days	Climatic	Oceanicity
	mean	temperature			severity	•
	temperature	(°C)				
	(°C)					
Berwyn	3-4/4-5	16-17	750-1000	120-180	0.1-0.15	10-15
Derbyshire Dales	3-4	16-17	750-1000/1000-1500	120-180	0.1-0.15	10-15
Leek Moors	3-4	16-17	750-1000	120-180	0.15-0.2	10-15
Ingleborough	3-4	15-16	>1500	120-180/180-220	0.2	15
Carn Ingli	4-5/5-6	15-16	>1500	120-180	0.15	15-20
Brecon Beacons	4-5	16-17	>1500	180-220	0.15-0.2	15-20
North Pennines	<3	15-16	1000-1500	180-220	0.2	15-20
Lake District	3-4	15-16	>1500	180-220	0.2	15-20
Cadair Idris	4-5	15-16	>1500	180-220	0.2	15-20/20
Eryri	4-5	15-16	>1500	180-220	0.2	15-20/20
Ben Nevis	<3/3-4	<14	>1500	>220	0.2-0.4	20-25
Glen Coe	<3/3-4	<14	>1500	>220	0.2-0.4	20-25
Ben Lui	<3	14-15	>1500	180-220	0.2-0.4	20-25
Strath	4-5	<14	>1500	180-220	0.2-0.4	20-25
Rassal	3-4	<14	>1500	>220	0.2-0.4	20-25
Beinn Heasgarnich	<3	14-15	>1500	180-220	0.4	15-20
Inchnadamph	3-4	<14	>1500	>220	0.4	20-25

^{*}Major climatic variables were estimated from maps in Averis *et al* (2004). Sites are listed in approximate order of increasing oceanicity and climatic severity.

2.2 Field methods

All types of saxicolous vegetation were regarded as suitable for sampling, except freshwater habitats and stands dominated by vascular plants. Particular attention was paid to the rock habitats of Annex I.

Sampling followed standard phytosociological procedures, as outlined by Rodwell (1991-2000). Homogeneous stands were identified, and were sampled by means of subjectively placed relevés or quadrats. A homogeneous stand was a patch of lower plants growing together on an area of rock containing no obvious internal vegetation boundaries. The study was undertaken with few assumptions about the composition of cryptogamic communities, and no stands were rejected as 'atypical' or 'intermediate'. Two basic quadrat sizes were used, 25×25 cm and 50×50 cm; in general, the smaller quadrat was used for stands dominated by crustose lichens and small bryophytes, and the larger for stands dominated by macrolichens or large bryophytes. In some cases, both quadrats were used on the same stand, the smaller nested within the larger, to provide two alternative sets of data. When two data sets were recorded in this way, the smaller was designated 'A' and the larger 'B'. This allowed a choice of size to be deferred until the data were analysed. The differences between the records for the two quadrat sizes were generally small. Small, fragmentary stands were generally ignored, but when certain communities occurred only as such small stands, they were sometimes recorded, using a smaller than usual quadrat size. Occasionally, two very close but non-contiguous stands were combined, for instance when recording vegetation in crevices. All lichens, bryophytes and vascular plants occurring within the quadrat were recorded using the Domin scale:

10	91-100 % cover
9	76-90
8	51-75
7	34-50
6	26-33
5	11-25
4	4-10
3	< 4, many individuals
2	< 4, several individuals
1	< 4, few individuals

Algae (eukaryotic algae) and cyanobacteria were recorded as the group when they formed macroscopically visible colonies, and occasionally macroscopic colonies were identified to species. Nomenclature follows Coppins (2002) for lichens, but with amendments mentioned in Appendix 1; Blockeel & Long (1998) for bryophytes, John *et al* (2002) for algae and cyanobacteria, and Stace (1997) for vascular plants.

Data recorded for each quadrat included location, grid reference (recorded using a hand-held GPS receiver, but sometimes 'corrected' by later reference to a map), altitude, the slope and aspect of the rock surface, the slope and aspect of the surrounding ground, and subjective estimates of the degree of shade, 'run-off', and shelter from direct rain. Notes on the apparent relationship to nearby communities and to ecological factors were made. 'Run-off' was regarded as the amount of water reaching the quadrat from adjacent rock or soil; for instance a quadrat at the apex of a boulder receives no run-off, whereas one at the base of an extensive

sloping rock face receives 'strong' run-off. Quadrats were given a unique number based on the year in which they were recorded, for instance '2003-1', '2003-2' and so on.

Rock type was recorded when possible, but identification was often difficult in the field, and the complexity of the geology of some sites made geological maps of limited use in identifying the rock type at a locality. However, limestone was readily identifiable in the field. Calcareous siliceous rocks could be distinguished by their flora.

The locations of the quadrats on the sites are given in Figures 1-37.

Samples of taxa, which could not be reliably identified in the field, were collected for later examination. This material often comprised small fragments, as the taxa in question were often present in small quantity, and because the removal of large fragments would usually cause unsightly and persistent scarring of the rock surface. Fragments of lichens were often removed with the point of a knife and placed within a small fold of paper, which was placed within a larger packet. Many lichen samples were analysed by thin-layer chromatography (TLC).

The writer recorded most samples; other botanists who recorded samples on their own or together with the writer include: Alan Fryday, Vince Giavarini, Oliver Gilbert and Marcus Yeo.

2.3 Analysis

Data were entered from the field notebook into a FileMaker Pro database, to which laboratory identifications were added later. This is a convenient format for storage of quadrat data, as the data are searchable and it is possible to add field notes and notes on identification.

The data were analysed by two-way indicator species analysis implemented by the computer programme TWINSPAN (Hill 1979), contained in the VESPAN computer package (Malloch 1997). Where uncertainties existed in identifications, taxa were combined before analysis (for instance, *Verrucaria fuscella* and *V. polysticta* were combined as they were not recognized as separate species at the time the survey began). The main combinations of taxa used are listed in Appendix 2. All vascular plants were omitted from the analyses.

Initial trials were carried out by analysing subsets of the data (principally Lake District SAC and North Pennines SAC combined), using different settings for some of the analysis parameters. These trials suggested that it was convenient to use four pseudospecies, with cutlevels set at 0.1, 3.1, 5.1, 7.1, corresponding to the following Domin values:

Pseudospecies level	Domin values
1	1-3
2	4-5
3	6-7
4	8-10

Pseudospecies weighting was found to give apparently more meaningful results than no weighting, and for most of the analyses was set as 1, 10, 20, and 20. That is, records of

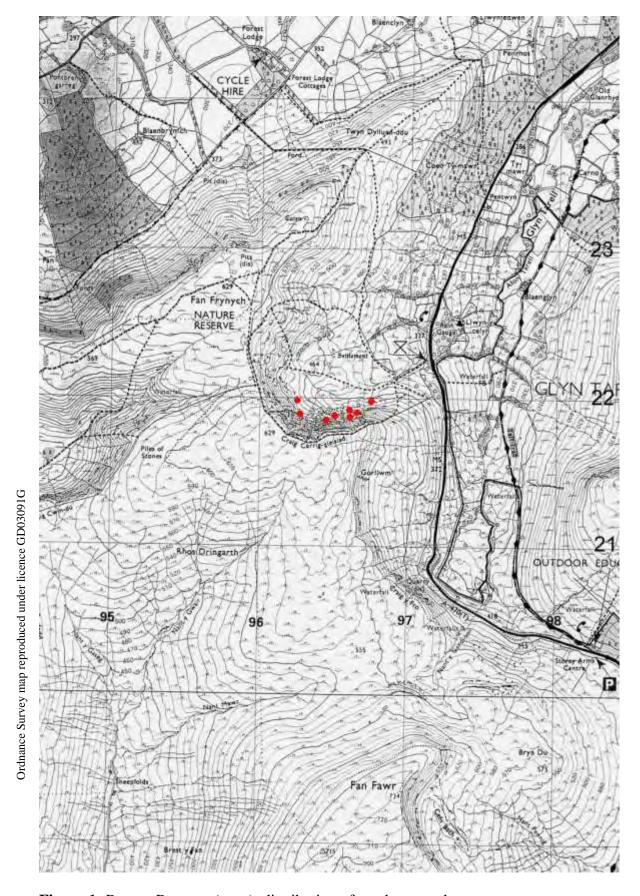


Figure 1: Brecon Beacons (west): distribution of quadrat samples

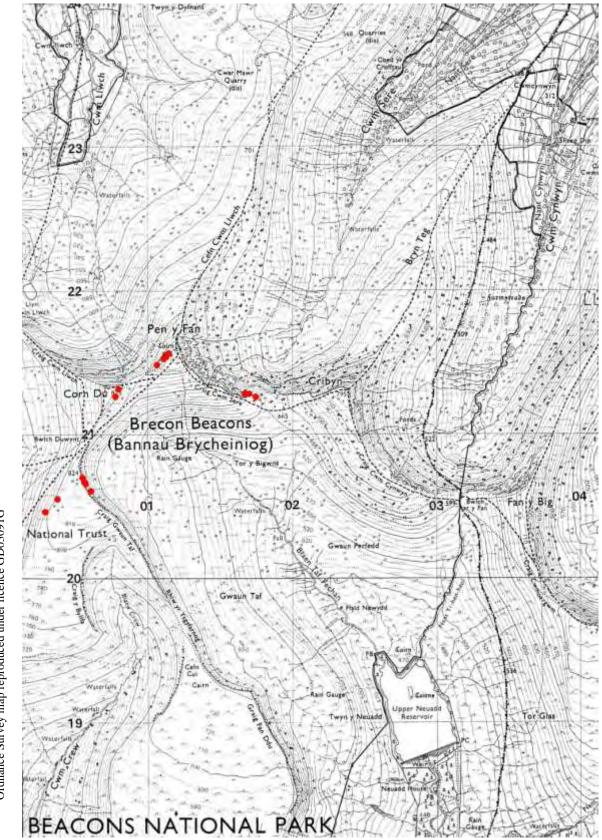


Figure 2: Brecon Beacons (east): distribution of quadrat samples

Figure 3: Cadair Idris: distribution of quadrat samples

Figure 4: Eryri (Moel Hebog SSSI): distribution of quadrat samples

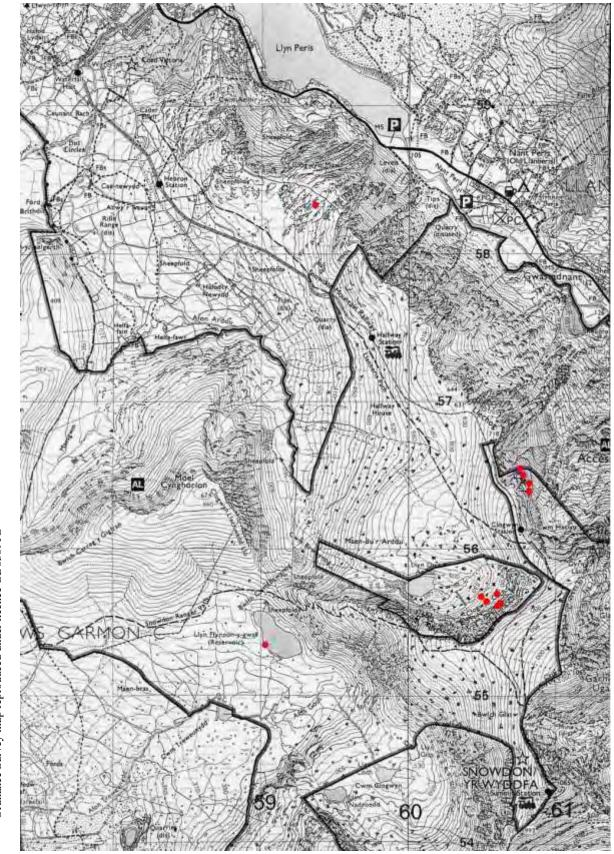


Figure 5: Eryri (N and NW of Yr Wyddfa): distribution of quadrat samples

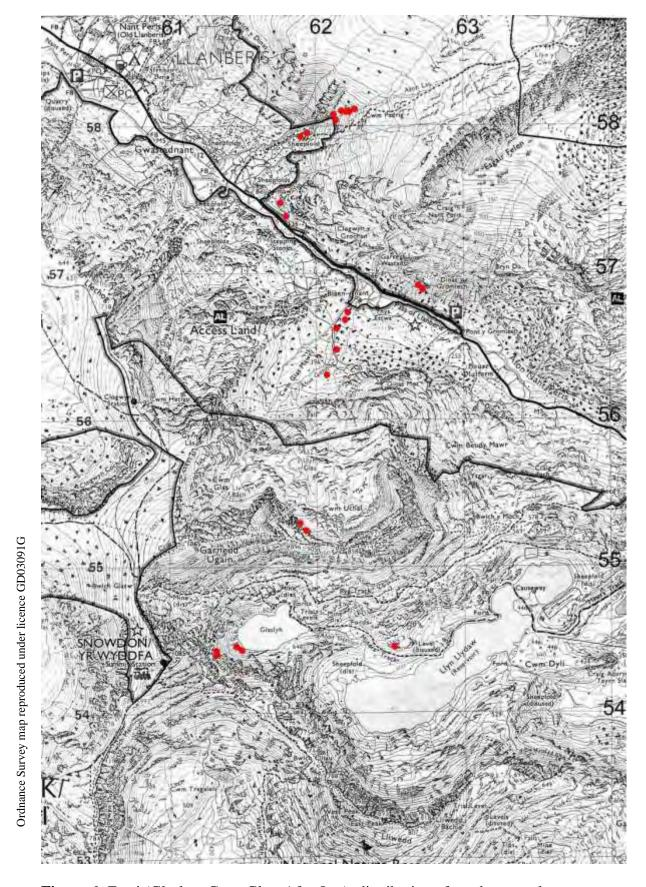


Figure 6: Eryri (Glaslyn, Cwm Glas, Afon Las): distribution of quadrat samples

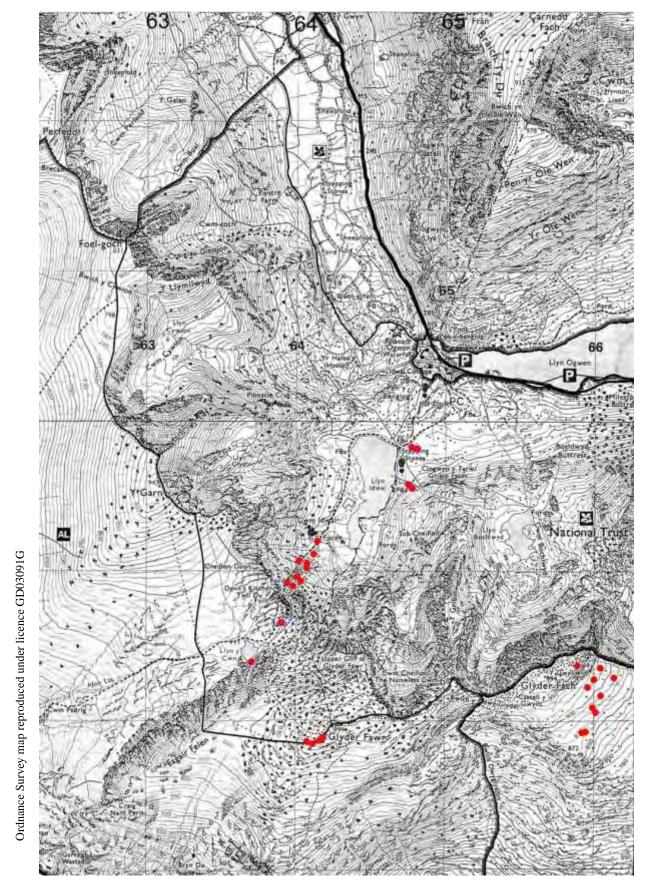


Figure 7: Eryri (Cwm Idwal, Glyder Fawr, Glyder Fach): distribution of quadrat samples

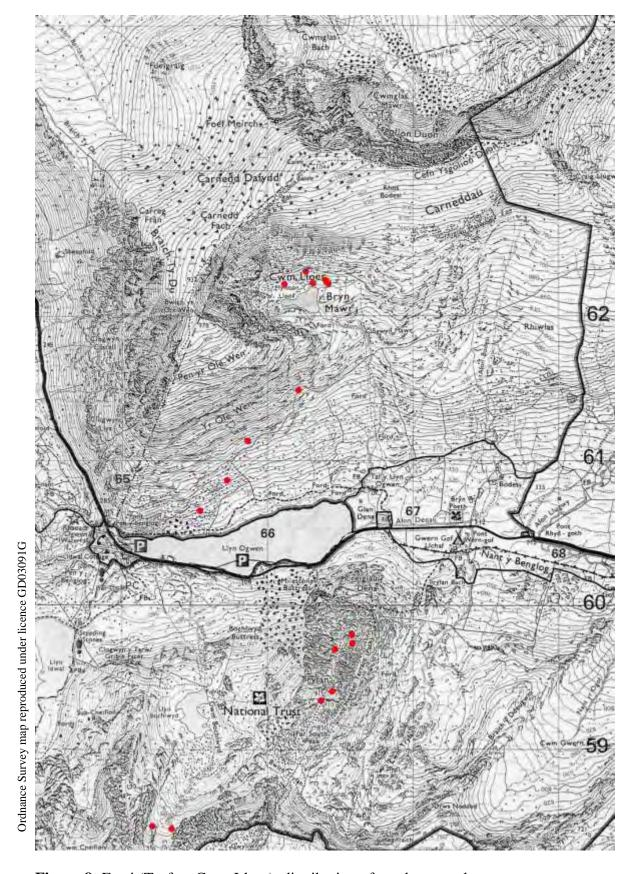


Figure 8: Eryri (Tryfan, Cwm Lloer): distribution of quadrat samples

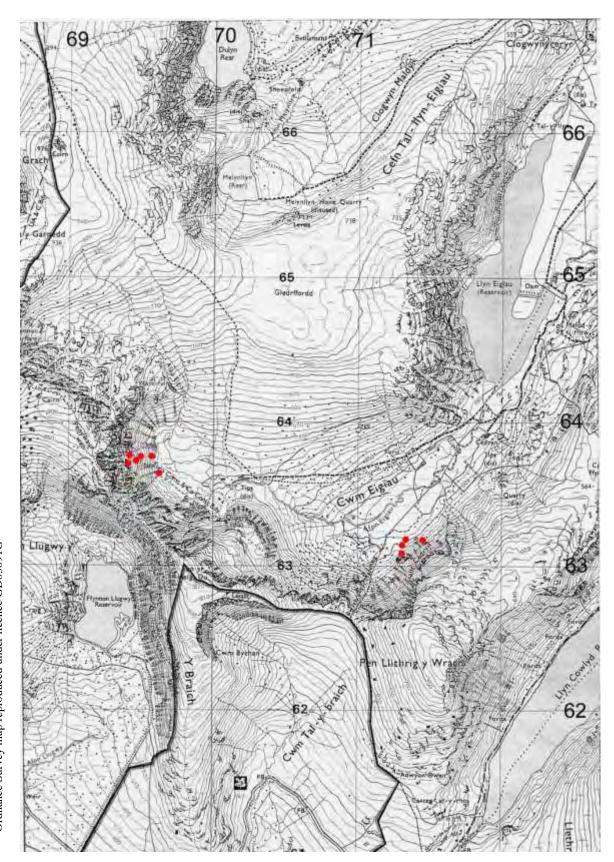


Figure 9: Eryri (Cwm Eigiau): distribution of quadrat samples

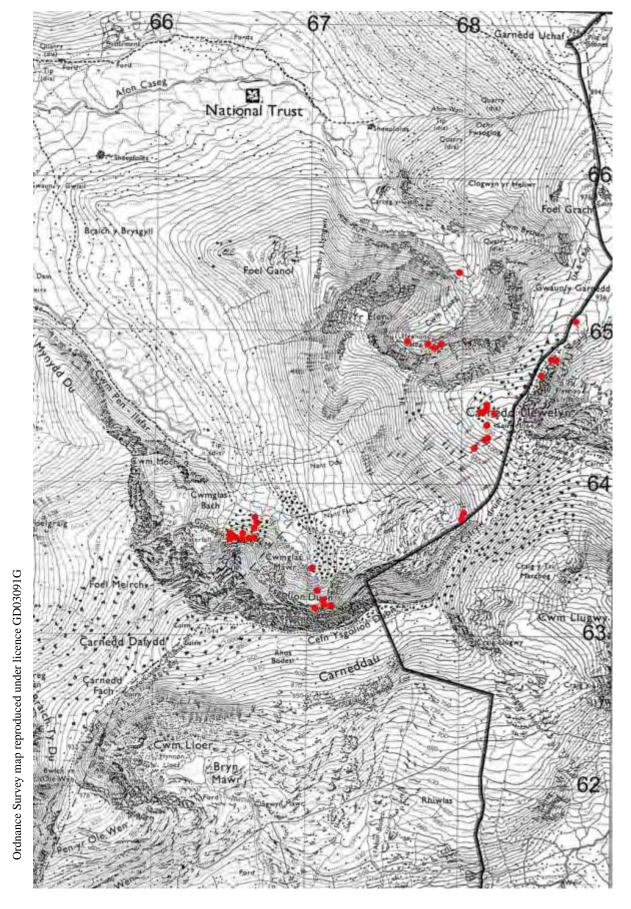


Figure 10: Eryri (Ysgolion Duon, Carnedd Llewelyn): distribution of quadrat samples

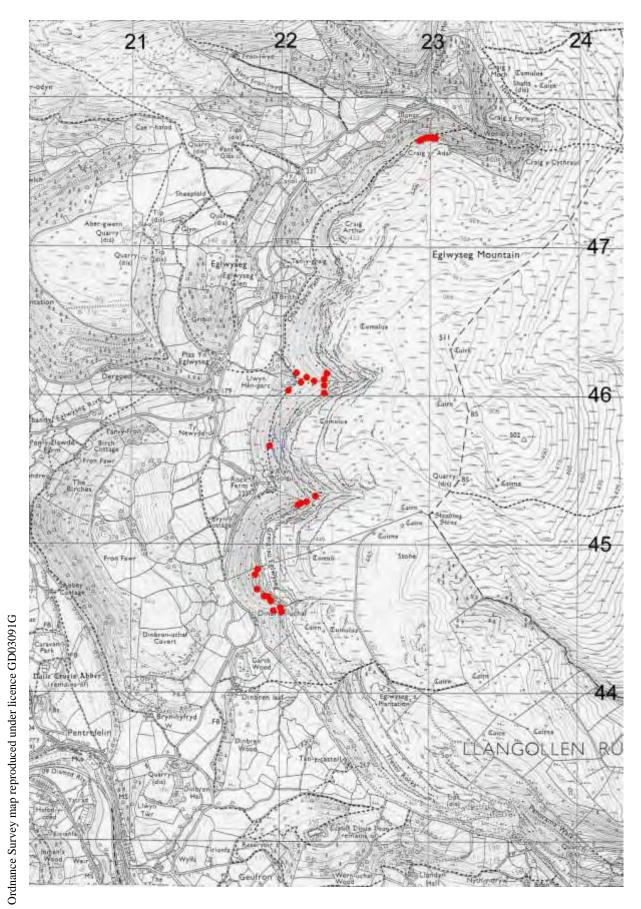


Figure 11: Berwyn: distribution of quadrat samples

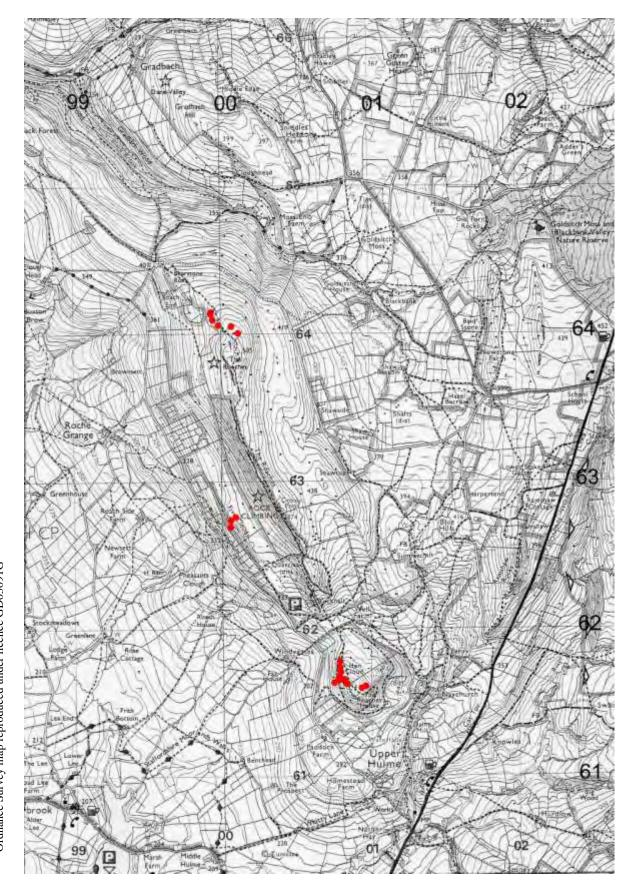


Figure 12: South Pennine Moors (Leek Moors): distribution of quadrat samples

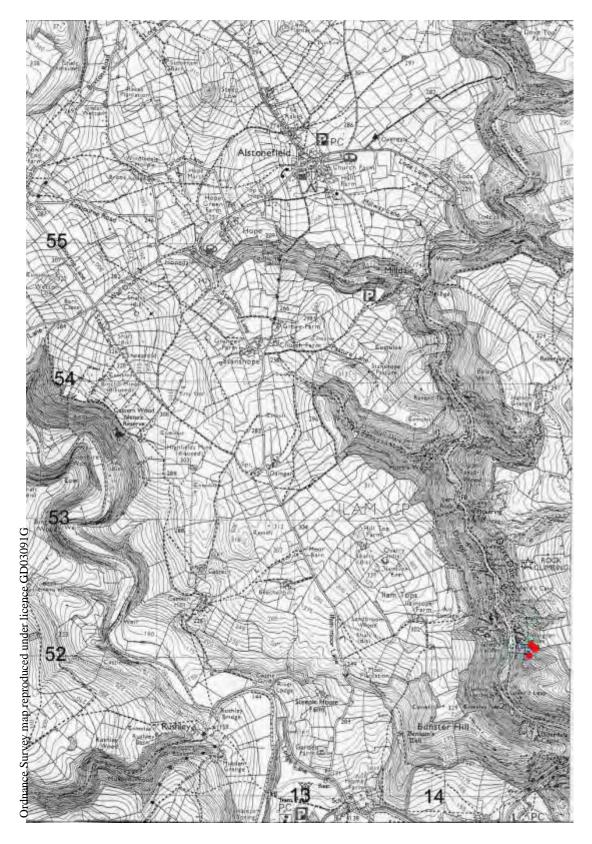


Figure 13: Peak District Dales (Dove Dale): distribution of quadrat samples

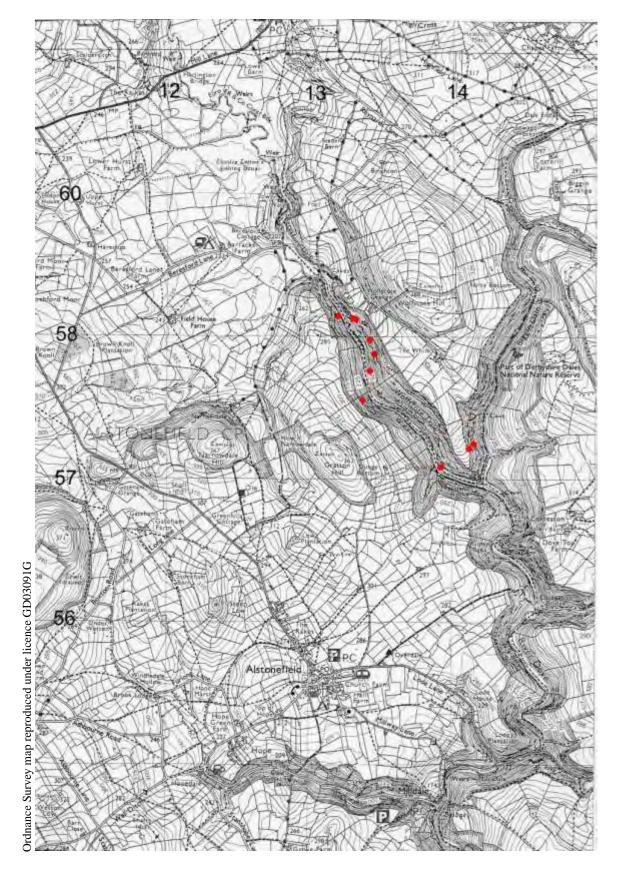


Figure 14: Peak District Dales (Wolfscote Dale and Biggin Dale): distribution of quadrat samples

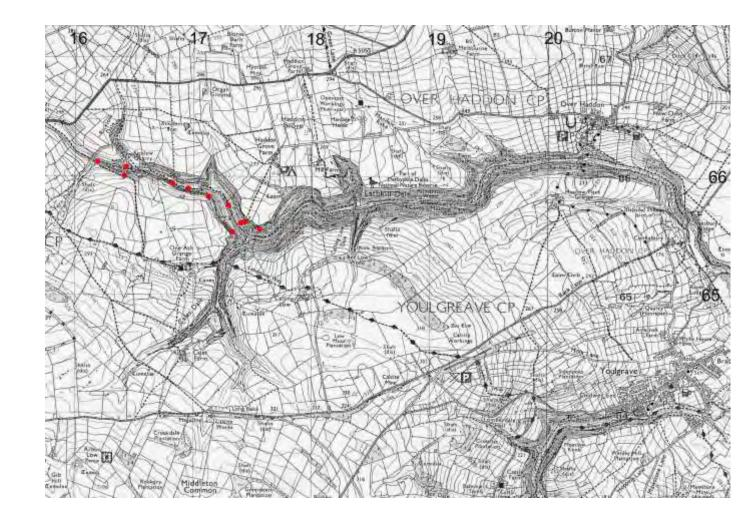


Figure 15: Peak District Dales (Lathkill Dale): distribution of quadrat samples

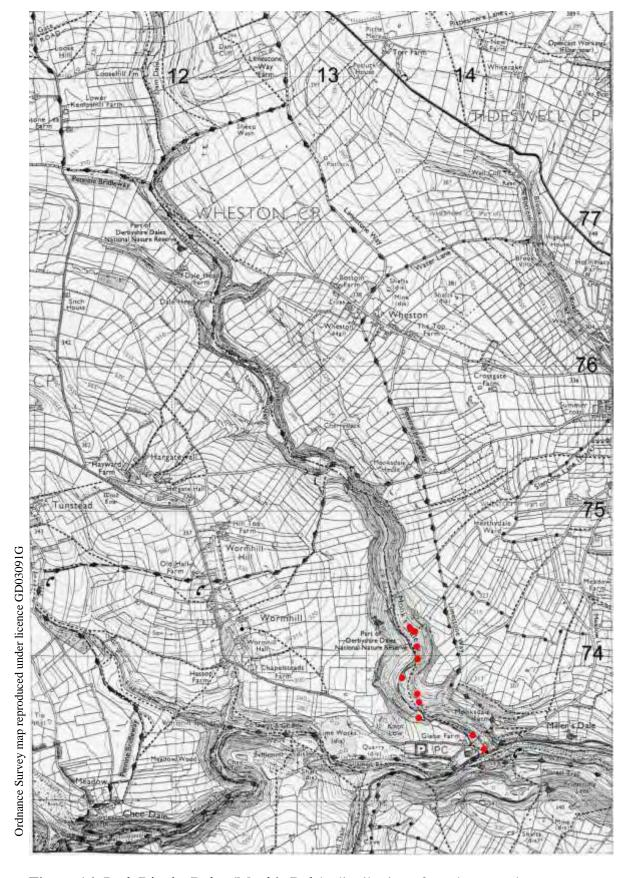


Figure 16: Peak District Dales (Monk's Dale): distribution of quadrat samples

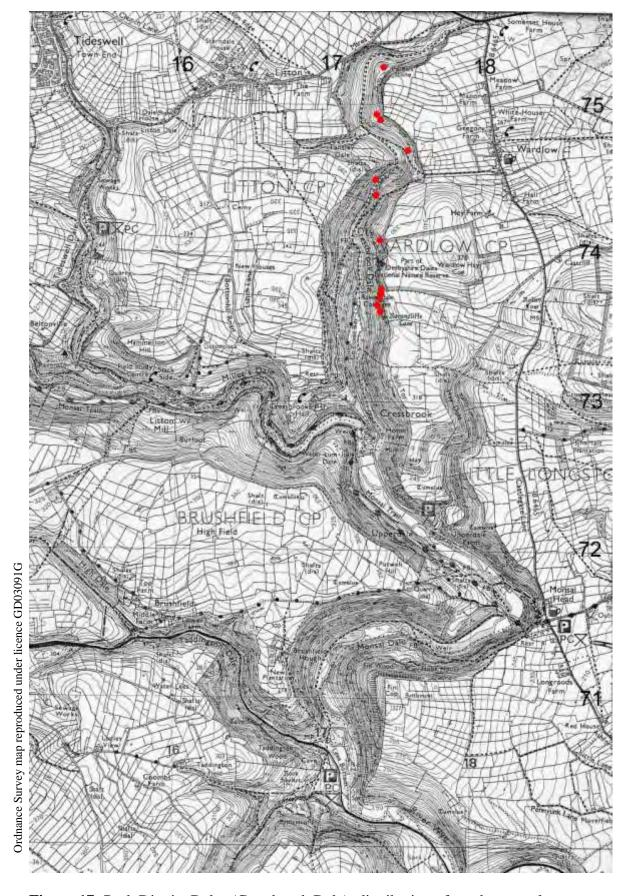


Figure 17: Peak District Dales (Cressbrook Dale): distribution of quadrat samples

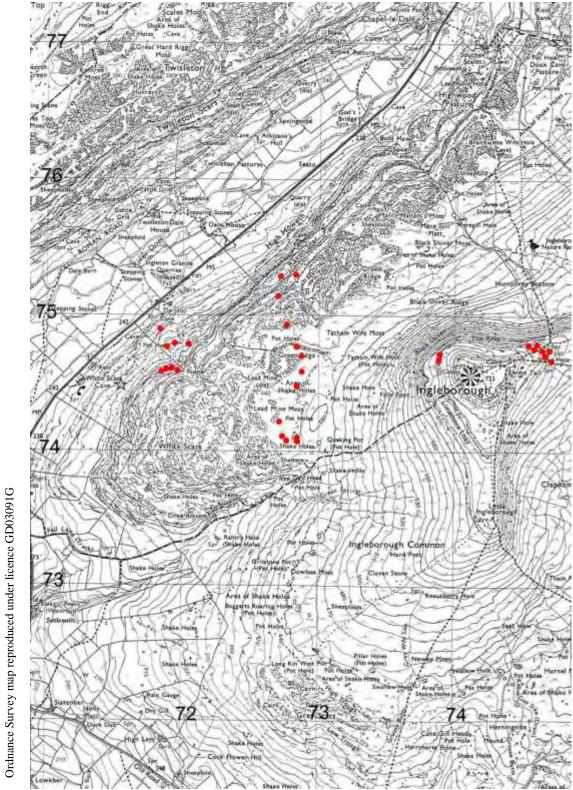


Figure 18: Ingleborough (west): distribution of quadrat samples

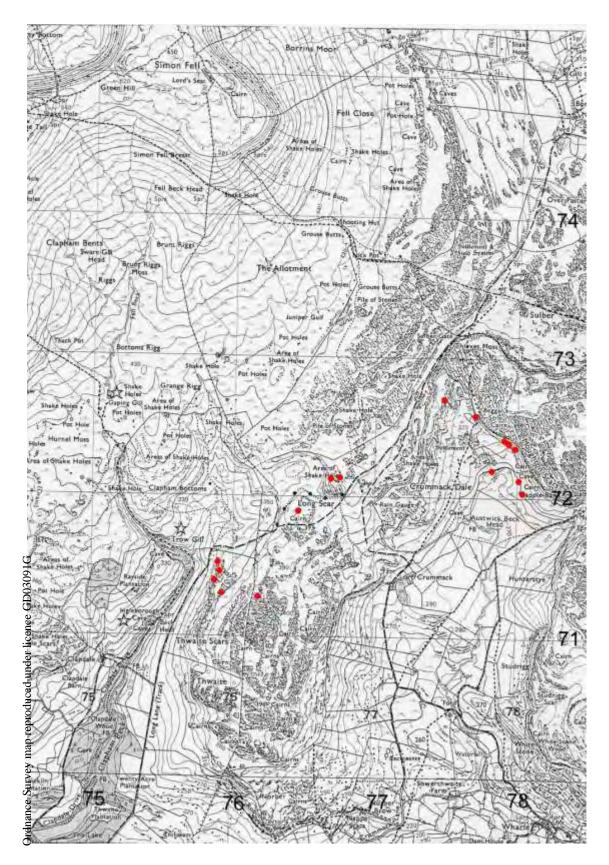


Figure 19: Ingleborough (east): distribution of quadrat samples

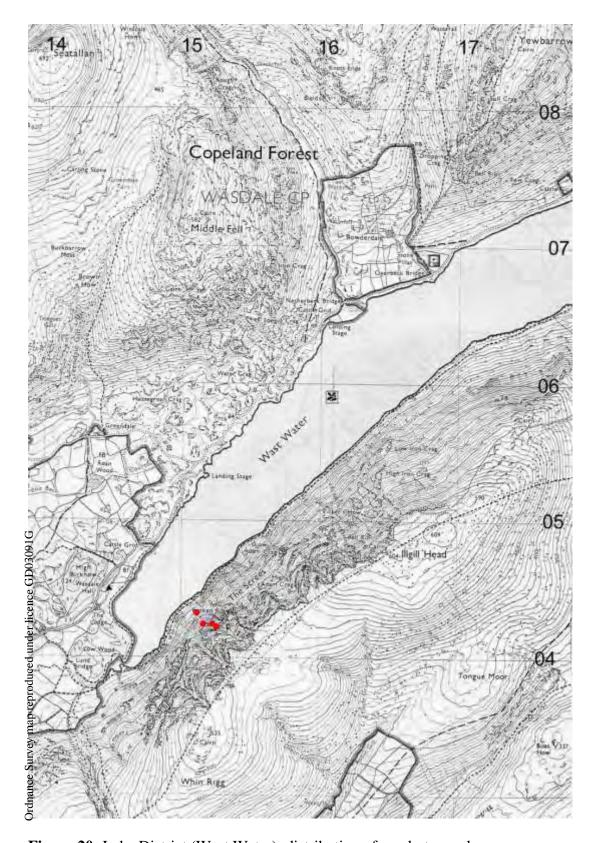


Figure 20: Lake District (Wast Water): distribution of quadrat samples

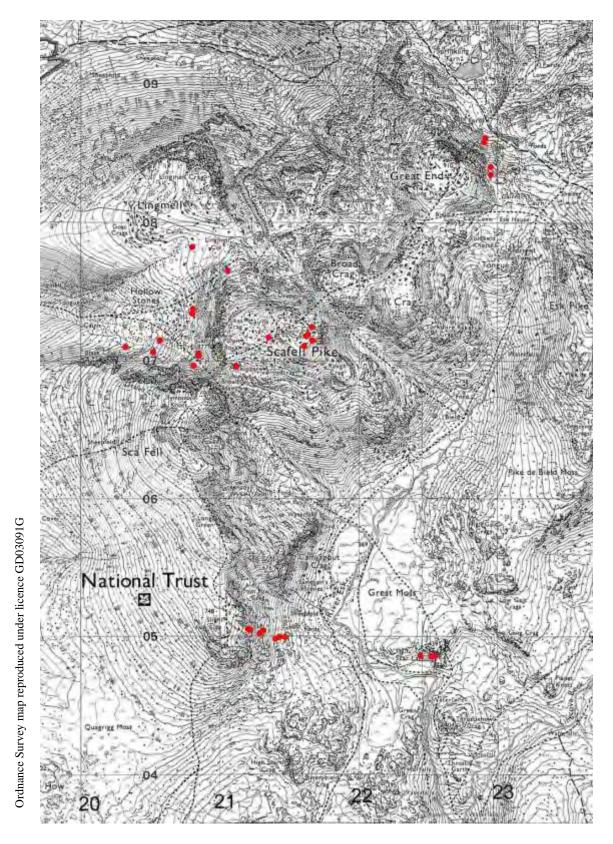


Figure 21: Lake District (Scafell Pike, Eskdale): distribution of quadrat samples

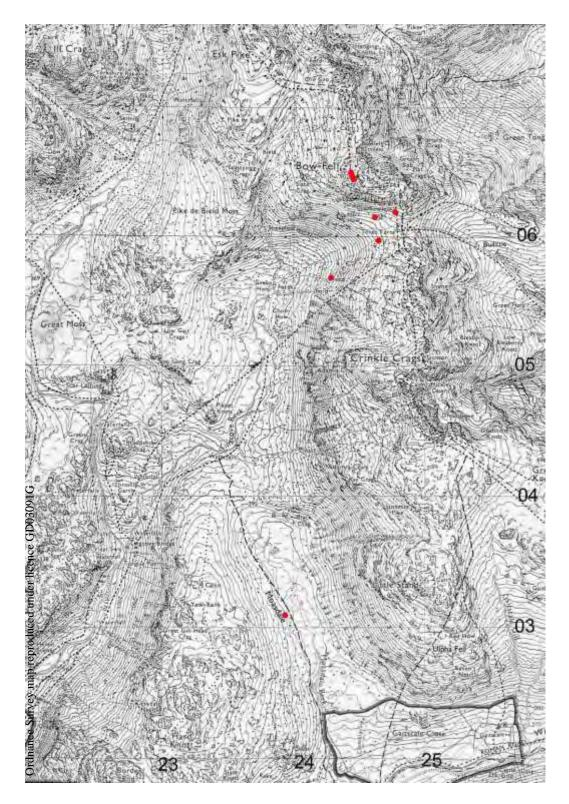


Figure 22: Lake District (Bow Fell): distribution of quadrat samples

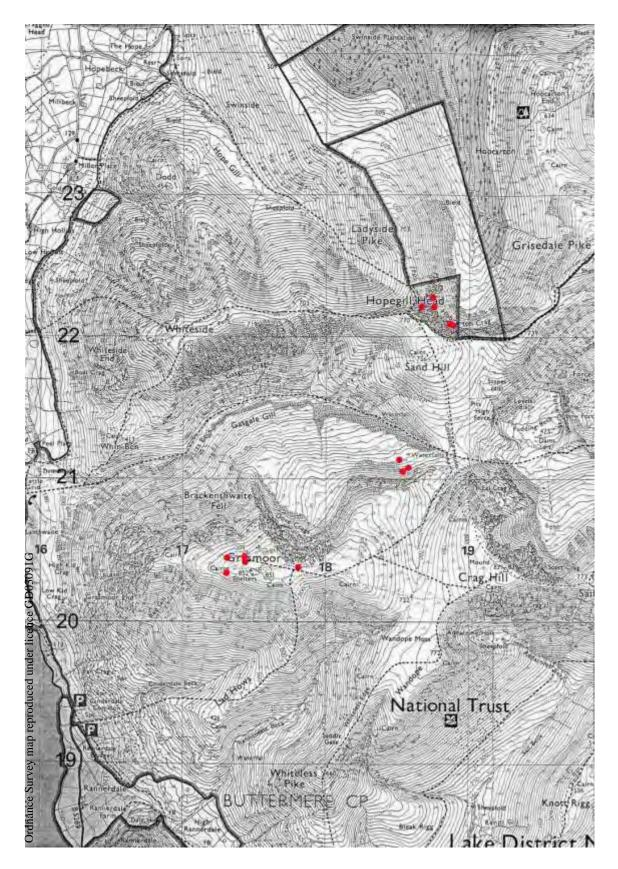


Figure 23: Lake District (Grasmoor): distribution of quadrat samples

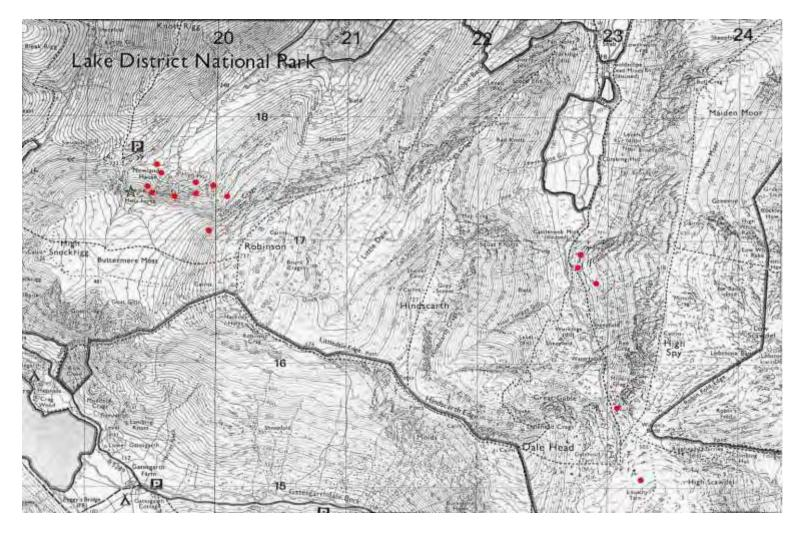


Figure 24: Lake District (Dale Head): distribution of quadrat samples

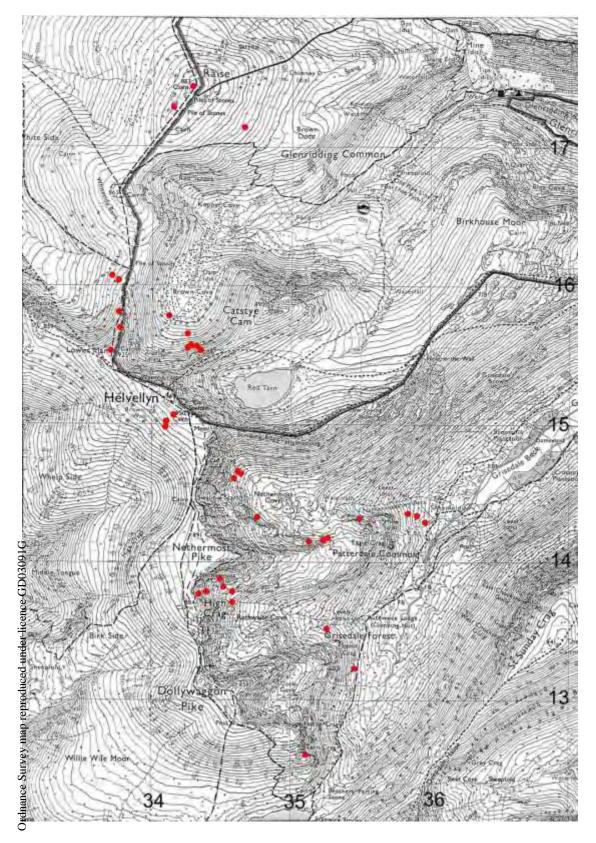


Figure 25: Lake District (Helvellyn): distribution of quadrat samples

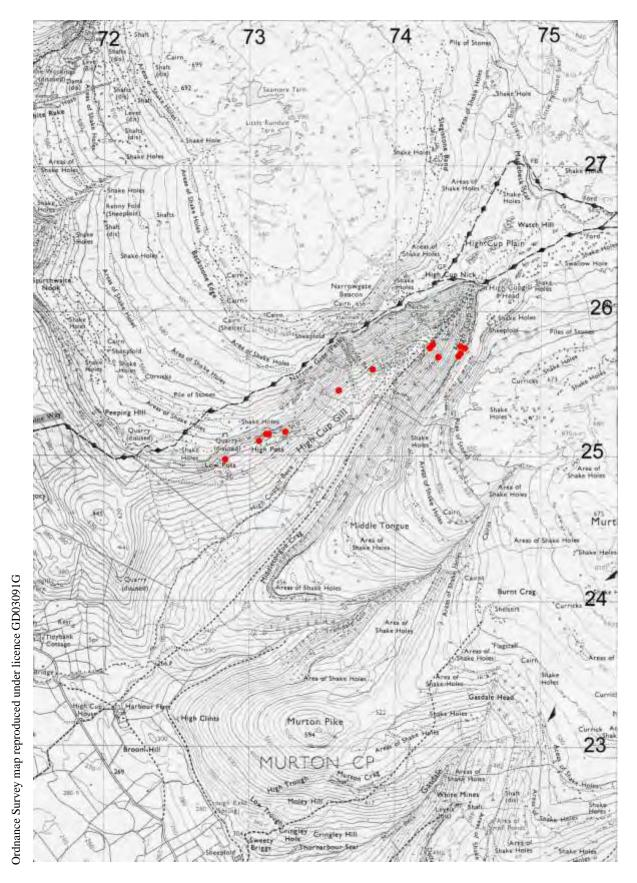


Figure 26: North Pennines (High Cup Gill): distribution of quadrat samples

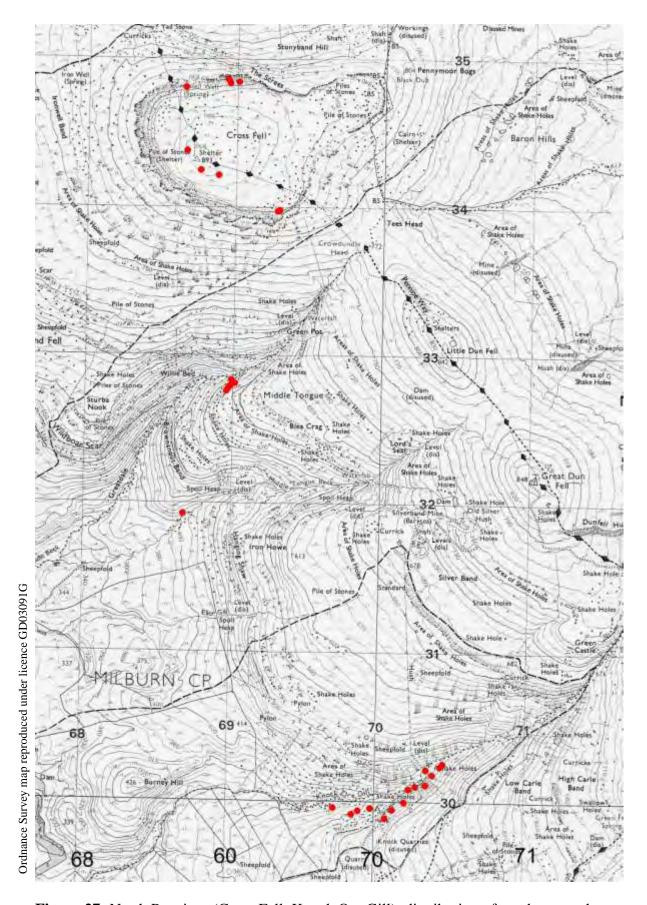


Figure 27: North Pennines (Cross Fell, Knock Ore Gill): distribution of quadrat samples

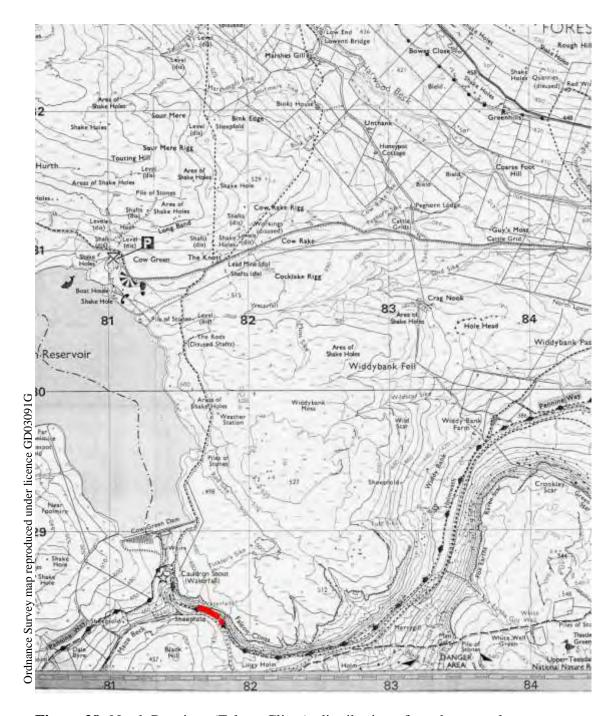


Figure 28: North Pennines (Falcon Clints): distribution of quadrat samples

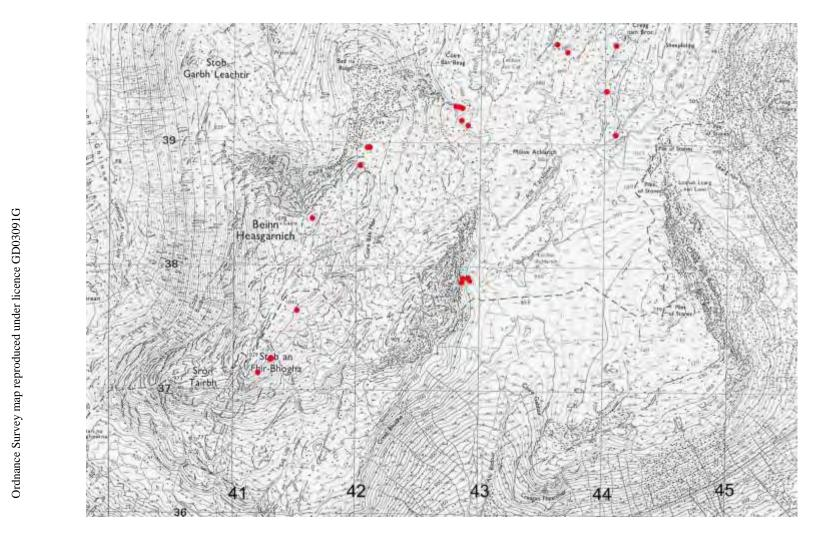


Figure 29: Beinn Heasgarnich: distribution of quadrat samples

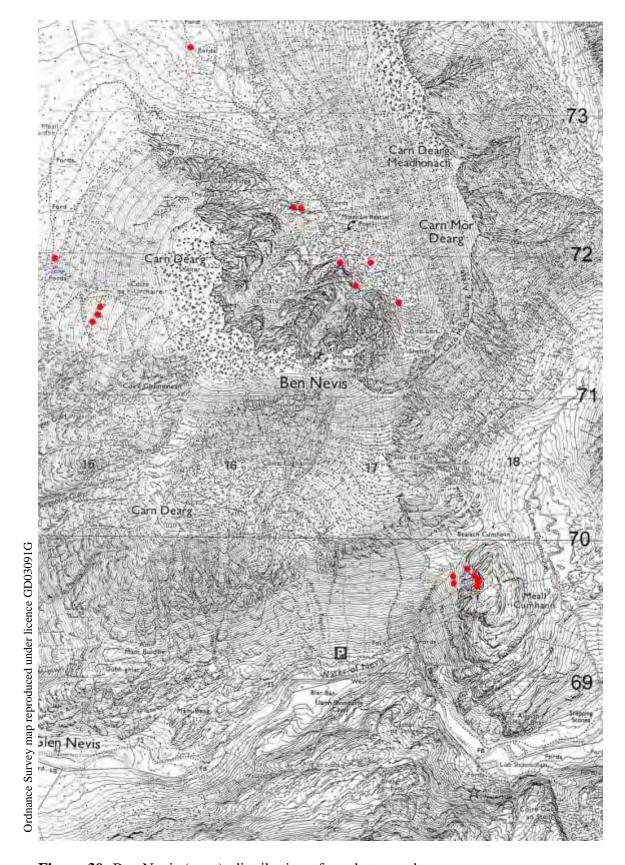


Figure 30: Ben Nevis (west): distribution of quadrat samples

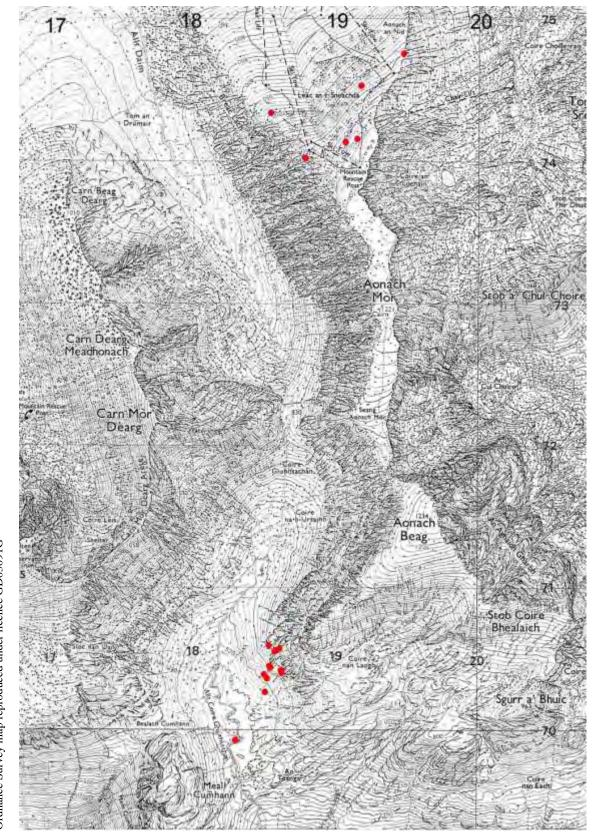


Figure 31: Ben Nevis (east): distribution of quadrat samples

Ordnance Survey map reproduced under licence GD03091G

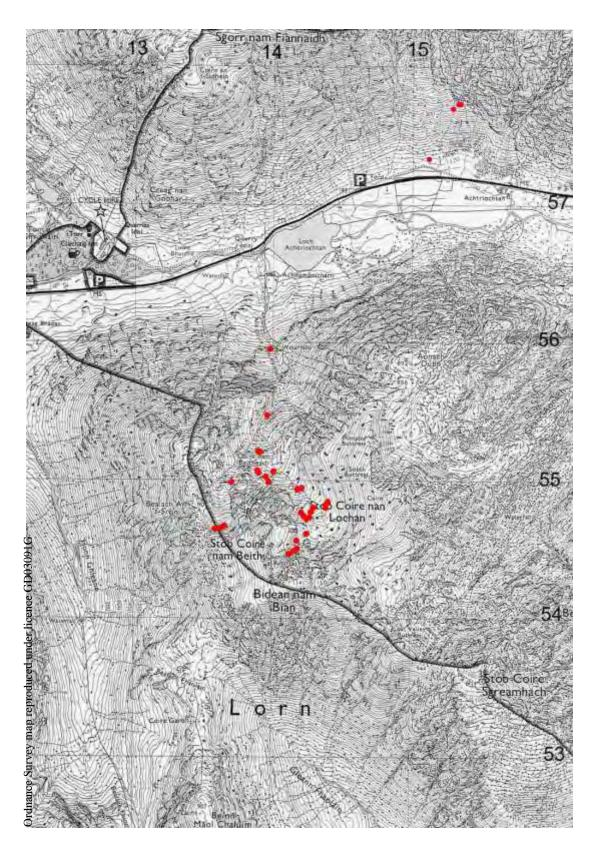


Figure 32: Glen Coe: distribution of quadrat samples

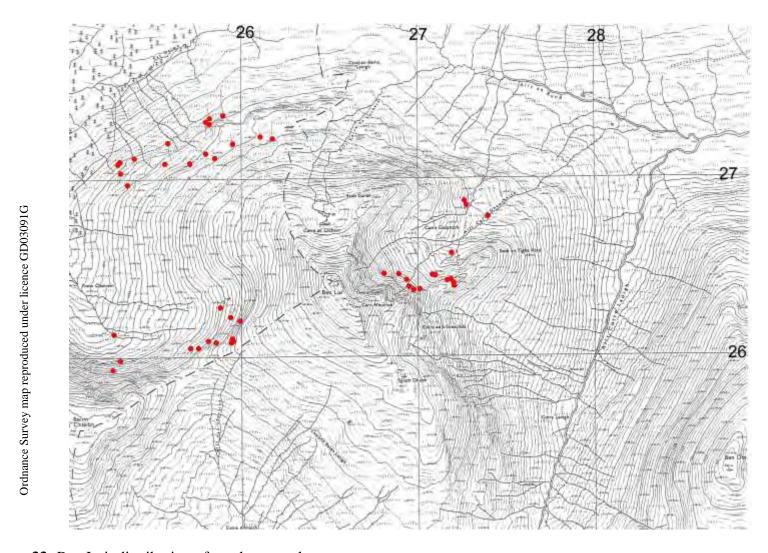


Figure 33: Ben Lui: distribution of quadrat samples

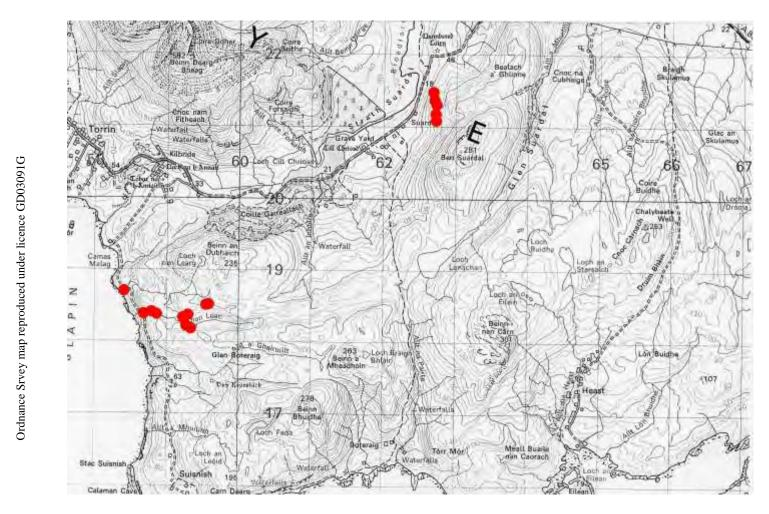


Figure 34: Strath: distribution of quadrat samples

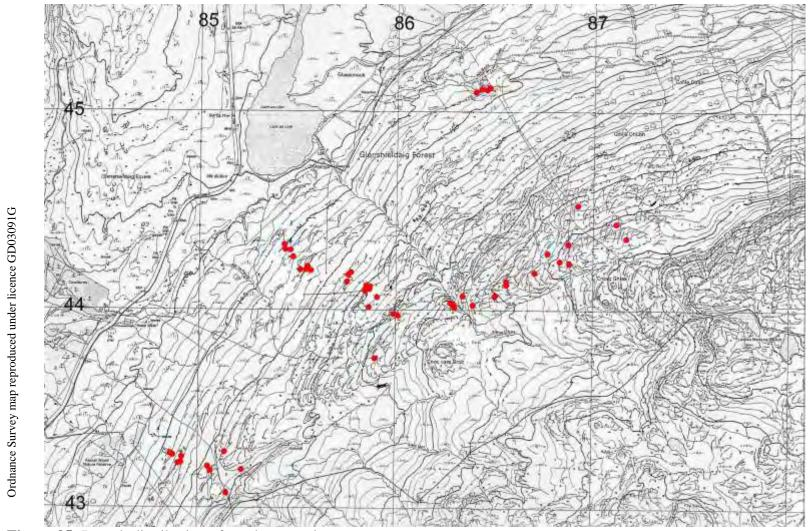


Figure 35: Rassal: distribution of quadrat samples

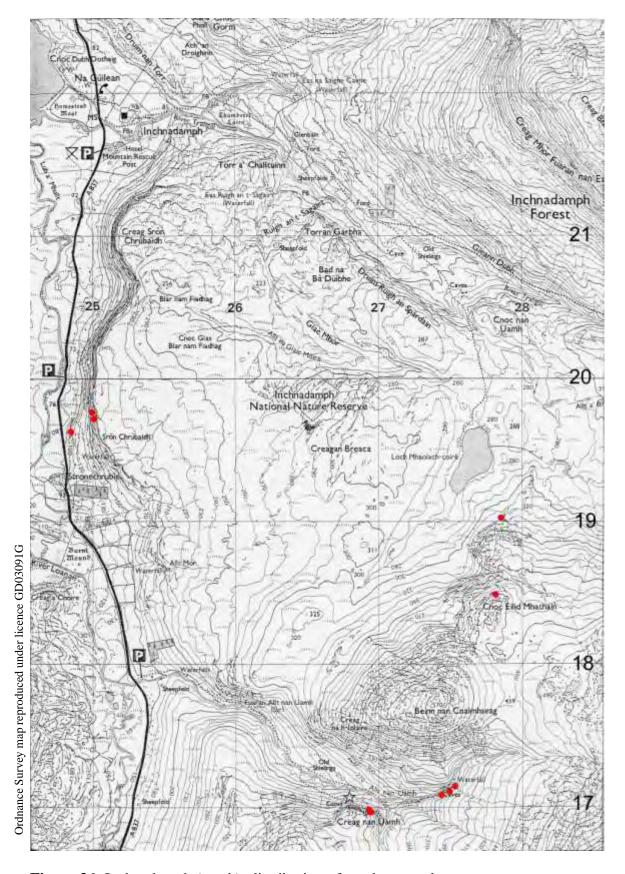


Figure 36: Inchnadamph (south): distribution of quadrat samples

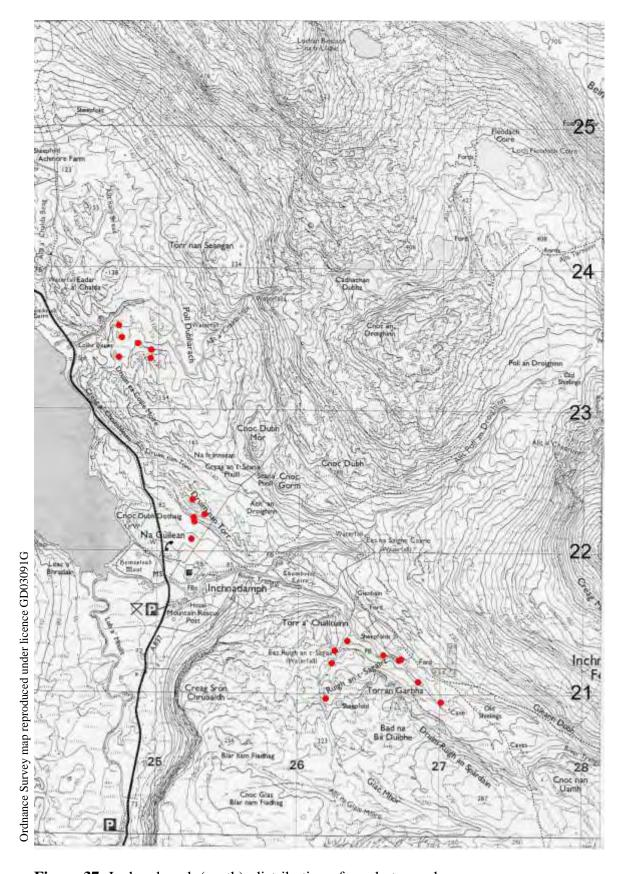


Figure 37: Inchnadamph (north): distribution of quadrat samples

Pseudospecies Level 2 was given ten times the weight during analysis than Level 1, and Levels 3 and 4 were given twenty times the weight.

The data set for all sites was too large to combine into a single analysis. Consequently, the data were first broken manually into groups, and each of these analysed in turn. The initial trials carried out previously had suggested that the pattern of divisions produced by TWINSPAN often corresponded broadly to provisional communities identified subjectively in the field, so this initial manual sorting appeared to be justified. However, closely following the results of TWINSPAN to delimit communities was found to give unsatisfactory results, as many individual samples were considered as misclassified. All the samples from limestone were analysed together, and subgroups produced by that analysis were reanalysed in turn. The samples from siliceous rock were divided manually (by sorting hard copies of individual quadrat records) into 19 groups, each comprising a set of samples considered to be floristically and/or ecologically similar. Then, one of these groups was chosen (that corresponding to SS A1 and SS A2 was considered a convenient group to begin with) and analysed by TWINSPAN. The main trends and groupings suggested in the table were identified, and the characteristic species of each group were identified. The quadrat samples used for that analysis were manually sorted according to the groupings suggested by TWINSPAN, and as a result of this process the groupings were either rejected, or accepted as the basis of one or more provisional noda. For each provisionally accepted nodum, a floristic table was prepared in Excel. Samples not adequately classified in the analysis, or which appeared to deviate too greatly from the others, but added to another, related group for the next analysis. In this way a series of overlapping analyses was carried out, and many samples were included in more than one analysis. Manual sorting was continued by inspection and reordering of the floristic tables, until the final communities were delimited.

In summary, the analysis comprised the following stages.

- 1. All the quadrat records were sorted manually into groups of broadly similar samples.
- 2. Each of the groups was analysed in turn and a TWINSPAN table produced.
- 3. The main trends and groupings suggested in the TWINSPAN table were identified and the characteristic species of each group were identified.
- 4. The quadrat samples in the analysed group were manually sorted according to the groupings suggested by TWINSPAN. Floristic tables were prepared in Excel, and provisional communities were delimited.
- 5. Samples not adequately classified were added to related groups and reanalysed.
- 6. Manual readjustment was continued until the final communities were produced.

2.4 Data archive

All the original quadrat data and the complete floristic tables for each community are supplied in CD format together with this report. Small discrepancies may have arisen between the quadrat data and tables, due to changes in identification during the project, in which case the individual quadrat records should be regarded as definitive. The following files are supplied:

- 1. A FilemakerPro database containing all quadrat records used in the report.
- 2. An Excel file prepared by exporting from the FilemakerPro file: this is not at all user-friendly but is supplied in case the FilemakerPro file cannot be accessed.
- 3. Excel files containing all the quadrat data tabulated by community.

3. Results

3.1 General

A total of 1198 samples were collected during the project, and a further 341 were available from other sites, giving a total of 1539 samples available for analysis. This number does not include a very few samples which were abandoned due to problems with identification (where vouchers collected in the field proved inadequate, for instance).

Of the 1539 samples analysed, 78 remained unplaced in a community (5% of the total samples). In most cases these did not appear to represent additional communities, or transitions between communities, but instead often appeared to represent mixtures.

A total of 83 provisional communities were identified, of which 56 occur on siliceous rock (sometimes slightly calcareous) while 27 are confined to limestone and highly calcareous siliceous rock. Three communities were based on samples collected outside the 14 SACs visited. The provisional communities were assigned a code number and are described below. Code numbers of communities are prefixed either by 'SS' (Saxicolous Siliceous) or 'SL' (Saxicolous Limestone) to avoid confusion with NVC codes. The additional letters used in the codes of siliceous samples result from an early sorting of samples into groups during analysis and have been retained for convenience as they aid memory (they often draw together communities into similar groups: for instance communities labelled 'K' are from rain-sheltered habitats). Table 3 lists the communities, with a very simplified indication of some ecological factors, to allow a rapid overview of the types of community. Table 4 lists communities of siliceous rock recorded at each site while Table 5 lists communities of limestone recorded at each site. A floristic table is presented for each community. Tables 6-61 give the floristic tables for communities of siliceous rock, while Tables 62-88 give the floristic tables for communities of limestone. Where four or fewer samples were available, data for all the samples in that community are tabulated. In the floristic tables, lichens, bryophytes and algae are listed together in order of frequency and abundance, followed by rock or soil, and then vascular plants.

The frequency of each species in a community is indicated by the convention used in Rodwell (1991-2000):

V	81-100% frequency in samples	constant
IV	61-80%	constant
III	41-60%	frequent
II	21-40%	occasional
I	1-20%	scarce

Table 3: List of communities on siliceous rocks and on limestone and other highly calcareous rocks divided into broad categories with ecological factors given on a three-point scale*

Siliceous rocl	xs (SS)	Dominant group	Base- richness	Degree of run- off	Nutrient- enrichment	Heavy metal richness
Community	Broad habitat groups/Community name	=				
code	Lichen-dominated communities of exposed dry rock]				
SS A1	Rhizocarpon geographicum-Fuscidea lygaea community	Lichens	+	++	++	+
SS A2	Rhizocarpon geographicum-Miriquidica leucophaea community	Lichens	+	++	++	+
SS A3	Lecanora gangaleoides-Fuscidea cyathoides community	Lichens	+	+/++	++	+
SS B1	Fuscidea kochiana-F. intercincta community	Lichens	+	+/++	+	+
SS B2	Fuscidea praeruptorum-F. cyathoides community	Lichens	+	++	++	+
SS B3	Fuscidea lygaea-Porpidia tuberculosa community	Lichens	+	++	++	+
SS C1	Pertusaria corallina-P. pseudocorallina community	Lichens	+	++	++	+
SS D1	Porpidia tuberculosa-Rhizocarpon reductum community	Lichens	+	++	++	+
SS D2	Acarospora sinopica-Rhizocarpon oederi community	Lichens	+	++	++	+++
SS D3	Acarospora fuscata-A. nitrophila community	Lichens	+	++	+++	+
SS D5	Porpidia macrocarpa-P. striata community	Lichens	+	++	++	+
SS D8	Porpidia tuberculosa community	Lichens	+	++	++	+
SS D9	Lecidea promixta-Trapelia involuta community	Lichens	+	++	++	+
SS D4	Lecidea lithophila community	Lichens	+	++	++	+
SS H1	Candelariella coralliza-Aspicilia caesiocinerea community	Lichens	+	++	+++	+
	Lichen-dominated communities containing macrolichens			_		_
SS F1	Rhizocarpon geographicum-Umbilicaria cylindrica community	Lichens	+	++	++	+
SS F2	Parmelia saxatilis-P. omphalodes community	Lichens	+	++	++	+

SS F3	Xanthoparmelia conspersa community	Lichens	+	++	+++	+
SS F4	Lasallia pustulata community	Lichens	+	++	+++	+
SS F5	Umbilicaria deusta community	Lichens	+	++/+++	++	+
SS T1	Ramalina siliquosa-R. subfarinacea community	Lichens	+	++	++	+
	Lichen-dominated communities of rain-sheltered rocks					
SS K1	Lecanora ecorticata community	Lichens	+	+	++	+
SS K2	Lepraria incana-Cystocoleus ebeneus community	Lichens	+	+	++	+
SS K3	Lecanactis latebrarum community	Lichens	+	+	++	+
SS K4	Lepraria humida-Diplophyllum albicans community	Lichens	+	+	++	+
SS K5	Opegrapha gyrocarpa-Enterographa zonata community	Lichens	+	+	++	+
SS K6	Tylothallia biformigera-Opegrapha gyrocarpa community	Lichens	+	+	++	+
SS K8	Lecanora orosthea-Enterographa zonata community	Lichens	+	+	++	+
SS K7	Coccotrema citrinescens-Porpidia tuberculosa community	Lichens	+	+	++	+
SS K9	Lecanora epanora-Lepraria elobata community	Lichens	+	+	++	+++
SS K10	Psilolechia leprosa community	Lichens	+	+	++	+++
	Lichen and bryophyte dominated communities of moist or flushed, exposed rocks					
SS D6	Porpidia irrigua-Rhizocarpon lavatum community	Lichens	+	+++	++	+
SS D7	Ainoa mooreana-Marsupella emarginata community	Lichens	+	+++	++	+
SS E1	Andreaea rupestris-Ionaspis odora community	Mixed	+	++	++	+
SS E2	Andreaea rupestris-Stereocaulon vesuvianum community	Mixed	+	++	++	+
SS E3	Andreaea rupestris-Gymnomitrion community	Bryophytes	+	++/+++	++	+
SS L1	Andreaea rothii-Porpidia irrigua community	Mixed	+	+++	++	+
SS M	Andreaea alpina-Marsupella emarginata community	Bryophytes	+	+++	++	+
SS L2	Racomitrium aquaticum community	Bryophytes	+	+++	++	+
SS O2	Philonotis fontana-Scapania undulata community	Bryophytes	+	+++	++	+

	Bryophyte-dominated communities of exposed, dry rocks					
SS F6	Campylopus flexuosus-Barbilophozia floerkei community	Bryophytes	+	++	++	+
SS F7	Racomitrium fasciculare-R. heterostichum community	Bryophytes	+	++	++	+
	Bryophyte-dominated communities of crevices and block scree		-1	<u>'</u>	-1	
SS P1	Diplophyllum albicans-Hypnum jutlandicum community	Bryophytes	+	+/++	++	+
SS P2	Hypnum jutlandicum-Mnium hornum community	Bryophytes	+	+/++	++	+
SS O1	Pellia epiphylla-Mnium hornum community	Bryophytes	+	+/++	++	+
SS P3	Mylia taylorii-Racomitrium lanuginosum community	Bryophytes	+	++	++	+
SS Q1	Racomitrium lanuginosum community	Bryophytes	+	++	++	+
	Algal community					
SS I1	Trentepohlia iolithus community	Alga	+	++	++	+
	Bryophyte and lichen dominated communities of slightly calcareous rocks					
SS N1	Amphidium mougeotii-Anoectangium aestivum community	Bryophytes	++	++/+++	++	+
SS N2	Blindia acuta-Amphidium mougeotii community	Bryophytes	++	++/+++	++	+
SS N3	Grimmia torquata community	Bryophytes	++	++/+++	++	+
SS F8	Frullania tamarisci-Schistidium strictum community	Bryophytes	++	++/+++	++	+
SS V1	Staurothele succedens-Thelidium papulare community	Lichens	++	++/+++	++	+
SS W1	Dermatocarpon intestiniforme-Collema flaccidum community	Lichens	++	++/+++	++	+
SS X1	Catapyrenium lachneum-Collema glebulentum community	Lichens	++	++/+++	++	+
	Woodland community of bryophytes and lichens					
SS U1	Isothecium myosuroides-Sphaerophorus globosus community	Mixed	+	++	++	+

Community	Broad habitat groups/Community name					
code	Lichen-dominated communities of rain-sheltered rocks					
SL 1	Caloplaca saxicola-Lecanora albescens community	Lichens	+++	+	++	+
SL 2	Dirina massiliensis-Caloplaca saxicola community	Lichens	+++	+	++	+
SL 3	Botryolepraria lesdainii-Leproplaca chrysodeta community	Lichens	+++	+	++	+
SL 4	Lepraria nivalis community	Lichens	+++	+	++	+
SL 24	Lepraria eburnea community	Lichens	+++	+	++	+
SL 7	Caloplaca citrina community	Lichens	+++	+	++	+
	Lichen-dominated communities of exposed rocks					
SL 5	Aspicilia calcarea-Caloplaca citrina agg. community	Lichens	+++	++	++	+
SL 6	Aspicilia calcarea-Caloplaca flavescens community	Lichens	+++	++	++	+
SL 11	Protoblastenia rupestris-Verrucaria baldensis community	Lichens	+++	++	++	+
SL 13	Hymenelia prevostii-Porina linearis community	Lichens	+++	++	++	+
SL 14	Gyalecta jenensis-Opegrapha dolomitica community	Lichens	+++	++	++	+
SL 15	Hymenelia epulotica-Opegrapha rassalensis community	Lichens	+++	++	++	+
SL 22	Metamelaena umbonata-Porina linearis community	Lichens	+++	++	++	+
SL 23	Porina linearis-Belonia nidarosiensis community	Lichens	+++	++	++	+
SL 20	Lempholemma cladodes-L. botryosum community	Lichens	+++	++	++	+
SL 9	Phaeophyscia orbicularis-Xanthoria parietina community	Lichens	+++	++	+++	+
SL 10	Caloplaca decipiens-Xanthoria calcicola community	Lichens	+++	++	+++	+
	Bryophyte and macrolichen dominated communities					
SL 12	Schistidium crassipilum-Collema fuscovirens community	Mixed	+++	++	++	+
SL 8	Syntrichia intermedia-Homalothecium sericeum community	Bryophytes	+++	++	++	+
SL 17	Homalothecium sericeum-Porella platyphylla community	Bryophytes	+++	++	++	+
SL 16	Hypnum lacunosum-Tortella tortuosa community	Bryophytes	+++	++	++	+
SL 25	Ctenidium molluscum community	Bryophytes	+++	++	++	+

SL 18	Neckera crispa-Scapania aspera community	Bryophytes	+++	++	++	+
	Trichostomum brachydontium-Eurhynchium hians					
SL 19	community	Bryophytes	+++	++/+++	++	+
SL 26	Gymnostomum aeruginosum community	Bryophytes	+++	+++	++	+
	Conocephalum conicum-Gymnostomum aeruginosum					
SL 27	community	Bryophytes	+++	+++	++	+
SL 21	Seligeria trifaria community	Bryophytes	+++	+++	++	+

^{*}Ecological factors are shown on a three-point scale (+ to +++); these are greatly oversimplified to allow an overview of the communities.

Table 4: Communities of siliceous rock with numbers of quadrats recorded at each site

Community code	Table 1)*										
	LM	Carn Ingli	BB	NP	LD	CI	E	BN	GC	BL	ВН
SS A1	2	3	1	3	12	5	17	8	1	4	3
SS A2	2	4	10	15	5	5	7		1		1
SS A3	5	3		3	3		2				
SS B1				7	2	3	14	7	1	4	
SS B2	8										
SS B3	2	9		1	5	6	4			1	
SS C1a	2	12	4	5	2	4	10	4	1	1	2
SS C1b			1			3	2		1	1	
SS D1			3	3	23	7		4	1		
SS D2							1				
SS D3	4										
SS D4				1	1						
SS D5					1						
SS D6			2		4		1		2		1
SS D7				1	-	1			1	1	†
SS D8			1		3	1			† -	1	
SS D9			2				1			1	
SS E1				4	17		5	9	13	7	6
SS E2a				1	2			 	13	,	+
SS E2b				9	2		4	1			4
SS E2c			1	1	4	1	2	1			2
SS E3			1	4	8	7	8	1	4	1	1
SS F1		1		4	1	1	7	2	1	1	1
SS F2a	14	6	4	5	8	2	11	2	1		2
SS F2b	1.		'		1	1	11	1			3
SS F3		2			1	1	3				+
SS F4					1		$\frac{1}{2}$				-
SS F5				1	1				<u> </u>		+
SS F6	3			1	3	1			<u> </u>	1	+
SS F7	3		5	1	7	1	4		<u> </u>	1	1
SS F8				1	2	1	3	3	2	3	2
SS H1		8		+	1	1	6		1	3	12
SS III		U		5	1	1	0				
SS K1	 				1	1	1			1	+
SS K2	3	2	1	2	1	1	1		1	1	+
SS K2	3		1	<u> </u>	1	1			1		
SS K4			1		2	2		1			
SS K4 SS K5			5	3	5	$\frac{2}{3}$	5	1	1		1
			3	3)	2	2		1	1	1
SS K6 SS K7				+					3	1	
	1			+	3		4		3	4	
SS K8	1			+	3						+
SS K9							9			1	

	•	_								
SS K10										
SS L1	6	8	4	15	7	15			3	1
SS L2				1						
SS M1a				2		11	1	5		3
SS M1b				2	1	8	4	4	4	
SS M1c			1	3		1				
SS N1		6	1	5	4	13	7	4	7	5
SS N2		1							1	
SS N3		1		1		1			1	
SS O1				1		2			2	
SS O2			1	1	1	1				
SS P1		3	2	10	8	19	5	8	6	1
SS P2				3						
SS P3			1					3	1	
SS Q1			1	2		1	1	1		1
SS T1	4									
SS U1										
SS V1		4								
SS W1			1			3				
SS X1						5	3			5

^{*}Note that additional communities may be present at the site, even though no samples were recorded.

Table 5: Communities of limestone with numbers of quadrats recorded at each site

Community code	Number abbrev	n each si	each site (for				
	BE	DD	ING	NP	ST	R	INCH
SL 1	4	5					
SL 2	3	4					
SL 3	3	5	1				
SL 4	3	6	3	1	2		
SL 5	1	4	2	2			
SL 6	5	17	4	4			
SL 7		1					1
SL 8	2	2		1			
SL 9	1		2	1	1	2	2
SL 10	1						
SL 11a		4	8	1	1	2	
SL 11b			2		4	1	1
SL 11c	5	6	5	4	1		
SL 11d	12	31	22	9	11	10	4
SL 12a	1	1	3	1	3	3	2
SL 12b					14	4	
SL 12c	4	2	5	1	1		
SL 13	5		6	1	1		
SL 14	1		6		1	4	1
SL 15						6	14

SL 16a					1	2	
SL 16b			1	2		7	3
SL 17	1	4					
SL 18	5						
SL 19	7		6		7	6	
SL 20			5				
SL 21			1			1	
SL 22						5	2
SL 23	8	4	3		1	3	2
SL 24							2
SL 25		1			1		
SL 26				1	1		
SL 27						4	1

^{*}Note that additional communities may be present at the site, even though no samples were recorded.

3.2 Key to saxicolous lichen and bryophyte communities

The following key is designed to assign individual samples to the relevant community. Since all the communities are variable, and grade into other communities, the key must be used with caution, and in conjunction with the floristic tables and community descriptions.

1.	On siliceous rock (including base-rich igneous rock and slightly calcareous rocks)	2
	On limestone or highly calcareous siliceous rock	62

Note: this distinction will be difficult to apply in the case of calcareous siliceous rocks, and is based on the presence or absence of strong calcicola rather than on the identification of rock type. The second alternative in the couplet is intended to include all limestone and those siliceous rocks, which are calcareous enough to carry a flora similar to limestone. Most samples on basic siliceous rocks such as basalt will be identified by following the first alternative. The calcicoles which would indicate the second alternative in the couplet are too numerous to list individually, but include *Belonia nidarosiensis*, *Botryolepraria lesdainii*, *Dirina massiliensis* and *Lepraria nivalis* (lichens of dry overhangs), *Caloplaca citrina* agg., *Lecanora dispersa*, *Protoblastenia rupestris* (lichens of exposed rocks) and the bryophytes *Homalothecium sericeum* and *Neckera crispa*.

2(1)	Dominated by the orange-coloured alga <i>Trentepohlia iolithus</i> (Domin 6 or more); crustose lichens sparse	SS I1 Trentepohlia iolithus community
	Dominated by lichens or bryophytes	3
3(2)	Dominated by crustose lichens	4
	Dominated by bryophytes, or macrolichens present at Domin 4 or more	32
4(3)	Persistently sterile, leprose or byssoid lichens dominant (<i>Lepraria</i> spp., <i>Lecanora ecorticata</i> , or <i>Lecanactis latebrarum</i>)	5

	Not so	10
5(4)	Psilolechia leprosa dominant, usually on copper-rich rocks	SS K10 Psilolechia leprosa community
	Psilolechia leprosa absent or scarce	6
6(5)	Lecanactis latebrarum dominant	SS K3 Lecanactis latebrarum community
	Not so	7
7(6)	Lecanora ecorticata dominant	SS K1 Lecanora ecorticata community
	Not so	8
8(7)	Lecanora epanora present (Domin 4 or more)	SS K9 Lecanora epanora-Lepraria elobata community
	Not so	9
9(8)	Preferential species include <i>Lepraria elobata</i> and <i>L. incana</i>	SS K2 Lepraria incana-Cystocoleus ebeneus community
	Preferential species include <i>Diplophyllum albicans</i> , <i>Lepraria atlantica</i> , <i>L. crassissima</i> and <i>L. humida</i> .	SS K4 Lepraria humida- Diplophyllum albicans community
	L. crassissima and L. humida	SS K4 Lepraria humida- Diplophyllum albicans community
10(4)	With one or more of <i>Blindia acuta</i> , <i>Catapyrenium</i> lachneum, <i>Collema</i> spp, <i>Placynthium</i> spp, <i>Racomitrium ellipticum</i> , <i>Staurothele succedens</i> and <i>Thelidium papulare</i> present, on base-rich rocks	11
	Not so	12
11(10)	Preferential species include Catapyrenium lachneum, Collema glebulentum, Koerberiella wimmeriana, Placynthium spp, Porpidia superba and Racomitrium ellipticum	SS X1 Blindia acuta-Thelidium papulare community

	Preferential species include Gymnostomum aeruginosum, Hygrohypnum luridum, Opegrapha dolomitica, Staurothele succedens and Verrucaria viridula	SS V1 Staurothele succedens-Thelidium papulare community
12(10)	Dominated by one or more of the following taxa: Coccotrema citrinescens, Diploschistes scruposus, Enterographa zonata, Haematomma ochroleucum, Lecanora orosthea, L. subcarnea, Opegrapha gyrocarpa and Tylothallia biformigera; stands usually on steep or overhanging faces with some shelter from rain	13
	Dominated by other taxa (including Fuscidea, Lecidea, Pertusaria, Porpidia, Rhizocarpon and others)	16
13(12)	Coccotrema citrinescens present at Domin 5 or more	SS K7 Coccotrema citrinescens- Porpidia tuberculosa community
	Coccotrema citrinescens absent or sparse	14
14(13)	Tylothallia biformigera present at Domin 4 or more	SS K6 Tylothallia biformigera- Opegrapha gyrocarpa community
	Not so	15
15(14)	Haematomma ochroleucum, Lecanora orosthea or L. subcarnea abundant	SS K8 Lecanora orosthea- Enterographa zonata community
	Not so	SS K5 Opegrapha gyrocarpa- Enterographa zonata community
16 (12)	Candelariella coralliza or Xanthoria candelaria present and often dominant, rarely sparse but then with Aspicilia caesiocinerea or Rinodina atrocinerea; on bird perches	SS H1 Candelariella coralliza-Aspicilia caesiocinerea community (p.p.)
	Not so	17
	l	I

17(16)	Dominated by one or more of Fuscidea spp, Lecanora gangaleoides, L. intricata, Lecidea lactea, L. lapicida, L. pycnocarpa, L. swartzioidea, Miriquidica leucophaea, Pertusaria spp, Rhizocarpon geographicum, Schaereria fuscocinerea, Tephromela atra and Tremolechia atrata	18
	Dominated by one or more of <i>Acarospora</i> spp, <i>Ainoa</i> mooreana, <i>Ionaspis</i> spp, <i>Lecidea lithophila</i> , Miriquidica griseoatra, <i>Porpidia</i> spp, <i>Rhizocarpon</i> hochstetteri, <i>R. lavatum</i> , <i>R. reductum</i> and <i>Trapelia</i> spp	24
18(17)	Pertusaria spp present at Domin 4 or more, rarely sparse and then with Micarea subnigrata or Ophioparma ventrosa	SS C1 Pertusaria corallina-P. pseudocorallina community
	Not so	19
19(20)	One or more of the following present: Fuscidea kochiana, F. intercincta, F.gothoburgensis and F. praeruptorum	20
	One or more of the following present: Lecanora gangaleoides, L. intricata, Lecidea lactea, L. lapicida, L. swartzioidea, Miriquidica leucophaea, Rhizocarpon geographicum, Tephromela atra and Tremolechia atrata	21
20(19)	Fuscidea praeruptorum abundant (Domin 5 or more), sometimes with F. cyathoides but not other Fuscidea spp	SS B2 Fuscidea praeruptorum-F. cyathoides community
	Fuscidea praeruptorum scarce, no more than Domin 4; F. kochiana, F. intercincta or F. gothoburgensis abundant	SS B1 Fuscidea kochiana-F. intercincta community
21(19)	Dominated by one or more of Fuscidea cyathoides, F. lygaea, Porpidia tuberculosa and Tremolechia atrata, but the following scarce and at Domin <4: Lecanora gangaleoides, L. intricata, Rhizocarpon geographicum, Lecidea lactea/swartzioidea and Tephromela atra	SS B3 Fuscidea lygaea-Porpidia tuberculosa community
	Dominated by various species, but one or more of the following at Domin 4 or greater: Aspicilia spp, ecanora gangaleoides, L. intricata, Rhizocarpon geographicum, Lecidea fuscoatra, L. lactea/	22

	swartzioidea, Ophioparma ventosa and Tephromela atra	
22(21)	Lecanora gangaleoides dominant, present at Domin 5 or more, more abundant than Rhizocarpon geographicum when present	SS A3 Lecanora gangaleoides- Fuscidea cyathoides community
	Lecanora gangaleoides scarce, or when present at Domin 5 or more then cover equalled or exceeded by the combined cover of Acarospora spp., Miriquidica leucophaea, Rhizocarpon geographicum and Tephromela atra	23
23(22)	The following species are preferential: Fuscidea cyathoides, F. lygaea, Rhizocarpon geographicum, Schaereria fuscocinerea and Tremolechia atrata	SS A1 Rhizocarpon geographicum- Fuscidea lygaea community
	The following species are preferential: Lecanora gangaleoides, L. polytropa, L. soralifera and Tephromela atra	SS A2 Rhizocarpon geographicum- Miriquidica leucophaea community
	This distinction is likely to be difficult. Stands where <i>Miriquidica leucophaea</i> is abundant are provisionally placed in A2 unless this conflicts with the preferential species.	
24(17)	Species poor stands dominated by <i>Acarospora fuscata</i> or <i>A. nitrophila</i>	SS D3 Acarospora fuscata-A. nitrophila community
	Not so	25
25(24)	Dominated by <i>Ainoa mooreana</i> (Domin 6 or more)	SS D7 Ainoa mooreana- Marsupella emarginata community
	Ainoa mooreana scarce	26
26(25)	Lecidea promixta or Trapelia spp. abundant	SS D9 Lecidea promixta-Trapelia involuta community
	Not so	27

27(26)	Porpidia macrocarpa and/or P. striata dominant in species-poor stands; P. tuberculosa absent	SS D5 Porpidia macrocarpa-P. striata community
	Porpidia macrocarpa and P. striata either absent or exceeded in cover by other lichens	28
28(27)	Lecidea lithophila dominant, in species poor stands	SS D4 Lecidea lithophila community
	Lecidea lithophila absent or exceeded by other lichens	29
28(27)	Acarospora sinopica or Lecanora handelii present at Domin 4 or more	SS D2 Acarospora sinopica- Rhizocarpon oederi community
	Not so	30
30(29)	Porpidia tuberculosa overwhelmingly dominant (Domin 7 or more), usually present as a morph with thick, often fertile, thallus; other species rarely achieving Domin 4; on steep, north-facing rock faces	SS D8 Porpidia tuberculosa community
	Porpidia tuberculosa often abundant, but not dominant to the exclusion of most other species	31
31(30)	Preferential species include: Lecanora soralifera, Rhizocarpon reductum, Stereocaulon leucophaeopsis and Trapelia coarctata	SS D1 Porpidia tuberculosa- Rhizocarpon reductum community
	Preferential species include: Amygdalaria pelobotryon, Ionaspis lacustris, I. odora, Porpidia contraponenda, P. irrigua and Rhizocarpon lavatum	32
32(31)	Preferential species include Andreaea alpina, Ionaspis lacustris and Porpidia irrigua	SS D6 Porpidia irrigua-Rhizocarpon lavatum community
	Preferential species include Andreaea rupestris, Ionaspis chrysophana, I. odora, Rhizocarpon anaperum, R. sublavatum, Stereocaulon plicatile/tornense and Trentepohlia iolithus	SS E1 Andreaea rupestris-Ionaspis odora community (lichen rich stands)
33(4)	Lichens dominant, or when both lichens and bryophytes are significant, macrolichens are present, represented by taxa including one or more of <i>Allantoparmelia</i> , <i>Catapyrenium</i> , <i>Collema</i> ,	34

	·	
	Dermatocarpon, Hypogymnia, Hypotrachyna, Lasallia, Lempholemma, Parmelia, Ramalina, Sphaerophorus, Umbilicaria and Xanthoparmelia (Cladonia species may also be present in addition to these)	
	Bryophytes dominant, or when both lichens and bryophytes are significant, macrolichens are absent or represented by taxa including <i>Cladonia</i> and <i>Stereocaulon</i>	43
34(33)	Ramalina species dominant	35
	Ramalina species absent	36
35(34)	Ramalina subfarinacea and/or R. siliquosa dominant	SS T1 Ramalina siliquosa-R. subfarinacea community
	Ramalina polymorpha dominant	SS H1 Candelariella coralliza-Aspicilia caesiocinerea community (p.p.)
36(34)	One or more of the following present: <i>Catapyrenium</i> , <i>Collema</i> , <i>Dermatocarpon</i> and <i>Lempholemma</i> ; baserich communities	37
	Not so	38
37(36)	Preferential species include <i>Blindia acuta</i> , Catapyrenium lachneum, Collema glebulentum, Koerberiella wimmeriana, Lempholemma radiatum, Placynthium spp. and Porpidia superb	SS X1 Blindia acuta- Thelidium papulare community
	Preferential species include Collema flaccidum, Dermatocarpon intestiniforme, D. Miniatum and Pseudoleskeella catenulata	SS W1 Dermatocarpon intestiniforme- Collema flaccidum community
38(36)	Containing one or more of: Flavoparmelia caperata, Hypotrachyna laevigata, H. taylorensis, Isothecium myosuroides and Scapania gracilis; in woodland	SS U1 Isothecium myosuroides- Sphaerophorus globosus community
	Not so	39
39(38)	Lasallia pustulata dominant	SS F4 <i>Lasallia</i> pustulata community

	Not so	40
40(39)	Xanthoparmelia conspersa dominant	SS F3 Xanthoparmelia conspersa community
	Not so	41
41(40)	Umbilicaria deusta dominant	SS F5 <i>Umbilicaria</i> deusta community
	Not so	42
42(41)	Preferential taxa (some of them rare in this community) include Allantoparmelia alpicola, Cornicularia normoerica, Pseudephebe pubescens, Umbilicaria cylindrica, U. polyphylla and U. torrefacta; bryophytes rare to occasional, including Andreaea, Gymnomitrion and Kiaeria	SS F1 Rhizocarpon geographicum- Umbilicaria cylindrica community
	Preferential taxa include <i>Hypogymnia</i> , <i>Parmelia</i> omphalodes, <i>P. saxatilis</i> , <i>Platismatia</i> , <i>Pseudevernia</i> and <i>Tuckermannopsis</i> ; bryophytes rare to occasional, including <i>Hypnum</i> and <i>Racomitrium</i>	SS F2 Parmelia saxatilis-P. omphalodes community
43(33)	Hypnum andoi dominant (Domin 7 or greater)	SS F2 Parmelia saxatilis-P. omphalodes community, subcommunity
	Hypnum andoi absent or very sparse	44
44(43)	Bryophytes represented principally by one or more of Andreaea, Anthelia, Campylopus atrovirens, Gymnomitrion, Marsupella, Mylia and Racomitrium (other than R. ellipticum)	45
	Bryophytes represented principally by one or more of Amphidium, Anoectangium, Barbilophozia, Blindia, Campylopus flexuosus, Conocephalum, Diplophyllum, Distichium, Frullania, Grimmia, Hymenostylium, Hypnum, Isothecium, Mnium, Racomitrium ellipticum and Schistidium	54
45(44)	Racomitrium lanuginosum or Mylia taylorii present at Domin 6 or more	46
	Not so	47

46(45)	Racomitrium lanuginosum dominant, lacking hepatics other than Barbilophozia, Diplophyllum or Nardia	SS Q1 Racomitrium lanuginosum community
	Racomitrium lanuginosum accompanied by abundant Mylia taylorii, and sometimes hepatics including Anastrophyllum donnianum, Bazzania tricrenata and Plagiochila carringtonii	SS P3 Mylia taylorii- Racomitrium lanuginosum community
47(45)	Racomitrium affine, R. aquaticum, R. fasciculare or R. heterostichum present at Domin 5 or more; R. sudeticum absent or present at Domin 4 or less	48
	Not so	49
48(47)	Racomitrium aquaticum dominant	SS L2 Racomitrium aquaticum community
	Other <i>Racomitrium</i> species more abundant than <i>R. aquaticum</i>	SS F7 Racomitrium fasciculare-R. heterostichum community
49(47)	Andreaea alpina, A. rothii, Anthelia julacea, Campylopus atrovirens, Marsupella alpina or M. emarginata abundant	50
	These species absent or together exceeded by A. rupestris, Gymnomitrion or Racomitrium sudeticum	52
50(49)	Marsupella alpina abundant	SS D6 Porpidia irrigua-Rhizocarpon lavatum community (bryophyte-rich stands)
	Marsupella alpina absent or exceeded by other bryophytes	51
51(50)	Andreaea rothii exceeding A. alpina and other bryophytes	SS L1 Andreaea rothii-Porpidia irrigua community
	Andreaea rothii absent or scarcer than A. alpina, Anthelia, Campylopus atrovirens or Marsupella emarginata	SS M1 Andreaea alpina-Marsupella emarginata community
	_1	L

52(49)	Gymnomitrion crenulatum or G. obtusum present at Domin 5 or more (some borderline samples are Domin 4)	SS E3 Andreaea rupestris-Gymnomitrion community
	Gymnomitrion species scarce	53
53(52)	Racomitrium sudeticum abundant (Domin 5 or more) and in greater quantity than Andreaea rupestris and Stereocaulon vesuvianum; crustose lichens sparse	SS E2 Andreaea rupestris- Stereocaulon vesuvianum community, sub- community c
	Racomitrium sudeticum exceeded by crustose lichens, or equalled or exceeded by Andreaea rupestris, Cladonia subcervcornis or Stereocaulon vesuvianum	54
54(53)	Preferential species include <i>Ionaspis chrysophana</i> , <i>I. odora</i> , <i>Marsupella adusta</i> , <i>Rhizocarpon lavatum</i> , <i>Stereocaulon plicatile</i> , <i>S. tornense</i> and <i>Trentepohlia iolithus</i>	SS E1 Andreaea rupestris-Ionaspis odora community
	Preferential species include <i>Cladonia diversa</i> , <i>Miriquidica leucophaea</i> and <i>Rhizocarpon</i> geographicum	SS E2 Andreaea rupestris- Stereocaulon vesuvianum community
however,	fers from SS E2 in a greater abundance of species that premany different combinations of species occur and the distributed the preferential species noted above are absent or inconstant.	tinction is likely to be
55(45)	Grimmia torquata dominant (Domin 6 or more)	SS N3 <i>Grimmia</i> torquata community
	Not so	56
56(55)	One or more of the following taxa are dominant; Amphidium, Anoectangium, Blindia, Distichium, Frullania, Hymenostylium, Mnium thomsonii and Schistidium strictum	57
	One or more of the following taxa are dominant: Barbilophozia, Campylopus, Conocephalum, Diplophyllum, Eurhynchium hians, Hypnum jutlandicum, Mnium hornum, Pellia, Philonotis, Rhizomnium and Scapania	59

57(56)	Containing one or more of Brachythecium plumosum, Frullania tamarisci and Schistidium strictum	SS F8 Frullania tamarisci- Schistidium strictum community
	Not so	58
58(57)	Amphidium mougeotii and Anoectangium aestivum together more abundant than Blindia acuta	SS N1 Amphidium mougeotii- Anoectangium aestivum community
	Amphidium mougeotii and Anoectangium aestivum together less abundant than Blindia acuta	SS N2 Blindia acuta- Amphidium mougeotii community
59(56)	Dominated by relatively small bryophytes including Barbilophozia, Campylopus flexuosus, Diplophyllum	60
	Dominated by relatively robust bryophytes including Conocephalum, Mnium hornum, Pellia and Rhizomnium	61
60(59)	Dominated by Barbilophozia floerkei and/or Campylopus flexuosus	SS F6 Campylopus flexuosus- Barbilophozia floerkei community
	Dominated by <i>Diplophyllum albicans</i> and/or <i>Hypnum jutlandicum</i>	SS P1 Diplophyllum albicans-Hypnum jutlandicum community
61(59)	Containing Conocephalum, often with other calcicoles including Ctenidium molluscum, Orthothecium rufescens and Pellia endiviifolia	SL 27 Conocephalum conicum- Gymnostomum aeruginosum community
	Not so	62
62(61)	With species including Bryum pseudotriquetrum, Dichodontium pellucidum, Dicranella palustris, Jungermannia exsertifolia, Philonotis Fontana and Scapania	SS O2 Philonotis fontana-Scapania undulata community
	Not so	63

63(62)	Preferential taxa include Heterocladium heteropterum, Pellia epiphylla, Pseudotaxiphyllum elegans	SS O1 Pellia epiphylla-Mnium hornum community
	Preferential taxa include Hypnum jutlandicum and Dicranum scoparium	SS P2 Hypnum jutlandicum-Mnium hornum community
	Limestone and highly calcareous rocks	
64(1)	Crustose lichens dominant	65
	Bryophytes or macrolichens (sometimes only minutely fruticose) a significant part of the vegetation, together scoring at least Domin 5	80
65(64)	Dominated by powdery sterile crustose lichens in the genera <i>Botryolepraria</i> , <i>Lepraria</i> or <i>Leproplaca</i>	66
	Not so	68
66(65)	Dominated by Lepraria eburnea	SL 24 Lepraria eburnea community
	Not so	67
67(66)	Dominated by Lepraria nivalis or Leproplaca xantholyta	SL 4 Lepraria nivalis community
	Dominated by <i>Botryolepraria lesdainii</i> and <i>Leproplaca chrysodeta</i>	SL 3 Botryolepraria lesdainii-Leproplaca chrysodeta community
68(65)	Preferential taxa include Aspicilia calcarea, Caloplaca, Clauzadea, Diplotomma, Dirina, Lecanora albescens, L. dispersa, Polyblastia, Protoblastenia, Thelidium decipiens, Verrucaria baldensis and V. nigrescens	69
	Preferential taxa include Belonia nidarosiensis, Gyalecta jenensis, Hymenelia epulotica, H. melanocarpa, Opegrapha dolomitica, O. rassalensis, Porina linearis, Metamelaena umbonata and Sagiolechia protuberans	75

Note: *Hymenelia prevostii* is not strongly preferential, but species-poor stands dominated by this species should be keyed to the second alternative in this couplet.

69(68)	Dominated by <i>Caloplaca citrina s.s.</i> on rain-sheltered surfaces	SL 7 Caloplaca citrina community
	Not so	70
70(69)	Dominated by <i>Caloplaca chlorina</i> or <i>C. flavovirescens</i> ; nutrient-enriched rocks	SL 9 Phaeophyscia orbicularis- Xanthoria parietina community (pp)
	Not so	71
71(70)	Some of the following taxa present: Aspicilia calcarea, Caloplaca aurantia, C. cirrochroa, C. flavescens, C. saxicola, Dirina massiliensis and Lecanora albescens	72
	These species absent or very scarce; dominated by combinations of taxa, principally <i>Hymenelia prevostii</i> , <i>Placynthium nigrum</i> , <i>Polyblastia</i> , <i>Thelidium</i> , <i>Protoblastenia</i> and <i>Verrucaria</i>	SL 11 Protoblastenia rupestris-Verrucaria baldensis community
72(71)	Dirina massiliensis abundant, with higher cover than Caloplaca saxicola when present	SL 2 Dirina massiliensis- Caloplaca saxicola community
	Not so	73
73(72)	Preferential taxa include Caloplaca obliterans, C. saxicola, Diplotomma alboatrum and Dirina massiliensis	SL 1 Caloplaca saxicola-Lecanora albescens community
	Preferential taxa include Aspicilia calcarea, Caloplaca aurantia, Verrucaria Baldensis and V. nigrescens	74
74(73)	Aspicilia calcarea dominant, Domin 7 or more	SL 5 Aspicilia calcarea-Caloplaca citrina agg. community
	Aspicilia calcarea Domin 6 or less	SL 6 Aspicilia calcarea-Caloplaca flavescens community

75(68)	Metamelaena umbonata present at Domin 4 or more	SL 22 Metamelaena umbonata-Porina linearis community
	Not so	76
76(75)	Gyalecta jenensis present at Domin 5 or more	SL 14 Gyalecta jenensis-Opegrapha dolomitica community
	Gyalecta jenensis scarce, or equalled or exceeded by Hymenelia epulotica or Sagiolechia protuberans	77
77(76)	Preferential taxa include Hymenelia epulotica, H. melanocarpa, Opegrapha rassalensis and Sagiolechia protuberans	15 Hymenelia epulotica-Opegrapha rassalensis community
	Preferential taxa include <i>Belonia nidarosiensis</i> , <i>Hymenelia prevostii</i> , 'Pink Unknown' and <i>Porina linearis</i>	78
78(77)	Hymenelia prevostii or 'Pink Unknown' present, together exceeding Porina linearis when present; Belonia nidarosiensis absent	SL 13 Hymenelia prevostii-Porina linearis community
	These species equalled or exceeded by <i>Porina linearis</i> when present; <i>Belonia nidarosiensis</i> sometimes abundant	SL 23 Porina linearis-Belonia nidarosiensis community
77(64)	Lempholemma botryosum or L. cladodes dominant in very species-poor stands	SL 20 Lempholemma cladodes-L. botryosum community
	These species absent or sparse, occurring with numerous more abundant species	80
80(79)	Macrolichen or placodioid taxa present, including Caloplaca decipiens, Candelariella medians, Phaeophyscia, Physcia and Xanthoria	81
	Not so	82
81(80)	Caloplaca decipiens and/or Xanthoria calcicola abundant	SL 10 Caloplaca decipiens-Xanthoria calcicola community

	Not so	SL 9 Phaeophyscia orbicularis- Xanthoria parietina community (pp)
82(80)	The following taxa preferential: Collema, Dermatocarpon miniatum, Grimmia dissimulata, Leptogium gelatinosum, Orthotrichum anomalum, O. cupulatum and Schistidium; a community of small to medium bryophytes and/or cyanophilic macrolichens	SL 12 Schistidium crassipilum-Collema fuscovirens community
	The following taxa preferential: Conocephalum, Ctenidium molluscum, Fissidens dubius, Gymnostomum aeruginosum, Homalothecium sericeum, Hypnum lacunosum, H. resupinatum, Porella platyphylla, Scapania aspera, Seligeria, Syntrichia Intermedia and Trichostomum	83
83(82)	Dominated by Seligeria trifaria or S. patula	SL 21 Seligeria trifaria community
	Not so	84
84(83)	Syntrichia intermedia dominant, sometimes with Homalothecium sericeum or Porella platyphylla, but equalling or exceeding these	SL 8 Syntrichia intermedia- Homalothecium sericeum community
	Not so	85
85(84)	One or more of the following at Domin 5 or more: Conocephalum, Gymnostomum aeruginosum and Orthothecium rufescens	86
	Not so	87
86(85)	Gymnostomum aeruginosum dominant, with only small quantities of other species	SL 26 Gymnostomum aeruginosum community
	Gymnostomum aeruginosum absent or exceeded by other bryophytes	SL 28 Conocephalum conicum- Gymnostomum aeruginosum community

87(85)	Neckera crispa abundant (at least Domin 5), dominant or growing with taxa including Breutelia, Hylocomium brevirostre, Rhytidiadelphus and Thuidium	SL 18 Neckera crispa-Scapania aspera community
	Neckera crispa absent or exceeded by taxa including Frullania tamarisci, Homalothecium sericeum, Hypnum lacunosum and H. resupinatum	88
88(87)	Homalothecium sericeum dominant, equalling or exceeding other bryophytes; Porella platyphylla often present	SL 17 Homalothecium sericeum-Porella platyphylla community
	Homalothecium sericeum absent or exceeded by species including Frullania tamarisci, Hypnum lacunosum and H. resupinatum; Porella platyphylla absent	89
89(88)	Preferential species include: Fissidens dubius, Mnium marginatum, M. thomsonii, Orthothecium intricatum, Plagiochila porelloides, Preissia quadrata, Trichostomum Brachydontium and T. crispulum; stands dominated mainly by small or medium bryophytes below overhangs; Ctenidium molluscum frequent but not dominant	SL 19 Trichostomum brachydontium- Eurhynchium hians community
	The preceding species absent or scarce	90
90(89)	Dominated by robust bryophytes including one or more of <i>Antitrichia curtipendula</i> , <i>Frullania tamarisci</i> , <i>Hypnum lacunosum</i> and <i>H. resupinatum</i>	SL 17 Hypnum lacunosum-Tortella tortuosa community, sub-community b
	Not so	91
91(90)	Ctenidium molluscum dominant and abundant (Domin 8 or more); without Cladonia pocillum/pyxidata	SL 25 Ctenidium molluscum community
	Ctenidium molluscum less abundant (Domin 7 or less), usually equalled or exceeded by other bryophytes; Cladonia pocillum/pyxidata present	SL 16 Hypnum lacunosum-Tortella tortuosa community, sub-community a
SL 16a c	omprises stands on exposed rocks dominated by Ctenidium	. Tortella and

SL 16a comprises stands on exposed rocks dominated by *Ctenidium*, *Tortella* and *Cladonia*; SL 25 comprises mainly species-poor stands dominated by *Ctenidium*, often in shade.

3.3 Communities on siliceous rock

3.3.1 SS A1 Rhizocarpon geographicum-Fuscidea lygaea community (Table 6)

Synonyms

Umbilicarietum cylindricae (Frey) Frey "nodum 1" (James et al, 1977).

Constant species

Rhizocarpon geographicum and Porpidia tuberculosa.

Description and ecology

Crustose lichens dominate this community, including the yellow *Rhizocarpon geographicum*, grey *Porpidia tuberculosa*, dull brown *Fuscidea lygaea*, the rust-coloured *Tremolechia atrata*, and others including *Lecidea swartzioidea*, *Miriquidica leucophaea* and *Schaereria fuscocinerea*. Macrolichens including *Umbilicaria* spp. may be present at low cover (10% or less), but bryophytes are typically absent. Stands are often conspicuous due to the presence of *R. geographicum*.

The community typically occurs on hard, acidic rocks on unshaded, rain-exposed and well-drained surfaces of outcrops, boulders and small rocks. It avoids situations of prolonged dampness, so in areas of damp climate it is often confined to rock crests and boulder tops, avoiding both damp surfaces close to the ground and extensive areas of bedrock, which may be damp from run-off. The community is probably encouraged by slight nutrient-enrichment. Fine scree is too unstable (and perhaps often too damp) for this community to develop, but it can be found on scree where the stones attain a certain degree of stability (entering on stones 15–20 cm long at Ben Nevis), where the characteristic species can be found mixed with a few damp-rock lichens typical of E1. This community is very common and widespread in upland Britain.

Annex I habitats

Siliceous scree of the montane to snow levels (*Androsacetalia alpinae* and *Galeopsietalia ladani*): this community is abundant in siliceous block scree and occurs on scree with stones as small as 15-20 cm long. The community is not found on very fine scree and is increasingly restricted to well-drained (and often larger) rocks in damper regions.

Conservation interest

The typical species of this community are widespread. The Near Threatened *Sporastatia polyspora* was recorded once in the present survey.

Differentiation from other communities

The community grades into B3 on more nutrient-poor rocks, where *Rhizocarpon geographicum* is absent or of very low cover, and *Fuscidea lygaea* is often dominant. On slightly more basic or more nutrient-enriched siliceous rocks the community grades into A2 and the distinction can be difficult. The following are preferential for A1: *Fuscidea*

cyathoides, F. lygaea, Rhizocarpon geographicum (more frequently absent in A2 than in A1), Schaereria fuscocinerea and Tremolechia atrata, and the following are preferential for A2: Lecanora gangaleoides, L. polytropa, L. soralifera and Tephromela atra. However, these species can be found together in various combinations. Miriquidica leucophaea is frequent in both A1 and A2, but stands where this species is abundant have been placed in A2 unless this conflicts with the other preferential species. F1 can be very similar but Umbilicaria cylindrica and other macrolichens cover more than 10% of the sample.

Coverage and integrity

The community was relatively well covered by the sampling. One sample of A1 had *R*. *geographicum* replaced by the superficially similar *R. alpicola*, which is restricted to montane sites, and could be regarded as representing a separate community.

Table 6: Floristic and environmental data for SS A1 *Rhizocarpon geographicum-Fuscidea lygaea* community

Rhizocarpon geographicum	V (1-7)
Porpidia tuberculosa	IV (1-7)
Fuscidea lygaea	III (1-8)
ecanora intricata	III (1-4)
ecidea lactea/swartzioidea	III (1-8)
Iiriquidica leucophaea	II (1-5)
remolechia atrata	II (1-5)
ecanora polytropa	II (1-5)
Imbilicaria cylindrica	II (1-5)
chaereria fuscocinerea	II (1-7)
Sephromela atra	II (1-5)
Rhizocarpon reductum	II (1-4)
Racomitrium sudeticum	I (1-4)
Fuscidea cyathoides	I (1-7)
mmersaria athroocarpa	I (1-4)
ecidea pycnocarpa f. sorediata	I (1-8)
Iicarea lignaria	I (1-2)
Clauzadeana macula	I (2-6)
tereocaulon vesuvianum	I (1-2)
Fuscidea intercincta	I (1-7)
ndreaea rupestris	I (2-4)
Imbilicaria torrefacta	I (1-4)
Pseudephebe pubescens	I (1-2)
ecidea lapicida	I (2-5)
Tuscidea kochiana	I (1-5)
Rhizocarpon lavatum	I (1-5)
Carospora fuscata	I (1-4)
Aspicilia grisea	I (2-5)
Ispicilia cinerea agg.	I (1-5)

Miriquidica complanata	Acarospora nitrophila	I (3-4)
Cornicularia normoerica I (1-4) Peruxaria corallina I (1-4) Micarea submigrata I (1-3) Umbilicaria proboscidea I (1-2) Ionaspis odora I (2-5) Protoparmelia badia I (4) Lecidea lihophila I (2-4) Porpidia flavocruenta I (2-4) Buellia aethalea I (1-4) Ionaspis chrysophana I (1-4) Pertusaria pseudocorallina I (1-4) Pertusaria pseudocorallina I (1-4) Porpidia cinereoatra I (1-4) Amygdalaria pelobotryon I (2) Aspicilia epiglypta I (1-2) Lecanora soralifera I (1-2) Parmelia saxatilis I (1-2) Recomitrium lanuginosum I (1-2) Recomitrium lanuginosum I (1-2) Stereocaulon evolutum I (1-2) Stereocaulon spathuliferum I (1-2) Stereocaulon spathuliferum I (1-2) Porpidia contraponenda [?] I (1) Rhizocarpon alpicola I (8) Aspicilia spp. I (5)		
Pertusaria corallina 1 (1-4) Micarea subnigrata 1 (1-3) Umbilicaria proboscidea 1 (1-2) Ionaspis odora 1 (2-5) Protoparmelia badia 1 (4) Lecidea lithophila 1 (2-4) Porpidia flavocruenta 1 (2-4) Buellia aethalea 1 (1-4) Ionaspis chrysophana 1 (1-4) Pertusaria pseudocorallina 1 (1-4) Porpidia cinereoatra 1 (1-4) Amygdalaria pelobotryon 1 (2) Aspicilla epiglypta 1 (1-2) Lecanora soralifera 1 (1-2) Lecanora soralifera 1 (1-2) Parmelia saxatilis 1 (1-2) Recomitrium lanuginosum 1 (1-2) Remularia gyrizans 1 (1-2) Stereocaulon evolutum 1 (1-2) Stereocaulon spathuliferum 1 (1-2) Stereocaulon spathuliferum 1 (1-2) Stereocaulon spathuliferum 1 (1-2) Porpidia contraponenda [?] 1 (1) Rhizocarpon alpicola 1 (8) Aspicilla spp. 1 (5)		
Micarea subnigrata I (1-2) Umbilicaria proboscidea I (1-2) Ionaspis odora I (2-5) Protoparmelia badia I (4) Lecidea lithophila I (2-4) Porpidia flavocruenta I (2-4) Buellia aethalea I (1-4) Ionaspis chrysophana I (1-4) Pertusaria pseudocorallina I (1-4) Porpidia cinereoatra I (1-4) Amygdalaria pelobotryon I (2) Aspicilia epiglypta I (1-2) Lecanora soralifera I (1-2) Parmelia saxatilis I (1-2) Racomitrium lanuginosum I (1-2) Rimularia gyrizans I (1-2) Stereocaulon evolutum I (1-2) Stereocaulon evolutum I (1-2) Stereocaulon spathuliferum I (1-2) Porpidia contraponenda [?] I (1) Rhizocarpon alpicola I (8) Aspicilia spp. I (5) Fuscidea praeruptorum I (5) Fuscidea praeruptorum I (5) Fuscidea recensa I (4)		\ /
Umbilicaria proboscidea I (1-2) Ionaspis odora I (2-5) Protoparmelia badia I (4) Lecidea lithophila I (2-4) Porpidia flavocruenta I (2-4) Buellia aethalea I (1-4) Ionaspis chrysophana I (1-4) Pertusaria pseudocorallina I (1-4) Porpidia cinereoatra I (1-4) Amygdalaria pelobotryon I (2) Aspicilia epidypta I (1-2) Lecanora soralifera I (1-2) Parmelia saxatilis I (1-2) Racomitrium lanuginosum I (1-2) Rimularia gyrizans I (1-2) Stereocaulon evolutum I (1-2) Stereocaulon spathuliferum I (1-2) Porpidia contraponenda [?] I (1) Rhizocarpon alpicola I (8) Aspicilia spp. I (5) Fuscidea praeruptorum I (5) Fuscidea praeruptorum I (5) Fuscidea usstere I (4) Porpidia irrigua ined. I (4) Sporastatia polyspora I (4)		
Inaspis odora		` ,
Protoparmelia badia		` '
Lecidea lithophila 1 (2-4) Porpidia flavocruenta 1 (2-4) Buellia aethalea 1 (1-4) Ionaspis chrysophana 1 (1-4) Pertusaria pseudocorallina 1 (1-4) Porpidia cinereoatra 1 (1-4) Amygdalaria pelobotryon 1 (2) Aspicilia epiglypta 1 (1-2) Lecanora soralifera 1 (1-2) Parmelia saxatilis 1 (1-2) Racomitrium lanuginosum 1 (1-2) Rimularia gyrizans 1 (1-2) Stereocaulon evolutum 1 (1-2) Stereocaulon spathuliferum 1 (1-2) Stereocaulon spathuliferum 1 (1-2) Porpidia contraponenda [?] 1 (1) Rhizocarpon alpicola 1 (8) Aspicilla spp. 1 (5) Fuscidea praeruptorum 1 (5) Fuscidea praeruptorum 1 (5) Fuscidea praeruptorum 1 (5) Fuscidea praeruptorum 1 (5) Fuscidea vigueria 1 (4) Porpidia irrigua ined. 1 (4) Fuscidea layeaca (sorediate) 1 (2)		
Porpidia flavocruenta		` '
Buellia aethalea I (1-4) Ionaspis chrysophana I (1-4) Pertusaria pseudocorallina I (1-4) Porpidia cinereoatra I (1-4) Amygdalaria pelobotryon I (2) Aspicilia epiglypta I (1-2) Lecanora soralifera I (1-2) Parmelia saxatilis I (1-2) Racomitrium lanuginosum I (1-2) Rimularia gyrizans I (1-2) Stereocaulon evolutum I (1-2) Stereocaulon spathuliferum I (5) Ropalospatuli spathuliferum I (5) Fuscidea praeruptorum I (3) Ropalospara lugubris I (4) Fuscidea austere I (4) Fuscidea austere I (4) Fuscidea vecensa </td <td>4</td> <td></td>	4	
Inaspis chrysophana		` '
Pertusaria pseudocorallinaI (1-4)Porpidia cinereoatraI (1-4)Amygdalaria pelobotryonI (2)Aspicilia epiglyptaI (1-2)Lecanora soraliferaI (1-2)Parmelia saxatilisI (1-2)Racomitrium lanuginosumI (1-2)Rimularia gyrizansI (1-2)Stereocaulon evolutumI (1-2)Stereocaulon spathuliferumI (1-2)Porpidia contraponenda [?]I (1)Rhizocarpon alpicolaI (8)Aspicilia spp.I (5)Fuscidea praeruptorumI (5)Ropalospora lugubrisI (5)Fuscidea uastereI (4)Porpidia irrigua ined.I (4)Sporastatia polysporaI (4)Fuscidea recensaI (3)Aspicilia caesiocinereaI (2)Fuscidea lygaea (sorediate)I (2)Lecanora sulphureaI (2)Ophioparma ventosumI (2)Parmelia discordansI (2)Placopsis lambiiI (2)Porpidia striataI (2)Racomitrium aquaticumI (2)Racomitrium aquaticumI (2)Racomitrium aquaticumI (2)Reconitrium aquaticumI (2)Reconitrium aquaticumI (2)Trapelia placodioidesI (2)Trapelia placodioidesI (2)Trapelia placodioidesI (2)Andreaea rothiiI (1)Buellia uberiorI (1)Calvitinela aglaeaI (1)Cladonia diversaI (1)		
Porpidia cinereoatra1 (1-4)Amygdalaria pelobotryonI (2)Aspicilia epiglyptaI (1-2)Lecanora soraliferaI (1-2)Parmelia saxatilisI (1-2)Racomitrium lanuginosumI (1-2)Rimularia gyrizansI (1-2)Stereocaulon evolutumI (1-2)Stereocaulon spathuliferumI (1-2)Porpidia contraponenda [?]I (1)Rhizocarpon alpicolaI (8)Aspicilia spp.I (5)Fuscidea praeruptorumI (5)Ropalospora lugubrisI (5)Fuscidea austereI (4)Porpidia irrigua ined.I (4)Sporastatia polysporaI (4)Fuscidea recensaI (3)Aspicilia caesiocinereaI (2)Fuscidea lygaea (sorediate)I (2)Ecanora sulphureaI (2)Ophioparma ventosumI (2)Parmelia discordansI (2)Placopsis lambiiI (2)Porpidia striataI (2)Racomitrium aquaticumI (2)Rhizocarpon polycarpumI (2)Stereocaulon plicatile/tornenseI (2)Trapelia placodioidesI (2)Trapelia placodioidesI (2)Trapelia uberiorI (1)Calvitimela aglaeaI (1)Cladonia diversaI (1)		`
Amygdalaria pelobotryon I (2) Aspicilia epiglypta I (1-2) Lecanora soralifera I (1-2) Parmelia saxatilis I (1-2) Racomitrium lanuginosum I (1-2) Rimularia gyrizans I (1-2) Stereocaulon evolutum I (1-2) Stereocaulon spathuliferum I (1-2) Porpidia contraponenda [?] I (1) Rhizocarpon alpicola I (8) Aspicilia spp. I (5) Fuscidea praeruptorum I (5) Ropalospora lugubris I (5) Fuscidea austere I (4) Porpidia irrigua ined. I (4) Sporastatia polyspora I (4) Fuscidea recensa I (3) Aspicilia caesiocinerea I (2) Fuscidea lygaea (sorediate) I (2) Lecanora sulphurea I (2) Phacopisi lambii I (2) Parmelia discordans I (2) Placopsis lambii I (2) Recomitrium aquaticum I (2) Rhizocarpon polycarpum I (2) Stereocaulon plicatile/tornense I (2) Trentepohlia iolithus I (2) Trentepohlia iolithus I (1) Buellia uberior I (1) Calvitimela aglaea I (1) Cladonia diversa	•	` '
Aspicilia epiglypta I (1-2) Lecanora soralifera I (1-2) Parmelia saxatilis I (1-2) Racomitrium lanuginosum I (1-2) Rimularia gyrizans I (1-2) Stereocaulon evolutum I (1-2) Stereocaulon spathuliferum I (1-2) Porpidia contraponenda [?] I (1) Rhizocarpon alpicola I (8) Aspicilia spp. I (5) Fuscidea praeruptorum I (5) Ropalospora lugubris I (5) Fuscidea austere I (4) Porpidia irrigua ined. I (4) Sporastatia polyspora I (4) Fuscidea recensa I (3) Aspicilia caesiocinerea I (2) Fuscidea lygaea (sorediate) I (2) Lecanora sulphurea I (2) Parmelia discordans I (2) Placopsis lambii I (2) Placopsis lambii I (2) Rhizocarpon polycarpum I (2) Stereocaulon plicatile/tornense I (2) Trapelia placodioides I (2) Trapelia placodioides I (2) Andreaea rothii I (1) Calvitimela aglaea I (1) Cladonia diversa I (1) Calvitimela aglaea	•	
Lecanora soralifera I (1-2) Parmelia saxatilis I (1-2) Racomitrium lanuginosum I (1-2) Rimularia gyrizans I (1-2) Stereocaulon evolutum I (1-2) Stereocaulon spathuliferum I (1-2) Porpidia contraponenda [?] I (1) Rhizocarpon alpicola 1 (8) Aspicilia spp. I (5) Fuscidea praeruptorum I (5) Ropalospora lugubris I (5) Fuscidea praeruptorum I (5) Fuscidea austere I (4) Porpidia irrigua ined. I (4) Sporastatia polyspora I (4) Fuscidea recensa I (3) Aspicilia caesiocinerea I (2) Fuscidea lygaea (sorediate) I (2) Lecanora sulphurea I (2) Ophioparma ventosum I (2) Parmelia discordans I (2) Placopsis lambii I (2) Porpidia striata I (2) Recomitrium aquaticum I (2) Rhizocarpon polycarpum I (2) Stereoca		· · ·
Parmelia saxatilis I (1-2) Racomitrium lanuginosum I (1-2) Rimularia gyrizans I (1-2) Stereocaulon evolutum I (1-2) Stereocaulon spathuliferum I (1-2) Porpidia contraponenda [?] I (1) Rhizocarpon alpicola I (8) Aspicilia spp. I (5) Fuscidea praeruptorum I (5) Ropalospora lugubris I (5) Fuscidea austere I (4) Porpidia irrigua ined. I (4) Sporastatia polyspora I (4) Fuscidea recensa I (3) Aspicilia caesiocinerea I (2) Fuscidea lygaea (sorediate) I (2) Lecanora sulphurea I (2) Ophioparma ventosum I (2) Parmelia discordans I (2) Placopsis lambii I (2) Porpidia striata I (2) Recomitrium aquaticum I (2) Rizocarpon polycarpum I (2) Stereocaulon plicatile/tornense I (2) Trapelia placodoiodes I (2) <th< td=""><td>1 071</td><td>` /</td></th<>	1 071	` /
Racomitrium lanuginosum I (1-2) Rimularia gyrizans I (1-2) Stereocaulon evolutum I (1-2) Stereocaulon spathuliferum I (1-2) Porpidia contraponenda [?] Rhizocarpon alpicola Aspicilia spp. I (5) Fuscidea praeruptorum I (5) Ropalospora lugubris I (5) Fuscidea austere I (4) Porpidia irrigua ined. I (4) Sporastatia polyspora I (4) Fuscidea recensa I (3) Aspicilia caesiocinerea I (2) Fuscidea lygaea (sorediate) I (2) Lecanora sulphurea I (2) Parmelia discordans I (2) Placopsis lambii I (2) Porpidia striata I (2) Porpidia striata I (2) Racomitrium aquaticum I (2) Rhizocarpon polycarpum I (2) Stereocaulon plicatile/tornense I (2) Trapelia placodioides I (2) Trentepohlia iolithus I (1) Buellia uberior I (1) Calvitimela aglaea I (1) Cladonia diversa	<i>y</i>	```
Rimularia gyrizansI (1-2)Stereocaulon evolutumI (1-2)Stereocaulon spathuliferumI (1-2)Porpidia contraponenda [?]I (1)Rhizocarpon alpicolaI (8)Aspicilia spp.I (5)Fuscidea praeruptorumI (5)Ropalospora lugubrisI (5)Fuscidea austereI (4)Porpidia irrigua ined.I (4)Sporastatia polysporaI (4)Fuscidea recensaI (3)Aspicilia caesiocinereaI (2)Fuscidea lygaea (sorediate)I (2)Lecanora sulphureaI (2)Ophioparma ventosumI (2)Parmelia discordansI (2)Placopsis lambiiI (2)Porpidia striataI (2)Racomitrium aquaticumI (2)Rhizocarpon polycarpumI (2)Stereocaulon plicatile/tornenseI (2)Trapelia placodioidesI (2)Trapelia placodioidesI (2)Trentepohlia iolithusI (2)Andreaea rothiiI (1)Buellia uberiorI (1)Calvitimela aglaeaI (1)Cladonia diversaI (1)		` ,
Stereocaulon evolutum I (1-2) Stereocaulon spathuliferum I (1-2) Porpidia contraponenda [?] I (1) Rhizocarpon alpicola 1 (8) Aspicilia spp. I (5) Fuscidea praeruptorum I (5) Ropalospora lugubris I (5) Fuscidea austere I (4) Porpidia irrigua ined. I (4) Sporastatia polyspora I (4) Fuscidea recensa I (3) Aspicilia caesiocinerea I (2) Fuscidea lygaea (sorediate) I (2) Lecanora sulphurea I (2) Ophioparma ventosum I (2) Parmelia discordans I (2) Placopsis lambii I (2) Porpidia striata I (2) Rocomitrium aquaticum I (2) Rhizocarpon polycarpum I (2) Stereocaulon plicatile/tornense I (2) Trapelia placodioides I (2) Trentepohlia iolithus I (2) Andreaea rothii I (1) Buellia uberior I (1) Calvitimela		` '
Stereocaulon spathuliferumI (1-2)Porpidia contraponenda [?]I (1)Rhizocarpon alpicolaI (8)Aspicilia spp.I (5)Fuscidea praeruptorumI (5)Ropalospora lugubrisI (5)Fuscidea austereI (4)Porpidia irrigua ined.I (4)Sporastatia polysporaI (4)Fuscidea recensaI (3)Aspicilia caesiocinereaI (2)Fuscidea lygaea (sorediate)I (2)Lecanora sulphureaI (2)Ophioparma ventosumI (2)Parmelia discordansI (2)Placopsis lambiiI (2)Porpidia striataI (2)Racomitrium aquaticumI (2)Rhizocarpon polycarpumI (2)Stereocaulon plicatile/tornenseI (2)Trapelia placodioidesI (2)Trentepohlia iolithusI (2)Andreaea rothiiI (1)Buellia uberiorI (1)Calvitimela aglaeaI (1)Cladonia diversaI (1)		` /
Porpidia contraponenda [?] I (1) Rhizocarpon alpicola I (8) Aspicilia spp. I (5) Fuscidea praeruptorum I (5) Ropalospora lugubris I (5) Fuscidea austere I (4) Porpidia irrigua ined. I (4) Sporastatia polyspora I (4) Fuscidea recensa I (3) Aspicilia caesiocinerea I (2) Fuscidea lygaea (sorediate) I (2) Lecanora sulphurea I (2) Ophioparma ventosum I (2) Parmelia discordans I (2) Placopsis lambii I (2) Porpidia striata I (2) Racomitrium aquaticum I (2) Rhizocarpon polycarpum I (2) Stereocaulon plicatile/tornense I (2) Trapelia placodioides I (2) Trentepohlia iolithus I (2) Andreaea rothii I (1) Buellia uberior I (1) Calvitimela aglaea I (1) Cladonia diversa I (1)		` /
Rhizocarpon alpicola I (8) Aspicilia spp. I (5) Fuscidea praeruptorum I (5) Ropalospora lugubris I (4) Porpidia irrigua ined. I (4) Sporastatia polyspora I (4) Fuscidea recensa I (3) Aspicilia caesiocinerea I (2) Fuscidea lygaea (sorediate) I (2) Lecanora sulphurea I (2) Ophioparma ventosum I (2) Parmelia discordans I (2) Placopsis lambii I (2) Porpidia striata I (2) Racomitrium aquaticum I (2) Rhizocarpon polycarpum I (2) Stereocaulon plicatile/tornense I (2) Trapelia placodioides I (2) Trentepohlia iolithus I (2) Andreaea rothii I (1) Buellia uberior I (1) Calonia diversa I (1)		` ,
Aspicilia spp. I (5) Fuscidea praeruptorum I (5) Ropalospora lugubris I (4) Porpidia irrigua ined. I (4) Sporastatia polyspora I (4) Fuscidea recensa I (3) Aspicilia caesiocinerea I (2) Fuscidea lygaea (sorediate) I (2) Lecanora sulphurea I (2) Ophioparma ventosum I (2) Parmelia discordans I (2) Placopsis lambii I (2) Porpidia striata I (2) Racomitrium aquaticum I (2) Rhizocarpon polycarpum I (2) Stereocaulon plicatile/tornense I (2) Trapelia placodioides I (2) Trentepohlia iolithus I (2) Andreaea rothii I (1) Buellia uberior I (1) Calvitimela aglaea I (1) Cladonia diversa I (1)		` /
Fuscidea praeruptorum I (5) Ropalospora lugubris I (4) Fuscidea austere I (4) Porpidia irrigua ined. I (4) Sporastatia polyspora I (4) Fuscidea recensa I (3) Aspicilia caesiocinerea I (2) Fuscidea lygaea (sorediate) I (2) Lecanora sulphurea I (2) Ophioparma ventosum I (2) Parmelia discordans I (2) Placopsis lambii I (2) Porpidia striata I (2) Racomitrium aquaticum I (2) Rhizocarpon polycarpum I (2) Stereocaulon plicatile/tornense I (2) Trapelia placodioides I (2) Trentepohlia iolithus I (2) Andreaea rothii I (1) Buellia uberior I (1) Calvitimela aglaea I (1) Cladonia diversa I (1)		` /
Ropalospora lugubris I (4) Fuscidea austere I (4) Porpidia irrigua ined. I (4) Sporastatia polyspora I (4) Fuscidea recensa I (3) Aspicilia caesiocinerea I (2) Fuscidea lygaea (sorediate) I (2) Lecanora sulphurea I (2) Ophioparma ventosum I (2) Parmelia discordans I (2) Placopsis lambii I (2) Porpidia striata I (2) Racomitrium aquaticum I (2) Rhizocarpon polycarpum I (2) Stereocaulon plicatile/tornense I (2) Trapelia placodioides I (2) Trentepohlia iolithus I (2) Andreaea rothii I (1) Buellia uberior I (1) Calvitimela aglaea I (1) Cladonia diversa I (1)	* **	` ′
Fuscidea austereI (4)Porpidia irrigua ined.I (4)Sporastatia polysporaI (4)Fuscidea recensaI (3)Aspicilia caesiocinereaI (2)Fuscidea lygaea (sorediate)I (2)Lecanora sulphureaI (2)Ophioparma ventosumI (2)Parmelia discordansI (2)Placopsis lambiiI (2)Porpidia striataI (2)Racomitrium aquaticumI (2)Rhizocarpon polycarpumI (2)Stereocaulon plicatile/tornenseI (2)Trapelia placodioidesI (2)Trentepohlia iolithusI (2)Andreaea rothiiI (1)Buellia uberiorI (1)Calvitimela aglaeaI (1)Cladonia diversaI (1)		` '
Porpidia irrigua ined.I (4)Sporastatia polysporaI (4)Fuscidea recensaI (3)Aspicilia caesiocinereaI (2)Fuscidea lygaea (sorediate)I (2)Lecanora sulphureaI (2)Ophioparma ventosumI (2)Parmelia discordansI (2)Placopsis lambiiI (2)Porpidia striataI (2)Racomitrium aquaticumI (2)Rhizocarpon polycarpumI (2)Stereocaulon plicatile/tornenseI (2)Trapelia placodioidesI (2)Trentepohlia iolithusI (2)Andreaea rothiiI (1)Buellia uberiorI (1)Calvitimela aglaeaI (1)Cladonia diversaI (1)		` /
Sporastatia polysporaI (4)Fuscidea recensaI (3)Aspicilia caesiocinereaI (2)Fuscidea lygaea (sorediate)I (2)Lecanora sulphureaI (2)Ophioparma ventosumI (2)Parmelia discordansI (2)Placopsis lambiiI (2)Porpidia striataI (2)Racomitrium aquaticumI (2)Rhizocarpon polycarpumI (2)Stereocaulon plicatile/tornenseI (2)Trapelia placodioidesI (2)Trentepohlia iolithusI (2)Andreaea rothiiI (1)Buellia uberiorI (1)Cladonia diversaI (1)		` /
Fuscidea recensaI (3)Aspicilia caesiocinereaI (2)Fuscidea lygaea (sorediate)I (2)Lecanora sulphureaI (2)Ophioparma ventosumI (2)Parmelia discordansI (2)Placopsis lambiiI (2)Porpidia striataI (2)Racomitrium aquaticumI (2)Rhizocarpon polycarpumI (2)Stereocaulon plicatile/tornenseI (2)Trapelia placodioidesI (2)Trentepohlia iolithusI (2)Andreaea rothiiI (1)Buellia uberiorI (1)Calvitimela aglaeaI (1)Cladonia diversaI (1)	1 0	` /
Aspicilia caesiocinereaI (2)Fuscidea lygaea (sorediate)I (2)Lecanora sulphureaI (2)Ophioparma ventosumI (2)Parmelia discordansI (2)Placopsis lambiiI (2)Porpidia striataI (2)Racomitrium aquaticumI (2)Rhizocarpon polycarpumI (2)Stereocaulon plicatile/tornenseI (2)Trapelia placodioidesI (2)Trentepohlia iolithusI (2)Andreaea rothiiI (1)Buellia uberiorI (1)Calvitimela aglaeaI (1)Cladonia diversaI (1)		` /
Fuscidea lygaea (sorediate)I (2)Lecanora sulphureaI (2)Ophioparma ventosumI (2)Parmelia discordansI (2)Placopsis lambiiI (2)Porpidia striataI (2)Racomitrium aquaticumI (2)Rhizocarpon polycarpumI (2)Stereocaulon plicatile/tornenseI (2)Trapelia placodioidesI (2)Trentepohlia iolithusI (2)Andreaea rothiiI (1)Buellia uberiorI (1)Calvitimela aglaeaI (1)Cladonia diversaI (1)		` /
Lecanora sulphureaI (2)Ophioparma ventosumI (2)Parmelia discordansI (2)Placopsis lambiiI (2)Porpidia striataI (2)Racomitrium aquaticumI (2)Rhizocarpon polycarpumI (2)Stereocaulon plicatile/tornenseI (2)Trapelia placodioidesI (2)Trentepohlia iolithusI (2)Andreaea rothiiI (1)Buellia uberiorI (1)Calvitimela aglaeaI (1)Cladonia diversaI (1)		` /
Ophioparma ventosumI (2)Parmelia discordansI (2)Placopsis lambiiI (2)Porpidia striataI (2)Racomitrium aquaticumI (2)Rhizocarpon polycarpumI (2)Stereocaulon plicatile/tornenseI (2)Trapelia placodioidesI (2)Trentepohlia iolithusI (2)Andreaea rothiiI (1)Buellia uberiorI (1)Calvitimela aglaeaI (1)Cladonia diversaI (1)		` ′
Parmelia discordansI (2)Placopsis lambiiI (2)Porpidia striataI (2)Racomitrium aquaticumI (2)Rhizocarpon polycarpumI (2)Stereocaulon plicatile/tornenseI (2)Trapelia placodioidesI (2)Trentepohlia iolithusI (2)Andreaea rothiiI (1)Buellia uberiorI (1)Calvitimela aglaeaI (1)Cladonia diversaI (1)	4	` /
Placopsis lambiiI (2)Porpidia striataI (2)Racomitrium aquaticumI (2)Rhizocarpon polycarpumI (2)Stereocaulon plicatile/tornenseI (2)Trapelia placodioidesI (2)Trentepohlia iolithusI (2)Andreaea rothiiI (1)Buellia uberiorI (1)Calvitimela aglaeaI (1)Cladonia diversaI (1)		` /
Porpidia striataI (2)Racomitrium aquaticumI (2)Rhizocarpon polycarpumI (2)Stereocaulon plicatile/tornenseI (2)Trapelia placodioidesI (2)Trentepohlia iolithusI (2)Andreaea rothiiI (1)Buellia uberiorI (1)Calvitimela aglaeaI (1)Cladonia diversaI (1)		` /
Racomitrium aquaticumI (2)Rhizocarpon polycarpumI (2)Stereocaulon plicatile/tornenseI (2)Trapelia placodioidesI (2)Trentepohlia iolithusI (2)Andreaea rothiiI (1)Buellia uberiorI (1)Calvitimela aglaeaI (1)Cladonia diversaI (1)	•	` /
Rhizocarpon polycarpumI (2)Stereocaulon plicatile/tornenseI (2)Trapelia placodioidesI (2)Trentepohlia iolithusI (2)Andreaea rothiiI (1)Buellia uberiorI (1)Calvitimela aglaeaI (1)Cladonia diversaI (1)		
Stereocaulon plicatile/tornenseI (2)Trapelia placodioidesI (2)Trentepohlia iolithusI (2)Andreaea rothiiI (1)Buellia uberiorI (1)Calvitimela aglaeaI (1)Cladonia diversaI (1)	Racomitrium aquaticum	` /
Trapelia placodioidesI (2)Trentepohlia iolithusI (2)Andreaea rothiiI (1)Buellia uberiorI (1)Calvitimela aglaeaI (1)Cladonia diversaI (1)		` /
Trentepohlia iolithusI (2)Andreaea rothiiI (1)Buellia uberiorI (1)Calvitimela aglaeaI (1)Cladonia diversaI (1)	Stereocaulon plicatile/tornense	I (2)
Andreaea rothiiI (1)Buellia uberiorI (1)Calvitimela aglaeaI (1)Cladonia diversaI (1)	1 1	I (2)
Buellia uberiorI (1)Calvitimela aglaeaI (1)Cladonia diversaI (1)		I (2)
Calvitimela aglaea I (1) Cladonia diversa I (1)	Andreaea rothii	I (1)
Cladonia diversa I (1)	Buellia uberior	I (1)
	Calvitimela aglaea	I (1)
Claurouxia chalybeoides I (1)	Cladonia diversa	I (1)
	Claurouxia chalybeoides	I (1)

Diplophyllum albicans	I (1)
Epigloea medioincrassata	I (1)
Kiaeria blytii	I (1)
Lepraria caesioalba agg.	I (1)
Porpidia crustulata	I (1)
Pseudevernia furfuracea var. ceratea	I (1)
Rhizocarpon anaperum	I (1)
Scoliciosporum umbrinum	I (1)
Stereocaulon leucophaeopsis	I (1)
Tephromela grumosa	I (1)
Trapeliopsis flexuosa?	I (1)
Usnea flammea	I (1)
Rock	V (2-8)
Slope (degrees)	44 (0-95)
Aspect (degrees)	
Shade	None
Run off	None to moderate
Drainage	(Poor to) moderate to good
Rain shelter	None (to slight)
Altitude (m)	772 (300-1120)
Number of samples	59

3.3.2 SS A2 Rhizocarpon geographicum-Miriquidica leucophaea community (Table 7)

Synonyms

None are known.

Constant species

Lecanora intricata, Miriquidica leucophaea and Rhizocarpon geographicum.

Description and ecology

Crustose lichens dominate this community, including *Lecanora gangaleoides*, *L. intricata*, *Miriquidica leucophaea*, *Rhizocarpon geographicum* and *Tephromela atra*. Stands are often a colourful mixture of the yellow *R. geographicum*, together with yellowish green and pale grey species, but *R. geographicum* is sometimes absent.

The community is found on unshaded, rain-exposed and well-drained surfaces of outcrops, boulders and small rocks. It avoids situations of prolonged dampness, and is often found on rock crests and boulder tops. It is most commonly found where there is slight nutrient-enrichment, for instance from bird perching, and particularly where the rock is slightly baserich, for instance dolerite. Fine scree is too unstable for this community to develop.

The community shares many species with A1; see A1 account for species which are preferential to A1. Species found more commonly in A2 than A1 are *Aspicilia caesiocinerea*, A. grisea, Lecidea fuscoatra and Schaereria cinereorufa.

Annex I habitats

Siliceous scree of the montane to snow levels (*Androsacetalia alpinae* and *Galeopsietalia ladani*): this community is abundant on block scree on medium to large boulders; rarely some stands which are more or less transitional to others occur on fine scree.

Conservation interest

The typical species of this community are widespread.

Differentiation from other communities

The distinction from A1 may be difficult, see A1 account for details.

Coverage and integrity

The community is relatively well covered by samples. However, A1 and A2 collectively represent a widespread and variable type of vegetation, and it is possible that a different arrangement of the samples could be found, especially if more become available. Currently the best arrangement is two separate communities.

Table 7: Floristic and environmental data for SS A2 *Rhizocarpon geographicum-Miriquidica leucophaea* community

Species/Environmental factor	Constancy class (min-max cover)/ Environmental data
Rhizocarpon geographicum	IV (1-7)
Miriquidica leucophaea	IV (1-8)
Lecanora intricate	IV (1-6)
Tephromela atra	III (1-6)
Porpidia tuberculosa	III (1-5)
Lecanora polytropa	II (1-6)
Lecanora soralifera	II (1-5)
Aspicilia spp.	I (5)
Fuscidea praeruptorum	I (5)
Lecanora gangaleoides	I (4-7)
Acarospora fuscata	I (4-6)
Lecidea pycnocarpa f. sorediata	I (4-5)
Schaereria cinereorufa	I (4-5)
Porpidia irrigua ined.	I (4)
Fuscidea intercincta	I (4)
Porpidia melinodes	I (4)
Rimularia furvella	I (4)
Rhizocarpon reductum	I (1-4)
Tylothallia biformigera	I (4)
Protoparmelia badia	I (3-5)
Fuscidea recensa	I (3)
Calvitimela aglaea	I (3)
Lecidea fuscoatra	I (2-5)
Trapelia involuta	I (2-5)
Porpidia cinereoatra	I (2-4)
Ochrolechia androgyna	I (2-3)
Placopsis lambii	I (2)
Amygdalaria pelobotryon	I (2)
Porpidia striata	I (2)
Grimmia donniana	I (2)
Umbilicaria polyphylla	I (2)
Candelariella coralliza	I (2)
Carbonea vorticosa	I (2)
Rhizocarpon lecanorinum	I (2)
Pertusaria lacteal	I (2)
Ophioparma ventosum	I (1-8)
Aspicilia grisea	I (1-6)
Aspicilia caesiocinerea	I (1-6)
Immersaria athroocarpa	I (1-6)
Fuscidea cyathoides	I (1-6)
Micarea subnigrata	I (1-6)
Fuscidea lygaea	I (1-5)

Tremolechia atrata	I (1-5)
Buellia aethalea	I (1-5)
Lecidea lactea/swartzioidea	I (1-4)
Stereocaulon vesuvianum	I (1-4)
Andreaea rupestris	I (1-4)
Pertusaria coralline	I (1-4)
Racomitrium sudeticum	I (1-4)
Umbilicaria cylindrica	I (1-4)
Fuscidea kochiana	I (1-4)
Pertusaria pseudocorallina	I (1-4)
Pertusaria aspergilla	I (1-4)
Lecidea lapicida	I (1-3)
Lepraria caesioalba agg.	I (1-3)
Scoliciosporum umbrinum	I (1-3)
Micarea lignaria	I (1-2)
Porpidia macrocarpa	I (1-2)
Lecidea lithophila	I (1-2)
Cladonia diversa	I (1-2)
Rhizocarpon hochstetteri	I (1-2)
Rhizocarpon oederi	I (1-2)
Parmelia saxatilis	I (1-2)
Micarea coppinsii	I (1-2)
Micarea leprosula	I (1-2)
Rhizocarpon lavatum	I (1)
Rhizocarpon polycarpum	I (1)
Usnea flammea	I (1)
Schaereria fuscocinerea	I (1)
Pseudephebe pubescens	I (1)
Racomitrium lanuginosum	I (1)
Stereocaulon evolutum	I (1)
Kiaeria blytii	I (1)
· · · · · · · · · · · · · · · · · · ·	. ,
Carbones sp	I (1)
Carbonea sp.	I (1)
Cephaloziella spp.	I (1)
Cladonia portentosa	I (1)
Gymnocolea inflate	I (1)
Pohlia nutans	I (1)
Racomitrium heterostichum	I (1)
Cladonia subcervicornis	I (1)
Sphaerophorus globosus	I (1)
Aspicilia cinerea agg.	I (1)
Coccotrema citrinescens	I (1)
Rock	V (2-7)
Slope (degrees)	43 (0-95)
Aspect (degrees)	
Shade	None
Run off	None to slight (to
	moderate)

Drainage	(Poor to) moderate to good
Rain shelter	None
Altitude (m)	265-1060
Number of samples	48

3.3.3 SS A3 Lecanora gangaleoides-Fuscidea cyathoides community (Table 8)

Synonyms

None are known.

Constant species

Lecanora gangaleoides.

Description and ecology

Crustose lichens dominate this community; *Lecanora gangaleoides* is nearly always the most abundant species, covering 30–90% of the sample (rarely less on sparsely colonised rock faces). This species is also found in A2, but unlike most of the other species of that community, it is able to form species-poor stands on dry rocks. Various other species typical of overhangs can be present, including *Fuscidea cyathoides* (less restricted to acid nutrient-poor rocks than other common species in the genus), *Enterographa zonata* and *Opegrapha gyrocarpa*. *Lecanora rupicola* is rarely abundant (on Carn Ingli in S.W. Wales) and perhaps represents an additional nodum. *Rhizocarpon geographicum* is only occasional and at low cover.

Stands are developed on steep or slightly overhanging siliceous rock faces, which are often well lit and have slight shelter from rain; the community occurs on surfaces, which are less acidic and nutrient-poor than those occupied by B1, which can occur on similar steep faces. It has been recorded on intermediate (tonalite) and basic igneous rocks (dolerite). The community is found on cliffs and the side of boulders, and is often locally abundant, forming extensive stands. As well as unshaded rocks, it can also be found in woodland. With a slight increase in rain-shelter the community grades rapidly to stands dominated by *Opegrapha gyrocarpa* (K5).

Annex I habitats

Siliceous scree of the montane to snow levels (*Androsacetalia alpinae* and *Galeopsietalia ladani*): this community occurs occasionally on the sides of large boulders in block scree. Siliceous rocky slopes with chasmophytic vegetation: the community may occur in overhangs, but these are usually rather open and doubtfully chasmophytic habitats.

Conservation interest

The typical species of this community are widespread.

Differentiation from other communities

This community approaches A2 in species composition on more exposed rocks, and overhang communities such as K5. It is distinguished from other communities by the dominance of *Lecanora gangaleoides*; when this species is abundant in A2 others including *Acarospora fuscata*, *Miriquidica leucophaea* and *Rhizocarpon geographicum* accompany it.

Coverage and integrity

This community is reasonably well covered by samples. Although this community is defined mainly on the dominance of a single species, this dominance is a feature repeated many times at various sites.

Table 8: Floristic and environmental data for SS A3 *Lecanora gangaleoides-Fuscidea cyathoides* community

Species/Environmental factor	Constancy class (min-max cover)/ Environmental data
Lecanora gangaleoides	V (5-9)
Fuscidea cyathoides	III (1-6)
Rhizocarpon geographicum	III (1-4)
Opegrapha gyrocarpa	II (2-5)
Enterographa zonata	II (2-4)
Lecanora rupicola	I (5-8)
Porpidia tuberculosa	I (5)
Pertusaria aspergilla	I (5)
Lepraria membranacea	I (4-5)
Lepraria borealis	I (4)
Porpidia flavocruenta	I (4)
Tylothallia biformigera	I (4)
Fuscidea praeruptorum	I (2-5)
Lepraria incana	I (2-4)
Porina lectissima	I (2-4)
Lecanora soralifera	I (2)
Lecidea fuliginosa	I (2)
Candelariella coralliza	I (2)
Cynodontium bruntonii	I (2)
Hypotrachyna revoluta	I (2)
Lecanora polytropa	I (2)
Lecidea swartzioidea	I (2)
Metzgeria furcata	I (2)
Neofuscelia verruculifera	I (2)
Parmelia saxatilis	I (2)
Lecanora intricata	I (1-5)
Melanelia fuliginosa subsp. fuliginosa	I (1-4)
Acarospora fuscata	I (1-4)
Pertusaria pseudocorallina	I (1-2)
Lecanora orosthea	I (1-2)

Ophioparma ventosa	I (1)
Diploschistes scruposus	I (1)
Frullania tamarisci	I (1)
Grimmia trichophylla	I (1)
Lecidea lactea	I (1)
Lepraria rigidula	I (1)
Microlejeunea ulicina	I (1)
Miriquidica leucophaea	I (1)
Psilolechia lucida	I (1)
Ramalina subfarinacea	I (1)
Tephromela grumosa	I (1)
Rock	V (2-9)
Slope (degrees)	83 (25-100)
Aspect (degrees)	
Shade	None to moderate
Run off	Slight to moderate
Drainage	Good
Rain-shelter	(None to) Slight to moderate
Altitude (m)	40-690
Number of samples	18

3.3.4 SS B1 Fuscidea kochiana-F. intercincta community (Table 9)

Synonyms

None are known.

Constant species

Fuscidea kochiana.

Description and ecology

This is a crustose lichen community dominated by the dull grey thalli of *Fuscidea* spp., including at least 10% cover of *F. gothoburgensis*, *F. intercincta*, or *F. kochiana*. *Fuscidea cyathoides* and *F. lygaea* may be present, but are less restricted to this community. *Porpidia tuberculosa* is frequent.

Samples can be divided into two weakly separated groups:

- a) Fuscidea gothoburgensis constant, F. intercincta rare, and F. kochiana occasional; this group is perhaps more confined to overhangs than the next, so certain overhang species are sparsely present, including Fuscidea recensa and Pertusaria flavicans.
- b) *F. gothoburgensis* is rare, and of a lower cover than *F. intercincta*; this group can be found on rain-exposed surfaces.

Fuscidea intercincta and F. gothoburgensis have often been regarded as a fertile, non-sorediate and a non-fertile (in Britain) sorediate species respectively, but sorediate morphs of

F. intercincta are frequent, raising a potential difficulty of distinguishing the two species when sterile.

The community is developed on hard, acidic and very nutrient-poor rocks. Stands frequently occur on steep or slightly overhanging faces. However, it is likely that the nutrient-poor conditions of steep faces are more important than rain-shelter, as stands can sometimes be found on sloping exposed surfaces. The community can be locally abundant, dominating rock faces and block scree. At other sites the community is confined to steep faces, and sloping faces are either apparently too nutrient-rich and are occupied by A1, or too flushed and occupied by L1.

Annex I habitats

Siliceous scree of the montane to snow levels (*Androsacetalia alpinae* and *Galeopsietalia ladani*): this community is often abundant and dominant on block scree, typically on medium to coarse blocks but occasionally on blocks as small as 0.3 m long. Siliceous rocky slopes with chasmophytic vegetation: this community sometimes occurs on

Conservation interest

Amongst the frequent species of this community, *Fuscidea interincta* and *F. gothoburgensis* are Nationally Scarce. The scarce *F. austera* is Near Threatened.

Differentiation from other communities

B3 differs in the scarcity of the more ecologically demanding *Fuscidea* species (*F. gothoburgensis*, *F. intercincta* and *F. kochiana*) and the abundance of *F. lygaea*.

Coverage and integrity

This community is fairly well covered by samples.

overhanging rock faces, but these are doubtfully chasmophytic.

Table 9: Floristic and environmental data for SS B1 *Fuscidea kochiana-F. intercincta* community

Species/Environmental factor	Constancy class (min-max cover)/
	Environmental data
Fuscidea kochiana	IV (1-9)
Fuscidea cyathoides	III (2-8)
Fuscidea intercincta	III (1-9)
Fuscidea gothoburgensis	III (1-8)
Fuscidea lygaea	III (1-7)
Porpidia tuberculosa	III (1-5)
Opegrapha gyrocarpa	II (1-5)
Fuscidea recensa	II (1-5)
Pertusaria corallina	II (1-5)
Rhizocarpon geographicum	II (1-4)
Micarea lignaria	II (1-3)

Trentepohlia iolithus	I (6)
Fuscidea austere	I (5-6)
Gymnomitrion obtusum	I (5)
Haematomma ochroleucum var. porphyrium	I (5)
Porpidia flavocruenta	I (5)
Racomitrium lanuginosum	I (5)
Tylothallia biformigera	I (4-5)
Allantoparmelia alpicola	I (4)
Porpidia superba	I (4)
Lecanora gangaleoides	I (4)
Rimularia intercedens	I (4)
Acarospora nitrophila	I (3)
Ophioparma ventosum	I (3)
Pertusaria lacteal	I (2-5)
Pertusaria flavicans	I (2-5)
Micarea coppinsii	I (2-4)
Ochrolechia androgyna	I (2-4)
Coccotrema citrinescens	I (2-4)
Tephromela atra	I (2-4)
Trapelopsis flexuosa	I (2-3)
Acarospora fuscata	I (2)
Grimmia trichophylla	I (2)
Lecania baeomma	I (2)
Lepraria nivalis	I (2)
Marsupella emarginata	I (2)
Miriquidica leucophaea	I (2)
Scoliciosporum umbrinum	I (2)
Lepraria atlantica	I (2)
Andreaea rupestris	I (1-4)
Diplophyllum albicans	I (1-4)
Fuscidea praeruptorum	I (1-4)
Rhizocarpon reductum	I (1-4)
Cladonia diversa	I (1-2)
Cystocoleus ebeneus	I (1-2)
Frullania tamarisci	I (1-2)
Lecidea pycnocarpa f. sorediata	I (1-2)
Parmelia saxatilis	I (1-2)
Cladonia subcervicornis	I(1)
Diploschistes scruposus	I (1)
Amphidium mougeotii	I (1)
Arthrorhaphis citrinella	I (1)
Cladonia bellidiflora	I (1)
Cladonia macilenta	I (1)
Frullania fragilifolia	I (1)
Hypnum andoi	I (1)
Lecanora intricate	I (1)
Lecanora soralifera	I (1)
Lecidea lapicida	I (1)
	` '

Lecidea pycnocarpa f. pycnocarpa	I (1)
Lecidea swartzioidea	I (1)
Lepraria elobata	I (1)
Lepraria jackii	I (1)
Mycoblastus sanguinarius	I (1)
Pertusaria aspergilla	I (1)
Pertusaria pseudocorallina	I (1)
Pseudephebe pubescens	I (1)
Racomitrium ellipticum	I (1)
Racomitrium sudeticum	I (1)
Stereocaulon vesuvianum	I (1)
Tremolechia atrata	I (1)
Lepraria borealis	I (1)
Porpidia rugosa	I (1)
Rhizocarpon lavatum	I (1)
Rock	V (2-6)
Alchemilla alpina	I (4)
Agrostis vinealis	I (2)
Thymus polytrichus	I (2)
Viola riviniana	I (2)
Slope (degrees)	84 (10-125)
Aspect (degrees)	
Shade	None to Ssight (to
	moderate)
Run off	None to slight
Drainage	(Poor to) moderate to good
Rain shelter	None to moderate
Altitude (m)	340-980
Number of samples	39

3.4.5 SS B2 Fuscidea praeruptorum-F. cyathoides community (Table 10)

Synonyms

None are known.

Constant species

Fuscidea cyathoides and F. praeruptorum.

Description and ecology

Crustose lichens dominate this community, principally the dull brownish *Fuscidea* praeruptorum, sometimes accompanied by *Fuscidea* cyathoides and *Micarea* lignaria.

This community is developed on gently sloping and rain-exposed, to slightly overhanging faces of Millstone Grit, and is recorded only from Leeks Moors in the Peak District. It is a species-poor community developed on rocks, which have experienced a long period of atmospheric pollution, but where there has probably been some amelioration of pollution in

recent decades. Here it was widespread and frequent enough to be worthy of description, but it is unlikely to be found on natural rock faces in areas of relatively low pollution. Stands often have the appearance of bare rock from a short distance. The community can grow close to *Acarospora*-dominated stands (D3) on gently sloping surfaces, and close to stands with *Lecanora gangaleoides* (A3) on steep faces.

Annex I habitats

The community was not found to be associated with any Annex I habitats.

Conservation interest

The typical species of this community are widespread.

Differentiation from other communities

This community is distinguished by the abundance of *Fuscidea praeruptorum* associated with few other species.

Coverage and integrity

This community is reasonably well covered by samples and is based largely on the abundance of one species at a site where lichen communities generally are much simplified and modified by pollution; it could represent a transient pioneer community.

Table 10: Floristic and environmental data for SS B2 *Fuscidea praeruptorum-F. cyathoides* community

Species/Environmental factor	Constancy class (min-max cover)/ Environmental data
Fuscidea praeruptorum	V (5-8)
Fuscidea cyathoides	IV (1-7)
Micarea lignaria var. lignaria	III (2-5)
Lepraria caesioalba	III (2-4)
Arctoparmelia incurva	II (1-2)
Lecanora gangaleoides	I (4)
Trentepohlia spp. (short constricted filaments)	I (4)
Acarospora fuscata	I (2)
Rhizocarpon geographicum	I (1)
Placynthiella icmalea	I (1)
Cladonia polydactyla	I (1)
Rock	V (4-8)
Slope (degrees)	74 (20-100)
Aspect (degrees)	
Shade	None (to slight)
Run off	Slight to moderate
Drainage	(Moderate to) good

Rain-shelter	None (to slight)
Altitude (m)	
Number of samples	8

3.3.6 SS B3 Fuscidea lygaea-Porpidia tuberculosa community (Table 11)

Synonyms

Umbilicarietum cylindricae (Frey) Frey "nodum 1"p.p. (James et al, 1977).

Constant species

Fuscidea lygaea and Porpidia tuberculosa.

Description and ecology

Crustose lichens dominate this community, particularly *Fuscidea lygaea*, often also with *Fuscidea cyathoides* and *Porpidia tuberculosa*. The community shows a gradation from stands with *Fuscidea lygaea* and sometimes with *Porpidia tuberculosa* and *Tremolechia atrata*, to stands where *F. cyathoides* is more abundant than *F. lygaea* and where *F. lygaea* may be absent. *Fuscidea cyathoides* as a species seems more abundant at higher levels of nutrients and pH than *F. lygaea*.

Stands occur in nutrient-poor situations on gently sloping to vertical unshaded rocks, which are not or scarcely sheltered from, rain. The more ecologically exacting species of *Fuscidea* of B1 are scarce or absent. At the more acid pole of B3, stands can grade into A1, and represent places where nutrient supply apparently becomes too weak to support A1, for instance on the steep side of a boulder which supports A1 on its upper surface.

On well-drained surfaces on the summit of Bow Fell (Lake District) and doubtless in many other places, B3 is frequent as stands of inconspicuous dull grey *F. lygaea* with much bare rock, the rock looking bare from a few metres distance. Stands with abundant *F. cyathoides* are sometimes equivalent to a nutrient-poor extreme of A2. Stands of B3 can give way to *Opegrapha gyrocarpa* (K5) as rain-shelter increases. Stands of B3 occur on bedrock and on boulders, and much less frequently on stones in semi-stable scree; on the summit of Cadair Idris scree with stones 6–15 cm long were sometimes observed to carry this species-poor community, but screes of this type at other sites, and other parts of this site, were more likely to carry D1 or E1.

Annex I habitats

Siliceous scree of the montane to snow levels (*Androsacetalia alpinae* and *Galeopsietalia ladani*): this community is frequent on medium to large blocks in scree, while it occurs only rarely on fine scree.

Conservation interest

The typical species of this community are widespread.

Differentiation from other communities

See under A1.

Coverage and integrity

This community is fairly well covered by samples.

Table 11: Floristic and environmental data for SS B3*Fuscidea lygaea-Porpidia tuberculos*a community

Species/Environmental factor	Constancy class (min-max cover)/ Environmental data
Fuscidea lygaea	IV (5-10)
Porpidia tuberculosa	IV (1-8)
Fuscidea cyathoides	III (2-8)
Miriquidica leucophaea	II (1-5)
Tremolechia atrata	II (1-5)
Rhizocarpon geographicum	II (1-3)
Micarea lignaria	II (1-2)
Stereocaulon vesuvianum	II (1-2)
Lecanora soralifera	I (5)
Fuscidea praeruptorum	I (4)
Porpidia irrigua	I (4)
Rhizocarpon lavatum	I (4)
Opegrapha gyrocarpa	I (3-5)
Acarospora fuscata	I (2-5)
Micarea subnigrata	I (2-4)
Andreaea rupestris	I (2)
Cladonia subcervicornis	I (2)
Diplophyllum albicans	I (2)
Lecidea fuliginosa	I (2)
Lepraria borealis	I (2)
Melanelia fuliginosa subsp. fuliginosa	I (2)
Micarea coppinsii	I (2)
Ophioparma ventosa	I (2)
Porpidia contraponenda	I (2)
Racomitrium lanuginosum	I (2)
Fuscidea kochiana	I (1-4)
Pertusaria pseudocorallina	I (1-4)
Tephromela atra	I (1-4)
Lecanora intricate	I (1-3)
Lecanora gangaleoides	I (1-3)
Rhizocarpon reductum	I (1-2)
Parmelia omphalodes	I (1-2)
Porpidia cinereoatra	I (1-2)
Immersaria athroocarpa	I (1-2)
Lecidea pycnocarpa f. sorediata	I (1-2)
Rhizocarpon oederi	I (1-2)

Lecanora polytropa	I (1)
Gymnomitrion crenulatum	I (1)
Racomitrium sudeticum	I (1)
Candelariella coralliza	I (1)
Clauzadeana macula	I (1)
Gymnomitrion obtusum	I (1)
Micarea leprosula	I (1)
Pertusaria albescens	I (1)
Porpidia flavocruenta	I (1)
Porpidia macrocarpa	I (1)
Usnea flammea	I (1)
Rock	V (2-8)
Slope (degrees)	58 (15-100)
Aspect (degrees)	
Shade	None
Run off	None to slight
Drainage	Good
Rain-shelter	None to slight
Altitude (m)	220-950
Number of samples	28

3.3.7 SS C1 Pertusaria corallina-P. pseudocorallina community (Table 12)

Synonyms

Pertusarietum corallinae Frey p.p. (James et al, 1977).

Constant species

Pertusaria corallina and Porpidia tuberculosa.

Description and ecology

Crustose lichens dominate this community with samples including at least one of *Pertusaria aspergilla*, *P. corallina*, *P. lactea* or *P. pseudocorallina*. Particularly, *P. corallina* can be a conspicuous species, the thalli giving a white-speckled appearance to basic cliffs, in contrast to more acidic rock-types nearby.

This community develops on unshaded, well-drained rocks of relatively high base-status, such as andesite, basalt, basic tuff, dolerite and tonalite. The community can occur on gently sloping surfaces, especially in drier regions, but it is frequently restricted to steep or overhanging faces, which provide relatively dry conditions. Some stands have been seen to be dry following several hours of rain. The community can develop on any stable surface, including cliffs and outcrops, boulders and on small blocks 0.3–0.6 m long. The community can occur adjacent to several others; it grades readily into A2 and E1, and flushing can result in its replacement by L1 or M4 with no other obvious change in conditions.

Stands where the principal *Pertusaria* species is *P. lactea* tend to be developed on damp faces; these can be distinguished as a sub-community SS C1b.

Sub-community SS C1a: preferential species include *Pertusaria corallina*, *Miriquidica leucophaea* and (in small quantities) *Parmelia saxatilis* and *Rhizocarpon geographicum*.

Sub-community SS C1b: preferential species include *Pertusaria lactea*, *Opegrapha gyrocarpa* and *Fuscidea recensa*.

Annex I habitats

Siliceous scree of the montane to snow levels (*Androsacetalia alpinae* and *Galeopsietalia ladani*): sub-community SS C1a is frequent in block scree while sub-community SS C1b can occur on very large blocks

Conservation interest

The typical species of this community are widespread.

Differentiation from other communities

This community can grade rapidly into others, and isolated, sometimes large, thalli of *Pertusaria* spp. sometimes appear to be placed within a different community, making the selection of homogeneous stands difficult. A2 is distinguished by *Pertusaria* spp. occurring at no more than 10% cover. Preferential species for A2 include *Tephromela atra*, *Lecanora polytropa*, *L. soralifera* and *Rhizocarpon geographicum*. *Opegrapha gyrocarpa* is preferential to C1b, although it is often an incidental species resulting from the frequent occurrence of C1 on steep faces. On wetter faces, which support bryophytes and algal colonies, the margins of *P. corallina* thalli often have an eroded appearance

Coverage and integrity

There is a reasonable cover of samples for this community. The limits between this community and others such as A2 and E1 are not easy to define, but pale stands of *Pertusaria* are often distinctive in the field and appear to represent a good nodum.

Table 12: Floristic and environmental data for SS C1 *Pertusaria corallina-P. pseudocorallina* community and sub-communities

Species/Environmental factor	Constancy class data	(min-max cover)	/Environmental
	Sub- community SS C1b	Sub- community SS C1a	Community SS C1
Pertusaria corallina	II (5-6)	V (1-8)	IV (1-8)
Porpidia tuberculosa	IV (2-7)	IV (1-7)	IV (1-7)
Pertusaria pseudocorallina	I (2-4)	IV (1-8)	III (1-8)
Pertusaria lactea	V (5-8)	I (1-5)	II (1-8)
Opegrapha gyrocarpa	I (1-5)	I (1-5)	II (1-5)
Andreaea rupestris	I (1)	II (1-5)	II (1-5)
Miriquidica leucophaea		III (1-5)	II (1-5)

Doutus qui a suu qua		I (7)	I (7)
Pertusaria amara		I (7)	I (7)
Haematomma ochroleucum	T (5)	I (6)	I (6)
Pertusaria excludens	I (5)	T (5)	I (5)
Fuscidea austera		I (5)	I (5)
Schaereria cinereorufa		I (5)	I (5)
Tylothallia biformigera	T (5)	I (5)	I (5)
Pertusaria flavicans	I (5)	I (4-7)	I (4-7)
Lecanora gangaleoides		I (4-5)	I (4-5)
Lecidea fuscoatra	~	I (4-5)	I (4-5)
Lecidella scabra	I (4)		I (4)
Calvitimela aglaea		I (4)	I (4)
Ephebe lanata		I (4)	I (4)
Gymnomitrion obtusum		I (4)	I (4)
Lecidea swartzioidea		I (4)	I (4)
Pertusaria albescens		I (4)	I (4)
Porina lectissima		I (4)	I (4)
Ropalospora lugubris		I (4)	I (4)
(sorediate)			
Tephromela pertusarioides		I (4)	I (4)
Tremolechia atrata		I (4)	I (4)
Fuscidea gothoburgensis		I (3-5)	I (3-5)
Racomitrium heterostichum		I (3-4)	I (3-4)
Rimularia furvella		I (3)	I (3)
Stereocaulon leucophaeopsis		I (2-6)	I (2-6)
Porpidia cinereoatra	I (5)	I (2-5)	I (2-5)
Cladonia subcervicornis	I (2)	I (2-4)	I (2-4)
<i>Melanelia fuliginosa</i> subsp.		I (2-4)	I (2-4)
fuliginosa			
Aspicilia grisea		I (2-4)	I (2-4)
Frullania fragilifolia	I (2)		I (2)
Micarea coppinsii		I (2)	I (2)
Trapeliopsis flexuosa?		I (2)	I (2)
Andreaea rothii ssp. rothii		I (2)	I (2)
Lecanora orosthea		I (2)	I (2)
Lepraria incana		I (2)	I (2)
Trapelia coarctata		I (2)	I (2)
Amphidium mougeotii		I (2)	I (2)
Arthrorhaphis citrinella		I (2)	I (2)
Campylopus atrovirens		I (2)	I (2)
Gymnomitrion crenulatum		I (2)	I (2)
Lecidea phaeops		I (2)	I (2)
Micarea leprosula		I (2)	I (2)
Porina mammillosa/sudetica		I (2)	I (2)
Racomitrium ellipticum		I (2)	I (2)
Trapeliopsis granulosa		I (2)	I (2)
Pertusaria aspergilla	I (5)	I (1-7)	I (1-7)
Fuscidea cyathoides	1(3)	I (1-6)	I (1-6)
Ophioparma ventosa		I (1-6)	I (1-6)
орторити четози		1 (1-0)	1 (1-0)

Ritzocarpon lavatum	Porpidia macrocarpa		I (1-6)	I (1-6)
Coccotrema citrinescens I (1-5) I (1-5) Fuscidea recensa I (1-2) I (2-5) I (1-5) Fuscidea recensa I (1-2) I (2-5) I (1-5) Lecanora intricate I (1-5) I (1-5) I (1-5) Micarea subnigrata I (1-5) I (1-5) I (1-5) Lecidea pycnocarpa f. I (1-5) I (1-5) Sorediata Enterographa zonata I (4) I (1) I (1-4) Fuscidea lysgaea I (2-4) I (1-4) I (1-4) Fuscidea lysgaea I (2-4) I (1-4) I (1-4) Fuscidea praceruptorum I (1) I (1-4) I (1-4) Fuscidea praceruptorum I (1) I (1-4) I (1-4) Fuscidea praceruptorum I (1) I (1-4) I (1-4) Parmelia saxatilis II (1-1) I (1-4) I (1-4) Parmelia saxatilis II (1-1) I (1-4) I (1-4) Rhizocarpon geographicum I (1-1) I (1-4) I (1-4) Ochrolechia androgyna I (1-4) I (1-4)		I (1-5)		
Fuscidea recensa			1 (1-2)	
Lecanora intricate		` ,	I (2.5)	
Stereocaulon vesuvianum		1 (1-2)	1	
Micarea subnigrata				` ′
Lecidea pycnocarpa f. Sorediata				
Sorediata Solution I (1-5) I (1-5) I (1-5) I (1-4)				
Interographa zonata			1 (1-3)	1 (1-3)
Porpidia rugosa			I (1.5)	I (1.5)
Tuscidea lygaea		I (4)	1	
Trapelia placodioides		· · · · · · · · · · · · · · · · · · ·	` '	\ /
Racomitrium sudeticum I (1) I (1-4) I (1-4) Fuscidea praeruptorum I (1) I (1-4) I (1-4) Parmelia saxatilis II (1-4) I (1-4) I (1-4) Rhizocarpon geographicum I (1-4) I (1-4) I (1-4) Ochrolechia androgyna I (1-4) I (1-4) I (1-4) Rhizocarpon reductum I (1-4) I (1-4) I (1-4) Diplophyllum albicans I (1-4) I (1-4) I (1-4) Protoparmelia badia I (1-3) I (1-3) I (1-3) Ramalina subfarinacea I (1-3) I (1-3) I (1-3) Ramalina subfarinacea I (1-2) I (1-2) I (1-2) Lepraria eburnea I (2) I (1-2) I (1-2) Cystocoleus ebeneus I (1-2)			` /	
Fuscidea praeruptorum I (1) I (1-4) I (1-4) Parmelia saxatilis II (1-4) I (1-4) Rhizocarpon geographicum I (1-4) I (1-4) Ochrolechia androgyna I (1-4) I (1-4) Rhizocarpon reductum I (1-4) I (1-4) Diplophyllum albicans I (1-4) I (1-4) Porpidia melinodes I (1-4) I (1-4) Protoparmelia badia I (1-4) I (1-4) Ionaspis lacustris I (1-3) I (1) Ramalina subfarinacea I (1-3) I (1-3) Trapelia involuta I (1-3) I (1-3) Lepraria eburnea I (2) I (1-2) Lepraria atlantica I (1-2) I (1-2) Lepraria atlantica I (1-2) I (1-2) Vestocoleus ebeneus I (1-2) I (1-2) Scoliciosporum umbrinum I (1) I (2) I (1-2) I (1-2) I (1-2) Micarea lignaria II (1-2) I (1-2) Immersaria arthroocarpa I (1-2) I (1-2)		` '	` '	` ′
Parmelia saxatilis II (1-4) I (1-4) Rhizocarpon geographicum I (1-4) I (1-4) Ochrolechia androgyna I (1-4) I (1-4) Rhizocarpon reductum I (1-4) I (1-4) Diplophyllum albicans I (1-4) I (1-4) Porpidia melinodes I (1-4) I (1-4) Protoparmelia badia I (1-3) I (1-4) I (1-4) I (1-4) I (1-4) Inaspis lacustris I (1-3) I (1) Ramalina subfarinacea I (1-3) I (1-3) Trapelia involuta I (1-3) I (1-3) Lepraria eburnea I (2) I (1) I (1-2) Lepraria atlantica I (1-2) I (1-2) I (1-2) Cystocoleus ebeneus I (1-2) I (1-2) I (1-2) Scoliciosporum umbrinum I (1) I (2) I (1-2) Micarea lignaria II (1-2) I (1-2) Immersaria arthroocarpa I (1-2) I (1-2) Lepraria caesioalba I (1-2) I (1-2) Lepraria borealis				` ′
Rhizocarpon geographicum		1(1)	1	
Ochrolechia androgyna I (1-4) I (1-4) Rhizocarpon reductum I (1-4) I (1-4) Diplophyllum albicans I (1-4) I (1-4) Porpidia melinodes I (1-4) I (1-4) Protoparmelia badia I (1-3) I (1-4) Ionaspis lacustris I (1-3) I (1) I (1-3) Ramalina subfarinacea I (1-3) I (1-3) I (1-3) Trapelia involuta I (1-3) I (1-3) I (1-3) Lepraria eburnea I (2) I (1) I (1-2) Lepraria eburnea I (2) I (1-2) I (1-2) Lepraria atlantica I (1-2) I (1-2) I (1-2) Cystocoleus ebeneus I (1-2) I (1-2) I (1-2) Scoliciosporum umbrinum I (1) I (2) I (1-2) Micarea lignaria II (1-2) I (1-2) Immersaria arthroocarpa I (1-2) I (1-2) Lepraria caesioalba I (1-2) I (1-2) Usnea flammea I (1-2) I (1-2) Lecanora polytropa I			` ′	` /
Rhizocarpon reductum I (1-4) I (1-4) Diplophyllum albicans I (1-4) I (1-4) Porpidia melinodes I (1-4) I (1-4) Protoparmelia badia I (1-3) I (1-4) Ionaspis lacustris I (1-3) I (1-3) Ramalina subfarinacea I (1-3) I (1-3) Trapelia involuta I (1-3) I (1-3) Lepraria eburnea I (2) I (1) I (1-2) Lepraria eburnea I (1-2) I (1-2) I (1-2) Lepraria eburnea I (1-2) I (1-2) I (1-2) Lepraria eburnea I (1-2) I (1-2) I (1-2) Cystocoleus ebeneus I (1-2) I (1-2) I (1-2) Scoliciosporum umbrinum I (1) I (2) I (1-2) Micarea lignaria II (1-2) I (1-2) I (1-2) Micarea lignaria II (1-2) I (1-2) I (1-2) Lepraria caesioalba I (1-2) I (1-2) I (1-2) Usnea flammea I (1-2) I (1-2) I (1-2)			` /	` '
Diplophyllum albicans I (1-4) I (1-4) Porpidia melinodes I (1-4) I (1-4) Protoparmelia badia I (1-3) I (1-4) I (1-3) I (1-3) I (1-3) Ramalina subfarinacea I (1-3) I (1-3) Trapelia involuta I (1-3) I (1-3) Lepraria eburnea I (2) I (1) I (1-2) Lepraria eburnea I (1-2) I (1-2) I (1-2) Lepraria eburnea I (1-2) I (1-2) I (1-2) Cystocoleus ebeneus I (1-2) I (1-2) I (1-2) Scoliciosporum umbrinum I (1) I (2) I (1-2) Micarea lignaria II (1-2) I (1-2) I (1-2) Immersaria arthroocarpa I (1-2) I (1-2) I (1-2) Lepraria caesioalba I (1-2) I (1-2) I (1-2) Usnea flammea I (1-2) I (1-2) I (1-2) Lecanora polytropa I (1-2) I (1-2) I (1-2) Lecanora soralifera I (1-2) I (1-2) I (1-2) </td <td></td> <td></td> <td>` '</td> <td>1 /</td>			` '	1 /
Porpidia melinodes				
Protoparmelia badia I (1-4) I (1-4) Ionaspis lacustris I (1-3) I (1) I (1-3) Ramalina subfarinacea I (1-3) I (1-3) I (1-3) Trapelia involuta I (1-2) I (1-3) I (1-3) Lepraria eburnea I (2) I (1) I (1-2) Lepraria eburnea I (1-2) I (1-2) I (1-2) Lepraria atlantica I (1-2) I (1-2) I (1-2) Cystocoleus ebeneus I (1-2) I (1-2) I (1-2) Scoliciosporum umbrinum I (1) I (2) I (1-2) Micarea lignaria II (1) I (1-2) I (1-2) Immersaria arthroocarpa I (1-2) I (1-2) I (1-2) Lepraria caesioalba I (1-2) I (1-2) I (1-2) Usnea flammea I (1-2) I (1-2) I (1-2) Lepraria caesioalba I (1-2) I (1-2) I (1-2) Lepraria caesioalba I (1-2) I (1-2) I (1-2) Lepraria caesioalba I (1-2) I (1-2) I (1-2)				
Ionaspis lacustris I (1-3) I (1) I (1-3) Ramalina subfarinacea I (1-3) I (1-3) Trapelia involuta I (1-3) I (1-3) Lepraria eburnea I (2) I (1) I (1-2) Lepraria atlantica I (1-2) I (1-2) I (1-2) Cystocoleus ebeneus I (1-2) I (1-2) I (1-2) Scoliciosporum umbrinum I (1) I (2) I (1-2) Micarea lignaria II (1-2) I (1-2) I (1-2) Immersaria arthroocarpa I (1-2) I (1-2) I (1-2) Lepraria caesioalba I (1-2) I (1-2) I (1-2) Usnea flammea I (1-2) I (1-2) I (1-2) Usnea flammea I (1-2) I (1-2) I (1-2) Lecanora polytropa I (1-2) I (1-2) I (1-2) Lepraria borealis I (1-2) I (1-2) I (1-2) Cladonia diversa I (1-2) I (1-2) I (1-2) Lecanora soralifera I (1-2) I (1-2) I (1-2) Cand	•		` '	` ′
Ramalina subfarinacea I (1-3) I (1-3) Trapelia involuta I (1-3) I (1-3) Lepraria eburnea I (2) I (1) I (1-2) Lepraria atlantica I (1-2) I (1-2) I (1-2) Cystocoleus ebeneus I (1-2) I (1-2) I (1-2) Scoliciosporum umbrinum I (1) I (2) I (1-2) Micarea lignaria II (1-2) I (1-2) I (1-2) Immersaria arthroocarpa I (1-2) I (1-2) I (1-2) Lepraria caesioalba I (1-2) I (1-2) I (1-2) Usnea flammea I (1-2) I (1-2) I (1-2) Lecanora polytropa I (1-2) I (1-2) I (1-2) Lecanora borealis I (1-2) I (1-2) I (1-2) Cladonia diversa I (1-2) I (1-2) I (1-2) Lecanora soralifera I (1-2) I (1-2) I (1-2) Candelariella coralliza I (1-2) I (1-2) I (1-2) Rhizocarpon oederi I (1) I (1) I (1) <t< td=""><td>1</td><td></td><td>` ′</td><td></td></t<>	1		` ′	
Trapelia involuta I (1-3) I (1-3) Lepraria eburnea I (2) I (1) I (1-2) Lepraria atlantica I (1-2) I (1-2) I (1-2) Cystocoleus ebeneus I (1-2) I (1-2) I (1-2) Scoliciosporum umbrinum I (1) I (2) I (1-2) Micarea lignaria II (1-2) I (1-2) I (1-2) Immersaria arthroocarpa I (1-2) I (1-2) I (1-2) Lepraria caesioalba I (1-2) I (1-2) I (1-2) Usnea flammea I (1-2) I (1-2) I (1-2) Lecanora polytropa I (1-2) I (1-2) I (1-2) Lepraria borealis I (1-2) I (1-2) I (1-2) Cladonia diversa I (1-2) I (1-2) I (1-2) Lecanora soralifera I (1-2) I (1-2) I (1-2) Candelariella coralliza I (1-2) I (1-2) I (1-2) Racomitrium fasciculare I (1-2) I (1-2) I (1-2) Rhizocarpon oederi I (1) I (1) I (1)		I (1-3)		
Lepraria eburnea I (2) I (1) I (1-2) Lepraria atlantica I (1-2) I (1-2) I (1-2) Cystocoleus ebeneus I (1-2) I (1-2) I (1-2) Scoliciosporum umbrinum I (1) I (2) I (1-2) Micarea lignaria II (1-2) I (1-2) I (1-2) Immersaria arthroocarpa I (1-2) I (1-2) I (1-2) Lepraria caesioalba I (1-2) I (1-2) I (1-2) Usnea flammea I (1-2) I (1-2) I (1-2) Lecanora flammea I (1-2) I (1-2) I (1-2) Lecanora polytropa I (1-2) I (1-2) I (1-2) Lepraria borealis I (1-2) I (1-2) I (1-2) Cladonia diversa I (1-2) I (1-2) I (1-2) Lecanora soralifera I (1-2) I (1-2) I (1-2) Candelariella coralliza I (1-2) I (1-2) I (1-2) Rhizocarpon oederi I (1-2) I (1-2) I (1-2) Acarospora smaragdula I (1) I (1)			` ′	` ′
Lepraria atlantica I (1-2) I (1-2) I (1-2) Cystocoleus ebeneus I (1-2) I (1-2) I (1-2) Scoliciosporum umbrinum I (1) I (2) I (1-2) Micarea lignaria II (1-2) I (1-2) I (1-2) Immersaria arthroocarpa I (1-2) I (1-2) I (1-2) Lepraria caesioalba I (1-2) I (1-2) I (1-2) Usnea flammea I (1-2) I (1-2) I (1-2) Lecanora polytropa I (1-2) I (1-2) I (1-2) Lepraria borealis I (1-2) I (1-2) I (1-2) Cladonia diversa I (1-2) I (1-2) I (1-2) Lecanora soralifera I (1-2) I (1-2) I (1-2) Candelariella coralliza I (1-2) I (1-2) I (1-2) Racomitrium fasciculare I (1-2) I (1-2) I (1-2) Rhizocarpon oederi I (1) I (1) I (1) Acarospora smaragdula I (1) I (1) Frullania tamarisci I (1) I (1)	_			
Cystocoleus ebeneus I (1-2) I (1-2) Scoliciosporum umbrinum I (1) I (2) I (1-2) Micarea lignaria II (1-2) I (1-2) I (1-2) Immersaria arthroocarpa I (1-2) I (1-2) I (1-2) Lepraria caesioalba I (1-2) I (1-2) I (1-2) Usnea flammea I (1-2) I (1-2) I (1-2) Lecanora polytropa I (1-2) I (1-2) I (1-2) Lepraria borealis I (1-2) I (1-2) I (1-2) Cladonia diversa I (1-2) I (1-2) I (1-2) Lecanora soralifera I (1-2) I (1-2) I (1-2) Candelariella coralliza I (1-2) I (1-2) I (1-2) Racomitrium fasciculare I (1-2) I (1-2) I (1-2) Rhizocarpon oederi I (1) I (1) I (1) Acarospora smaragdula I (1) I (1) I (1) Archica carea/grisea I (1) I (1) I (1) Frullania tamarisci I (1) I (1) I (1) <td></td> <td></td> <td></td> <td></td>				
Scoliciosporum umbrinum I (1) I (2) I (1-2) Micarea lignaria II (1-2) I (1-2) Immersaria arthroocarpa I (1-2) I (1-2) Lepraria caesioalba I (1-2) I (1-2) Usnea flammea I (1-2) I (1-2) Lecanora polytropa I (1-2) I (1-2) Lepraria borealis I (1-2) I (1-2) Cladonia diversa I (1-2) I (1-2) Lecanora soralifera I (1-2) I (1-2) Candelariella coralliza I (1-2) I (1-2) Racomitrium fasciculare I (1-2) I (1-2) Rhizocarpon oederi I (1-2) I (1-2) Acarospora smaragdula I (1) I (1) Aracospora smaragdula I (1) I (1) Frullania tamarisci I (1) I (1) Grimmia torquata I (1) I (1) Rhizocarpon hochstetteri I (1) I (1) Parmelia omphalodes I (1) I (1) Andreaea alpina I (1) I (1)		` '	I (1-2)	
Micarea lignaria II (1-2) I (1-2) Immersaria arthroocarpa I (1-2) I (1-2) Lepraria caesioalba I (1-2) I (1-2) Usnea flammea I (1-2) I (1-2) Lecanora polytropa I (1-2) I (1-2) Lepraria borealis I (1-2) I (1-2) Cladonia diversa I (1-2) I (1-2) Lecanora soralifera I (1-2) I (1-2) Candelariella coralliza I (1-2) I (1-2) Racomitrium fasciculare I (1-2) I (1-2) Rhizocarpon oederi I (1-2) I (1-2) Acarospora smaragdula I (1) I (1) Aspicilia cinerea/grisea I (1) I (1) Frullania tamarisci I (1) I (1) Grimmia torquata I (1) I (1) Rhizocarpon hochstetteri I (1) I (1) Parmelia omphalodes I (1) I (1) Andreaea alpina I (1) I (1)				` ′
Immersaria arthroocarpa I (1-2) I (1-2) Lepraria caesioalba I (1-2) I (1-2) Usnea flammea I (1-2) I (1-2) Lecanora polytropa I (1-2) I (1-2) Lepraria borealis I (1-2) I (1-2) Cladonia diversa I (1-2) I (1-2) Lecanora soralifera I (1-2) I (1-2) Candelariella coralliza I (1-2) I (1-2) Racomitrium fasciculare I (1-2) I (1-2) Rhizocarpon oederi I (1) I (1-2) Acarospora smaragdula I (1) I (1) Aspicilia cinerea/grisea I (1) I (1) Frullania tamarisci I (1) I (1) Grimmia torquata I (1) I (1) Rhizocarpon hochstetteri I (1) I (1) Parmelia omphalodes I (1) I (1) Andreaea alpina I (1) I (1)		I (1)	` '	
Lepraria caesioalba I (1-2) I (1-2) Usnea flammea I (1-2) I (1-2) Lecanora polytropa I (1-2) I (1-2) Lepraria borealis I (1-2) I (1-2) Cladonia diversa I (1-2) I (1-2) Lecanora soralifera I (1-2) I (1-2) Candelariella coralliza I (1-2) I (1-2) Racomitrium fasciculare I (1-2) I (1-2) Rhizocarpon oederi I (1-2) I (1-2) Acarospora smaragdula I (1) I (1) Aspicilia cinerea/grisea I (1) I (1) Frullania tamarisci I (1) I (1) Grimmia torquata I (1) I (1) Rhizocarpon hochstetteri I (1) I (1) Parmelia omphalodes I (1) I (1) Andreaea alpina I (1) I (1)			` '	
Usnea flammea I (1-2) I (1-2) Lecanora polytropa I (1-2) I (1-2) Lepraria borealis I (1-2) I (1-2) Cladonia diversa I (1-2) I (1-2) Lecanora soralifera I (1-2) I (1-2) Candelariella coralliza I (1-2) I (1-2) Racomitrium fasciculare I (1-2) I (1-2) Rhizocarpon oederi I (1-2) I (1-2) Acarospora smaragdula I (1) I (1) Aspicilia cinerea/grisea I (1) I (1) Frullania tamarisci I (1) I (1) Grimmia torquata I (1) I (1) Rhizocarpon hochstetteri I (1) I (1) Parmelia omphalodes I (1) I (1) Andreaea alpina I (1) I (1)				· ,
Lecanora polytropaI (1-2)I (1-2)Lepraria borealisI (1-2)I (1-2)Cladonia diversaI (1-2)I (1-2)Lecanora soraliferaI (1-2)I (1-2)Candelariella corallizaI (1-2)I (1-2)Racomitrium fasciculareI (1-2)I (1-2)Rhizocarpon oederiI (1)I (1-2)Acarospora smaragdulaI (1)I (1)Aspicilia cinerea/griseaI (1)I (1)Frullania tamarisciI (1)I (1)Grimmia torquataI (1)I (1)Rhizocarpon hochstetteriI (1)I (1)Parmelia omphalodesI (1)I (1)Andreaea alpinaI (1)I (1)	•			
Lepraria borealisI (1-2)I (1-2)Cladonia diversaI (1-2)I (1-2)Lecanora soraliferaI (1-2)I (1-2)Candelariella corallizaI (1-2)I (1-2)Racomitrium fasciculareI (1-2)I (1-2)Rhizocarpon oederiI (1-2)I (1-2)Acarospora smaragdulaI (1)I (1)Aspicilia cinerea/griseaI (1)I (1)Frullania tamarisciI (1)I (1)Grimmia torquataI (1)I (1)Rhizocarpon hochstetteriI (1)I (1)Parmelia omphalodesI (1)I (1)Andreaea alpinaI (1)I (1)	Usnea flammea		` /	I (1-2)
Cladonia diversaI (1-2)I (1-2)Lecanora soraliferaI (1-2)I (1-2)Candelariella corallizaI (1-2)I (1-2)Racomitrium fasciculareI (1-2)I (1-2)Rhizocarpon oederiI (1)I (1-2)Acarospora smaragdulaI (1)I (1)Aspicilia cinerea/griseaI (1)I (1)Frullania tamarisciI (1)I (1)Grimmia torquataI (1)I (1)Rhizocarpon hochstetteriI (1)I (1)Parmelia omphalodesI (1)I (1)Andreaea alpinaI (1)I (1)	Lecanora polytropa		I (1-2)	I (1-2)
Lecanora soraliferaI (1-2)I (1-2)Candelariella corallizaI (1-2)I (1-2)Racomitrium fasciculareI (1-2)I (1-2)Rhizocarpon oederiI (1)I (1-2)Acarospora smaragdulaI (1)I (1)Aspicilia cinerea/griseaI (1)I (1)Frullania tamarisciI (1)I (1)Grimmia torquataI (1)I (1)Rhizocarpon hochstetteriI (1)I (1)Parmelia omphalodesI (1)I (1)Andreaea alpinaI (1)I (1)	Lepraria borealis		I (1-2)	
Candelariella corallizaI (1-2)I (1-2)Racomitrium fasciculareI (1-2)I (1-2)Rhizocarpon oederiI (1)I (1-2)Acarospora smaragdulaI (1)I (1)Aspicilia cinerea/griseaI (1)I (1)Frullania tamarisciI (1)I (1)Grimmia torquataI (1)I (1)Rhizocarpon hochstetteriI (1)I (1)Parmelia omphalodesI (1)I (1)Andreaea alpinaI (1)I (1)			I (1-2)	I (1-2)
Racomitrium fasciculareI (1-2)I (1-2)Rhizocarpon oederiI (1)I (1-2)Acarospora smaragdulaI (1)I (1)Aspicilia cinerea/griseaI (1)I (1)Frullania tamarisciI (1)I (1)Grimmia torquataI (1)I (1)Rhizocarpon hochstetteriI (1)I (1)Parmelia omphalodesI (1)I (1)Andreaea alpinaI (1)I (1)	Lecanora soralifera		I (1-2)	I (1-2)
Rhizocarpon oederiI (1-2)I (1-2)Acarospora smaragdulaI (1)I (1)Aspicilia cinerea/griseaI (1)I (1)Frullania tamarisciI (1)I (1)Grimmia torquataI (1)I (1)Rhizocarpon hochstetteriI (1)I (1)Parmelia omphalodesI (1)I (1)Andreaea alpinaI (1)I (1)	Candelariella coralliza		I (1-2)	I (1-2)
Acarospora smaragdulaI (1)I (1)Aspicilia cinerea/griseaI (1)I (1)Frullania tamarisciI (1)I (1)Grimmia torquataI (1)I (1)Rhizocarpon hochstetteriI (1)I (1)Parmelia omphalodesI (1)I (1)Andreaea alpinaI (1)I (1)	Racomitrium fasciculare		I (1-2)	I (1-2)
Aspicilia cinerea/griseaI (1)I (1)Frullania tamarisciI (1)I (1)Grimmia torquataI (1)I (1)Rhizocarpon hochstetteriI (1)I (1)Parmelia omphalodesI (1)I (1)Andreaea alpinaI (1)I (1)	Rhizocarpon oederi		I (1-2)	I (1-2)
Frullania tamarisciI (1)I (1)Grimmia torquataI (1)I (1)Rhizocarpon hochstetteriI (1)I (1)Parmelia omphalodesI (1)I (1)Andreaea alpinaI (1)I (1)	Acarospora smaragdula	I (1)		I (1)
Frullania tamarisciI (1)I (1)Grimmia torquataI (1)I (1)Rhizocarpon hochstetteriI (1)I (1)Parmelia omphalodesI (1)I (1)Andreaea alpinaI (1)I (1)	Aspicilia cinerea/grisea	I (1)		I (1)
Grimmia torquataI (1)I (1)Rhizocarpon hochstetteriI (1)I (1)Parmelia omphalodesI (1)I (1)Andreaea alpinaI (1)I (1)	-	<u>I (1)</u>		<u>I (1)</u>
Rhizocarpon hochstetteriI (1)I (1)Parmelia omphalodesI (1)I (1)Andreaea alpinaI (1)I (1)	Grimmia torquata			` '
Parmelia omphalodesI (1)I (1)Andreaea alpinaI (1)I (1)	4	, ,	I (1)	
Andreaea alpina I (1) I (1)			` '	1 /
	4		` '	1 /
	•		` '	` '

Cornicularia normoerica		I (1)	I (1)
Cystocoleus ebeneus/Racodium		I (1)	I (1)
rupestre		, ,	, ,
Diploschistes scruposus		I (1)	I (1)
Epigloea soleiformis		I (1)	I (1)
Fuscidea kochiana		I (1)	I (1)
Grimmia donniana		I (1)	I (1)
Isothecium alopecuroides		I (1)	I (1)
Lecanora rupicola		I (1)	I (1)
Lecidea lactea		I (1)	I (1)
Ochrolechia tartarea		I (1)	I (1)
Parmelia sulcata		I (1)	I (1)
Placopsis lambii		I (1)	I (1)
Stereocaulon cf. tornense		I (1)	I (1)
Toninia thiopsora		I (1)	I (1)
Xanthoria candelaria		I (1)	I (1)
Rock	V (2-7)	V (2-8)	V (2-8)
Asplenium trichomanes		I (1)	I (1)
Slope (degrees)	92 (70-110)	72 (5-145)	76 (5-145)
Aspect (degrees)			
Shade	None to slight	None to slight	None to slight
Run off	None to slight	None to slight	None to slight
Drainage	Good	Moderate to	(moderate to)
		good	Good
Rain shelter	Slight to	None to slight	None to slight
	moderate	(to strong)	(to strong)
Altitude (m)	440-700	205-1140	205-1140
Number of samples	8	45	54

3.3.8 SS D1 Porpidia tuberculosa-Rhizocarpon reductum community (Table 13)

Synonyms

Huilietum crustulatae (Klem) James et. al. p.p. (James et al,1977).

Constant species

Lecanora soralifera, Porpidia macrocarpa, P. tuberculosa, Rhizocarpon reductum and Stereocaulon leucophaeopsis.

Description and ecology

This is a community of crustose lichens, which are rapid colonisers of newly exposed surfaces, including the constant species and also *Porpidia striata* and *Rhizocarpon anaperum*. The mosses *Andreaea rupestris*, *Grimmia donniana* and *Racomitrium sudeticum* are occasional to frequent, but usually at low cover (up to 10%; *R. sudeticum* rarely 10–25%).

Most samples are from fine scree, stony ground on summits, or fans of material washed down gullies by storms, but some are from boulders where the surface is unstable and composed of

freshly exposed rock. The substrate is too unstable for *Rhizocarpon geographicum* to be more than very sparse, but this species (as a component of A1 or A2) enters as the size and stability of the stones increases. Most of the fine material on extensive scree slopes is too unstable for lichen colonization, and this community is often confined to the edges of scree patches. The community represents relatively dry conditions, and moisture-loving species are less prominent than in E1. Samples with abundant *Lecanora soralifera* may represent slightly more base-rich or nutrient-rich conditions. A higher base-status is shown by a sample on andesite from Glen Coe, which completely lacked *Porpidia tuberculosa*, but contained *Buellia ocellata* and *Catillaria atomarioides*.

Annex I habitats

Siliceous scree of the montane to snow levels (*Androsacetalia alpinae* and *Galeopsietalia ladani*): this is one of the principal communities of fine siliceous scree (stones in the range 2-25 cm long) and occurs on small blocks as well.

Conservation interest

Stands of this community regularly contain small quantities of uncommon lichens of fine scree, including *Micarea angulosa ad int*. (an undescribed species), *M. marginata*, *M. ternaria* and *Rhizocarpon anaperum*.

Differentiation from other communities

The community grades into E1 with increasingly moist conditions, for instance in areas of damper climate. The distinction is not easy to make, but compared with D1, E2 contains a greater frequency of a number of crustose lichens which prefer damp rock, including *Ionaspis odora*.

Coverage and integrity

This community is fairly well covered by samples, but more samples from a wider area and on a greater variety of rock types should be collected.

Table 13: Floristic and environmental data for SS D1 *Porpidia tuberculosa-Rhizocarpon reductum* community

Species/Environmental factor	Constancy class (min-max cover)/
	Environmental data
Porpidia tuberculosa	V (3-8)
Rhizocarpon reductum	V (1-6)
Lecanora soralifera	IV (1-6)
Stereocaulon leucophaeopsis	IV (1-5)
Porpidia macrocarpa	IV (1-5)
Porpidia striata	III (1-6)
Racomitrium sudeticum	III (1-5)
Trapelia coarctata	III (1-3)
Stereocaulon plicatile/tornense	II (1-5)
Rhizocarpon anaperum	II (1-4)

Racomitrium lanuginosumII (1-5)Stereocaulon vesuvianumII (1-4)Andreaea rupestrisII (1-2)Placopsis lambiiII (1-5)Grimmia donnianaII (1-4)Micarea lignariaII (1-3)Diplophyllum albicansII (1-4)Racomitrium fasciculareII (1-4)Trapelia placodioidesII (1-2)Porpidia irrigua ined.II (1-5)Cladonia diversaII (1-2)Lecanora polytropaI (1-2)Buellia aethalea (all morphs)I (2-5)Rhizocarpon hochstetteriI (2-5)Porpidia melinodesI (2-5)Aspicilia caesiocinereaI (4)Pilophorus strumaticusI (4)Amygdalaria pelobotryonI (2-4)Tremolechia atrataI (1-4)Porpidia flavocruentaI (1-4)Lecidea lithophilaI (1-4)Lecidea lithophilaI (1-4)Lecanora intricateI (3)Catillaria atomarioidesI (3)	
Andreaea rupestrisII (1-2)Placopsis lambiiII (1-5)Grimmia donnianaIII (1-4)Micarea lignariaII (1-3)Diplophyllum albicansII (1-4)Racomitrium fasciculareII (1-4)Trapelia placodioidesII (1-2)Porpidia irrigua ined.II (1-5)Cladonia diversaII (1-2)Lecanora polytropaI (1-2)Buellia aethalea (all morphs)I (2-5)Rhizocarpon hochstetteriI (2-5)Porpidia melinodesI (2-5)Aspicilia caesiocinereaI (4)Pilophorus strumaticusI (4)Amygdalaria pelobotryonI (2-4)Tremolechia atrataI (1-4)Porpidia flavocruentaI (1-4)Lecidea lithophilaI (1-4)Lecanora intricateI (1-4)Buellia ocellataI (3)	
Placopsis lambiiII (1-5)Grimmia donnianaII (1-4)Micarea lignariaII (1-3)Diplophyllum albicansII (1-4)Racomitrium fasciculareII (1-4)Trapelia placodioidesII (1-2)Porpidia irrigua ined.II (1-5)Cladonia diversaII (1-2)Lecanora polytropaI (1-2)Buellia aethalea (all morphs)I (2-5)Rhizocarpon hochstetteriI (2-5)Porpidia melinodesI (2-5)Aspicilia caesiocinereaI (4)Pilophorus strumaticusI (4)Amygdalaria pelobotryonI (2-4)Tremolechia atrataI (1-4)Porpidia flavocruentaI (1-4)Lecidea lithophilaI (1-4)Lecanora intricateI (1-4)Buellia ocellataI (3)	
Grimmia donnianaII (1-4)Micarea lignariaII (1-3)Diplophyllum albicansII (1-4)Racomitrium fasciculareII (1-4)Trapelia placodioidesII (1-2)Porpidia irrigua ined.II (1-5)Cladonia diversaII (1-2)Lecanora polytropaI (1-2)Buellia aethalea (all morphs)I (2-5)Rhizocarpon hochstetteriI (2-5)Porpidia melinodesI (2-5)Aspicilia caesiocinereaI (4)Pilophorus strumaticusI (4)Amygdalaria pelobotryonI (2-4)Tremolechia atrataI (1-4)Porpidia flavocruentaI (1-4)Lecidea lithophilaI (1-4)Lecanora intricateI (1-4)Buellia ocellataI (3)	
Micarea lignariaII (1-3)Diplophyllum albicansIII (1-4)Racomitrium fasciculareII (1-4)Trapelia placodioidesII (1-2)Porpidia irrigua ined.II (1-5)Cladonia diversaII (1-2)Lecanora polytropaI (1-2)Buellia aethalea (all morphs)I (2-5)Rhizocarpon hochstetteriI (2-5)Porpidia melinodesI (2-5)Aspicilia caesiocinereaI (4)Pilophorus strumaticusI (4)Amygdalaria pelobotryonI (2-4)Tremolechia atrataI (1-4)Porpidia flavocruentaI (1-4)Lecidea lithophilaI (1-4)Lecanora intricateI (1-4)Buellia ocellataI (3)	
Diplophyllum albicansII (1-4)Racomitrium fasciculareII (1-4)Trapelia placodioidesII (1-2)Porpidia irrigua ined.II (1-5)Cladonia diversaII (1-2)Lecanora polytropaI (1-2)Buellia aethalea (all morphs)I (2-5)Rhizocarpon hochstetteriI (2-5)Porpidia melinodesI (2-5)Aspicilia caesiocinereaI (4)Pilophorus strumaticusI (4)Amygdalaria pelobotryonI (2-4)Tremolechia atrataI (1-4)Porpidia flavocruentaI (1-4)Lecidea lithophilaI (1-4)Lecanora intricateI (1-4)Buellia ocellataI (3)	
Racomitrium fasciculare Trapelia placodioides II (1-2) Porpidia irrigua ined. II (1-5) Cladonia diversa II (1-2) Lecanora polytropa II (1-2) Buellia aethalea (all morphs) II (2-5) Rhizocarpon hochstetteri II (2-5) Porpidia melinodes II (2-5) Aspicilia caesiocinerea II (4) Pilophorus strumaticus II (4) Amygdalaria pelobotryon II (2-4) Tremolechia atrata II (1-4) Porpidia flavocruenta II (1-4) Lecidea lithophila II (1-4) Buellia ocellata II (1-4) II (
Trapelia placodioidesII (1-2)Porpidia irrigua ined.II (1-5)Cladonia diversaII (1-2)Lecanora polytropaI (1-2)Buellia aethalea (all morphs)I (2-5)Rhizocarpon hochstetteriI (2-5)Porpidia melinodesI (2-5)Aspicilia caesiocinereaI (4)Pilophorus strumaticusI (4)Amygdalaria pelobotryonI (2-4)Tremolechia atrataI (1-4)Porpidia flavocruentaI (1-4)Lecidea lithophilaI (1-4)Lecanora intricateI (1-4)Buellia ocellataI (3)	
Porpidia irrigua ined.II (1-5)Cladonia diversaII (1-2)Lecanora polytropaI (1-2)Buellia aethalea (all morphs)I (2-5)Rhizocarpon hochstetteriI (2-5)Porpidia melinodesI (2-5)Aspicilia caesiocinereaI (4)Pilophorus strumaticusI (4)Amygdalaria pelobotryonI (2-4)Tremolechia atrataI (1-4)Porpidia flavocruentaI (1-4)Lecidea lithophilaI (1-4)Lecanora intricateI (1-4)Buellia ocellataI (3)	
Cladonia diversaII (1-2)Lecanora polytropaI (1-2)Buellia aethalea (all morphs)I (2-5)Rhizocarpon hochstetteriI (2-5)Porpidia melinodesI (2-5)Aspicilia caesiocinereaI (4)Pilophorus strumaticusI (4)Amygdalaria pelobotryonI (2-4)Tremolechia atrataI (1-4)Porpidia flavocruentaI (1-4)Lecidea lithophilaI (1-4)Lecanora intricateI (1-4)Buellia ocellataI (3)	
Lecanora polytropaI (1-2)Buellia aethalea (all morphs)I (2-5)Rhizocarpon hochstetteriI (2-5)Porpidia melinodesI (2-5)Aspicilia caesiocinereaI (4)Pilophorus strumaticusI (4)Amygdalaria pelobotryonI (2-4)Tremolechia atrataI (1-4)Porpidia flavocruentaI (1-4)Lecidea lithophilaI (1-4)Lecanora intricateI (1-4)Buellia ocellataI (3)	
Buellia aethalea (all morphs)I (2-5)Rhizocarpon hochstetteriI (2-5)Porpidia melinodesI (2-5)Aspicilia caesiocinereaI (4)Pilophorus strumaticusI (4)Amygdalaria pelobotryonI (2-4)Tremolechia atrataI (1-4)Porpidia flavocruentaI (1-4)Lecidea lithophilaI (1-4)Lecanora intricateI (1-4)Buellia ocellataI (3)	
Rhizocarpon hochstetteriI (2-5)Porpidia melinodesI (2-5)Aspicilia caesiocinereaI (4)Pilophorus strumaticusI (4)Amygdalaria pelobotryonI (2-4)Tremolechia atrataI (1-4)Porpidia flavocruentaI (1-4)Lecidea lithophilaI (1-4)Lecanora intricateI (1-4)Buellia ocellataI (3)	
Porpidia melinodesI (2-5)Aspicilia caesiocinereaI (4)Pilophorus strumaticusI (4)Amygdalaria pelobotryonI (2-4)Tremolechia atrataI (1-4)Porpidia flavocruentaI (1-4)Lecidea lithophilaI (1-4)Lecanora intricateI (1-4)Buellia ocellataI (3)	
Aspicilia caesiocinereaI (4)Pilophorus strumaticusI (4)Amygdalaria pelobotryonI (2-4)Tremolechia atrataI (1-4)Porpidia flavocruentaI (1-4)Lecidea lithophilaI (1-4)Lecanora intricateI (1-4)Buellia ocellataI (3)	
Pilophorus strumaticusI (4)Amygdalaria pelobotryonI (2-4)Tremolechia atrataI (1-4)Porpidia flavocruentaI (1-4)Lecidea lithophilaI (1-4)Lecanora intricateI (1-4)Buellia ocellataI (3)	
Amygdalaria pelobotryonI (2-4)Tremolechia atrataI (1-4)Porpidia flavocruentaI (1-4)Lecidea lithophilaI (1-4)Lecanora intricateI (1-4)Buellia ocellataI (3)	
Tremolechia atrataI (1-4)Porpidia flavocruentaI (1-4)Lecidea lithophilaI (1-4)Lecanora intricateI (1-4)Buellia ocellataI (3)	
Porpidia flavocruentaI (1-4)Lecidea lithophilaI (1-4)Lecanora intricateI (1-4)Buellia ocellataI (3)	
Lecidea lithophilaI (1-4)Lecanora intricateI (1-4)Buellia ocellataI (3)	
Lecanora intricateI (1-4)Buellia ocellataI (3)	
Buellia ocellata I (3)	
Catillaria atomarioides 1 (3)	
7 (2)	
Lecidella carpathica I (3)	
Pertusaria flavicans I (3)	
Polytrichum piliferum I (3)	
Trapelia obtegens I (1-3)	
Rhizocarpon oederi I (1-3)	
Polytrichum alpinum I (1-3)	
Lecidea promixta I (2)	
Ionaspis odora I (2)	
Porpidia flavocruenta I (2)	
Pogonatum urnigerum I (2)	
Aspicilia cinerea agg. I (2)	
Cladonia bellidiflora I (2)	
Fuscidea lygaea I (2)	
Micarea marginata I (2)	
Lecanora gangaleoides I (2)	
Micarea subnigrata I (2)	
Polytrichum formosum I (2)	
Porpidia cinereoatra I (2)	
Porpidia superba f. superba I (2)	
Ptychomitrium polyphyllum I (2)	
Trapelia involuta I (1-2)	
Micarea angulosa ad int. I (1-2)	
Rhizocarpon geographicum I (1-2)	
Porpidia contraponenda I (1-2)	

Ragomycas rufus	I (1-2)
Baeomyces rufus Cladonia subcervicornis	I (1-2)
Aspicilia grisea	I (1-2)
Pohlia nutans	I (1-2)
	I (1-2)
Lecidea plana	` /
Micarea marginata	I (1-2)
Rhizocarpon lavatum	I (1-2)
Rhizocarpon infernulum	I (1-2)
Lophozia sudetica	I (1-2)
Porpidia crustulata	I (1-2)
Protothelenella corrosa	I (1-2)
Acarospora smargadula	I (1-2)
Cladonia cervicornis	I (1-2)
Hypnum jutlandicum	I (1-2)
Micarea ternaria	I (1-2)
Porpidia soredizodes	I (1-2)
Baeomyces carneus	I (1)
Rhytidiadelphus loreus	I (1)
Lecidea swartzioidea	I (1)
Andreaea rothii (either subsp.)	I (1)
Cetraria aculeate	I (1)
Cladonia cyathomorpha	I (1)
Lepraria elobata	I (1)
Micarea coppinsii	I (1)
Epigloea soleiformis	I (1)
Miriquidica leucophaea	I (1)
Micarea paratropa	I (1)
Rhizocarpon polycarpum	I (1)
Trapeliopsis flexuosa	I (1)
Bryum capillare	I (1)
Campylopus atrovirens	I (1)
Campylopus flexuosus	I (1)
Cladonia crispata var. cetrariiformis	I (1)
Cladonia uncialis	I (1)
Dicranum scoparium	I (1)
Ionaspis lacustris	I (1)
Lecidea fuscoatra	I (1)
Lecidea phaeops	I (1)
Lepraria rigidula	I (1)
Micarea botryoides	I (1)
Micarea leprosula	I (1)
Micarea sylvicola	I (1)
Nardia scalaris	I (1)
Ochrolechia tartarea	I (1)
Oligotrichum hercynicum	I (1)
Pertusaria aspergilla	I (1)
Pertusaria coralline	I (1)
Pertusaria pseudocorallina	I (1)
1 C. Marin Decimocol Milling	- \ 1/

Dilanhamus strumations	I (1)	
Pilophorus strumaticus	` '	
Porpidia platycarpoides	I (1)	
Porpidia superba f. sorediata	I (1)	
Pseudotaxiphyllum elegans	I (1)	
Rhytidiadelphus squarrosus	I (1)	
Scoliciosporum umbrinum	I (1)	
Sphaerophorus globosus	I (1)	
Stereocaulon evolutum	I (1)	
Rock	V (3-8)	
Festuca ovina/filiformis	I (1-5)	
Vaccinium myrtillus	I (1-5)	
Vaccinium vitis-idaea	I (2-4)	
Festuca vivipara	I (2)	
Galium aparine	I (2)	
Salix herbacea	I (2)	
Cryptogramma crispa	I (1)	
Deschampsia flexuosa	I (1)	
Slope (degrees)	30 (0-90)	
Aspect (degrees)		
Shade	None	
Run off	None to slight (to moderate)	
Drainage	(Moderate to) good	
Rain shelter	None	
Altitude (m)	130-1065	
Number of samples	41	

3.3.9 SS D2 Acarospora sinopica-Rhizocarpon oederi community (Table 14)

Synonyms

Acarosporetum sinopicae Hil. (James et al, 1977).

Constant species

Acarospora sinopica, Placopsis lambii, Porpidia tuberculosa and Rhizocarpon oederi.

Description and ecology

This is a community of crustose lichens growing on siliceous rocks, which are rich in iron or other heavy metals. Species in this community, which are known to be tolerant of metal-rich substrata, include *Acarospora sinopica*, *Lecanora subaurea* and *Rhizocarpon oederi*. The remaining species are mostly characteristic of unstable substrata and are also found in D1.

The three samples available were taken from a boulder 1 m long in a natural scree in Eryri, from shaly stones on a spoil-heap at a disused metal mine (with abundant *Lecanora subaurea*) and from stones in a dry stone retaining wall. At the last site the sheltered sides of the blocks carried stands of *Lecanora epanora* (K9).

Annex I habitats

Siliceous scree of the montane to snow levels (*Androsacetalia alpinae* and *Galeopsietalia ladani*): this community can occur on block scree where this is metal-rich.

Conservation interest

Lecanora epanora and L. subaurea are Nationally Scarce.

Differentiation from other communities

D1 is similar to D2 but lacks *Acarospora sinopica*, *Lecanora subaurea* and other species, which are mostly confined to metal-rich rocks, although metal tolerant species such as *Rhizocarpon oederi* may be present. One sample (not shown) from iron-rich rock in Scotland contained the metal-tolerant *Lecidea silacea*, but otherwise the stand resembled A1.

Coverage and integrity

More samples are needed to adequately cover the variation in this community.

Table 14: Floristic and environmental data for SS D2 *Acarospora sinopica-Rhizocarpon oederi* community

Species/Environmental factor	Sample number with cover values for species and rock/Environmental data		
	373	425	15
Placopsis lambii	7	2	2
Porpidia tuberculosa	4	5	3
Acarospora sinopica	4	5	1
Rhizocarpon oederi	4	4	2
Porpidia macrocarpa	2	6	
Stereocaulon vesuvianum	4	2	
Rhizocarpon reductum		3	2
Grimmia donniana	3	1	
Lecanora subaurea			5
Lecanora soralifera			2
Lecanora epanora	2		
Rhizocarpon infernulum			1
Rock	4	4	8
Slope (degrees)	70	60	30
Aspect (degrees)	300	310	180
Shade	None	None	None
Run off	Slight	Slight	None
Drainage	Good	Good	Good
Rain shelter	None	None	None
Altitude (m)	10		280
Quadrat size (cm)	25 x 25	25 x 25	50 x 50
Vice-county	48	49	46
Grid ref.	23/7098.1940	23/6057.5564	22/8083.7486

Date	12 Sep 2002	20 Sep 2002	20 Mar 2005
SAC/site code	-	Е	-

3.3.10 SS D3 Acarospora fuscata-A. nitrophila community (Table 15)

Synonyms

None are known.

Constant species

Acarospora nitrophila.

Description and ecology

This is a species-poor community dominated by the crustose lichens *Acarospora fuscata* and *A. nitrophila*. The only records are from Leek Moors in the Peak District, on Millstone Grit rocks, which have experienced a long period of atmospheric pollution, but where there has probably been some amelioration of pollution in recent decades. Stands comprise extensive colonies of *Acarospora*, on the sloping upper surfaces of bedrock and boulders. They probably indicate nutrient-enrichment. The rocks at this site mostly have fragmentary communities of lichens and are often apparently bare.

Annex I habitats

The community was not found to be associated with any Annex I habitats.

Conservation interest

There are currently few British records of *Acarospora nitrophila*, but it is likely to be under-recorded.

Differentiation from other communities

This community is distinguished by the abundance of *Acarospora* with few associated species.

Coverage and integrity

This species-poor community may be a transient phase in recolonisation of rocks affected by pollution, but more samples are necessary to assess its distribution and relationship to more natural communities.

Table 15: Floristic and environmental data for SS D3 *Acarospora fuscata-A. nitrophila* community

Species/Environmental factor	Sample number with cover values for species and rock/Environmental data			
	208	236	243	247
Acarospora nitrophila		9	6	9
Acarospora fuscata	9		5	
Micarea lignaria var.		2	4	
lignaria				
Fuscidea praeruptorum			4	1
Rock	5	5	6	5
Slope (degrees)	60	30	40	15
Aspect (degrees)	260	0	220	130
Shade	None	None	None	None
Run off	Moderate	Moderate	Moderate	None-slight
Drainage	Good	Good	Good	Moderate
Rain-shelter	None	None	None	None
Altitude (m)				
Quadrat size (cm)	25 x 25	25 x 25	25 x 25	25 x 25
Vice-county	59	59	59	59
Grid ref.	43/0079.6162	33/9993.6417	33/9998.6404	43/0012.6398
Date	25 June 2002	26 June 2002	26 June 2002	26 June 2002
SAC/site code	PD	PD	PD	PD

3.3.11 SS D4 Lecidea lithophila community (Table 16)

Synonyms

None are known.

Constant species

Lecidea lithophila.

Description and ecology

This species-poor community is dominated by the crustose lichen *Lecidea lithophila*, accompanied by other crustose lichens including *Lecidea plana* and *Porpidia macrocarpa*. Stands are mottled rusty-orange and grey due to the colour of *L. lithophila*.

This is a pioneer community of recently exposed siliceous rock surfaces. The two samples available are from on blocks on sloping ground, which had probably fallen over, exposing either the underside or a surface previously buried in the soil. On one block, another face of the boulder was occupied by *Rhizocarpon geographicum*, *Lecidea lithophila*, *Rhizocarpon lavatum* and *Tephromela atra*. This apparently represents a less recently exposed face with a community that is more or less referable to A2.

Annex I habitats

Siliceous scree of the montane to snow levels (*Androsacetalia alpinae* and *Galeopsietalia ladani*): this community is recorded from boulders in block scree, but many blocks are probably too stable for this pioneer community.

Conservation interest

This pioneer community is species-poor and probably contains few scarce species.

Differentiation from other communities

Lecidea lithophila can occur in D1 and E1, but D4 is distinguished by the dominance of this species. Screes of D1 and E1 are distinguished by the lesser amounts of L. lithophila and the greater species-richness of most samples.

Coverage and integrity

Only two samples were available for this community, partly because disturbed rocks are not a feature of most of the protected sites, which were surveyed. Disturbed stones beside tracks and in quarries are likely to carry further examples of this community and more samples are necessary to characterise the community more fully.

Table 16: Floristic and environmental data for SS D4 *Lecidea lithophila* community

Species/Environmental factor	Sample number with cover values for species and rock/Environmental data		
	51	101	
Lecidea lithophila	8	8	
Rhizocarpon lavatum	1	1	
Lecidea plana	4		
Porpidia macrocarpa		4	
Porpidia tuberculosa		2	
Rhizocarpon reductum		1	
Stereocaulon vesuvianum	1		
Rock	7	5	
Slope (degrees)	55	55	
Aspect (degrees)	100	290	
Shade	None	None	
Run off	None-slight	None	
Drainage	Good	Good	
Rain-shelter	None	None	
Altitude (m)	575	560	
Quadrat size (cm)	25 x 25	25 x 25	
Vice-county	69	69	
Grid ref.	35/3513.1414	35/6901.3281	
Date	23 Apr 2004	18 Jun 2005	
SAC/site code	LD	NP	

3.3.12 SS D5 Porpidia macrocarpa-P. striata community (Table 17)

Synonyms

Huilietum crustulatae (Klem.) James et al, p.p. (James et al, 1977).

Constant species

Porpidia macrocarpa and P. striata.

Description and ecology

This is a species-poor community of damp, recently exposed siliceous rocks and dominated by the crustose lichens *Porpidia macrocarpa* and *P. striata*.

Two samples are available, from small and low patches of stones or bedrock exposed beside footpaths in acid grassland. Both stands were damp or wet from water seeping from the adjacent peaty soil. This community may have been under-recorded during the survey, but disturbed ground is rare in most of the protected sites visited. Although *P. macrocarpa* is regarded as a common species, it is not particularly prominent in undisturbed places. Although it is a common species, it is actually very handsome in appearance.

Annex I habitats

The community was not found to be associated with any Annex I habitats.

Conservation interest

This pioneer community is species-poor and is likely to contain few or no scarce species.

Differentiation from other communities

This community is distinguished by the dominance of *Porpidia macrocarpa* and *P. striata*. Stands of D1 on scree differ in the greater number of species and the usually smaller amounts of these two *Porpidia* species.

Coverage and integrity

This community is easier to distinguish in the field than it is from tabulated data. Many more samples of disturbed rock, including naturally disturbed rock, need to be studied to assess its relationship with scree communities and with some *Porpidia*-dominated stands on faces of bedrock.

Table 17: Floristic and environmental data for SS D5 *Porpidia macrocarpa-P. striata* community

Species/Environmental factor	Sample number with cover values for species and rock/Environmental data		
	197	229	
Porpidia macrocarpa	6	7	
Porpidia striata	4	5	
Rhizocarpon reductum	2	2	
Dicranella heteromalla		1	
Porpidia irrigua		1	
Rock	6	6	
Agrostis canina	2		
Nardus stricta	7		
Slope (degrees)	30	10	
Aspect (degrees)	260	200	
Shade	slight	None	
Run off	Strong	Moderate	
Drainage	Moderate	Poor-moderate	
Rain-shelter	None	None	
Altitude (m)	675	500	
Quadrat size (cm)	25 x 25	25 x 25	
Vice-county	70	42	
Grid ref.	35/2464.0598	22/8453.2069	
Date	16 Sep 2005	6 Oct 2005	
SAC/site code	LD	Nant y Llyn	

3.3.13 SS D6 Porpidia irrigua-Rhizocarpon lavatum community (Table 18)

Synonyms

None are known.

Constant species

Porpidia irrigua.

Description and ecology

This is a community dominated by crustose lichens, on unshaded, damp siliceous rocks. The lichens *Porpidia irrigua*, *P. macrocarpa*, *P. tuberculosa*, and *Rhizocarpon lavatum* are constant or frequent, sometimes accompanied by other crustose species of damp rock including *Amygdalaria consentiens*, *A. pelobotryon*, *Ionaspis lacustris*, *Lecidea phaeops*, *Pilophorus strumaticus* and *Porpidia contraponenda*. Bryophytes are generally absent or present only at low cover and include *Andreaea alpina* and *Marsupella alpina*, but the latter can occur up to Domin 7 in abundance.

The community develops on outcrops and cliffs which are usually rather strongly flushed; one stand was on a boulder below a groove collecting rainwater.

Annex I habitats

Siliceous scree of the montane to snow levels (*Androsacetalia alpinae* and *Galeopsietalia ladani*): one record of the community was from a boulder in block scree, but most records were from bedrock.

Conservation interest

Nationally Scarce species, which occur in this community, include *Amygdalaria consentiens*, *Pilophorus strumaticus*, *Porpidia contraponenda* and *P. irrigua*.

Differentiation from other communities

Some samples are closely related floristically to M1 and stands of D6 can occur near to M1. M1 differs from D6 in the high cover of bryophytes other than *Marsupella alpina*. E1 differs in the greater abundance of *Andreaea rupestris* and *Racomitrium sudeticum*, or in the greater frequency of crustose lichens including *Ionaspis chrysophana*, *I. odora*, *Rhizocarpon anaperum*, *R. sublavatum* and *Stereocaulon plicatile/tornense*. Some samples of D6 are similar to stands occurring in freshwater, but the latter have *Ephebe lanata* and *Porpidia hydrophila* as preferential species, whereas *Amygdalaria pelobotryon*, *Lecidea phaeops*, *Porpidia irrigua* and other terrestrial species are preferential for D6.

Coverage and integrity

This community is represented by few samples. The community is rather heterogeneous, but cannot be divided at present.

Table 18: Floristic and environmental data for SS D6 *Porpidia irrigua-Rhizocarpon lavatum* community

Species/Environmental factor	Constancy class
	(min-max cover)
Porpidia irrigua	IV (2-7)
Porpidia tuberculosa	III (2-5)
Rhizocarpon lavatum	III (1-8)
Porpidia macrocarpa	III (1-5)
Marsupella alpina	II (4-7)
Rhizocarpon hochstetteri	II (2-4)
Racomitrium fasciculare	II (2)
Ionaspis lacustris	II (1-5)
Amygdalaria pelobotryon	II (1-4)
Racomitrium sudeticum	II (1-4)
Andreaea rupestris	II (1-2)
Andreaea rothii subsp. falcata	II (1-2)
Gymnomitrion crenulatum	II (1)
Porpidia striata	I (6)
Andreaea alpina	I (5)
Lecidea phaeops	I (5)
Amygdalaria consentiens	I (5)

Immersaria athroocarpa	I (5)	
Porpidia islandica	I (5)	
Lecidea lithophila	I (4)	
Marsupella adusta	I (4)	
Stereocaulon plicatile/tornense	I (4)	
Pilophorus strumaticus	I (2)	
Acarospora smaragdula	I (2)	
Andreaea mutabilis	I (2)	
Campylopus atrovirens	I (2)	
Cladonia diversa	I (2)	
Fuscidea lygaea	I (2)	
Lecanora soralifera	I (2)	
Marsupella emarginata	I (2)	
Stereocaulon vesuvianum	I (2)	
Porpidia contraponenda	I (1-5)	
Racomitrium aquaticum	I (1-4)	
Cladonia subcervicornis	I (1)	
Diplophyllum albicans	I (1)	
Ephebe lanata	I (1)	
Micarea lignaria	I (1)	
Micarea paratropa	I (1)	
Porina lectissima	I (1)	
Stereocaulon leucophaeopsis	I (1)	
Tephromela atra	I (1)	
Trapelia coarctata	I (1)	
Blindia acuta	I (1)	
Miriquidica complanata	I (1)	
Opegrapha gyrocarpa	I (1)	
Pohlia drummondii	I (1)	
Rock	V (4-6)	
Slope (degrees)	67 (40-90)	
Shade	None	
Run off	(Slight to) moderate to strong	
Drainage	Good	
Rain-shelter	None	
Altitude (m)	735 (520-920)	
Number of samples	10	

3.3.14 SS D7 Ainoa mooreana-Marsupella emarginata community (Table 19)

Synonyms

None are known.

Constant species

Ainoa mooreana, Marsupella emarginata and Stereocaulon vesuvianum.

Description and ecology

The crustose lichen *Ainoa mooreana* dominates this community growing on damp siliceous rock. This species forms conspicuous orange-brown or rusty orange colonies on unshaded rocks which are somewhat flushed and experience prolonged dampness. Stands recorded during the survey occurred on sloping bedrock, particularly at the foot of rock faces adjacent to the ground, but in other sites have been seen on damp stones.

Annex I habitats

The community was not found to be associated with any Annex I habitats.

Conservation interest

Ainoa mooreana is Nationally Scarce.

Differentiation from other communities

This community is distinguished by the abundance of *Ainoa mooreana*.

Coverage and integrity

Few samples are available. This community is distinguished by the abundance of a single species, and an alternative arrangement would be to divide the samples according to the less abundant species. One stand is close to E1 and another to D6.

Table 19: Floristic and environmental data for SS D7 *Ainoa mooreana-Marsupella emarginata* community

Species/Environmental	Sample number with cover values for species and			
factor	rock/Environmental data			
	308	97	258	192
Ainoa mooreana	6	7	7	6
Stereocaulon vesuvianum	1	1	4	1
Marsupella emarginata	4	2	4	
Andreaea rupestris	1			5
Porpidia tuberculosa	4		4	
Porpidia macrocarpa		1	2	
Stereocaulon			2	1
plicatile/tornense				
Amygdalaria pelobotryon			5	
Trapelia placodioides		5		
Andreaea alpina			4	
Amygdalaria consentiens				4
Micarea ternaria				4
Anthelia julacea			4	
Diplophyllum albicans		2		
Marsupella adusta			2	
Cephaloziella spp.	2			

Cladonia diversa		2		
Ditrichum zonatum var.			2	
scabrifolium				
Nardia scalaris			2	
Rhizocarpon lavatum				1
Cladonia subcervicornis	1			
Rhizocarpon hochstetteri				1
Blindia acuta			1	
Baeomyces rufus		1		
Placopsis lambii				1
Rock	7	6	-	4
Slope (degrees)	75	70	75	60
Aspect (degrees)	10	300	10	290
Shade	None	None-slight	None	None
Run off	Slight-	Moderate-	Moderate	Slight-
	moderate	strong		moderate
Drainage	Good	Good	Good	Good
Rain-shelter	None	None-slight	None	None
Altitude (m)	600	560	800	880
Quadrat size (cm)	25 x 25	25 x 25	25 x 25	25 x 25
Vice-county	48	69	88	98
Grid ref.	23/7087.1327	35/6897.3279	27/2719.2643	27/1365.5467
Date	21 Jul 2003	18 Jun 2005	19 Jun 2002	19 May 2003
SAC/site code	CI	NP	BL	GC

3.3.15 SS D8 Porpidia tuberculosa community (Table 20)

Synonyms

None are known.

Constant species

Porpidia tuberculosa.

Description and ecology

Dominated by the crustose lichen *Porpidia tuberculosa*, this community occurs on steep siliceous rock faces. Although *P. tuberculosa* is a widespread and abundant species found in many different communities, including pioneer communities, here it becomes dominant on stable rocks. The community occurs on steep or slightly overhanging faces of bedrock or on cliffs which are more or less north facing. *P. tuberculosa* often occurs here as a thick, fertile form, different in appearance to the thinner sorediate forms often seen elsewhere. The relationship between these morphs needs further study.

Annex I habitats

Siliceous rocky slopes with chasmophytic vegetation: this community occurs on slightly overhanging faces, but these are not chasmophytic stands.

Conservation interest

Most species of the community are widespread although there are single records of the Nationally Rare *Ropalospora lugubris* and the Nationally Scarce *Lithographa tesserata* and *Porpidia irrigua*.

Differentiation from other communities

This community is distinguished by the dominance of *Porpidia tuberculosa* occurring at Domin 7 or above, with only sparse associated species.

Coverage and integrity

This is a community based on the abundance of a single widespread species, and is potentially closely related to several other communities. However, it can form extensive stands of a characteristic appearance, which are difficult to refer elsewhere. It is possible that *P. tuberculosa* comprises more than one taxon in this community. The thick fertile form of *P. tuberculosa* is often found in this community and is characteristic.

Table 20: Floristic and environmental data for SS D8 *Porpidia tuberculosa* community

Species/Environmental factor	Constancy class (min- max cover)
Porpidia tuberculosa	V (7-9)
Stereocaulon vesuvianum	III (2)
Opegrapha gyrocarpa	II (2-4)
Micarea lignaria	II (1-3)
Gymnomitrion concinnatum	II (1-2)
Acarospora smaragdula	I (2)
Andreaea rupestris	I (2)
Diplophyllum albicans	I (2)
Immersaria athroocarpa	I (2)
Ionaspis lacustris	I (2)
Lecanora polytropa	I (2)
Marsupella emarginata	I (2)
Rhizocarpon lavatum	I (2)
Aspicilia grisea	I (1)
Gymnomitrion crenulatum	I (1)
Lithographa tesserata	I (1)
Pertusaria pseudocorallina	I (1)
Pogonatum urnigerum	I (1)
Porpidia irrigua	I (1)
Racomitrium aquaticum	I (1)
Ropalopsora lugubris	I (1)
Rhizocarpon geographicum	I (1)
Stereocaulon leucophaeopsis	I (1)
Rock	V (5-7)
Slope (degrees)	90 (75-110)
Aspect (degrees)	

Shade	None
Run off	Slight to moderate
Drainage	Good
Rain-shelter	None to slight
Altitude (m)	710-870
Number of samples	5

3.3.16 SS D9 Lecidea promixta-Trapelia involuta community (Table 21)

Synonyms

None are known.

Constant species

Trapelia involuta.

Description and ecology

Dominated by crustose lichens this community occurs on recently exposed rock surfaces. *Lecidea promixta* and *Trapelia involuta* are characteristic species, accompanied by various other species of damp rock. Samples were recorded from bedrock adjacent to turf, which may have been recently exposed, and from a shaded boulder.

Annex I habitats

The community was not found to be associated with any Annex I habitats.

Conservation interest

Lecidea promixta is currently regarded as Nationally Rare, but is under-recorded.

Differentiation from other communities

This community is distinguished by the dominance of *Lecidea promixta* and/or *Trapelia involuta*.

Coverage and integrity

Few samples are available for this community. Many more are necessary to adequately determine the composition of this community and its relation to other communities.

Table 21: Floristic and environmental data for SS D9 *Lecidea promixta-Trapelia involuta* community

Species/Environmental factor	Sample number with cover values for species and rock/Environmental data				
	95	112	44		
Trapelia involuta	5	4	7		
Lecidea promixta	5	7			
Cladonia diversa	3	4			
Campylopus flexuosus	4	2			
Gymnocolea inflata	2	2			
Lepraria caesioalba	2	2			
Trapelia obtegens	2	1			
Trapelia placodioides			6		
Parmelia saxatilis	4				
Marsupella emarginata			3		
Placynthiella icmalea	3				
Trapelia coarctata			3		
Cephaloziella spp.		2			
Dicranum scoparium		2			
Lecanora polytropa	2				
Micarea botryoides	2				
Porpidia macrocarpa		2			
Pohlia nutans		1			
Porpidia cinereoatra			1		
Rock	4	5	4		
Slope (degrees)	30	(0-)35	75		
Aspect (degrees)	80	100	330		
Shade	None	None	Moderate		
Run off	Moderate	Slight-moderate			
Drainage	Moderate	Moderate			
Rain-shelter	None	None			
Altitude (m)	820	820	750		
Quadrat size (cm)	25 x 25	25 x 25	25 x 25		
Vice-county	42	42	49		
Grid ref.	32/0054.2078	32/0055.2072	23/664.596		
Date	23 Apr 2002	23 Apr 2002	23 Sep 1997		
SAC/site code	BB	BB	Е		

3.3.17 SS E1 Andreaea rupestris-Ionaspis odora community (Table 22)

Synonyms

None are known.

Constant species

Andreaea rupestris and Racomitrium sudeticum.

Description and ecology

This is a variable community of crustose lichens and small bryophytes. The mosses *Andreaea rupestris* and *Racomitrium sudeticum* are constant, but are often at very low cover, and this is rarely more than 25%. The macrolichen *Stereocaulon vesuvianum* and the widespread crustose lichen *Porpidia tuberculosa* are frequent. Various species indicative of damp conditions are scarce to frequent, including the crustose lichens *Ionaspis chrysophana*, *I. odora, Porpidia contraponenda, Rhizocarpon lavatum, Stereocaulon plicatile, S. tornense*, the small hepatic *Marsupella adusta*, and the orange-coloured alga *Trentepohlia iolithus*. The montane mosses *Andreaea mutabilis* and *Kiaeria falcata* are conspicuous in a few samples.

Many samples are developed on fine scree (stones 10–250 mm long), but also on boulders in block scree and on damp faces on cliffs. Screes with this community in W. Scotland are often speckled with the green or blackish cushions of mosses, in contrast to the drier screes of D1, where mosses are scarce. Block scree at Scafell Pike and locally at Helvellyn (Lake District) is frequently tinged reddish by *Trentepohlia iolithus*. On the summit of Scafell Pike *Ionaspis chrysophana* is particularly abundant in the present community. A number of samples of E1 from a snow-bed on Beinn Heasgarnich contained some typical snow-bed species including *Lecanora leptacina* and *Miriquidica griseoatra*.

Annex I habitats

Siliceous scree of the montane to snow levels (*Androsacetalia alpinae* and *Galeopsietalia ladani*): this is an important community of fine to coarse scree.

Conservation interest

This is an important community of oceanic areas. Numerous uncommon species occur in this community, including the lichens *Amygdalaria consentiens*, *Ionaspis chrysophana*, *Micarea paratropa*, *Porpidia contraponenda*, *Protothelenella corrosa*, *Rhizocarpon sublavatum*, *Stereocaulon plicatile*, *S. tornense*, and the bryophyte *Andreaea mutabilis*. One anomalous sample with abundant *Andreaea rupestris* contained the Red Data Book lichen *Catolechia wahlenbergii*.

Differentiation from other communities

E2 differs from E1 in the scarcity of species of damp conditions. Species that are preferential for E1 include *Ionaspis chrysophana*, *I. odora*, *Marsupella adusta*, *Rhizocarpon lavatum*, *Stereocaulon plicatile*, *S. tornense* and *Trentepohlia iolithus*. Species that are preferential for E2 include *Cladonia diversa*, *Miriquidica leucophaea* and *Rhizocarpon geographicum*. However, many different combinations of species occur in both E1 and E2 and the distinction is likely to remain complex. D1 also represents drier conditions than E1, with less abundant bryophytes, and lacking some of the damp-loving crustose lichens of E1.

Coverage and integrity

Numerous samples of this community are available, but further study might reveal a more satisfactory way of classifying the differing stands included here.

Table 22: Floristic and environmental data for SS E1 *Andreaea rupestris-Ionaspis odora* community

Species/Environmental factor	Constancy class (min-max cover)
Andreaea rupestris	IV (1-7)
Racomitrium sudeticum	IV (1-7)
Rhizocarpon lavatum	III (1-8)
Porpidia tuberculosa	III (1-7)
Rhizocarpon hochstetteri	III (1-7)
Ionaspis odora	III (1-6)
Stereocaulon vesuvianum	III (1-5)
Stereocaulon plicatile/tornense	II (1-8)
Trentepohlia iolithus	II (1-7)
Porpidia contraponenda	II (1-6)
Rhizocarpon anaperum	II (1-5)
Immersaria arthroocarpa	II (1-5)
Porpidia macrocarpa	II (1-5)
Marsupella adusta	II (1-4)
Racomitrium lanuginosum	II (1-4)
Rhizocarpon reductum	II (1-4)
Catolechia wahlenbergii	I (5)
Pilophorus strumaticus	I (5)
Porpidia islandica	I (5)
Porpidia lowiana	I (5)
Campylopus atrovirens	I (4)
Micarea ternaria	I (4)
Miriquidica leucophaea	I (4)
Porpidia melinodes	I (4)
Porpidia cinereoatra	I (3)
Rhizocarpon sublavatum	I (2-6)
Porpidia crustulata	I (2-5)
Porpidia flavocruenta	I (2-4)
Baeomyces carneus	I (2-3)
Lecanora polytropa	I (2-3)
Lecanora leptacina	I (2)
Barbilophozia floerkei	I (2)
Fuscidea lygaea	I (2)
Pohlia nutans	I (2)
Ephebe lanata	I (2)
Gyalidea hyalinescens	I (2)
Lecidea pycnocarpa f. sorediata	I (2)
Micarea marginata	I (2)
Nardia scalaris	I (2)
Porpidia pachythallina	I (2)
Rhizocarpon cinereovirens	I (2)
Rhizocarpon polycarpum	I (2)
Umbilicaria cylindrica	I (2)

Frutidella caesioatra	I (1-7)
Ionaspis chrysophana	I (1-7)
Ionaspis lacustris	I (1-7)
Miriquidica griseoatra	I (1-7)
Porpidia irrigua ined.	I (1-6)
Protothelenella corrosa	I (1-6)
Lecidea lithophila	I (1-5)
Amygdalaria consentiens	I (1-5)
Kiaeria falcate	I (1-5)
Lecidea pycnocarpa f. pycnocarpa	I (1-5)
Andreaea mutabilis	I (1-5)
Lecidea phaeops	I (1-5)
Marsupella alpina	I (1-5)
Marsupella emarginata	I (1-5)
	I (1-4)
Lophozia sudetica	
Micarea lignaria	I (1-4)
Amygdalaria pelobotryon	I (1-4)
Racomitrium fasciculare	I (1-4)
Stereocaulon leucophaeopsis	I (1-4)
Cladonia subcervicornis	I (1-4)
Porpidia striata	I (1-4)
Micarea paratropa	I (1-4)
Jungermannia sphaerocarpa	I (1-4)
Diplophyllum albicans	I (1-3)
Trapelia involuta	I (1-3)
Lecanora soralifera	I (1-3)
Marsupella emarginata	I (1-3)
Lecanora intricata	I (1-3)
Kiaeria blytii	I (1-2)
Placopsis lambii	I (1-2)
Tremolechia atrata	I (1-2)
Cladonia diversa	I (1-2)
Lepraria neglecta	I (1-2)
Rhizocarpon geographicum	I (1-2)
Trapelia coarctata	I (1-2)
Andreaea alpina	I (1-2)
Acarospora smargadula	I (1-2)
Epigloea soleiformis	I (1-2)
Lepraria caesioalba	I (1-2)
Polytrichum alpinum	I (1-2)
Rhizocarpon infernulum	I (1-2)
Rhytidiadelphus loreus	I (1-2)
Cladonia cervicornis	I (1-2)
Gyalideopsis Species A	I (1-2)
Andreaea rothii subsp. falcata	I (1-2)
Baeomyces rufus	I (1-2)
Dicranum scoparium	I (1-2)
Gymnomitrion obtusum	I (1-2)
	·

Micarea leprosula	I (1-2)
Pertusaria corallina	I (1-2)
Stigonema spp.	I (1-2)
Trapelia placodioides	I (1-2)
Trapeliopsis flexuosa	I (1-2)
Tritomaria quinquedentata	I (1-2)
	I (1-2)
Verrucaria spp. Cladonia bellidiflora	I (1)
V	I (1)
Epigloea soleiformis Grimmia donniana	I(1)
Hylocomium splendens	I(1)
•	I(1)
Pogonatum urnigerum	
Stereocaulon spathuliferum	I(1)
Anastrepta orcadensis	I(1)
Aspicilia grisea	<u>I (1)</u>
Cetraria islandica	I(1)
Cladonia bellidiflora/diversa	I(1)
Cladonia furcata	<u>I (1)</u>
Cladonia pyxidata	I (1)
Ditrichum zonatum var. scabrifolium	I(1)
Gyalideopsis sp.	I(1)
Gymnomitrion concinnatum	I (1)
Gymnomitrion crenulatum	I (1)
Hypnum andoi	I (1)
Kiaeria starkei	I (1)
Lecidea lapicida	I (1)
Lecidea paupercula	I (1)
Lecidea plana	I (1)
Lecidea swartzioidea	I (1)
Lophozia opacifolia	I (1)
Opegrapha gyrocarpa	I (1)
Plagiothecium denticulatum var. obtusifolium	I (1)
Plagiothecium undulatum	I (1)
Pohlia nutans	I (1)
Polytrichum piliferum	I (1)
Porpidia rugosa	I (1)
Porpidia superba	I (1)
Pseudotaxiphyllum elegans	I (1)
Racomitrium aquaticum	I (1)
Rhizocarpon oederi	I (1)
Rhizocarpon submodestum	I (1)
Trichostomum tenuirostre	I (1)
Umbilicaria deusta	I (1)
Rock	V (2-8)
Deschampsia flexuosa	I (1-2)
Galium saxatile	I (1-2)
Cryptogramma crispa	I (1-2)
Festuca vivipara	I (1-2)

Vaccinium myrtillus	I (4)
Saxifraga stellaris	I (2)
Nardus stricta	I (1)
Oxalis acetosella	I (1)
Slope (degrees)	33 (0-75)
Shade	None
Run off	None to slight (to moderate)
Drainage	Poor to good
Rain shelter	None
Altitude (m)	870 (480-1145)
Number of samples	62

3.3.18 SS E2 Andreaea rupestris-Stereocaulon vesuvianum community (Table 23)

Synonyms

None are known.

Constant species

Andreaea rupestris, Cladonia diversa, Racomitrium sudeticum and Stereocaulon vesuvianum.

Description and ecology

This is a variable community comprising combinations of the small bryophytes *Andreaea* rupestris and *Racomitrium sudeticum*, the macrolichen *Stereocaulon vesuvianum*, and crustose lichens including *Micarea lignaria*, *Porpidia tuberculosa*, *Rhizocarpon geographicum*, and *R. hochstetteri*.

The community occurs (rarely) on fine scree, on isolated boulders, boulders in block scree, and steep bedrock faces. Stands are variable in appearance, from boulder tops speckled with the green or blackish cushions of *R. sudeticum*, to damp rock faces with sparse *Andreaea rupestris*, *Micarea lignaria* and abundant dull-coloured colonies of algae. Occasionally *A. rupestris* forms extensive blackish colonies on flushed rocks, forming stands with a similar appearance to L1 and with many of the same associated species, including *Porpidia irrigua*. The community requires a certain amount of dampness, either from a humid climate or from a relatively water-retentive rock surface; it avoids hard acid rocks, and is often best developed on basic igneous rocks such as dolerite, in close proximity to A2, C1 and others.

The community is divided into three sub-communities to take account of the variation in composition and appearance of stands of this community. This treatment was partly supported by a TWINSPAN analysis performed on this group of quadrats, which showed a division into a group which had *Andreaea rupestris* and *Stereocaulon vesuvianum* preferential (equivalent in part to E2a and E2b) and a group with *Racomitrium sudeticum* and *Cladonia subcervicornis* preferential (equivalent in part to E2c). Stands of the subcommunities often occur closely together.

Sub-community SS E2a: *Andreaea rupestris* is dominant, but *Racomitrium* and *Stereocaulon* are absent or very sparse. This is based on three samples were on damp rock, two of them containing *Porpidia irrigua*.

Sub-community SS E2b: *Andreaea rupestris, Racomitrium sudeticum* and *Stereocaulon vesuvianum* are all constant, occurring in various combinations of abundance.

Sub-community SS E2c: *Racomitrium sudeticum* occurs at Domin 5 or more, and exceeds *Stereocaulon* and *Andreaea* in abundance.

Annex I habitats

Siliceous scree of the montane to snow levels (*Androsacetalia alpinae* and *Galeopsietalia ladani*): the community is frequent on block scree, rarely on fine scree.

Conservation interest

The Nationally Scarce *Porpidia irrigua* is occasional, and there are a few records of other Nationally Scarce species including *Aspicilia epiglypta* and *Lithographa tesserata*.

Differentiation from other communities

E1 differs in the presence of a number of species which indicate damp rock, see under that community for details. F2 differs from sub-community E2c in the occurrence of additional species of *Racomitrium*, especially *R. affine* and *R. heterostichum*.

Coverage and integrity

A reasonable number of samples are available, but the variation in this community is difficult to understand. It is possible that other ways of dividing this group could be as informative as the division used here.

Table 23: Floristic and environmental data for SS E2 *Andreaea rupestris-Stereocaulon vesuvianum* community

Species/Environmental factor	Constancy class (min-max cover)/Environmental data			
	Sub- community SS E2a	Sub- community SS E2b	Sub- community SS E2c	Community SS E2
Andreaea rupestris	V (5-7)	V (1-7)	V (1-5)	V (1-7)
Racomitrium sudeticum		IV (1-5)	V (5-8)	IV (1-8)
Stereocaulon vesuvianum	II (1)	IV (2-8)	III (1-4)	IV (1-8)
Cladonia diversa	V (1-4)	IV (1-4)	IV (1-2)	IV (1-4)
Rhizocarpon geographicum	II (4)	II (1-4)	III (2-5)	III (1-5)
Porpidia irrigua	IV (5)	III (1-5)	III (2-5)	III (1-5)
Porpidia tuberculosa	II (4)	IV (1-5)	III (1-4)	III (1-5)
Micarea lignaria var. lignaria	II (3)	III (1-3)	II (1-3)	III (1-3)
Cladonia subcervicornis		II (3-6)	IV (1-5)	II (1-6)
Racomitrium lanuginosum		I (1-5)	III (1-5)	II (1-5)
Miriquidica leucophaea		II (2-5)	III (1-4)	II (1-5)
Pertusaria corallina		II (1-5)	I (1)	II (1-5)
Micarea leprosula	II (2)	II (1-5)		II (1-5)

Rhizocarpon reductum	II (1)	I (1)	III (1-4)	II (1-4)
Lecanora intricata	. ,	I (2-4)	III (1-2)	II (1-4)
Rhizocarpon hochstetteri		III (1-4)	II (2-4)	II (1-4)
Trapelia coarctata	V (1-2)	I (1-4)	II (1-2)	II (1-4)
Stereocaulon evolutum	, ,	I (6-7)	,	I (6-7)
Aspicilia epiglypta		, ,	I (5)	I (5)
Aspicilia cinerea		I (5)	,	I (5)
Aspicilia caesiocinerea		. ,	I (4)	I (4)
Grimmia curvata			I (4)	I (4)
Lecidea fuscoatra			I (4)	I (4)
Stereocaulon plicatile/tornense			I (4)	I (4)
Lithographa tesserata	II (4)		,	I (4)
Porpidia macrocarpa	,	I (4)	II (2-5)	I (2-5)
Cladonia cyathomorpha		,	II (2-5)	I (2-5)
Lepraria caesioalba		I (2-4)	I (2)	I (2-4)
Andreaea rothii subsp. rothii		I (4)	I (2)	I (2-4)
Trapelia involuta	II (2)	I (2)	I (2-3)	I (2-3)
Ionaspis odora			I (2)	I (2)
Diplophyllum albicans	II (2)	I (2)	I (2)	I (2)
Cladonia macilenta		I (2)	I (2)	I (2)
Polytrichum piliferum		I (2)	I (2)	I (2)
Buellia aethalea (all morphs)			I (2)	I (2)
Marsupella emarginata			I (2)	I (2)
Miriquidica complanata			I (2)	I (2)
Arthrorhaphis citrinella	II (2)	I (2)	, ,	I (2)
Campylopus atrovirens		I (2)		I (2)
Cladonia bellidiflora		I (2)		I (2)
Gymnomitrion crenulatum		I (2)		I (2)
Lecidea lapicida		I (2)		I (2)
Micarea subnigrata		I (2)		I (2)
Porpidia islandica		I (2)		I (2)
Porpidia melinodes		I (2)		I (2)
Micarea coppinsii	II (2)	I(1)		I (2)
Fuscidea recensa	II (2)	, ,		I (2)
Lepraria atlantica	II (2)			I (2)
Pogonatum urnigerum	II (2)			I (2)
Racodium rupestre	II (2)			I (2)
Trapeliopsis granulosa	II (2)			I (2)
Lecidea swartzioidea			III (1-5)	I (1-5)
Racomitrium fasciculare		I (1-5)	II (2-4)	I (1-5)
Lecidea pycnocarpa f. sorediata		I (1-5)	I (2)	I (1-5)
Immersaria athroocarpa		I (1-4)	II (1-2)	I (1-4)
Tephromela atra		I (1)	I (2-4)	I (1-4)
Kiaeria blytii		I (1-4)	I (1-2)	I (1-4)
Lecidea lithophila		I (4)	I (1-2)	I (1-4)
Gymnomitrion obtusum		I (2-4)	I (1)	I (1-4)
Trapelia placodioides	IV (1)	I (1-4)	I (1)	I (1-4)
Fuscidea lygaea		I (1-4)	I (1)	I (1-4)

Lecanora soralifera	II (1)	I (2-4)		I (1-4)
Stereocaulon leucophaeopsis	(-)	_ (_ ',	II (1-3)	I (1-3)
Lecanora polytropa		I (1-2)	III (1-2)	I (1-2)
Trapelia obtegens		, ,	I (1-2)	I (1-2)
Amygdalaria pelobotryon		I (1-2)	I (1)	I (1-2)
Lecidea phaeops		I (1)	I (2)	I (1-2)
Rhizocarpon lavatum		II (1-2)	I (1)	I (1-2)
Cladonia alpina		I (1-2)	I (1)	I (1-2)
Cladonia cervicornis	II (2)	I (2)	I (1)	I (1-2)
Micarea angulosa ad int.		I (2)	I (1)	I (1-2)
Epigloea soleiformis	II (1)	I (1-2)		I (1-2)
Placopsis lambii			I (1)	I (1)
Pohlia nutans			I (1)	I (1)
Cetraria aculeata			I (1)	I (1)
Dicranum scoparium			I (1)	I (1)
Hypnum andoi			I (1)	I (1)
Lecidea confluens			I (1)	I (1)
Ochrolechia androgyna			I (1)	I (1)
Parmelia saxatilis			I (1)	I (1)
Porpidia crustulata			I (1)	I (1)
Racomitrium heterostichum			I (1)	I (1)
Scoliciosporum umbrinum			I (1)	I (1)
Sphaerophorus fragilis			I (1)	I (1)
Sphaerophorus globosus			I (1)	I (1)
Umbilicaria cylindrica			I (1)	I (1)
Andreaea rothii subsp. falcata		I (1)		I (1)
Aspicilia grisea		I (1)		I (1)
Aspicilia intermutans		I (1)		I (1)
Baeomyces rufus		I (1)		I (1)
Cladonia floerkeana		I (1)		I (1)
Coccotrema citrinescens		I (1)		I (1)
Fuscidea kochiana		I (1)		I (1)
Lecidea pycnocarpa f. pycnocarpa		I (1)		I (1)
Lepraria borealis		I (1)		I (1)
Lepraria nivalis		I (1)		I (1)
Marsupella adusta		I (1)		I (1)
Racomitrium affine		I (1)		I (1)
Tremolechia atrata		I (1)		I (1)
Cystocoleus ebeneus	II (1)	1(1)		I (1)
Andreaea megistospora	11 (1)		I (3)	(I (3)
Porina lectissima			I (3)	(I (3)
Gymnomitrion concinnatum	II (3)		- (0)	(I (3)
Rock	V (4-8)	V (4-8)	V (4-6)	V (4-8)
Slope (degrees)	55 (10-80)	55 (15-90)	36 (0-110)	49 (10-110)
Shade	None	None (to	None (to	None (to
		slight)	slight)	slight)

Run off	Slight to	None to	None to	None to
	moderate	slight (to	slight (to	moderate
		moderate)	moderate)	
Drainage	(Poor-)	Poor to good	(Poor-)	Moderate to
	moderate to		moderate to	good
	good		good	
Rain shelter	None	None (to	None	None
		slight)		
Altitude (m)	387 (250-	597 (250-	766 (280-	250-1140
	550)	1140)	1050)	
Number of samples	3	20	12	35

3.3.19 SS E3 Andreaea rupestris-Gymnomitrion community (Table 24)

Synonyms

None are known.

Constant species

Andreaea rupestris, Cladonia subcervicornis, Gymnomitrion obtusum, Micarea lignaria, Porpidia tuberculosa and Stereocaulon vesuvianum.

Description and ecology

This community is dominated by small bryophytes, including *Andreaea rupestris* and *Racomitrium sudeticum*. These are found in related communities, but the present community is defined by the presence of one of the small hepatics *Gymnomitrion crenulatum* and *G. obtusum* (with at least 4% cover and usually more than 10%).

The community develops on unshaded and well-drained rocks, mostly typically on steep faces, which receive a certain amount of run-off, so that they are often damp, but not strongly flushed. Stands are often dull grey and brown from the abundance of *Gymnomitrion*. The community is found on boulders in block scree or amongst turf, and on bedrock and cliff faces. It can grade rapidly into others with a slight change in conditions: into L1 on more strongly flushed faces, and into A1, A2 and C1a on less damp surfaces.

Annex I habitats

Siliceous scree of the montane to snow levels (*Androsacetalia alpinae* and *Galeopsietalia ladani*): the community is frequent on block scree, but is more typical of bedrock and large isolated boulders.

Conservation interest

The typical species of this community are widespread.

Differentiation from other communities

E3 is distinguished from E1 and E2 by the presence of *Gymnomitrion crenulatum* or *G. obtusum* at >4% (borderline) or >10% cover. Other species that are preferential for E3 are few but include *Arthrorhaphis citrinella* (at very low cover) and *Toninia thiopsora* (scarce).

Coverage and integrity

This community is reasonably well covered by samples. The community is based mainly on the abundance of a single genus, but this community was separated reasonably well from related stands in the TWINSPAN analysis. Samples often contain only one species of *Gymnomitrion*, but they can occur together in samples, and there seems no firm ground for dividing the present community into two based on the occurrence of one or the other of the species.

Table 24: Floristic and environmental data for SS E3 *Andreaea rupestris-Gymnomitrion* community

Indreaea rupestris Itereocaulon vesuvianum Iticarea lignaria Itymnomitrion obtusum Itidatoria subcervicornis Itymnomitrion crenulatum Iterorhaphis citrinella Itiladonia diversa Itilado	Constancy class
Indreaea rupestris Itereocaulon vesuvianum Itereocaulon vesuvianum Itereocaulon obtusum Itereocaulosa Itereocaulos	nin-max cover)/
tereocaulon vesuvianum licarea lignaria liymnomitrion obtusum orpidia tuberculosa liadonia subcervicornis liymnomitrion crenulatum acomitrium sudeticum rthrorhaphis citrinella liadonia diversa liplophyllum albicans licarea leprosula darsupella emarginata ertusaria coralline lepraria caesioalba lampylopus atrovirens darsupella adusta loninia thiopsora larquelia placodioides lepraria atlantica orpidia cinereoatra lecidea pycnocarpa f. pycnocarpa lirapelia involuta lecidea pycnocarpa f. sorediata liymnomitrion concinnatum acomitrium fasciculare	vironmental data
ficarea lignaria fymnomitrion obtusum orpidia tuberculosa Fladonia subcervicornis fymnomitrion crenulatum acomitrium sudeticum rthrorhaphis citrinella Fladonia diversa Flicarea leprosula Marsupella emarginata fertusaria coralline epraria caesioalba fampylopus atrovirens Marsupella adusta foninia thiopsora frapelia placodioides epraria atlantica orpidia cinereoatra ecidea pycnocarpa f. pycnocarpa frapelia involuta ecidea pycnocarpa f. sorediata fymnomitrion concinnatum acomitrium fasciculare	IV (1-7)
Tymnomitrion obtusum Torpidia tuberculosa Tladonia subcervicornis Tymnomitrion crenulatum Taccomitrium sudeticum Torthrorhaphis citrinella Tladonia diversa Tiplophyllum albicans Ticarea leprosula Tarsupella emarginata Tertusaria coralline Terpraria caesioalba Tampylopus atrovirens Tarsupella adusta Torninia thiopsora Torapelia placodioides Terpraria atlantica Torpidia cinereoatra Terapelia involuta Terapelia involuta Terapelia involuta Terapelia involuta Terapelia pycnocarpa f. sorediata Tymnomitrion concinnatum Terapolitica interioriculare	IV (1-6)
Cladonia subcervicornis Cladonia subcervicornis Clymnomitrion crenulatum Clacomitrium sudeticum Cladonia diversa Clarsupella emarginata Clarsupella emarginata Clarsupella emarginata Clarsupella emarginata Clarsupella adusta Clarsupella adusta Coninia thiopsora Clarsupelia placodioides Clarpelia placodioides Clarpelia cinereoatra Clarpelia cinereoatra Clarpelia involuta C	IV (1-3)
Aladonia subcervicornis Symnomitrion crenulatum accomitrium sudeticum rthrorhaphis citrinella Siladonia diversa Siplophyllum albicans Sicarea leprosula Sicarea leprosula Sicarea coralline Sertusaria coralline Sepraria caesioalba Sampylopus atrovirens Sicarealelia placodioides Sepraria atlantica Sorpidia cinereoatra Secidea pycnocarpa f. pycnocarpa Strapelia involuta Secidea pycnocarpa f. sorediata Symnomitrion concinnatum accomitrium fasciculare	IV (1-7)
Symnomitrion crenulatum accomitrium sudeticum rthrorhaphis citrinella Sladonia diversa Siplophyllum albicans Micarea leprosula Marsupella emarginata Sertusaria coralline Sepraria caesioalba Sampylopus atrovirens Marsupella adusta Soninia thiopsora Grapelia placodioides Sepraria atlantica Sorpidia cinereoatra Secidea pycnocarpa f. pycnocarpa Grapelia involuta Secidea pycnocarpa f. sorediata Symnomitrion concinnatum accomitrium fasciculare	IV (1-7)
acomitrium sudeticum rthrorhaphis citrinella Fladonia diversa Fiplophyllum albicans Flicarea leprosula Flarsupella emarginata ertusaria coralline epraria caesioalba Flampylopus atrovirens Flarsupella adusta Foninia thiopsora Frapelia placodioides epraria atlantica Forpidia cinereoatra ecidea pycnocarpa f. pycnocarpa frapelia involuta ecidea pycnocarpa f. sorediata Flymnomitrion concinnatum faccomitrium fasciculare	IV (1-5)
rthrorhaphis citrinella Fladonia diversa Fiplophyllum albicans Flicarea leprosula Flarsupella emarginata Fertusaria coralline Ferraria caesioalba Flarsupella adusta Foninia thiopsora Frapelia placodioides Ferraria atlantica Forpidia cinereoatra Fecidea pycnocarpa f. pycnocarpa Frapelia involuta Fecidea pycnocarpa f. sorediata Fymnomitrion concinnatum Facomitrium fasciculare	III (3-8)
Eladonia diversa Diplophyllum albicans Dicarea leprosula Diarsupella emarginata Dertusaria coralline Depraria caesioalba Diampylopus atrovirens Diarsupella adusta Dininia thiopsora Dirapelia placodioides Depraria atlantica Derpidia cinereoatra Decidea pycnocarpa f. pycnocarpa Dirapelia involuta Decidea pycnocarpa f. sorediata Diymnomitrion concinnatum Decomitrium fasciculare	III (1-7)
Diplophyllum albicans Micarea leprosula Marsupella emarginata Pertusaria coralline Pepraria caesioalba Marsupella adusta Moninia thiopsora Prapelia placodioides Pepraria atlantica Porpidia cinereoatra Pecidea pycnocarpa f. pycnocarpa Prapelia involuta Pecidea pycnocarpa f. sorediata Pymnomitrion concinnatum Acomitrium fasciculare	II (1-2)
Aicarea leprosula Aarsupella emarginata Pertusaria coralline Pepraria caesioalba Campylopus atrovirens Aarsupella adusta Poninia thiopsora Prapelia placodioides Pepraria atlantica Porpidia cinereoatra Pecidea pycnocarpa f. pycnocarpa Prapelia involuta Pecidea pycnocarpa f. sorediata Pymnomitrion concinnatum Pacomitrium fasciculare	II (1-2)
Marsupella emarginata Pertusaria coralline Pepraria caesioalba Pampylopus atrovirens Parsupella adusta Poninia thiopsora Papelia placodioides Pepraria atlantica Porpidia cinereoatra Pecidea pycnocarpa f. pycnocarpa Prapelia involuta Pecidea pycnocarpa f. sorediata Pymnomitrion concinnatum Pacomitrium fasciculare	II (1-4)
ertusaria coralline epraria caesioalba Tampylopus atrovirens Marsupella adusta foninia thiopsora Trapelia placodioides epraria atlantica forpidia cinereoatra ecidea pycnocarpa f. pycnocarpa frapelia involuta ecidea pycnocarpa f. sorediata Tymnomitrion concinnatum acomitrium fasciculare	II (1-4)
epraria caesioalba Tampylopus atrovirens Tarsupella adusta Toninia thiopsora Trapelia placodioides Trapelia atlantica Torpidia cinereoatra Trapelia involuta Trapelia involuta Trapelia pycnocarpa f. sorediata Trymnomitrion concinnatum Trymnomitrium fasciculare	II (2-6)
Tampylopus atrovirens Marsupella adusta Joninia thiopsora Jorapelia placodioides Jorpidia cinereoatra Jecidea pycnocarpa f. pycnocarpa Jerapelia involuta Jecidea pycnocarpa f. sorediata Jymnomitrion concinnatum Jacomitrium fasciculare	II (1-4)
Marsupella adusta Soninia thiopsora Trapelia placodioides Experaria atlantica Experica pycnocarpa f. pycnocarpa Experica involuta Experica pycnocarpa f. sorediata Experica pycnocarpa f. sorediata Experica pycnocarpa f. sorediata Experica pycnocarpa f. sorediata	II (1-5)
oninia thiopsora frapelia placodioides epraria atlantica forpidia cinereoatra ecidea pycnocarpa f. pycnocarpa frapelia involuta ecidea pycnocarpa f. sorediata fymnomitrion concinnatum acomitrium fasciculare	II (1-4)
rapelia placodioides epraria atlantica orpidia cinereoatra ecidea pycnocarpa f. pycnocarpa frapelia involuta ecidea pycnocarpa f. sorediata fymnomitrion concinnatum acomitrium fasciculare	I (1-4)
epraria atlantica orpidia cinereoatra ecidea pycnocarpa f. pycnocarpa rapelia involuta ecidea pycnocarpa f. sorediata fymnomitrion concinnatum acomitrium fasciculare	I (1-4)
corpidia cinereoatra ecidea pycnocarpa f. pycnocarpa frapelia involuta ecidea pycnocarpa f. sorediata fymnomitrion concinnatum acomitrium fasciculare	I (1-4)
ecidea pycnocarpa f. pycnocarpa rapelia involuta ecidea pycnocarpa f. sorediata symnomitrion concinnatum acomitrium fasciculare	I (1-4)
rapelia involuta ecidea pycnocarpa f. sorediata fymnomitrion concinnatum acomitrium fasciculare	I (1-4)
ecidea pycnocarpa f. sorediata Symnomitrion concinnatum acomitrium fasciculare	I (1-3)
Symnomitrion concinnatum acomitrium fasciculare	I (1-3)
acomitrium fasciculare	I (2-4)
Ÿ	I (1-4)
	I (1-4)
orpidia irrigua ined.	I (1-2)
aeomyces rufus	I (1)
orpidia rugosa	I (1-5)

Andreaea rothii subsp. falcata	I (1-4)
Rhizocarpon lavatum	I (1-4)
Micarea coppinsii	I (2-3)
Lecidea phaeops	I (2-3)
	I (1-2)
Cephaloziella spp.	` '
Kiaeria blyttii	I (1-2)
Lithographa tesserata	I (1-2)
Ochrolechia androgyna	I (1-2)
Porpidia macrocarpa	I (1-2)
Racomitrium lanuginosum	I (1)
Trapelia coarctata	I(1)
Coccotrema citrinescens	I (1-5)
Lepraria borealis	I (2-4)
Stigonema spp.	I (2-4)
Amygdalaria pelobotryon	I (1-4)
Cladonia cervicornis	I (1-4)
Racomitrium ellipticum	I (1-3)
Fuscidea cyathoides	I (2)
Stereocaulon leucophaeopsis	I (2)
Ainoa mooreana	I (1-2)
Andreaea alpina	I (1-2)
Andreaea rothii (both subsp.)	I (1-2)
Baeomyces placophyllus	I (1-2)
Trapeliopsis granulosa	I (1-2)
Epigloea soleiformis	I (1)
Fuscidea gothoburgensis	I (1)
Fuscidea lygaea	I (1)
Lophozia sudetica	I (1)
Pertusaria pseudocorallina	I (1)
Fuscidea intercincta	I (5)
Rhizocarpon geographicum	I (5)
Rhizocarpon hochstetteri	I (5)
Calvitimela aglaea	I (4)
Catolechia wahlenbergii	I (4)
Lecanora intricata	I (2)
Marsupella alpina	I (2)
Micarea subnigrata	I (2)
Placopsis lambii	I (2)
Polytrichum alpinum	I (2)
Porpidia melinodes	I (2)
Protothelenella corrosa	I (2)
Rhizocarpon reductum	I (2)
Sphaerophorus globosus	I (2)
Andreaea rothii subsp. rothii	I (1)
Cladonia alpina	I (1)
Cladonia macilenta	I (1)
Ditrichum zonatum var. zonatum	I (1)
Fuscidea praeruptorum	I (1)
	` '

T	T (4)	
Fuscidea recensa	I (1)	
Lecanora gangaleoides	I (1)	
Lecanora soralifera	I (1)	
Massalongia carnosa	I (1)	
Opegrapha gyrocarpa	I (1)	
Parmelia saxatilis	I (1)	
Pertusaria lactea	I (1)	
Pilophorus strumaticus	I (1)	
Polytrichum piliferum	I (1)	
Porpidia contraponenda	I (1)	
Porpidia speirea	I (1)	
Protopannaria pezizoides	I (1)	
Racomitrium affine	I (1)	
Sphaerophorus fragilis	I (1)	
Trapeliopsis flexuosa	I (1)	
Rock	V (1-7)	
Deschampsia flexuosa	I (1)	
Slope (degrees)	74 (40-100)	
Aspect (degrees)		
Shade	None	
Run off	Slight to moderate	
Drainage	(Moderate to) good	
Rain shelter	None to slight	
Altitude (m)	230-925	
Number of samples	33	

3.3.20 SS F1 Rhizocarpon geographicum-Umbilicaria cylindrica community (Table 25)

Synonyms

Umbilicarietum cylindricae (Frey) Frey "typical" (James et al, 1977).

Constant species

Lecanora intricata, Miriquidica leucophaea and Rhizocarpon geographicum.

Description and ecology

This is a community containing macrolichens including *Cornicularia normoerica*, *Melanelia commixta*, *Pseudephebe pubescens*, *Umbilicaria cylindrica* and *U. torrefacta*. These individually do not occupy more than 25% of the sample and crustose lichens are also present, including *Lecanora intricata*, *L. polytropa*, *Rhizocarpon geographicum* and *Tephromela atra*.

The community occurs on unshaded and often gently sloping surfaces on the upper surfaces of outcrops of bedrock, isolated boulders, and boulders in block scree. Stands are sometimes weakly associated with a bird-perch; at other sites (for instance Cross Fell) the sharply drained conditions at the apices of boulders seem to be more important than increased nutrient supply.

Allantoparmelia alpicola and Melanelia commixta (at Cross Fell, North Pennines) seem to indicate a more montane community than stands with *Umbilicaria cylindrica*, but there are insufficient samples to allow a division of this community at present.

Annex I habitats

Siliceous scree of the montane to snow levels (*Androsacetalia alpinae* and *Galeopsietalia ladani*): this community sometimes occurs on boulders in block scree.

Conservation interest

Allantoparmelia alpicola and Melanelia commixta are Nationally Scarce.

Differentiation from other communities

Many stands are very similar to A1 and A2; the present community is defined by the characteristic macrolichens occurring at >10% cover. F2 differs in the dominance of species of the macrolichens *Hypogymnia*, *Parmelia*, *Pseudevernia* and others.

Coverage and integrity

Few stands of this community are available, and at many sites it was genuinely rare. Many more samples need to be studied, especially from the central and eastern Highlands, where communities like this are likely to be well developed.

Table 25: Floristic and environmental data for SS F1 *Rhizocarpon geographicum-Umbilicaria cylindrica* community

Species/Environmental factor	Constancy class
	(min-max cover)/
	Environmental data
Rhizocarpon geographicum	V (4-5)
Lecanora intricata	IV (1-5)
Miriquidica leucophaea	III (1-5)
Umbilicaria cylindrica	III (2-5)
Porpidia tuberculosa	III (2-5)
Racomitrium sudeticum	III (2-5)
Lecanora polytropa	III (1-4)
Tephromela atra	II (2-5)
Pseudephebe pubescens	II (1-5)
Umbilicaria torrefacta	II (2-5)
Lecidea swartzioidea	II (1-5)
Schaereria fuscocinerea	II (1-5)
Andreaea rupestris	II (1-4)
Micarea lignaria	II (1-2)
Melanelia commixta	II (2-5)
Parmelia omphalodes	II (2-4)
Rhizocarpon hochstetteri	II (1-4)

	T (0.5)	
Cornicularia normoerica	I (2-5)	
Sphaerophorus globosus	I (1-5)	
Adelolechia pilati	I (7)	
Fuscidea cyathoides	I (4-7)	
Lecanora gangaleoides	I (5-6)	
Parmelia saxatilis	I (5)	
Allantoparmelia alpicola	I (4-5)	
Umbilicaria polyphylla	I (4-5)	
Fuscidea kochiana	I (2-5)	
Miriquidica lulensis	I (4)	
Racomitrium lanuginosum	I (4)	
Trentepohlia iolithus	I (2-4)	
Lecidea pycnocarpa f. sorediata	I (2-4)	
Ochrolechia tartarea	I (2-4)	
Fuscidea lygaea	I (1-4)	
Gymnomitrion obtusum	I (1-4)	
Umbilicaria proboscidea	I (1-4)	
Aspicilia caesiocinerea	I (3)	
Kiaeria blyttii	I (2)	
Rhizocarpon copelandii	I (2)	
Acarospora fuscata	I (2)	
Andreaea rothii	I (2)	
Micarea subnigrata	I (2)	
Ochrolechia androgyna	I (2)	
Porpidia cinereoatra	I (2)	
Rimularia furvella	I (2)	
Tetralophozia setiformis	I (2)	
Trapelia involuta	I (2)	
Schaereria cinereorufa	I (1-2)	
Stereocaulon vesuvianum	I (1-2)	
Pertusaria coralline	I (1-2)	
Lecidea lacteal	I (1)	
Protoparmelia badia	I (1)	
Rhizocarpon reductum	I (1)	
Stereocaulon evolutum	I (1)	
Cladonia diversa	I (1)	
Cladonia subcervicornis	I (1)	
Clauzadeana macula	I (1)	
Immersaria athroocarpa	I(1)	
Micarea leprosula	I(1)	
Ochrolechia frigida	I(1)	
Placynthiella icmalea	I(1)	
Rhizocarpon lecanorinum	I(1)	
Stereocaulon leucophaeopsis	I(1)	
Rock	V (2-7)	
Slope (degrees)	33 (10-55)	
Aspect (degrees)	22 (10 35)	
Shade	None	
NIIMWV	TOHO	

Run off	None to slight
Drainage	Moderate to good
Rain-shelter	None
Altitude (m)	315-890
Number of samples:	17

3.3.21 SS F2 Parmelia saxatilis-P. omphalodes community (Table 26)

Synonyms

Parmelietum omphalodis DR. (James et al, 1977), Pseudevernietum furfuraceae (Hil.) Kalb. (James et al, 1977)

Constant species

Parmelia saxatilis.

Description and ecology

A community dominated by macrolichens including *Parmelia discordans*, *P. omphalodes*, *P. saxatilis*, *Platismatia glauca* and *Pseudevernia furfuracea*, often mixed with or replaced by the pleurocarpous moss *Hypnum andoi*. A few crustose lichens indicative of slight enrichment may occur, including *Acarospora fuscata* and *Candelariella coralliza*, but macrolichens usually dominate to the exclusion of most crusts. Stands frequently contain areas where patches of macrolichens or moss have fallen away to expose bare rock; these areas are sometimes colonised by pioneer crustose lichens including *Trapelia involuta*, but in most cases it appears that the relatively fast-growing macrolichens or mosses re-establish before a well-developed crustose community can develop. There is no evidence that there is a cyclical succession of communities here.

The community develops on the upper surface of low outcrops or on boulders, usually where there is some nutrient-enrichment from bird perching or other sources, or on low bedrock receiving run-off from adjacent turf. It may occur adjacent to H1, but outside the zone of intense enrichment experienced by that community. Other communities including A1, A2, and E2 may surround the community. Hypnum andoi is often seen forming a green 'cap' on boulders, but it is frequently mixed with *Parmelia saxatilis* and other species, so such stands are included here. The development of Hypnum is restricted by exposed conditions, but within woodland it is often be abundant on similar boulders. On pollution-stressed rocks in the Peak District, some stands of the community were poorly developed, with Parmelia species at low cover (25% or less), together with other species including Lepraria caesioalba and Ochrolechia androgyna, the latter sometimes occurring in a zone nearer to the source of enrichment than Parmelia-rich areas. Species-poor stands from the Peak District, with Arctoparmelia incurva, are also provisionally included in F2. A stand in Eryri (2002-435) had an unusually well-developed macrolichen community for this region, containing Bryoria fuscescens and Tuckermannopsis chlorophylla in addition to Parmelia saxatilis and other species. The stand occurred below a bird perch (with H1) but on a high face; possibly the unusual combination of exposure and enrichment were responsible for the presence of the stand.

Samples were recorded from 190 m to 890 m (in Eryri) altitude. The community is best developed at relatively low altitudes.

Two sub-communities are recognized:

SS F2a: *Hypnum andoi* < Domin 7, not exceeding the cover of macrolichens.

SS F2b: *Hypnum andoi* dominant, at Domin 7 or greater, and exceeding the cover of macrolichens.

Annex I habitats

Siliceous scree of the montane to snow levels (*Androsacetalia alpinae* and *Galeopsietalia ladani*): the community occurs occasionally on boulders in block scree.

Conservation interest

The typical species of this community are widespread.

Differentiation from other communities

F3 is closely related to F2 but differs in the abundance of *Xanthoparmelia conspersa*. F7 is another community found on the tops of boulders, but *Racomitrium* spp. are prominent in this community.

Coverage and integrity

This community is reasonably well covered by samples, but the relationships of this community need more study because at present there are extremely few constant or frequent species. The distinction between the *Pseudevernietum furfuraceae* and the *Parmelietum omphalodis* made by James *et al* (1977) may well indicate a real distinction, but no distinction could be made on the basis of the samples in this study.

Table 26: Floristic and environmental data for SS F2 *Parmelia saxatilis-P. omphalodes* community

Species/Environmental factor	Constancy class (min-max cover)/Environmental data		
	Sub-community	Sub-community	Community
	SS F2a	SS F2b	SS F2
Parmelia saxatilis	IV (1-9)	II (1-4)	IV (1-9)
Parmelia omphalodes	III (1-8)	I (5)	III (1-8)
Hypnum andoi	II (1-6)	V (7-8)	III (1-8)
Lecanora polytropa	III (1-5)	II (1-4)	III (1-5)
Ochrolechia androgyna	II (1-7)	I (1)	II (1-7)
Pseudevernia furfuracea	II (1-6)		II (1-6)
Platismatia glauca	II (1-8)	II (1-5)	II (1-6)
Trapelia involuta	II (1-5)	I (3)	II (1-5)
Rhizocarpon geographicum	II (1-5)	I (1)	II (1-5)
Miriquidica leucophaea	II (1-5)	I (2)	II (1-5)
Lecanora intricata	II (1-4)	II (2-4)	II (1-4)

Fuscidea cyathoides	I (1-4)	I (2)	II (1-4)
Cladonia diversa	II (1-4)	I (1)	II (1-4)
Arctoparmelia incurva	I (6)		I (6)
Parmelia discordans	I (5-7)		I (5-7)
Bryoria fuscescens	I (2-5)		I (5)
Sphaerophorus fragilis	I (5)		I (5)
Tuckermannopsis chlorophylla	I (5)		I (5)
Cystocoleus ebeneus	I (4)		I (4)
Cladonia floerkeana	I (4)		I (4)
Cornicularia normoerica	I (4)		I (4)
Kiaeria blytii	I (4)		I (4)
Lecanora soralifera	I (4)		I (4)
Lepraria rigidula	I (4)		I (4)
Rimularia mullensis	I (4)		I (4)
Rinodina atrocinerea	I (4)		I (4)
Scapania gracilis	I (4)		I (4)
Stereocaulon leucophaeopsis	I (4)		I (4)
Umbilicaria torrefacta	I (4)		I (4)
Cladonia pyxidata		I (4)	I (4)
Lepraria incana		I (4)	I (4)
Stereocaulon evolutum	I (3)	I (1)	I (3)
Barbilophozia attenuata	I (3)		I (3)
Umbilicaria cylindrica	I (3)		I (3)
Lasallia pustulata	I (2-8)	I (6)	I (2-8)
Dicranum scoparium	I (2-5)	IV (2-5)	I (2-5)
Diplophyllum albicans	I (2-4)		I (2-4)
Placynthiella icmalea	I (2-4)		I (2-4)
Racomitrium affine	I (2-4)		I (2-4)
Umbilicaria polyphylla	I (2-4)		I (2-4)
Andreaea rupestris	I (2)	III (1-2)	I (2)
Polytrichum piliferum	I (2)		I (2)
Cladonia chlorophaea	I (2)		I (2)
Fuscidea kochiana	I (2)		I (2)
Trapeliopsis flexuosa	I (2)		I (2)
Cladonia furcata			I (2)
Lophozia ventricosa			I (2)
Acarospora sinopica	I (2)		I (2)
Andreaea rothii/megistospora	I (2)		I (2)
Arctoparmelia incurva	I (2)		I (2)
Cladonia polydactyla	I (2)		I (2)
Hypotrachyna revoluta	I (2)		I (2)
Ochrolechia inaequatula	I (2)		I (2)
Opegrapha gyrocarpa	I (2)		I (2)
Placynthiella icmalea	I (2)		I (2)
Polytrichum juniperum	I (2)		I (2)
Grimmia trichophylla		I (2)	I (2)
Rhytidiadelphus squarrosus		I (2)	I (2)
Parmelia sulcata	I (1-7)	I (1)	I (1-7)

Sphaerophorus globosus	I (1-6)	I(1)	I (1-6)
Aspicilia caesiocinerea	I (2-6)	I(1)	I (1-6)
Lepraria caesioalba	I (1-5)		I (1-5)
Racomitrium sudeticum	I (1-5)	III (1-4)	I (1-5)
Hypogymnia physodes	I (1-5)	I(1)	I (1-5)
Acarospora fuscata	I (1-5)		I (1-5)
Racomitrium fasciculare	I (1-5)	III (1-5)	I (1-5)
Cladonia squamosa var. squamosa	I (1-5)	()	I (1-5)
Usnea flammea	I (1-5)		I (1-5)
Racomitrium heterostichum	I (1-4)	I (2)	I (1-4)
Porpidia tuberculosa	I (1-4)	I (2)	I (1-4)
Campylopus flexuosus	I (1-4)	- (-)	I (1-4)
Candelariella coralliza	I (1-4)		I (1-4)
Rhizocarpon reductum	I (1-4)	I (2)	I (1-4)
Tephromela atra	I (1-4)	III (1)	I (1-4)
Hypogymnia tubulosa	I (1-4)	I (2)	I (1-4)
Melanelia fuliginosa subsp.	I (1-4)	I (1)	I (1-4)
fuliginosa	1 (1 1)	1(1)	1 (1 1)
Pertusaria coralline	I (1-4)	I (1)	I (1-4)
Aspicilia grisea	I (1-4)	1 (1)	I (1-4)
Porpidia irrigua ined.	I (1-4)		I (1-4)
Rimularia furvella	I (1-4)		I (1-4)
Cladonia subcervicornis	I (1-4)	II (1-2)	I (1-4)
Pertusaria pseudocorallina	I (1-4)	I (1)	I (1-4)
Ochrolechia tartarea	I (1-4)	I (1)	I (1-4)
Xanthoparmelia conspersa	I (4)		I (1-4)
Mycoblastus sanguinarius	I (1-4)		I (1-4)
Fuscidea lygaea	I (4)	I(1)	I (1-4)
Porpidia macrocarpa	I (1-2)	- (-)	I (1-2)
Cladonia alpina	I (1-2)		I (1-2)
Protoparmelia badia	I (1-2)		I (1-2)
Lecidea swartzioidea	I (1-2)	II (1-2)	I (1-2)
Andreaea rothii subsp. falcata	I (1)	()	I (1-2)
Micarea lignaria var. lignaria	I (1-2)	I (1)	I (1-2)
Cladonia cyathomorpha	I (1-2)		I (1-2)
Cladonia macilenta	I (1)	I (2)	I (1-2)
Trapelia coarctata	I (1)	- (-)	I (1-2)
Racomitrium lanuginosum	I (2)	IV (1-4)	I (1-2)
Micarea coppinsii	I (2)	I(1)	I (1-2)
Trapeliopsis granulosa	I (1)		I (1)
Lecidea lacteal	I (1)		I (1)
Buellia aethalea (all morphs)	I (1)		I (1)
Cladonia bellidiflora	I (2)	I (4)	I (1)
Cetraria muricata	I (1)	I (1)	I (1)
Porpidia crustulata	I (1)	I(1)	I (1)
Barbilophozia floerkei	(-/	(-/	I (1)
Stereocaulon vesuvianum			I (1)
Cephaloziella spp.	I (1)		I (1)
,	- \-/	ı	- \-/

Cetraria aculeate	I (1)		I (1)
Diploschistes scruposus	I (1)		I (1)
Fuscidea intercincta	I (1)		I (1)
Gymnocolea inflata	I (1)		I (1)
Lecidea fuscoatra	I (1)		I (1)
Lecidea lapicida	I (1)		I (1)
Lepraria borealis	I (1)		I (1)
Orthodontium lineare	I (1)		I (1)
Porina lectissima	I (1)		I (1)
Pseudephebe pubescens	I (1)		I (1)
Ramalina subfarinacea	I (1)		I (1)
Rhizocarpon lavatum	I (1)		I (1)
Rhizocarpon polycarpum	I (1)		I(1)
Schaereria fuscocinerea	I (1)		I (1)
Trapelia placodioides	I (1)		I (1)
Trentepohlia aurea	I(1)		I(1)
Aspicilia sp.	, ,	I (4)	I (1)
Bryum capillare		I (1)	I (1)
Hypnum jutlandicum		I (1)	I (1)
Porpidia cinereoatra		I (1)	I (1)
Antitrichia curtipendula		I (1)	I (1)
Rock	V (2-8)	V (2-5)	V (2-8)
Deschampsia flexuosa		I (1)	I (1)
Festuca vivipara			I (1)
Slope (degrees)	40 (0-90)	33 (0-80)	39 (0-90)
Shade	None (to slight)	None	None (to slight)
Run off	None to slight	None-slight	None to slight
	(to moderate)		(to moderate)
Drainage	(poor to)	Moderate-good	(Poor to)
	Moderate to		moderate to
	good		good
Rain shelter	None	None	None
Altitude (m)	479 (190-820)	558 (250-700)	490 (190-890)
Number of samples	54	6	60

3.3.22 SS F3 Xanthoparmelia conspersa community (Table 27)

Synonyms

Parmelietum glomelliferae Hil. (James et al, 1977).

Constant species

Fuscidea cyathoides, Lecanora intricate and Xanthoparmelia conspersa.

Description and ecology

This community is dominated by the yellowish grey foliose lichen *Xanthoparmelia conspersa*, accompanied by crustose lichens and sometimes small quantities of other

macrolichens (including *Parmelia saxatilis*) or mosses (including *Racomitrium heterostichum*). Crusts developed in the community that are indicative of nutrient-enrichment include the frequent *Candelariella coralliza* and the occasional *Rinodina atrocinerea*.

The community develops on nutrient-enriched and sometimes rather poorly drained surfaces of unshaded bedrock and the tops of boulders. Nutrient-enrichment is derived from bird perching and sometimes probably from sheep dung. Stands can occur near to H1. This is a relatively low-altitude community; samples have been recorded up to 400 m altitude.

Annex I habitats

The community was not found to be associated with any Annex I habitats.

Conservation interest

The typical species of this community are widespread.

Differentiation from other communities

This community is close floristically to F2, which differs in the absence or low cover of *Xanthoparmelia*. Few species are preferential for F3 rather than F2, but *Hypogymnia* physodes, *Platismatia glauca* and *Pseudevernia furfuracea* are preferential for F2.

Coverage and integrity

Few samples are available. Although this community is close to F2 the separation seems justified at present. No stands have been seen where *Xanthoparmelia* mixes freely with characteristic species of F2, although fragments of both these communities can occur on the same boulder.

Table 27: Floristic and environmental data for SS F3 Xanthoparmelia conspersa community

Species/Environmental factor	Constancy class (min-max cover)/ Environmental data
Xanthoparmelia conspersa	V (5-8)
Fuscidea cyathoides	IV (1-6)
Lecanora intricata	IV (1-3)
Candelariella coralliza	III (1-4)
Trapelia involuta	III (1-4)
Rinodina atrocinerea	II (4-5)
Lecidea lactea/swartzioidea	II (3-7)
Racomitrium aquaticum	II (3-5)
Aspicilia caesiocinerea	II (2-4)
Parmelia omphalodes	II (2-4)
Melanelia fuliginosa subsp. fuliginosa	II (2-3)
Rhizocarpon geographicum	II (2-3)
Miriquidica leucophaea	II (2)
Racomitrium heterostichum	II (1-5)
Hypnum andoi	II (1-4)

Parmelia saxatilis	II (1-4)
Andreaea rothii subsp. rothii	II (1-2)
Neofuscelia verruculifera	I (5)
Hypogymnia tubulosa	I (4)
Andreaea rothii subsp. falcata	I (3)
Protoparmelia badia	I (3)
Acarospora fuscata	I (2)
Andreaea rupestris	I (2)
Buellia aethalea (all morphs)	I (2)
Lecanora polytropa	I (2)
Pertusaria pseudocorallina	I (2)
Porpidia cinereoatra	I (2)
Porpidia rugosa	I (2)
Porpidia tuberculosa	I (2)
Rhizocarpon oederi	I (2)
Schaereria fuscocinerea	I (2)
Trapelia coarctata	I (2)
Umbilicaria torrefacta	I (2)
Andreaea rothii (either subsp.)	I (1)
Aspicilia grisea	I (1)
Cladonia cyathomorpha	I (1)
Cladonia macilenta	I (1)
Hypotrachyna revolute	I (1)
Umbilicaria polyphylla	I (1)
Rock	V (4-6)
Festuca ovina	I (2)
Slope (degrees)	23 (0-45)
Aspect (degrees)	
Shade	None
Run off	None to slight
Drainage	Poor to good
Rain shelter	None
Altitude (m)	165-400
Number of samples	8

3.3.23 SS F4 Lasallia pustulata community (Table 28)

Synonyms

Lecanoretum sordidae Hil p.p. (James et al, 1977).

Constant species

Lasallia pustulata and Parmelia omphalodes.

Description and ecology

This community is dominated by the macrolichen *Lasallia pustulata*, often accompanied by other species of boulder-tops or indicative of slight nutrient-enrichment, including *Candelariella coralliza*, *Parmelia omphalodes* and *P. saxatilis*.

Lasallia grows on nutrient-enriched rocks, and often in rain tracks, although it can occur on the well-drained crests of boulders. The distribution of Lasallia often seems to be independent of other species. It can occur with Xanthoparmelia conspersa (in F2) or Candelariella coralliza (in H1) in association with bird-perches, but then frequently follows the path of nutrient-enriched water down the rock, the colonies of Lasallia often 'outrunning' most of the other species that occurred higher up. The broad thalli of Lasallia are not closely appressed to the rock, and this species can form dense colonies which exclude most other species. Few samples were seen during the course of the survey, but in some parts of upland Britain, Lasallia can form impressive and extensive stands.

Annex I habitats

The community was not found to be associated with any Annex I habitats.

Conservation interest

The typical species of this community are widespread.

Differentiation from other communities

Lasallia can occur in other communities including H, F1 and F2, but in smaller quantities.

Coverage and integrity

Few samples are available. The abundance of *Lasallia* in some stands, and the way in which it occurs more or less independently of other species, suggest that stands in which it is abundant merit recognition as a community.

Table 28: Floristic and environmental data for SS F4 *Lasallia pustulata* community

Species/Environmental factor	Sample number with cover values for species and rock/Environmental data		
	382	110	432
Lasallia pustulata	8	7	6
Parmelia omphalodes	1	3	2
Parmelia sulcata	2	6	
Fuscidea cyathoides	2		5
Candelariella coralliza	1	4	
Hypnum andoi	1	4	
Lecanora polytropa		2	4
Miriquidica leucophaea			5
Tephromela atra			5
Xanthoparmelia conspersa	5		
Protoparmelia badia			4

Rhizocarpon geographicum			4
Aspicilia caesiocinerea		3	
Lecanora intricata			3
Umbilicaria torrefacta			3
Buellia aethalea (all morphs)	2		
Rhizocarpon reductum	2		
Umbilicaria polyphylla	2		
Ophioparma ventosa			1
Pertusaria corallina			1
Racomitrium aquaticum		1	
Rimularia furvella			1
Scoliciosporum umbrinum		1	
Stereocaulon evolutum			1
Rock	4	3	4
Slope (degrees)	30	35	10
Aspect (degrees)	210	68	220
Shade	None	None	None
Run off	Moderate		None
Drainage	Moderate		
Rain shelter	None	None	None
Altitude (m) (m)	285	420	
Quadrat size (cm)	50 x 50	25 x 25	100 x 25
Vice-county	48	49	49
Grid ref.	23/7468.3259	23/590.553	23/5936.5835
Date	13 Sep 2002	10 May 1998	20 Sep 2002
SAC/site code	-	E	E

3.3.24 SS F5 *Umbilicaria deusta* community (Table 29)

Synonyms

Umbilicarietum deustae Frey; Umbilicarietum cylindricae "nodum 6" (James et al, 1977).

Constant species

Umbilicaria deusta.

Description and ecology

A community dominated by the foliose lichen *Umbilicaria deusta*. Only two samples are available, one from a low boulder beside a pool in the Lake District, and one from a poorly drained rock surface in block scree on Cross Fell (North Pennines). According to James *et al* (1977) this nodum is 'well-developed by the sides of upland mountain streams'.

Annex I habitats

Siliceous scree of the montane to snow levels (*Androsacetalia alpinae* and *Galeopsietalia ladani*): this community is recorded from block scree.

Conservation interest

Umbilicaria deusta is Nationally Scarce.

Differentiation from other communities

This community is distinguished by the dominance of *Umbilicaria deusta*.

Coverage and integrity

Many more samples need to be studied. Although this community is presently based on a single species, stands are conspicuous. Common species of *Umbilicaria* other than *U. deusta* are found on well-drained rocks, rather than the poorly drained rocks of F5. They are likely to belong to a different community.

Table 29: Floristic and environmental data for SS F5 Umbilicaria deusta community

Species/Environmental factor	Sample number wit species and rock/En	
	197	160
Umbilicaria deusta	6	6
Rhizocarpon reductum	3	2
Lecanora intricata		5
Trentepohlia iolithus		5
Aspicilia grisea	4	
Porpidia macrocarpa		4
Porpidia tuberculosa	3	
Andreaea rupestris	2	
Cladonia diversa	2	
Immersaria athroocarpa	2	
Pertusaria corallina	2	
Rhizocarpon geographicum	2	
Tephromela atra	2	
Tremolechia atrata	2	
Cladonia alpina	1	
Lecanora soralifera	1	
Racomitrium sudeticum	1	
Racomitrium fasciculare	1	
Rock	5	5
Slope (degrees)	20	5
Aspect (degrees)	230	240
Shade	None	None
Run off	None	Slight
Drainage	Moderate	Poor
Rain shelter	None	None
Altitude (m)	565	850

3.3.25 SS F6 Campylopus flexuosus-Barbilophozia floerkei community (Table 30)

Synonyms

None are known.

Constant species

Barbilophozia floerkei, Campylopus flexuosus, Cladonia diversa and Lepraria caesioalba.

Description and ecology

A community dominated by medium-sized bryophytes, mainly the hepatic *Barbilophozia* floerkei and the moss *Campylopus flexuosus*. Species of *Cladonia* including *C. diversa*, *C. polydactyla* and *C. subcervicornis* can be present at low cover, but other genera of macrolichens are usually absent.

The community develops on acid rocks which are moist from run-off, poor drainage, or proximity to the ground. However, stands can also be found on steep rock faces (more or less north-facing, or on north-facing slopes) which apparently receive little run-off, and it is not always clear why these occur. Once established, the cushions of bryophytes retain enough water after rain to prolong moist conditions in these stands; the base of one stand on a steep face was wet enough to support a colony of the moss *Campylopus atrovirens*, which would not normally be found on a steep and unflushed face of this sort. The community is rare at most of the sites studied.

Annex I habitats

The community was not found to be associated with any Annex I habitats.

Conservation interest

The typical species of this community are widespread.

Coverage and integrity

This community is more likely to be found in somewhat shaded sites and is rare in many unshaded upland sites. Additional samples from both shaded and unshaded sites are necessary to understand the variation of this community.

Table 30: Floristic and environmental data for SS F6 *Campylopus flexuosus-Barbilophozia floerkei* community

Species/Environmental factor	Constancy class
	(min-max cover)/
	Environmental data
Campylopus flexuosus	IV (4-7)
Cladonia diversa	IV (1-5)
Barbilophozia floerkei	IV (5-6)
Lepraria caesioalba	IV (1-4)

Andreaea rupestris	III (2-5)
Racomitrium lanuginosum	III (2-5)
Cladonia subcervicornis	III (2-4)
Hypnum jutlandicum	III (2)
Diplophyllum albicans	II (4-5)
Racomitrium sudeticum	II (2-5)
Cladonia polydactyla	II (3-4)
Hypnum andoi	II (2-4)
Trapelia involuta	II (2-4)
Ptilidium ciliare	II (1-4)
Stereocaulon vesuvianum	II (1-4)
Micarea lignaria var. lignaria	II (2)
Rhytidiadelphus loreus	II (2)
·	II (2)
Scapania gracilis	I (1-2)
Andreaea rothii	` '
Cladonia furcata	I (1-2)
Lophozia sudetica	I (1-2)
Porpidia tuberculosa	I (1-2)
Trapelia coarctata	I (1-2)
Racomitrium heterostichum	I (6)
Polytrichum piliferum	I (5)
Racomitrium fasciculare	I (5)
Campylopus atrovirens	I (4)
Dicranum majus	I (4)
Marsupella emarginata	I (4)
Nardia scalaris	I (4)
Plagiothecium undulatum	I (4)
Polytrichum alpinum	I (4)
Cephalozia bicuspidata	I (2)
Cladonia uncialis	I (2)
Dicranum scoparium	I (2)
Hypogymnia physodes	I (2)
Kiaeria falcate	I (2)
Lophozia incise	I (2)
Lophozia ventricosa	I (2)
Opegrapha gyrocarpa	I (2)
Pellia epiphylla	I (2)
Placynthiella icmalea	I (2)
Porpidia irrigua	I (2)
Racomitrium affine	I (2)
Rhizomnium punctatum	I (2)
Rhizocarpon reductum	I (2)
Sphaerophorus globosus	I (2)
Trapeliopsis granulosa	I (2)
Baeomyces rufus	I (1)
Barbilophozia atlantica	I(1)
Cetraria aculeate	I(1)
Cladonia cyathomorpha	I(1)
I F 177	\ /

Lecidea pycnocarpa f. pycnocarpa	I (1)
Micarea leprosula	I (1)
Moerckia blytii	I (1)
Parmelia saxatilis	I (1)
Rock	V (2-7)
Deschampsia flexuosa	I (2)
Galium saxatile	I (2)
Huperzia selago	I (2)
Saxifraga stellaris	I (1)
Slope (degrees)	66 (40-90)
Aspect (degrees)	
Shade	None (to slight)
Run off	None to Moderate
Drainage	Moderate to good
Rain shelter	None
Altitude (m)	310-870
Number of samples	8

3.3.26 SS F7 Racomitrium fasciculare-R. heterostichum community (Table 31)

Synonyms

None are known.

Constant species

Racomitrium fasciculare.

Description and ecology

This is a bryophyte-dominated community usually with at least 10% cover of one or more of the mosses *Racomitrium affine*, *R. fasciculare* or *R. heterostichum*. *Cladonia* species may be present, including *C. cyathomorpha* (frequent in this community and rather characteristic of slightly flushed moss mats), *C. diversa* and *C. subcervicornis*. *Racomitrium lanuginosum* is frequent, but less abundant than other species of the genus, and *R. sudeticum* is only occasional, occurring at low cover. *R. affine* and *R. heterostichum* are closely related species, and difficult to separate in the field; collectively they are frequent. They are relatively lowaltitude species, recorded in samples from 360 m to 820 m (Brecon Beacons). At higher altitudes they are replaced by *R. fasciculare*, which is present in samples recorded up to 1050m (Eryri).

The community is found on unshaded surfaces on isolated boulders or boulders in block scree, or on faces of bedrock, especially where damp.

Annex I habitats

Siliceous scree of the montane to snow levels (*Androsacetalia alpinae* and *Galeopsietalia ladani*): this community occurs in block scree as well as in other habitats.

Conservation interest

The typical species of this community are widespread.

Differentiation from other communities

This community is distinguished from E4 by the abundance of *Racomitrium* species other than *R. sudeticum*.

Coverage and integrity

As defined here the community is variable. A sample from Ben Lui, containing *R. fasciculare* with the montane moss *Kiaeria falcata*, has little in common with more lowland samples. However, it is difficult to divide the community at present, except in an arbitrary way.

Table 31: Floristic and environmental data for SS F7 *Racomitrium fasciculare-R. heterostichum* community

Species/Environmental factor	Constancy class
•	(min-max cover)/
	Environmental data
Racomitrium fasciculare	IV (4-8)
Racomitrium lanuginosum	III (1-5)
Cladonia diversa	III (1-4)
Porpidia tuberculosa	III (1-4)
Racomitrium affine/heterostichum	III (4-9)
Andreaea rupestris	III (1-5)
Cladonia cyathomorpha	III (2-4)
Trapelia involuta	III (1-3)
Micarea lignaria	III (1-2)
Porpidia irrigua	II (1-6)
Diplophyllum albicans	II (2-5)
Cladonia subcervicornis	II (1-5)
Stereocaulon vesuvianum	II (1-5)
Racomitrium affine	II (4-9)
Porpidia macrocarpa	II (1-5)
Hypnum andoi	II (2-5)
Pohlia nutans	II (1-5)
Rhizocarpon reductum	II (1-4)
Parmelia saxatilis	II (1-5)
Racomitrium sudeticum	II (2-4)
Cladonia alpina	II (1-4)
Miriquidica leucophaea	II (1-2)
Racomitrium heterostichum	I (5-7)
Polytrichum piliferum	I (1-6)
Campylopus flexuosus	I (2-5)
Ochrolechia androgyna	I (1-4)
Pertusaria coralline	I (1-4)
Trapelia coarctata	I (1-4)

Lepraria caesioalba	I (1-3)
Marsupella emarginata	I (2)
Lecanora polytropa	I (1-2)
Trapeliopsis granulosa	I (1-2)
	I (2-6)
Racomitrium aquaticum	` /
Lophozia sudetica	I (4-5)
Pseudotaxiphyllum elegans	I (4)
Trapelia placodioides	I (1-3)
Cladonia cervicornis	I (2)
Cladonia crispata var. cetrariiformis	I (2)
Cladonia ramulosa	I (2)
Hypnum jutlandicum	I (2)
Racomitrium aciculare	I (2)
Dicranum scoparium	I (1-2)
Micarea leprosula	I (1-2)
Porina lectissima	I (1-2)
Rhizocarpon lavatum	I (1-2)
Rhizocarpon geographicum	I (1)
Porpidia rugosa	I (7)
Bacidia fuscoviridis	I (5)
Kiaeria falcata	I (5)
Lepraria rigidula	I (5)
Leptodontium flexifolium	I (5)
Polytrichum alpinum	I (5)
Porpidia crustulata	I (5)
Cynodontium bruntonii	I (4)
Grimmia curvata	I (4)
Ionaspis odora	I (4)
Ochrolechia tartarea	I (4)
Pertusaria lactea	I (4)
Porpidia platycarpoides	I (4)
Andreaea rothii	I (2)
Barbilophozia floerkei	I (2)
Cephaloziella spp.	I (2)
Cladonia macilenta	I (2)
Cladonia pyxidata	I (2)
Grimmia donniana	I (2)
Gymnomitrion obtusum	I (2)
Isothecium myosuroides var. myosuroides	I (2)
Lecanora soralifera	I (2)
Lecidea phaeops	I (2)
Lepraria borealis	I (2)
Pertusaria pseudocorallina	I (2)
Porpidia superba	I (2)
Racomitrium ericoides	I (2)
Rhizocarpon anaperum	I (2)
Sphaerophorus globosus	I (2)
Stereocaulon plicatile/tornense	I (2)
Sicresemment phonine/witherise	1 (2)

Amygdalaria pelobotryon	I (1)
Baeomyces rufus	I (1)
Breutelia chrysocoma	I (1)
Cetraria aculeate	I (1)
Cetraria muricata	I (1)
Cladonia bellidiflora	I (1)
Cladonia squamosa var. squamosa	I (1)
Epigloea soleiformis	I (1)
Fuscidea lygaea	I (1)
Kiaeria starkei	I (1)
Lecanora intricata	I (1)
Micarea coppinsii	I (1)
Placynthiella icmalea	I (1)
Porpidia melinodes	I (1)
Rhizocarpon hochstetteri	I (1)
Rhizocarpon oederi	I (1)
Rhizocarpon sublavatum	I (1)
Rhytidiadelphus loreus	I (1)
Sphaerophorus fragilis	I (1)
Sphaerophorus globosus	I (1)
Trapeliopsis pseudogranulosa	I (1)
Xanthoparmelia conspersa	I (1)
Rock	V (2-6)
Festuca ovina	I (4)
Deschampsia flexuosa	I (2-4)
Agrostis capillaris	I (1)
Festuca vivipara	I (1)
Galium saxatile	I (1)
Slope (degrees)	49 (0-90)
Aspect (degrees)	
Shade	None to slight
Run off	None to moderate (to strong)
Drainage	Moderate to good
Rain shelter	None (to slight)
Altitude (m)	360-1050
Number of samples	19

${\bf 3.3.27~SS~F8~Frullania~tamarisci\text{-}Schistidium~strictum~community~(Table~32)}$

Synonyms

None are known.

Constant species

Frullania tamarisci.

Description and ecology

This is a bryophyte-dominated community characterised by the brown hepatic *Frullania* tamarisci and the reddish moss *Schistidium strictum*. These species are often accompanied by the mosses *Amphidium mougeotii* and *Blindia acuta*, while some stands contain some *Brachythecium plumosum*, *Grimmia curvata*, *Plagiochila porelloides* or *Racomitrium ellipticum*. Some drier stands have conspicuous *Tortella tortuosa* or *Trichostomum brachydontium*.

The community is developed on unshaded, damp, usually flushed, base-rich faces of bedrock, though it also occurs rarely on boulders in block scree. It can occur close to C1 (on drier faces), and to N2 (on wetter faces).

Annex I habitats

Siliceous scree of the montane to snow levels (*Androsacetalia alpinae* and *Galeopsietalia ladani*): this community occurs occasionally on large boulders in block scree, but is more typical of bedrock; and occurs on somewhat calcareous rocks.

Conservation interest

This community can contain uncommon species; during the survey the bryophytes *Amphidium lapponicum*, *Molendoa warburgii*, *Scapania degenii*, and the Near Threatened lichen *Fuscopannaria praetermissa* were recorded in stands of this community.

Differentiation from other communities

Like F8, N2 also occurs on wet, basic rock faces, but is dominated by *Blindia acuta* and other acrocarpous mosses, while *Frullania* and *Schistidium* are absent or very sparse. SL 19 differs in the lack of numerous species of siliceous rocks. The community is also related to some moss communities of freshwater.

Coverage and integrity

Suitable wet, base-rich rock faces were very local in the sites surveyed, and many more samples of this community need to be studied to understand its variation.

Table 32: Floristic and environmental data for SS F8 *Frullania tamarisci-Schistidium strictum* community

Species/Environmental factor	Constancy class (min-max cover)/ Environmental data
Frullania tamarisci	IV (3-8)
Racomitrium ellipticum	III (2-6)
Blindia acuta	III (2-5)
Racomitrium lanuginosum	III (1-6)
Schistidium strictum	III (1-5)
Amphidium mougeotii	III (1-5)
Andreaea alpina	III (1-5)

Racomitrium fasciculare	III (1-5)
Rhizocarpon lavatum	III (1-4)
Porpidia macrocarpa	III (1-4)
Campylopus atrovirens	III (1-2)
Tortella tortuosa	II (2-8)
Brachythecium plumosum	II (2-6)
Cladonia pyxidata	II (2)
Trichostomum brachydontium	II (1-6)
Plagiochila porelloides	II (1-5)
Porpidia rugosa	II (1-5)
Protopannaria pezizoides	II (1-5)
Tritomaria quinquedentata	II (1-4)
Racomitrium aciculare	II (1-4)
Pertusaria lactea	II (1-2)
Micarea lignaria var. lignaria	II (1-2)
Lecidea phaeops	I (5)
Stigonema spp.	I (5)
Porpidia islandica	I (4-5)
Grimmia curvata	I (4)
Brachythecium populeum	I (4)
Gymnostomum aeruginosum	I (4)
Hypnum andoi	I (4)
Nephroma parile	I (4)
Polyblastia cruenta	I (4)
Porpidia tuberculosa	I (3-4)
Nostoc spp.	I (3)
Polyblastia melaspora	I (3)
Isothecium myosuroides var. brachythecioides	I (2-4)
Porpidia superba f. sorediata	I (2-4)
Thelidium papulare	I (2-4)
Fissidens dubius	I (2)
Pogonatum urnigerum	I (2)
Anoectangium aestivum	I (2)
Radula complanata/lindenbergiana	I (2)
Trapelia coarctata	I (2)
Agonimia tristicula	I (2)
Amphidium lapponicum	I (2)
Amygdalaria consentiens	I (2)
Breutelia chrysocoma	I (2)
Cololejeunea calcarea	I (2)
Dichodontium pellucidum	I (2)
Didymodon insulanus	I (2)
Ephebe lanata	I (2)
Fissidens viridulus	I (2)
Hypnum lacunosum	I (2)
Moelleropsis nebulosa	I (2)
Peltigera rufescens	I (2)
Porina lectissima	I (2)
1 OTHER ECONSTITU	1 (2)

Pterygynandrum filiforme	I (2)
Racomitrium ericoides	I (2)
Racomitrium sudeticum	I (2)
Rhytidiadelphus triquetrus	I (2)
Scapania aequiloba	I (2)
Scapania degenii	I (2)
Trapeliopsis wallrothii	I (2)
Trentepohlia aurea	I (2)
Marsupella emarginata	I (1-6)
Racomitrium aquaticum	I (1-5)
Grimmia torquata	I (1-4)
Peltigera membranacea	I (1-4)
Scapania aspera	I (1-3)
Stereocaulon vesuvianum	I (1-3)
Cladonia subcervicornis	I (1-2)
Ctenidium molluscum	I (1-2)
Anomobryum julaceum	I (1-2)
Baeomyces rufus	I (1-2)
Cladonia pocillum	I (1-2)
Dicranum scoparium	I (1-2)
Lejeunea patens	I (1-2)
Lepraria eburnean	I (1-2)
Trichostomum tenuirostre	I (1-2)
Cladonia cervicornis	I(1)
Amygdalaria pelobotryon	I (1)
Bryum capillare	I (1)
Andreaea rupestris	I (1)
Bryum pseudotriquetrum	I (1)
Cephaloziella spp.	I (1)
Cladonia floerkeana	I (1)
Cladonia furcata	I (1)
Diplophyllum albicans	I (1)
Encalypta ciliate	I (1)
Fuscopannaria praetermissa	I (1)
Gymnomitrion obtusum	I (1)
Isothecium myosuroides var. myosuroides	I (1)
Lecanora intricate	I (1)
Lecidea hypnorum	I (1)
Lejeunea cavifolia	I (1)
Lophozia sudetica	I (1)
Peltigera hymenina	I (1)
Peltigera leucophlebia	I (1)
Pertusaria albescens	I (1)
Pertusaria coralline	I (1)
Pohlia cruda	I (1)
Polyblastia theleodes	I (1)
Porina guentheri var. guentheri	I (1)
Preissia quadrata	I (1)
	- \-/

Parmelia saxatilis	I (1)
Rock	V (2-5)
Alchemilla alpina	I (1-2)
Thymus polytrichus	I (1-2)
Calluna vulgaris	I (4)
Epilobium brunnescens	I (4)
Silene acaulis	I (4)
Campanula rotundifolia	I (2)
Festuca ovina agg.	I (2)
Hieracium spp.	I (2)
Plantago maritima	I (2)
Saxifraga oppositifolia	I (2)
Selaginella selaginoides	I (2)
Thalictrum minus	I (2)
Viola riviniana	I (2)
Cystopteris fragilis	I (1)
Euphrasia spp.	I (1)
Sedum rosea	I (1)
Slope (degrees)	72 (50-100)
Aspect (degrees)	
Shade	None
Run off	(None to) slight to strong
Drainage	(Poor to) good
Rain shelter	None to slight
Altitude (m)	568 (340-690)
Number of samples	15

3.3.28 SS H1 Candelariella coralliza-Aspicilia caesiocinerea community (Table 33)

Synonyms

Candelarielletum corallizae Massé (James et al, 1977).

Constant species

Candelariella coralliza.

Description and ecology

The community is dominated by lichens which are tolerant of high levels of nutrients, including the crustose lichen *Candelariella coralliza* and the squamulose *Xanthoria candelaria*. These two species form conspicuous bright yellow colonies.

The community develops mainly on the crests of boulders used as bird perches, but occasionally also on sloping sides of boulders or on bedrock where nutrients are washed down. Often the community is restricted to a very small enriched area. On bird perches where there is intense enrichment at one spot, there may be bare rock or colonies of the green alga *Prasiola crispa*, surrounded by the present community. In some samples from Carn Ingli in S.W. Wales, the uncommon and conspicuous macrolichen *Ramalina polymorpha* is present.

Samples with less *Candelariella* but with abundant *Aspicilia caesiocinerea* or *Lecanora intricata* indicate slightly less enriched conditions. With less enrichment, the community rapidly grades into F2, F3 and other communities. The existence of the community depends largely on the abundance and distribution of perching birds, and it is more abundant at low altitudes. It is likely that in high rainfall areas the enrichment caused by bird droppings will also be more diffuse. Enrichment by agriculturally derived nutrients does not necessarily encourage the development of this community.

Annex I habitats

The community was not found to be associated with any Annex I habitats.

Conservation interest

Ramalina polymorpha is Near Threatened.

Coverage and integrity

The community is reasonably well covered by samples.

Table 33: Floristic and environmental data for SS H1 *Candelariella coralliza-Aspicilia caesiocinerea* community

Species/Environmental factor	Constancy class (min-max cover)/ Environmental data
Candelariella coralliza	V (2-9)
Lecanora intricata	III (2-6)
Lecanora polytropa	III (2-4)
Aspicilia caesiocinerea	III (2-8)
Ramalina polymorpha	II (5-8)
Xanthoria candelaria	II (1-8)
Parmelia omphalodes	II (1-4)
Parmelia saxatilis	II (1-4)
Ramalina subfarinacea	II (1-4)
Aspicilia cinerea agg.	I (1-4)
Parmelia sulcata	I (1-4)
Melanelia fuliginosa subsp. fuliginosa	I (4)
Xanthoparmelia conspersa	I (4)
Pertusaria pseudocorallina	I (2-4)
Racomitrium heterostichum	I (1-3)
Fuscidea cyathoides	I (1)
Rinodina atrocinerea	I (7)
Pertusaria coralline	I (5)
Trapelia involuta	I (5)
Caloplaca arenaria	I (4)
Lasallia pustulata	I (4)
Lecanora muralis	I (4)
Racomitrium sudeticum	I (4)

Hypotrachyna revolute	I (3)
Umbilicaria polyphylla	I (3)
Verrucaria fusconigrescens	I (3)
Miriquidica leucophaea	I (2)
Prasiola crispa	I (2)
Ramalina siliquosa	I (2)
Hypogymnia tubulosa	I (1)
Neofuscelia loxodes	I (1)
Tephromela atra	I (1)
Rock	V (2-7)
Slope (degrees)	21 (0-60)
Aspect (degrees)	
Shade	None
Run off	None to slight
Drainage	Moderate to good
Rain shelter	None
Altitude (m)	165-820
Number of samples	17

3.3.29 SS I1 Trentepohlia iolithus community (Table 34)

Synonyms

None are known.

Constant species

Trentepohlia iolithus.

Description and ecology

The community comprises dense colonies of the orange filamentous alga *Trentepohlia iolithus*, usually excluding more than a low cover of poorly developed lichens. The community was recorded only on the summit of Cross Fell (North Pennines), where *T. iolithus* is abundant on Millstone Grit block scree, and visible as a reddish band from 2.5 km away. The dense colonies of this community develop close to (or over) stands of A1 and B1, and species of these communities appear incidentally in the samples. The only species that appeared to be regularly associated with *T. iolithus* was the crustose lichen *Rhizocarpon reductum*, which usually formed extremely poorly developed thalli. *T. iolithus* was locally present on damp rocks at other sites, but not so abundantly as to exclude lichens. The alga is apparently widespread, and has been reported forming conspicuous growths on painted and concrete surfaces of buildings in Galway (Rindi & Guiry 2002).

Annex I habitats

Siliceous scree of the montane to snow levels (*Androsacetalia alpinae* and *Galeopsietalia ladani*): the community is only recorded from block scree, at one site.

Conservation interest

T. iolithus is apparently widespread.

Coverage and integrity

This community is defined here only by the abundance of one species of alga, so is outside the main scope of this study. However, it grows with and competes with lichen communities, and seems worthy of recognition.

Table 34: Floristic and environmental data for SS I1 Trentepohlia iolithus community

Species/Environmental factor	Sample number with cover values for species and rock/Environmental data				
	145	147	150	153	154
Trentepohlia iolithus	9	8	6	8	9
Rhizocarpon reductum		5	5	5	
Fuscidea intercincta	1	4	4		
Rhizocarpon geographicum	4		2		
Andreaea rupestris					2
Cladonia diversa				1	
Lepraria neglecta					1
Micarea lignaria var. lignaria				1	
Pseudephebe pubescens		1			
Rock	4	5	7	5	5
Slope (degrees)	30	50	50	50	40
Aspect (degrees)	190	200	210	220	0
Shade	None	None	None	None	None
Run off	Slight	None	Slight-	None	None-
			moderate		slight
Drainage	Poor-	Good	Good	Poor	Moderate
	moderate				
Rain shelter	None	None	None	None	None
Altitude (m)	840	840	840	840	850
Quadrat size (cm)	25 x 25	25 x 25	25 x 25	25 x 25	25 x 25
Vice-county	70	70	70	70	70
Grid ref.	35/6928.	35/6927.	35/6927.	35/6927.	35/6866.
	3398	3397	3397	3396	3480
Date	21 Jun	21 Jun	21 Jun	21 Jun	21 Jun
	2005	2005	2005	2005	2005
SAC/site code	NP	NP	NP	NP	NP

3.3.30 SS K1 Lecanora ecorticata community (Table 35)

Synonyms

Leprarietum incanae James et al p.p. (James et al, 1977).

Constant species

Lecanora ecorticata, Lepraria incana and Opegrapha gyrocarpa.

Description and ecology

The sterile, powdery crustose lichen *Lecanora ecorticata*, which formerly would have been included in a very broadly delimited '*Lepraria incana*' species, dominates this very species-poor community. It forms pale yellow crusts on stones and bedrock below dry siliceous overhangs which are strongly sheltered from rain. This species extends further into crevices than perhaps any other British saxicolous lichen, with only free-living green algae noted further into overhangs. *Lepraria incana* is recorded in some samples, but although thalli of this species can be contiguous with those of *Lecanora ecorticata*, *L. incana* is restricted to the less sheltered parts of any stand.

With slightly less rain-shelter, stands can grade into communities comprising *Enterographa zonata* (K5, K8), *Opegrapha gyrocarpa* (K5) or *Lecanora orosthea* (K8). Stands of K1 are widespread in north and west Britain; it is common, for instance, in semi-natural oak woods in Merioneth (N.W. Wales), and in this region it is sometimes conspicuous on dry stone walls, picking out the sheltered cavities around each stone. In the treeless uplands it is less abundant due to the scarcity of suitable sheltered overhangs; in the present survey it was recorded in N. Wales and the Lake District, but no stands were seen in W. Scotland.

Annex I habitats

Siliceous scree of the montane to snow levels (*Androsacetalia alpinae* and *Galeopsietalia ladani*): this community is found in cavities formed by boulders in block scree.

Conservation interest

The typical species of this community are widespread.

Coverage and integrity

More samples should be recorded to confirm the composition of this community.

Table 35: Floristic and environmental data for SS K1 *Lecanora ecorticata* community

Species/Environmental factor	Sample number with cover values for species and rock/Environmental data			
	17	478	347	149
Lecanora ecorticata	6	9	5	6
Lepraria incana	4		5	
Opegrapha gyrocarpa			1	4
Enterographa zonata	3			
Hypogymnia physodes	1			
Lecanora subcarnea	1			
Rock	7	4	7	8
Slope (degrees)	40	45	70	30
Aspect (degrees)	170	270	310	320

Shade	Strong	Slight-	Slight-	Moderate-
		moderate	moderate	strong
Run off	None	None	None-slight	None-slight
Drainage		Good	Good	Moderate-good
Rain shelter	Strong		Strong	Strong
Altitude (m) (m)	480	100	470	160
Quadrat size (cm)	25 x 25	25 x 25	25 x 25	25 x 25
Vice-county	49	49	48	70
Grid ref.	23/658.611	23/6481.5158	23/7473.1412	35/1515.0426
Date		4 Nov 2002	24 Jul 2003	30 Jun 2004
SAC/site code	Е	-	CI	LD

3.3.31 SS K2 Lepraria incana-Cystocoleus ebeneus community (Table 36)

Synonyms

Leprarietum incanae James et al 1977 (James et al, 1977); Racodietum rupestris Schade (James et al, 1977).

Constant species

Lepraria incana.

Description and ecology

This community contains the pale blue-grey (occasionally dull orange) powdery lichen *Lepraria incana*, sometimes replaced by the morphologically very similar *L. elobata*. The minutely filamentous lichens *Cystocoleus* and *Racodium* (indistinguishable in the field) are frequent, forming sooty-black colonies.

The community develops on rain-sheltered acidic faces below rock overhangs or in dry cavities in block scree. Stands comprising almost pure colonies of *L. incana* can occur, especially in less humid situations or in pollution-stressed sites. *Cystocoleus* and *Racodium* require overall slightly damper conditions than *L. incana*. The community is widespread in upland Britain, but is less abundant in high rainfall areas; at Glen Coe the only sample found was in a deep cavity below a large boulder.

Annex I habitats

Siliceous scree of the montane to snow levels (*Androsacetalia alpinae* and *Galeopsietalia ladani*): this community is found in cavities in block scree.

Siliceous rocky slopes with chasmophytic vegetation: this community is found below overhangs on bedrock.

Conservation interest

The typical species of this community are widespread.

Coverage and integrity

Species poor stands containing *Lepraria incana* are also found on bark, but may be worthy of recognition as a separate community because the associated species are different to those on rock.

Table 36: Floristic and environmental data for SS K2 *Lepraria incana-Cystocoleus ebeneus* community

Species/Environmental factor	Constancy class (min-max cover)/ Environmental data
Lepraria incana	V (4-10)
Cystocoleus ebeneus	II (2-6)
Opegrapha gyrocarpa	II (2)
Racodium rupestre	I (4-8)
Lepraria caesioalba	I (6)
Lepraria elobata	I (4-6)
Cladonia diversa	I (5)
Lecanora ecorticata	I (5)
Micarea botryoides	I (4-5)
Cladonia subcervicornis	I (4)
Diplophyllum albicans	I (4)
Pertusaria corallina	I (4)
Porpidia tuberculosa	I (4)
Micarea lignaria	I (2-4)
Lecanora orosthea	I (3)
Pertusaria lactea	I (3)
Trentepohlia aurea	I (3)
Arthonia arthonioides	I (2)
Lecanora gangaleoides	I (2)
Parmelia saxatilis	I (2)
Pseudotaxiphyllum elegans	I (2)
Enterographa zonata	I (1-2)
Dicranoweisia cirrata	I (1)
Diploschistes scruposus	I (1)
Psilolechia lucida	I (1)
Racomitrium fasciculare	I (1)
Rock	V (4-7)
Digitalis purpurea	I (1)
Slope (degrees)	77 (15-135)
Aspect (degrees)	
Shade	Slight to strong
Run off	None to moderate
Drainage	Good
Rain shelter	Moderate to strong
Altitude (m)	40-640
Number of samples	12

3.3.32 SS K3 *Lecanactis latebrarum* community (Table 37)

Synonyms

None are known.

Constant species

Lecanactis latebrarum.

Description and ecology

A community dominated by the lichen *Lecanactis latebrarum*, which forms soft dull pink crusts on rain-sheltered siliceous rocks below overhangs, frequently in woodland. *L. latebrarum* grows in association with species including *Lepraria incana* and *Racodium rupestre*, but it appears to require greater shelter than these, so that colonies of these species are often contiguous rather than mixed.

Annex I habitats

Siliceous rocky slopes with chasmophytic vegetation: this community is recorded from overhangs, some of which may possibly be regarded as chasmophytic (see Discussion).

Conservation interest

Lecanactis latebrarum is Nationally Rare.

Differentiation from other communities

This community is distinguished by the abundance of *L. latebrarum*.

Coverage and integrity

Only two samples are available. This is a provisional community closely related to K2 and K4

Table 37: Floristic and environmental data for SS K3 *Lecanactis latebrarum* community

Species/Environmental factor	Sample number wit species and rock/En	
	476	208
Lecanactis latebrarum	7	5
Cynodontium bruntonii	4	1
Opegrapha gyrocarpa	5	
Lepraria crassissima	4	
Lepraria incana		4
Enterographa zonata		2
Racodium rupestre	2	
Lecanora ecorticata		1
Lecanora gangaleoides		1

Rock	6	8
Slope (degrees)	110	110
Aspect (degrees)	330	310
Shade	Moderate	Slight
Run off	None-slight	Slight
Drainage	Good	Good
Rain shelter		Moderate
Altitude (m)	100	250
Quadrat size (cm)	30 x 20.8	25 x 25
Vice-county	48	70
Grid ref.	23/6051.4921	35/2280.1690
Date	25 Oct 2002	3 Sep 2004
SAC/site code	-	LD

3.3.33 SS K4 Lepraria humida-Diplophyllum albicans community (Table 38)

Synonyms

Leprarietum incanae James et al, 1977 (James et al, 1977); Racodietum rupestris Schade (James et al. 1977).

Constant species

Diplophyllum albicans.

Description and ecology

This is a community containing *Lepraria atlantica*, *L. crassissima* or *L. humida*, often growing with bryophytes including *Diplophyllum albicans*, on shaded and rain-sheltered rocks. The black filamentous lichen *Cystocoleus ebeneus* is frequent.

The community occurs on rain-sheltered but rather damp or humid faces on upland cliffs or on rock faces in semi-natural woodland. The community is variable, but represents slightly damper conditions than those of K2. Stands with *Lepraria membranacea* and the moss *Cynodontium bruntonii* represent a slightly less damp facies of rock faces in woodland. Another stand was unusual in the abundance of *Lepraria bergensis*.

Annex I habitats

Siliceous rocky slopes with chasmophytic vegetation: this community is found in cavities below boulders and recesses on outcrops. Many stands are on overhanging cliffs which cannot be regarded as chasmophytic habitats, but which may hold chasmophytic communities.

Conservation interest

The typical species of this community are widespread.

Differentiation from other communities

K4 differs from K2 in the presence of species of *Lepraria* other than *L. elobata* and *L. incana*, and in the greater abundance of bryophytes.

Coverage and integrity

More samples need to be studied, including samples from woodlands. The classification of samples in K2, K3 and K4 is provisional and a better arrangement might be found. The taxonomy of *Lepraria* has improved greatly in recent years, and in older phytosociological accounts most of the species mentioned above would have been included within *L. incana*.

Table 38: Floristic and environmental data for SS K4 *Lepraria humida-Diplophyllum albicans* community

Species/Environmental factor	Constancy class (min-max cover)/ Environmental data
(Lepraria spp.)	V (2-9)
Diplophyllum albicans	IV (1-7)
Lepraria humida	III (2-8)
Opegrapha gyrocarpa	III (2-6)
Cystocoleus ebeneus	III (1-5)
Lepraria crassissima	II (5-9)
Lepraria atlantica	II (2-7)
Porpidia tuberculosa	II (2-5)
Isothecium myosuroides	II (1-6)
Micarea subviridescens	II (1-4)
Baeomyces rufus	II (1-2)
Lepraria membranacea	I (5-6)
Lepraria bergensis	I (5)
Racodium rupestre	I (4-7)
Micarea lutulata	I (4-6)
Enterographa zonata	I (4)
Cladonia polydactyla	I (4)
Lecanactis abietina	I (4)
Lecanactis dilleniana	I (4)
Lecanora gangaleoides	I (4)
Pohlia elongata var. elongata	I (4)
Micarea lignaria	I (3)
Brachydontium trichodes	I (3)
Melanelia fuliginosa subsp. glabratula	I (3)
Metzgeria temperate	I (3)
Pohlia annotina	I (3)
Cynodontium bruntonii	I (2-7)
Diphyscium foliosum	I (2-4)
Cladonia caespiticia	I (2)
Racomitrium affine	I (2)
Trapeliopsis pseudogranulosa	I (2)

Armironaphis currieua I (2) Cladonia diversa I (2) Diploschistes scruposus I (2) Frullania tamarisci I (2) Frullania tamarisci I (2) Lepraria lobificans I (2) Lepraria rigidula I (2) Micarea myriocarpa I (2) Microlejeunea ulicina I (2) Microlejeunea ulicina I (2) Mirolejeunea ulicina I (2) Mirolejeunea ulicina I (2) Minum hornum I (2) Parmelia saxatilis I (2) Racomitrium aquaticum I (2) Thamnobryum alopecurum I (2) Tylothallia biformigera I (2) Lepraria rigidula I (2) Thamnobryum alopecurum I (2) Tylothallia biformigera I (2) Lepraria incana I (1-5) Dicranum scoparium I (1-5) Dicranum scoparium I (1-2) Micarea botryoides I (1-2) Pseudotaxiphyllum elegans I (1-2) Amphidium mougeotii I (1-2) Bryum capillare I (1) Cladonia coniocraea I (1) Cladonia squamosa var. subsquamosa I (1) Enterographa hutchinsiae I (1) Heterocladium heteropterum I (1) Heterocladium heteropterum I (1) Lepnaria polytropa I (1) Lophocolea bidentata subsp. Rivularis I (1) Lophocolea bidentata subsp. Rivularis I (1) Pohlia nutans I (1) Rock V (2-8) Soil I (2) Deschampsia flexuosa II (2) Slight to moderate (to strong) Run off None to slight (to moderate) Drainage Good Rain shelter Slight to moderate (to strong) Altitude (m) Number of samples	A (1	1 (2)
Cladonia squamosa var. squamosa 1 (2) Diploschistes scruposus 1 (2) Frullania tamarisci 1 (2) Fruscidea recensa 1 (2) Lepraria lobificans 1 (2) Lepraria rigidula 1 (2) Micarea myriocarpa 1 (2) Micarea myriocarpa 1 (2) Microlejeunea ulicina 1 (2) Microlejeunea ulicina 1 (2) Microlejeunea ulicina 1 (2) Minim hornum 1 (2) Parmelia saxatilis 1 (2) Racomitrium aquaticum 1 (2) Parmelia saxatilis 1 (2) Thamnobryum alopecurum 1 (2) Thamnobryum alopecurum 1 (2) Tylothallia biformigera 1 (2) Lepraria incana 1 (1-5) Porpidia rugosa 1 (1-5) Dicranum scoparium 1 (1-5) Porpidia rugosa 1 (1-5) Porpidia rugosa 1 (1-2) Micarea botryoides 1 (1-2) Pseudotaxiphyllum elegans 1 (1-2) Amphidium mougeotii 1 (1-2) Bryum capillare 1 (1)	Arthrorhaphis citrinella	I (2)
Diploschistes scruposus I (2) Frullania tamarisci I (2) Fuscidea recensa I (2) Lepraria lobificans I (2) Micarea myriocarpa I (2) Microlejeunea ulicina I (2) Microlejeunea ulicina I (2) Minium hornum I (2) Parmelia saxatilis I (2) Racomitrium aquaticum I (2) Thamnobryum alopecurum I (2) Tylothallia biformigera I (2) Lepraria incana I (1-5) Porpidia rugosa I (1-5) Dicranum scoparium I (1-2) Micarea botryoides I (1-2) Micarea botryoides I (1-2) Pseudotaxiphyllum elegans I (1-2) Amphidium mougeotii I (1-2) Bryum capillare I (1) Cladonia squamosa var. subsquamosa I (1) Cladonia squamosa var. subsquamosa I (1) Enterocrapha hutchinsiae I (1) Heterocladium heteropterum I (1) Hypnum jutlandicum I (1)		
Frullania tamarisci I (2) Fuscidea recensa 1 (2) Lepraria lobificans I (2) Lepraria rigidula 1 (2) Micarea myriocarpa 1 (2) Micurolejeunea ulicina 1 (2) Minium hornum I (2) Parmelia saxatilis 1 (2) Racomitrium aquaticum I (2) Thannobryum alopecurum 1 (2) Tylothallia biformigera 1 (2) Lepraria incana I (1-5) Porpidia rugosa I (1-5) Dicranum scoparium I (1-2) Micarea botryoides I (1-2) Pseudotaxiphyllum elegans I (1-2) Micarea botryoides I (1-2) Pseudotaxiphyllum elegans I (1-2) Amphidium mougeotii I (1-2) Bryum capillare I (1) Cladonia squamosa var. subsquamosa I (1) Cladonia squamosa var. subsquamosa I (1) Enterographa hutchinsiae I (1) Heterocladium heteropterum I (1) Hypnum jutlandicum I (1)		
Fuscidea recensa		` '
Lepraria lobificans I (2) Lepraria rigidula I (2) Micarea myriocarpa I (2) Microlejeunea ulicina I (2) Minium hornum I (2) Parmelia saxatilis I (2) Racomitrium aquaticum I (2) Thannobryun alopecurum I (2) Tylothallia biformigera I (2) Lepraria incana I (1-5) Porpidia rugosa I (1-5) Dicranum scoparium I (1-2) Micarea botryoides I (1-2) Pseudotaxiphyllum elegans I (1-2) Micarea botryoides I (1-2) Pseudotaxiphyllum elegans I (1-2) Amphidium mougeotii I (1-2) Bryum capillare I (1) Cladonia squamosa var. subsquamosa I (1) Cladonia squamosa var. subsquamosa I (1) Enterographa hutchinsiae I (1) Heterocladium heteropterum I (1) Heterocladium heteropterum I (1) Lophocolea bidentata subsp. Rivularis I (1) Lophocolea bidentata subsp. Rivularis		
Lepraria rigidula I (2) Microlejeunea ulicina I (2) Mnium hornum I (2) Parmelia saxatilis I (2) Racomitrium aquaticum I (2) Thannobryum alopecurum I (2) Tylothallia biformigera I (2) Lepraria incana I (1-5) Porpidia rugosa I (1-5) Porpidia rugosa I (1-2) Micarea botryoides I (1-2) Pseudotaxiphyllum elegans I (1-2) Amphidium mougeotii I (1-2) Bryum capillare I (1) Cladonia coniocraea I (1) Cladonia squamosa var. subsquamosa I (1) Enterographa hutchinisiae I (1) Heterocladium heteropterum I (1) Heterocladium heteropterum I (1) Hepaum jutlandicum I (1) Lecanora polytropa I (1) Lophocola bidentata subsp. Rivularis I (1) Lophocia sudetica I (1) Pohlia nutans I (1) Posilolechia lucida I (1) Rhab		` ´
Micarea myriocarpa I (2) Microlejeunea ulicina I (2) Mnium hornum I (2) Parmelia saxatilis I (2) Racomitrium aquaticum I (2) Thamnobryum alopecurum I (2) Tylothallia biformigera I (2) Lepraria incana I (1-5) Porpidia rugosa I (1-5) Dicranum scoparium I (1-2) Micarea botryoides I (1-2) Pseudotaxiphyllum elegans I (1-2) Amphidium mougeotii I (1-2) Bryum capillare I (1) Cladonia coniocraea I (1) Cladonia squamosa var. subsquamosa I (1) Enterographa hutchinsiae I (1) Heterocladium heteropterum I (1) Hypnum jutlandicum I (1) Lophocolea bidentata subsp. Rivularis I (1) Lophocolea bidentata subsp. Rivularis I (1) Lophocia sudetica I (1) Porlia nutans I (1) Porlia chlorotica I (1) Porlia chlorotica I (1) Soil I (2) Deschampsia flexuosa <td></td> <td>` ´</td>		` ´
Microlejeunea ulicina1 (2)Mnium hornum1 (2)Parmelia saxatilis1 (2)Racomitrium aquaticum1 (2)Thannobryum alopecurum1 (2)Tylothallia biformigera1 (2)Lepraria incana1 (1-5)Porpidia rugosa1 (1-5)Dicranum scoparium1 (1-2)Micarea botryoides1 (1-2)Pseudotaxiphyllum elegans1 (1-2)Amphidium mougeotii1 (1-2)Bryum capillare1 (1)Cladonia coniocraea1 (1)Cladonia squamosa var. subsquamosa1 (1)Enterographa hutchinsiae1 (1)Heterocladium heteropterum1 (1)Hypnum jullandicum1 (1)Lophocolea bidentata subsp. Rivularis1 (1)Lophocia sudetica1 (1)Pohlia nutans1 (1)Porina chlorotica1 (1)Porina chlorotica1 (1)RockV (2-8)Soil1 (2)Deschampsia flexuosa1 (2)Slope (degrees)92 (0-120)Aspect (degrees)Slight to moderate (to strong)Run offNone to slight (to moderate)DrainageGoodRain shelterSlight to moderate (to strong)Altitude (m)40-915	1 0	` '
Mnium hornum I (2) Parmelia saxatilis I (2) Racomitrium aquaticum I (2) Thannobryum alopecurum I (2) Tylothallia biformigera I (2) Lepraria incana I (1-5) Porpidia rugosa I (1-5) Dicranum scoparium I (1-2) Micarea botryoides I (1-2) Pseudotaxiphyllum elegans I (1-2) Amphidium mougeotii I (1-2) Bryum capillare I (1) Cladonia coniocraea I (1) Cladonia squamosa var. subsquamosa I (1) Enterographa hutchinsiae I (1) Enterographa hutchinsiae I (1) Heterocladium heteropterum I (1) Heterocladium heteropterum I (1) Lophocolea bidentata subsp. Rivularis I (1) Lophocia sudetica I (1) Pohlia nutans I (1) Porina chlorotica I (1) Porina chlorotica I (1) Porina chlorotica I (1) Soil I (2) Sool	• •	
Parmelia saxatilisI (2)Racomitrium aquaticumI (2)Thamnobryum alopecurumI (2)Tylothallia biformigeraI (2)Lepraria incanaI (1-5)Porpidia rugosaI (1-5)Dicranum scopariumI (1-2)Micarea botryoidesI (1-2)Pseudotaxiphyllum elegansI (1-2)Amphidium mougeotiiI (1-2)Bryum capillareI (1)Cladonia coniocraeaI (1)Cladonia squamosa var. subsquamosaI (1)Enterographa hutchinsiaeI (1)Heterocladium heteropterumI (1)Hypum jullandicumI (1)Lecanora polytropaI (1)Lophocolea bidentata subsp. RivularisI (1)I (1)Lophocia sudeticaI (1)Pohlia nutansI (1)Porina chloroticaI (1)Rhabdoweisa crispateI (1)RockV (2-8)SoilI (2)Deschampsia flexuosaI (2)Slope (degrees)92 (0-120)Aspect (degrees)Slight to moderate (to strong)Run offNone to slight (to moderate)DrainageGoodRain shelterSlight to moderate (to strong)Altitude (m)40-915		
Racomitrium aquaticum I (2) Thamnobryum alopecurum I (2) Tylothallia biformigera I (2) Lepraria incana I (1-5) Porpidia rugosa I (1-5) Dicranum scoparium I (1-2) Micarea botryoides I (1-2) Pseudotaxiphyllum elegans I (1-2) Amphidium mougeotii I (1-2) Bryum capillare I (1) Cladonia coniocraea I (1) Cladonia squamosa var. subsquamosa I (1) Enterographa hutchinsiae I (1) Heterocladium heteropterum I (1) Hypnum jullandicum I (1) Lecanora polytropa I (1) Lophocolea bidentata subsp. Rivularis I (1) Pohlia nutans I (1) Porina chlorotica I (1) Psilolechia lucida I (1) Rabdoweisia crispate I (1) Rock V (2-8) Soil I (2) Deschampsia flexuosa Slight to moderate (to strong) Run off None to slight to moderate (to strong) Altitude (m) Altitude (m) I (1) I (1-5) I (1-7) I		I (2)
Thamnobryum alopecurum I (2) Tylothallia biformigera Lepraria incana I (1-5) Porpidia rugosa I (1-5) Dicranum scoparium I (1-2) Micarea botryoides I (1-2) Pseudotaxiphyllum elegans I (1-2) Amphidium mougeotii I (1-2) Bryum capillare I (1) Cladonia coniocraea I (1) Cladonia squamosa var. subsquamosa I (1) Enterographa hutchinsiae I (1) Heterocladium heteropterum I (1) Lecanora polytropa I (1) Lophocolea bidentata subsp. Rivularis I (1) Lophozia sudetica I (1) Pohlia nutans I (1) Porina chlorotica I (1) Posiloechia lucida Rhabdoweisia crispate I (1) Rock V (2-8) Soil I (2) Deschampsia flexuosa Slight to moderate (to strong) Altitude (m) Altitude (m) I (1) I (1-5) I (1-5) I (1-5) I (1-5) I (1-5) I (1-2)	Parmelia saxatilis	I (2)
Tylothallia biformigera	Racomitrium aquaticum	I (2)
Lepraria incanaI (1-5)Porpidia rugosaI (1-5)Dicranum scopariumI (1-2)Micarea botryoidesI (1-2)Pseudotaxiphyllum elegansI (1-2)Amphidium mougeotiiI (1-2)Bryum capillareI (1)Cladonia coniocraeaI (1)Cladonia squamosa var. subsquamosaI (1)Enterographa hutchinsiaeI (1)Heterocladium heteropterumI (1)Hypnum jutlandicumI (1)Lecanora polytropaI (1)Lophocolea bidentata subsp. RivularisI (1)Lophozia sudeticaI (1)Pohlia nutansI (1)Porina chloroticaI (1)Psilolechia lucidaI (1)Rhabdoweisia crispateI (1)RockV (2-8)SoilI (2)Deschampsia flexuosaI (2)Slope (degrees)92 (0-120)Aspect (degrees)Slight to moderate (to strong)Run offNone to slight (to moderate)DrainageGoodRain shelterSlight to moderate (to strong)Altitude (m)40-915	Thamnobryum alopecurum	I (2)
Porpidia rugosaI (1-5)Dicranum scopariumI (1-2)Micarea botryoidesI (1-2)Pseudotaxiphyllum elegansI (1-2)Amphidium mougeotiiI (1-2)Bryum capillareI (1)Cladonia coniocraeaI (1)Cladonia squamosa var. subsquamosaI (1)Enterographa hutchinsiaeI (1)Heterocladium heteropterumI (1)Hypnum jutlandicumI (1)Lecanora polytropaI (1)Lophocolea bidentata subsp. RivularisI (1)Lophozia sudeticaI (1)Pohlia nutansI (1)Porina chloroticaI (1)Psilolechia lucidaI (1)RockV (2-8)SoilI (2)Deschampsia flexuosaI (2)Slope (degrees)92 (0-120)Aspect (degrees)Slight to moderate (to strong)Run offNone to slight (to moderate)DrainageGoodRain shelterSlight to moderate (to strong)Altitude (m)40-915	Tylothallia biformigera	I (2)
Dicranum scopariumI (1-2)Micarea botryoidesI (1-2)Pseudotaxiphyllum elegansI (1-2)Amphidium mougeotiiI (1-2)Bryum capillareI (1)Cladonia coniocraeaI (1)Cladonia squamosa var. subsquamosaI (1)Enterographa hutchinsiaeI (1)Heterocladium heteropterumI (1)Hypnum jutlandicumI (1)Lecanora polytropaI (1)Lophocolea bidentata subsp. RivularisI (1)Lophozia sudeticaI (1)Pohlia nutansI (1)Porina chloroticaI (1)Psilolechia lucidaI (1)RockV (2-8)SoilI (2)Deschampsia flexuosaI (2)Slope (degrees)92 (0-120)Aspect (degrees)Slight to moderate (to strong)Run offNone to slight (to moderate)DrainageGoodRain shelterSlight to moderate (to strong)Altitude (m)40-915	Lepraria incana	I (1-5)
Micarea botryoidesI (1-2)Pseudotaxiphyllum elegansI (1-2)Amphidium mougeotiiI (1-2)Bryum capillareI (1)Cladonia coniocraeaI (1)Cladonia squamosa var. subsquamosaI (1)Enterographa hutchinsiaeI (1)Heterocladium heteropterumI (1)Hypnum jutlandicumI (1)Lecanora polytropaI (1)Lophocolea bidentata subsp. RivularisI (1)Lophozia sudeticaI (1)Pohlia nutansI (1)Porina chloroticaI (1)Psilolechia lucidaI (1)Rhabdoweisia crispateI (1)SoilI (2)Deschampsia flexuosaI (2)Slope (degrees)92 (0-120)Aspect (degrees)Slight to moderate (to strong)Run offNone to slight (to moderate)DrainageGoodRain shelterSlight to moderate (to strong)Altitude (m)40-915	Porpidia rugosa	I (1-5)
Pseudotaxiphyllum elegansI (1-2)Amphidium mougeotiiI (1-2)Bryum capillareI (1)Cladonia coniocraeaI (1)Cladonia squamosa var. subsquamosaI (1)Enterographa hutchinsiaeI (1)Heterocladium heteropterumI (1)Hypnum jutlandicumI (1)Lecanora polytropaI (1)Lophocolea bidentata subsp. RivularisI (1)Lophozia sudeticaI (1)Pohlia nutansI (1)Porina chloroticaI (1)Psilolechia lucidaI (1)Rhabdoweisia crispateI (1)RockV (2-8)SoilI (2)Deschampsia flexuosaI (2)Slope (degrees)92 (0-120)Aspect (degrees)Slight to moderate (to strong)Run offNone to slight (to moderate)DrainageGoodRain shelterSlight to moderate (to strong)Altitude (m)40-915	Dicranum scoparium	I (1-2)
Amphidium mougeotiiI (1-2)Bryum capillareI (1)Cladonia coniocraeaI (1)Cladonia squamosa var. subsquamosaI (1)Enterographa hutchinsiaeI (1)Heterocladium heteropterumI (1)Hypnum jutlandicumI (1)Lecanora polytropaI (1)Lophocolea bidentata subsp. RivularisI (1)Lophozia sudeticaI (1)Pohlia nutansI (1)Porina chloroticaI (1)Psilolechia lucidaI (1)Rhabdoweisia crispateI (1)SoilI (2)Deschampsia flexuosaI (2)Slope (degrees)92 (0-120)Aspect (degrees)Slight to moderate (to strong)Run offNone to slight (to moderate)DrainageGoodRain shelterSlight to moderate (to strong)Altitude (m)40-915	Micarea botryoides	I (1-2)
Bryum capillareI (1)Cladonia coniocraeaI (1)Cladonia squamosa var. subsquamosaI (1)Enterographa hutchinsiaeI (1)Heterocladium heteropterumI (1)Hypnum jutlandicumI (1)Lecanora polytropaI (1)Lophocolea bidentata subsp. RivularisI (1)Lophozia sudeticaI (1)Pohlia nutansI (1)Porina chloroticaI (1)Psilolechia lucidaI (1)Rhabdoweisia crispateI (1)SoilI (2)Deschampsia flexuosaI (2)Slope (degrees)92 (0-120)Aspect (degrees)Slight to moderate (to strong)Run offNone to slight (to moderate)DrainageGoodRain shelterSlight to moderate (to strong)Altitude (m)40-915	Pseudotaxiphyllum elegans	I (1-2)
Cladonia coniocraeaI (1)Cladonia squamosa var. subsquamosaI (1)Enterographa hutchinsiaeI (1)Heterocladium heteropterumI (1)Hypnum jutlandicumI (1)Lecanora polytropaI (1)Lophocolea bidentata subsp. RivularisI (1)Lophozia sudeticaI (1)Pohlia nutansI (1)Porina chloroticaI (1)Psilolechia lucidaI (1)Rhabdoweisia crispateI (1)RockV (2-8)SoilI (2)Deschampsia flexuosaI (2)Slope (degrees)92 (0-120)Aspect (degrees)Slight to moderate (to strong)Run offNone to slight (to moderate)DrainageGoodRain shelterSlight to moderate (to strong)Altitude (m)40-915	Amphidium mougeotii	I (1-2)
Cladonia squamosa var. subsquamosaI (1)Enterographa hutchinsiaeI (1)Heterocladium heteropterumI (1)Hypnum jutlandicumI (1)Lecanora polytropaI (1)Lophocolea bidentata subsp. RivularisI (1)Lophozia sudeticaI (1)Pohlia nutansI (1)Porina chloroticaI (1)Psilolechia lucidaI (1)Rhabdoweisia crispateI (1)RockV (2-8)SoilI (2)Deschampsia flexuosaI (2)Slope (degrees)92 (0-120)Aspect (degrees)Slight to moderate (to strong)Run offNone to slight (to moderate)DrainageGoodRain shelterSlight to moderate (to strong)Altitude (m)40-915	Bryum capillare	I (1)
Enterographa hutchinsiae Heterocladium heteropterum I (1) Hypnum jutlandicum Lecanora polytropa I (1) Lophocolea bidentata subsp. Rivularis I (1) Lophozia sudetica I (1) Pohlia nutans I (1) Porina chlorotica I (1) Psilolechia lucida I (1) Rhabdoweisia crispate I (1) Rock V (2-8) Soil I (2) Deschampsia flexuosa I (2) Slope (degrees) Shade Slight to moderate (to strong) Run off None to slight (to moderate) Drainage Altitude (m) I (1) I (1) I (1) I (1) I (2) I (2) I (3) I (4) I (4) I (5) I (7) I (8) I (9) I (10) I (10)	Cladonia coniocraea	I (1)
Heterocladium heteropterumI (1)Hypnum jutlandicumI (1)Lecanora polytropaI (1)Lophocolea bidentata subsp. RivularisI (1)Lophozia sudeticaI (1)Pohlia nutansI (1)Porina chloroticaI (1)Psilolechia lucidaI (1)Rhabdoweisia crispateI (1)RockV (2-8)SoilI (2)Deschampsia flexuosaI (2)Slope (degrees)92 (0-120)Aspect (degrees)Slight to moderate (to strong)Run offNone to slight (to moderate)DrainageGoodRain shelterSlight to moderate (to strong)Altitude (m)40-915	Cladonia squamosa var. subsquamosa	I (1)
Heterocladium heteropterumI (1)Hypnum jutlandicumI (1)Lecanora polytropaI (1)Lophocolea bidentata subsp. RivularisI (1)Lophozia sudeticaI (1)Pohlia nutansI (1)Porina chloroticaI (1)Psilolechia lucidaI (1)Rhabdoweisia crispateI (1)RockV (2-8)SoilI (2)Deschampsia flexuosaI (2)Slope (degrees)92 (0-120)Aspect (degrees)Slight to moderate (to strong)Run offNone to slight (to moderate)DrainageGoodRain shelterSlight to moderate (to strong)Altitude (m)40-915	Enterographa hutchinsiae	I (1)
Lecanora polytropaI (1)Lophocolea bidentata subsp. RivularisI (1)Lophozia sudeticaI (1)Pohlia nutansI (1)Porina chloroticaI (1)Psilolechia lucidaI (1)Rhabdoweisia crispateI (1)RockV (2-8)SoilI (2)Deschampsia flexuosaI (2)Slope (degrees)92 (0-120)Aspect (degrees)Slight to moderate (to strong)Run offNone to slight (to moderate)DrainageGoodRain shelterSlight to moderate (to strong)Altitude (m)40-915	Heterocladium heteropterum	I (1)
Lophocolea bidentata subsp. RivularisI (1)Lophozia sudeticaI (1)Pohlia nutansI (1)Porina chloroticaI (1)Psilolechia lucidaI (1)Rhabdoweisia crispateI (1)RockV (2-8)SoilI (2)Deschampsia flexuosaI (2)Slope (degrees)92 (0-120)Aspect (degrees)Slight to moderate (to strong)Run offNone to slight (to moderate)DrainageGoodRain shelterSlight to moderate (to strong)Altitude (m)40-915	Hypnum jutlandicum	I (1)
Lophozia sudeticaI (1)Pohlia nutansI (1)Porina chloroticaI (1)Psilolechia lucidaI (1)Rhabdoweisia crispateI (1)RockV (2-8)SoilI (2)Deschampsia flexuosaI (2)Slope (degrees)92 (0-120)Aspect (degrees)Slight to moderate (to strong)Run offNone to slight (to moderate)DrainageGoodRain shelterSlight to moderate (to strong)Altitude (m)40-915	Lecanora polytropa	I (1)
Pohlia nutansI (1)Porina chloroticaI (1)Psilolechia lucidaI (1)Rhabdoweisia crispateI (1)RockV (2-8)SoilI (2)Deschampsia flexuosaI (2)Slope (degrees)92 (0-120)Aspect (degrees)Slight to moderate (to strong)Run offNone to slight (to moderate)DrainageGoodRain shelterSlight to moderate (to strong)Altitude (m)40-915	Lophocolea bidentata subsp. Rivularis	I (1)
Porina chloroticaI (1)Psilolechia lucidaI (1)Rhabdoweisia crispateI (1)RockV (2-8)SoilI (2)Deschampsia flexuosaI (2)Slope (degrees)92 (0-120)Aspect (degrees)Slight to moderate (to strong)Run offNone to slight (to moderate)DrainageGoodRain shelterSlight to moderate (to strong)Altitude (m)40-915	Lophozia sudetica	I (1)
Psilolechia lucidaI (1)Rhabdoweisia crispateI (1)RockV (2-8)SoilI (2)Deschampsia flexuosaI (2)Slope (degrees)92 (0-120)Aspect (degrees)Slight to moderate (to strong)Run offNone to slight (to moderate)DrainageGoodRain shelterSlight to moderate (to strong)Altitude (m)40-915	Pohlia nutans	I (1)
Rhabdoweisia crispateI (1)RockV (2-8)SoilI (2)Deschampsia flexuosaI (2)Slope (degrees)92 (0-120)Aspect (degrees)Slight to moderate (to strong)Run offNone to slight (to moderate)DrainageGoodRain shelterSlight to moderate (to strong)Altitude (m)40-915	Porina chlorotica	I (1)
RockV (2-8)SoilI (2)Deschampsia flexuosaI (2)Slope (degrees)92 (0-120)Aspect (degrees)Slight to moderate (to strong)ShadeSlight to moderate (to strong)Run offNone to slight (to moderate)DrainageGoodRain shelterSlight to moderate (to strong)Altitude (m)40-915	Psilolechia lucida	I (1)
SoilI (2)Deschampsia flexuosaI (2)Slope (degrees)92 (0-120)Aspect (degrees)Slight to moderate (to strong)Run offNone to slight (to moderate)DrainageGoodRain shelterSlight to moderate (to strong)Altitude (m)40-915	Rhabdoweisia crispate	I (1)
Deschampsia flexuosaI (2)Slope (degrees)92 (0-120)Aspect (degrees)Slight to moderate (to strong)Run offNone to slight (to moderate)DrainageGoodRain shelterSlight to moderate (to strong)Altitude (m)40-915	Rock	V (2-8)
Slope (degrees)92 (0-120)Aspect (degrees)Slight to moderate (to strong)ShadeSlight to moderate (to strong)Run offNone to slight (to moderate)DrainageGoodRain shelterSlight to moderate (to strong)Altitude (m)40-915	Soil	I (2)
Aspect (degrees) Shade Slight to moderate (to strong) Run off None to slight (to moderate) Drainage Good Rain shelter Altitude (m) Slight to moderate (to strong) 40-915	Deschampsia flexuosa	I (2)
Shade Slight to moderate (to strong) Run off None to slight (to moderate) Drainage Good Rain shelter Slight to moderate (to strong) Altitude (m) 40-915	Slope (degrees)	92 (0-120)
Shade Slight to moderate (to strong) Run off None to slight (to moderate) Drainage Good Rain shelter Slight to moderate (to strong) Altitude (m) 40-915	1	
Run off None to slight (to moderate) Drainage Good Rain shelter Slight to moderate (to strong) Altitude (m) 40-915		Slight to moderate (to strong)
DrainageGoodRain shelterSlight to moderate (to strong)Altitude (m)40-915	Run off	<u> </u>
Rain shelter Slight to moderate (to strong) Altitude (m) 40-915	Drainage	· · · · · · · · · · · · · · · · · · ·
Altitude (m) 40-915	~	Slight to moderate (to strong)
	Altitude (m)	<u> </u>
	` '	

3.3.34 SS K5 Opegrapha gyrocarpa-Enterographa zonata community (Table 39)

Synonyms

Opegraphetum horistico-gyrocarpae Wirth (James et al, 1977).

Constant species

Opegrapha gyrocarpa.

Description and ecology

A community dominated by crustose lichens, mainly *Enterographa zonata* and *Opegrapha gyrocarpa*. Some samples included in K5 contain significant amounts of *Diploschistes scruposus* or *Lecanactis dilleniana*.

The community develops on rain-sheltered siliceous rocks in overhangs and on the sides of boulders. *O. gyrocarpa* in particular has a rather wide ecological tolerance, and can be found on both acid and slightly calcareous rocks; it is also tolerant of flushing and (in another community) it can be abundant on rocks which are wet for prolonged periods. With slightly less shelter from rain the community can give way to *Fuscidea* spp. (B1, B3), and with increased shelter it can grade into *Lepraria incana* (K2).

Annex I habitats

Siliceous scree of the montane to snow levels (*Androsacetalia alpinae* and *Galeopsietalia ladani*): the community is found in cavities below boulders in block scree, but most recorded stands are from outcrops.

Siliceous rocky slopes with chasmophytic vegetation: the community is found in overhangs and recesses, but many stands are from overhanging faces which are not truly chasmophytic.

Conservation interest

The typical species of this community are widespread.

Differentiation from other communities

Opegrapha gyrocarpa can enter various communities of rain-sheltered rock, and occasionally can in addition grow on flushed rock faces. The present community lacks the dominant species of related communities including K1, K2, K3, K6 and also species of wet rock faces.

Coverage and integrity

Coverage of this community is still relatively poor, and elucidation of the variation will require samples from woodland as well as exposed sites. The community is interpreted broadly here to avoid having to assign additional communities dominated by a single species, but samples with *Diploschistes scruposus* or *Lecanactis dilleniana* may need to be reassigned.

Table 39: Floristic and environmental data for SS K5 *Opegrapha gyrocarpa-Enterographa zonata* community

Species/Environmental factor	Constancy class (min-max cover)/
0	Environmental data
Opegrapha gyrocarpa	IV (1-8)
Porpidia tuberculosa	III (1-6)
Enterographa zonata	II (1-8)
Diploschistes scruposus	II (2-6)
Lepraria incana	II (1-4)
Cystocoleus ebeneus	II (1-5)
Lecanactis dilleniana	I (5-6)
Psilolechia clavulifera	I (1-6)
Andreaea rupestris	I (5)
Arthonia arthonioides	I (5)
Pertusaria pseudocorallina	I (5)
Porina lectissima	I (5)
Preissia quadrata	I (5)
Lecanora gangaleoides	I (4-5)
Porpidia rugosa	I (4-5)
Micarea lutulata	I (2-5)
Porpidia macrocarpa	I (1-5)
Racodium rupestre	I (1-5)
Fuscidea gothoburgensis	I (1-5)
Lecanora soralifera	I (1-5)
Bryum pseudotriquetrum	I (4)
Caloplaca chlorine	I (4)
Fuscidea recensa	I (4)
Lepraria caesioalba	I (4)
Lepraria elobata	I (4)
Polyblastia cupularis	I (4)
Porpidia irrigua	I (4)
Trentepohlia aurea	I (4)
Lepraria vouauxii	I (3-4)
Lepraria atlantica	I (2-4)
Psilolechia lucida	I (2-4)
Amphidium mougeotii	I (3)
Caloplaca obliterans	I (3)
Diplophyllum albicans	I (3)
Fuscidea kochiana	I (3)
Lepraria diffusa	I (3)
Trichostomum brachydontium	I (3)
Fuscidea lygaea	I (2)
Andreaea rothii subsp. falcata	I (2)
Coccotrema citrinescens	I (2)
Dicranum scoparium	I (2)
Dirina massiliensis f. sorediata	I (2)

Gymnomitrion obtusum	I (2)
Lithographa tesserata	I (2)
Parmelia saxatilis	I (2)
Placynthiella icmalea	I (2)
Porpidia cinereoatra	I (2)
Pseudotaxiphyllum elegans	I (2)
Rhizocarpon petraeum	I (2)
Micarea botryoides	I (1-2)
Racomitrium fasciculare	I (1-2)
Racomitrium sudeticum	I (1-2)
Rhizocarpon reductum	I (1-2)
Baeomyces rufus	I (1)
Amygdalaria consentiens	I (1)
Anoectangium aestivum	I (1)
Catillaria chalybeia	I (1)
Fuscidea praeruptorum	I (1)
Gymnomitrion crenulatum	I (1)
Lecanora intricate	I (1)
Lecidea phaeops	I (1)
Lecidea pycnocarpa f. pycnocarpa	I (1)
Lecidea pycnocarpa f. sorediata	I (1)
Lecidea swartzioidea	I (1)
Lepraria eburnean	I (1)
Micarea lignaria	I (1)
Miriquidica leucophaea	I (1)
Pertusaria coralline	I (1)
Porpidia contraponenda	I (1)
Rhizocarpon geographicum	I (1)
Scapania aspera	I (1)
Tortella tortuosa	I (1)
Rock	V (2-8)
Slope (degrees)	91 (10-120)
Aspect (degrees)	
Shade	None to strong
Run off	None to slight (to moderate)
Drainage	Good
Rain shelter	Slight to strong
Altitude (m)	130-865
Number of samples	22

3.3.35 SS K6 Tylothallia biformigera-Opegrapha gyrocarpa community (Table 40)

Synonyms

None are known.

Constant species

Opegrapha gyrocarpa and Tylothallia biformigera.

Description and ecology

A community dominated by crustose lichens, containing *Tylothallia biformigera*, which is usually growing with *Opegrapha gyrocarpa*. *Cystocoleus ebeneus* and *Fuscidea recensa* are frequent.

The community develops on rain-sheltered rocks on cliffs, often where these are slightly basic. With greater shelter it can grade into stands of *Haematomma ochroleucum* (K8)

Annex I habitats

Siliceous rocky slopes with chasmophytic vegetation: the community is recorded from a fissure in rocks, but most stands are from overhanging faces.

Conservation interest

Tylothallia biformigera is Nationally Scarce.

Differentiation from other communities

This community is distinguished from other overhang communities by the presence of *Tylothallia*.

Coverage and integrity

Few samples are available.

Table 40: Floristic and environmental data for SS K6 Tylothallia biformigera-Opegrapha gyrocarpa community

Species/Environmental factor	Constancy class (min-max cover) /Environmental data	Sample number with cover values for species and rock/Environmental da			mental data	
		36	349	293	333	344
Tylothallia biformigera	V (4-9)	8	8	9	4	5
Opegrapha gyrocarpa	IV (4-5)	4		5	5	5
Fuscidea recensa	III (2-4)		4		4	2
Cystocoleus ebeneus	III (1-3)	3			3	1
Porpidia tuberculosa	II (2-3)	3	2			
Fuscidea praeruptorum	I (5)		5			
Haematomma ochroleucum	I (4)			4		
Pertusaria pseudocorallina	I (4)	4				
Racodium rupestre	I (3)				3	
Lepraria borealis	I (2)					2
Micarea lignaria	I (2)				2	
Parmelia saxatilis	I (2)	2				
Pertusaria albescens	I (2)					2
Diplophyllum albicans	I (1)					1
Diploschistes scruposus	I (1)	1				
Lepraria eburnea	I (1)				1	
Lepraria elobata	I (1)					1
Lepraria humida	I (1)				1	
Pertusaria corallina	I (1)				1	
Scolicosporum umbrinum	I (1)		1			
Toninia thiopsora	I (1)	1				
Trentepohlia aurea	I (1)				1	
Rock	V (2-7)	?	3	2	7	7
Slope (degrees)	113 (85-145)	85	110	145	110	115

Aspect (degrees)		270	80	300	30	90
Shade	None to strong	Strong	None	None-slight	None	None-slight
Run off	None to slight		None-slight	Slight	Slight	None-slight
Drainage	Good		Good	Good	Good	Good
Rain shelter	Slight to			Slight-	Slight	Moderate
	moderate			moderate		
Altitude (m)	490-710	680	710	540	630	490
Quadrat size (cm)		25 x 25	25 x 25	25 x 25	25 x 25	25 x 25
Vice-county		49	49	98	48	48
Grid ref.		23/664.622	23/6132.5441	27/2536.2697	23/7104.1245	23/7053.1394
Date		9 Aug 1997	5 Sep 2002	22 Jun 2003	22 Jul 2003	23 Jul 2003
SAC/site code		Е	Е	BL	CI	CI
Number of samples	5					

3.3.36 SS K7 Coccotrema citrinescens-Porpidia tuberculosa community (Table 41)

Synonyms

None are known.

Constant species

Coccotrema citrinescens and Porpidia tuberculosa.

Description and ecology

A crustose-lichen dominated community in which *Coccotrema citrinescens* is abundant, usually growing with *Porpidia tuberculosa*. *Opegrapha gyrocarpa* is frequent.

The community occurs on vertical or slightly overhanging faces on cliffs; these are well drained and have some shelter from rain, but nearby parts of the cliff may be damp. The community occurs on slightly basic rocks, including andesite and mica-schist; it was recorded only in Eryri (rare), and at Ben Lui and Glen Coe.

Annex I habitats

The community was not found to be associated with any Annex I habitats.

Conservation interest

Coccotrema citrinescens is Nationally Scarce.

Coverage and integrity

More samples from a wider geographic area would be useful to better define this community.

Table 41: Floristic and environmental data for K7 *Coccotrema citrinescens-Porpidia tuberculosa* community

Species/Environmental factor	Constancy class (min-max cover)/ Environmental data
Coccotrema citrinescens	V (5-9)
Porpidia tuberculosa	IV (1-8)
Opegrapha gyrocarpa	III (2-5)
Andreaea rupestris	III (2-4)
Micarea lignaria	III (2)
Racomitrium sudeticum	II (1-2)
Porpidia islandica	II (5)
Fuscidea lygaea	II (1-5)
Porpidia macrocarpa	II (1-5)
Pertusaria corallina	II (4)
Rhizocarpon lavatum	II (2-4)
Stereocaulon vesuvianum	II (1-2)

Lecidea pycnocarpa f. pycnocarpa	II (1)
Pertusaria lacteal	I (5)
Porpidia rugosa	I (5)
Acarospora smaragdula	I (2)
Amygdalaria pelobotryon	I (2)
Gymnomitrion obtusum	I (2)
Pertusaria aspergilla	I (2)
Trentepohlia aurea	I (2)
Blindia acuta	I (1)
Diplophyllum albicans	I (1)
Fuscidea recensa	I (1)
Gymnomitrion crenulatum	I (1)
Hypnum andoi	I (1)
Pertusaria flavicans	I (1)
Porina lectissima	I (1)
Rhizocarpon geographicum	I (1)
Rhizocarpon reductum	I (1)
Rock	V (2-4)
Slope (degrees)	107 (80-140)
Aspect (degrees)	
Shade	None to slight
Run off	Slight to moderate
Drainage	Good
Rain shelter	None to moderate
Altitude (m)	640-870
Number of samples	8

3.3.37 SS K8 Lecanora orosthea-Enterographa zonata community (Table 42)

Synonyms

Lecideetum orostheae (Hil.) Wirth (James et al, 1977).

Constant species

None of the species are constants.

Description and ecology

This community consists of crustose lichens dominated by one or more of *Haematomma* ochroleucum, *Lecanora orosthea* or *L. subcarnea*. The community is developed on unshaded, vertical or overhanging faces of slightly calcareous rocks, often in relatively dry and well-lit places which are less humid that sites occupied by K5 and K2. The community was recorded at a relatively low altitude in Wales and N. England, but not from Scotland. It is also locally abundant in semi-natural woodland in Wales.

Annex I habitats

Siliceous rocky slopes with chasmophytic vegetation: some stands occur in overhangs and could be regarded as chasmophytic, but many occur on rain-sheltered but rather open faces which are not strictly chasmophytic.

Conservation interest

The typical species of this community are widespread.

Differentiation from other communities

This community is distinguished from K5 by the abundance of *Haematomma ochroleucum*, *Lecanora orosthea* or *L. subcarnea*.

Coverage and integrity

Few samples are available. The community needs more study, as there are currently no constant species. Single species often dominate stands of this community. These are provisionally included together in this community to avoid the description of communities based on the abundance of single species, although this may prove to be justified after further study.

Table 42: Floristic and environmental data for SS K8 *Lecanora orosthea-Enterographa zonata* community

Species/Environmental factor	Constancy class (min-max cover)/ Environmental data
Lecanora orosthea	III (2-9)
Enterographa zonata	III (2-8)
Opegrapha gyrocarpa	III (1-6)
Haematomma ochroleucum	II (5-8)
Lecanora gangaleoides	II (4-5)
Rhizocarpon geographicum	II (1-4)
Fuscidea recensa	II (1-2)
Lecanora subcarnea	I (9)
Trentepohlia aurea	I (1-3)
Lepraria incana	I (1-2)
Ochrolechia parella	I (7)
Cystocoleus ebeneus	I (4)
Pertusaria lactea	I (4)
Tylothallia biformigera	I (4)
Lecanora dispersa	I (3)
Fuscidea kochiana	I (2)
Lecanactis dilleniana	I (2)
Rhizocarpon polycarpum	I (2)
Caloplaca citrina agg.	I (1)
Gymnostomum aeruginosum	I(1)

Ophioparma ventosa	I(1)
Rock	V (1-6)
Asplenium ruta-muraria	I (1)
Slope (degrees)	93 (60-120)
Aspect (degrees)	
Shade	None to slight
Run off	None to slight
Drainage	Good
Rain shelter	Moderate to strong
Altitude (m)	260-540
Number of samples	10

3.3.38 SS K9 Lecanora epanora-Lepraria elobata community (Table 43)

Synonyms

Lecanoretum epanorae Wirth (James et al, 1977).

Constant species

Lecanora epanora and Lepraria elobata.

Description and ecology

A community dominated by crustose lichens, on vertical or overhanging siliceous rocks which are rich in heavy metals. The bright yellow *Lecanora epanora* and the grey powdery *Lepraria elobata* are constant, while the rusty orange squamules of *Acarospora sinopica* are frequent.

Stands develop on rain-sheltered rocks. The four samples recorded all occurred on man-made or disturbed surfaces: on dry stone walls, on rocks exposed beside a track, and on a partly quarried rock face in woodland. Adjacent to one sample, rock faces which were not rain-sheltered carried D2.

Annex I habitats

The community was not found to be associated with any Annex I habitats.

Conservation interest

Lecanora epanora is Nationally Scarce.

Coverage and integrity

More samples are required.

Table 43: Floristic and environmental data for SS K9 *Lecanora epanora-Lepraria elobata* community

Species/Environmental factor	Sample number with cover values for species and rock/Environmental data			
	41	329	300	374
Lecanora epanora	4	7	5	8
Lepraria elobata		5	6	2
Acarospora sinopica			2	4
Acarospora smaragdula	6			
Lepraria incana	5			
Rhizocarpon oederi			5	
Scoliciosporum umbrinum		5		
Cladonia cervicornis			4	
Lepraria caesioalba			3	
Campylopus introflexus			2	
Cephaloziella spp.			2	
Rhizocarpon reductum			2	
Dicranella heteromalla			1	
Rock	7	5	5	5
Slope (degrees)	95	85	160	60
Aspect (degrees)	170	130	160	300
Shade	None	Slight	None	None
Run off		None-slight	Slight	Slight
Drainage		Good	Good	Good
Rain shelter		Slight	None-slight	Slight
Altitude (m)	230	50	130	10
Quadrat size (cm)	25 x 25	30 x 20.8	30 x 20.8	25 x 25
Vice-county	49	48	48	48
Grid ref.	23/626.569	23/5958.4627	23/6454.4051	23/7098.1940
Date	22 Sep 1997	8 Aug 2002	24 Jul 2002	12 Sep 2002
SAC/site code	Е	-	_	-

3.3.39 SS K10 *Psilolechia leprosa* community (Table 44)

Synonyms

Lecideetum inopis Purvis 1996 (small part only).

Constant species

Psilolechia leprosa.

Description and ecology

A community dominated by the lichen *Psilolechia leprosa*, which forms soft pale green patches below siliceous overhangs, usually where there is evidence of copper mineralization. There are no other consistently associated species. Samples were recorded from natural rock

exposures (including one with no additional evidence of heavy metal enrichment), trial diggings for copper, and on copper-rich rocks exposed by the construction of a track.

Annex I habitats

Siliceous rocky slopes with chasmophytic vegetation: there is one record from an overhang formed by a boulder, but most are from (overhanging) bedrock.

Conservation interest

The typical species of this community are widespread.

Coverage and integrity

More samples would be useful to better define this community.

Table 44: Floristic and environmental data for SS K10 *Psilolechia leprosa* community

Species/Environmental factor	Constancy class (min-max cover)/ Environmental data
Psilolechia leprosa	V (5-9)
Micarea bauschiana	II (2-4)
Amphidium mougeotii	I (5)
Lepraria eburnea	I (4)
Micarea tuberculata	I (4)
Psilolechia lucida	I (4)
Cephaloziella spp.	I (2)
Lepraria incana	I (2)
Lepraria vouauxii	I (2)
Phlyctis argena	I (2)
Stigonema spp.	I (2)
Thelidium pyrenophorum	I (2)
Cladonia spp.	I (1)
Plagiochila porelloides	I (1)
Stereocaulon vesuvianum	I (1)
Rock	V (4-8)
Slope (degrees)	94 (65-120)
Aspect (degrees)	
Shade	Slight to strong
Run off	None to slight
Drainage	Good
Rain shelter	Slight to strong
Altitude (m)	150-480
Number of samples	5

3.3.40 SS L1 Andreaea rothii-Porpidia irrigua community (Table 45)

Synonyms

None are known.

Constant species

Andreaea rothii subsp. *falcata*.

Description and ecology

A community distinguished by the blackish tufts of the moss *Andreaea rothii* subsp. *falcata* (occasionally subsp. *rothii*). The squamules of the lichens *Cladonia cervicornis*, *C. diversa* and *C. subcervicornis* are occasional to frequent, and the crustose *Porpidia irrigua* is frequent and is characteristic of this community. The crustose colonies of *Lepraria caesioalba* are occasional, and can be conspicuous, appearing white against the blackish moss.

The community develops on unshaded siliceous rocks which are flushed in wet weather, but which are dry at other times. Rock types include acid tuff, granite, and tonalite. Stands are often conspicuous at a distance as black streaks and patches following the path of run-off down the rock. The community is most frequently found on bedrock which receives run-off from turf or from areas of rock above, but it can occur on damp boulders. The surrounding unflushed community is often A1. Damper stands, which experience a more prolonged supply of moisture, contain bryophytes including *Andreaea alpina* and *Campylopus atrovirens*, and often grade into M1 and M2. Flushed stands on vertical rock may occasionally be dry enough for a little *Arthrorhaphis citrinella* or *Lepraria bergensis*.

The community also occurs on rocks beside streams, where it is occasionally inundated by high flows (a small study in Merioneth suggested it was immersed <10% of the time in an average year); these streamside stands can contain a number of characteristic species including the brown squamulose lichen *Massalongia carnosa*. In this situation the development of the community may also be influenced by the mechanical force or abrasion of the current: at Lingcove Beck (Lake District) *A. rothii* was sharply confined to the downstream side of a boulder, with the upstream side occupied by *Rhizocarpon geographicum* and *Lecidea lactea* agg. (A1).

The community is widespread and frequent on acid rocks in high rainfall areas, but becomes sparse in sites with lower rainfall or slightly calcareous rocks. It reaches 950 m on Scafell Pike (Lake District), but is conspicuously absent from higher altitudes in western Scotland: in Coire nam Beitheach (Glen Coe) it was seen only at approximately 250 m, and at Ben Nevis it was noted only in woodland at 200m.

Annex I habitats

Siliceous scree of the montane to snow levels (*Androsacetalia alpinae* and *Galeopsietalia ladani*): the community is occasional on boulders in block scree, but is more typical of bedrock.

Conservation interest

Nationally Scarce species include *Pilophorus strumaticus*, *Porpidia contraponenda* and *P. irrigua*.

Differentiation from other communities

L2 differs in the abundance of *Racomitrium aquaticum*, and M1 and M2 differ in the abundance of *Andreaea alpina* and *Campylopus atrovirens* respectively.

Coverage and integrity

The community is reasonably well covered by samples, although there are very few samples from beside streams. The community is united by the presence of *Andreaea rothii*; otherwise samples might be distributed between two or more communities.

Table 45: Floristic and environmental data for SS L1 *Andreaea rothii-Porpidia irrigua* community

Species/Environmental factor	Constancy class
1	(min-max cover)/
	Environmental data
(Andreaea rothii/megistospora all taxa)	IV (2-9)
Andreaea rothii ssp. falcata	IV (1-9)
Porpidia irrigua ined.	III (1-7)
Cladonia subcervicornis	III (1-6)
Porpidia tuberculosa	III (1-5)
Cladonia diversa	III (1-4)
Lepraria caesioalba agg.	II (1-6)
Campylopus atrovirens	II (1-6)
Trapelia involuta	II (1-4)
Rhizocarpon lavatum	II (1-5)
Racomitrium sudeticum	II (1-5)
Micarea lignaria var. lignaria	II (1-4)
Porpidia macrocarpa	II (1-8)
Rhizocarpon reductum	II (1-5)
Trapelia coarctata	II (1-5)
Racomitrium aquaticum	II (1-7)
Andreaea rupestris	II (1-5)
Cladonia cervicornis	II (1-5)
Pilophorus strumaticus	I (1-8)
Andreaea rothii subsp. rothii	I (2-8)
Stereocaulon evolutum	I (1-7)
Andreaea rothii/megistospora	I (5-6)
Rhizocarpon hochstetteri	I (2-6)
Stereocaulon vesuvianum	I (1-6)
Lecidea pycnocarpa f. pycnocarpa	I (1-6)
Gymnomitrion crenulatum	I (1-6)
Porpidia contraponenda	I (1-6)

Massalongia carnosa	I (1-6)
Aspicilia caesiocinerea	I (1-6)
Porpidia rugosa	I (5)
Cladonia bellidiflora	I (5)
Leproloma membranaceum	I (5)
Racimitrium aciculare	I (5)
Umbilicaria hirsuta	I (5)
	• /
Andreaea megistospora Lepraria bergensis	I (4-5)
Racomitrium affine	I (4-5) I (2-5)
00	
Rhizocarpon geographicum	I (1-5)
Andreaea alpina	I (1-5)
Fuscidea lygaea	I (1-5)
Ionaspis lacustris	I (1-5)
Micarea leprosula	I (1-5)
Stereocaulon leucophaeopsis	I (1-5)
Amygdalaria pelobotryon	I (1-5)
Aspicilia grisea agg.	I (4)
Cladonia furcata	I (4)
Polytrichum alpinum	I (4)
Porpidia superba f. superba	I (4)
Pseudepeheb pubescens	I (4)
Pyrenopsis subareolata	I (4)
Scapania compacta	I (4)
Schistidium strictum	I (4)
Verrucaria margacea	I (4)
Polytrichum piliferum	I (2-4)
Cladonia cyathomorpha	I (2-4)
Ephebe lanata	I (2-4)
Racomitrium heterostichum	I (2-4)
Ditrichum zonatum var. scabrifolium	I (2-4)
Fuscidea cyathoides	I (2-4)
Racomitrium lanuginosum	I (1-4)
Marsupella emarginata	I (1-4)
Trapelia placodioides	I (1-4)
Diplophyllum albicans	I (1-4)
Campylopus flexuosus	I (1-4)
Arthrorhaphis citrinella	I (1-4)
Racomitrium fasciculare	I (1-4)
Trapeliopsis granulosa	I (1-4)
Lecanora polytropa	I (1-4)
Lecanora soralifera	I (1-4)
Miriquidica leucophaea	I (1-4)
Opegrapha gyrocarpa	I (1-4)
Porpidia cinereoatra	I (1-4)
Lecidea swartzioidea	I (1-4)
Barbilophozia floerkei	I (3)
Cladonia polydactyla	I (3)

Hedwigia integrifolia	I (3)
Lophozia ventricosa	I (3)
Mycoblastus caesius	I (3)
Scytonema spp.	I (3)
Kiaeria blyttii	I (1-3)
Cephaloziella spp.	I (1-3)
Fuscidea recensa	I (2)
Pogonatum urnigerum	I (2)
Rhizocarpon infernulum	I (2)
Bryum alpinum	` /
Cladonia alpina	I (2) I (2)
•	I (2)
Cladonia caespiticia	` /
Cladonia macilenta	I (2)
Dicranum scoparium	I (2)
Fuscidea intercincta	I (2)
Gymnomitrion obtusum	I (2)
Hypnum andoi	I (2)
Isothecium holtii	I (2)
Marsupella alpina	I (2)
Parmelia omphalodes	I (2)
Pertusaria corallina	I (2)
Porina lectissima	I (2)
Xanthoparmelia conspersa	I (2)
Porpidia crustulata	I (1-2)
Amygdalaria consentiens	I (1-2)
Cladonia gracilis	I (1-2)
Lecanora intricate	I (1-2)
Pertusaria pseudocorallina	I (1-2)
Placopsis lambii	I (1-2)
Racomitrium ellipticum	I (1-2)
Sphaerophorus globosus	I (1-2)
Baeomyces rufus	I (1)
Epigloea soleiformis	I (1)
Grimmia donniana	I (1)
Cladonia crispata var. cetrariiformis	I (1)
Immersaria athroocarpa	I (1)
Lophozia sudetica	I (1)
Cetraria aculeate	I (1)
Cladonia squamosa var. squamosa	I (1)
Cynodontium bruntonii	I (1)
Dicranodontium uncinatum	I (1)
Green algae	I (1)
Lecidea lactea	I (1)
Lecidea lithophila	I (1)
Parmelia saxatilis	I (1)
Polysporina simplex	I (1)
Schaereria fuscocinerea	I (1)
Trapelia obtegens	I (1)
Trapella ouegelis	1 (1)

Trentepohlia sp.	I (1)
Umbilicaria polyphylla	I (1)
Zygogonium ericetorum	I (1)
Rock	V (2-7)
Festuca ovina	I (2)
Festuca vivipara	I (1)
Nardus stricta	I (1)
Slope (degrees)	53 (0-105)
Aspect (degrees)	
Shade	None (to slight)
Run off	(Slight to) moderate to strong
Drainage	(Poor to) moderate to good
Rain shelter	None
Altitude (m)	185-950
Number of samples	64

3.3.41 SS L2 Racomitrium aquaticum community (Table 46)

Synonyms

None are known.

Constant species

Racomitrium aquaticum.

Description and ecology

There is one sample only, from an unshaded rock face receiving prolonged run-off from turf ledges above. The sample was dominated by the moss *Racomitrium aquaticum*, growing with *Bryum alpinum* and *Andreaea rothii*. The sample was associated with L1, and differs from that in the prolonged moisture supply.

Annex I habitats

The community was not found to be associated with any Annex I habitats.

Conservation interest

The typical species of this community are widespread.

Differentiation from other communities

This community is distinguished at present only by the abundance of *Racomitrium* aquaticum. R. aquaticum can be abundant on flushed rock faces in woodland, but the relationship of such stands to the present sample is unknown.

Coverage and integrity

Many more samples are needed, including from woodland.

Table 46: Floristic and environmental data for SS L2 Racomitrium aquaticum community

Species/Environmental factor	Sample number with cover values for species and rock/ Environmental data		
Racomitrium aquaticum	7		
Bryum alpinum	5		
Andreaea rothii subsp. falcata	4		
Campylopus atrovirens	4		
Polytrichum piliferum	4		
Racomitrium affine	4		
Lepraria bergensis	2		
Lepraria lobificans	2		
Cladonia cervicornis ssp. cervicornis	1		
Cladonia cyathomorpha	1		
Hedwigia integrifolia	1		
Pseuotaxiphyllum elegans	1		
Rock	2		
Slope (degrees)	60		
Aspect (degrees)	210		
Shade	None		
Run off	Strong		
Drainage	Good		
Rain shelter	None		
Altitude (m)	360		
Quadrat size (cm)	50 x 50		
Vice-county	70		
Grid ref.	35/2254.0487		
Date	2 Jul 2004		
SAC/site code	LD		

3.3.42 SS M1 Andreaea alpina-Marsupella emarginata community (Table 47)

Synonyms

None are known.

Constant species

Andreaea alpina and Marsupella emarginata.

Description and ecology

Bryophytes dominate this community on wet rocks. The most abundant bryophytes are Andreaea alpina, Anthelia julacea, Campylopus atrovirens and Marsupella emarginata; these are either robust species or form rather thick and extensive mats. The community is variable, with the main species occurring in various combinations. Lichens are generally unable to compete with the bryophytes, but where bryophyte cover is not complete, there are various crustose lichens. These include species characteristic of wet rock, including Amygdalaria consentiens, Lecidea phaeops, Porpidia contraponenda, P. irrigua and Rhizocarpon lavatum, as well as ecologically widespread species including Porpidia macrocarpa and P. tuberculosa. The dark, minutely shrubby lichen Ephebe lanata can be abundant, often occupying areas that are apparently too wet for the characteristic bryophytes, although Ephebe is also more drought-tolerant.

The community develops on unshaded rocks which receive enough run off from rocks or turf above to be moist for prolonged periods. L1 grades into this community as conditions become moister and the possibility of severe drought becomes less. Thus M1 occupies areas of rock which receive run off from adjacent turf, the turf acting as a reservoir, whereas L1 will occur further down the face where moisture supply is less constant.

The community is variable but it is difficult to subdivide. The three provisional subcommunites below are largely defined by the dominant species present, although the remaining species do not readily support this simple distinction.

Sub-community SS M1a: Andreaea alpina occurs at a cover of 10–75%, exceeding any Campylopus atrovirens which may be present. Anthelia and Marsupella emarginata are absent or at <10% cover. A. alpina forms extensive dark reddish-brown colonies on flushed faces of bedrock and on dripping cliffs. Stands may be small, or large and visible from a distance as extensive black streaks. The sub-community is often developed on base-rich rocks including basalt and andesite.

Sub-community SS M1b: Andreaea alpina is absent or is exceeded in abundance by other bryophytes. The presence of Marsupella emarginata and Anthelia julacea tends to suggest a stand which experiences more constant moisture than stands with A. alpina alone. The bryophyte mats tend to be thicker than in M1a, and can be invaded by vascular plants. M. emarginata often occurs as a robust morph with reddish brown shoots; this species can outcompete A. alpina on wet faces. The reddish hepatic Herbertus stramineus is present in one sample.

Sub-community SS M1c: Samples are dominated by *Campylopus atrovirens*, with *Andreaea alpina* and *Marsupella emarginata* absent or at <10% cover. Some samples are close to L1 and may represent drier conditions than experienced by the other two sub-communities.

Annex I habitats

The community was not found to be associated with any Annex I habitats.

Conservation interest

The typical species of this community are widespread.

Coverage and integrity

The community is reasonably well covered by samples, but more sampling might produce a better arrangement of the sub-communities of this community.

Table 47: Floristic and environmental data for SS M1 *Andreaea alpina-Marsupella emarginata* community

Species/Environmental factor	Constancy cla	Constancy class (min-max cover)/Environmental data			
	Sub-	Sub-	Sub-	Community	
	community	community	community	SS M1	
	SS M1a	SS M1b	SS M1c		
Andreaea alpina	V (4-9)	IV (1-7)	II (2-4)	V (1-9)	
Marsupella emarginata	IV (2-4)	V (2-9)	II (1-4)	IV (1-9)	
Ephebe lanata	IV (1-7)	II (2-7)	II (2-4)	III (1-7)	
Racomitrium lanuginosum	I (1-2)	IV (1-8)	III (2-5)	III (1-5)	
Anthelia julacea	I (1-3)	IV (1-8)		II (1-8)	
Campylopus atrovirens	II (1-6)	III (1-6)	V (5-7)	III (1-7)	
Rhizocarpon lavatum	III (1-6)	II (1-4)	II (1-4)	II (1-6)	
Porpidia tuberculosa	II (1-5)	I (1-4)	II (2)	II (1-5)	
Diplophyllum albicans	I (1-2)	II (1-4)	I (5)	II (1-5)	
Cladonia subcervicornis	II (1-5)	I (1-2)	I (2)	II (1-5)	
Porpidia macrocarpa	II (1-5)	II (1-5)	I (1)	II (1-5)	
Racomitrium aquaticum	I (1-4)	II (1-2)	III (1-2)	II (1-4)	
Nardia compressa	, ,	I (5)	,	I (5)	
Marsupella alpina	I (5)	, ,	I (4)	I (4-5)	
Frullania tamarisci	I (4)	I (5)	, ,	I (4-5)	
Porpidia hydrophila	I (4)	I (4)		I (4)	
Biatora sp.		I (4)		I (4)	
Porpidia contraponenda	I (5)	I (2)	II (4)	I (2-5)	
Stigonema spp.	, ,	I (2)	I (5)	I (2-5)	
Herbertus stramineus	I (2)	I (5)		I (2-5)	
Blindia acuta	, ,	I (2-5)		I (2-5)	
Porpidia rugosa	I (5)	I (2)		I (2-5)	
Porpidia islandica	I (5)	I (2)		I (2-5)	
Pilophorus strumaticus		I (2)	I (4)	I (2-4)	
Polytrichum alpinum	I (2)	II (2-4)		I (2-4)	
Lecidea pycnocarpa f.		I (2-4)		I (2-4)	
pycnocarpa					
Oligotrichum hercynicum	I (2)	I (2-4)		I (2-4)	
Trapelia involuta			II (2)	I (2)	
Gymnomitrion obtusum	I (2)	I (2)	, ,	I (2)	
Radula	```	I (2)		I (2)	
complanata/lindenbergiana		. ,		` ′	
Schistidium strictum	I (2)	I (2)		I (2)	
Ctenidium molluscum	, ,	I (2)		I (2)	
Plagiochila porelloides		I (2)		I (2)	

Ainoa mooreana		I (2)		I (2)
Andreaea rothii subsp. rothii		I (2)		I (2)
Pertusaria coralline		I (2)		I (2)
Placopsis lambii		I (2)		I (2)
Brachythecium plumosum	I (2)	1 (2)		I (2)
Lejeunea cavifolia	I (2)			I (2)
Lophozia sudetica	I (2)			I (2)
Racomitrium ellipticum	I (1-6)	I (4)		I (1-6)
Andreaea rothii subsp.	I (5)	1 (4)	III (1-5)	I (1-5)
Falcate	1(3)		III (1-3)	1 (1-3)
Amygdalaria consentiens	I (1)	I (1-2)	II (1-5)	I (1-5)
Porpidia irrigua	I (4-5)	I(1)	II (1-4)	I (1-5)
Andreaea rupestris	I (1-2)	I (1-5)	I (5)	I (1-5)
Ionaspis lacustris	I (1)	I (1-4)	I (5)	I (1-5)
Racomitrium sudeticum	II (1-5)	I (1)	I (5)	I (1-5)
Scapania undulate	I (1)	II (1-5)	1 (3)	I (1-5)
Stereocaulon vesuvianum	I (1-5)	I (2-5)		I (1-5)
Scytonema spp.	I (1-3)	I (1-5)		I (1-5)
Lecidea phaeops	I (1-5)	I (1-4)		I (1-5)
Fuscidea lygaea	I (1-5)	1 (1 1)		I (1-5)
Amygdalaria pelobotryon	I (2)	I (1-4)	II (1-2)	I (1-4)
Opegrapha gyrocarpa	I (1-4)	1 (1 1)	II (1-2)	I (1-4)
Tritomaria quinquedentata	I (1)	I (2-4)	11 (1 2)	I (1-4)
Gymnomitrion crenulatum	I (1)	I (2-4)		I (1-4)
Tortella tortuosa	I (1-2)	I (1-4)		I (1-4)
Amphidium mougeotii	I (1)	I (1-4)		I (1-4)
Micarea lignaria	I (2)	I (2)	II (1-3)	I (1-3)
Racomitrium fasciculare	I (1-3)	I (1)	II (2)	I (1-3)
Bryum alpinum	- ()	I (3)	I (1)	I (1-3)
Pohlia nutans		I (3)	I (1)	I (1-3)
Pogonatum urnigerum	I (3)	II (1-3)	,	I (1-3)
Trichostomum tenuirostre	I (3)	I(1)		I (1-3)
Sphagnum denticulatum	· · · · · · · · · · · · · · · · · · ·	I (1-2)	II (1-2)	I (1-2)
Trapelia placodioides	I (1)	I (1)	I (2)	I (1-2)
Hypnum jutlandicum	I (1)	, ,	I (2)	I (1-2)
Cladonia cervicornis ssp.	II (1-2)	I (1)	I (1)	I (1-2)
cervicornis	, ,		. ,	, ,
Arthrorhaphis citronella	I (2)		I (1)	I (1-2)
Kiaeria falcate	I (1-2)	I (2)		I (1-2)
Ditrichum zonatum var.	I (1-2)	I (1-2)		I (1-2)
scabrifolium	<u> </u>			
Rhizocarpon reductum	I (1)	I (1-2)		I (1-2)
Breutelia chrysocoma		I (1-2)		I (1-2)
Ionaspis odora		I (1-2)		I (1-2)
Racomitrium affine	I (2)	I (1)		I (1-2)
Cladonia diversa	I (1)		II (1)	I (1)
Trapelia coarctata	I (1)		I (1)	I (1)
Baeomyces rufus			I (1)	I (1)

Micarea coppinsii			I (1)	I (1)
Dicranella heteromalla		I (1)	1(1)	I (1)
Marsupella adusta		I (1)		I (1)
Pellia epiphylla		I (1)		I (1)
Grimmia curvata		I (1)		I (1)
Bazzania tricrenata		I (1)		I (1)
Catolechia wahlenbergii		I (1)		I (1)
Fissidens osmundoides		I (1)		I (1)
Fuscidea gothoburgensis		I (1)		I (1)
Gyalidea fritzei		I (1)		I (1)
Gymnomitrion concinnatum		I (1)		I (1)
Kiaeria blytii		I (1)		I (1)
Micarea paratropa		I (1)		I (1)
Philonotis tomentella		I (1)		I (1)
Polyblastia cruenta		I (1)		I (1)
Porina lectissima				I (1)
		I (1)		` '
Porpidia superba Protothelenella corrosa		I (1)		I(1)
		I (1)		I (1)
Ptilidium ciliare		I (1)		I (1)
Sphagnum papillosum		I (1)		I(1)
Stereocaulon plicatile		I (1)		I (1)
Thuidium tamariscinum	I (1)	I (1)		I (1)
Micarea leprosula	I (1)			I (1)
Peltigera rufescens	I (1)			I (1)
Pertusaria lacteal	I(1)			I (1)
Agonimia tristicula	I (1)			I (1)
Campylium stellatum	I (1)			I (1)
Frullania fragilifolia	I (1)			I (1)
Nostoc spp.	I (1)			I (1)
Pertusaria pseudocorallina	I(1)			I(1)
Porina guentheri var.	I (1)			I (1)
guentheri	7 (1)			7 (4)
Racomitrium aciculare	I (1)			I (1)
Rhizocarpon hochstetteri	I (1)			I (1)
Rhytidiadelphus loreus	I (1)			I (1)
Rock		V (1-5)	V (2-4)	V (1-6)
Agrostis stolonifera			I (5)	I (5)
Festuca rubra		I (4)		I (4)
Carex binervis		I (2)		I (2)
Deschampsia cespitosa		I (2)		I (2)
Campanula rotundifolia		I (2)		I (2)
Festuca ovina		I (2)		I (2)
Saxifraga stellaris		I (2)		I (2)
Pinguicula vulgaris		I (2)		I (2)
Festuca vivipara		II (1-4)		I (1-4)
Agrostis capillaries		I (1-4)		I (1-4)
Agrostis vinealis		I (1-4)		I (1-4)
Alchemilla alpina		I (1-4)		I (1-4)

Nardus stricta		I (1-2)	I (1)	I (1-2)
Deschampsia flexuosa		I (1)	I (2)	I (1-2)
Galium saxatile	I (1)	I (2)	, ,	I (1-2)
Huperzia selago	I (1)	I (2)		I (1-2)
Sedum rosea	I (1)	I (1)		I (1)
Molinia caerulea	I (1)		I (1)	I (1)
Silene acaulis		I (1)		I(1)
Diphasiastrum alpinum		I (1)		I (1)
Ranunculus acris		I (1)		I (1)
Selaginella selaginoides		I (1)		I (1)
Thymus polytrichus		I (1)		I (1)
Slope (degrees)	59 (5-90)	57 (10-90)	55 (35-70)	58 (5-90)
Aspect (degrees)				
Shade				(slight to) None
Run off				
Kull 011				Moderate to strong
Drainage				Moderate to
				good
Rain shelter				None
Altitude (m)	737 (470-	330-940	170-685	682 (170-
	1010)			1010)
Number of samples	22	23	5	50

3.3.43 SS N1 Amphidium mougeotii-Anoectangium aestivum community (Table 48)

Synonyms

OV40 Asplenium viride-Cystopteris fragilis community p.p. (Rodwell 1991-2000).

Constant species

Amphidium mougeotii, Anoectangium aestivum, Ctenidium molluscum and Plagiochila porelloides.

Description and ecology

Species-rich stands of small bryophytes dominate this community in damp, slightly calcareous overhangs. The two acrocarpous mosses *Amphidum mougeotii* and *Anoectangium aestivum* are the most characteristic species, which form bright green cushions and turfs. Numerous other bryophytes are occasional to frequent, including *Fissidens dubius*, *Distichium capillaceum*, *Isopterygiopsis pulchella*, *Mnium thomsonii*, *Orthothecium intricatum* and *Tortella tortuosa*. The moss *Blindia acuta* is frequent, but typically grows on the wetter parts of the rock surface rather than mixed with the more characteristic species. Lichens are usually few and only incidentally present on small areas of bryophyte-free rock, but *Lepraria eburnea* is frequent, responding to the base-rich and rain-sheltered conditions, and the uncommon lichens *Dictyonema interruptum*, *Solorina saccata* and *Strigula stigmatella* have been recorded rarely.

Stands of this community are most frequently found below damp overhangs of slightly calcareous siliceous rock. Small ferns are often present, especially *Asplenium viride* and *Cystopteris fragilis*.

Annex I habitats

Siliceous scree of the montane to snow levels (*Androsacetalia alpinae* and *Galeopsietalia ladani*): this community occurs rarely in cavities below large boulders in block scree. Siliceous rocky slopes with chasmophytic vegetation: this is an important community of damp crevices and overhangs, and mostly confined to this habitat; conditions are somewhat calcareous, but not as much so as SL 19. The community is included here as the rock type is siliceous, although the distinct calcareous influence could arguably allow it to be included under Calcareous rocky slopes with chasmophytic vegetation.

Conservation interest

This is an attractive and species-rich community which contains a number of uncommon species, including the bryophytes *Mnium thomsonii* and *Scapania aequiloba*, and the lichens *Dictyonema interruptum*, *Solorina saccata* and *Strigula stigmatella*.

Differentiation from other communities

SL 19 shares a number of species with N1, but differs in the absence or rarity of *Amphidium mougeotii* and *Anoectangium aestivum*, and the greater frequency of *Thamnobryum alopecurum*, *Trichostomum brachydontium* and *T. crispulum*. Additional preferential species are *Blindia acuta*, *Distichium capillaceum*, *Lepraria eburnea* and *Mnium hornum* for N1, and *Ditrichum gracile*, *Gyalecta jenensis*, *Neckera crispa*, *Pellia endiviifolia*, *Solorina saccata* and *Thamnobryum alopecurum* for SL 19.

Coverage and integrity

The community is well covered by samples. On strongly calcareous siliceous rock there are stands which are transitional to SL 19, but generally the two communities separate well. N1 overlaps with the NVC community OV40 but is not quite equivalent: some stands of N1 do not contain the characteristic vascular plants of OV40. Also, some stands of OV40 have more robust bryophytes, referable to SL 27, or lack bryophytes.

Table 48: Floristic and environmental data for SS N1 *Amphidium mougeotii-Anoectangium aestivum* community

Species/Environmental factor	Constancy class (min-max cover)/ Environmental data
Amphidium mougeotii	V (1-8)
Anoectangium aestivum	IV (2-9)
Ctendium molluscum	IV (1-5)
Plagiochila porelloides	IV (1-4)
Blindia acuta	III (1-6)
Lepraria eburnea	III (1-5)

Fissidens dubius	Tortella tortuosa	III (1-5)
Distichium capillaceum		` '
Mnium hornum II (1-5) Frallania tamarisci III (1-5) Aneura pinguis II (1-5) Opegrapha gyrocarpa II (1-5) Pohlia cruda II (1-4) Tritomaria quinquedentata II (1-4) Rhizomium punctatum II (1-4) Diplophyllum albicans II (1-4) Trentepohlia aurea II (1-3) Hymenostylium recurvirostrum I (5-7) Lepraria diffusa I (5) Lepraria sylvicola I (5) Mnium stellare I (5) Palustriella commutate var. commutata I (5) Pertusaria albescens I (4) Cratoneuron filicinum I (4) Leproloma vouauxii I (4) Leproloma vouauxii I (3) Philonotis fontana I (3) Fissidens taxifolius I (3) Jungermannia atrovirens I (3) Preisxia quadrata I (2-5) Conocephalum conicum agg. I (2-5) Pellia endiviifolia I (2-5) Pellia endiviifolia I (2-5)		`
Frullania tamarisci	1	` ,
Aneura pinguis II (1-5) Opegrapha gyrocarpa II (1-5) Pohlia cruda II (1-4) Tritomaria quinquedentata II (1-4) Rhizomnium punctatum II (1-4) Diplophyllum albicans II (1-4) Trentepohlia aurea II (1-3) Hymenostylium recurvirostrum I (5-7) Lepraria diffusa I (5) Lepraria diffusa I (5) Lepraria sylvicola I (5) Mnium stellare I (5) Palustriella commutate var. commutata I (5) Palustriella commutate var. commutata I (5) Pertusaria albescens I (4) Cratoneuron filicinum I (4) Lecidea pyenocarpa I. pyenocarpa I (4) Lecidea pyenocarpa I. pyenocarpa I (4) Leproloma vouauxii I (3) Pfissidens taxifolius I (3) Jungermania atrovirens I (3) I (3) Presisia quadrata I (2-5) Conocephalum conicum agg. I (2-5) Pellia endiviifolia I (2-5) Maryupell		
Opegrapha gyrocarpa II (1-4) Pohlia cruda II (1-4) Tritomaria quinquedentata III (1-4) Rhizomnium punctatum III (1-4) Diplophyllum albicans II (1-3) Hymenostylium recurvirostrum I (5-7) Lepraria diffusa I (5) Lepraria sylvicola I (5) Mnium stellare I (5) Palustriella commutate var. commutata I (5) Pertusaria albescens I (4) Cratoneuron filicinum I (4) Leproloma vouauxii I (3) Presisia quadrata I (3) Fissidens taxifolius I (3) Jungermannia atrovirens I (3) Preissia quadrata I (2-5) Conocephalum conicum agg. I (2-5) Pelgiopus oederianus I (2-5) Pelgiopus oederianus I (2-5) Pelgiopus oederianus I (2-5) Marsupella emarginata I (2-5) Dicranum scoparium I (2-4) Dicranum scoparium I (2-4) Dicranum scoparium I (2-4)		
Pohlia cruda	1 0	
Tritomaria quinquedentata Rhizonnium punctatum Rhizonnium seurvirostrum Ri (1-4) Rymenostylium recurvirostrum Ri (5-7) Lepraria diffusa Ri (5) Lepraria diffusa Ri (5) Lepraria sylvicola Ri (5) Palustriella commutate var. commutata Ri (5) Pertusaria albescens Ri (4) Cratoneuron filicinum Ri (4) Leproloma vouauxii Ri (3-4) Philonotis fontana Ri (3) Fissidens taxifolius Ri (3) Jungermannia atrovirens Ri (3) Jungermannia atrovirens Ri (3) Preissia quadrata Ri (2-5) Conocephalum conicum agg. Ri (2-5) Pellia endiviifolia Ri (2-5) Pellia endiviifolia Ri (2-4) Dicranum scoparium Ri (2-4) Diranum scoparium Ri (2-4) Rarrumia pomiformis Ri (2-4) Rarrumia pomiformis Ri (2-4) Rorthothecium rufescens Racomitrum lanuginosum Ri (2-4) Rarpina lectissima Ri (2-4) Porina lectissima Ri (2-4) Porina lectissima Ri (2-6) Rarbilophozia floerkei Ri (2-7) Fissidens pusillus Ri (2) Lepraria Species A Ri (2) Lepraria Species A Ri (2) Leproplaca chrysodeta		` '
Rhizomnium punctatum II (1-4) Diplophyllum albicans II (1-4) Trentepohlia aurea II (1-3) Hymenostylium recurvirostrum I (5-7) Lepraria diffusa I (5) Lepraria sylvicola I (5) Mnium stellare I (5) Palustriella commutate var. commutata I (5) Pertusaria albescens I (4) Cratoneuron filicinum I (4) Lecidea pycnocarpa f. pycnocarpa I (4) Leproloma vouauxii I (3-4) Philonotis fontana I (3) Fissidens taxifolius I (3) Jungermannia atrovirens I (3) Preissia quadrata I (2-5) Conocephalum conicum agg. I (2-5) Pellia endiviifolia I (2-5) Marsupella emarginata I (2-4) Dicranum scoparium I (2-4) Diranum scoparium I (2-4) Bartramia pomiformis I (2-4) Trapelia coarctata I (2-4) Propina celtissima I (2) Barbilophozia floerkei I (2) Encalypa gia I (2) Fissidens quadrata I (2) Fissidens quadrata I (2-4) Fissidens adianthoides I (2-5) Marsupella emarginata I (2-4) Dicranum scoparium I (2-4) Bartramia pomiformis I (2-4) Frapelia coarctata I (2-4) Frapelia coarctata I (2-4) Frapelia coarctata I (2-4) Frapelia coarctata I (2-4) Frissidens guaillus I (2) Fissidens pusillus I (2) Fuscidea lygaea I (2) Leproplaca chrysodeta I (2) Leproplaca chrysodeta I (2) Leproplaca chrysodeta I (2)		
Diplophyllum albicans II (1-4) Trentepohlia aurea II (1-3) Hymenostylium recurvirostrum I (5-7) Lepraria diffissa I (5) Lepraria diffissa I (5) Mnium stellare I (5) Palustriella commutate var. commutata I (5) Palustriella commutate var. commutata I (5) Partusaria albescens I (4) Cratoneuron filicinum I (4) Lecidea pycnocarpa f. pycnocarpa I (4) Leproloma vouauxii I (3-4) Philonotis fontana I (3) Fissidens taxifolius I (3) Jungermannia atrovirens I (3) Preissia quadrata I (2-5) Conocephalum conicum agg. I (2-5) Plagiopus oederianus I (2-5) Pellia endiviifolia I (2-5) Marsupella emarginata I (2-5) Pellia endiviifolia I (2-5) Marsupella emarginata I (2-4) Dicranum scoparium I (2-4) Bartramia pomiformis I (2-4) Orthothecium rufescens I (2-4) Racomitrium lanuginosum I (` '
Trentepohlia aurea		` '
Hymenostylium recurvirostrum Lepraria diffusa Lepraria sylvicola Lepraria sylvicola Lepraria sylvicola I (5) Palustriella commutate var. commutata I (5) Pertusaria albescens I (4) Cratoneuron filicinum I (4) Lecidea pycnocarpa I, pycnocarpa Leproloma vouauxii I (3) Philonotis fontana I (3) Fissidens taxifolius I (3) Jungermannia atrovirens I (3) Preissia quadrata I (2-5) Conocephalum conicum agg. I (2-5) Plagiopus oederianus I (2-5) Pellia endiviifolia I (2-5) Marsupella emarginata I (2-4) Dicranum scoparium I (2-4) Orthothecium rufescens I (2-4) Racomitrium lanuginosum I (2-4) Hypnum cupressiforme I (2-4) Barbilophozia floerkei I (2) Encalypageia fissa I (2) Fissidens gusillus I (2) Fissidens gusillus I (2) Fissidens pusillus I (2) Fissidens pusillus I (2) Lepraria Species A I (2) Lepraria Species A	1 1 1	` ,
Lepraria diffusa 1 (5) Lepraria sylvicola 1 (5) Mnium stellare 1 (5) Palustriella commutate var. commutata 1 (5) Pertusaria albescens 1 (4) Cratoneuron filicinum 1 (4) Lecidea pycnocarpa f. pycnocarpa 1 (4) Leproloma vouauxii 1 (3-4) Philonotis fontana 1 (3) Fissidens taxifolius 1 (3) Jungermannia atrovirens 1 (3) Preissia quadrata 1 (2-5) Conocephalum conicum agg. 1 (2-5) Pellai endiviifolia 1 (2-5) Marsupella emarginata 1 (2-5) Pellia endiviifolia 1 (2-4) Dicranum scoparium 1 (2-4) Dicranum scoparium 1 (2-4) Bartramia pomiformis 1 (2-4) Orthothecium rufescens 1 (2-4) Racomitrium lanuginosum 1 (2-4) Hypnum cupressiforme 1 (2-4) Trapelia coarctata 1 (2-4) Porina lectissima 1 (2) Barbilophozia floerkei 1 (2)	*	` '
Lepraria sylvicolaI (5)Mnium stellareI (5)Palustriella commutate var. commutataI (5)Pertusaria albescensI (4)Cratoneuron filicinumI (4)Lecidea pycnocarpa f. pycnocarpaI (4)Leproloma vouauxiiI (3-4)Philonotis fontanaI (3)Fissidens taxifoliusI (3)Jungermannia atrovirensI (3)Preissia quadrataI (2-5)Conocephalum conicum agg.I (2-5)Plagiopus oederianusI (2-5)Pellia endiviifoliaI (2-5)Marsupella emarginataI (2-4)Dicranum scopariumI (2-4)Bartramia pomiformisI (2-4)Orthothecium rufescensI (2-4)Racomitrium lanuginosumI (2-4)Hypnum cupressiformeI (2-4)Trapelia coarctataI (2-4)Porina lectissimaI (2)Barbilophozia floerkeiI (2)Calypogeia fissaI (2)Dichodontium pellucidumI (2)Encalypta streptocarpaI (2)Fissidens adianthoidesI (2)Fissidens pusillusI (2)Fuscidea lygaeaI (2)Leiocolea bantriensisI (2)Leiocolea bantriensisI (2)Lepraria Species AI (2)Leproplaca chrysodetaI (2)	-	
Mnium stellare I (5) Palustriella commutate var. commutata I (5) Pertusaria albescens I (4) Cratoneuron filicinum I (4) Lecidea pycnocarpa f. pycnocarpa I (4) Leproloma vouauxii I (3-4) Philonotis fontana I (3) Fissidens taxifolius I (3) Jungermannia atrovirens I (3) Preissia quadrata I (2-5) Conocephalum conicum agg. I (2-5) Plagiopus oederianus I (2-5) Pellia endiviifolia I (2-5) Marsupella emarginata I (2-5) Pellia endiviifolia I (2-5) Marsupella emarginata I (2-4) Dicranum scoparium I (2-4) Bartramia pomiformis I (2-4) Orthothecium rufescens I (2-4) Racomitrium lanuginosum I (2-4) Hypnum cupressiforme I (2-4) Trapelia coarctata I (2-4) Porina lectissima I (2) Barbilophozia floerkei I (2) Encalypta streptocarpa I (2)		, ,
Palustriella commutate var. commutata I (5) Pertusaria albescens I (4) Cratoneuron filicinum I (4) Lecidea pycnocarpa I. pycnocarpa I (4) Leproloma vouauxii I (3-4) Philonotis fontana I (3) Fissidens taxifolius I (3) Jungermannia atrovirens I (3) Preissia quadrata I (2-5) Conocephalum conicum agg. I (2-5) Palgiopus oederianus I (2-5) Pellia endiviifolia I (2-5) Marsupella emarginata I (2-4) Dicranum scoparium I (2-4) Bartramia pomiformis I (2-4) Orthothecium rufescens I (2-4) Racomitrium lanuginosum I (2-4) Hypnum cupressiforme I (2-4) Trapelia coarctata I (2-4) Porina lectissima I (2) Barbilophozia floerkei I (2) Calypogeia fissa I (2) Dichodontium pellucidum I (2) Encalypta streptocarpa I (2) Fissidens pusillus I (2)		` '
Pertusaria albescens 1 (4) Cratoneuron filicinum 1 (4) Lecidea pycnocarpa f. pycnocarpa 1 (4) Leproloma vouauxii 1 (3-4) Philonotis fontana 1 (3) Fissidens taxifolius 1 (3) Jungermannia atrovirens 1 (3) Preissia quadrata 1 (2-5) Conocephalum conicum agg. 1 (2-5) Palgiopus oederianus 1 (2-5) Pellia endiviifolia 1 (2-5) Marsupella emarginata 1 (2-4) Dicranum scoparium 1 (2-4) Bartramia pomiformis 1 (2-4) Orthothecium rufescens 1 (2-4) Racomitrium lanuginosum 1 (2-4) Hypnum cupressiforme 1 (2-4) Trapelia coarctata 1 (2-4) Porina lectissima 1 (2) Barbilophozia floerkei 1 (2) Calypogeia fissa 1 (2) Dichodontium pellucidum 1 (2) Incalypta streptocarpa 1 (2) Fissidens quanthoides 1 (2) Fissidens pusillus 1 (2) <t< td=""><td>1111 1 1111 1</td><td>` '</td></t<>	1111 1 1111 1	` '
Cratoneuron filicinum I (4) Lecidea pycnocarpa f. pycnocarpa I (4) Leproloma vouauxii I (3-4) Philonotis fontana I (3) Fissidens taxifolius I (3) Jungermannia atrovirens I (3) Preissia quadrata I (2-5) Conocephalum conicum agg. I (2-5) Plagiopus oederianus I (2-5) Pellia endiviifolia I (2-5) Marsupella emarginata I (2-4) Dicranum scoparium I (2-4) Bartramia pomiformis I (2-4) Orthothecium rufescens I (2-4) Racomitrium lanuginosum I (2-4) Hypnum cupressiforme I (2-4) Trapelia coarctata I (2-4) Porina lectissima I (2) Barbilophozia floerkei I (2) Calypogeia fissa I (2) Dichodontium pellucidum I (2) Encalypta streptocarpa I (2) Fissidens adianthoides I (2) Fissidens pusillus I (2) Fissidens pusillus I (2) <tr< td=""><td></td><td>` ,</td></tr<>		` ,
Lecidea pycnocarpa f. pycnocarpaI (4)Leproloma vouauxiiI (3-4)Philonotis fontanaI (3)Fissidens taxifoliusI (3)Jungermannia atrovirensI (3)Preissia quadrataI (2-5)Conocephalum conicum agg.I (2-5)Plagiopus oederianusI (2-5)Pellia endiviifoliaI (2-5)Marsupella emarginataI (2-4)Dicranum scopariumI (2-4)Bartramia pomiformisI (2-4)Orthothecium rufescensI (2-4)Racomitrium lanuginosumI (2-4)Hypnum cupressiformeI (2-4)Trapelia coarctataI (2-4)Porina lectissimaI (2)Barbilophozia floerkeiI (2)Calypogeia fissaI (2)Dichodontium pellucidumI (2)Encalypta streptocarpaI (2)Fissidens adianthoidesI (2)Fissidens pusillusI (2)Fuscidea lygaeaI (2)Leiocolea bantriensisI (2)Lepraria Species AI (2)Leproplaca chrysodetaI (2)		` '
Leproloma vouauxiiI (3-4)Philonotis fontanaI (3)Fissidens taxifoliusI (3)Jungermannia atrovirensI (3)Preissia quadrataI (2-5)Conocephalum conicum agg.I (2-5)Plagiopus oederianusI (2-5)Pellia endiviifoliaI (2-5)Marsupella emarginataI (2-4)Dicranum scopariumI (2-4)Bartramia pomiformisI (2-4)Orthothecium rufescensI (2-4)Racomitrium lanuginosumI (2-4)Hypnum cupressiformeI (2-4)Trapelia coarctataI (2-4)Porina lectissimaI (2)Barbilophozia floerkeiI (2)Calypogeia fissaI (2)Dichodontium pellucidumI (2)Encalypta streptocarpaI (2)Fissidens pusillusI (2)Fissidens pusillusI (2)Fuscidea lygaeaI (2)Isothecium alopecuroidesI (2)Leiocolea bantriensisI (2)Lepraria Species AI (2)Leproplaca chrysodetaI (2)	*	
Philonotis fontanaI (3)Fissidens taxifoliusI (3)Jungermannia atrovirensI (3)Preissia quadrataI (2-5)Conocephalum conicum agg.I (2-5)Plagiopus oederianusI (2-5)Pellia endiviifoliaI (2-5)Marsupella emarginataI (2-4)Dicranum scopariumI (2-4)Bartramia pomiformisI (2-4)Orthothecium rufescensI (2-4)Racomitrium lanuginosumI (2-4)Hypnum cupressiformeI (2-4)Trapelia coarctataI (2-4)Porina lectissimaI (2)Barbilophozia floerkeiI (2)Calypogeia fissaI (2)Dichodontium pellucidumI (2)Encalypta streptocarpaI (2)Fissidens adianthoidesI (2)Fissidens pusillusI (2)Fuscidea lygaeaI (2)Isothecium alopecuroidesI (2)Leiocolea bantriensisI (2)Lepraria Species AI (2)Leproplaca chrysodetaI (2)		
Fissidens taxifolius I (3) Jungermannia atrovirens I (3) Preissia quadrata I (2-5) Conocephalum conicum agg. I (2-5) Plagiopus oederianus I (2-5) Pellia endiviifolia I (2-5) Marsupella emarginata I (2-4) Dicranum scoparium I (2-4) Bartramia pomiformis I (2-4) Orthothecium rufescens I (2-4) Racomitrium lanuginosum I (2-4) Hypnum cupressiforme I (2-4) Trapelia coarctata I (2-4) Porina lectissima I (2) Barbilophozia floerkei I (2) Calypogeia fissa I (2) Dichodontium pellucidum I (2) Encalypta streptocarpa I (2) Fissidens adianthoides I (2) Fissidens pusillus I (2) Fuscidea lygaea I (2) Leiocolea bantriensis I (2) Leiocolea bantriensis I (2) Lepraria Species A I (2) Leproplaca chrysodeta I (2)	_	
Jungermannia atrovirens I (3) Preissia quadrata I (2-5) Conocephalum conicum agg. I (2-5) Plagiopus oederianus I (2-5) Pellia endiviifolia I (2-5) Marsupella emarginata I (2-4) Dicranum scoparium I (2-4) Bartramia pomiformis I (2-4) Orthothecium rufescens I (2-4) Racomitrium lanuginosum I (2-4) Hypnum cupressiforme I (2-4) Trapelia coarctata I (2-4) Porina lectissima I (2) Barbilophozia floerkei I (2) Calypogeia fissa I (2) Dichodontium pellucidum I (2) Encalypta streptocarpa I (2) Fissidens adianthoides I (2) Fissidens pusillus I (2) Fuscidea lygaea I (2) Isothecium alopecuroides I (2) Leiocolea bantriensis I (2) Lepraria Species A I (2) Leproplaca chrysodeta I (2)	9	` '
Preissia quadrata I (2-5) Conocephalum conicum agg. I (2-5) Plagiopus oederianus I (2-5) Pellia endiviifolia I (2-5) Marsupella emarginata I (2-4) Dicranum scoparium I (2-4) Bartramia pomiformis I (2-4) Orthothecium rufescens I (2-4) Racomitrium lanuginosum I (2-4) Hypnum cupressiforme I (2-4) Trapelia coarctata I (2-4) Porina lectissima I (2) Barbilophozia floerkei I (2) Calypogeia fissa I (2) Dichodontium pellucidum I (2) Encalypta streptocarpa I (2) Fissidens adianthoides I (2) Fissidens pusillus I (2) Fuscidea lygaea I (2) Isothecium alopecuroides I (2) Leiocolea bantriensis I (2) Lepraria Species A I (2) Leproplaca chrysodeta I (2)	V	
Conocephalum conicum agg. I (2-5) Plagiopus oederianus I (2-5) Pellia endiviifolia I (2-5) Marsupella emarginata I (2-4) Dicranum scoparium I (2-4) Bartramia pomiformis I (2-4) Orthothecium rufescens I (2-4) Racomitrium lanuginosum I (2-4) Hypnum cupressiforme I (2-4) Trapelia coarctata I (2-4) Porina lectissima I (2) Barbilophozia floerkei I (2) Calypogeia fissa I (2) Dichodontium pellucidum I (2) Encalypta streptocarpa I (2) Fissidens adianthoides I (2) Fissidens pusillus I (2) Fuscidea lygaea I (2) Isothecium alopecuroides I (2) Leiocolea bantriensis I (2) Lepraria Species A I (2) Leproplaca chrysodeta I (2)		
Plagiopus oederianusI (2-5)Pellia endiviifoliaI (2-5)Marsupella emarginataI (2-4)Dicranum scopariumI (2-4)Bartramia pomiformisI (2-4)Orthothecium rufescensI (2-4)Racomitrium lanuginosumI (2-4)Hypnum cupressiformeI (2-4)Trapelia coarctataI (2-4)Porina lectissimaI (2)Barbilophozia floerkeiI (2)Calypogeia fissaI (2)Dichodontium pellucidumI (2)Encalypta streptocarpaI (2)Fissidens adianthoidesI (2)Fissidens pusillusI (2)Fuscidea lygaeaI (2)Isothecium alopecuroidesI (2)Leiocolea bantriensisI (2)Lepraria Species AI (2)Leproplaca chrysodetaI (2)	*	
Pellia endiviifoliaI (2-5)Marsupella emarginataI (2-4)Dicranum scopariumI (2-4)Bartramia pomiformisI (2-4)Orthothecium rufescensI (2-4)Racomitrium lanuginosumI (2-4)Hypnum cupressiformeI (2-4)Trapelia coarctataI (2-4)Porina lectissimaI (2)Barbilophozia floerkeiI (2)Calypogeia fissaI (2)Dichodontium pellucidumI (2)Encalypta streptocarpaI (2)Fissidens adianthoidesI (2)Fissidens pusillusI (2)Fuscidea lygaeaI (2)Isothecium alopecuroidesI (2)Leiocolea bantriensisI (2)Lepraria Species AI (2)Leproplaca chrysodetaI (2)		
Marsupella emarginataI (2-4)Dicranum scopariumI (2-4)Bartramia pomiformisI (2-4)Orthothecium rufescensI (2-4)Racomitrium lanuginosumI (2-4)Hypnum cupressiformeI (2-4)Trapelia coarctataI (2-4)Porina lectissimaI (2)Barbilophozia floerkeiI (2)Calypogeia fissaI (2)Dichodontium pellucidumI (2)Encalypta streptocarpaI (2)Fissidens adianthoidesI (2)Fissidens pusillusI (2)Fuscidea lygaeaI (2)Isothecium alopecuroidesI (2)Leiocolea bantriensisI (2)Lepraria Species AI (2)Leproplaca chrysodetaI (2)		I (2-5)
Dicranum scopariumI (2-4)Bartramia pomiformisI (2-4)Orthothecium rufescensI (2-4)Racomitrium lanuginosumI (2-4)Hypnum cupressiformeI (2-4)Trapelia coarctataI (2-4)Porina lectissimaI (2)Barbilophozia floerkeiI (2)Calypogeia fissaI (2)Dichodontium pellucidumI (2)Encalypta streptocarpaI (2)Fissidens adianthoidesI (2)Fissidens pusillusI (2)Fuscidea lygaeaI (2)Isothecium alopecuroidesI (2)Leiocolea bantriensisI (2)Lepraria Species AI (2)Leproplaca chrysodetaI (2)	Marsupella emarginata	
Orthothecium rufescensI (2-4)Racomitrium lanuginosumI (2-4)Hypnum cupressiformeI (2-4)Trapelia coarctataI (2-4)Porina lectissimaI (2)Barbilophozia floerkeiI (2)Calypogeia fissaI (2)Dichodontium pellucidumI (2)Encalypta streptocarpaI (2)Fissidens adianthoidesI (2)Fissidens pusillusI (2)Fuscidea lygaeaI (2)Isothecium alopecuroidesI (2)Leiocolea bantriensisI (2)Lepraria Species AI (2)Leproplaca chrysodetaI (2)	Dicranum scoparium	
Racomitrium lanuginosumI (2-4)Hypnum cupressiformeI (2-4)Trapelia coarctataI (2-4)Porina lectissimaI (2)Barbilophozia floerkeiI (2)Calypogeia fissaI (2)Dichodontium pellucidumI (2)Encalypta streptocarpaI (2)Fissidens adianthoidesI (2)Fissidens pusillusI (2)Fuscidea lygaeaI (2)Isothecium alopecuroidesI (2)Leiocolea bantriensisI (2)Lepraria Species AI (2)Leproplaca chrysodetaI (2)	Bartramia pomiformis	I (2-4)
Hypnum cupressiformeI (2-4)Trapelia coarctataI (2-4)Porina lectissimaI (2)Barbilophozia floerkeiI (2)Calypogeia fissaI (2)Dichodontium pellucidumI (2)Encalypta streptocarpaI (2)Fissidens adianthoidesI (2)Fissidens pusillusI (2)Fuscidea lygaeaI (2)Isothecium alopecuroidesI (2)Leiocolea bantriensisI (2)Lepraria Species AI (2)Leproplaca chrysodetaI (2)	Orthothecium rufescens	I (2-4)
Trapelia coarctataI (2-4)Porina lectissimaI (2)Barbilophozia floerkeiI (2)Calypogeia fissaI (2)Dichodontium pellucidumI (2)Encalypta streptocarpaI (2)Fissidens adianthoidesI (2)Fissidens pusillusI (2)Fuscidea lygaeaI (2)Isothecium alopecuroidesI (2)Leiocolea bantriensisI (2)Lepraria Species AI (2)Leproplaca chrysodetaI (2)	Racomitrium lanuginosum	I (2-4)
Porina lectissimaI (2)Barbilophozia floerkeiI (2)Calypogeia fissaI (2)Dichodontium pellucidumI (2)Encalypta streptocarpaI (2)Fissidens adianthoidesI (2)Fissidens pusillusI (2)Fuscidea lygaeaI (2)Isothecium alopecuroidesI (2)Leiocolea bantriensisI (2)Lepraria Species AI (2)Leproplaca chrysodetaI (2)	Hypnum cupressiforme	I (2-4)
Barbilophozia floerkeiI (2)Calypogeia fissaI (2)Dichodontium pellucidumI (2)Encalypta streptocarpaI (2)Fissidens adianthoidesI (2)Fissidens pusillusI (2)Fuscidea lygaeaI (2)Isothecium alopecuroidesI (2)Leiocolea bantriensisI (2)Lepraria Species AI (2)Leproplaca chrysodetaI (2)	Trapelia coarctata	I (2-4)
Calypogeia fissaI (2)Dichodontium pellucidumI (2)Encalypta streptocarpaI (2)Fissidens adianthoidesI (2)Fissidens pusillusI (2)Fuscidea lygaeaI (2)Isothecium alopecuroidesI (2)Leiocolea bantriensisI (2)Lepraria Species AI (2)Leproplaca chrysodetaI (2)	Porina lectissima	I (2)
Dichodontium pellucidumI (2)Encalypta streptocarpaI (2)Fissidens adianthoidesI (2)Fissidens pusillusI (2)Fuscidea lygaeaI (2)Isothecium alopecuroidesI (2)Leiocolea bantriensisI (2)Lepraria Species AI (2)Leproplaca chrysodetaI (2)	Barbilophozia floerkei	I (2)
Encalypta streptocarpaI (2)Fissidens adianthoidesI (2)Fissidens pusillusI (2)Fuscidea lygaeaI (2)Isothecium alopecuroidesI (2)Leiocolea bantriensisI (2)Lepraria Species AI (2)Leproplaca chrysodetaI (2)	Calypogeia fissa	I (2)
Fissidens adianthoidesI (2)Fissidens pusillusI (2)Fuscidea lygaeaI (2)Isothecium alopecuroidesI (2)Leiocolea bantriensisI (2)Lepraria Species AI (2)Leproplaca chrysodetaI (2)	Dichodontium pellucidum	I (2)
Fissidens pusillusI (2)Fuscidea lygaeaI (2)Isothecium alopecuroidesI (2)Leiocolea bantriensisI (2)Lepraria Species AI (2)Leproplaca chrysodetaI (2)	Encalypta streptocarpa	I (2)
Fuscidea lygaeaI (2)Isothecium alopecuroidesI (2)Leiocolea bantriensisI (2)Lepraria Species AI (2)Leproplaca chrysodetaI (2)	Fissidens adianthoides	I (2)
Isothecium alopecuroidesI (2)Leiocolea bantriensisI (2)Lepraria Species AI (2)Leproplaca chrysodetaI (2)	Fissidens pusillus	I (2)
Leiocolea bantriensisI (2)Lepraria Species AI (2)Leproplaca chrysodetaI (2)	Fuscidea lygaea	I (2)
Leiocolea bantriensisI (2)Lepraria Species AI (2)Leproplaca chrysodetaI (2)	Isothecium alopecuroides	I (2)
Leproplaca chrysodeta I (2)		I (2)
·	Lepraria Species A	I (2)
Neckera complanata I (2)	Leproplaca chrysodeta	I (2)
	Neckera complanata	I (2)

Neckera crispa	I (2)
Peltigera praetextata	I (2)
Pertusaria corallina	I (2)
Polyblastia sp. (2003-509)	I (2)
Polytrichum alpinum	I (2)
Protopannaria pezizoides	I (2)
Pseudotaxiphyllum elegans	I (2)
Racomitrium fasciculare	I (2)
Radula cf. complanata	I (2)
Rhytidiadelphus triquetrus	I (2)
Schistidium strictum	I (2)
Thelidium minutulum	I (2)
Mnium marginatum	I (1-6)
Verrucaria spp.	I (1-6)
Mnium thomsonii	I (1-5)
Metzgeria conjugata	I (1-5)
Porpidia macrocarpa	I (1-5)
Porpidia rugosa	I (1-5)
Thuidium tamariscinum	I (1-5)
Plagiomnium undulatum	I (1-5)
Scapania aequiloba	I (1-4)
Eurhynchium hians	I (1-4)
Gymnostomum aeruginosum	I (1-4)
Bryum pseudotriquetrum	I (1-4)
Isopterygiopsis pulchella	I (1-4)
Scapania aspera	I (1-4)
Cladonia pocillum	I (1-4)
Porpidia speirea	I (1-4)
Trichostomum brachydontium	I (1-4)
Lejeunea cavifolia	I (1-4)
Lejeunea lamacerina	I (1-4)
Porpidia platycarpoides	I (1-4)
Rhizocarpon reductum	I (1-4)
Fissidens osmundoides	I (1-4)
Lepraria incana	I (1-4)
Plagiobryum zierii	I (1-4)
Plagiochila spinulosa	I (1-4)
Seligeria recurvata	I (1-4)
Dictyonema interruptum	I (1-4)
Solorina saccata	I (1-4)
Orthothecium intricatum	I (1-3)
Thamnobryum alopecurum	I (1-3)
Leiocolea alpestris	I (1-3)
Scapania undulata	I (1-3)
Eurhynchium praelongum	I (1-3)
Leptogium gelatinosum	I (1-3)
Saccogyna viticulosa	I (1-3)
Nostoc spp.	I (1-2)
Trobbot bpp.	1 (1 4)

Parnidia tuharaulasa	I (1-2)
Porpidia tuberculosa Cladonia pyxidata	I (1-2)
Bazzania tricrenata	I (1-2)
	` '
Brachythecium plumosum	I (1-2)
Enterographa zonata	I (1-2)
Hylocomium splendens	I (1-2)
Lepraria lobificans	I (1-2)
Pellia epiphylla	I (1-2)
Plagiothecium succulentum	I (1-2)
Pogonatum urnigerum	I (1-2)
Polyblastia melaspora	I (1-2)
Bryum capillare	I (1-2)
Cladonia cyathomorpha	I (1-2)
Ditrichum gracile	I (1-2)
Lejeunea patens	I (1-2)
Rhytidiadelphus loreus	I (1-2)
Trichostomum tenuirostre	I (1-2)
Blepharostoma trichophyllum	I (1-2)
Breutelia chrysocoma	I (1-2)
Bryum pallens	I (1-2)
Campylopus atrovirens	I (1-2)
Cephaloziella spp.	I (1-2)
Cololejeunea calcarea	I (1-2)
Cololejeunea calcarea	I (1-2)
Hypnum jutlandicum	I (1-2)
Hypnum lacunosum	I (1-2)
Isothecium myosuroides var. myosuroides	I (1-2)
Plagiomnium rostratum	I (1-2)
Porpidia superba	I (1-2)
Racomitrium ellipticum	I (1-2)
Baeomyces rufus	I (1)
Micarea botryoides	I (1)
Trapelia placodioides	I (1)
Grimmia torquata	I (1)
Catillaria chalybeia var. chalybeia	I (1)
Cystocoleus ebeneus	I (1)
Encalypta ciliate	I (1)
Eurhynchium pumilum	I (1)
Gyalecta jenensis	I (1)
Hookeria lucens	I (1)
Racomitrium aciculare	I (1)
Rhizocarpon lavatum	I (1)
Scapania gymnostomophila	I (1)
Brachythecium rivulare	I (1)
Campylium stellatum	I (1)
Cladonia furcata	I (1)
Cladonia subcervicornis	I (1)
Eurhynchium striatum	I (1)
	\ /

Hypnum resupinatum	I (1)
Ionaspis lacustris	I (1)
Isothecium myosuroides var. brachythecioides	I (1)
Lecidea hypnorum	I (1)
Lepraria atlantica	I (1)
Lepraria rigidula	I (1)
Micarea lignaria	I (1)
Miriquidica leucophaea	I (1)
Molendoa warburgii	I (1)
Pertusaria lacteal	I (1)
Pohlia melanodon	I (1)
Porpidia cinereoatra	I (1)
Porpidia soredizodes	I (1)
Racomitrium aquaticum	I (1)
Rhizocarpon petraeum	I (1)
Rhytidiadelphus squarrosus	I (1)
Riccardia chamedryfolia	I (1)
Scoliciosprum umbrinum	I (1)
Stigonema spp.	I (1)
Strigula stigmatella	I (1)
Tortula subulata var. subulata	I (1)
Weissia spp.	I (1)
Rock	V (2-7)
Cystopteris fragilis	III (1-4)
Asplenium viride	II (1-5)
Alchemilla alpina	II (1-4)
Festuca rubra	II (1-4)
Oxalis acetosella	II (1-4)
Campanula rotundifolia	II (1-4)
Dryopteris filix-mas	I (4)
Luzula sylvatica	I (4)
Polystichum setiferum	I (4)
Taraxacum Sect. naevosa	I (3)
Saxifraga oppositifolia	I (2-4)
Saxifraga stellaris	I (2)
Solidagao virgaurea	I (2)
Cardamine pratensis	I (2)
Saxifraga hypnoides	I (2)
Silene acaulis	I (2)
Thalictrum minus	I (2)
Chrysosplenium oppositifolium	I (1-5)
Epilobium brunnescens	I (1-5)
Festuca ovina agg.	I (1-5)
Asplenium trichomanes	I (1-4)
Viola riviniana	I (1-4)
Festuca vivipara	I (1-4)
Agrostis canina	I (1-4)
Agrostis vinealis	I (1-4)
L V	` /

A	I (1 4)		
Anemone nemorosa	I (1-4)		
Festuca filiformis	I (1-4)		
Carex pulicaris	I (1-3)		
Sagina procumbens	I (1-3)		
Selaginella selaginoides	I (1-2)		
Galium saxatile	I (1-2)		
Agrostis capillaries	I (1-2)		
Sedum rosea	I (1-2)		
Calluna vulgaris	I (1-2)		
Deschampsia cespitosa	I (1-2)		
Deschampsia flexuosa	I (1-2)		
Thymus polytrichus	I (1-2)		
Anthoxanthum odoratum	I (1-2)		
Asplenium adiantum-nigrum	I (1-2)		
Hieracium spp.	I (1-2)		
Minuartia verna	I (1-2)		
Saxifraga aizoides	I (1-2)		
Pinguicula vulgaris	I (1)		
Oxyria digyna	I (1)		
Dryopteris affinis	I (1)		
Hymenophyllum wilsoni	I(1)		
Alchemilla glabra	I (1)		
Alchemilla sp.	I (1)		
Angelica sylvestris	I (1)		
Arabis hirsute	I(1)		
Bellis perennis	I (1)		
Cardamine flexuosa	I(1)		
Cerastium sp.	I(1)		
Digitalis purpurea	I(1)		
Dryopteris dilatata	I(1)		
Epilobium montanum	I (1)		
Euphrasia spp.	I (1)		
Geranium robertianum	I (1)		
Holcus lanatus	I (1)		
Huperzia selago	I (1)		
Luzula campestris/multiflora	I (1)		
Prunella vulgaris	I (1)		
Rumex acetosa	I (1)		
Succisa pratensis	I (1)		
Taraxacum spp.	I (1)		
Vaccinium myrtillus	` /		
Slope (degrees)	I (1)		
Shade	80 (20-140)		
	None to moderate (to strong)		
Run off	Slight to moderate		
Drainage	Moderate to good		
Rain shelter	(Slight to) moderate to strong		
Altitude (m)	572 (230-870)		
Number of samples	54		

3.3.44 SS N2 Blindia acuta-Amphidium mougeotii community (Table 49)

Synonyms

None are known.

Constant species

Blindia acuta.

Description and ecology

This is a moss-dominated community on wet calcareous rock. The narrow-leaved acrocarpous moss *Blindia acuta* is present, sometimes accompanied by *Gymnostomum aeruginosum*, *Hymenostylium recurvirostrum* or small amounts of *Amphidium mougeotii*. Lichens are few and present at only low cover. The community occurs on calcareous siliceous rocks, on flushed faces or on damp cliffs.

Annex I habitats

Siliceous rocky slopes with chasmophytic vegetation: one sample was from a damp recess, the others were from more or less non-chasmophytic habitats.

Conservation interest

One stand contained the Nationally Scarce Scapania aequiloba.

Differentiation from other communities

V1 differs in the greater amounts of lichens and lower cover of mosses. SL 26 and SL 27 differ in the absence of *Blindia*, although *Gymnostomum* may be present.

Coverage and integrity

A provisional community based on only three samples.

Table 49: Floristic and environmental data for SS N2 *Blindia acuta-Amphidium mougeotii* community

Species/Environmental factor	Sample number with cover values for species and rock/Environmental data		
	300	191	30
Blindia acuta	7	5	7
Amphidium mougeotii	2	4	
Pellia epiphylla		4	1
Porpidia macrocarpa	2		2
Lepraria eburnea	1		1
Hymenostylium recurvirostrum	6		
Gymnostomum aeruginosum		5	

Diplophyllum albicans			5
Ctenidium molluscum		4	3
	3	4	
Anoectangium aestivum	3		2
Dichodontium pellucidum			2
Lepraria atlantica	2		<u> </u>
Orthothecium rufescens	2		2
Pogonatum urnigerum			2
Porpidia tuberculosa			2
Scapania aequiloba	2		
Anomobryum julaceum			1
Trapelia placodioides	1		
Trentepohlia aurea	1		
Marsupella emarginata			1
Polyblastia melaspora		1	
Baeomyces rufus		1	
Bryum pseudotriquetrum			1
Frullania tamarisci	1		
Nostoc spp.	1		
Riccardia chamedryfolia			1
Stereocaulon vesuvianum			1
Tritomaria quinquedentata	1		
Rock		5	5
Saxifraga aizoides	1		1
Festuca vivipara			2
Alchemilla alpina			2
Campanula rotundifolia	2		
Epilobium brunnescens			2
Galium saxatile		2	
Saxifraga oppositifolia	2		
Slope (degrees)	90	70	90
Aspect (degrees)	300	30	330
Shade	None	Slight	None
Run off	Moderate-	Slight	Moderate
	strong		
Drainage	Good	Moderate-	Good
		good	
Rain shelter	None	_	None-slight
Altitude (m)	690	700	
Quadrat size (cm)	50 x 50	30 x 20.8	50 x 50
Vice-county	98	42	69
Grid ref.	27/2618.2722	32/0176.2126	35/?
Date	22 Jun 2003	20 Jun 2002	21 Apr 2004
SAC/site code	BL	BB	LD

3.3.45 SS N3 *Grimmia torquata* community (Table 50)

Synonyms

None are known.

Constant species

Amphidium mougeotii, Frullania tamarisci, Grimmia torquata and Tortella tortuosa.

Description and ecology

A community characterised by the present of the moss *Grimmia torquata*. This species grows on vertical or slightly overhanging surfaces on base-rich cliffs; these are somewhat sheltered from rain and are dry for much of the time, but they are flushed by run-off from rocks and vegetated slopes above the stand. The dull green, rounded cushions of *G. torquata* are distinctive.

Annex I habitats

The community was not found to be associated with any Annex I habitats.

Conservation interest

The typical species of this community are widespread.

Coverage and integrity

Only three samples are available. The community is based on the abundance of a single species, but stands are distinctive in appearance and occur in the same microhabitat.

Table 50: Floristic and environmental data for SS N3 *Grimmia torquata* community

Species/Environmental factor	Sample number with cover values for species and rock/Environmental data		
	33	179	252
Grimmia torquata	7	6	6
Tortella tortuosa	4	2	5
Frullania tamarisci	4	2	2
Amphidium mougeotii	4	4	2
Opegrapha gyrocarpa		1	5
Lepraria eburnea		3	4
Trapelia placodioides	1	2	
Trentepohlia aurea		1	2
Porpidia platycarpoides		4	
Porpidia speirea			4
Blindia acuta	3		
Porpidia rugosa	3		
Cololejeunea calcarea			3

Anoectangium aestivum			2
Cladonia pocillum		2	2
Anomobryum julaceum	2	2	
Distichium capillaceum			2
Lepraria vouauxii	2		2
Neckera crispa	2	2	
Thelidium pyrenophorum		2	2
Porpidia tuberculosa			1
Rhizocarpon lavatum	1		1
Nostoc spp.	1		1
Amphidium lapponicum	1		1
Isothecium myosuroides var.	1	1	
myosuroides		1	
Pohlia cruda			1
Polyblastia theleodes	1		1
Acarospora smaragdula	1		
Lejeunea cavifolia	1	1	
Porpidia superba f. superba	1	1	
Fuscidea lygaea	1		
Grimmia funalis			
Micarea lignaria var. lignaria			
Ionaspis lacustris			
Cladonia subcervicornis			
Pertusaria albescens			
Pertusaria pseudocorallina			
Rock	6	7	5
Slope (degrees)	100	95	125
Aspect (degrees)	120	0	340
Shade	120	None	None-slight
Run off	1		_
Run off		Slight-	Slight
Drainaga	Good	moderate	Good
Drainage Rein shelter	Good	Good	Good
Rain shelter	780	450	Slight
Altitude (m)			530 50 x 50
Quadrat size (cm)	25 x 25	50 x 50	50 x 50
Vice-county	49	42	98
Grid ref.	23/618.552	22/9652.218	27/2581.273
D .	0.4.400=	8	1
Date	8 Aug 1997	19 Jun 2002	18 Jun 2003
SAC/site code	E	BB	BL

3.3.46 SS O1 Pellia epiphylla-Mnium hornum community (Table 51)

Synonyms

OV40 Asplenium viride-Cystopteris fragilis community p.p. (Rodwell 1991-2000).

Constant species

Pellia epiphylla.

Description and ecology

This is a community of relatively robust bryophytes occurring on rock below acidic overhangs. The thallose hepatic *Pellia epiphylla* is present, often with the dull green acrocarpous moss *Mnium hornum*. These are capable of growing on thin soil, and in some samples formed turfs up to 100 mm thick, including soil. Some associated species were found to be more restricted to bare rock surfaces, including *Heterocladium heteropterum* and *Marsupella emarginata*.

The community is developed below acid overhangs and in cavities between boulders in block scree where the main species are more robust and more soil dwelling than those of P1. The recorded stands are related to communities occurring commonly in woodland habitats. The community grades rapidly into communities dominated by vascular plants.

Annex I habitats

Siliceous scree of the montane to snow levels (*Androsacetalia alpinae* and *Galeopsietalia ladani*): the community occurs in cavities between boulders in block scree. Siliceous rocky slopes with chasmophytic vegetation: the community occurs in cavities and crevices on rock faces.

Conservation interest

The typical species of this community are widespread.

Coverage and integrity

Few samples are available, and more need to be recorded to understand the variation in this community, including samples from lowland and woodland habitats.

Table 51: Floristic and environmental data for SS O1 *Pellia epiphylla-Mnium hornum* community

Species/Environmental factor	Constancy class (min-max cover)/ Environmental data
Pellia epiphylla	V (2-7)
Mnium hornum	III (6-9)
Heterocladium heteropterum	III (2-4)
Pseudotaxiphyllum elegans	III (1-4)
Marsupella emarginata	II (2-4)
Polytrichum commune	II (2-4)
Eurhynchium hians	II (1-4)
Plagiothecium undulatum	II (1-4)
Diplophyllum albicans	II (2-3)
Hypnum jutlandicum	II (1-3)

Porpidia tuberculosa	II (1)	
Rhizomnium punctatum	I (7)	
Plagiothecium succulentum	I (5)	
Oligotrichum hercynicum	I (5)	
Opegrapha gyrocarpa	I (3)	
Conocephalum conicum	I (2)	
Lepraria incana	I (2)	
Polytrichum alpinum	I (2)	
Racomitrium lanuginosum	I (2)	
Pseudotaxiphyllum elegans	I (2)	
Sphagnum denticulatum	I (2)	
Scapania undulata	I (2)	
Rhytidiadelphus loreus	I (1)	
Bartramia pomiformis	I (1)	
Dicranum scoparium	I (1)	
Hylocomium splendens	I (1)	
Andreaea rupestris	I (1)	
Calypogeia arguta	I (1)	
Campylopus atrovirens	I (1)	
Lecanora orosthea	I (1)	
Lepraria atlantica	I (1)	
Micarea lignaria	I (1)	
Porpidia rugosa	I (1)	
Rock	V (2-5)	
Oxalis acetosella	III (2-4)	
Chrysosplenium oppositifolium	II (2-4)	
Cystopteris fragilis	II (1-2)	
Agrostis capillaris	II (1)	
Dryopteris dilatata	I (4)	
Agrostis canina/vinealis	I (4)	
Nardus stricta	I (2)	
Deschampsia flexuosa	I (2)	
Anthoxanthum odoratum	I (2)	
Festuca ovina agg.	I (2)	
Galium saxatile	I (2)	
Cryptogramma crispa	I (1)	
Digitalis purpurea	I (1)	
Juncus effusus	I (1)	
Vaccinium myrtillus	I (1)	
Huperzia selago	I (1)	
Hymenophyllum wilsoni	I (1)	
Asplenium trichomanes	I (1)	
Epilobium brunnescens	I (1)	
Slope (degrees)	30 (0-90)	
Aspect (degrees)	30 (0 70)	
Shade	Slight to strong	
Run off	Slight to moderate	
Drainage	Moderate to good	

Rain shelter	Moderate to strong
Altitude (m)	540-630
Number of samples	5

3.3.47 SS O2 Philonotis fontana-Scapania undulata community (Table 52)

Synonyms

M32 Philonotis fontana-Saxifraga stellaris spring p.p.(Rodwell 1991-2000).

Constant species

Bryum pseudotriquetrum, Philonotis fontana and Scapania undulata.

Description and ecology

This is a community of robust bryophytes on wet rocks. The distinctive upright shoots of *Philonotis fontana* are conspicuous in some stands, and in others there are mats of the hepatics *Jungermannia exsertifolia* and *Scapania undulata*, or swollen cushions of *Dicranella palustris*.

Stands develop only on siliceous rocks in constantly wet conditions, including on dripping cliffs and associated with a rivulet running over a rock outcrop. Vascular plants are frequent, including *Saxifraga stellaris*. The community as defined here is included within a vascular plant community in the NVC.

Annex I habitats

The community was not found to be associated with any Annex I habitats.

Conservation interest

The typical species of this community are widespread.

Coverage and integrity

Few samples are available. The community is defined from the perspective of cryptogams, but the NVC community M32 may give adequate coverage. However, it is possible that some stands with few vascular plants could remain under-represented there.

Table 52: Floristic and environmental data for SS O2 *Philonotis fontana-Scapania undulata* community

Species/Environmental factor	Sample number with cover values for species and rock/Environmental data			
	362	339	46	118
Philonotis fontana	3	2	7	6
Scapania undulata	5	7	4	
Bryum pseudotriquetrum	1		4	5
Jungermannia exsertifolia	7			5
Dichodontium pellucidum	5			4
Palustriella commutata var.		5		4
Dicranella palustris		7		
Marsupella emarginata		,	5	
Blindia acuta		2	3	
Cratoneuron filicinum		2		2
Gymnostomum aeruginosum				2
Pellia endiviifolia				2
Pellia epiphylla	2			<u> </u>
Plagiomnium elatum	<u> </u>			2
Amphidium mougeotii	1			
Aneura pinguis	1			
Conocephalum conicum	1			1
Didymodon spadiceus				1
Fissidens adianthoides				1 1
Racomitrium aquaticum			1	1
Rhizomnium punctatum	1		1	
Rhytidiadelphus squarrosus	1	1		
Rock	4	1		2
	4	2	5	
Saxifraga stellaris Alchemilla glabra	2	2	3	1
Holcus mollis			5	1
Festuca rubra			3	2
Festuca ovina	2			<u> </u>
Deschampsia flexuosa			2	
Ranunculus acris	2		2	
	2			
Cerastium ssp.	<u> </u>			1
Agrostis stolonifera Agrostis vinealis		1		1
Angelica sylvestris	1	1		
Crepis paludosa	1			
Stellaria alsine	1			
	1			
Oxyria digyna Cerastium fontanum	1			1
Cochlearia pyrenaica				1
Slope (degrees)	70	70	90	75
		+		
Aspect (degrees)	0	10	340	290

Shade	None	None	Moderate	None
Run off	Strong	Strong	Strong	Strong
Drainage	Good	Good	Good	Moderate-
				good
Rain shelter	None	None	Slight	None
Altitude (m) (m)	720	580	480	550
Quadrat size (cm)	50 x 50	50 x 50	100 x 25	75 x 33.3
Vice-county	49	48		
Grid ref. (prefix 35/)	23/6704.631	23/7112.124	35/3550.143	35/7446.256
	8	0	1	9
Date	6 Sep 2002	22 Jul 2003	23 Apr 2004	19 Jun 2005
SAC/site code	Е	CI	LD	NP

3.3.48 SS P1 Diplophyllum albicans-Hypnum jutlandicum community (Table 53)

Synonyms

None are known.

Constant species

Diplophyllum albicans.

Description and ecology

A community dominated by the hepatic *Diplophyllum albicans* and other bryophytes, in shaded acid crevices. The mosses *Hypnum jutlandicum*, *Mnium hornum* and *Racomitrium lanuginosum* are frequent. Other characteristic species include the mosses *Pohlia nutans*, *Polytrichum alpinum* and *Pseudotaxiphyllum elegans*. Lichens are usually scarce and mostly comprise small amounts of tolerant species such as *Cladonia subcervicornis*.

Stands are developed in the cavities in acid block scree, occasionally in crevices in bedrock or on damp vertical rock faces. Stands in scree are often heavily shaded and usually sheltered from rain; there is typically no water supply other than rainwater running off the adjacent blocks. Due to the nature of block scree, in most samples there was a strong gradient of shading and rain-shelter across the sample, and the substrate was often somewhat heterogeneous, comprising stones forming the floor of the cavity, sometimes with a thin soil accumulation, but also well-drained vertical or overhanging faces. However, it was rarely possible to sample the small differing areas separately. *Diplophyllum* is tolerant of shade, and is a very common species in shaded acid habitats. *Racomitrium lanuginosum* was restricted to better-lit stands, or to better-lit parts of stands.

Stands of this community are frequently species-poor, but occasionally some less common species are present, including *Anastrophyllum minutum*, *Bazzania tricrenata*, *Isothecium myosuroides* var. *brachythecioides*, *Plagiothecium denticulatum* var. *obtusifolium*, and *Tetrodontium brownianum*. The community is clearly related to similar types of vegetation which are widespread and abundant on shaded acid rocks in woodland and ravines.

Annex I habitats

Siliceous scree of the montane to snow levels (*Androsacetalia alpinae* and *Galeopsietalia ladani*): most samples of this community are found in cavities in block scree. Siliceous rocky slopes with chasmophytic vegetation: this community occurs occasionally in crevices and overhangs on rock faces.

Conservation interest

The typical species of this community are widespread. Scarce occurrences of more uncommon species include *Brachydontium trichodes*, *Campylopus setifolius* and *Plagiothecium denticulatum* var. *obtusifolium*.

Differentiation from other communities

O1 represents a more terricolous community growing on a greater accumulation of soil, with greater amounts of *Mnium hornum* and *Pellia epiphylla*, and less *Diplophyllum albicans* and *Hypnum jutlandicum*; in O1 the combined cover of the first and second of these species exceeds that of the third and fourth species.

Coverage and integrity

The community is well covered by samples. The sharp gradients across most stands means that some samples include species that may not be so strongly associated when more extensive stands of the characteristic species are sampled, for instance on shaded rocks in woodland. However, the vegetation of these acidic cavities in block scree is often remarkably constant between different sites. Rare species-rich samples may need to be distinguished when more are available.

Table 53: Floristic and environmental data for SS P1 *Diplophyllum albicans-Hypnum jutlandicum* community

Species/Environmental factor	Constancy class (min-max cover)/
	Environmental data
Diplophyllum albicans	V (4-9)
Hypnum jutlandicum	III (1-7)
Racomitrium lanuginosum	III (1-6)
Mnium hornum	III (1-7)
Rhytidiadelphus loreus	III (1-5)
Pseudotaxiphyllum elegans	III (1-7)
Polytrichum alpinum	III (1-5)
Dicranum scoparium	II (1-5)
Pohlia nutans	II (1-4)
Marsupella emarginata	II (1-6)
Plagiothecium undulatum	II (1-4)
Tritomaria quinquedentata	II (1-4)
Cladonia subcervicornis	II (1-5)
Mylia taylorii	II (1-5)

Pellia epiphylla	I (1-5)
Heterocladium heteropterum	I (1-7)
Thuidium tamariscinum	I (1-6)
Barbilophozia floerkei	I (1-6)
Lophozia sudetica	I (1-6)
Pohlia elongate var. elongata	I (5)
Trichostomum brachydontium	I (5)
Bartramia pomiformis	I (4-5)
Isothecium myosuroides var. brachythecioides	I (4-5)
Polytrichum commune	I (2-5)
Nardia scalaris	I (2-5)
Dicranum majus	I (2-5)
Polytrichum formosum	I (2-5)
Cephalozia bicuspidate	I (2-5)
Racomitrium sudeticum	I (1-5)
Campylopus flexuosus	I (1-5)
Oligotrichum hercynicum	I (1-5)
Sphagnum denticulatum	` '
	I (4)
Scapania gracilis	I (4)
Biatora tetramera/vernalis	I (4)
Brachydontium trichodes	I (4)
Campylopus setifolius	I (4)
Ctenidium molluscum	I (4)
Hypnum andoi	I (4)
Kiaeria blytii	I (4)
Lepraria jackii	I (4)
Philonotis fontana	I (4)
Pohlia drummondii	I (4)
Pohlia ludwigii	I (4)
Porpidia platycarpoides	I (4)
Rhabdoweisia crispate	I (4)
Scapania undulata	I (4)
Lepraria eburnea	I (3-4)
Rhizomnium punctatum	I (2-4)
Dicranella heteromalla	I (2-4)
Anastrophyllum minutum	I (2-4)
Dicranodontium uncinatum	I (2-4)
Porpidia tuberculosa	I (1-4)
Bazzania tricrenata	I (1-4)
Micarea lignaria var. lignaria	I (1-4)
Trichostomum tenuirostre	I (1-4)
Gymnomitrion obtusum	I (1-4)
Hylocomium splendens	I (1-4)
Plagiothecium denticulatum var. obtusifolium	I (1-4)
Cladonia cyathomorpha	I (1-4)
Lepraria atlantica	I (1-4)
Opegrapha gyrocarpa	I (1-4)
Polytrichum piliferum	I (1-4)

Plagiochila porelloides	I (1-3)
Pohlia cruda	I (1-3)
Trapelia involuta	I (1-3)
Pogonatum aloides	I (1-3)
Anastrepta orcadensis	I (2)
Sphagnum subnitens	I (2)
Amphidium mougeotii	I (2)
Calypogeia muellerana	I (2)
Cladonia crispate var. cetrariiformis	I (2)
Cladonia pyxidata	I (2)
Cystocoleus ebeneus	I (2)
Dounia ovata	I (2)
Eurhynchium praelongum	I (2)
Lepidozia pearsonii	I (2)
Lepraria elobata	I (2)
Lophozia incise	I (2)
Lophozia incise Lophozia opacifolia	I (2)
Scapania nimbosa	I (2)
Scapania ornithopodioides	I (2)
Sphaerophorus globosus	I (2)
Sphagnum russowii	I (2)
Tetrodontium brownianum	I (2)
Trapelia coarctata	I (2)
Plagiochila spinulosa	I (2)
Baeomyces rufus	I (1-2)
Cladonia diversa	I (1-2)
Andreaea rupestris	I (1-2)
Cladonia furcata	I (1-2)
Isothecium myosuroides var. myosuroides	I (1-2)
Porpidia macrocarpa	I (1-2)
Stereocaulon vesuvianum	I (1-2)
Pleurozium schreberi	I (1-2)
Racodium rupestre	I (1-2)
Cephaloziella spp.	I (1-2)
Cladonia squamosa var. squamosa	I (1-2)
Kiaeria falcate	I (1-2)
Ainoa mooreana	I (1-2)
Campylopus atrovirens	I (1-2)
Hypnum callichroum	I (1-2)
Kiaeria starkei	I (1-2)
Fissidens dubius	I (1)
Micarea botryoides	I (1)
Lophozia ventricosa	I (1)
Micarea subviridescens	I (1)
Omphalina ericetorum	I (1)
Pilophorus strumaticus	I (1)
Racomitrium fasciculare	I (1)
Anoectangium aestivum	I (1)

Autholia iula o a	I (1)
Anthelia julacea	I (1)
Bryum capillare	I (1)
Cladonia alpina	I (1)
Cladonia bellidiflora	I (1)
Cladonia polydactyla	I (1)
Cladonia uncialis	I (1)
Enterographa zonata	I (1)
Lejeunea cavifolia	I(1)
Lepraria borealis	I (1)
Micarea bauschiana	I (1)
Micarea lutulata	I (1)
Moerckia blytii	I (1)
Pertusaria coralline	I (1)
Pertusaria pseudocorallina	I (1)
Plagiothecium succulentum	I (1)
Porina guentheri var. guentheri	I (1)
Porpidia glaucophaea	I (1)
Rhizocarpon reductum	I (1)
Rhytidiadelphus squarrosus	I (1)
Diphyscium foliosum	I (1)
Rock	V (0-7)
Huperzia selago	II (1-5)
Galium saxatile	II (1-4)
Deschampsia flexuosa	I (1-4)
Vaccinium myrtillus	I (1-2)
Cryptogramma crispa	I (1-5)
Dryopteris dilatata	I (4-5)
Alchemilla alpina	I (1)
Hymenophyllum wilsonii	I (4)
Oxalis acetosella	I (1-4)
Agrostis capillaries	I (1-2)
Deschampsia cespitosa	I (1-2)
Agrostis vinealis	I (2)
Nardus stricta	I (1-2)
Saxifraga stellaris	I (1-2)
Viola riviniana	I (1-2)
Chrysosplenium oppositifolium	I (2)
Phegopteris connectilis	I (2)
Anthoxanthum odoratum	I (1)
Calluna vulgaris	I (1)
Festuca vivipara	I (1)
Slope (degrees)	35 (0-100)
Aspect (degrees)	22 (0 100)
Shade	Slight to strong
Run off	Slight to moderate
Drainage	Moderate to good
Rain shelter	Slight to moderate (to
Kum sherer	strong)
	suong)

Altitude (m)	400-1050
Number of samples	61

3.3.49 SS P2 Hypnum jutlandicum-Mnium hornum community (Table 54)

Synonyms

None are known.

Constant species

Dicranum scoparium, Hypnum jutlandicum and Mnium hornum.

Description and ecology

The moss *Hypnum jutlandicum* dominates this community. The community is developed in cavities between boulders in block scree. Other mosses, which may be present, include *Campylopus flexuosus*, *Dicranum scoparium* and *Mnium hornum*. Stands of this community are more exposed and less shaded than in P1.

Annex I habitats

Siliceous scree of the montane to snow levels (*Androsacetalia alpinae* and *Galeopsietalia ladani*): all three samples were from block scree.

Conservation interest

The typical species of this community are widespread.

Coverage and integrity

This is a provisional community based on only three samples.

Table 54: Floristic and environmental data for SS P2 *Hypnum jutlandicum-Mnium hornum* community

Species/Environmental factor	cies/Environmental factor Sample number wit species and rock/ Environmental factor			
	55	56	115	
Hypnum jutlandicum	7	8	8	
Mnium hornum	6	4	1	
Dicranum scoparium	4	2	5	
Campylopus flexuosus	2	4		
Racomitrium sudeticum	2	2		
Cladonia subcervicornis	1	2		
Cladonia cyathomorpha	1	1		
Plagiothecium denticulatum var.	4			
obtusifolium				
Polytrichum formosum		4		

Racomitrium lanuginosum		4	
Cladonia furcata		2	
Diplophyllum albicans			2
Heterocladium heteropterum	2		
Pleurozium schreberi			2
Pseudotaxiphyllum elegans	2		
Cladonia alpina		1	
Plagiothecium succulentum			1
Pohlia nutans		1	
Racomitrium fasciculare			1
Tritomaria quinquedentata			1
Rock	2	2	-
Cryptogramma crispa	4		
Agrostis capillaris	2		
Galium saxatile		2	
Festuca rubra			1
Geranium robertianum			1
Slope (degrees)	20	30	30
Aspect (degrees)	120	120	320
Shade	Slight-	Moderate-	None-slight
	moderate	strong	
Run off	Slight	Slight	Moderate
Drainage	Moderate	Moderate-	Moderate
		strong	
Rain shelter	Slight-	Slight-	None-slight
	moderate	strong	
Altitude (m)	670	690	470

3.3.50 SS P3 Mylia taylorii-Racomitrium lanuginosum community (Table 55)

Synonyms

'Mixed hepatic mat' p.p. (Ratcliffe 1968).

Constant species

Diplophyllum albicans, Mylia taylorii and Racomitrium lanuginosum.

Description and ecology

A community dominated by robust bryophytes, especially *Mylia taylorii*, often with the moss *Racomitrium lanuginosum*. Scarce but characteristic species include *Anastrepta orcadensis*, *Anastrophyllum donnianum*, *Bazzania tricrenata* and *Plagiochila carringtonii*.

Annex I habitats

Siliceous scree of the montane to snow levels (*Androsacetalia alpinae* and *Galeopsietalia ladani*): the community often occurs in block scree.

Conservation interest

Some stands contain scarce oceanic hepatics which are characteristic of the 'Northern mixed hepatic mat' (Ratcliffe 1968, Rothero 2003).

Coverage and integrity

Few samples are available. Those recorded were regarded as saxicolous, but such stands grade rapidly into healthy vegetation covered by the NVC.

Table 55: Floristic and environmental data for SS P3 *Mylia taylorii-Racomitrium lanuginosum* community

Species/Environmental factor	Constancy class		
	(min-max cover)/		
	Environmental data		
Mylia taylorii	V (6-8)		
Racomitrium lanuginosum	V (3-8)		
Diplophyllum albicans	V (4-6)		
Polytrichum alpinum	III (2-4)		
Hylocomium splendens	III (1-4)		
Cladonia furcata	III (1-2)		
Dicranum scoparium	II (1-4)		
Omphalina ericetorum	II (2)		
Lophozia opacifolia	II (1-2)		
Bazzania tricrenata	I (6)		
Anastrophyllum donnianum	I (4)		
Lophozia sudetica	I (4)		
Polytrichum commune	I (4)		
Polytrichum strictum	I (4)		
Sphagnum subnitens	I (4)		
Anastrepta orcadensis	I (2)		
Hypnum jutlandicum	I (2)		
Pellia epiphylla	I (2)		
Plagiochila carringtonii	I (2)		
Polytrichum formosum	I (2)		
Rhytidiadelphus loreus	I (2)		
Sphagnum quinquefarium	I (2)		
Sphagnum tenellum	I (2)		
Cladonia bellidiflora	I (1)		
Cladonia diversa	I (1)		
Cladonia uncialis	I (1)		
Cladonia subcervicornis	I (1)		
Plagiothecium undulatum	I (1)		
Rock	-		
Deschampsia flexuosa	III (1-5)		
Huperzia selago	III (1-2)		
Vaccinium myrtillus	II (1-4)		
Galium saxatile	II (2)		

Nardus stricta	I (4)
Hymenophyllum wilsonii	I (3)
Agrostis capillaris	I (2)
Blechnum spicant	I (1)
Oxalis acetosella	I (1)
Rumex acetosa	I (1)
Slope (degrees)	10-30
Aspect (degrees)	
Shade	None to slight
Run off	None to moderate
Drainage	Moderate
Rain shelter	None to slight (to moderate)
Altitude (m)	580-850
Number of samples	5

3.3.51 SS Q1 Racomitrium lanuginosum community (Table 56)

Synonyms

None are known.

Constant species

Diplophyllum albicans and Racomitrium lanuginosum.

Description and ecology

This is a community often comprising almost pure colonies of the moss *Racomitrium lanuginosum*, which forms extensive mats and cushions amongst the boulders in block scree, where it can be conspicuous and abundant. There may be slight soil accumulation beneath the moss, but stands dry out readily. In shallow open cavities in block scree, where there is more shelter, a more species-rich stand can develop, with bryophytes including *Barbilophozia floerkei* and *Polytrichum alpinum*. In conditions of more prolonged moisture, the community can give way to P3. Where there is greater soil depth, it can grade rapidly into grass or heath. Occasionally the community occurs on the tops of single boulders, as on Beinn Heasgarnich.

Annex I habitats

Siliceous scree of the montane to snow levels (*Androsacetalia alpinae* and *Galeopsietalia ladani*): all samples were taken from block scree.

Conservation interest

This is a species-poor community with no rare species.

Differentiation from other communities

P3 differs in the presence of *Mylia taylorii*.

Coverage and integrity

Although this community is based on a single species, the species-poor mats of this community are widespread and frequent.

Table 56: Floristic and environmental data for SS Q1 Racomitrium lanuginosum community

Species/Environmental factor	Constancy class (min-max cover)/ Environmental data
Racomitrium lanuginosum	V (7-10)
Diplophyllum albicans	IV (1-4)
Porpidia tuberculosa	III (2-4)
Polytrichum alpinum	II (3-5)
Cladonia diversa	II (1-2)
Barbilophozia floerkei	I (5)
Polytrichum formosum	I (4)
Porpidia macrocarpa	I (4)
Fuscidea kochiana	I (2)
Dicranum scoparium	I (2)
Nardia scalaris	I (2)
Racomitrium sudeticum	I (2)
Stereocaulon vesuvianum	I (2)
Cladonia furcata	I (2)
Hylocomium splendens	I (2)
Cladonia subcervicornis	I(1)
Hypnum jutlandicum	I(1)
Porpidia irrigua	I(1)
Rhytidiadelpus loreus	I(1)
Micarea marginata	I (1)
Micarea lignaria var. lignaria	I (1)
Omphalina ericetorum	I (1)
Plagiothecium undulatum	I (1)
Rhizocarpon reductum	I (1)
Trapelia coarctata	I (1)
Trapelia placodioides	I (1)
Rock	V (2-5)
Huperzia selago	II (1)
Cryptogramma crispa	I (5)
Deschampsia flexuosa	I (4)
Festuca ovina	I (4)
Vaccinium myrtillus	I (4)
Oxalis acetosella	I (2)
Alchemilla alpina	I (2)
Slope (degrees)	19 (0-30)
Shade	None to slight
Run off	None to slight
Drainage	Moderate to good

Rain shelter	None (to moderate)
Altitude (m)	803 (670-930)
Number of samples	7

3.3.52 SS T1 Ramalina siliquosa-R. subfarinacea community (Table 57)

Synonyms

Ramalinetum scopularis Klem. (James et al, 1977).

Constant species

Lecanora intricata, Ramalina siliquosa and R. subfarinacea.

Description and ecology

A community dominated by the macrolichens *Ramalina siliquosa* and *R. subfarinacea*. Stands were developed on exposed tors and boulders, often close to minor bird perches. Samples are available only from Carn Ingli (S.W. Wales), a site on the borders of upland Britain, and close to the sea. *R. siliquosa* can be found far inland in a few sites in Britain, but it is principally a coastal species.

Annex I habitats

This community was not recorded in these habitats during the survey.

Conservation interest

The typical species of this community are widespread.

Coverage and integrity

Few samples are available. This community is of borderline relevance to upland sites.

Table 57: Floristic and environmental data for SS T1 *Ramalina siliquosa-R. subfarinacea* community

Species/Environmental	Sample number with cover values for					
factor	species and rock/Environmental data					
	212	212 226 273				
Ramalina subfarinacea	6	4	4	2		
Ramalina siliquosa		7	8	7		
Lecanora intricata	6		4	3		
Pertusaria pseudocorallina	5			1		
Candelariella coralliza	4	4				
Xanthoria candelaria	1	4				
Lecanora gangaleoides	1			4		
Acarospora fuscata			2			
Parmelia omphalodes	2					

Prasiola crispa		1		
Rock	3	5	7	7
Slope (degrees)	60	95	?	40
Aspect (degrees)	140	275	?	350
Shade	None	None	None	None
Run off		None		
Drainage		Good		
Rain shelter	None			None
Altitude (m)	300	280	220	
Quadrat size (cm)	25 x 25	25 x 25	25 x 25	25 x 25
Vice-county	45	45	45	45
Grid ref.	22/051.373	22/041.370	22/048.379	22/047.379
Date	19 Sep 1998	20 Sep 1998	24 Sep 1998	24 Sep 1998
SAC/site code	Carn Ingli	Carn Ingli	Carn Ingli	Carn Ingli

3.3.53 SS U1 Isothecium myosuroides-Sphaerophorus globosus community (Table 58)

Synonyms

Parmelietum laevigatae James et al, (James et al, 1977).

Constant species

Cladonia squamosa, Dicranum scoparium, Isothecium myosuroides and Sphaerophorus globosus.

Description and ecology

This is a community of robust bryophytes and macrolichens of acid rocks and trees in woodland. Five samples are available from rock in western and north-western Wales. In addition to the constant species, important species included the hepatic *Scapania gracilis* and the foliose lichens *Hypotrachyna laevigata*, *H. revoluta* and *H. taylorensis*.

Samples occurred on boulders and bedrock in semi-natural *Quercus petraea* woodland. The community is widespread in high-rainfall areas of northern and western Britain, where it is abundant on bark and also occurs on rocks within the woodland.

Twenty-three additional samples were available from acid bark in north-western Wales; these differed from the saxicolous samples in a number of ways, including the greater abundance of the bryophytes *Frullania tamarisci* and *Hypnum andoi*.

Annex I habitats

This community was not recorded in Annex I rock habitats during the survey.

Conservation interest

This is one of the most important communities in semi-natural woodland in upland Britain, and it contains a number of uncommon species, including the lichen *Hypotrachyna taylorensis*.

Coverage and integrity

Few samples are available from rock. The relationship of this community to other woodland rock communities, including mossy stands similar to this community but with few lichens, needs to be studied.

Table 58: Floristic and environmental data for SS U1 *Isothecium myosuroides-Sphaerophorus globosus* community

Species/Environmental factor	Constancy class (min-max cover)/ Environmental data		
	Samples from rock	Samples from rock and	
		bark	
Hypnum andoi	II (2-4)	IV (2-7)	
Flavoparmelia caperata	II (1-4)	IV (1-7)	
(Cladonia squamosa both vars.)	IV (1-4)	IV (1-5)	
Cladonia polydactyla	III (1-3)	IV (1-4)	
Isothecium myosuroides	IV (4-8)	II (4-8)	
Sphaerophorus globosus	IV (1-6)	II (1-6)	
Hypotrachyna taylorensis	II (6-8)	III (5-8)	
Hypotrachyna laevigata	I (5)	III (2-6)	
Dicranum scoparium	IV (1-5)	III (1-5)	
Cladonia squamosa var.	III (1-4)	III (1-5)	
squamosa			
Parmelia saxatilis	II (2-4)	III (1-5)	
Microlejeunea ulicina	I (2)	III (1-4)	
Frullania tamarisci		II (2-5)	
Hypotrachyna revoluta	II (1-6)	II (1-6)	
Parmelinopsis horrescens	I (1)	II (1-6)	
Hypogymnia physodes		II (1-5)	
Ochrolechia androgyna		II (1-5)	
Usnea flammea	II (2)	II (1-4)	
Cladonia coniocraea	I (1)	II (1-4)	
Trapelia corticola		II (1-4)	
Micarea xanthonica	II (1)	II (1-3)	
Anisomeridium		I (5)	
ranunculosporum			
Micarea viridileprosa		I (5)	
Ochrolechia tartarea		I (5)	
Hypotrachyna britannica	I (4)	I (4)	
Lophozia ventricosa	I (4)	I (4)	
Trapelia involuta	II (3)	I (3)	

Metzgeria temperata		I (3)
Scapania gracilis	III (2-5)	I (2-5)
Menegazzia terebrata	111 (2 0)	I (2-4)
Lepraria membranacea	II (2-3)	I (2-3)
Polytrichum formosum	II (2)	I (2)
Barbilophozia attenuata	I (2)	I (2)
Diplophyllum albicans	I (2)	I (2)
Enterographa zonata	I (2)	I (2)
Lepraria elobata	I (2)	I (2)
Ptilidium ciliare	I (2)	I (2)
Trapelia placodioides	I (2)	I (2)
Indet. lichen crusts	1 (2)	I (2)
		I (2)
Megalaria pulverea Pertusaria amara		I (2)
Cladonia digitata		I (2)
Lecanora expallens		I (2)
Micarea synotheoides		I (2)
Rhaphidicyrtis trichosporella		I (2)
Usnea cornuta	1.(2)	I (2)
Cetrelia olivetorum	I (2)	I (1-5)
Micarea prasina		I (1-5)
Mycoblastus fucatus		I (1-5)
Campylopus flexuosus	<u>II (1-4)</u>	I (1-4)
Cladonia furcata	II (1-4)	I (1-4)
Cladonia squamosa var.	II (1-2)	I (1-4)
subsquamosa		
Lepidozia reptans	II (1)	I (1-4)
Placynthiella icmalea	II (1)	I (1-4)
Trentepohlia abietina		I (1-4)
Evernia prunastri		I (1-4)
Loxospora elatina		I (1-4)
Platismatia glauca		I (1-4)
Cladonia ochrochlora	I (1)	I (1-3)
Cladonia chlorophaea		I (1-3)
Mycoblastus caesius		I (1-3)
Cladonia caespiticia	II (1-2)	I (1-2)
Trapeliopsis granulosa	II (1)	I (1-2)
Melanelia fuliginosa subsp.	II (1)	I (1-2)
glabratula		
Cephaloziella spp.	I (1)	I (1-2)
Cladonia diversa	I (1)	I (1-2)
Omphalina ericetorum	I (1)	I (1-2)
Lepraria rigidula		I (1-2)
Dimerella lutea		I (1-2)
Lepraria sylvicola		I (1-2)
Lepraria incana		I (1-2)
Cladonia norvegica	I (1)	I(1)
Baeomyces rufus	I(1)	I (1)
· · · · · · · · · · · · · · · · · · ·	\ /	\ /

Cystocoleus ebeneus	I (1)	I (1)
Diploschistes scruposus	I (1)	I (1)
Lecanora gangaleoides	I (1)	I(1)
Psilolechia lucida	I (1)	I (1)
	I (1)	` /
Racomitrium fasciculare	` /	I(1)
Rhizocarpon reductum	I (1)	I (1)
Plagiochila porelloides	I (1)	I (1)
Cladonia spp. (PD + red)		<u>I (1)</u>
Leucobryum juniperoideum		<u>I (1)</u>
Normandina pulchella		I (1)
Parmotrema chinense		I (1)
Dimerella pineti		I (1)
Graphis scripta		I (1)
Lophocolea bidentata		I (1)
Micarea peliocarpa		I (1)
Pertusaria hemisphaerica		I (1)
Pertusaria pertusa		I (1)
Plagiochila punctata		I (1)
Ropalospora viridis		I (1)
Usnea rubicunda		I (1)
Bark		V (0-6)
Rock	V (2-5)	I (2-5)
Deschampsia flexuosa	II (2-4)	I (2-4)
Sedum anglicum	I (2)	I (2)
Polypodium vulgare	I (1)	I (1-2)
Umbilicus rupestris	I (1)	I(1)
Slope (degrees)	64 (40-80)	` ,
Aspect (degrees)		
Shade	Slight to moderate	
Run off	Slight to moderate	
Drainage	Good	
Rain shelter	None	
Altitude (m)	50-200	
Number of samples	5	28

3.3.54 SS V1 Staurothele succedens-Thelidium papulare community (Table 59)

Synonyms

None are known.

Constant species

Staurothele succedens.

Description and ecology

A community dominated by crustose lichens on damp calcareous rock. The crustose pyrenocarpous lichens *Staurothele succedens* and *Thelidium papulare* are constant and

frequent respectively; *Opegrapha dolomitica* and *Verrucaria viridula* are occasional. Bryophytes are absent or present only at low cover, with *Blindia acuta* the most frequent species. Stands of this community were recorded on limestone and calcareous sandstone; on damp cliffs, flushed bedrock, stones in a small stream, and on stones on flushed rock surfaces.

Annex I habitats

This community was not recorded in these habitats during the survey.

Conservation interest

This community includes several Nationally Scarce species, including *Staurothele rugulosa*, *S. succedens* and *Thelidium papulare*.

Differentiation from other communities

N2 differs from other communities in the abundance of *Blindia acuta* and other bryophytes. Some freshwater stands are close floristically to V1 but are provisionally distinguished by the presence of *Polyblastia cruenta*, or by the greater abundance of the distinctly freshwater species *Staurothele fissa* and freshwater species of *Verrucaria* (*V. aethiobola*, *V. latebrosa* and others). X1 is somewhat more montane in character and includes the lichen species *Catapyrenium lachneum*, *Collema glebulentum*, *Koerbeiella wimmeriana* and *Placynthium* spp., and the moss *Racomitrium ellipticum*. W1 differs in the scarcity of pyrenocarpous lichens and the presence of at least small amounts of macrolichens including *Collema* and *Dermatocarpon* species. SL 14 differs mainly in the abundance of *Gyalecta jenensis*.

Coverage and integrity

Few samples are available.

Table 59: Floristic table for SS V1 *Staurothele succedens-Thelidium papulare* community

Species/Environmental factor	Constancy class (min-max cover)/ Environmental data
Staurothele succedens	V (4-7)
Thelidium papulare	IV (1-7)
Gymnostomum aeruginosum	III (1-4)
Verrucaria viridula	II (5-6)
Blindia acuta	II (4-5)
Verrucaria margacea	II (4)
Gyalecta jenensis	II (2-6)
Trentepohlia aurea	II (2-3)
Opegrapha dolomitica	II (1-6)
Hygrohypnum luridum	II (1-5)
Ctenidium molluscum	II (1)
Trapelia coarctata	II (1)
Porpidia rugosa	I (7)
Bryoerythrophyllum recurvirostrum	I (4)

Rivularia haematites	I (4)
Staurothele rugulosa	I (4)
Trapelia placodioides	I (4)
Porpidia macrocarpa	I (3)
Seligeria recurvata	I (3)
Eucladium verticillatum	I (2)
Polyblastia melaspora	I (2)
Polyblastia theleodes	I (2)
Metamelaena umbonata	I (2)
Thelidium fontigenum	I (2)
Verrucaria hydrela	I (2)
Aneura pinguis	I (1)
Jungermannia atrovirens	I (1)
Lejeunea cavifolia	I (1)
Placynthium tremniacum	I (1)
Preissia quadrata	I (1)
Seligeria trifaria	I (1)
Thelidium pluvium	I (1)
Verrucaria aethiobola	I (1)
Soil	I (4)
Rock	V (1-8)
Festuca vivipara	I (1)
Pinguicula vulgaris	I (1)
Slope (degrees)	52 (0-105)
Aspect (degrees)	
Shade	None-slight(-moderate)
Run off	None-strong
Drainage	Poor-good
Rain shelter	None-slight
Altitude (m)	452 (160-700)
Number of samples	11

3.3.55 SS W1 Dermatocarpon intestiniforme-Collema flaccidum community (Table 60)

Synonyms

None are known.

Constant species

None.

Description and ecology

A provisional community containing macrolichens on flushed calcareous rocks. The macrolichens *Collema flaccidum* and *Dermatocarpon intestiniforme* and the crustose *Porpidia rugosa* are frequent.

Three of the few samples available were from flushed, but seasonally dry, basalt rock faces in a single locality; with increased flushing these rapidly graded into stands of SL 1 or SL 2. Two other samples are from flushed limestone and dolerite cliffs, and contain at least small amounts of macrolichens and mosses (both contain some *Dermatocarpon miniatum* and *Pseudoleskiella catenulata*).

Annex I habitats

This community was not recorded in any Annex I habitats during the survey.

Conservation interest

Two samples contained the Nationally Scarce moss *Pseudoleskiella catenulata*.

Differentiation from other communities

V1 differs in the scarcity of macrolichens and bryophytes. X1 also occurs on damp calcareous rocks, but has a different suite of species, including *Catapyrenium lachneum* and *Collema glebulentum*. *D. intestiniforme* is sometimes found on intermittently inundated rocks in the flood zone of rivers.

Coverage and integrity

This is a provisional community based on very few samples, three of which were from the same locality. Many more samples are needed to understand this community more fully.

Table 60: Floristic and environmental data for SS W1 *Dermatocarpon intestiniforme-Collema flaccidum* community

Species/Environmental	Sample number with cover values for species and rock/Environmental data				
factor					ata
	111	112	113	125	84
Dermatocarpon	6	7	4		
intestiniforme					
Porpidia rugosa	4	1		5	
Collema flaccidum	3	1		5	
Amphidium mougeotii		4	4		
Tortella tortuosa				4	2
Pseudoleskiella catenulata				4	1
Dermatocarpon miniatum				2	2
Porpidia speirea	2	1			
Schistidium apocarpum				5	
Thelidium papulare					4
Porpidia macrocarpa			4		
Didymodon spadiceus					4
Rhizocarpon lavatum			3		
Agonimia tristicula				3	
Racomitrium ellipticum			3		
Bryum alpinum			3		

Pertusaria lactea	2				
Ephebe lanata	2		2		
Trentepohlia aurea			2		2
Anomobryum julaceum			2		2
			2		2
Gyalecta jenensis			2		2
Andreaea rothii subsp. rothii			2		
Catanyanium pilosellum	2		2		
Callana auriforms	2				2
Collema auriforme					2
Cololejeunea calcarea				2	
Hypnum lacunosum			2	2	
Koerberiella wimmeriana			2		2
Lempholemma cladodes				2	2
Radula complanata/				2	
lindenbergiana		2			
Schistidium strictum		2		1	
Frullania tamarisci				1	1
Gymnostomum aeruginosum				4	1
Acarospora sinopica				1	
Bryum capillare					1
Catillaria chalybeia				1	
Clauzadea monticola					1
Dicranum scoparium		1			
Frullania fragilifolia	1				
Lecidella scabra				1	
Leptogium gelatinosum				1	
Rock	8	8	7	6	9
Sedum rosea		1			
Slope (degrees)	85	70	50	80	75
Aspect (degrees)	190	190	265	260	30
Shade	None	None	None	None	None
Run off				Moderate	Moderate
Drainage		Good		Good	Good
Rain shelter		None		None	None
Altitude (m)	510	510	510	550	300
Quadrat size (cm)	25 x 25	25 x 25	25 x 25	100 x 25	25 x 25
Vice-county	49	49	49	69	108
Grid ref.	23/	23/557.	23/558.	35/7444.	29/2695.
		474	474	2575	1698
Date	12 May	12 May	12 May	19 Jun	18 May
	1998	1998	1998	2005	2004
SAC/site code	Е	Е	Е	NP	INCH

3.3.56 SS X1 Blindia acuta-Racomitrium ellipticum community (Table 61)

Synonyms

None are known.

Constant species

Blindia acuta.

Description and ecology

This community occurs on unshaded, damp, base-rich, montane rock. The moss *Blindia acuta* is constant but does not become dominant, and the moss *Racomitrium ellipticum* and the crustose lichen *Thelidium papulare* are frequent. Species which are only occasional or scarce, but which are more or less faithful to this community include *Catapyrenium lachneum*, *Collema glebulentum*, *Koerberiella wimmeriana*, *Lempholemma radiatum*, *Placynthium asperellum*, and *P. pannariellum*.

Samples were recorded at 430-1000 m altitude, on siliceous rocks including basic tuff and mica-schist, on cliffs and on low outcrops that are seasonally flushed. Some stands were dark in colour from the presence of abundant cyanobacteria and are probably wet for most of the year.

Annex I habitats

This community was not recorded in these habitats during the survey.

Conservation interest

This is a significant community likely to contain uncommon species. Those found during the survey included *Lempholemma radiatum*, *Placynthium asperellum* and *P. pannariellum* (Near Threatened), and *Catapyrenium lachneum* and *Koerberiella wimmeriana* (Nationally Scarce).

Coverage and integrity

The community is rather heterogeneous as defined here, with only one constant species (also found in other communities) and few frequent species. Many more samples are needed to understand this community.

Table 61: Floristic and environmental data for SS X1 *Blindia acuta-Racomitrium ellipticum* community

Species/Environmental factor	Constancy class		
	(min-max over)/		
	Environmental data		
Blindia acuta	IV (1-7)		
Racomitrium ellipticum	III (1-5)		
Thelidium papulare	III (1-4)		
Catapyrenium lachneum	II (2-6)		
Placynthium flabellosum	II (2-6)		
Ephebe lanata	II (2-4)		
Frullania tamarisci	II (2-3)		
Rhizocarpon lavatum	II (1-7)		
Rhizocarpon petraeum	II (1-7)		
Collema glebulentum	II (1-6)		
Porpidia superba f. superba	II (1-4)		
Amphidium mougeotii	II (1-3)		
Amygdalaria consentiens	I (5)		
Pertusaria lacteal	I (4-6)		
Grimmia torquata	I (4)		
Lempholemma radiatum	I (4)		
Koerberiella wimmeriana	I (3-4)		
Racomitrium sudeticum	I (3-4)		
Collema tenax	I (3)		
Placynthium asperellum	I (3)		
Trichostomum brachydontium	I (3)		
Ionaspis lacustris	I (2-5)		
Porpidia islandica	I (2-5)		
Gyalecta jenensis	I (2)		
Tortella tortuosa	I (2)		
Trentepohlia aurea	I (2)		
Agonimia tristicula	I (2)		
Andreaea rupestris	I (2)		
Anomobryum julaceum	I (2)		
Eurhynchium myosuroides var. brachythecioides	I (2)		
Fuscidea lygaea	I (2)		
Lempholemma cladodes	I (2)		
Marsupella emarginata	I (2)		
Molendoa warburgii	I (2)		
Plagiochila porelloides	I (2)		
Polyblastia theleodes	I (2)		
Porina lectissima	I (2)		
Racomitrium aquaticum	I (2)		
Scapania undulate	I (2)		
Schistidium strictum	I (2)		
Staurothele succedens	I (2)		
Tritomaria quinquedentata	I (2)		

Polyblastia cruenta	I (1-5)
Porpidia rugosa	I (1-5)
Polyblastia melaspora	I (1-4)
Staurothele rugulosa	I (1-4)
Cololejeunea calcarea	I (1-2)
Cladonia subcervicornis	I (1)
Collemopsidium caesium	I (1)
Amphidium lapponicum	I (1)
Didymodon ferrugineus	I (1)
Diplophyllum albicans	I (1)
Fissidens dubius	I (1)
Fissidens osmundoides	I (1)
Lecidella stigmataea	I (1)
Pyrenopsis grumulifera	I (1)
Pyrenopsis sp. (BH)	I (1)
Racomitrium aciculare	I (1)
Rhizocarpon amphibium	I (1)
Rhizocarpon reductum	I (1)
Scoliciosporum umbrinum	I (1)
Stereocaulon plicatile/tornense	I (1)
Trapelia placodioides	I (1)
Rock	
Festuca vivipara	I (1)
Huperzia selago	I (1)
Minuartia verna	I (1)
Poa alpina	I (1)
Slope (degrees)	35-95 (73)
Shade	None-slight
Run off	Moderate-strong
Drainage	Good
Rain shelter	None(-slight)
Altitude (m)	430-1000 (612)
Number of samples	13

3.4 Communities on limestone and highly calcareous siliceous rock

3.4.1 SL 1 Caloplaca saxicola-Lecanora albescens community (Table 62)

Synonyms

Dirinetum stenhammeriae (DR) James et al 1977 p.p. (James et al, 1977).

Constant species

Caloplaca citrina agg., C. saxicola, Diplotomma alboatrum and Lecanora albescens.

Description and ecology

Lichens dominate this community occurring on dry calcareous rock faces. The dominant species are yellow *Caloplaca* and whitish *Lecanora*. The yellow, minutely lobed thalli of *Caloplaca saxicola* and the whitish thalli of *Diplotomma alboatrum* and *Lecanora albescens* are constant and often conspicuous, sometimes with the yellow *C. flavescens*, *C. obliterans* (on siliceous rock) and the pale *L. crenulata* and *L. dispersa*. *C. flavescens* can be conspicuous, but it is usually better developed on less rain-sheltered rocks.

Stands are developed on steep or overhanging, well-lit or lightly shaded cliffs of limestone or calcareous siliceous rocks; they are typically partly sheltered from direct rainfall and receive at most slight run off from rocks higher up. Trees lightly shade some stands. Stands can grade rapidly into other communities with slight changes in the slope of the rock surface and degree of run off received. With slightly greater rain-shelter the community grades into SL 2, while in more humid overhangs SL 3 replaces it. This is a relatively lowland and southern community, recorded from limestone in North Wales (Berwyn) and northern England (Derbyshire Dales), and from a south-facing siliceous cliff at one locality in the Lake District.

Conservation interest

Caloplaca obliterans is Nationally Scarce; Lecanora agardhiana is Nationally Rare but probably misunderstood taxonomically and somewhat under-recorded as a consequence.

Differentiation from other communities

SL 2 is close, differing in the dominance of *Dirina massiliensis*, while SL 1 is defined as *Dirina* being of lower cover than *Caloplaca saxicola* where both species occur in a sample.

Coverage and integrity

A fairly distinct and well-characterised community, but doubtless there is much additional variation to be studied; the relationship to species-poor stands dominated by *Lecanora albescens* (frequent on walls) is unclear.

Table 62: Floristic and environmental data for SL 1 *Caloplaca saxicola-Lecanora albescens* community

Species/Environmental factor	Constancy class (min-max cover)/
	Environmental data
Lecanora albescens	V (2-8)
Caloplaca saxicola	V (2-6)
Diplotomma alboatrum	IV (1-5)
Caloplaca citrina agg.	IV (1-2)
Lecanora crenulata	III (2-5)
Caloplaca flavescens	III (1-5)
Dirina massiliensis f. sorediata	II (2-5)
Caloplaca obliterans	I (5)
Lecanora agardhiana	I (3)
Lecanora dispersa	I (2-4)

Caloplaca holocarpa	I (2)
Verrucaria spp.	I (1-5)
Aspicilia calcarea	I (1-4)
Verrucaria nigrescens	I (1-2)
Verrucaria fusconigrescens	I (1)
Lecania inundata	I (1)
Grimmia pulvinara	I (1)
Acrocordia conoidea	I (1)
Lecania turicensis	I (1)
Thelidium decipiens	I (1)
Tortula muralis	I (1)
Rock	V (4-8)
Slope (degrees)	90 (80-100)
Shade	None to slight (to moderate)
Run off	None to slight
Drainage	Good
Rain shelter	Slight to strong
Altitude (m)	350-380
Number of samples	10

3.4.2 SL 2 Dirina massiliensis-Caloplaca saxicola community (Table 63)

Synonyms

Dirina stenhammeri (DR) James et al 1977 p.p. (James et al, 1977).

Constant species

Caloplaca flavescens, C. saxicola and Dirina massiliensis f. sorediata.

Description and ecology

A community dominated by the pale crustose lichen *Dirina massiliensis* f. *sorediata*. Most other species are shared with SL 1, including *Caloplaca saxicola* and *Lecanora albescens*.

Conservation interest

Lecanora agardhiana is Nationally Rare but probably misunderstood taxonomically and somewhat under-recorded as a consequence.

Differentiation from other communities

SL 1 is close, differing in the absence or low cover of *Dirina*, while SL 2 is defined as *Dirina* being of higher cover than *Caloplaca saxicola* in cases where both species occur in a sample. With slightly less rain-shelter the community grades into SL 1. This is a relatively lowland and southern community, recorded from limestone in North Wales (Berwyn) and northern England (Derbyshire Dales), and from a south-facing siliceous cliff at one locality in the Lake District.

Coverage and integrity

This is a relatively well-characterised community. Very close in floristics to SL 1, but the conspicuous dominance of *D. massiliensis* in some stands seems to justify the separation of the two communities.

Table 63: Floristic data for SL 2 *Dirina massiliensis-Caloplaca saxicola* community

Species/Environmental factor	Constancy class (min-max cover)/
	Environmental data
Dirina massiliensis f. sorediata	V (4-9)
Caloplaca saxicola	V (2-5)
Caloplaca flavescens	IV (1-3)
Lecanora albescens	III (1-4)
Lecanora crenulata	III (1-3)
Diplotomma alboatrum	II (1-3)
Lecanora dispersa	II (1-2)
Aspicilia calcarea	I (4)
Leproplaca chrysodeta	I (3)
Diploicia canescens	I (1)
Caloplaca citrina agg.	I (2)
Verrucaria spp.	I (2)
Lecanora agardhiana	I (2)
Lecania inundata	I (2)
Catillaria lenticularis	I (1)
Lepraria lesdainii	I (1)
Verrucaria baldensis	I (1)
Rock	V (5-8)
Slope (degrees)	93 (75-115)
Aspect (degrees)	
Shade	None to slight (to moderate)
Run off	None to slight
Drainage	Good
Rain shelter	Slight to strong
Altitude (m)	
Number of samples	8

3.4.3 SL 3 Botryolepraria lesdainii-Leproplaca chrysodeta community (Table 64)

Synonyms

Leproplacetum chrysodetae James et al 1977 p.p. (James et al, 1977).

Constant species

Botryolepraria lesdainii and Leproplaca chrysodeta.

Description and ecology

A community dominated by two sterile lichen species of humid calcareous overhangs. *Botryolepraria lesdainii* forms green, soft, spongy thalli, and *Leproplaca chrysodeta* forms dull orange powdery colonies. The narrow-leaved pleurocarpous moss *Rhynchostegiella tenella* is frequent.

The community develops in recesses, typically at the base of cliffs and outcrops of limestone and calcareous siliceous rocks, which are rain-sheltered and often strongly shaded, but which are more or less humid. *L. chrysodeta* is apparently less confined to humid microhabitats than *B. lesdainii*, and dominates some of the more exposed stands. The community is more frequent in areas of drier climate, and was recorded during the survey from Cadair Idris, Berwyn, Derbyshire Dales and Ingleborough, but not from the more northerly limestone sites. The community is widespread in Britain, and occurs on shaded walls as well as natural rock.

Conservation interest

No uncommon species were recorded.

Coverage and integrity

This is a reasonably well-characterised community.

Table 64: Floristic data for SL 3 Botryolepraria lesdainii-Leproplaca chrysodeta community

Species/Environmental factor	Constancy class (min-max cover)/ Environmental data
Botryolepraria lesdainii	V (1-8)
Leproplaca chrysodeta	IV (1-8)
Rhynchostegiella tenella	III (2-5)
Porina linearis	II (2-4)
Thamnobryum alopecurum	II (1-4)
Eurhynchium hians	I (7)
Eucladium verticillatum	I (5)
Neckera crispa	I (4-5)
Didymodon insulanus	I (4)
Verrucaria baldensis	I (4)
Caloplaca citrina (s.s.)	I (3)
Caloplaca citrina agg.	I (3)
Diplotomma alboatrum	I (3)
Caloplaca flavescens	I (2-4)
Lepraria eburnea	I (2-4)
Collema auriforme	I (2)
Lecanora albescens	I (2)
Lepraria lobificans	I (2)
Lepraria diffusa	I (2)
Pohlia cruda	I (2)
Protoblastenia rupestris	I (2)

Verrucariaceae indet. spp.	I (2)
Lepraria nivalis	I (1-4)
Acrocordia conoidea	I (1-3)
Belonia nidarosiensis	I (1-2)
Neckera complanata	I (1-2)
Verrucaria nigrescens	I (1-2)
Heterocladium heteropterum	I (1)
Isothecium myosuroides	I (1)
Lecania inundata	I (1)
Plagiochila porelloides	I (1)
Rock	V (4-7)
Soil	I (4)
Asplenium trichomanes	I (4)
Trichomanes speciosum (gametophyte)	I (1)
Urtica dioica	I (1)
Slope (degrees)	80 (45-100)
Shade	(Slight to) moderate to strong
Run off	None to slight
Drainage	Moderate to good
Rain shelter	Moderate to strong
Altitude (m)	To 590
Number of samples	10

3.4.4 SL 4 Lepraria nivalis community (Table 65)

Synonyms

Leproplacetum chrysodetae James et al 1977 p.p. (James et al, 1977).

Constant species

Lepraria nivalis.

Description and ecology

A community dominated by the white, soft, sterile thalli of *Lepraria nivalis* on rain-sheltered calcareous rock faces. The bright yellow *Leproplaca xantholyta* is sometimes conspicuous, and may occur without *Lepraria nivalis*. Bryophytes are very scarce, the lichens occurring directly on rock.

The community develops on steep or overhanging faces on cliffs and outcrops of limestone and on calcareous siliceous rock where there is some shelter from rain. It avoids exposed and drought-prone microhabitats, occurring under the shelter of trees or on more or less north-facing outcrops. As rain-shelter becomes less, stands can grade rapidly into bryophyte-dominated communities.

Conservation interest

No uncommon species were recorded.

Coverage and integrity

This community is distinguished by the abundance of a single species, while associated species can vary greatly between stands. However, the recognition of this community seems to be justified.

Table 65: Floristic data for SL 4 *Lepraria nivalis* community

Species/Environmental factor	Constancy class (min-max cover)/ Environmental data
Lepraria nivalis	V (4-8)
Porina linearis	III (2-5)
Belonia nidarosiensis	II (2-5)
Leproplaca chrysodeta	II (1-5)
Gyalecta jenensis	II (1-5)
Clauzadea monticola	I (5)
Verrucaria calciseda	I (5)
Verrucaria viridula	I (5)
Leproplaca xantholyta	I (4-7)
Clauzadea immersa	I (4)
Pink unknown lichen	I (4)
Trichostomum brachydontium	I (4)
Ctenidium molluscum	I (3)
Lepraria lesdainii	I (2-4)
Frullania tamarisci	I (2)
Gymnostomum aeruginosum	I (2)
Haematomma ochroleucum	I (2)
Neckera crispa	I (2)
Opegrapha gyrocarpa	I (2)
Opegrapha spp. indet.	I (2)
Orthothecium intricatum	I (2)
Rhynchostegiella tenella	I (2)
Solenopsora candicans	I (2)
Verrucaria fuscella/polysticta	I (2)
Verrucaria baldensis	I (1-5)
Verrucaria nigrescens	I (1-4)
Caloplaca citrina agg.	I (1-4)
Caloplaca flavescens	I (1-3)
Acrocordia conoidea	I (1-2)
Rock	V (5-8)
Geranium robertianum	I (1)
Slope (degrees)	96 (75-130)
Aspect (degrees)	
Shade	None to moderate

Run off	None to slight
Drainage	Good
Rain-shelter	Slight to moderate
Altitude (m)	75-470
Number of samples	16

3.4.5 SL 5 Aspicilia calcarea-Caloplaca citrina agg. community (Table 66)

Synonyms

Caloplacetum heppianae DR. p.p. (James et al, 1977).

Constant species

Aspicilia calcarea and Caloplaca citrina agg.

Description and ecology

A community dominated by the white crustose lichen *Aspicilia calcarea* occurring on limestone near the crests of outcrops and on boulders. This species is abundant on sunny, exposed, slightly nutrient-enriched limestone, where it can form extensive and conspicuous white colonies which exclude most other species. Although it can occur on more or less level surfaces, it disappears in poorly drained hollows. It is often associated with mild nutrient enrichment from bird perches.

Conservation interest

No scarce species were recorded.

Differentiation from other communities

This community is very close to SL 6, which differs in the absence or lower cover of *Aspicilia calcarea* (Domin <7).

Coverage and integrity

This community is based on the abundance of a single species, but since this species is commonly dominant, it seems to merit recognition.

Table 66: Floristic data for SL 5 Aspicilia calcarea-Caloplaca citrina agg. community

Species/Environmental factor	Constancy class (min-max cover)/ Environmental data
Aspicilia calcarea	V (7-9)
Caloplaca citrina agg.	V (1-4)
Caloplaca aurantia	III (2-5)
Lecanora albescens	III (1-3)

Caloplaca flavescens	III (1-2)
Verrucaria calciseda	II (5-6)
Physcia adscendens	II (4-5)
Verrucaria nigrescens	II (1-4)
Lecanora dispersa	II (1-4)
Verrucaria caerulea	II (1-3)
Collema fuscovirens	II (1)
Grimmia pulvinata	II (1)
Tortula muralis	II (1)
Dirina massiliensis f. sorediata	I (5)
Verrucaria baldensis	I (4)
Syntrichia intermedia	I (4)
Čaloplaca saxicola	I (4)
Xanthoria parietina	I (4)
Caloplaca holocarpa	I (3)
Clauzadea immersa	I (3)
Lecania erysibe	I (3)
Thelidium decipiens	I (2)
Agonimia tristicula	I (1)
Xanthoria calcicola	I (1)
Thelidium papulare	I (1)
Bryum capillare	I (1)
Hypnum lacunosum var. lacunosum	I (1)
Rock	V (2-5)
Asplenium ruta-muraria	I (1)
Slope (degrees)	45 (0-90)
Aspect (degrees)	
Shade	None
Run off	None to slight
Drainage	Moderate to good
Rain shelter	None
Altitude (m)	300-430
Number of samples	9

3.4.6 SL 6 Aspicilia calcarea-Caloplaca flavescens community (Table 67)

Synonyms

Caloplacetum heppianae DR. p.p. (James et al, 1977).

Constant species

Aspicilia calcarea, Caloplaca citrina agg., C. flavescens, Lecanora albescens and Verrucaria nigrescens.

Description and ecology

Crustose lichens dominate this community on well-lit exposed limestone. Stands are often colourful, with yellow *Caloplaca aurantia*, *C. citrina* agg., *C. flavescens*, and white *Aspicilia*

calcarea and Lecanora albescens. The pyrenocarpous lichens Verrucaria baldensis and V. nigescens are frequent and constant respectively. Foliose lichens and bryophytes are scarce or absent. Caloplaca cirrochroa was present on some steep faces.

The community is developed on well-lit surfaces which are typically not or slightly rain-sheltered and which receive little or no run-off, on cliffs, boulders and low rocks level with the ground. With slightly increased rain shelter it can grade into SL 1. Stands are probably often slightly nutrient-enriched from bird perching or from slight flushing. The community is common in warm southerly sites, and was recorded from Wales (Berwyn) and northern England (Derbyshire Dales, Ingleborough and North Pennines) but not from the limestone sites in Scotland (Strath and Inchnadamph).

Conservation interest

Nationally Rare species recorded in this community include *Verrucaria calciseda* (an underrecorded species); Nationally Scarce species include *Caloplaca ochracea*, *Collema multipartitum*, *Polyblastia albida*, *P. deminuta* and *Staurothele caesia*.

Differentiation from other communities

SL 2 is close, differing in the dominance of *Dirina*, and defined as *Dirina* being of higher cover than *Caloplaca saxicola* where both species occur in a sample. SL 11 is also closely related, but differs in the absence or scarcity of *Aspicilia calcarea*, *Caloplaca aurantia* and *C. flavescens*; in addition *Caloplaca citrina* agg., *Lecanora albescens* and *Verrucaria calciseda* are preferential for SL 6. Although *C. flavescens* is preferential for SL 6, it is a tolerant species which can sometimes occur in unexpected places, for instance in shaded overhangs, where it is associated with other communities.

Coverage and integrity

This community is fairly well covered by samples and is a somewhat variable community.

Table 67: Floristic data for SL 6 Aspicilia calcarea-Caloplaca flavescens community

Species/Environmental factor	Constancy class (min-max cover)/ Environmental data
Caloplaca citrina agg.	V (1-5)
Verrucaria nigrescens	V (1-5)
Aspicilia calcarea	IV (2-6)
Caloplaca flavescens	IV (1-7)
Lecanora albescens	IV (1-6)
Caloplaca aurantia	III (1-7)
Verrucaria baldensis	III (1-6)
Staurothele caesia	II (2-6)
Thelidium decipiens	II (1-5)
Catillaria lenticularis	II (1-4)
Lecanora dispersa	II (1-3)
Verrucaria calciseda	I (4-5)

Caloplaca cirrochroa	I (4)
Belonia nidarosiensis	I (4)
Polyblastia deminuta	I (4)
Verrucaria spp. indet.	I (4)
Physcia adscendens	I (3-4)
Homalothecium sericeum	I (3)
Xanthoria calcicola	I (3)
Candelariella aurella	I (3)
Acrocordia conoidea	I (2-5)
Phaeophyscia orbicularis	I (2-5)
Aspicilia contorta subsp. hoffmanniana	I (2-4)
Lecidella stigmataea	I (2-4)
Protoblastenia rupestris	I (2-4)
Lecanora crenulata	I (2-3)
	I (2-3)
Verrucaria fuscella/polysticta	, ,
Aspicilia contorta subsp. contorta	I (2)
Verrucaria caerulea	I (2)
Lecania erysibe	I (2)
Grimmia pulvinata Tortula muralis	I (2)
	I (2)
Thelidium papulare	I (2)
Caloplaca flavovirescens	I (2)
Caloplaca lactea	I (2)
Collema crispum	I (2)
Collema multipartitum	I (2)
Placynthium garovaglii	I (2)
Psora lurida	I (2)
Sarcogyne regularis	I (2)
Schistidium crassipilum	I (2)
Caloplaca holocarpa	I (1-5)
Porina linearis	I (1-5)
Clauzadea immersa	I (1-4)
Solenopsora candicans	I (1-4)
Caloplaca ochracea	I (1-4)
Collema fuscovirens	I (1-3)
Diplotomma alboatrum	I (1-3)
Agonimia tristicula	I (1-2)
Syntrichia intermedia	I (1-2)
Lecanora flotowiana	I (1-2)
Orthotrichum anomalum	I (1-2)
Polyblastia albida	I (1-2)
Verrucaria hochstetteri	I (1-2)
Caloplaca saxicola	I (1-2)
Hymenelia prevostii	I (1-2)
Lecanora agardhiana	I (1-2)
Protoblastenia cyclospora	I (1-2)
Staurothele rupifraga	<u>I (1)</u>
Xanthoria parietina	I (1)

Bryum capillare	I (1)
Arthonia lapidicola	I(1)
Caloplaca alociza	I(1)
Candelariella medians	I (1)
Collema auriforme	I (1)
Dermatocarpon miniatum	I (1)
Gyalecta jenensis	I (1)
Indet. lichen crusts	I (1)
Leptogium gelatinosum	I (1)
Leptogium turgidum	I (1)
Placynthium nigrum	I (1)
Porella platyphylla	I (1)
Protoblastenia calva	I (1)
Trichostomum crispulum	I (1)
Verrucaria pinguicula	I (1)
Verrucaria viridula	I (1)
Rock	V (3-8)
Asplenium ruta-muraria	I (1-2)
Sedum acre	I (2)
Festuca ovina	I (1)
Koeleria macrantha	I (1)
Thymus praecox	I (1)
Slope (degrees)	55 (0-130)
Aspect (degrees)	
Shade	None (to slight)
Run off	None to slight (to moderate)
Drainage	(Poor to) moderate to good
Rain shelter	None to slight
Altitude (m)	230-470
Number of samples	30

3.4.7 SL 7 Caloplaca citrina community (Table 68)

Synonyms

None are known.

Constant species

Caloplaca citrina.

Description and ecology

A community dominated by the crustose lichen *Caloplaca citrina*. This forms conspicuous yellow stands in rain-sheltered and somewhat shaded limestone overhangs. The taxon involved is *C. citrina sensu stricto*. The community was rare in the sites studied, but is probably frequent in some lowland areas, including on walls.

Conservation interest

The typical species of this community are widespread.

Differentiation from other communities

The community is distinguished by the dominance of Caloplaca citrina sensu stricto.

Coverage and integrity

Distinguished only by the abundance of a single species; the two available samples have no other species in common.

 Table 68: Floristic data for SL 7 Caloplaca citrina community

Species/Environmental factor	Sample number with cover values for species and rock/Environmental da		
	73	67	
Caloplaca citrina (s.s.)	5	7	
Indet. lichen crust with Trentepohlia		5	
Lecanora albescens	3		
Diplotomma alboatra	2		
Tortula muralis	2		
Didymodon sinuosus		1	
Eurhynchium crassinervium		1	
Homalothecium sericeum		1	
Lecania sp.		1	
Amblystegium serpens		1	
Rock	8	5	
Cardamine hirsuta	1		
Slope (degrees)	80	20	
Aspect (degrees)	250	140	
Shade	Slight	Slight-moderate	
Run off	None	Slight	
Drainage	Good	Poor-moderate	
Rain shelter		Moderate-strong	
Altitude (m)			
Vice-county	57 108		
Quadrat size (cm)	25 x 25 25 x 25		
Grid ref.	43/1737.7383	29/2525.2208	
Date	11 Apr 2002	16 May 2004	
SAC/site code	DD	INCH	

3.4.8 SL 8 Syntrichia intermedia-Homalothecium sericeum community (Table 69)

Synonyms

None are known.

Constant species

Caloplaca dichroa/flavocitrina, Collema fuscovirens, Homalothecium sericeum, Lecanora albescens and Syntrichia intermedia.

Description and ecology

A community dominated by the large acrocarpous moss *Syntrichia intermedia*. This species forms conspicuous cushions on well-lit limestone cliffs and boulders, often where narrow cracks in the rock supply additional moisture to the stand (although the species does not occur within cracks). There is often enough moisture for vascular plants to occur, and *Sedum acre* is constant. Although this is essentially a bryophyte community, many lichens typical of SL 6 occur between the moss cushions. The hepatic *Porella platyphylla* occurs in some stands. With slightly moister conditions the community can give way to stands of the moss *Homalothecium sericeum* (SL 17).

Conservation interest

The typical species of this community are widespread.

Coverage and integrity

This is a narrowly defined community, but seems to represent one recognisable community intermediate between lichen- and bryophyte dominance.

Table 69: Floristic data for SL 8 Syntrichia intermedia-Homalothecium sericeum community

Species/Environmental factor	Constancy class (min-max cover)/ Environmental data		
Syntrichia intermedia	V (5-8)		
Lecanora albescens	V (1-2)		
Caloplaca dichroa/flavocitrina	IV (2-3)		
Homalothecium sericeum	IV (1-5)		
Collema fuscovirens	IV (1-2)		
Aspicilia calcarea	III (4)		
Verrucaria calciseda	III (2-4)		
Verrucaria nigrescens	III (2-4)		
Caloplaca flavescens	III (2-3)		
Verrucaria fuscella/polysticta	III (1-2)		
Acrocordia conoidea	II (4-5)		
Porella platyphylla	II (4-5)		
Caloplaca aurantia	II (4)		
Verrucaria baldensis	II (2-5)		

Catillaria lenticularis	II (2)
Agonimia tristicula	II (2)
Caloplaca lactea	II (1-2)
Rinodina bischoffii	II (1-2)
Porina linearis	II (1)
	I (1)
Leptogium gelatinosum	
Aspicilia contorta subsp. hoffmanniana	I (4)
Caloplaca ochracea	I (4)
Schistidium crassipilum	I (4)
Clauzadea immersa	I (3)
Diplotomma alboatrum	I (2)
Hypnum lacunosum var. lacunosum	I (2)
Lecania erysibe	I (2)
Orthotrichum anomalum	I (2)
Orthotrichum cupulatum	I (2)
Protoblastenia incrustans	I (2)
Thelidium decipiens	I (2)
Toninia sedifolia	I (2)
Verrucaria caerulea	I (2)
Dermatocarpon miniatum	I (1)
Grimmia pulvinata	I (1)
Hymenelia prevostii	I (1)
Nostoc spp.	I (1)
Protoblastenia calva	I (1)
Protoblastenia rupestris	I (1)
Rhynchostegiella tenella	I (1)
Thelidium papulare	I (1)
Tortella tortuosa	I (1)
Weissia controversa	I(1)
Rock	V (3-7)
Sedum acre	IV (1-5)
Geranium robertianum	III (1-4)
Cardamine hirsuta	II (2-3)
Festuca ovina	I (4)
Campanula rotundifolia	I (4)
Poa pratensis agg.	I (3)
Agrostis capillaris	I (2)
Festuca rubra	I (2)
Leucanthemum vulgare	I (1)
Helianthemum nummularium	I (1)
Slope (degrees)	74 (50-90)
Aspect (degrees)	17 (30-70)
Shade	None
Run off	(None to) slight
Drainage	(Moderate to) good
Rain-shelter	None
Altitude (m)	350-400
Number of samples	5

3.4.9 SL 9 Phaeophyscia orbicularis-Xanthoria parietina community (Table 70)

Synonyms

Physcietum caesiae Mot. (James et al, 1977).

Constant species

Caloplaca citrina agg., Collema fuscovirens and Lecanora albescens.

Description and ecology

This a lichen-dominated community of limestone rocks enriched by bird perching. The constant species of this community are widespread species found in several other communities, but the grey foliose lichens *Phaeophyscia orbicularis* and *Physcia adscendens* and the yellow foliose *Xanthoria parietina* are frequent and characteristic. Other species which are favoured by nutrient-enrichment, and which can be abundant in individual samples are *Caloplaca chlorina*, *C. flavovirescens*, *Candelariella medians* and *Physcia caesia*.

Stands were recorded on or near the tops of limestone rocks and boulders up to 1.8 m high; most stands showed some manuring by small perching birds, but one stand was on a cairn used by a buzzard. The community was present but rare at most of the limestone sites, perhaps reflecting generally low nutrient levels (possibly due in part to an absence of intensive agriculture nearby, or to low stocking levels), so that bird dung was the only significant source of the nutrients necessary to sustain this community. Similar stands are frequent in lowland Britain on limestone and concrete structures.

Conservation interest

The typical species of this community are widespread.

Differentiation from other communities

This community is distinguished by the presence of a number of lichens known to be associated with high nutrient-levels, such as species of *Physcia*, *Physconia* and *Xanthoria*.

Coverage and integrity

More samples are necessary to understand the variation in this community, and to relate it to similar lowland communities.

 Table 70: Floristic data for SL 9 Phaeophyscia orbicularis-Xanthoria parietina community

Species/Environmental factor	Constancy class (min-max cover)/ Environmental data
Lecanora albescens	IV (1-4)
Caloplaca citrina agg.	IV (1-5)
Collema fuscovirens	IV (1-4)
Verrucaria nigrescens	III (1-5)

Physcia adscendens	III (2)
Xanthoria parietina	III (5-7)
Phaeophyscia orbicularis	III (3-7)
Catillaria lenticularis	III (2-3)
	` /
Verrucaria baldensis	II (4-5)
Aspicilia calcarea	II (4-5)
Caloplaca holocarpa	II (2-4)
Leptogium gelatinosum	II (1-4)
Candelariella aurella	II (1-2)
Lecanora dispersa	II (1-2)
Homalothecium sericeum	II (4-5)
Verrucaria pinguicula	II (2-4)
Syntrichia intermedia	II (1-4)
Verrucaria caerulea	II (2)
Protoblastenia rupestris	II (1-2)
Diplotomma venustum	II (1)
Caloplaca chlorina	I (7)
Caloplaca flavovirescens	I (7)
Candelariella medians	I (7)
Physcia caesia	I (6)
Verrucaria calciseda	I (5)
Collema cristatum	I (4)
Aspicilia contorta subsp. hoffmanniana	I (4)
Grimmia pulvinata	I (4)
Lecania erysibe	I (4)
Protoblastenia calva	I (4)
Tortella tortuosa	I (4)
Tortula muralis	I (4)
Bryum capillare	I (2)
Ctenidium molluscum	I (2)
Schistidium robustum	I (2)
Agonimia tristicula	I (2)
Aspicilia contorta subsp. contorta	I (2)
Hymenelia epulotica	I (2)
Hymenelia prevostii	I (2)
Lecanora gangaleoides	I (2)
Orthotrichum anomalum	I (2)
Schistidium crassipilum	I (2)
Caloplaca lactea	I (1)
Collema auriforme	I (1)
Lecanora xanthostoma	I (1)
Orthotrichum cupulatum	I (1)
Placynthium nigrum	I (1)
Verrucaria fuscella/polysticta	I (1)
Rock	V (4-7)
Slope (degrees)	10-50
Aspect (degrees)	10.50
Shade	None
Shauc	NOHE

Run off	None
Drainage	(Poor to) moderate to good
Rain shelter	None
Altitude (m)	90-440
Number of samples	9

3.4.10 SL 10 Caloplaca decipiens-Xanthoria calcicola community (Table 71)

Synonyms

Physcietum caesiae Mot. p.p. (James et al, 1977).

Constant species

Only one sample is available.

Description and ecology

This is a very provisional community for a single sample dominated by the bright orange lichens *Caloplaca decipiens* and *Xanthoria calcicola*. The stand occurred on vertical limestone at the foot of a cliff, in a sheep lie area, enriched by sheep dung. No similar stands were seen during the survey. It is unlikely to be frequent in upland areas.

Conservation interest

No uncommon species were present.

Differentiation from other communities

SL 10 lacks the species of *Physcia* and *Phaeophyscia* found in SL 9. SL 9 also contains species of *Caloplaca* and *Xanthoria* and occurs in nutrient-enriched places, but differs from SL 10 in the absence of *C. decipiens* and *X. calcicola*.

Coverage and integrity

Only one sample is available. This is distinguished from SL 9 as it not only contains species not recorded in SL 10, but also occurred on vertical rocks rather than on the apex of bird perching sites, but many more samples are necessary to decide if SL 10 is sustainable.

Table 71: Floristic data for SL 10 Caloplaca decipiens-Xanthoria calcicola community

Species/Environmental factor	Sample number with cover values for species and rock/ Environmental data		
	3		
Caloplaca decipiens	6		
Xanthoria calcicola	5		
Lecanora albescens	4		
Collema auriforme	1		

Caloplaca flavescens	1
Lepraria lesdainii	1
Syntrichia intermedia	1
Rock	5
Slope (degrees)	90
Aspect (degrees)	210
Shade	Slight
Run off	None-slight
Drainage	Good
Surface	Even
Rain shelter	Slight
Altitude (m)	c. 350
Quadrat size (cm)	50 x 50
Vice-county	50
Grid ref.	33/2194.4480
Date	10 Mar 2003
SAC/site code	BE
Number of samples	1

3.4.11 SL 11 Protoblastenia rupestris-Verrucaria baldensis community (Table 72)

Synonyms

Caloplacetum heppianae DR. p.p. (James et al, 1977), Placynthietum nigri Klem. (James et al, 1977).

Constant species

Protoblastenia rupestris.

Description and ecology

A variable community dominated by crustose lichens on well-lit exposed limestone, including limestone pavement. Overall *Protoblastenia rupestris* is the only constant species, but *Catillaria lenticularis* and the pyrenocarpous lichens *Verrucaria baldensis* and *V. nigrescens* are frequent. *Caloplaca citrina* agg. is occasional, but other yellow species of *Caloplaca* are rare or absent. Macrolichens and bryophytes are scarce or absent.

Stands are developed on rock faces, boulders, and on fine scree, typically where well-lit and with little or no rain-shelter. The community is very variable, and the frequent species occur in many combinations, so that there is little overall pattern and the community is difficult to divide, even though pairs of samples can be found which have few or no species in common. Some stands clearly experience damper conditions than others, where there is some flushing or poor drainage, but it does not seem possible to divide the community into damp and dry sub-communities. Some poorly defined groups suggested by TWINSPAN analysis are presented as provisional sub-communities:

SL 11a: The lichens *Collema fuscovirens* and *Placynthium nigrum* are constant; frequent species include *Farnoldia jurana*. Stands are often rather dark in colour and are damp from poor drainage or flushing.

SL 11b: The pyrenocarpous lichens *Polyblastia albida* and *Thelidium incavatum* are constant; these species also appear to favour damp microhabitats.

SL 11c: The lichen *Clauzadea immersa* is constant; *Porina linearis* is frequent and *Protoblastenia cyclospora* is occasional; the last two species are preferential for this subcommunity. Stands often occur on well-drained and rather steep faces.

SL 11d: This is the very variable sub-community similar to SL 12. Species which sometimes become dominant or conspicuous include *Placynthium subradiatum* and *Solenopsora candicans*. Where cracks provide extra moisture the squamulose species *Catapyrenium rufescens*, *Squamarina cartilaginea* or *Toninia sedifolia* can enter. Fine scree, where it is sufficiently stable for lichen growth, has a usually sparse lichen cover with *Collema fuscovirens*, *Protoblastenia rupestris* and *Verrucaria nigrescens* as constant species, and *Hymenelia prevostii*, *Polyblastia albida*, *Thelidium decipiens* and *Verrucaria baldensis* are frequent. Species which are preferential for fine scree compared to other types of rock include the small cyanophilic lichens *Lemmopsis arnoldiana*, *Leptogium massiliense* and *L. turgidum* (all scarce, or occasional).

Conservation interest

A number of uncommon species occur, including *Staurothele bacilligera* (Near Threatened), *Leptogium massiliense* and *Protoblastenia cyclospora* (Nationally Rare) and *Farnoldia jurana* (Nationally Scarce).

Coverage and integrity

A large number of samples were available, but the community is still very variable and difficult to subdivide. The sub-communities are very provisional and indicate only a small part of the variation in this community.

Table 72: Floristic data for SL 11 Protoblastenia rupestris-Verrucaria baldensis community

Species /Environmental factor	Constancy class (min-max cover) for sub-communities and community/Environmental data				
	Sub- community SL 11a	Sub- community SL 11b	Sub- community SL 11c	Sub- community SL 11d	Community SL 11
Protoblastenia rupestris	III (1-4)	II (1-4)	III (1-4)	IV (1-6)	IV (1-6)
Placynthium nigrum	IV (4-7)	II (1-3)	II (1-3)	II (1-4)	II (1-7)
Hymenelia prevostii	IV (1-5)	I (4)	III (1-5)	II (1-6)	II (1-6)
Collema fuscovirens	IV (1-4)	II (1-2)	II (1-2)	II (1-5)	II (1-5)
Farnoldia jurana	III (2-6)	I (3)	I (1)	I (1-5)	I (1-6)
Thelidium incavatum	I (1-2)	IV (5-7)	I (1)	I (1-4)	I (1-7)
Polyblastia albida	II (1-7)	IV (1-5)	I (1-4)	I (1-4)	I (1-7)
Clauzadea immersa	I (2-5)		V (2-7)	I (1-2)	II (1-7)
Porina linearis	I (5)	I (5)	III (1-6)	II (1-5)	II (1-6)
Protoblastenia cyclospora			II (2-5)	I (1-3)	I (1-5)
Verrucaria baldensis	III (1-5)	I (3)	IV (2-7)	III (1-7)	III (1-7)
Verrucaria nigrescens	III (2-5)	II (2-4)	IV (1-5)	IV (1-6)	III (1-6)
Catillaria lenticularis	II (1-2)	I (2)	III (1-2)	III (1-6)	III (1-6)
Caloplaca citrina agg.	II (1-2)		II (1-2)	III (1-7)	II (1-7)
Thelidium decipiens	I (1-5)	I (2)	I (2-5)	II (1-7)	II (1-7)
Verrucaria caerulea		I (4)	I (2-5)	II (1-6)	II (1-6)
Protoblastenia calva	II (1-3)	II (1-4)	III (1-5)	II (1-6)	II (1-6)
Rhizocarpon umbilicatum				I (5)	I (5)
Hymenostylium insigne		I (5)			I (5)
Staurothele bacilligera				I (4)	I (4)
Rhytidium rugosum				I (3)	I (3)
Verrucaria calciseda			I (2)	I (2-6)	I (2-6)
Aspicilia contorta subsp. contorta	I (4)			I (2-5)	I (2-5)

Collema callopismum			I (3)	I (2-5)	I (2-5)
Toninia sedifolia			I (2)	I (2-5)	I (2-5)
Rhizocarpon petraeum				I (2-5)	I (2-5)
Collema cristatum			I (4)	I (2-4)	I (2-4)
Placynthium garovaglii			I (2-4)		I (2-4)
Leptogium massiliense				I (2-3)	I (2-3)
Lecanora flotowiana			I (2)	I (2)	I (2)
Leptogium teretiusculum				I (2)	I (2)
Arthopyrenia saxicola				I (2)	I (2)
Caloplaca cirrochroa				I (2)	I (2)
Collema crispum				I (2)	I (2)
cyanobacteria				I (2)	I (2)
Distichium capillaceum				I (2)	I (2)
Homalothecium lutescens				I (2)	I (2)
Lecanora agardhiana				I (2)	I (2)
Leproplaca xantholyta				I (2)	I (2)
Opegrapha rassalensis				I (2)	I (2)
Polyblastia melaspora				I (2)	I (2)
Porella platyphylla				I (2)	I (2)
Rinodina immersa				I (2)	I (2)
Lepraria lesdainii			I (2)		I (2)
Orthothecium rufescens		I (2)			I (2)
Scapania undulata		I (2)			I (2)
Scytonema spp.		I (2)			I (2)
Didymodon vinealis	I (2)				I (2)
Mnium marginatum	I (2)				I (2)
Tortula muralis			I (1)	I (1-8)	I (1-8)
Verrucaria pinguicula	I (5)	I (1)	I (5-6)	I (1-7)	I (1-7)
Verrucaria hochstetteri	II (1-4)		I (2)	I (1-6)	I (1-6)
Staurothele caesia	I (1)		II (1-4)	I (2-6)	I (1-6)
Staurothele hymenogonia				I (1-6)	I (1-6)

Aspicilia calcarea	I (4)		I (2-4)	I (1-5)	I (1-5)
Clauzadea monticola	I (1)		I (2)	I (1-5)	I (1-5)
Protoblastenia incrustans	I (1)	II (2-4)	III (1-5)	I (1-4)	I (1-5)
Verrucaria dufourii/pinguicula	I (2)	, ,	II (2-4)	I (1-5)	I (1-5)
Placynthium subradiatum	II (1)	II (2-4)	I (1-2)	I (1-5)	I (1-5)
Acrocordia conoidea		, ,	I (1-4)	I (1-5)	I (1-5)
Ctenidium molluscum	I(1)	II (1-2)	I (2)	I (1-5)	I (1-5)
Polyblastia deminuta	I (4-5)	II (1-4)	II (1-5)	I (1-4)	I (1-5)
Staurothele rupifraga	I (1-4)	II (1-2)	I (1-4)	I (1-5)	I (1-5)
Caloplaca ochracea	I (1)	, ,	I (1-4)	I (1-5)	I (1-5)
Solenopsora candicans	· ,		, ,	I (1-5)	I (1-5)
Gyalecta jenensis	II (2-5)	II (1-2)	I (1-2)	I (1-2)	I (1-5)
Squamarina cartilaginea	, ,	, ,	I (1-5)	I (1-5)	I (1-5)
Verrucaria macrostoma	II (1-5)			I (1-4)	I (1-5)
Lecanora albescens	I (2)		I (3)	II (1-4)	I (1-4)
Tortella tortuosa	I (1)		II (1-4)	I (1-4)	I (1-4)
Schistidium crassipilum	I (2)		I (1)	I (1-4)	I (1-4)
Aspcilia contorta subsp.		I (4)	I (2)	I (1-4)	I (1-4)
hoffmanniana					
Caloplaca flavescens			I (2)	I (1-4)	I (1-4)
Fissidens dubius	II (1-2)	I (1)	I (1-4)	I (1-4)	I (1-4)
Hymenelia epulotica	II (1-2)	II (1-2)	I (1-2)	I (1-4)	I (1-4)
Caloplaca aurantia				I (1-4)	I (1-4)
Staurothele guestphalica		I (2)	I (2-4)	I (1-3)	I (1-4)
Orthotrichum anomalum			I (1)	I (1-4)	I (1-4)
Verrucaria viridula		I (1)		I (1-4)	I (1-4)
Didymodon rigidulus	I (2)		I (1)	I (1-4)	I (1-4)
Lecidella stigmataea	I (1)		I (1)	I (1-4)	I (1-4)
Psora lurida	I (2)		I (4)	I (1-2)	I (1-4)
Collema multipartitum				I (1-4)	I (1-4)
Thelidium papulare				I (1-4)	I (1-4)

Scapania aspera	II (1-2)		I (3)	I (2-4)	I (1-4)
Thelidium impressum				I (1-4)	I (1-4)
Trichostomum crispulum	I (1-3)		I (1-4)	I (4)	I (1-4)
Catapyrenium rufescens	I (4)	I (1)	I (1)		I (1-4)
Leptogium schraderi	I (1-4)		I (1)		I (1-4)
Agonimia tristicula	I (1)		II (1-2)	I (1-3)	I (1-3)
Leptogium gelatinosum			I (1-3)	I (1-2)	I (1-3)
Verrucaria fuscella/polysticta			I (1)	I (1-3)	I (1-3)
Acarospora cervina	II (2)		I (1-2)	I (1-3)	I (1-3)
Petractis clausa	I (2)		I (1-3)	I (1-2)	I (1-3)
Neckera crispa	I (2-3)		I (1-2)	I (1-3)	I (1-3)
Caloplaca lacteal				I (1-3)	I (1-3)
Lepraria nivalis			I (1-3)	I (1)	I (1-3)
Clauzadea metzleri	I (1)		I (1)	I (1-2)	I (1-2)
Toninia verrucarioides	II (1-2)			I (1-2)	I (1-2)
Homalothecium sericeum		I (1)	I (1-2)	I (1-2)	I (1-2)
Hypnum lacunosum var. lacunosum			I (1)	I (1-2)	I (1-2)
Leptogium turgidum	I (1)			I (1-2)	I (1-2)
Caloplaca holocarpa				I (1-2)	I (1-2)
Lecanora dispersa	I (1)			I (1-2)	I (1-2)
Physcia adscendens				I (1-2)	I (1-2)
Syntrichia intermedia			I (1-2)	I (1-2)	I (1-2)
Polyblastia cupularis			I (2)	I (1-2)	I (1-2)
Dermatocarpon miniatum				I (1-2)	I (1-2)
Diplotomma alboatrum				I (1-2)	I (1-2)
Lecanora crenulata				I (1-2)	I (1-2)
Toninia aromatica				I (1-2)	I (1-2)
Pink unknown lichen	I (1-2)			I (2)	I (1-2)
Encalypta streptocarpa			II (1-2)	I (1-2)	I (1-2)
Ditrichum gracile	I (1)		I (2)	I (1-2)	I (1-2)
Leptogium plicatile			I (2)	I (1-2)	I (1-2)

Verrucaria muralis		I (1)		I (1-2)	I (1-2)
Rinodina bischoffii	I (1)			I (1-2)	I (1-2)
Caloplaca alociza				I (1-2)	I (1-2)
Bryum capillare	I (1-2)		I (2)	I (1)	I (1-2)
Cladonia pocillum			I (1)	I (2)	I (1-2)
Collema tenax			I (1)	I (2)	I (1-2)
Collema auriforme			I (2)	I (1)	I (1-2)
Trichostomum brachydontium			I (2)	I (1)	I (1-2)
Pseudoleskeella catenulata var.	I (2)	I (1)			I (1-2)
catenulata					
Orthotrichum cupulatum	I (1)		I (1)	I (1)	I (1)
Lemmopsis arnoldiana	I (1)			I (1)	I (1)
Neckera complanata				I (1)	I (1)
Opegrapha saxatilis				I (1)	I (1)
Scleropodium purum				I (1)	I (1)
Bryoerythrophyllum recurvirostrum			I (1)	I (1)	I (1)
Collema tenax var. ceranoides			I (1)	I (1)	I (1)
Opegrapha dolomitica	I (1)	I (1)		I (1)	I (1)
Pyrenocollema caesium		I (1)		I (1)	I (1)
Barbula unguiculata				I (1)	I (1)
Belonia nidarosiensis				I (1)	I (1)
Calliergonella cuspidata				I (1)	I (1)
Campylium chrysophyllum				I (1)	I (1)
Cladonia furcata				I (1)	I (1)
Collema polycarpon				I (1)	I (1)
Didymodon sinuosus				I (1)	I (1)
Eurhynchium crassinervium				I (1)	I (1)
Grimmia pulvinata				I (1)	I (1)
Indet. lichen crusts				I (1)	I (1)
Leproplaca chrysodeta				I (1)	I (1)
Leptogium diffractum				I (1)	I (1)

Myxobilimbia lobulata	I (1)	
	` /	I (1)
Opegrapha calcarea	I (1)	I (1)
Placynthium ?hungaricum	I (1)	I (1)
Sagiolechia protuberans	I (1)	I (1)
Sarcogyne regularis	I (1)	I (1)
Schistidium robustum	I (1)	I (1)
Thamnobryum alopecurum	I (1)	I (1)
Verrucaria elaeina	I (1)	I (1)
Weissia controversa	I (1)	I (1)
Xanthoria parietina	I (1)	I (1)
Leproloma diffusum var. diffusum	I (1)	I (1)
Verrucaria phaeosperma	I (1)	I (1)
Catapyrenium pilosellum	I (1)	I (1)
Anomobryum filiforme I (1)		I (1)
Hymenelia heteromorpha I (1)		I (1)
Staurothele succedens I (1)		I (1)
Trentepohlia aurea I (1)		I (1)
Verrucaria hydrela I (1)		I (1)
Rock		V (2-10)
Soil		I (2)
Festuca ovina I (4)		I (1-4)
Thymus polytrichus I (2)		I (1-2)
Asplenium ruta-muraria		I (1)
Geranium robertianum		I (1-4)
Festuca rubra I (1)		I (1-2)
Potentilla sterilis		I (1-2)
Galium sterneri		I (1)
Arrhenatherum elatius		I (2)
Asplenium trichomanes		I (2)
Carex viridula I (2)		I (2)
Desmazieria rigida		I (2)

Geranium lucidum					I (2)
Oxalis acetosella					I (2)
Plantago lanceolata					I (2)
Pteridium aquilinum					I (2)
Sedum acre					I (2)
Calluna vulgaris					I (1)
Carex flacca					I (1)
Helictotrichon pratense					I (1)
Koeleria macrantha					I (1)
Leucanthemum vulgare					I (1)
Lotus corniculatus					I (1)
Plantago maritima		I (1)			I (1)
Sesleria albicans	I (1)				I (1)
Teucrium scorodonia					I (1)
Trisetum flavescens					I (1)
Slope (degrees)	38 (15-80)	28 (10-65)	65 (0-90)	47 (0-95)	52 (0-95)
Shade	None	None (to	None	None to slight	None (to
		slight)		_	slight)
Run off	None to	None to strong	None to	None to	None to
	moderate		moderate	moderate	moderate (to
			1110 001000	1110 001 000	strong)
Drainage	Poor to good	Poor to good	(Poor to) good	Poor to good	Poor to good
Rain-shelter	None to slight	None	None to slight	None to slight	None to slight
Altitude (m)	360-640	30-650	60-440	45-650	290 (30-650)
Number of samples	13	8	21	99	141

3.4.12 SL 12 Schistidium crassipilum-Collema fuscovirens community (Table 73)

Synonyms

None are known.

Constant species

Protoblastenia rupestris and Schistidium crassipilum.

Description and ecology

This is a community with significant quantities of macrolichens and small mosses occurring on boulders and bedrock of limestone, including limestone pavement and occasionally calcareous siliceous rock. Crustose lichens are constant (*Protoblastenia rupestris*) or frequent (*Placynthium nigrum*, *Verrucaria baldensis*, *V. nigrescens*), but these also occur in SL 11. Bryophytes found in SL 12 include *Schistidium crassipilum* (constant), *Orthotrichum anomalum*, *O. cupulatum* and *Tortella tortuosa*. Macrolichens include *Collema cristatum*, *C. fuscovirens*, *C. multipartitum* and *Leptogium gelatinosum* (all containing cyanobacteria as the photobiont), and *Dermatocarpon miniatum*. The community is variable, and can be split into the following provisional sub-communities:

SL 12a: *Collema cristatum* (often dominant), *C. fuscovirens*, *Placynthium nigrum* (sparse) and *Protoblastenia rupestris* are constant, with frequent species including *Collema fuscovirens* and *Leptogium gelatinosum*. The blackish thalli of *Collema* spp. are conspicuous. Bryophytes are relatively scarce. Mostly on unshaded rocks which are seasonally damp from poor drainage or proximity to the ground, but in some high rainfall areas stands also occur on the crests of boulders. This sub-community probably experiences less prolonged dampness than bryophyte-rich sub-communities.

SL 12b: The lichens *Collema fuscovirens*, *Leptogium gelatinosum* and *Verrucaria baldensis*, and the mosses *Orthotrichum anomalum* and *Schistidium crassipilum* are constant. Other significant species include *Collema multipartitum*, *C. polycarpon*, *Dermatocarpon miniatum*, and *Tortella tortuosa*. Stands occur on low bedrock or on the crests of small boulders; some stands are poorly drained, but the community seems also to be encouraged by bird perching. Samples are recorded only from W. Scotland (Strath and Inchnadamph).

SL 12c: The mosses *Schistidium crassipilum* and *Tortella tortuosa* are constant. Macrolichens are less important here than in SL 12b; the most frequent ones are the occasional *Collema fuscovirens* and *Leptogium gelatinosum*. Stands occur on the tops of low boulders and outcrops, on bedrock adjacent to the ground, and on small ledges on vertical faces. Most samples are from limestone, with a few from calcareous siliceous rock. Apparently SL 12c represents drier conditions than SL 12b. Samples were recorded mainly from Wales and northern England.

Conservation interest

This community includes a few uncommon species, including the lichens *Collema multipartitum*, *Lempholemma polyanthes*, and the mosses *Grimmia dissimulata* and *Pseudoleskiella catenulata*.

Differentiation from other communities

SL 11 differs in the scarcity of bryophytes and macrolichens.

Coverage and integrity

This community is reasonably well-covered, but variable and difficult to divide satisfactorily.

Table 73: Floristic data for SL 12 Schistidium crassipilum-Collema fuscovirens community

Species/	Constancy class (min-max cover) for sub-			
Environmental factor	communities and community/Environmental data			
	Sub-	Sub-	Sub-	Communit
	community	community	community	\mathbf{y}
	SL 12a	SL 12b	SL 12c	SL 12
Schistidium crassipilum	III (1-4)	IV (1-5)	V (2-6)	IV (1-6)
Protoblastenia rupestris	V (1-5)	III (1-2)	IV (1-4)	IV (1-5)
Collema cristatum	IV (4-6)	III (1-5)		II (1-6)
Collema fuscovirens	IV (2-7)	IV (2-6)	II (1-4)	III (1-7)
Placynthium nigrum	IV (1-4)	III (1-7)	II (1-3)	III (1-7)
Leptogium gelatinosum	III (1-5)	IV (1-5)	II (2-5)	III (1-5)
Orthotrichum anomalum	II (1-4)	IV (1-4)	II (1-2)	II (1-4)
Collema multipartitum	I (2)	III (2-7)	I (2)	II (2-7)
Dermatocarpon miniatum	I (2)	III (1-6)	I (1)	I (1-6)
Tortella tortuosa	II (2)	III (1-6)	V (1-7)	III (1-7)
Verrucaria baldensis	III (4-5)	IV (1-6)	III (1-5)	III (1-6)
Verrucaria nigrescens	III (1-6)	II (2-4)	III (3-4)	III (1-6)
Agonimia tristicula	III (1-3)	III (1-2)	III (1-3)	III (1-3)
Bryum capillare	II (1-2)	I (3)	III (2-6)	II (1-6)
Caloplaca citrina agg.	I (1-2)	I (1-4)	II (2-3)	II (1-6)
Catillaria lenticularis	III (2-5)	II (1-5)	II (1-3)	II (1-5)
Verrucaria caerulea	II (2-4)	III (1-4)	II (1-2)	II (1-4)
Protoblastenia calva	II (1-4)	III (1-4)	I (1-2)	II (1-4)
Grimmia dissimulata			I (5-6)	I (5-6)
Squamarina cartilaginea			I (5)	I (5)
Zygodon viridissimus		I (4-5)		I (4-5)
Caloplaca aurantia			I (4)	I (4)
Cladonia pyxidata			I (4)	I (4)
Trentepohlia aurea			I (4)	I (4)
Collema tenax var. vulgare				I (4)
Placynthium garovaglii				I (4)
Catapyrenium rufescens			I (2)	I (2-4)
Collema crispum				I (2-4)
Verrucaria hochstetteri	II (2-3)			I (2-3)
Toninia verrucarioides	I (2-3)	I (2)		I (2-3)
Scapania aspera			I (2-3)	I (2-3)
Caloplaca lactea			I (2)	I (2)
Neckera crispa		I (2)	I (2)	I (2)

Encalypta streptocarpa			I (2)	I (2)
Nostoc spp.			I (2)	I (2)
Lecidea hypnorum	I (2)		1 (2)	I (2)
Schistidium robustum	I (2)			I (2)
Bacidia sabuletorum	1 (2)	I (2)		I (2)
		I (2)		
Chromatochlamys muscorum Cladonia ramulosa		1 (2)	1 (2)	I (2)
			I (2)	I (2)
Hygrohypnum luridum		1 (2)	I (2)	I (2)
Hypnum lacunosum var.		I (2)		I (2)
tectorum			1 (2)	1 (2)
Leptogium turgidum			I (2)	I (2)
Myxobilimbia lobulata			I (2)	I (2)
Myxobilimbia sabuletorum			I (2)	I (2)
Polyblastia cupularis			I (2)	I (2)
Polyblastia dermatodes			I (2)	I (2)
Pseudoleskeella catenulata			I (2)	I (2)
Rhizocarpon petraeum			I (2)	I (2)
Solenopsora candicans			I (2)	I (2)
Trichostomum crispulum			I (2)	I (2)
Clauzadea immersa	I (1-5)		I (1-6)	I (1-6)
Thelidium papulare	I (1-6)		II (1-4)	I (1-6)
Gyalecta jenensis	I (1)	I (1)	I (1-6)	I (1-6)
Aspicilia calcarea	I (1-4)		III (1-5)	I (1-5)
Thelidium decipiens	I (1)	II (1-4)	II (1-5)	I (1-5)
Orthotrichum cupulatum	II (2)	I (4-5)	I (1-4)	I (1-5)
Ctenidium molluscum	I (5)	I (1-5)	II (1-5)	I (1-5)
Staurothele caesia	II (2-5)		I (1-2)	I (1-5)
Syntrichia intermedia	I (2)		II (2-5)	I (1-5)
Indet. Verrucariaceae	I (1-5)	I (1)	I (1-2)	I (1-5)
Verrucaria calciseda		I (3)	II (1-5)	I (1-5)
Collema auriforme			I (1)	I (1)
Hymenelia prevostii	II (1-4)	I (1-3)	II (1-3)	I (1-4)
Lecanora albescens	II (1-4)	I (2-4)	I (2-3)	I (1-4)
Hypnum lacunosum var.	I (2-4)	I (1)	II (1-4)	I (1-4)
lacunosum				
Placynthium subradiatum	II (1-4)	I (1-2)		I (1-4)
Thelidium incavatum	I (4)	I (2)	I (1-4)	I (1-4)
Petractis clausa	I (1-3)	II (1-4)		I (1-4)
Homalothecium sericeum	I (2)		II (1-4)	I (1-4)
Verrucaria viridula	I (1)		II (1-4)	I (1-4)
Cladonia pocillum	. ,		II (1-4)	I (1-4)
Collema polycarpon		II (1-4)	Ì	I (1-4)
Ditrichum gracile			II (2-4)	I (1-4)
Verrucaria pinguicula	I (4)	I (1)		I (1-4)
Didymodon rigidulus	I (1)) /	I (2-4)	I (1-4)
Polyblastia deminuta	I (1)	I (2)	I (4)	I (1-4)
Lempholemma polyanthes		I (1-4)		I (1-4)
Grimmia pulvinata		` '/	I (4)	I (1-4)
r	I.	1	= \ · /	(/

Indet. crustose lichens		I (1-4)		I (1-4)
Lecidella stigmataea		1(11)	I (4)	I (1-4)
Polyblastia albida			I (1-4)	I (1-4)
Psora lurida			I (1)	I (1)
Protoblastenia incrustans	II (1-3)	I (1-2)	I (1)	I (1-3)
Staurothele rupifraga	II (1-2)	1 (1 2)	I (1-3)	I (1-3)
Tortula muralis	11 (1 2)		II (1-3)	I (1-3)
Acarospora cervina			I (1-3)	I (1-3)
Lecanora dispersa			I (1-3)	I (1-3)
Clauzadea monticola	I (2)	I (1-2)	I (1-2)	I (1-2)
Aspicilia contorta var. contorta	1 (2)	1 (1 2)	III (1-2)	I (1-2)
Aspicilia contorta var.			II (1-2)	I (1-2)
hoffmanniana			11 (1-2)	1 (1-2)
Farnoldia jurana	II (1-2)			I (1-2)
Acrocordia conoidea	H (1 2)		I (1-2)	I (1-2)
Fissidens dubius		I (2)	I (1)	I (1-2)
Verrucaria dufourii		1 (2)	I (1-2)	I (1-2)
Verrucaria aujourti Verrucaria phaeosperma		I (1-2)	I (1)	I (1-2)
Porella platyphylla	I (2)	1 (1-2)	I (1)	I (1-2)
Caloplaca flavescens	I (1)		I (1)	I (1-2)
Pink unknown lichen	I(1)		I (2)	I (1-2)
Caloplaca holocarpa	1(1)	I (2)	I (1)	I (1-2)
Hymenelia epulotica		I (1-2)	1(1)	I (1-2)
Indet. endolithic		I (2)	I (1)	I (1-2)
Verrucariaceae		1 (2)	1(1)	1 (1 2)
Sarcogyne regularis			I (1-2)	I (1-2)
Staurothele guestphalica		I(1)	I(1)	I (1)
Clauzadea metzleri	I (1)	1(1)	I (1)	I (1)
Lecanora crenulata	1 (1)		I (1)	I (1)
Verrucaria fuscella/polysticta			I (1)	I (1)
Verrucaria muralis		I (1)	I (1)	I (1)
Frullania tamarisci	I (1)	1(1)	1 (1)	I (1)
Peltigera membranacea	I (1)			I (1)
Phaeophyscia orbicularis	I (1)			I (1)
Bryum argenteum	1(1)		I (1)	I (1)
Calliergonella cuspidata		I(1)	1 (1)	I (1)
Cephaloziella spp.		1(1)	I (1)	I (1)
Hypnum resupinatum		1	I (1)	I (1)
Lecanora flotowiana			I (1)	I (1)
Micarea lignaria			I (1)	I (1)
Physcia adscendens			I (1)	I (1)
Porina linearis			I (1)	I (1)
Staurothele bacilligera			I (1)	I (1)
Toninia aromatica		I (1)	1(1)	I (1)
Toninia sedifolia		1 (1)	I (1)	I (1)
Tortula subulata var. subulata			1(1)	I (1)
Xanthoria parietina		I (1)		I (1)
Rock	V (4-8)	V (3-8)	V (3-8)	V (3-8)
NOCK	v (1 -0)	v (3-0)	v (3-0)	v (3-0)

Asplenium ruta-muraria	I (1)		I (1)	I (1)
Sedum acre			I (4)	I (4)
Asplenium trichomanes				
Cardamine cf. hirsuta			I (2)	I (2)
Geranium robertianum			I (2)	I (2)
Holcus lanatus			I (1)	I (1)
Poa pratensis agg.			I (2)	I (2)
Festuca ovina	I (1)		I (1-4)	I (1-4)
Sedum acre			I (1)	I (1)
Sesleria albicans			I (2)	I (2)
Thymus polytrichus	I (1)		I (1-2)	I (1-2)
Slope (degrees)	21 (0-65)	28 (5-60)	35 (0-95)	33 (0-95)
Shade	None (to	None (to	None (to	None to
	slight)	slight)	slight)	slight
Run off	None to	None to	None to	None to
	slight	slight	slight	moderate
Drainage	Poor-good	Poor-good	Poor-good	Poor-good
Rain shelter	None	None	None	None (to
				slight)
Altitude (m)	60-410	75-160	75-700	30-700
Number of samples	14	18	16	48

3.4.13 SL 13 Hymenelia prevostii-Porina linearis community (Table 74)

Synonyms

None are known.

Constant species

Hymenelia prevostii, 'Pink Unknown' lichen and Porina linearis.

Description and ecology

A community dominated by crustose lichens on steep north-facing rocks. The pale pinkish *Hymenelia prevostii* and the *Trentepohlia*-containing lichens *Porina linearis* and 'Pink Unknown' lichen are constant. *Ionaspis epulotica* is characteristic of this community. Stands are often dull in colour and mottled grey and pale pink, sometimes on a ground of rock blackish from cyanobacteria, and at first glance may sometimes appear to be devoid of lichens. The 'Pink Unknown' species has a sterile immersed thallus containing *Trentepohlia*; it is possible that it represents poorly developed *Ionaspis epulotica*, but it is very uniform in appearance and no intermediates have been seen.

The community occurs on cliffs and rock faces. Stands are sometimes flushed but are also well-drained and sometimes slightly sheltered from rain, but the mainly northerly aspect (north-west to north-east) means that they avoid extremes of heat and dryness.

Conservation interest

There are a few records of uncommon species, including *Hymenelia heteromorpha* (Vulnerable), and *H. epulotica* (Nationally Scarce).

Coverage and integrity

This appears to be a fairly well-defined community. The identity of the 'Pink Unknown' lichen needs to be established, perhaps using molecular methods.

Table 74: Floristic data for SL 13 Hymenelia prevostii-Porina linearis community

Species/Environmental factor	Constancy class (min-max cover)/ Environmental data
Pink unknown lichen	V (2-7)
Hymenelia prevostii	V (1-6)
Porina linearis	IV (1-6)
Protoblastenia calva	III (1-5)
Hymenelia epulotica	II (1-5)
Lepraria nivalis	II (1-4)
Thelidium decipiens	II (1-4)
Collema fuscovirens	II (1-4)
Polyblastia deminuta	II (2-5)
Placynthium nigrum	II (2-4)
Solenopsora candicans	II (1-4)
Protoblastenia incrustans	II (2)
Protoblastenia rupestris	II (1-2)
Verrucaria nigrescens	II (1-2)
Catillaria lenticularis	II (1)
Gyalecta jenensis	I (1-4)
Verrucaria baldensis	I (2)
Clauzadea monticola	I (1-2)
Agonimia tristicula	I (1-2)
Acarospora cervina	I (1-2)
Belonia nidarosiensis	I (1-2)
Fissidens dubius	I (1)
Verrucaria dufourii/pinguicula	I (4)
Acrocordia conoidea	I (4)
Caloplaca flavescens	I (4)
Staurothele caesia	I (4)
Verrucaria macrostoma	I (4)
Ctenidium molluscum	I (3)
Opegrapha dolomitica	I (3)
Scapania aspera	I (2)
Encalypta streptocarpa	I (2)
Placynthium subradiatum	I (2)
Dermatocarpon miniatum	I (2)
Farnoldia jurana	I (2)

Hymenelia heteromorpha	I (2)
Polyblastia albida	I (1)
Trentepohlia aurea	I (1)
Schistidium crassipilum	I (1)
Collema auriforme	I (1)
Clauzadea immersa	I (1)
Caloplaca citrina agg.	I (1)
Opegrapha calcarea	I (1)
Placynthium garovaglii	I (1)
Toninia sedifolia	I (1)
Rock	V (4-9)
Slope (degrees)	80 (55-90)
Aspect (degrees)	
Shade	None to slight
Run off	None to moderate
Drainage	Good
Rain shelter	None to slight (to moderate)
Altitude (m)	75-410
Number of samples	12

3.4.14 SL 14 Gyalecta jenensis-Opegrapha dolomitica community (Table 75)

Synonyms

None are known.

Constant species

Ctenidium molluscum and Gyalecta jenensis.

Description and ecology

This community contains the crustose lichen *Gyalecta jenensis* on moist rocks. The lichen *Opegrapha dolomitica* is frequent. Bryophytes are often present at low cover, including *Ctenidium molluscum* (constant), *Gymnostomum aeruginosum* and *Tortella tortuosa*. The community occurs on faces of bedrock which experience rather prolonged moist conditions from combinations of run-off, seepage and shelter. Stands occur on the sides of gullies, in shake holes (Ingleborough) and in the wet climate of western Scotland (Inchnadamph) also occur on gently sloping exposed bedrock.

Conservation interest

This community includes a few records of Nationally Scarce species, including *Opegrapha dolomitica*, *Polyblastia albida* and *Thelidium papulare*.

Coverage and integrity

The community is defined largely by the presence of one species. More samples are needed to understand the variation and the delimitation from related communities.

 Table 75: Floristic data for SL 14 Gyalecta jenensis-Opegrapha dolomitica community

Environmental data
(1 /E 7)
V (5-7)
V (1-4)
III (1-6)
III (1-4)
III (1-4)
II (1-2)
II (1-3)
II (2)
II (5-6)
II (1-5)
II (2-4)
II (1-2)
I (5)
I (2-5)
I (2-4)
I (1-4)
I (1-4)
I (2-3)
I (2)
I (2)
I (2)
I (2)
I (1-2)
I (1-2)
I (1)
I (1)
I (2-5)
I (5)
I (5)
I (4)
I (2)
I (1)

Verrucaria viridula	I(1)
Thelidium fontigenum	I (1)
Bryum argenteum	I (1)
Jungermannia atrovirens	I (1)
Leptogium turgidum	I (1)
Rock	V (4-8)
Asplenium ruta-muraria	I (1)
Taraxacum spp.	I (1)
Slope (degrees)	63 (20-95)
Aspect (degrees)	
Shade	None to slight
Run off	Slight to moderate
Drainage	Moderate to good
Rain shelter	None to slight
Altitude (m)	75-650
Number of samples	12

3.4.15 SL 15 Hymenelia epulotica-Opegrapha rassalensis community (Table 76)

Synonyms

None are known.

Constant species

Hymenelia epulotica.

Description and ecology

Crustose lichens dominate this community, which occurs where there is a high-rainfall. *Hymenelia epulotica* is constant; other characteristic lichens include *Hymenelia melanocarpa*, *Opegrapha rassalensis* (a provisional name used by Dr Brian Coppins for an undescribed species) and *Sagiolechia protuberans*. All these species contain *Trentepohlia* as the photobiont.

The community occurs on bedrock, including limestone pavement, or on blocks, sometimes on distinctly flushed but seasonally dry surfaces but sometimes on low rock outcrops with little or no run-off, while one wet stand was in a rivulet. Two samples occurred on fine scree, one dominated by *Hymenelia epulotica* and *Staurothele succedens* and the other by *H. epulotica* and *Polyblastia albida*. One stand with *Hymenelia melanocarpa* received run-off from a large area of low bedrock, but started to dry out rapidly following a shower. The community was only recorded from the Durness Limestone of Rassal and Inchnadamph in NW Scotland.

Conservation interest

The community contains a number of uncommon species: Nationally Rare species are *Hymenelia melanocarpa* (Red Data Book, Vulnerable) and *Sagiolechia protuberans*; Nationally Scarce species include *Hymenelia epulotica* and *Staurothele succedens*.

Opegrapha rassalensis is currently known only from Inchnadamph and Rassal. The restriction of this community to high-rainfall areas suggests it is of interest at a national level.

Coverage and integrity

Fairly well covered, but samples from additional sites would be useful in defining this community.

Table 76: Floristic data for SL 15 *Hymenelia epulotica-Opegrapha rassalensis* community

Species/Environmental factor	Constancy class (min-max cover)/ Environmental data
Hymenelia epulotica	V (1-7)
Opegrapha rassalensis ad int.	III (1-6)
Protoblastenia rupestris	III (1-5)
Sagiolechia protuberans	III (1-5)
Clauzadea monticola	III (1-2)
Gyalecta jenensis	II (2-5)
Opegrapha dolomitica	II (2-5)
Protoblastenia calva	II (2-5)
Polyblastia albida	II (1-6)
Thelidium incavatum	II (1-6)
Verrucaria dufourii/pinguicula	II (1-5)
Tortella tortuosa	II (1-2)
Placynthium nigrum	II (1-2)
Hymenelia melanocarpa	I (5-8)
Indet. foveolate Verrucariaceae	I (5)
Rhizocarpon petraeum	I (5)
Scytonema spp.	I (5)
Verrucaria margacea	I (5)
Arthopyrenia saxicola	I (4)
Thelidium fontigenum	I (4)
Polyblastia cupularis	I (2-4)
Schistidium robustum	I (2-4)
Ctenidium molluscum	I (2)
Toninia verrucarioides	I (2)
Schistidium crassipilum	I (2)
Orthothecium rufescens	I (2)
Verrucaria caerulea	I (2)
Placynthium subradiatum	I (2)
Staurothele succedens	I (1-5)
Collema fuscovirens	I (1-4)
Staurothele rupifraga	I (1-4)
Catillaria lenticularis	I (1-2)
Protoblastenia incrustans	I (1-2)
Verrucaria baldensis	I (1-2)
Collema auriforme	I(1)
Verrucaria viridula	I (1)

Trichostomum crispulum	I (1)	
Agonimia tristicula	I (1)	
Verrucaria hochstetteri	I (1)	
Scapania aspera	I (1)	
Trentepohlia aurea	I (1)	
Encalypta streptocarpa	I (1)	
Acrocordia conoidea	I (1)	
Collema cristatum	I (1)	
Ditrichum gracile	I (1)	
Hymenostylium insigne	I (1)	
Lempholemma cladodes	I (1)	
Leptogium gelatinosum	I (1)	
Orthothecium intricatum	I (1)	
Collemopsidium caesium	I (1)	
Staurothele rugulosa	I (1)	
Verrucaria hydrela	I (1)	
Rock	V (5-9)	
Festuca rubra	I (4)	
Viola riviniana	I (2)	
Thymus polytrichus	I (1)	
Slope (degrees)	45 (0-95)	
Aspect (degrees)		
Shade	None	
Run off	None to strong	
Drainage	(Poor to) moderate to good	
Rain shelter	None to slight	
Altitude (m)	120-450	
Number of samples	20	

3.4.16 SL 16 *Hypnum lacunosum-Tortella tortuosa* community (Table 77)

Synonyms

None are known.

Constant species

Cladonia pocillum/pyxidata, Frullania tamarisci, Hypnum lacunosum and Tortella tortuosa.

Description and ecology

Robust mosses dominate this community which occurs on the tops of rock outcrops, including limestone pavement, and boulders. Stands often form conspicuous golden-green caps of bryophytes, occurring on low bedrock or on the crests of outcrops up to 1 m high, or on boulders. Characteristic species include the mosses *Homalothecium sericeum*, *Hypnum lacunosum* and *H. resupinatum* and the hepatic *Frullania tamarisci*. The moss *Antitrichia curtipendula* was abundant in one sample. The mature bryophyte mats are often not tightly attached to the rock, and there are often areas of bare rock where bryophytes have fallen

away. In one sample a fungus had killed extensive areas of moss. The bare patches sometimes have a few crustose lichens, but it is likely that the patches are usually recolonised fairly rapidly by mosses. Lichens are few, but *Chromatochlamys muscorum*, *Cladonia pocillum/pyxidata* (constant) and *Lecidea hypnorum* are able to grow over the moss cushions. *Ctenidium molluscum* is frequent overall but is less characteristic of this community than other bryophytes; it is constant in sub-community SL 16a. *Neckera crispa* was also conspicuous in some samples but is not characteristic of this community as a whole.

The community is apparently best developed in high-rainfall regions (Rassal and Inchnadamph), where there is sufficient precipitation to maintain the community on unflushed surfaces. The only sample recorded from Ingleborough was on a low area of cracked bedrock, damp enough to be colonised by *Festuca ovina*.

Sub-communities are defined as follows:

SL 16a: this sub-community represents a less well-developed form of the community than SL 16b; constants include *Ctenidium molluscum* and *Tortella tortuosa*, but most of the robust bryophytes of SL 16b are absent.

SL 16b: the more typical sub-community dominated by robust mosses.

Conservation interest

This is an attractive community but is dominated by widespread species. The lichen *Lecidea hypnorum* is Nationally Scarce.

Differentiation from other communities

SL 12b and SL 12c differ in the presence of smaller bryophytes including *Schistidium* and *Orthotrichum*, and the scarcity of the more robust species including *Frullania*, *Homalothecium* and *Hypnum*.

Coverage and integrity

The community is fairly well covered by samples.

Table 77: Floristic data for SL 16 Hypnum lacunosum-Tortella tortuosa community

Species/ Environmental factor	commu	Constancy class (min-max cover) for sub- communities and community/ Environmental data		
	Sub- community SL 17a	Sub- community SL 17b	Community SL 17	
Tortella tortuosa	V (3-5)	IV (2-4)	V (2-5)	
Cladonia pocillum/pyxidata	V (5)	V (1-5)	V (1-5)	
Ctenidium molluscum	V (4-7)	III (1-5)	III (1-7)	
Frullania tamarisci	II (5)	IV (2-6)	IV (2-6)	
Hypnum lacunosum var. lacunosum		V (1-9)	IV (1-9)	
Homalothecium sericeum		IV (2-6)	III (2-6)	

Hypnum resupinatum		III (1-8)	III (1-8)
Scapania aspera	V (2-4)	III (1-3)	III (1-4)
Leptogium gelatinosum	IV (2-4)	II (1-2)	III (1-4)
Racomitrium lanuginosum	1 (2 1)	IV (1-2)	III (1-2)
Ditrichum gracile	IV (1)	III (1-2)	III (1-2)
Protoblastenia rupestris	IV (1)	II (1-2)	III (1-2)
Bryum capillare	II (3)	II (1-5)	II (1-5)
Schistidium crassipilum	II (3)	II (1-4)	II (1-4)
Verrucaria nigrescens		II (1-2)	II (1-2)
Lecidea hypnorum	II (1)	II (1-2)	II (1-2)
Clauzadea monticola	11 (1)	II (1)	II (1)
Antitrichia curtipendula		I (8)	I (8)
•		` /	
Neckera crispa		I (5-6)	I (5-6)
Dicranum scoparium	II (5)	I (5)	I (5)
Cyanobacteria	II (5)	T (4)	I (5)
Ochrolechia androgyna		I (4)	I (4)
Schistidium apocarpum		I (2-4)	I (2-4)
Chromatochlamys muscorum		I (2)	I (2)
Cladonia ramulosa		I (2)	I (2)
Didymodon rigidulus		I (2)	I (2)
Diploschistes muscorum		I (2)	I (2)
Verrucaria elaeina		I (2)	I (2)
Cephaloziella spp.	II (2)		I (2)
Clauzadea immersa	II (2)		I (2)
Placynthium subradiatum	II (2)		I (2)
Protoblastenia incrustans	II (2)		I (2)
Schistidium spp.	II (2)		I (2)
Trichostomum brachydontium	II (2)		I (2)
Aspicilia contorta subsp. hoffmanniana		I (1-4)	I (1-4)
Verrucaria baldensis	IV (1-4)	I (2)	I (1-4)
Collema auriforme	IV (1-4)		I (1-4)
Protoblastenia calva		II (1-2)	I (1-2)
Thelidium decipiens	II (1)	I (1-2)	I (1-2)
Agonimia tristicula		I (1-2)	I (1-2)
Caloplaca citrina agg.		I (1-2)	I (1-2)
Catillaria lenticularis		I (1-2)	I (1-2)
Orthotrichum cupulatum		I (1-2)	I (1-2)
Verrucaria caerulea		I (1-2)	I (1-2)
Micarea lignaria	II (1)	I (2)	I (1-2)
Cladonia furcata	II (1)	I (1)	I (1)
Plagiochila porelloides		I (1)	I (1)
Polyblastia albida		I (1)	I (1)
Cladonia cervicornis		I (1)	I (1)
Hylocomium splendens		I (1)	I (1)
Hymenelia prevostii		I(1)	I (1)
Lecanora albescens		I(1)	I (1)
Myxobilimbia sabuletorum		I(1)	I (1)
Placynthiella icmalea		I (1)	I (1)
2 - 1 - 1 - 1 - 1 - 1 - 1 - 1 - 1 - 1 -		\ /	\ /

Rhytidiadelphus squarrosus		I (1)	I (1)
Schistidium robustum		I (1)	I (1)
Staurothele hymenogonia		I(1)	I (1)
Tortula muralis		I (1)	I (1)
Verrucaria hochstetteri		I (1)	I (1)
Verrucaria phaeosperma		I (1)	I (1)
Verrucaria pinguicula		I (1)	I(1)
Farnoldia jurana	II (1)		I(1)
Rock		V (1-5)	V (1-5)
Asplenium trichomanes		I (5)	I (5)
Festuca ovina		I (5)	I (5)
Festuca rubra		I (4)	I (4)
Geranium robertianum		I (4)	I (4)
Poa annua		I (4)	I (4)
Thymus polytrichus		I (4)	I (4)
Slope (degrees)	35	33 (10-55)	33 (10-55)
Shade	None	None	None
Run off	None	None to slight	None to slight
Drainage	Moderate to	(Poor to)	(Poor to)
	good	moderate to	moderate to
		good	good
Rain shelter	None	None	None
Altitude (m)	45	110-440	45-440
Number of samples	3	13	16

3.4.17 SL 17 Homalothecium sericeum-Porella platyphylla community (Table 78)

Synonyms

None are known.

Constant species

Cladonia pocillum, Homalothecium sericeum, Porella platyphylla and Verrucaria nigrescens.

Description and ecology

This community is dominated by robust bryophytes, mainly *Homalothecium sericeum*, although the hepatic *Porella platyphylla* is also constant. The community develops on limestone rocks where there is sufficient moisture or where the stand avoids extremes of drought, as on lightly shaded or poorly drained surfaces, on the basal parts of outcrops, or where narrow cracks supply moisture to the surface of the rock face. The community occurs on rock faces, or less commonly on boulders. *Homalothecium* can be dominant and exclude most other species, but in some stands the bryophytes follow cracks in the rock, and crustose lichens occur between the moss colonies. However, the presence of the moss can provide niches for additional lichens, such as *Cladonia pocillum* or *Lepraria diffusa*. The community can occur adjacent to SL 8, and represents a more developed bryophyte cover under

conditions of less drought stress. Samples were recorded from Wales and northern England but not from the Scottish sites.

Conservation interest

The typical species of this community are widespread.

Coverage and integrity

Few samples were recorded, and more need to be studied to understand the variation. Similar stands are likely to be found in light shade in wooded lowland sites.

Table 78: Floristic data for SL 17 *Homalothecium sericeum-Porella platyphylla* community

Species/Environmental factor	Constancy class
	(min-max cover)/ Environmental data
Homalothecium sericeum	V (5-9)
Porella platyphylla	IV (2-5)
Cladonia pocillum	IV (1-5)
Verrucaria nigrescens	IV (1-4)
Tortella tortuosa	III (2-4)
Verrucaria baldensis	III (2-4)
Aspicilia calcarea	III (1-4)
Caloplaca flavescens	III (1-2)
Thelidium papulare	III (1-2)
Syntrichia intermedia	II (2-5)
Tortula muralis	II (1-4)
Lepraria diffusa	II (3)
Schistidium crassipilum	II (3)
Porina linearis	II (2-3)
Bryum capillare	II (2)
Protoblastenia rupestris	II (2)
Caloplaca lactea	II (1-2)
Verrucaria caerulea	II (1-2)
Agonimia tristicula	II (1)
Leptogium gelatinosum	I (5)
Clauzadea immersa	I (4)
Myxobilimbia sabuletorum	I (4)
Neckera crispa	I (4)
Cladonia pyxidata	I (3)
Collema auriforme	I (3)
Acrocordia conoidea	I (2)
Caloplaca flavocitrina	I (2)
Collema crispum	I (2)
Eurhynchium crassinervium	I (2)
Grimmia pulvinata	I (2)
Neckera complanata	I (2)
Physcia adscendens	I (2)

D.1. 1'. 1	T (2)
Reboulia hemisphaerica	I (2)
Belonia nidarosiensis	I (1)
Caloplaca variabilis	I(1)
Catillaria lenticularis	I(1)
Diplotomma alboatrum	I (1)
Fissidens dubius	I (1)
Lecanora albescens	I (1)
Lecidella stigmataea	I (1)
Lepraria eburnea	I (1)
Lepraria lobificans	I (1)
Leptogium turgidum	I (1)
Thelidium decipiens	I (1)
Verrucaria calciseda	I (1)
Verrucariaceae indet. spp.	I (1)
Rock	V (2-7)
Festuca ovina	III (2-4)
Cardamine hirsuta	III (1-3)
Sedum acre	II (2-4)
Dactylis glomerata	II (2)
Arenaria serpyllifolia ssp. serpyllifolia	I (2)
Campanula rotundifolia	I (2)
Cerastium semidecandrum	I (2)
Saxifraga tridactylites	I (2)
Veronica hederifolia	I (2)
Erophila verna	I (1)
Festuca rubra	I (1)
Geranium molle	I (1)
Koeleria macrantha	I (1)
Thymus praecox	I (1)
Slope (degrees)	69 (10-85)
Aspect (degrees)	
Shade	None to moderate
Run off	None to slight
Drainage	Moderate-good
Rain-shelter	None
Altitude (m)	?
Number of samples	6
r	-

3.4.18 SL 18 Neckera crispa-Scapania aspera community (Table 79)

Synonyms

None are known.

Constant species

Neckera crispa.

Description and ecology

A community dominated by the robust pleurocarpous moss *Neckera crispa*. The community develops on steep faces which are usually well-drained and not or only slightly flushed, but which avoid extremes of drought by slight shade or a northerly aspect. *N. crispa* can form extensive stands in suitable places, often with few associated species. The moss *Ctenidium molluscum* is frequent, but this species is much less able to colonise steep faces than *N. crispa*. On steep faces the shoots of *Neckera* can create enough rain-shelter for lichens including *Lepraria eburnea* to enter. On less steep rocks more species-rich stands can develop, where the *Neckera* is accompanied by species including the hepatic *Apometzgeria pubescens* and the mosses *Hylocomium brevirostre*, and *Rhytidiadelphus triquetrus*; these richer stands can form deep cushions, and grade rapidly into mossy turf. One such stand contained the large foliose lichen *Peltigera leucophlebia*.

Conservation interest

The typical species of this community are widespread.

Coverage and integrity

Few samples are available. The available samples are variable, and more samples should be studied, including those from shaded habitats.

Table 79: Floristic data for SL 18 Neckera crispa-Scapania aspera community

Species/Environmental factor	Constancy class (min-max cover)/
	Environmental data
Neckera crispa	V (5-9)
Ctenidium molluscum	III (1-4)
Scapania aspera	III (2-4)
Lepraria nivalis	III (1-4)
Plagiochila porelloides	II (1-2)
Rhytidiadelphus triquetrus	II (2-4)
Amphidium mougeotii	II (1-4)
Fissidens dubius	II (2)
Gyalecta jenensis	II (1-2)
Hylocomium brevirostre	II (2-5)
Hypnum lacunosum var. lacunosum	II (1)
Lepraria lesdainii	II (1-4)
Lepraria diffusa	II (1-4)
Neckera complanata	II (2-3)
Porina linearis	II (1-2)
Porpidia platycarpoides	II (1-2)
Thamnobryum alopecurum	II (3)
Trichostomum brachydontium	II (1)
Verrucaria nigrescens	II (1-2)
Acrocordia conoidea	I (2)
Apometzgeria pubescens	I (4)

Myxobilimbia sabuletorum	I (5)
Peltigera leucophlebia	I (5)
Breutelia chrysocoma	I (4)
Dicranum bonjeanii	I (4)
Grimmia torquata	I (4)
Hypnum jutlandicum	I (4)
- · · · · · · · · · · · · · · · · · · ·	
Lepraria eburnean	I (4)
Thelidium decipiens	I (4)
Thuidium tamariscinum	I (4)
Tortella tortuosa	I (4)
Ditrichum gracile	I (3)
Caloplaca flavescens	I (2)
Cladonia pocillum	I (2)
Dicranum scoparium	I (2)
Frullania tamarisci	I (2)
Lejeunea cavifolia	I (2)
Polytrichum formosum	I (2)
Rhytidiadelphus squarrosus	I (2)
Sanionia uncinata	I (2)
Schistidium crassipilum	I (2)
Trentepohlia aurea	I (2)
Tritomaria quinquedentata	I (2)
Verrucaria caerulea	I (2)
Aspicilia calcarea	I (1)
Bryum capillare	I (1)
Calliergonella cuspidata	I (1)
Caloplaca flavocitrina	I (1)
Cladonia portentosa	I (1)
Collema fuscovirens	I (1)
Eurhynchium hians	I (1)
Eurhynchium striatum	I (1)
Hylocomium splendens	I (1)
Hymenelia prevostii	I (1)
Lecidella stigmatea	I (1)
Metzgeria conjugata	I (1)
Orthothecium intricatum	I (1)
Placynthium nigrum	I (1)
Plagiomnium affine	I (1)
Plagiomnium undulatum	I (1)
Pohlia cruda	I (1)
Porpidia macrocarpa	I (1)
Protoblastenia calva	I (1)
Rhytidiadelphus loreus	I (1)
Verrucaria baldensis	I (1)
Rock	V (2-5)
Asplenium trichomanes	III (1-2)
Festuca rubra	III (2-4)
Scabiosa columbaria	III (2-4)
Scaviosa cotumbaria	111 (1-4)

Campanula rotundifolia	III (1-2)
Asplenium ruta-muraria	II (1-2)
Thymus polytrichus	II (2-4)
Agrostis capillaris	I (1)
Avenula pratensis	I (2)
Cystopteris fragilis	I (4)
Festuca rubra	I (4)
Geranium lucidum	I (4)
Hieracium spp.	I (1)
Mycelis muralis	I (1)
Oxalis acetosella	I (1)
Polygala spp.	I (1)
Viola riviniana	I (1)
Slope (degrees)	75 (50-95)
Aspect (degrees)	
Shade	None to slight
Run off	None to slight (to moderate)
Drainage	Moderate to good
Rain shelter	None to slight
Altitude (m)	
Number of samples	9

3.4.19 SL 19 Trichostomum brachydontium-Eurhynchium hians community (Table 80)

Synonyms

OV39 Asplenium trichomanes-A. ruta-muraria community p.p.; OV40 Asplenium viride-Cystopteris fragilis community p.p. (Rodwell 1991-2000).

Constant species

Ctenidium molluscum.

Description and ecology

Bryophytes dominate this community of moist crevices in limestone. The only constant species is the moss *Ctenidium molluscum*, but this is frequent in other communities. Frequent species here include *Eurhynchium hians*, *Trichostomum brachydontium* and *Scapania aspera*. Other species that are preferential for this community include *Mnium marginatum*, *M. thomsonii*, *Preissia quadrata* and *Trichostomum crispulum*.

Stands occur in crevices and recesses, typically at the foot of cliffs and rock faces and it occurs in limestone pavement. The community is variable, in part because conditions of shade, moisture and shelter are likely to vary rapidly over short distances within the crevices. *Trichostomum* spp. represent slightly more open conditions and potentially drier conditions than species such as *Eurhynchium hians*, *Orthothecium intricatum* and *Mnium thomsonii*, but it is not practicable to subdivide the community because the species occur in various combinations. The wettest samples contain the moss *Orthothecium rufescens*, and are close to SL 27. The community is usually confined to limestone, and develops rarely on calcareous

siliceous rocks. The community is widespread and is recorded from Wales, northern England and western Scotland, but stands were often scarce and small in extent.

Conservation interest

This community contains some uncommon species, including *Mnium thomsonii*.

Differentiation from other communities

N1 shares many species with SL 19, but differs in the scarcity of *Trichostomum* spp. and the presence of *Amphidium mougeotii* or *Anoectangium aestivum*. SL 27 differs in the predominance of bryophytes of wet habitats.

Coverage and integrity

The community is reasonably well covered by samples.

Table 80: Floristic data for SL 19 *Trichostomum brachydontium-Eurhynchium hians* community

Species/Environmental factor	Constancy class
	(min-max cover)/
	Environmental data
Ctenidium molluscum	IV (2-8)
Scapania aspera	III (2-4)
Gyalecta jenensis	III (1-2)
Trichostomum brachydontium	III (2-6)
Eurhynchium hians	III (1-6)
Tortella tortuosa	III (1-4)
Thamnobryum alopecurum	II (2-5)
Fissidens dubius	II (1-5)
Plagiomnium undulatum	II (1-4)
Preissia quadrata	II (1-6)
Neckera crispa	II (2-5)
Ditrichum gracile	II (1-4)
Plagiochila porelloides	II (1-6)
Solorina saccata	I (1-6)
Orthothecium intricatum	II (1-7)
Encalypta streptocarpa	II (1-4)
Pellia endiviifolia	II (1-5)
Lepraria nivalis	II (2-4)
Trichostomum crispulum	I (4-8)
Mnium thomsonii	I (5-7)
Porina linearis	I (1-3)
Gymnostomum aeruginosum	I (1-5)
Conocephalum conicum agg.	I (1-4)
Fissidens taxifolius	I (1-4)
Trentepohlia aurea	I (1-4)
Leiocolea alpestris	I (1-4)

Orthothecium rufescens	I (1-6)
Anoectangium aestivum	I (5)
Mnium marginatum	I (4-5)
Pohlia cruda	I (3-5)
Neckera complanata	I (2-5)
Lepraria eburnea	I (1-5)
Lepraria lobificans	I (4)
Bryum pallens	I (4)
* 1	
Calliergonella cuspidata	I (4)
Campylium sp. Eucladium verticillatum	I (4)
Mnium stellare	I (4)
	I (4)
Pohlia melanodon	I (3-4)
Riccardia chamedryfolia	I (2-4)
Collema tenax	I (1-4)
Jungermannia spp.	I (1-4)
Didymodon fallax	I (3)
Verrucaria viridula	I (3)
Verrucaria baldensis	I (2-3)
Opegrapha dolomitica	I (1-3)
Nostoc (rounded colonies)	I (1-3)
Thelidium decipiens	I (1-3)
Bryoerthyrophyllum recurvirostrum	I (2)
Bryum pseudotriquetrum	I (2)
Eurhynchium praelongum var. praelongum	I (2)
Dicranella varia	I (2)
Didymodon insulanus	I (2)
Amphidium mougeotii	I (2)
Bacidia bagliettoana	I (2)
Catillaria lenticularis	I (2)
Clauzadea immersa	I (2)
Cololejeunea calcarea	I (2)
Fissidens gracilifolius	I (2)
Placynthium nigrum	I (2)
Protoblastenia calva	I (2)
Rhytidiadelphus loreus	I (2)
Seligeria trifaria	I (2)
Cladonia pocillum	I (1-2)
Lepraria lesdainii	I (1-2)
Leproplaca chrysodeta	I (1-2)
Rhytidiadelphus squarrosus	I (1-2)
Thuidium tamariscinum	I (1-2)
Clauzadea monticola	I (1-2)
Myxobilimbia sabuletorum	I (1-2)
Plagiomnium spp. indet.	I (1-2)
Protoblastenia incrustans	I (1-2)
Rhizomnium punctatum	I (1-2)
Scleropodium purum	I (1-2)
Y Y	\ -/

Tolypothrix tenuis var. calcarata	I (1-2)
Amblystegium serpens	I (1)
Fissidens viridulus	I (1)
Collema auriforme	I (1)
Protoblastenia rupestris	I (1)
Acrocordia salweyi	I (1)
Breutelia chrysocoma	I (1)
Bryum capillare	I (1)
Indet. foveolate Verrucariaceae (sterile)	I (1)
Placynthium garovaglii	I (1)
Seligeria spp.	I (1)
Verrucaria caerulea	I (1)
Verrucaria spp. indet.	I (1)
Acrocordia conoidea	I (1)
Belonia nidarosiensis	I (1)
Bryum spp.	I (1)
Distichium capillaceum	I (1)
Farnoldia jurana	I (1)
Hylocomium splendens	I (1)
Lecania cuprea Lecania turicensis	I (1)
	I (1)
Lempholemma polyanthes	I (1)
Leptogium gelatinosum	I (1)
Myxobilimbia lobulata	I (1)
Placynthium tremniacum	I (1)
Plagiomnium rostratum	I(1)
Polyblastia albida	<u>I (1)</u>
Polyblastia melaspora	I(1)
Racomitrium ericoides	<u>I (1)</u>
Reboulia hemisphaerica	<u>I (1)</u>
Verrucaria dufourii/pinguicula	I(1)
Rock	V (2-5)
Asplenium trichomanes	III (1-5)
Festuca rubra	III (1-5)
Thymus polytrichus	III (1-4)
Oxalis acetosella	III (1-4)
Asplenium viride	II (1-5)
Viola riviniana	II (1-4)
Cystopteris fragilis	II (1-4)
Carex flacca	II (1-4)
Festuca ovina	II (1-4)
Asplenium ruta-muraria	II (1-2)
Primula vulgaris	I (1-4)
Taraxacum spp.	I (1-2)
Selaginella selaginoides	I (1-2)
Geranium robertianum	I (1)
Epilobium brunnescens	I (4)
Carex pulicaris	I (4)

Hieracium sp.	I (2)	
Agrostis capillaris	I (2)	
Bromus ramosus	I (2)	
Campanula rotundifolia	I (2)	
Filipendula ulmaria	I (2)	
Linum catharticum	I (2)	
Polygonum viviparum	I (2)	
Pteridium aquifolium	I (2)	
Agrostis canina	I (1)	
Avenula pratensis	I (1)	
Dryas octopetala	I (1)	
Dryopteris filix-mas	I (1)	
Festuca filiformis	I (1)	
Hypericum sp.	I (1)	
Molinia caerulea	I (1)	
Polystichum lonchitis	I (1)	
Potentilla sterilis	I (1)	
Stachys officinalis	I (1)	
Slope (degrees)	63 (0-90)	
Aspect (degrees)		
Shade	(None to) slight to moderate (to strong)	
Run off	Slight to moderate	
Drainage	Moderate to good	
Rain shelter	Slight to strong	
Altitude (m)	60-640	
Number of samples	27	

3.4.20 SL 20 Lempholemma cladodes - L. botryosum community (Table 81)

Synonyms

Placynthietum nigri Klem. 'Lempholemma botryosum nodum' (James et al, 1977).

Constant species

Lempholemma cladodes.

Description and ecology

This is a specialized and species-poor community containing the minute branching thalli of the cyanolichens *Lempholemma cladodes* or *L. botryosum*. The community occurs in solution hollows (kamenitzas) on the surface of unshaded limestone bedrock, which hold rain water. The *Lempholemma* either covers the bottom of the hollow or more frequently forms a zone around the inside towards the bottom; the bottom of the hollow often contains water for too long to support *Lempholemma*, and is either bare rock, or has colonies of cyanobacteria, or contains decaying moss fragments. The community was noted only at Ingleborough.

Conservation interest

Lempholemma cladodes is Near Threatened.

Differentiation from other communities

Lempholemma spp. can occur on damp limestone in other communities, but there numerous associates accompany them.

Coverage and integrity

A very simple community, but additional samples from other sites would help to define its limits and variation.

Table 81: Floristic data for SL 20 *Lempholemma cladodes-L. botryosum* community

Species/Environmental factor	Constancy class (min-max cover)/ Environmental data
Lempholemma cladodes	IV (3-7)
Collema fuscovirens	II (1-2)
Indet. brown crustose cyanolichen	I (7)
Cyanobacteria	I (4)
Lempholemma botryosum	I (4)
Placynthium nigrum	I (2)
Thelidium decipiens	I (2)
Rock	V (7-9)
Slope (degrees)	0
Aspect (degrees)	
Shade	None
Run off	Slight
Drainage	Poor
Rain shelter	None
Altitude (m)	300-440
Number of samples	5

3.4.21 SL 21 Seligeria trifaria community (Table 82)

Synonyms

None are known.

Constant species

Seligeria trifaria.

Description and ecology

The community is based on two samples dominated by the small acrocarpous moss *Seligeria trifaria*, which grows on damp limestone. One sample was from the shaded and flushed side of a sinkhole at Ingleborough, where it grew with the filamentous cyanobacterium *Stigonema*, and the other was on permanently wet rock in a seepage at Rassal (western Scotland), growing with the hemispherical colonies of the cyanobacterium *Rivularia*.

Conservation interest

Seligeria trifaria s.l. is uncommon. It has recently been shown to comprise two species in Britain, S. trifaria s.s. and S. patula, of which S. trifaria s.s. is the rarer. These species are distinguished on characters of the sporophyte. S. trifaria s.s. This species was confirmed from one of the quadrat samples (Rassal), but material from the second quadrat is sterile and unassignable.

Coverage and integrity

This community is only based on two samples, which have no species in common other than *Seligeria*.

Table 82: Floristic data for SL 21 *Seligeria trifaria* community

Species/Environmental factor	for species	Sample number with cover values for species and rock/ Environmental data	
	170	440	
Seligeria trifaria	8	8	
Stigonema sp.	6		
Rivularia haematites		4	
Fissidens dubius	2		
Leiocolea alpestris	2		
Scytonema sp.		2	
Cololejeunea calcarea	1		
Rock	4	5	
Slope (degrees)	100	20	
Aspect (degrees)	40	310	
Shade	Moderate	None	
Run off	Moderate-strong	Strong	
Drainage	Good	Poor-moderate	
Rain shelter	Moderate	None	
Altitude (m)			
Quadrat size (cm)	30 x 20.8	25 x 25	
Vice county	64	105	
Grid ref.	34/7271.7423	18/8575.4416	
Date	12 Apr 2003	28 Aug 2003	
SAC/site code	ING	R	

3.4.22 SL 22 Metamelaena umbonata-Porina linearis community (Table 83)

Synonyms

None are known.

Constant species

Metamelaena umbonata.

Description and ecology

A community dominated by the crustose cyanolichen *Metamelaena umbonata*. Stands are often species-poor, and occur on flushed or inundated rocks which are seasonally dry, including rocks beside streams, flushed bedrock and vertical faces on cliffs. *Porina linearis* is frequent. The black crusts of *Metamelaena* are often difficult to see against rocks which are blackish from free-living cyanobacteria. Samples are only available from western Scotland (Rassal and Inchnadamph).

Conservation interest

Metamelaena umbonata is Nationally Scarce.

Coverage and integrity

A poorly defined community based on the abundance of a single species in a small number of samples. It is possible that the samples comprising this community would be better arranged amongst SL 23 and in freshwater communities. As it stands, the community is poorly defined, and based on the abundance of a single species.

Table 83: Floristic data for SL 22 Metamelaena umbonata-Porina linearis community

Species/Environmental factor	Constancy class	
	(min-max cover)/ Environmental data	
Metamelaena umbonata	V (4-8)	
Porina linearis	II (4-5)	
Hymenelia epulotica	II (2-4)	
Gyalecta jenensis	II (2-4)	
Scytonema spp.	II (2-3)	
Verrucaria hydrela	I (4)	
Polyblastia albida	I (4)	
Collemopsidium caesium	I (4)	
Trentepohlia aurea	I (2)	
Clauzadea monticola	I (2)	
Placynthium nigrum	I (2)	
Verrucaria aethiobola	I (2)	
Hygrohypnum luridum	I (2)	
Verrucaria baldensis	I (2)	
Verrucaria viridula	I (2)	

Sagiolechia protuberans	I (2)
Hymenelia epulotica	I (2)
Cololejeunea calcarea	I (1)
Trentepohlia aurea	I (1)
Psora lurida	I (1)
Staurothele rupifraga	I (1)
Rock	V (4-9)
Slope (degrees)	56 (25-85)
Aspect (degrees)	
Shade	None
Run off	(Slight to) moderate to strong
Drainage	Moderate to good
Rain shelter	None to slight
Altitude (m)	45-160
Number of samples	7

3.4.23 SL 23 Porina linearis-Belonia nidarosiensis community (Table 84)

Synonyms

None are known.

Constant species

Porina linearis.

Description and ecology

Crustose lichens dominate this community occurring on usually steep and somewhat sheltered faces of limestone. *Porina linearis* is constant, and *Belonia nidarosiensis* is frequent; both these species contain *Trentepohlia* as photobiont, and stands are often pinkish in colour, although the thallus of *Porina* may be blackened. In some stands the rock surface is covered by the free-living *Trentepohlia* cf. *umbrina*, which is reddish in colour. Stands are often sheltered from rain and often receive little or no run-off, but extremes of drying are often prevented by shade from trees or by a northerly aspect. With greater shelter stands can (but not invariably) grade into SL 4. Stands occur on bedrock including limestone pavement and occur frequently at the base of cliffs.

Conservation interest

The typical species of this community are widespread.

Coverage and integrity

Although there are a reasonable number of samples available, they are still insufficient to divide this variable community into sub-communities.

 Table 84: Floristic data for SL 23 Porina linearis-Belonia nidarosiensis community

Species/Environmental factor	Constancy class (min-max cover)/	
D. '. I' '.	Environmental data	
Porina linearis	IV (2-8)	
Belonia nidarosiensis	III (1-8)	
Caloplaca citrina agg.	II (1-3)	
Lepraria nivalis	II (2-5)	
Catillaria lenticularis	II (1-4)	
Acrocordia conoidea	II (1-5)	
Verrucaria nigrescens	II (1-4)	
Pink unknown lichen	I (2-5)	
Verrucaria baldensis	I (2-5)	
Leproplaca xantholyta	I (2-4)	
Collema fuscovirens	I (1-4)	
Placynthium nigrum	I (1-4)	
Thelidium decipiens	I (1-2)	
Hymenelia prevostii	I (2-6)	
Protoblastenia rupestris	I (1-4)	
Clauzadea monticola	I (1-2)	
Fissidens dubius	I (1-2)	
Gyalecta jenensis	I (1-2)	
Lecanora albescens	I (1-2)	
Leproplaca chrysodeta	I (1-2)	
Verrucaria dufourii/pinguicula	I (1-2)	
Caloplaca flavescens	I (4-5)	
Diplotomma alboatrum	I (2-4)	
Protoblastenia rupestris	I (1-4)	
Acarospora cervina	I (3)	
Verrucaria caerulea	I (2-3)	
Tortella tortuosa	I (2)	
Agonimia tristicula	I (1-2)	
Collema callopismum	I (1-2)	
Protoblastenia calva	I (1-2)	
Orthothecium rufescens	I (1-2)	
Green algae	I (6)	
Placynthium garovaglii	I (6)	
Hymenelia epulotica	I (6)	
Polyblastia albida	I (5)	
Verrucaria viridula	I (5)	
Lecania rabenhorstii	I (5)	
Lecanora agardhiana	I (5)	
Staurothele caesia	I (4)	
Thelidium incavatum	I (4)	
Thelidium papulare	I (4)	
Verrucaria calciseda	I (4)	
Placynthium subradiatum	I (3)	

Caloplaca saxicola	I (2)	
Schistidium crassipilum	I (2)	
Aneura pinguis	I (2)	
Caloplaca ochracea	I (2)	
Nostoc spp.	I (2)	
Pseudoleskeella catenulata	I (2)	
Schistidium robustum	I (2)	
Aspicilia contorta var. hoffmanniana	I (1)	
Clauzadea immersa	I (1)	
Lecanora crenulata	I (1)	
Lepraria lesdainii	I (1)	
Neckera crispa	I (1)	
Opegrapha dolomitica	I (1)	
Scapania aspera	I (1)	
Verrucaria fuscella/polysticta	I (1)	
Collema multipartitum	I (1)	
Lempholemma cladodes	I (1)	
Lempholemma polyanthes	I (1)	
Solenopsora candicans	I (1)	
Rock	V (2-8)	
Asplenium viride	I (1)	
Slope (degrees)	84 (35-115)	
Aspect (degrees)		
Shade	None to moderate	
Run off	None to moderate	
Drainage	Good	
Rain shelter	None to strong	
Altitude (m)	75-340	
Number of samples	20	

3.4.24 SL 24 Lepraria eburnea community (Table 85)

Synonyms

None are known.

Constant species

Lepraria eburnea.

Description and ecology

The sterile powdery lichen *Lepraria eburnean* dominates this community, which occurs in rain-sheltered calcareous overhangs. Stands are damp from seepage but sheltered from rain, and occur in overhangs in cliffs. The community occurs mostly on calcareous siliceous rocks, and the only records from limestone are from Inchnadamph.

Conservation interest

The typical species of this community are widespread. *Lepraria eburnea* is currently Nationally Scarce but is under-recorded.

Differentiation from other communities

This community is distinguished by the abundance of *Lepraria eburnea*. *L. eburnea* is frequent at low cover in SS N1. Some samples are related to SL 23.

Coverage and integrity

Few samples are available and more need to be studied to understand the variation in and limits of the community. Although this community is based on the abundance of a single species it appears to be worthy of recognition.

Table 85: Floristic data for SL 24 *Lepraria eburnea* community

Species/Environmental factor	Constancy class	
	(min-max cover)/	
	Environmental data	
Lepraria eburnea	V (5-8)	
Gymnostomum aeruginosum	III (2-4)	
Trentepohlia aurea	III (2-4)	
Porina linearis	II (4-7)	
Gyalecta jenensis	II (1-2)	
Cololejeunea calcarea	II (1)	
Tortella tortuosa	I (6)	
Opegrapha dolomitica	I (5)	
Blindia acuta	I (4)	
Polyblastia cupularis	I (3)	
Belonia nidarosiensis	I (2)	
Cystocoleus ebeneus	I (2)	
Frullania tamarisci	I (2)	
Scapania aspera	I (2)	
Amphidium mougeotii	I (1)	
Ctenidium molluscum	I (1)	
Hymenelia epulotica	I (1)	
Mnium hornum	I (1)	
Porina lectissima	I (1)	
Rhizocarpon lavatum	I (1)	
Seligeria donniana	I (1)	
Trichostomum tenuirostre	I (1)	
Slope (degrees)	96 (55-110)	
Aspect (degrees)		
Shade	Slight to moderate	
Run off	None to slight	
Drainage	Good	
Rain shelter	Moderate to strong	

Altitude (m)	150-700
Number of samples	5

3.4.25 SL 25 Ctenidium molluscum community (Table 86)

Synonyms

None are known.

Constant species

Only two samples are available.

Description and ecology

This is a very provisional community defined by two samples dominated by the moss *Ctenidium molluscum*. The community occurs on shaded limestone rocks where similar stands are likely to be frequent.

Conservation interest

The typical species of this community are widespread.

Coverage and integrity

The community will be best developed on shaded limestone and many more samples from this habitat are necessary to understand it.

Table 86: Floristic data for SL 25 *Ctenidium molluscum* community

Species/Environmental factor	Sample number with cover values for species and rock/Environmental data		
	281	76	
Ctenidium molluscum	8	9	
Neckera complanata	5		
Plagiochila porelloides	4		
Scapania aspera	4		
Tortella tortuosa		4	
Agonimia tristicula		2	
Fissidens dubius		2	
Gyalecta jenensis		2	
Leproloma diffusum	2		
Neckera crispa		2	
Verrucaria baldensis	2		
Zygodon viridissimus var. viridissimus		2	
Lempholemma polyanthes		1	
Schistidium crassipilum		1	

Rock	2	3
Festuca ovina	5	
Brachypodium sylvaticum	4	
Campanula rotundifolia	2	
Fraxinus excelsior (seedlings)	2	
Galium saxatile		2
Arabis hirsute	1	
Slope (degrees)	60	65
Aspect (degrees)	20	40
Shade	Moderate-strong	Moderate
Run off	Slight-moderate	None
Drainage	Good	Good
Altitude (m)		75
Vice-county	57	104
Quadrat size (cm)	50 x 50	50 x 40
Grid ref.	43/1470.5212	18/588.184
Date	28 June 2002	2 Nov 2001
SAC/site code	DD	ST
Number of samples	1	1

3.4.26 SL 26 Gymnostomum aeruginosum community (Table 87)

Synonyms

None are known.

Constant species

Gymnostomum aeruginosum.

Description and ecology

This very provisional community is defined by only three samples, dominated by the moss *Gymnostomum aeruginosum*. One occurred on the side of a shaded, seeping crevice in limestone pavement, another below a wet limestone overhang, and a third on a cliff of soft, damp, calcareous sandstone.

Conservation interest

The typical species of this community are widespread.

Differentiation from other communities

SL 26 differs from SL 27 in the dominance of Gymnostomum aeruginosum.

Coverage and integrity

This is a very provisional community, based on three samples.

Table 87: Floristic data for SL 26 *Gymnostomum aeruginosum* community

Species/Environmental factor	Sample number with cover values for species and rock/Environmental data		
	82	143	76
Gymnostomum aeruginosum	8	6	8
Gyalecta jenensis		1	1
Nostoc spp.		5	
Trentepohlia aurea			4
Ctenidium molluscum	2		
Riccardia chamedryfolia	2		
Eurhynchium hians	2		
Jungermannia pumila			2
Jungermannia sp.		2	
Seligeria acutifolia		2	
Conocephalum conicum		2	
Staurothele succedens			2
Lepraria nivalis		2	
Encalypta streptocarpa			2
Isopterygiopsis pulchella	1		
Scapania aspera	1		
filamentous cyanobacteria	1		
Fissidens dubius		1	
Rock	4	8	
Asplenium viride	4	2	
Epilobium brunnescens			2
Festuca vivipara			2
Geranium robertianum	2		
Dryopteris affinis ssp. borreri			1
Dryopteris sp.		1	
Slope (degrees)	100	95	90
Aspect (degrees)	340	320	20
Shade	Moderate-	Moderate	None-slight
	strong		
Run off	Moderate-	Moderate	Slight-
	strong		moderate
Drainage	Good	Good	Good
Rain shelter		Strong	None-slight
Altitude (m)	60	430	670
Year	2001	2005	2006
Number of samples	1	1	1

3.4.27 SL 27 Conocephalum conicum - Gymnostomum aeruginosum community (Table 88)

Synonyms

OV40 Asplenium viride-Cystopteris fragilis community p.p. (Rodwell 1991-2000).

Constant species

Conocephalum conicum.

Description and ecology

Robust bryophytes dominate this community occurring on damp limestone rock, including limestone pavement. *Conocephalum conicum* agg. is constant (absent in only one sample dominated by *Orthothecium rufescens*) and the small moss *Gymnostomum aeruginosum* is frequent. Other bryophytes which are occasional and are conspicuous in some stands include *Orthothecium rufescens*, *Palustriella commutata*, *Pellia endiviifolia*, *Plagiomnium undulatum* and *Rhizomnium punctatum*.

The community can be divided into two poorly defined sub-communities:

SL 27a. These are somewhat drier stands and are widespread.

SL 27b. These are wetter stands, with species including *Gymnostomum aeruginosum*, *Hymenostylium insigne*, *Orthothecium rufescens*. These occur in western Scotland (Inchnadamph and Rassal).

The community develops on limestone or calcareous sandstone that is more or less continuously damp, and occurs under overhangs and in seeping crevices in rock faces, rarely below boulders.

Differentiation from other communities

SL 27 differs from SL 26 in the presence of additional, more robust bryophytes, including *Conocephalum* or *Orthothecium rufescens*.

Wetter stands of SL 19 are close to SL 27, but differ in the presence of bryophytes of drier rocks, including *Eurhynchium hians*, *Mnium* spp., *Trichostomum* spp. and *Scapania aspera*.

Coverage and integrity

A provisional community based on rather few samples. Apart from the constancy of *Conocephalum*, the community is very variable and could be divided differently when more samples are available.

Table 88: Floristic data for SL 27 *Conocephalum conicum-Gymnostomum aeruginosum* community

Species/Environmental factor	Constancy class
	(min-max cover)/
	Environmental data
Conocephalum conicum	V (5-8)
Gymnostomum aeruginosum	III (1-5)
Eurhynchium hians	II (1-7)
Orthothecium rufescens	II (1-7)

C+: 1:	II (2.5)
Ctenidium molluscum	II (2-5)
Pellia endiviifolia	II (1-5)
Jungermannia atrovirens	II (1-4)
Rhizomnium punctatum	II (2-5)
Aneura pinguis	II (1-3)
Pohlia melanodon	II (2)
Fissidens taxifolius	II (1-2)
Plagiochila porelloides	II (1-2)
Fissidens dubius	I (4-5)
Amphidium mougeotii	I (2-5)
Palustriella commutata	I (2-5)
Plagiomnium undulatum	I (2-5)
Anomobryum julaceum	I (2-4)
Mnium hornum	I (2-4)
Hymenostylium insigne	I (1-4)
Bryum pseudotriquetrum	I (2-3)
Dicranella varia	I (2-3)
Preissia quadrata	I (2)
Nostoc spp.	I (1-2)
Didymodon insulanus	I (1-2)
Trentepohlia aurea	I (1-2)
Hyocomium armoricum	I (5)
Isopterygiopsis pulchella	I (4)
Blindia acuta	I (4)
Leiocolea alpestris	I (4)
Mnium stellare	I (4)
Scapania aspera	I (2)
Dicranella palustris	I (2)
Encalypta streptocarpa	I (2)
Eurhynchium praelongum	I (2)
Fissidens adianthoides	I (2)
Thamnobryum alopecurum	I (2)
Tortella tortuosa	I (2)
Trichostomum brachydontium	I (2)
Riccardia chamedryfolia	I (1)
Gyalecta jenensis	I (1)
Amblystegium serpens	I (1)
Bryum pallens	I (1)
Collema auriforme	I (1)
Dichodontium pellucidum	I (1)
Didymodon rigidulus	I (1)
Ditrichum gracile	I (1)
Jungermannia pumila	I (1)
Lepraria eburnea	I (1)
Philonotis fontana	I (1)
Plagiothecium succulentum	I (1)
Polyblastia melaspora	I (1)
Protoblastenia rupestris	I (1)
F - 2.77.2 - 277	

Solorina saccata	I (1)
Staurothele succedens	I (1)
Thuidium tamariscinum	I (1)
Rock	IV (0-5)
Soil	II (4-5)
Cystopteris fragilis	IV (1-5)
Asplenium viride	III (2-5)
Oxalis acetosella	II (1-4)
Chrysoplenium oppositifolium	II (1-5)
Epilobium brunnescens	II (1-5)
Festuca rubra	II (2-4)
Geranium robertianum	II (1-4)
Pinguicula vulgaris	II (1-2)
Hieracium sp.	I (2)
Asplenium trichomanes	I (1)
Cardamine flexuosa	I (2)
Carex flacca	I (2)
Holcus mollis	I (2)
Sedum rosea	I (2)
Thymus polytrichus	I (2)
Viola riviniana	I (2)
Dryopteris sp.	I (1)
Asplenium ruta-muraria	I (1)
Circaea x intermedia	I (1)
Crepis paludosa	I (1)
Deschampsia cespitosa	I (1)
Dryopteris affinis	I (1)
Epilobium montanum	I (1)
Fragraria vesca	I (1)
Hypericum pulchrum	I (1)
Slope (degrees)	50 (10-90)
Aspect (degrees)	
Shade	Slight to strong
Run off	Slight to strong
Drainage	Poor to good
Rain shelter	Slight to strong
Altitude (m)	150-610
Number of samples	10

3.5 Communities of Annex I habitats

McLeod *et al* (2005) provide a short description of each of the five Annex I rock habitats considered in the present survey, and interpreted them in terms of the NVC as follows:

Siliceous scree of the montane to snow levels (*Androsacetalia alpinae* and *Galeopsietalia ladani*): principally represented by U18 *Cryptogramma crispa–Athyrium distentifolium* snowbed community and U21 *Cryptogramma crispa–Deschampsia flexuosa* community. Other forms of siliceous scree dominated by cryptograms are also encompassed by the habitat.

Calcareous and calcshist screes of the montane to alpine levels (*Thlaspietea rotundifolii*): some low-lying examples are referable to OV38 *Gymnocarpium robertianum* – *Arrhenatherum elatius*. OV40 *Asplenium viride* – *Cystopteris fragilis* community is occasionally developed in scree. Other forms of calcareous and calcshist scree vegetation are not described by the NVC.

Calcareous rocky slopes with chasmophytic vegetation: includes OV39 *Asplenium* trichomanes – *Asplenium ruta-muraria* community and OV40 *Asplenium viride* – *Cystopteris fragilis* community, but other forms are not described by the NVC.

Siliceous rocky slopes with chasmophytic vegetation: some forms are referred to U21 *Cryptogramma crispa* – *Deschampsia flexuosa* community, but this habitat is poorly covered by the NVC.

Limestone pavements: a range of heath, grassland, scrub and woodland NVC types and NVC types associated with calcareous rock can occur on limestone pavement.

The interpretation of each of these habitats in terms of cryptogamic communities is not straightforward. Screes are relatively easy to define by their physical structure, and include gently sloping stony ground on summits, as well as block scree and finer mobile material on steeper slopes. Chasmophytic vegetation is more easily defined in terms of vascular plant communities, where plants need fissures in which to root. Cryptogams are not so restricted, so the definition of this habitat must be based either on the topography of the rock, the type of community, or a combination of both. Stands that grow in distinct fissures are easily defined as chasmophytic, especially when they occur with small ferns and other species usually regarded as chasmophytic, but there is a gradation from such fissures through larger recesses and overhangs to simply overhanging rock faces, which may be tall and exposed. Fissures are likely to provide one or more of the following conditions when compared to rock surrounding the fissure:

- shelter from direct rainfall;
- shade:
- reduced evaporation and higher humidity;
- moisture from seepage;
- protection from physical disturbance; and
- protection from extremes of temperature.

One approach to defining the Annex I habitat would be to assess which communities are largely confined to microhabitats providing some of these conditions, and to use the presence of these communities as a guide to the occurrence of the habitat. The communities involved are mainly moss-dominated communities relying on seepage, and lichen-dominated communities on surfaces sheltered from rain.

3.5.1 Siliceous scree of the montane to snow levels

Screes vary from those composed of small and mobile stones to block screes comprising large and stable boulders. Thus a wide range of microhabitats occurs, and the larger boulders can provide some of the microhabitats which are also found on bedrock, such as overhanging faces, shaded cavities, and lightly flushed surfaces. Of the 56 communities delimited on

siliceous rock in this survey, 29 were recorded at least once on scree, making this a habitat of major importance. A small number of communities were recorded predominantly in association with scree. D1 represents a community of unstable surfaces, and is one of the most frequent communities on fine scree, sometimes also occurring on larger rocks where the surface is unstable or recently exposed. In wetter regions of Britain it is often replaced on fine scree by E1, which also occurs on block scree.

Fine siliceous scree (stones mostly in the range 5–20 cm long) is physically a fairly uniform habitat. In the sites studied it was always unshaded, on fairly gentle slopes, and well-drained. The stones were usually easily dislodged and were clearly mobile. Large areas of scree were too mobile for a well-developed lichen or bryophyte community, and only the more stable areas were recorded (more mobile stones may have traces of lichens but they are too poorly developed for practical identification). Most samples were from scree patches on slopes. Other samples represent stony ground on ridges and summits, where the stones are also unstable, but where there is little general downhill movement. A few samples represented material washed down by storms from gullies, although some of these samples are derived from screes further up the slope.

Figure 38 shows a condensed version of the table resulting from a TWINSPAN analysis of all samples that were recorded on fine siliceous scree (this was run after the main analyses were completed and the samples were already assigned to communities). The most important gradient in the samples apparently relates to climate. Division 001 of the table comprises samples from Ben Lui, Ben Nevis and Glen Coe, the coolest, wettest and most oceanic of the siliceous sites visited. Species which are more frequent or more abundant here than in the other fine scree samples include the lichens Amygdalaria pelobotryon, Ionaspis chrysophana, I. odora, Rhizocarpon lavatum, Stereocaulon plicatile/tornense and the bryophytes Andreaea mutabilis, A. rupestris, Kiaeria spp., and Marsupella adusta. In contrast, Lecanora soralifera is absent. The samples in this division were mostly assigned to E1. The remaining samples represent fine screes mostly from England and Wales, and are mostly assigned to D1. The last sample in the table, which is separated from all other samples at the first division, represents base-rich andesite scree at low altitude in Glen Coe, containing a number of species not found in any other samples, including Buellia ocellata, Catillaria atomarioides, and Lecidella carpathica. This possibly represents a distinct community or sub-community, but was retained in D1 as no similar samples were available.




Figure 38: TWINSPAN table of analysis of samples which occurred on fine siliceous scree. Only selected species are shown in the figure, otherwise all sites and species are in the order produced by TWINSPAN, without rearrangement. Top two rows indicate site, second two rows indicate community (already determined before this analysis). Numbers in table refer to the four pseudospecies levels (see Methods).

P1 was largely confined to block scree, but also occurred in crevices below boulders and in bedrock. Figure 39 shows a condensed version of the table resulting from a TWINSPAN analysis of all samples of P1 that were recorded on scree (this was run after the main analyses were completed and the samples were already assigned to communities). The main gradient in the table relates to variation in the community composition relating to factors such as shade and shelter. Thus group 1 represents samples with bryophytes including *Hypnum jutlandicum*, *Mnium hornum* and *Pellia epiphylla*, these last two species represent conditions of greater soil accumulation; this part of the variation grades into P2 and O1. Group 0 appears to be divided mainly according to differences in abundance of common species, but within this, group 01011 represents a small group with a greater frequency of the hepatics *Bazzania trilobata* and *Mylia taylorii*; here there are also occurrences of relatively uncommon species which are rare in P1, including *Dicranodontium uncinatum*, *Hypnum callichroum* and

Scapania ornithopodioides. Three of these samples are from Glen Coe, and one each from Ben Nevis and Ben Lui. Many samples of this community, however, are species-poor and comprise very common species. More interesting species can be found, but are scattered, including Anastrophyllum minutum, Campylopus setiformis and Dicranodontium uncinatum. The present survey was aimed at describing communities, and floristic surveys are likely to reveal a greater frequency of uncommon species. Conditions change rapidly over short distances within crevices in block scree, and it is likely that some species will be marginal to the species-poor core of P1.

Some samples of P3 occurred on block scree. Few stands of this community were seen during the survey, but the richer stands represent at least fragmentary examples of the 'Northern mixed hepatic mat', which has particular conservation significance (see section 4.2).

Community I1 was recorded only on block scree, but only at one site (Cross Fell in the North Pennines). Q1 was recorded only in block scree.

Other communities which are frequent in block scree include E1, particularly on basic igneous rocks, and A1, A2 and C1a; these are also frequent on boulders and bedrock. In wetter regions A1 and A2 are often restricted to the larger, drier blocks in block scree. Where blocks in scree are large enough they can provide conditions for some of the communities restricted to rain-sheltered surfaces, including K1, K2 and K8. Conditions which are rarely provided in scree include surfaces which are strongly flushed, and overhangs which receive seepage from the rock, and the corresponding communities are rare or absent.

3.5.2 Calcareous and calcschist screes of the montane to alpine levels

As in siliceous scree, the components of limestone scree can vary from fine, mobile fragments to large blocks. Of the 27 communities distinguished on limestone, only 5 to 6 were recorded from scree, although some of these are very variable communities. Fine screes (stones in the range 3–25 cm), are often too unstable to support a well-developed plant cover, and the recorded samples are from more stable areas, often near the edges of the scree patch.

Figure 40 shows a condensed version of the table resulting from a TWINSPAN analysis of all samples that were recorded on fine limestone scree (this was run after the main analyses were completed and the samples were already assigned to communities). Two samples from Inchnadamph, in the wet oceanic west of Scotland, contain lichens of damp limestone, including *Hymenelia epulotica* and *Staurothele succedens*, and the northern moss *Schistidium robustum*. These two samples are assigned to SL 15, a community of limestone in high

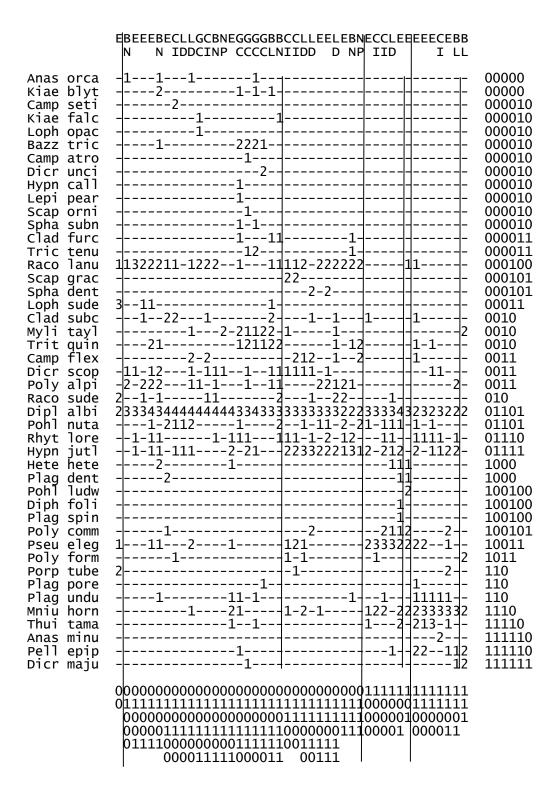


Figure 39: TWINSPAN table of analysis of samples assigned to P1. Only selected species are shown in the figure, otherwise all sites and species are in the order produced by TWINSPAN, without rearrangement. Top two rows indicate site. Numbers in table refer to the four pseudospecies levels (see Methods).

rainfall areas. This community was mostly recorded on bedrock, and during the survey was recorded only from Inchnadamph and Rassal. The remaining samples on fine scree are assigned to SL 11, a very widespread and very variable community which is abundant on bedrock as well as scree. In SL 11 on fine scree, *Collema fuscovirens* (always <4% cover), *Protoblastenia rupestris* and *Verrucaria nigrescens* are constant, and *Polyblastia albida*, *Thelidium decipiens* and *Verrucaria baldensis* are frequent. Leaving aside some narrow groupings, the analysis in Figure 40 suggests that most of the samples can be divided into two groups (0100 and 0101), which appear to represent damper and drier conditions respectively. Species preferential for 0100 (the damper group) include *Acarospora cervina*, *Farnoldia jurana*, *Hymenelia prevostii*, *Petractis clausa* and *Verrucaria hochstetteri*, and species preferential for 0101 (the drier group) include *Aspicilia contorta* (both subspecies) and *Caloplaca citrina* agg. However, these groups are poorly defined, suggesting that the samples at any one site do not all fall easily into one or other of the damp and dry categories.

More stable blocks in limestone scree may carry communities more often found on bedrock and boulders. These include SL 5, SL 6, SL 9 and SL 12c.

Few species seem to be confined mainly to calcareous scree. Some which appear to favour calcareous scree, at least at some sites, include *Aspicilia contorta* subsp. *hoffmaniana*, *Lemmopsis arnoldiana*, and the small *Leptogium* species *L. diffractum*, *L. massiliense* and *L. turgidum*.

3.5.3 Siliceous rocky slopes with chasmophytic vegetation

The definition of this Annex I habitat requires the presence of chasmophytic communities, but encompasses the other associated communities of the rocky slopes in which they occur. Which communities and stands can be regarded as chasmophytic in character is discussed below; at any particular site the rocky slopes in which these occur must be regarded as belonging to this qualifying habitat. Aside from the chasmophytic communities, there are no communities which are particularly characteristic of this habitat.

N1 is the most characteristically chasmophytic of the siliceous communities. Stands occur in damp overhangs, recesses and crevices, less commonly on damp but more or less exposed vertical or slightly overhanging faces which can scarcely be regarded as crevices. However, since typical occurrences of the community are in distinct overhangs or crevices, it is convenient to regard most occurrences of this community as indicative of this Annex I habitat.

Stands of N1 vary according to the wetness of the substratum and the degree to which the rock is calcareous, but there does not seem to be any clear gradient which can be related to region or climate. Figure 41 shows a condensed version of a TWINSPAN table resulting from an analysis of samples which had already been assigned to N1. The samples in Group 000 are united in part by the possession of species which can grow on wet rock, including *Brachythecium plumosum*, *Frullania tamarisci*, *Racomitrium ellipticum* and *Scapania undulata*, but these usually occur at low cover, and inspection of individual quadrat records




Figure 40: TWINSPAN table of analysis of samples which occurred on fine limestone scree. Only selected species are shown in the figure, otherwise all sites and species are in the order produced by TWINSPAN, without rearrangement. Top three rows indicate site. Numbers in table refer to the four pseudospecies levels (see Methods).

suggests this group is not worthy of recognition as a sub-community. Groups 001 and 01 are broadly similar to each other, with the former perhaps representing wetter stands (*Blindia acuta* preferential). These groups share constant *Anoectangium*, and occasional species include *Aneura pinguis*, *Mnium marginatum*, *Preissia quadrata* and *Scapania aequiloba*, in contrast to Group 1000 which has sparser *Anoetangium* and has occurrences of *Diplophyllum albicans* and the crustose lichens *Opegrapha gyrocarpa* and *Porpidia rugosa*; possibly 1000 represents more acidic, poorer stands. Group 100 includes a few samples with *Trichostomum brachydontium* from the Brecon Beacons and Eryri, which possibly represent a southern element tending towards SL 19. However, all these groups are relatively trivial and mostly dependent on local conditions or even chance. Although this is predominantly a bryophyte community, some notable lichens occurred, including *Dictyonema interruptum* and *Strigula stigmatella*.

N1 is confined to microhabitats where there is some calcareous influence, often where the effects of the relatively high base-status of the rock are augmented by flushing. This could be used to justify the placement of N1 under 'calcareous rocky slopes'. However, it is suggested that the distinction between siliceous rocky slopes with chasmophytic vegetation and calcareous rocky slopes with calcareous vegetation should be regarded as corresponding to the division between N1 and SL 19. These communities are relatively well separated (although they both contain calcicoles which are preferential for neither community, including *Ctenidium molluscum*, *Fissidens dubius* and *Plagiochila porelloides*), and they correspond well to siliceous rock and limestone respectively.

P1 also occurs in crevices and below overhangs in bedrock (see under 'siliceous scree').

There are a number of communities that require shelter from direct rainfall, and which can be found in crevices and overhangs. However, these communities are often also common on slightly overhanging cliffs and rock faces (including the faces of boulders), which may be well-lit and exposed. Thus not all occurrences of these communities can reasonably be regarded as belonging to the Annex I habitat. In some cases, gullies which are large enough to walk into help to provide shelter, and these could be regarded as chasmophytic sites. The communities include:

- K1: very dry surfaces are dominated by *Lecanora ecorticata*, recorded in cavities below boulders, and in block scree; also occurs on rock faces in sheltered sites (such as woodland);
- K2: stands are dominated by *Lepraria*, in overhangs and cavities below bedrock and boulders; also in block scree and on dry cliffs;
- K4: stands are also dominated by *Lepraria*, in similar places to K2; often in woodland:
- K5: occurs on overhanging faces, often chasmophytic, but also on slightly overhanging faces;
- K9: grows with *Lecanora epanora* on metal-rich rocks; the few samples recorded were from overhangs or cavities below boulders, often where quarried, with one from crevices of a lowland wall;
- O1: related to P1 but with more soil accumulation; the few samples were either chasmophytic in rock crevices, or found in block scree.

In addition, at least one sample of each of K3, K6 and K8 were recorded in crevices or small overhangs.

Most of these communities of rain-sheltered rocks are widespread in Britain, but become scarce in wetter regions, where they are increasingly confined to the larger and more sheltered overhangs.




Figure 41: TWINSPAN table of analysis of samples assigned to N1. Only selected species are shown in the figure, otherwise all sites and species are in the order produced by TWINSPAN, without rearrangement. Top two rows indicate site. Numbers in table refer to the four pseudospecies levels (see Methods).

3.5.4 Calcareous rocky slopes with chasmophytic vegetation

The definition of this Annex I habitat requires the presence of chasmophytic communities, but encompasses the other associated communities of the rocky slopes in which they occur. Which communities and stands can be regarded as chasmophytic in character is discussed below; at any particular site the rocky slopes in which these occur must be regarded as belonging to this qualifying habitat. Aside from the chasmophytic communities, there are no communities which are particularly characteristic of this habitat.

SL 19 is the most distinctly chasmophytic of the calcareous communities, and is the calcareous counterpart of N1. Stands occur in damp overhangs and crevices on cliffs or low outcrops, and one sample was recorded in a crevice below a boulder; all these can be regarded as chasmophytic in the sense of the Annex I habitat. Only one sample from the side of a shake hole should probably be excluded. The community was recorded from Berwyn, Ingleborough, Rassal and Strath, but was very local in all these sites due to the scarcity of suitable crevices; most of the site at Berwyn was also rather dry and exposed. The community was not recorded from the Derbyshire Dales. Stands were often small in extent and correspondingly variable in composition, and overall variation related to climate is difficult to discern. Two stands on seeping rocks at Rassal contained significant amounts of *Orthothecium rufescens*, but these are tending towards SL 27. Samples from Berwyn, climatically one of the drier sites, clustered together in TWINSPAN, but the differences in vegetation composition between this site and the others appear to be small and not indicative of a broad trend.

SL 27 is a counterpart of SL 19, dominated by more robust bryophytes, on wetter rocks. Stands occur in overhangs on rock faces, and usually contain small ferns.

Rain-sheltered communities which can occur in overhangs and crevices include SL 3, SL 4 and SL 24; all are dominated by sterile lichens of the genera *Lepraria*, *Botryolepraria* and *Leproplaca*. In suitable localities, for instance on north-facing cliffs or in the shade of trees, SL 4 can occur on steep faces which are only slightly sheltered by small overhangs, and which can doubtfully be described as chasmophytic. As would be expected, these three communities were absent or scarce in the three wettest sites visited (Strath, Rassal and Inchnadamph), but the scarcity of high cliffs in these sites is also partly responsible for this.

3.5.5 Limestone pavements

Limestone pavement is characterised by the presence of an extensive horizontal or gently inclined rock surface. This is commonly cut up by vertical crevices or grikes into a series of pavement blocks, or clints. At Rassal the clint and grike structure is poorly developed because the grikes are largely filled with soil and vegetation.

Eight communities have been recorded from limestone pavement. These are SL 11, SL 12, SL 15, SL 16, SL 19, SL 23, SL 26 and SL 27. None are restricted to limestone pavement and they can also occur on boulders, cliff faces or in overhangs. SL 11 and SL 12 appear to be the most characteristic communities of limestone pavement, with frequent records from limestone pavement.

4 Discussion

4.1 Analysis and delimitation of communities

With the aid of TWINSPAN and much manual sorting, it has been possible to group 95% of the samples into communities. It is hoped that these can provide the basis of a framework for understanding the diversity of vegetation on rock in upland Britain. These communities have been newly delimited on the basis of the samples available. Although some are broadly in agreement with communities previously reported from Britain, many are not. However, the delimitation of communities has not been an easy process, and it is not certain that the most suitable arrangement has been arrived at.

TWINSPAN was useful in sorting samples. It was not possible to analyse all samples in a single analysis, as the number of samples was too great. Instead, samples were first sorted manually into broadly similar groups and each was analysed in turn. After each analysis, the more 'marginal' samples were added to a related group and reanalysed, so that the initial manually sorted groups were subjected to overlapping analyses.

During each analysis, most of the major divisions of each TWINSPAN table could be recognized as ecologically meaningful, delimiting groups of samples corresponding to subjective categories recognized in the field, such as 'well-lit rocks in southern sites', 'damp or north-facing stands dominated by crustose lichens', 'stands with small acrocarpous mosses and/or cyanolichens' and 'boulder-tops dominated by robust mosses'. As expected, these categories overlapped on the table in a complex way, so that distinct communities could not easily be delimited. However, these major divisions of TWINSPAN were treated as suggestions which could then be tested. Species that were preferential for one or other sides of a division were identified by inspection of the table. This gave a broad idea of the composition of the groups and the way in which they differed. Then, each quadrat sample was examined in turn, to decide whether it appeared to comply with that composition, or whether it deviated too greatly and should be excluded. Because the number of samples needing reassignment was considerable, the size and composition of these groups themselves developed during this process.

When individual samples from each division were examined in this way, it was found that samples considered to have little in common had very often been classified together. In addition, certain noda, subjectively defined by the writer in the field, were not recognised at any level of division that was used. Re-analysis of the data, using a greater number of levels of division, did not usually solve this latter problem. One approach to these seemingly anomalous results would be to assume that TWINSPAN is revealing ecologically or geographically significant patterns that are not immediately obvious to the field worker, and that these should take precedence over subjective impressions based on field observations. This would be an acceptable, and even welcome, outcome, but it appears not to be the case.

In some cases, species of low cover appeared to be responsible for drawing samples together into the same group. When pseudospecies weighting is not applied, species occurring at low cover have a disproportionately large influence on the outcome of the analysis. These species may occur as very small fragments within the quadrat. Thus it is likely that they may represent species which are not suited to the conditions within the quadrat, and which are merely 'stragglers' from nearby communities. Also, species at very low cover may be missed in the field, or be unidentifiable, so that their recording is less consistent than more abundant

species. To overcome this problem pseudospecies weighting was applied to the analysis. This appeared to give better results, but only in so far as it better confirmed the arrangement of samples that the writer found intuitively more correct. There are some substrates, such as fine scree, where most species occur at low cover and weighting will have less influence on the results. Also, there will be some species, some of them of conservation significance, which always occur at low cover.

TWINSPAN appears to emphasise species which are shared between samples, and single deviating samples may be classified with others on the basis of these, even though other species may be different. The deviating sample is often difficult to spot in the TWINSPAN table, but manual sorting of individual quadrat records shows that it cannot reasonably be classified with the others. Some provisional communities were more easily identified in the field than from TWINSPAN tables. SS D5 is a species-poor community of damp stones, the samples of which are easily 'lost' amongst others in the table. This community is defined as much by the species it lacks as by those it contains.

Some groupings are likely to have little ecological meaning because they reflect chance combinations of species, or because a particular community is represented by too few samples for TWINSPAN to find links between them.

A sample is likely to be classified differently by TWINSPAN depending on the other samples that are run with it. Thus analyses of slightly different sets of samples will give different results. For this reason also, it is not wise to accept the TWINSPAN classification without question.

Despite the misclassification of individual samples, it could be argued that it would be possible to use directly the major divisions of TWINSPAN as the basis for communities, using the preferential species as a way of assigning new samples to these communities, and drawing up frequency tables directly from the TWINSPAN table. This was rejected for two main reasons: 1. the degree of misclassification was sometimes so great that it was impossible to have confidence in the divisions, except as providing a very broad view of the variation, and 2. to provide a workable system of communities it was considered necessary to be able to assign individual samples to the final communities, using specific criteria which could be expressed in keys and tables.

Although TWINSPAN was sometimes disappointing as a source of insights into the pattern of variation in the data, the results served at least as a reminder that a division of vegetation into communities (which sometimes seems relatively straightforward in the field) cannot be achieved easily. The process of data collection is subjective in phytosociological work, and it appears that the delimitation of communities must also be a subjective process, though TWINSPAN can be used as a tool for sorting. It seems unlikely that using other methods of analysis would produce a better classification into communities. Sorting the data manually, by inspection or by experimentation with spreadsheets, suggests that it is the pattern of variation in the samples which precludes an easy division into communities, not a deficiency in analysis.

In addition to the identity of the species present, the physiognomy of the vegetation and the abundance of each species were regarded as important in community delimitation. Pseudospecies weighting emphasises the abundance of a species as well as its presence. It is possible to conceive of two vegetation samples which have the same list of species, but which

have different dominant species, perhaps a moss in one sample and a crustose lichen in the other. From a floristic point of view these would be identical, but in the field would have a very different appearance. It seems intuitively correct to recognise these two cases as separate communities or sub-communities, if the pattern of dominance is something which occurs frequently, or relates to ecological conditions. This approach was followed with E2c. Here, the moss *Racomitrium sudeticum* is often abundant, forming conspicuous green mats, although this and many other species are shared with E2b. Of course, the dominance of one species is usually accompanied by other small differences in the communities; in E2c the abundance of moss provides a substrate for macrolichens including *Cladonia cyathomorpha*.

Several of the communities described above are defined mainly by the dominance of single species (for instance, F4, F5, K1, and K6). In some cases this may be due to too small a number of samples for analysis. For instance SL 21 comprises only two samples; these are united by the abundance of the moss *Seligeria trifaria*, but have nothing else in common. In other cases the community does appear to reflect the situation in nature, where a single species may frequently cover large areas of rock as species-poor stands. It is useful to make some judgements in the field when selecting stands for recording; here it is possible to observe whether a species-poor stand is typical or not.

A similar problem occurred with species which appeared to the writer to have particular ecological significance. For instance, species indicating nutrient enrichment were regarded as significant and given an intuitive weighting during manual sorting, although samples with such species did not always cluster together in the TWINSPAN table. Possibly this problem would be overcome by a larger data set, as such species were rare in the samples available. The occurrence of macrolichens also appeared worthy of note, even though they may have occurred in a particular sample at low cover (for instance 4–10%). The conspicuous nature of these species may make them appear more important, whereas there are crustose lichens which can scarcely be identified in the field, and which are less likely to influence subjective impressions in the field. Samples with macrolichens did cluster together in TWINSPAN, but the decision to use their presence to separate communities (for instance A1 and F1) is likely to have been influenced by a subjective weighting. Species weighting is possible in TWINSPAN, but was considered too difficult to apply in a consistent way.

All communities described by phytosociology share the problem that vegetation varies in response to many different variables, including degree of moisture, degree of shade, rock chemistry, and so on. Thus the problem is not simply that two communities may intergrade, but that almost any community can grade into any other, producing variation which is difficult to classify in a simple way. It is likely that rock vegetation is typically more variable than terricolous vascular plant vegetation, as rock surfaces are frequently very uneven and conditions change rapidly over short distances. Under these conditions it is likely that truly homogeneous stands, where all parts of the quadrat experience similar environmental conditions, will be uncommon. Because of the heterogeneity of habitat, species which have little in common ecologically can occur in the same community, though usually at low cover and low frequency. Conversely, a species which is characteristic of a site can intrude into several different noda at low cover. The macrolichen *Usnea flammea* appears incongruously in several noda, but all the samples with this species were recorded at Carn Ingli, where the species was common. This is to be expected when communities occur so close together, and the presence of this species does not indicate a close relationship between the samples in which it occurs.

Some published phytosociological studies seem to be based on too few samples from too few sites. When considering a single locality, in the field the boundaries between putative communities can seem sharp, but the distinction may break down when more sites are considered. The collection of large numbers of samples, as done for some of the communities in this study, does not guarantee a clear classification, but it does guard against an oversimplified scheme being proposed.

One problem with plant communities defined by phytosociological methods is that it is not always clear for what purpose the classification is being made. Intuition has played a part in the delimitation of the communities described here, hence the decision to manually reclassify many samples, and the decision to regard dominance as an important criterion. The results may be useful in allowing one to comprehend the diversity of vegetation in the uplands, but for many purposes other types of classification may be better. For conservation purposes site-specific floristic data will be important, as some stands of any of the communities will be dull and species-poor.

4.2 Conservation importance of upland communities

The lichen and bryophyte vegetation of upland Britain is poorly known in terms of (phytosociological) communities, but floristically it is well-known. It has to be admitted, that for most cryptogamists, the definition of communities in the sense in which they are used in this report, is not particularly relevant either to finding rare species or to assessing the conservation value of sites. Authors may speak of 'assemblages' of rare species, but this often means a suite of interesting species found in a particular mountain range or on a particular rock type; they may often be widely scattered or occur in more than one community.

The British uplands have two groups of lichen species of outstanding interest:

- i. species of western oceanic areas;
- ii. species of calcareous rock at high altitudes.

Fryday (2001a, 2002) emphasised the uniqueness of the oceanic vegetation of the British Isles. Fryday (2001a) described the vegetation of snow-beds in the Scottish Highlands. He noted that many lichen species found there were species of damp habitats generally. Also, the conditions within snow-beds in the eastern Highlands simulate oceanic conditions by their combination of dampness and shelter (by snow cover) from extremes of cold. The assemblage of species noted within snow-beds on small rocks and pebbles is thus widespread on heaths in the oceanic west, and in damp corries throughout the Highlands. Stereocaulon tornense was noted as one of the most characteristic species here. In Fryday's relevés it was not practicable to separate the lichens of small rocks from terricolous species, but the saxicolous species shown in his Table 2 from the relatively oceanic Creag Meagaidh suggest an assemblage equivalent to some of the samples included in E1 in the present study; in contrast to many samples of E1, however, mosses were almost absent and the lichens Porpidia tuberculosa and Rhizocarpon lavatum were notably scarce (probably due in part to the stones being embedded in soil in contrast to the situation in screes). Fryday also described the vegetation of the tops of boulders within a snow bed (cf. his Table 7). His relevés resemble moss-rich stands of E1, but there are also distinctive chionophilic species including Lecanora formosa, L. leptacina, Miriquidica griseoatra and Toninia squalescens. In the present study, a few similar samples (with Lecanora leptacina and Miriquidica griseoatra) were recorded in a snow bed on Beinn Heasgarnich, and referred provisionally to E1. He

pointed out that the species present are found outside Britain, but do not associate in a distinctive snow-bed community in other countries. In similar conditions of snow-cover duration in Norway, communities far less chionophilic in character are present, and the author ascribed this to the more oceanic British climate. The explanation appears to be that the typical British snow-bed species are not responding to duration of snow-cover as such, but to the climatic amelioration and damp conditions provided by snow-cover; in Norway the climate is likely to be more severe, even in places with a similar duration of snow-lie, and is unsuitable for these species.

Thus, on siliceous rocks, E1 appears to be one of the most characteristically oceanic of the communities described in the present study. It contains several species listed by Fryday (2002) as having a pronounced oceanic distribution in the British Isles, including *Micarea paratropa*, *Rhizocarpon anaperum*, *Stereocaulon plicatile* and *S. tornense*, as well as one occurrence of the rare *Catolechia wahlenbergii*. The community is most abundant in the damper climates of oceanic areas, and contains species of damp rock, which are not necessarily strongly oceanic in distribution, including *Immersaria athroocarpa*, *Ionaspis odora* and *Porpidia contraponenda s.s.* (the latter may prove to be oceanic). Other communities containing oceanic lichen species in Fryday's list include E3 (*Lithographa tesserata*, *Toninia thiopsora*), D7 (*Ainoa mooreana*), K6 (*Tylothallia biformigera*) and K7 (*Coccotrema citrinescens*).

The flora of limestone in highly oceanic areas is also distinctive. Some of the colourful species of less oceanic sites (*Aspicilia calcarea* and *Caloplaca* spp. of SL 6 and others) are rare or absent, so that outcrops can appear very bare at first glance. SL 15 was confined to Rassal and Inchnadamph; the Vulnerable *Hymenelia melanocarpa* occurs in this community at Inchnadamph, and at both sites the undescribed species *Opegrapha rassalensis* is widespread. This species is currently known to occur only at these sites. SL 12 is best-developed at the more oceanic sites.

At a national level, montane (rather than merely upland) habitats are important for lichen conservation; Church *et al* (2001) noted that 'Nearly a third of the Red List lichens are montane species found chiefly above 800 m and confined mainly to the Scottish Highlands'.

The montane flora of Britain is, of course, best developed in Scotland, but outliers in northern England and North Wales are regionally important. Fryday (1996) compared the lichen floras of several montane areas of Britain, dividing species into four zones related to broad zones of vascular plant dominated vegetation: Upland/Montane, Low-montane, Mid-montane and High-montane. Glen Coe was significantly richer than North Wales in Mid- and High-montane species; the latter category was virtually absent in North Wales. In turn, North Wales was richer than the Lake District. The richness of Glen Coe was attributed in part to the greater oceanicity of the site, resulting in montane species being able to occur at lower altitudes, and thus being able to utilise a larger area and greater diversity of rock types than in North Wales.

The richest site for montane calcicolous lichens in Britain is Ben Lawers. Gilbert *et al* (1988) ascribed the richness to a combination of calcareous bands within the mica-schist, the severe climate, and the rugged topography that provides a diversity of rocky habitats up to the summit. According to Gilbert *et al* the lichen flora of Ben Lawers could be considered as an impoverished example of that occurring in the more continental basic mountains of parts of Scandinavia, but was better regarded as a rich southern outlier of that type of vegetation, and

thus of international importance. Other examples of lichen-rich calcareous mountains mentioned by Gilbert *et al* are Beinn Heasgarnich, Carn Gorm, cliffs in Corrie Cheathaich on Creag Mhòr, Caenlochan (all mica-schist), Ben Hope (hornblende-schist), and an outcrop of sugar limestone on Ben Alder, the latter described by Gilbert *et al* (1982). Gilbert *et al* (1992) noted that the oceanic Ben Nevis range also carried some of the calcicole lichens previously thought to be restricted to the mica-schist mountains of the central Highlands.

At many of these sites, the montane calcicolous lichens are present in small quantity and rich areas are difficult to find. Phytosociological information on the communities in which they occur is almost lacking, represented only by lists of species mentioned as typical of certain habitats in certain sites. Montane calcicole lichens were poorly represented in samples made during the present survey. X1 represents some base-rich samples from the Ben Nevis range, and other more or less calcicolous species are scattered in several communities.

Important assemblages of bryophytes follow the same pattern. Britain has an internationally important oceanic bryophyte flora, much of which is found in upland Britain. Major habitats for oceanic bryophytes are deciduous woodland and oceanic-montane heath (Rothero 2003). The latter is the habitat for the 'Northern Atlantic mixed hepatic mat', where large hepatics can occur in dwarf-shrub heath or on block scree and cliffs (Ratcliffe 1968: 381). This community is unique to the British Isles, and several species found here have a very restricted world distribution (Rothero 2003). In the present survey, this assemblage was represented by some samples of SS P3, comprising stands over rock. Many examples of this hepatic assemblage are not distinctly saxicolous and are covered by NVC communities, mainly H20c and H21b, and also H14, U17 and U18 (Averis *et al*, 2004).

Montane base-rich rocks are a major habitat for rare bryophytes (Church *et al*, 2001). In the present survey, bryophyte-rich communities on calcareous siliceous rock include N1 and F8, but these do not cover the high-altitude calcareous habitats that are important for many Red Data Book bryophytes.

It should be stressed that the present survey was aimed at recording typical samples of vegetation, with no requirement to target rare species. The floristic tables should not be taken as a guide to the importance of each community for rare species.

The SACs visited contain some of the most important areas of rock habitat within upland Britain. Thus, leaving aside species and communities that are rare on a national scale, they are also essential for the conservation of British saxicolous vegetation in general. However, the SACs visited represent only a selection of those SACs which have Annex I rock habitats as qualifying features, or which are otherwise important for saxicolous vegetation. Also, there was insufficient time to visit more than a small part of some of the SACs, so that the notes below give at most a very brief comparison of the sites.

No two of the SACs visited carry the same range of saxicolous vegetation, and together they provide a range of conditions across climatic gradients and different rock types. Considering the Annex I habitats, on fine siliceous scree communities D1 and E1 represented the poles of a gradient between localities in areas of drier and of wetter climate respectively. E1 tended to predominate in western Scotland, but both were frequent in the Lake District. The siliceous chasmophytic community N1 was widespread, but was scarce at some sites apparently due to an absence of suitable crevices rather than differences of climate. This community was local

at all sites, dependent on suitable microtopography and on the presence of base-rich rock, so that a single SAC could not contain all the diversity shown in this community.

For these reasons, it is difficult to rank the SACs visited in terms of conservation importance. Within England, three of the SACs visited contained siliceous rocks and three contained limestone. Within the siliceous sites, only Leek Moors was visited within South Pennine Moors SAC, and the rock habitat here is still recovering from severe industrial pollution. Of the two other SACs, Lake District and North Pennines, the former is larger and much more varied in topography than the latter, and thus of greater importance for saxicolous communities, but in the North Pennines a montane element was recorded (provisionally within F1) which was not seen in the Lake District, apparently due to the colder and drier conditions on Cross Fell when compared to the Lake District. Dolerite was also wellrepresented in the North Pennines localities visited, giving a greater proportion of community grading from A2 to A1 in the samples recorded. Of the limestone-containing sites visited, Ingleborough and the Peak District Dales represent climatically damper and drier areas respectively, and thus complement each other. Ingleborough contained SL 13, SL 14 (crustose communities of cool, moist rocks) and SL 19 (moss-rich crevice community), not recorded in the Peak District, while the latter contained SL 1 and SL 2 (two communities of dry vertical or overhanging faces), not seen at Ingleborough. Limestone recorded at the North Pennines site was more similar to Ingleborough than to the Peak District Dales in terms of communities, but was less varied.

Within Wales, of the three SACs visited with siliceous rocks, Eryri is clearly the most important due to its greater area, more varied topography and greater area of high ground than Cadair Idris or the Brecon Beacons. Communities best developed in Eryri amongst these three sites include E1 (scree in areas of damp climate), W1 and X1 (two communities on base-rich rock). Cadair Idris can be regarded as an important outlier of the high ground of Eryri. The Brecon Beacons differs from the other two sites in the somewhat drier and warmer climate (reflected in the absence or scarcity of communities M1 and L1, for instance), and less rugged topography with smaller rock exposures. However, community V1 (a lichen community of damp and often soft calcareous rock) was recorded in the Brecon Beacons but not the other two sites.

The four siliceous sites in Scotland all contain an excellent range of communities, but reliable comparisons are difficult as only small parts of each could be covered. Beinn Heasgarnich and Ben Nevis were notable for base-rich montane communities placed here in X1. Of the three limestone sites visited in Scotland, Rassal and Inchnadamph were notable for the occurrence of SL 15, a crustose lichen community of high-rainfall regions.

4.3 Management

Saxicolous communities are generally less affected by grazing levels than terricolous communities, but indirectly the effects can be profound. Levels of grazing by domestic animals and deer can occasionally have a direct effect on saxicolous lichens. Fryday (2001b) reported browsing by sheep on the saxicolous macrolichen *Sphaerophorus globosus*, and mentioned that there are other cases where there is indirect evidence of damage. Gilbert (2000) described how macrolichens on boulders in an enclosure with domestic reindeer in Scotland had a severely reduced cover of macrolichens due to grazing. He also noted that the biomass of ground-living macrolichens was reduced, although cover and species diversity were unaffected. Fryday (2001b) described the indirect effects of grazing by examining the

(few) experimental grazing enclosures that were available in the uplands of Scotland, northern England and North Wales. For terricolous macrolichens, he found an increase of biomass with reduced grazing. The relationship of diversity with grazing level was less clear, but there was a relationship between vegetation height and species-richness. Tall grasses and tussock-forming bryophytes outgrew most lichens. In particular, the numbers of crustose species were reduced in taller vegetation, as low rocks and pebbles could be completely covered by vegetation. At Inchnadamph NNR he noted that 'limestone boulders and outcrops are prominent features outside the esclosures whereas inside they are submerged beneath a luxuriant cover of predominantly calcifuge vegetation'. Coppins (2003) also emphasised the negative effects of grazing exclosures, citing an example at Rassal Ashwood NNR where in addition to the effects on trees, rocks are smothered by ivy. Similar negative effects have been seen in woodlands in North Wales (pers. obs.) where grazing animals have been excluded.

Thus reduction of grazing is likely to affect small outcrops and boulders, and the bases of rock faces, by direct shading or engulfment by vascular plants and robust bryophytes. If heath is established, then there is an increased risk of damage by fire at some sites which are presently dominated by grassland. Fine screes are likely to be reduced in extent, due to stronger growth of vegetation, and reduction of physical disturbance by animals. In areas below the tree line, the establishment of woodland would be likely to affect most of the cryptogamic habitats present, with only the upper parts of tall cliffs and extensive block screes remaining unaffected. In unwooded sites, the presence of a single small tree can have a notable influence on the nearby vegetation, most obviously by causing an increase in the cover of bryophytes. If woodland or scrub becomes established, bryophyte-dominated communities are likely to become established at the expense of lichen communities on the upper surfaces of rocks; below overhangs it is possible that lichen-dominated communities which require shelter from rain will increase due to the additional shelter from wind and rain provided by trees. While some tree cover may increase the diversity of habitat available, any potential benefits need to be assessed on a site-by-site basis, especially since any new shade communities of a long-unwooded site may be species-poor.

Recreation pressures are a threat in some sites and habitats. Fryday (2001a) mentions disturbance from snow-boarders as a threat to snow bed vegetation, exacerbated at Ciste Mhearad by the proximity of the Cairngorm Chairlift. The provision of stone-built footpaths in popular areas is a successful way to reduce erosion by visitors, but near Wasdale Head in the Lake District in 2004, nearby block scree was being used as the source of stone. Blocks were being transported by helicopter, creating substantial gaps in the scree and damaging other blocks. SNH has developed a protocol to minimise damage due to the sourcing of stone locally for pathworks on statutory sites.

Non-native species are locally a potential threat. *Cotoneaster integrifolius* is a serious threat to limestone sites (e.g. Strath on Skye), and is likely to be almost impossible to control once established. It has the potential to bury all but the largest outcrops under thick mats of branches. Grazing is insufficient to control it, as it survives close grazing in turf as very low inconspicuous mats. In siliceous block scree, healthy saplings of Sitka Spruce (*Picea sitchensis*) have been seen great distances from mature specimens of this species.

4.4 Further work

The provisional classification of upland vegetation samples into communities, presented in this report, is based on visits to a small number of upland sites. A more robust treatment which could equal the degree of coverage achieved by the NVC would require many more samples from a much wider area. Some regions and habitats particularly poorly covered by the present survey include:

- the central and eastern Highlands, to contrast with the strongly oceanic sites in western Scotland already surveyed;
- montane base-rich siliceous rock, a very restricted habitat, but of major conservation significance;
- macrolichen communities: well-developed communities with taxa such as *Bryoria* and *Umbilicaria* were poorly developed at most sites visited;
- streams and lakes: the freshwater habitat is of considerable conservation significance;
- rock outcrops in woodland: a habitat of major conservation importance in upland Britain; a large part of the area surveyed in the present survey was below the natural tree line. Some of the scarce habitats in the treeless uplands would be better understood when compared with the more frequent examples in woodland.

5. Acknowledgements

Thanks are due to the nominated officers for the different statutory country nature conservation agencies:

Natural England: Alistair Crowle, Peterborough.

Countryside Council for Wales: Barbara Jones, Bangor. Scottish Natural Heritage: David Horsfield, Edinburgh.

Alan Orange was assisted in the field by a number of other lichenologists on various occasions, to whom thanks are due.

6. References

AVERIS, A.B.G. 1998a. A Classification of Bryophyte Communities in Scottish Highland Woods and Some Related Heaths and Mires. Unpublished manuscript, prepared May 1998.

AVERIS, A.B.G. 1998b. *Bryophyte Survey of Coed Rheidol NNR*. Unpublished report to Countryside Council for Wales.

AVERIS, A.B.G. 2000. *Bryophyte survey of Rassal SSSI/NNR*. Report to Scottish Natural Heritage.

AVERIS, A.B.G. & AVERIS, A.M. 1999. *Vegetation survey of Ben Lui, 1998.* Report to Scottish Natural Heritage.

AVERIS, A.M., AVERIS, A.B.G., BIRKS, H.J.B., HORSFIELD, D., THOMPSON, D.B.A. & YEO, M.J.M. 2004. *An Illustrated Guide to British Upland Vegetation*. Peterborough: Joint Nature Conservation Committee.

BLOCKEEL, T.L. & LONG, D.G. 1998. A Check-list and Census Catalogue of British and Irish Mosses. Cardiff: British Bryological Society.

CHURCH, J.M., HODGETTS, N.G., PRESTON, C.D. & STEWART, N.F. 2001. *British Red Data Books: Mosses and Liverworts*. Peterborough: Joint Nature Conservation Committee.

COPPINS, B.J. 2002. *Checklist of Lichens of Great Britain and Ireland*. London: British Lichen Society.

COPPINS, B.J. 2003. Lichen conservation in Scotland. *Botanical Journal of Scotland* **55**: 27-38.

FRYDAY, A.M. 1996. The lichen vegetation of some previously overlooked high-level habitats in North Wales. *Lichenologist* **28:** 521-541.

FRYDAY, A.M. 2001a. The lichen vegetation associated with areas of late snow-lie in the Scottish Highlands. *Lichenologist* **33**: 121-150.

FRYDAY, A.M. 2001b. Effects of grazing animals on upland/montane lichen vegetation in Great Britain. *Botanical Journal of Scotland* **54:** 1-19.

FRYDAY, A.M. 2002. Distribution and importance of the lichen vegetation of the Scottish Highlands. *Botanical Journal of Scotland* **54:** 133-151.

GILBERT, O.L. 2000. The New Naturalist: Lichens. London: HarperCollins Publishers.

GILBERT, O.L., FOX, B.W. & PURVIS, O.W. 1982. The lichen flora of a high-level limestone-epidiorite outcrop in the Ben Alder range, Scotland. *Lichenologist* **14:** 165-174.

GILBERT, O.L., COPPINS, B.J. & FOX, B.W. 1988. The lichen flora of Ben Lawers. *Lichenologist* **20:** 201-243.

GILBERT, O. L., FRYDAY, A. M., GIAVARINI, V. J. AND COPPINS, B. J. 1992. The lichen vegetation of high ground in the Ben Nevis range, Scotland. *Lichenologist*, **24**(1): 43-56.

HILL, M.O. 1979. TWINSPAN - A FORTRAN Program for arranging Multivariate Data in an Ordered Two-Way Table by Classification of the Individuals and the Attributes. Cornell University, Department of Ecology and Systematics, Ithaca, New York.

JAMES, P.W., HAWKSWORTH, D.L. & ROSE, F. 1977. Lichen communities in the British Isles; a preliminary conspectus. In *Lichen Ecology* (SEAWARD, M.R.D., ed): 296-413.

JOHN, D.M., WHITTON, B.A. & BROOK, A.J. 2002. *The Freshwater Algal Flora of the British Isles*. Cambridge: Cambridge University Press.

MALLOCH, A.J.C. 1997. VESPAN III. A Computer Package to Handle and Analyse Multivariate and Species Distribution Data for WINDOWS NT and WINDOWS 95. Lancaster: Institute of Environmental and Biological Sciences, University of Lancaster.

MCCARTHY, P.M. 1983. The composition of some calcicolous lichen communities in the Burren, western Ireland. *Lichenologist* **15**: 231-248.

MCLEOD, C.R., YEO, M., BROWN, A.E., BURN, A.J., HOPKINS, J.J., & WAY, S.F. (eds.) 2005. *The Habitats Directive: selection of Special Areas of Conservation in the UK*. 2nd edition. Joint Nature Conservation Committee, Peterborough. www.jncc.gov.uk/SACselection

ORANGE, A. 2002. *Upland Saxicolous Survey: General Introduction and Literature Review*. Report to English Nature.

PENTECOST, A. 1980. The lichens and bryophytes of rhyolite and pumice-tuff rock outcrops in Snowdonia, and some factors affecting their distribution. *Journal of Ecology* **68**: 251-267.

RATCLIFFE, D.A. 1968. An ecological account of Atlantic bryophytes in the British Isles. *New Phytologist* **67:** 365-439.

RINDI, F. & GUIRY, M.D. 2002. Diversity, life history, and ecology of *Trentepohlia* and *Printzina* (Trentepohliales, Chlorophyta) in urban habitats in western Ireland. *Journal of Phycology* **38:** 39-54.

RODWELL, J.S. 1991-2000. *British Plant Communities. Vols. 1-5*. Cambridge: Cambridge University Press.

ROTHERO, G. 2003. Bryophyte conservation in Scotland. *Botanical Journal of Scotland* **55:** 17-26.

STACE, C. 1997. *New Flora of the British Isles*. 2nd edition. Cambridge: Cambridge University Press.

Appendix 1 List of species recorded during the survey

Lichens

Nomenclature follows Coppins (2002) unless noted below

Acarospora cervina

Acarospora fuscata

Acarospora nitrophila

Acarospora sinopica

Acarospora smaragdula

Acrocordia conoidea

Acrocordia salweyi

Adelolechia pilati

Agonimia tristicula

Ainoa mooreana

Allantoparmelia alpicola

Amygdalaria consentiens

Amygdalaria pelobotryon

Arctoparmelia incurva

Arthonia arthonioides

Arthonia lapidicola

Arthopyrenia saxicola

Arthrorhaphis citrinella

Aspicilia caesiocinerea

Aspicilia calcarea

Aspicilia cinerea

Aspicilia contorta subsp. contorta

Aspicilia contorta subsp. hoffmanniana

Aspicilia epiglypta

Aspicilia grisea

Aspicilia intermutans

Bacidia bagliettoana

Bacidia fuscoviridis

Bacidia sabuletorum

Baeomyces carneus

Baeomyces placophyllus

Baeomyces rufus

Belonia nidarosiensis

Biatora tetramera/vernalis

Botryolepraria lesdainii

(Lepraria lesdainii in 2002 checklist)

Bryoria fuscescens

Buellia aethalea

Two apparently different morphs were sometimes observed growing together.

Buellia ocellata

Buellia uberior

Caloplaca alociza

Caloplaca arenaria

Caloplaca aurantia

Caloplaca chlorina Caloplaca cirrochroa Caloplaca citrina

This species in the sense of the 2002 checklist has been revised by Arup (2006); most records made during the survey refer to the aggregate species (Community SL 7)

is based on C. citrina s.s.

Caloplaca decipiens Caloplaca dichroa

Arup (2006); formerly included in *Caloplaca citrina*; probably frequent at some sites visited during the survey.

Caloplaca flavescens Caloplaca flavocitrina

Mostly not distinguished from C. citrina during the survey.

Caloplaca flavovirescens Caloplaca holocarpa Caloplaca lactea Caloplaca obliterans Caloplaca ochracea Caloplaca saxicola Caloplaca variabilis Calvitimela aglaea

Candelariella aurella

Candelariella coralliza

Candelariella medians

Carbonea vorticosa

Catapyrenium lachneum

Catapyrenium pilosellum

Catapyrenium rufescens Catillaria atomarioides

Catillaria chalybeia var. chalybeia

Catillaria lenticularis

Catolechia wahlenbergii

Cetraria aculeata

Cetraria islandica

Cetraria muricata

Cetrelia olivetorum

Chromatochlamys muscorum

Cladonia alpina

Cladonia bellidiflora

Cladonia caespiticia

Cladonia cervicornis ssp. cervicornis

Cladonia chlorophaea

Cladonia coniocraea

Cladonia crispata var. cetrariiformis

Cladonia cyathomorpha

Cladonia digitata

Cladonia diversa

Cladonia floerkeana

Cladonia furcata

Cladonia gracilis

Cladonia macilenta

Cladonia pocillum

Cladonia polydactyla

Cladonia portentosa

Cladonia pyxidata

Cladonia ramulosa

Cladonia squamosa var. squamosa

Cladonia squamosa var. subsquamosa

Cladonia subcervicornis

Cladonia uncialis

Claurouxia chalybeoides

Clauzadea immersa

Clauzadea metzleri

Clauzadea monticola

Clauzadeana macula

Coccotrema citrinescens

Collema auriforme

Collema callopismum

Collema crispum

Collema cristatum

Collema fuscovirens

Collema glebulentum

Collema multipartitum

Collema polycarpon

Collema tenax (including var. ceranoides)

Collemopsidium caesium

(Pyrenocollema caesium in 2002 checklist)

Cornicularia normoerica

Cystocoleus ebeneus

Dermatocarpon miniatum

Dictyonema interruptum

Dimerella lutea

Dimerella pineti

Diploicia canescens

Diploschistes muscorum

Diploschistes scruposus

Diplotomma alboatrum

Diplotomma venustum

Dirina massiliensis f. sorediata

Enterographa hutchinsiae

Enterographa zonata

Ephebe lanata

Epigloea medioincrassata

Epigloea soleiformis

Evernia prunastri

Farnoldia jurana

Flavoparmelia caperata

Frutidella caesioatra

Fuscidea austera

Fuscidea cyathoides

Fuscidea gothoburgensis

Fuscidea intercincta

Fuscidea kochiana

Fuscidea lygaea

Fuscidea praeruptorum

Fuscidea recensa

Fuscopannaria praetermissa

Graphis scripta

Gyalecta jenensis

Gyalidea fritzei

Gyalidea hyalinescens

Gyalideopsis sp.

Haematomma ochroleucum

var. ochroleucum

Haematomma ochroleucum

var. porphyrium

Hymenelia epulotica

Hymenelia heteromorpha

Hymenelia melanocarpa

Hymenelia prevostii

Hypogymnia physodes

Hypogymnia tubulosa

Hypotrachyna britannica

Hypotrachyna laevigata

Hypotrachyna revoluta

Hypotrachyna taylorensis

Immersaria arthroocarpa

Ionaspis chrysophana

Ionaspis lacustris

Ionaspis odora

Koerberiella wimmeriana

Lasallia pustulata

Lecanactis dilleniana

Lecanactis latebrarum

Lecania baeomma

Lecania cuprea

Lecania erysibe

Lecania inundata

Lecania rabenhorstii

Lecania turicensis

Lecanora agardhiana

Lecanora albescens

Lecanora crenulata

Lecanora dispersa

Lecanora ecorticata

Lecanora epanora

Lecanora expallens

Lecanora flotowiana

Lecanora gangaleoides

Lecanora intricata

Sorediate morphs occur.

This is an apparently undescribed species.

Lecanora muralis

Lecanora orosthea

Lecanora polytropa

Lecanora rupicola

Lecanora soralifera

Lecanora subaurea

Lecanora subcarnea

Lecanora sulphurea

Lecanora xanthostoma

Lecidea confluens

Lecidea fuliginosa

Lecidea fuscoatra

Lecidea hypnorum

Lecidea lactea

Lecidea lapicida

Lecidea lithophila

Lecidea paupercula

Lecidea phaeops

Lecidea plana

Lecidea promixta

Lecidea pycnocarpa f. pycnocarpa

Lecidea pycnocarpa f. sorediata

Lecidea swartzioidea

Lecidella carpathica

Lecidella scabra

Lecidella stigmataea

Lemmopsis arnoldiana

Lempholemma botryosum

Lempholemma cladodes

Lempholemma polyanthes

Lempholemma radiatum

Lepraria atlantica

Lepraria bergensis

Lepraria borealis

Recently recorded from Britain, not in 2002 checklist. Now considered distinct from *L. caesioalba*, but some records of that species made during survey may not be identifiable now.

Lepraria caesioalba

Lepraria crassissima

Lepraria diffusa (Leproloma

diffusum in 2002 checklist)

Lepraria eburnea

Lepraria elobata

Lepraria humida

Described by Bayerová & Orange (2006).

Lepraria incana

Lepraria lobificans

Lepraria membranacea

(Leproloma membranaceum in 2002 checklist)

Lepraria neglecta

Lepraria nivalis

Lepraria rigidula

Lepraria vouauxii (Leproloma

vouauxii in 2002 checklist)

Leproplaca chrysodeta

Leproplaca xantholyta

Leptogium diffractum

Leptogium gelatinosum

Leptogium massiliense

Leptogium plicatile

Leptogium schraderi

Leptogium teretiusculum

Leptogium turgidum

Lithographa tesserata

Loxospora elatina

Massalongia carnosa

Megalaria pulverea

Melanelia commixta

Melanelia fuliginosa subsp. fuliginosa

Melanelia fuliginosa subsp. glabratula

Menegazzia terebrata

Micarea angulosa Coppins ad int.

This is an undescribed species with angular conidia of a unique shape.

Micarea bauschiana

Micarea botryoides

Micarea coppinsii

Micarea leprosula

Micarea lignaria var. endoleuca

Micarea lignaria var. lignaria

Micarea lutulata

Micarea marginata

Micarea myriocarpa

Micarea paratropa

Micarea peliocarpa

Micarea prasina

Micarea subnigrata

Micarea subviridescens

Micarea sylvicola

Micarea ternaria

Micarea tuberculata

Miriquidica complanata

Miriquidica griseoatra

Miriquidica leucophaea

Miriquidica lulensis

Moelleropsis nebulosa

Mycoblastus caesius

Mycoblastus sanguinarius

Myxobilimbia lobulata

Myxobilimbia sabuletorum

Neofuscelia loxodes

Neofuscelia verruculifera

Nephroma parile

Normandina pulchella

Ochrolechia androgyna

Ochrolechia frigida

Ochrolechia inaequatula

Ochrolechia parella

Ochrolechia tartarea

Omphalina ericetorum

Opegrapha calcarea

Opegrapha dolomitica

Opegrapha gyrocarpa

Opegrapha rassalensis Coppins

ad int.

Opegrapha saxatilis

Ophioparma ventosa

Parmelia discordans

Parmelia omphalodes

Parmelia saxatilis

Parmelia sulcata

Peltigera hymenina

Peltigera leucophlebia

Peltigera membranacea

Peltigera praetextata

Peltigera rufescens

Pertusaria albescens

Pertusaria amara

Pertusaria aspergilla

Pertusaria corallina

Pertusaria excludens

Pertusaria flavicans

Pertusaria hemisphaerica

Pertusaria lactea

Pertusaria pertusa

Pertusaria pseudocorallina

Petractis clausa

Phaeophyscia orbicularis

Phlyctis argena

Physcia adscendens

Physcia caesia

Pilophorus strumaticus

Pink Unknown lichen

This is an undescribed species, which probably does not belong in *Opegrapha*.

This is an unidentified species, apparently distinct and not a poorly developed form of a common species; the thallus is completely endolithic, pinkish, and sometimes with very inconspicuous pycnidia with short, rodshaped conidia.

Placopsis lambii Placynthiella icmalea Placynthium asperellum Placynthium flabellosum Placynthium garovaglii

This species has been confused with *P. hungaricum*, but some material has recently been confirmed by P.M.

Jørgensen.

Placynthium hungaricum

Recently recorded for Britain; material determined by

P.M. Jørgensen.

Placynthium lismorense

The distinction of this species from *P. subradiatum* is uncertain, and it has been mostly included within that species in the floristic tables, but material has recently

Some material recently confirmed by P.M. Jørgensen.

been confirmed by P.M. Jørgensen.

Placynthium nigrum Placynthium subradiatum

Placynthium tremniacum

Platismatia glauca Polyblastia albida Polyblastia cruenta Polyblastia cupularis Polyblastia deminuta Polyblastia dermatodes Polyblastia melaspora *Polyblastia theleodes* Polysporina simplex Porina chlorotica

Porina guentheri var. guentheri

Porina lectissima Porina linearis

Porina mammillosa/sudetica Metamelaena umbonata Porpidia cinereoatra Porpidia contraponenda Porpidia crustulata

Porpidia flavocruenta

Recently described by Fryday (2005); for most of the survey this was included within *P. macrocarpa*. Some

material was available for checking, but the distinction between this and *P. macrocarpa* proved to be difficult

and may need more study.

Porpidia hydrophila

Porpidia irrigua Orange ad int.

This is an undescribed species with a similar chemistry

to P. contraponenda; the two species were separated

throughout the survey.

Recently described by Fryday (2005); for much of the Porpidia islandica

survey this was included within *P. macrocarpa*.

Porpidia lowiana Porpidia macrocarpa Porpidia melinodes Porpidia pachythallina

Porpidia platycarpoides

Porpidia rugosa (Porpidia

glaucophaea in 2002 checklist)

Porpidia soredizodes Porpidia speirea

Recently described by Fryday (2005).

Porpidia striata Recently described by Fryday (2005); for much of the

survey this was included within *P. macrocarpa*.

Porpidia superba f. sorediata Porpidia superba f. superba

Porpidia tuberculosa

Protoblastenia calva Not separated from P. lilacina (see below) for most of

the survey.

Protoblastenia cyclospora Protoblastenia incrustans Protoblastenia lilacina

Only recently recognised in Britain; many records of *P*.

calva are likely to refer to this species.

Protoblastenia rupestris Protopannaria pezizoides Protoparmelia badia

Protothelenella corrosa Pseudephebe pubescens

Pseudevernia furfuracea var. ceratea

Psilolechia clavulifera Psilolechia leprosa

Psilolechia lucida

Psora lurida

Pyrenopsis subareolata

Racodium rupestre

Ramalina polymorpha

Ramalina siliquosa

Ramalina subfarinacea

Rhizocarpon alpicola

Rhizocarpon anaperum

Rhizocarpon cinereovirens

Rhizocarpon copelandii

Rhizocarpon geographicum

Rhizocarpon hochstetteri

Rhizocarpon infernulum

Rhizocarpon lavatum

Rhizocarpon lecanorinum

Rhizocarpon oederi

Rhizocarpon petraeum

Rhizocarpon polycarpum

Rhizocarpon reductum

Rhizocarpon sublavatum

Rhizocarpon umbilicatum

Rimularia furvella

Rimularia gyrizans

Rimularia intercedens

Rimularia mullensis

Rinodina atrocinerea

Rinodina bischoffii

Rinodina immersa

Ropalospora lugubris (sorediate)

Sagiolechia protuberans

Sarcogyne regularis Schaereria cinereorufa Schaereria fuscocinerea Scoliciosporum umbrinum Solenopsora candicans Solorina saccata Sphaerophorus fragilis Sphaerophorus globosus Sporastatia polyspora Squamarina cartilaginea Staurothele bacilligera Staurothele caesia Staurothele guestphalica Staurothele hymenogonia Staurothele rugulosa Staurothele rupifraga Staurothele succedens Stereocaulon evolutum Stereocaulon leucophaeopsis Stereocaulon plicatile

Stereocaulon spathuliferum Stereocaulon tornense

Stereocaulon vesuvianum Strigula stigmatella

Tephromela atra Tephromela grumosa Tephromela pertusarioides Thelidium decipiens Thelidium fontigenum Thelidium impressum Thelidium incavatum Thelidium minutulum Thelidium papulare Thelidium pluvium Thelidium pyrenophorum Toninia aromatica Toninia sedifolia Toninia thiopsora Toninia verrucarioides Trapelia coarctata Trapelia involuta Trapelia obtegens Trapelia placodioides Trapeliopsis flexuosa Trapeliopsis granulosa Trapeliopsis pseudogranulosa Trapeliopsis wallrothii

Most material was sterile and could not be separated from *S. tornense*

Most material was sterile and could not be separated from *S. plicatile*.

The varieties separated in the 2002 checklist are currently not recognised.

Tremolechia atrata

Tuckermannopsis chlorophylla

Tylothallia biformigera

Umbilicaria cylindrica

Umbilicaria deusta

Umbilicaria hirsuta

Umbilicaria polyphylla

Umbilicaria proboscidea

Umbilicaria torrefacta

Usnea flammea

Verrucaria aethiobola

Verrucaria baldensis

Verrucaria caerulea

Verrucaria calciseda

Verrucaria dufourii

Some records were not distinguished from

V. pinguicula.

Verrucaria elaeina

Verrucaria fuscella

Taxonomy and nomenclature follows Orange (2004); not separated from *V. polysticta* during most of the

survey.

Verrucaria fusconigrescens

Verrucaria hochstetteri

Verrucaria hydrela

Verrucaria macrostoma

Verrucaria margacea

Verrucaria muralis

Verrucaria nigrescens

Verrucaria phaeosperma

Verrucaria pinguicula

Verrucaria viridula

Verrucaria polysticta Taxonomy and nomenclature follows Orange (2004);

not separated from V. fuscella during most of the

Some records were not distinguished from *V. dufourii*.

survey.

 $X an tho parmelia\ conspersa$

Xanthoria calcicola

Xanthoria candelaria

Xanthoria parietina

Bryophytes

Bryophyte names follow Blockeel & Long (1998)

Amblystegium serpens

Amphidium lapponicum

Amphidium mougeotii

Anastrepta orcadensis

Anastrophyllum minutum

Andreaea alpina

Andreaea megistospora

Andreaea mutabilis

Andreaea rothii ssp. falcata Andreaea rothii ssp. rothii

Sterile material was not always distinguishable from *A. megistospora*.

Andreaea rupestris

Aneura pinguis

Anoectangium aestivum

Anomobryum julaceum

Anthelia julacea

Antitrichia curtipendula

Apometzgeria pubescens

Barbilophozia atlantica

Barbilophozia attenuata

Barbilophozia floerkei

Barbula unguiculata

Bartramia pomiformis

Bazzania tricrenata

Blepharostoma trichophyllum

Blindia acuta

Brachydontium trichodes

Brachythecium plumosum

Brachythecium populeum

Brachythecium rivulare

Breutelia chrysocoma

Bryoerythrophyllum recurvirostrum

Bryum alpinum

Bryum argenteum

Bryum capillare

Bryum pallens

Bryum pseudotriquetrum

Calliergonella cuspidata

Calypogeia arguta

Calypogeia fissa

Calypogeia muellerana

Campylium chrysophyllum

Campylium stellatum

Campylopus atrovirens

Campylopus flexuosus

Campylopus introflexus

Campylopus setifolius

Cephalozia bicuspidata

Cephaloziella spp.

Cololejeunea calcarea

Conocephalum conicum

Cratoneuron filicinum

Ctenidium molluscum

Cynodontium bruntonii

Dichodontium pellucidum

Dicranella heteromalla

Dicranella palustris

The recently described *C. salebrosum* was not distinguished during the survey.

Dicranella varia

Dicranodontium uncinatum

Dicranoweisia cirrata

Dicranum bonjeanii

Dicranum fuscescens

Dicranum majus

Dicranum scoparium

Didymodon fallax

Didymodon ferrugineus

Didymodon insulanus

Didymodon rigidulus

Didymodon sinuosus

Didymodon spadiceus

Didymodon vinealis

Diphyscium foliosum

Diplophyllum albicans

Distichium capillaceum

Ditrichum gracile

Ditrichum zonatum var. scabrifolium

Ditrichum zonatum var. zonatum

Dounia ovata

Encalypta ciliata

Encalypta streptocarpa

Eucladium verticillatum

Eurhynchium crassinervium

Eurhynchium hians

Eurhynchium praelongum

Eurhynchium pumilum

Eurhynchium striatum

Fissidens adianthoides

Fissidens dubius

Fissidens gracilifolius

Fissidens osmundoides

Fissidens pusillus

Fissidens taxifolius

Fissidens viridulus

Frullania fragilifolia

Frullania tamarisci

Grimmia curvata

Grimmia dissimulata

Recently recorded from Britain, not in the 1998 checklist.

Grimmia donniana

Grimmia funalis

Grimmia pulvinata

Grimmia torquata

Grimmia trichophylla

Gymnocolea inflata

Gymnomitrion concinnatum

Gymnomitrion crenulatum

Gymnomitrion obtusum

Gymnostomum aeruginosum

Hedwigia integrifolia

Herbertus stramineus

Heterocladium heteropterum

Homalothecium lutescens

Homalothecium sericeum

Hookeria lucens

Hygrohypnum luridum

Hylocomium brevirostre

Hylocomium splendens

Hymenostylium insigne

Hymenostylium recurvirostrum

Hyocomium armoricum

Hypnum andoi

Hypnum callichroum

Hypnum cupressiforme

Hypnum jutlandicum

Hypnum lacunosum

Hypnum resupinatum

Isopterygiopsis pulchella

Isothecium alopecuroides

Isothecium holtii

Isothecium myosuroides var. brachythecioides

Isothecium myosuroides var. myosuroides

Jungermannia atrovirens

Jungermannia exsertifolia

Jungermannia pumila

Jungermannia sphaerocarpa

Kiaeria blyttii

Kiaeria falcata

Kiaeria starkei

Leiocolea alpestris

Leiocolea bantriensis

Lejeunea cavifolia

Lejeunea lamacerina

Lejeunea patens

Lepidozia pearsonii

Lepidozia reptans

Leptodontium flexifolium

Lophocolea bidentata subsp. rivularis

Lophozia incisa

Lophozia opacifolia

Lophozia sudetica

Lophozia ventricosa

Marsupella adusta

Marsupella alpina

Marsupella emarginata

Metzgeria conjugata

Metzgeria furcata

Metzgeria temperata

Microlejeunea ulicina

Mnium hornum

Mnium marginatum

Mnium stellare

Mnium thomsonii

Moerckia blytii

Molendoa warburgii

Mylia taylorii

Nardia compressa

Nardia scalaris

Neckera complanata

Neckera crispa

Oligotrichum hercynicum

Orthodontium lineare

Orthothecium intricatum

Orthothecium rufescens

Orthotrichum anomalum

Orthotrichum cupulatum

Palustriella commutata var. commutata

Pellia endiviifolia

Pellia epiphylla

Philonotis fontana

Philonotis tomentella

Plagiobryum zieri

Plagiochila porelloides

Plagiochila punctata

Plagiochila spinulosa

Plagiomnium affine

Plagiomnium elatum

Plagiomnium rostratum

Plagiomnium undulatum

Plagiopus oederianus

Plagiothecium denticulatum var.

obtusifolium

Plagiothecium succulentum

Plagiothecium undulatum

Pleurozium schreberi

Pogonatum aloides

Pogonatum urnigerum

Pohlia annotina

Pohlia cruda

Pohlia drummondii

Pohlia elongata var. elongata

Pohlia ludwigii

Pohlia melanodon

Pohlia nutans

Polytrichum alpinum

Polytrichum commune

Polytrichum formosum

Polytrichum juniperum

Polytrichum piliferum

Porella platyphylla

Preissia quadrata

Pseudoleskeella catenulata var. catenulata

Pseudotaxiphyllum elegans

Pterygynandrum filiforme

Ptilidium ciliare

Ptychomitrium polyphyllum

Racomitrium aciculare

Racomitrium affine

Racomitrium aquaticum

Racomitrium ellipticum

Racomitrium ericoides

Racomitrium fasciculare

Racomitrium heterostichum

Racomitrium lanuginosum

Racomitrium sudeticum

Radula complanata/lindenbergiana

Reboulia hemisphaerica

Rhabdoweisia crispata

Rhizomnium punctatum

Rhynchostegiella tenella

Rhytidiadelphus loreus

Rhytidiadelphus squarrosus

Rhytidiadelphus triquetrus

Rhytidium rugosum

Riccardia chamedryfolia

Saccogyna viticulosa

Sanionia uncinata

Scapania aequiloba

Scapania aspera

Scapania compacta

Scapania degenii

Scapania gracilis

Scapania gymnostomophila

Scapania nimbosa

Scapania ornithopodioides

Scapania undulata

Schistidium apocarpum

Schistidium crassipilum

Schistidium robustum

Schistidium strictum

Scleropodium purum

Seligeria acutifolia

Seligeria donniana

Seligeria recurvata

Seligeria trifaria

Sphagnum denticulatum

Sphagnum papillosum

Sphagnum russowii

Sphagnum subnitens

Syntrichia intermedia

Tetralophozia setiformis

Tetrodontium brownianum

Thamnobryum alopecurum

Thuidium tamariscinum

Tortella tortuosa

Tortula muralis

Tortula subulata var. subulata

Trichostomum brachydontium

Trichostomum crispulum

Trichostomum tenuirostre

Tritomaria quinquedentata

Weissia controversa

Zygodon viridissimus var. viridissimus

Algae

Names of algae follow John et al (2002)

'fuzzy alga'

An unidentified species comprising short chains of bulging cells, apparently identifiable in the field, and very common.

Nostoc spp.
Prasiola crispa
Rivularia haematites
Scytonema spp.
Stigonema ocellatum
Stigonema spp.
Tolypothrix tenuis var. calcarata

Tolypothrix tenuis vai Trentepohlia aurea

Trentepohlia iolithus

Trentepohlia sp.

Zygogonium ericetorum

Vascular plants

Names of vascular plants follow Stace (1997)

Agrostis canina

Agrostis capillaris

Agrostis stolonifera

Agrostis vinealis

Alchemilla alpina

Alchemilla glabra

Anemone nemorosa

Angelica sylvestris

Anthoxanthum odoratum

Arabis hirsuta

Arenaria serpyllifolia ssp. serpyllifolia

Asplenium adiantum-nigrum

Asplenium ruta-muraria

Asplenium trichomanes

Asplenium viride

Avenula pratensis

Bellis perennis

Brachypodium sylvaticum

Bromus ramosus

Calluna vulgaris

Campanula rotundifolia

Cardamine flexuosa

Cardamine hirsuta

Cardamine pratensis

Carex binervis

Carex flacca

Carex pulicaris

Cerastium fontanum

Cerastium semidecandrum

Chrysoplenium oppositifolium

Circaea × intermedia

Cochlearia pyrenaica

Crepis paludosa

Cryptogramma crispa

Cystopteris fragilis

Dactylis glomerata

Deschampsia cespitosa

Deschampsia flexuosa

Digitalis purpurea

Diphasiastrum alpinum

Dryas octopetala

Dryopteris affinis

Dryopteris dilatata

Dryopteris filix-mas

Epilobium brunnescens

Epilobium montanum

Erophila verna

Euphrasia spp.

Festuca filiformis

Festuca ovina

Festuca rubra

Festuca vivipara

Filipendula ulmaria

Fragraria vesca

Fraxinus excelsior (seedlings)

Galium aparine

Galium saxatile

Geranium lucidum

Geranium molle

Geranium robertianum

Helianthemum nummularium

Hieracium spp.

Holcus lanatus

Holcus mollis

Huperzia selago

Hymenophyllum wilsoni

Hypericum pulchrum

Juncus effusus

Koeleria macrantha

Leucanthemum vulgare

Linum catharticum

Luzula campestris/multiflora

Luzula sylvatica

Minuartia verna

Molinia caerulea

Mycelis muralis

Nardus stricta

Oxalis acetosella

Oxyria digyna

Phegopteris connectilis

Pinguicula vulgaris

Plantago maritima

Poa alpina

Poa pratensis agg.

Polygala spp.

Polygonum viviparum

Polypodium vulgare

Polystichum lonchitis

Polystichum setiferum

Potentilla sterilis

Primula vulgaris

Prunella vulgaris

Pteridium aquifolium

Ranunculus acris

Rumex acetosa

Sagina procumbens

Salix herbacea

Saxifraga aizoides

Saxifraga hypnoides

Saxifraga oppositifolia

Saxifraga stellaris

Saxifraga tridactylites

Scabiosa columbaria

Sedum acre

Sedum anglicum

Sedum rosea

Selaginella selaginoides

Sesleria albicans

Silene acaulis

Solidagao virgaurea

Stachys officinalis

Stellaria alsine
Succisa pratensis
Taraxacum spp.
Thalictrum minus
Thymus polytrichus
Umbilicus rupestris
Vaccinium myrtillus
Vaccinium vitis-idaea
Veronica hederifolia
Viola riviniana

References for Appendix 1:

ARUP, U. 2006. A new taxonomy of the *Caloplaca citrina* group in the Nordic countries, except Iceland. *Lichenologist* **38:** 1-20.

BAYEROVÁ, S. & ORANGE, A. 2006. Three new species of *Lepraria* (Ascomycota, Stereocaulaceae) containing fatty acids and atranorin. *Lichenologist* **38:** 503-513.

BLOCKEEL, T.L. & LONG, D.G. 1998. A Check-list and Census Catalogue of British and Irish Mosses. Cardiff: British Bryological Society.

COPPINS, B.J. 2002. *Checklist of Lichens of Great Britain and Ireland*. London: British Lichen Society.

FRYDAY, A.M. 2005. The genus *Porpidia* in northern and western Europe, with special emphasis on collections from the British Isles. *Lichenologist* **37:** 1-36.

JOHN, D.M., WHITTON, B.A. & BROOK, A.J. 2002. *The Freshwater Algal Flora of the British Isles*. Cambridge: Cambridge University Press.

ORANGE, A. 2004. The *Verrucaria fuscella* group in Great Britain and Ireland. *Lichenologist* **36:** 173-182.

STACE, C. 1997. *New Flora of the British Isles*. 2nd edition. Cambridge: Cambridge University Press.

Appendix 2:Amalgamation of species used during TWINSPAN analysis

Amalgamation of recorded taxa before TWINSPAN analysis was necessary when:

- 1. distinct taxa were not consistently separated due to changes in taxonomy, or misidentification of some samples;
- when a proportion of material could not be identified as it was juvenile or sterile.

Vascular plants, and most algae, were omitted from analyses.

The table below lists most of the aggregations used before analysis.

Taxon as recorded	Aggregated with
Siliceous samples	
Andreaea megistospora	Andreaea rothii/megistospora
Andreaea rothii	
Andreaea rothii subsp. falcata	
Andreaea rothii subsp. rothii	
Andreaea rothii/megistospora	
Anomobryum filiforme	Anomobryum julaceum
Anomobryum filiforme var.	
concinnatum	
Anomobryum julaceum	
Anomobryum julaceum var. julaceum	
Aspicilia cinerea	Aspicilia cinerea agg.
Aspicilia cinerea agg.	
Aspicilia cinerea agg./grisea	
Aspicilia cinerea/grisea	
Aspicilia epiglypta	
Aspicilia intermutans	
Aspicilia grisea	Aspicilia grisea agg.
Aspicilia grisea agg.	
Bryum capillare var. capillare	Bryum capillare
Bryum capillare	
Catillaria chalybeia	Catillaria chalybeia
Catillaria chalybeia var. chalybeia	
Cephaloziella cf. divaricata	Cephaloziella spp.
Cephaloziella spp.	
Cladonia cervicornis	Cladonia cervicornis
Cladonia cervicornis ssp. cervicornis	
Cladonia alpina	Cladonia alpina/macilenta
Cladonia macilenta	
Cladonia pocillum	Cladonia pocillum/pyxidata
Cladonia pyxidata	
Cladonia squamosa var. squamosa	Cladonia squamosa
Cladonia squamosa var. subsquamosa	

Conocephalum conicum	Conocephalum conicum/salebrosum
Conocephalum salebrosum	Conocephainn contents satebrosum
Conocephalum conicum/salebrosum	
Haematomma ochroleucum (green)	Haematomma ochroleucum (var. ochroleucum)
Haematomma ochroleucum (grey)	,
Haematomma ochroleucum var.	
ochroleucum	
Haematomma ochroleucum var.	
ochroleucum	
Haematomma ochroleucum var.	
porphyrium	
Lecidea lacteal	Lecidea lactea/swartzioidea
Lecidea lactea/swartzioidea	
Lecidea swartzioidea	
Lepraria borealis	Lepraria caesioalba agg.
Lepraria caesioalba	1
Marsupella emarginata	Marsupella emarginata
Marsupella emarginata	,
var. ?pearsonii	
Marsupella emarginata var.	
emarginata	
Micarea lignaria	Micarea lignaria
Micarea lignaria var. endoleuca	
Micarea lignaria var. lignaria	
Palustriella commutata	Palustriella commutata
Palustrillea commutate var.	
commutata	
Porpidia crustulata	Porpidia macrocarpa agg.
Porpidia flavocruenta	
Porpidia islandica	
Porpidia macrocarpa	
Porpidia macrocarpa f. macrocarpa	
Porpidia macrocarpa f. nigrocruenta	
Porpidia striata	
Pseudevernia furfuracea var. ceratea	Pseudevernia furfuracea
Pseudevernia furfuracea var.	, ,
furfuracea	
Radula cf. complanata	Radula complanata/lindenbergiana
Radula complanata/lindenbergiana	
Schistidium apocarpum	Schistidium apocarpum agg.
Schistidium apocarpum agg.	
Stereocaulon tornense	Stereocaulon plicatile/tornense
Stereocaulon plicatile	•
Stereocaulon plicatile/tornense	
Stigonema mamillosum	Stigonema spp.
Stigonema ocellatum	
Stigonema spp.	

Limestone samples	
Acararospora cervina	Acarospora cervina
Acarospora glaucocarpa	
Bryum capillare	Bryum capillare
Bryum capillare var. capillare	
Caloplaca citrina	Caloplaca citrina sensu lato
Caloplaca dichroa	
Caloplaca flavocitrina	
Caloplaca citrina sl. lat.	
Cladonia pocillum	Cladonia pocillum
Cladonia pyxidata	
Conocephalum conicum	Conocephalum conicum/salebrosum
Conocephalum salebrosum	
Conocephalum conicum/salebrosum	
Hypnum lacunosum	Hypnum lacunosum
Hypnum lacunosum var. lacunosum	
Lecanora xanthostoma	Lecanora flotowiana
Lecanora flotowiana	
Orthotrichum cupulatum	Orthotrichum cupulatum
Orthotrichum cupulatum var.	
cupulatum	
Placynthium garovaglii	Placynthium garovaglii
Placynthium hungaricum	
Protoblastenia calva	Protoblastenia calva
Protoblastenia lilacina	
Verrucaria dufourii	Verrucaria pinguicula
Verrucaria pinguicula	
Verrucaria fuscella	Verrucaria fuscella
Verrucaria polysticta	_
Verrucaria glaucina	