


SHIVAPURI NAGARJUN NATIONAL PARK AND BUFFER ZONE

# MANAGEMENT PLAN

Fiscal Year 074/075-078/079 (2017/018-2021/022)



Government of Nepal
Ministry of Forests and Environment
Department of National Parks and Wildlife Conservation

# Shivapuri Nagarjun National Park Office

Panimuhan, Kathmandu











## SHIVAPURI NAGARJUN NATIONAL PARK AND BUFFER ZONE

# MANAGEMENT PLAN

Fiscal Year 074/075-078/079 (2017/018-2021/022)

Government of Nepal
Ministry of Forests and Environment
Department of National Parks and Wildlife Conservation

# Shivapuri Nagarjun National Park Office

Panimuhan, Kathmandu









#### Citation:

SNNP, 2017. SHIVAPURI NAGARJUN NATIONAL PARK AND BUFFER ZONE MANAGEMENT PLAN Fiscal Year 074/075-078/079 (2017/018-2021/022)

#### Published by:

#### SHIVAPURI NAGARJUN NATIONAL PARK OFFICE

Panimuhan, Budhanilkantha, Kathmandu

Tel: 01-4370355, 4370430 Email: snnp.gov@gmail.com Website: www.snnp.gov.np

#### Copyright @ 2017, SNNP:

Any reproduction in full or in part of this publication must mention the title and credit the above mentioned publisher as the copyright owner.

Cover Photo (Front) by: Bishnu Pandey, SNNP

ISBN: 978-9937-0-5577-2

Design and Printing: Sigma Gerenal Offset Press Sanepa, Lalitpur

Tel:- 01-5554029

Date: 2075/06/15

#### **Foreword**

Established in 1976, Shivapuri Watershed Conservation Area is the first Watershed Conservation Area of the country. In 1978 it was renamed Shivapuri Watershed Protected Area and then Shivapuri Watershed and Wildlife Reserve in 1983. Established in 2002, Shivapuri National Park and later in 2009 Nagarjun Forest was added and renamed as Shivapuri Nagarjun National Park (SNNP) in 2009. The Park is mainly managed for watershed management of Holy Rivers such as Bagmati and Bishnumati, which are the sources of drinking water for 50 population



of Kathmandu, capital city of Nepal and carbon sequestration of the metropolitan city. The Buffer Zone (BZ) of the park was gazetted in 2016 with the objective of gaining people's participation in managing park resources for biodiversity conservation and improving livelihood opportunities of the buffer zone communities.


A comprehensive management plan for Shivapuri Nagarjun National Park and Buffer Zone is very important in addressing the emerging issues and challenges and for translating the legislative provision into actions. This management plan (Fiscal Year 074/075-078/078) is prepared for both NP and BZ. This plan has opened up an avenue and paved the way forward for conserving core values of biodiversity, watershed management promoting sustainable and wise use principle of natural resources, including wetlands, regulating tourism and fulfilling the development aspirations of local communities in the buffer zone. With the endorsement of this plan, I am confident that there will be better management of the park and its buffer zone.

The Management Plan of SNNP and Buffer Zone is an outcome of the hard work of SNNP Management Plan Preparation Team and also an example of technical cooperation of experts and other organizations. I would take the opportunity to acknowledge the different stakeholders, including buffer zone communities. Besides, a large number of professionals, practitioners, academicians and other stakeholders have made valuable contributions during its preparation. The Plan formulation process has adopted a participatory approach and followed the prevailing format of the protected areas management plan preparation working procedure, 2073 B.S. endorsed by the DNPWC.

I am sure that this plan will be an important milestone for management of Shivapuri Nagarjun National Park and its Buffer Zone. Finally, I would like to thank all the individuals, organizations and stakeholders who extended their support and cooperation to bring this document to this final stage. At this juncture, I would like to request all the concerned stakeholders in joining hands in translating the vision of this plan into meaningful action.

Man Bahadur Khadka Director General

G.P.O. Box: 860, Kathmandu, Nepal. Tel. 4220912, 4220850, 4227926, Fax: +977-1-4227675



## **ACKNOWLEDGEMENTS**



In the past, draft management plans of the national park were prepared in 1994, 2004 and 2016 but none of them were approved. Although after 23 years, the preparation of the management plan for Shivapuri Nagarjun National Park (SNNP) and Buffer Zone is completed, I strongly believe that this plan will be morally incomplete unless I acknowledge its contributors. The management plan is the outcome of continued support and cooperation of many individuals, organizations and stakeholders who were directly or indirectly involved in management planning and preparation process.

Sincere gratitude goes to Department of National Parks and Wildlife Conservation (DNPWC) for providing funds and Protected Area Management Plan Preparation Working Procedure, 2073 to prepare this plan, and to Center for Green Economy Development Nepal, Baluwatar, Kathmandu and Integrated Development Society Nepal for the partial funding for management plan preparation.

Sincere gratitude goes to the reviewers who provided their valuable time and expertise to improve the quality and content of the management plan. Reviewers: Shyam Sundar Bajimaya, Former Director General, DNPWC, Kathmandu, and Dr. Prof. Madav Bahadur Karki, Former Dean, Institute of Forestry, Pokhara Campus deserve special thanks for providing adorable comments, valuable suggestions and constructive criticisms to bring the plan to this stage.

Sincere gratitude goes to the experts and reviewers who provided their valuable time and expertise to improve the quality and content of the management plan. Expert members Dr. Mohan Prasad Wagley, Mr. Shyam Sundar Bajimaya, Prof. Karan Bahadur Shah, Prof. Dr. Bhaiya Khanal, Dr. Bhuvan Kesher Sharma, Dr. Sailendra Pokhrel, Mr. Bhola Dhakal, Mr. Bhogendra Rayamajhii and Mr. Ramchandra Sedai deserve special thanks for providing adorable reports, comments, valuable suggestions and constructive criticisms to bring the plan to the final stage. I would like to thank Lumbini Environmental Services Pvt. Ltd., Kathmandu, for the Initial Environmental Examination work.

Lieutenant Colonel Mr. Biju Gurung of Barda Bahadur Battalion and Lieutenant Colonel Mr. Manoj Thapa of Naya Srinath Battalion are highly acknowledged for their important suggestions in park protection and management issues and its associated mitigation measures.

I would like to acknowledge buffer zone communities who actively participated in the preparation of five years programme details for buffer zone management. I owe special gratitude to Mr. Dhawa Lama, Chairperson of Buffer Zone Management Committee, who played a catalytic role in coordinating and making other necessary arrangements to ensure people's participation in management planning process. I extend my sincere thanks to Chairman of different Buffer Zone User Committees, primarily Mr. Narayan Tamang, Mr. Shyam Kumar Waiba, Mr. Rabi Shrestha, Mr. Narayan Shrestha, Mr. Salikram Chaulagai, Mr. Panchalal Dangol, Mr. Sujan Gurung, Mr. Kumar Tamang, Mr. Nirajan Tamang, and Mr. Jeevan Tamang for their valuable suggestions and significant support. In addition, CFUGs, BZUGs and tourism entrepreneurs also deserves gratitude for supporting in our core endeavor.

At this juncture, I would like to appreciate the work of the Management Plan Preparation Team Members whose continuous hardwork, perseverance and patience have brought the document to this shape. Mr. Amir Maharjan, Planning Officer and Mr. Narayan Rupakheti, Management Officer, Mr. Bishnu Prasad Thapaliya and Santosh Bhagat Assistant Management Officers of DNPWC, Mr. Arjun Bhusal, Mr. Raju Ghimire, Mr. Saroj Mani Poudel, Mr. Aravinda Yadav, Assistant Conservation Officer, Mr. Dil Bahadur Karki, Section Officer, Rangers Mr. Laba Guragain, Mr. Dilli Rai, Mrs. Sumjung Lama, Mr. Anish K.C., Mr. Keshab Dhodari, Mrs. Durga Chaudhary, Mrs. Puspa Mishra, Mr. Yogin Shrestha, Computer Operator and all office staff and buffer zone user committee office assistants, social mobilizers of BZ deserve special appreciation for handling and continuing the plan preparation work at different stages right from its beginning to finalization. At this moment, I would like to express my sincere gratitude to all for their photographs.

Finally, I would like to acknowledge all the people and stakeholders who contributed in the preparation of this plan and hope to receive similar support and cooperation in implementation of the plan as well.

Kamal Jung Kunwar

Chief Conservation Officer



#### नेपाल सरकार

## वन तथा भू-संरक्षण मन्त्रालय





संकेत तं :-

पत्र संख्या :- ०७४।७५ व्य.नं. 226

चलानी नं :- 9362

े व्यवस्थापन स्थापन शाखा शाखा के विकास स्थापन स्यापन स्थापन स्यापन स्थापन स्थापन स्थापन स्थापन स्थापन स्थापन स्थापन स्थापन स्था

2030

पो. ब. नं. – ६६० बबरमहल, काठमाडौँ Email: info@dnpwc.gov.np http//:www.dnpwc.gov.np

मिति: - २०७४।९।१३


विषय :- शिवपुरी नागार्जुन राष्ट्रिय निकुञ्ज र त्यसको मध्यवर्ती क्षेत्रको पञ्चवर्षिय व्यवस्थापन योजना (२०७४।७५,-२०७८।७९) र सो को प्रारम्भिक वातावरणीय परीक्षण प्रतिवेदन (IEE) स्वीकृत गरिएको सम्बन्धमा ।

श्री शिवपुरी नागार्जुन राष्ट्रिय निकुञ्ज कार्यालय बुढानिलकण्ठ, पानीमुहान, काठमाण्डौं

प्रस्तुत विषयमा शिवपुरी नागार्जुन राष्ट्रिय निकुञ्ज र त्यसको मध्यवर्ती क्षेत्रको पञ्चवर्षिय व्यवस्थापन योजना (२०७४।७५-२०७८।७९) र सो को प्रारम्भिक वातावरणीय परीक्षण प्रतिवेदन (IEE) स्वीकृतिको लागि त्यस कार्यालयको पत्र संख्या २०७४।७५ मिति २०७४।६।३० को टिप्पणी सहित पेश हुन आएको ।

उल्लिखित फाईल उपर कारवाही हुँदा "स्वीकृत व्यवस्थापन योजनालाई नेपाली भाषामा अनुवाद गरी अंग्रेजी र नेपाली दुवै भाषाको योजनालाई छापेर सरोकारवालालाई वितरण गर्ने" गरी शिवपुरी नागार्जुन राष्ट्रिय निकुञ्ज र त्यसको मध्यवर्ती क्षेत्रको पञ्चविषय व्यवस्थापन योजना (२०७४।७५-२०७८।७९) र सो को प्रारम्भिक वातावरणीय परीक्षण प्रतिवेदन (IEE) मिति २०७४।९।१३ को विभागीय निर्णयानुसार स्वीकृत गरिएको हुँदा स्वीकृत व्यवस्थापन योजना र सो को प्रारम्भिक वातावरणीय परीक्षण प्रतिवेदन यसैसाथ राखी कार्यान्वयनको लागि पठाईएको व्यहोरा निर्णयानुसार अन्रोध छ ।

ाविष्णु प्रसाद थपलिया) सहायक व्यवस्थापन अधिकृत



## **EXECUTIVE SUMMARY**

To protect watershed of Holy rivers Bagmati and Bishnumati from heavy deforestation and encroachment initially the Shivapuri Mountain Range was declared as Shivapuri Watershed Conservation Area in 1976. In 1978, it was declared Shivapuri Protected Watershed Area and in 1983 Shivapuri Watershed and Wildlife Reserve. The Shivapuri National Park with an area of 144 km² was initially gazetted in 2002. It was renamed as Shivapuri Nagarjun National Park (SNNP) after the addition of Nagarjun forest patch (15 km²) in 2009 to form the park area of total 159km². To achieve the active people's participation in watershed and biodiversity conservation, Buffer Zone (BZ) was declared in 2016, covers an area of 118.61 km². around the national park.

The salient features of SNNP include **a**) a major source of fresh water for BZ communities, Kathmandu valley, fulfilling about 50% surface water demand, underground water recharge, irrigation and hydroelectricity, **b**) a sink for air pollution generated by Kathmandu valley, **c**) an important watershed of Holy rivers Bagmati and Bishnumati, **d**) a region of rich biodiversity of the mid–hill region, **e**) an important biological corridor that links north-south, **f**) an important bird area (IBA), **g**) one of the major tourist destination nearby capital city, **h**) a potential area for research and exploration, **i**) a site for conservation education for students and researchers.

The SNNP comprises four types of forests, which supports rich floral and faunal diversity. The SNNP is estimated to possess 1402 species of plants, of which 1114 species of flowering plants, 282 species of nonflowering plants gymnosperm, pteridophytes, and fungi. SNNP is home to one third species of orchids of Nepal (123 species). Similarly, 131 species of pteridophytes, 129 species of mushrooms, have been documented from SNNP. It comprises 124 species of butterflies, 122 species of insectes, 320 species of birds, and 30 species of mammals, including nine threatened species, such as Pangolin, Leopard cat, Clouded leopard, Common leopard, Goral, Himalayan black bear, Assamese monkey.

The BZ covers 118.61 km<sup>2</sup>, encompassing parts of different wards of nine municipality and two rural municipality of four districts, is predominantly inhabited by Tamang, Brahmin, Chhetri and other ethnic groups. According to the SNNP survey 2016, the BZ comprises 27797 female and 28677 males to make a total population of 56,474.

The visitor records of SNNP show that the park has been visited by an average of 1,67,500 visitors annually during the last five years. During the fiscal year 2073/74 (July 2016 to June 2017) 16539 foreigners and 193178 Nepali visitors visited the park area. Major attractions of tourism in Shivapuri area are Bagdwar, Bishnudwar, Nagigumba, Shivapuri peak and Sundarijal, and that of Nagarjun area are Ichangu Narayan, Nagarjun and Jamacho.

The management plan emphasis on achieving short term goals and to cover contemporary issues on conservation with the vision of well conserved biodiversity, watersheds in the park and buffer zone for the wellbeing of local and national communities. Similarly, the overall goal of management plan of SNNP is to conserve and maintain biodiversity and natural ecosystems, improve watershed and wetlands, and enhance socio-economic and cultural values of SNNP and BZ.

#### The management objectives are:

To protect and conserve biodiversity, watershed, wetlands and conserve natural and cultural heritage through capacity building, research, community participation and community development to achieve sustainable development of SNNP and BZ. Specific objectives are:

- I. To protect, conserve and document biodiversity with special focus on nationally protected, globally threatened and locally valuable, endangered and endemic species, critical ecosystems, and diverse wildlife habitats.
- II. To manage the representative terrestrial and aquatic wildlife habitats and assess periodically habitat to maintain ecological functions and processes of mid-mountain ecosystem.
- III. To manage watershed of Holy Rivers such as Bagmati and Bishnumati to improve water quality, hydrological functions and processes in perpetuity.
- IV. To regulate and promote sustainable eco-tourism retaining wilderness within the least acceptable change on natural environment and socio-cultural heritage of SNNP and buffer zone.
- V. To enhance public participation in biodiversity conservation by raising awareness, and improving livelihoods and minimizing human-wildlife conflicts by initiating effective measures in collaboration with local communities and local level government agencies
- VI. To strengthen institutional capacity of park, security and buffer zone through research and capacity building in collaboration with relevant agencies and organizations.

The management goals and objectives of SNNP and BZ are grouped into six components, viz. Park management, watershed and wetland management, BZ management, tourism management, research and monitoring and institutional development.

#### Park Management

The objective of the park management is to conserve ecosystem and species diversity, and genetic resources. Three outputs have been proposed to address the objective as i) to conserve unique watershed ecosystems of Shivapuri Nagarjun, ii) to ensure viable populations of protected and endangered species, and iii) to improve wildlife habitats. In order to address these outputs various activities have been proposed.

#### **Buffer zone management**

The objective of Buffer Zone management is to achieve active people's participation in biodiversity conservation. There are twin objectives of BZ are conservation and development of forests in the buffer zone to fulfill the basic needs of daily forest products of BZ communities and upliftment of socio-economic condition of BZ communities through 30-50% park revenue plough back, with eight outputs. The outputs are: i) to ensure sustainable management of natural resources, ii) to enhance socio-economic opportunities, iii) to increase people's engagement in biodiversity conservation, iv) to manage biological corridors and connectivity, and v) to reduce human wildlife conflict vi) to promote ecotourism in the buffer zone, vii) to provide income generation and employment opportunities in the BZ and viii) to create conservation awareness among the local communities. Various activities have been proposed to address the objectives.

#### **Tourism Management**


The objective of tourism management is to enhance eco-friendly tourism in SNNP and BZ, with three outputs. The outputs are: i) to preserve cultural heritages, ii) to diversify tourism products, and iii) to increase employment and income generation opportunities. Various activities have been proposed to address the objectives.

#### **Institutional Development**

The objective of the institutional development is to enhance management capacity of the park, security personnel and BZ institutions, with four outputs. The outputs are: i) to strengthen management capacity of the park and security personnel, ii) to strengthen BZ institutions, iii) to enhance research and database, and iv) to strengthen monitoring and evaluation system. Various activities have been proposed to address the objectives.

#### Administrative Framework

The current strength of the SNNP management is 116 field staff led by the Chief Conservation Officer (Gazetted Second Class Officer). There two battalions of Nepal Army for the protection of national park resources. The organization structure in BZ is 310 BZUGs, 11 BZUCs, one BZMC, 2170 local conservation leaders, 54 BZCFUG's, 11 office assistant and six social mobilizers in all BZUC. DNPWC and SNNP will be the main authority for the implementation of the management plan. A total budget of NRs.84,93,50 (in thousands) has been proposed for five years, including Rs.57,43,50 (in thousands) for Park management, Rs.27,50,00 (in thousands) for Buffer Zone management. The local governments (DCCs and the *Gaupalika*, *Nagarpalika*), the Ministries and their field offices are expected to augment in their respective sectors such as agriculture, forests, livestock, plant resources, public health, soil and watershed conservation, tourism, and women development. The I/NGOs are expected to contribute in their specific fields of interests in biodiversity conservation and sustainable development.



# Executive Summary: Nepali

वि.सं. २००७ देखि २०३२ सालसम्म २५ वर्षको अवधिमा अत्यधिक वन विनाश र अतिक्रमणका कारण पवित्र वाग्मती र विष्णुमती नदीको जलाधार क्षेत्रको विनाश भएकोले यी नदीहरुको जलाधार क्षेत्र संरक्षण गर्न नेपाल सरकारले २०३२ सालमा शिवपुरी जलाधार संरक्षण क्षेत्रको रुपमा घोषणा गरी संरक्षणको शुरुवात गरेको थियो । त्यसको दुई वर्ष पश्चात २०३४ सालमा यसलाई शिवपुरी संरक्षित जलाधार क्षेत्र र वि.सं. २०३९ (सन् १९६३) मा शिवपुरी जलाधार क्षेत्र तथा वन्यजन्तु आरक्षको रुपमा संरक्षण गर्न थालियो । काठमाडौँ, नुवाकोट र सिन्धुपाल्चोक जिल्लाको समुन्द्र सतहदेखि १००० मिटरदेखि २७३२ मिटर उचाईसम्म फैलिएको मध्य पहाडी भूभागको उपोष्णदेखि समिशतोष्ण क्षेत्रको १४४ वर्ग किमी क्षेत्रफल रहेको क्षेत्रलाई २०५८ साल (सन् २००२) मा शिवपुरी राष्ट्रिय निकुञ्जको रुपमा घोषणा गरियो । २०६५ (सन् २००९) सालमा १५ वर्ग किमी क्षेत्रफल भएको काठमाडौँ र धादिङ जिल्लामा अवस्थित नागार्जुन वन क्षेत्रलाई पनि शिवपुरीमा समावेश गरी शिवपुरी नागार्जुन राष्ट्रिय निकुञ्जको रुपमा घोषणा गरियो । यो राष्ट्रिय निकुञ्ज काठमाडौँ उपत्यकाको उत्तर र पश्चिममा फैलिएको छ र यसले नेपालको संरक्षित क्षेत्र प्रणालीमा मध्य पहाडी भूभागको पारिस्थिकीय प्रणालीको प्रतिनिधित्व गरेको छ । निकुञ्ज र मध्यवर्ती क्षेत्रको जैविक विविधताको संरक्षण र व्यवस्थापनमा स्थानीय वासिन्दाको सिक्रय सहभागिता हासिल गर्न वि.सं. २०७२ (सन् २००६) मा काठमाडौँ, नुवाकोट, सिन्धुपाल्चोक र धादिङ जिल्लाका ९ नगरपालिका र २ गाउँपालिकाको १९८.६१ वर्ग किमी क्षेत्रफल समेटेर मध्यवर्ती क्षेत्र घोषणा गरिएको छ ।

यो राष्ट्रिय निकुञ्जका मुख्य विशेषताहरु मध्ये क) मध्यवर्तीका सम्पूर्ण र काठमाडौँ उपत्यकाका ५० प्रतिशतभन्दा बढी बासिन्दाका लागि शुद्ध खानेपानी आपूर्ति गर्नु, भूमिगत जलभण्डार, सिंचाई र जलविद्युत उत्पादनका लागि जल प्रवाह गर्नु ख) काठमाडौँ उपत्यकामा उत्सर्जन हुने प्रदुषित वायूलाई कार्वन विच्छेदनका माध्यमबाट काठमाडौँको हावालाई स्वच्छ पार्ने र तापक्रमलाई संन्तुलित गर्ने ग) पिवत्र वाग्मती र विष्णुमती नदीको उद्गमस्थल, वाग्मती, विष्णुमती, नदीहरुको जलाधार क्षेत्रको व्यवस्थापन घ) मध्य पहाडी भूभागको जैविक विविधताको संरक्षण र ड) उत्तर र दक्षिण जोड्ने महत्वपूर्ण जैविक मार्ग च) अन्तर्राष्ट्रिय संरक्षण समुदायले महत्वपूर्ण चरा र जैविक विविधता क्षेत्रको घोषणा गरिएको क्षेत्र छ) नेपालको राजधानी काठमाडौँबाट नजिकै रहेको मुख्य पर्यटकीय गन्तव्यस्थल ज) जैविक विविधता, धार्मिक एवं सांस्कृतिक अध्ययन अनुसन्धानको लागि उपयुक्त क्षेत्र र भः) विद्यार्थी र अनुसन्धानकर्ताका लागि अध्ययन केन्द्रको रुपमा रहेको छ । यस राष्ट्रिय निकुञ्जको उल्लेखित उपादेहताका बाबजुद पिन निकुञ्जको सांगठनीक संरचना, सरोकारवाला निकायसँगको अप्रयप्त समन्वय र सहकार्य, जीविकोपार्जनका लागि निर्वाह खालको कृषि प्रणालीमा निर्भरता नै यस राष्ट्रिय निकुञ्ज संरक्षणका मुख्य चुनौतिहरु हुन् । त्यसैगरी विगत १० वर्षसम्ममा मध्यवर्ती क्षेत्र घोषणा हुन ढिलाई हुँदा स्थानीय समुदायमा मानव वन्यजन्तु द्वन्द्व न्यूनीकरण, पर्यापर्यटनको विकास, संरक्षण, सीप विकास, आयमूलक कार्यक्रम र संरक्षण चेतनाको अभिवृद्धि कार्यक्रम सञ्चालनमा कठीनाई उत्पन्त भइरहेको छ ।

यो निकुञ्ज क्षेत्रभित्र चार किसिमका वनका प्रकारहरु पाइन्छन् । वनको विविधताका कारण यो क्षेत्रमा संरक्षित, दूर्लभ, लोपोन्मुख, संकटापन्न र रैथाने प्रजातिका वनस्पित र जीवजन्तुको विविधता रहेको छ । यहाँ पाईने १४०२ प्रजातिका वनस्पित मध्ये हालसम्म १,११४ प्रजातिका फूलफूल्ने र २८८ प्रजातिका फूलनफुल्ने वनस्पित रेकर्ड गरिएको छ । त्यसैगरी यो निकुञ्ज सुनगाभा र सुनाखरीको विविधताले भिरपूर्ण रहेको छ । नेपालमा पाईने सुनगाभा र सुनाखरी मध्ये करिव एक तिहाई अर्थात १२३ प्रजातिका सुनगाभा र सुनाखरीका प्रजातिहरु यहाँ रेकर्ड गरिएका छन् । त्यसैगरी १३१ प्रजातिका pteridophytes, त्यित नै संख्यामा जिंडबुटीका प्रजातिकर रेकर्ड गरिएका छन् । यहाँ १२४ प्रजातिका प्रत्नी तथा मथहरु, १२२ प्रजातिका किटपतंग, ३२० प्रजातिका पंछी, ३० प्रजातिका स्तनधारी

वन्यजन्तुको तथ्याङ्क रेकर्ड गरिएकोछ । तीमध्ये सालक, चरी बाघ, ध्वाँसे चितुवा, चितुवा, घोरल, हिमाली कालो भालु, पहरे बाँदर आदि गरी ९ प्रजातिका वन्यजन्तु संकटापन्न सूचिमा सूचिकृत छन् ।

यस निकुञ्जको मध्यवर्ती क्षेत्र काठमाडौ, नुवाकोट, सिन्धुपाल्चोक र धादिङ जिल्लाको ककनी र शिवपुरी गरी दुई वटा गाउँपालिका शंखरापुर, कागेश्वरी मनोहरा, गोकर्णेश्वर, बूढानीलकण्ठ, टोखा, तारकेश्वर, नागार्जुन, मेलम्ची र धुनीवेशी समेत ९ वटा नगरपालिकाको ११८.६१ वर्ग किलोमिटर क्षेत्रफलमा फैलिएको छ। यस क्षेत्रमा मुख्यतः तामाङ, ब्राह्मण, क्षेत्री र अन्य जातिहरूको बसोबास रहेको छ। वि.सं. २०७३ (सन् २०१६) को सर्भेक्षण अनुसार यस क्षेत्रमा ५६,४७४ जनसंख्या रहेको पाइन्छ भने उनीहरूको मुख्य पेशा कृषि, पशुपालन, सरकारी नोकरी, ज्याला मजद्री, वैदेशिक रोजगारी, पर्यटन व्यवसाय आदि रहेका छन्।

विगत आधा दशकको तथ्याङ्को विश्लेषण गर्दा वार्षिक औसत १ लाख ६७ हजार ४ सय पर्यटकहरु यस राष्ट्रिय निकुञ्जमा अवलोकन भ्रमणमा आउने गरेको देखिन्छ। गत आ.व.०७३/०७४ को तथ्याङ्कलाई हेर्दा १६,४३९ जना विदेशी र १,९३,१७८ जना स्वदेशी गरी जम्मा २,०९,७९७ जनालाई निकुञ्ज प्रवेश गरेको देखिन्छ। यस राष्ट्रिय निकुञ्जका मुख्य पर्यटकीय गन्तब्यस्थलहरु मध्ये सुन्दरीजल, वागद्वार, विष्णुद्वार, नागीगुम्बा, शिवपुरी पहाड, जामाचो, पचली भैरव, इचंग् नारायण, नागार्ज्न पहाड आदि रहेका छन्।

स्थानीय समुदायको सर्वोपिर हितका लागि जैविक विविधता र जलाधार क्षेत्रको समुचित संरक्षण गर्ने विषयलाई जोड दिने यस व्यवस्थापन योजनाको दूरदृष्टि रहेको छ । त्यसैगरी निकुञ्ज र मध्यवर्ती क्षेत्रको जैविक विविधता एवं प्राकृतिक सम्पदाको दिगो संरक्षण र उपयोग गर्न् यस व्यवस्थापन योजनाको मुख्य लक्ष्य रहेको छ ।

यस व्यवस्थापन योजनाका उद्देश्यहरु निम्न बमोजिम छन् :

- संरक्षित, विश्वमै संकटमा परेका र रैथाने वनस्पित र वन्यजन्तुका प्रजाति, पारिस्थिकीय प्रणाली र वन्यजन्तुहरुको बासस्थान संरक्षणमा विशेष ध्यान केन्द्रित गर्दै जैविक विविधताको संरक्षण गर्नु,
- २. मध्य पहाडी क्षेत्रको पारिस्थिकीय प्रणालीको प्रतिनिधित्व गरेको पर्यावरणीय प्रकृयाहरुलाई दिगो रुपमा संरक्षण गर्नका लागि वन्यजन्तुहरुको बासस्थानलाई व्यवस्थापन गर्नु,
- ३. पानीका स्रोत, जिलय प्रणाली र प्रकृयाको दिगो संरक्षण तथा सुधार गर्नका लागि पवित्र वाग्मती र विष्णुमती नदीहरुको जलाधार क्षेत्रको व्यवस्थापन गर्नु,
- ४. प्राकृतिक स्वरुपमा कुनै दख्खल नपारी प्राकृतिक, सामाजिक र सांस्कृतिक सम्पदामा प्रतिकूल असर नपर्ने गरी दिगो तथा वातावरण मैत्री पर्यापर्यटनको विकास गर्न्,
- प्रः मध्यवर्ती क्षेत्रका स्थानीय समुदायको आर्थिक सामाजिक अवस्थामा सुधार, मानव वन्यजन्तु द्वन्द्व न्यूनीकरण, वनको संरक्षण तथा विकास, पर्यापर्यटनको विकास र संरक्षण चेतना अभिवृद्धिका माध्यमबाट जैविक विविधता संरक्षणमा स्थानीय सम्दायको सिक्रय सहभागिता हासिल गर्नु,
- ६. अध्ययन अनुसन्धान, क्षमता अभिबद्धि, समन्वय तथा सहकार्यका माध्यमबाट निकुञ्जका कर्मचारी, निकुञ्ज सुरक्षार्थ तैनाथ नेपाली सेना र स्थानीय समुदायको संस्थागत क्षमता अभिबृद्धि गर्नु ।

व्यवस्थापन योजनाका लक्ष्य र उद्देश्यहरु निकुञ्ज व्यवस्थापन, जलाधार र सिमसार क्षेत्र व्यवस्थापन, मध्यवर्ती क्षेत्र व्यवस्थापन, पर्यापर्यटन व्यवस्थापन र संस्थागत विकास गरी मुख्यतः पाँच खण्डमा बाँडिएको छ । व्यवस्थापन योजनाका लक्ष्य हासिल गर्न निश्चित क्रियाकलाप सिंहत कार्यगत उद्देश्यहरु तर्जुमा गरिएको छ । वर्तमान योजनामा समेटिएका क्रियाकलापहरु, व्यवस्थापन प्रणाली, छलफल, अन्तर्किया र कार्य क्षेत्रको अवलोकन तथा निरीक्षणलाई आत्मसात गर्दै रणनीतिका आधारमा क्रियाकलापहरु निर्धारण गरिएका छन् ।

निकुञ्जको संरक्षण र व्यवस्थापनको लागि रु.५७ करोड ४३ लाख ५० हजार र मध्यवर्ती क्षेत्रको व्यवस्थापनको लागि रु.२७ करोड ५० लाख गरि जम्मा रु.८४ करोड ९३ लाख ५० हजारको बजेट प्रस्ताव गरिएको छ ।

# **ACRONYMS**

<sup>0</sup> C	Degree Centigrade			
APO	Anti-Poaching Operation			
AoR	Area of Responsibility			
BBCC	Bagmati Bishnumati Conservation Club			
BCN	Bird Conservation Nepal			
BRBIP	Bagmati River Basin Integrated Programme			
BS	Bikram Sambat			
BZ	Buffer Zone			
BZMC	Buffer Zone Management Committee			
BZCFUG	Buffer Zone Community Forest User Group			
BZUC	Buffer Zone User Committee			
BZUG	Buffer Zone User Group			
CBAPU	Community Based Antipoaching Unit			
CF	Community Forest			
CITES	Convention on International Trade in Endangered Species of Wild Fauna and Flora			
DADO	District Agriculture Development Office			
DAG	Disadvantaged Group			
DCC	District Coordination Committee			
DFO	District Forest Office			
DLSO	District Livestock Service Office			
DNPWC	Department of National Parks and Wildlife Conservation			
FAO	Food and Agriculture Organization			
FY	Fiscal Year			
GESI	Gender Equality and Social Inclusion			
GIS	Geographical Information System			
GO	Government Organization			
GPS	Global Positioning System			
GoN	Government of Nepal			
На.	Hectare			
HAN	Hotel Association of Nepal			
НН	Household			
HRD	Human Resource Development			
HWC	Human-Wildlife Conflict			
ICIMOD	International Centre for Integrated Mountain Development			
IoF	Institute of Forestry			
IGA	Income Generation Activity			
INGO	International Non-Governmental Organization			
IUCN	International Union for Conservation of Nature and Natural Resources			

Km	Kilometer		
Km <sup>2</sup>	Square Kilometer		
KMTNC	King Mahindra Trust for Nature Conservation		
LAC	Limit of Acceptable Change		
LHF	Leasehold Forest		
MoFE	Ministry of Forests and Environment		
MIST	Management Information System Tool		
NBSAP	National Biodiversity Strategy and Action Plan		
np	Nepal		
NPR	Nepalese Rupee		
NTFPs	Non-timber Forest Products		
NTNC	National Trust for Nature Conservation		
PA	Protected Area		
PES	Payment for Environment Services		
PRA	Participatory Rural Apprisal		
SAARC	South Asian Association for Regional Cooperation		
SAWEN	South Asia Wildlife Enforcement Network		
SNNP	Shivapuri Nagarjun National Park		
SOP	Standard Operating Procedure		
SWOT	Strength Weakness Opportunity Threat		
TAAN	Travel Agency Association of Nepal		
TNA	Training Needs Assessment		
TOT	Training of Trainers		
UNDP	United Nations Development Programme		
VDC	Village Development Committee		
WCCB	Wildlife Crime Control Bureaue		

## **Table of Contents:**

#### **Executive Summary**

सारांश

Acronyms

**Table of Contents** 

SNNP fact sheet

Major legal provisions

Management plan preparation process

#### **Part A-Existing situation**

#### **Chapter I- Introduction of the Protected Area**

- 1.1 Name, Location, Constitution and Extent
- 1.2 Access
- 1.3 Statement of Significance

#### **Chapter II- Background Information and Attributes**

- 2.1 Boundaries (Legal, Ecological)
- 2.2 Geology and Soil
- 2.3 Topography and Drainage
- 2.4 Climate
- 2.5 Biodiversity Status

#### **Chapter III- Past and Present Management Practices**

- 3.1 Conservation History
- 3.2 National Park Protection
- 3.3 Habitat Management
- 3.4 Anti-poaching and Intelligence Gathering
- 3.5 Tourism and Interpretation
- 3.6 Research and Monitoring
- 3.7 Human-Wildlife Conflict
- 3.8 Administration and Organization
- 3.9 Achievements of Preceding Management Plan
- 3.10 Strength Weakness Opportunity Threat (SWOT) Analysis

#### Part B - The Proposed Management

#### Chapter IV- Vision, Goal and Objectives

- 4.1 Vision Statement
- 4.2 Management Goal
- 4.3 Management Objectives
- 4.4 Major Challenges in Achieving Objectives

#### **Chapter V- Management Strategies**

- 5.1 Boundaries
- 5.2 Management Facility Zone
- 5.3 Theme Plans (Protection, Habitat Management, Fire Management, Wildlife Health Management, Encroachment Management)

#### Chapter VI- Research, Monitoring and Capacity Building

- 6.1 Research
- 6.2 Monitoring
- 6.3 Capacity Building

#### **Chapter VII- Species Conservation Special Programme**

- 7.1 Common Leopard Conservation
- 7.2 Clouded Leopard Conservation
- 7.3 Spiny Babbler Conservation
- 7.4 Pangolin Conservation

#### **Chapter VIII- Tourism and Nature Interpretation**

- 8.1 Background
- 8.2 Tourism Scenario
- 8.3 Approach
- 8.4 Visitors Facilities
- 8.5 Tourism Management
- 8.6 Activities and other setups

#### **Chapter IX- Special Programme**

- 9.1 Payment for Environmental Services
- 9.2 Translocation of Okhreni, Mulkharka, Kunegaun and Chilaune settlement of Sundarijal
- 9.3 Conversion of pine forests into broadleaved forests
- 9.4 Moderating the climate change impacts
- 9.5 Coping with the impact of Earthquake
- 9.6 Keeping the Bagmati and Bishnumati rivers clean

#### **Chapter X- Watershed Management**

- 10.1 Watersheds of Shivapuri Nagarjun National Park
- 10.2 Land-use pattern of SNNP

#### **Chapter XI- Buffer Zone Management**

- 11.1 Introduction
- 11.2 Management Strategies

#### Chapter XII- Activities, Budget and Logical Framework

- 12.1 Activities and Budget
- 12.2 Logical Framework Analysis
- 12.3 Gender Equity and Social Inclusion

References

Annexes

#### LIST OF MAPS

•	Map 1:	Location Map

- Map 2: Map of Road Network
- Map 3: River systems, water tanks and wetlands in SNNP
- Map 4: Relief Map of SNNP
- Map 5: Major Watershed of SNNP
- Map 6: Location of Posts and Entry points
- Map 7: Landslide and fire prone areas
- Map 8: Religious sites in SNNP
- Map 9: Trial Network of SNNP
- Map 10: View Towers of SNNP
- Map 11: Major Watershed areas
- Map 12: River system of SNNP
- Map 13: Elevation with contour of SNNP
- Map 14: Land cover map of SNNP
- Map 15: User committees Location Map in SNNP

#### LIST OF TABLES

- Table 1: Area coverage of SNNP
- Table 2: Ecosystem diversity of SNNP
- Table 3: Area representation of Mid-hills ecosystems in SNNP (ha)\*
- Table 4: Plant Diversity of SNNP up to family level
- Table 5: Conservation significance of SNNP flora
- Table 6: Forest habitats and altitudinal distribution of Flora and Fauna in SNNP
- Table 7: Diversity, Distribution, and Status of Butterfly species at Shivapuri Forest
- Table 8: List of the species of herpetofauna recorded from SNNP.
- Table 9: List of the major mammal species recorded from the SNNP.
- Table 10: Historical summary of SNNP
- Table 11: The information of the wildlife in the area.
- Table 12: Management Zones
- Table 13: Land-use pattern in different sub watersheds in SNNP
- Table 14: Distribution of Major Land Capability Class of Land-use in the SNNP \*
- Table 15: Area Under Different Use Conditions of SNNP \*
- Table 16: Structure of BZMC
- Table 17: Female representation in key positions in BZUGs
- Table 18: Community Forest (District-wise)
- Table 19: Number of Community Forests under each User Committee
- Table 20: Annual Estimated quantity of collectable river materials
- Table 21: Activity and Budget for five years period
- Table 22: Budget for park management
- Table 23: Budget for Buffer zone management
- Table 24: Logical framework and analysis

#### LIST OF FIGURE

- Figure 1: Steps in preparing Management Plan
- Figure 2: Area Coverage of SNNP
- Figure 3: Land use pattern in SNNP
- Figure 4: Temperature Pattern in SNNP
- Figure 5: Rainfall Pattern in SNNP
- Figure 6: Altitudinal distribution of native vascular plant species in SNNP
- Figure 7: Conservation status of SNNP Flora
- Figure 8: SNNP Management Zones
- Figure 9: Land-use pattern in different sub watersheds in SNNP
- Figure 10: Distribution of Major Land Capability Class of Land-use in the SNNP

• Figure 11: Forest Types and Area Covered

Figure 12: Number of Community Forests under each User Committee
 Figure 13: Annual Estimated quantity of collectable river materials

#### LIST OF ANNEX

• Annex I: Mammal of Shivapuri Nagarjun National Park

Annex II: Birds of Shivapuri Nagarjun National Park

Annex III: Herpetofauna of Shivapuri Nagarjun National Park

• Annex IV: Butterflies of Shivapuri Nagarjun National Park

• Annex V: Insects Diversity in Shivapuri Nagarjun National Park

• Annex VI: Dicot flora of Shivapuri Nagarjun National Park

• Annex VII: Monocot flora of Shivapuri Nagarjun National Park

Annex VIII: Gymnosperm flora of Shivapuri Nagarjun National Park

• Annex IX: Pteridophytic flora of Shivapuri Nagarjun National Park

• Annex X: Macro fungi species of Shivapuri Nagarjun National Park

• Annex XI: Organizational Structure of Shivapuri Nagarjun National Park

• Annex XII: Names of Buffer zone User Committees and Number of User Groups under

each Committee

• Annex XIII: Activities and Budget

# **SNNP FACT SHEET**

Title	Shivapuri Nagarjun National Park and Buffer Zone			
Location	Central Nepal			
Gazette notification	Shivapuri Watershed and Wildlife Reserve (1983); Shivapuri National Park (2002), Shivapuri Nagarjun National Park (2009), Buffer zone (2016)			
IUCN category	National Park II			
District (s)	Kathmandu, Nuwakot, Sindhupalchowk and Dhading			
Coordinates	Shivapuri : Latitude 27° 43' - 27° 52' N, Longitude 85° 13' - 85° 45' E Nagarjun : Latitude 27° 43' to 27° 46' N and Longitude 85° 13' to 85° 18' E			
Physiographic zone	Middle Mountain			
Major landscapes	Shivapuri, Nagarjun, Kakani, Manichud, Chisapani			
Total area	159 km² (Shivapuri :144 km²and Nagarjun: 15 km² )			
Elevation range	960 m - 2732 m			
Climate and weather	Monsoonal climate			
Bioclimatic zone	Mid Hills			
Average temperature	Maximum (22.7°), Minimum (0.30° C)			
Mean annual rainfall	2727 mm			
Park headquarters	Panimuhan, Budhanilkantha, Kathmandu			
Park Posts and Entry Piont	13 (in 3 Sectors: Sundarijal, Dhakalchaur and Nagarjun)			
Nepal Army protection unit	12 Security posts in Shivapuri (Lipikot Barrack) and 8 Security posts in Nagarjun (Nagarjun Barrack)			
<b>Biodiversity:</b>	Flora and Fauna			
Flora /Forests	Four types of forest: Lower mixed hardwood forest, Chirpine forest, Upper mixed hardwood forest, and Oak forest			
Flowering plants	1114 species			
Economic plants	102 species of medicinal plants, 49 species of edible plants			
Endemic plants	16 species			
<u>Fauna</u>	124 species of butterflies, 30 species of mammals, 320 species of birds			
Buffer Zone	Declared in 2016			
Area and Coverage	118.61km², Former 29 VDCs (total and partial) and 149 wards adjoining the park area (9 Municipalities and 2 Rural Municipalities) of Kathamandu, Nuwakot, Sindhupalchok and Dhading			
Major ethnic groups	Tamang, Brahmin, Chhetri, and others			
Population	12,352 HHs, 56,474 population with 27,797 female and 28,677 male (SNNP survey, 2016)			
Occupation	Agriculture, animal husbandry, daily wage labor			

Tourism: Major attractions	Shivapuri: Bagdwar, Sundarijal, Bajrayogini, Bishnudwar, Bishnudwar, Manichud, Naagigumba, Sundarijal, Tarkeshowar Nagarjun: Ichangu Narayan, Jamacho, Pachali Bhairab	
Annual tourist visit	1,32,697 (domestic), 10,655 (foreigner) from July 2015 to June 2016)	
Annual revenue collection / trend	Rs. 161, 59,847.60 in FY (072/073) / increasing	
Major Issues	Human Wildlife Conflict, dependency on park resources, poverty, encroachment, forest fire, water pollution and poor tourism infrastructure	

# Major legal provisions and arrangements related to PAs and biodiversity conservation

National policies and legislations			
Climate Change Policy, 2011			
National Wetland Policy 2013			
Forest Policy, 2071			
National Conservation Strategy for Nepal 1988			
National Biodiversity Strategy and Action Plan (20014-2020)			
Nepal Environment Policy and Action Plan 1993			
National Parks and Wildlife Conservation Act 2029 B.S. (1973) and amendments			
International Trade in Endangered Wildlife and Plants Control Act, 2074 (2017)			
Forest Act, 1993			
Environment Protection Act 2053 BS (1996)			
Water Resources Act 1992			
Aquatic Animal Protection Act 1961			
NPWC Regulations 2030 B.S. (1974) and amendments			
Environment Protection Regulation 2054 BS (1997)			
Buffer zone Management Regulations 2052 BS (1996)			
SNNP Buffer Zone Management Guidelines, 2073 B.S. (2017)			
International conventions and treaties			
Convention on International Trade in Endangered Species of Wild Fauna and Flora (CITES) 1975			
Convention on Biological Diversity 1992			
United Nations Framework Convention on Climate Change 1992			

#### 1.1 Approaches and Methods

Reviewing and updating of management plan of SNNP and buffer zone adopted a seven-step simple process that included literature review, field observations, consultations, analysis of information, draft preparation and review, central level workshop and incorporation of feedbacks and finalization of the plan .




Figure 1: Steps in preparing Management Plan

#### 1.1.1 Literature Review

Detail survey of relevant literature available in libraries was conducted. In addition online publications have been also accessed, and compiled. Approved management plan of Chitwan National Park and BZ, Sagarmatha National Park, Draft management plan of SNNP 1994 and 2016 have been consulted. This exercise was useful to find out gaps and recent progress on PA management, contemporary management issues and suitable programmes and activities.

#### 1.1.2 Field visits and Observations

The management plan preparation team with experts visited the Park and BZ to observe existing management scenario and consult with BZ communities. Major management issues were identified prior to the visit in order to observe recent progress and gaps. Recent management challenges were also observed during the field visit.

#### **Expert team members**

- 1. Dr. Mohan Wagley, Former Planning Division Chief, MoFSC and DG, DSCWM-Watershed Expert
- 2. Mr. Shyam Sundar Bajimaya, Former DG, DNPWC- Buffer Zone Expert
- 3. Prof. Karan Bahadur Shah Mammals and Herpetofauna Expert
- 4. Prof. Bhaiya Khanal, Ph.D Insects including butterfly expert

- 5. Dr. B. K. Sharma -Plant Expert
- 6. Mr. Bhola Dhakal GIS Expert
- 7. Mr. Bhogendra Rayamajhi Avifauna Expert

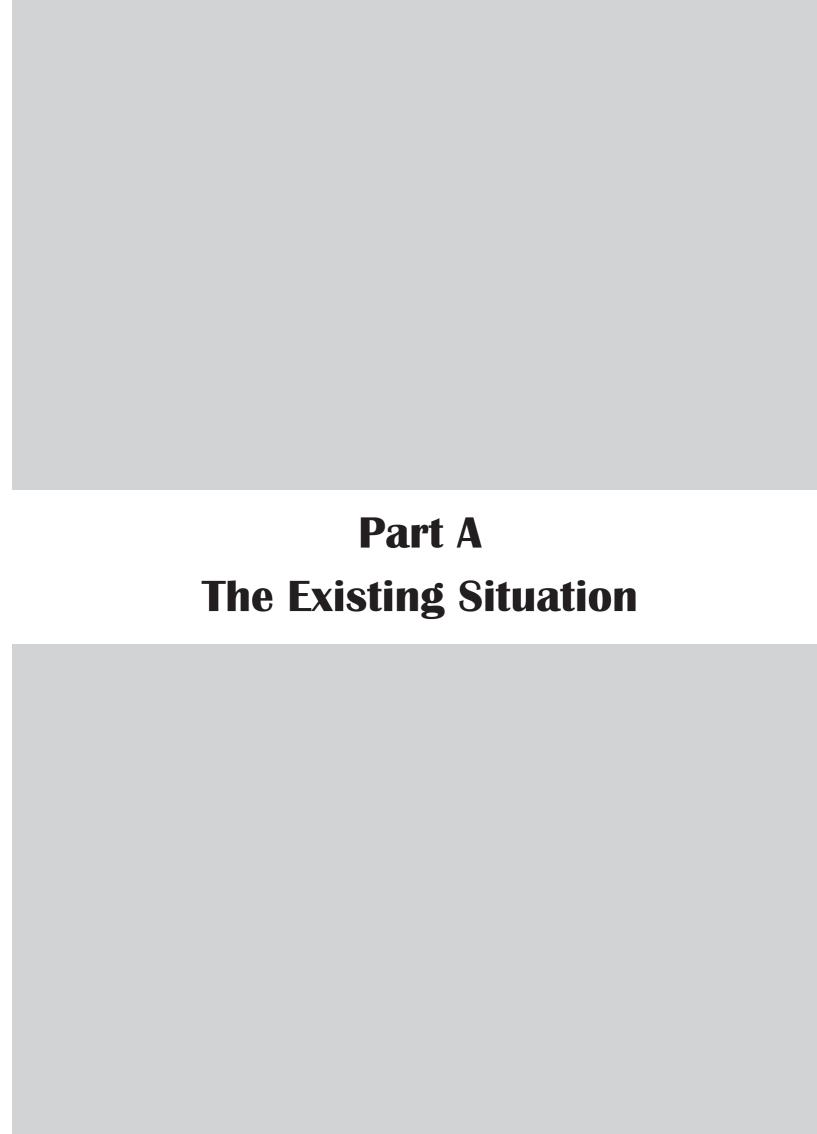
#### 1.1.3 Consultation and Interaction

A consultation meeting with experts was held at SNNP headquarter, Panimuhan on April 6, 2017. The discussion was mainly focused on Management Plan prepration planning. Similarly, formal and informal interaction meetings were held at the park with Nepal Army, park staff, BZUC chairpersons, office assistant, social mobilizers, BZ UGs/UCs at various stages.



#### 1.1.2 Analysis and Drafting

The collected information was analyzed qualitatively and the results were used to refine the vision, goals and objectives of the park and buffer zone outlined during the consultation meeting held on May 16, 2017. These goals and objectives led to designing strategies and activities which were brought into a logical framework for an easy monitoring and evaluation of the plan. Then, a Draft Plan was prepared, reviewed internally and submitted to DNPWC for critical review.





# CHAPTER 1

## Introduction of the Protected Area

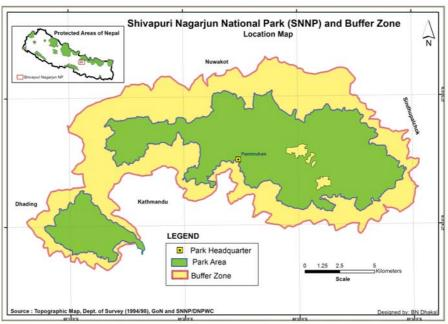
#### 1.1 Name, Location, Constitution and Extent

#### 1.1.1 Name

Shivapuri Nagarjun National Park

#### 1.1.2 Location

Geographically Shivapuri forest located within 27°45' to 27°52' N latitude and 85°16' to 85°45' E longitude and Nagarjun forest is located within 27°43' to 27°46' N latitude and 85°13' to 85°18' E longitude. It covers parts of Kathmandu, Nuwakot, Sindhupalchowk and Dhading districts of Central Nepal and elevation range from 960 (Narsingh Ghat) to 2732 (Shivapuri peak) from msl. Out of 20 protected areas of Nepal, it is the only protected area that falls entirely within the middle mountain range of central Nepal and represents its biodiversity.



Map 1: Location Map

#### 1.1.3 Constitution and Extent

Shivapuri Nagarjun National Park (SNNP) initially established as Shivapuri Watershed Conservation Area in 1976, Shivapuri Protected Watershed Area in 1978, as Shivapuri Watershed and Wildlife Reserve in 1983, as Shivapuri National Park (144 km²) gazette in 2002 and Nagarjun forest area (15 km²) was added and renamed as SNNP in 2009 under National Park and Wildlife Conservation

Act, 1973. It is situated on the Northern fringe of Kathmandu valley, and the Park headquarters (Panimuhan) is just 12 km away from the center of Kathmandu city (Sundhara) (Map 2).

SNNP is linked with road-networks from the Kathmandu city to its entrance gate Panimuhan/Budanilakantha, Jagaat/Tokha, Sundarijal and Fulbarigate/Nagarjun. The Park is surrounded by 111 km long mud mortar stone-wall in Shivapuri and 29 km in Nagarjun sector. Inside the park, in Shivapuri block there are 95 km long forest road and 83 km foot trails constructed for trekking and jungle walk. In Nagarjun sector there are 31 km long forest road and 9 km foot trails constructed for nature hiking and jungle walk. The park is a true representation of the mid hills in the protected area system of Nepal.

The park area is surrounded by heavy sub-urban population. The buffer zone (BZ) of SNNP was declared in the year 2072 (2016). It covers an area of 118.61 km². occupying the part of the Kathmandu, Nuwakot, Sindhupalchok and Dhading districts of central Nepal. A total of 56,474 (female- 27,797, male- 28,677) population reside in total 12,352 household in the BZ. The ultimate goal of buffer zone is to achieve the active people's participation for the biodiversity conservation of national park and buffer zone. There are two objectives of BZ, the first one is to conserve and manage forests in the BZ to fulfill the daily basic needs of forest products to the local communities residing in the periphery of the SNNP. Second objective is to plough back 30-50% of its annual income of SNNP for the upliftment of socio-economic condition of the buffer zone communities. The major programmes of BZ are conservation, human wildlife conflict mitigation and compensation, community development, ecotourism development, skill and income generation and conservation education.

Table 1: Area coverage of SNNP

SN	Locality	Area (square kilometer)				
		Sindhupalchok	Nuwakot	Dhading	Kathmandu	Total
1	Shivapuri area	13	36	0	95	144
	%	9.03	25.00	0.00	65.97	100
2	Nagarjun area	0	0	7.3	7.7	15
	%	0.00	0.00	48.67	51.33	100
	Grand total	13	36	7.3	102.7	159
	% (Both)	8.18	22.64	4.59	64.59	100.00

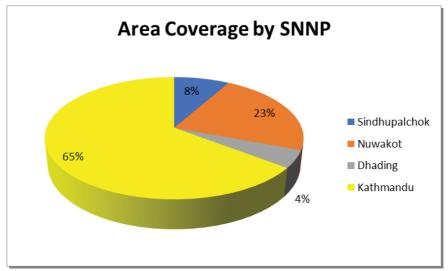
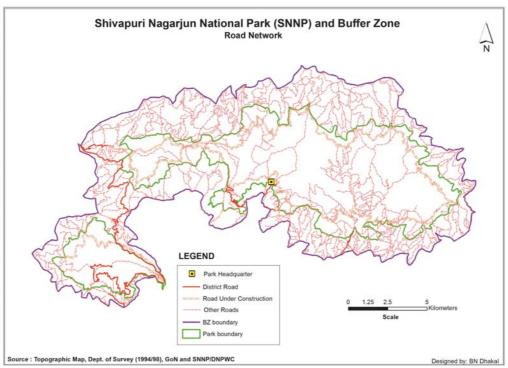


Figure 2: Area Coverage of SNNP

#### 1.2 Access

SNNP is connected with networks of roads and trekking routes. The public buses and microbuses services are available to reach the park entry points. Common routes are Sundhara - Jamal - Maharajgunj - Budhanilkantha - Panimuhan - Baghdhwor, Sundhara - Chabahil - Sundarijal - Mulkharka - Chisapani, Sundhara - Chabahil - Sankhu - Manichud, Sundhara - Jamal - Samakhusi - Tokha - Jhor - Gurjebhanjyang, Sundhara - Jamal - Balaju - Fulbarigate - Jamacho, Sundhara - Jamal - Balaju - Kakani. Visitors can enter into the park through the following 9 entry points viz. Chisapani, Jhule, Sundarijal, Mahankal, Panimuhan, Tokha/lipikot, Jagaat/Gurjebhanjyang, Kakani, Mudhku, and Fulbarigate/Nagarjun paying entry fees on site.



Map 2: Map of Road Network

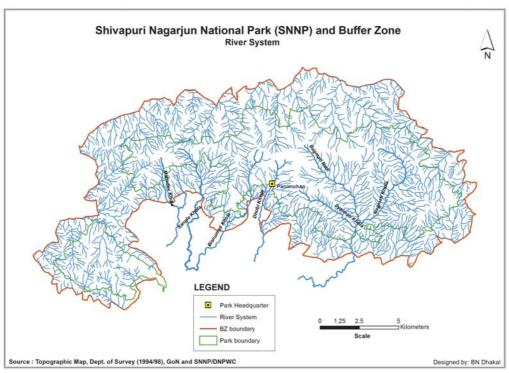
#### 1.3 Statement of Significance

SNNP was initially established as watershed conservation area for conservation and management of watershed of Holy rivers Bagmati and Bishnumati. Rana royalties collected water from the foothill of Shivapuri Mountain is called Muhaan pokhari or Paanimuhan since 1950 B.S. (1893 AD). The Park signifies high biological and cultural diversity. Some of the significant highlights of the park are:



#### 1. Source of Fresh Water and Watershed of Holy Rivers Bagmati and Bishnumati:

SNNP is a water tower for Kathmandu valley and buffer zone communities of SNNP fulfilling nearly 50 percent of the water demand for Kathmandu valley population. More than 30 million liters of water is tapped daily from Bagmati, Syalmati, Bishnumati, Rudramati, Sangala, TusalKhola, Salinadi, MahadevKhola, Nagmati by Kathmandu Upatyaka Kanepani limited (KUKL) for supplying drinking water to Kathmandu valley. The largest one is Sundarijal catchment (32.7 km2), which drains into Bagmati. Besides, drinking water SNNP largely supports the ground water recharge, hydroelectricity production and irrigation facilities in agricultural fields of downstream especially in Kathmandu Valley.



Map 3: River systems, water tanks and wetlands in SNNP

Watershed management and conservation of Holy rivers viz. Bagmati, Bishnumati, Trisuli, and Indrawati are the prime significance of this park. It reduces soil eosin and landslides in the watershed. So, it reduces property and human loss from flooding and safeguards the agriculture land in the down stream.


#### 2. Region of rich biodiversity conservation:

The park harbors representatives of biodiversity hotspot of the mid-hill of central Nepal. The park symbolizes high biological and cultural diversity. It consists of a total of 1402 plant species and of which 16 species are endemic. Angiosperms are the dominating flora of the park comprising 1114 species. Faunal diversity of the park includes 30 species of mammals among them six species are threatened. Two species of Pangolin, Leopard cat, Clouded leopard, Assamese monkey are listed in protected animals under the National Parks and Wildlife Conservation Act, 2073. Common Leopard, Langur, Himalayan Black Bear, Yellow Throated Martin, Barking Deer and Samber Deer are found in the park. Similarly, the region is home to 320 species of birds (SNP and BCN 2007), Likewise, 9 amphibians and 20 reptiles in the park (Shah, 2016) and 108 species of butterflies are found (Khanal, 2009) in SNNP.

#### 3. Cultural heritage:

Shivapuri peak and Jamacho are the holy shrines for both Hindus and Buddhists while the holy rivers Bagmati and Bishnumati originates from Bagdwar and Bishnupaduka respectively. Jamacho, Buddha Gufa, Pachali Bhairab at Nagarjun are also famous religions sites in the park. Baghdhowar, Bishnudhowar, Sundarimai, Kageshowori, Manichud, Tarakeshowr and Nagigumba are the popular religious sites in the park.





# CHAPTER 2

# **Background Information and Attributes**

#### 2.1 Boundaries

#### **2.1.1** Legal

Covering an area of 159 km² of Kathmandu, Nuwakot, Dhading and Sindhupalchok districts of central Nepal, the park stretches about 20-24 km East-West and about 8-10 km North-South in Shivapuri with 144 km² and a separate patch of Nagarjun forest of 15 km². The park boundary is well demarcated with stone wall around the Park. The boundary wall runs along number of former Village Development committees (VDCs) that include Talakhu, Chhap, Likhu, Sikere, Samundradevi, Sunkhani and Thanapati of Nuwakot District in the North and Jitpurphedi, Kavresthali, Sangla, Jhormahankal, Tokha Chandeshori, Bisnu-Budhanilkantha, Chapali Bhadrakali, Baluwa, Nayapati, Sundarijal, Gagalphedi, Bajrayogini and Lapsiphedi of Kathmandu district in the South. Bhotechaur and Haibung of Sindhupalchok district lies in the Eastern boundary while Okharpauwa and Kakani of Kakani Rural municipality of Nuwakot district lies in the Western boundary of the Park in Shivapuri area. Similarly, the Nagarjun patch is also well demarked by 29 km long boundary wall and runs along Bhimdhunga, Ramkot, Ichangunarayan, Goldhunga, Jitpurphedi and Chhatredeurali former VDCs.

#### Boundary of Shivapuri Nagarjun National Park

#### A. Shivpuri block

- East: From Manichur *lek*, through Haibung to Chisapani (the tri-district meeting point of the boundary of Kathmandu, Nuwakot, Sindhupalchok).
- West: Along the side of the Neupane village of Nuwakot to the boundary of Kakani Agriculture Farm, to motor road toward Khanikhola trishuli to Panchmane.
- North:- From the top of Neupane gau to Khari Bhanjyang, to the top of Gurung gau village, to Gurje, to Arkhaule, to Siketar village to Bhorlang danda to Haibung.
- South:- Panchmane to Dhalkechhap, to Alle devisthan, to boundary of Kateri village, to Lamichhane village, to the top of Sangla, to Jhor village, to Taulung village, to Tarebhir of Baluwa VDC, to Sundarijal and Mahankal, to Kafle danda of Gagalfedi to the trail from Manichur to Bajrayogini.

#### B) Nagarjun Block:

- East:- From Dumrini, pani to Balaju bypass, to Balaju park, to the settlement of goldhunga VDC.
- West: From Thumki, to Damdame, to Kakare village to Gairigau to the wall at Sanogau to the settlement at Chhatre deurali VDC of Dhading.
- North:- From Tilkhoriya, to Dandagau, to Thulogau, to Chipalibot, to Mudkhudhoka, to Baikhu, to the wall at Nakhandol, to the settlement at Jitpurfedi and Goldhunga VDC.

South:- From Thaplegau, to Bhirkot Nayagau, to Badridanda, to Narayansthan, to Ichangu to Gangko, to Raniban to the wall at Tandol village.

#### **Boundary of Buffer Zone**

**East:** Pati Bhanjyang (X = 85.45627, Y = 27.84346) along the road to Sandantole, Haibung Mahadevasthan Secondary School, Gurung village and Soti river confluence upto main irrigation channel of Bhotechaur (X= 85.48860, Y=27.80983). Continue to Khawas tole (X=85.49506, Y=27.79706), Bhumethan hill and Motor way to Chauki Bhanjyang, Chiring river towards Ghatte River confluence. Further Motor way from Jhule Khola to Dhara Bhanjyang, Lama Nachne hill, Saile river to Manilingeshwor Mahadev river confluence.

**South:** Manilingeshwor Mahadev river confluence towards Bhorletar village (X= 85.43625, Y= 27.74962) along the road, Bagmati river bridge, Nayapati Chandikashwori Secondary School towards Dhoka Bhanjyang and Suryamati river confluence. Further straight along ridges of Koudol (X= 85.38248, Y=27.76945) to Mailo Bhote rock and Badepakha to Rudreshwor Mahadev temple. Further along the river towards way to Taulung (X=85.36475, Y=27.78100) and Pancheshwor Manhadev temple, Chhoiling monastery, Bishnumati river towards Lude river confluence. Further straight to Tokha Ganesh temple and Sapana tirtha river towards way to Sangla, Kavresthali and Jitpurphedi connecting road (X=85.32686, Y=27.78505) towards Tinpiple market and Thanagadhi to Krishna Pranami temple. Further Ghampe river (X=85.28383, Y=27.76070) to Phuyalthok, Gholdhunga's Nagarjun Secondary school and Nagin river to Lolang bridge and way to old Guheshwori temple towards Lakha Paata park boundary. Toudol Siddhi Ganesh temple motor way to Dalle junction, Nasidhoka junction, Tingharetallo junction, Gairi village, Halchowk to straight to the culvert of Bhadramati river (X=85.27119, Y=27.72673), uphill to the confluence of the stream from dadagaun, to the road seto gumba through the stream to Sakhahiti river. Further by motor way to Sidheshwor Mahadev temple upto Bhimdhunga, Bhimsensthan temple and Mahesh Narayan river (X=85.22883, Y = 27.74120).

**West:** Mahesh Narayan river to Bhimdhunga Lamidada road to Bhangyang Pokhari. Further Siranchaur river, Ghatte river, Dhadebesi (X=85.23950, Y= 27.77430) to Kolpu and Naagdol river confluence. Further to Dandagau and Mahalaxmi temple to Kolpu river bridge. Further straight along river to Kaule Bhanjyang (X=85.24664, Y=27.81562) Swara river, Thansing village (X= 85.26108, Y= 27.82815) to old road uptoThulo Chhahare river.

**North:** Thulo Chhahare river to Thanapati temple, Moktan village, Kotthok village (X=85.31541, Y= 27.84698), Pandey tole, Gurje river confluence and Samundradevi temple. Further to Lapse river, Mohorthok Ghatta, Deureli Chiyandada top (X=85.37383, Y=27.84815) to Sikre river to Narsingh ghat of Likhu river upto Pati Bhanjyang.

#### 2.1.2 Legislations

#### 2.1.2.1 National Parks and Wildlife Conservation Act, 2029 (1973)

The Clause 3 (1 Ka) of the fifth amendment of NPWC Act, 2029 has made it mandatory that national park, wildlife reserve and conservation area has to be conserved and managed by the approved management plan. The management plan shall be approved by the DNPWC.

#### 2.1.2.2 International Trade in Endangered Wildlife and Plant Control Act, 2074 BS, (2017)

International Trade in Endangered Wildlife and Plant Control Act, 2074, generally known as CITES Act, has recently been enacted. This Act has authorized Chief Conservation Officer or officer assigned by him/her of the protected area to work as Investigation Officer in illegal wildlife trade case and to file case in District Court as per the Clause 23.

#### 2.1.2 Ecological

It is the only protected area that falls entirely within the middle mountain range of Nepal and represents its biodiversity. The name of the Park is derived from Shivapuri Peak of 2,732 m altitude and Nagarjun forest. Nagarjun forest is the separate island and there is no more forest corridor between Shivapuri and Nagarjun forest.

#### 2.2 Geology and Soil

#### Geology

Physio-graphically, SNNP lies in a transition zone between subtropical and temperate region. The dominant rocks are gneiss and magnetite with mica schist and pegmatic granite. The soils of the area range from loamy sand on the northern side to sandy loam on the southern slope.

#### • Land Use

The land use pattern in and around SNNP is predominated by forest followed by shrub land, cultivated land and grass land respectively. The cover of forest land is  $118.391 \text{ km}^2$  (74.45%), followed bush/shrub land  $32.52 \text{ km}^2$  (20.45%), grassland  $5.13 \text{ km}^2$  (3.22%), cultivated land  $2.86 \text{ Km}^2$  (1.80%) and other features such as cliffs, building, pond/ lakes cover holds  $0.088 \text{ Km}^2$  (0.055%) (SNNP, 2017).

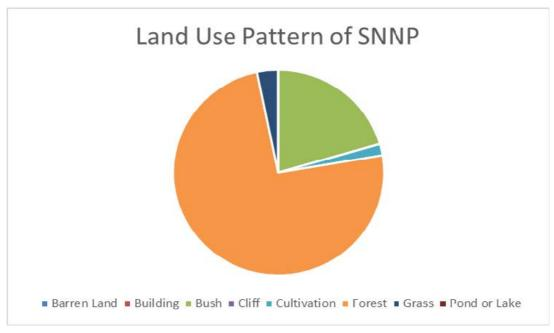
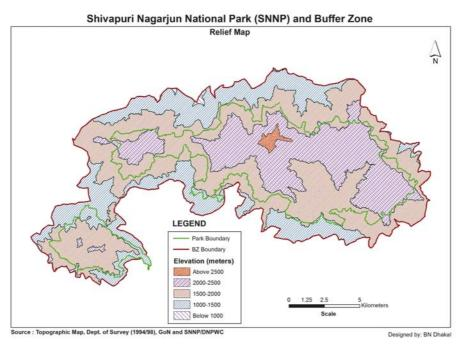


Figure 3: Land use pattern in SNNP

# 2.3 Topography and Drainage

# 2.3.1 Topography

Topography of SNNP is mostly mountainous with steep slopes of >30 % at least in 50% of the total area of the park. Because of the steep topography and the nature of soil, soil erosion is very high particularly in the northern part of the park (Samundradevi, Sikre and Talakhu villages). Landslides, gullies, sheet erosion in the sloping terraces, and stream bank erosion are common in northern slope of Shivapuri block. Major causes of such hazards include construction of road on steep southern and northern slopes, seasonal excessive forest fire and deforestation. Elevation of the park ranges from 960 m to 2732 msl at Shivapuri peak.

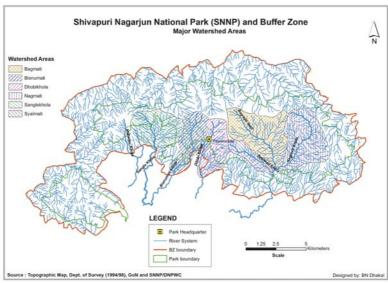


Map 4: Relief Map of SNNP

# 2.3.2 Drainage

Shivapuri is the origin of some important river systems including Bagmati, Bishnumati, Nagmati, Syalmati, Rudramati, and Ikshumati. There are some sub-watersheds of small streams including Rudramati, Mahadev, Chahari, Yagyamati, Sani and Thuli shyalmati and Dhobi Kholas. Tributaries of Likhu and Sindhu Khola draining to the Northern side also originate from the Park.

SNNP originated water ultimately reaches to the major rivers including Bagmati, Saptagandaki and Saptakoshi (SNNP 2063/064). Most of the wetlands drain to Bagmati catchment but few to Trishuli through Likhu khola towards North and few to Indrawati thourgh sindhu khola towards East (SNNP 2063/064). Bagmati, Syalmati, Nagmati, Bishnumati, Allekhola drains to Bagmati whereas Chisapani Khola, RolcheKhola, KakaniKhola drains to Trishuli river. Rivers like Nhyukhola, Thado Khola and Haibung khola joins Indrawati river (SNNP 2063/064). Man-made and natural reservoirs and ponds (e.g. Sundarijal and Dhap) are for specific purposes such as hydropower, drinking water, and irrigation. Rivers, streams, and reservoirs provide source of drinking water for wildlife, livestock, and people, irrigation for agriculture land and hydropower (Map 5).



Map 5: Major Watershed of SNNP

# 2.4 Climate

Shivapuri has subtropical to warm temperate climate. The 33 years (1985-2017 AD) climatic data of the weather station at Kakani (altitude 2066 m.) provided by Department of Hydrology and Meteorology shows the record of average maximum temperature of 19.9°C and that of average minimum temperature of 11.15°C. The mean annual precipitation was 236.5 mm mostly occurring during monsoon period.

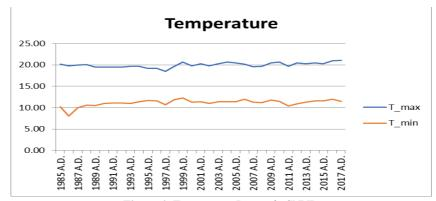


Figure 4: Temperature Pattern in SNNP

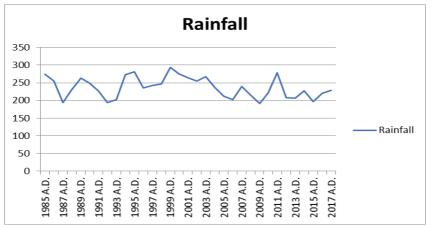


Figure 5: Rainfall Pattern in SNNP

# 2.5 Biodiversity Status

# A. Floral Diversity

Floral diversity is quite high in SNNP due to its location, altitudinal and climatic variations. The park is located in sub-tropical and lower temperate zone of Nepal. It harbors a total of 1402 plant species. About 129 species of mushrooms and nearly 22 species of macro fungi have been reported. There are more than 1114 flowering plants including 16 endemic species. The SNNP comprises four types of forests viz. (i) Lower mixed hardwood forests, (ii) Chirpine forests, (iii) Oak forests and (iv) Upper mixed hardwood forests, which support rich faunal



and floral diversity with a number of threatened and endemic wildlife species. *Schima wallichii, Castanopsis indica, Alnus nepalensis, Pinus roxburghii, Quercus semicarpifolia, Quercus lanuginose, Rhododendron arboreum* are the dominant vegetation in this park (SNNP, 2016).

#### 2.5.1 Ecosystems

Distinct and diverse physiographic condition presents 5 ecosystem types and 4 forest types in SNNP (Table 2). Out of available 52 forest ecosystem types in the midhill physiographic region of Nepal, this national park represents 9.6% (n= 5) of them. These ecosystems of SNNP represents about 0.4% of their total area (20,970 km²) within the country. Among the available ecosystem types, more area (3,769 ha) is occupied by "Collinean oak-mixed broadleaf forest" followed by "Schima wallichii, Pinus roxburghii mesohygrophytic" (2,545 ha) and "Mountain Oak (Quercus semecarpifolia)" (2,192 ha) respectively (Table 3).

Table 2: Ecosystem diversity of SNNP

SN	Categories	Number
1.	Forest types	4
2.	Ecosystem types	5
3.	Physiographic regions	1
4.	Climatic zones	2

Table 3: Area representation of Mid-hills ecosystems in SNNP (ha)\*

SN	Ecosystem types	In SNNP	In Nepal	% in SNNP
1.	Mountain Oak (Quercus semecarpifolia)		649000	0.3
2.	Collinean oak-mixed broadleaf forest	3769	542000	0.7
3.	Schima wallichii, Castanopsis indica hygroph		523000	0.05
4.	4. Schima wallichii, Pinus roxburghii mesohygrophytic		223000	1.1
5.	Pinus roxburghii xerophytic forest	352	160000	0.2
Repr	resentation of Midhills ecosystems (%)			0.4

<sup>\*</sup> Assessment was based on the areas inside Shivapuri Watershed and Wildlife Reserve (Source: BPP, 1996)

Park forests (n = 4) are distributed within the mosaics of middle hill physiographic region of two, subtropical and temperate, climatic zones. Lower mixed hardwood (Schima-Castanopsis) forest (1,000m - 1,500m), Chirpine forest (1,000m - 1600m), Upper mixed hardwood forest (1,500m - 2,300m) and Oak forest (2,300m - 2,700m) are principal forest types of SNNP.

# 2.5.2 Species

Though SNNP occupies 0.19% area of Nepal (147,181 km²), it represents 8 % (n = 1,402) floral species available in the country (n = 17,199). In terms of number, angiosperms are the dominating flora of this park (n = 1,114) followed by fungi (n = 151), pteridophytes (n = 131) and gymnosperms (n = 6) respectively. The comparative data illustrated the higher representation of orchid's species (32.3%) (n = 123) followed by monocot species (28.3%) and pteridophytes (24.5%) found in the country. This park incorporated 16 endemic plants representing 5.7% of the available endemic flowering plants (n = 282) of Nepal (Table 4).

Table 4: Plant Diversity of SNNP up to family level

Types	Number			Comparative Data		
Types	Family	Genera	Species	Total in Nepal	% in SNNP	
Angiosperm	141	632	1402	6,973	17.9	
Monocot	18	154	325	1150	28.3	
Dicot	124	478	789	5,823	13.5	
Endemic			16	282	5.7	
Orchid	1	45	123	381	32.3	
Gymnosperm	3	6	6	31	19.4	
Pteridophytes	20	49	131	534	24.5	
Fungi			151	2025	6.04	

(BPP, 1995), (SNNP, 2010)

#### a. Noteworthy species

Among recorded flora of SNNP, one species is near threatened (*Juglans regia*) and one species is endangered (*Taxus wallichiana*). Based on the floral dispersal within the national park, 1400-1600m elevation ranges is floristically rich area (Figure no. 6). Total number of plant species recorded within these elevation ranges are 523 (BPP, 1995).

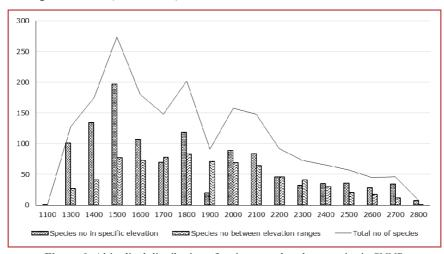


Figure 6: Altitudinal distribution of native vascular plant species in SNNP

## 2.5.3 Conservation significance

This national park includes nationally and globally threatened floral species. There are two species of nationally protected plant species in SNNP. Similarly, one endangered and one near threatened plant species are found in the park. There are 126 and 2 floral species enlisted in CITES II and III appendices respectively are available in SNNP (Table 5).

Table 5: Conservation significance of SNNP flora

Status	No in Nepal*	No in SNNP	% in SNNP
Endangered	2	1	50.0
Vulnerable	5		0.0
Near Threatened	2	1	50.0
GoN (Protected)	18	3	16.7
CITES I	2		0.0
CITES II	458	126	27.5
CITES III	4	2	25.0

\*GoN/MoFSC, 2014

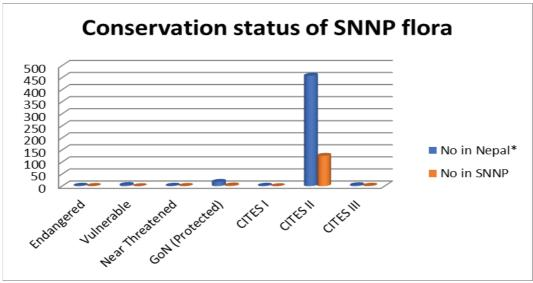


Figure 7: Conservation status of SNNP Flora

Table 6: Forest habitats and altitudinal distribution of Flora and Fauna in SNNP

Forest type or Habitat	Altitude (m)	Flora	Fauna
Lower	1000-1500	Schima wallichii	Wild boar (Sus scrofa)
mixed		Castanopsis indica	Barking deer (Muntiacus muntjak)
hardwood		Alnus nepalensis	Rhesus monkey (Macaca mulatta)
		Anthocephalus cadamba	Langur (Semnopithecus
		Prunus cerasoides	schistaceus)
			Indian hare ( <i>Lepus nigricollis</i> )
Chir pine	1000-1600	Pinus roxburghii	Same as above
forest		Castanopsis indica	
		Myrica esculenta	
		Pyrus pashia	

Forest type or Habitat	Altitude (m)	Flora	Fauna
Oak forest	2300-2700	Quercus semecarpifolia Eurya acuminata Ilex dipyrena Michelia champaca Rhododendron arboreum Symplocos species.	Wild boar (Sus scrofa) Barking deer (Muntiacus muntjak) Porcurpine (Hystrix indica)
Upper mixed hardwood forest	1500-2700	Acer species, Aesculus indica, Alnus nepalensis, Betula alnoides, Celtis australis, Fraxinus floribunda, Juglans regia, Salix species, Quercus species	Himalayan goral (Naemorhedus goral) Himalayan black bear (Ursus thibetanus) Yellow-throated marten (Martes flavigula) Wild boar (Sus scrofa)

(Source: Amatya 1993; Kattel 1993)

#### b. Faunal diversity

#### **Butterflies and Insects**

Nepal so far represents 660 species of butterflies which is 3.30% in global context (Smith 1989). More than 360 species of butterflies have been recorded in Kathmandu and its surrounding hills (Khanal and Smith 1997). Shivapuri Nagarjun National Park is one of the potential spots where distribution of butterflies has interestingly been displayed at different altitudinal pockets. Study conducted in the past revealed the existence of 108 species of butterflies in this park (Khanal, 2013). However,



altogether 124 species of butterflies have been reported. Rare and endangered species like *Papilio krishna* (Papilionidae), a IUCN red listed species has been reported at an elevation of 2120m of this mountain forest. Distribution patterns of Nepalese butterflies are varied with respect to physiographic zones which include 51% in Terai and Siwalik zone, 88% in middle zone and 13% in the highland zone of the country (BPP, 1995).

The elevation wise diversity represented 41 species at 1400 m, 44 species at 1900 m, 17 species at 2400 m and 6 species at 2700 m and total is 108 species (Khanal, 2009).

Table 7: Diversity, Distribution, and Status of Butterfly species at Shivapuri Forest

Elevation (m)	Total number of species	No. of rare species / Uncommon species
1400	20	11 / 3
1400	21	10 / 2
1900	20	12 / 3
1900	24	9 / 2
2400	17	3 / 3
2700	6	2/0

Source: Khanal, 2009

As pollinators, butterflies are extremely important to people, biodiversity, and their ecosystems. Habitat specialist butterflies and moths can disappear rapidly if the environment they rely on changes. Habitat loss is the main cause of the decline of butterflies and moths. Land management techniques such as the intensification of farming and forestry, roads and climate change all have an impact.

No detail information is available on butterflies of Nagarjun forest though other insects like beetles (Coleoptera) and bugs (Hemiptera) have been little explored in this forest. Sundarijal is more explored for beetles and bugs and little information on insects of Kakani is available.

Relict Himalayan Dragonfly (*Epiophlebia laidlawi*) is a rare dragonfly belonging to the family Epiophlebiidae and order Odonata. The Epiophlebiidae is the only existing family in the suborder Anisozygoptera, which holds just two species. They are relict species of a once widespread group. One species, *Epiophlebia laidlawi* has been reported in Shivapuri forest of SNNP.

#### **Status of Pisces**

Field surveys were undertaken in December 2012 at the Dhap and in January at the Nagmati Dam site to establish the presence of fish. Fish survey sampling sites at the Dhap site, Nagmati Dam site and at the confluence of the Nagmati and Bagmati rivers. The field survey at the Dhap in the impoundment and in the river downstream identified only one species which is very common and found in almost every natural water body in Nepal, the Creek Loach (*Schistura beavani*). This is a fish of minor interest and is mentioned under 'Least Concern' in the IUCN list. The fish survey at the Nagmati Dam site showed a poor fish assemblage as well. One single species, Snow Trout (*Schizothorax richardsonii*) was found in a very low number. The fish survey study concludes that the low numbers and existence of only 2 fish species are more due to natural causes than disturbance. This is due to the physiography, low connectivity and high elevations upstream of proposed dam site, at Nagmati (BRBIP, 2012).

#### Status of Herpetofauna

The SNNP and BZ have excellent habitats for common to rare and endangered species of herpetofauna. It represents highly diversified faunal elements of sub-tropical to temperate zone characteristics. Although no detail surveys of the park's herpetofauna has been carried out so far, however an overview of the available literature, interviews and interactions with local communities during field visit has revealed that



in terms of faunal richness the area is second to none of the any protected area of the country. Because of its proximal vicinity with the capital city Kathmandu importance of its faunal value is remarkable.

Table 8: List of the species of herpetofauna recorded from SNNP.

S.N.	Species	Common Name	IUCN	CITES
1.	Hoplobatrachus tigerinus	Indian Bullfrog		II
2.	Ptyas mucosus	Rat Snake		II
3.	Naja naja	Common Cobra		II
4.	Naja kaouthia	Monocled Cobra		
5.	Ophiophagus Hannah	King Cobra		II

Legends: II = CITES Appendix

#### **Amphibians**

Occurrence of nine species of amphibians (Annex III) were confirmed from the area based on various sources. However, a detail survey of the area will definitely reveal presence of more species due to its vastness and high habitat diversity. One species of frog, Indian bull frog, *Hoplobatrachus tigerinus* recorded from the area is included in Appendix II of the CITES.

Like some other parts of the country frogs of Paa, and *Chaparana spp*. are collectively known as Paha and eaten as delicacy as well as used as medicine by some local people. The over-exploitation of some frog species for food and medicine purpose may endanger the survival of the species in the area (DNPWC, 2011).

#### **Reptiles**

#### Lizards

Based on literature (Pokharel et al., 2011; Shah and Tiwari, 2004), interviews and direct observation six species (Annex III) of lizard are recorded from the area, however a detail survey on this group will reveal presence of more species in the area. among the recorded lizard Bengal monitor, *Varanus bengalensis* is included in the CITES Appendix- I.

#### **Snakes**

Based on interviews, literature and direct observation 14 species (Annex III) of snake are recorded from the area; however, a detail survey will reveal presence of more species in the area. Out of 14 species five species are poisonous including three deadly poisonous species of cobra. Among the recorded species king cobra and common cobra bear special account for the area and hence worth to mention here.

The king cobra is largest poisonous species of snake not only in Nepal but throughout the world (Shah and Tiwari, 2004). The species is



recorded from the core area, as well as Buffer Zones and agriculture land close to the BZ of the park

(Shah, 2016). The common cobra is also recorded from the core area and BZ of the park. Among the recorded snakes four species are listed in Appendix- II. Three species of snake recorded from the area are listed in Appendix I (one species) and II (two species) and one species is included as vulnerable in IUCN Red Data Book.

#### Status of Avian fauna

The park has 320 species of birds including 117 migratory birds. Among the total species of birds recorded in the park, 120 are wetland dependent, 80 are winter migrants, 6 are summer migrants, 28 are residential and 6 are vagrant. 22 globally threatened species like endangered Slender-billed Vulture, White-rumped Vulture and Red-headed Vulture. Other common bird species are white backed vulture, Himalayan griffon (Nepali & Suwal, 2007), dark kite, hen harrier, goshawk, sparrow hawk, sikhra, common buzzard, Asian black eagle, steppe eagle (BPP, 1995), magpies, kalij pheasant, leaf birds, flycatcher, bushchat, babblers, cuckoos, bulbul, swift, warblers. Importantly, the Spiny babler (Turdoides nipalensis), Wren babbler (Pnoepyga pusilla) are the endemic birds found in Shivapuri Nagarjun National Park.



Out of 320 species of birds found in the park, conservation action plan should be initiated for at least 14 threatened species, i.e. Spiny Babbler (*Turdoides nepalensis*), Oriental Hobby (*Falco severus*) Grey-sided Laughing Thrush (*Garrulax caerulatus*), Cinerous vulture (*Aegypius monachus*) and other site-specific bird in SNNP. A yearly or (once in Two Year Time) monitoring of migratory birds would be an asset in studying climate change, habitat change and or other related factors in relation to bird migration (BCN, 2011).

# **Status of Mammals**

The area harbors fairly common to endangered species of mammal. They are distributed throughout the area from 1300m to as high as 2700m in the temperate forest. Presence of 30 species (Annex I) is confirmed through direct observation, indirect observation, interviews and literature review

(Baral and Shah, 2008; Shrestha and Basnet, 2005). Among 30 species of mammals recorded from the area, four species are listed in protected list of Nepal government's National Parks and Wildlife Conservation Act 1973 (2029 BS), eight are listed in IUCN Red Data Book and 12 are included in the CITES Appendices (eight in Appendix-1 and four Appendix-II). A brief account of a few mammal species recorded from the area is provided as follows:



MANAGEMENT PLAN OF SHIVAPURI NAGARJUN NATIONAL PARK

Table 9: List of the major mammal species recorded from the SNNP.

S. No.	Scientific Name	Common Name	National Parks and Wildlife Conservation Act, 1973	IUCN	CITES
1.	Rusa unicolor	Sambar Deer		V	
2.	Capricornis thar	Himalayan Serow		NT	I
3.	Naemorhedus goral	Himalayan Goral		NT	I
4.	Panthera pardus	Leopard			I
5.	Neofelis nebulosa	Clouded Leopard	P	V	I
6.	Felis chaus	Jungle Cat			II
7.	Prionailurus	Leopard Cat P			II
	bengalensis				
8.	Ursus thibetanus	Himalayan Black Bear	Himalayan Black Bear		I
9.	Macaca assamensis	Assam Macaque	P	NT	II
10.	Macaca mulatta	Rhesus Macaque	Rhesus Macaque		II
11.	Semnopithecus	Nepal Grey Langur			I
	schistaceus				
12.	Lutra lutra	Eurasian Otter		V	I
13.	Manis pentadactyla	Chinese Pangolin	P	Е	I

Legends: P = Protected, E= Endangered, V = Vulnerable, NT= Nearly Threatened, I, II, = CITES Appendices (Source: Baral & Shah, 2008)

#### **Threats**

#### **Illegal Hunting**

Poaching of wildlife is another issue of great concern especially within the BZ areas. Barking deer, wild boar, porcupine, and kalij pheasants are easily targeted when they visit the crop fields. Respondents from most of the villages claimed that hunting occurs everywhere, however it takes place as a retaliation against crop damage or to control further loss of the crops. But primary purpose of illegal hunting seems to be to procure meat, skin, economic gain, livestock and crop protection are secondary purposes. Mostly indigenous traps are used to kill the wildlife.

## **Habitat degradation**

The major problem confronted by wildlife in the area is degradation of their habitats by humans through several anthropogenic activities. Deliberate as well as accidental forest fire is serious problem of great concern in the area. Local villagers enter the core area for exploitation of the natural resources and other purposes. These activities not only disturb the wildlife but may drive them away to areas of sub-optimal habitat.

Livestock grazing has tremendous negative impacts on the wildlife because they not only compete with herbivore wildlife for food, interfere in their normal biological activities but also sharing of common habitats may spread some contagions livestock diseases to them.





# CHAPTER 3

# Past and Present Management Practices

# 3.1 Conservation History

This park initially established as Shivapuri Watershed Conservation Area in 1976 declared as SNP in 2002 and SNNP in 2009. SNNP is one of the Important Bird and Biodiversity Area (IBA) declared in 2005. Likewise, government of Nepal declared the Buffer Zone of SNNP in 2016.

**Table 10: Historical summary of SNNP** 

Year	Significant Events					
1950 to 1976	Heavy Deforestation and Encroachment in the Holy Rivers Bagmati and					
	Bishnumati's Watershed Areas					
1976 AD	Shivapuri Watershed Conservation Area Project established by the designation of					
	Shivapuri Watershed Conservation Area and Shivapuri Watershed Development					
	Board under the Development Board Act 1956. The Board was under the					
	chairmanship of Secretary of the Ministry of Forests and Soil Conservation					
1978 AD	Shivapuri Protected Watershed Area. The Board came under the chairmanship of					
	a member of the Royal family					
1983 AD	Initially Shivapuri Area demarcated by Gazette notification under the Shivapuri					
	Watershed Conservation Area, and later declared as Wildlife Reserve under the					
100115	NPWC Act 1973					
1984 AD	Shivapuri Watershed and Wildlife Reserve Development Board was established					
1007.17	under the Development Board Act 1956 to replace the 1976 designation					
1985 AD	Shivapuri Watershed Management and Fuel Wood Plantation Project (1985-1992)					
1000 10	with the support of FAO (Phase1) was initiated					
1992 AD	Shivapuri Integrated Watershed Development Project with support of FAO, Phase					
1005.15	II (1992-1997) was initiated					
1995 AD	Shivapuri Management Plan was prepared and technically approved by FAO and					
100=15	Project Steering Committee					
1997 AD	Completion of FAO Project Phase II. (1997-1999 extension of the project)					
1999 AD	From the decision of Council of Minister, the chairmanship of the existing board					
	was brought under the Chief of Shivapuri project					
2002 AD	Change of protected area status from Shivapuri Watershed and Wildlife Reserve					
2002 17	to Shivapuri National Park					
2003 AD	GoN brought a policy to give some protected areas including Shivapuri National					
2004 4 5	Park to non-governmental organizations for management					
2004 AD	Preparation of Shivapuri National Park Management Plan by the then KMTNC					
2007.15	(but it was not approved by the government)					
2005 AD	Important Bird and Biodiversity Area (IBA)					
2009 AD	Nagarjun forest patch included and named as Shivapuri Nagarjun National Park					

Year	Significant Events			
2012 AD	Preparation of Shivapuri Nagarjun National Park Management Plan (but it was not			
	approved by the government)			
2016 AD	Buffer Zone Declaration, 2072 BS			
2017 AD	Buffer Zone Management Guidelines, 2073 BS			

#### 3.2 National Park Protection

#### **Protection Unit**

Nepal Army bears the responsibility of protecting the Park. For the protection of Shivapuri area the chief of the protection unit is stationed at Lipikot Barrack, Budhanilkantha, Kathmandu. Besides, the headquarters of the protection unit, there were 20 army posts all over the park (Shivapuri only) before insurgency and later they were limited to 9 posts during insurgency. Now, there are 12 and 8 army protection units in Shivapuri and Nagarjun respectively including Head quarter. For the protection of Nagarjun area, chief of the protection unit is stationed at Nagarjun Barrack, Fulbari Gate, Nagarjun. It is necessary to revive all the posts as they were before for the effective conservation. There is a good coordination between the park administration and protection units in conservation and protection of the Park.

Illegal felling, forest fire, grazing, illegal collection of forest products, poaching of endangered and other wildlife species for illegal trade of their body parts has been a major challenge for park management. To curb these illegal activities more effectively and efficiently, the national park is divided into three sectors and the area of responsibility assigned therewith. Three sector level offices are operational in Nagarjun, Sundarijal and Dhakalchaur. The anti-poaching operations operated by the park along with the army have always been crucial to control illegal activities. Besides these, formation of Community based Anti-Poaching Operation (CBAPO) groups has been important in intelligence gathering and public awareness against forest and wildlife crimes. The national park's sectors, posts and entry points has been allocated accoding to Annex XII for the better vigilace in the area of responsibility. At present, the mobilization of army is not limited to the core area of the park. Existing Standing Operation Procedures (SOP) provides right and duty to army to launch park protection activities in buffer zone as well. There are altogether 39 posts /units (20 of Nepal army and 19 of national park) located in national park to ensure protection of park resources, wild animals and their habitat. Out of these posts, nine are with army unit only, three are with national park staff only and the 11 have both



units. The list of the different security posts in the park area is in Annex XII. Staffs/Army deployed in these posts patrol their respective areas regularly to ensure that there are no illegal activities in the core area and buffer zone of the park. Patrolling is done mostly either on foot or by using vehicle depending upon situation. In addition to regular patrolling efforts, real time patrolling, sweeping and camping operation is also adopted in sensitive areas. Night patrolling has also been in practice in the park and buffer zone as per need.

# 3.3 Habitat Management

In order to maintain mosaic of suitable habitat in the park, management of forest, grasslands and wetlands has been in practice as habitat management intervention. Regular grassland management has been carried out by cutting, uprooting of weeds and burning.

Rivers, streams, water sources are polluted by garbage, pesticides and chemical fertilizers used in agricultural fields in the buffer zone. Most serious problem is the pressure for construction of intake dams in the streams inside the park for the collection of water for drinking and other commercial purposes. Nagarjun is comparatively drier than the other parts of the park.

# 3.4 Anti-poaching and Intelligence Gathering

The park has a network of informant for intelligence gathering. The park has created an anti-poaching unit under *mudda saakhaa* (prosecution section). Apart from building effective intelligence network to monitor and prevent illegal activities, this unit raids and seizes illegal wildlife products. Real Time Patrolling is particularly active in monitoring of patrolling and other operations conducted by the security staffs. A comprehensive protection strategy has been brought about and appreciable reduction in illegal



activities is expected to be achieved with the implementation of this strategy. Besides these, the regular coordination meeting conduct monthly has been providing significant support in anti-poaching.

In order to make anti-poaching operations more effective, district level Wildlife Crime Control Bureau (WCCB) has been formed in Kathmandu Valley of three districts. The bureau of Kathmandu Valley is respectively coordinated by the District Forest Officer of Kathmandu District Forest Office. The bureau comprises of the officer representatives from District Administrative Office, Metropolitan Police Office, Armed Police Force, National Investigation Department, District Attorney General Office, Shivapuri Nagarjun National Park Office, District Forest Office, Lalitpur, District Forest Office, Bhaktapur, two battalions of SNNP and other relevant government offices as well.

#### 3.5 Tourism and Interpretation

SNNP due to its scenic attraction and varied biodiversity is a promising site for ecotourism development. There is a long history of tourism development in Shivapuri area. Historically Dr. Francis Hamilton was the first who conducted botanical survey in 1920 at Shivapuri hill and Dr. Hudson, Ambassador of UK, collected and studied birds. The main attraction of the park is scenic view, biodiversity, forest environment, wilderness, avifauna, spiritual fitness, religious site, trekking, hiking and soft adventure. Besides, the park has high potential to promote an ecotourism center, which may generate financial resources, needed for Park management and income generating opportunities to the locals. Currently, domestic tourism is developed in the periphery of the important religious sites like Baghdhowar, Bishnudwar, Shivapuri peak, Nagiguma, Sundarijal, Jamacho etc. and the scenic-spots like Kakani and Chisapani.

Since the park is the source of drinking water to Kathmandu, concessionaires have been avoided inside the Park. However, there are few lodges in Mulkharka village located within the park boundary. The park is popular for hiking and cycling. However, these activities have certain impacts particularly on drinking water since the forest roads are not properly located and managed.

The Kathmandu based tour/trek operators conduct regular tourism activities like a day-hike to Shivapuri Peak, viewing a snow pear panorama of other Himalaya. This has become the most popular activity, followed by bird watching, Jungle walk and cycling the surroundings; endemic tours like watching butterfly, dragonflies, as well as transition to the long trek packaged to Helambu and Lamtang and a short trek packaged to Nagarkot from Chisapani. For Nepali visitors, educational visits, meditation and religious ceremony are the major activities. An average duration of the tourism activities is of one day. Thus, SNNP deserves immense tourism potential.

#### **Tourism Infrastructure:**

SNNP is linked by some major road-networks from the valley: Sundarijal, Budhanilkantha, Tokha, Kakani and Nagarjun. Inside the Park, there is 95 km long forest road, 83 km foot trails in Shivapuri and 33 km long forest road and 10 km foot trails in Nagarjun, constructed for trekking and village walks. The park, thus, has significantly improved the road network and trails making it easily accessible.

#### **Visitor Inflow:**

The visitor records of SNNP show that the park has been visited by an average of 1,67,500 visitors annually during the last five years. The total number of tourist visited in the park has been reached from 10850 in FY 2051/52 to 209717 by the FY 2073/74 (SNNP 2017). Total number of foreign



visitors visiting SNNP was 16539 during FY 2073/74, of which 1444 foreign visitors visited during shrawan and bhadra. up to 3823 during Chait/Baishakh of 2073/2074. Foreign tourist visit this park in two main seasons in september/ october and april/may, like the general pattern of tourist flow in Nepal.

Baishakh (April/May) is the month of festival *(mela)* in Baghdwar, Bishnudwar, Manichud, Kageshwori, Sundarimai, Pachali bhairab and Jamacho. During the religious fetes, a significant number of devotees visit the religious sites from different routes

# 3.6 Research and Monitoring

SNNP is one of the best studied protected areas in this region. The ecology of the common leopard was studied by research institute and more recently by park office. Other mammals studied include Monkey, Himalayan Black Bear, Goral and others. The avifauna is well documented, with research including surveys of wetland species. Scientist from Natural History Museum has studied the butterflies and moths. There are few ongoing research studies on various aspects of park management, human wildlife conflict and insects. Individual researcher and universities are involved in these research

activities. However, the park is among the best studied parks, the linkage between research and management is still poor. Apart from these, a number of research activities have been conducted by national and international universities, institutions, organizations and persons basically on fauna like leopard, Assamese monkey, insects, avifauna, etc. Some of these researches have been found important for decision making and implementation of suitable activities. The researches on status, habitat, ecology and conflict are other topics of researches conducted to date.



#### 3.7 Human-Wildlife Conflict

The protection of the park has resulted in increase in the status of wildlife population. In recent years, human-wildlife conflict is becoming one of the major hindering factors for maintaining harmonious relationships with local people and increase people's participation in conservation. The park has set and implemented several attempts to minimize the conflict. Human casualty, livestock depredation and crop raiding are major causes of conflict.



SNNP is adopting the strategy of human-wildlife co-existence rather than conflict. Relief scheme and buffer zone programme is being launched and systematized. In order to assist victims for their damage and provide quick treatment, relief scheme has been formulated and support is provided under quick response mechanism. Long-term solutions are required to minimize the level of conflict. Support for crop composition change, construction of permanent and safe structures would be the remedial solutions. Similarly, 25% of the total budget of BZ has been assured through the provision in SNNP-BZ Management Guideline, 2073 B.S. for human wildlife conflict compensation and relief.

Table 11: The information of the damage causing wildlife in the national park area.

Name of the species	Pest on Agriculture	Pest on livestock	Used as food	Used in medicine	Cultural importance
Assamese monkey	٧				
Rhesus monkey	√				
Langur	٧				
Golden jackal	٧	٧		٧	
Himalayan black bear	٧			٧	
Yellow-throated marten	٧	٧			
Leopard		٧		٧	٧
Clouded leopard		٧		٧	
Barking deer	٧		٧	٧	
Goral antelope			٧		

Name of the species	Pest on Agriculture	Pest on livestock	Used as food	Used in medicine	Cultural importance
Himalayan serow			٧		
Red flying squirrel	٧			٧	٧
Masked palm civet	٧			٧	
Large Indian civet	٧				
Porcupine	٧		٧	٧	٧
Birds (kalij pheasants)	٧		٧		
Frogs			٧	٧	

# 3.7.1 Crop raiding and livestock depredation by wildlife

Invasion of wildlife in the surrounding area has tremendously increased after the designation of Shivapuri as a protected area resulting high crop damage and livestock depredation. Invasion of wild animals is triggered mainly due to the increasing wildlife population [mainly of Wild Boar, Monkey, Porcupine and Barking deer (Bajracharya, 2009)]. Eight types of wild pests were identified in SNNP (Purkait, 2008). Wild boar, Monkey, Porcupine, Rat, and birds were crop raiders while Leopard, Jungle cat and Black kite were livestock depredators.



The most destructive wild animal in terms of crop damage appears to be wild boar, preferably damage maize, millet and most of the tuber family plants such as yam, potato etc. However, birds, monkeys and porcupine are also reported as serious pests to crop. Total economic loss due to crop depredation by Porcupine itself was Rs. 1,91,639.06 per annum (Purkai, 2008) and Rs. 3,906.87 to Rs. 4,077.43 (Kaway, 2010) per household. The problem has become so severe that the farmers have to abandon many hectares of cultivable land. It was also estimated that the total loss of crops per annum is 16,234 kg, and the collapsing of the existing stone wall at several places. HMG/N 1996 has reported lack of adequate resources and legal basis for relief support resulted in abandonment of about 431 ha of agricultural land along the bordering settlements of the park.

In addition to crop raiding, some isolated cases of livestock depredation by wild animals are also reported. Due to the excessive pressure on their habitat, there may be some possibilities that the wild animals may harm to human beings as well.

## 3.8 Administration and Organization

The park management is well structured with technical, administrator, finance and BZ support units according to revised SNNP Organization and management structure. The Chief Conservation Officer (Gazetted II Class Officer) is the chief of the park administration, accompanied by five Assistant Conservation Officers (Gazetted III Class Officers) and other staff. Two Nepal Army battalions deployed for the park and park resources protection.

# 3.9 Strength, Weakness, Opportunity and Threat (SWOT) Analysis

# 3.9.1 Strengths

- Watershed conservation and management of Holy Rivers Bagmati and Bishnumati
- Drinking water, irrigation, recharge of ground water sources to Kathmandu valley
- Carbon sequestration of Kathmandu valley, it is the lifeline of Kathmandu
- Biodiversity hotspot of mid-mountain
- Renowned nearby destination for nature hiking, bird watching, mediation and nature-based tourism from the capital city of Nepal
- Substantial revenue from tourism which has been ploughed back for conservation and socioeconomic development through buffer zone;
- Encouraging partnership with local communities and stakeholders, including national and global conservation organizations in future.
- Two battalions with numbers of security posts for park protection and adequate number of park staff for the conservation and management.

#### 3.9.2 Weakness

- No maintenance of boundary wall
- Inadequate reconstruction of infrastructure after earthquake.
- Inadequate budget and resources
- Inadequate research on impact of climate change and problematic animals
- Not effective communication and transportation system
- Unsystematic water resources management
- Lack of fire management plan
- No separate regulation of SNNP

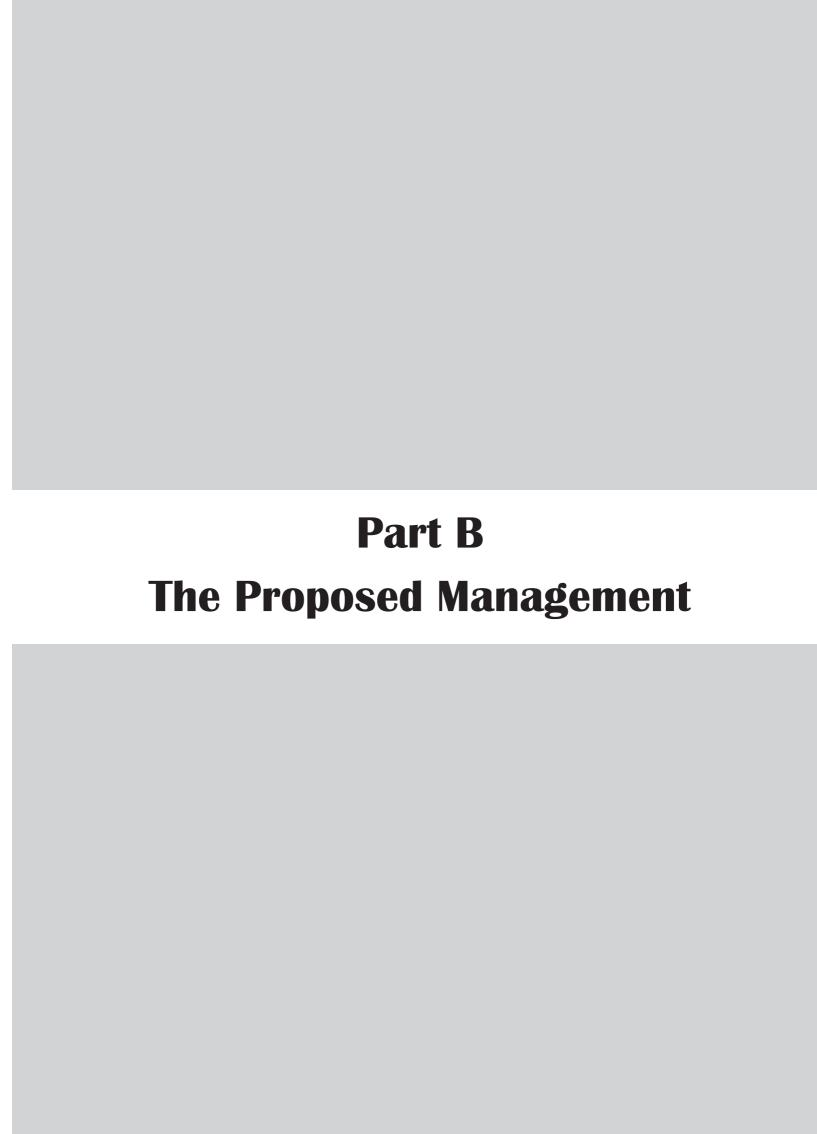
#### 3.9.3 Opportunities

- Improving vegetation cover in watershed area for better supply of quality and quantity of drinking water.
- Participation of buffer zone communities in biodiversity conservation
- Increasing population of key wildlife species such as common leopard
- Diversifying eco-tourism through involvement of local people
- Research opportunities through collaboration with academic and conservation partners
- Potential for self-sufficiency in financial resources required for conservation from ecotourism, water utilization and implementing Payment for Environment services (PES)
- Potential to serve as role model in protected area management for similar type of habitats (Learning centre, centre of excellence, state of the art, etc.)

#### 3.9.4 Threats

- Poaching to be a threat as long as traditional use and market value for illegal wildlife parts exists;
- Grassland degradation from natural succession;
- Concentrated tourism; Site-specific tourism;

- Local people's heavy dependency on park for forest resource;
- Increasing human-wildlife conflict;
- Uncertain adverse impact of climate change on biodiversity
- Garbage pollution in wetland habitat including rivers.
- Four villages (Mulkharka, Okhreni, Chilaune and Kunegau) are inside the park
- Risk of seasonal forest fire in pine forests particularly in dry areas.
- Exploitation of water resources
- Inadequate budget for the management and conservation of the park
- Delay in reconstruction of national park and security posts
- Encroachment in park and BZ.
- Haphazard development activities especially road network in the park and BZ
- Rapidly changing land use pattern in the park and BZ.
- Management of river based forest products in the BZ.





# CHAPTER 4

# Vision, Goal and Objectives

## 4.1 Vision Statement

Well conserved biodiversity and watersheds in the Park and BZ for the wellbeing of local and national communities.

# 4.2 Management Goal

Conserve and maintain biodiversity and natural ecosystems, improve watershed and wetlands, enhance socio-economic and cultural values of SNNP and its BZ.

# 4.3 Management Objectives

To protect and conserve biodiversity, watershed, wetlands and conserve natural and cultural heritage through capacity building, research, community participation and community development to achieve sustainable management of SNNP and BZ. Specific objectives are:

- To protect, conserve and document biodiversity with special focus on nationally protected, globally threatened and locally valuable, endangered and endemic species, critical ecosystems, and diverse wildlife habitats;
- II. To manage the representative terrestrial and aquatic wildlife habitats and assess periodically habitat to maintain ecological functions and processes of mid-mountain ecosystem;
- III. To manage watershed of Holy Rivers such as Bagmati and Bishnumati to improve water quality, hydrological functions and processes in perpetuity;
- IV. To regulate and promote sustainable eco-tourism retaining wilderness within the least acceptable change on natural environment and socio-cultural heritage of SNNP and buffer zone;
- V. To enhance public participation in biodiversity conservation by raising awareness, and improving livelihoods and minimizing human-wildlife conflicts by initiating effective measures in collaboration with local communities and local level government agencies;
- VI. To strengthen institutional capacity of both park, security and buffer zone through research, capacity building in collaboration with relevant agencies and organizations;

# 4.5 Major challenges in achieving Objectives

There are several challenges in achieving desired condition of the park. The challenges for controlling some of the problems that may hinder to attain the set objectives are:

## Objective 1

To protect, conserve and document biodiversity with special focus on nationally protected, globally threatened and locally valuable, endangered and endemic species, critical ecosystems, and diverse wildlife habitats:

- Illegal felling of trees
- Poaching of wildlife
- Inadequate infrastructure and limited budget for its maintenance
- Insufficient budget for park management
- Little linkages between research and management need
- Limited mobility inside the park during monsoon

# Objective 2

To manage the representative terrestrial and aquatic wildlife habitats and assess periodically habitat to maintain ecological functions and processes of mid-mountain ecosystem:

- Encroachment
- Over use of water resources
- Accidental forest fire
- Habitat Fragmentation due to road networks and other infrastructures development.
- Conversion of grassland into forest land
- Pollution in wetlands

# Objective 3

To manage watershed of Holy River such as Bagmati and Bishnumati to improve water quality, hydrological functions and processes in perpetuity:

- Existence of four villages (Mulkharka, Okhreni, Chilaune and Kunegau) in the watershed of Bagmati river
- Illegal felling of trees and collection of forest products
- Haphazard infrastructure development especially road network in the watershed of Bagmati river
- Traditional resource dependency of the people living in the buffer zone of the park
- Pollution in rivers and scattered garbage in the park and BZ from visitors
- Use of chemical fertilizers and pesticides in the agricultural land of Bagmati watershed area
- Low level of awareness and poverty of the people living in the watershed
- Over harvesting of water resources
- Inadequate research, monitoring and baseline data on hydrological functions; and watershed

#### Objective 4

To regulate and promote sustainable eco-tourism retaining wilderness within the least acceptable change on natural environment and socio-cultural heritage of SNNP and buffer zone:

- Concentrated tourism activities in the park
- Inadequate exploration of tourism opportunities in buffer zone
- Poor tourism infrastructure development
- Disturbance to wildlife and habitat from concentrated tourism
- Lack of separate unit and dedicated staff to look after tourism management (services and facilities)
- Lack of tourist information centres
- Ineffective measures to manage crowd and garbage
- Inadequate tourism services and facilities
- Inadequate coordination among the relevant agencies and stakeholders

#### Objective 5

To enhance public participation in biodiversity conservation by raising awareness, improving livelihoods and minimizing human-wildlife conflicts by initiating effective measures in collaboration with local communities and local level government agencies:

- Inadequate conservation awareness programme in BZ
- Human casualties, crop damage and livestock depredation by wild animals straying out from the park
- Inadequate income generation, employment and livelihood opportunities for the local people
- Limited revenue generated by the park office and inadequate budget for conservation, mitigating human wildlife conflict, community development, conservation education, ecotourism development, income generation and skill development activities in the buffer zone
- Forest fire, grazing and high dependency of people on the park resources
- Four villages inside the park and large number of people residing in the buffer zone; and
- Ineffective relief and rehabilitation delivery mechanism and inadequate relief amount

# Objective 6

To strengthen institutional capacity of park, security and buffer zone through research, capacity building in collaboration with relevant agencies and organizations.

- In adequate research activities and research priority not identified
- Inadequate implication of research on management
- Limited budget for ecological monitoring and research
- Inadequate management-oriented research and adaptive management
- Inadequate plan and fund for training and exposure visit
- Inadequate budget and staffs for community mobilization; and
- Insufficient incentives, rewards, amenities and welfare for park, army staff for their motivation



# CHAPTER 5

# **Management Strategies**

#### 1.1. Boundaries

#### 1.1.1. Legal

Shivapuri Nagarjun National Park and its buffer zone were declared according to the provision made in the National Parks and Wildlife Conservation Act, 1973. The boundary of this National Park and buffer zone is well defined and duly notified with the publication in Nepal Gazette. The area of park is well demarcated on ground with natural features such as rivers, ridges and other land use. The land in periphery comprises the buffer zone and there is no ambiguity and dispute on boundaries of national park and buffer zone at present.

#### 1.1.2. Administrative

The core area and buffer zone of SNNP falls under four districts of Nepal, viz. Kathmandu, Nuwakot, Sindhupalchowk and Dhading Districts.

# 1.1.3. Ecological

This has been dealt in 2.1.2. in chapter II.

#### 1.1.4. Sectorial Division

The park is divided into 3 sectors for management. These sectors are Sundarijal, Dhakalchaur, and Nagarjun. Each sector has its own area of responsibility.

#### **Zonation**

Since the park is designated to ensure the management of watershed of Bagmati, Bishunumati, Trishuli and Indrawati rivers. It also designated to ensure the better quality and quantity of water resources for Kathmandu valley. Further more to ensure the viable population of wildlife, viz. common leopard, clouded leopard, himalayan black bear, pangolin, leopard cat, barking deer, assamese monkey, spiny babbler, king cobra, etc., the heart and soul of this plan lies in watershed management and maintaining the present wildlife population of the park through stringent protection and appropriate management measures. In order to reduce conflict and maximize the efforts to protect, maintain and enhance the wildlife habitat, the following zones are proposed:

# 1.2 Management Facility Zone

This is the zone inside the park occupied by the infrastructures developed for office and accommodation for park staff and army personnel. It comprises of the area occupied by the security posts (Army and

National Park) established and operated in SNNP. The area of management facility zone is 0.42sq.km (approx.). (Assuming the area covered by a post on average is 100m radius).

# Zone uses by others

Some other organizations occupied some land area viz, Nepal Army staff college, Nepal Army Alle barrack, Nepal Scout training centre, former king Palace in Nagarjun, water collection reservoirs, intake and some religious sites. Nagigumba is surrounded by the park.

# 5.2.1 Utility Zone

This is an area of the park allocated for limited recreational activities for the visitors along with nature interpretation services for conservation awareness. There are 9 entry points for the visitors to access the park (Map 6). There are three rights of ways (Balaju to Mudkhu, Tokha to chhahare via gurje bhanjyang and Bangesalla to Dandaganu). The forest road length is 128 km and 90 Km foot trail falls in utility zone in the entire park. There are few tourism infrastructures developed inside the park, a few view towers. The main objective managing this zone is to regulate tourism in the core area to minimize the disturbance to wildlife and its habitat, minimum impact on water resources and to enhance visitors' satisfaction, (birding, cycling, recreational, cultural) through providing wilderness experience. The area under utility zone is 0.725 sq.km (assuming the width of road as 6.5m, including road track, side drainage and narrow buffer strip).

#### 5.2.2 Core Zone

The area of the national park except the area allocated for management facilities, tourism routes and public right of ways, falls under this zone. The basic objective of this zone is to manage water resources, watershed and maintain suitable habitat for wildlife and to encourage research and science-based management intervention.

**Table 12: Management Zones** 

S.N.	Name of the zone	Area(Sq km)	Remarks	
1	Management Facility Zone	$0.42 \text{ km}^2$	Area occupied by the limited infrastructure developed for the management of park	
2	Uses of park area for other purposes	$0.32 \text{ km}^2$	Area occupied by other organizations	
3	Utility Zone	0.72 km <sup>2</sup>	Sundarijal, Panimuhan to Baghdwor area and Fulbari to Jamacho for regulated fire line, tourism and public right of way	
4	Core Zone	157.54 km <sup>2</sup>	Area of the national park except the area allocated for management facilities, tourism routes and public right of way	

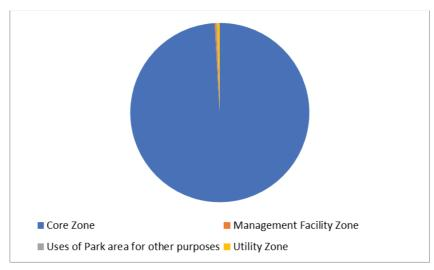


Figure 8: SNNP Management Zones

#### **5.3 Theme Plans**

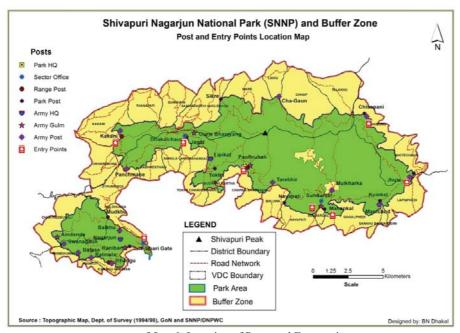
# 5.3.1 Protection and Conservation of Biodiversity

Of the five broad thematic areas, two thematic areas, *viz.* protection and conservation of biodiversity, and habitat management are covered in this chapter. The remaining three are dealt in separate chapters.

#### 5.3.1.1 Park Protection

#### Context and Issues

SNNP has witnessed several management modality in its history of four decades in park protection. The concept of protection was started with watershed conservation area in 1970s whereas the Government has deployed Nepal Army for wildlife reserve in 1983. There are 31 park posts and security posts (National Park, Army and combined) at present located in core and buffer zone of the



Map 6: Location of Posts and Entry points

park (Map 6). Positive correlation has been observed between the number of park security posts and park, water sources and watershed protection.

On the other side, there is a negative correlation between the number of security posts and number of illegal forest products collection. Due to insurgency, security posts decreased and limited in 8 posts altogether. Thus, the park security is regarded as a pre-requisite for the successful management of SNNP taking common leopard population as an indicator. Therefore, the heart and soul of this management plan lies on strengthening the park protection system through a good network of strategically located park security posts, improved basic facilities at security posts, effective and reliable communication and transportation facilities and highly dedicated army personnel and park staff for regular patrolling of the park. This theme covers general protection of wildlife and its habitat that includes control of illegal activities like poaching, encroachment, grazing and collection of forest products and safeguarding watershed, water resources and biodiversity.

#### **Strategy**

- prepare a patrolling plan, root and map
- identify the poaching prone area
- to conduct training and exposure to the front-line staff of army and park
- To strengthen the informants networks in and around the NP
- To establish CBAPO's among the youth in the BZ

#### **Activities**

- Establish new security posts in strategic area of the park,
- Strengthen the capacity of security personnels

#### **5.3.2** Habitat Management

#### 5.3.2.1 Grassland Management

# Context and Issues

Grassland has a fundamental role to play in wildlife conservation as it is a good foraging ground for prey base. Grasslands are being converted into woodland resulting in the decrease of grassland area in recent years. There are few studies conducted on grassland ecology. Limited management intervention and maintenance of pure grassland patches in the park has been a challenge. Some of

the issues associated with the grasslands of SNNP are to maintain the structural and functional attribute of the grassland so as to provide optimal foraging opportunities to the prey, invasion of grassland by weeds and unpalatable species and the impact from uncontrolled burning. Lack of record of grasslands and their characteristics and invasion of grasslands by trees and weeds are the major issues in the grassland management. Assessments made so far have shown that area infested by *lantana camera* is not suitable habitat for herbivores.



MANAGEMENT PLAN OF SHIVAPURI NAGARJUN NATIONAL PARK

A diversity of native plants, shrubs, and trees provide food, cover, and nesting sites. Opening should be created in areas where ungulate is present. Grassland birds also need open patches. Such opening needs to be near any permanent waterhole.

Grassland supports several species of insects for their shelter, food and to complete their life history. Different species of grasses and herbaceous plants are sources of food for most of the species of small blues butterflies (Lycaenids) and some Skippers (Hespriids). These are good indicators of different species of grasses as their larval food grasses vary species wise. Any kind of impact on grassland may lead to disappear these butterflies and many other insect species. Grassland dependent species of butterflies of SNNP recorded in previous study (Khanal, 2013).

#### Strategies and Activities

It is evident that many types of grasslands in SNNP is either converted into woodlands or invaded by non-palatable weeds. The patch of grassland fully converted into woodland or fully invaded with weed and unpalatable grasses like *Lantana*, *Eupatorium and others* are the first priority for management intervention

## Survey and Mapping

#### **Strategies**

- Survey, classification and mapping of grasslands based on the use and potential for herbivores, birds and butterflies.
- Mapping encroachment zone from invasive and woody perennial species

#### **Activities**

- Maintain grassland 100 ha. area in the next five years.
- Inventory and monitor grassland and species.
- Revise and update the ecosystem types in the park and BZ
- Prepare and implement habitat management action plan (e.g. grassland, forest and wetland)
- Conduct assessment of alien and invasive species in the park

#### Removal and Control of Invasive Species

#### **Strategies**

• Prevent the regeneration of Lantana and other invasive species in the whole park in next five years

#### **Activities**

- Remove and control two main problematic invasive species
- Uproot, dry and burn before their seed gets matured

# Controlled Burning and Grass and tree Cutting

#### **Strategy**

• Cut and/or controlled burn to remove dry, coarse and unpalatable grasses and allow to produce new flush which are highly palatable and nutritious.

#### **Activities**

• Maintain grassland by cutting and/or controlled burning in the next five years

## 5.3.2.2 Wetland Management

#### Context and issues

Water is a basic component of wildlife habitat which is the limiting factor in many wildlife habitats during dry season. The wetlands of SNNP and BZ include Dhap water hole, Bagmati, Bishnumati rivers and their tributaries. Bagmati River Basin Integrated Programme has been constructing Dhap



Dam for harvesting water during summer season. It helps to increase water flow in autumn, winter, and spring season in Holy River Bagmati. Besides, rivers are polluted by rural wastes, pesticides and chemical fertilizers used in agricultural fields. Wetland is equally significant in management of aquatic life, water bird and butterfly habitat. Such area is source of sodium for many species of butterflies. Lack of Sodium leaves impact in the fertility of butterfly species. Many butterfly species are seen sipping liquid at moist trail which is their Sodium intake.

# **Strategies**

- Prepare inventory of wetlands and conduct assessment for water quality and quantity
- Strengthen awareness programmes
- Prepare site management plan of Dhap, Bagmati and Bishnumati Rivers

#### **Activities**

- Clean and remove garbage in wetlands (Bagmati, Bishnumati etc.)
- Assess water quality in regular intervals
- Conduct wetland conservation education, interaction, stakeholders meeting etc. regularly.
- Implement the activities prescribed in the site management plan of Dhap reservoir, Bagmati and Bishnumati rivers.

#### **PRIORITY AREAS**

## At Strategic Level

- I. Maintain healthy wetland ecosystem in and around Bagmati and Bishnumati rivers
- II. Promote sustainable wetland based eco-tourism
- III. Raise community awareness on wetland conservation
- IV. Facilitate scientific research and monitoring
- V. Ensure the sustainable and perpetual water source

#### At Site Level

- VI. Take actions to control pollution of Bagmati and Bishnumati rivers
- VII. Discourage forest products harvest and stop poaching

# 5.3.3 Fire Management

#### **Context and Issues**

Fire is a management tool for setting back succession and has been used in grassland management. However, accidental fire has many detrimental effects in protected areas as it harms watershed, water holding capacity, micro-fauna and alters habitat. The main objective of fire management in SNNP is to prevent wildfire so as to avoid the adverse effects of fire on watershed, water holding capacity, wildlife and their habitat.

Fire is a menace in SNNP. A regular Fire Monitoring Unit (such as Anti-Poaching Unit) be formed and it should be active in fire prone-season. Fire prone areas are mapped and vigilance be increased in fire prone-season. Buffer zone communities be well informed in each fire prone season, school programme must be effective in this regard. Local tourism entrepreneurs and nature guides be given special requests through media or any other means of fire hazards and its drawbacks in tourism and biodiversity.



Many insect groups decline markedly immediately after fire, with the magnitude of reduction related to the degree of exposure to the flames and mobility of the insects. Niche diversity is lower in recently burned habitat, and the rate of insect increase following fire also relates to the species' ability to gain access to the re-growing vegetation.

Forest fire in protected areas though is seldom can destroy low flying butterflies which specially depend on ground flora. The life stage of such species like egg, larva, pupa and adults are destroyed by fire. Forest fire may also affect larger butterflies which fly higher up and escape fire situation. Their eggs if laid on shrubs or ground flora are destroyed by fire including their larval and pupa stages. Species of Ground insects like beetles (Coleoptera), bugs (Hemiptera) flies (Diptera) etc are also equally impacted by forest fire.



Map 7: Landslide and fire prone areas

Forest fire and burnt of leaflitter and, surface run off will be increased and less water holding capacity. Due to forest fire increased floods in the downstream less water discharge in rivers during winter and spring season.

#### **Strategy**

- Make a fire management plan;
- Develop a network of fire line;
- Clear fire line and forest roads well before the fire season;
- Identify fire prone areas by using mapping based on satellite imagery analysis or using the web-based fire mapper and managed accordingly for prevention.

#### **Activities**

- Early collection of burning materials on the basis of burning regime and creation of firebreaks annually
- Create awareness
- Restrict to carry lighting materials inside the park
- Make waterhole in the fire prone area
- Actively participate local communities in fire control
- Form Quick Response Team (QRT) at BZUC level
- Conduct fire control training to park, army personnel and QRT team members
- Strengthen coordination among the concerning agencies.

# **5.3.4** Wildlife Health Management

#### Context and Issues

There is the likelihood of interactions between wild animal and domestic livestock sharing the same forestlands or waterholes as there are villages around the park. Since there is the risk of transferring disease from livestock to wild animals and vice versa, health monitoring and surveillance for important wild animal diseases should be done regularly.

#### **Strategies**

- Formulate a protocol for wildlife health monitoring and disease surveillance
- Coordinate with relevant veterinary institutions and expedite the veterinary hospital
- Build the capacity of existing staff to handle the upcoming situation

#### **Activities**

- Support for immunize livestock every year against endemic diseases within the radius of 2 km in buffer zone
- Develop proper arrangement for quick communication so that management action for wildlife health management could be taken on time
- Coordinate with Veterinary Offices, Central Zoo and seek their support whenever required
- Build the capacity of frontline staff to recognize, record and report disease or poor health condition of animals or plants
- Report and document mortality of the wild animals immediately after it comes to notice of any staff as part of disease surveillance strategy

# 5.3.5 Encroachment Management

#### Context and Issues

Encroachment particularly occurred in park boundary, inside the park and in BZ by local people and religious sites. The core area of SNNP and BZ forests encroached from the local people.

# **Strategies**

- Prepare inventory of encroached land,
- Strengthen awareness programmes
- Prepare encroachment evacuation plan

#### Activities

- Assess encroached area at regular intervals
- Conduct interaction, stakeholders meeting etc. regularly with law enforcement agencies, local level government and BZUC
- Prepare and implement evacuation plan
- Conduct regular patrolling to control the future encroachment
- Create awareness among the people.

# 5.3.6 Anti-poaching and Intelligence Gathering

#### Context and Issues

The park has a network of informants for intelligence gathering. Apart from building effective intelligence network to monitor and prevent illegal activities, the park protection authority arrested persons, raids and seizes illegal forest products and wildlife products. So, action should be regularly made to strengthen anti-poaching and intelligence gathering.

#### **Strategies**

- Co-ordinate with Nepal Army stationed at the park and, other relevant law enforcement agencies, WCCBs, and APO network in controlling illegal activities
- Institutionalize the CBAPOs and mobilize conservation-clubs

#### **Activities**

- Strengthen Kathmandu valley Wildlife Crime Control Bureau (WCCB) and extend coordination with adjoining four district forest offices, *viz*. Kathmandu, Nuwakot, Sindhupalchowk and Dhading.
- Strengthen APU and intelligence network
- Strengthen coordination and develop effective information sharing mechanism with the Nepal Army and other related law enforcement agencies
- Strengthen and enhance Real Time Patrolling to cover all security posts throughout the park
- Initiate long-term surveillance of sensitive area and suspected persons
- Institutionalize Community based Anti-Poaching Operation(CBAPO)
- Build capacity of informants to ensure their approach of intelligence gathering is not invasive
- Regulate information purchasing mechanism
- Disseminate information of legal punishment for involvement in poaching and illegal wildlife trade
- Encourage and mobilize conservation-clubs, students, teacher's network forum and local clubs to fight against poaching and illegal activities.



# CHAPTER 6

# Research, Monitoring and Capacity Building

## 6.1 Research

Research provides the scientific basis for the management of protected area. In order to ensure effective management, there should be sufficient information on bio-physical, hydrological, ecological, ecotourism and socio-cultural aspects of protected areas. Research and monitoring is important for every protected area as it helps to develop database and supports in decision making process. In addition, it allows scientific management of PA and also serves as a tool to solve problems. Thus, research and monitoring should be oriented towards fulfilling the management needs. SNNP is among well studied PA's in this region which has been a very good learning ground in watershed, payment for

ecosystem services, human wildlife conflict, wetland and water resources, religious sites, wildlife species, and its habitat management. However, there is a need of continuous research and monitoring in order to tackle the emerging challenges in park management as the nature is dynamic. Several national and international universities, institutions and persons conduct different researches each year in this park and buffer zone, among them, Tribhuvan University, Institute of Foresty, Kathmandu University, etc. are major ones.



#### **Research Priorities**

There will be a planning and research unit in the park headed by a motivated Assistant Conservation Officer. The unit should be responsible for coordinating the ongoing research activities, planning, coordinating, prioritizing and carrying out research activities. The unit should be provided with necessary field gears and equipment, financial resources and trained staff. Scientists and research institutions conducting research studies for academic purpose also has some management implications.

The research priorities of SNNP management at present could be as follows:

- Status and behaviour of Himalayan black bear;
- Payment for ecosystem services;
- Status and Ecological behaviour of Spiny Babbler;
- Watershed conservation and management;
- Impact of forest fire on watershed, water holding capacity and biodiversity;

- Hydrological functions, wetlands and water sources management and conservation;
- Status of river ecosystem and over harvesting of water;
- Status and distribution of mammals, birds, fishes and water animals;
- Status and distribution of Herpetofauna;
- Status and distribution of Pangolins, leopard, clouded leopard;
- Status and distribution of insects:
- Pollution in water sources and rivers;
- Human wildlife conflict:
- Eco-tourism development in Park and BZ;
- Study of Carrying capacity of Carnivores;
- Study of Endemic flora and fauna;
- Vegetation dynamics and its impact on wildlife habitat;
- Population dynamics, habitat use and resource partitioning of sympatric wildlife species;
- Social organization and land tenure system in SNNP as to provide information and management recommendation regarding predator dispersal;
- Behavioral and habitat ecology of protected wildlife species;
- Ecological impact of tourism with special reference to wildlife health, behavior and reproductive success as a basis for regulating tourism in core area;
- Impact of alien and invasive species on wildlife and its habitat and experimental research to control it;
- Impact of buffer zone programme on conservation and sustainable livelihoods of local communities;
- Economic and ecological benefits of SNNP;
- Climate change indicators and impact on biodiversity conservation along with adaptation strategies;
- Least studied species and its habitat like small mammals (mouse, rat, shrew, bat; etc), herpetofauna (king cobra, toad, lizard), butterfly, insects, fish, endemic plants, threatened species of flora and fauna
- Pattern and trend of bird migration; migratory birds both general and species-wise;
- Status of small carnivores; including jungle cat, leopard cat and civets.

#### **Research Projects**



In addition to the ongoing monitoring and research activities of the park, SNNP management can collaborate with scientific and research institutions like Institute of Forestry and other national and international universities for research projects based on its priority areas. Interested organizations and individuals may undertake their research works in SNNP and BZ by taking permission from designated authority. For conducting research in SNNP and BZ, Nepalese citizens should receive permission from DNPWC. But for foreigners, the

permission is provided by MoFE. In order to strengthen research programme, the following actions are recommended:

- Establish research plots inside park; and
- Institutionalize Research Unit in SNNP to coordinate research activities and develop research and management linkages

#### 6.2 Monitoring

Monitoring wildlife and its habitat on regular basis is very important for the management of any protected area. The result from periodic monitoring gives the idea on the trend of wildlife population and change in habitat condition over time. As monitoring provides information on ecological changes based on vital sign, it is beneficial for PA managers especially in early warning and early control. Thus, monitoring is a tool for rationalization of management decisions for protected area as it helps;

- To assess the effectiveness of PA management;
- To enhance the understanding on ecological processes and functions;
- To track the change in habitat over time and compare the condition between similar habitats based on ecological baseline; and
- To find areas where further research is needed and prioritize the research needs
- To find the watershed condition
- To assess the water quality and quantity

Keeping these facts in mind, the following key areas and framework for monitoring related to wildlife and its habitat is proposed:

#### **Population Monitoring**

#### Common Leopard and clouded Leopard Monitoring

- Regular scat based monitoring of both leopards from respective posts
- Both Leopards count at every 4 years
- Block monitoring every alternate year in high density areas
- Camera trapping in selected block every year
- Sign-based monitoring from respective posts- pugmark tracing and documentation
- Follow carnivores monitoring protocol developed by the Government of Nepal
- Develop and maintain impression pads in selected 5 locations and monitor regularly

#### Prey base monitoring

- Periodic monitoring using line transect method
- Regular monitoring in selected areas

#### Himalayan black bear monitoring

Bear monitoring in every three years

#### Assamese monkey (Pahare Bandar) monitoring

Monkey count in every two years

#### Pangolin monitoring

• Pangolin monitoring in every three years

#### Spiny babbler and other Bird monitoring

- Annual monitoring of migratory and other water birds in mid-winter
- Monitoring of endangered birds, including threatened and endemic

#### **Habitat Monitoring**

There should be established ecological monitoring grids in SNNP to monitor food, water, cover and space. The long-term water ecosystem monitoring should be continued in collaboration with research organization. For vegetation monitoring in SNNP, there is a need to establish monitoring plots.

#### Wildlife Health Monitoring

A wildlife orphanage and rescue centre has been established in the park headquarter at panimuhan for emergency treatment in and around park area. The recused and injured animals will be treated upon arrival at rescue centre. The mortality of wild animals will be immideately reported and document after it comes to notice of



any staff. Necessary coordination will be keept for the necessary treatment and postmortem.

#### **Weather Monitoring**

There is no meteorological station in SNNP so far. There is a need of at least one meteorological station in the park, one in Bagmati Watershed area in coordination with the Department of Hydrology and Meteorology. After the establishment of the meteorological stations, the data will be recorded, documented and analyzed to track the change in weather pattern.

#### **Water Quality Monitoring**

In two years interval, water quality of Bagmati, Bishnumati and other rivers should be monitored with special focus on aquatic life forms and drinking water quality. The water quality monitoring of rivers should also be conducted with due priority.

#### **Fire Monitoring**

Spatial and temporal pattern of fire incidence, fire and fuel dynamics will be monitored and mapped by using field based techniques such as GPS and web based fire mapping software programmes as required.

#### **Tourism Impact Monitoring**

Ecological impact of tourism in SNNP should be monitored. Since there is no comprehensive framework to monitor such impacts, site-specific framework will be developed and the changes will be monitored. For socio-economic impact of tourism, format will be developed by incorporating all the aspects of tourism linkages in livelihood of local communities and survey will be conducted annually to document the changes in host community's day to day life from tourism.

#### 6.3 Capacity Building

Wildlife management requires understanding of wildlife science and skill in field techniques. However, there are limited numbers experienced staffs in SNNP especially in field techniques, many things are to be learned and shared through various trainings. Need based training definitely increase the efficiency of staff working in the park. The need for training differs according to the position and roles given to the staff. Thus, training need assessment should be meticulously done before planning for training programme. There is a



need of both horizontal and vertical participant trainings. The horizontal type of training involves the participants of equal rank whereas vertical type of training involves participants of different ranks from chief conservation officer to game scouts and from battalion commander to soldiers. Vertical type of training is important to understand field staff of different tiers and share experiences and build mutual trust and relations. Some of the capacity building activities identified are as follows:

#### **Vertical Participant**

- Annual sharing and team building workshop;
- Training for community based anti-poaching operation;
- Orientation training on legal issues;

#### For Frontline Staff

- Basic training on field equipment like GPS, Compass, etc;
- Training on real time patrolling and crime scene;
- Field techniques, including signs and indirect evidences of wildlife;
- Training on anti-poaching operation;
- Orientation training on social mobilization and participatory planning;
- Immobilization and animal handling;
- Basic training on vegetation quantification for recording data in monitoring plots;
- Wildlife health condition;
- Inventory of forest;
- Community mobilization, Buffer zone management and community forests;
- Basic training on watershed management and conservation;
- Basic training on wetland management;

#### For Rangers

- months course in wildlife management;
- Software applicable for wildlife management, including GIS, Vortex, Distance, SPSS, etc;
- Training of Trainers (general and specialized);

- Training on Real time patrolling and crime scene;
- Wildlife forensic;
- Tourism, wetland and watershed management;
- Community mobilization, Buffer zone management, community forests;
- Refreshment training;
- Training of conflict management;

#### For Assistant Wardens and Chief Wardens

- Diploma course in wildlife management;
- Training on conflict management;
- Training on appreciative enquiry;
- Training on GIS;
- Tourism, wetland and watershed management;
- Community mobilization, Buffer zone management and community forests;
- Refreshment training;

#### **Training for Army**

- Orientation and reorientation training of protection of park and forest resources;
- Crime scene security;
- Anti-poaching operation;
- Wildlife identification and monitoring training;
- Real time patrolling, GPS etc;

#### Training for BZ

- Leadership Development;
- Office and Account handling;
- Cooperative establishment and strengthening;
- Tourism development, home stay, skill development and income generation activities;
- Conflict mitigation;
- Community mobilization;
- Community forests management;
- Conservation awareness;

#### **Digital Content Management**

- All data from research should be well documented, stored and retrieved;
- Sharing the information as per need (for public and within organization)- maintain the secrecy of information as needed;
- Official website of SNNP will be utilized extensively to share information timely;

#### **Virtual Library Management**

- Publish documents related to SNNP and its buffer zone;
- Manage and regularly update SNNP website, public interaction via internet;

- Unpublished reports and update which are sharable;
- Manage researcher and students reports, thesis and dissertation;
- Use of software;
- Update and share each and every sharable information as soon as possible;

The staff knowledge, skills and trainings are not sufficient to meet the growing management challenges of the park and BZ. The frontline park staffs and BZ office assistants are mostly untrained. The training requirements include emerging techniques on wildlife management, personnel management, legal and anti-poaching operation, community development and conservation awareness, human rights, wildlife management/handling techniques, conservation education, monitoring and evaluation, firefighting, basic computers, GIS and GPS, PRA, and eco-tourism management, community forests, office administration and management. In addition, basic conservation training is needed for Nepal Army protection unit and special training on conservation and buffer zone management for buffer zone committees. Limited amenities such as uniforms, few field gears and *Rasan* (food) are provided to the park staff. The provision of suitable infrastructures and additional services, availability of vehicles, rain coat, boots, camera, telescope, night vision scope etc. is very important to motivate and enhance staff capacity to achieve goals.



# CHAPTER 7

### **Species Conservation Programme**

#### 7.1 Common Leopard Conservation

#### 7.1.1 Conservation efforts, significance and status

Common Leopard (*Panthera pardus*), an umbrella species at an apex of food chain, is an indicator of healthy ecosystem in the mid-mountain as a flagship species. In Holy epic Veda it was named "Spotted Tiger" (Chitra Vaygra) (Shrestha, 1981). The leopard is listed as vulnerable on the <u>IUCN Red List</u> because leopard populations are threatened by habitat loss and fragmentation, and are declining in large parts of the global range. Leopards are hunted illegally, and their body parts are smuggled in the wildlife trade for medicinal practices and decoration.



Common leopard is a flagship species for conservation ecosystem and harbours largest population of this species in the in mid-mountain world. Due to continuous conservation efforts in the mid-mountain through community forests, the population of common leopard increased in the recent years in Nepal. Now a day the number of leopards is in good number in SNNP due to the management has focused on habitat management, patrolling and anti-poaching activities. Conservation of leopard habitat in SNNP has demonstrated great success. But the number of leopards has not counted yet.

#### **7.1.2 Issues**

Major issues of concern are

- Habitat loss
- Poaching and illegal wildlife trade
- Human-leopard conflict and retaliatory killing
- Leopard straying outside of the park

#### 7.1.3 Strategies

- Ensure protection in leopard bearing and sensitive areas
- Promote habitat outside PAs and corridors and initiate management activities in order to secure movement and maintain viable population
- Enhance capacity, develop facility and generate funding
- Improve habitat for accommodating the increasing leopard and prey population
- Develop long-term leopard Conservation Vision for Nepal (Policy) such as Common Leopard Conservation Action Plan

#### 7.1.4 Activities

- Sensitive area monitoring (use of technology)
- Quick response team with well-equipped tool and facilities
- Conduct regular wildlife crime control training/s
- Manage rescued/problematic leopards.
- Explore the prospects of long- term partnership for leopard conservation.
- Launch effective conservation and awareness programmes at the local level

#### 7.2 Clouded Leopard

#### 7.2.1 Conservation efforts, significance and status

The clouded leopard (*Neofelis nebulosa*) is a wild cat occurring from the Himalayan foothills through mainland South East Asia into China. Since 2008, it is listed as Vulnerable on the IUCN Red List.

The Government of Nepal in National Parks and Wildlife Conservation Act, 1973 has included the clouded leopard in the list of protected mammals and but not conducting various conservation activities to conserve this magnificent animal.



#### **7.2.2 Issues**

Major issues of concern are

- Habitat loss
- Poaching and illegal wildlife trade

#### 7.2.3 Strategies

- Manage habitiat
- Promote habitat outside PAs and corridors and initiate management activities in order to secure movement
- maintain viable population

#### 7.2.4 Activities

- Sensitive area monitoring (use of technology)
- Quick response team with well-equipped tool and facilities
- Conduct regular wildlife crime control training/s
- Explore the prospects of long- term partnership for Clouded Leopard conservation.
- Improve habitat for accommodating the increasing clouded leopard and prey population
- Launch effective conservation and awareness programmes at the local level
- Develop Clouded Leopard Conservation Action Plan

#### 7.3 Spiny Babbler Conservation

#### 7.3.1 Conservation efforts, significance and status

Babbler (*Turdoides* nipalensis) or Kande Bhyakur in Nepali is a rare species of bird found only in Nepal. It is found in restricted range but till now researchers have reckoned the species aren't to be under vulnerable category as the thresholds is summarized under the range size criterion. It can be sighted easily around the heart of Nepal; the Kathmandu valley, distinctively around the Tokha, Godavari and Phulchoki area. It is rarely to be foreseen by the human eyes but on the



contrary the bird is very common. The population size of this bird is unknown.

The spiny babbler is mostly found in moist tropical and sub-tropical scrublands, and also in areas a few scattered trees, at altitudes of 900-2100 m. It is the endemic species of Nepal

Spiny Babbler faces a number of threats at present.

#### **7.3.2** Issues

- Habitat loss
- Haphazard forest fire
- Conversion of shrub land into forest

#### 7.3.3 Strategies

• Regular Spiny Babbler monitoring on periodic basis

#### 7.3.4 Activities

- Zonation of SNNP (Restricted zone and use zone)
- Collaboration with relevant stakeholders to protect spiny babblers.
- Form joint 'Spiny Babbler Watch Group'
- Detailed study on the causes of low survival rate of Spiny Babbler in SNNP
- Focus awareness campaign to hit the problem area and targeted communities
- Allocate area and develop demonstration plot for babbler protection

#### 7.4 Pangolin Conservation

#### 7.4.1 Conservation efforts, significance and status

Pangolin or the scaly ant eater is an elusive, nocturnal, non-aggressive and burrowing mammal. It is known as "Salak" in Nepali. Only two species of pangolins i.e. Chinese Pangolin (*Manis pentadactyla*) and Indian Pangoline (*Manis crassicaudata*) are reported in Nepal.



The Government of Nepal in National Parks and Wildlife Conservation Act, 1973 has included the pangolin in the list of protected mammals and but not conducted various conservation activities

to conserve this 'friends of farmer' animal. In the recent global assessment of pangolins by IUCN Pangolin Specialist Group has assessed Chinese pangolins as Critically Endangered and Indian pangolins as endangered species.

In Nepal, Pangolins are found in diverse areas ranging from the *Terai* to the mid-hills occupying different habitats from grasslands, reforested areas, bamboo and coniferous forests and agricultural lands. Habitats of pangolins, however, are seen to be more common in areas with red and brown soils where ants and termites are abundant. Since, habitats



of pangolins are found close to human settlements; they have been threatened by humans. Pangolins are hunted for meat and their scales. The scales and live pangolins are traded extensively across its range. Their habitats outside the Protected Areas (PAs) are severely degraded due to unsustainable harvest of forest resources and over grazing. In addition, pangolins are also affected by climate induced disasters including prolonged draught, fire and landslides.

Its occurrence is more concentrated in the Nagarjun area of the park, where numerous fresh and old burrows can be observed. A few individuals rescued from illegal traders were released in the Shivapuri core area. We should be protected this species from extinction due to poaching.

#### **7.4.2 Issues**

Major issues of concern are

- Habitat loss
- Poaching and illegal wildlife trade

#### 7.4.3 Strategies

• Effective and efficient Pangolin Conservation Action Plan,

#### 7.4.4 Activities

- Regular area monitoring
- Conduct regular wildlife crime control training/s
- Explore the prospects of long- term partnership for pangolin conservation.
- Launch effective conservation and awareness programmes at the local level




# CHAPTER 8

### **Tourism and Interpretation**

#### 8.1 Background

Tourism in protected areas is purely nature based providing recreational opportunities for visitors, generating park revenue, income and employment opportunities to people residing in the BZ. It should be an effective means to raise awareness among visitors through nature education and maximize the benefit to local communities in eliciting public support for conservation. Thus, objective of tourism in the park should aim at enriching visitors' experience as well as informing them on conservation needs and their anticipated role in protecting natural and cultural heritages for the future generation too. Interpretation is a process to communicate the message on natural and cultural heritage using objects, artifacts, landscapes and sites. Information is simply a fact whereas interpretation is an art of disseminating information. Thus, interpretation is not just the message we communicate to visitors but it is all about how we communicate it. Interpretation enhances understanding of visitors about protected



area and need for its conservation and they are supposed to appreciate the nature and in turn support to conserve it.

Tourism in protected area should be developed and managed at a level that benefits conservation. It is evident that tourism generates revenue for conservation and conservation promotes tourism. Sustainability of conservation will be enhanced if tourism could support for livelihoods of local people. The issue here is how to create a win-win situation, eco-tourism promotion in real sense could serve the purpose. Tourism with environmentally responsible travel to experience the nature while promoting conservation and economically contributing to local communities is regarded as eco-tourism. Thus, tourism in protected area should be ecologically sustainable, economically viable and socially acceptable that will ultimately enhance wilderness experience and contributes to conservation and livelihoods of local communities.

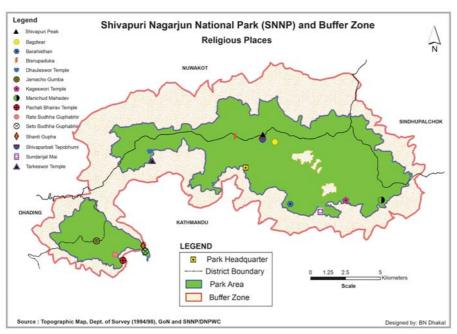
#### 8.2 Tourism Scenario

The nature-based tourism in SNNP started during 1970's with the establishment of watershed conservation area in 1976. Historically because of religious important so many Saint and Hindu pilgrims came to visit for meditation. The park record shows increasing trend in the number of tourists

visiting the park, started with 10,850 in F.Y. 2051/52 BS (1994/95 AD) to 2,09,717 tourists in 2073/74 BS (2016/17 AD). The tourist entry fee constitutes major source of revenue collected by the park each year.

The main attraction of the park is scenic view, biodiversity, forest, wilderness, avifauna, spiritual fitness, religious sites; trekking, hiking and soft adventure is a promising site for ecotourism development. There is a long history of tourism development in the Shivapuri area. Historically Dr. Francis Hamilton was the first who conducted botanical survey in 1920 at Shivapuri hill and Dr. Hudson, Ambassador of UK, collected and studied birds.

The people in the buffer zone of the park follow Hindu and Buddhist culture. Visitor can enjoy Aryan and Mongolian culture. Shivapuri peak is a holy place for Hindus and source of holy rivers Bagmati, Bishnumati and Salinadi. SNNP has important pilgrimage destinations including Bagdwar, Bishnudwar, Shivapuri Peak, Jamacho, Buddha Gupha as well as Manichur Mahadev, Kageshwori, Sundarimai, Baudeshwor, Tarkeshowr, Pachali Bhairav and Nagigumba that provide opportunities for recreation, hiking, spiritual fitness and wilderness.



Map 8: Religious sites in SNNP

The Kathmandu based tour/trek operators conduct regular tourism activities like a day-hike to Shivapuri Peak, viewing snow peak panorama of Annapurna to Everest Range and back through visiting Nagigumba. This has become the most popular activity which is taken by most of the international visitors, followed by bird watching, Jungle walk and cycling the surrounding; endemic tours like watching butterfly, dragonflies, as well as transition to the long trek packaged to Helambu and Lamgtang.

SNNP is one of the prime tourist destinations of Nepal attracting average 1,67,500 visitors in a last five years. The annual tourist influx last year (July 2016 to June 2017) was 2,09, 717, out of which 1,93,138 were Nepalese and 16,579 were foreigners. All together there are 9 entry points in the park from where visitors can enter, but Sundarijal entry point alone received 77,818 tourists (54%) in FY 2072-73 (2015/16 AD). In totality, the development of tourism in southern part of the park is more pronounced in recent years. Other areas are also being developed as tourism apart from Sundarijal, Panimuhan, Kakani, Chisapani and Nagarjun at a wider pace.

There are limited facilities developed for the visitors inside the park. Visitors can enjoy nature walk, cycling and hiking and there are hotels and lodges besides a number of restaurants and souvenir shops in the BZ.

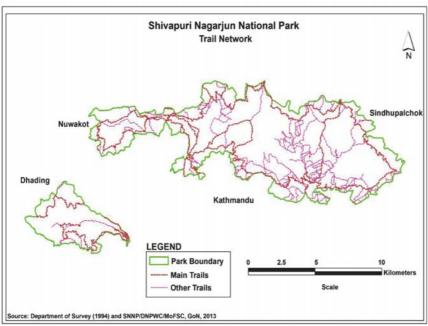
#### 8.3 Approach

SNNP is connected with networks of roads and trekking routes. Public bus and microbus services are available. Common routes are Sundhara-Jamal-Maharajgunj-Budhanilkantha-Panimuhan, Sundhara-Jamal-Maharajgunj-Budhanilkantha-Tokha/Lipikot, Sundhara-Chabahil-Sundarijal, Sundhara-Chabahil-Sankhu-Madichuda, Sundhara/Jamal-Samakhusi-Tokha-Jhor, Sundhara/Jamal-Balaju-Nagarjun, and Sundhara-Jamal-Balaju-Kakani. Visitors can enter into the park through Chisapani, Jhule, Sundarijal, Panimuhan, Jagaat/Gurjebhanjyang, Tokha (Lipikot), Kakani, and Nagarjun Fulbari gates paying entry fees on site.

#### **8.4 Visitors Facilities**

The park is virtually surrounded by a 130 km long wall, there is 128 km long forest-road, 90 km foot trails constructed for trekking and jungle walks. The park, thus, has significantly improved the road network and trails making it easily accessible. Since the park is the source of drinking water to surrounding and Kathmandu valley, concessionaires have been avoided inside the park. However, there are few lodges in the buffer zone. Trained and experienced nature guides are available in different entrance gates. Some of the famous hiking routes are:

- Sundarijal-Manichur-Jhule-Chisapani
- Sundarijal-Mulkharka-Chisapani
- Sundarijal-Mulkharka-Okhreni-Baghdwar-Shivapuri Peak
- Nagarkot-Jhule-Chisapani
- Panimuhan-Nagigumba-Baghdwar-Shivapuri Peak
- Panimuhan-Bagdwar-Shivapuri Peak
- Panimuhan-Chhapbhanjyang-Shivapuri Peak
- Panimuhan-Chhapbhanjyang-Sikre
- Panimuhan-Baghdwar-Rholche-Chisapani
- Panimuha-Bishnudhwor-Dandagau-Gurjebhanjyang
- Panimuhan-Nagigumba-Tarebhir-Sundarijal
- Tokha- Jagat-Gurjebhanjyang-GurungGaun
- Kakani-Gurje-Chhapbhanjyang-Shivapuri Peak
- Gurjebhanjyang-Alle-Tarakeshwor
- Panimuhan- Gurjebhanjyang-Kakani
- Fulbari Gate-Jamacho
- Fulbari Gate-Aaindanda-Jamacho
- Fulbari Gate-Jamacho-Sonagaun



Map 9: Trial Network of SNNP

#### 8.5 Tourism Management

#### 8.5.1 Interpretation Facilities

There are limited interpretation facilities available in and around the park. There are no visitor centers that is why cannot provides brief information on various aspects of national park and buffer zone. In addition to these unattended interpretation services, there are 85 registered trained nature guides who provide the attended interpretative services to the visitors, most of them are Panimuhan, Fulbari, Kakani, Sundarijal, Chisapani, Gurjebhanjyang, Manichud-based.

#### **8.5.2** Issues

- Outer periphery of the park or buffer zone has been intensively used that creates tremendous pressure in wetland, watershed, wildlife and its habitat
- Tourism in SNNP is hiking-centric either of foot or cycling and vehicles
- Tourism infrastructure has not been planned well
- The benefit generated by host community from tourism is negligible
- Interpretation facilities of the park is not adequate
- Limited information and conservation awareness programme for visitors

#### 8.5.3 Objectives

- To provide wilderness experience to the visitors through regulated and diversified tourism activities in the park with minimum possible disturbance to water sources, watershed, wildlife and its habitat
- To promote community-based eco-tourism to enhance the socio-economic status of the people living in buffer area so as to garner their support in conservation
- To provide interpretation facilities to the visitors on ecological attributes and biological values and its significance so as to enhance conservation awareness for eliciting their support in conservation

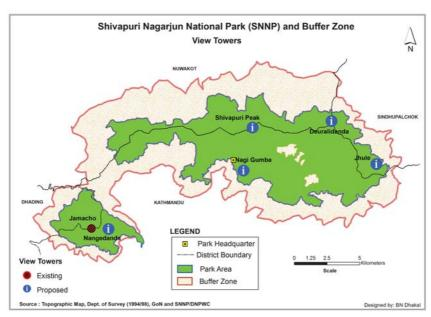
• To raise conservation awareness among local communities and school students to ensure the sustainability of the conservation programme

#### 8.5.4 Strategies

In order to regulate and manage tourism to maximize the benefit for conservation as well as sharing the tourism benefit to buffer zone community, the following strategies are proposed:

- ✓ Define routes for jungle drive, nature walk in national park and buffer zone
  - Jungle Drive
    - Route 1: Fulbari-Jamcho-Fulbari Gate,
    - Route 2: Fulbari-Jamcho-Sonagau-Fulbari
    - Route 3: Panimuhan-Bishnudhwor-Dandagau-Gurje Bhanjyang-Panimuhan
    - Route 4: Panimuhan-Nagigumba-Sundarijal-Panimuhan
  - Nature walk: Sundarijal area, Manichuda area, Panimuhan area, Gurjebhanjyang area, Tarakeshowar area, Fulbari Area, Jamacho area, Kakani Area, Chisapani Area, Bishnudhwor area, Bagdhwor area, Shivapuri Peak Area
- ✓ Develop code of conduct to regulate tourism activities in the park (Golden Rules)
  - Proper dress up
  - No use of alcohol and no smoking
  - Keep silence
  - Follow the park rules and instructions
  - Don't chase animals
  - Do not throw litter inside the park area, rather bring it back with you
- ✓ Develop Tourist Stop over (Resting places) in Chhap Bhajyang, Shivapuri Peak, Bhanjyang, Chisapani, Manichud, Jamacho, Nangedanda).
  - Beverage, only cold drinks and drinking water
  - Dry/fast food
  - Drinking water and Toilets
  - Install sign post in appropriate location
- ✓ Develop view towers in Chisapaani, Shivapuri, Kakani, Jamacho, Deurali etc.
- ✓ Interpretation centre- one in Sundarijal, Fulbari area and the other in Panimuhan area).
- ✓ Electronic ticketing for entry permit (Sundarijal-piloting).
- ✓ Rationalize tourism zone in terms of area and its use pattern, *i.e.* tourism zone could be delineated in terms of route used not in terms of the area of use and the route with critical habitat condition and water sources could be closed either seasonally or permanently.
- ✓ Initiate monitoring on the impact of tourism on ecological aspects to determine Limit of Acceptable Change which will help in devising site-specific method for regulating tourism.
- ✓ Devise plan to minimize the negative impact such as minimizing crowd, noise and dust, examine the prospects of developing permanent tracks with natural look to minimize crowd and noise.
- ✓ Explore the prospect of promoting low volume high value tourism designating the 'Limited Tourism Zone' in inner core of the park, *viz*. Alle, northern aspect of Shivapuri hill, most of the drinking water sources of major river system.

- ✓ Develop a separate unit to manage the tourism activities in the park.
- ✓ Build capacity of the staff to handle the tourism related issues in the park.
- ✓ Devise a set of Conservation Code of Conduct for visitors and implement it strictly.
- ✓ Trained more nature guides and develop nature guide based tourism.
- ✓ Publication of brochure on different aspects of the park relating tourism activities.



Map 10: View Towers of SNNP

#### 8.5.5 Institutional Setup

- Provide responsibility to planning section to look after tourism and interpretation related activities.
- Devise and implement regulatory framework for tourism service providers to ensure ecofriendly practices, including standards for construction of structures, extent and capacity of the facilities to be created, employment to local people, social and environmental responsibility, etc.

#### 8.5.6 Impact minimization

- Study the impact of existing tourism practices in water sources, watershed, wildlife and
  its habitat, religious sites both positive and negative, such as enhanced protection through
  increased vigilance or disturbance from noise, garbage and determine the tourism zone
  accordingly.
- Promote low volume high value tourism designating the 'Limited Tourism Zone' as a subzone of Tourism Zone.
- Devise the plan to minimize negative impact such as minimizing crowd, noise and garbage.

#### 8.5.7 Tourism Diversification

- Promote tourism facilities available in the park by marketing it in a package such as jungle
  drive, nature trail, bird watching, etc. and explore the potential of developing some other ecofriendly tourism attractions.
- Develop selected indigenous villages as a tourist destination- 'Tamang Village'.
- Develop a package for home stay tourism in such villages.


- Establish museum cum cultural center in these selected villages and form the team of artist to perform cultural show regularly.
- Develop package with the combination of different activities.
- Build and enhance people's capacity to initiate tourism enterprises through training for nature guide, hospitality, hygiene, housekeeping, cooking, first aid, cultural show etc.

#### 8.5.8 Nature Interpretation

- Establish an interpretation centre at Panimuhan, Fulbari gate and Sundarijal.
- Enhance the capacity of nature guides in nature interpretation specifically on plants, insect, fishes, herpetofauna, bird and mammal identification through refresher trainings and some experience sharing activities and develop a system for upgrading their title as well as increasing incentives based on their performance (Junior/Trainee Guide, Nature Guide and Naturalist).
- Initiate the conservation focused programme in schools of buffer zone through Training of Trainer (ToT) on biodiversity conservation in general and significance and current management of SNNP in particular.
- Strengthen 'Conservation club' (Samrakshan Bal sanjal) programme in schools of buffer zone designing specific nature conservation course for informal education and also involve them in conservation awareness activities like conservation quiz, speech competition, essay competition, conservation drawing, newsletter, poster, wall newspaper publication, conservation documentary etc.
- Develop a package for school students of buffer zone for a tour to park area and conduct theme-based nature day camp and also organize interaction with eminent personalities in the field of wildlife conservation.
- Special day celebration through various conservation awareness activities with the participation of all stakeholders at local level, including school students. Some special days are World Environment Day (5 June), International Biodiversity Day (22 May), World Wetlands Day (2 February), Wildlife Week, etc.
- Conduct excursion for local people to the park, take them to visitor centre and arrange documentary show.
- Conduct conservation awareness campaign at school and villages of buffer zone with conservation focused cultural show, street drama, concert, documentary show, etc.
- Develop 'Spiny Babbler' birding site.
- Develop 'Sister Park' concept for sharing experiences, knowledge and ideas with national and international park and conduct exposure visit inside and the outside the country.

#### 8.6 Activities and other setups

- Develop a separate tourism management plan for SNNP addressing new issues and challenges so as to grab the opportunities from eco-tourism promotion.
- No cable car and other such tourism infrastructures in the park which impacts are negative for drinking water sources, watershed of Holy Rivers Bagmati and Bishnumati, wildlife and its habitat.
- Approval for new entrance gates in different locations Viz. Ichangu, Mudkhu, Panchmane, Baluwa (Tarebhir), Mahankal and Manichud.
- Control of over crowd of visitors.



# CHAPTER 9

### Special Programme

#### 9.1 Payment for Environmental Services (PES)

#### 9.1.1 Context

Ecosystems provide human society with various services that include provisioning of environmental goods (e.g., food, fiber and fuel), regulating (e.g., climate, flood, erosion), supporting (e.g., nutrient cycling), and cultural with aesthetic and recreational values. Potential of these services in PAs are enhanced because of their protection and management status. Generally, regulation of climate, purification of air and water, protection from soil erosion and nutrient cycling are among the services that are available in PAs (Defra, 2007).

Being a mid-mountain representing protected areas, SNNP has secured high value of rich biodiversity and potential of ecosystem services. Drinking Water potential is the key issue to assess and build mechanism for the payment of its values to the conservation entities. Roughly SNNP contributes water to over 4000 ha of agricultural land and fulfills more than 60 percent water demand of the Kathmandu valley. The southern aspect of SNNP discharges 226.7 million liters of water per day, which is higher than the water demand per day for the valley (Kunwar, 2008). However, unsustainable marketing of water resources by external business companies without the involvement of local people is a major concern of local communities in SNNP (DNPWC, Report 2013: Task 3.3).

There's a need of well interactive regulatory mechanism to pay a value of watershed conservation and pricing of natural water treatment. Firewood supply to BZ communities is another important factor that has been raised as severe issues among PA authority and surrounding people. When hundreds of families inside the core area have been collecting firewood for making liquor, it is providing key sources of livelihood to the people of Sundarijal, Manichud, Kakani, Gagalfedi and others. Being an urban-centered PA, it is providing regulation of air pollution services, recreational services and aesthetic values and research opportunities. Valuation of watersheds and forested areas and carbon sequestration by SNNP forests are the areas of further research.

#### **9.1.2 Issues**

- Over harvesting of water for drinking, irrigation, hydroelectricity;
- Industrial and vehicle pollution in Kathmandu valley;
- Aesthetic and recreational value for ecotourism;
- Valuable religious sites;
- Seasonal forest fire, encroachment and soil erosion;

#### 9.1.3 Strategy

- Identification and documentation of PES;
- Preparation of procedure of PES;
- Strengthen awareness programme;

#### 9.1.4 Activities

- Approval of Shivapuri Nagarjun National Park Regulation, 2075;
- Develop PES mechanism;
- Fund mobilization in BZ management to create conservation awareness;
- Regulate of water harvesting;
- Control forest fire and soil erosion:
- Reduce of human wildlife conflict and provide relief fund;
- Promote ecotourism to generate revenue in the park, income and employment; opportunities to the local communities;
- Conduct interaction meeting with different stakeholders;

## 9.2 Translocation of Okhreni, Mulkharka, Kunegaun and Chilaune settlement of Sundarijal

#### **9.2.1** Context

The settlement was named after the Hindu goddess, Sundarimai. A temple is dedicated to the deity in Sundarijal. Sundarijal is located 15 Kilometres northeast of Kathmandu. It is west of Gagalphedi, east of Nayapati and Baluwa, and north of Aalapot.

Sundarijal covers an area of 5.18 square kilometres. The Bagmati river flows through the settlements, where it is joined by the Shyalmati and Nagmati Rivers. Largely hilly in its terrain with few flat areas, the settlements are covered by forests.

According to 2011 census, Sundarijal had a population of 2,552 individual living in 547 households and 2,586 in 444 individual households in 2001 census. 60 percent of the town's folk



are Buddhists, while 40% minorities of Hindus are present.

No modern technology for this is in existence, as farmers only use traditional techniques. In the northern part of the ward, the predominant crops are millet and maize, although cultivation also includes barley and some vegetables. In the southern area, rice, wheat, barley, maize, potato, vegetables and millet are grown.

The vegetation of the area consists of mostly pine, oak, rhododendron, and other forest types. Wildlife recorded in the area includes the Himalayan black bear, leopard, jungle cat, wild boar and rhesus monkey. The area around Sundarijal is the habitat of 177 species of birds, which includes at least nine threatened species, many species of butterflies with several endangered species, and different species of mushrooms.

A special task force has been formed by the Ministry of Forests and Soil Conservation, where Chief Conservation Officer of the park is the coordinator and the Assistant Conservation Officer is the member to examine in detail the feasibility of resettlement of Mulkharka, Okhreni, Chilaune and

Kunegaun villages. Feasibility study should include the possibility if any for resettlement and financial and social aspects of resettlement. Now, the task force has submitted report to DNPWC.

#### **9.2.2** Issues

- Impact on Bagamati watershed and water quality and quantity of drinking water due to settlement in the watershed area.
- Dependency of forest resources for livelihoods and Impact on forest and wildlife resources
- Increasing rate of human wildlife conflict
- Inadequate infrastructure development in comparison to lower settlements
- Insufficient livelihoods opportunities
- Encroachment of park area
- Illegal felling of trees and collection of firewood
- Poaching and illegal trade of wildlife parts and medicinal plants
- Pollution in the Bagmati river

#### 9.2.3 Strategy

- Documentation of private land and HHs
- Resettlements of villages in safe and appropriate location in i) Garadol, Nayapati, ii) Jagdol, iii) Dhakalgaun, Puwargaun Gagalphedi.
- Strengthen Awareness

#### 9.2.4 Activities

- Prepare a plan to relocate settlements in appropriate location
- Create awareness among the communities, decision makers and other stakeholders

#### 9.3 Conversion of pine forests into broadleaved forests

#### **9.3.1** Context

Pine forest covers an area of about 752.5 ha. and constitutes the forest stands that are predominantly Chirpine. The Chirpine forests are found mainly on the southern slopes of Bagmati watershed. There is only a small area under natural Chirpine forest; most of the Chirpine trees were planted. The major associates found in this forest type are; Katus (*Castanopsis indica*), Mahuwa (*Myrica esculenta*), (*Pyrus pashia*) and Chilaune (*Schima wallichii*). The common shrubs are Chutro (*berberis asistata*), Aiselu (*Rubus ellepticus*), and *Myrsinese miserata*. The common herbs are, *Gleicenia, Adiantum,* and *Taraxa cumofficinales*. Most of the Chirpine forests are plantations scattered all over the southern slope of the watershed.

The forest floor is an important part of the hydrologic system of a forested watershed. For storms in which the amount of rainfall is less than the water-holding capacity



of the forest floor, for the initial period of larger storms, the hydrologic properties of the forest floor are major factor, determining infiltration rate and overland flow. Water storage by the forest floor may mean reduced overland flow, decreased erosion, greater loss by evaporation, and a with-holding of water from use by plants.

Associated with the reduction in organic matter after fire is a reduction in the water storage capacity. Austin and Baisinger (1955), reported a reduction in moisture-holding capacity in the top i in. of soil of 33.7% after fire. Ride out (1949), reported that the water holding capacity of soils in British Columbia was reduced immediately after burning, and required 18-19 years to completely recover. Dyrness et al. (1957) concluded that reduction in water-holding capacity was largely due to lower amounts of organic matter after fire. Comparison of the spruce-fir, young pine, and mature pine on Marmot basin supports this view. Under mature pine the water held after draining and the water storage capacity were 1.20 cm and 2.31 respectively compared with 1.94 cm and 1.93 for spruce-fir, and 0.85 cm and 1.35 for young pine. This strongly suggests that the difference between spruce-fir and young pine is mainly the result of fire, and that the difference in hydrologic characteristics decreases as the pine matures (google.com/2017).

#### **9.3.2** Issues

- Seasonal forest fire in the pine forest area and less organic matter
- Less water holding capacity
- High surface run off
- Low biodiversity in pine forest in comparison to broadleaved forest

#### 9.3.3 Strategy

- Identification and documentation of area
- Strengthen awareness among the communities and stakeholders

#### 9.3.4 Activities

- Establish demonstration plot to compare water holding capacity and surface run off
- Broadleaved tree (seedling) plantation in chirpine forest
- Create Awareness among the communities and stakeholders

#### 9.4 Moderating the climate change impacts

#### 9.4.1 Context

A global survey has indentified that Nepal is the fourth most vulnerable country to climate change in the world (Mapplecroft, 2011; see <a href="www.mapplecroft.com">www.mapplecroft.com</a> for details). The annual mean temperature in Nepal generally decreases from south to north as elevation rises. In mean annual distributions, the *terai* region has maximum temperature of more than 24 °C and northern high mountainous region has lowest minimum temperature of less than 4 °C. Among the three ecological zones, high mountain has the highest rate of temperature rise compared to middle hills and lowland. Annual warming trends of 0.04°C (Practical Action 2009) to 0.06°C (Shrestha *et al.* 1999) have been reported for Nepal Himalaya. Because of its mid-high altitude location, SNNP falls in high exposure to climate change risk zone of Nepal.

Increasing temperature, unpredictable rainfall and reduced water availability, invasion of alien plant species (such as *Ageratina adenophora*, *Lantana camara* and *Parthenium hysterophorus*) increased incidence of diseases and weeds on crops, early flowering, ripening and budding of some plant

species are the commonly observed climate led events in SNNP (Ghimire 2012). A 109 year tree ring chronology of *Pinus roxburghii* dating back to 1902 showed significant correlation between tree rings and rainfall during winter, particularly in the month of February (Ghimire, 2012). Similarly, traditional agro-based livelihood system of Bagmati river basin is affected by recent global warming trend (Shrestha, 2007). For example, there will be a greater reduction in maize yield (31% - 45%) by 2060 A.D if the Bagmati river basin followed all Nepal trend by then (Shrestha, 2007).

In the Central Himalaya, Mid hill forests are said to sequestrate more atmospheric carbon than other forest types (Ranjitkar, 2010). The luxuriant growth of temperate forest in SNNP is the sign of good amount of carbon storage. Although few attempts have been carried out to assess the carbon stock pattern in soil and vegetation, the immediate focus is needed to introduce carbon credit mechanism in the Park.

#### **9.4.2** Issues

The major issues of concern in the face of likely impact of climate change in SNNP and BZ are;

- Destroying the habitat of endangered wildlife species such as Clouded Leopard, Pangolin etc
- Disastrous effects of flooding resulting from watershed degradation; resulting human settlements downstream
- Dry up water sources due to increasing temperature
- Loss of biodiversity in the park and BZ

#### 9.4.3 Strategy

- Strengthen awareness among stakeholders
- Identification and documentation of climate change impact on biodiversity, livelihood and watershed

#### 9.4.4 Activities

- conduct research of impact of climate change in biodiversity and water resources
- create awareness among the communities
- Promoting community-based adaptation through integrated management of agriculture, water, forest and biodiversity sector
- Building and enhancing adaptive capacity of vulnerable communities through improved system and access to services related to agriculture development
- Community-based disaster management for facilitating climate adaptation
- Empowering vulnerable communities through sustainable management of water resource and clean energy support and promoting climate smart rural settlement

#### 9.5 Coping with the impact of Earthquake

#### 9.5.1 Context

SNNP and BZ were badly affected from the devastating Earthquake of April, 2015 and the subsequent aftershocks. There was visible impact of the Earthquake on the park and security posts infrastructure as most of the buildings and security posts and boundary wall were severely damaged. The preliminary damaged assessment has reported the damage of 23 buildings of SNNP, most of the structures in almost all units of both battalions and about 55 kilometers of boundary walls through out the park area. Estimates shows that the damage of the boundary wall alone is equivalent to more than

53 million. Likewise, some community buildings and private houses were also damaged due to the earthquake. Besides, there could be some sort of disruptions in the ecosystem and ecological function processes in this area, which has not been documented yet. The local communities informed about dry up of water sources after earthquake. Park office have already provided alternative water sources for their drinking water. The local communities still have not reconstructed their houses after the earthquake.

#### **9.5.2** Issues

- Damaged, demolished and crack caused by earthquake to the buildings and other infrastructures including boundary stone and brick wall
- Damage to the community infrastructures and private properties in BZ
- Land slide and soil erosion
- Dry up water sources and not properly supply of drinking water, invest much amount to bring water from different sources by the communities
- Inadequate budget and construction materials available for the infrastructure damaged in SNNP and its BZ

#### 9.5.3 Strategy

- Identification and documentation of earthquake impact
- Identification of earthquake resistant structures and follow the earthquake resilience norms
- Strengthen awareness among the park staff, army personnel and BZ communities

#### 9.5.4 Activities

- Reconstruct the severely damaged buildings and the security posts, and maintain the buildings and the security posts with minimal damage in the park;
- Assess the impact of the devastating earthquake on the wildlife species, the ecosystem as well as the ecological function and processes, water sources, watershed and landslide in SNNP and BZ.
- Implement the building codes developed by the GoN to promote earthquake resistant building construction in SNNP and BZ.
- Maintain the boundary wall in SNNP.

#### 9.6 Keeping the Bagmati and Bishnumati rivers clean

#### **9.6.1** Context

The Bagmati river has its origin in Bagdwar from the southern slope of Shivapuri *lek*, north of Kathmandu basin at an altitude of about 2650m and flows straight to south-east cutting Mahabharat range (Sharma, 1977). Starting from Mahabharat range in the north it flows down to the plains of Nepal in the south and merges into the Ganges in India. The river Bagmati in the Kathmandu valley runs southward and then westwards bordering Kathmandu and Lalitpur districts, then again takes a course towards south after receiving Bishnumati river. Its total length is about 196 km in Nepal and the catchments area of the river is 3610 sq. km. which is 2.25% of total area of Nepal (Shanker & Kiran, 1976).

The Bagmati is not a snow-fed river and most of its water is contributed by run off. There are 24 main tributaries originating from Mahabharat and Siwalik lekh which fed the river Bagmati (Tuladhar,



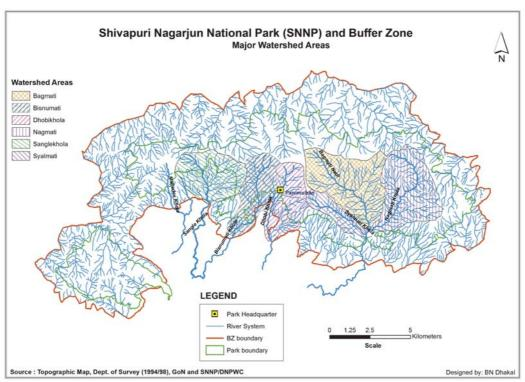
1979) and (Pradhan, 1998). But in its way within the Kathmandu valley, it receives only 5 main tributaries as Monohara khola, Balkhu khola, Dhobi khola and Nakkhu khola.

Water resources from the Bagmati River System are important for hydroelectricity, small-scale irrigation and as drinking water sources. About 82% of water volume is extracted daily from the surface water sources for drinking water supply in the Valley. On the other hand, this river is extensively being used as dumping sites for solid wastes, outlets for domestic sewerage and industrial and agricultural effluents.

Bishnumati River 15.2 km. in length origin from *Bishnudwar* that flow from north of Kathmandu valley. It flows at the west center of Kathmandu city and the heart of the city core. The Bishnumati river is an important tributary of the Bagmati river and has a catchments area of 109.3 sq.km (10929.73 ha *source:* BAP) in west part of Kahmandu valley and west part of core city in Kathmandu Metropolitan City. This river can be divided into three parts: (i) the upper protected area of SNNP of Bishnudwar, (ii) the middle rural and peri-urban and (iii) the urban up to Teku *dovan*. Main sources of water in Bishnumati river system are rainfall and natural springs. The average annual rainfall is 1900 mm of which about 80% occurs only during monsoon (July-Sept). Bishnumati river in the valley and core city has very high value of holy for daily life resources and human settlements in the Kathmandu city.



Bishnumati river runs from the altitude of more than 2200 m. altitude. It is surrounded by the high hills of Mahabharat Range forming a bowl-shaped valley floor. 2.7 km long stretch of water is under the core area of National Park. Second segment is from Budhanilkantha up to Tokha Chnadeswori. The total length of this segment is 3.2 km and the width varies between 10m to 20m. The river bank along this section is almost entirely encroaching by agricultural land. At present within this segment the water condition is not seriously bad, but none the less it is unfit for drinking purpose (BRIP, 2012).



Map 11: Major Watershed areas

#### **9.6.2** Issues


- Lack of guidelines for properly managing herbicides, pesticides, toilet flushing;
- Garbage management is an ongoing challenge to keep the Bagmati and Bishnumati clean;
- Several point and non-point sources of pollution exists in the rivers;
- Inadequate knowledge on proper disposal and recycling of the solid waste among the BZ communities;
- Inadequacy of coordinated effort to address the issue of garbage and pollution in the Holy rivers Bagmati and Bishnumati;
- Lack of guidelines for properly managing the garbage in BZ;
- Inadequacy of the fund required for maintaining sanitation in the Bagmati and Bishnumati rivers;
- Garbage due to visitors inside the park in BZ.

#### 9.6.3 Strategy

- Identification and documentation of pollution prone zone
- Identification causes of pollution
- Strengthen awareness among the BZ communities

#### 9.6.4 Activities

- Mobilize and involve the local communities and community based organizations in garbage collection, recycling, and destruction in the BZ;
- Create no plastic zone and use of fiber bag inside the park;
- Coordinate with BZ communities, municipalities and tourism related organizations and other stakeholders to control garbage in the rivers;
- Explore mechanism for garbage management in the Bagmati and Bishnumati;
- Ensure that settlements have proper sanitation infrastructures including strom water drains, toilets, incinerators, collection and recycling systems;
- Develop Bagmati-Bishnumati Conservation Club (BBCC) and institutional setup in BZ;



# CHAPTER 10

### Watershed Management

#### 10.1 Watersheds of Shivapuri Nagarjung National Park:

SNNP has six important river systems. And these river systems have made important watersheds like Bagmati, Nagmati, Syalmati, Rudramati, Bishnumati and Yasomati watersheds. There are some other important sub-watersheds of these main watersheds within the SNNP.

SNNP also contributes some drainage into the watersheds of some other big rivers like Trishuli and Indrawati but the drain areas of these rivers inside the SNNP are relatively small, they are draining to the Northern side and are highly important from the landscape and tourism connectivity point of view. Therefore, the watersheds which are draining to the Northern side of SNNP are not taking into consideration in this management plan. In other words, this SNNP watershed management focuses only that parts of Bagmati, Nagmati, Syalmati, Rudramati (Dhobi khola) watersheds that lie within SNNP. Main rivers and watersheds that originate and lie within the SNNP are as follows:

#### Bagmati river watershed:

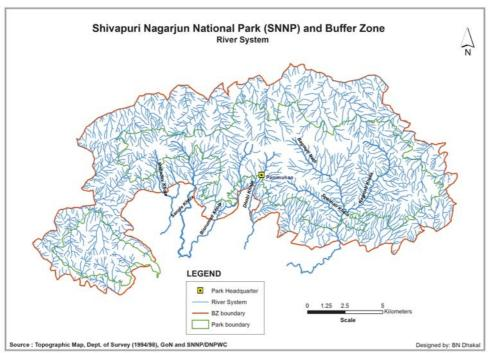
The Bagmati river originates in Baghdwar of Shivapuri hills in the north of the Kathmandu Valley. The total area of Bagmati river watershed is about 15.87 sq.km with the length of 44 km from its origin at an elevation of 2650 m at Shivapuri to Katuwaldaha, which lies at an elevation of 1140m. The Syalmati and Nagmati rivers join the Bagmati near its source in the Shivapuri hills. The settlements like KuneGaon, Chilaune, Okhereni, and part of Mulkharka lies in the Upstream of Bagmati river. Sanitation system in these settlements is very poor as open defecation is widely prevalent in these villages. A large volume of water is diverted for the city water supply by the Kathmandu Upatyaka Khanepani Limited (KUKL) at Sundarijal. Besides, water is also diverted into different locations for irrigation and household use.

#### **Bishnumati river watershed:**

Total watershed area of Bishnumati river is 109.3 sq km with the total length of 17.3 Km. It originates from 2300 m altitude from Shivapuri (Bishnudwar). Bishnumati river is a major tributary of the Bagmati river and flowing southward.

#### **Dhobi Khola watershed:**

The total watershed area of Dhobi Khola (Rudramati) is 31.2 sq km with its total length of flow about 18.2 km. It originates from 2600 m altitude from Shivapuri Danda and flows south to the heart of the city joining the Bagmati river at Buddhanagar.



Map 12: River system of SNNP

#### Nagmati river watershed:

The total watershed area of Nagmati river watershed is 14.45 sq. km with its total length of 7.9 km. This river originates from an altitude of 2443m at Dhap. This river merge with Bagmati river at Sundarijal. The under construction Dhap dam lie within the watershed of Nagmati river.

#### Syalmati river watershed:

The total watershed area of Syalmati watershed is 5.40 sq. km with its total length of 4.8 km. This river originates from 2200 m altitude from middle part of Shivapuri Danda. This river also merge with Bagmati river at Sundarijal

#### Salinadi:

The total area of Salinadi watershed with in the national park and buffer zone is approximately 15 km<sup>2</sup> with its total length of 6.5 km. This river originates from Manichud (2450 m) altitude at southeast part of Shivapuri hill. This river also merges with Manahara later to Bagmati river at Chyasal.

#### 10.2 Land-use pattern of SNNP

The land use pattern of SNNP is predominated by forest followed by shrub land, cultivated land and grass land respectively. The cover of forest land is 118.391 km<sup>2</sup> (74.45%), followed bush/shrub land 32.52 km<sup>2</sup> (20.45%), grassland 5.13 km<sup>2</sup> (3.22%), cultivated land 2.86 Km<sup>2</sup> (1.80 %) and other features such as cliffs, building, pond/ lakes cover holds 0.088 Km<sup>2</sup> (0.055 %) (SNNP, 2017).

However, the land-use of some key watersheds (upstream area in Sq.km.) of SNNP are:

Table 13: Land-use pattern in different sub watersheds in SNNP

Watersheds	Cultivated land	Forest	Grass land	Shrub/bush land	Water bodies	Sandy area	Total
Bagmati	1.98	13.47	0.48	0	0.01	0	15.94
Nagmati	0.45	13.95	0.22	0.01	0	0	14.63
Syalmati	0	3.94	0.14	0	0	0	4.08
Dhobikhola	0	5.7	2.2	0.03	0	0.98	8.91
Bisnumati	0	1.88	2.26	4.54	0	0.38	9.06
Sanglekhola	0	0.85	5.35	4.17	0.08	0	10.45

Source: SNNP, 2017

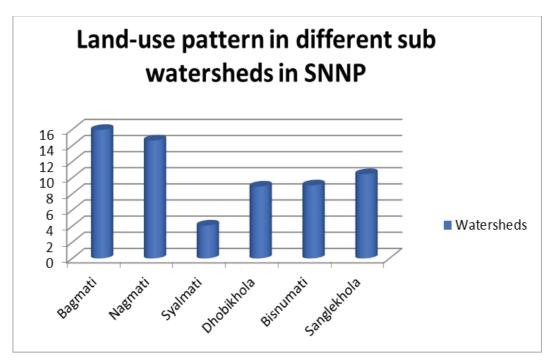


Figure 9: Land-use pattern in different sub watersheds in SNNP

Table: 14 Distribution of Major Land Capability Class of Land-use in the SNNP \*

Class I Land: Terraces Bari and Khet, abandoned land, grasses and shrubs, settlements, landslides, coniferous, hardwoods, mixed woods and shrubs	Slope < 1 °	5.7 % of total land area of watersheds	Mostly used under land capability, over used and under used, soil conservation work not necessary
Class II land: Terraces Bari and Khet, abandoned land, grasses and shrubs, settlements, landslides, coniferous, hardwoods, mixed woods and shrubs	Slope 1 – 5 °	9.5 % of total land area of watersheds	Mostly used under land capability, some are over used and some under used, soil conservation works necessary

Class III Land: Terraces Bari and Khet, abandoned land, grasses and shrubs, settlements, landslides, coniferous, hardwoods, mixed woods and shrubs	Slope 5 – 30 °	62.7 % of total land area of watersheds	Mostly used under land capability soil conservation work necessary
Class IV Land: Terraces Bari and Khet, abandoned land, grasses and shrubs, settlements, landslides, coniferous, hardwoods, mixed woods and shrubs	Slope > 30 °	22.6 % of total land area of watersheds	Seriously over used, soil conservation work extremely necessary

<sup>\*</sup>Interpretation was done from the Report on Aplication of GIS for Shivapuri Watershed Project. ICIMOD and ISS, Kathmandu, Nepal 1982

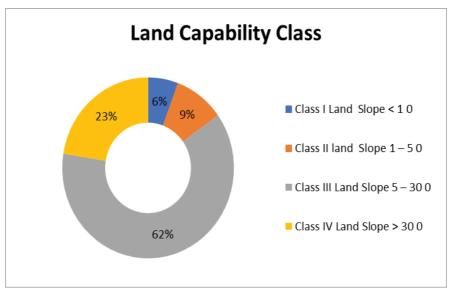
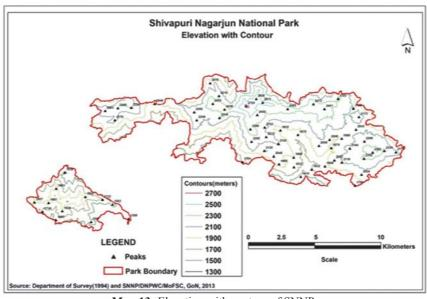


Figure 10: Distribution of Major Land Capability Class of Land-use in the SNNP

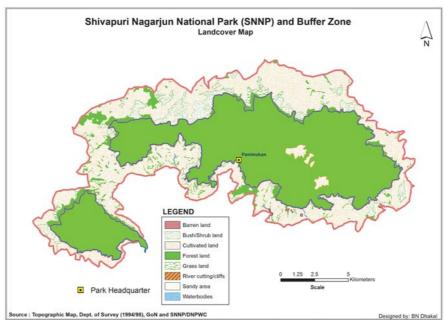


Map 13: Elevation with contour of SNNP

Table 15: Area Under Different Use Conditions of SNNP \*

	Use Conditions	Percent of total area of watersheds
1.	Use with land capability, soil conservation treatment necessary	52.7 %
2.	Use with land capability, soil conservation treatment not necessary	29.4 %
3.	Seriously over used, soil conservation treatment extremely necessary	1.7 %
4.	Over used, soil conservation treatment necessary in limited areas	6.8 %
5.	Under used, soil conservation treatment not necessary	9.4 %

<sup>\*</sup>Interpretation was done from the Report on Application of GIS for Shivapuri Watershed Project. ICIMOD and ISS, Kathmandu, Nepal, 1982



Map 14: Land cover map of SNNP

Source: Draft Management Plan of SNNP and BZ, NTNC, 2014

#### **Key Issues of SNNP Watershed Management**

From the field observations and consultations with local communities, several issues and challenges have been observed for the sustainable management of SNNP watershed/sub-watersheds. Some of the key issues and challenges that have been observed and tracked during field survey and consultations with local people are as follows:

#### **Issues**

- Pressure on forests of SNNP watershed is growing due to increasing demand of firewood for local consumptions, brewing local alcohol and fodder for domestic cattle.
- Occurrence of dry season forest fire is common in SNNP watersheds due to increasing demand of fresh grass for livestock forage

- Conversion of small grasslands and shrub land of SNNP into agriculture land for enhancing livelihoods of the local communities.
- Increasing trends of soil erosion and landslides within the Bagmati watersheds are observed due to poorly designed foot trails, absence of adequate drainages, improper management of rainfall runoff and bad farming practices in the outward sloping agriculture lands.
- Excessive free grazing in the open forest, shrub lands and grasslands.
- Occurrence of invasive species in the grassland, agriculture land and wetland due to overgrazing and pollution of water.
- Enhancing the process of disappearance of water sources in the upstream of the watersheds due to abuse of water sources and destruction of vegetation near the water sources
- Inadequate training and awareness to the communities on consequences of watershed degradation and importance of sustainable management of Bagmati watersheds.
- Pollution of rivers and streams due to free disposal of domestic wastes and increasing use of chemical fertilizers and insecticides in the crop land of Bagmati watersheds.
- Subsistence farming practice and high food deficiency in and around the settlements inside the SNNP watersheds particularly in Okhareni, Mulkarka, Kunegaon and Chilaune
- Increasing use of food grains and fire wood for the preparation of local liquor particularly in Okhareni, Mulkarka, Kunegaon and Chilaune
- Inadequate promotion of alternative energy technologies and potential use of existing energy sources to reduce forest dependency
- Poor public health and sanitation in immediate surrounding settlements of the park
- Inadequate drinking water facility and sanitation, and lack of awareness on safe drinking water
- Inadequate income generating programmes focusing on women, youth and small farmers
- Vulnerability of plant species due to climate change induced disasters such as drought, cloud bursts, declining sources of water and soil moisture

# **Strategies**

- Identification and documentation of watershed of Holy Rivers
- Strengthen awareness among the stakeholders
- Strengthen park patrolling to control illegal felling of forests
- To conduct forest fire control activities

#### **Activities**

Under the outputs of each outcome, following interventions under soil conservation a nd watershed management are to be promoted and implemented in the SNNP watersheds/sub-watersheds:

#### 1. Watershed/sub-watersheds planning

- Prioritize watersheds/sub-watersheds
- Prepare sub-watershed management plan

# 2. Infrastructure protection and development

- Improve walking Trails
- Construct and maintain drainage
- Protect and rehabilitate road slope

# 3. Land productivity conservation

- Initiate on farm conservation
- Initiate organic farming
- Rehabilitate degraded farm land
- Plant fuel wood, fodder tree and grass
- Distribution and plant fruit tree seedling distribution and plantation
- Conserve outward sloping erosion prone agricultural land
- Improve soil fertility management

#### 4. Community soil conservation and extension

- Protect community water source
- Disseminate and promote alternate income generation programme –IGA, including ecotourism
- Promote eco- friendly household sanitation and waste management
- Promote Clean and efficient energy

# 5. Group mobilization and Empowerment

- Conduct school education/trainings
- Conduct women awareness trainings
- Provide conservation trainings
- Initiate climate change hazards trainings

# 6. Prepare watersheds management plan of Bagmati and Bishnumati

# 7. Prepare Dhap reservoir site management plan



# CHAPTER 11

# **Buffer Zone Management**

# 11.1 Introduction

In order to ensure the active people's participation in biodiversity conservation, the fourth amendment of the National Parks and Wildlife Conservation Act, 1973 brought forth the concept of buffer zone management. Buffer zone is impact area surrounding a park or a reserve encompassing forests, agricultural lands, settlements, village, open spaces and any other land use. The ultimate goal of buffer zone is to achieve the active people's participation in biodiversity conservation of national park and buffer zone. There are two objectives of buffer zone are to conservation and development

of biodiversity in BZ and management of buffer zone forest to meet basic needs of forest products of the buffer zone communities and to plough back 30-50 % revenue generated by the park for the upliftment of socio-economic condition and institutional development of buffer zone communities. The National Parks and Wildlife Conservation Act, 1973 (Fourth amendment in 1993), Buffer Zone Management Regulations 1996 and Shivapuri Nagarjun National Park Buffer Zone Guidelines 2017, provide policy and legal framework for buffer zone management programme.



An area of 118.61 km² around the national park has been declared as the buffer zone of SNNP in 2016. The buffer zone comprises of the population of over 56,474 spread over 2 Rural municipalities (Gaupalika) and 9 municipalities of 4 districts (Kathmandu, Nuwakot, Sindhupalchowk and Dhading). The buffer zone communities are the principal stakeholders. The park has institutionalized mechanisms in buffer zone to mobilize funds, minimize human wildlife conflict, minimize biotic pressures in the park resources and motivate communities in the participatory management of forest resources. The buffer zone management committee (BZMC) is an apex body under which 11 buffer zone user committees (BZUCs), and 311 user groups (UGs) are formed and institutionalized.

Similarly, buffer zone comprises 29.95 Km<sup>2</sup> (25.25%) of forests, 88.32 Km<sup>2</sup> (74.47%) of agriculture land and 2.616 Km<sup>2</sup> (2.24%) of other land-use. Also, there are registered 54 CFUG's covering 805.95 ha. of forests and 4,665 HHs, 2 LHFs of 100.7 ha. and one Religious Forest of 37 ropani as per the records of above-mentioned district forest (SNNP, 2017).

The BZ is predominantly populated by Tamang, Brahmin, Chhetri and other ethnic groups. Main occupations of the local people are agriculture, animal husbandry, government services, and labor etc. Most of these agriculture and animal husbandry are for subsistence living of the local

community.

BZ programmes are aimed at institutional development (social capital), human wildlife conflict minimization, alternative natural resource development (natural capital), capacity/skill building (human capital), financial management (financial capital), conservation education and awareness, gender and special target group mainstreaming. In fact, BZ programme is a benefit sharing mechanism which involves sustainable development, landscape level conservation, tourism promotion and reconciliation of park-people conflict. The buffer zone management programme also provides relief to the victims of wildlife. The proposed activity and budget for the buffer zone management is in

TOUR STATE OF THE PROPERTY AND A STATE OF THE PROPERTY AND

Annex XIII.

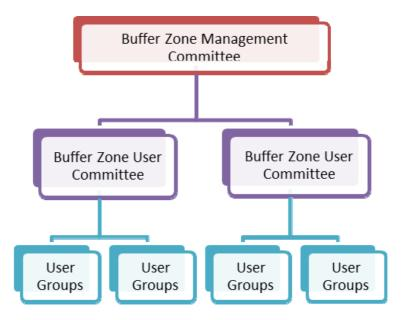
The buffer zone received NRs. 8 million, 50% of the revenue generated by park for conservation and socio-economic development in the last fiscal year 2073/2074 B.S. for implementing various programmes. There is provision in Shivapuri Nagarjun National Park buffer zone guidelines 2073, the BZMC, the Users Committees and User Groups have to allocate 15% of their budget for conservation, 15% for community development, 25% for human wildlife conflict, 20% for tourism development, income generation and skill

development, 10% for conservation education and 15% for administration.

Buffer zone programme emphasizes sustainable management and development of the forests through involving local communities as forest user groups. Till now, district forest offices (Kathmandu, Nuwakot, Sindhupalchowk and Dhadhing) has handed over a total of 693.43 ha. area of forest to 54 Community Forest user groups (CFUGs) with 4,665 households and 56,636 users (population) for development, conservation, management and sustainable use of forest. Now, after declaration of BZ all CFs mentioned above comes under the jurisdiction of the park office. In addition, one religious forest and two leasehold forest in buffer zone have been registered. The BZ forests not only provide forest resources to the community but also secure additional habitats to the wild animals; alternative sites for the tourism and income for community development.

# 11.2 Formation of Buffer Zone Institutions

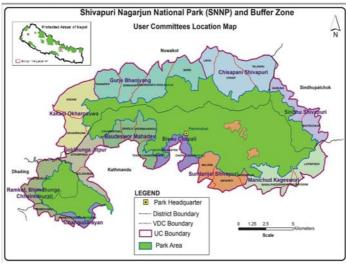
With the division of buffer zone into 11 Units, park authority in consultation with communities, initiated formation buffer zone institutions at different levels as per the Buffer Zone Management Regulation 2052 B.S. and Shivapuri Nagarjun National Park Buffer Zone Management Guideline, 2073 B.S. to manage the area effectively and efficiently. All buffer zone institutions' members will serve for five years. Now, there are 11 User Committees at Unit level and 311 User Groups at settlement level. Each Committee comprises different number of User Groups depending upon the population and geographic area (Annex XII). Each user group shall have seven executive members elected for chairperson, vice-chairperson, secretary, joint secretary, treasurer, one women member and one youth member. Similarly, user committee consists of 13 members including chairperson, vice-chairperson, secretary, joint-secretary, treasurer, six members, one women member and one youth member elected from the ex-officio members of the committee from the user groups under it as per the guideline. The committee has authority to call as invite members one each from BZ CFUGs, tourism professionals, drinking water user committee, environmental teachers' forum, marginalized and deprived group and representative from respective rural municipality or municipality.



All chairpersons of 11 user committees shall be the ex-officio member of the Shivapuri Nagarjun Buffer Zone Management Committee which is the apex body to manage buffer zone. in addition, one representative from each district coordination committee of the districts lying in the buffer zone shall be the ex-officio member to the management committee. The chairperson, vice-chairperson (2), secretary general, secretary will be elected from the user committee chairpersons. Assistant Conservation Officer of the SNNP office designated by Chief Conservation Officer shall serve as member-secretary to the management committee (Table 16).

**Table 16: Structure of BZMC** 

SN	Institution	Number	Status	Remark
	BZMC	1	Chairperson	One among all the BZUC Chairperson
1	BZUC Chairperson	10	Members	
3	Representative of DCC	4	Member	
4	Assistant Conservation Officer of SNNP	1	Member Secretary	



Map 15: User committees Location Map in SNNP

#### 11.3 Management and Operation Plans

As per the Buffer Zone Management Regulation, 2052 and Shivapuri Nagarjun National Park Buffer Zone Management Guideline 2073, Buffer Zone Management Committee requires having 5 years management plan. Similarly, each user committee and user group also needs to have 5 years operation plan for implementing various conservation programmes in their area. It is a bottom up planning process where all user groups and user committees draft their operation plans by compiling user groups' operation plans which are under them. The committees' operation plans are approved by chief conservation officer. Finally, a complete buffer zone management plan is developed by compiling all operation plans of user committees.

# 11.4 Buffer Zone Fund Payout Arrangement

For this purpose, a 5 years Buffer Zone Management Plan should be approved by the DNPWC on the recommendation of technical committee for releasing up to 50% of the park income to implement the programme. The user committees are entitled to generate their own fund through various sources as per Rule 15 of the Buffer Zone Management Regulation, 2052.

# 11.5 Perceptions towards the conservation of the natural resources

Local people of the area were found to be positively looking at the conservation of their nature and natural resources including the wildlife. Although their level of exposure to successful conservation practices related to wildlife in other parts of the country was found to be comparatively low, most of their opinions were shaped by the introduction of the Buffer Zones in the areas. Majority of local people believe that the wildlife conservation activities will help strengthen their livelihoods by income generation through ecotourism. The protection of wildlife has a religious and cultural dimension too, however wildlife related illegal activities still exist in the areas.

# 11.6 Conservation-Management Issues

# 11.6.1 Socio-economy of villages

There are large numbers of villages in the buffer zone. The park encounters heavy biotic pressure from the peripheral villages. The buffer zone is spread over nine Municipalities and two Rural municipalities of four districts. A survey conducted by the park in 2017 concludes that buffer zone comprises of 12,352 households with a population of 56,474. The occupation of majority of people is agriculture and they are highly dependent on forest resources. Other people are engaged in tourism, service, and business and so on. Main castes of the buffer zone comprise of Tamang, Brahmin, Chhetri, Gurungs, Damai, Kami etc. (SNNP, 2017).

#### 11.6.2 Resource dependency of local people

People living in villages of buffer zone are highly dependent on forest resources for their livelihood. Their day-to-day requirements for fuel wood, small timber for use in agriculture, house construction or repairs and cattle grazing are fulfilled from the forests in buffer zone. In addition, villagers sometimes enter illegally to the park for non-timber forest products for their subsistence use.

The rural people are heavily dependent on forest resources for subsistence agriculture and animal husbandry. There is also a large population of free ranging livestock and rural people are still dependent on park resources and forests outside PA for firewood, fodder and grazing. Majority of old generation

are still practicing the conventional system for living whereas young generation has diversified their way of living engaging in tourism, employment and other income generation activities with the change of time. Local people are using sand, stone and gravel from barren land, rivers and streams of SNNP border and buffer zone for different developmental activities (road, buildings, culverts/bridges, etc).

#### 11.6.3 Assessments of inputs of line agencies

The major line agencies except the National Park Office working in the area are District Coordination Committee (DCC), Gaupalika, Nagarpalika, Education, Agriculture and Veterinary offices. These agencies are providing facilities and services as per their plan but still coordination is lacking to maximize the benefit to the buffer zone community from different organizations. On the other hand, the villages of buffer zone receive development inputs from several GO and I/NGOs.

#### 11.7 Human Wildlife Conflict

Human and wildlife are most important and interrelated components of the natural environment. They have coexisted with least competition since time immemorial. However, nowadays humans have modified their habits and habitats drastically as a result there is competition for living spaces and resources between wildlife and them. In recent years the competition for survival has turned into conflict and has



threatened to destroy the natural balance and right of wildlife to co-exist in many areas of Nepal (Giri and Shah, 1992). Wildlife related crop and livestock damage is emerging as a leading source of conflict between local communities, protected areas and park managers throughout India and the Himalayan regions (Kharel, 1997 and Mishra, 1997). The SNNP cannot exception the impact of growing human population and their growing desires which has consequently impacted wildlife habitats compelling wild animals to interfere with human affairs such as depredation of the crops and livestock. This conflict has negatively impacted the common to endangered species of wildlife, ultimately making biodiversity conservation a big challenge in the area. Wildlife related problems are specific to different areas, for example in Ichangu and Ramkot it is barking deer, sambar deer, wild boar, and porcupine are serious crop pests, while in Jitpur it is monkeys.

According to local respondents, main conflicts instigated by the wildlife against human in the area are:

- Crop raiding and trampling
- Livestock depredation and leaving behind and injuring
- Disturbances to humans by mauling and terrorizing through their presence

Although no human causalities due to wildlife attack reported in the area, but as complained by villagers of Nagarjun area monkey attack women and even they have developed tolerance against women and young children while guarding the crops in the field.

The main conflicts instigated by humans against the wildlife in the area are:

- Burning of forests to stop crop raiding by the wildlife.
- Killing wildlife for economic gain, to obtain meat, medicine and fur.
- Encroachment of wildlife habitats by extending agricultural land, habitat degradation by felling trees and removing vegetation from the forests
- Livestock grazing in the wildlife habitats.
- Disturbances simply due to their own presence.

# 11.8 Crop Damage

Local people of the area grow rice, wheat, finger millet, peas, potato, several seasonal vegetables and fruits in their fields. All the respondents have complained that there is regular crop damage by the wildlife with great variation in amount of the damage and responsible wildlife species from village to village. Wild boar, monkeys (mainly rhesus monkey), porcupine, Himalayan black bear and barking deer are said to be major crop raiders.

Most of the respondents had claimed that crop depredation increased due to damage of the core area's surrounding wall by the earthquake. Some opined that it is a normal tendency of the wild animals and it has been happening since long time. However, a few mentioned that it is due to lack of natural food items in the wild as a result of forest degradation and increment in their population. The overall crop raiding scenario is as follows.

- Monkeys, wild boar and porcupine are serious pest on maize and wheat crops
- Wild boar is serious pest on the crops everywhere.
- Himalayan black bear is mainly pest on maize and porcupine is serious pest on maize, yam, potato, cardamom, radish and alocasia (*Pindalu*).
- Barking deer is pest on soybean (bhatmas).
- Masked palm civet- serious pest on maize.

The following factors are mainly responsible for the crop depredation by wildlife in the area.

- As a result of forest fire, and dry season no sufficient food is available in the natural habitats.
- In dry seasons greenery is only seen in the agricultural fields, and this with an abundance of food attracts the herbivore wildlife.
- In some areas, agricultural fields are not well protected through physical infrastructures.
- Crop season coincide with the time when wild animals have significantly greater energy demands in preparation for winter and nursing the young ones.

Crop fields are guarded especially during the peak time of the wildlife raids. Temporary guard houses are built within the agricultural lands and people spent day and night guarding the crops. Several methods such as beating of metallic utensils, tins, bells and making noises are used while guarding the crop fields. Scare crows are also installed at the vantage points of the farmland.

#### 11.9 Livestock Depredation

As compared to crop depredation the area has fewer livestock depredation by the wild predators. The leopard is main culprit for cattle, sheep, goat and dog killing while Jackals and yellow throated marten are reported to steal local poultry. Livestock depredation by leopard is occasional while it occurs by

jackals throughout the year. Yellow throated marten is also serious pest on beehives traditionally kept in the houses. A few examples of livestock depredation in the area are as follows.

- This year a leopard lifting goats from the houses in Okhreni village.
- Yellow throated marten pest on poultry only head is devoured!
- Leopard serious problem in Goldhunga and Jitpur area, this year 5 goats killed in the villages.

As stated by local inhabitants the primary causes of livestock predation by wildlife are:

- Poor guarding during day and night time. The livestock are freely released in the pasture as well as around the village.
- Weak and unhealthy livestock, also they can be easily killed than the wild ones.
- Shortage of food items pushes sheep and goats to reach predator's prime habitats, where they
  are easily attacked.

#### 11.10 Major Issues

# 11.10.1 Increasing Human-Wildlife Conflict (HWC)

HWC has come up as one of the most serious issues in all consultation meetings. It is widespread but with different magnitude of damage particularly major crops like maize, millet, wheat and potato. The crop depredation by wild animals is identified as one of the major problems of SNNP (Kattel, 1993). Maize is found to be major crop preferred by wild animals followed by millet, wheat, and paddy in Okharpauwa and Bishnu VDCs (Suwal, 2009). It has been found that 50% of Gagalphedi and 87% of Sunkhani HHs have reported damage to maize (Shyaka, 2010). The farmers have abandoned more than 50% of agricultural land because of heavy crop depredation by monkey, porcupine, wild boar and barking deer. Himalayan black bear and Marble cat are also considered as problem animals to crops, cardamom and fruit in some areas. It seems that people are not aware of about Wildlife Damage Relief Support Guideline because only few claim for such support has been made to SNNP Office yet.

Often, it has been reported that goats are killed by leopard in the surrounding villages such as GhairiGau and Sundermai. Similarly, bear attack has been recorded from Okhreni. In rare cases, traps were used as a part of preventing pea crop damage from porcupine.

# 11.10.2 Poaching and illegal fishing

It is said that poaching has tremendously reduced in the area after the handover of 57/58 muzzle guns during insurgency period. Poaching of kalij pheasant by trapping and selling in the local market occurs occasionally. But it will be necessary to provide constant surveillance to the park for stopping prohibited activities in the area. One time people have been found using bleaching powder in streams for killing fishes.

#### 11.10.3 Increasing conflict on resource use

Communities living by or inside the park are heavily or entirely dependent on park resources. There are no sufficient community forests and grazing areas in most of the units of buffer zone to meet the basic needs of firewood, fodder and grazing for livestock. No private forest exists in the area presently. Goat farming is the common practice in the area as a source of income. The practice of home-made liquor distillation for local consumption and selling is exerting more pressure on park resources. Haphazard road construction across the park has not only deforested but also has fragmented wildlife habitat and increased the risk of smuggling of forest products and poaching in the area.

#### 11.10.4 Rising demands for water for drinking and irrigation

SNNP is known for fresh water and is the main source of water supply to Kathmandu, a metropolitan city. The local demands of water for drinking and irrigation purpose is increasing. Often, local people complain about not being able to get water adequately. A big construction of reservoir is underway at Dhap area for improving Bagmati river basin and retaining at optimal level of water flow in Bagmati in dry period. It may disturb wildlife in the surrounding a lot during construction phase.

#### 11.10.5 Poor maintenance of boundary wall and fence

The erection of 111 km long and 1.2 to 1.8 m high stone wall in Shivapuri sector and 29 km brick wall in Nagarjun sector around the national park began in Fiscal Year 2038/039 B.S. to prevent wild animals going out to crop land and also to control illegal collection of forest resources such as firewood and fodder from the park. The wall got collapsed and broken by intruders at several places. It has almost become ineffective to stop wild animals moving out and people going to collect forest resources. No maintenance work of the wall has been done so far.

#### 11.10.6 Enclaves inside the park

Four villages, namely, Mulkharka, Okhreni, Chilaune and Kunegaun are inside the park and are entirely dependent on park resources and there is no chance of developing community forest. It will increase more human-wildlife conflict with the increase in wildlife population and problem will be more severe and the people's life will be harsher in future. Voluntarily relocation of these villages will be the best option for park management and villagers once of all.

# 11.10.7 Ailani land (Unregistered land) and encroachment

There are Ailani lands (unregistered lands) at several places under different user committees. Those lands are either encroached or are illegally used for different purposes. It is reported that about 700 ropani of Ailani land in Sindhu-Shivapuri is left as barren and similar situation exists in other Committees (Goldhunga-Jeetpur). It is also reported that two community forest areas have been encroached under Ichangu-Narayan User Committee.

#### 11.10.8 Forest fire

Forest fire is a common problem in some user committee like Baudeshwor, Bishnu-chapali, Sundarijal-Shivapuri, Manichud-Kageshwori, Goldhunga-Jitpur, kakani-okharpauwa but it is a little problem in Sindhu-Shivapuri User Committee. Similar situation may exist in other committees too.

#### 11.10.9 Inadequate awareness

It is felt that buffer zone communities are less aware about their roles and responsibilities in managing natural, cultural resources, receiving benefits and institutionalizing community-based organizations from buffer zone programme. Somewhat, they are more concern about what they can get than what they can contribute. They were mostly expressing their grievance and hardship after the establishment of SNNP. It seems they are worried about that buffer zone will be managed as a national park with more restriction on resource use.

#### 11.10.10 Early stage of buffer zone institutions

All leading positions in Management Committee and User Committee are led by males. Females are mostly in secondary and tertiary positions. The representation of female in leading position at User Group level, is little better but not satisfactory. Females occupy only 9% of the total User Group's

chairpersons. There is no female in Chairperson and Vice Chair postions of User Groups under Bishnu-Chapali, and Ramkot, Bhimdhunga and ChatreDeurali User Committees. The females are mostly in Treasurer (58%), Secretary (45%) and Vice Chair (35%) positions. The User Groups under Bishnu-Chapali User Committee have the highest number of female Secretary (86%) and Treasurer (71%) (Table 17).

Table 17: Female representation in key positions in BZUGs

	NI CII	NT 1	F	emale	Repre	sentati	on in l	Key P	ositio	ns	
No.	Name of User Committee	Number of UGs	Ch	nair	Vice	Chair	Treas	surer	Secr	etary	Remark
	Committee	or UGS	No	%	No	%	No	%	No	%	
1	Sundarijal- Shivapuri	42	4	10	10	24	23	55	19	45	About 58%
2	Chisapani- Shivapuri	20	3	15	10	50	10	50	11	55	treasurers are females
3	Ichangu Narayan	33	4	12	17	52	21	64	19	58	and 45%
4	Kakani- Okharpauwa	27	2	7	6	22	16	59	10	37	secretary and 35% is Deputy
5	Bishnu-Chapali	7	0	0	2	29	5	71	6	86	Chair.
6	Gurge Bhanjang	25	4	16	9	36	13	52	16	64	Over 90% of
7	Ramkot, Bhimdhunga, Chhatra Deurali	16	0	0	5	21	11	69	6	38	UGs are led by males
8	Manichud- Kageshwari	36	1	3	9	25	23	64	8	22	
9	Goldhunga- Jeetpur	40	4	10	15	38	30	75	12	30	
10	Sindhu-Shivapuri	18	0	0	8	44	4	22	5	28	
11	Boudeshwar Mahadev	32	4	13	13	41	17	53	10	31	
	Total	296	26	9%	104	35%	173	58%	122	45%	

#### 11.10.11 Imbalance distribution of CFUGs under User Committees

It is found that there is imbalance distribution of community forests among User Committee which ultimately put more pressure on park resources unless some correction measures are not taken in time (Table 15). Also, there is just one LHF and one Religious Forest (23 ropani) in Goldhunga-Jitpurphedi UC in the entire buffer zone.

# 11.10.12 Limited funding

At present, SNNP has limited fund available for implementing buffer zone programme. The income of the park in fiscal year 2072/073 BS was Rs. 1,61,59847.00 and in F Y 2073/74 BS was 235,00000. The fifty percent of this amount is not sufficient to implement buffer zone programme as required. The income may increase but still it won't be adequate to support the programme as prescribed in the management plan.

#### 11.10.13 Haphazard development of road network

Haphazard development of road network crossing SNNP and BZ has not only damaged natural environment, it has fragmented wildlife habitat, pollution in drinking water resources, lost chunk

of forests, increased vehicular movement and increased risk of poaching and illegal activities in the protected area.

#### 11.11 Other Issues

There are a number of issues to be addressed in order to mainstream biodiversity conservation in buffer zone management. These are:

- Inadequate functional coordination between key actors of the buffer zone, including local level DCC, Gaupalika, Nagarpalika, line agencies and NGOs active in buffer zone
- The forest in buffer zone has patchy distribution, which is not able to meet the basic requirements of the people living around it
- Dependency of people on forest resources owing to poverty and lack of alternative livelihood options in the area
- Inadequate conservation awareness in general public
- Ineffective policy for regulating the land use of the area
- Rising Human-wildlife conflict due to increase in wildlife population in the park and increased population of human being
- High pressure on forest resources(timber, grass, firewood, medicinal plants, water, sand, stone, gravel, etc) due to growing population in buffer zone
- Uneven opportunities of tourism benefits in buffer zone
- New buffer zone institutions to cope numerous problems
- Promote stone wall reconstruction and biogas
- Integrate health issues in conservation
- Give priority for sanitation component to complement in achieving the goal of **Clean Bagmati** and **Bishnumati river.**
- Participatory management of the respective segment of Bagmati and Bishnumati by BZUCs to achieve the twin objective of river conservation and meeting local needs of clean drinking water.
- Community-based eco-tourism promotion, diversification, regulation and creating equal opportunity for all the users of BZ
- Identify the special area programme
- Strengthen community-based anti-poaching activities (Youth group as sub-committee of BZUC and networking of such group)
- Relocation of Sundarijal (Mulkharka, Okhreni, Kunegaun and Chilaune)
- Program should be focused on target groups
- Park revenue should increase through water utilization procedure
- Promotion of private forest development and conservation

# 11.12 Management Strategies

#### **11.12.1 Zonation**

The area of the buffer zone is duly notified and clearly delineated. For management purpose, buffer zone will be further divided into conservation zone, sustainable use zone and intensive use zone.

#### 11.12.2 Conservation Zone

The large forest patches in buffer zone is equally good as core area for wildlife and watershed management which also serve as biological corridor. Thus, these areas will be basically managed as extended wildlife habitat where extraction of forest products will be regulated but the area will be allowed for regulated tourism activities. The river segments of Bagmati and Bishnumati will also be managed as conservation zone.

#### 11.12.3 Sustainable Use Zone

The forested area in buffer zone which is managed by community for dual purpose of meeting the need of forest products for the households and providing refuge for dispersing population of wildlife falls under this category of zonation. In addition, the area will be managed for regulated tourism activities.

#### 11.12.4 Intensive Use Zone

This is the area in the buffer zone, including all the settlements and private lands, where environment-friendly development activities will be carried out to enhance the livelihood of the people living in the area through various developmental inputs. The basic objective of this zone is to reduce the dependency of these people on forest resources and garner their support in conservation through conservation awareness. The area under this zone will be again prioritized based on severity of the interface problem, dependency of people on forest resources and wellbeing status of people. Based on this priority, the developmental inputs will be provided.

# 11.12.5 Regulation of forest products

The management and conservation of buffer zone forest resources is a matter of great concern. Increased demand of the forest resources right from the grass to timber is realized to be the major challenge in managing forest resources. As per the provision made in Buffer Zone Management Regulation, 1996, forests of buffer zone could be managed as buffer zone forest, buffer zone community forest, private forest or religious forest. Altogether, 54 community forests are already handed over to the respective user groups for management. The community forests are managed as per the approved operational plan. There is one religious forest and two leasehold forests also exist in buffer zone that were handed over before the declaration of the buffer zone.

**Table 18: Community Forest (District-wise)** 

S. No.	Name of Districts	Number of CFs	Total Area of CFs (Ha.)	Number of HHs	Remarks
Com	munity Forests				
1	Sindhupalchok	5	23.17	304	Some Users are from
2	Dhading	2	12.65	62	different Wards in
3	Kathmandu	30	482.29	2370	case of few Commu-
4	Nuwakot	17	175.32	1929	nity Forests
	Grand Total	54	693.43	4665	
		•			
Relig	gious Forest				
1	OshoTapo Ban,	1	273.0	-	Of which, 37 ropani
	Kathmandu				is Government Forest

Leas	Leasehold Forest						
1	Bajrayogini Tea Estate	1	100	-	30 Years lease for tea and medicinal plants production on com- mercial scale		
2	Dharmasringa dhyan Kendra	1	0.7	-	30 Years lease		

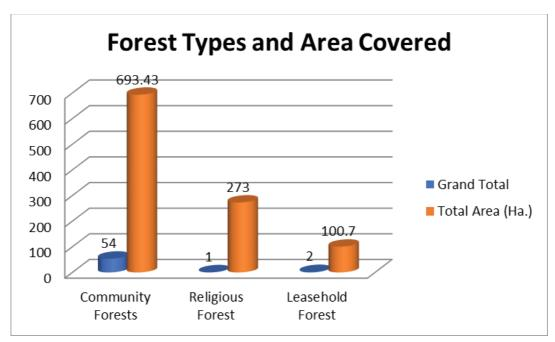


Figure 11: Forest Types and Area Covered

**Table 19: Number of Community Forests under each User Committee** 

S. N.	Name of User Committee /District	Number of CF	Population covered by UGs
1	Sundarijal-Shivapuri, Kathmandu	9	4,869
2	Chisapani-Shivapuri, Nuwakot	1	5,680
3	Ichangu Narayan, Kathmandu	2	4,737
4	Kakani-Okharpauwa, Nuwakot	4	5,032
5	Bishnu-Chapali, Kathmanadu	4	2,552
6	GurjeBhanjang, Nuwakot	9	5,726
7	Ramkot, Bdhunga, Chhatra Deurali, Kathmandu/ Dhading	4	3,330
8	Manichud-Kageshwari, Kathmandu	10	6,795
9	Goldhunga-Jeetpur, Kathmandu	5	6,860
10	Sindhu-Shivapuri, Sindhupalchok	5	4,545
11	BoudeshwarMahadev, Kathmandu	1	6,510
	Total	54	56,636

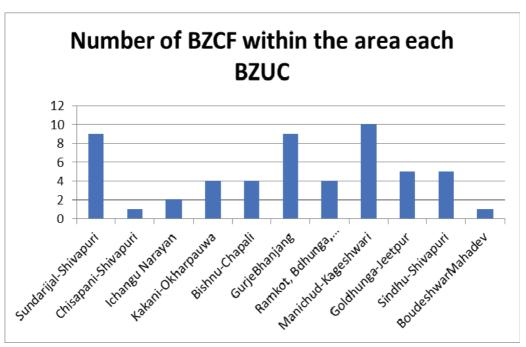


Figure 12: Number of Community Forests under each User Committee

The management responsibility of buffer zone forest rests with SNNP. Efforts should be made to handover other suitable forest patches to as buffer community forests and promote private forests in buffer zone in coming years. Local people residing in the buffer zone are provided with the permission to fell and use the trees grown up in their own registered private lands following certain process.

The regulation of river materials (sand, stone and gravel) excavation from the rivers and streams of park border and buffer zone is important for the following purpose:

- Conserve habitat of wetland dependent birds and other wildlife;
- Collect and transport river materials deposited unexpectedly in river bed and banks provided that the manner is environment friendly;
- Provide raw materials for buffer zone community development;
- Increase the government revenue by charging royalty on river materials;

The excavation and use of sand, stone and gravel in buffer zone is limited to buffer zone users in regulated way for the purpose other than commercial. Regulated excavation of such products from rivers is allowed to the buffer zone communities only after charging royalty. These excavation activities are prohibited in areas where it could in watershed and wetland. Besides this, the excavation is limited to certain months and allowed only in designated river sections. Excavation should be in small scale more closely to the existing annual quantity of permission (supply). The standards enshrined in the Environmental Protection Act, 2053, and Environment Protection Regulation, 2054, should be adhered to while executing the excavation related activities. Regular monitoring, supervision and relevant studies are necessary to take right decisions in this matter. In any case, transportation and use of sand, stone and gravel should not be extended outside the buffer zone. The use of mechanized equipment is not allowed. The total quantity of river materials (sand, stone and gravel) that can be collected from the rivers and streams of SNNP border and buffer zone for the period of five years (2017-2022) only for buffer zone communites house hold purpose such as building, toilets, shedhouse, biogas etc. is estimated as follows:

Table 20: Annual Estimated quantity of collectable river materials

SN	Item	Year I	Year II	Year III	Year IV	Year V
1.	Sand (Cu.m)	1,000	1100	1200	1300	1400
2.	Stone (Cu.m)	5,00	600	700	800	900
3.	Gravel (Cu.m)	5,00	600	700	800	900
	Total (Cu.m)	2,000	2300	2600	2900	3200

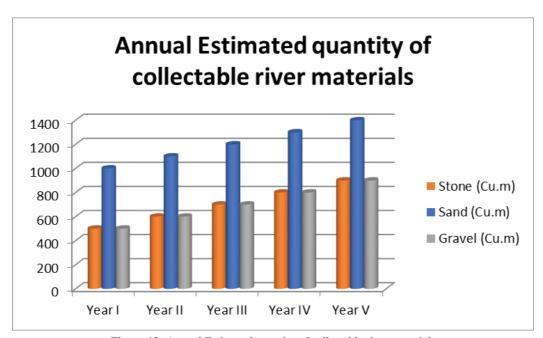



Figure 13: Annual Estimated quantity of collectable river materials

# **Implementation and Mainstreaming Strategy**

For the effective implementation of the plan, all the programmes will be implemented through user committees. The basic implementation strategy will be

- Ensure participation of all stakeholders;
- Follow the good governance practices-maintain transparency and well-informed decision;
- Promote green development in buffer zone through organic farming, use of biogas, roadside plantation, watershed management, clean-up water sources and settlements and other green technology that reduces carbon footprint;
- Capacity building for institutional sustainability;

The mainstreaming strategies in buffer zone will include protection of wildlife, maintenance of wildlife habitats, regular monitoring of wildlife species, regulation of forest product collection and cattle grazing, human wildlife conflict minimization and paying compensation for any damage by wildlife. Tourism sector would include facilitating eco-tourism activities with active participation of villagers.





# CHAPTER 12

# Activity, Budget and Logical Framework

# 12.1 Activity and Budget

The budget required for the implementation of the activities prescribed by the plan for the period of five years is estimated and presented in detail in Annex XIII. The activities and budget of the management plan for Shivapuri Nagarjun National Park and buffer zone for the period of five years F.Y. 074/075-078/079 BS (2017 July -2022 June) is summarized as follows:

Table 21: Activity and Budget for five years period

Budget in thousands, 000'

		Total			Amount	;		
SN	Activates	Budget (NPR)	Year 1	Year 2	Year 3	Year 4	Year 5	Remarks
A	Park Management							
1	Infrastructure Construction/Ma	intenance	and Faci	ilities Im	proveme	nt		
a	Building Construction/ Maintenance and Facilities Improvement	1,97,750	67,750	41,750	35,250	30,250	22,750	
b	Road/Trails/Boundary wall Construction and Improvement	19,000	3,800	3,800	3,800	3,800	3,800	
2	Habitat Management	16,550	3,650	4,050	3,650	2,750	2,450	
3	Species Conservation, Research and monitoring activities	7,350	1,900	750	1,850	1,050	1,800	
4	Strengthening Intelligence network and Anti-Poaching	5,200	2,000	800	800	800	800	
5	Human Wildlife Conflict	20,500	4,500	4,000	4,000	4,000	4,000	
6	Eco-Tourism Development	35,500	5,400	5,400	4,400	15,400	4900	
7	Conservation Awareness Programme	7,000	1,400	1,400	1,400	1,400	1,400	
8	Capacity Building	4,000	900	900	1,100	700	400	
9	Special Programmes	9,300	1,800	1,300	1,300	3,600	1,300	
10	Watershed and Wetland management	3,000	900	400	400	900	400	
11	Office Management Cost	2,61,500	56,700	53,700	53,700	48,700	48,700	
	Total =	5,86,650	1,50,700	1,18,250	1,11,650	1,13,350	92,700	

		Total			Amount	-		
SN	Activates	Budget (NPR)	Year 1	Year 2	Year 3	Year 4	Year 5	Remarks
В	<b>Buffer Zone Management</b>							
1	Conservation Programme (15%)	41,250	9,190	7,740	8,520	7,520	8,280	
2	Human Wildlife conflict and Relief (25%)	68,750	15,640	15,380	15,100	11,500	11,130	
3	Community Development (15%)	41,250	25,550	3,750	4,950	4,050	2,950	
4	Eco tourism, income generation and skill development (20%)	5,500	16,050	8450	13,850	8,550	8,100	
5	Conservation Education(10%)	27,500	6,500	5,250	5,250	5,250	5,250	
6	Administrative cost (15%)	41,250	8,970	8,070	8,070	8,070	8,070	
	Total =	2,75,000	81,900	48,640	55,740	44,940	43,780	
	Grand Total (A+B)=	8,61,650	2,32,600	1,66,890	1,67,390	1,58,290	1,36,480	

# **Budget for park management**

Total budget for park management cost is NRs. 586.65 million out of which NRs. 261.5 million is for office management. The budget for five consecutive fiscal year is NRS 150.7 million, NRs 118.25 million, NRs 111.65 million, NRs 113.35 million and NRs 92.7 million which is 25%, 20.16%, 19.04%, 19.33% and 16.47% respectively. (Table 21).

Table 22: Budget for park management

Budget in thousands, 000'

S. N.	Source of Budget	Allocated budget	office management cost	percent	park management cost	percent	Fiscal Year	
1.	Government	63,244	40,160	63.5%	23,084	36.5%	073/074	
2.	Government	97,978	45,859	46.80%	52,119	53.19%	074/075	
	Proposed Budget per year							
1.	Government	1,50,700	56,700	37.63%	94,000	62.37%	074/075	
2.	Government	1,18,250	53,700	45.42%	64,550	54.58%	075/076	
3.	Government	1,11,650	53,700	48.10%	57,950	51.90%	076/077	
4.	Government	1,13,350	48,700	42.97%	64,650	57.03%	077/078	
5.	Government	96,200	48,700	50.62%	47,500	49.37%	078/079	
	Total	5,86,650	2,61,500	44.57%	3,25,150	55.43%		

Data shows that total allocated budget in the last fiscal year 073/074BS was NRs. 63.244 million. Out of that budget, office management cost was NRs. 40.16 million (63.50%) and NRs. 23.084 million (36.50%) for park management respectively.

There is a big gap between proposed and allocated budget for the park management and only 19.2 percent gaps in office management cost in this fiscal year. Trend of budget increment in each year is satisfactory in administration cost but not sufficient for the park management. We have to find out the funding sources to meet the goal of the management plan.

In the next fiscal year 075/076 BS, proposed budget NRs. 53.7 million is in office management cost and NRs. 64.55 million for park management, in total NRs. 118.25 million. (See Table 22) During the five fiscal years, more budgets have been proposed in the first two fiscal years for the construction of damaged infrastructures, buildings, boundary walls etc. by the earthquake. Lesser budgets are required year by year after completion of infrastructure construction.

# **Budget for Buffer zone Management**

Allocated budget for administration cost is NRs. 41.25 million and NRs. 233.75 million for BZ management in total NRs. 275 million for five fiscal year. (See Table 22)

Table 23: Budget for Buffer zone management

Budget in thousands 000'

S.N.	Sources of budget	Expected amount per year	Percent	Remarks
1	Government			
	Revenue from tourist	8,000	12.93%	F Y 073/074
	Revenue from tourist	11,400	18.42%	F Y 074/75
	Revenue from other sources	15,000	24.24%	
2	Local level government	11,000	17.77%	1 million expected from each local government
3	Internal sources of UC	5,500	8.89%	5 million in each UC
4	Conservation supporting agencies	11,000	17.77%	1 million in each UC
	Total	61,900	100%	

There is a big gap between proposed and allocated budget for the buffer zone management. Trend of revenue increment in each year is satisfactory but not sufficient for the proposed budget. 25 to 30 percent additional budget will be allocated after approval of SNNP regulation. We can fulfill the gap of budget, 5 percent from own sources of user committee, 10 percent from the local government and remaining part from the supporting organizations.

# 12.2 Logical Framework Analysis

The logical framework of output for Shivapuri Nagarjun National Park and buffer zone for five years period F.Y. 074/075-078/079(2017-2022) is as follows:

Table 24: Logical framework and analysis

Narrative Summary	Objectively Verifiable Indicators (OVI)	Means of Verification	Risk/ Assumption
Vision			
Well conserved biodiversity, water sources and watersheds in the Park and BZ for the wellbeing of local and national communities  Goal	Well managed watershed, supply of drinking water, diversity richness and status of endangered species	-MoFE reports - DNPWC and SNNP annual report -NGO/ International NGO's reports	Favorable Policy and priority of the country
	Conserved watershed and	-SNNP and	-Government
Conserve biodiversity, maintain natural ecosystems, improve watershed, hydrological functions, and enhance socio-economic and cultural values of SNNP and BZ	water sources for people's prosperity	DNPWC annual reports -Management effectiveness evaluation report	emphasis and favorable policy -No large scale natural calamities like landslide, soil erosion, flood prevails
Objectives			
1. To protect, conserve and document biodiversity with special focus on nationally protected, globally threatened and locally valuable, endangered and endemic species, critical ecosystems, and diverse wildlife habitats.	-increased number of leopard and pangolin populations -Illegal felling of forest Significantly controlled by the end of 5 years -Sightings of endangered species become more frequent	-SNNP annual reports -Official and academic wildlife monitoring reports -Census reports -Media reports	-Sustainable anti- poaching and strengthened security situation -SNNP will have full strength of competent staff
2. To manage the representative terrestrial and aquatic wildlife habitats and assess periodically habitat to maintain ecological functions and processes of mid-mountain ecosystem.	- 1 % of park area is maintained as grassland by the end of 5 years -More than two third of existing wetlands well maintained -Alien and Invasive Species removed significantly -More than 2 research reports on invasive ecology and management methods prepared	-Observation records -Habitat diversity reports -Status survey reports	-Regulated river water pollution

Narrative Summary	Objectively Verifiable Indicators (OVI)	Means of Verification	Risk/ Assumption
	-Invasive, fire mapping and wetland assessment map produced -Hazardous fire in park is controlled significantly - Increased wetland species number by 50 percent	, et meuten	11000000
3. To manage watershed of Holy Rivers such as Bagmati and Bishnumati to improve water quality, hydrological functions and processes in perpetuity.	-Increased water quality and quantity, -Regulated river excavation and pollution -Degraded river habitats of Bagmati and Bishnumati is improved	- Observation records - Annual reports - Monitoring reports	-Local communities and tourism entrepreneurs provide continuous support
4. To regulate and promote sustainable eco-tourism retaining wilderness within the least acceptable change on natural environment and socio-cultural heritage of SNNP and buffer zone.	-Increased quality tourists by 30 % - more than 100 local youths are engaged in different services by the end of 5 years -Increased share of local products in tourist market by 50 percent -Development of 5 more new sites	-Tourist flow records and reports -Local production reports -Consumption survey reports	-Conservation- friendly tourism promotion
5. To enhance public participation in biodiversity conservation by raising awareness, and improving livelihoods and minimizing human-wildlife conflicts by initiating effective measures in collaboration with local communities and local level government agencies	-Reduced wildlife losses to 80% by the end of 5 years - Increased awareness among the 75 percent communities households - Established 5 home stay sites - Provide wildlife damage refief fund to more than 95% victims	-Incident and legal cases - Decrease Cases of relief/ compensation requests -BZ and SNNP reports	-fully implementation of BZ guidelines -Full implementation of relief guidelines -Community are unified and positive to cooperate -Partner organization keep supporting programme

Narrative Summary	Objectively Verifiable Indicators (OVI)	Means of Verification	Risk/
C.T. 4	` ,		Assumption
6. To strengthen institutional capacity of park, security and buffer zone through research and capacity building in collaboration with relevant agencies and organizations.	-Updated database -Increased joint venture activities, projects and programmes	-Research reports -HRD reports -Media reports -DNPWC reports, official records of correspondence -Stakeholders	Effective coordination, collaboration and networking with stakeholders
		(DCC, Rural municipalities, Municipalities) reports -Monthly reports	
Outcome:1			
1.1. Increased clouded leopard, common leopard, pangolin, spiny babbler population and other fauna	Clouded leopard, pangolin, common leopard, spiny babbler numbers increased by 2022	-Census reports -Periodic research reports	Frequent sighting of major wildlife species
1.2. Controlled poaching of wildlife species	Reduced or zero poaching of leopard and pangolin by 2022	-FM and newspaper media reports -SNNP monthly, quarterly and annual reports	Effective antipoaching and wildlife crime control bureaus
1.3. Updated status of globally threatened avifauna, herpeto-fauna, fishes and mammals	Updated statusof Clouded leopard, pangolin, common leopard and spiny babbler by 2022	Database report	Availability of trained human resources
Outcomes: 2			
2.1. Maintained grassland area with desired quality	-Uprooted unpalatable tree species from grasslands -280 ha of grasslands maintained well	-Observation record -SNNP and DNPWC annual reports -Vegetation survey and habitat management reports	
2.2. Enhanced quality of key wetland sites and maintain the area	-Enhanced quality and area of 30 wetland sites -22 water holes constructed and renovated	Observation record and annual reports	Collaboration with agencies, KUKL, Water User Groups

Narrative Summary	Objectively Verifiable Indicators (OVI)	Means of Verification	Risk/ Assumption
2.3. Improved water quality by reduced pollution and exploitation	-Water quality assessed and maintained before and after use	-Water quality assessment reports -Annual and periodic water quantity measurement	Better drinking water availability options for BZ and downstream communities Inter-ministerial coordination for river related programme
Outcome:3			
3.1. Reduced negative effects of tourism on park	Reduced non-recyclable garbage and noise inside the park -Regulated entry and visitor number	-Observation -Health and hygiene	Minimum/ restricted use of non-recyclable and non- biodegradable at periphery
3.2. Maintained wilderness	-Wildlife sightings increased -Reduced human disturbances in the sensitive park area	Scenery and <i>in-situ</i> observation	Minimum human interferences in park core areas
3.3. Conserved indigenous cultural heritage of the area	Maintained 10 cultural sites	Tamang cultural museums and local festive	Volunteer heritage conservation supports by the communities
3.4. Shared benefit to locals by increasing income and employment opportunities	Increased income and improved living standard 50 percent by 2022	Household survey and BZ reports	Efficient benefit sharing mechanism
3.4. Increased number of foreign tourists	Increased 50 percent by 2022	-Nepal Tourism Board reports -HAN, TAN reports	Availability of quality tourist facilities and services
Outcome: 4			
4.1. Raised awareness level and concerns of local communities and institutions	-Celebrated 25 green days -Conducted more than 100 Conservation awareness based programmes in BZ's School	Activity reports	Active peoples' participation
4.2. Developed physical infrastructure in BZ	Roads, drinking water, school, bridges, biogas plants, irrigation canals and community halls constructed	-Annual reports, -Buffer zone and Rural municipalities and municipalities reports	People's active participation

Narrative Summary	Objectively Verifiable Indicators (OVI)	Means of Verification	Risk/ Assumption
4.3. Reduced number of human-wildlife conflict cases	Reduced conflicts 80 percent by 2022 50% boundary wall be renovated	Case and field reports	-Delimitation of relief guidelines for crop and property losses -Increased human casualty relief amount
4.4. Increased income and park- friendly livelihood options provided to the BZ communities	Increased income and livelihood opportunities by 50 percent	Socio-economic survey reports	Adoption of livelihood options
Outcome: 5			
5.1. Research activities prioritized, coordinated and the findings incorporated in management	Research priority in place	Research and annual reports	Priority of research wings and donors
5.2. Enhanced the technical and managerial skills of staffs and stakeholders	50 capacity building trainings Conducted	-HRD reports -Periodic performance evaluation	Park favorable deployment and transfer
5.3. Strengthened biological corridor cooperation District forest offices and others PAs office	Regular communication and interactions (Twice a year) with DFO's and PAs Office	-Correspondence records -Personal communications -Meeting reports	Provision of guidelines and frameworks
5.4. Developed networks, partnership and strengthened collaboration and coordination with stakeholders	Increased partners and collaborators by 75 percent	-Newsletters and brochures -Media reports and newspaper	Provision of guidelines and frameworks
5.5. Developed Information management system using recent technology	Real time patrolling system fully operational in all 32 posts	Real time maps and reports	Compatible GPS and software

	Activities	Remarks
1.	To protect, conserve and documentation of biodiversity with special focus on nationally protected and globally threatened and locally valuable rare and endemic species, communities, ecosystems, and diverse habitats of wildlife species;	

		Activities	Remarks
	1.1	Construct or upgrade guard posts, view towers (Machan), all	
		weather roads and fireline/seasonal roads	
	1.2	5	
		poaching and other wildlife crime	
	1.3	Regular surveillance through improved mobility and real time	
	1.4	patrolling	
	1.4	Regular status assessment of key protected species (clouded	
	1.5	leopard, pangolin, leopard cat, Assamese monkey) Prepare checklist of mammals, herpeto-fauna, avi-fauna, fishes and	
	1.3	insects	
	1.6	Capacity building of park authorities and protection unit	
	1.7		
	11,	partners	
	1.8		
2.	To n	nanage the representative terrestrial and aquatic wildlife habitat and	
		ess habitat status to maintain ecological functions and processes of	
		-mountain ecosystem.	
	2.1	Identification and management of key grasslands	
	2.2	Identification and management of wetlands	
	2.3	Fire management (fire line maintenance), early and rotational	
		burning, community participation in fire control	
		Initiate baseline studies on climate change impacts on habitats	
3.		nanage watershed of Holy rivers Bagmati and Bishnumati and other	
		lands to maintain and improve of water sources and hydrological	
		etions and process;	
		Water quality assessment and water recharge	
	3.2	Identification and management of key wetland sites (regular weed	
4	D	removal, recharge during stress period, water quality assessment)	
4.	_	ulate and promote sustainable eco-tourism maintaining wilderness and	
		ural heritage Access and facilities improvement (fire lines, roads/trails, view towers)	
		Develop walk trails	
		Develop eco-tourism guidelines: define the design, color, structures	
		of infrastructures and review and update entry fee and validity of	
		entry ticket	
	4.4	Sanitation and solid waste management	
		Categorize hotel and standardize their services	
	4.6	Promote home stay and agro-tourism: link local organic vegetables,	
		fruits, mushroom, honey, spices, dairy products	
	4.7	Develop and empowerment of nature guides	
	4.8	Develop park information and interpretation centers: Sundarijal	
	4.0	Centre, Panimuhan, Fulbari	
	4.9	Provision of e-ticketing and publicity of the park: (update leaflet and	
	110	brochures regularly and produce tourist information maps)	
	4.10	Conserve and promote local cultural heritage: Tamang culture by	
		enhancing their crafts and arts (promote effective home stay)	

		Activities	Remarks
5.	Enh	ance public stewardship on biodiversity conservation by increasing	
	awareness, minimizing human-wildlife conflicts and improving livelihood		
	of people (buffer zone management)		
	5.1	Boundary wall fencing and live fencing making	
	5.2	Immediate relief and compensation of wildlife damage; quick and	
		easy	
		Strengthening of local institutions	
		Conservation education programmes in schools	
	5.5	Awareness raising activities: workshops, interactions, discussion,	
		documentary, exposure visit, radio, audio-visuals, special day celebration, wildlife week, pamphlets and leaflets distribution,	
		activity reports	
	5 6	Income generation activities: vegetables, fruits, poultry, piggery,	
	0.0	milk cattle and buffalo	
	5.7	Livelihood improvement through skill development: handicraft,	
		computer, electric wiring, beauty parlour, mobile and motor bike	
		repair maintenance	
	5.8	Roads and infrastructures: road gravelling, maintenance and	
		construction of school and community organization multi-purpose	
	<i>5</i> 0	(BZCF, DCC, Gaupalika, Nagarpalika, BZUC) buildings, bridges	
	5.9	Improvement of irrigation facilities: irrigation canals, bridge and culvert construction and maintenance	
	5 10	Coordination and collaboration: DLSO, DCC, BZMC, for establish	
	3.10	and support of Livestock Service Centres	
	5.11	Promotion of BZ CFs: BZ forest registration, handover and	
		management, BZCF habitat management and eco-tourism operation	
		(in collaboration with different stakeholders and conservation support	
		organizations, BZMC and Gaupalika/Municipalities)	
	5.12	Regulate and monitor construction materials excavation and clarify	
		the tax: SNNP, BZUCs and BZCFs previously as of DCCs	
6.		tutional strengthening through research, capacity building,	
		dination and collaboration	
	6.1	Monitoring of key wildlife species: leopard monitoring by camera	
		trapping, Spiny babbler monitoring using GPS and use of satellite	
	6.2	telemetry in wildlife monitoring.	
	0.2	Census of threatened wildlife species: Clouded leopard, common leopard	
	6.3	Status survey of protected birds and wildlife: Spiny babbler, leopard	
	0.5	cat, Assamese monkey	
	6.4	Research on wildlife, habitat and human dimensions of management:	
		DNA/genetic test of leopard, pangolin, Himalayan black bear, climate	
		change	
	6.5	Investigation and follow up of catastrophic deaths and disease	
		surveillance	

	Activities	Remarks
6.6	Capacity enhancement trainings: Real time, GPS, GIS, computer operation, APPA/ZOPP, wildlife handlings techniques library	
	management biodiversity documentation trainings and academic courses in different international institute	
6.7	Coordination and collaboration: local/district level meetings on monthly/tri-monthly/annual basis, collaboration with other conservation institutions and organizations	
6.8	Biological corridor in landscape level meetings and workshops with	
	District forests offices and protected areas office.	

# 12.3 Gender Equity and Social Inclusion

Women and indigenous communities are playing vital roles in biodiversity conservation and resource management from the beginning of conservation history of Nepal. However, they are facing problems to exercise their practices, negative impact of disasters and associated impact of climate change as their livelihood is heavily dependent on resource base and hardly reaping benefits of biodiversity conservation and management of natural resources. Thus, gender and social inclusion (GESI) has been emerging issues in the biodiversity conservation and green enterprise development as they are the primary users, contributors and sufferers of resource degradation.

GESI is one of the cross-cutting issues in devising management plan of PA's. Updating and analyzing information on park management, review relevant policies and legislations, capacity assessment and present management practices have been made through GESI perspective and major findings are presented in respective sections of the plan. Based on the findings and information, GESI perspective has been integrated in strategic components of the plan, result framework, and component plans including issues, strategies, activities and budget.

The plan has proposed to assign specific roles, address practical and strategic needs of women and other DAG and indigenous communities, respect their rights and strengthen their capacities both in conservation and livelihood and develop strategies for fair and equitable benefits to them. It also has focused on women and DAG while hiring staff for the park and BZ institutions, providing conservation education, trainings, orientations, other alternative livelihood options, research activities and database management, ensuring their engagement in BZ and other local institutions including holding major portfolios and having their say in decisions affecting them for responding GESI perspective.

# References

Angelini, F. and Marzo, L.D., 1981. *Reports of Agathidium from Himalaya*: expeditions of Basel Natural History Museum and Prof. H. Franz (Coleoptera: Leiodidae), Ent. basiliensia, 6. 187-294.

Angelini, F. and Marzo, L.D., 1986., *Expeditions 1982, 1983 and 1984 of Geneva National History Museum in Nepal.* Anisotomoni (Coleoptera: Leiodidae) Ent. basiliensia., 93: 827-873.

Ashahina, S., 1963b. Description of the possible adult dragon fly Epiophlebia laidlawii from the Himalayas. TOMBO 6(3-4), 18-20.

Bajimaya, S., 2069 B. S. *Managing Human-Wildlife Conflict in Nepal*. In Acharya, K. P. and Dhakal, M. (eds). 2012 Biodiversity Conservation in Nepal: A Success Story, Department of National Parks and Wildlife Conservation, Babar Mahal, Kathmandu.

Website: www.dnpwc.gov.np

Baral, H. S. and Shah, K. B., 2008. Wild Mammals of Nepal. Himalayan Nature, Kathmandu.pp, 188.

Biodiversity Profiles Project (BPP), 1995. An assessment of the Representation of the Terrestrial Ecosystems within the Protected Areas System of Nepal. Biodiversity Profiles Project Publication No. 15. Department of National Parks and Wildlife Conservation, Ministry of Forests and Soil Conservation. His Majesty's Government of Nepal, Kathmandu.

Biodiversity Profile Project, 1995. *Butterflies. Red data book of Fauna of Nepal*, Department of National Park and Wildlife Conservation, Kathmandu, Nepal.

Cameron, M., 1931. *Fauna of British India: Coleoptera-Staphylinidae*, To-day and Tomorrow Pub., India, Vol. 4 (Part-II): pp 691.

Checklist of the plants of Shivapuri Nagarjun National Park, 2010.

Distant, 1910. Fauna of British India - Rhynchota, Ibid., 5: pp. 362 and Appendix: 295-309.

Distant, W.L. 1908. Fauna of British India - Homoptera, Ibid. India, 4: pp. 501.

DNPWC, 2006. *Mid Mountain Protected Areas: Shivapuri and Khaptad National Parks and Dhorpatan Hunting Reserve*. Proceedings of 23rd Warden Seminar, 14-16 Nov. GoN/MoFSC/DNPWC and NTNC/Annapurna Conservation Area, Kathmandu, Nepal

DNPWC, 2016. *Shivapuri Nagarjun National Park (Brochure)*, DNPWC/Shivapuri Nagarjun National Park, Panimuhan, Kathmandu, Nepal. Website: www.snnp.gov.np

Dworakowska, I., 1982. *Typhlocybini of Asia (Homoptera: Auchenorrhyncha: Cicadellidae)*, Ibid., 45 (6): 99-181.

Giri, M. K. and Shah, K. B., 1992. *Wildlife human interaction: a perpetuating conflicts in Arun Basin*. J. of Nat.Hist. Mus., 13(1-4):83-91.

GON/MoFSC, 2014. *Nepal Biodiversity Strategy and Action Plan 2014-2020*. Government of Nepal, Ministry of Forests and Soil Conservation, Kathmandu, Nepal

GoN/DNPWC, 2014. *Flora and fauna of Nepal in CITES annexes*. Department of National Parks and Wildlife Conservation, Kathmandu, Nepal.

GoN/MoFSC, 2014. *Nepal Biodiversity Strategy and Action Plan 2014 – 2020*. Government of Nepal, Ministry of Forest and Soil Conservation, Kathmandu, Nepal.

Ghosh, A.K., 1983. A review of the Family Adelgidae (Homop: Aphidoidea) from the Indian subregion, Oriental Insects, 17: 1-34.

Jacoby, M., 1908. Fauna of British India: Coleoptera-Chrysomelidae, To-day and Tomorrow Pub. (India), 1: pp. 534.

Jha, S.K. and Tripathi, N.N., 2012. *Diversity of Macrofungi in Shivapuri National Park of Kathmandu Valley*, Nepal. Biological Forum, 4(1): 27-34.

Kaszab, Z., 1973. *Tenebrioniden (Coleoptera) aus Nepal, Acta Zool.* Acad. Sci. Hung., 19 (1/2): 23-74. Budapest.

Kattel, B., 1993. A Study on Assessment of Wildlife Diversity and Crop Depredation in Shivapuri Watershed and Wildlife Reserve, Shivapuri Integrated Watershed Development Project GCP/NEP/048/NOR. His Majesty's Government of Nepal and Food and Agriculture Organization of the United Nations, Kathmandu, Nepal

Khanal, B., 2013. *Study on changes in butterfly fauna at different altitudinal levels in central Nepal.* PhD Thesis Submitted to Mizoram University, India.260pp.

Khanal, B., and Smith, C., 1997. *Butterflies of Kathmandu Valley*, TecPress Press, Bangkok, Thailand, pp 3-70.

Khanal, B., K. Shrestha and M.K. Shrestha., 2014. *Status Monitoring and Conservation Issues of Teinopalpus Imperialis Hope (Lepidoptera: Papilionidae), an Endangered Butterfly of Nepal.* J.Nat. Hist. Mus. Vol. 28, 49-56

Khanal, B., M.K. Chalise & G.S. Solanki., 2013. *Threatened butterflies of central Nepal*. Journal of Threatened Taxa 5(11): 4612–4615; http://dx.doi.org/10.11609/JoTT.o2825.4612-5

Khanal, B., 2013. *Some Lycaenid Butterflies (Lepidoptera: Lycaenidae) of Shivapuri Mountain Forest, Central Nepal.* Journal of Department of National Park and Wildlife Conservation, Nepal.

Kharel, F. R., 1997. Agricultural crop and livestock depredation by wildlife in Langtang National Park, Nepal. Mountain Research and Development. 17 (2): 127-134.

Kimoto, S., H.Takizawa., 1973. *The Chrysomelid beetles of Nepal, Collected by the Hokkaido University Scientific Expedition to Nepal Himalaya*, 1968. Part II, Kyoto University, Vol 41(2), Japan.

Kunwar K. J., 2008. Payment for environment services in SNNP. The Initiation.

Liu, T. and Tippins., 1988. *Three new species of Neoquernaspis (Homoptera: Coccoidea: Diaspididae) from Nepal*, Ins. matsum n.s. 39: 35-48.

Mandl, K., 1970. Weitere neue Cicindelidae und Carabinae - Formen aus Nepal (Col.) - Ent. Arb. Mus. G. Frey, 21: 204-224

Mishra, C., 1997. *Livestock depredation by large carnivores in the Indian Trans-Himalaya: conflict perceptions and conservation prospects*. Environmental Conservation. 24 (4): 338 – 343.

National Trust for Nature Conservation (NTNC)., 2014. *Draft Shivapuri Nagarjun National Park and Proposed Buffer Zone Management Plan (2015-2019)*, Strengthening the Capacity of the Department of National Parks and Wildlife Conservation for the Effective Management of Mountain Protected Area/Project Coordination Unit, NTNC, Khumaltar, Lalitpur, Nepal

National Trust for Nature Conservation (NTNC)., 2015. *Shivapuri Nagarjun National Park and Proposed Buffer Zone Management Plan (2015 – 2019)*. Management Plan Submitted to Department of National Parks and Widlife Conservation.

नेपाल सरकार, २०५२ । मध्यवर्ती क्षेत्र व्यवस्थापन नियमावली, २०५२ । नेपाल राजपत्र भाग ३ खण्ड ४५ संख्या ४७ मिति २०५२।१९।२८ । वन तथा भ-संरक्षण मन्त्रालय, सिंहदरबार, काठमाण्डौ, नेपाल ।

नेपाल सरकार/वन तथा भू-संरक्षण मन्त्रालय, २०७१ । वन निति २०७९ । नेपाल सरकार/वन तथा भू-संरक्षण मन्त्रालय, सिंहदरवार, काठमाण्डौ, नेपाल ।

Pace, R., 1987. Staphylinidae dell' Himalaya Nepalese. Aleocharinae raccolte dal Pro f. Dr. J. Martens (Insecta: Coleoptera), Cour. Forch. - Ins. Senkenberg, 93: 383-441.

Pokhrel, G, Aryal, P. C., K. Shah, K, B. Rijal, B., Suwal, M. K., Kharel, S, C. Paudel, E. and Dhamala, M, K., 2011. *Herpetofaunal Diversity in Nagarjun Forest*. Nepal Journal of Science and Technology, 12: 358-365.

Puthz, V., 1987. Euaesthetinae aus dem Nepal-Hialaya (Insecta: Coleoptera: Staphylinidae), Ibid., 93: 443-454.

राष्ट्रिय निकुञ्ज तथा वन्यजन्तु संरक्षण विभाग, २०७३ । संरक्षित क्षेत्रको व्यवस्थापन योजना तयारी कार्यविधि, २०७३ । नेपाल सरकार/वन तथा भू-संरक्षण मन्त्रालय/राष्ट्रिय निकुञ्ज तथा वन्यजन्तु संरक्षण विभाग, वबरमहल, काठमाण्डौ, नेपाल ।

राष्ट्रिय निकुञ्ज तथा वन्यजन्तु संरक्षण विभाग, २०७३ । नेपालका संरक्षित क्षेत्रहरु । नेपाल सरकार/वन तथा भू-संरक्षण मन्त्रालय/राष्ट्रिय निकुञ्ज तथा वन्यजन्तु संरक्षण विभाग, बबरमहल, काठमाण्डौ, नेपाल ।

Schawaller, W., 1991. Prostomidae (Coleoptera) aus dem Himalaya mit einem Beitrag zur Larvalmorphologie, Stuttgarter Beitr. Naturk. Ser A. Nr. 461: 1-17.

Shah, K. B. and Tiwari, S., 2004. *Herpetofauna of Nepal: A Conservation Companion*. IUCN The World Conservation Union, Nepal. VIII + 237 pp.

Shakya, N., 2010. *Understanding Biodiversity Conservation and Vegetation of Adjoining VDCs at Shivapuri Nagarjun National Park: Case Studies of Gagalphedi and Sunkhani Village Development Committees*. A Dissertation for Partial Fulfillment of the Requirements for the award of the Degree of M. Sc. in Environmental Science. Khwopa College, Bhaktapur, Nepal.

Shrestha, B. and Basnet, K., 2005. *Indirect methods of identifying mammals: A case study from Shivapuri National Park, Nepal.* Ecoprint 12: 43-58.

Shrestha, R., 2070. Conservation of Shivapuri Nagarjun National Park through Ecotourism: Challenges and Opportunities. In Biodiversity Conservation Efforts in Nepal, Special issue published on the occasion of 18th Wildlife Week, GoN/MoFSC/Department of National Parks and Wildlife Conservation, Kathmandu, Nepal

Singh, S. and Siwakoti, M., 2009. *Ethnomedicinal Study of Tamang People of Shivapuri National park and its adjoining areas of Kathmandu District*. Biozone International J. of Life Science 1(2):131-143.

Smith, C., 1976. Common butterflies of Nepal, Natural History Museum, Tribhuvan University Nepal.

Smith, C., 1989. Butterflies of Nepal, TecPress Service, Bangkok, Thailand, pp. 350.

SNP and BCN., 2007. Birds of Shivapuri National Park.

SNNP., 2017. *Mero Nikunja*. Annual Progress Report of Shivapuri Nagarjun National Park Fiscal Year 2073/74 BS.

Suwal, A.L., 2009. *Understanding Biodiversity Conservation and Vegetation of Adjoining VDCs at Shivapuri Nagarjun National Park: A Case Study of Okharpauwa and Vishnu Budhanilkantha VDC.* Thesis submitted in partial fulfillment of the requirements for the degree of M. Sc. in Environmental Science. Khwopa College, Bhaktapur, Nepal

शिवपुरी नागार्जुन राष्ट्रिय निकुञ्ज कार्यालय, २०७३। शिवपुरी नागार्जुन राष्ट्रिय निकुञ्ज मध्यवर्ती क्षेत्र व्यवस्थापन निर्देशिका, २०७३। नेपाल सरकार/वन तथा भू-संरक्षण मन्त्रालय/राष्ट्रिय निकुञ्ज तथा वन्यजन्तु संरक्षण विभाग, शिवपुरी नागार्जुन राष्ट्रिय निक्ञ्ज कार्यालय, पानीमुहान, काठमाण्डौ, नेपाल।

शिवपुरी नागार्जुन राष्ट्रिय निकुन्ज कार्यालय, २०७३। शिवपुरी नागार्जुन राष्ट्रिय निकुञ्ज र मध्यवर्ती क्षेत्र, वर्ष १, अंक १, असार। नेपाल सरकार/वन तथा भू(संरक्षण मन्त्रालय/राष्ट्रिय निकुञ्ज तथा वन्यजन्तु संरक्षण विभाग, शिवपुरी नागार्जुन राष्ट्रिय निकुञ्ज कार्यालय, पानीमुहान, काठमाण्डौ, नेपाल। Website: www.snnp.gov.np

Takagi, S., 1985. The scale insect genus Chionaspis: A revised concept (Homoptera: Coccoidea: Diaspididae), Ins. matsum n.s. 33: 1-77.

Takagi, S. and Pong, T.Y. and Ghee, K.S., 1988. *Does Africaspis (Homoptera: Coccoidea: Diaspididae) occur in Asia*?, Ibid. n.s. 39: 1-34.

Thapa, V.K., 1984b. Some erythroneurine leafhoppers (Homoptera, Cicadellidae, Typhlocybinae) from the Kathmandu Valley, Nepal, J. ent. Res., 8 (1): 46-52.

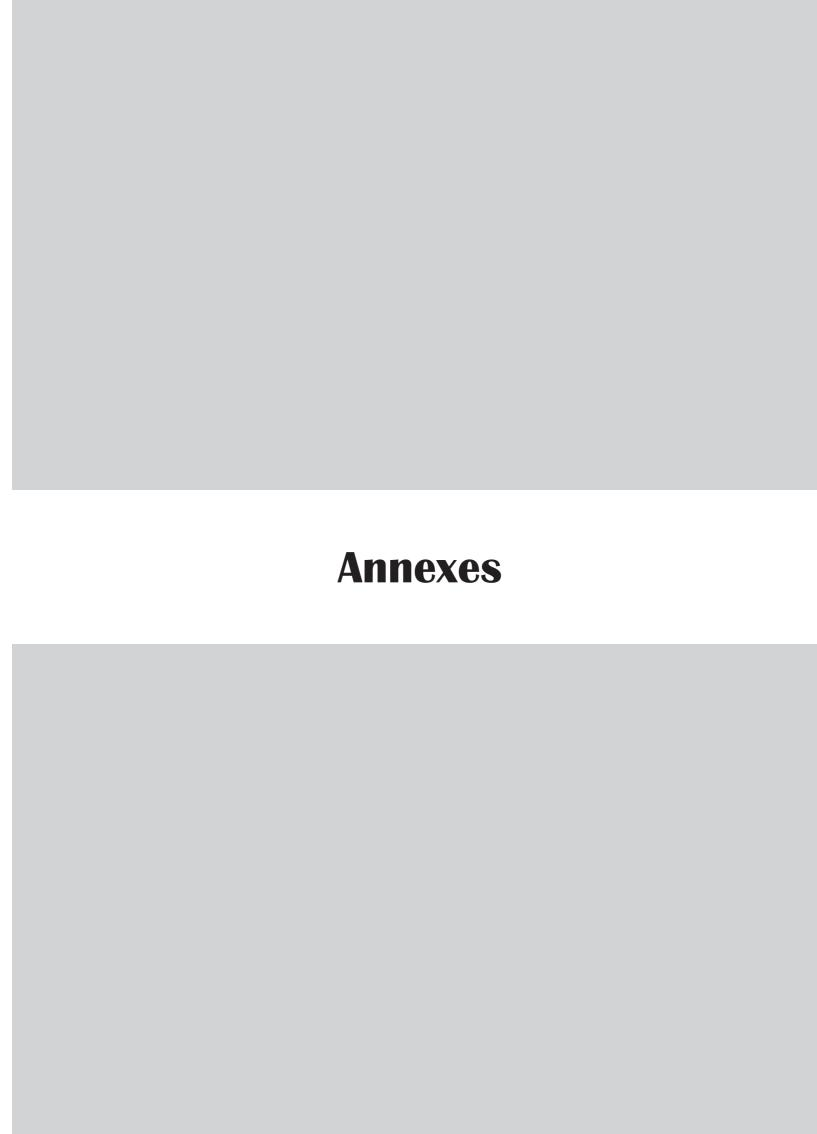
Thapa, V.K., 1989a. *Some higher Himalayan typhlocybine leafhoppers (Homoptera: Cicadellidae) of Nepal*, Ins. matsum. n.s. 42: 93-110.


Thapa, V.K., 1997. An Inventory of Nepal's Insects, Vol. I. IUCN Nepal, Kathmandu, 98pp.

Thapa, V.K., 1998. An Inventory of Nepal's Insects, Vol. II. IUCN Nepal, Kathmandu, 248 pp.

Thapa, V.K., 2000. An Inventory of Nepal's Insects, Vol. III. IUCN Nepal, Kathmandu, xi + 475 pp.

वन तथा भू-संरक्षण मन्त्रालय, २०७२ । वन्यजन्तुबाट हुने क्षतिको राहत सहयोग निर्देशिका २०६९ (पहिलो संशोधन २०७२) । नेपाल सरकार/वन तथा भू-संरक्षण मन्त्रालय, सिंहदरबार, काठमाण्डौ, नेपाल ।





# ANNEX 1

#### Mammal of Shivapuri Nagarjun National Park

No.	Scientific Name	Common Name	Means of verification
1.	Lepus nigricollis	Indian Hare	Observation
2.	Dremomys lokriah	Orange-bellied Himalayan Squirrel	Observation
3.	Petaurista petaurista	Red Giant Flying Squirrel	Observation
4.	Vandeleuria oleracea	Asiatic Long-tailed climbing Mouse	Observation
5.	Rattus sp.	Rat species	Interview
6.	Muss sp.	Mouse species	Interview
7.	Hystrix indica	Crested Porcupine	Photo./Lit. & Inter.
8.	Manis pentadactyla	Chinese Pangolin	Observation/inteview
9.	Paguma larvata	Masked Palm Civet	Photograph/interview
10.	Vivera zibetha	Large Indian Palm Civet	Photograph/interview
11.	Felis chaus	Jungle Cat	Photograph/ interview
12.	Prionailurus bengalensis	Leopard Cat	
13.	Neofelis nebulosa	Clouded Leopard	Photograph/ interview
14.	Panthera pardus	Common Leopard	photo./Lit. & Signs.
15.	Herpesters auropunctatus	Small Indian Mongoose	Observation
16.	Herpestes urva	Crab-eating Mongoose	Lit./Photograph
17.	Canis aureus	Asiatic Golden Jackal	Observation
18.	Ursus thibetanus	Himalayan Black Bear	Literatur/Interview
19.	Lutra lutra	Eurasian Otter	Interview
20.	Martes flavigula	Yellow-throated Marten	Observation
21.	Shrew spp.	Shrews	Interview
22.	Bat spp.	Bats	Observation
23.	Semnopithecus schistaceus	Nepal Langur	Lit. & Inter.
24.	Macaca mulatta	Rhesus Macaque	Observation
25.	Macaca assamensis	Assamese monkey	Observed
26.	Muntiacus vaginalis	Barking Deer	Observation
27.	Rusa unicolor	Sambar Deer	Antlers observed
28.	Naemorhedus goral	Common Goral	Lit. & Inter.
29.	Capricornis thar	Himalayan Serow	Photograph/interview
30.	Sus scrofa	Wild Boar	Signs/Interview

#### Birds of Shivapuri Nagarjun National Park

SN	ENGLISH NAME	SCIENTIFIC NAME	STATUS	REFERENCE
	GALLIFORMES			
	Phasianidae			
1	Chukar	Alectoris chukar	r5	
2	Black Francolin	Francolinus francolinus	r4	
3	Hill Partridge	Arborophila torqueola	r1	
4	Kalij Pheasant	Lophura leucomelanos	r1	
	TURNIpCIFORMES			
	Turnicidae			
5	Barred Buttonquail	Turnix suscitator	r3	
	Picidae			
6	Eurasian Wryneck	Jynx torquilla	w3	
7	Speckled Piculet	Picumnus innominatus	r3	
8	Rufous Woodpecker	Celeus brachyurus	r3	
9	Bay Woodpecker	Blythipicus pyrrhotis	r3	
10	Brown-fronted Woodpecker	Dendrocopos auriceps	r3	
11	Fulvous-breasted Woodpecker	Dendrocopos macei	r2	
12	Rufous-bellied Woodpecker	Dendrocopos hyperythrus	r2	
13	Crimson-breasted Woodpecker	Dendrocopos cathpharius	r3	
14	Darjeeling Woodpecker	Dendrocopos darjellensis	r3	
15	Lesser Yellownape	Picus chlorolophus	r2	
16	Greater Yellownape	Picus flavinucha	r3	
	Megalaimidae			
17	Great Barbet	Megalaima virens	r2	
18	Golden-throated Barbet	Megalaima franklinii	r3	
19	Blue-throated Barbet	Megalaima asiatica	r2	
	UPUIFORMES			
	Upupdae			
20	Common Hoopoe	Upupa epops	m3	
	CORACIIFORMES			
	Alcedinidae			
21	Common Kingfisher	Alcedo atthis	r2	

SN	ENGLISH NAME	SCIENTIFIC NAME	STATUS	REFERENCE
	Dacelonidae			
22	White-throated Kingfisher	Halcyon smyrnensis	r2	
	Meropidae			
23	Blue-bearded Bee-eater	Nyctyornis athertoni	r5	
24	Chestnut-headed Bee-eater	Merops leschenaulti	s3	
	CUCULIFORMES			
	Cuculidae			
25	Pied Cuckoo	Clamator jacobinus	s5	
26	Chestnut-winged Cuckoo	Clamator coromandus	s5	
27	Large Hawk Cuckoo	Hierococcyx sparverioides	s3	
28	Common Hawk Cuckoo	Hierococcyx varius	s4	
29	Indian Cuckoo	Cuculus micropterus	s4	
30	Eurasian Cuckoo	Cuculus canorus	s2	
31	Himalayan Cuckoo	Cuculus saturatus	s3	
32	Lesser Cuckoo	Cuculus poliocephalus	s2	
33	Banded Bay Cuckoo	Cacomantis sonneratii	s4	
34	Grey-bellied Cuckoo	Cacomantis passerinus	s4	
35	Plaintive Cuckoo	Cacomantis merulinus	s4	
36	Drongo Cuckoo	Surniculus lugubris	s4	
37	Asian Koel	Eudynamys scolopacea	r3	
38	Green-billed Malkoha	Phaenicophaeus tristis	r3	
	PSITTACIFORMES			
	Psittacidae			
39	Rose-ringed Parakeet	Psittacula krameri	r4	
40	Slaty-headed Parakeet	Psittacula himalayana	r5	
	APODIFORMES			
	Apodidae			
41	Himalayan Swiftlet	Collocalia brevirostris	w3	
42	White-throated Needletail	Hirundapus caudacutus	w4	
43	Alpine Swift	Tachymarptis melba	w3	
44	Fork-tailed Swift	Apus pacificus	w3	
45	House Swift	Apus affinis	r1	
	STRIGIFORMES			
	Strigidae			
46	Mountain Scops Owl	Otus sunia	r3	
47	Eurasian Eagle Owl	Bubo bubo	r3	
48	Spot-bellied Eagle Owl	Bubo nepalensis	E N r5	
49	Brown Wood Owl	Strix leptogrammica	r3	

SN	ENGLISH NAME	SCIENTIFIC NAME	STATUS	REFERENCE
50	Collared Owlet	Glaucidium brodiei	r2	
51	Asian Barred Owlet	Glaucidium cuculoides	r3	
52	Spotted Owlet	Athene brama	r2	
	Caprimulgidea			
53	Grey Nightjar	Caprimulgus indicus	r4	
54	Large-tailed Nightjar	Caprimulgus macrurus	w4	
	COLUMBIFORMES			
	Columbdae			
55	Rock Pigeon	Columba livia	r2	
56	Speckled Wood Pigeon	Columba hodgsonii	r3	
57	Ashy Wood Pigeon	Columba pulchricollis	r3	
58	Oriental Turtle Dove	Streptopelia orientalis	r3	
59	Spotted Dove	Streptopelia chinensis	r2	
60	Eurasian Collared Dove	Streptopelia decaocto	r3	
61	Barred Cockoo Dove	Macropygia unchall	VU r4	
62	Wedge-tailed Green Pigeon	Treron sphenura	r3	
	GRUIFORMES			
	Scolopacidae			
63	Eurasian Woodcock	Scolopax rusticola	s3	
64	Solitary Snipe	Gallinago solitaria	r4	
65	Common Snipe	Gallinago gallinago	r2	
66	Green Sandpiper	Tringa ochropus	w3	
	Accipitridae			
67	Black Kite	Milvus migrans	r2	
68	Lammergeier	Gypaetus barbatus	?w5	
69	Egyptian Vulture	Neophron percnopterus	r4	
70	White-rumped Vulture	Gyps bengalensis	CR m4	
71	Himalayan Griffon	Gyps himalayensis	w3	
72	Eurasian Griffon	Gyps fulvus	w3	
73	Cinereous Vulture	Aegypius monachus	w4	
74	Crested Serpent Eagle	Spilornis cheela	r2	
75	Black Eagle	Ictinaetus malayensis	r3	
76	Hen Harrier	Circus cyaneus	w4	
77	Montagu's Harrier	Circus pygargus	?	
78	Shikra	Accipiter badius	r3	
79	Besra	Accipiter virgatus	r4	
80	Eurasian Sparrowhawk	Accipiter nisus	w3	
81	Northern Goshawk	Accipiter gentilis	w4	
82	Common Buzzard	Buteo buteo	w3	

SN	ENGLISH NAME	SCIENTIFIC NAME	STATUS	REFERENCE
83	Long-legged Buzzard	Buteo rufinus	w4	
84	Upland Buzzard	Buteo hemilasius	w4	
85	Greater Spotted Eagle	Aquila clanga	ENw4	
86	Golden Eagle	Aquila chrysaetos	V	
87	Steppe Eagle	Aquila nipalensis	w2	
88	Bonelli's Eagle	Hieraaetus fasciatus	m5	
89	Booted Eagle	Hieraaetus pennatus	w3	
90	Mountain Hawk Eagle	Spizaetus nipalensis	r3	
	Falconidae			
91	Lesser Kestrel	Falco naumanni	w5	
92	Common Kestrel	Falco tinnunculus	r3	
93	Amur Falcon	Falco amurensis	w4	
94	Eurasian Hobby	Falco subbuteo	r4	
95	Oriental Hobby	Falco severus	CR r5	
96	Saker Falcon	Falco cherrug	w5	
97	Peregrine Falcon	Falco peregrinus	r4	
	Ardeidae			
98	Cattle Egret	Bubulcus ibis	r1	
99	Indian Pond Heron	Ardeola grayii	r1	
	PASSERIFORMES			
	Eurylaimidae			
100	Long-tailed Broadbill	Psarisomus dalhousiae	VU r5	
	Irenidae			
101	Orange-bellied Leafbird	Chloropsis hardwickii	r2	
	Laniidae			
102	Brown Shrike	Lanius cristatus	w2	
103	Long-tailed Shrike	Lanius schach	r2	
104	Grey-backed Shrike	Lanius tephronotus	r3	
	Corvidae			
105	Eurasian Jay	Garrulus glandarius	r3	
106	Black-headed Jay	Garrulus lanceolatus	r4	
107	Yellow-billed Blue Magpie	Urocissa flavirostris	r5	
108	Red-billed Blue Magpie	Urocissa erythrorhyncha	r1	
109	Common Green Magpie	Cissa chinensis	?	
110	Rufous Treepie	Dendrocitta vagabunda	r3	
111	Grey Treepie	Dendrocitta formosae	r1	
112	Spotted Nutcracker	Nucifraga caryocatactes	r4	
113	House Crow	Corvus splendens	r1	
114	Large-billed Crow	Corvus macrorhynchos	r1	

SN	ENGLISH NAME	SCIENTIFIC NAME	STATUS	REFERENCE
115	Indian Golden Oriole	Oriolus Kundoo	s3	
116	Maroon Oriole	Oriolus traillii	r2	
117	Large Cuckooshrike	Coracina macei	r2	
118	Black-winged Cuckooshrike	Coracina melaschistos	r3	
119	Grey-chinned Minivet	Pericrocotus solaris	r4	
120	Long-tailed Minivet	Pericrocotus ethologus	r2	
121	Short-billed Minivet	Pericrocotus brevirostris	r4	
122	Scarlet Minivet	Pericrocotus flammeus	r1	
123	Bar-winged Flycatcher-shrike	Hemipus picatus	r3	
124	Yellow-bellied Fantail	Rhipidura hypoxantha	r2	
125	White-throated Fantail	Rhipidura albicollis	r3	
126	Black Drongo	Dicrurus macrocercus	r1	
127	Ashy Drongo	Dicrurus leucophaeus	r3	
128	Bronzed Drongo	Dicrurus aeneus	r3	
129	Lesser Racket-tailed Drongo	Dicrurus remifer	r3	
130	Spangled Drongo	Dicrurus hottentottus	r4	
131	Asian Paradise Flycatcher	Terpsiphone paradisi	s4	
	Cinclidae			
132	Brown Dipper	Cinclus pallasii	r4	
	Turdidae			
133	Isabelline Wheatear	Oenanthe isabellina		
	Muscicapidae			
134	Blue-capped Rock Thrush	Monticola cinclorhynchus	s3	
135	Chestnut-bellied Rock Thrush	Monticola rufiventris	r3	
136	Blue Rock Thrush	Monticola solitarius	s3	
137	Blue Whistling Thrush	Myophonus caeruleus	r1	
138	Pied Thrush	Zoothera wardii	w4	
139	Orange-headed Thrush	Zoothera citrina	s4	
140	Plain-backed Thrush	Zoothera mollissima	w4	
141	Long-tailed Thrush	Zoothera dixoni	w4	
142	Scaly Thrush	Zoothera dauma	w3	
143	Long-billed Thrush	Zoothera monticola	VU w4	
144	Tickell's Thrush	Turdus unicolor	s3	
145	White-collared Blackbird	Turdus albocinctus	w2	
146	Grey-winged Blackbird	Turdus boulboul	r2	
147	Chestnut Thrush	Turdus rubrocanus	w5	
148	Dark-throated Thrush	Turdus ruficollis	w2	
149	Dark-sided Flycatcher	Muscicapa sibirica	s1	
150	Rusty-tailed Flycatcher	Muscicapa ruficauda	s3	

SN	ENGLISH NAME	SCIENTIFIC NAME	STATUS	REFERENCE
151	Ferruginous Flycatcher	Muscicapa ferruginea	s4	
152	Slaty-backed Flycatcher	Ficedula hodgsonii	r2	
153	Rufous-gorgeted Flycatcher	Ficedula strophiata	r2	
154	Taiga Flycatcher	Ficedula albiculla	r3	
155	Kashmir Flycatcher	Ficedula subrubra	?	
156	White-gorgeted Flycatcher	Ficedula monileger	VU?	
157	Snowy-browed Flycatcher	Ficedula hyperythra	s3	
158	Little Pied Flycatcher	Ficedula westermanni	s3	
159	Ultramarine Flycatcher	Ficedula superciliaris	r2	
160	Slaty-blue Flycatcher	Ficedula tricolor	r3	
161	Verditer Flycatcher	Eumyias thalassina	r2	
162	Grey-headed Canary Flycatcher	Culicicapa ceylonensis	r1	
163	Large Niltava	Niltava grandis	r5	
164	Small Niltava	Niltava macgrigoriae	r2	
165	Rufous-bellied Niltava	Niltava sundara	r2	
166	Blue-throated Flycatcher	Cyornis rubeculoides	r2	
167	Hill Blue Flycatcher	Cyornis banyumas	VUr4	
168	Pygmy Blue Flycatcher	Muscicapella hodgsoni	VU?	
169	White-browed Shortwing	Brachypteryx montana	w5	
170	Indian Blue Robin	Luscinia brunnea	s2	
171	Himalayan Bluetail	Tarsiger cyanurus	w2	
172	Golden Bush Robin	Tarsiger chrysaeus	w3	
173	White-browed Bush Robin	Tarsiger indicus	w3	
174	Oriental Magpie Robin	Copsychus saularis	r1	
175	Blue-capped Redstart	Phoenicurus coeruleocephalus	w4	
176	Black Redstart	Phoenicurus ochruros	w3	
177	Hodgson's Redstart	Phoenicurus hodgsoni	w3	
178	Blue-fronted Redstart	Phoenicurus frontalis	w2	
179	White-capped Water Redstart	Chaimarrornis leucocephalus	r2	
180	Plumbeous Water Redstart	Rhyacornis fuliginosus	r2	
181	White-bellied Redstart	Hodgsonius phaenicuroides	w4	
182	White-tailed Robin	Myiomela leucura	r3	
183	Little Forktail	Enicurus scouleri	r3	
184	Black-backed Forktail	Enicurus immaculatus	?	
185	Slaty-backed Forktail	Enicurus schistaceus	r3	
186	Spotted Forktail	Enicurus maculatus	r3	

SN	ENGLISH NAME	SCIENTIFIC NAME	STATUS	REFERENCE
187	Purple Cochoa	Cochoa purpurea	VU r5	
188	Hodgson's Bushchat	Saxicola insignis	EN m5	
189	Common Stonechat	Saxicola torquata	r1	
190	Pied Bushchat	Saxicola caprata	r2	
191	Grey Bushchat	Saxicola ferrea	r3	
	Stuenidae			
192	Common Myna	Acridotheres tristis	r1	
193	Jungle Myna	Acridotheres fuscus	r2	
	Sittidae			
194	Chestnut-bellied Nuthatch	Sitta castanea	r2	
195	White-tailed Nuthatch	Sitta himalayensis	r1	
196	Velvet-fronted Nuthatch	Sitta frontalis	r2	
197	Wallcreeper	Tichodroma muraria	w4	
	Certhiidae			
198	Rusty-flanked Tree-creeper	Certhia nipalensis	r4	
199	Brown-throated Tree-creeper	Certhia discolor	r3	
200	Winter Wren	Troglodytes troglodytes	w2	
	Paridae			
201	Fire-capped Tit	Cephalopyrus flammiceps	r5	
202	Coal Tit	Parus ater	r4	
203	Great Tit	Parus major	r1	
204	Green-backed Tit	Parus monticolus	r1	
205	Black-lored Tit	Parus xanthogenys	r1	
206	Yellow-browed Tit	Sylviparus modestus	r3	
	Aegithalidae			
207	Black-throated Tit	Aegithalos concinnus	r1	
	Hirundinidae			
208	Plain Martin	Riparia paludicola	r2	
209	Eurasian Crag Martin	Hirundo rupestris	w4	
210	Barn Swallow	Hirundo rustica	r3	
211	Red-rumped Swallow	Hirundo daurica	r3	
212	Northern House Martin	Delichon urbica	w3	
213	Nepal House Martin	Delichon nipalensis	w4	
	Regulidae			
214	Goldcrest	Regulus regulus	w3	
	Pycnonotidae			
215	Striated Bulbul	Pycnonotus striatus	r4	
216	Black-crested Bulbul	Pycnonotus melanicterus	r4	
217	Himalayan Bulbul	Pycnonotus leucogenys	r2	

SN	ENGLISH NAME	SCIENTIFIC NAME	STATUS	REFERENCE
218	Red-vented Bulbul	Pycnonotus cafer	r1	
219	Mountain Bulbul	Hypsipetes mcclellandii	r2	
220	Black Bulbul	Hypsipetes leucocephalus	r1	
	Cicticolidae			
221	Striated Prinia	Prinia criniger	r2	
	Zosteropidae			
222	Oriental White-eye	Zosterops palpebrosus	r2	
	Sylviidae			
223	Chestnut-headed Tesia	Tesia castaneocoronata	r3	
224	Grey-bellied Tesia	Tesia cyaniventer	r3	
225	Common Tailorbird	Orthotomus sutorius	r2	
226	Aberrant Bush Warbler	Cettia flavolivacea	w3	
227	Hume's Bush Warbler	Cettia acanthizoides	w4	
228	Grey-sided Bush Warbler	Cettia brunnifrons	w3	
229	Blyth's Reed Warbler	Acrocephalus dumetorum	w3	
230	Dusky Warbler	Phylloscopus fuscatus	w4	
231	Tickell's Leaf Warbler	Phylloscopus affinis	w3	
232	Western Crowned Warbler	Phylloscopus occipitalis	w5	
233	Blyth's Leaf Warbler	Phylloscopus reguloides	w2	
234	Buff-barred Warbler	Phylloscopus pulcher	w1	
235	Ashy-throated Warbler	Phylloscopus maculipennis	r3	
236	Lemon-rumped Warbler	Phylloscopus chloronotus	w2	
237	Yellow-browed Warbler	Phylloscopus inornatus	w3	
238	Hume's Warbler	Phylloscopus humei	w2	
239	Greenish Warbler	Phylloscopus trochiloides	w2	
240	Large-billed Leaf Warbler	Phylloscopus magnirostris	w4	
241	Green-crowned Warbler	Seicercus burkii	r2	
242	Whistler's Warbler	Seicercus whistlari	w3	
243	Grey-hooded Warbler	Seicercus xanthoschistos	r1	
244	Chestnut-crowned Warbler	Seicercus castaniceps	r2	
245	Black-faced Warbler	Abroscopus schisticeps	r2	
246	White-throated Laughingthrush	Garrulax albogularis	r1	
247	White-crested Laughingthrush	Garrulax leucolophus	r1	
248	Striated Laughingthrush	Garrulax striatus	r1	
249	Rufous-chinned Laughingthrush	Garrulax rufogularis	V r2	
250	Grey-sided Laughing thrush	Garrulax caerulatus	VU r4	

SN	ENGLISH NAME	SCIENTIFIC NAME	STATUS	REFERENCE
251	Streaked Laughingthrush	Garrulax lineatus	r2	
252	Blue-winged Laughingthrush	Garrulax squamatus	VU r5	
253	Chestnut-crowned Laughingthrush	Garrulax erythrocephalus	r1	
254	Puff-throated Babbler	Pellorneum ruficeps	s3	
255	Rusty-cheeked Scimitar Babbler	Pomatorhinus erythrogenys	r1	
256	White-browed Scimitar Babbler	Pomatorhinus schisticeps	r4	
257	Streak-breasted Scimitar Babbler	Pomatorhinus ruficollis	r2	
258	Slender-billed Scimitar Babbler	Xiphirhynchus superciliaris	VU r5	
259	Scaly-breasted Wren Babbler	Pnoepyga albiventer	r2	
260	Nepal Wren Babbler	Pnoepyga immaculata	w5	
261	Pygmy Wren Babbler	Pnoepyga pusilla	r3	
262	Black-chinned Babbler	Stachyris pyrrhops	r2	
263	Grey-throated Babbler	Stachyris nigriceps	r2	
264	Spiny Babbler	Turdoides nipalensis	r3	
265	Red-billed Leiothrix	Leiothrix lutea	r2	
266	Himalayan Cutia	Cutia nipalensis	VU r4	
267	Black-headed Shrike Babbler	Pteruthius rufiventer	VU r4	
268	White-browed Shrike Babbler	Pteruthius flaviscapis	r3	
269	Green Shrike Babbler	Pteruthius xanthochlorus	r3	
270	Black-eared Shrike Babbler	Pteruthius melanotis	r3	
271	Hoary-throated Barwing	Actinodura nipalensis	r3	
272	Blue-winged Siva	Minla cyanouroptera	r3	
273	Bar-throated Siva	Minla strigula	r2	
274	Red-tailed Minla	Minla ignotincta	r4	
275	Rufous-winged Fulvetta	Alcippe castaneceps	r2	
276	White-browed Fulvetta	Alcippe vinipectus	r2	
277	Nepal Fulvetta	Alcippe nipalensis	r2	
278	Whiskered Yuhina	Yuhina flavicollis	r2	
279	Stripe-throated Yuhina	Yuhina gularis	r2	
280	Rufous-vented Yuhina	Yuhina occipitalis	r3	
281	White-bellied Yuhina	Yuhina zantholeuca	r3	
282	Rufous Sibia	Heterophasia capistrata	r1	
283	Black-throated Parrotbill	Paradoxornis nipalensis	r4	
	Nectariniidae			
284	Thick-billed Flowerpecker	Dicaeum agile	s4	
285	Yellow-bellied Flowerpecker	Dicaeum melanoxanthum	r4	

SN	ENGLISH NAME	SCIENTIFIC NAME	STATUS	REFERENCE
286	Fire-breasted Flowerpecker	Dicaeum ignipectus	r1	
287	Purple Sunbird	Nectarinia asiatica	r2	
288	Mrs Gould's Sunbird	Aethopyga gouldiae	r4	
289	Green-tailed Sunbird	Aethopyga nipalensis	r1	
290	Black-throated Sunbird	Aethopyga saturata	r2	
291	Crimson Sunbird	Aethopyga siparaja	r3	
292	Fire-tailed Sunbird	Aethopyga ignicauda	r3	
	Passeridae			
293	House Sparrow	Passer domesticus	r1	
294	Russet Sparrow	Passer rutilans	r4	
295	Eurasian Tree Sparrow	Passer montanus	r1	
296	White Wagtail	Motacilla alba	w2	
297	Grey Wagtail	Motacilla cinerea	w2	
298	Upland Pipit	Anthus sylvanus	r5	
299	Olive-backed Pipit	Anthus hodgsoni	r1	
300	Rosy Pipit	Anthus roseatus	w3	
301	Rufous-breasted Accentor	Prunella strophiata	w3	
302	Maroon-backed Accentor	Prunella immaculata	w4	
303	White-rumped Munia	Lonchura striata	r3	
304	Scaly-breasted Munia	Lonchura punctulata	r2	
	Fringillidae			
305	Plain Mountain Finch	Leucosticte nemoricola	w4	
306	Yellow-breasted Greenfinch	Carduelis spinoides	r2	
307	Tibetan Siskin	Carduelis thibetana	w5	
308	Dark-breasted Rosefinch	Carpodacus nipalensis	w3	
309	Common Rosefinch	Carpodacus erythrinus	w3	
310	Pink-browed Rosefinch	Carpodacus rodochrous	w4	
311	White-browed Rosefinch	Carpodacus thura	w4	
312	Crimson-browed Finch	Pinicola subhimachalus	w4	
313	Scarlet Finch	Haematospiza sipahi	w5	
314	Brown Bullfinch	Pyrrhula nipalensis	r3	
315	Red-headed Bullfinch	Pyrrhula erythrocephala	r4	
316	Spot-winged Grosbeak	Mycerobas melanozanthos	r3	
317	White-winged Grosbeak	Mycerobas carnipes	r4	
318	Gold-naped Finch	Pyrrhoplectes epauletta	w4	
319	Crested Bunting	Melophus lathami	r3	
320	Little Bunting	Emberiza pusilla	r4	

SN	ENGLISH NAME	SCIENTIFIC NAME	STATUS	REFERENCE
	Key to checklist			
1	Common			
2	Fairly common			
3	Occasional			
4	Uncommon			
5	Rare			
m	Passage migrant			
r	Resident			
S	Summer migrant			
W	Winter migrant			
V	Vagrant			
?	Status of abundance uncertain			
CR	Critical			
EN	Endangered			
VU	Vulnerable			

# ANNEX 3

#### Herpetofauna of Shivapuri Nagarjun National Park

No.	Scientific Names	Common Names	Means of Verification
1.	Bufo melanosticus	Black-spined Toad	Observation
2.	Bufo stomaticus	Marbled Toad	Observation
3.	Megophrys parva	Myanmar Pelobatid Toad	Observation
4.	Microhyla ornata	Ornate Narrow-mouthed Frog	Observation
5.	Chaparana sikimmensis	Sikkimese frog	Observation
6.	Euphlyctis cyanophlyctis	Skittering Frog	Observation
7.	Hoplobatrachus tigerinus	Indian Bull Frog, Tiger Frog	Observation
8.	Limnonectes syhadrensis	Syhadra Frog	Observation
9.	Nanorana liebigii	Liebig's frog	Observation
Reptile	es		
1.	Calotes versicolor versocolor	Common Garden Lizard	Observation
2.	Japalura variegata	Variegated Japalura	Literature
3.	Oriotiaris tricarinata	Three-keeled Mountain Lizard	Observation
4.	Asymblepharus sikimmensis	Sikkim Skink	Observation
5.	Mabuya carinata	Brahminy Skink	Observation
6.	Varanus bengalensis	Bengal Monitor	Lit. & Inter.
7.	Amphiesma platyceps	Mountain Keelback	Observation
8.	Amphiesma stolatum	Buff-striped Keelback	Observation
9.	Elaphe hodgsoni	Himalayan Trinket Snake	Observation
10.	Lycodon aulicus	Common Wolf Snake	Observation
11.	Pseudoxenodon macrops	Indian False Cobra	Photo Observation
12.	Ptyas mucosa mucosa	Asiatic Rat Snake	Lit. & Inter.
13.	Trachischium leave	Olive Oriental slender snake	Literature
14.	Trachischium tenuiceps	Orange-bellied worm snake	Literature
15.	Xenochrophis piscator	Chequered Keelback Water Snake	Observation
16.	Naja kaouthia	Monocled Cobra	Lit. & Inter.
17.	Naja naja	Spectacled Cobra	Lit. & Inter.
18.	Ophiophagus hannah	King cobra	Observation/
			Photograph
19.	Ovophis monticola	Mountain Pit Viper	Observation
20.	Trimeresurus albolabris	White-liped Pit Viper	Literature

### Butterflies of Shivapuri Nagarjun National Park

S.N.	Scientific Name	Authority	Sites	Remarks	
Famil	ly: Lycaenidae				
1	Arophala pseudocentaurus	Doubleday	Shivapuri, Nagarjun, Sundarijal	Common	
2	Arophala rama	Kollar	Shivapuri	Common	
3	Arophala paramuta	DeNiceville	Nagarjun, Sundarijal	Rare	
4	Amblopala avidiena	Hewitson	Nagarjun		
5	Everes argiades	Pallas	Shivapuri, Sundarijal		
6	Chliaria kina	Hewitson Common	Shivapuri	Uncommon	
7	Jamides celeno	Cramer	Shivapuri, Sundarijal, Nagarjun, Kakani	Common	
8	Zizeeria maha	Kollar	Shivapuri, Sundarijal, Nagarjun, Kakani	Common	
9	Panchala birmana	Moore	Nagarjun	Rare	
10	Deudoryx epijarbus	Moore	Shivapuri	Uncommon	
11	Chaetoprocta odata	Hewitson	Shivapuri, Sundarijal	Uncommon	
12	Everes lacturnus	Godart	Nagarjun	Rare	
13	Syntarucus plinius	Fabricius	Shivapuri, Nagarjun	Rare	
14	Tajuria luculentus		Shivapuri, Nagarjun	Rare	
15	Flos areste	Hewitson	Shivapuri	Rare	
16	Euaspa miliona	Hewitson	Shivapuri, Sundarijal	Uncommon	
17	Everes huegelii	Gistel	Shivapuri, Nagarjun	Unommon	
18	Udara dilecta	Moore	Shivapuri, Nagarjun, Sundarijal, Kakani	Common	
19	Udara albocerulea	Moore	Shivapuri, Nagarjun	Common	
20	Celatoxia marginata	DeNiceville	Shivapuri, nagarjun	Uncommon	
21	Actyolepsis puspa	Horsfieldii	Shivapuri, Sundarijal, Nagarjun		
22	Celastrina hersilia		Shivapuri, Nagarjun	Rare	
23	Freyeria trochilus	Freyer	Shivapuri, Sundarijal, Sundarijal		
Fa	mily: Papilionidae				
24	Teinopalpus imperialis			Rare	
25	Troides aeacus	Felder	Shivapuri, Nagarjun, Sundarijal	Uncommon	

S.N.	Scientific Name	Authority	Sites	Remarks	
26	Papilio helenus	Linnaeus	Shivapuri, Sundarijal	Uncommon	
27	Graphum agamemnon	Linnaeus	Sundarjal, Shivapuri and Nagarjun	Common	
28	Papilio protenor	Cramer	Sunarijal, Shivapuri and Nagarjun	Common	
29	Achillides paris	Linnaeus	Shivapuri	Uncommon	
30	Achillides polyctor	Boisduval	Sundarijal, Shivapuri and Nagarjun	Common	
31	Achillides krishna		Shivapuri	Endangered and rare	
32	Graphium sarpedon	Linnaeus	Sundarijal, Shivapuri and Nagarjun	Common	
33	Papilio rhetenor	Westwood	Shivapuri, Nagarjun	Uncommon	
34	Papilio machaon	Linnaeus	Shivapuri, Sundarijal and Nagarjun	Uncommon	
35	Pathysa glycerion	Gray	Nagarjun	Rare	
36	Cadugoides epycides	Hewitson	Shivapuri, Nagarjun	Rare	
37	Achillides arcturus	Westwood	Shivapuri, Nagarjun	Rare	
38	Papilio polytes	Linnaeus	Sundarijal, Shivapuri and Nagarjun	Common	
39	Papilio memnon	Linnaeus	Sundarijal, Shivapuri and Nagarjun	Common	
Fami	ly: Nymphalidae				
40	Neptis radha	Moore	Shivapuri	Uncommon	
41	Neptis ananta	Moore	ShivapuriShivapuri, Nagarjun	Common	
42	Sephisa chandra	Moore	Shivapuri, Nagarjun, Sundarijal, Kakani	Common	
43	Euthalia patala	Kollar	Shivapuri, Nagarjun	Common	
44	Euthalia sahadeva	Moore	Shivapuri, Nagarjun	Rare	
45	Euthalia franciae	Gray	Nagarjun	Rare	
46	Sumalia danava	Moore	Shivapuri, Nagarjun	Rare	
47	Sumalia dudu	Westwood & Doubleday	Shivapuri, Sundarijal	Rare	
48	Abrota ganga	Moore	Shivapuri, Nagarjun, Sundarijal, Kakani	Common	
49	Polyura dolon	Westwood	Shivapuri, Nagarjun, Sundarijal, kakani	Uncommon	
50	Neptis clinia	Moore	Shivapuri, Nagarjun	Rare	
51	Athyma jina	Moore	Shivapuri, Nagarjun, Sundarijal, Kakani	Common	
52	Athyma opalina	Kollar	Shivapuri, Nagarjun, Sundarijal, Kakani	Common	

S.N.	Scientific Name	Authority	Sites	Remarks	
53	Athyma cama	Moore	Nagarjun.Sundarijal	Uncommon	
54	Cethosia biblis	Drury	Shivapuri, Nagarjun, Sundarijal, Kakani	Common	
55	Hypolymnas missipus	Linnaeus	Shivapuri, Nagarjun, Sundarijal	Common	
56	Neptis sankara	Kollar	Nagarjun	Rare	
57	Symbrenthia niphanda	Moore	Shivapuri, Nagarjun, Sundarijal	Common	
58	Argyreus hyperbius	Linnaeus	Shivapuri, Nagarjun, Sundarijal, Kakani	Common	
59	Cyrestis thyodamus	Boisduval	Shivapuri, Nagarjun, Shivapuri	Common	
60	Neptis hylas	Linnaeus	Shivapuri, nagarjun, Sundarijal, kakani	Common	
61	Neptis armandia	Oberthur	Shivapuri, Nagarjun	Uncommon	
62	Precis almana	Linnaeus	Shivapuri, Nagarjun, Sundarijal, Kakani	Common	
63	Precis hierta	Fabricius	Shivapuri, Nagarjun, Sundarijal, Kakani	Common	
64	Précis iphita		Shivapuri, Nagarjun. Sundarijal, Kakani	Common	
65	Kaniska canace	Linnaeus	Shivapuri, Sundarijal	Uncommon	
66	Issoria issaea	Doubleday	Shivapuri, Nagarjun, Sundarijal, Kakani	Uncommon	
67	Nymphalis xanthomelas	Denise & Schieff	Nagarjun, Sundarijal	Rare	
68	Vanessa cardui	Linnaeus	Shivapuri, Nagarjun, Sundarijal, Kakani	Common	
69	Vanessa indica	Herbst	Shivapuri, Nagarjun, Sundarijal, Kakani	Common	
70	Aglais cashmirensis	Kollar	Shivapuri, Nagarjun, Sundarijal, Kakani	Common	
71	Kalima inachus		Shivapuri, Sundarijal	Uncommon	
72	Stibochioena nicea		Shivapuri, Sundarijal	Uncommon	
73	Polyura athamus		Shivapuri, Nagarjun	Rare	
74	Pseudergolis wedah		Shivapuri, Sundarijal, Nagarjun	Uncommon	
]	Family: Pieridae				
75	Catopsilia pomana	Fabricius	Shivapuri, Nagarjun, Comr Sundarijal, Kakani		
76	Appias lalage	Doubleday	Shivapuri, Nagarjun	Rare	
77	Appias lyncida	Cramer	Shivapuri, Sundarijal	Rare	
78	Colias erate	Esper	Shivapuri, Sundarijal, Nagarjun	Common	

S.N.	Scientific Name	Authority	Sites	Remarks	
79	Belenois aurota	Fabricius	Nagarjun	Uncommon	
80	Delias sanaca	Moore	Shivapuri, Nagarjun	Uncommon	
81	Delias belladonna	Fabricius	Shivapuri, Nagarjun, Sundarijal, Kakani	Common	
82	Pieris canidia	Sparman	Shivapuri, Nagarjun, Sundarijal, Kakani	Common	
83	Pieris brassicae	Linnaeus	Shivapuri, Nagarjun, Sundarijal, Kakani	Common	
84	Eurema hecabe	Linnaeus	Shivapuri, Nagarjun, Sundarijal, Kakani	Common	
85	Gonepteryx rhamni	Linnaeus	Shivapuri, Nagarjun, Sundarijal, Kakani	Common	
Famil	ly: Nemeobiidae				
86	Abisara neophron	Hewitson	Shivapuri, Nagarjun	Uncommon	
87	Abisara fylla		Shivapuri, Nagarjun, Sundarijal, kakani	Common	
88	Dodona egeon	Westwood	Shivapuri., Nagarjun	Common	
89	Dodona adinora		Shivapuri, Nagarjun, Sundarijal	Common	
90	Dodona dipoea		Nagarjun,Shivapuri, Sundarijal	Common	
91	Dodona eugenes		Shivapuri, Nagarjun, Sundarijal	Common	
92	Zemeros fleygas		Shivapuri, Nagarjun, Sundarijal, Kakai	Common	
Famil	ly: Satyridae				
93	Patala yama	Moore	Shivapuri, Nagarjun	Rare	
94	Elymnias malelas	Hewitson	Nagarjun	Rare	
95	Melanitis leda	Linnaeus	Shivapuri, Nagarjun	Common	
96	Orinoma damaris	Gray	Shivapuri, Nagarjun	Uncommon	
97	Callerebia annada	Moore	Shivapuri, Nagarjun	Common	
98	Callerebia hybrida	Butler	Shivapuri, Nagarjun, Kakani	Uncommon	
99	Callerebia scanda	Kollar	Shivapuri, Nagarjun	Uncommon	
100	Mycalesis francisca	Stoll	Shivapuri	Uncommon	
101	Ypthima sakra	Moore	Shivapuri, Nagarjun, Sundarijal, Kakani	Common	
102	Aulocera loha	Doherty	Nagarjun, Kakani	Rare	
103	Lethe baladeva	Moore	Shivapuri	Uncommon	
104	Orsotrioena medus	Fabricius	Shivapuri, Sundarijal, Nagarjun	Common	
105	Nemetis chandica		Shivapuri, Nagarjun	Rare	
F	amily: Danaidae				
106	Danaus limniace	Cramer	Shivapuri, Nagarjun, Sundarijal, Kakani	Common	

S.N.	Scientific Name	Authority	Sites	Remarks	
107	Danaus tytia	Gray	Shivapuri, Nagarjun, Sundarijal	Rare	
108	Danaus aglea	Stoll	Shivapuri, Nagarjun, Sundarijal, Kakani	Common	
109	Danaus chryssipus	Linnaeus	Shivapuri, Nagarjun, Sundarijal, Kakani	Common	
110	Danaus genutia		Shivapuri, Nagarjun, Sundarijal, Kakani	Common	
111	Euploea core	Cramer	Shivapuri, Nagarjun, Sundarijal, kakani	Common	
112	Euploea mulciber	Cramer	Shivapuri, Nagarjun, Sundarijal, Kakani	Common	
Fa	mily: Libytheidae				
113	Libythea lepita	Moore	Shivapuri, Sunadijal	Uncommon	
Family: Acreidae					
114	Acrea issaea		Shivapuri, Nagarjun, Sundarijal, Kakani	Common	
Fa	mily: Hesperiidae				
115	Choaspes heximanthes	Rothschild and Jordan	Shivapuri, Nagarjun	Rare	
116	Hasora chromus	Cramer	Sundarijal	Rare	
117	Seseeria dohertyi	Watson	Shivapuri, Nagarjun	Uncommon	
118	Thoressa aina	DeNiceville	Shivapuri, Nagarjun	Rare	
119	Lobocla liliana	Atkinson	Shivapuri, Sundarijal	Rare	
120	Parnara naso bada	Fabricius	Shivapuri, Nagarjun, Sundarijal, Kakani	Common	
121	Parnara guttata	Bremer & Grey	Shivapuri, Sundarijal, Unco Kakani		
122	Celaenorrhinus ratna	Fruhstorfer	Nagarjun	Rare	
123	Caltoris tulsi	DeNiceville	Shivapuri, Sundarijal	Uncommon	
124	Ochlodes brahma	Moore	Nagarjun	Rare	

# ANNEX 5

#### Insects of Shivapuri Nagarjun National Park

S.N.	Scientific Name	Authority	Sites	Remarks
Orde	r: Hemiptera (Bugs)			
1	Durgades nigropictus	Distant, 1912		
2	Nehela sp		Sundarijal	
3	Exitianus sp		Shivapuri	
4	Chiasmus uzeii		Sundarijal and Shivapuri base	
5	Haranga orientalis	Walker, 1851	Sundarijal, Buddhanilkantha	
6	Namasangia garialis	Distant, 1908		
7	Farynala silacea	Thapa, 1989	Nagarjun	
8	Limassolla kumatai	Thapa	Nagarjun forest	
9	Beesonia napiformis		Nagarjun (1,500m) and Sundarijal.	
10	Chionapsis cornigera	Takagi, 1985	Nepal: Kathmandu – Shivapuri	
11	Neoquernaspis howelli	Liu et Tippins, 1988	Sundarijal (1,560m)	
12	Megacoelum pervalidum	Distant, 1909	Sundarijal (Soondarijal)	
13	Gerris nepalensis	Distant, 1910	Sundarijal	
14	Metrocoris nepalensis	Distant, 1910	Nepal Sundarijal	
15	Mollitrichosiphum alni	Ghosh et al., 1970	Nagarjun, Narayansthan	
16	Abidama producta	Walker, 1851	Sundarijal	
17	Haranga orientalis	Walker, 1851	Sundarijal	
18	Farynala extremita	Dworakowska, 1982	Nagarjun forest	
19	Takagioma unita	Thapa, 1989	Nagarjun forest	
20	T. manica	Thapa, 1989	Nagarjun on Grewia sp.	
21	Megacoelum pervalidum		Sundarijal	
22	Cameronaspis adinandrae	Takagi et al., 1988	Nagarjung (1,470m)	
23	C. cornigera	Takagi, 1985	Shivapuri (Siwapuri)	
24	Anthocoris sp.		Shivapuri.	
25	Dalpada melania	Distant, 1908	Nagarjun	

S.N.	Scientific Name	Authority	Sites	Remarks
26	Cicada imperatoria	Westwood	Nagarjun	
27	Chionapsis cornigera	Takagi, 1985	Shivapuri	
	r: Hymenoptera (Wasps, and ants)			
28	Coccygomimus cameronii	Dalla Torre,	Kakani	
	, ,	1901		
29	Amblyjoppa annulitarsis annulitarsis		Kakani	
30	Isandria spiniventris	Heinrich	Kakani	
31	Eccoptosage miniata	Uchida	Kakani	
32	Scolia sp		Sundarijal	
33	Polistes olivaceus	de Geer, 1973	Sundarijal	
34	Polistes tenebricosus sulcatus	Yamane et Yaman	Nagarjun	
35	C. cameronii	Dalla Torre, 1901	Kakani	
36	Stenaoplus ornatitarsis	Cameron	Sundarijal	
Ored	r: Coleoptera (Beetles)			
37	Pristonychus pseudodolens	Morvan, 1978	Nepal: Chisapani	
38	Cicindela decempunctata	Mandl, 1970	Nagarjun (1,400-1,600m)	
39	C. dromicoides	Chaudoir, 1852	Nagarjun (1,400-1,600m)	
40	Metagyrinus arrowi	Régimbart, 1907	Sundarijal	
41	spinosus nepalensis	Ochs, 1929	Sundarijal, Sanku	
42	Ipelates sikkimensis	Portevin, 1905	Nagarjung Pass	
43	Agathidium brahmano	Angelini et de Marzo, 1986	Nagarjun (1,400-2,100m)	Rare
44	Agathidium kathmanduense	Angelini et de Marzo, 1981	Nagarjun (1,400-2,100m)	Rare
45	Prostomis beatae	Schawaller, 1991	Shivapuri (1,800-2,500m).	
46	Epipedocera undulata	Hope, 1837	Nagarjun (1,500-1,700m)	
47	Macrotoma crenata	Fabricius, 1801	Nagarjung (1,500-1,700m)	Rare (1 e.g.). June
48	Chlamys indicus	Jacoby, 1901	Kakani Danda (2,286m).	Rare (1 e.g.). June
49	Merista quadrifasciata	Hope, 1831	Sundarijal	Uncommon
50	Hoplocerambyx spinicornis	Newman, 1842	Nagarjun (1,500-1,700m).	
51	Hoplasoma sexmaculata	Hope, 1831	Shivapuri, Sundarijal	Uncommon
52	M. phalerata	Pallas, 1781	Shivapuri, nagarjun, Sundarijal, Kakani	Uncommon
53	Atheta suspiciosa kathmanduorum	Pace, 1955	Nagarjun (1,900-2,100m)	
54	Schistoglossa biapicalis	Pace, 1955	Nagarjun (1,900 -2,100m).	

S.N.	Scientific Name	Authority	Sites	Remarks
55	Edaphus lineatus	Puthz, 1979	Nepal: Kathmandu - Nagarjung (1,400-1,600m)	
56	E. lineatus	Puthz, 1979	Nepal: Kathmandu - Nagarjung (1,400-1,600m).	
57	Stenaesthetus canaliculatus taurulus	Puthz, 1987	Nagarjun (1,900 -2,000m)	Subspecies described from Nepal
58	Colasposoma semicostatum	Jacoby, 1908	Sundarijal (1450 m)	Rare
59	Hespera krishna	Maulik, 1926	Sundarijal (1450 m)	Rare
60	Oxytelopsis franzi	Coiffait, 1982	Holotype Mulkharka (Mulkarka).	
61	Lobochilus fortepunctatus	Cameron	Budhanilkantha (1,150m)	
62	Quedius decipiens	Cameron, 1944	India (W. Bengal Mulkharka	
63	Amara (B.) sikkimensis	Andrews, 1930	Mulkharka	Less common
64	Cicindela decempunctata subtilesignata	Mandl, 1970	Nagarjun (1,400 -1,600m)	Rare
65	C. dromicoides	Chaudoir, 1852	Nagarjun (1,400 -1,600m)	Less common
66	Metagyrinus arrowi	Régimbart, 1907	Sundarijal	Uncommon
67	Dineutus (Spinosodineutes) spinosus nepalensis	Ochs, 1929	Sundarijal, Sanku	Common.
68	Ipelates sikkimensis	Portevin, 1905	Nagarjung	Uncommon
69	Agathidium brahmano	Angelini et de Marzo, 1986	Nagarjun (1,400 -2,100m)	
70	A. kathmanduense	Angelini et de Marzo, 1981	Nagarjun (1,400 -2,100m)	Holotype from Nepal. Rare
71	Luciola cruciata		Junkiri, Common	
72	Hoplocerambyx spinicornis	Newman, 1842	Nagarjun (1,500-1,700m).	Uncommon
73	Macrotoma crenata	Fabricius, 1801	Nagarjung (1,500-1,700m).	Rare
74	Chlamys indicus	Jacoby, 1901	Kakani Danda (2,286m).	Rare
75	Merista quadrifasciata	Hope, 1831	Kakani	Uncommon
76	Dicladispa armigera	Oliver, 1808		Common / Common Name: Rice Hispa (Kande Khabate)
77	Gonocephalum civicum	Kaszab, 1952	Mulkharka and Chisapani (2,000m)	

S.N.	Scientific Name	Authority	Sites	Remarks
78	Hexahopalus	Allard, 1896	Mulkharka, Chisapani	Uncommon
	entomogonoides		(2,000m)	
79	Laena franziana	Kaszab, 1973	Sundarijal near Mulkharka (2,000-2,200m)	Uncommon
80	L. luprops	Kaszab, 1973	Mulkharka	Uncommon.
81	Melanotus nepalensis	Ohira et Becker, 1974	Sundarijal	Uncommon
79	Prostomis beatae	Schawaller, 1991	Shivapuri (Sheopuri: 1,800-2,500m)	Uncommon
80	Gonocephalum bilineatum	Walker, 1858	Sundarijal near Mulkharka	Common.
81	G. civicum	Kaszab, 1952	Mulkharka and Chisapani (2,000m)	Uncommon
82	G. nepalicum	Kaszab, 1973	Holotype from Nepal : Mulkharka and Chisapani	Uncommon
83	Eupatorus hardwicki	Hope, 1831	Nagarjun (1,500m)	Uncommon
84	Xylotrupes gideon	Linn., 1767	Nagarjun; Makawanpur	Less common
85	Gonocephalum bilineatum	Walker, 1858	Sundarijal near Mulkharka	Common
86	G. nepalicum	Kaszab, 1973	Mulkharka and Chisapani	Common
Orde	r : Diptera (Flies)			
87	Helophilus aeneus	Brunetti, 1907	Sundarijal	
88	Milesia balteata	Kertesz, 1901	Sundarijal	
89	Betasyrphus albipilus	Coe, 1965	Sundarijal	Less common
90	Drosophila immiigrans	Sturtevant, 1921	Kakani	
91	Calliphora vicina	Robineau- Desvoidy, 1830	Nagarjun (2,096m)	Less common.
92	Hemipyrellia ligurriens	Wiedemann, 1830	Shivapuri (1,500- 2,000m)	Uncommon
93	Lucilia cupria	Wiedemann, 1830	Nagarjun (1,460-2,150m)	Uncommon
94	L. shenyangensis	Fan, 1965	Nagarjun	Common
95	Chrysomya megacephala	Fabricius, 1794	Shivapuri (1,800-2,300m)	Common
96	Chrysomya pinguis	Walker, 1858	Shivapuri (1,600-1,700m)	More common
97	C. thanomthini	Kurahashi, 1977	Shivapuri (1,800 -2,300m)	Uncommon
98	Stomoxys calcitrans	Linnaeus, 1758	Shivapuri (1,900m)	Less
99	Sarcophaga albiceps	Meigen, 1826	Sundarijal, Shivapuri	Common
100	S. cruentata	Meigen, 1826	Sundarijal, Nagarjun, Shivapuri	Common
101	S. doleschalii	Johnston et Tiges, 1921	Sundarijal, Nagarjun, Shivapuri	Common

S.N.	Scientific Name	Authority	Sites	Remarks
Orde	r: Thysanoptera (Thrips)			
102	Dendrothrips shimae	Kudo, 1989	Shivapuri 1700 m	
Orde	r : Odonata (Dragonflies)			
103	Anax guttatus	Burmeister, 1839	Nagarjun (1500- 1700 m)	
104	Gynacantha incisura	1935	Nagarjun 1500-1700 m	Uncommon
105	Anotogaster nipalensis	Selys, 1850	Nagarjun-1500-1700 m	Uncommon
106	Anisogomphus bivittatus	Selys, 1854	Sundarijal, Nagarjun (1500-1700 m)	
107	Lamelligomphus biforceps	Selys, 1878	Nagarjun1500-1700 m	Uncommon
108	Ictinus rapax	Rambur, 1842	Nagarjun 1500-1700 m	
Fami	ly: Libellulidae			
109	Brachydiplax sobina	Rambur, 1842	Nagarjun 1500 m	less common
110	Palpopleura sexmaculata	Fabricus, 1857	Nagarjun	Uncommon
111	Orthretum glaucum		Nagarjun	Uncommon
112	Orthretum japonicum	MacLachlan 1894	Nagarjun	less common
113	Orthretum luzonicum	Brauer, 1868	Kakani	
114	O. pruinosum	Rambur, 1848	Nagarjun	Less common
115	O. sabina	Drury, 1770	Nagarjun	Less common
116	Potamarcha obscura	Rambur, 1848	Nagarjun 1350 m	less common
117	Pantala flavascens	Fabricius, 1798	Nagarjun	Uncommon
118	Tramea basilaris	Kirby, 1889	Nagarjun (1500-1700 m)	Uncommon
Sub (	Order: Anisozygoptera			
119	Epiophlebia laidlawii	Tillvard, 1921	Shivapuri	
Sub (	Order: Zygoptera			
120	Caliphaea confuse	Selys, 1859	Shivapuri	Less Common
121	Rhinocypha trifasciata	Selys, 1853	Nagarjun	Less
Fami	lly : Coenogridae			
122	Ceriagrion azureum	Selys, 1891	Nagarjun 1500-1700 m	Less

### Dicot flora of Shivapuri Nagarjun National Park

SN	Scientific name	Nepali name	Habit	Elevation	IUCN	CITES	GoN	Endemism
Acai	nthaceae	<u>'</u>	•	<u>'</u>				
1	Adhatoda vasica Nees	Asuro, Kalo bhasak	Shrub	1300- 1500				
2	Asystasia macrocarpa Nees		Shrub	2300				
3	Barleria cristata L.	Bhende kuro	Shrub	1300				
4	Dicliptera bupleuroides Nees		Herb	1700				
5	Eranthemum pulchellum Andrews.	Nil gathe	Straggling shrub	1700				
6	Hypoestes triflora (Forsk.) Roemer & Schultes	Sim kuro	Herb	1300				
7	Justicia procumbens L. var. simplex (D. Don) Yamazaki		Herb	1300- 1800				
8	Lepidagathis incurva D. Don		Herb	1400				
9	Peristrophe speciosa Nees		Straggling herb	1700				
10	Rungia parviflora Nees		Herb	1500				
11	Strobilanthes atropurpureus Nees		Straggling herb	1500- 2400				
12	Thunbergia coccinea Wall.	Singarne lahara	Climber	1800- 2000				
13	Thunbergia fragrans Roxb.		Climber	1300				
Acer	aceae				•	•	•	
14	Acer oblongum Wall. ex DC.	Firfire	Tree	1300- 1500				
Aizo	aceae							
15	Mollugo pentaphylla L.		Herb	1400				
Alan	igiaceae							
16	Alangium chinense (Lour.) Harms		Tree	1500				
Ama	ranthaceae							
17	Achyranthes bidentata Blume		Herb	1300				
18	Alternanthera sessilis (L.) DC.	Bhiringi jhar	Herb	1300				

SN	Scientific name	Nepali name	Habit	Elevation	IUCN	CITES	GoN	Endemism
19	Amaranthus spinosus L.	Ban lude	Herb	1300				
20	Amaranthus viridis L.		Herb	1300				
21	Cyathula tomentosa (Roth.) Moquin		Straggling herb or shurb	1300				
Ana	cardiaceae							
22	Choerospondias axillaris (Roxb.) B. L. Burtt & A. W. Hill	Lapsi	Tree	1400- 1800				
23	Dobinea vulgaris BuchHam. ex D. Don		Shrub	1700				
24	Rhus javanica L.	Dudhe bhalayo, Bhaki amilo	Shrub or tree	1800				
25	Rhus parviflora Roxb.	Sati bayar	Shrub	1500				
26	Rhus succedanea L.	Rani bhalayo	Tree	2400				
27	Rhus wallichii Hook. f.	Thulo bhalayo	Tree	1500				
Apo	cynaceae							
28	Nerium oleander L.	Barhamase	Shrub	1400				
29	Thevetia peruviana (Pers.) K. Schum.		Tree	1400				
30	Trachelospermum lucidum (D. Don) K. Shum		Climbing shrub	1800				
31	Vallaris solanacea (Roth.) O. Kuntze		Twinning shrub	1300				
Aqui	ifoliaceae							
32	Ilex dipyrena Wall.	Seto khasru	Tree	2300				
33	Ilex doniana DC.	Punwale	Tree	1300				
34	Ilex umbellulata (Wall.) Loesener		Tree	1500				
Aral	iaceae					•		
35	Acanthopanax cissifolium (Griff.) Harm.		Climber	2500				
36	Brassaiopsis hainla (Ham.) Seems		Tree	2000				
37	Hedera nepalensis K. Koch.		Climber	1400- 2400				
38	Macropanax dispermus (Bl.) O. Kuntze		Tree	2000				

SN	Scientific name	Nepali name	Habit	Elevation	IUCN	CITES	GoN	Endemism
39	Panax pseudo-ginseng Wall.		Herb	2700				
40	Schefflera impressa (C.B. Clarke) Harms		Tree	2000				
Aris	tolochiaceae				•		•	
41	Aristolochia griffithii Hook. f. & Thoms. ex Ducharten	Hans phul	Climber	2600				
Ascl	epiadaceae			·				
42	Asclepias curassavica L.		Herb	1300				
43	Ceropegia longifolia Wall.		Climber	1600				
44	Ceropegia pubescens Wall.	Mirke laharo	Climber	2000				
45	Cryptolepis buchannani Roem. ex Sch.		Climbing shrub	1300				
46	Cynanchum glaucum Wall.		Herb	1300				
47	Cynanchum vincetoxicum Pers.		Herb	1900				
48	Hoya lanceolata Wall. ex D. Don		Epiphytic herb	1500				
49	Hoya longifolia Wall. ex Wight		Epiphytic shrub	1500				
50	Tylophora hirsuta (Wall.) Wight		Climber	1300- 1500				
51	Tylophora tenerrima Wight		Climber	2350				
Bego	oniaceae	'	'	'	<u>'</u>	•		
52	Begonia dioica BuchHam. D. Don		Herb	2200				
53	Begonia hatacoa BuchHam. ex. D. Don		Herb	2000				
54	Begonia picta Sm.	Magar kanche	Herb	1400				
55	Begonia rubella BuchHam. ex. D. Don	Magar kanche	Herb	2000				
56	Begonia scutata Wall. ex. DC.		Herb	1600				
57	Begonia sikkimensis A. DC.		Herb	2000				
Berk	periaceae							
58	Mahonia napaulensis DC.	Jamane mandro	Shrub or small tree	1600				
59	Berberis aristata DC.	Chutro	Shrub	2400				
60	Berberis asiatica Roxb. ex DC.	Chutro	Shrub	1800				
61	Berberis chitria BuchHam. ex Lindl.	Chutro	Shrub	2500				
62	Berberis wallichiana DC.	Chutro	Shrub	2500				Endemic to Nepal
63	Mahonia acanthifolia G. Don	Jamane mandro	Shrub or small tree	1600				

SN	Scientific name	Nepali name	Habit	Elevation	IUCN	CITES	GoN	Endemism
Betu	laceae							
64	Alnus nepalensis D. Don	Utis	Tree	1500				
65	Betula alnoides BuchHam. ex D. Don	Saur	Tree	1800				
Bora	iginaceae							
66	Bothriospermum tenellum Fish. & May.		Herb	1400				
67	Cynoglossum lanceolatum Forsk.	Kuro	Herb	1500				
68	Cynoglossum zeylanicum Thunb. ex Lehm.		Herb	1500				
69	Ehretia acuminata R. Br.	Seto lodho	Tree	1400				
70	Ehretia macrophyla Wall. ex Roxb.	Thulo lodho	Tree	1600				
71	Trigonotis macrocarpa (Wall.) Benth. ex C. B. Clarke		Herb	1600				
Buxa	aceae							
72	Sarcococca coriacea (Hook.) Sweet	Fitti fiya	Shrub	1300- 2500				
73	Sarcococca hookeriana Baillon	Khursani pat	Shrub	2100				
Calli	trichaceae	1	1	'	'	<u>'</u>		1
74	Callitriche stagnalis Scop.		Aquatic herb	2500				
Cam	panulaceae							
75	Campanula argyrotricha Wall. ex DC.		Herb	1400				
76	Campanula colorata Wall.	Nepali bikh	Herb	1500- 2100				
77	Campanula sylvatica Wall.		Herb	1700				
78	Codonopsis inflata Hook. f. & Thoms.		Herb	2200				
79	Codonopsis purpurea Wall.		Herb	2200				
80	Lobelia chinensis Lour.		Herb	1800				
81	Lobelia heyneana Roem. & Schultes		Herb	1400				
82	Lobelia pyramidalis Wall.	Eklebir	Herb	1800- 2700				
83	Peracarpa carnosa (Wall.) Hook. f. & Thoms.		Herb	2200				
84	Pratia nummuraria (Lam.) A. Br. & Aschersen	Nilo ghodtapre	Herb	1500- 2300				

SN	Scientific name	Nepali name	Habit	Elevation	IUCN	CITES	GoN	Endemism
85	Wahlenbergia gracilis DC.		Herb	1400				
Canı	nabiaceae	'	1	<u>'</u>	'	'		
86	Cannabis sativa L.	Bhang, Ganja	Herb	1400				
Capı	paraceae	•			'	•		
87	Crataeva narvala BuchHam.	Siplikan	Tree	1500				
Capı	paridaceae							
88	Gynodropsis pentaphylla DC.		Herb	1500				
Capi	rifoliaceae							
89	Leycesteria formosa Wall.	Patpate	Shrub	2300				
90	Lonicera angustifolia Wall. ex DC.		Shrub	2700				
91	Lonicera ligustrina Wall.	Masinu kanike	Shrub	1600				
92	Lonicera macrantha (D. Don) Spreng.	Ban juhi	Shrub	2700				
93	Sambucus adnata Wall. ex DC.		Shrub	1400				
94	Sambucus hookeri Rehder	Kanike ful	Shrub or tree	1400				
95	Viburnum cylindricum Buch Ham. ex D. Don	Ghode khari	Shrub or tree	1500- 2100				
96	Viburnum erubescens Wall. ex DC.	Ganamane	Shrub or tree	1500- 2300				
97	Viburnum mullaha BuchHam. ex D. Don	Maulo, Kapase	Shrub	1800				
98	Viburnum punctatum Buch Ham. ex D. Don		Treee	1500				
Cary	ophyllaceae							
99	Cerastium grandiflorum (BuchHam. ex D. Don) Edgew. & Hook.		Herb	1500				
100	Cerastium holosteoides Fries		Herb	1700				
101	Drymaria cordata (L.) Willd. ex Schult.		Herb	1700				
102	Lepyrodiclis glandulosa (Benth. ex G. Don) H.Ohba		Herb	1400				
103	Sagina saginoides (L.) Karsten		Herb	2000				
104	Stellaria himalayensis Majumdar		Herb	1400				
105	Stellaria monosperma Buch Ham. ex D. Don		Herb	2400				
106	Stellaria patens D. Don		Herb	1450- 2450				

SN	Scientific name	Nepali name	Habit	Elevation	IUCN	CITES	GoN	Endemism
107	Stellaria uliginosa Murray		Herb	1400				
108	Stellaria vestita Kurtz		Herb	1500				
Casu	arinaceae	1	I	'				ı
109	Casuarina stricta (Dryand) Ait.		Tree	1500				
Cela	straceae	•			'			
110	Euonymus echinatus Wall.		Climbing	1900-				
			epiphyte	2600				
111	Euonymus grandiflorus Wall.	Sano jure	Shrub or	1600				
		mayal	tree					
112	Euonymus hamiltonianus Wall.	Ban chitu	Tree	1500				
113	Euonymus pendulus Wall.		Shrub or tree	1600				
114	Euonymus tingens Wall.	Sim	Shrub or	1800				
		mayu	tree					
115	Euonymus vagans Wall.		Epiphytic shrub	1600				
116	Maytenus rufa (Wall.) Hara		Shrub or tree	1600				
Cher	10podiaceae		1	'				'
117	Chenopodium ambrosioides L.	Rato latte	Herb	1300				
Com	bretaceae							
118	Combretum chinense Roxb.		Shrub	1500				
Com	positae	<u>'</u>	1	'	'	'		'
119	Adenocaulon himalaicum Edgew.		Herb	2500				
120	Adenostemma lavenia (L.) O.	Rato	Herb	1300-				
	Kuntze	danthe ghans		1500				
121	Ageratina adenophora		Herb	1600-				
	(Spreng.) R.M. King & H. Rob.			2000				
122	Ageratum conyzoides L.	Ganamane ghans	Herb	1500				
123	Ainsliaea latifolia (D. Don)	Shahadeva	Herb	1700-				
	Schultes	shahadevi		2100				
124	Anaphalis adnata DC.		Herb	1800				
125	Anaphalis busua (Ham.) HandMazz.		Herb	1800				
126	Anaphalis contorta (D. Don) Hook. f.		Herb	1500				
127	Anaphalis margaritacea (L.) Benth. & Hook. f.		Herb	2100				
128	Anaphalis triplinervis (Sims.) C. B. Clarke		Herb	1800- 2700				

SN	Scientific name	Nepali name	Habit	Elevation	IUCN	CITES	GoN	Endemism
129	Artemisia dubia Wall. ex DC.	Tite pati	Herb	1500				
130	Artemisia japonica Thunb.	Tite pati	Herb	1800				
131	Aster tricephalus C. B. Clarke		Herb	1700				
132	Bidens bipinnata L.		Herb	1500				
133	Bidens biternata (Lour.) Merr. & Sheriff		Herb	1800				
134	Blumea aromatica DC.		Herb	1500				
135	Blumea balsamifera DC.		Herb	1400				
136	Blumea hieracifolia (D. Don) DC.		Herb	1600				
137	Blumea lacera (Burm. f.) DC.		Herb	1700				
138	Blumea mollis Merrill		Herb	1500				
139	Blumea riparia (Bl.) DC.		Herb	1500				
140	Caesalia axillaris Roxb.		Herb	1400				
141	Carpesium arbotanoides L.		Herb	1500				
142	Carpesium nepalense Less.		Herb	2100				
143	Centipeda minima (L.) A. Br. & Asch.		Herb	1500				
144	Cirsium verutum (D. Don) Spreng.		Thistle	1300- 1500				
145	Cirsium wallichii DC.	Thakal	Thistle	1500				
146	Conyza japonica (Thunb.) Less.		Herb	1300				
147	Conyza stricta Willd.		Herb	1300- 1500				
148	Cotula anthemoides L.		Herb	1600				
149	Crassocephalum crepidiodes (Benth.) S. Moore		Herb	2200				
150	Dichrocephala integrifolia (L. f.) O. Kuntze		Herb	1600				
151	Eclipta prostrata L.		Herb	1600				
152	Elephanthopus scaber L.		Herb	1500				
153	Emilia sonchifolia (L.) DC.		Herb	1500				
154	Erechtites valerianaefolia DC.		Herb	1400				
155	Erigeron alpines L.		Herb	2000				
156	Erigeron bellidiodes (D. Don) Benth.		Herb	1700				
157	Erigeron floribundus (Kunth) Sch.Bip.		Herb	1300				
158	Galinsoga ciliata (Raf.) Blake		Herb	1800				
159	Galinsoga parviflora Cav.	Chitlange ghans	Herb	2700				

SN	Scientific name	Nepali name	Habit	Elevation	IUCN	CITES	GoN	Endemism
160	Gerbera maxima (D. Don) Beauv.		Herb	2100				
161	Gnaphalium hypoleucum DC.		Herb	1400				
162	Gnaphalium luteo-album L.	Kairo jhar	Herb	1400				
163	Grangea maderspatana (L.) Poir.		Herb	1500				
164	Guizotia abyssinica Cass.		Herb	1500				
165	Gynura cusimbua (D. Don) S. Moore		Herb	2000				
166	Inula cappa DC.		Shrub	1500- 1800				
167	<i>Inula rubricaulis</i> Benth. ex C. B. Clarke		Shrub	1800				
168	Ixeris gracilis (DC.) Stebbins		Herb	1400				
169	Ixeris polycephala Cass.		Herb	1450				
170	Ixeris sagittarioides (C. B. Clarke) Stebbins		Herb	2800				
171	Lactuca macrorhiza Hook. f.		Herb	2700				
172	Laggera alata (D. Don) Schulz Bip. ex Oliver		Herb	1400				
173	Leucomeris spectabilis D. Don		Herb	1700				
174	Myriactis nepanesis Less.		Herb	1500- 2400				
175	Picris hieracioides L.		Herb	2100				
176	Rhynchospermum verticillatum Reinw. ex Blume		Herb	1600				
177	Saussurea deltoids (DC.) C. B. Clarke		Herb	2700				
178	Senecio chrysanthemoides DC.		Herb	2300				
179	Senecio densiflorus Wall. ex DC.		Herb	2000				
180	Senecio nudicaulis BuchHam. ex D. Don		Herb	1700				
181	Senecio triligulatus Buch Ham. ex D. Don		Herb	1700				
182	Senecio wallichii DC.		Herb	1700				
183	Siegesbeckia orientalis L.		Herb	1400				
184	Sonchus arvensis L.		Herb	1500				
185	Sonchus olearaceus L.		Herb	1500				
186	Spillanthus acmella (L.) Murr.		Herb	1300- 2100				

SN	Scientific name	Nepali name	Habit	Elevation	IUCN	CITES	GoN	Endemism
187	Spillanthus pseudo-acmella (L.) Murr.		Herb	1500				
188	Taraxacum officinale Weber	Tuki phul	Herb	2000				
189	Tragopogon gracile D. Don		Herb	16000				
190	Tridax procumbens L.		Herb	1300				
191	Vernonica cinerea (L.) Less		Herb	1600				
192	Vernonica extensa (Wall.) DC.		Tree	1800				
193	Vernonica volkmeriaefolia DC.		Tree	2000				
194	Vicoa indica (L.) DC.		Herb	1500				
195	Wedelia bifora (L.) DC.		Herb	1800				
196	Wedelia calendulacea Less		Herb	1600				
197	Xanthium strumarium L.		Herb	1600				
198	Youngia japonica (L.) DC.		Herb	1400				
Conv	volvulaceae	1	1	'	<u>'</u>	'		'
199	Ipomea purpurea (L.) Roth.		Climber	1300				
200	Ipomea quamoclit L.		Climber	1300				
201	Porana grandiflora Wall.		Climber	2400				
202	Porana racemosa Roxb.		Creeping herb	1400				
Cori	ariaceae	1	'	'	<u>'</u>			•
203	Coriaria nepalensis Wall.	Machhino	Shrub	1500				
Corr	naceae							
204	Cornus oblonga Wall.		Tree	1500				
205	Toricellia tiliaefolia DC.		Tree	1500				
Cory	vlaceae							
206	Carinus viminea Wall.	Khari	Tree	2000				
207	Corylus ferox Wall.		Tree	1700				
Cras	sualaceae							
208	Kalanchoe integra (Medik.) Kuntze		Succulent herb	1300				
Cruc	ciferae							
209	Capsella bursa-pastoris (L.) Medikus		Herb	2150				
210	Cardamine scutata Thunb.		Herb	1600				
211	Nasturtium officinale R. Br. ex Aiton		Herb	2000				
212	Rorippa dubia (Persoon) Hara	Tori ghans	Herb	2000				
Cuci	urbitaceae					1		
213	Bryonopsis laciniosa (L.) Naud.	Shivalingi	Herb	1500				

SN	Scientific name	Nepali name	Habit	Elevation	IUCN	CITES	GoN	Endemism
214	Herpetospermum pedunculosum (Ser.) C. B. Clarke		Herb	2200				
215	Melothria heterophylla (Lour.) Cogn.	Bankakri	Climbing herb	2100				
216	Trichosanthes wallichiana (Ser.) Wight	Banpharsi, Indraini ko lahara	Climbing herb	2200				
Cusc	cutaceae							
217	Cuscuta reflexa Pl.		Parasitic twinning herb	2300				
Dapl	hniphyllaceae							
218	Daphniphyllum himalayense MuellArg.	Rakchan	Tree	1900				
Dips	acaceae							
219	Dipsacus mitis D. Don	Mula pat	Herb	2700				
Dros	eraceae							
220	Drosera peltata Sm.	Pamga	Herb	1500				
Elae	agnaceae			_				
221	Elaeagnus conferta Roxb.	Madilo	Shrub	1900				
Elae	ocarpaceae			_				
222	Elaeocarpus serratus L.	Rudrakshya	Tree	1500				
223	Sloanea tomentosa (Benth.) Rehd. & Wils.		Tree	1700				
Erica	aceae							
224	Gaultheria fragrantissima Wall.	Dhasingare, Padkine	Shrub	1500- 2100				
225	Lyonia ovalifolia (Wall.) Drude	Angeri	Tree	1400- 2000				
226	Pieris formosa (Wall.) D. Don	Gineri	Tree	1700				
227	Rhododendron arboreum Sm.	Lali gurans	Tree	1700- 2800				
Eupl	horbiaceae							
228	Arachne cordifolia (Decne.) Hurusawa		Shrub	1600				
229	Chamaesyce hirta (L.) Mill.	Rato lahare ghans	Prostrate herb	1600				
230	Chamaesyce prostrata (Aiton.) Small.	Kanike ghans	Prostrate herb	1700				
231	Euphorbia heterophylla L.		Herb	1600				
232	Euphorbia royleana Boiss.		Shrub	1600				

SN	Scientific name	Nepali name	Habit	Elevation	IUCN	CITES	GoN	Endemism
233	Glochidion velutinum Wight.		Tree	1300				
234	Jatropha curcas L.	Sajiwan	Shrub	1400				
235	Mallotus nepalensis Muell. Arg.		Tree	1600				
236	Mallotus philippinensis (Lam.) MuelllArg.	Sindure	Shrub or tree	1400				
237	Mercurialis leiocarpa Sieb. & Zucc.		Herb	1600				
238	Phyllanthus clarkei Hook. f.		Shrub	2100				
239	Phyllanthus emblica L.	Amala	Tree	1500				
240	Phyllanthus niuri L.	Amala	Herb or shrub	1600				
241	Phyllanthus parviflorus Buch Ham. ex D. Don	Khareto	Shrub	1900				
242	Ricinus communis L.	Ander	Shrub or tree	1600				
243	Sapium insigne (Royle) Benth. ex Hook. f.	Khirro	Tree	1400				
244	Securinega virosa (Roxb. ex Willd.) Baill.	Sano nundhiki	Shrub or tree	1800				
Faga	ceae							
245	Castanopsis indica (Roxb.) A. DC.	Dhale katus	Tree	1700				
246	Castanopsis tribuloides (Sm.) A. DC.	Musure katus	Tree	1300				
247	Lithocarpus spicata (Sm.) Rehd.	Arkhaule	Tree	2000				
248	Quercus glauca Thunb.	Phalat	Tree	1900				
249	Quercus incana Roxb.	Tikhe banjh	Tree	1900				
250	Quercus lamellosa Sm.	Banjh	Tree	2100				
251	Quercus lanuginosa D. Don	Banjh	Tree	2000				
252	Quercus lineata Bl.		Tree	1800				
253	Quercus semecarpifolia Sm.	Khasru	Tree	2500				
Flace	ourtiaceae			_				
254	Xylosma controversum Clos	Dhade kanda	Tree	1300- 1800				
Fum	ariaceae							
255	Corydalis chaerophlla DC.	Okhre ghans	Herb	2400				
256	Corydalis longipes DC.		Herb	2300				
257	Dicentra scandens (D. Don) Walp.	Bichkane	Trailing herb	2400				

SN	Scientific name	Nepali name	Habit	Elevation	IUCN	CITES	GoN	Endemism
258	Fumaria vaillantii Loisel.	Dhukure	Herb	2150				
Gent	ianaceae	,			'		'	
259	Cotylanthera paucisquama C.B. Clarke		Herb	1800				
260	Gentiana capitata BuchHam. ex D. Don	Hans phul	Herb	2100- 2700				
261	Gentiana pedicellata (D. Don) Wall. ex Griseb		Herb	1700				
262	Swertia angustifolia Buch Ham. ex D. Don	Chiraito	Herb	1700				
263	Swertia chirayita (Roxb.) Karsten	Chiraito	Herb	1700				
264	Swertia dilatata C. B. Clarke	Chiraito	Herb	2000				
265	Swertia nervosa (D. Don) C. B. Clarke	Chiraito	Herb	2600				
266	Tripterospermum volubile (D. Don) Hara		Climbingherb	2100				
Gera	iniaceae				•			
267	Geranium nepalense Sweet		Herb	1500- 2300				
Gesn	eriaceae							
268	Aeschynanthus parviflorus (D. Don) Spreng.		Epiphytic sub-shrub	1600				
269	Chirita urticaefolia Buch Ham. ex D. Don	Ankhle ghans	Herb	1500- 2000				
270	Coralloidiscus lanuginosus (DC.) Burt.		Herb	1600				
271	Didymocarpus cinereus D. Don		Herb	1500				
272	Didymocarpus oblongus Wall. ex D. Don		Herb	2300				
273	Didymocarpus pedicellatus R. Br.		Herb	1900				
274	Didymocarpus villosus D. Don		Herb	2200				
275	Lysionotus serrata D. Don		Epiphytic herb	1300				
276	Platystemma violoides Wall.		Herb	2200				
277	Rhynchoglossum obliquum Blume		Herb	1400- 1700				
Gros	sulariaceae							
278	Ribes acuminatum Wall. ex G. Don	Tanfu	Shrub	2600				
Hipp	ocastanaceae	. '						

SN	Scientific name	Nepali name	Habit	Elevation	IUCN	CITES	GoN	Endemism
279	Aesculus indica Colebr. ex Cambess.) Hook.	Naru, Lekh pangro, Bankhor	Tree	1300				
-	rangeaceae	I	I	T	1	1	ſ	
280	Deutzia staminea R. Br. ex Wall.		Shrub	1500				
281	Dichroa febrituga Lour.	Ganaune pat	Shrub	1500- 1900				
282	Hydrangea anomala D. Don	Bauni kath	Climber	1800				
283	Hydrangea heteromalla D. Don	Phusre kath	Shrub or tree	2700				
284	Hydrangia aspera D. Don	Hansaraj, Firfire ghans	Shrub	1700				
Нур	ericaceae							
285	Hypericum elodeoides Choisy		Herb	1600				
286	Hypericum japonicum Thunb.		Shrub	1500 -2100				
287	Norysca cordifolia (Choisy) Blume		Shrub	1600				
288	Norysca hookeriana (Wight & Arnott) Wight		Shrub	2700				
289	Norysca urale (BuchHam. ex D. Don) K. Koch		Shrub	2000				
Jugla	andaceae						•	
290	Englehardtia spicata Blume	Mauwa	Tree	1400				
291	Juglans regia L.	Okhar	Tree	1500	NT		P	
Labi	atae	,			'		'	
292	Ajuga lobata D. Don		Creeping herb	2100				
293	Ajuga macrosperma Wall. ex Benth.	Ghole ghans	Prostrate herb	1500				
294	Anisomeles indica O. Kuntze	Rato charpate	Herb	1500				
295	Clinopodium longicaule Benth.	Pipermint	Slender herb	1400- 2300				
296	Clinopodium umbrosum (M. B.) C. Koch		Prostrateherb	1300- 2000				
297	Colebrookea oppositifolia Sm.	Dhusure	Shrub	1300- 1400				
298	Coleus forskholii (Willd.) Briq.		Herb	1500				

SN	Scientific name	Nepali name	Habit	Elevation	IUCN	CITES	GoN	Endemism
299	Colquhounia coccinea Willd.	Sano	Shrub	1700-				
		tushare		2200				
300	Craniotome versicolor Reichb.	Batuli	Herb	1400-				
		silam		2400				
301	Dysophylla auricularia (L.) Blume		Slender herb	1400				
302	Elsholtzia blanda (Benth.)	Ban silam	Herb	1500-				
	Benth.			2100				
303	Elsholtzia flava Benth.	Ban silam	Shrub	2400				
304	Elsholtzia pilosa (Benth.) Benth.		Herb	2300				
305	Elsholtzia stachyodes (Link) Raizada & H.O. Saxena	Ban silam	Herb	1500				
306	Elsholtzia strobilifera (Benth.) Benth.		Herb	2000				
307	Geniosporum coloratum (D. Don) O. Kuntze		Herb	1600				
308	Lamium amplexicaule L.		Herb	2200				
309	Leucas cephalotes (Roth.) Spreng.		Herb	1400				
310	Leucas ciliata Benth.	Drona puspa	Herb	2200				
311	Leucas mollissima Wall. ex Benth.		Straggling herb	1600				
312	Leucosceptrum canum Sm.	Bhusure	Tree	1800- 2300				
313	Melissa flava Benth.		Herb	1500				
314	Micromeria biflora Benth.		Herb	1500-				
				1800				
315	Mosla dianthera (BuchHam.) Maxim.		Herb	1300- 2100				
316	Notochaete hamosa Benth.		Herb	2200				
317	Ocimum basilicum L.	Babari phul	Herb	1500				
318	Orthosiphon incurvus Benth.		Herb	1400				
319	Perilla frutescens (L.) Brit.	Silam	Herb	1300				
320	Plectranthus mollis (Ait.) Spreng.		Herb	1400				
321	Pogostemon amaranthoides Benth.		Herb	2200				
322	Pogostemon glaber Benth.	Rudilo	Herb or shrub	1500- 2100				
323	Prunella vulgaris L.		Herb	2400				

SN	Scientific name	Nepali name	Habit	Elevation	IUCN	CITES	GoN	Endemism
324	Rabdosia coesta (BuchHam.) Kudo		Herb	1500				
325	Rabdosia lophanthoides (BuchHam. ex D. Don) Hara	Masinu charpate	Herb	1500				
326	Rabdosia lophanthoides (BuchHam. ex D. Don) Hara var. gerardiana (Benth.) Hara	Seto silam	Herb	1600				
327	Rabdosia scrophularioides Wall.		Herb	2400				
328	Rabdosia ternifolia (D. Don) Hara		Shrub	1800				
329	Salvia coccinea L.		Herb	1300				
330	Scutellaria barbata D. Don		Herb	1400				
331	Scutellaria discolor Colebr.	Nilo butte ghans	Herb	1500- 2000				
332	Scutellaria quadrifarium BuchHam. ex D. Don	Kalo rudilo	Herb	1500				
333	Scutellaria repens BuchHam. ex D. Don		Herb	1500				
334	Scutellaria scandens D. Don		Under shurb	1800				
Lard	lizabalaceae	1	l					
335	Holboellia latifolia Wall.	Guphala	Climber	1400				
Lauı	raceae				•	•		
336	Actinodaphne reticulata Meisn.		Tree	2500				
337	Cinnamomum camphora (L.) Sieb.	Kapur	Cultivated but naturalised Tree	2100				
338	Cinnamomum caudatum Nees		Tree	1600				
339	Cinnamomum glanduliferum (Wall.) Meisn		Tree	1400				
340	Cinnamomum tamala (Buch Ham.) Nees & Eberm.		Tree	1500				
341	Dodecadenia grandiflora Nees		Tree	2600				
342	Lindera nacusua (D. Don) Merrill		Tree	1500- 2100				
343	Lindera neesiana (Nees) Kurtz	Siltimur	Tree	1800				
344	Lindera pulcherrima (Nees) Benth. ex Hook. f.	Phusre	Tree	2600				
345	Litsea cubeba (Lour.) Pers.		Tree	1500				
346	Litsea doshia (BuchHam. ex D. Don) Kosterm.	Paheli	Tree	1500				

SN	Scientific name	Nepali name	Habit	Elevation	IUCN	CITES	GoN	Endemism
347	Litsea lancifolia (Roxb. ex		Tree	1300-				
	Nees) Hook.f.			2500				
348	Litsea sericea (Wall. Ex Nees) Hook. f.	Paheli	Tree	2200				
349	Machilus duthiei King		Tree	2100				
350	Machilus gamblei King ex	Kathe	Tree	1300-				
	Hook. f.	kaulo		1800				
351	Machilus gammieana King		Tree	2100				
352	Neolitsea cuipala (D. Don) Kosterm.		Tree	1300				
353	Neolitsea umbrosa (Nees) Gamble		Tree	1400				
354	Persea odoratissima (Nees) Kosterm.	Gobre kaulo, Kaulo	Tree	1500				
355	Persea pallida (Nees) Oliv.		Tree	1600				
356	Phoebe lanceolata (Nees) Nees		Tree	1600				
357	Phoebe paniculata (Nees) Nees		Tree	1300				
Legu	ıminosae							
358	Albizia mollis Boiv.	Siris	Tree	1500				
359	Amphicarpaea bracteata (L.) Fernald	Tanki	Twining herb	2000				
360	Apios carnea (Wall.) Benth. ex Baker		Climber	2000				
361	Astragalus khasianus Benth. ex Bunge		Shrub	2200				
362	Astragalus stipulatus Don ex Sims.		Herb	2400				
363	Atylosis mollis Benth.		Twining herb	1600				
364	Atylosis volubilis (Blanco) Gamble		Twining herb	1600				
365	Bauhinia retusa Roxb.		Tree	1500				
366	Bauhinia variegata L.	Koiralo	Tree	1500				
367	Butea monosperma (Lamark.) Taub.		Tree	1300				
368	Caesalpinia decapetala (Roth.) Alston	Arilo kanda	Shrub or climber	2000				
369	Cassia fistula L.	Rajbrikshy, Amaltas	Tree	1400				
370	Cassia floribunda Cav.		Shrub	1700				
371	Cassia mimosoides L.	Amala jhar	Shrub	1800				

SN	Scientific name	Nepali name	Habit	Elevation	IUCN	CITES	GoN	Endemism
372	Cassia occidentalis L.	Powar	Shrub	1400				
373	Cassia tora L.	Chakra mandi, Tapre	Shrub	1400				
374	Cochlianthus gracilis Benth.	Khosre laharo	Twining herb	2300				
375	Codariocalyx motorium (Houtt.) Ohashi		Shrub	1700				
376	Crotalaria albida Heyne ex Roth.	Bhendi phul	Shrub	1800				
377	Crotalaria bialata Schrank		Shrub	1800				
378	Crotalaria cystisoides Roxb. ex DC.	Silsile	Shrub	2000				
379	Crotalaria nana Burm.f.		Herb	1500				
380	Crotalaria sessiliflora L.		Herb	1400				
381	Crotalaria spectabilis Roth.	Chin chine	Shrub	2000				
382	Desmodium concinnum DC.		Shrub	1900				
383	Desmodium confertum DC.		Shrub	1600				
384	Desmodium elegans DC.		Shrub	2000				
385	Desmodium floribumdum G. Don	Bhatmase	Shrub	2100				
386	Desmodium gangeticum (L.) DC.		Shrub	1600				
387	Desmodium heterocarpon (L.) DC.		Shrub	1300- 1800				
388	Desmodium laxiflorum DC.		Shrub	1600				
389	Desmodium microphyllum DC.	Bute kanike	Shrub	1350				
390	Desmodium oxyphyllum DC.	Gahare ghans	Herb	1500				
391	Desmodium sequax Wall.		Shrub	2000				
392	Desmodium triflorum (L.) DC.		Herb or shrub	1350				
393	Eriosema himalaicum Ohashi		Herb or shrub	1800				
394	Erythrina arborescens Roxb.	Kimsuka phul	Shrub or tree	1600				
395	Flemingia macrophylla (Willd.) Merr.		Shrub	1500				
396	Flemingia strobilifera (L.) W.T. Ait.		Herb	2000				
397	Indigofera bracteata Grah. ex Baker		Herb or shrub	2400				

SN	Scientific name	Nepali name	Habit	Elevation	IUCN	CITES	GoN	Endemism
398	Indigofera cylindracea Wall. ex Baker	Rato mirmire, Phusro ghans	Shrub	1800				
399	<i>Indigofera dosua</i> Buch. Ham. ex D. Don		Shrub	1500				
400	Indigofera hebepetala Benth. ex Baker		Shrub	2100				
401	Lathyrus aphaca L.	Bahabulba	Herb	1500				
402	Lathyrus sativus L.	Khesari	Herb	1500				
403	Lespedeza eriocarpa DC.		Shrub	1700				
404	Lotus corniculatus L.	Khesari	Herb	1500				
405	Meliotus albus Medikus ex Desr.		Herb	1700				
406	Mimosa rubicaulis Lamarck.	Boksi ghans	Shrub	1500				
407	Parochetus communis Buch Ham. ex D. Don	Jangali badame jhar, Chungi phul	Herb	2100- 2600				
408	Piptanthus nepalensis (Hook.) D. Don		Shrub	2500				
409	Pueraria peduncularis (Benth.) Grah. ex Benth.		Twinning herb	2300				
410	Shuteria involucrata (Wall.) Wight & Arn.		Climber	1900				
411	Smithia sensitiva Ait.		Herb or under shrub	1300				
412	Trifolium pratens L.		Herb	1800				
413	Trifolium repens L.		Herb	2400				
414	Uraria lagopus DC.		Shrub	1800				
415	Vicia hirsuta (L.) S. F. Gray	Munmun, Akata	Herb	1500				
416	Vigna vexillata (L.) A. Rich.		Herb	2000				
Lent	ibulariaceae							
417	Utricularia aurea Lour.		Aquatic herb	1500				
418	Utricularia bifida L.		Herb	2100				
419	Utricularia caerulea L.		Herb	1300				
420	Utricularia scandens Benj.		Herb	1300				
421	Utricularia striatula Sm.		Herb	1600				

SN	Scientific name	Nepali name	Habit	Elevation	IUCN	CITES	GoN	Endemism
Lina	ceae							
422	Anisadenia saxitilis Wall.		Herb	1800				
423	Reinwardtia indica Dumortier	Pyauli, Bakhre ghans	Herb to shrub	1600				
Loga	niaceae							
424	Buddleja asiatica Lour.	Bhimsen pati	Shrub or tree	1800				
425	Buddleja paniculata Wall.	Narayan pati	Shrub or tree	1800				
Lora	nthaceae							
426	Helixanthera ligustrina (Wall.) Danser	Ainjeru	Semiparasitic shrub	1400				
427	Loranthus odoratus Wall.	Ainjeru	Parasitic shrub	1500				
428	Loranthus pentapetalus Roxb.	Ainjeru	Semiparasitic shrub	1600				
429	Scurrula elata (Edgew.) Danser	Ainjeru	Parasitic shrub	2400				
430	Scurrula parasitica L.		Parasitic shrub	2100				
431	Scurrula pulverulenta (Wall.) G. Don	Ainjeru	Parasitic shrub	1400				
432	Taxillus umbellifer (Schult.f.) Danser		Parasitic shrub	1800				
433	Viscum album L.	Hadchur	Parasitic shrub	2100				
434	Viscum articulatum Burm. f.	Hadchur	Parasitic shrub	2100				
Lyth	raceae							
435	Ammania auriculata Willd.		Herb	1400				
436	Cuphea procumbens Cav.		Herb	1500				
437	Rotala indica (Willd.) Koehne		Herb	1400				
438	Rotala rotundifolia (Roxb.) Koehne		Herb	1800				
439	Woodfordia fructicosa (L.) Kurtz	Amar phul, Dhayaro	Shrub	1600				
Mag	noliaceae							
440	Magnolia grandiflora L.	Rukh kamal	Tree	1400				
441	Michelia champaca L.	Sun Champ	Tree	1300				

SN	Scientific name	Nepali name	Habit	Elevation	IUCN	CITES	GoN	Endemism
442	Michelia doltsopa BuchHam. ex DC.	Champ	Tree	2400				
443	Michelia kisopa BuchHam. ex DC.	Seto Champ	Tree	1300				
444	Michelia velutina DC.		Tree	1300				
445	<i>Talauma hodgsonii</i> Hook. f. & Thoms.		Tree	1800		III		
Malv	aceae	•				•		
446	Gossypium herbaceum L.	Kapas	Shrub	1500				
447	Hibiscus manihot L.	Ban lasun	Herb	2000				
448	Malva sylvestris L.		Shrub	1500				
449	Sida rhombifolia L.	Sano chillya	Herb	1500				
450	Urena lobata L.	Nalu kuro	Shrub	1500				
Mela	stomataceae	<b>'</b>				ı		
451	Melastoma malabathricum L.		Herb	1500- 1800				
452	Melastoma normale D. Don		Shrub	1500				
453	Osbeckia chinensis L.	Chulsi	Herb	1900				
454	Osbeckia nepalensis Hook.	Seto chulsi	Shrub	1500				
455	Osbeckia rostrata D. Don	Rato chulsi	Herb	2500				
456	Osbeckia stellata D. Don	Rato chulsi	Shrub	1500				
457	Oxyspora paniculata (D. Don) DC.		Shrub	1500				
Melia	aceae							
458	Amoora decandra Hiern	Lahare lalgedi	Tree	2000				
459	Cedrela toona Roxb. & Rottl.	Tooni	Tree	1400				
460	Chikrassia tabularis A. Juss.		Tree	1500				
461	Melia axederach L.	Bakaino	Tree	1400				
462	Walsura trijuga (Roxb.) Kurz	Aankh Taruwa	Tree	1500				
Meni	ispermaceae							
463	Cissampelos pareira L.	Batule pat	Climber	1800				
464	Cocculus laurifolia DC.		Shrub or Tree	1500				
465	Stephania elegans Hook. f. & Thoms.	Batule pat	Climber	1500				
466	Stephania glandulifera Miers.	Gurjo	Climber	2100				

SN	Scientific name	Nepali name	Habit	Elevation	IUCN	CITES	GoN	Endemism
467	Stephania japonica (Thunb.) Miers		Shrub or climbing shrub	1500				
468	Tiliacora acuminata (Lamk.) Miers.	Rukh kane	Climbing shrub	1500				
Mon	otropaceae							
469	Monotropa uniflora L.		Herb	1700				
Mora	aceae							
470	Ficus benghalensis L.	Bar	Tree	1500				
471	Ficus elastica L.	Rabar	Tree	1400				
472	Ficus hederacea Roxb.		Scandent shrub	1400				
473	Ficus neriifolia J.E. Sm.	Dudhilo	Tree	1400				
474	Ficus religiosa L.	Pipal	Tree	1400				
475	Ficus sarmentosa BuchHam. ex J. E. Sm.	Ban timila	Climber	1300				
476	Maclura cochinchinensis (Lour.) Corner	Damaru, Dewar	Tree	1800				
477	Morus alba L.	Kimbu	Tree	1800				
Myri	icaceae							
478	Myrica esculenta Ham. ex D. Don	Kaphal	Tree	1500				
Myrs	sinaceae		'					
479	Ardisia macrocarpa Wall.		Shrub	1500- 2100				
480	Embelia nagushia D. Don	Amilo ghans	Climber or small tree	1800				
481	Maesa chisia BuchHam. ex D. Don	Bilauni	Shrub or tree	1800				
482	Maesa macrophylla (Wall.) A. DC.	Paha phal	Shrub	1500- 2400				
483	Myrsine africana L.		Shrub	1500				
484	Myrsine capitellata Wall.	Seti kath	Tree	1500				
485	Myrsine semiserrata Wall.	Kali kath	Tree	1500- 2700				
Myr	taceae	-	ı	'				
486	Syzygium cumini (L.) Skeel		Tree	1500				
Nyct	aginaceae	'		'				
487	Mirabilis jalapa L.		Herb	1300				
Olea	ceae			•				
488	Fraxinus floribunda Wall.	Lankuri	Tree	1500- 2000				

SN	Scientific name	Nepali name	Habit	Elevation	IUCN	CITES	GoN	Endemism
489	Jasminum dispermum Wall.	Lahare jai	Climbing shrub	1800				
490	Jasminum heterophyllum Roxb.	Ban jai	Shrub	1500				
491	Jasminum humile L.	Jai	Shrub	1500				
492	Jasminum officinale L.		Climbing shrub	2700				
493	Ligustrum confusum Decaisne	Kanike phul	Shrub	2100				
494	Ligustrum indicum (Lour.) Merril	Kanike phul	Shrub	1300				
495	Nyctanthes arbor-tristis L.	Parijat	Shrub or tree	1600				
496	Osmanthus fragrans Lour.	Siringe	Tree	1300- 2100				
Onag	graceae				'	'		
497	Circaea alpina L. subsp. imaicola (Asch. & Magnus) Kitam.		Herb	2200				
498	Epilobium cylindricum (D. Don) C. B. Clarke		Herb	1600				
499	Oenothera rosea Ait.		Herb	1600				
Orob	pranchaceae							
500	Aeginetia indica L.		Parasitic herb	1400				
501	Orobanche caerulescens Stapf. ex Willd.		Parasitic herb	1700				
Oxal	idaceae							
502	Oxalis corniculata L.	Chari amilo	Creeping herb	2000				
503	Oxalis latifolia Humb.	Thulo chari amilo	Herb	1400				
Papa	varaceae							
504 Peda	Argemone mexicana L.	Thakal	Herb	1400				
505	Sesamum indicum L.		Herb	1300				
	maceae			1	I			
506	Phryma leptostachya L.		Herb	1600				
	olaccaceae			1	·	·		
507	Phytolacca acinosa Roxb.	Jaringo	Herb	2400				
Pipe	raceae							
508	Peperomia tetraphylla (Forst. f) Hook. & Arn.		Epiphytic herb	2300				

SN	Scientific name	Nepali name	Habit	Elevation	IUCN	CITES	GoN	Endemism
509	Piper peepuloides Roxb.	Pipla	Climber	2000				
Pitto	sporaceae							
510	Pittosporum napaulense (DC.) Rehder & Wilson		Medium sized tree	1400				
Plan	taginaceae							
511	Plantago major L.	Isabgol	Herb	1500- 2100				
Plun	nbaginaceae							
512	Plumbago zeylanica L.	Chitu	Herb or shrub	1600				
Poly	galaceae							
513	Polygala arillata Buch-Ham. ex D. Don	Luiche phool	Shrub	2700				
514	Polygala crotalarioides Buch- Ham. ex D. Don		Herb	1500				
515	Polygala persicariaefolia DC.		Herb	1800				
516	Polygala triphylla Buch-Ham. ex D. Don	Phapare ghans	Herb	1500				
517	Salomonia cantoniensis Lour.	Methi ghans	Herb	1700				
Poly	gonaceae	1	1	'	<u>'</u>	•		'
518	Fagopyrum dibotrys (D. Don) Hara		Herb	1300				
519	Fagopyrum esculentum Moench	Phapar	Herb	1300				
520	Persicaria hydropiper (L.) Spach	Pire jhar	Herb	1300				
521	Persicaria microcephala (D. Don) H. Gross	Thulo ratnaule	Shrub	1500				
522	Persicaria nepalensis (Meisn.) H. Gross	Thulo ratnaulo	Herb	1500				
523	Persicaria perfoliata (L.) H. Gross		Climber	1300				
524	Persicaria posumbu (Buch Ham. ex D. Don) H. Gross	Seto pire ghans	Herb	1500				
525	Persicaria pubescens (Blume) Hara		Herb	1800- 2100				
526	Persicaria runcinata (Buch Ham. ex D. Don) H. Gross		Herb	2000				
527	Persicaria viscosa (Buch Ham. ex D. Don) Nakai		Herb	1500				
528	Polygonum amplexicaule D. Don	Ratnaule jhar	Herb	1800				

SN	Scientific name	Nepali name	Habit	Elevation	IUCN	CITES	GoN	Endemism
529	Polygonum campanulatum Hook. f.	Rapate ghans	Herb	2800				
530	Polygonum capitatum Buch Ham.ex D. Don	Ratnaulo	Herb	2500				
531	Polygonum chinense L.	Kukur thotne	Shrub	2100				
532	Polygonum molle D. Don	Thotne	Shrub	2000				
533	Polygonum plebeium R. Br.		Shrub	1800				
534	Polygonum sphaerocephalum Wall. ex Meisn.		Trailing herb	1500				
535	Rumex nepalensis Spreng.	Halhale	Herb	2000				
Port	ulaceae							
536	Portulaca olearacea L.		Herb	1400				
Prim	ulaceae							
537	Anagalis arvensis L.		Herb	1400				
538	Androsace saxifragaefolia Bunge		Herb	1500				
539	Lysimachia alternifolia Wall.	Butte ghans	Herb	1500- 2100				
540	Lysimachia debilis Wall.		Herb	1500				
541	Lysimachia evalvis Wall.		Herb	1700				
542	Lysimachia pyramidalis Wall.		Herb	1300- 1500				
543	Primula denticulata Sm.		Herb	2100				
544	Primula filipes Watt		Herb	2300				
545	Primula petiolaris Wall.		Herb	2100				
Prote	eaceae							
546	<i>Grevillea robusta</i> A. Cunn. ex R. Br.	Kainyo phul	Tree	1300				
Ranı	ınculaceae							
547	Aconitum ferox Wall. ex. Seringe	Bikh	Herb	2100				
548	Anemone elongata D. Don		Herb	2300				
549	Anemone rivularis Ham. ex DC.	Seto bikh	Herb	2100				
550	Anemone vitifolia Ham. ex DC.		Herb	2200				
551	Clematis acuminata DC.		Climber	2000				
552	Clematis buchananiana DC.	Junge lahara	Climber	1800				
553	Clematis connata DC.		Climber	2400				
554	Clematis gouriana Roxb.	Junge lahara	Climber	1800				

SN	Scientific name	Nepali name	Habit	Elevation	IUCN	CITES	GoN	Endemism
555	Clematis grewiaeflora DC.		Climber	1500				
				to				
				1800				
556	Clematis montana BuchHam.	Junge	Climber	1800				
	ex DC.	lahara						
557	Clematis smilacifolia Wall.		Climber	1500				
558	Clematis tortuosa Wall. ex Fischer		Climber	1800				
559	Delphinium altissimum Wall.	Bishadi	Herb	1400				
560	Delphinium denudatum Wall. ex Hook, f.	ghans	Herb	1400				
561	Delphinium stapeliosum Bruhl.		Herb	2700				
562	Rannunculus diffusus DC.	Sano saro	Herb	1600				
563	Rannunculus muricatus L.	2 3320 2410	Herb	1400				
564	Rannunculus scleratus L.		Herb	1400				
565	Thalictrum chelidonii DC.		Herb	2200				
566	Thalictrum folliolosum DC.	Dampate	Herb	1900				
300	Thanci am joinoiosam DC.	Dampate	11010	to				
				2200				
567	Thalictrum javanicum Blume		Herb	2500				
568	Thalictrum minus (L.) DC.		Herb	2200				
	, ,			to				
				2700				
569	Thalictrum virginatum Hook. f. & Thoms.		Herb	2400				
Rhar	nnaceae	,						
570	Berchemia floribunda (Wall.) Brongniart		Shrub	2200				
571	Gouania nepalensis Wall.		Climber	1800				
572	Rhamnus nepalensis Wall. ex Lawson	Chile kath	Shrub	1500				
573	Rhamnus persicus Boiss.		Shrub	2600				
574	Rhamnus virgatus Roxb.	Kande	Shrub or	2000				
	~	paiyu	tree	1000				
575	Sageretia oppositifolia (Wall.) Brongn.		Shrub or tree	1900				
576	Ziziphus incurva Roxb.	Hade	Tree	1300-				
		bayar		1500				
577	Ziziphus mauritiana Lam.	Bayar	Tree	1500				
Rosa	ceae							
578	Agrimonia pilosa Ledeb. var.		Herb	1600-				
	nepalensis Ledeb.			2300				

SN	Scientific name	Nepali name	Habit	Elevation	IUCN	CITES	GoN	Endemism
579	Cotoneaster acuminatus Wall. ex Lindl.	Dhalke phul	Shrub	2700				
580	Cotoneaster affinis Lindl.	Kause phul	Shrub	2800				Endemic to Nepal
581	Cotoneaster microphyllus Wall. ex Lindl.		Shrub	2000				
582	Duchesnea indica (Andr.) Focke	Sarpa ko kaphal	Herb	1400				
583	Eriobotrya dubia Decne.	Jure kaphal	Tree	1700				
584	Eriobotrya elliptica Lindl.	Maya	Tree	2000				
585	Eriobotrya japonica Lindl.		Tree	1400				
586	Niellia thyrsiflora D. Don		Shrub	2300				
587	Photinia integrifolia Lindl.	Gaja phul	Tree	1700- 2800				
588	Potentillia fulgens Wall.	Bajradanti	Herb	2400				
589	Potentillia kleiniana Wight.	Bajradanti	Herb	2200				
590	Prinsepia utilis Royle	Dhatelo	Shrub	2000				
591	Prunus carmesina Hara	Jangali paiyun	Tree	2400				
592	Prunus cerasoides D. Don	Ban paiyun	Tree	1700- 2600				
593	Prunus nepalensis (Ser.) Steudel		Tree	1800- 2400				
594	Prunus wallichii Steudel	Khosini	Tree	2700				
595	Pyracantha crenulata (D. Don) Roemer	Ghangaru	Shrub	1400				
596	Pyrus pashia Buch Ham. ex D. Don	Mayal	Tree	1600				
597	Rosa brunonii Lindl.	Mayal	Shrub	1600				
598	Rubus acuminatus Sm.		Shrub	2200				
599	Rubus biflorus Buch Ham. ex Sm.	Sano gulaf	Shrub	2200				
600	Rubus calicynus Wall. ex D. Don	Bhuin ainselu	Herb	2000				
601	Rubus ellipticus Sm.	Ainselu	Shrub	1600				
602	Rubus foliolosus D. Don	Kalo ainselu	Shrub	1600				
603	Rubus paniculatus Sm.	Kalo ainselu, Rukh ainselu	Climber	1800- 2300				
604	Rubus pentagonus Wall. ex Focke		Shrub	2000				

SN	Scientific name	Nepali name	Habit	Elevation	IUCN	CITES	GoN	Endemism
605	Rubus rugosus Sm.	Goru ainselu	Shrub	2000				
606	Sorbus cuspidata (Spach) Hedlund		Tree	2600				
607	Spiraea bella Sims	Seto khareto	Shrub	1600				
608	Spiraea micrantha Hook. f.		Shrub	1600				
609	Spiraea vaccinifolia D. Don		Shrub	2600				
610	Stranvaesia nussia (D. Don.) Decne.	Jure mayal	Tree	1600				
Rubi	iaceae							
611	Anthocephalus cadamba Miq.	Kadam,	Tree	1400				
612	Argostemma sarmentosum Wall.	Satuwa ghans	Herb	1800				
613	Galium acutum Edgew.		Prostrate herb	2000				
614	Galium aparine L.		Climbingherb	2000				
615	Galium asperifolium Wall. ex Roxb.		Herb	1600				
616	Galium elegans Wall. ex Roxb.		Herb	1700				
617	Galium hirtifolium Req. ex DC.		Herb	1800				
618	Hedyotis corymbosa (L.) Lamark		Herb	1400				
619	Hedyotis diffusa Willd.		Herb	1400				
620	Hedyotis gracilis Wall.		Herb	2000				
621	Hedyotis lineata Roxb.		Herb	1400				
622	Hedyotis paniculata (L.) Dence. ex Kurtze		Herb	1600				
623	Hedyotis scandens Roxb. ex D. Don	Dudhe laharo	Climber	1500- 1900				
624	Hymenopogon parasiticus Wall.	Gabre kath	Epiphytic shrub	2200				
625	Leptodermis lanceolata Wall.		Shrub	1800				
626	Luculia gratissima (Wall.) Sweet		Shrub	1300- 2100				
627	Mussaenda macrophylla Wall.	Dhobini	Shrub	1300				
628	Mussaenda roxburghii Hook. f.		Shrub	1300				
629	Mussaenda treutleri Stapf.	Dhobini	Shrub	1500				
630	Neanotis gracilis (Hook. f.) W. H. Lewis		Herb	2300				
631	Neanotis ingrata (Wall. ex Hook. f.) W. H. Lewis	Pani ghans	Herb	1500				
632	Ophiorrhiza fasciculata D. Don		Herb	1400				

SN	Scientific name	Nepali name	Habit	Elevation	IUCN	CITES	GoN	Endemism
633	Ophiorrhiza prostrata D. Don	1	Herb	1800				
634	Ophiorrhiza thomsonii Hook. f.		Herb	1600				
635	Paederia scandens (Lour.)		Twinning	1600				
	Merril.		shrub					
636	Randia tetrasperma (Roxb.)		Shrub	2100				
	Brandis							
637	Rubia manjith Roxb. ex	Majitho	Climbing	1500-				
	Fleming		herb	2300				
638	Spermadicton suaveolens Roxb.		Shrub	1600				
639	Wendlandia coriacea DC.		Small tree	1500				
640	Wendlandia puberula DC.		Small tree	1600				
Ruta	ceae							
641	Aegle marmelos (L.) Correa	Bel	Tree	1400				
642	Boenninghausenia albiflora (Hook.) Meisner		Herb	2700				
643	Murrya exotica L.	Kamini	Shrub to	1400				
			tree					
644	Skimmia arborescens T. and ex.		Shrub to	1800				
645	Gamble		tree	2500				
645	Skimmia melanocarpa Rehd. & E.H. Wilson		Tree	2500				
646	Toddalia asiatica (L.) Lam		Shrub	1400				
647	Zanthoxylum armatum DC.	Timur	Shrub	1400- 1600				
648	Zanthoxylum oxyphyllum Edgew.	Ban timur	Shrub	2300				
Sabi	aceae	1	1	'	'	'		
649	Meliosma dilleniifolia (Wall.) Walp.		Shrub or tree	2000				
650	Meliosma pungens (Wall.) Walp.		Tree	2000				
651	Meliosma simplicifolia (Roxb.) Walp.		Tree	1500				
652	Sabia campanulata Wall. ex Roxb.		Climbing shrub	2000				
653	Sabia purpurea Hook. f. & Thoms.		Climbing shrub	2100				
Salic	aceae							
654	Salix babylonica L.	Bains	Tree	1600				
655	Salix elegans Wall. ex Anders.		Shrub or tree	2300				
656	Salix tetrasperma Roxb.	Bains	Tree	1700				
	<u> </u>	I	I	1		1		

SN	Scientific name	Nepali name	Habit	Elevation	IUCN	CITES	GoN	Endemism
657	Salix wallichiana Anderson		Shrub or tree	1700				
Sant	alaceae		l					
658	Osyris wightiana Wall. ex Wight	Nun dhiki	Shrub or tree	1600				
659	Pyrularia edulis (Wall.) DC		Tree	1300				
Sapi	ndaceae	'		<b>'</b>				<b>'</b>
660	Sapindus mukorossi Geartn.	Rittha	Tree	1400				
Sapo	otaceae	•		1	'	,		
661	Bassia butyracea Roxb.	Chiuri	Tree	1400				
Saur	auiaceae	·				1		
662	Saurauia napaulensis DC.	Gogan	Tree	1800				
Saur	ruraceae			<b>'</b>		1		
663	Houttuynia cordata Thunb.	Gane	Herb	1900				
Saxi	fragaceae			1				
664	Astilbe rivularis BuchHam. ex D. Don	Budho okhati	Herb	2600				
665	Bergenia ciliata (Haw.) Sternb.	Pakhan ved	Herb	2400				
666	Chrysoplenium nepalense D. Don		Herb	2500				
667	Saxifraga diversifolia Wall. ex Seringe		Herb	2700				
668	Tiarella polyphylla D. Don	Sisne jhar	Herb	2600				
Schi	sandraceae	,		<b>'</b>				<b>'</b>
669	Schisandra grandiflora (Wall.) Hook. f. & Thoms.	Theki phal	Climber	2500				
670	Schisandra propinqua (Wall.) Baill.	Pahenlo singalto	Climber	2000				
Scro	phulariaceae	1		1	'	,		
671	Centranthera nepalensis D. Don		Herb	1700				
672	Hemiphragma heterophyllum Wall.		Prostrate herb	2300				
673	Lindenbergia grandiflora (BuchHam. Ex D. Don) Benth.	Bhendi phul	Rambling herb	1500- 1800				
674	<i>Lindenbergia indica</i> (L.) O. Kuntze		Herb	1500				
675	Majus dentatus Wall. ex Benth.		Herb	1300				
676	Majus japonicus (Thunb.) O. Kuntze		Herb	1300				

SN	Scientific name	Nepali name	Habit	Elevation	IUCN	CITES	GoN	Endemism
677	Majus surculosus D. Don		Creeping herb	1600- 2000				
678	Mimulus nepalensis Benth.		Herb	2100				
679	Pedicularis gracilis Wall. ex Benth.		Herb	2100				
680	Scrophularia urticaefolia Wall. ex Benth.	Mokhi ghans	Herb	2300				
681	Torenia cordifolia Roxb.		Herb	1500				
682	Torenia diffusa D. Don		Herb	1500- 2300				
683	Veronica cana Wall. ex D. Don		Herb	2000				
684	Veronica javinca Bl.		Herb	1300				
685	Wightia speciosissima (D. Don) Merril		Epiphyticclimbingherb	1300				
Sima	roubaceae		ı	1		1		
686	Picrasma quassioides (Don) Benn.	Nim kath	Shrub or tree	2100				
Solar	naceae	,	,		'			
687	Cestrum elegans Schlecht		Shrub	1600				
688	Cestrum nocturnum L.	Hasina	Shrub	1600				
689	Cestrum parqui L'Herit		Shrub	1400				
690	Datura metel L.	Kalo dhaturo	Herb or shrub	1500				
691	Datura stramonium L.	Dhaturo	Herb or shrub	1300				
692	Datura suaveolens Humb. & Bonpl. ex Willd.	Dhaturo	Herb	1500				
693	Hyoscyamus niger L.	Bajar bhang	Herb	1800				
694	Nicandra physaloides Gaertn.		Herb	1300				
695	Nicotiana plumbaginifolia Viviani	Kancho paat	Herb	1400				
696	Nicotiana tabacum L.	Surti, Kancho paat	Herb	1400				
697	Physalis peruviana L.	Jangali mewa	Herb	1400				
698	Solanum aculeatissimum Jacq.		Herb or shrub	1300				
699	Solanum crassipetalum Wall.	Ban bihi	Shrub	1400				
700	Solanum indicum L.	Bihi	Herb or shrub	1600				
701	Solanum nigrum L.	Bihi	Herb	1700- 2000				

SN	Scientific name	Nepali name	Habit	Elevation	IUCN	CITES	GoN	Endemism
702	Solanum pseudo-capsicum L.		Herb	1700				
703	Solanum torvum Swartz	Thulo bihi	Shrub	1500				
704	Solanum verbascifolium L.		Shrub	1500				
Stac	hyuraceae							
705	Stachyurus himalaicus Hook. & Thoms. ex Benth.	Chunitro, Seto bhasak	Shrub	1800				
Stap	hyleaceae							
706	Turpinia nepalensis Wall. ex Wight & Arn.		Tree	1600				
Sym	plocaceae							
707	Symplocos crataegoides Buch Ham. ex D. Don	Lodh	Tree	2300				
708	Symplocos phyllocalyx C. B. Clarke		Tree	2500				
709	Symplocos purifolia Wall. ex G. Don	Seto birauli	Tree	1500- 2300				
710	Symplocos ramosissima Wall. ex G. Don	Kharane	Tree	2000				
711	Symplocos sumuntia Buch Ham. ex D. Don	Hakulal	Tree	2100				
712	Symplocos theaefolia D. Don	Bakal pate, Ghole	Tree	2200				
Thea	nceae							
713	Actinidia callosa Lindl.		Trailing shrub	1700				
714	Camellia kissi Wall.	Chiapate, Hinguwa	Shrub or tree	1500- 2200				
715	Cleyera ochnacea DC.	Bakal pate	Tree	1500- 2200				
716	Eurya acuminata DC.	Jhingane	Tree	1400- 2300				
717	Eurya cerasifolia (D. Don) Kobuski		Tree	2000- 2200				
718	Eurya japonica Thunb.		Shrub or tree	1700				
719	Schima wallichii (DC.) Korth.	Chilaune	Tree	1500- 2100				
Thy	melaeaceae							
720	Daphne bholua BuchHam. ex D. Don	Kagat pate	Shrub	2200				

SN	Scientific name	Nepali name	Habit	Elevation	IUCN	CITES	GoN	Endemism
721	Diplomorpha canescens	Phurke	Shrub	2200				
	(Meissn.) C.A. Meissner	pate						
722	Edgeworthia gardneri (Wall.) Meissner	Argeli	Shrub	2200				
Tilia	ceae							
723	Grewia asiatica L.		Tree	1500				
724	Grewia oppositifolia Ham. ex Roxb.	Syal phusre	Tree	1600				
725	Triumfetta annua L.		Herb	1400				
726	Triumfetta bartramia L.		Shrub	1500				
727	Triumfetta pilosa Roth.	Ban kuro	Herb	1400				
Ulma	aceae							
728	Celtis australis L.	Khari	Tree	1500				
Umb	elliferae							
729	Archangelica officinalis var. himalaica C.B. Clarke		Herb	2200				
730	Bupleurum tenue BuchHam. ex D. Don		Herb	1600				
731	Centella asiatica (L.) Urban		Herb	1500				
732	Chaerophyllum reflexum Lindl.		Herb	2700				
733	Heracleum candicans Wall. ex DC.		Herb	2400				
734	Heracleum nepalense D. Don		Herb	2600				
735	Hydrocotyl podantha Molkenboer		Herb	2000				
736	Hydrocotyle nepalensis Hook.		Herb	1600- 2100				
737	Hydrocotyle sibthorpioides Lamarck		Herb	1400				
738	Oenanthe linearis Wall. ex C.B. Clarke		Herb	1400				
739	Pimpinella diversifolia DC.	Bhooke phul	Herb	2700				
740	Pleurospermum benthami (DC.) C.B. Clarke		Herb	2200				
741	Sanicula elata BuchHam. ex D. Don.		Herb	1400- 2400				
742	Selinum tenuifolium Wall. ex C. B. Clarke		Herb	1600- 2600				
743	Vicatia coniifolia DC.		Herb	2000				
Urtic	caceae			, , , , , , , , , , , , , , , , , , ,				
744	Boehmeria hamiltoniana Wedd.		Shrub	1800				
745	Boehmeria platyphylla D. Don	Gargalo	Shrub	1500				

SN	Scientific name	Nepali name	Habit	Elevation	IUCN	CITES	GoN	Endemism
746	Boehmeria rugulosa Wedd.	Getha	Tree	1600				
747	Boehmeria ternifolia D. Don		Shrub or	1500				
			tree					
748	Debregeasia longifolia (Burm.	Tushare	Shrub or	1500				
	f.) Wedd.		tree					
749	Elatostema lineolatum Wight		Herb	2000				
750	Elatostema platyphyllum Wedd.	Sano gagleto	Herb	1500				
751	Elatostema pusillum C.B. Clarke		Herb	2200				
752	Elatostema sessile Forster		Herb	2500				
753	<i>Girardinia diversifolia</i> (Link) Friis	Bhangre sisnu	Herb	1700				
754	Gonostegia hirta (Bl.) Miq.	Mas lahare	Herb	1300- 2000				
755	Laportea terminalis Wight.	Sisnu	Herb	2500				
756	Lecanthus peduncularis (Royle) Wedd.	Khole jhar	Herb	1900				
757	Maoutia puya (Hook. f.) Wedd.		Shrub	1600				
758	Pilea peploides Hook. & Arn.		Herb	1400				
759	Pilea scripta (BuchHam.) Wedd.		Herb	2100				
760	Pilea symmeria Wedd.		Herb	2300				
761	Pilea umbrosa Wedd.		Herb	2500				
762	Pouzolzia zeylanica (L.) J. Bennet & Brown		Herb or shrub	1400				
763	Urtica dioica L.		Herb	1300				
Vale	rianaceae	1						I
764	Valeriana hardwickii Wall.	Nakkali jatamansi	Herb	1500- 2700				
765	Valeriana jatamansi Jones	Sugandhawal	Herb	1500		II	P	
	enaceae	1 0						
766	Callicarpa arborea Roxb. ex C. B. Clarke	Mas gede	Tree	1500				
767	Callicarpa macrophylla Vahl.		Shrub	1300- 1800				
768	Caryopteris foetida (D. Don) Thellung.		Shrub	1300				
769	Caryopteris odorata (Buch Ham ex D. Don) B. L. Robinson		Shrub	2100				
770	Clerodendron fragrans Ventenat		Shrub	1300				

SN	Scientific name	Nepali name	Habit	Elevation	IUCN	CITES	GoN	Endemism
771	Clerodendron indicum (L.) O. Kuntze		Shrub	2100				
772	Clerodendron japonicum (Thunb.) Sweet		Shrub	1300				
773	Holmskiodia sanguinea Retz.	Jhule phul	Shrub	2000				
774	Lantana camara L.	Gandhe phul	Shrub	1500				
775	Lippia nodiflora (L.) L. C. Richard ex Michaux		Creeping herb	1300				
776	Verbena officinalis L.		Herb	1300				
777	Vitex negundo L.	Simali	Shrub	1600				
Viola	iceae							
778	Viola biflora L.	Siplikan	Herb	2700				
779	Viola serpens Wall.	Ghatte ghans	Herb	1300- 2000				
Vita	ceae			'				
780	Ampelocissus glandulosa (Wall.) Momoyama		Climber	1300				
781	Ampelocissus sikkimensis (Laws.) Planch.		Climber	1400- 1800				
782	Cayratia pedata Gangnep.		Climber	1400				
783	Cayratia thomsonii (Lawson) Sussenguth		Climber	2000				
784	Leea macrophylla Roxb. ex Hornem.		Shrub	2200				
785	Parthenocissus semicortata (Laws.) Planch.		Climber	1400- 1900				
786	Tetrastigma obtectum (Wall.) Planch.		Creeping herb	1600- 2500				
787	Tetrastigma serrulatum (Roxb.) Planch.		Climber	1800- 2100				
788	Vitis lanata Roxb.		Climbing shrub	2200				
789	Vitis parviflora Roxb.		Climbing shrub	1800				

## Monocot flora of SNNP

SN	Scientific name	Local name	Habit	Altitude (m)	IUCN	CITES	GoN	Endemism		
Agav	aceae									
1	Agave americana L.	Ketuke	Shrub	1500						
Ama	ryllidaceae									
2	Crinum amoenum Roxb.	Hade lasun	Herb	1300						
3	Zephyranthes citrina Baker		Herb	2700						
Arac	Araceae									
4	Acorus calamus L.	Bojho	Herb	2200						
5	Amorphophallus bulbifer (Roxb.) Blume		Herb	1400						
6	Ariopsis peltata J. Grah.		Herb	1500						
7	Arisaema concinnum Schott		Herb	1600						
8	Arisaema consanguineum Schott		Herb	1700						
9	Arisaema costatum (Wall.) Martius		Herb	1600				Endemic to Nepal		
10	Arisaema echinatum (Wall.) Schott		Herb	2600						
11	Arisaema erubescens (Wall.) Schott	Sarpa makai	Herb	2200						
12	Arisaema intermedium Blume		Herb	2800						
13	Arisaema nepenthoides (Wall.) Martius	Sarpa makai	Herb	2200						
14	Arisaema propinquum Schott		Herb	2500						

SN	Scientific name	Local name	Habit	Altitude (m)	IUCN	CITES	GoN	Endemism
15	Arisaema speciosum (Wall.) Martius		Herb	2700				
16	Arisaema tortuosum (Wall.) Schott		Herb	1800				
17	Arisaema utile Hook. f. ex Schott	Tinpate	Herb	2700				
18	Gonatanthus pumilus (D. Don) Engler & Krause		Herb	1700				
19	Pothos cathcarti Schott		Climbing shrub	1700				
20	Raphidophora glauca (Wall.) Schott		Climbing shrub	1700				
21	Remusatia vivipara (Loddiges) Schott		Herb	1500				
22	Sauromatum brevipes (Hook. f.) N. E. Brown		Herb	2700				
23	Thomsonia nepalensis Wall.		Herb	1500				
24	Typhonium diversifilium Wall. ex Schott		Herb	2400				
Com	melinaceae							
25	Amischophacelus axillaris (L.) Rolla	Kane	Herb	1500				
26	Commelina bengalensis L.	Ban kane	Herb	1500				
27	Commelina hasskarlii C. B. Clarke		Herb	1400				
28	Commelina paludosa Blume		Herb	1600				
29	Cyanotis cristata (L.) D. Don		Herb	1300				
30	Cyanotis vaga (Lour.) J. A. & J. H. Schultes		Herb	1500				
31	Floscopa scandens Lour.	Simkane ghans	Herb	2100				

SN	Scientific name	Local name	Habit	Altitude (m)	IUCN	CITES	GoN	Endemism
32	Murdannia blumei (Hassk.) Brenan		Herb	1400				
33	Murdannia japonica (Thunb.) Faden	Nigale gava	Herb	1800				
34	Murdannia nudiflora (L.) Brenan		Herb	1800				
35	Murdannia spirata (L.) Bruckner		Herb	1500				
Сурс	eraceae							
36	Bulbostylis densa (Wall. ex Roxb.) HandMazz.		Herb	1500				
37	Carex baccans Nees ex Wight		Herb	1300				
38	Carex brunnea Thunb.		Herb	1500				
39	Carex cruciata Wahlenb.		Herb	1400				
40	Carex daltonia Boot		Herb	1400				
41	Carex filicina Nees ex Wight		Herb	2400				
42	Carex foliosa D. Don		Herb	2200				
43	Carex inanis Kunth		Herb	2000				
44	Carex indica L.		Herb	2000				
45	Carex japonica Thunb.		Herb	1400				
46	Carex ligulata Nees ex Wight		Herb	1500				
47	Carex longipes D. Don		Herb	1500				
48	Carex myosurus Nees ex Wight		Herb	1900				
49	Carex nubigena D. Don		Herb	1600				
50	Carex setigera D. Don		Herb	2600				
51	Carex stramentita Boott ex Bockeler		Herb	1500				

SN	Scientific name	Local name	Habit	Altitude (m)	IUCN	CITES	GoN	Endemism
52	Carex vesiculosa Boott		Herb	1800				
53	Cyperus aristatus Rottb.		Herb	1300				
54	Cyperus difformis L.		Herb	1300				
55	Cyperus haspan L.		Herb	1400				
56	Cyperus iria L.		Herb	1300				
57	Cyperus niveus Retz.		Herb	1500				
58	Cyperus pilosus Vahl.		Herb	1600				
59	Cyperus rotundus L.	Mothe	Herb	1300				
60	Cyperus tenuispica Steudel.		Herb	1400				
61	Eleocharis congesta D. Don		Herb	1600				
62	Eleocharis palustris (L.) R. Br.		Herb	1300				
63	Eriophorum comosum Wall. ex Nees	Rani babio	Herb	1800				
64	Fimbristylis complanata (Reitz.) Link		Herb	2400				
65	Fimbristylis dichotoma (L.) Vahl		Herb	2500				
66	<i>Kyllinga brevifolia</i> Rottb.		Herb	1300				
67	Kyllinga monocephala Rottb.		Herb	1500				
68	Lipocarpha chinensis (Osbeck) Kern	Bhakunde ghans	Herb	2100				
69	Mariscus sieberianus Nees ex C. B. Clarke		Herb	1300				
70	Pycreus globosus Reich.		Herb	1300				

SN	Scientific name	Local name	Habit	Altitude (m)	IUCN	CITES	GoN	Endemism
71	Pycreus sanguinolentus (Vahl) Nees		Herb	1600				
72	Scirpus mucronatus L.		Herb	1300				
Dios	coreaceae							
73	Dioscorea bulbifera L.	Ban tarul	Herb	1400				
74	Dioscorea deltoidea Wall.	Ban tarul, Bhyakur	Herb	2100		II		
75	Dioscorea kamoonensis Kunth	Rani bhyakur	Herb	2100				
76	Dioscorea melanophyma Prain & Burkil		Herb	2200				
77	Dioscorea pentaphylla L.		Herb	1400				
Erio	caulaceae							
78	Eriocaulon kathmanduense Satake		Aquatic herb	1600				Endemic to Nepal
79	Eriocaulon luzulaefolium Mart.		Herb	1500				
80	Eriocaulon nepalense Prescott ex Bong.	Bhuri ghans	Herb	1500				Endemic to Nepal
Grai	nineae							
81	Agropyron semicostatum Nees & Steud.		Herb	1500				
82	Agrostis pilosa Trin.		Herb	2200				
83	Alopecurus aequalis Sobol.		Herb	1500				
84	Apluda mutica L.		Herb	1800				
85	Apocopsis paleacea (Trin.) Hochr.		Herb	1500				
86	Arthraxon lancifolius (Trin.) Hochst.		Herb	1400				
87	Arthraxon quartinianus (A. Rich.) Nash		Herb	1400				

SN	Scientific name	Local name	Habit	Altitude (m)	IUCN	CITES	GoN	Endemism
88	Arundinaria falcata Nees		Herb	1500				
89	Arundinella bengalensis (Sreng.) Druce		Herb	1400				
90	Arundinella nepalensis Trin.	Phurke khar	Herb	1800				
91	Arundo donax L.		Herb	1500				
92	Bothriochloa assimilis (Steud.) Ohwi		Herb	1800				
93	Bothriochloa bladhii (Retz.) S.T. Blake		Herb	1400				
94	Bothriochloa ischaemum (L.) Keng		Herb	1400				
95	Bothriochloa parviflora (R. Br.) Ohwi		Herb	1400				
96	Brachiaria villosa (Lamk.) A. Camus		Herb	1400				
97	Cephalostachyum capitatum Munro	Gopi bans	Herb	1400				
98	Chrysopogon aciculatus (Retz.) Trin.		Herb	1300				
99	Coix lachryma-jobi L.	Bhrikaulo	Herb	1300				
100	Cymbopogon pendulus (Nees ex Steud.) Wats.	Bhrikaulo	Herb	1300				
101	Cynodon dactylon (L.) Pers.	Dubo	Herb	2100				
102	Cyrtococcum accrescens (Trin.) Stapf		Herb	2100				
103	Cyrtococcum patens (L.) A. Camus		Herb	1700				
104	Dendrocalamus hamiltonii Nees & Arn. ex Munro	Tama bans	Arborescent bamboo	1700				

SN	Scientific name	Local name	Habit	Altitude (m)	IUCN	CITES	GoN	Endemism
105	Digitaria adscendens (HBK) Henr.		Herb	1300				
106	Digitaria timorensis (Kunth.) Bal.		Herb	1400				
107	Digitaria violascens Link.		Herb	2000				
108	Dimeria ornithopoda Trin.		Herb	1400				
109	Echinochloa crusgalli (L.) P. Beauv.		Herb	1600				
110	Eleusine indica (L.) Gaertn.		Herb	1400				
111	Eragrostiella bifaria (Vahl.) Bor		Herb	1900				
112	Eragrostis atrovirens (Desf.) Trin. ex Steud.		Herb	1500				
113	Eragrostis gangetica (Roxb.) Steud.		Herb	2100				
114	Eragrostis japonica (Thunb.) Trin.		Herb	1800				
115	Eragrostis tenella (L.) P. Beauv.		Herb	1300				
116	Eragrostis unioloides (Retz.) Nees ex Steud.		Herb	1300- 1700				
117	Erianthus longisetosus Anderss.		Herb	1700				
118	Eulalia mollis (Griseb.) O. Kuntze		Herb	2200				
119	Festuca leptopogon Stapf		Herb	1700				
120	Hemarthria compressa (L. f.) R. Br.		Herb	1400				
121	Heteropogon contortus (L.) P. Beauv. ex Roem. & Schult.	Khar ghans	Herb	1500				

SN	Scientific name	Local name	Habit	Altitude (m)	IUCN	CITES	GoN	Endemism
122	Imperata cylindrica (L.) P. Beauv.	Siru	Herb	1300				
123	Isachne albens Trin.		Herb	1800				
124	Isachne globosa (Thunb.) O. Kuntze		Herb	1500				
125	Isachne miliacea Roth.		Herb	1400				
126	Ischaemum rugosum Salisb.		Herb	1600				
127	Lolium perenne L.		Herb	1700				
128	Microstegium ciliatum (Trin.) A. Camus		Herb	1300				
129	Microstegium nudum (Trin.) A. Camus		Herb	1500				
130	Miscanthus nepalensis (Trin.) Hack.		Herb	2100				
131	Neyraudia reynaudiana (Kunth) Keng ex Hitch.		Herb	1500				
132	Oplisemenus burmanii (Retz.) P. Beauv.		Herb	1300				
133	Oplisemenus composites (L.) P. Beauv.		Herb	1500				
134	Panicum psilopodium Trin.		Herb	1400				
135	Paspalum distichum L.		Herb	1600				
136	Paspalum scrobiculatum L.		Herb	1300				
137	Phalaris minor Retz.		Herb	1600				
138	Phragmites karka (Karka.) Trin. ex Steud.		Herb	1600				
139	Pogonantherum crinitum (Thunb.) Kunth		Herb	1500				

SN	Scientific name	Local name	Habit	Altitude (m)	IUCN	CITES	GoN	Endemism
140	Pogonantherum paniceum (Lam.) Hack.		Herb	1500				
141	Polypogon fugax Nees ex Steud.		Herb	2300				
142	Polypogon monspeliensis (L.) Desf.		Herb	1600				
143	Pseudechinolaena polystachya (HBK) Stapf.		Herb	1500				
144	Saccharum spontaneum L.	Kans	Herb	1400				
145	Sacciolepis indica (L.) A. Chase		Herb	1500				
146	Setaria forbesiana (Nees ex Steud.) Hook. f.		Herb	1300				
147	Setaria geniculata (Lamk.) P. Beauv.		Herb	1400				
148	Setaria glauca (L.) P. Beauv.		Herb	1500				
149	Setaria pallidefusca (Schumach.) Stapf & C. E. Hubb		Herb	1300				
150	Setaria plicata (Lam.) T. Cooke		Herb	1500				
151	Sporobolus diander (Retz.) P. Beauv.		Herb	1300				
152	Sporobolus fertilis (Steud.) W. D. Clayton		Herb	1300				
153	Sporobolus piliferus (Trin.) Kunth.		Herb	1300				
154	Thamnocalamus aristatus (Gamble) E. G. Camus	Ban nigalo	Herb	2500				
155	Themeda hookeri (Griesb.) A. Camus		Herb	1800				
156	Thysanolaena maxima (Roxb.) O. Kuntze	Amriso	Herb	1800				

SN	Scientific name	Local name	Habit	Altitude (m)	IUCN	CITES	GoN	Endemism			
157	Tripogon filiformis Nees ex Steud.		Herb	2600							
158	Tripogon trifidus Munro ex Stapf		Herb	1300							
Hydı	rocharitaceae										
159	Hydrilla verticillata (L. f.) Royle		Aquatic floating herb	1600							
Нуро	Hypoxidaceae										
160	Curculigo orchioides Gaertn.	Musali	Herb	1300							
161	Hypoxis aurea Lour.	Karsul, Ban siru	Herb	1400							
June	aceae										
162	Juncus cocinnus D. Don		Herb	2700							
163	Juncus prismatocaarpus R. Br.		Herb	1300							
Lem	naceae										
164	Lemma perpusilla Torrey		Herb	1400							
Lilia	ceae				•						
165	Allium wallichii Kunth	Ban lasun	Herb	2700							
166	Asparagus filicinus BuchHam. ex D. Don	Kurilo	Climbing shrub	1800							
167	Asparagus racemosus Willd.	Kurilo, Satawari	Climbing shrub	1800							
168	Campylandra aurantiaca (Wall.) Baker		Herb	2000							
169	Cardiocrinum giganteum (Wall.) Makino		Herb	2000							
170	Chlorophytum arundinaceum Baker		Herb	1800							
171	Chlorophytum nepalense (Lind.) Baker		Herb	1300							

SN	Scientific name	Local name	Habit	Altitude (m)	IUCN	CITES	GoN	Endemism
172	Disporum cantoniense (Lour.) Merrill	Sano kukur daino	Herb	1800				
173	Lilium nepalense D. Don	Khiraule	Herb	2400				
174	Ophiopogon intermedium D. Don	Ban kasur	Herb	1300				
175	Ophiopogon wallichianus (Kunth.) Hook. f.		Herb	2700				
176	Paris polyphylla Smith in Rees	Satuwa	Herb	2200				
177	Polygonatum cirrhifolium (Wall.) Royle		Herb	2700				
178	Polygonatum oppositifolium (Wall.) Royle		Herb	1700				
179	Polygonatum punctatum Royle ex Kunth		Herb	2100				
180	Polygonatum verticillatum (L.) Allioni		Herb	2100				
Orch	idaceae							
182	Aerides longicornu Hook. f.		Epiphytic herb	1500		II		
183	Agrostophyllum callosum Reichb. f.		Epiphytic herb	2100		II		
184	Anoectochilus lanceolatus Lind.		Epiphytic herb	2000		II		
185	Anthogonium gracile Lindl.		Herb	1800		II		
186	Arundina graminifolia (D. Don) Hochr.	Gava	Herb	2100		II		
187	Bulbophyllum affine Lindl.		Epiphytic herb	1800		II		
188	Bulbophyllum cylindraceum Lindl.		Epiphytic herb	2300		II		
189	Bulbophyllum hirtum Lindl.		Epiphytic herb	1800		II		

SN	Scientific name	Local name	Habit	Altitude (m)	IUCN	CITES	GoN	Endemism
190	Bulbophyllum polyrhizum Lindl.		Epiphytic herb	2100		II		
191	Bulbophyllum reptans Lindl.		Epiphytic herb	2500		II		
192	Bulbophyllum secundum Hook. f.		Epiphytic herb	2100		II		
193	Bulbophyllum wallichii (Lindl.) Reichb. f.		Epiphytic herb	2400		II		
194	Calanthe brevicornu Lindl.		Herb	2100		II		
195	Calanthe mannii Hook. f.		Herb	1800		II		
196	Calanthe masuca (D. Don) Lindl.		Herb	1800		II		
197	Calanthe puberula Lindl.		Herb	2100		II		
198	Calanthe tricarinata Lindl.		Herb	2300		II		
199	Cephalanthera esnifolia Rich.		Herb	2600		II		
200	Chiloschista asneoides (Don) Lindl.		Epiphytic herb	1700		II		
201	Chiloschista lunifera (Reichb. f) J. J. Smith		Epiphytic herb	1700		II		
202	Chiloschista lunifera (Reichb. f) J. J. Smith		Epiphytic herb	1700		II		
203	Cirrhopetalum elatum Hook. f.		Epiphytic herb	2100		II		
204	Cirrhopetalum guttulatum Hook. f.		Epiphytic herb	1500		II		
205	Cirrhopetalum hookeri Duthie		Epiphytic herb	2500		II		
206	Cirrhopetalum maculosum Lindl.		Epiphytic herb	1800		II		
207	Cirrhopetalum refractum Zolling		Epiphytic herb	1800		II		
208	Coelogyne corymbosa Lindl.		Epiphytic herb	2500		II		

SN	Scientific name	Local name	Habit	Altitude (m)	IUCN	CITES	GoN	Endemism
209	Coelogyne cristata Lindl.		Epiphytic herb	1800		II		
210	Coelogyne flaccida Lindl.		Epiphytic herb	1800		II		
211	Coelogyne flavida Wall. ex Hook. f.		Epiphytic herb	2100		II		
212	Coelogyne fuscescens Lindl.		Epiphytic herb	1800		II		
213	Coelogyne ovalis Lindl.		Epiphytic herb	1800		II		
214	Coelogyne uniflora Lindl.		Epiphytic herb	2300		II		
215	Cryptochilus lutea Lindl.		Epiphytic herb	2300		II		
216	Cryptochilus sanguineus Wall.		Epiphytic herb	2100		II		
217	Cymbidium cyperifolium Wall. ex Hook. f.		Epiphytic herb	1700		II		
218	Cymbidium elegans Lindl.		Epiphytic herb	2400		II		
219	Cymbidium giganteum Wall. & Lindl.		Epiphytic herb	1500		II		
220	Cymbidium lancifolium Hook.		Epiphytic herb	1800		II		
221	Cymbidium longifolium D. Don		Epiphytic herb	2400		II		
222	Dendrobium amoenum Wall. ex Lindl.		Epiphytic herb	1700		II		
223	Dendrobium bicameratum Lindl.		Epiphytic herb	2100		II		
224	Dendrobium candidum Wall. ex Lindl.		Epiphytic herb	2100		II		
225	Dendrobium clavatum Wall. ex Lindl.		Epiphytic herb	1600		II		
226	Dendrobium densiflorum Lindl. ex Wall.	Sun gava	Epiphytic herb	1800		II		
227	Dendrobium denudans D. Don		Epiphytic herb	1800		II		

SN	Scientific name	Local name	Habit	Altitude (m)	IUCN	CITES	GoN	Endemism
228	Dendrobium heterocarpum Wall. ex Lindl.		Epiphytic herb	2100		II		
229	Dendrobium longicornu Lindl.		Epiphytic herb	2500		II		
230	Dendrobium pierardi Roxb.		Epiphytic herb	1600		II		
231	Dendrobium porphyrochilum Lindl.		Epiphytic herb	2300		II		
232	Diplomeris hirsuta Lindl.		Herb	2100		II		
233	Epigeneium amplum (Lindl.) Summerh.		Epiphytic herb	2000		II		
234	Epigeneium rotundatum (Benth.) Summerh.		Epiphytic herb	1800		II		
235	Eria bractescens Lindl.		Epiphytic herb	1800		II		
236	Eria confusa Hook. f.		Epiphytic herb	1800		II		
237	Eria convallarioides Lindl.		Epiphytic herb	2400		II		
238	Eria coronaria (Lindl.) Reichb. f.		Epiphytic herb	2000		II		
239	Eria excavata Lindl. ex Hook. f.		Epiphytic herb	1800		II		
240	Eria graminifolia Lindl.		Epiphytic herb	1800		II		
241	Eria paniculata Lindl. ex Wall.		Epiphytic herb	1300		II		
242	Esmeralda clarkei Reichb.		Epiphytic herb	2000		II		
243	Gastrochilus calceolaris (Sm.) D. Don		Epiphytic herb	1800		II		
244	Gastrochilus distichus (Lindl.) O. Kuntze		Epiphytic herb	2500		II		
245	Goodyera foliosa (Lindl.) Benth. ex Hook. f.		Herb	2200		II		

SN	Scientific name	Local name	Habit	Altitude (m)	IUCN	CITES	GoN	Endemism
246	Goodyera hemsleyana King & Pantl.		Herb	2200		II		
247	Goodyera repens (Lindl.) R. Brown		Herb	2200		II		
248	Goodyera secundiflora Lindl.		Herb	2200		II		
249	Habenaria arietina Hook. f.		Herb	2400		II		
250	Habenaria aristata Hook. f.		Herb	2300		II		
251	Habenaria bicornuta Hook. f.		Herb	2000		II		
252	Habenaria densa Wall. ex Lindl.		Herb	2700		II		
253	Habenaria dentata (Sw.) Schlecht.		Herb	1600		II		
254	Habenaria galeandra (Reichb. f.) Benth.		Herb	2000		II		
255	Habenaria latilabris (Lindl.) Hook. f.		Herb	2100		II		
256	Habenaria pectinata D. Don		Herb	2100		II		
257	Habenaria stenantha Hook. f.		Herb	2700		II		
258	Habenaria stenopetala Lindl.		Herb	2100		II		
259	Habenaria triflora D. Don		Herb	1700		II		
260	Herminium angustifolium (Lindl.) Benth. ex Hook.		Herb	2600		II		
261	Herminium monophyllum (D.Don) Hunt et Summerhayes		Herb	2000		II		
262	Herminium quinquelobum King & Pantl.		Herb	2300		II		
263	Ione bicolor Lindl.		Ephiphytic herb	1800		II		

SN	Scientific name	Local name	Habit	Altitude (m)	IUCN	CITES	GoN	Endemism
264	Ione paleacea Lindl.		Ephiphytic herb	1800		II		
265	Liparis cordifolia Hook. f.		Ephiphytic herb	1700		II		
266	Liparis perpusilla Hook. f.		Ephiphytic herb	2400		II		
267	<i>Liparis resupinata</i> Ridely		Ephiphytic herb	2600		II		
268	Liparis viridiflora (Blume) Lindl.		Ephiphytic herb	2100		II		
269	Luisia teretifolia Gaud.		Ephiphytic herb	1700		II		
270	Malaxis acuminate D. Don		Herb	1700		II		
271	Malaxis cylindrostachya (Lindl.) Kuntze		Herb	2300		II		
272	Malaxis josephiana (Reichb. f.) O. Kuntze		Herb	1300		II		
273	Malaxis khasiana (Hook. f.) O. Kuntze		Herb	1500		II		
274	Malaxis muscifera (Lindl.) O. Kuntze		Herb	2500		II		
275	Monomeria barbata Lindl.		Epiphytic herb	1800		II		
276	Nervillia scottii (Reichb. f.) Schltr.		Epiphytic herb	1400		II		
277	Oberonia ensiformis (Sm.) Lindl.		Epiphytic herb	1400		II		
278	Oberonia iridifolia (Roxb.) Lindl.		Epiphytic herb	1300		II		
279	Oberonia myosurus Lindl.		Epiphytic herb	1700		II		
280	Oberonia rufilabris Lindl.		Epiphytic herb	1700		II		
281	Oreorchis foliosa (Lindl.) Lindl.		Herb	2400		II		
282	Otochilus alba Lindl.		Epiphytic herb	2100		II		
283	Otochilus fusca Lindl.		Epiphytic herb	1800		II		

SN	Scientific name	Local name	Habit	Altitude (m)	IUCN	CITES	GoN	Endemism
284	Otochilus porrecta Lindl.		Epiphytic herb	2400		II		
285	Panisea parviflora Lindl.		Epiphytic herb	2100		II		
286	Peristylus constrictus Lindl.		Herb	1600		II		
287	Peristylus falax Lindl.		Herb	1700		II		
288	Peristylus goodyeroides (D. Don) Lindl.		Herb	1400		II		
289	Phalaenopsis taenialis (Lindl.) Christenson & Pradhan		Epiphytic herb	2100		II		
290	Pholidota articulata Lindl.		Epiphytic herb	2100		II		
291	<i>Pholidota griffithii</i> Hook. f.		Epiphytic herb	2100		II		
292	Pholidota imbricata (Roxb.) Lindl.		Epiphytic herb	1700		II		
293	<i>Pholidota protracta</i> Hook. f.		Epiphytic herb	2100		II		
294	Platanthera bakeriana (King & Pantl.) Kraenzl.		Herb	2100		II		
295	Pleione hookeriana (Lindl.) O. Kuntze		Epiphytic herb	2600		II		
296	Pleione humilis (Sm.) D. Don		Epiphytic herb	2600		II		
297	Pleione praecox (Sm.) D. Don		Epiphytic herb	2000		II		
298	Rhynchostylis retusa Blume		Epiphytic herb	2000		II		
299	Satyrium nepalense D. Don		Herb	2100		II		
300	Spiranthes sinensis (Pers.) Ames		Herb	2100		II		
301	Sunipia scariosa Lindl.		Epiphytic herb	1400		II		
302	Thunia alba (Lindl.) Reichb. f.		Epiphytic herb	2100		II		

SN	Scientific name	Local name	Habit	Altitude (m)	IUCN	CITES	GoN	Endemism
303	Vanda alpina Lindl.		Epiphytic herb	1400		II		
304	Vanda cristata Lindl.		Epiphytic herb	1700		II		
305	Vandopsis undulata (Lindl.) J. J. Smith		Epiphytic herb	2100		II		
Pont	ederiaceae							
306	Monochoria vaginalis (Burm. f.) Presl		Aquatic herb	1400				
Pota	mogetonaceae							
307	Potamogeton crispus L.		Aquatic submerged herb	1600				
308	Potamogeton polygonifolius Pourr		Aquatic, floating or submerged herb	1400				
Smila	acaceae							
309	Smilax aspera L.	Kukur daino	Climbing shrub	1500				
310	Smilax ferox Wall. ex Kunth		Climbing shrub	2000				
311	Smilax glaucophylla Klozsch in Reise		Climbing shrub	1900				
312	Smilax lancaefolia Roxb.	Chhatiwan	Climbing shrub	1500				
313	Smilax menispermoidea A. DC.	Kukur daino	Climbing shrub	1500				
314	Smilax osmastonii Wang and Tang		Climbing shrub	2000				
315	Smilax perfoliata Loureiro		Climbing shrub	1500				
316	Smilax rigida Wall. ex Kunth		Shrub	2500				
Zing	iberaceae							
317	Cautleya gracilis (Smith) Dandy	Sano saro, Pani saro	Herb	2100				
318	Cautleya spicata (Smith) Baker	Sano saro,	Herb	2100				

SN	Scientific name	Local name	Habit	Altitude (m)	IUCN	CITES	GoN	Endemism
319	Curcuma angustifolia Roxb.	Bakhre saro	Herb	1300				
320	<i>Globba clarkei</i> Baker	Devi saro	Herb	1400				
321	Globba racemosa Sm.	Lahare pria ghans	Herb	2000				
322	Hedychium ellipticum Hamilt. ex Rees	Rato saro	Herb	1900				
323	Hedychium spicatum Buch Ham. ex Rees	Pankha phul	Herb	1900				
324	Roscoea alpina Royle		Herb	2600				
325	Roscoea purpurea J. E. Smith	Rasgari	Herb	2200				

### Gymnosperm flora of Shivapuri Nagarjun National Park

SN	Scientific name	Habit	Altitude	Local name	IUCN	CITES	GoN	Endemism
Pina	ceae							
1	Abies spectabilis (D. Don) Mirb.	Tree	2800	Gobre Salla				
2	Cedrus deodara (Roxb. ex D. Don) G. Don	Tree	1500	Devdaru				
3	Pinus roxburghii Sargent	Tree	1500- 2100	Khote Salla				
4	Pinus wallichiana A. B. Jacks	Tree	2000	Khote Salla				
Podo	carpaceae							
5	Podocarpus neriifolius D. Don	Tree	1700	Gunsi		III		
Taxa	Taxaceae							
6	Taxus wallichiana Zucc.	Tree	2100- 2800	Lauth Salla, Barme Salla	EN	II	P	

### Pteridophytic flora of Shivapuri Nagarjun National Park

SN	Scientific name	Nepali name	Habit	Elevation	IUCN	CITE	GoN	Endemism
Aspl	eniaceae						'	
1	Asplenium bullatum Wall. ex Mett.		Terrestrial	1800				
2	Asplenium ensiforme Wall. ex Hook. & Grev.		Terrestrial & epiphytic	2100- 2700				
3	Asplenium indicum Sledge		Terrestrial & epiphytic	2100- 2700				
4	Asplenium laciniatum D. Don		Mostly epiphytic	1500- 2100				
5	Asplenium tenuifolium D. Don.		Terrestrial	2500				
6	Asplenium unilateral Lam.		Terrestrial	2600				
7	Asplenium varians Wall. ex Hook. & Grev.		Terrestrial	1500				
Athy	riaceae							
8	Athyrium drepanopterum (Kunze) A. Brown ex Milde		Terrestrial	1500				
9	Athyrium foliolosum (Wall.) Moore		Terrestrial	2500				
10	Athyrium macrocarpon (Bl.) Bedd.		Terrestrial	2000				
11	Athyrium nigripes (Bl.) Moore		Terrestrial	1500				
12	Athyrium pectinatum (Wall. ex Mett.) Bedd.		Terrestrial	1800				
13	Athyrium schimperi (A. Br.) Moug. ex Free		Terrestrial	1550				
14	Athyrium setiferum C. Chr.		Terrestrial	2300				
15	Athyrium thalypteroides (Michx.)		Terrestrial	2150				
16	Diplazium esculentum (Retz.) Presl.		Terrestrial	2000				
17	Diplazium japonicum (Thunb.) Bedd.		Terrestrial	2000				

SN	Scientific name	Nepali name	Habit	Elevation	IUCN	CITE	GoN	Endemism
18	Diplazium lanceum (Thunb.) Presl.		Terrestrial	1400				
19	Diplazium polypodioides Bl.		Terrestrial	1450				
20	Diplazium spectabile (Wall. ex Mett.) Ching		Terrestrial	2000				
21	Diplazium stoliczkae Bedd.		Terrestrial	2700				
22	Dryoathyrium boryanum (Willd.) Ching	Kalo neuro	Terrestrial	1500- 2400				
Blecl	hnaceae							
23	Woodwardia unigemmata (Makino) Nakai	Danthe unyu	Terrestrial	1350				
Cyat	heaceae							
24	Cyathea spinulosa Wall. ex Hook.		Terrestrial	2000		II		
Dava	ılliaceae							
25	Davallodes membranulosum (Wall. ex Hook.) Copel		Terrestrial	1900				
26	Araiostegia delavayi (Bedd. ex. Clarke & Bak.) Ching		Terrestrial	1800				
27	Araiostegia pseudo- cystopteris (Kunze) Copel		Terrestrial	1800				
28	Araiostegia pulchra (D. Don) Copel		Terrestrial	2100				
Denr	ıstaedtiaceae							
29	Dennstaedtia appendiculata (Wall.) J. Smith		Terrestrial	1600				
30	Dennstaedtia scabra (Wall.) Moore		Terrestrial	1600				
31	Lindsaea odorata Roxb.		Terrestrial	1800				
32	Sphenomeris chinensis (L.) Maxon		Terrestrial	1550				
Dryo	pteridaceae							
33	Arachniodes spectabilis (Ching) Ching		Terrestrial	1300				
34	Dryopteris apiciflora (Wall.) O. Kuntze		Terrestrial	2600				
35	Dryopteris atrata (Wall. ex Kuntze) Ching		Terrestrial	2600				
36	Dryopteris chrysocoma (Christ) C. Chr.		Terrestrial	1700				

SN	Scientific name	Nepali name	Habit	Elevation	IUCN	CITE	GoN	Endemism
37	Dryopteris cochleata (D. Don) C. Chr.		Terrestrial	1600				
38	Dryopteris khasiana Chr.		Terrestrial	1400				
39	Dryopteris marginata (Wall. ex Christ) Christ		Terrestrial	2700				
40	Dryopteris sparsa (D. Don) O. Kuntze		Terrestrial	1600 -1800				
41	Leucostegia immerse (Wall.) Presl	Chamsure unyu	Terrestrial	1800				
42	Olendra neriiformis Cav.		Terrestrial	1400- 1800				
43	Peranema cyatheoides D. Don		Terrestrial	2600				
44	Polystichum lantum D. Don		Terrestrial	1600				
45	Polystichum neobatum Nakai		Terrestrial	2700				
46	Polystichum obliquum (D. Don) Moore		Terrestrial	2500				
47	Polystichum setiferum (Forsk.) Moore		Terrestrial	2500				
48	Polystichum squarrosum (D. Don) Fee		Terrestrial	1300- 1800				
49	Polystichum thomsonii (Hook. f.) Bedd.		Terrestrial	2500				
Equi	setaceae							
50	E. diffusum D. Don	Kukure jhar, Ankhe jhar	Herb	2000				
51	Equisetum debile Roxb.	Thalche jhar, Ankhe jhar	Herb	2000				
Gleio	cheniaceae							
52	Dicranopteris linearis (Burm.) Undrew.		Creeping herb	1800				
53	Gleichenia glauca (Thunb.) Hook.		Very large fern	2700				
Hym	enophyllaceae							
54	Crepidomanes latealatum (V. D. Bosch) Copel		Herb	1400				
55	Mecodium badium (Hook. & Grev.) Copel		Herb	2600				

SN	Scientific name	Nepali name	Habit	Elevation	IUCN	CITE	GoN	Endemism
56	Mecodium polyanthus (Sw.) Copel		Herb	2500				
57	Vandenboschia radicas (Sw.) Copel		Herb	2400				
Lyco	podiaceae							
58	Lycopodium cernuum L.	Naagbeli	Creeping herb	1500				
59	Lycopodium clavatum L.	Naagbeli	Creeping herb	2500				
60	Lycopodium hamiltonii Spreng.		Epiphytic herb	2100				
61	Lycopodium serratum Thunb.		Terrestrial herb	2100				
62	Lycopodium subulifolium Wall. ex Hook. & Grev.		Epiphytic herb	1950				
Nepl	rolepidaceae							
63	Nephrolepis cordifolia (L.) Presl		Terrestrial	1800				
Oph	ioglossaceae							
64	Botrychium lanuguinosum Wall. ex Hook. & Grev		Terrestrial herb	1500				
65	Botrychium multifidum (Gmel.) Rupr.		Terrestrial herb	1800				
66	Ophioglossum petiolatum Hook.	Jibre saag	Terrestrial herb	2000				
67	Ophioglossum reticulatum L.	Jibre saag	Terrestrial herb	2000				
Poly	podiaceae							
68	Arthromeris himalayensis (Hook.) Ching		Terrestrial & epiphytic	2200				
69	Arthromeris wallichiana (Spr.) Ching		Terrestrial & epiphytic	1400- 1450				
70	Colysis hemionitidea Presl.		Terrestrial	1400				
71	Colysis latiloba (Ching) Ching		Terrestrial	1300- 1500				
72	Crypsinus ebinepis (Hook.) Copel.		Terrestrial & epiphytic	2200- 2700				
73	Crypsinus hastatus Thunb.		Terrestrial & epiphytic	2100- 2500				
74	Crypsinus malacodon Copel.		Epiphytic	1700				
75	Ctenopteris subfalcata (Bl.) Kuntze		Epiphytic & terrestrial	2200- 2600				

SN	Scientific name	Nepali name	Habit	Elevation	IUCN	CITE	GoN	Endemism
76	Drynaria mollis Bedd.		Mostly	2100				
			epiphytic					
77	Drynaria propinqua (Wall.		Epiphytic &	1500				
	ex Mett.) J. Smith		terrestrial					
78	Lepisorus kashypii (Mehra)		Epiphytic &	2000				
	Mehra		terrestrial	1.600				
79	Lepisorus loriformis (Wall.		Epiphytic & terrestrial	1600				
90	ex Mett) Ching			1550				
80	Lepisorus nudus (Hook.) Ching		Epiphytic & terrestrial	1550				
81	Loxogramme involuta (D.		Epiphytic &	1550				
	Don) Presl.		terrestrial	1330				
82	Microlepia speluncea (L.)		Terrestrial	1600				
	Moore							
83	Microlepia strigosa		Terrestrial	1600				
	(Thunb.) Presl							
84	Microsorum cuspidatum		Epiphytic &	1800				
	(D. Don) Tagawa		terrestrial					
85	Microsorum normale (D.		Epiphytic &	2000				
	Don) Ching		terrestrial					
86	Polypodium amoenum		Epiphytic &	1800				
0.5	Wall. ex Mett.		terrestrial	2120				
87	Polypodium argutum Wall. ex Hook.		Epiphytic & terrestrial	2130				
00				1500				
88	Polypodium lachnopus Wall. ex Hook.		Epiphytic & terrestrial	1300				
89	Pyrrosia beddomeana		Epiphytic &	1400				
	(Gies.) Ching		terrestrial	1700				
90	Pyrrosia flocculosa (D.		Epiphytic	1550				
	Don) Ching		2919119414	1000				
91	Pyrrosia mannii (Gies.)		Epiphytic	1500				
	Ching							
92	Pyrrosia mollis (Kuntze)		Epiphytic &	1500				
	Ching		terrestrial					
Pteri	idaceae							
93	Adiantum capillus-veneris	Pakhale	Terrestrial	1500				
	L.	unyu	herb					
94	Adiantum caudatum L.		Terrestrial	1500				
			herb			-		
95	Adiantum edgeworthii		Terrestrial	1500				
0.5	Hook.	17.	herb	2000				
96	Adiantum philippense L.	Kani unyu	Terrestrial	2000				
			herb					

SN	Scientific name	Nepali name	Habit	Elevation	IUCN	CITE	GoN	Endemism
97	Antrophyum reticulatum (Forst.) Kaulf.		Epiphytic	1400				
98	Cheilianthes albomarginata C.B. Clarke	Rani syuka	Terrestrial herb	1500				
99	Cheilianthes anceps Blanf.	Rani unyu	Terrestrial herb	1500				
100	Cheilianthes farinosa (Forssk.) Kaulf.		Terrestrial herb	1800				
101	Cheilianthes rufa D. Don	Sunauli unyu	Terrestrial herb	1800				
102	Cheilianthes tenuifolium (Burm.) Sw.		Terrestrial herb	1800				
103	Coniogramme caudate (Wall ex. Ettingsch) Ching		Terrestrial herb	2500				
104	Coniogramme intermedia Hieron.		Terrestrial herb	1700				
105	Onychium contiguum C. Hope		Terrestrial	1600				
106	Onychium japonicum (Thunb.) Kunze		Terrestrial	1800				
107	Onychium lucidum (D. Don) Spreng.		Terrestrial	1100				
108	Onychium siliculoslum (Desv.) C. Chr.		Terrestrial	1800				
109	Pteridium aquilinum (L.) Kuhn		Terrestrial	1800				
110	Pteris aspericaulis Wall ex. Agardh		Terrestrial	1500				
111	Pteris biureta L.		Terrestrial	1400				
112	Pteris cretica L.		Terrestrial	1550				
113	Pteris geminata Wall.		Terrestrial	1400				
114	Pteris pellucida Presl.		Terrestrial	2600				
115	Pteris quadriaurita Retz.		Terrestrial	2600				
116	Pteris wallichiana Agardh		Terrestrial	2600				
Schiz	zaeaceae							
117	Lygodium japonicum (Thunb.) Sw.		Climbing herb	1300				
Selag	ginellaceae							
118	Selaginella biformis A. Br. ex Kuhn		Creeping herb					
119	Selaginella chrysocaulos Hook. & Grev.			1500				
120	Selaginella monospora Spring			2400				

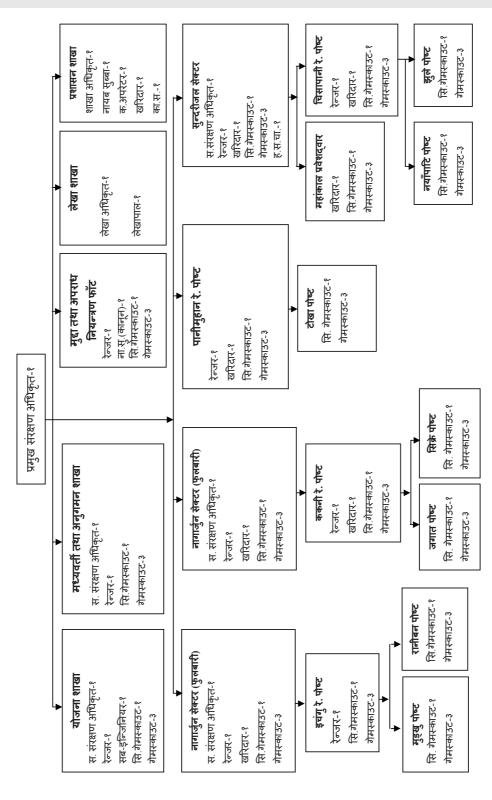
SN	Scientific name	Nepali name	Habit	Elevation	IUCN	CITE	GoN	Endemism
121	Selaginella subdiaphana (Wall.) Spring			2100				
Tecta	riaceae							
122	Tectaria macrodonta (Fee) C. Chr.		Terrestrial	1800				
123	Tectaria polymorpha (Wall.) Copel.		Terrestrial	1550				
Thel	ypteridaceae							
124	Thelypteris auriculata (J. Smith) K. Iwats.		Terrestrial	2700				
125	Thelypteris dentata (Forsk.) St. John.		Terrestrial	1500				
126	Thelypteris erubescens (Wall. ex Hook) Ching		Terrestrial	1700				
127	Thelypteris esquirolli (Christ) Ching		Terrestrial	1700				
128	Thelypteris molliuscula (Kuhn) K. Iwats.		Terrestrial	1300- 1550				
129	Thelypteris xylodes (Kuntze) Ching		Terrestrial	1500				
Vitta	riaceae							
130	Vittaria elongata Sw.		Epiphytic	1800				
131	Vittaria flexuosa Fee		Epiphytic	1800				

# $_{\text{ANNEX}}10$

### Macrofungi species of Shivapuri Nagarjun National Park

SN	Species	Common name
Agario	caceae	'
1	Agaricus haemorrhoidarius Schulzer	
2	Bovista pila Berk. & M. A. Curtis	Thumbling Puffball
3	Lepiota ochraceofulva P. D. Orton	
4	Microlepiota rhacodes (Vittad.) Singer	Shaggy Parasol
Aman	itaceae	
5	Amanita phalloides (Vaill. ex Fr.) Link	
6	Amanita smithiana Bas	
7	Amanita vaginata (Bull.) Sutara	
Boleta	ceae	
8	Boletus chrysenteron (Bull.) Sutara	Red Cracking Bolete
9	Xerocomus badius	
Canth	arellaceae	
10	Cantharellus cibarius Fr.	Golden Chanterelle
Hygro	phoraceae	·
11	Chrysomphalina chrysophylla (Fr.) Clemencon	Golden-gilled Gerronema
Hyme	nochaetaceae	·
12	Coltricia cinnamonea (Pers.) Murrill	Fairy Stool
Lyoph	yllaceae	
13	Calocybe chrysenteron (Bull.) Singer	Yellow Domecap
Merul	iaceae	
14	Omphalotus olearius (DC.) Sing	Jack-o-Lantern
Rhizo	pogonaceae	
15	Abortiporus biennis (Schwein.) Murrill	
Russu	laceae	
16	Rhizopogon luteolus Fr. & Nordholm	False Truffles
17	Russula delica Fr.	Milk-white Brittlegill
18	Russula emetica (Schaeff.) Pers.	Vomiting Russula
19	Russula fragilis (Pers.) Fr.	Fragile Brittlegill
20	Russula sororia Fr.	
Sterea	ceae	
21	Stereum hirsutum (Willd.) Pers.	
Thelep	phoraceae	
22	Thelephora fuscella (Cesati) Lloyd	

### Organisational Structure of SNNP



# Names of Buffer zone User Committees and Number of User Groups under each Committee:

S. No	Name of BZUC/ VDC	Number of BZUGs	Number of HHs	Femal	lation ( le and I red by	Male)	Remarks
				Female	Male	Total	
1.0	Sundarijal-S	hivapuri U	Jser Comi	mittee			(Number of UG- 42)
1.1	Nayapati	15	544	751	822	1573	Ward 1, 3, 9 of Nayapati Rural Municipality and Ward 4 and 6 of Gokarneshwar Municipality
1.2	Baluwa	10	313	716	721	1437	Ward 1, 5 and 7 of Baluwa Rural Municipality and Ward 7 and 8 of Gokarneshwar Municipality
1.3	Sundarijal	17	605	932	927	1859	Ward 1 to 7 of Sundarijal Rural Municipality and Ward 1, 2 and 3 of Gokarneshwar Municipality
	Total	42	1462	2399	2470	4869	
2.0	Chisapani-Sh	nivapuri U	ser Comn	nittee			(Number of UG- 20)
2.1	Likhu	4	222	564	535	1099	Ward 7, 8 and 9 of Likhu Rural Municipality
2.2	Chhap	10	422	1053	1177	2230	Ward 1-9 of Chhap Rural Municipality
2.3	Talakhu	6	521	1156	1195	2351	Ward 1-4 and 7 of Talakhu Rural Municipality
	Total	20	1165	2773	2907	5680	
3.0	Ichangu Nar	ayan User	Committ	ee			(Number of UG- 33)
3.1	Ichangu Narayan	33	1128	2350	2387	4737	Ward 1- 9 of Ichangu Narayan Rural Municipality and Ward 1-3 of Nagarjun Municipality
4.0	Kakani-Okh	<del>, -</del>		1			(Number of UG- 27)
4.1	Okharpauwa	18	697	1624	1687	3311	Ward 1 to 3, 7 and 9 of Okharpauwa Rural Municipality

S. No	Name of BZUC/ VDC	Number of BZUGs	Number of HHs	Fema cove	lation ( le and I red by	Male) UGs	Remarks
	VDC	bzeds		Female	Male	Total	
4.2	Kakani	9	355	844	877	1721	Ward 6, 7 and 9 of Kakani Rural Municipality
	Total	27	1052	2468	2564	5032	
5.0	Bishnu-Chap	ali User C	ommittee	:		(Nı	imber of UG- 17)
5.1	Chapali Bhagrakali	7	461	1324	1228	2552	Ward 3 to 7 of Bishnu-Chapali Rural Municipality and Ward 1 and 2 of Budhanilkantha Municipality
		***	<u> </u>			(A.I.	1 41/2 45
6.0	Gurje Bhanj	T -			0.7.4		mber of UG- 25)
6.1	Samundradevi	8	346	856	854	1710	Ward 1 to 3 and 9 of Samundradevi Rural Municipality
6.2	Sikre	5	248	643	602	1245	Ward 1-4 of Sikre Rural Municipality
6.3	Sunkhani	7	310	790	886	1676	Ward 1, 2, 4 and 7 of Sunkhani Municipality
6.4	Thanapati	5	231	514	581	1095	Ward 1 and 2 of Thanapati Municipality
	Total	25	1135	2803	2923	5726	
7.0	Ramkot, Bhi			Deurali			` ′
7.1	Chhatra Deurali	8	292	634	688	1322	Ward 6 and 7 of CDeurali Rural Municipality
7.2	Ramkot	4	156	286	315	601	Ward 8 and 9 of Ramkot Rural Municipality and Ward 8 of Nagarjun Municipality
7.3	Bhimdhunga	4	332	659	748	1407	Ward 2, 7, 8 and 9 of Bhimdhunga Rural Municipality and Ward 7, 10 and 11 of Nagarjun Municipality
	Total	16	780	1579	1751	3330	
8.0	Manichud-K			1			(Number of UG- 36)
8.1	Bajrayogini	9	326	720	766	1486	Ward 8 of Bajrayogini Rural Municipality and 12 & 13 Wards of Shankharapur Municipality

S. No	Name of BZUC/ VDC	Number of BZUGs	Number of HHs	Fema	lation ( le and l red by	Male)	Remarks
	VDC	bzugs		Female	Male	Total	
8.2	Gagalphedi		874	1849	1875	3724	Ward 2 of Gagalphedi Rural Minicipality anad Ward 1 of Kageshwari-Manahara Municipality
8.3	Lapsiphedi		323	811	774	1585	Ward 2 & 3 of Lapsiphedi Rural Municipality and Ward 3 & 4 of Shankharapur Municipality
	Total	36	1523	3380	3415	6795	
0.0	~		~ .				27 1 2772 (0)
9.0	Goldhunga-J						(Number of UG- 40)
9.1	Goldhunga	29	966	2215	2306	4521	Ward 2, 4, 4Kha, 5Ka, 5Kha, 6 and 9 of Goldhunga Rural Municipality & Ward 6 to 8 of Kakani Municipality
9.2	Jeetpur	11	494	1128	1211	2339	Ward 1 to 5 and 6 of Jeetpur Rural Municipality & Ward 6 to 8 of Tarakeshwar Municipality
	Total	40	1460	3343	3517	6860	
10.0	Sindhu-Shiva	<u>^</u>					(Number of UG- 18)
10.1	Haibung	6	294	784	788	1572	Ward 1,2,4,7 and 8 of Haibung Rural Municipality
10.2	Bhotechaur	12	583	1437	1336	2973	Ward 1,5,7,8, and 9 of Bhotechaur Municipality
	Total	18	877	2221	2124	4545	
11.0	Boudeshwar	Mahadev					(Number of UG- 32)
11.1	Tokha- Chandreshwari	2	132	345	346	631	Ward 2 and 6 of Chandeshwari Rural Municipality, Ward 3 of Tokha Municipality and Ward 1 of Budhanilkantha Municipality
11.2	Jhor- Mahankal	15	681	1602	1710	3312	Ward 1 to 9 of Jhor-Mahankal Rural Municipality and Ward 1 and 2 of Tokha Municipality
11.3	Sangla	12	411	897	912	1809	Ward 1 to 4 and 8 of Sangla Rural Municipality
11.4	Kavresthali	3	147	361	397	758	Ward 1,3 and 4 of Kavresthali Rural Municipality
	Total	32	1371	3205	3365	6510	
G	rand Total	296	12414	27845	28678	56636	

# Activitites and Budget for the Management Plan of Shivapuri Nagarjun National Park

CAL					Total	Amount in	Year 1	r1	Year 2	r 2	Yes	Year 3	Yes	Year 4	Year 5		-
	ACHVILIES		Quantity	Kare	Amount	Thousands Quantity Amount Quantity Amount Quantity Amount Quantity Amount Quantity Amount	Quantity		кешагк								
_	Infrastructure Construction /Maintenace and Fascilities Improvement																
1		nace and	d Fascilitie	ss Improven	nent												
а	Post Constrution work	No	7	0000009	42000000	42000	4	24000	1	0009	1	0009		0009			
	Post Renovation work	No	1	1500000	1500000	1500	1	1500									
p	Range Post Construction Work	No	5	8500000	42500000	42500	1	8500	2	17000	1	8500	1	8500			
၁	Sector Office Construction	No	3	10500000	31500000 31500	31500	1	10500	1	10500	1	10500					
р	Security Guard Post Construction	No	5	2000000	25000000 25000	25000	1	2000	1	2000	1	2000	1	2000	1	2000	
o	Office Building Construction	No	-	15000000	15000000 15000	15000	-	15000									
f	Guest House Constrution	No	1	7000000	7000000	7000										7000	
ac	Staff Quarter	No	1	15000000	15000000 15000	15000							0.5	7500	0.5	7500	
h	Office /Post Building	Year	5	2000000	10000000 10000	10000	1	2000	1	2000	1	2000	1	2000	1	2000	
	and other fascilities (Toilet, Drinking Water etc.)																
	Maintenance work																

Jomonfre	Nelliairs																	
Year 5		200		750	22750		006	1800	200	400	200	3800			400	400	100	400
Yes	Quantity			S			36	12	1	2	1					1	_	20
Year 4	Amount	200		750	30250		006	1800	200	400	200	3800			400	400	100	400
Yes	Quantity			v			36	12	1	2	1					1		20
Year 3	Amount   Quantity   Amount   Quantity   Amount   Quantity   Amount	200	2000	750	35250		006	1800	200	400	200	3800			400	400	100	400
Ye	Quantity			v			36	12	1	2	1				П	1	_	20
Year 2	Amount	200		750	41750		006	1800	200	400	200	3800			400	400	100	400
Ne Ye	Quantity			S			36	12	1	2	1					1		20
Year 1	Quantity Amount Quantity	200		750	67750		006	1800	200	400	200	3800			400	400	100	400
				5			36	12	1	2	1					1		20
Amount in	Thousands	2500	2000	3750	197750		4500	0006	2500	2000	1000	19000			2000	2000	200	2000
Total	Amount	2500000	2000000	3750000	197750000		4500000	0000006	2500000	2000000	1000000	19000000			2000000	2000000	200000	2000000
Doto	Nate	200000	2000000	150000			25000	150000	500000	200000	200000				400000	400000	100000	20000
Onentitu	Quantily	S		25			180	09	5	10	5				5	5	\$	100
*		Year	No	No			Km	Km	Place	Place	Place				Times	Times	Times	Нас
A	ACUVIUES	Security Guard Post Maintenance work	Custody Building Maintenance work	Solar Electriith installation in office and Post	Sub-Total=	Road/trails construction & improvement	Forest road Maintenance work	All weather road improvement work	Retaining/Breast wall	Causeway Construction	Wooden Bridge Construction Work	Sub-Total=	Habitat Management	Wetland Management	Conservation Pond/Water hole	River Sanitation	Co-ordination and networking to regulate Query and sand/Gravel excavation,	Grassland Management
No	NIC	1	· í	K		1.2	а	þ	3	p	e		2	а				þ

S.Inomo(	Remarks																	
					200		150	100	100	100	100	200	100	100		2450		
Year 5	Quantity Amount				1			1	1	1	1	1	1	1				
Year 4	Amount		300		200		150	100	100	100	100	200	100	100		2750		
Yes	Quantity							1	1		1	1	1					
Year 3	Quantity Amount Quantity Amount			1000	200		150	100	100	100	100	200	100	100	200	3650		
Ye							1	1	1		1	1	1		1			
Year 2	Amount		009	1000	200		150	100	100	100	100	200	100	100		4050		
Ye	Quantity		2					1	1		1	1	1					
Year 1	Quantity Amount			1000	200		150	100	100	100	100	200	100	100	200	3650		
Ye	_			-			-	1	1		1	1			1			
Amount in	Thousands		006	3000	1000		750	200	500	200	500	1000	500	500	400	16550		
Total	Amount		000006	3000000	1000000		750000	500000	500000	200000	500000	1000000	500000	500000	400000	16550000		
Data	Nate		300000	1000000	200000		150000	100000	100000	200000	100000	200000	100000	100000	200000			
O. con tite.	Çuallıtığ		3	3	5		5	5	5	1	5	5	5	5	2			
			Place	Place	Times		Times	Times	Times	Times	Times	Times	Times	Times	Times			
A desirable of	ACHVINES	Forest management	Quercus restoration	Pine Forest conversion	Seed traping and seedling promotion	Fire management	Equipment purchase	Co-ordination with ug,uc,local stakeholders and security official	Fire Field Gear for staff	Fire management Plan Preparation	Burning Material Collection	Fire line maintenace work	Mobiliazation of staff, security and local user's	Media Campaign for fire prevention	Fire fighting trainings	Sub-Total=	Species Conservation ,Research and Monitoring Activities	Research
S		၁				р											3	а

210000	Remarks																				
		1250				300				100				100							50
Year 5	Quantity Amount	1								1				1							1
r 4	Amount		200							100	300	300		100						50	
Year 4	Quantity		1							1	1	1		1						1	
Year 3	Quantity Amount Quantity Amount				300			300		100			1000	100					50		
Yes					1			1											1		
Year 2	Amount			200					200	100				100				50			
Yes	Quantity			1					1	1				1				1			
Year 1	Quantity Amount	1250					200			100				100	200		50				
Yes		1													1		1				
Amount in	Thousands	2500	200	200	300	300	200	300	200	500	300	300	1000	200	200		50	50	50	50	50
Total	Amount	2500000	200000	200000	300000	300000	200000	300000	200000	500000	300000	300000	1000000	500000	200000		50000	50000	50000	50000	50000
Doto	Kale	1250000	200000	200000	300000	300000	200000	300000	200000	100000	300000	300000	1000000	100000	200000		50000	50000	50000	50000	50000
7.0.7	Quantiny	2	1	1	1	1		1	1	5	1	1	1	5	1		1	1	1	1	1
		Times	Times	Times	Times	Times	Times	Times	Times	Times	Times	Times	Times	Times	Times		Times	Times	Times	Times	Times
20 \$4 \$1.00 V	ACHVILLES	Common Leopard count	Clouded Leopard study	Himalayan Black Bear	Small Mammals Study	Reptiles and Amphibians Study	Pangolin Study	Fish and aquatic life study	Sambar Population and Habitat Study	Birds	Inscets	Vegetation dynamics	Carrying capacity / radio collar	Mid-winter Water Bird Count	Study on Tourism Impact in SNNP	Monitoring	Common leopard conservation	Clouded leoparad conservation	Pangolian conservation	Spiny babbler consevation	Vulture Conservation
NO.	NIC															q					

	Remarks		1800			300	100	200		200			008	300	800
Year 5	Quantity Amount Quantity Amount Quantity Amount Quantity Amount Quantity Amount						-	2							
Year 4	Amount		1050			300	100	200		200			800	800	800
Ye	Quantity						1	2							-
Year 3	Amount		1850			300	100	200		200		000	000	000	4000
Yes	Quantity					-	-	2		-					-
Year 2	Amount	100	750			300	100	200		200		800			4000
Yea	Quantity					_	-	2							1
r1	Amount		1900		300	300	100	300	500	200	300	2000			4000
Year 1	Quantity					1	-	3	1		1				-
Amount in	Thousands	100	7350		300	1500	500	1100	200	1000	300	5200			20000
Total	Amount	100000	7350000		300000	1500000	200000	1100000	200000	1000000	300000	5200000			20000000
	Kate	100000			300000	300000	100000	100000	200000	200000	300000				4000000
	Quantify	_			1	S	5	11	1	5	1				\$
	nmit	Times			Times	Times	Times	No	Times	Times	Times				Area
	Activities	Prey species conservation	Sub-Total=	Strengthening intelligence network and Anti-Poaching	Encroachment data base update and Control	Mobility(Sweep operation, Long range patrolling, Day Night Patrolling)	Initiating Real time smart patrolling	Mobiliazation and Strengthening of CBAPO	Equipment for Anti-poaching Operation(Night vision Bionacular, Tent, Sleeping bags, Cameras)	Information Collection, Purchasing	Preparation of SNNP Regulation	Sub-Total=		Human Wildlife Conflict	Human Wildlife Conflict Boundary Wall maintenance Work
	Z			4										5	w

	Antivition	+iuii	Onontity		Total	Amount in	Year 1	ır 1	Yea	Year 2	Year 3	r3	Year 4	r 4	Year 5	ır 5	Domonle
	Acuvines		Quantity	Nate	Amount	Thousands		Quantity Amount	Quantity	Amount Quantity Amount	Quantity	Amount	Quantity Amount	Amount	Quantity	Quantity Amount remains	Nellialks
-≅	Sub-Total=				20500000	20500		4500		4000		4000		4000		4000	
-23	Eco-Tourism																
	Cultural Heritage Site conservation	Place	15	300000	4500000	4500	3	006	3	006	3	006	3	006	3	006	
:==	Signage improvement Work	Times	5	400000	2000000	2000		400		400		400		400	-	400	
1.0 .9	Tourist Bishram Sthal Construction	Place	5	200000	2500000	2500	1	200	-	500		500		200	-	200	
	Interpretation Centre Development	No	1	10000000	10000000	10000							-	10000			
1,0 5	Foot trail improvement work	M	1000	10000	10000000	10000	200	2000	200	2000	200	2000	200	2000	200	2000	
S 63	Waste management(Plastic restriction)	Times	5	300000	1500000	1500	1	300	1	300	1	300	1	300	1	300	
1	Preparation of Eco-Tourism Plan of SNNP	Times	1	200000	200000	500	1	500									
6 9	Toilet Fascility development	Place	5	300000	1500000	1500	1	300	1	300	1	300	1	300	1	300	
, a	Developed tented Camp Fascilities in Specified Core area sites.	Place	3	200000	1500000	1500	1	500		500			1	500			
V	View Tower Construction Work	Place	3	500000	1500000	1500			1	500			1	500	1	500	
<u>                                   </u>	Sub-Total=				35500000	35500		5400		5400		4400		15400		4900	
2 5	Conservation Awareness Programme																
ا ہو۔	Celebration days	Times	5	100000	500000	500	1	100	1	100	1	100	1	100		100	
a	Park establishment days	Times	5	200000	2500000	2500	1	500	1	500	1	500	1	500	1	500	
ر کر	Conservation education	Times	5	100000	200000	500		100		100		100	_	100	_	100	

Domoults	Nelliarks															
	Amount	100	100	100	200	200	1400						200		100	
Year 5	Quantity Amount	1		1		-									1	
r 4	Amount	100	100	100	200	200	1400					200	200		100	100
Year 4	Quantity	1	1	1		1						1	1		1	1
r3	Amount	100	100	100	200	200	1400				500		200	200	100	
Year 3	Quantity	1	1	1	_						1		_		1	
r 2	Amount	100	100	100	200	200	1400			300			200	200	100	
Year 2	Quantity	1	1	1	_					1				1	1	
1.	Quantity Amount Quantity Amount Quantity Amount Quantity Amount	100	100	100	200	200	1400		300				200	200	100	100
Year 1	Quantity	1	1	1		1							1	1	1	1
Amount in	Thousands	500	500	500	1000	1000	7000		300	300	500	200	1000	009	500	200
Total	Amount	200000	200000	200000	1000000	1000000	7000000		300000	300000	500000	200000	1000000	000009	500000	200000
Doto	Naic	100000	100000	100000	200000	200000			300000	300000	500000	200000	200000	200000	100000	100000
	Quantity	5	5	5	5	5			1	1	1	1	5	3	5	2
	1	Times	Times	Times	Times	Times			Times	Times	Times	Times	No	No	Times	Times
No official A	ACIMILES	Workshop with stakeholders	Brochure, Pamphlet about Conservation	Conservation awareness through local media	Eco-club Support	Audio-Visual Show	Sub-Total=	Capacity Building	GIS & RS Training	Census techniques training	Tranquillization	Appreciative Participatory Planning approach training	Fire fighting trainings	Capacity Building training on Wildlife Crime(Legal Procedure training, Wildlife Parts identification, Wilflife crime scenes investigation training)	Conflict management Training	Orientation Training for new recurits on Wildlife management Training
CN	NIC							8								

Prescription   Communication   Communication	7	7 77 77 4				Total	Amount in	Year 1	lr1	Year 2	r 2	Year 3	.3	Year 4	r 4	Year 5		-
Training on Wildlife         Times         4         100000         4000         400         900         1           Sub-Total=         Stocale Programmes         Times         5         200000         100000         1000         1         200         1           Awareness programme         Times         1         500000         100000         1000         1         200         1           Consultation meeting         Times         2         200000         150000         1         200         1           Clinate-forest-agriculture         Times         5         200000         150000         1         200         1           Clinate-forest-agriculture         Times         5         300000         150000         1         300         1           Integrated Pest         Times         5         300000         150000         1500         1         300         1           Clinate and Food security         Times         5         300000         150000         1500         1         300         1           Sub-Total=         Sub-Total=         Times         5         300000         150000         1000         1         100         1           Rive		ACHVINES		Çurantı		Amount	Thousands			Quantity	Amount	Quantity Amount Quantity Amount	Amount (	Quantity	Amount	Quantity Amount		Kemarks
Sub-Total=         4000000         4000         900           Special Programmes         Times         200000         1000000         1           Fisibility study         Times         1         500000         1000000         1           Consultation meeting         Times         5         200000         15000         1         500         1           Climate-forest-agriculture         Times         5         300000         15000         1         300         1           Integrated Pest         Times         5         300000         150000         1         300         1           Management and Smart         Farming Practices         Climate and Food security         Times         5         300000         15000         1         300         1           Programme         Establish Data Center         Place         1         2200000         150000         1         300         1           Sub-Total=         Sub-Total=         2500000         100000         2300         1         500         1           Riverside Plantation         Awareness programme         Times         5         100000         5000         1         500         1           Sub-Total=		Training on Wildlife Rescue	Times	4		400000	400				100	_	100	-	100		100	
Special Programmes         Times         5         200000         1000         1         200         1           Fisibility study         Times         1         500000         500000         1         200         1           Consultation meeting         Times         5         200000         150000         1         200         1           Climate-forest-agriculture         Times         5         300000         150000         1         300         1           Integrated Pest         Times         5         300000         150000         1         300         1           Management and Food security         Times         5         300000         150000         1         300         1           Programme         Establish Data Center         Place         1         2300000         150000         1         300         1           Sub-Total=		Sub-Total=				4000000	4000		006		006		1100		700		400	
Awareness programme         Times         5         200000         1000         1         200         1           Cinsultation meeting         Times         1         500000         500000         1         500         1           Climate-forest-agriculture         Times         5         200000         1500         1         200         1           Climate-forest-agriculture         Times         5         300000         15000         1         300         1           Integrated Pest         Times         5         300000         15000         1         300         1           Integrated Pest         Times         5         300000         15000         1         300         1           Farming Practices         Climate and Food security         Times         5         300000         1500         1         300         1           Establish Data Center         Programme         Farming Practices         1         2300000         1500         1         300         1           Sub-Total=         Area         2         500000         100000         1000         1         100         1           Sub-Total=         Times         3         500000	6	Special Programmes																
Fisibility study   Times   1   500000   5000   1   500   1   500   1   500   1   500   1   500   1   500   1   500   1   500   1   500   1   500   1   500   1   500   1   500   1   500   1   500   1   500   1   500   1   500   1   500   1   500   1   500   1   500   1   500   1   500   1   500   1   500   1   500   1   500   1   500   1   500   1   500   1   500   1   500   1   500   1   500   1   500   1   500   1   500   1   500   1   500   1   500   1   500   1   500   1   500   1   500   1   500   1   500   1   500   1   500   1   500   1   500   1   500   1   500   1   500   1   500   1   500   1   500   1   500   1   500   1   500   1   500   1   500   1   500   1   500   1   500   1   500   1   500   1   500   1   500   1   500   1   500   1   500   1   500   1   500   1   500   1   500   1   500   1   500   1   500   1   500   1   500   1   500   1   500   1   500   1   500   1   500   1   500   1   500   1   500   1   500   1   500   1   500   1   500   1   500   1   500   1   500   1   500   1   500   1   500   1   500   1   500   1   500   1   500   1   500   1   500   1   500   1   500   1   500   1   500   1   500   1   500   1   500   1   500   1   500   1   500   1   500   1   500   1   500   1   500   1   500   1   500   1   500   1   500   1   500   1   500   1   500   1   500   1   500   1   500   1   500   1   500   1   500   1   500   1   500   1   500   1   500   1   500   1   500   1   500   1   500   1   500   1   500   1   500   1   500   1   500   1   500   1   500   1   500   1   500   1   500   1   500   1   500   1   500   1   500   1   500   1   500   1   500   1   500   1   500   1   500   1   500   1   500   1   500   1   500   1   500   1   500   1   500   1   500   1   500   1   500   1   500   1   500   1   500   1   500   1   500   1   500   1   500   1   500   1   500   1   500   1   500   1   500   1   500   1   500   1   500   1   500   1   500   1   500   1   500   1   500   1   500   1   500   1   500   1   500   1   500   1   500   1   500   1   500   1   500   1   500		Awareness programme	Times	5	200000	1000000	1000	1	200	1	200	1	200		200		200	
Consultation meeting         Times         5         200000         10000         1         200         1           Climate-forest-agriculture         Times         5         300000         15000         1         300         1           Integrated Pest         Times         5         300000         15000         1         300         1           Management and Smart         Farming Practices         Times         5         300000         1500         1         300         1           Farming Practices         Climate and Food security         Times         5         300000         1500         1         300         1           Programme         Establish Data Center         Place         1         2300000         1500         1         100         1           Sub-Total=         Sub-Total=         Sub-Total=         So0000         100000         1000         1         100         1           Awareness programme         Times         5         100000         15000         1         100         1           Riverside Plantation         Area         2         500000         1500         1         100         1           Sub-Total=         Awareness programme		Fisibility study	Times	-	500000	500000	500	-	500									
Climate-forest-agriculture         Times         5         300000         15000         1500         1         300         1           programme programme and Smart Farming Practices         Times         5         300000         150000         1500         1         300         1           Climate and Food security Farming Practices         Times         5         300000         15000         1         300         1           Programme Establish Data Center         Place         1         2300000         2300         1         300         1           Sub-Total=         Sub-Total= <td< td=""><td></td><td>Consultation meeting</td><td>Times</td><td></td><td>200000</td><td>1000000</td><td>1000</td><td></td><td></td><td>1</td><td>200</td><td></td><td>200</td><td></td><td>200</td><td></td><td>200</td><td></td></td<>		Consultation meeting	Times		200000	1000000	1000			1	200		200		200		200	
conservation link-up programme         Times         5         300000         1500         1         300         1           Integrated Pest Management and Smart Farming Practices         Times         5         300000         1500         1         300         1           Climate and Food security Programme         Times         5         300000         1500         1         300         1           Sub-Total=         Sub-Total=         Area         2         500000         100000         300         1         1           Riverside Plantation         Area         2         500000         1500         1         300         1           Landslide treatment         Times         5         100000         500         1         300         1           Sub-Total=         Awareness programme         Times         5         100000         500         1         300         1           Sub-Total=         Avareness programme         Times         5         500000         1500         1         300         1           Sub-Total=         Avareness programme         No         3         500000         1500         1         500         1           Vehicle and Maintenance		Climate-forest-agriculture	Times	5	300000	1500000	1500	-	300		300		300		300		300	
ity         Times         5         300000         150000         1500         1         300         1           ity         Times         5         300000         150000         1500         1         300         1           Area         2         500000         1000000         1000         1         500         1           Times         3         500000         1500000         1500         1         300         1           st         8         8         1500000         1500000         15000         1         100         1           be         9         3         5000000         1500000         15000         1         100         1           be         9         1         10000         1         100         1         1           ce         9         1         10000         1500000         15000         1         1         1         1         1         1         1         1         1         1         1         1         1         1         1         1         1         1         1         1         1         1         1         1         1         1         1		conservation link-up																
Integrated Pest   Times   5   300000   15000   1500   1   300   1     Management and Smart Farming Practices   Climate and Food security   Times   5   300000   1500000   1500   1   300   1     Programme		programme																
Management and Smart         Farming Practices         Management and Smart         Farming Practices         1         300         1           Climate and Food security         Times         5         300000         15000         1         300         1           Programme         Establish Data Center         Place         1         2300000         23000         1         800         1           Sub-Total=         Watershed and Wetland         Area         2         500000         10000         1         500         1           Riverside Plantation         Area         2         500000         100000         1         500         1           Landslide treatment         Times         3         500000         1500         1         300         1           Sub-Total=         Awareness programme         Times         3         500000         1500         1         300         1           Office Management Cost         No         No         3         500000         15000         1         1         1           Vehicle Purchase         No         3         500000         15000         1         5000         1		Integrated Pest	Times		300000	1500000	1500	1		1	300	1	300	1	300		300	
Climate and Food security         Times         5         300000         15000         1         300         1           Programme         Establish Data Center         Place         1         2300000         23000         1800         1           Sub-Total=         Watershed and Wetland         Area         2         500000         100000         9300         1         1800           Riverside Plantation         Area         2         500000         100000         1         500         1           Landslide treatment         Times         5         100000         50000         1         300         1           Sub-Total=         Awareness programme         Times         5         100000         5000         1         300         1           Chifice Management Cost         Awareness programme         No         3         500000         150000         1         300         1           Vehicle Purchase         No         3         500000         150000         1         5000         1		Management and Smart																
Climate and Food security         Times         5         300000         150000         1500         1         300         1           Programme         Establish Data Center         Place         1         2300000         230000         2300         1800         1           Sub-Total=         Watershed and Wetland         Area         2         500000         10000         1000         1         500         1           Riverside Plantation         Area         2         500000         150000         1         500         1           Landslide treatment         Times         5         100000         50000         1         300         1           Sub-Total=         Awareness programme         Times         3         500000         15000         1         300         1           Office Management Cost         Awareness         Area         3000000         15000         1         300         1           Vehicle Purchase         No         3         500000         1500000         15000         1         5000         1		Farming Practices																
Programme         Programme         Programme         Programme         Place         1         2300000         2300         1800         Place         1         2300000         2300         1800         Place         1         2300000         1800         Place         1         230000         1800         Place         1         230000         1         1         1         1         1         1         1         1         1         1         1         1         1         1         1         1         1         1         1         2         1         1         2         1         2         2         2         2         2         2         2         2         2         2         2         2         3         3         3         3         3         3         3         3         3         3         3         3         3         3         3         3         3         3         3         3         3         3         3         3         3         3         3         3         3         3         3         3         3         3         3         3         3         3         3         4         4		Climate and Food security	Times	S	300000	1500000	1500	1	300	1	300	1	300		300		300	
Establish Data Center         Place         1         2300000         2300         1800           Sub-Total=         Watershed and Wetland management         Area         2         500000         10000         1800           Riverside Plantation         Area         2         500000         10000         1         500           Awareness programme         Times         5         100000         500         1         100         1           Landslide treatment         Times         3         500000         15000         1         300         1           Sub-Total=         Abricle Management Cost         Abricle and Maintenance         Abricle and Maintenance         Abricle Purchase         Abricle Purchase         Abricle Purchase         Abricle Purchase         Abricle Purchase         Abricle		Programme																
Sub-Total=       930000       9300       1800       1800         Watershed and Wetland management management       Area       2       500000       100000       1       500       1         Riverside Plantation       Area       2       500000       100000       1       500       1         Awareness programme       Times       5       100000       500       1       100       1         Landslide treatment       Times       3       500000       150000       1       300       1         Sub-Total=       Area       Area       3       500000       15000       1       300       1         Vehicle Management Cost       Interpretation of the purchase       No       3       500000       150000       1       5000       1			Place	1		2300000	2300							1	2300			
Watershed and Wetland management       Area       2       500000       10000       1       500         Riverside Plantation       Times       5       100000       50000       1       500       1         Awareness programme       Times       5       100000       50000       1       100       1         Landslide treatment       Times       3       500000       15000       1       300       1         Sub-Total=       Abericle Management Cost       Abericle and Maintenance       Abericle and Maintenance       Abericle Purchase       Abericle Purchase       Abericle Purchase       15000       15000       1       1       1		Sub-Total=				9300000	9300		1800		1300		1300		3600		1300	
management         Area         2         500000         100000         1         500           Awareness programme         Times         5         100000         50000         1         100         1           Landslide treatment         Times         3         500000         1500         1         300         1           Sub-Total=         Office Management Cost         Avehicle and Maintenance         Avehicle and Maintenance         Avehicle Purchase         No         3         500000         150000         1         5000         1		Watershed and Wetland																
Riverside Plantation         Area         2         500000         100000         1000         1         500           Awareness programme         Times         5         100000         500000         1         100         1           Landslide treatment         Times         3         500000         150000         1         300         1           Sub-Total=         Abitice Management Cost         Abitice Management Cost<		management																
Awareness programme         Times         5         100000         50000         1         100         1           Landslide treatment         Times         3         500000         15000         1         300         1           Sub-Total=         Office Management Cost         Amargement Cost		Riverside Plantation	Area	2	500000	1000000	1000	1	500						500			
Landslide treatment         Times         3         500000         150000         1         300         1           Sub-Total=         Office Management Cost         No         No         No         3000000         3000         000         000         000         000         000         000         000         000         000         000         000         000         000         0         0         0         0         0         0         0         0         0         0         0         0         0         0         0         0         0         0         0         0         0         0         0         0         0         0         0         0         0         0         0         0         0         0         0         0         0         0         0         0         0         0         0         0         0         0         0         0         0         0         0         0         0         0         0         0         0         0         0         0         0         0         0         0         0         0         0         0         0         0         0         0         0<		Awareness programme	Times	5	100000	500000	500	1	100	1	100	1	100	1	100	1	100	
Sub-Total=       3000000       3000       3000       900         Office Management Cost       No       2000000       15000       15000       1         Vehicle and Maintenance       No       3       5000000       15000       1       5000       1		Landslide treatment	Times	3	500000	1500000	1500	1	300	1	300		300	1	300	1	300	
Office Management Cost         Office Management Cost<		Sub-Total=				3000000	3000		006		400		400		006		400	
nce No 3 5000000 15000000 15000 1 5000 1		Office Management Cost																
No 3 5000000 15000000 150000 1 5000 1		Vehicle and Maintenance																
		Vehicle Purchase	No	3	5000000	15000000	15000	1	2000		5000		2000					
No   10   300000   3000000   3000   10		Mobtorbike Purchase	No	10	300000	3000000	3000	10	3000									

1000 1	0 1 0 1				1000 1000 1000 1600 45000 48700
	10	1000 1 1000 1 1000 1	1000       100       100       1000       1600	1000       100       1       100       1       1       1       1       45000       1	1000       100       100       1000       1000       1600       14500       48700
_ -					
100	100	1000	1000	100 1000 1600 45000	1000 1000 1600 45000 53700
-				0 1 1 1	0 0 0
100	100	100	1000 1000	1000 1600 45000	1000 11000 1600 45000 5370
-		0 1	0 0 1	0 0 1 1 0 0 1 1 1 1 1 1 1 1 1 1 1 1 1 1	00 00 00 00 00 00 00 00 00 00 00 00 00
100	100	100	100 100 190	100 100 150 450	100 100 160 450 567
		00 1	00 0 1 1 0 1	000 1   000	00 00 1 5000 1 5000
000000	006				
		10000	100000	10000(	10000(
		S	w w	2 2 2	\$ \$ \$
		Year	Year	Year Year Year	Year Year Year
	surance	nsurance Tuel for Vehicles	nsurance ruel for Vehicles Office running cost	insurance Fuel for Vehicles Office running cost	insurance Fuel for Vehicles Office running cost Salary Sub-total=
	rrance	Year         5         1000000         500000         5000         1         1000         1         1000         1	Year         5         1000000         5000000         5000         1         1000         1         1000         1           st         Year         5         1600000         8000000         8000         1         1600         1         1600         1	ce       Ce <th< td=""><td>ce         Ce         Ce&lt;</td></th<>	ce         Ce<

Activitites and Budget of the Management Plan of Shivapuri Nagarjun National Buffer zone for Five Year's Gurje Bhanjyang User's Committee

				Amount			Total Amount	
Z	Activitos			1IIIOIIII 7			10tal Amount	Domorbe
	ACUVICS	Year 1	Year 2	Year 3	Year 4	Year 5	for 5 Years	Neillai KS
-	Conservation Programme(15%)							
1.1	Water Resource conservation	400000	400000	400000	400000	400000	2000000	
1.2	Plantation Programme	150000	150000	150000	150000	150000	750000	
1.3	Water Resource Sanitation programme	200000	200000	200000	200000	200000	1000000	
	Sub-Total=	750000	750000	750000	750000	750000	3750000	
2	Human Wildlife conflict and Relief (25%)							
2.1	Wildlife Damage Compensiation	700000	700000	700000	700000	700000	3500000	
2.2	National Park's wall construction and repair	450000	450000	450000	450000	450000	2250000	
2.3	2.3 Alternative Crop management	100000	100000	100000	100000	100000	500000	
	Sub-Total=	1250000	1250000	1250000	1250000	1250000	6250000	
3	Community Development (15%)							
3.1	Drinking Water	20000	20000	20000	20000	20000	50000	

S	A			Amount			Total Amount	Domonite
	ACUVICS	Year 1	Year 2	Year 3	Year 4	Year 5	for 5 Years	Nelliarks
3.2	Irrigation	0	200000	0	100000	100000	400000	
3.3	Road maintenance	0	150000	250000	200000	200000	000008	
3.4	School Support	0	0	100000	20000	50000	200000	
3.5	Public toilet	0	0	400000	0	0	400000	
3.6	Alternative Energy Support	100000	0	0	150000	150000	400000	
3.7	Community Building	1500000	0	0	0	0	1500000	
	Sub-Total=	1650000	400000	800000	550000	550000	3750000	
4	Eco tourism and income generation and skill development (20%)	evelopment (20	(%(					
4.1	Temple Renovation	250000	250000	0	200000	250000	000026	
4.2	Home stay	350000	0	0	0	0	350000	
4.3	Skill Development training	350000	350000	400000	400000	350000	1850000	
4.4	Information Board	50000	50000	50000	20000	50000	250000	
4.5	View Tower	0	0	500000	200000	100000	1100000	
9.4	Tour Progrmme	0	0	0	250000	250000	200000	
	Sub-Total=	1000000	000059	950000	1400000	1000000	2000000	
5	Conservation Education(10%)							
5.1	School support programme	200000	200000	200000	200000	200000	1000000	
5.2	Educational Tour	200000	200000	200000	200000	200000	1000000	
5.3	Construction of Extension Materials and Distribution	20000	20000	20000	20000	20000	250000	
5.4	Youth awareness programme	20000	50000	50000	20000	50000	250000	
	Sub-Total=	200000	200000	500000	200000	500000	2500000	
9	Administrative cost (15%)							
6.1	Furnishing+electronic appliances	350000	200000	200000	200000	150000	1100000	
6.2	Salary	250000	275000	302500	332750	366025	1526275	

2	V → 1 + 1 + 1 + 1 + 1 + 1 + 1 + 1 + 1 + 1			Amount			Total Amount	Domonles
NIC	ACHARES	Year 1	Year 2	Year 3	Year 4	Year 5	for 5 Years	Nelliarks
6.3	6.3 Stationary	50000	00009	00099	72600	09862	328460	
6.4	6.4 TADA	50000	55000	00209	05599	73205	305255	
6.5	6.5 Others	50000	160000	121000	78100	80910	490010	
	Sub-Total=	750000	750000	750000	750000	750000	3750000	
	Total Budget for 5 Year's	2900000	4300000	5000000	5200000	4800000	25000000	
	Total Budget for 5 Year's (In Thousands	2900	4300	2000	5200	4800	25000	

# Kakani Okharpauwa User's Committee

7				Amount			Total Amount	-
	Activités	Year 1	Year 2	Year 3	Year 4	Year 5	for 5 Years	Kemarks
1	Conservation Programme(15%)							
	Water Resource conservation	250000	250000	250000	250000	250000	1250000	
	Plantation Programme	150000	0	180000	180000	240000	750000	
	Water Resource Sanitation programme	200000	200000	200000	200000	200000	1000000	
	Community Empowerment and Awareness campeign	100000	100000	100000	100000	100000	500000	
	Poaching controlling methods training	20000	50000	50000	50000	50000	250000	
	Sub-Total=	750000	000009	780000	780000	840000	3750000	
2	Human Wildlife conflict and Relief (25%)							
	Wildlife Damage Compensiation	000002	700000	700000	700000	700000	3500000	
	National Park's wall construction and repair	400000	400000	400000	400000	400000	2000000	
	Alternative Crop management	100000	100000	100000	100000	100000	500000	
	Forest Watcher's management	00005	50000	00009	50000	50000	250000	
	Sub-Total=	1250000	1250000	1250000 1250000 1250000	1250000	1250000	6250000	
3	Community Development (15%)							
	Drinking Water	00005	0	0	250000	250000	550000	

				Amount			Total Amount	-
	Activités	Year 1	Year 2	Year 3	Year 4	Year 5	for 5 Years	Kemarks
	Irrigation	0	50000	0	100000	100000	250000	
	Road maintenance	0	150000	200000	200000	100000	000059	
	Foot Trial maintenance	20000	0	100000	50000	0	200000	
	Public toilet	0	0	200000	0	0	200000	
	Chihan maintenance	0	100000	200000	100000	0	400000	
	Community Sanitation Programme	20000	20000	50000	20000	20000	250000	
	Visitors Inn	0	0	0	0	250000	250000	
	Community Building	000009	400000	0	0	0	1000000	
	Sub-Total=	750000	750000	750000	750000	750000	3750000	
4	Eco tourism and income generation and skill development (20%)							
	Temple Renovation	450000	150000	0	200000	200000	1000000	
	Home stay	0	350000	350000	20000	20000	000008	
	Cannoning study	50000	0	0	0	0	50000	
	Jeepline and Rock climbing Maintenance	100000	100000	100000	100000	100000	200000	
	Skill Development training	350000	350000	350000	350000	350000	1750000	
	Information Board	20000	20000	20000	20000	20000	250000	
	Tour Progrmme	0	0	150000	250000	250000	000059	
	Sub-Total=	1000000	1000000	1000000	1000000	1000000	5000000	
5	Conservation Education(10%)							
	School support programme	200000	200000	200000	200000	200000	1000000	
	Educational Tour	200000	200000	200000	200000	200000	1000000	
	Construction of Extension Materials and Distribution	20000	20000	20000	20000	20000	250000	
	Youth awareness programme	20000	20000	20000	50000	20000	250000	
	Sub-Total=	500000	200000	500000	200000	200000	2500000	
9	Administrative cost (15%)							

CN	******			Amount			Total Amount	
	Activités	Year 1	Year 2	Year 3	Year 4	Year 5	for 5 Years	Kemarks
	Furnishing+Electronic applinces	250000	250000	250000	250000	250000	1250000	
	Salary	300000	300000	000008	300000	300000	1500000	
	Stationary	00009	00009	00009	00009	00009	300000	
	TADA	40000	40000	40000	40000	40000	200000	
	Others	100000	100000	100000	100000	100000	500000	
	Sub-Total=	750000	750000	000052	750000	750000	3750000	
	Total Budget for 5 Year's	2000000	4850000		5030000   5030000	2090000	25000000	
	Total Budget for 5 Year's(In Thousands	2000	4850	5030	5030	5090	25000	

Boudeshwar Mahadev User's Committee

5				Amount			Total Amount	Domontes
	Activités	Year 1	Year 2	Year 3	Year 4	Year 5	for 5 Years	Кешагк
-	Conservation Programme(15%)							
	Water Resource conservation	250000	250000	250000	250000	250000	1250000	
	Plantation Programme	150000	150000	150000	150000	150000	750000	
	Water Resource Sanitation programme	200000	200000	200000	200000	200000	1000000	
	Community Empowerment and Awareness campeign	100000	100000	100000	100000	100000	500000	
	Poaching controlling methods training	50000	50000	50000	50000	20000	250000	
	Sub-Total=	750000	750000	750000	750000	750000	3750000	
2	Human Wildlife conflict and Relief (25%)							
	Wildlife Damage Compensiation	400000	400000	400000	400000	400000	2000000	
	National Park's wall construction and repair	000009	000009	000009	000009	000009	3000000	
	Alternative Crop management	150000	150000	150000	150000	150000	750000	
	Forest Watcher's management	100000	100000	100000	100000	100000	200000	
	Sub-Total=	1250000	1250000	1250000	1250000	1250000	6250000	
$\kappa$	Community Development (15%)							

2				Amount			Total Amount	-
	Activités	Year 1	Year 2	Year 3	Year 4	Year 5	for 5 Years	Kemarks
	Drinking Water	100000	100000	20000	250000	300000	000008	
	Irrigation	0	50000	150000	200000	100000	500000	
	Road maintenance	100000	150000	200000	200000	300000	950000	
	Public toilet	50000	0	250000	20000	0	350000	
	Community Sanitation Programme	0	20000	20000	20000	20000	200000	
	Community Building	500000	400000	50000	0	0	950000	
	Sub-Total=	750000	750000	750000	750000	750000	3750000	
4	Eco tourism, income generation and skill development (20%)	(%0;						
	Temple Renovation	300000	100000	50000	200000	250000	000006	
	Skill Development training	400000	200000	200000	450000	450000	2000000	
	Information Board	20000	450000	100000	100000	20000	750000	
	Tour Programme	250000	100000	250000	250000	250000	1100000	
	Picnic park	0	150000	100000	0	0	250000	
	Sub-Total=	1000000	1000000	1000000	1000000	1000000	5000000	
5	Conservation Education(10%)							
	School support programme	100000	100000	100000	100000	100000	500000	
	Educational Tour	175000	175000	175000	175000	175000	875000	
	Construction of Extension Materials and Distribution	20000	20000	20000	20000	20000	250000	
	Youth awareness programme	50000	50000	50000	50000	50000	250000	
	Celebration Day (Environment, Wetland etc)	50000	50000	50000	50000	50000	250000	
	Forest fire control education	75000	75000	75000	75000	75000	375000	
	Sub-Total=	500000	500000	500000	500000	500000	2500000	
9	Administrative cost (15%)							
	Furnishing+electronic appliances	350000	200000	200000	200000	150000	1100000	
	Salary	250000	275000	302500	332750	366025	1526275	
	Stationary	20000	00009	00099	72600	09862	328460	

Z	7 - 2 - 2 - 2 - 2 - 2 - 2 - 2 - 2 - 2 -			Amount			Total Amount	Domonto
	Activités	Year 1	Year 2	Year 3	Year 4	Year 5	for 5 Years	Kelliarks
	TADA	50000	55000	00209	96550	73205	305255	
	Others	50000	160000	121000	78100	80910	490010	
	Sub-Total=	750000	750000	750000	750000	750000	3750000	
	Total Budget for 5 Year's	5000000	2000000	2000000	5000000	2000000	25000000	
	Total Budget for 5 Year's(In Thousands	5000	5000	5000	5000	5000	25000	

Ramkot bhimdhunga chatredeurali User's Committee

No	277			Amount			Total Amount	Demondra
	Acuvines	Year 1	Year 2	Year 3	Year 4	Year 5	for 5 Years	Kelliarks
1	Conservation Programme 15%							
	Wetland conservation	100	100	100	100	100	500	
	Forest management	100	100	100	100	100	500	
	Fire control mechanisam	100	100	100	100	100	500	
	Cultural sites Conservation	300	300	300	300	300	1500	
	Plastic Control Programme	50	50	50	50	50	250	
	Cleanup Programme of Water resources	50	50	50	50	50	250	
	Waste management	50	50	50	50	50	250	
	Sub-total Amount	750	750	750	750	750	3750	
2	Human Wildlife Conflict Resolution 25%							
	Maintenance of Boundary wall	1800	1800	1800	0	0	5400	
	Compensation for Victim	10	10	10	10	10	50	
	Scholarship programme	25	25	25	25	0	100	
	Human-wildlife Conflict Resolution awarness Programme	80	08	08	08	80	400	
	Alternative Crop Promotion	09	09	09	09	09	300	
	Sub-total Amount	1975	1975	1975	175	150	6250	

2	× + + + + + + + + + + + + + + + + + + +			Amount			Total Amount	Domonles
NIC	Acuvines	Year 1	Year 2	Year 3	Year 4	Year 5	for 5 Years	Nelliarks
3	Community Development Programme 15%							
	Drinking water schemes as per procedure	200	200	0	200	0	009	
	Road maintenance	200	200	200	200	0	008	
	Users committee Office Building Construction work	2550	200	0	0	0	2750	
	Sub-total Amount	2950	200	200	400	0	3750	
4	Eco-Tourism and Income genearation and Skill develop	development 20%						
	Nature Guide training	50	50	50	50	50	250	
	leadership training	50	50	50	50	50	250	
	Skilled building Training(Plumbing,Beautician,Driving and other necessary trainings)	0	0	50	50	50	150	
	Homestay Development	0	500	0	0	0	500	
	Souvenior shop development	0	0	300	0	0	300	
	Signage development	100	100	100	100	100	500	
	Tourist resting place construction	0	100	0	100	100	300	
	Recreation Park Costruction	0	0	0	100	0	100	
	View-Tower Construction	0	0	250	0	0	250	
	User group mobiliazation Training	200	200	200	200	200	1000	
	Social Mobiliazation training	100	0	0	0	0	100	
	Trail maintenance work	0	0	0	009	0	009	
	Garbage Pit Construction	40	40	40	40	40	200	
	Homestay training	100	100	100	100	100	500	
	Sub-total Amount	640	1140	1140	1390	069	5000	
5	Conservation education Programme 10%							
	Celebration days	50	50	50	50	50	250	
	Conservation liabrary establishment	300	0	0	0	0	300	
	Workshop with stakeholders	40	40	40	40	40	200	

Z	27 27 27			Amount			Total Amount	Domonto
	Acuvines	Year 1	Year 2	Year 3	Year 4	Year 5	for 5 Years	Nelliarks
	Brochure, Pamphlet about Conservation	15	15	15	15	15	75	
	Conservation awarness through local media	15	15	15	15	15	75	
	Eco-club Support	25	25	25	25	25	125	
	Eco-club Networking formation	40	0	0	0	0	40	
	Environment Teacher's Networking formation	35	0	0	0	0	35	
	Audio visual/Road show/Drama	80	08	80	80	08	400	
	Conservation Tour	200	200	200	200	200	1000	
	Sub-total Amount	800	425	425	425	425	2500	
9	Administration Cost 15%							
	Salary for Office Assistant, Social Mobilizer	300	300	300	300	300	1500	
	Office Running Cost	340	340	340	340	340	1700	
	Equipment(Computer, Printer, Scanner, Bionacular)	300	0	0	0	0	300	
	Furnishing	150	0	0	0	0	150	
	Awards n prize for ug	20	20	20	20	20	100	
	Sub-total Amount	1110	099	099	099	099	3750	
	Total Amount for 5 years Programme	8225	4950	5150	3800	5105	25000	

	<b>Committee</b>
١	
•	L
E	
-	
	puri
•	Shiva
4	•
=	dhu
1	<b>-</b>
ċ	N

				ł	Amount				
S	Activites	Year 1	Year 2	Year 3	Year 4	Year 5	Total Amount for 5 Years	Remarks	
	Conservation Programme(15%)								
	Embankment Construction	450000	300000	300000	000008	300000	1650000		
	Water Resource Sanitation programme	250000	200000	200000	200000	200000	1050000		
	Cultural Heritage Conservation	200000	200000	200000	200000	200000	1000000		
	Antipoaching activities	10000	10000	10000	10000	10000	20000		

				H	Amount			
S	Activites	Year 1	Year 2	Year 3	Year 4	Year 5	Total Amount for 5 Years	Remarks
	Sub-Total=	910000	710000	710000	710000	710000	3750000	
2	Human Wildlife conflict and Relief (25%)							
	Wildlife Damage Compensiation	50000	20000	50000	20000	20000	250000	
	National Park's wall construction and repair	000006	000006	000006	000006	000006	4500000	
	Alternative Crop management	200000	200000	200000	200000	200000	1000000	
	Scholarship	100000	100000	100000	100000	100000	500000	
	Sub-Total=	1250000	1250000	1250000	1250000	1250000	6250000	
3	Community Development (15%)							
	Community Building	3000000	0	0	0	0	3000000	
	Irrigation	50000	20000	50000	20000	20000	250000	
	Public toilet	0	0	300000	0	0	300000	
	Community Sanitation Programme	0	20000	20000	20000	20000	200000	
	Sub-Total=	3050000	100000	400000	100000	100000	3750000	
4	Eco tourism, income generation and skill development (20%)	20%)						
	Leadership training	300000	300000	300000	300000	300000	1500000	
	Homestay development	500000	0	500000	0	0	1000000	
	Information Board	100000	100000	100000	100000	100000	500000	
	Tea Cropping	20000	20000	20000	20000	20000	100000	
	View Tower Construction	300000	0	0	0	300000	000009	
	Tourist Resting Place Construction	200000	200000	200000	200000	200000	1000000	
	Skill Development Training	100000	100000	100000	0	0	300000	
	Sub-Total=	1520000	720000	1220000	620000	920000	5000000	
5	Conservation Education(10%)							
	School support programme	100000	100000	100000	100000	100000	500000	
	Educational Tour	175000	175000	175000	175000	175000	875000	

				¥	Amount			
SN	Activites	Year 1	Year 2	Year 3	Year 4	Year 5	Total Amount for 5 Years	Remarks
	Conservation liabrary establishment	50000	20000	50000	50000	50000	250000	
	Youth awareness programme	50000	20000	50000	50000	50000	250000	
	Celebration Day (Environment, Wetland etc)	50000	20000	50000	50000	50000	250000	
	Forest fire control education	75000	75000	75000	75000	75000	375000	
	Sub-Total=	500000	200000	500000	500000	500000	2500000	
9	Administrative cost (15%)							
	Furnishing+electronic appliances	350000	200000	200000	200000	150000	1100000	
	Salary	250000	275000	302500	332750	366025	1526275	
	Stationary	50000	00009	00099	72600	09862	328460	
	TADA	50000	55000	00209	05599	73205	305255	
	Others	50000	160000	121000	78100	80910	490010	
	Sub-Total=	750000	750000	750000	750000	750000	3750000	
	Total Budget for 5 Year's	7980000	4030000	4830000	3930000	4230000	25000000	
	Total Budget for 5 Year's(In Thousands	7980	4030	4830	3930	4230	25000	

	ommittee	
·	0 LD 0	
֓֡֓֝֓֓֓֓֓֓֓֓֓֓֓֓֓֓֓֓֓֓֓֓֓֓֓֓֓֓֓֡֓֓֓֓֓֡֓֓֓֡֓֡		
֡	YIC DIL	

				7	Amount			
S	Activites	Year 1	Year 2	Year 3	Year 4	Year 5	Total Amount for S Years	Remarks
1	Conservation Programme(15%)							
	Plantation programme	100000	100000	100000	100000	100000	500000	
	Embankment Construction	200000	200000	200000	200000	200000	1000000	
	Cultural Heritage Conservation	200000	200000	200000	200000	200000	1000000	
	River Sanitation Programme	50000	50000	50000	50000	50000	250000	

				Ŧ	Amount			
S	Activites	Year 1	Year 2	Year 3	Year 4	Year 5	Total Amount for Semarks 5 Years	Remarks
	Antipoaching activities	50000	20000	20000	20000	20000	250000	
	Fire reduction Prograame	150000	150000	150000	150000	150000	750000	
	Sub-Total=	750000	750000	750000	750000	750000	3750000	
7	Human Wildlife conflict and Relief (25%)							
	Wildlife Damage Compensiation	100000	100000	100000	100000	100000	500000	
	Boundary wall construction and repair	850000	850000	850000	850000	850000	4250000	
	Alternative Crop management	200000	200000	200000	200000	200000	1000000	
	Scholarship	100000	100000	100000	100000	100000	500000	
	Sub-Total=	1250000	1250000	1250000	1250000	1250000	6250000	
3	Community Development (15%)							
	Community Building	2000000	0	0	0	0	2000000	
	Road maintenance	200000	200000	200000	200000	200000	1000000	
	Public toilet	0	0	300000	0	0	300000	
	Community Sanitation Programme	0	20000	20000	20000	20000	200000	
	Drinking Water Schemes	0	0	0	250000	0	250000	
	Sub-Total=	2200000	250000	550000	200000	250000	3750000	
4	Eco tourism, income generation and skill development (20%)	(%0)						
	Women's empowerment training	200000	200000	0	0	0	400000	
	Nature Guide Training	150000	0	0	150000	0	300000	
	Leadership training	300000	300000	300000	300000	300000	1500000	
	Homestay development	500000	0	200000	0	0	1000000	
	Information Board	100000	100000	100000	100000	100000	500000	
	Picnic spot	200000	0	200000	0	0	400000	

				H	Amount			
S	Activites	Year 1	Year 2	Year 3	Year 4	Year 5	Total Amount for Remarks 5 Years	arks
	Tourist Resting Place Construction			200000	200000		400000	
	Skill Development Training	100000	100000	100000	100000	100000	200000	
	Sub-Total=	1550000	700000	1400000	850000	500000	2000000	
5	Conservation Education(10%)							
	Eco club formation and support	100000	100000	100000	100000	100000	500000	
	Awarness programme about conservation	100000	100000	100000	100000	100000	500000	
	School support programme	100000	100000	100000	100000	100000	500000	
	Educational Tour	175000	175000	175000	175000	175000	875000	
	Conservation liabrary establishment	20000	20000	20000	20000	50000	250000	
	Youth awareness programme	00005	20000	20000	20000	50000	250000	
	Celebration Day (Environment, Wetland etc)	00005	20000	20000	20000	50000	250000	
	Forest fire control education	75000	75000	75000	75000	75000	375000	
	Sub-Total=	0000005	200000	500000	200000	500000	2500000	
9	Administrative cost (15%)							
	Furnishing+electronic appliances	350000	200000	200000	200000	150000	1100000	
	Salary	250000	275000	302500	332750	366025	1526275	
	Stationary	00005	00009	00099	72600	09862	328460	
	TADA	50000	55000	00209	96550	73205	305255	
	Others	50000	160000	121000	78100	80910	490010	
	Sub-Total=	750000	750000	750000	750000	750000	3750000	
	Total Budget for 5 Year's	7000000	4200000	5200000	4600000	4000000	25000000	
	Total Budget for 5 Year's(In Thousands	7000	4200	5200	4600	4000	25000	

Chisapani Shivapuri User's Committee

I Col	Activités			AIIIOMIII			Total Amount	-
1 Col Em		Year 1	Year 2	Year 3	Year 4	Year 5	for 5 Years	Kemarks
Em	Conservation Programme(15%)							
117_	Embankment Construction	200000	200000	200000	200000	200000	1000000	
ew —	Water Resource Sanitation programme	150000	150000	150000	150000	150000	750000	
	Cultural Heritage Conservation	100000	100000	100000	100000	100000	500000	
An	Antipoaching activities	150000	150000	150000	150000	150000	750000	
Fire	Fire reduction Prograame	150000	150000	150000	150000	150000	750000	
lnS Sul	Sub-Total=	750000	750000	750000	750000	750000	3750000	
2 Hu	Human Wildlife conflict and Relief (25%)							
Wï	Wildlife Damage Compensiation	50000	20000	20000	20000	20000	250000	
Boı	Boundary wall construction and repair	000006	000006	000006	000006	000006	4500000	
Alt	Alternative Crop management	200000	200000	200000	200000	200000	1000000	
Sch	Scholarship	100000	100000	100000	100000	100000	500000	
luS	Sub-Total=	1250000	1250000	1250000	1250000	1250000	6250000	
3 Co	Community Development (15%)							
Col	Community Building	2000000	0	0	0	0	2000000	
Ros	Road maintenance	100000	100000	100000	100000	100000	500000	
Irri	Irrigation	50000	20000	20000	20000	20000	250000	
Pul	Public toilet	0	0	300000	0	0	300000	
Col	Community Sanitation Programme	0	20000	20000	50000	50000	200000	
Cu	Cultural Heritage Conservation	100000	100000	100000	100000	100000	500000	
Sul	Sub-Total=	2250000	300000	000009	300000	300000	3750000	
4 Ecc	Eco tourism, income generation and skill development (20%)	(20%)						
Les	Leadership training	300000	300000	300000	300000	300000	1500000	

No	**************************************			Amount			Total Amount	D
	Activités	Year 1	Year 2	Year 3	Year 4	Year 5	for 5 Years	Kemarks
	Homestay development	500000	0	500000	0	0	1000000	
	Information Board	100000	100000	100000	100000	100000	500000	
	Picnic spot	0	0	100000	0	0	100000	
	View Tower Construction	300000	0	0	0	300000	000009	
	Tourist Resting Place Construction	200000	200000	200000	200000	200000	1000000	
	Skill Development Training	100000	100000	100000	0	0	300000	
	Sub-Total=	1500000	700000	1300000	000009	000006	5000000	
5	Conservation Education(10%)							
	School support programme	100000	100000	100000	100000	100000	500000	
	Educational Tour	175000	175000	175000	175000	175000	875000	
	Conservation liabrary establishment	50000	20000	20000	20000	20000	250000	
	Youth awareness programme	50000	20000	00005	20000	20000	250000	
	Celebration Day (Environment, Wetland etc)	50000	20000	00005	20000	20000	250000	
	Forest fire control education	75000	75000	75000	75000	75000	375000	
	Sub-Total=	500000	200000	000005	200000	200000	2500000	
9	Administrative cost (15%)							
	Furnishing+electronic appliances	350000	200000	200000	200000	150000	1100000	
	Salary	250000	275000	302500	332750	366025	1526275	
	Stationary	50000	00009	00099	72600	09862	328460	
	TADA	50000	55000	00209	96550	73205	305255	
	Others	50000	160000	121000	78100	80910	490010	
	Sub-Total=	750000	750000	750000	750000	750000	3750000	
	Total Budget for 5 Year's	7000000	4250000	5150000	4150000	4450000	25000000	
	Total Budget for 5 Year's(In Thousands	7000	4250	5150	4150	4450	25000	

Ichangu Narayan User's Committee

NS	A of a state of			Amount			Total Amount	Domonles
NIC	ACHAICS	Year 1	Year 2	Year 3	Year 4	Year 5	for 5 Years	INCILIAI KS
1	Conservation Programme(15%)							
	Community forest management	100000	0	0	0	0	100000	
	Plantation	200000	0	200000	0	250000	000059	
	Cultural Heritage Site Conservation	100000	100000	100000	100000	100000	500000	
	Antipoaching activities	150000	150000	150000	150000	150000	750000	
	Wetland Conservation	200000	200000	200000	200000	200000	1000000	
	Fire reduction Prograame	150000	150000	150000	150000	150000	750000	
	Sub-Total=	000006	000009	000008	000009	850000	3750000	
2	Human Wildlife conflict and Relief (25%)							
	Boundary wall construction and repair	1000000	1000000	1000000	1000000	1000000	5000000	
	Wildlife rescue Training	130000	0	0	0	0	130000	
	Alternative Crop management	100000	100000	100000	100000	0	400000	
	Scholarship	100000	100000	100000	100000	100000	500000	
	Antipoaching activities	100000	100000	10000	10000	0	220000	
	Sub-Total=	1430000	1300000	1210000	1210000	1100000	6250000	
3	Community Development (15%)							
	Community Building	2500000	0	0	0	0	2500000	
	Drinking water schemes	100000	100000	100000	100000	100000	500000	
	Tourist trail maintenance	125000	0	0	125000	0	250000	
	Public toilet	0	0	300000	0	0	300000	
	Community Sanitation Programme	0	50000	20000	50000	20000	200000	
	Sub-Total=	2725000	150000	450000	275000	150000	3750000	
4	Eco tourism, income generation and skill development (20%)	(20%)						
	Homestay development	200000	0	200000	0	0	1000000	

7	2 - 2 - 2 - 2 - 2 - 2 - 2 - 2 - 2 - 2 -			Amount			Total Amount	Demonstra
	ACUVICES	Year 1	Year 2	Year 3	Year 4	Year 5	for 5 Years	Kemarks
	Conservation education tour	300000	0	300000	0	300000	000006	
	Information Board	200000	200000	100000	100000	100000	700000	
	Picnic spot	0	0	400000	0	0	400000	
	Skill Development Training	200000	200000	200000	0	0	000009	
	Community mobiliazation training	700000	0	0	0	0	700000	
	Nature Guide Training	200000	0	0	0	0	200000	
	Tourist resting place construction	100000	100000	100000	100000	100000	200000	
	Sub-Total=	2200000	200000	1600000	200000	200000	20000000	
5	Conservation Education(10%)							
	School support programme	100000	100000	100000	100000	100000	200000	
	Conservation liabrary establishment	500000	0	0	0	0	200000	
	Youth awareness programme	100000	100000	100000	100000	100000	500000	
	Celebration Day (Environment, Wetland etc)	100000	100000	100000	100000	100000	200000	
	Forest fire control education	100000	100000	100000	100000	100000	500000	
	Sub-Total=	000006	400000	400000	400000	400000	2500000	
9	Administrative cost (15%)							
	Furnishing+electronic appliances	350000	200000	200000	200000	150000	1100000	
	Salary	250000	275000	302500	332750	366025	1526275	
	Stationary	50000	00009	00099	72600	09862	328460	
	TADA	50000	55000	00209	05599	73205	305255	
	Others	50000	160000	121000	78100	80910	490010	
	Sub-Total=	750000	750000	750000	750000	750000	3750000	
	Total Budget for 5 Year's	8905000	3700000	5210000	3435000	3750000	25000000	
	Total Budget for 5 Year's(In Thousands	8905	3700	5210	3435	3750	25000	

Manichud Kageshwari User's Committee

Z	A 04-1-1-0-0			Amount			Total Amount	Domoniza
NIC	ACHARES	Year 1	Year 2	Year 3	Year 4	Year 5	for 5 Years	Nelliai KS
1	Conservation Programme(15%)							
	Community forest management	100000	100000	100000	0	0	300000	
	Plantation	200000	0	200000	0	200000	000009	
	Cultural Heritage Site Conservation	100000	100000	100000	100000	100000	500000	
	Antipoaching activities	150000	150000	150000	150000	150000	750000	
	Wetland Conservation	200000	200000	200000	0	0	000009	
	Fire reduction Prograame	200000	200000	200000	200000	200000	1000000	
	Sub-Total=	950000	750000	950000	450000	000059	3750000	
2	Human Wildlife conflict and Relief (25%)							
	Boundary wall construction and repair	1000000	1000000	1000000	1000000	1000000	5000000	
	Quick response Team mobiliazation	130000	0	0	0	0	130000	
	Alternative Crop management	100000	100000	100000	100000	0	400000	
	Scholarship	100000	100000	100000	100000	100000	500000	
	Antipoaching activities	100000	100000	10000	10000	0	220000	
	Sub-Total=	1430000	1300000	1210000	1210000	1100000	6250000	
3	Community Development (15%)							
	Community Building	2500000	0	0	0	0	2500000	
	Drinking water schemes	100000	100000	100000	100000	100000	500000	
	Tourist trail maintenance	125000	0	0	125000	0	250000	
	Culvert Construction	0	300000	0	0	0	300000	
	Gumba Construction/Maintenance	0	200000	0	0	0	200000	
	Sub-Total=	2725000	000009	100000	225000	100000	3750000	
4	Eco tourism, income generation and skill development (20%)	(20%)						
	Alternative Crop management training	200000	200000	0	0	0	400000	
	Conservation education tour	300000	0	300000	0	300000	000006	

Z	Antivitos			Amount			Total Amount	Domonize
	ACHARCS	Year 1	Year 2	Year 3	Year 4	Year 5	for 5 Years	INCILIAI KS
	Homestay construction	500000	0	500000	0	0	1000000	
	Homestay training	200000	0	200000	0	0	400000	
	Skill Development Training	200000	200000	200000	0	0	000009	
	Community mobiliazation training	700000	0	0	0	0	700000	
	Nature Guide Training	200000	0	0	0	0	200000	
	Tourist resting place construction	100000	100000	100000	100000	100000	500000	
	View Tower Construction	0	0	300000	0	0	300000	
	Sub-Total=	2400000	500000	1600000	100000	400000	5000000	
5	Conservation Education(10%)							
	Ecoclub formation and Support	100000	100000	100000	100000	100000	500000	
	Signboard Constrction	100000	100000	100000	100000	100000	500000	
	Youth awareness programme	100000	100000	100000	100000	100000	500000	
	Celebration Day (Environment, Wetland etc)	100000	100000	100000	100000	100000	500000	
	Forest fire control education	100000	100000	100000	100000	100000	500000	
	Sub-Total=	500000	500000	500000	500000	500000	2500000	
9	Administrative cost (15%)							
	Furnishing+electronic appliances	350000	200000	200000	200000	150000	1100000	
	Salary	250000	275000	302500	332750	366025	1526275	
	Stationary	50000	00009	00099	72600	09862	328460	
	TADA	50000	55000	00209	05599	73205	305255	
	Others	50000	160000	121000	78100	80910	490010	
	Sub-Total=	750000	750000	750000	750000	750000	3750000	
	Total Budget for 5 Year's	8755000	4400000	5110000	3235000	3500000	25000000	
	Total Budget for 5 Year's(In Thousands	8755	4400	5110	3235	3500	25000	

Sundarijal Shivapuri User's Committee

				Amount			Total	
S	Activites	Year 1	Year 2	Year 3	Year 4	Year 5	Amount for 5 Years	Remarks
1	Conservation Programme(15%)							
	Wetland Conservation	200000	200000	200000	200000	200000	1000000	
	Plantation	200000	0	200000	0	200000	000009	
	Cultural Heritage Site Conservation	100000	100000	100000	100000	100000	500000	
	Antipoaching activities	100000	100000	100000	100000	100000	500000	
	Watersource Conservation	100000	100000	100000	0	0	300000	
	Fire reduction Prograame	0	200000	200000	200000	250000	850000	
	Sub-Total=	700000	000002	000006	000009	850000	3750000	
2	Human Wildlife conflict and Relief (25%)							
	Boundary wall construction and repair	1000000	1000000	10000001	1000000	1000000	20000000	
	Alternative Crop management	100000	100000	100000	100000	0	400000	
	Scholarship	100000	100000	100000	100000	100000	200000	
	Antipoaching activities	100000	100000	0	0	0	200000	
	Compensation for Wildlife Victim	30000	30000	00008	30000	30000	150000	
	Sub-Total=	1330000	1330000	1230000	1230000	1130000	6250000	
3	Community Development (15%)							
	Community Building	3000000	0	0	0	0	3000000	
	Tourist trail maintenance	250000	250000	250000	0	0	750000	
	Sub-Total=	3250000	250000	250000	0	0	3750000	
4	Eco tourism, income generation and skill development (20%)	(20%)						
	Hotel management Training	200000	200000	0	0	0	400000	
	Conservation education tour	300000	0	300000	0	300000	000006	

				Amount			Total	
SN	Activites	Year 1	Year 2	Year 3	Year 4	Year 5	Amount for 5 Years	Remarks
	Homestay construction	500000	0	200000	0	0	1000000	
	Homestay training	200000	0	200000	0	0	400000	
	Skill Development Training	200000	200000	200000	0	0	000009	
	Community mobiliazation training	700000	0	0	0	0	700000	
	Nature Guide Training	200000	0	0	0	0	200000	
	Tourist resting place construction	300000	0	300000	0	200000	800000	
	Sub-Total=	2600000	400000	1500000	0	000005	20000000	
5	Conservation Education(10%)							
	Ecoclub formation and Support	100000	100000	100000	100000	100000	2000000	
	Signboard Constrction	100000	100000	100000	100000	100000	500000	
	Youth awareness programme	100000	100000	100000	100000	100000	500000	
	Celebration Day (Environment, Wetland etc)	100000	100000	100000	100000	100000	500000	
	Forest fire control education	100000	100000	100000	100000	100000	2000000	
	Sub-Total=	500000	200000	500000	200000	500000	2500000	
9	Administrative cost (15%)							
	Furnishing+electronic appliances	350000	200000	200000	200000	150000	1100000	
	Salary	250000	275000	302500	332750	366025	1526275	
	Stationary	50000	00009	00099	72600	09862	328460	
	TADA	50000	55000	00209	96550	73205	305255	
	Others	50000	160000	121000	78100	80910	490010	
	Sub-Total=	750000	750000	750000	750000	750000	3750000	
	Total Budget for 5 Year's	9130000	3930000	5130000	3080000	3730000	25000000	
	Total Budget for 5 Year's(In Thousands	9130	3930	5130	3080	3730	25000	

Goldhunga jeetpur User's Committee

				Amount			Total	
S	Activities	Year 1	Year 2	Year 3	Year 4	Year 5	Amount for 5 Years	Remarks
1	Conservation Programme 15%							
A	Sustainable managed of Community forest							
	Nuresery establishment	400	0	0	0	0	400	
	Plantation	180	180	180	180	180	006	
	Community Forest management training	09	09	09	09	09	300	
В	Fire control mechanisam							
	Awareness programme	40	40	40	40	40	200	
	Fire control tools equipment	200	0	0	0	0	200	
	QRT work plan preparation/Training/Workshop	20	20	20	20	20	100	
C	Cultural sites Conservation	220	220	220	220	220	1100	
D	Plastic Control Programme	95	50	95	50	50	250	
田	Cleanup Programme of Water resources	30	30	30	30	30	150	
H	Waste management	30	30	30	30	30	150	
	Sub-total Amount	1230	630	630	630	630	3750	
2	Human Wildlife Conflict Resolution 25%							
	Maintenance of Boundary wall	1800	1800	1800	0	0	5400	
	Compensation for Victim	10	10	10	10	10	50	
	Scholarship programme	25	25	25	25	0	100	
	Human-wildlife Conflict Resolution awarness Programme	08	08	08	08	80	400	
	Alternative Crop Promotion	09	09	09	09	09	300	
	Sub-total Amount	1975	1975	1975	175	150	6250	
3	Community Development Programme 15%							
	Drinking water schemes as per procedure	200	0	0	200	0	400	

				Amount			Total	
S	Activities	Year 1	Year 2	Year 3	Year 4	Year 5	Amount for 5 Years	Remarks
	Road maintenance	0	0	100	0	0	100	
	Users committee Office Building Construction work	3250	0	0	0	0	3250	
	Sub-total Amount	3450		100	200		3750	
4	Tourism development, Income genearation and Skill development 20%							
	Nature Guide training	50	50	50	50	50	250	
	leadership training	50	50	50	50	50	250	
	Skilled building Training(Plumbing, Beautician, Driving and other necessary trainings)	0	0	50	50	50	150	
	Homestay Development	0	500	0	0	0	500	
	Souvenior shop development	0	0	300	0	0	300	
	Signage development	100	100	100	100	100	500	
	Tourist resting place construction	0	100	0	100	100	300	
	Recreation Park Costruction	0	0	0	100	0	100	
	View-Tower Construction	0	0	250	0	0	250	
	User group mobiliazation Training	200	200	200	200	200		
	Social Mobiliazation training	100	0	0	0	0	100	
	Trail maintenance work	0	0	0	009	0	009	
	Garbage Pit Construction	40	40	40	40	40	200	
	Homestay training	100	100	100	100	100	500	
	Sub-total Amount	640	1140	1140	1390	069	5000	
5	Conservation education Programme 10%							
	Celebration days	50	50	50	50	50	250	
	Conservation liabrary establishment	300					300	
	Workshop with stakeholders	40	40	40	40	40	200	

				Amount			Total	
S	Activities	Year 1	Year 2	Year 3	Year 4	Year 5	Amount for 5 Years	Remarks
	Brochure, Pamphlet about Conservation	15	15	15	15	15	75	
	Conservation awarness through local media	15	15	15	15	15	75	
	Eco-club Support	25	25	25	25	25	125	
	Eco-club Networking formation	40	0	0	0	0	40	
	Environment Teacher's Networking formation	35	0	0	0	0	35	
	Audio visual/Road show/Drama	08	80	80	80	80	400	
	Conservation Tour	200	200	200	200	200	1000	
	Sub-total Amount	008	425	425	425	425	2500	
9	Administration Fascilities, Expenses and Award 15%							
	Salary for Office Assistant, Social Mobilizer	300	300	300	300	300	1500	
	Office Running Cost	340	340	340	340	340	1700	
	Equipment(Computer, Printer, Scanner, Bionacular)	300	0	0	0		300	
	Furnishing	150	0	0	0	0	150	
	Awards n prize for ug	20	20	20	20	20	100	
	Sub-total Amount	1110	099	099	099	099	3750	
	Total Amount for 5 years Programme	9205	4830	4930	3480	2555	25000	

