

# **GLOBAL BIODIVERSITY INFORMATION FACILITY**

# **Annual Report 2009**



Copyright 2010 © Global Biodiversity Information Facility

Project Leader: Caterina Schwedt (cschwedt@gbif.org)
Layout: Ciprian Marius Vizitiu (cvizitiu@gbif.org)

Printing: Kailow Graphics

All photos used with permission

ISBN: 87-92020-10-0

# **GBIF Annual Report 2009**



### Contents

### Contents

Welcome Message
HIGHLIGHTS
Membership  GBIF Participants  Voting Participants  Associate Participants  Other Associate Participants
Engagement       Increasing Participation         Implementing Regionalisation and Decentralisation       Implementing Participants         Supporting Participants       Implementing Participants         Nodes and Biodiversity Information Facilities (BIFs)       Implementing Participants         10th Nodes Committee Meeting - Copenhagen       1mode Participants         Conducting Regional Activities       1mode Participants         North American Regional Meeting       1mode Participants         Asian Regional Meeting and Training Workshop       1mode Participants         Supporting Nodes       1mode Participants
CEPDEC       1         SEP-CEPDEC       1         Regional Workshop on Digitisation of Biodiversity Information, Tanzania       1         GBIF Mentoring Programme       1         The Nodes Portal Toolkit (NPT)       1         GBIF Participant Report 2009       1         A New Approach to Training       1         Moving towards Internationalisation       1         IPT Helpdesk Experts Workshop       1         A Regional Approach to Training: Southern Africa       1         Outreach       1         Engaging with the International Community       1         Accreditations       1         International Conference 2009       1         UNFCCC CoP15       1         Increased Collaboration       1         Campaigns       1         Launch of the new GBIF Website       1
Governance2Annual Meeting of the GBIF Governing Board 20092Rewarding Excellence: The 8th Ebbe Nielsen Prize 20092Driving Science: The 7th Annual GBIF Science Symposium 20092
Informatics: Architecture & Standards2!Improving Response Time.2Supporting Participants in Data Publishing2Metadata Supporting Discovery.2'GBIF Grants for Metadata Catalogues2'Biodiversity Informatics Standards2'Persistent Identifiers for Biodiversity Informatics.2'GEOSS.2'Future Research: Unmanageable Data Volumes?2'Informatics Architecture.3'
Biodiversity Science: Content & Use.  Access, Status and Trends.  Growth in Data Mobilisation  Increase in Website Visitor Numbers.  Name Services  Overcoming Language Barriers.  Processing Scientific Names  Nomina IV Workshop.  33 33 34 35 36 36 37 37 38 38 38 38 38 38 38 38 38 38 38 38 38

Name Finding Tools	. 35
Increasing Taxonomic Content	
Checklist Bank	
Checklist Bank Metrics	
GBIF Checklist Bank Milestone	
Refining the GBIF Taxonomic Backbone	
Developing a Global Names Architecture	
Discovery and Mobilisation of Primary Biodiversity Data	
Institutionalisation of Data Publishing Frameworks	. 38
Primary Occurrence Records Statistics	
Data Mobilisation and Strategic Planning	
Digitising and Mobilising Natural History Collections Data	
Content Needs Assessment Task Group	
Multimedia Resources	
Data Publishing Framework Task Group	
Supporting Scholarly Publishers	. 41
Global Biodiversity Resources Discovery System (GBRDS)	. 41
Strategic Partnerships & Uptake	43
Strategic Partnerships	. 43
GBIF and managing protected areas	
Mobilising biodiversity data from EIAs	
GBIF and migratory species	. 44
GBIF and species mapping services	
GBIF and verifying data fitness-for-use in modelling climate change impacts on biodiversity	. 46
Uptake by Participants	
Customising mapping functions: The Vermont Invertebrate Data Alliance	. 46
The Plant Genetic Resources Community	
The United States GBIF Node	. 48
National Biodiversity Institute of Costa Rica (INBio)	. 48
-	
Financial Information 2009	51
Secretariat Staff 2009	54
Committees 2009	55
Resources 2009	57
Memoranda of Cooperation 2009	59
Acronyms and Glossary	60
New GBIF Data Publishers 2009	62
Citations 2009	63

# Welcome Message



## Welcome from the Executive Secretary and the Chair of the Governing Board

It is with great pleasure that we present you the GBIF Annual Report for 2009. The report provides you with the highlights of a very successful year, in which we have expanded participation, grown our profile and made important progress on delivering against our Strategic Plan 2007-11.

A significant amount of the work initiated in 2009 will continue through 2010 - the designated United Nations International Year of Biodiversity (IYB). IYB is a unique opportunity for GBIF Participants to raise the profile of biodiversity and especially the need for massive investment in biodiversity informatics, if we are to meet the growing global challenges.

We have continued to seek engagement by countries and organisations that can benefit from, and support, the GBIF mission and objectives - wider participation is crucial in ensuring geographic representation and an increase in the volume and scope of data that the GBIF network is able to mobilise.

Thus, we were delighted to welcome three new Voting Participant countries, two new Associate Participant countries, and four new Associate Participant Organisations to our growing global network (page 9). These figures brought the total number of Participants by year-end to 97 of which 54 are countries (page 9).

We also continued to build strategic partnerships. GBIF signed six new Memoranda of Cooperation with partner organisations in 2009 (page 59). We invested in a number of strategic applications to demonstrate the utility of increasing access to, and integration of, disparate datasets for improved analysis and decision-making. These included collaborative projects with the United Nations Environment Programme - World Conservation Monitoring Centre - UNEP-WCMC (page 43), the Secretariat of the Convention of Migratory Species - CMS (page 44), AquaMaps (page 45), and the International Centre for Tropical

January	February	March	April	May	June	July
Darwin Core Ratification Workshop - <b>p. 27</b>	Uruguay joins GBIF - p. 9  Multimedia Resources Task Group Meeting, Denmark - p. 40	SMEBD joins GBIF - p. 9 Release of the IPT Release Candidate v1.0 - p. 25 IARU Conference, Denmark - p. 16	Nomina IV Workshop, USA - <b>p. 34</b> North American Regional Meeting, USA - <b>p. 10</b>	GBIF and IPNI sign a MoC - p.35	e-Biosphere Conference, UK - p. 17 Content Needs Assessment Task Group, Denmark - p. 39 Data Publishing Framework Task Group, Denmark - p. 40 West-Africa Regional Training Workshop, Senegal - p. 11 GBIF and IAIA sign a MoC - p. 43 GBIF and Thomson Reuters sign a MoC - p. 35	Metadata Implementation Framework Task Group, Denmark - p. 27 Participant Reporting System launch - p. 14 GSAP-NHC Taskgroup, Netherlands - p. 39 Digitisation of Biodiversity Information Workshop, Tanzania - p. 11 GBIF and Pensoft Publishers sign a MoC - p. 41

Agriculture, in Colombia - CIAT (page 46).

GBIF had a high-impact presence at a number of international fora, most notably the IARU Climate Change Science Congress in March, the e-Biosphere Conference in June, and the Fifteenth Conference of the Parties to the United Nations Framework Convention on Climate Change (UNFCCC CoP15) in December (page 17).

Increasing awareness of GBIF was evident with visitor numbers to the GBIF Data Portal increasing by 125%. The total number of accessible records that were mobilised through the GBIF network showed a growth of some 20% (page 33).

Our commitment to capacity building and training ensured that no less than

115 training events were conducted throughout the GBIF network during 2009. In total, close on 1,500 Participants representing 60 countries engaged in these events (page 15). We expect that the multiplier effect of these workshops will lead to an ever greater impact due to our "train the trainers" approach.

We also invested heavily in informatics, significantly increasing uptake by Participants throughout the course of the year. A particularly important achievement was the release of the Integrated Publishing Toolkit (IPT) in March 2009 (page 25).

During 2009, the new GBIF 'Checklist Bank' increased coverage of authoritative taxonomic sources and the integration with the Data Portal was initiated; early tests indicate an increase in coverage of names in

the GBIF Data Portal to over 95%, significantly improving data access and interoperability (page 36).

We improved our services to Participants in areas such as response time (page 25) and performance of applications utilising the GBIF architecture (page 30) and in September also launched our new website in the form of a 'communications portal' (page 19).

We look forward to working with you further in taking our organisation forward in 2010 and beyond, and encourage you to increase your active participation in 'all things GBIF'.

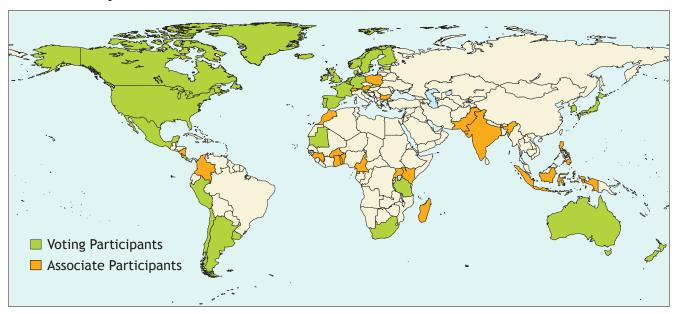
**Dr Joanne Daly**Chair of the Governing Board

**Dr Nicholas King** Executive Secretary

August	September	October	November	December
ASEAN-Asian Centre for Biodiversity joins GBIF - p. 9 Mauritania joins GBIF - p. 9 LSID GUID Task Group, Denmark - p. 28 SINEPAD joins GBIF - p. 9	Launch of new GBIF Website - p. 19 IPT Helpdesk Experts Workshop, Denmark - p. 15 Central African Regional Training Workshop, Cameroon - p. 12 GBRDS Planning Workshop, Denmark - p. 41 ICIMOD joins GBIF - p. 9	10th Nodes Committee Meeting, Denmark - p. 10 Uganda joins GBIF - p. 9 Governing Board (GB16), Denmark - p. 21 GBIF Ebbe Nielsen Prize Awarded, Denmark - p. 22 Togo joins GBIF - p. 9 Release of the HIT- Early Bird- Release Candidate v. 0.9 - p. 30 7th GBIF Science Symposium, Denmark - p. 22	Asian Regional Meeting, Thailand - p. 10 Launch of DanBIF Data Hosting Centre, Denmark - p. 39 Indian Ocean Training Workshop, Madagascar - p. 11 TDWG Meeting, France - p. 35	Chile joins GBIF - <b>p.</b> 9 NPT Workshop, Canada - <b>p.</b> 13 UNFCCC CoP15, Denmark - <b>p.</b> 17

# Membership

## **GBIF Participants**



GBIF Membership, as on 31 December 2009

## **Voting Participants**

Argentina	September 2007	Peru	September 2002	Colombia	September 2003
Australia	February 2001	Portugal	June 2001	Cuba	August 2008
Belgium	February 2001	Slovakia	August 2001	Ghana	March 2001
Canada	March 2001	Slovenia	February 2001	Guinea	March 2005
Chile*	December 2009	South Africa	May 2003	India	August 2003
Costa Rica	May 2001	Spain	February 2001	Indonesia	November 2004
Denmark	January 2001	Sweden	February 2001	Kenya	July 2008
<b>Equatorial Guinea</b>	March 2005	Tanzania	September 2002	Luxembourg	May 2008
Estonia	September 2003	United Kingdom	August 2001	Madagascar	January 2003
Finland	April 2001	United States	January 2001	Morocco	June 2003
France	March 2001	Uruguay*	February 2009	Nicaragua	June 2001
Germany	February 2001		-	Pakistan	August 2001
Iceland	June 2001			Philippines	March 2005
Ireland	January 2008			Poland	March 2001
Japan	February 2001	<b>Associate Parti</b>	icipants	Switzerland	February 2001
Korea, Republic of	May 2001			Togo*	October 2009
Mauritania*	August 2009	Austria	September 2001	Uganda*	October 2009
Mexico	March 2001	Benin	December 2004		
Netherlands	February 2001	Bulgaria	August 2001		
New Zealand	February 2001	Burkina Faso	January 2007		
Norway	March 2004	Cameroon	March 2005		

<sup>\*</sup> New GBIF Participants 2009

### **Other Associate Participants**

ACE AND Control (on D' a l' anni la (ACD)*	A 1 2000
ASEAN Centre for Biodiversity (ACB)*	August 2009
BioNet-AndinoNet	October 2007
BioNET-ASEANET BioNet-EASIANET	October 2002
BioNET-INTERNATIONAL	October 2002
BioNet-SAFRINET	May 2001
Bioversity International	July 2003 January 2007
Botanic Gardens Conservation International (BGCI)	
CABI Bioscience	August 2004 September 2001
Consortium for the Barcode of Life (CBOL)	March 2005
Consortium of European Taxonomic Facilities (CETAF)	Iune 2007
	March 2001
Chinese Taipei Ciencia y Tecnología para el Desarrollo (CYTED)	May 2006
Discover Life	February 2008
DIVERSITAS	May 2007
Encyclopaedia of Life (EOL)	January 2008
ETI Bioinformatics	March 2001
Endangered Wildlife Trust (EWT)	August 2008
Finding Species	December 2003
FreshwaterLife	October 2003
Inter American Biodiversity Information Network (IABIN)	May 2001
International Centre for Integrated Mountain Development (ICIMOD)*	September 2009
International Centre for Insect Physiology and Ecology (ICIPE)	March 2004
International Commission on Zoological Nomenclature (ICZN)	June 2005
International Long-term Ecological Research (ILTER)	August 2008
International Species Information System (ISIS)	June 2006
Integrated Taxonomic Information system (ITIS)	March 2001
Major Systematic Entomology Facilities (MSEF)	March 2006
NatureServe	May 2001
Nordic Genetic Resource Centre (NORDGEN)	March 2004
Natural Science Collections Alliance (NSCA)	December 2004
Ocean Biogeographic Information System (OBIS)	June 2001
Pacific Biodiversity Information Forum (PBIF)	September 2004
Scientific Committee for Antarctic Research (SCAR)	February 2008
Secrétariat Intérimaire du Volet Environnement du NEPAD (SINEPAD)*	August 2009
Society for the Management of Electronic Biodiversity Data (SMEBD)*	March 2009
Species 2000	March 2001
Society for the Preservation of Natural History Collections (SPNHC)	January 2007
Taxonomic Databases Working Group (TDWG)	March 2002
United National Environment Programme (UNEP-WCMC)	May 2001
World Data Centre for Biodiversity and Ecology (WDCBE)	April 2005
World Federation of Culture Collections (WFCC)	October 2002
Wildscreen	January 2003
	, , , , , , , , , , , , , , , , , , , ,

# **Engagement**



The past year was one of growth and consolidation. GBIF welcomed three new Voting Participants during 2009 - Uruguay (12 February 2009), Mauritania (13 August 2009) and Chile (24 December 2009). Uganda (5 October 2009) and Togo (24 October 2009) joined as Associate Participant countries and other new Associate

aims of the organisation.
GBIF will, however, only reach its full potential when this growing network of Participants functions effectively and as a whole. Regionalisation and decentralisation plays an important role in this regard - facilitating full engagement by Participants in the organisation in order for all to derive optimal benefit.

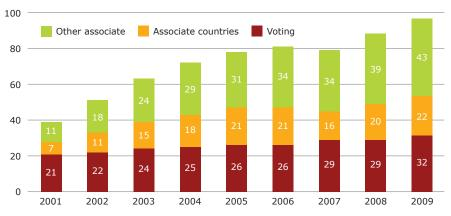


Fig. 1 GBIF Participants 2009

Participants included the Society for the Management of Electronic Biodiversity Data - SMEBD (6 March 2009), Secrétariat Intérimaire du Volet Environnement du NEPAD - SINEPAD (13 August 2009), ASEAN Centre for Biodiversity - ACB (28 August 2009) and International Centre for Integrated Mountain Development - ICIMOD (21 September 2009).

By the end of 2009, GBIF comprised 97 members, including 54 countries (Fig. 1). Of these, 32 were Voting Participants, 22 were Associate Participants and 43 were Other Associate Participants (international organisations and economies). The strength of GBIF lies in its collective network of Participants. Growth in participation is central to achieving the

# Implementing Regionalisation and Decentralisation

In 2009, the shift towards regionalisation and decentralisation, driven by the Nodes Committee, began to reap visible rewards. On a global scale, Node Managers showed improved levels of participation and engagement in GBIF-related activities. The capacity building activities carried out in 2009 resulted in the establishment of new National **Biodiversity Information Facilities** (BIFs) initiated by GBIF Participants. Participants benefited from a consolidation of the infrastructure, participation mechanisms and data publication activities.

### Nodes and Biodiversity Information Facilities (BIFs)

Within the GBIF community, a Participant BIF refers to a network of data holders, users and other stakeholders established by a GBIF Participant to promote, facilitate, and coordinate the biodiversity data sharing activities within its domain. A Participant BIF typically includes a coordinating team, a governance structure, an informatics infrastructure, an institutional infrastructure and a framework for collaboration.

The coordinating team of a Participant BIF is called the Participant Node. A Participant Node is responsible for deploying informatics infrastructure, capacity building, promoting policies on open access to biodiversity data, supporting data holders in the process of mobilising and publishing data and coordinating the development of information products and services for target audiences. The head of a Participant Node team, known as the Node Manager, is the main technical contact point for the Participant, the Secretariat, and other GBIF Participants.

### **Supporting Participants**

Several collaborative activities (training events and mentoring) took place between Participant Nodes within the framework of the Sud Expert Plantes - GBIF Capacity Enhancement Programme for Developing Countries (SEP-CEPDEC) collaborative project, with the support of GBIF-France.

The success of many of the activities which were initiated during 2009 may only become clear in later



years, especially with regard to the consolidation of the Nodes community as an active, collaborative network of functional BIFs worldwide.

'... this is just a thin layer of the activity of the GBIF Participant Nodes and associated national and organisational networks ... It is that activity - carried out by hundreds of people around the globe - that makes GBIF a megascience endeavour'.

Dr Francisco Pando, Chair Nodes Committee The programme included break-out sessions for participants from different regions, presentations by participants, a multilingual training session on the Integrated Publishing Toolkit (IPT), as well as plenary sessions discussing key activities for 2010.

### **Conducting Regional Activities**

Regional meetings are considered to be crucial for effective planning, facilitating regional coordination and in identifying priority areas



North American Regional Meeting, USA



Asian Regional Meeting and Training Workshop, Thailand

# **10th Nodes Committee Meeting - Copenhagen**

The 10th Nodes Committee Meeting held in Copenhagen, Denmark during 2009 was the largest meeting of its kind held to date. More than 70 Node Managers and technical staff from 49 GBIF Participants engaged in the three-day programme, as part of the 16th Meeting of the GBIF Governing Board (GB16).

for implementation. The Nodes Committee's regional activities (initiated in 2008) were continued during 2009 with two regional meetings, one held in North America and one in Asia.

#### North American Regional Meeting

The North American Regional Meeting was held in Washington DC, USA, from 22 to 24 April 2009. Hosted by the United States Geological Survey - National Biological Information Infrastructure (USGS-NBII), the meeting brought together around 50 representatives from the US and Canadian Nodes, as well as participants from Associate international organisations based in the region, including DiscoverLife, the Encyclopedia of Life (EoL), the Consortium for the Barcode of Life (CBOL), the Integrated Taxonomic Information System (ITIS), the Inter-American Biodiversity Information Network (IABIN), the Natural Science Collection Alliance (NSCA), NatureServe, the Ocean Biogeographic Information System (OBIS), the Society for the Preservation of Natural History Collections (SPNHC), and the Taxonomic Databases Working Group (TDWG). A training session on the Integrated Publishing Toolkit (IPT) was also scheduled during the meeting.

# Asian Regional Meeting and Training Workshop

The Asian Regional Meeting and Training Workshop was successfully convened by ACB and held in Bangkok, Thailand, from 16 to 19 November 2009. The event had 43 representatives in attendance, including from ten current GBIF Participants, six ASEAN Member States and several regional partners. The meeting also provided an opportunity to discuss the consolidation of Participant BIFs in the region, and the promotion of GBIF amongst prospective Participant countries. An interim Asian Regional Nodes Committee was established during this meeting with the aim of preparing a regional agenda and action plan on GBIF-related activities.



#### **Supporting Nodes**

#### **CEPDEC**

During 2009, the GBIF Secretariat assisted various Participants in the establishment of BIFs. Capacity building activities included projects under the framework of the Capacity Enhancement Programme for

the collaboration with Sud Expert Plantes (SEP-CEPDEC) provided the framework for much activity in Africa and Asia during 2009. Four regional training events were held in Antananarivo, Madagascar; Bangkok, Thailand; Dakar, Senegal; and Yaoundé, Cameroon. 102 participants from 19 countries engaged in the training activities. An additional

Tei (21) 33 September 19 and 1

West Africa Regional Training Workshop, Senegal



Indian Ocean Regional Training Workshop, Madagascar

Developing Countries (CEPDEC), mentoring projects, and support from the GBIF Secretariat to national level meetings and workshops.

#### SEP-CEPDEC

With support provided by GBIF France and within the context of CEPDEC,

five national level meetings in Benin, Burkina Faso, Cameroon, Guinea, and Madagascar were also convened to launch the national biodiversity information networks.

The participation of the SEP member countries at the regional training workshops has proven a successful

outreach mechanism - both raising the visibility of the GBIF Participant Nodes in the region, as well as encouraging new countries to join the GBIF network.

The use of the SEP-CEPDEC model by the GBIF Secretariat should therefore be encouraged when other projects and initiatives are considered in developing countries. SEP-CEPDEC has been able to achieve considerable outcomes through the support provided by GBIF-France and other successful partnerships that involve local organisations and various GBIF Participant Nodes.

Largely as a result of the work done by SEP-CEPDEC, strong regional networks are emerging that are crucial for enabling the necessary technology transfer, flow of expertise, and best practices that are required to successfully establish BIFs in these regions.

### Regional Workshop on Digitisation of Biodiversity Information, Tanzania

During 2009, CEPDEC activities were carried out as part of a pilot project in Tanzania. To date, the project has achieved results in several areas, and has helped to consolidate the Tanzania Biodiversity Information Facility (TanBIF). The University of Dar es Salaam (Botany Department) and the National Herbarium of Tanzania initiated the digitisation of their collections using a grant scheme provided by the CEPDEC Project. A Regional Workshop on Digitisation of Biodiversity Information was also organised by TanBIF as part of the pilot project from 13 to 17 July at the Centre for Virtual Learning, University of Dar es Salaam, Tanzania. Two experts from the Royal Museum for Central Africa



in Belgium together with local experts from the Tanzanian Commission for Science and Technology (COSTECH), provided a 5-day training programme with 29 people from 7 countries (the Democratic Republic of Congo-DRC, Ethiopia, Kenya, Madagascar, South Africa, Tanzania and Uganda.)

#### **GBIF Mentoring Programme**

Under the GBIF Mentoring Programme, two new collaborative projects in Mauritania and Cuba were initiated during 2009.

Mauritania joined GBIF as a Voting Participant in August 2009. Following the Nodes Committee Meeting in

Central Africa Regional Training Workshop, Cameroon



Launch of GhanaBIF, Ghana

October, a proposal was submitted for a mentoring project in collaboration with the Belgian Node (BeBIF). This project was based on best practice developed through previous mentoring projects. BeBIF is supporting Mauritania in the establishment of its national BIF through training visits conducted between the Nodes and by convening a Data Publishers' Workshop in Mauritania.

Cuba responded to an invitation to submit proposals for mentoring in 2009 with a proposal on enhancing the collaboration on capacity building with Colombia, Costa Rica and Spain. This large mentoring project focuses on the sharing of expertise, best practice and technologies for the digitisation, documentation and publication of biodiversity data and metadata. It also contributes towards the consolidation of the Cuban Biodiversity Information Network. Project activities are planned to begin during the second quarter of 2010.

The GBIF Secretariat supported several GBIF Participants' national workshops to enable them to establish or consolidate national BIFs. These included the participation of Secretariat staff and/or GBIF representatives at events in Argentina, Burkina Faso, Cameroon, Ghana, Guinea, Kenya, Madagascar, Tanzania and Uruguay. In addition to training activities, the event in Ghana also included the formal launch of a national facility (GhanaBIF) in Accra.

In 2009 GBIF published three new concept papers based on the collective experience of the Nodes Community. These provide new GBIF Participants with detailed guidance on the establishment of a Participant Node. The concept papers cover a wide range of topics, including the role



of Participant Nodes at the national level, the key factors to consider when deciding on the location of a Participant Node and issues regarding structure and staffing requirements. These documents are continually updated to include feedback from the Nodes Community and are available on the GBIF website.<sup>2</sup>

### The Nodes Portal Toolkit (NPT)

The planning and formal discussion on the development of the GBIF Nodes Portal Toolkit (NPT) was an important achievement for Participant Nodes during 2009. The NPT is intended to be a modular, flexible and expandable application that will facilitate the deployment and customisation of biodiversity Data Portal by GBIF

Participants at the national, regional or thematic level. Nodes will be actively engaged in all the phases of development of the NPT. This will largely be based on collaborative projects and expert contributions from the Nodes community.

The process was initiated with a survey on Participants' needs, priorities and suggestions on how to develop the NPT. The results from this survey were presented and discussed at the 10th Nodes Committee Meeting in Copenhagen in October 2009. The meeting agreed to establish a technical working group, consisting of regional and thematic representatives from the Nodes Committee. The working group convened a technical workshop hosted by GBIF Canada and the Canadian University Biodiversity Consortium (Canadensys) in Montreal, Canada, in December that produced technical recommendations on the development of the NPT. This process is a good example of Participant engagement in the development of the GBIF Informatics infrastructure.



NPT Workshop, Canada



GBIF Community Site - alpha testing

### The GBIF Community Site

In order to improve interaction within the GBIF network, it was agreed that an appropriate and responsive online collaboration tool must be established. This tool should facilitate online discussions, announcements and provide a space for sharing of experiences in a welcoming and integrated environment. The GBIF Community Site (a social networking site) has been designed to support such interactions amongst the members of the GBIF community. The GBIF Secretariat presented an initial version to GBIF Participant Nodes at the 10th Nodes Committee Meeting. The website will be launched during 2010.3



#### **GBIF Participant Report 2009**

The GBIF Governing Board decided that the Work Programme for 2009-2010, as a joint venture between the Secretariat and the Participants, would require activities, progress made and responses given to the required implementation of the Work Programme to be recorded in an Annual Report. In order to facilitate this reporting, the Secretariat developed an online Participant Reporting System (PRS) during 2009. The majority of Participants used the PRS to report on their activities in 2009 and a first presentation of the PRS was made available for discussion at GB16 in October (Fig. 2, 3).

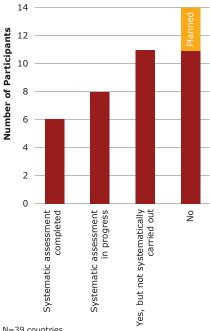
# A New Approach to Training

The past year heralded a new approach to training (the GBIF Virtual Classroom) that aimed to strengthen GBIF's role in regional cooperation and empowerment. Collaboration and the mutual benefits that arise are key elements of this approach with training experts and language networks providing the means to make this possible. The first steps towards digital training have been taken and both online and offline digital material are now more freely available.

The focus during 2009, the first year of implementation of the GBIF Work

Programme 2009-2010, was to build upon existing training and capacity building activities (Fig. 4). The network was able to draw on previous experiences and gained easy access to relevant materials and information.

The first edition of the Online Resource Centre for Training was launched together with the new GBIF website in September 2009 and includes the



N=39 countries
Source: GBIF Participant Report 2009

Fig. 3 Participant Nodes' assessment of user community biodiversity data needs

### following information:

- a brief description of annual training plans and strategies, organised thematically, presented in the GBIF Training Plans section and a list of planned products and events with planned release dates;<sup>4</sup>
- details of GBIF-related training events (since 2003) - the GBIF Training Events Database. This section also serves as a source of information for future events and upcoming opportunities and includes

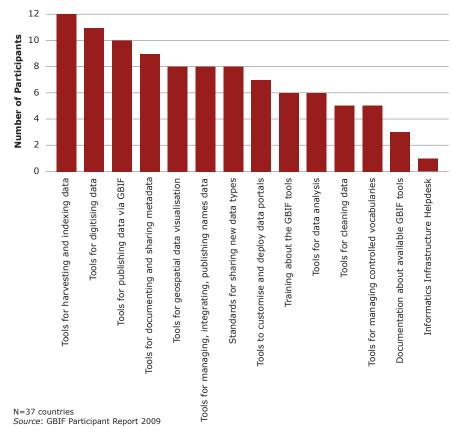


Fig. 2 Informatics priorities identified by Participant Nodes



descriptions of events, contact information, targeted public resources and information about event organisers and participants;<sup>5</sup> and

• an easy-to-use graphic interface for browsing training resources such as manuals, booklets and CDs under the GBIF Training Resources section.<sup>6</sup>

The first Training Experts Network was officially launched in September

- the provision of a complete range of training materials in French (including events and digital material) linked to the SEP-CEPDEC project;
- organising a number of parallel sessions in English, French and Spanish during the training sessions at the Nodes Committee Meeting held in October 2009; and
- the production of a French version of the 1st GBIF Training Manual (to

# IPT Helpdesk Experts Workshop

A Helpdesk Experts Workshop on the GBIF Integrated Publishing Toolkit (IPT) was held in Copenhagen from 14 to 16 September 2009. The main objective of this workshop was to provide a group of technically skilled people with extensive knowledge of the recently released GBIF IPT



IPT Helpdesk Workshop, Copenhagen

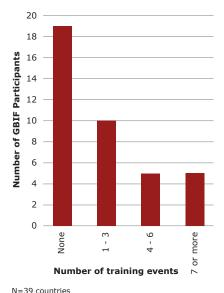
2009 as one of the outcomes of the IPT Helpdesk Experts Workshop on the GBIF Integrated Publishing Toolkit (IPT) (see page 25). The workshop participants now comprise the GBIF IPT Helpdesk and Training Experts Group. This group has started work on promoting and using the primary tool to publish biodiversity data to the GBIF Network, the IPT.

# Moving towards Internationalisation

In 2009 GBIF made progress in achieving its internationalisation target by moving beyond English as a training language, through:

be released in June 2010) through collaboration of GBIF France and the Royal Museum of Central Africa (Belgium).

In 2010, these activities will be further expanded with the establishment of the Language Resources Networks, as reflected in the GBIF Work Programme 2009-2010 (for a full list of digital training materials produced in 2009, please see page 57).



Source: GBIF Participant Report 2009

The 20 countries that organised training events between October 2008 and September 2009 trained 1259 people during this period.

Fig. 4 Training events organised by GBIF member countries from Oct 08 to Sept 09

and to directly involve them in the development and use of the tool. At the end of the workshop they were expected to be able to act as regional technical advisors on the IPT for the benefit of their communities and regions. The event was held in English and with the support of Spanish and French speakers.

The workshop was attended by 23 people from 21 countries and organisations, including Argentina,



Belgium, Benin, Canada, Chinese Taipei, Colombia, Costa Rica, Cuba, Denmark, Endangered Wildlife Trust (EWT), France, Germany, Inter American Biodiversity Information Network (IABIN), Japan, Republic of Korea, Madagascar, Nordic Genetic Resources Centre (NORDGEN), Spain, Sweden, Taxonomic Database Working Group (TDWG) and the United States.<sup>7</sup>

- biodiversity data digitisation and publication;
- biodiversity data standards and protocols; and
- ecological niche modelling techniques.

The courses were attended by 70 people from 9 countries (Democratic Republic of the Congo, Ethiopia,

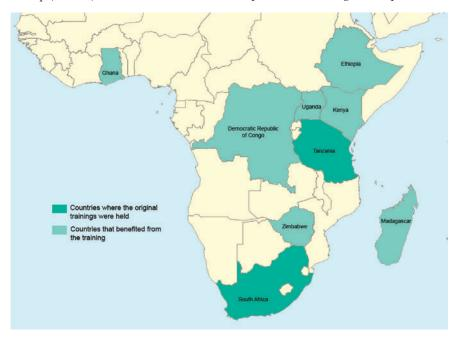


Fig. 5 Training events southern Africa 2009

### A Regional Approach to Training: Southern Africa

During 2009, three GBIF Participant Nodes in southern Africa - South Africa, Tanzania and the Endangered Wildlife Trust (EWT) - successfully organised Regional Training Events, leveraging benefits far beyond their boundaries (Fig. 5). Such capacity building exercises are mutually beneficial, and in the case of southern Africa, exemplary within the GBIF network. Topics covered in these activities were:

Ghana, Kenya, Madagascar, South Africa, Tanzania, Uganda and Zimbabwe). Participants already are actively engaged in further activities in their countries, disseminating their knowledge and leading to a multiplier effect.

### **Outreach**

Outreach forms an integral part of the GBIF growth strategy and supports the positioning of the organisation within a broader context. Both the Secretariat and members of the GBIF standing

committees have represented GBIF in various international meetings during the process of 2009.

### Engaging with the International Community

#### Accreditations

During 2009, GBIF obtained accreditation to the United Nations Framework Convention on Climate Change (UNFCCC) as an intergovernmental observer organisation. GBIF also became an officially accredited intergovernmental organisation (IGO) to the Intergovernmental Panel on Climate Change (IPCC), and the Major Groups and Stakeholders of the Governing Council of the United Nations Environment Programme (UNEP). This newly acquired status allows GBIF to be officially represented at, and have input during UNFCCC, IPCC and UNEP Governing Council/ Global Ministerial Environment Forum meetings.

#### IARU Conference 2009

In March, the GBIF Secretariat and other partners participated in the International Alliance of Research Universities (IARU) Conference on Climate Change: Global Risks, Challenges and Decisions held in Copenhagen.<sup>8</sup> Four papers and posters were presented on work conducted by the GBIF network relevant to climate change. These included the themes (i) Adapting Coastal Zone and Marine Resources (Using GBIF to forecast climate change impacts on marine resources), (ii) Enabling Long-Term Climate Policy (Lessons from GBIF - global infrastructure, data and tools to inform climate and biodiversity policy), (iii) Adapting Future Agricultural Production to



Climate (GBIF: mobilising information for adapting agriculture to climate change), and (iv) Biodiversity:
Enhancement of Resilience or
Facilitating Transformation? (GBIF:
Providing means for evaluating the impact of climate change on crop wild relatives). All posters may be obtained from the GBIF website.

#### e-Biosphere Conference 2009

One of the most important biodiversity informatics events of the year was the e-Biosphere Conference that was held in London in June 2009. More than 500 delegates from the biodiversity informatics community, representing 63 countries, met to discuss common challenges and a way forward.

As a co-organiser of the event, GBIF participated in the programme by making several key presentations and by organising and hosting a large exhibition area that displayed the latest developments and work in progress within GBIF, as well as enabling the showcasing of activities conducted by several GBIF country and organisation members.

The Conference provided a great opportunity for Participant Nodes to share their experiences with the international community. Participant Nodes were invited to set up a demonstration as part of the GBIF exhibition stand to showcase their work and highlight their achievements. Belgium, Cuba, Ghana, South Africa, Spain, United Kingdom, and the Netherlands, as well as OBIS, shared their experiences within this space using a variety of communication materials.

Importantly, Conference participants agreed to increase institutional collaboration in order to grow the contribution of global biodiversity informatics in solving major societal issues. A number of other recommendations and resolutions were also adopted - many of which already featured in the GBIF Work Programme 2009-2010.

GBIF Participants' presence at the Conference was partly supported by a generous donation from the Sloan Foundation.

#### UNFCCC CoP15

The UNFCCC CoP15 negotiations held in Copenhagen, Denmark, during December 2009 presented GBIF with a unique opportunity to raise awareness of biodiversity and the important role that biodiversity informatics could



e-Biosphere Conference, UK




GBIF Intervention, UNFCCC CoP15, Denmark



play in climate change mitigation and adaptation efforts. At this event GBIF, in collaboration with Bioversity International, hosted a high-level side event entitled 'Building the global biodiversity informatics commons for climate change adaptation'. The event focused on the importance of international sharing and exchange of biodiversity information for improved

MOORXADID (MODERATION)

GBIF Booth, UNFCCC CoP15, Denmark



New GBIF website design

decision-making in climate change adaptation efforts and managing the impacts on agriculture and food security. This side event aimed to enhance GBIF's communication to a variety of new stakeholder groups, as mandated by the GBIF Governing Board. Other activities at the UNFCCC CoP15 included the implementation of a dedicated communications plan and associated outreach activities, such as various bilateral outreach meetings and an exhibition booth.<sup>10</sup>

#### **Increased Collaboration**

GBIF recognises the importance of collaborating with like-minded institutions, international conventions and other potential partners in order to implement activities outlined in the Work Programme and to deliver on our mandate. In this regard, formal agreements with key institutions have been concluded, many of which are likely to provide benefits to the organisation far beyond 2009 (for a full list of MoCs signed in 2009, please see page 59).

### **Campaigns**

At the Governing Board Meeting held in October 2007, four campaigns proposed by Participants were approved. These included the Global Pollinator Species Campaign (GPSC), the World Register of Marine Species (WoRMS) Campaign, the Amazon Basin Biodiversity Information Facility (ABBIF) Campaign and the GBIF and the 2010 Biodiversity Target Campaign. (More details on these campaigns may be found in the GBIF Annual Report 2008). <sup>11</sup>

Upon decision of the Governing Board, no new campaigns were to be initiated during 2009 and 2010. This allows for an assessment to be made by the GBIF




Science Committee of the effectiveness of the existing campaigns. Criteria that will be used in this assessment include the ability of the campaign to:

- · generate additional funding,
- mobilise additional data relevant to the GBIF mission, and
- mobilise new Participants in the GBIF network.

# Launch of the new GBIF Website

The GBIF Secretariat launched the redesigned GBIF website on 3 September 2009. The new restructured website is more user-friendly, easier to navigate and makes finding and accessing relevant information easier. Improvements include a new home page that contains links to the GBIF Data Portal as well as to key articles,

a news channel displaying the latest news and four main entry points to key areas, i.e. Informatics, Participation, Governance and Communications. The launch of the new website was met with a positive response from Participants. These responses also included suggestions on further improvements that will be considered and taken onboard in future.<sup>12</sup>



New GBIF website design

### **END NOTES**

- 1. http://www.gbif.org/governance/governing-board/
- $2. \qquad \text{http://www.gbif.org/participation/participant-nodes/resources/how-to-establish-a-participant-node/} \\$
- 3. http://Community.gbif.org
- 4. http://www.gbif.org/participation/training/plans/
- 5. http://www.gbif.org/participation/training/events/
- 6. http://www.gbif.org/participation/training/resources/
- $7. \qquad http://www.gbif.org/participation/training/events/training-event-details/?eventid=70$
- 8. http://www.climatecongress.ku.dk
- 9. http://www.gbif.org/communications/publications/posters/
- $10. \quad \text{http://www.gbif.org/communications/news-and-events/showsingle/article/gbif-closing-statement-in-main-plenary-room-at-cop15/plenary-room-at-cop15$
- 11. http://www2.gbif.org/annual\_report\_2008.pdf
- 12. http://www.gbif.org

# **Governance**

# Annual Meeting of the GBIF Governing Board 2009

The 16th meeting of the GBIF Governing Board (GB16) took place at the University of Copenhagen, Denmark from 6 to 8 October 2009. One hundred and thirty eight delegates At the 15th Governing Board meeting in Arusha, Tanzania in 2008, the Governing Board agreed on a strategic road- map to move GBIF into its post-2011 phase, when the current agreement (2007-2011) expires. As part of the plan, two task teams were established by the Executive Committee in mid-2009. The first (Review Team) was established to

expiry of the current agreement. Among its regular business decisions, the Board also approved the GBIF Financial Report 2008, the GBIF Budget Proposal for 2010 and the hosting of future Governing Board meetings (GB 17, 18 and 19 in the Republic of Korea, Argentina and Norway, respectively). The Board approved minor changes to the Terms of Reference for the



GBIF Governing Board 16, Denmark

and observers from 36 countries and 18 international organisations attended.

Among the associated events that took place during this time were a 3-day meeting of the Nodes Committee, meetings of GBIF's Advisory Standing Committees and the Annual GBIF Science Symposium. The Symposium (which was open to the public) included a poster exhibition on GBIF and focussed on major issues relevant to member countries such as climate change and implications for biodiversity.

carry out an independent review of GBIF performance and the second (Forward-looking Team) was charged with providing visionary inspiration for the future direction of GBIF after the current GBIF Memorandum of Understanding (MoU) expires.

During the meeting, the Board received a letter from the Rector of the University of Copenhagen assuring GBIF of the willingness of the University to continue the Secretariat Host Agreement (between GBIF and the University) after 2011; i.e. after

Ebbe Nielsen Prize and agreed on the establishment of a GBIF Incentive Programme for Biodiversity Informatics Research that would be available to students at the Masters and PhD degree level.

Finally, the Board elected a number of new officers for the Board and for the standing committees. Dr Joanne Daly, Head of Delegation from Australia, was elected as Chair of the Governing Board. The Board thanked the outgoing Chair, Dr David Penman, for his four years as Chair of the Board.

# Rewarding Excellence: The 8th Ebbe Nielsen Prize 2009

The 8th GBIF Ebbe Nielsen Prize was awarded to Dr Andy Jarvis of the International Center for Tropical Agriculture (CIAT), Colombia, on 6 October 2009 in the Ceremonial Hall at the University of Copenhagen.

Dr Jarvis trained as a geographer at King's College London and is a Senior Scientist at CIAT and Bioversity International in Colombia. His expertise in environmental modelling, geographic information science and tropical ecology has made him an acknowledged leader in international projects in agro-biodiversity. Dr Jarvis

focuses on environmental modelling to improve the conservation and use of species related to agriculture and food security, and in particular to predict the impacts of climate change.

### Driving Science: The 7th Annual GBIF Science Symposium 2009

In 2009, the 7th Annual GBIF Science Symposium addressed the topic of: 'Marine Biodiversity and Climate Change - Integrating Marine Biodiversity Datasets for Improved Understanding of Climate Change Effects on Marine Biodiversity'.¹ Climate change can seriously impact marine ecosystems and biodiversity via changing ocean acidity, precipitation, sea level, high water events, storminess, ocean circulation patterns, species composition and health of functionally-linked neighbouring ecosystems.

These changes can occur over a relatively short period of time. Therefore, increased international collaborative research is needed to discover the processes involved, to measure the effects and to predict the most likely future consequences for the ecosystems and society as a whole. An important prerequisite is access to relevant marine biodiversity data. Several participatory institutions and organisations within the GBIF network already publish marine biodiversity data via the GBIF infrastructure for use in forecasting and risk assessment studies.

The Symposium was opened with a keynote speech by Dr Andy Jarvis, the 2009 Winner of the Ebbe Nielsen Prize, and was attended by 170 members of the Governing Board and the Danish



Ebbe Nielsen Prize Winner Dr Andy Jarvis and Dr Katherine Richardson, Vice Dean of the University of Copenhagen



Dr Andy Jarvis and Dr David Penman, Chair of the Governing Board



scientific community.

Other speakers included:

- Dr Katherine Richardson: 'Ocean Primary Production, Biodiversity and Climate Change';<sup>2</sup>
- Dr Keith Brander: 'Climate, Fisheries and Impacts on Biodiversity';<sup>3</sup>
- Dr Milani Chaloupka: 'Combining

GBIF-mediated data, environmental niche modelling and expert knowledge to explore marine megafauna responses to climate change';<sup>4</sup>


- Dr Bo Riemann (replacing Dr Joan Kleypas): 'Environmental Quality and Biodiversity in the Baltic Sea',<sup>5</sup>
- Dr Edward Vanden Berghe: 'Ocean Biogeographic Information System, Census of Marine Life, and

World Register of Marine Species Contributions to Understanding Climate Change Effects on Marine Biodiversity';<sup>6</sup> and

• Dr Damon Stanwell-Smith: 'Lessons Learned in Tracking the 2010 Biodiversity Target: Data Gaps Highlighted During the Global Indicator Development Process.'<sup>7</sup>



Science Symposium, Interview Session with Dr Nick King



7th GBIF Science Symposium Programme



GB16 Plenary Session, Denmark

### **End Notes**

- 1. http://www.gbif.org/communications/news-and-events/gbif-symposia-and-workshops/
- $2. \qquad http://www2.gbif.org/ss7richardson.pdf \\$
- 3. http://www2.gbif.org/ss7brander.pdf
- 4. http://www2.gbif.org/ss7chaloupka.pdf
- 5. http://www2.gbif.org/ss7riemann.pdf
- 6. http://www2.gbif.org/ss7vandenberghe.pdf
- $7. \qquad http://www2.gbif.org/ss7stanwellsmith.pdf$

# **Informatics: Architecture & Standards**

# Improving Response Time

In 2009, the GBIF Secretariat upgraded the performances of IT services in order to improve response times and the performance of external portals to facilitate efficient sharing of metadata, checklists and primary biodiversity data.

As planned in the GBIF Work Programme 2009-2010, the public release of the Integrated Publishing Toolkit (IPT) took place on 31 March Through the IPT, users can publish data from local databases, upload existing files, and access central services to make use of standardised controlled vocabularies. Extensions such as common names, species descriptive data or multiple identifications can be defined and shared amongst the IPT-user community. The IPT also acts as an

Table 1 Improvement in Web Services response time

Web Se	rvices response time	improvement
Web de	Original Webservice	
Mode	# Requests	# Time spent (ms)
scientificname=Passer domesticus (KML)	100 sequential requests	1194.66 ms
scientificname=Passer domesticus	100 sequential requests	16500.32 ms
dataresourcekey=300 (KML)	100 sequential requests	4287.79 ms
dataresourcekey=300	100 sequential requests	16868.18 ms
*******	New Release	
Mode	# Requests	# Time spent (ms)
scientificname=Passer domesticus (KML)	100 sequential requests	154.06 ms (7.75 x quicker)
scientificname=Passer domesticus	100 sequential requests	632.41 ms (26.09 x quicker)
dataresourcekey=300 (KML)	100 sequential requests	151.27 ms (28.3 x quicker)
dataresourcekey=300	100 sequential requests	640.32 ms (26.34 x quicker)

and applications relying on GBIF architecture. For example, access to the GBIF index through web services represents between 40% and 50% of all traffic. Such access enables the execution of services for the discovery and retrieval of primary biodiversity data from the index on a GBIF infrastructure. In 2009, these services have been upgraded in order to be both faster and more reliable. Table 1 shows a comparison of key GBIF web services in terms of response time. In the case of data retrieval for a given scientific name the services have increased response time 26 fold.

### Supporting Participants in Data Publishing

GBIF Participants require a comprehensive publishing framework

2009. The IPT is an open source software platform developed by the Secretariat to facilitate efficient biodiversity data publishing to the internet by all Participants in the GBIF network.

One of the main technical challenges to the GBIF-distributed IT architecture is to remove constraints to data publishing and flow (Fig. 6). The new IPT offers simple interfaces to transfer complete data stores efficiently in order to simplify the publishing process and reduce the delay between data publication and discovery through the GBIF indexes.

This Java-based tool accommodates three main data types: taxonomic primary occurrence data, taxonomic checklists and resource metadata.

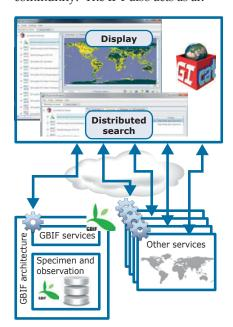
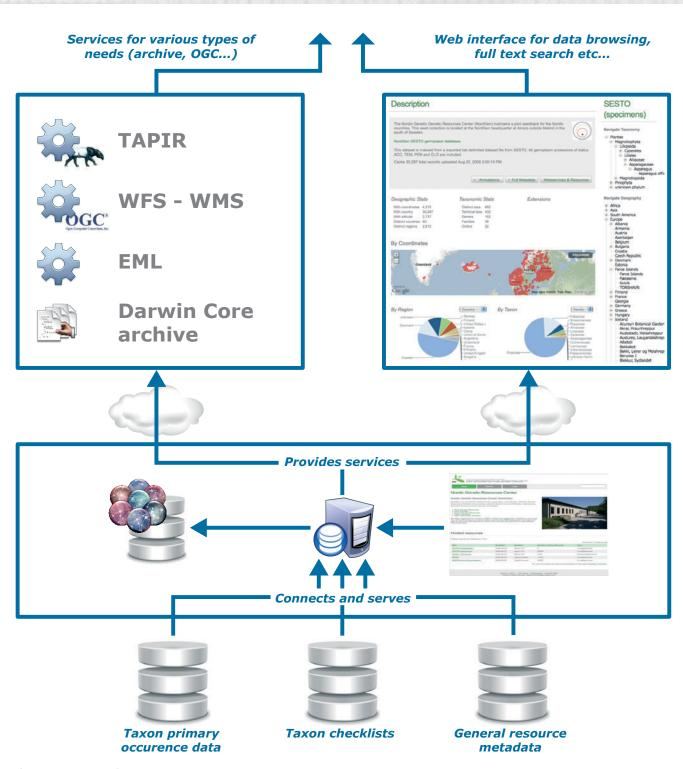


Fig. 6 GIcat distributed searches

outreach tool, as it includes a web application that allows for browsing and searching of published data, along with basic mapping services (Fig. 7).

The GBRDS Registry and Vocabulary Repository were also further developed in 2009 and work will continue through 2010. These improvements will strengthen the capacity of the community to better locate resources and will also map a range of community-supported vocabularies. Rapid access to newly published resources is also a critical issue that requires attention (see HIT page 30).



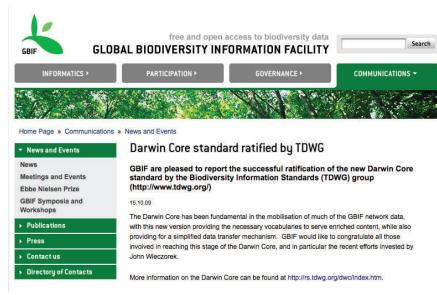
 $\textbf{Fig. 7} \ \, \textbf{IPT main specifications}$ 

# Metadata Supporting Discovery

During 2009 developments in metadata focused on the planned construction of strong infrastructure Group delivered a report containing a rich set of recommendations on how GBIF can build a distributed metadata system (Fig. 8). These recommendations are now being used to inform development activities for GBIF into the future.<sup>1</sup>



Fig. 8 GBIF distributed metadata system



Ratification of the Darwin core standard

to enable discovery of biodiversity resources across both the GBIF and other networks. The Metadata Implementation Framework Task Partly based on the Task Group recommendations, Metacat was chosen as the metadata catalogue platform for the GBIF Data Portal.

# GBIF Grants for Metadata Catalogues

In November 2009, GBIF launched a request for proposals from GBIF Participants that would enable them to connect their own metadata catalogues to the GBIF network. A total of nine awards were issued. The catalogues developed by the awardees will be amongst the first to be linked to the GBIF network and will also be accessible through the GBIF Data Portal. The portal aims to provide a virtual, unified catalogue of all metadata from participating organisations. It will also enable the GBIF network to connect to other global clearinghouses such as the Global Earth Observation System of Systems (GEOSS) GEO Portal.

2009 recipients of these small grants were:

- DanBIF, Denmark:
- The Endangered Wildlife Trust, South Africa;
- ETI BioInformatics / NLBIF, The Netherlands;
- The Finnish Museum of Natural History, Finland;
- Instituto de Investigaciones Ambientales del Pacifico, Colombia;
- The National Biodiversity Data Centre, Ireland;
- The Global Mountain Biodiversity Assessment, Austria;
- The Ocean Biogeographic Information System, USA; and
- Secrétariat Permanent du Conseil National pour l'Environnement et le Développement Durable, Burkina Faso.

# Biodiversity Informatics Standards

2009 was a significant year for Biodiversity Informatics standards with both the Darwin Core (DwC) Information Exchange Standard and the TDWG Access Protocol for Information Retrieval (TAPIR) being successfully ratified by Biodiversity Information Standards (TDWG). The Darwin Core has been crucial for the mobilisation of GBIF network data. This new version, which is incorporated in the GBIF IPT provides the necessary vocabularies to serve enriched content including taxonomic

older BioCASe and DiGIR protocols that are widely used on the GBIF network. A version of TAPIR is packaged with the IPT.

# Persistent Identifiers for Biodiversity Informatics

GBIF convened a Task Group to provide advice on persistent identifiers

Type specimens Taxon concept definitions Sylvia bachmanii Audubon 1833 Vermivora bachmanii (Audubon 1833) UMMZ163718 Specimen described in sec Howard & Moore 1993 urn:lsid:zoobank.org:act:4B6BA2DB-765B-4735-86AB-D67A2315A28F Original description Name published in Taxon according to 550E8400-E29B-41D4-A716-446655440000 ISBN-13: 9781571456120 Specimen identified to concept Vermivora bachmanii (Audubon 1833) Audubon 1833

Fig. 9 Persistent identifiers can be used to identify taxon concepts, specimen and associated literatures in a unique manner

data, while also providing for a simplified data transfer mechanism. A workshop was hosted by GBIFS in January 2009 for a small group of technical experts. GBIF Informatics staff and the DwC TDWG Interest Group convenor, John Wieczorek, helped to put the final touches to the proposed standard before its submission to TDWG. TAPIR was designed to unify and extend the

for biodiversity informatics (Fig. 9). The principal objective of the group was to provide recommendations and guidelines on deployment of Life Science Identifiers (LSIDs) and other Globally Unique Identifiers (GUIDs) on the GBIF network, with particular reference to the potential role of GBIF as a stable, long-term provider of GUID resolution services.

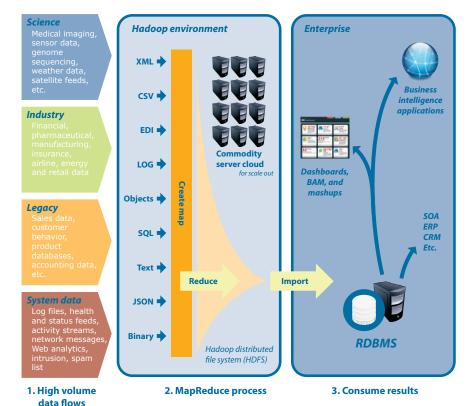
In their report, the Task Group emphasised that effective identification of data objects through use of persistent identifiers was essential for linking the world's biodiversity data, and that GBIF can support this through leadership, education, training and outreach, and through provision of practical services. The recommendations of the Task Group are helping GBIF to implement a strategy for global deployment of persistent identifiers.<sup>2</sup>

#### **GEOSS**

The Global Earth Observation System of Systems (GEOSS) has identified biodiversity as one of nine Societal Benefit Areas that would benefit from an integrated system for monitoring and forecasting environmental change on a global scale. In 2009 GBIF, in line with the recommendations of the Governing Board, has continued to take an active role in the biodiversity arm of GEOSS, the Group on Earth Observations Biodiversity Observation Network (GEO BON). In addition to serving on its steering committee, GBIF co-chairs the working group on Data Integration and Interoperability has been awarded a grant from GEO to develop a web-based GIS client for visualising information from disparate sources delivered through standards-based web services. As a partner in the EU 7th Framework Project, EuroGEOSS<sup>3</sup>, which started in May, GBIF is contributing to the implementation of a distributed metadata catalogue system for biodiversity resources and providing standards-based web services for species occurrence data in support of the management and assessment of protected areas. In 2009, GBIF received € 46,000 to fund participation in this collaborative project.



GEO-BON website



Source: http://www.ebizq.net/blogs/enterprise

Fig. 10 Hadoop MapReduce technology can be used to consume a large data volume

### Future Research: Unmanageable Data Volumes?

Companies such as Google, Yahoo and Amazon have infrastructure capable of rapidly indexing and mining huge volumes of data in a manner tolerant of hardware failure and accommodating continued growth of data and traffic. Until recently, the underlying technologies were not in the public domain, but emerging open source projects such as Hadoop (Fig. 10), HBase and Hypertable now allow for cost-effective research into the applicability of these technologies for the collection and scientific analysis of biodiversity data. GBIF, in collaboration with partner organisations, has initiated investigations into the use of emerging scalable technologies for rapid indexing, analysis, annotating and efficient serving of primary biodiversity data.

In 2009, the focus of research was on the Hadoop family of products, and more specifically in optimising the monthly processing required for the GBIF Data Portal index rollover. Following promising test evaluations, this research has moved onto the second phase of implementation and is moving progressively towards being incorporated into the monthly processing of occurrence data, taxonomic information and preparing data for various mapping solutions.

#### **Informatics Architecture**

2009 was also a critical year for the GBIF Informatics (Fig. 11), since a large hardware upgrade was completed with the addition of a new database, computing and hosting capacities.

A further upgrade of the GBIF architecture was achieved in 2009 with the release of the Early Bird Release Candidate 0.9 of the Harvesting and Indexing Toolkit (HIT). This tool provides user-friendly management for the indexing of multiple resources

published through various protocols and standards.

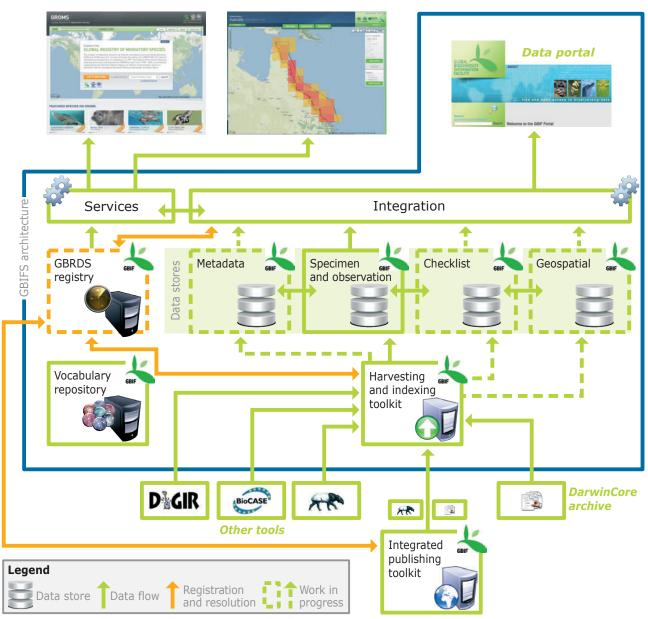



Fig. 11 Components and linkages GBIF Informatics Architecture 2009



### **GBIF Data Portal**

# rall Description

The second secon



7 4 10 10 10 10 10	provement in Web S	ervice response
Mode	# Pequests	# Time spent (mi)
sections have been alternated.	Distance many	CONDING
and improvement and a second	Manageria reposes	MANAGE PRO
International Parks	Military and reports	69679 rs
mirrous remap (EE)	Margarita reports	1666E (bre
	Age Rottess	
Mode	# Requests	# Time spent (ms)
simplement Paper democracy (SR)	A Theorem when	104 His rough Fit a quicked
continues Page Arreston	- Milliagrama reports	COST TO DESTRUCTION
Informacione (INC)	100 requires requests	1913**** (BEZ walder)

#### Overall Description

The GBIF Data Portal, launched in 2007, was a proof of the concept that a worldwide-distributed network of biodiversity data publishers could be linked together and made searchable from a single point of access. The GBIF Data Portal allows complex searches on any taxon, country or dataset, or on a combination of these parameters.

#### Overview

Since 2008, a series of critical improvements to the existing Portal were made in response to user needs. For example, searches by altitude, depth and images are now integrated within the existing search filter. Other improvements such as the availability of Open Geospatial Consortium (OGC) Mapping Services (web mapping service (WMS) and web feature service (WFS) have been incorporated into the GBIF Portal.

In 2009, the GBIF infrastructure is being upgraded so that two fully dedicated servers will be assigned as database backend to the Data Portal and Web services. One additional powerful server will handle the geospatial services to meet the exponential demand from the user community. Finally, with the release of the Harvesting and Indexing Toolkit (HIT) a more robust infrastructure is now in place to enable fast and easy indexing of data publishers in a more frequent and distributed manner.

The Data Portal and Web Services usage statistics (Fig 2) showed a constant and rapid growth in terms of visit (+135% since January 2009). An important percentage of visitors are using the GBIF Data Portal on a more regular basis such as returning for 10-50 visits/year, which indicates that the level of user loyalty is also increasing for a large portion of the GBIF Data Portal.

#### New Features

- Upgraded the map user interface to GeoServer.
- Several graphical user interface enhancements made based on user feedback.
- New statistics about data publishers included.
- Inclusion of new content from the World Database on Protected Areas

  (WDDA)
- Web Services performance improvement with faster response times.
  More (see: http://data.gbif.org/version.htm)

#### Resource

http://code.google.com/p/gbif-dataportal/

Project Home Site: documentation, downloads, source code, bug reporting, etc.

#### Schedule

New requirements gathering November-December 2009 GBIF Data Portal new release: April 2010



GBIF
www.gbif.org
...free and open access
to biodiversity data

#### GBIF Contacts

Head of Informatics, Samy Gaiji, sgaiji@gbif.org

Data Portal Manager, Andrea Hahn,

Systems Architect, Tim Robertson, trobertson@gbif.org

Developer, Jose Cuadra

Training Officer, Alberto González-Talaván, atalavan@gbif.org

### About GBIF

GBIF makes digital biodiversity data openly and freely available on the Internet for everyone, and endorses both open source software and open data access.

www.gbif.org

GBIF provides scientific biodiversity data for decision-making, research endeavours and public use. data.gbif.org

GBIF is a network of data publishers who retain ownership and control of the data they share. Linked datasets provide a more robust representation of biodiversity than any single dataset.

GBIF provides access to primary biodiversity data held in institutions in developed and developing countries. Data shared through GBIF are repatriated data.

GBIF is a dynamic, growing partnership of countries, organisations, institutions and individuals working together to mobilise scientific biodiversity data.

GBIF invites you to download species occurrence data freely and openly from

GBIF invites you to join the GBIF network and share your biodiversity data, as well as participate in developing new tools and services.

All GBIF posters at: http://www.gbif.org/communications/resources/posters/

### informatics

### **END NOTES**

- 1. http://www2.gbif.org/GBIF-MIFTG-Report.pdf
- 2. http://www2.gbif.org/Persistent-Identifiers.pdf
- 3. http://www.eurogeoss.eu

# **Biodiversity Science: Content & Use**

# Access, Status and Trends

#### **Growth in Data Mobilisation**

The total number of accessible records in the GBIF network increased by 20% in 2009, from 163 million in December 2008, to 196 million in December 2009. The current rate of data discovery and mobilisation across the GBIF network therefore continues to show linear growth.



Fig. 12 Total number of hits 2009

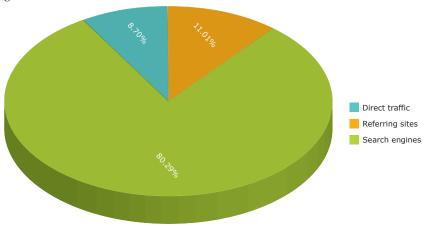


Fig. 13 Access gained to GBIF Data Portal 2009

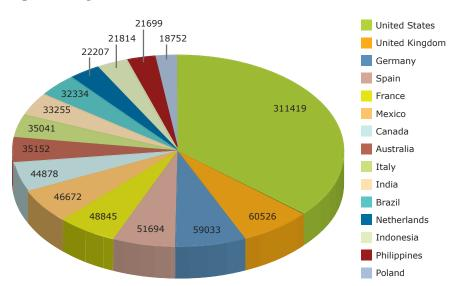


Fig. 14 Site visits by country / territory 2009

# Increase in Website Visitor Numbers

In 2009, 80% of regular visitors have reached the GBIF website through search engines. Crawling by search engines such as 'Google', for example, increased by 500% in 2009 (Fig. 12). Access to the GBIF website (Fig. 13, 14) has shown an overall increase of 125% from January to December 2009 (Fig. 15). The improvement of existing web service performance, combined with the development of a geospatial repository have enabled us to provide useful Internet applications (e.g. World Database on Protected Area, Global Register of Migratory Species) and services (e.g. EOL maps) to the wider GBIF community.

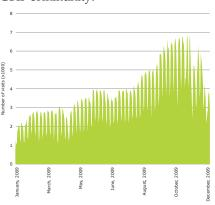


Fig. 15 Monthly visits to the GBIF website 2009



### **Name Services**

#### **Overcoming Language Barriers**

As an international, multicultural network of people, participating countries and organisations, GBIF encompasses a diverse array of languages and regional perspectives.

For example, it allows a Node Manager in India to find the Hindi names for terms such as 'fossil specimen', 'observation' or 'species' so that these terms can be understood and properly transposed when data are transferred between countries. It also enables information originating with names such as 'España', 'Spania', 'Spanien, to be linked to the same country (i.e.

a name in one form or another. In 2009 GBIF invested heavily in workshops and technical initiatives in order to address some of these complexities.

#### Nomina IV Workshop

In April, GBIF co-hosted the Nomina IV workshop with the Encyclopedia of Life (EOL) in Wood's Hole,



GBIF Vocabulary Server

English is currently GBIF's primary working language but it is recognised that the use and uptake of the GBIF network depends on providing tools, infrastructure and data standards in all languages. GBIF initiated the development of an internationalisation strategic plan in 2009 that aims to overcome existing language barriers. It does so by enabling simple and easy adoption of GBIF infrastructure, tools, data and services via particular national or regional language settings.

The development of the GBIF vocabulary server is an example of how this is being achieved. This system provides a web interface with associated services for GBIF Participants and other users that enable them to draft, publish and access all the controlled vocabularies supported in the GBIF network in any language.

Spain). The vocabulary server goes some way to ensure that the GBIF network becomes a truly international biodiversity data publishing and accessing system. According to Vincent Smith, a cyber-taxonomist with the Natural History Museum London, the GBIF vocabularies site is central to helping us harmonise metadata across different Scratchpad user communities (...) we will be rolling these services out to all Scratchpad users, helping us integrate biodiversity data across more than 150 biodiversity research communities.

### **Processing Scientific Names**

The GBIF network serves to publish and integrate biodiversity information, i.e. information about species. Taxonomic names are a key component to such integration as all information regarding a species is invariably tied to



Nomina IV Workshop, USA

Massachusetts, USA. The workshop brought together a group of expert technical developers from around the world with experience in creating tools and services to locate scientific names in full-text documents. The tools dramatically reduced the amount of time taken to generate species lists from publications, match misspelled names to correctly-spelled ones, improve accuracy and match complex scientific names with recognised scientific elements, a key aspect of matching names to taxonomic authority files.

The workshop participants made a commitment to maintain a high degree



of coordination in their future work together. They resolved to develop a common interface, and a single point of access to the various tools and services presented. GBIF presented these outcomes at the annual TDWG Biodiversity Data Standards Meeting in Montpellier, France, in November 2009.

### **Name Finding Tools**

TaxaMatch is a tool developed by GBIF in 2009 and used for processing taxonomic names. Originally developed by Tony Rees of OBIS, it is an open source PHP web service allowing flexible matching of scientific names.

'The World Register of Marine Species incorporates the TaxaMatch system developed through GBIF to improve our very popular species checklist matching service.'

Ward Appeltans, Data Manager, World Register of Marine Species

'GBIF plays a central role in coordinating the refinement and uptake of software tools for use in biodiversity informatics. GBIF's leadership role in enhancing taxonomic name finding tools is a critical activity of benefit to the Biodiversity Heritage Library and its community of users. By partnering with repositories as well as developers, GBIF helps ensure that the products they enhance have direct application within biodiversity endeavours.'

Chris Freeland, Technical Director,

Chris Freeland, Technical Director Biodiversity Heritage Library

### **Increasing Taxonomic Content**

In 2009, a number of initiatives that GBIF collaborates with made significant contributions to the network. The Catalogue of Life, a GBIF Participant, provides the largest single and unified taxonomic resource

and serves as a significant basis for the authoritative taxonomic backbone used in the GBIF Data Portal. In 2009, many other resources also made significant contributions, such as those contained in agreements with:

• The International Plant Names Index (IPNI), an important source

Table 2 Checklist Bank Metrics

#### **Checklist Bank**

The current draft Checklist Bank serves as an integrated catalogue of authoritative species checklists published through the GBIF network. As a name services brokerage, Checklist Bank provides uniform discovery and access to multiple

Checklist Bank Metrics	
Statistics from the GBIF Checklist Bank taxonomic IndexTaxonomic records	20,333,779
Unique names	11,454,896
Canonical names (distinct names without authorship)	4,612,444
Orthographic groups (groups of unique names determined to be equivalent)	4,862,772
Vernacular names	760,853
Number of different languages vernacular names)	90
Index Resources Checklist Bank Taxonomic catalogues (source authority files)	14
Nomenclatural Lists	3
Thematic species Checklists	2
Vernacular species lists	64
Occurrence of data classifications stored in Checklist Bank	5,800

for authoritative plant names and synonyms used within the GBIF website:

- The World Register of Marine Species (WoRMS) provides authoritative taxonomy, synonymy, and nomenclature for over 200,000 marine species within the GBIF website; and
- The Thomson Reuters Index of Organism Names that provides a comprehensive classification for improving the overall organisation of specimen and observation data within the GBIF occurrence index.

GBIF provided reciprocal benefits to the Catalogue of Life network through the seed money programme that supported the development of new global species datasets.

taxonomic sources. It will collate and integrate hundreds of data sources and serve as the largest index of taxonomic, nomenclatural and vernacular name information (Table 2).

In 2009, Checklist Bank formed the basic checklist repository and processing tool for reconciling taxonomic information from multiple overlapping sources to create management taxonomic classifications for both the GBIF Data Portal and the Atlas of Living Australia.

'Checklist Bank is being used to manage and reconcile the taxonomic information from multiple overlapping sources. It will help produce a management classification which will underpin ALA's data management of species information.'

Dave Martin, System Architect, Atlas of Living Australia.



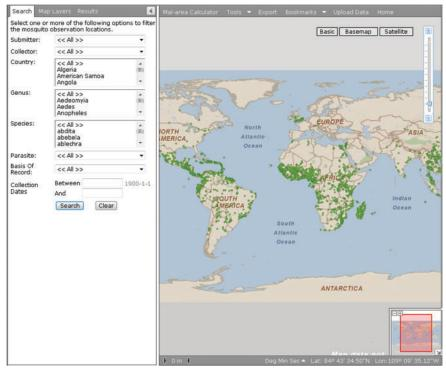
#### **GBIF Checklist Bank Milestone**

The taxonomic datasets currently indexed through the GBIF Checklist Bank, enable the organisation to reconcile over 95% of the 5 million scientific names in the GBIF index of primary data to an authoritative resource. This is a significant milestone and one that is done through

#### Outcomes of GBIF 2007-2008 Seed Fund Grants in 2009

Early Land Plants Today (ELPT): Uniting Taxonomy, Nomenclature and Geography is a GBIF-sponsored project recognising that liverworts (Marchantiophyta) and hornworts (Anthocerotophyta) are pivotal in the understanding of early land plant During the course of the project, almost 5000 publications have been processed to obtain data and information. The project provided a unique opportunity to enhance capacity building and increase synergistic activities between two projects funded by the US National Science Foundation, various international collaborative research and database efforts, and collaboration with the Encyclopedia of Life (EOL) and the Biological Heritage Library (BHL). Over 12,500 bibliographic records have been shared with BHL to date (6500 mosses/ferns/lichens records were also shared). The project also contributed a global checklist of liverworts to the Catalogue of Life.<sup>2</sup> GBIF seed funds also supported

GBIF seed funds also supported MosquitoMap, a geospatially referenced clearinghouse for mosquito collection records and distribution models. GBIF supported the collection of the primary data that underpins MosquitoMap which is useful for identifying areas relevant to the study of mosquito biogeography, evolution and biodiversity and developing predictions about the potential spread of invasive mosquito species, which could potentially support the achievement of the UN Millennium Development Goals.<sup>3</sup>



Filtered mosquito observation locations (Mosquito Map)

direct matches and the use of the name processing tools developed in 2009.

This achievement contributes to a major restructure of the complex process of rebuilding the GBIF taxonomic backbone that will continue into 2010. It also sets the stage for GBIF to make major improvements in its delivery of accurate species information into the future.

evolution. The objective of the project was to unify the vastly scattered biological literature and data on liverwort and hornwort taxonomy, nomenclature, and geography. The unification of nomenclatural, taxonomic, and geographical data has many implications and useful applications, including the study of species richness, patterns of diversity, and conservation.



**Eudocima homaena (Hubner, 1823)** Female 27-XI-2008, Siianjiyen, Sindian, Taipei City, Taiwan Identified by: Bettaman



### Refining the GBIF Taxonomic **Backbone**

By the end of 2009, the GBIF index of primary occurrence data reached close to 200 million records. This set of records is represented by over 5 million distinct scientific names arranged into numerous different

or group of species can be accessed and retrieved with a level of precision and recall that makes taxonomic sense. One reason for GBIF to promote and develop name processing tools and the Global Names Architecture is therefore to increase the mobilisation and access to authoritative information about names that can achieve the goal of

published through the GBIF Data Portal. This progress was achieved in partnership with other organisations and initiatives that work on the continual development of content.

#### **Developing a Global Names Architecture**

GBIF played a leading role in the development of the framework for the Global Names Architecture (GNA) during 2009 - an effort to coordinate the sharing and resolution of taxonomic names and concepts among a wide range of initiatives and GBIF Participants that publish or utilise taxonomic information. The framework will make it possible to globally access and assess the widest range of published taxonomic datasets. It also provides the means to tie the basic atoms of taxonomy, i.e. names to a common and authoritative 'dictionary' of verified nomenclature.

Throughout the year, GBIF continued work begun previously to develop a consolidated nomenclatural infrastructure through the funding of a joint project, called the Global Names Usage Bank. This project will, for the first time, bring together global nomenclatural databases representing different nomenclatural codes under a common infrastructural umbrella and is a critical step in providing a common nomenclatural dictionary for all biodiversity data - a key to enabling true integration of species information.

'GBIF's contributions to the development of the Global Names Usage Bank have been pivotal. In addition to financial support for several key organisational meetings and proof-of-concept pilot projects, GBIF has helped keep forward momentum on this important initiative.' Richard Pyle, Developer of ZooBank

and Commissioner, ICZN.

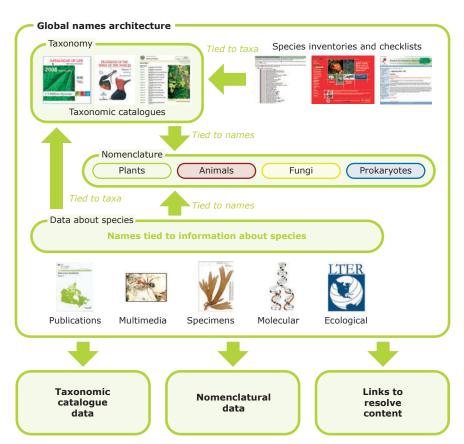


Fig. 16 GBIF Global Names Architecture

taxonomic classifications. These names also include anomalies such as names no longer in use, names that are incorrectly spelt, variations of correctly spelled names, as well as processing artefacts that contain numbers, abbreviations, etc. A primary role of the GBIF Data Portal is to ensure that information for any particular species

authoritatively treating all names in the GBIF Data Portal.

2009 was the year in which GBIF made significant headway in data mobilisation through the establishment of core data standards and infrastructure to allow rich annotated species checklists to be easily



### Discovery and Mobilisation of Primary Biodiversity Data

### Institutionalisation of Data Publishing Frameworks

The GBIF Secretariat works to establish the necessary technical, social and

Voting participants (countries)

Associate participants (countries)

Other associate participants

 $N\!=\!42$  countries; 26 organisations  $Source\colon$  GBIF Participant Report 2009, Primary occurrence records as of December 2009

Fig. 17 Primary occurrence records

political mechanisms needed to help Participants mobilise the required volume, depth and density of primary biodiversity data - often beyond specimen and observation records (Fig. 17).

This allows for the credible use of the GBIF Data Portal and web services in the analysis (Fig. 18).

In order to achieve this objective, GBIF aims to facilitate the institutionalisation of data publishing frameworks, which raises the profile of data publishing to the same level as scholarly publishing. In October 2009, the Governing Board adopted the recommendation on 'Data Discovery and Mobilisation of Primary Biodiversity Data'. This

recommendation calls on scientific publishers, editors, research councils, funding agencies, private foundations, scientists and data aggregators to recognise data discovery as a first step towards data publishing.

The recommendation promotes the use of the GBIF Global Biodiversity Resources Discovery System (GBRDS)

### Primary Occurrence Records Statistics

In 2009, taxon coverage of GBIF mobilised data is still dominated by vertebrate observations (Fig. 19). It is clear that support for the discovery and publishing of data records from Asia, Africa, Oceania, South America, and Antarctic should remain a priority

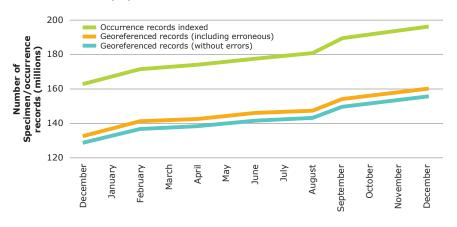


Fig. 18 Trend of monthly increase of records accessible through the GBIF network

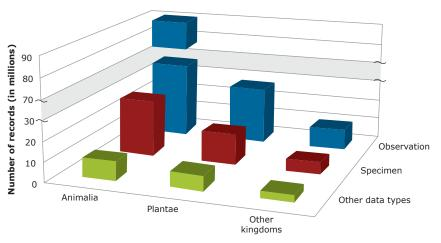


Fig. 19 Primary biodiversity records by taxon types

together with Metadata Catalogues as mechanisms to discover biodiversity data resources. in future (Fig. 20). Currently, 84% of the data records are published by institutions in Europe (44%) and North America (40%) (Fig. 20). Marine data records comprise just 8% of data mobilised (Fig. 21).



### Data Mobilisation and Strategic Planning

Consultations on data discovery and mobilisation strategies were conducted with 25 Participants during 2009, the outcomes of which were presented to GB16. Participants pointed out the need for a systematic Content Needs Assessment that would influence

### Digitising and Mobilising Natural History Collections Data

The GBIF Task Group on the Global Strategy and Action Plan for Digitisation and Mobilisation of Natural History Collections Data (GSAP-NHC) continued its work throughout 2009. The activities of the Task Group included: a meeting in

enabled through GBIF and which are in need of further improvement.

In response, the group conducted a Global Content Needs Assessment survey in May 2009. The survey was launched in 5 languages (Chinese, English, French, Russian and Spanish) and yielded 750 distinct responses from 77 countries. The Content Needs

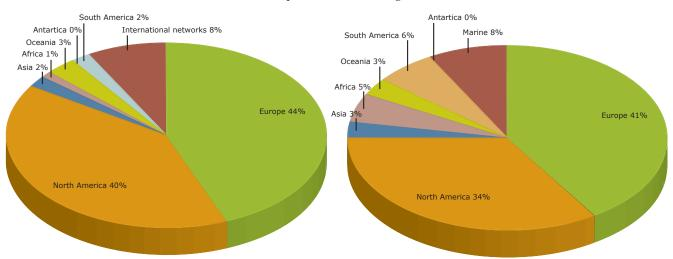


Fig. 20 Location of institutions serving digital records

Fig. 21 In situ location of species occurences

strategies that are developed around data discovery and mobilisation (Fig. 20). Demand-driven action plans in this regard should therefore be put in place as a matter of priority. Participants also highlighted the need for a comprehensive Data Publishing Framework. Participants included: Argentina, Austria, Belgium, Canada, Costa Rica, Denmark, Finland, Germany, Iceland, Japan, Mexico, New Zealand, Norway, Republic of Korea, Sweden, The Netherlands and the United Kingdom (Voting Participants); Colombia and Poland (Associate Participants); and Chinese Taipei, Discover Life, the Endangered Wildlife Trust, NatureServ, OBIS and SCAR (Associate Organisations).

Leiden, Netherlands, on the sidelines of the Annual Conference of the Society for the Preservation of Natural History Collections in July 2009, community consultations held through focused workshops at the conference; and at the TDWG Annual Conference 2009 (Montpellier, France); and a survey on "Natural History Specimens Digitisation: Challenges and Concerns" which yielded over 200 responses globally.

### Content Needs Assessment Task Group

The objective of the Content Needs Assessment Task Group is to:

- assess the biodiversity data needs for various analysis; and
- identify areas of biodiverity data

Assessment Task Group met in June 2009 to consider these responses. A report will be published during the first half of 2010.

### DanBIF Data Hosting Centre

GBIFS, in close cooperation with DanBIF, launched the DanBIF Data Hosting Centre on 19 November 2009. This centre was established to overcome the shortcomings in the discovery and publishing of biodiversity data by small publishers. It also provides an opportunity for thousands of holders of small datasets from across the globe to publish their biodiversity data, thereby earning visibility and recognition for their efforts as well as enabling free and open access to datasets.<sup>4</sup>

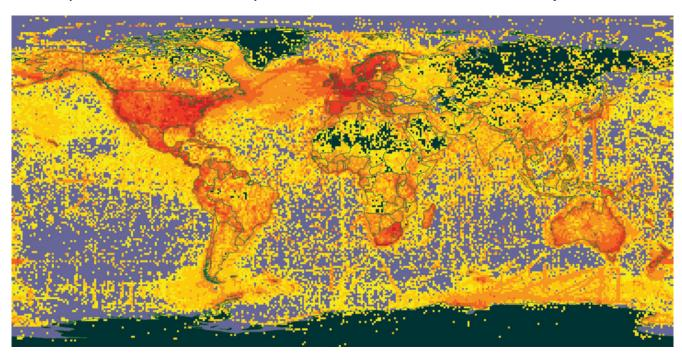


#### Multimedia Resources

Upon the advice of the GBIF Science Committee, the Multimedia Resources Metadata Schema (MRTG schema) drafting team met in February 2009 to prepare a second draft of the schema. Community consultations were held during the TDWG Annual Conference 2009. On the basis of the feedback received, the MRTG schema will be finalised and submitted for ratification by TDWG during the first quarter of 2010. It will also be implemented as an extension to the Darwin Core, so that it may be used with the IPT.

### Data Publishing Framework Task Group

The GBIF Task Group on Data Publishing Framework was established in recognition of the need to address the social, technical and political concerns of data publishers.



Geo-referenced map of GBIF-mobilised records



MRTG Schema Development Meeting, Denmark

This group met for the first time in June 2009 to consider these issues and to recommend possible solutions. The initial outcomes of the Task Group were presented at the e-Biosphere Conference that took place in London in June 2009. The Task Group is expected to submit its report during the first half of 2010.



### Supporting Scholarly Publishers

A Memorandum of Cooperation (MoC) was signed with Pensoft Publishers in 2009 that would institutionalise the publishing of data papers by incentivising efforts in authoring

be published by October 2010. Using GBIF infrastructure, a framework for the simultaneous discovery and access to primary biodiversity data for the use by scholarly publishers was developed and promoted in collaboration with Zookeys.

address this issue, the GBIF Secretariat developed the Global Biodiversity Resources Discovery System (GBRDS) Summary Paper in August 2009. In order to assess the scope of the system and the needs of the community, a GBRDS Stakeholders Planning Workshop was held in Copenhagen in September 2009 that led to the establishment of the GBRDS.<sup>5</sup>

A GBRDS Implementation Steering Committee (GISC) has been established to ensure that community requirements are met. The development of the GBRDS Registry is in progress and will be launched during 2010.



Data Publishing Framework Task Group Meeting, Denmark



GBRDS Stakeholders Planning Workshop, Denmark

rich metadata documents ultimately leading to the efficient discovery of data resources. Following a peer review process, Pensoft plans to publish rich metadata documents as data papers in Zookeys, PhytoKeys, and BioRisk. The first data paper will

### Global Biodiversity Resources Discovery System (GBRDS)

Providing innovative ways of discovering and accessing all relevant information and data resources still remains a major challenge. To biodiversity science: content & use

### **END NOTES**

- 1. http://vocabularies.gbif.org
- 2. http://www.early-land-plants-today.org/
- 3. http://wrbu.si.edu/mosqMap/index.htm
- $4. \qquad \text{http://www.gbif.org/communications/news-and-events/showsingle/article/danbif-offers-a-data-hosting-centre-for-biodiversity-data/} \\$
- 5. http://www2.gbif.org/GBRDSWorkshopReport-Final.pdf

## Strategic Partnerships & Uptake

### **Strategic Partnerships**

### **GBIF** and managing protected areas

In collaboration with the International Union for Conservation of Nature (IUCN) and the United Nations Environment Programme - World Conservation Monitoring Centre Application Programming Interfaces (APIs), most notably PostGIS, Java, AMF, Hadoop, Flex, Google Maps, Geoserver and Geowebcache.

'This project is a great demonstration of the advantages in combining GBIF primary biodiversity data with other data resources.' Craig Mills, WDPA Project Manager

'It is my firm belief that the sharing of technological innovation plays a key role in shaping the future of biodiversity; this partnership can help lead the way.' Craig Mills, WDPA Project Manager

### Mobilising biodiversity data from EIAs

Environmental Impact Assessments (EIA) generate biodiversity records with almost every project being assessed. However, these data are mostly captured in forms and formats that make them inaccessible for further use, raising doubt about reliability and verifiability, as well as credibility of the studies concerned, thus hampering free and open access to primary data.

In June 2009, GBIF signed a Memorandum of Cooperation with the International Association of Impact Assessment (IAIA) to provide a technical, infrastructural, sociocultural and policy framework that would make the publishing of impact assessment-associated biodiversity data a mainstream activity. As a result, GBIF's strategic application on EIA biodiversity data mobilisation was conceptualised.

A position paper was released for community-wide consultation in November 2009. In December 2009, a contract was signed with the South African National Biodiversity Institute (SANBI), the organisation also hosting SABIF, the South African Node of GBIF. This contract commissioned the first pilot project internationally in South Africa, with the objective to scope EIA biodiversity data mobilisation.



GBIF / UNEP-WCMC widget developed by GBIFS to display the integration of GBIF network data with the UNEP-WCMC World Database on Protected Areas

(UNEP-WCMC), a flash-based widget was developed to provide access to GBIF-enabled data specific to the protected areas contained in the World Database of Protected Areas (WDPA).

With an initial focus of just three countries (Madagascar, Spain and Tanzania), GBIF scaled this application up to all countries and protected areas worldwide in 2009. This was done by using a mix of technologies and

The widget is now visible on a variety of protected areas websites including the World Database on Protected Areas website<sup>1</sup> the marine protected areas website<sup>2</sup> and a site for the Inter-American Biodiversity Information Facility<sup>3</sup>. Work will be ongoing in 2010, with a focus on making innovative GBIF technology freely available and fostering further collaboration with relevant organisations.

#### **GBIF** and migratory species

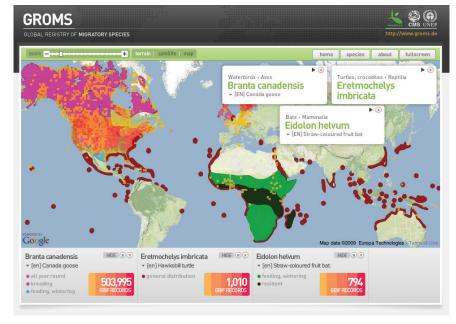
Based on a Memorandum of Cooperation (MOC) between the

provides an intuitive mechanism to visualise the distribution of migratory species as well as to integrate this view with observation data from the GBIF primary biodiversity data with relevant geospatial resources.

'The CMS Secretariat is delighted to have had the opportunity to cooperate with the Global Biodiversity Information Facility (GBIF) in giving GROMS a highly beneficial overhaul, a vibrant new look, an excellent home on the internet amongst illustrious other information resources on the GBIF Data Portal, and thereby exposure to a much wider audience.' Convention on Migratory Species Secretariat<sup>4</sup>

### **GBIF** and species mapping services

The mapping representation of GBIF network occurrence data on the Encyclopedia of Life (EOL) website was upgraded in 2009. The update includes a new flash-based mapping solution that uses Google Maps. Other improvements include a dynamic clustering of data, as the user zooms in on the map.



GROMS widget developed by GBIFS to display the integration of GBIF network point data with the Global Register of Migratory Species.

Convention on Migratory Species (CMS) and GBIF, a Rich Internet Application (RIA) or widget, linking the Global Register of Migratory Species (GROMS) database with the GBIF network data was developed. During the first phase of the project, GBIF undertook an in-depth evaluation of the GROMS database in order to assess the range of data available for existing migratory species in both the GBIF and GROMS platforms, respectively. The goal of the project was to develop a single widget accessible over the Internet and through a conventional web browser.

The widget builds on the GBIF geospatial computing capacity which was upgraded in 2009 in order to meet the growing demand from various applications. The GBIF/CMS widget

network. This development is aimed at demonstrating the strategic importance of linking multiple data sources into a coherent and innovative visualisation tool. Using GBIF primary biodiversity data as a means of validating and/or refining distribution areas of migratory species will immediately enrich the GROMS content. It also provides opportunities for the integration of migratory species information into the GBIF Data Portal.

This project paves the way for a wider collaboration with key organisations and environmental conventions through linking multiple information resources in support of the conservation of biological diversity. GBIF plans to address this challenge in 2010 with the development of a global spatial repository linking GBIF



EOL website

With EOL focusing on taxonomic reconciliation, and GBIF providing an enhanced mapping visualisation, we were able to greatly improve the display of GBIF network occurrence maps on EOL species pages.'

Cynthia Parr, Species Pages Component Leader, Encyclopedia of Life (EOL)

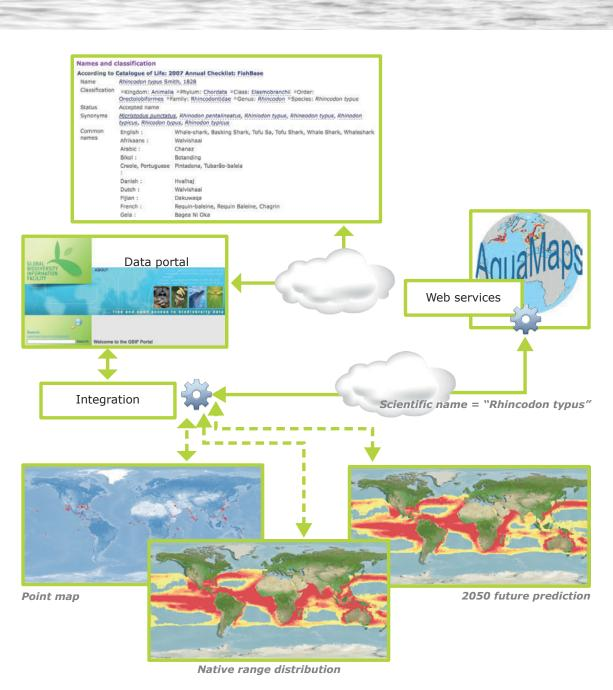


Fig. 23 AquaMaps services integration into the GBIF Data Portal

### **GBIF and modelling marine species distributions**

In collaboration with AquaMaps (Fig. 23), interactive mapping functions

were developed for modelling marine species distributions, based on external modelling predictions of 2050 climatic, oceanic and other ecological parameters. The maps and map data generated from this collaborative work are now available for use on the GBIF Data Portal.<sup>5</sup> In 2010, efforts will focus on the integration of these new services into the GBIF Data Portal.

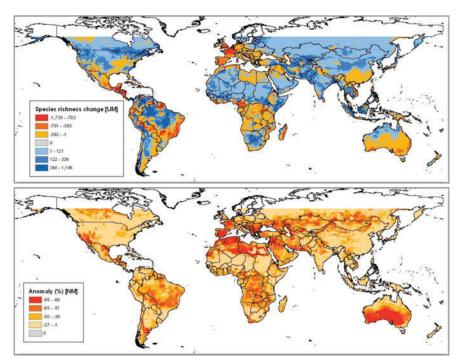
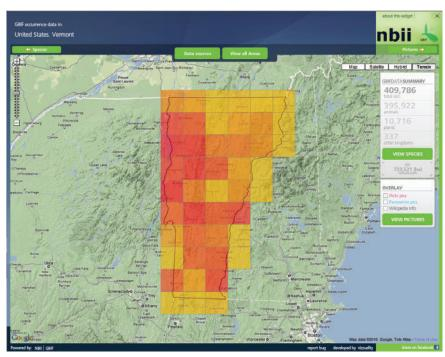


Fig. 25 Percentage anomaly illustrated under different climate change scenarios



GBIF widget customised by the US Node for the Vermont Invertebrate Data Alliance

# GBIF and verifying data fitness-for-use in modelling climate change impacts on biodiversity

The GBIF Secretariat initiated a project with the International Centre for Tropical Agriculture (CIAT) to evaluate the usefulness of GBIF occurrence data to answer some of the key questions facing conservation decision makers today (Fig. 25), e.g. what levels of species loss are we expecting to occur over the next century, and what are the most effective conservation policy decisions to curb this loss?

A first phase of the project focused on the evaluation of the quality of the terrestrial data available through the GBIF Data Portal. The outcome of this research demonstrated that from all terrestrial data extracted, 88.5% have correct coordinates.

Following this critical phase of data extraction and checking of data quality, the project explored the use of predictive models to look at how plant species shift in geographic range with climate change, and used these results to identify potential 'refugia' for species conservation. Beyond providing species specific information on range shifts, the project also looked at the aggregate impacts on thousands of species.<sup>6</sup>

### **Uptake by Participants**

## Customising mapping functions: The Vermont Invertebrate Data Alliance

'The U.S. Node to GBIF, in cooperation with technical staff at the GBIF Secretariat, customised the GBIF/WCMC developed widget<sup>7</sup> in support of local U.S. data visualisation. The widget was modified to allow for display of relevant collections

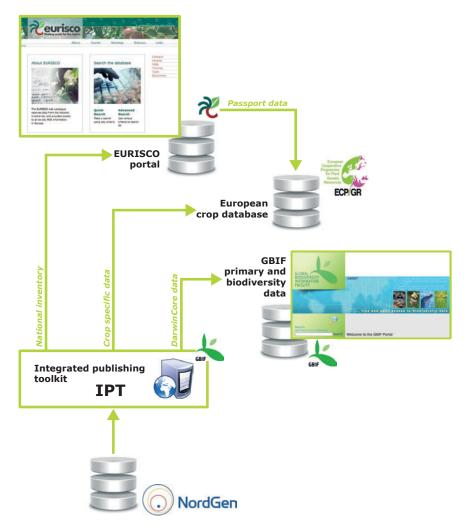
and specimens for a specific U.S. State (Vermont). The Vermont Invertebrate Data Alliance (VIDA) brings together Vermont invertebrate records from private and public collections, published literature and in some cases observational records. All of the records will be unified within a distributed information architecture that will be constantly growing and available to anyone via the Internet for science, conservation and education purposes. VIDA is working in partnership with the U.S. National Biological Information Infrastructure.8

Mike Frame, US Node Manager National Biological Information Infrastructure (NBII).

### The Plant Genetic Resources Community

Bioversity International and the Nordic Genetic Resources Centre (NORDGEN) joined efforts in 2009 to further enrich the Darwin Core standard to meet the needs of the genebank community (Fig. 26). The genebank community, in close collaboration with the GBIF Secretariat developed a germplasm extension in order to provide a means to publish richer content such as phenotypic traits.<sup>9</sup>

The implementation of these common gene bank terms as a Darwin Core extension enables a closer integration of genebank data with other domains of biodiversity information. The germplasm extension was implemented for the GBIF Integrated Publishing Toolkit (IPT) and the Global **Biodiversity Resources Discovery** System (GBRDS). The experience from the initial uptake of the GBIF IPT by the genebanks was reported together with the Darwin Core Germplasm extension at the TDWG Annual Conference in Montpellier, France, during November 2009.



 $\textbf{Fig. 26} \ \, \textbf{Envisaged use of the IPT by the genebank community for the publishing of germ-plasm data}$ 

In support of the decentralisation of the GBIF Informatics architecture, NORDGEN has been tasked to lead a feasibility study with the 2009 objective to test the deployment of the IPT instances in European genebanks. The outcomes of this feasibility study will guide the further improvement of the IPT in order to ensure that it meets the needs of the scientific communities.

'This demonstrated the potential of adapting the GBIF architecture to the needs of its Participants such as here in the context the EURISCO thematic network.' Dag Terje, Filip Endresen, NORDGEN, Elizabeth Arnaud and Sonia Dias, Bioversity International

#### The United States GBIF Node

The U.S. GBIF Node has begun developing an application within the National Biological Information Infrastructure (NBII) supported Mercury framework. The application, hosted by Oak Ridge National Laboratory (ORNL), is in support of U.S. State Wildlife Action Plans. State wildlife action plans outline the steps that are needed to conserve

wildlife and habitats before they become rarer and more costly to protect. Taken as a whole, they present a national action agenda for preventing wildlife from becoming endangered. The U.S. NBII Program has been working to develop various databases, species Mashups (which also include global GBIF data, statistics, visualisations and other supporting infrastructure) to assist U.S. States in the implementation and monitoring of wildlife

and conservation lands/waters.'10
Mike Frame, US Node Manager, NBII.

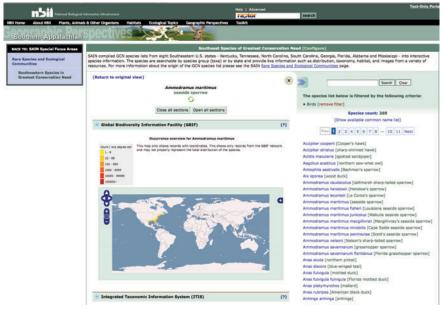
### National Biodiversity Institute of Costa Rica (INBio)

The IABIN Specimen and Species Thematic Network (SSTN), is an electronic, institutional network established to facilitate the digitisation, integration and delivery of digital data of specimens and species from the Americas. To this end, the SSTN developed software tools in coordination with other national, regional and worldwide initiatives. SSTN also facilitates training activities that enable users to adopt these tools and promotes their use by scientists, institutions, other networks and the general public.

The National Biodiversity Institute of Costa Rica (INBio) as the coordinating institution of the SSTN has led the software development process. INBio has made successful use of GBIF's data portal codebase by expanding its functionality, so that the SSTN portal integrates and gives access to species records, provides a user-friendly mechanism to browse species records and gives users different ways of searching, for instance, by common names. In addition, and in order to better serve the needs of users of the SSTN portal, a Spanish interface was also developed.11

INBio continues to improve the species database portal functionality by taking the needs of other users and communities into consideration and successfully making the following four datasets available through GBIF:

• The Costa Rican Biodiversity Information System - CRBio, partially funded by the Spanish and Norwegian governments;<sup>12</sup>



US Node website linking to GBIF

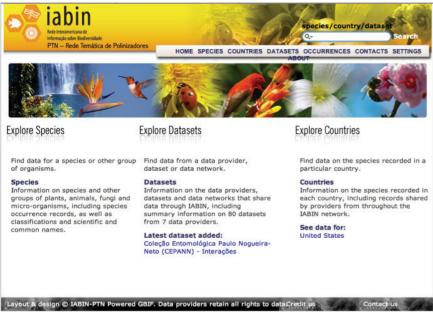


IABIN website

- The Bhutanese biodiversity website, funded by the Government of the Netherlands, through Fundecooperación and the Programme for South-South Cooperation;<sup>13</sup>
- The 'Baseline Tools for Management of the La Amistad

National Park' Project, Costa Rica, funded by the Darwin Initiative;<sup>14</sup> and

• The GBIF Spain Species Data Portal, funded by the Spanish GBIF Node.<sup>15</sup>

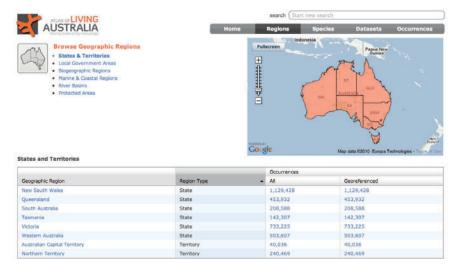


#### The Atlas of Living Australia

'The Atlas of Living Australia (ALA) is working to integrate all available data on Australian biodiversity. The GBIF portal codebase has been an essential component in starting this work. The software has been customised to recognise state and territory boundaries and other divisions within the continent. The ALA will use it to harvest occurrence data and serve map layers. Using the GBIF portal code will also make it easy for the ALA to act as the national GBIF Node and provide a complete snapshot of Australian data in a compatible form and with quality control based on national gazetteers and species lists.'

Donald Hobern, Director, Atlas of Living Australia

IABIN website



Atlas of Living Australia website

### **END NOTES**

- 1. http://www.wdpa.org
- 2. http://www.wdpa-marine.org
- 3. http://www.iabinpatn.org
- 4. http://www.groms.de
- 5. http://www.aquamaps.org
- 6. http://www.ciat.cgiar.org
- $7. \qquad http://nbii-gbif.ornl.gov/PACountry/PACountry.html\#/area/1$
- 8. http://www.vtinverts.org/dataportal.html
- 9. http://rs.nordgen.org/dwc/
- $10. \quad http://www.nbii.gov/portal/server.pt?open=512\&objID=1055\&\&PageID=5806\&mode=2\&in\_hi\_userid=2\&cached=true$
- 11. http://ara.inbio.ac.cr/SSTN-IABIN
- 12. http://crbio.cr/portalCRBio/
- $13. \quad http://216.75.53.104/portalBhutan$
- 14. http://www.inbio.ac.cr/pila-darwin/
- 15. http://www.gbif.es

## **Financial Information 2009**

### **Financial Statement 2009**

GBIF Core Funds	Euros €
Income Expenditures	3,041,308
Work Programme 2008/2009 - Informatics	(1,688,582)
Work Programme 2008/2009 - Participation	(752,444)
Governance Committee Costs	(156,188)
Management - Staff Expenditure	(658,745)
Management - Running Expenditure	(300,467)
Management - Secretariat Facilities	(149,965)
Total Expenditures	(3,706,391)
Changes in foreign exchange rates	1,999
Interest	34,155
Result	(628,929)
Result	(020,929)
Assets	
Other Receivables and VAT refund	44,880
Cash and cash at Bank	2,566,500
Total Assets	2,611,380
Retained funds and liabilities	120,101
Provisions	610,014
Supplementary funds	510,131
Auditor	5,913
Prepayments	1,266,308
Other payables	98,913
Total equity and liabilities	2,611,380
Total equity and habilities	2,011,300
GBIF Supplementary funds	
Balance at January 1	551,714
Income	363,986
Expenditure	(405,569)
Balance December 31	510,131

#### **Basic Financial Contributions 2009**

### Voting Participants Financial Contributors

Argentina CONICET - Museo Argentino de Ciencias Naturales

Australia CSIRO Entomology

Belgium Belgian Federal Science Policy Office Canada Agriculture and Agri-Food of Canada

Costa Rica Asociación Instituto Nacional de Biodeversidad (InBio)

Denmark Danish Natural Research Council

Equatorial Guinea CICTE - Council of Scientific and Technological Investigations

Estonia Ministry of Environment Finland Academy of Finland

France Ministère de Lénseignement Supérieur et de la Recherche

German Aerospace Centre / DFG
Iceland Ministry for the Environment
Ireland National Parks & Wildlife Service
Japan Japan Science and Technology Agency
Mauretania Ecole Normale de Supérieure de Nouakchott

Mexico CONACYT

Netherlands Ministry of Education, culture and Science New Zealand Ministry of Research, Science and Technology

Norway The Research Council of Norway

Peru Instituto to Investigation de la Amazonian Peruana (IIAP)

Portugal Foundation for Science and Technology
Republic of Korea Ministry of Education, Science and Technology

Slovak Republic Ministry of the Environment

Slovenia Ministry of Higher Education, Science and Technology

South Africa National Research Foundation
Spain Ministry of Education and Science
Sweden Swedish Research Council

Tanzania Tanzanian Commission for Science and Technology (COSTECH)

United Kingdom BBSRC, Polaris House Swindon

NERC, Polaris House Swindon Royal Botanic Gardens, Kew Natural History Museum

Joint Nature Conservation Committee

**DEFRA** 

USA National Science Foundation
Uruguay Jefa Departemanto Biodiversidad

### **Grants Received 2009**

Harvard (GSAP-NHC)	USD 5.000
Copenhagen University (IT)	EUR 22.845
Copenhagen University (Salaries)	EUR 8.063
Inst. De Recherche pour le Developpement	EUR 140.000
Ishøj Kommune	EUR 14.854
Sloan Foundation	USD 45.000
World Meteorological Organization	CHF 50.000
Flandern Marine Institute	EUR 10.000
euroGEOSS	EUR 46.252

### **Secretariat Staff 2009**

### Management and General Service Staff

Executive Secretary / Director: Nicholas King

Deputy Director for Management & International Relations: Hugo von Linstow

Office Manager & PA to the Director: Susanne Lønstrup Sheldon

ICT Support Officer: Anne Mette Nielsen

Financial Officer: Bo Thorsteinsson

Work Programme Assistant Officer: Louise Scharff

### **Informatics**

Head of Informatics: Samy Gaiji

Systems Architect: Tim Robertson

Webmaster and Network Administrator: Ciprian Vizitiu

System Administrator: Andrei Cenja

Data Portal Manager: Andrea Hahn

Programmer: Jose Miguel Cuadra Morales

Programmer Assistant:

Kyle Braak

Senior Developer: Markus Döring (Consultant)

### Access, Standards and Content

Senior Programme Officer for Inventory, Discovery and Access: (IDA) Éamonn Ó'Tuama

Senior Programme Officer for Digitisation and Mobilisation of Primary Biodiversity Data: (DIGIT) Vishwas Chavan

Senior Programme Officer for the Electronic Catalogue of Names of Known Organisms: (ECAT) David Remsen

Technical Assistant (ECAT): Nikolas Ioannou

### **Participation**

Head of Participation: Eric Gilman (from April to October)

Senior Programme Officer for Nodes: Juan Bello

Programme Assistant for Nodes: Mélianie Raymond (from May)

CEPDEC Intern: Simone Niedermüller (until May)

Senior Programme Officer for Outreach: Beatriz Torres (until February)

Programme Officer for Training: Alberto González-Talaván

### Communication and Outreach

Senior Programme Officer for Communication and Outreach: Francois Rogers (from November)

Communications Programme Assistant: Caterina Schwedt (from September)

### **Committees 2009**

### GBIF Governing Board, Standing Committees and Task Groups

Elections for some of the committee positions were held at the 16th Governing Board meeting in October 2009 where new officers were elected. These new officers will be presented in the 2010 Annual Report.

#### **Executive Committee**

Chair David Penman

1<sup>st</sup> Vice Chair Keiichi Matsuura

2<sup>nd</sup> Vice Chair Christoph Häuser

3<sup>rd</sup> Vice Chair Gladys Cotter

Committee Chairs

Science Erick Mata
Budget Lars Nilsson
Nodes Francisco Pando
Rules Joanne Daly

Ex-officio

Exec. Secretary Nick King

### **Science Committee**

Chair Erick Mata
Vice Chairs Daphne Fautin

Mark Graham

Work Area Chairs

DIGIT Walter Berendsohn
ECAT Yde de Jong
IDA William Ulate
Outreach Carmen Quesada

Ex-officio Chair GB

David Penman

1<sup>st</sup> Vice Chair GB Keiichi Matsuura 2<sup>nd</sup> Vice Chair GB Christoph Häuser 3<sup>rd</sup> Vice Chair GB Gladys Cotter Chair Node Managers Committee

Francisco Pando

Exec. Secretary Nick King

### **Budget Committee**

Chair Lars Nilsson

Vice Chairs Helmut Kühr

Peter Schalk

Members Bonnie C. Carroll

Shunichi Kikuchi

Ex-officio

Chair GB David Penman

Exec. Secretary Nick King

#### **Node Managers Committee**

Chair Francisco Pando

Vice Chairs Jim Croft

Dag Terje Endresen

Members All Node Managers

#### **Rules Committee**

Chair Joanne Daly

Vice Chair Mark Fornwall

Members E. Manrique Reoal

William Alex Gray

Fabian Haas

### **Task Groups**

### Metadata Implementation Framework Task Group

Co-chairs Matt Jones

Nic Bertrand

Members Á. Suárez-Mayorga

Burke Chih-Jen Ko Dave Watts Jörg Holetschek Melanie Meaux Vivian Huchison

Secretariat Éamonn O'Tuama

### **LSID-GUID Task Group**

Co-chairs Greg Riccardi

Richard White

Members Phil Cryer

Roger Hyam Chuck Miller Nicola Nicolson Rod Page Jonathan Rees Kevin Richards

Secretariat Éamonn O'Tuama

### **Multimedia Resources Task** Group

### **Data Publishing Framework Task Group**

Chair Robert Morris Co-chairs Tom Moritz S. Krishnan

Members: Greg Riccardi Members

Greg Whitbread Vijay Barve Gregor Hagedorn Annette Olson Patrick Leary Ivan Teage

David Roberts Donat Agosti Peter Ingwarsen Philippa Benson Matthew Cockerill Lyubomir Penev

Dimitry Mozzherin

Vishwas Chavan Secretariat

Chris Freeland

Mihail Carausu

Secretariat Vishwas Chavan

### **Content Needs Assessment Task Group**

Co-chairs Daniel P. Faith

Ben Collen

Members Leslie Underhill

Jeremy Kerr

Patricia Koleff Osorio Arturo H. Ariño Henrik Enghoff John Guinotte

Secretariat Vishwas Chavan

### **Resources 2009**

### **GBIF Training CDs**

All GBIF training CDs are available at: http://www.gbif.org/participation/training/resources/gbif-training-cds/



### **GBIF Participant Node Management - Course CDs**

The GBIF training courses on 'GBIF Participant Node Management' have been compiled into interactive CDs: information about GBIF, how to build a GBIF Participant Node, how to engage data providers, etc. together with the latest information about the GBIF resources: the GBIF Data Portal, the GBIF Integrated Publishing Toolkit, GBIF Training Materials, etc.



#### **GBIF Promotional Country - CDs / DVDs**

- Brunei Darussalam
- Cambodia
- Chile
- Czech Republic
- Indonesia
- Kazakhstan
- Laos PDR

- Macedonia
- Malaysia
- Morocco
- Myanmar
- Nepal
- Panama
- Philippines

- Russian Federation
- Singapore
- Thailand
- Vietnam



#### **GBIF Standards - Course CD**

The GBIF Standards Course CD includes information about the biodiversity informatics standards used by GBIF, together with information about the GBIF Integrated Publishing Toolkit, as an example of an informatics application that makes use of those standards. This information derives from a course on biodiversity informatics standards held in June 2009 in Cape Town (South Africa).



#### 'Numérisation et Publication des Données sur la Biodiversité' - Course CD

The GBIF SEP-CEPDEC Regional Meetings include a relevant training component on biodiversity data digitisation and publication (from the project planning phase to the GBIF Integrated Publishing Toolkit use). Other topics such as GBIF Participant BIF creation and management or IPR issues are also tackled. All the information distributed in those courses has been compiled and is now available on this CD.



### Helpdesk Experts on the GBIF IPT - Course CD

The IPT course CD contains plenty of materials on the GBIF Integrated Publishing Toolkit, especially addressed to those interested in getting involved in the development and the deployment of the tool, including those, who are interested in participating in the Distributed Helpdesk Network for the benefit of their communities and regions.

#### **GBIF Posters 2009**

All GBIF posters are available at: http://www.gbif.org/communications/resources/posters/

- 1. GBIF: mobilising information for adapting agriculture to climate change, Adapting Future Agricultural Production to Climate.
- 2. GBIF: Providing means for evaluating the impact of climate change on crop wild relatives, Biodiversity: Enhancement of Resilience or Facilitating Transformation?
- 3. Using GBIF to forecast climate change impacts on marine resources, Adapting Coastal Zone and Marine Resources.
- 4. Enabling Long-Term Climate Policy, Lessons from GBIF global infrastructure, data and tools to inform climate and biodiversity policy.
- 5. GBIF Data Portal.
- 6. The GBIF Harvesting and Indexing Toolkit (HIT).
- 7. Integrated Publishing Toolkit (IPT).
- 8. Metadata a Core Component of the GBIF Network.
- 9. Mobilising Primary Biodiversity Data associated with EIAs.
- 10. Data Publishing Framework: Unlocking access to the untapped world of primary biodiversity data.
- 11. SEP-CEPDEC, Facilitating access and use of biodiversity data to underpin sustainable development in African and Asian francophone countries.
- 12. Regional approach in training: the successfull example of South Africa.
- 13. Global Biodiversity Information Facility Strategic Applications.
- 14. Integrating GBIF-enabled Data with the Global Registry of Migratory Species (GROMS).
- 15. Integrating GBIF-enabled Data with the World Database on Protected Areas (WDPA).

## **Memoranda of Cooperation 2009**

### MoCs signed in 2009

ASEAN Centre for Biodiversity http://www.aseanbiodiversity.org/

GBIF France http://www.gbif.fr/

International Association for Impact Assessment http://www.iaia.org/

Thomson Reuters http://thomsonreuters.com/

International Plant Names Index http://www.ipni.org/

Pensoft Publishers http://pensoftonline.net/zookeys/index.php/journal/index

## **Acronyms and Glossary**

ABBIF Amazon Basin Biodiveristy Information Facility

ACB ASEAN Centre for Biodiversity ALA Atlas of Living Australia

ANDINONET BioNET's Andean Country Network
API Application Programming Interface
ASEAN Association of Southeast Asian Nations
ASEANET BioNET's South East Asian Network
BGCI Botanic Gardens Conservation International

BHL Biological Heritage Library
BIF Biodiveristy Information Facility

BioCASE Biological Collection Access Services for Europe

BIONET BIONET-INTERNATIONAL
CBD Convention on Biological Diversity
CBOL Consortium for the Barcode of Life

CEPDEC Capacity Enhancement Programme for Developing Countries

CETAF Consortium of European Taxonomic Facilities

CGIAR Consultative Group on International Agricultural Research

CIAT International Center for Tropical Agriculture

CMS Convention on Migratory Species

CoP Conference of Parties (of United Nations Conventions)
COSTECH Commission for Science and Technology (Tanzania)

CYTED Programa Iberoamericano de Ciencia y Tecnología para el Desarrollo (Spain)

DanBIF Danish Biodiversity Information Facility
DiGIR Distributed Generic Information Retrieval

DIGIT Digitisation of Natural History Collection Data (GBIF)

DwC Darwin Core

EASIANET BioNET's East Asian Network

ECAT Electronic Catalogue of Names of Known Organisms (GBIF)

EIA Environmental Impact Assessment

ELPT Early Land Plants Today
EoL Encyclopaedia of Life
EU European Union
EWT Endangered Wildlife Trust

FAO UN Food and Agriculture Organization

GB16 16th Governing Board meeting (GBIF)

GBIFS Global Biodiversity Information Facility Secretariat GBRDS Global Biodiversity Resources Discovery System

GEO Group on Earth Observations

GEO BON Group on Earth Observations Biodiversity Observation Network

GEOSS Group on Earth Observations System of Systems
GISC GBRDS Implementation Steering Committee

GNA Global Names Architecture

GPSC Global Pollinator Species Campaign GROMS Global Registry on Migratory Species

GSAP-NHC Global Strategy and Action Plan for Mobilisation of Natural History Collections Data

GUID Globally Unique Identifier

HIT Harvesting and Indexing Toolkit (GBIF)

IABIN Inter-American Biodiversity Information Network
IAIA International Association of Impact Assessments
IARU International Alliance of Research Universities

ICIMOD International Centre for Integrated Mountain Development

ICIPE African Insect Science for Food and Health (form. International Centre for Insect Physiology and Ecology)

ICZN International Commission on Zoological Nomenclature

IGO Inter-governmental organisation

ILTER International Long Term Ecological Research

INBio Asociacíon Instituto Nacional de Biodiversidad (Costa Rica)

IPCC Intergovernmental Panel on Climate Change

IPNI International Plant Names Index IPT Integrated Publishing Toolkit

IUCN International Union for the Conservation of Nature

ISIS International Species Information System
ITIS Integrated Taxonomic Information System

IYB International Year of Biodiversity

LSID Life Science Identifiers

MoC Memorandum of Cooperation
MoU Memorandum of Understanding
MRTG Multimedia Resources Metadata Schema
MSEF Major Systematic Entomology Facilities
NLBIF Dutch Biodiversity Information Facility
NORDGEN Nordic Genetic Resource Centre

NPT Nodes Portal Toolkit

NSCA Natural Science Collections Alliance
OBIS Ocean Biogeographic Information System

ORNL Oak Ridge National Laboratory
ODTG Observational Data Task Group
PBIF Pacific Biodiversity Information Forum
PBC Pacific Pacific Pacific States

PRS Participants Reporting System RIA Rich Internet Application

SANBI South African National Biodiversity Institute

SANBIF South African Node of GBIF

SAFRINET BioNET's Southern African Network SCAR Scientific Committee on Antarctic Research

SEP Sud Expert Plantes

SINEPAD Secrétariat Intérimaire du Volet Environnement du NEPAD

SMEBD Society for the Management of Biodiversity Data

SPNHC Society for the Preservation of Natural History Collections

SSTN Specimen and Species Thematic Network
TanBIF Tanzanian Biodiversity Information Facility
TAPIR TDWG Access Protocol for Information Retrieval

TDWG Taxonomic Databases Working Group

UNEP-WCMC United Nations Environment Programme - World Conservation Monitoring Centre

UNFCCC United Nations Framework Convention on Climate Change

USGS-NBII United States Geological Survey – National Biological Information Infrastructure

VIDA Vermont Invertebrate Data Alliance

WDCBE World Data Center for Biodiversity and Ecology

WDPA World Database of Protected Areas
WFCC World Federation of Culture Collections
WoRMS World Register of Marine Species

**GBIF Glossary**: http://www.gbif.org/index.php?id=604

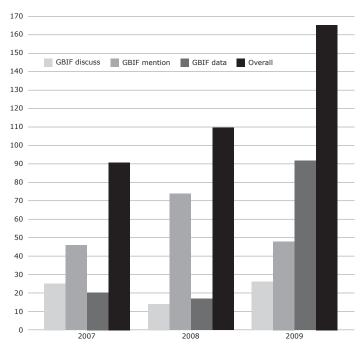
### **New GBIF Data Publishers 2009**

Redpath Museum, McGill University Canada Bioresource Collection and Research Center (BCRC) Chinese Taipei French Research Institute for Exploitation of the Sea France Observatoire Océanologique de Banyuls sur mer France Korea, Republic of Halla Arboretum Korea Institutie of Water and Enviroment Korea, Republic of Kunsan Passage Bird Research Institute Korea, Republic of Wooseokheon Natural History Museum Korea, Republic of Gyeongsangnam-do forest environment Research Institute Korea, Republic of Musée national d'histoire naturelle Luxembourg Luxembourg **PBIF** University of Hawaii MACOI - Portuguese Seaweeds Portugal **SMEBD** ZooKeys Endangered Wildlife Trust South Africa University of Malaga Spain Switzerland National Inventory of Swiss bryophytes University Museum of Zoology Cambridge UK Queen Mary University of London UK Royal Botanic Garden Edinburgh UK North Carolina State Museum of Natural Sciences USA American Museum of Natural History USA Ohio State University Acarology Collection USA USA Conservation International Tulane University Museum of Natural History **USA** Duke University Herbarium **USA** University of Arizona Museum of Natural History **USA** Alabama Museum of Natural History **USA** Auburn University Museum DiGIR Provider **USA** ULM Museum of Natural History USA Milwaukee Public Museum **USA** New Mexico Museum of Natural History and Science **USA** Texas Cooperative Wildlife Collection **USA** University of Nevada, Reno **USA** Arizona State University, Global Institute for Sustainability USA Consortium of California Herbaria **USA** 

In 2009, 35 new data publishers registered to the GBIF network with 62 datasets, contributing 3.9 million new records. Of the previously existing publishers, 60 added new datasets during that period, adding 11.7 million records , while others increased the number of records served through existing datasets by another 17.6 million records.

The full list of GBIF data publishers can be found at http://www.gbif.org/participation/data-publishers/who-is-publishing/

### Citations 2009



GBIF Professional Publications trend 2009

Acedo, C., A. Molina, A. Alonso, H. Arraiz and F. Llamas. 2009. El Herbario LEB-Dr. Jaime Andrés Rodríguez, de la Universidad de León, una colección de referencia para las floras de la Península Ibérica. Boletín de la AHIM 11: 4-12.

Acedo, C., J. Fagúndez, A. Molina and F. Llamas. 2009. Notas Taxonomicas y Corologicas para la flora de la penisula iberica y el magreb, Notas 145-157. Lagascalia 29: 271-358.

Agosti D. and W. Egloff. 2009. BMC Research Notes (2): 53. doi: 10.1186/1756-0500-2-53.

Alsos, I.G, A. Torbjørn, S. Normand and C. Brochmann. 2009. Past and future range shifts and loss of diversity in dwarf willow (Salix herbacea L.) inferred from genetics, fossils and modelling. Global Ecology and Biogeography 18: 223-239. doi: 10.1111/j.1466-8238.2008.00439.x.

Anwar, N. and E. Hunt. 2009. Improved data retrieval from TreeBASE via taxonomic and linguistic data enrichment. BMC Evolutionary Biology (9): 93. doi: 10.1186/1471-2148-9-93.

Ashcroft, M.B. 2009. The spatial variation of environmental factors on the Illawarra escarpment and their in?uence on vegetation patterns. University of Wollongong Thesis Collections.

Ausubel, J.H. 2009. A botanical macroscope. PNAS 106 (31): 12569-12570. doi: 10.1073/pnas.0906757106.

Barber-James, H.M. 2009. A preliminary phylogeny of Prosopistomatidae (Ephemeroptera) based on morphological characters of the larvae, and an assessment of their distribution. Aquatic Insects 31: 149-166. doi: 10.1080/01650420903020502.

Beaumont, L.J., R.V. Gallagher, W. Thuiller, P.O. Downey, M.R. Leishman and L. Hughes. 2009. Different climatic envelopes among invasive populations may lead to underestimations of current and future biological invasions. Diversity and Distributions 15: 409-420.

Beaumont, L.J., R.V. Gallagher, P.O. Downey, W. Thuiller, M.R. Leishman and L. Hughes. 2009. Modelling the impact of Hieracium spp. on protected areas in Australia under future climates. Ecography 32: 757-764.

Benitezcruz, G., M. Reyes Gonzalez-Tejerogarcia and L. Baenacobos. 2009. Primeras exsiccatade flora etnobotánica en el ámbito ibero-macaronésico (herbario GDA). Boletín de la AHIM 11: 34-36.

Birrell, D., M. Dobreva, G. Dunsire, J. Griffiths, R. Hartley and K. Menzies .The DiSCmap Project: Overview and First Results. Lecture Notes in Computer Science 5714: 408-411. doi: 10.1007/978-3-642-04346-8.

Blach-Overgaard, A., J.C. Svenning and H. Balslev. 2009. Climate change sensitivity of the African ivory nut palm, Hyphaene petersiana Klotzsch ex Mart. (Arecaceae) - a keystone species in SE Africa. IOP Conf. Ser.: Earth Environ. Sci. 8: 012014.

Blaustein, R. 2009. The Encyclopedia of Life: Describing Species, Unifying Biology. BioScience 59 (7): 551-556. doi:10.1525/bio.2009.59.7.4.

Bonney, R., C.B. Cooper, J. Dickinson, S. Kelling, T. Phillips, K. V. Rosenberg and J. Shirk. 2009. Citizen Science: A Developing Tool for Expanding Science Knowledge and Scientific Literacy. BioScience 59 (11): 977-984. doi: 10.1525/bio.2009.59.11.9.

Brodin, Y. and M.H. Andersson. 2009. The marine splash midge Telmatogon japonicus (Diptera; Chironomidae)-extreme and alien? Biological Invasions 11 (6): 1311-1317. doi: 10.1007/s10530-008-9338-7.

Byrne, A. and U. Fitzpatrick. 2009. Bee conservation policy at the global, regional and national levels. Apidologie 40 (3): 194-210. doi: 10.1051/apido/2009017.

Carmichael, P. and A. Martinez Garcia. 2009. Semantic Technologies to Support Teaching and Learning with Cases: Challenges and Opportunities. In: 1st International Workshop on Semantic Web Applications for Learning and Teaching Support in Higher Education. University of Cambridge, Cambridge, CB2 1SB.

Cayuela, L., D. Golicher, A. Newton, H. Kolb, F.S. De Alburquerque, E.J.M. Arets, M. Alkemade and J.R.M. Pérez. 2009. Species distribution modeling in the tropics: problems, potentialities, and the role of biological data for effective species conservation. Tropical Conservation Science 2 (3): 319-352.

Chagas Fortes, J. 2009. Distribuicao potencial e impacto de mudancas climaticas sobre a praga de girasol Chlosyne lacinia (Lepidoptera: Nymphalidae). Dissertação Universidade Federal de Viçosa.

Chavan, V.S. and P. Ingwersen. 2009. Towards a data publishing framework for primary biodiversity data: challenges and potentials for the biodiversity informatics community. BMC Bioinformatics 10 (14): S2. doi: 10.1186/1471-2105-10-S14-S2.

Chen, S.M. 2009. Institutional Repository Studies on macrofungi in a plantation ecological system of the Yuan Pu Farm. National Chung Hsing University.

Ciola, V.L. 2009. Distribution and host specificity of erysiphe cruciferarum (powdery mildew) attacking alliaria petiolata (garlic mustard), in southwestern Ohio. Thesis, Wright State University.

Costello, M.J. 2009. Motivating Online Publication of Data. BioScience 59 (5): 418-427. doi: 10.1525/bio.2009.59.5.9.

Costello, M.J. 2009. Distinguishing marine habitat classification concepts for ecological data management. Marine Ecology Progress Series 397: 253-268. doi: 10.3354/meps08317.

Costion, C.M., A.H. Kitalong and T. Holm. 2009. Plant Endemism, Rarity, and Threat in Palau, Micronesia: A Geographical Checklist and Preliminary Red List Assessment. Micronesica 41(1): 131-164.

Crawford, D. 2009. The role of spatial and genetic modeling to biogeography. University of New Mexico.

Cunningham, H.R., L.J. Rissler and J.J. Apodaca. 2009. Competition at the range boundary in the slimy salamander: using reciprocal transplants for studies on the role of biotic interactions in spatial distributions. Journal of Animal Ecology 78: 52-62.

Danis, B. and H. Griffiths. 2009. Polar science: bid for freely accessible biodiversity archive. Nature 457:1057. doi: 10.1038/458830b.

Droege, S. et al. 2009. Spatial patterns of bee captures in North American bowl trapping surveys. Insect Conservation and Diversity 3: 15-23. doi: 10.1111/j.1752-4598.2009.00074.x.

English, P.B., A.H. Sinclair, Z. Ross, H. Anderson, V. Boothe, C. Davis, K. Ebi, B. Kagey, K. Malecki, R. Shultz and E. Simms. 2009. Environmental Health Indicators of Climate Change for the United States: Findings from the State Environmental Health Indicator Collaborative. Environmental Health Perspectives 117:1673-1681. doi: 10.1289/ehp.0900708.

Eyjolfsdottir, G.G. 2009. Investigation of the funga of Surtsey 2008. Surtsey Research 12: 105-111.

Feeley, K.J. and M.R. Silman. 2009. Extinction risks of Amazonian plant species. PNAS 106 (30): 12382-12387. doi: 10.1073/pnas.0900698106.

Feeley, K.J. and M.R. Silman. 2009. Biotic attrition from tropical forests correcting for truncated temperature niches. Global Change Biology, Blackwell Publishing Ltd. doi: 10.1111/j.1365-2486.2009.02085.x.

Ferrer, P.P., E. Laguna, F. Collado-Rosique and A. Vizcaíno-Matarredona. 2009. Sobre Murdannia spirata (L.) Brückn. (Commelinaceae), nueva especie alóctona en la flora europea. Anales de Biología 31: 117-120.

Figueiredo, E., G. Smith, F. Gideon and J. César. 2009. The flora of Angola: first record of diversity and endemism. Taxon 58 (1): 233-236 (4). doi: 3413, 35400018848524.0220.

Foley, D.H., R.C. Wilkerson, and L.M. Rueda. 2009. Importance of the "What," "When," and "Where" of Mosquito Collection Events. Journal of Medical Entomology 46 (4): 717-722. doi: 10.1603/033.046.0401.

Fook, D.K., A.M. Vieira Monteiro, G. Câmara, M.A. Casanova and S. Amaral. 2009. Geoweb Services for Sharing Modelling Results in Biodiversity Networks. Transactions in GIS 13 (4): 379-399. doi: 10.1111/j.1467-9671.2009.01170.x.

Franz, N.M. and S.Z. Yusseff Vanegas. 2009. The University of Puerto Rico at Mayaguez insect collection- then and now. Entymological News. 120 (4): 457-464.

Gaiji, S., N. King and S. Andelman. 2009. The Global Biodiversity Information Facility (GBIF): Infrastructure, standards and access to data and tools to forecast climate change impacts on agricultural production. Earth Environ. Sci. 6: 372016. doi: 10.1088/1755-1307/6/37/372016.

Ganesh, T., K.V. Surya Raoa and A.V. Ramana. 2009. Paper bubble shell, Hydatina zonata (Gastropoda: Hydatinidae) from the north-east coast of India. Marine Biodiversity Records 2: e161. doi:10.1017/S1755267209990881.

Gavin, D.G. 2009. The coastal-disjunct mesic ?ora in the inland Paci?c Northwest of USA and Canada: refugia, dispersal and disequilibrium. Diversity and Distributions 15: 972-982.

Gonzalez, M. 2009. Quantificacao de custo e tempe no processo de informatizacao das colecoes biologicas brasileiras: a experiencia do herbario do instituto de pesquisas jardim botanico do Rio de Janeiro. Rodriguésia 60 (3): 711-721.

González-Christen, A., C.A. Delfín-Alfonso and A. González-Romero. 2009. New Record and Southern Range Extension for the Mearn's Grasshopper Mouse (Onychomys arenicola Mearns, 1896) in Veracruz, Mexico. Western North American Naturalist 69 (3): 391-395. doi: 10.3398/064.069.0314.

Guralnick, R. and A. Hill. 2009. Biodiversity informatics: automated approaches for documenting global biodiversity patterns and processes. Bioinformatics 25(4): 421-428. doi: 10.1093/bioinformatics/btn659.

Guntsch, A., N. Hoffmann, P. Kelbert and W. Berendsohn. 2009. Effectively searching specimen and observation data with Toqe, the Thesaurus optimized Query Expander. Biodiversity Informatics 6: 53-58.

Guralnick, R., H. Constable, J. Wieczorek, C. Moritz, A.T. Peterson. 2009. Sharing lessons from natural history's success story. Nature 462 (34). doi:10.1038/462034a.

Haigh, A., S.J. Mayo, T. Croat, L. Reynolds, M. Pinto, M. Mora, P.C. Boyce, L. Lay, J. Bogner, B. Clark, C. Kostelac and A. Hay. 2009. Interactive web-taxonomy for the Araceae: www.cate-araceae.org. Blumea - Biodiversity, Evolution and Biogeography of Plants 54 (1-3): 13-15. doi:10.3767/000651909X474032.

Halpin, P. et al. 2009. OBIS-SEAMAP. The world data Center for marine mammal, Sea Bird, and Sea Turtle distributions. Nopp Special Issue. Oceanography Vol. 22 (2).

Hauton, C., T. Tyrrell, and J. Williams. 2009. The subtle effects of sea water acidi?cation on the amphipod Gammarus locusta. Biogeosciences Discuss 6: 919-946.

Heyerdahl, E.K., K. Lertzman and S. Karpuk. 2009. Local-scale controls of a low-severity fire regime (1750-1950), southern British Columbia, Canada. Ecoscience 14 (1): 40-47. doi: 10.2980/1195-6860(2007)14[40:LCOALF]2.0.CO;2.

Heywood, V.H. 2009. In memoriam Santiago Castroviejo Bolibar. Anales del Jardín Botánico de Madrid. 66 (2): 289-292.

Hill, A.W., R. Guralnick, P. Flemons, R. Beaman, J. Wieczorek, A. Ranipeta, V. Chavan and D. Remsen. 2009. Location, location, location: utilizing pipelines and services to more effectively georeference the world's biodiversity data. BMC Bioinformatics 10(14): S3. doi: 10.1186/1471-2105-10-S14-S3.

Hsu, R. and J.H.D. Wolf. 2009. Diversity and phytogeography of vascular epiphytes in a tropical-subtropical transition island, Taiwan. Flora - Morphology, Distribution, Functional Ecology of Plants 204 (8): 612-627. doi: 10.1016/j.flora.2008.08.002.

Huettmann, F. 2009. The Global Need for, and Appreciation of, High Quality Metadata in Biodiversity Database Work. Chapter 4 in Spehn, E.M. and C. Korner (eds.). Data Mining for Global Trends in Mountain Biodiversity. CRC Press.

Hurford, C., M. Schneider and I. Cowx (eds.). 2009. Biological Monitoring In Freshwater Habitats: A Practical Guide And Case Studies. Springer. doi: 10.1007/978-1-4020-9278-7.

Ibanezgaston, R. 2009. El herbario PAMP de la Universidad de Navarra Informatización y adaptación a la red GBIF de la colección de plantas vasculares. Boletín de la AHIM 11: 20-22.

Jiménez-Alfaro, B. 2009. Evaluación del conocimiento florístico de la cordillera Cantábrica (España) a partir de bases de datos de biodiversidad. Pirineos 164. doi:10.3989/pirineos.2009.v164.32.

Jiménez, E., C. Hernández Bermejo, J.E. López Martínez. 2009. Protocolo del herbario de la Universidad de Córdoba (COA) para la publicación de sus datos en el portal de GBIF: Resultados obtenidos. Asociación de Herbarios Ibero-Macaronésicos.

Joly, C.A. 2009. Editorial: synergies between the Convention on Biological Diversity (CBD) and the United Nations Framework Convention on Climate Change (UNFCCC). Biota Neotrop. 9: 1. doi: 10.1590/S1676-06032009000100001.

Jones, C.C. and S. Reichard. 2009. Current and Potential Distributions of Three Non-Native Invasive Plants in the Contiguous USA. Natural Areas Journal 29(4): 332-343. doi: 10.3375/043.029.0401.

Kakodkar, A.P., S.S. Kerkar, N.S. Varghese, D.P. Kavlekar and C.T. Achuthankutty. 2009. Darwin core based data streamlining with digimus 2.0. Biodiversity Informatics 6: 1-4.

Kauserud, H., E. Heegaard, M.A. Semenov, L. Boddy, R. Halvorsen, L. Stige, T.H. Sparks, A. C. Gange and N.C. Stenseth. 2009. Climate change and spring-fruiting fungi. Proc. R. Soc. B. 277 (1685): 1169-1177. doi: 10.1098/rspb.2009.1537.

Kelling, S., W. M. Hochachka, D. Fink, M. Riedewald, R. Caruana, G. Ballard and G. Hooker. 2009. Data-intensive Science: A New Paradigm for Biodiversity Studies. BioScience 59 (7): 613-620. doi: 10.1525/bio.2009.59.7.12.

Kharouba, H.M, A.C. Algar and J.T. Kerr. 2009. Historically calibrated predictions of butterfly species' range shift using global change as a pseudo-experiment. Ecology 90 (8): 2213-2222. doi: 10.1890/08-1304.1.

King, N., S. Gaiji and S. Andelman. 2009. Lessons from the Global Biodiversity Information Facility (GBIF): Global infrastructure, data and tools to inform climate and biodiversity. Earth Environ. Sci. 6: 502015. doi: 10.1088/1755-1307/6/50/502015.

King, N. and D. Penman. 2009. LETTERS. A Step Toward Unification. Science 325 (5945): 1205. doi: 10.1126/science.325\_1205.

Kock, N. 2009. Virtual Team Leadership and Collaborative Engineering Advancements. Advances in E-Collaboration (AECOB) Book Series. doi: 10.4018/978-1-60566-110-0.

Koenemann, S., A. Martinez, T.M Iliffe, M.Hoenemann and P.Oromi. 2009. A new, disjunct species of Speleonectes (Remipedia, Crustacea) from the Canary Islands. Marine Biodiversity 39 (3): 215-225. doi: 10.1007/s12526-009-0021-8.

Köhler, J. 2009. The Identity of Hylambates rufus aubryioides Andersson, 1907 (Anura: Arthroleptidae) from Cameroon. Copeia 1: 57-61. doi: 10.1643/CH-07-273.

Krell, F.T. 2009. ZooBank and the next edition of the Code - challenges and new developments in the 250th year of zoological nomenclature. Aquatic Insects: 31 (S1): 269-282. doi: 10.1080/01650420903083393.

Krupnick, G.A., W.J. Kress and W.L. Wagner. 2009. Achieving Target 2 of the Global Strategy for Plant Conservation: building a preliminary assessment of vascular plant species using data from herbarium specimens. Biodiversity and Conservation 18 (6): 1459-1474. doi: 10.1007/s10531-008-9494-1.

Laguna Lumbreras, E., J. Perez Botella and V. Deltoro Torro. 2009. Lampranthus glaucoides (Haw.) N. E. Br. (L. aurantiacus (DC.) Schwantes), neófito para la flora silvestre europea Bouteloua. 6: 76-79.

La Salle, J.Q. Wheeler, P. Jackway, S. Winterton, D. Hobern and D. Lovell. 2009. Accelerating taxonomic discovery through automated character extraction. Zootaxa 2217: 43-55.

Legra, L. 2009. Biogeography, ecology and conservation of Paradisaeidae: Consequences of environmental and climatic changes. University of Kansas.

Lendinez, L., F. M. Marchal, J. Quesada and C. Salazar. 2009. Aportaciones al conocimiento de la flora halofila de Andalucia.. Acta Botanica Malacitana 34.

Letessier, T.B., M.J. Cox and A.S. Brierley. 2009. Drivers of euphausiid species abundance and numerical abundance in the Atlantic Ocean. Marine Biology 156: 2539-2553. doi: 10.1007/s00227-009-1278-y.

Liu, D. 2009. BioDiversifying the Curriculum. CBE-Life Sciences Education 8: 100-107. doi: 10.1187/cbe.09-03-0016.

Li, B., J. Ma, X. Hu, H. Liu and R. Zhang. 2009. Potential Geographical Distributions of the Fruit Flies Ceratitis capitata, Ceratitis cosyra, and Ceratitis rosa in China. Journal of Economic Entomology 102 (5): 1781-1790. doi: 10.1603/029.102.0508.

Luxbacher, A.M. and J.H. Knouft. 2009. Assessing concurrent patterns of environmental niche and morphological evolution among species of horned lizards (Phrynosoma). Evol. Biol. 22: 1669- 1678. doi: 10.1111/j.1420-9101.2009.01779.x.

Majka, C.G. and J.S. MacIvor. 2009. The European lesser glow worm, Phosphaenus hemipterus (Goeze), in North America (Coleoptera, Lampyridae). ZooKeys 29: 35-47. doi: 10.3897/zookeys.29.279.

Majka, C.G. and D.S. Sikes. 2009. Thomas L. Casey and Rhode Island's precinctive beetles: ?axonomic lessons and the utility of distributional checklists. ZooKeys 22: 267-283. doi: 10.3897/zookeys.22.93.

Maqsood Javed, S.M., S. Saravanan, F. Tampal and C. Srinivasulu. 2009. Occurrence and comparison of Jerdon's Gecko Hemidactylus subtriedrus Jerdon 1853 with Termite Hill Gecko Hemidactylus triedrus (Daudin 1802) from Ananthagiri Hills, northern Eastern Ghats, India. Journal of Threatened Taxa 1(7): 366-369.

Meganck, B., P. Mergen and D. Meirte. 2009. Bioinformatics interoperability: all together now! Blumea - Biodiversity, Evolution and Biogeography of Plants 54 (1-3): 16-17 (2). doi: 10.3767/000651909X474041.

Meimberg, H., K.J. Rice, N.F. Milan, C.C. Njoku and J.K. McKay. 2009. Multiple origins promote the ecological amplitude of allopolyploid Aegilops (Poaceae). American Journal of Botany 96: 1262-1273. doi: 10.3732/ajb.0800345.

Menon, S., M. Zafar-ul Islam and A.T. Peterson. 2009. Projected climate change effects in nuthatch distribution and diversity across Asia. The Raffles Bulletin of Zoology 57(2): 569-575.

Miller, R.J., A.D. Carroll, T.P. Wilson, and J. Shaw. 2009. Spatiotemporal Analysis of Three Common Wetland Invasive Plant Species Using Herbarium Specimens and Geographic Information Systems. Castanea 74 (2): 133-145. doi: 10.2179/08-001.1.

Moncoiffé, G. 2009. Report of the IODE Group of Experts on Biological and Chemical Data Management and Exchange Practices (GE-BICH). UNESCO.

Morrison, D.A. 2009. Systematics as Cyberscience: Computers, Change, and Continuity in Science. Systematic Zoology.

Mukhina, V.V. and A.G. Matul. 2009. Late quaternary diatom stratigraphy and paleoceanology of the Deryugin Basin (Sea of Okhotsk) during the Last Glacial Maximum. Oceanology 49 (4): 504-612. doi: 10.1134/S0001437009040134.

Muratet, A., E. Porcher, J.C. Abadie, L. Poncet, J. Moret and A. Robert. 2009. Use of extensive habitat inventories in biodiversity studies. Biodiversity and Conservation 18: 3115-3125. doi: 10.1007/s10531-009-9630-6.

Nativi, S., P. Mazzetti, H. Saarenmaa, J. Kerr, and É. Ó Tuama. 2009. Biodiversity and climate change use scenarios framework for the GEOSS interoperability pilot process. Ecological Informatics 4(1): 23-33. doi: 10.1016/j.ecoinf.2008.11.002.

Nelson, S. and J.B. Friday. 2009. Hawaiian Mistletoes (Korthalsella Species). Plant Disease 62.

Newmaster, S.G., S. Ragupathy and J. Janovec. 2009. A botanical renaissance: state-of-the-art DNA bar coding facilitates an Automated Identification Technology system for plants. International Journal of Computer Applications in Technology 35 (1): 50-60. doi: 10.1504/IJCAT.2009.024595.

Norouzi, A., A.A. Talebi, Y. Fathipour and A.I. Lozan. 2009. Apanteles laspeyresiellus (Hymenoptera: Braconidae), a new record for Iran insect fauna. Journal of Entomological Society of Iran 28 (2): 79-80.

Obermayer, W., K. Kalb, H.J.M. Sipman and T.H. Nash Ill. 2009. New reports of Culbersonia nubila (Moberg) Essl. from the Tibetan Region, Bolivia, Argentina, Lesotho and South Africa. The Lichenologist 41 (6): 683-687 Cambridge University Press. doi: 10.1017/S0024282909008329.

O'Dor, R.K. and M.J.W. Stokesbury. 2009. The Ocean Tracking Network - Adding Marine Animal Movements to the Global Ocean Observing System. Methods and Technologies in Fish Biology and Fisheries 9. doi: 10.1007/978-1-4020-9640-2.

Page, R.D.M. 2009. bioGUID: resolving, discovering, and minting identi?ers for biodiversity informatics. BMC Bioinformatics: 10 (14): S5. doi: 10.1186/1471-2105-10-S14-S5.

Paik, I.H., J. Lim, B.S. Chun, S.D. Jin, J.P. Yu, J.W. Lee, J. Bhak and W.P. Paek. 2009. The Korean Bird Information System (KBIS) through open and public participation. BMC Bioinformatics 10 (15): S11. doi: 10.1186/1471-2105-10-S15-S11.

Palero, F., K.A. Crandall, P. Abelló, E. Macpherson and M. Pascual. 2009. Phylogenetic relationships between spiny, slipper and coral lobsters (Crustacea, Decapoda, Achelata) Molecular Phylogenetics and Evolution 50 (1): 152-162.

Pardiñas, U.F.J. 2009. Nuevas Registros de quiropteros para la provincia de entre rios, Argentina. Mastozoología Neotropical 16 (2): 423-431.

Parrott, J. and N. MacKenzie (eds.). 2009. Aspen in Scotland: biodiversity and management. Highland Aspen Group.

Pati, A. et al. 2009. Complete genome sequence of Saccharomonospora viridis type strain (P101T). Standards in Genomic Sciences 1: 141-149. doi: 10.4056/sigs.20263.

Paton, A. 2009. Biodiversity informatics and the plant conservation baseline. Trends in Plant Science 14 (11): 629-637. doi: 10.1016/j.tplants.2009.08.007.

Peerzada, M.I. and S.M. Shafi. 2009. Designing Floral Information System: A Framework University of Kashmir.

Perez-Haase, A., E. Batriu, A. Mercade and J.M. Blanco-Morena. 2009. Sobre la distribució de Trifolium diffusum Ehrh. als Països Catalans. Collectanea Botanica 28: 125-129.

Penev, L., T. Erwin, J. Miller, V. Chavan, T. Moritz and C. Griswold. 2009. Publication and dissemination of datasets in taxonomy: ZooKeys working example. ZooKeys 11: 1-8. doi: 10.3897/zookeys.11.210.

Penev, L., M. Sharkey, T. Erwin, S. van Noort, M. Buffington, K. Seltmann, N. Johnson, M. Taylor, F. C. Thompson and M. Dallwitz. 2009. Data publication and dissemination of interactive keys under the open access model. ZooKeys 21: 1-17. doi: 10.3897/zookeys.21.274.

Pineda, E. and J.M. Lobo. 2009. Assessing the accuracy of species distribution models to predict amphibian species richness patterns. Journal of Animal Ecology 78: 182-190. doi: 10.1111/j.1365-2656.2008.01471.x.

Pineda-López, R. and A. Malagamba Rubio. 2009. Primeros registros de presencia y reproducción del mirlo dorso rufo (Turdus rufopalliatus) en la ciudad de Querétaro, Querétaro, México. Huitzil 10 (2): 66-70.

Pino Pérez, R., F.J. Silva-Pando, J.L. Camaño Portela, J.J. Pino Pérez, X.R. García Martínez and F. Gómez Vigide. 2009. Atlas y Catalógo de la familia Amaryllidaceae de Galicia. Boletín BIGA 6: 83-107.

Provan, J., G.E. Beatty, S.L. Keating, C.A. Maggs and G. Savidge. 2009. High dispersal potential has maintained long-term population stability in the North Atlantic copepod Calanus finmarchicus. Proc Biol Sci. 276 (1655): 301-7.

Qamer, F.M., M.S. Ashraf, N. Hussain, R. Saleem, H. Ali, H. Mirza, U. Akram and S.M. Raza. 2009. Pakistan Wetlands GIS - a multi-scale national wetlands inventory. Proceedings of 33rd International Symposium on Remote Sensing of Environment.

Randle, A.M., J.B. Slyder and S. Kalisz. 2009. Can differences in autonomous selfing ability explain differences in range size among sister-taxa pairs of Collinsia (Plantaginaceae)? An extension of Baker's Law. New Phytologist 183: 618-629. doi: 10.1111/j.1469-8137.2009.02946.x.

Rasmussen, C. and A. Asenjo. 2009. A checklist to the wasps of Peru (Hymenoptera, Aculeata). ZooKeys 15: 1-78. doi: 10.3897/zookeys.15.196.

Ready, J., K. Kaschner, A.B. South, P.D. Eastwood, T. Rees, J. Rius, E. Agbayani, S. Kullander and R. Froese. 2009. Predicting the distributions of marine organisms at the global scale. Ecological Modelling 221 (3): 467-478. doi: 10.1016/j.ecolmodel.2009.10.025.

Rinaldo, C. 2009. The Biodiversity Heritage Library: Exposing the Taxonomic Literature. Journal of Agricultural & Food Information 10 (3): 259-265. doi: 10.1080/10496500903014669.

Robeson, M.S., E.K. Costello, K.R. Freeman, J. Whiting, B. Adams, A.P Martin and S.K. Schmidt. 2009. Environmental DNA sequencing primers for eutardigrades and bdelloid rotifers. BMC Ecology 9: 25. doi: 10.1186/1472-6785-9-25.

Roca Ristol, P., M.J. Lobo and P. Sastre. 2009. Desarrollo de una geoplataforma cibertaxonómica europea. Universitat de Girona. Servei de Sistemes d'Informació Geogràfica i Teledeteccio.

Rödder, D., A. Kwet and S. Lötters. 2009. Translating natural history into geographic space: a macroecological perspective on the North American Slider, Trachemys scripta (Reptilia, Cryptodira, Emydidae). Journal of Natural History 43 (39-40): 2525-2536.

Rödder, D. 2009. 'Sleepless in Hawaii' - does anthropogenic climate change enhance ecological and socioeconomic impacts of the alien invasive Eleutherodactylus coqui Thomas 1966 (Anura: Eleutherodactylidae)? North-Western Journal of Zoology 5 (1): 16-25.

Rödder, D., S. Schmidtlein, M. Veith and S. Lötters. 2009. Alien Invasive Slider Turtle in Unpredicted Habitat: A Matter of Niche Shift or of Predictors Studied? PLoS One 4 (11): e7843. doi: 10.1371/journal.pone.0007843.

Rödder, D. 2009. Human Footprint, facilitated jump dispersal, and the potential distribution of the invasive Eleutherodactylus johnstonei Barbour 1914 (Anura Eleutherodactylidae). Tropical Zoology 22 (2).

Sardaria, S., M.A. Shokrgozarb and G. Ghavami. 2009. Cheminformatics based selection and cytotoxic effects of herbal extracts. Toxicology in Vitro 23 (7): 1412-1421. doi:10.1016/j.tiv.2009.07.011.

Sastre, P. and J.M. Lobo. 2009. Taxonomist survey biases and the unveiling of biodiversity patterns. Biological Conservation 142 (2): 462-467. doi: 10.1016/j.biocon.2008.11.002.

Sibuet, M. and A. Vangriesheim. 2009. Deep-sea environment and biodiversity of the West African Equatorial margin. Deep Sea Research Part II: Topical Studies in Oceanography 56 (23): 2156-2168. doi: 10.1016/j.dsr2.2009.04.015.

Smith, V.S., S.D. Rycroft, K.T. Harman, B. Scott and D. Roberts. 2009. Scratchpads: a data-publishing framework to build, share and manage information on the diversity of life. BMC Bioinformatics 10 (14): S6. doi: 10.1186/1471-2105-10-S14-S6.

Smith, S.A. and J.M. Beaulieu. 2009. Life history influences rates of climatic niche evolution in flowering plants/ Biological Sciences, Proc. R. Soc. B. doi: 10.1098/rspb.2009.1176.

Soberón J. and A.T. Peterson. 2009. Monitoring Biodiversity Loss with Primary Species-occurrence Data: Toward National-level Indicators for the 2010 Target of the Convention on Biological Diversity. AMBIO: A Journal of the Human Environment 38 (1): 29-34. doi: 10.1579/0044-7447-38.1.29.

Speers, L. 2009. Primary Biodiversity Data - The Foundation for Understanding Global Mountain Biodiversity. Chapter 2 in Spehn, E.M. and C. Korner (eds.). Data Mining for Global Trends in Mountain Biodiversity. CRC Press.

Tadauchi, O., C. Hirosawa, I. Hitoshi, S. Takayuki, M. Ryuki, N. Takahashi, S. Shinsuke, M. Katsushi, H. Yasuo. 2009. Specimen Database AIIC, Asian Insect Information Center Database, Based on Types and Normal Specimens Collected in Asia and the Pacific Area. Entomological Laboratory, Faculty of Agriculture, Kyushu University.

Torralba BurriaL, A. and M.C. Fernandez-Carvajal. 2009. Las colecciones de algas, briófitos y líquenes del herbario de la Universidad de Oviedo (FCO) y su informatización. Boletín de la AHIM 11: 26-30.

Tremblay, Y., S. Bertrand, R. W. Henry, M.A. Kappes, D.P. Costa and S.A. Shaffer. 2009. Analytical approaches to investigating seabird-environment interactions: a review. Marine Ecology Progress Series. 391: 153-163. doi: 10.3354/meps08146.

Uhlir, P.F., R. S. Chen, J.I. Gabrynowicz and K. Janssen. 2009. Toward Implementation of the Global Earth Observation System of Systems Data Sharing Principles. Data Science Journal 8: GEO1-GEO91. doi: 10.2481/dsj.35JSL201.

Urbina-Torres, F., C. Romo de Vivar-Álvarez and A. G. Navarro-Sigüenza. 2009. Notas sobre la distribución de algunas aves en Morelos, México. Huitzil 10 (1): 30-37.

Van Zonneveld, M., J. Koskela, B. Vinceti and A. Jarvis. 2009. Impact of climate change on the distribution of tropical pines in Southeast Asia. Unasylva 60: 231/232.

Van Wilgen, N.J., N. Roura-Pascual and D.M. Richardson. 2009. A Quantitative Climate-Match Score for Risk-Assessment Screening of Reptile and Amphibian Introductions Environmental Management 44 (3): 590-607. doi: 10.1007/s00267-009-9311-y.

Vanden Berghe, E. et al. 2009. MacroBen integrated database on benthic invertebrates of European continental shelves: atool for large-scale analysis across Europe. Marine Ecology Progress Series 382: 225-238. doi: 10.3354/meps07826.

Vogt, L. 2009. The future role of bio-ontologies for developing a general data standard in biology: chance and challenge for zoo-morphology. Zoomorphology: 128: (3): 201-217. doi: 10.1007/s00435-008-0081-5.

Wang, N., A.R. Sherwood, A. Kurihara, K.Y. Conklin, T. Sauvage and G.G. Presting. 2009. The Hawaiian Algal Database: a laboratory LIMS and online resource for biodiversity data. BMC Plant Biology 9:117. doi: 10.1186/1471-2229-9-117.

Wapple, T., G.M. Dlussky and M. Reuter. 2009. The ?rst fossil record of Polyrhachis (Hymenoptera: Formicidae: Formicinae) from the Upper Miocene of Crete (Greece). Paläontologische Zeitschrift 83: 431-438. doi: 10.1007/s12542-009-0035-3.

Ward, R.D., R. Hanner and P.D.N. Herbert. 2009. The campaign to DNA barcode all ?shes, FISH-BOL. Journal of Fish Biology 74: 329-356. doi:10.1111/j.1095-8649.2008.02080.x.


Wilson, E. 2009. Metadata for Plant Seeds: Taxonomy, Standards, Issues, and Impact. Library Philosophy and Practice, Annual Volume 2009.

Witosiavski, P. 2009. The New Locality of Chenopodium Pumilio R.Br. in Poland. Folia Biologica et Oecologica 5: 43-50. doi: 10.2478/v10107-009-0003-4.

Yamazaki, Y. Sugawara H. 2009. National BioResource Project Information Center. Exp Anim. 58 (2): 75-84.

 $Yu,\,Y.,\,L.L.\,\,Chen\,\,and\,\,X.J.He.\,\,2009.\,\,Potential\,\,Distributions\,\,of\,\,Solidago\,\,canadensis\,\,(Asteraceae)\,\,In\,\,China\,\,as\,\,Predicted\,\,by\,\,GARP.\,\,Acta\,\,Botanica\,\,Yunnanica.\,\,doi:\,10.3724/SP.J.1143.2009.08135\,\,.$ 

Zauner, H. 2009. Evolving e-taxonomy. BMC Evolutionary Biology 9: 141. doi: 10.1186/1471-2148-9-141.



## GLOBAL BIODIVERSITY INFORMATION FACILITY

Secretariat Universitetsparken 15 DK-2100 Copenhagen Ø Denmark

Tel: +45 35 32 14 70 Fax: +45 35 32 14 80 Email: info@gbif.org Web: www.gbif.org

ISBN: 87-92020-10-0