EVALUATION OF SEVEN FOREST SENSITIVE PLANT SPECIES

Prepared for:	Rosemont Copper
Prepared by:	WestLand Resources, Inc.
Date:	November 12, 2010
Project No.:	1049.21

TABLE OF CONTENTS

EXECUTIVE SUMMARYi	iii
1. INTRODUCTION AND BACKGROUND	. 1
2. SPECIES DISTRIBUTION AND HABITAT ANALYSIS	. 1
2.1. Arizona Coral Root	.2
2.2. Arizona Manihot	. 2
2.3. Bartram's Stonecrop	.3
2.4. Beardless Chinchweed	.3
2.5. Coleman's Coral-root	.4
2.6. Santa Rita Yellowshow	.4
2.7. Southwestern (Box Canyon) Muhly	. 5
3. FIELD SURVEY OF FIVE FOREST SENSITIVE SPECIES	. 5
3.1. Habitat Preferences of Sensitive Plant Species	. 5
3.2. Field Training	.6
3.3. Adaptive Search protocol and data collection	.7
3.4. Preparation and Planning (topographic and aerial maps, GPS, data books)	
3.5. Data management and archiving	. 8
3.6. Survey Effort	
3.7. Survey Results1	10
4. Conclusions from Forest Sensitive Plant Surveys	12
4.1. Summary of <i>Hexalectris</i> study1	12
4.2. Results of Field Surveys1	
3. REFERENCES	

013785



WestLand Resources, Inc. Engineering and Environmental Consultants

November 12, 2010

Mr. Tom Furgason SWCA ENVIRONMENTAL CONSULTANTS 343 West Franklin Street Tucson, Arizona 85701

RE: ROSEMONT COPPER EVALUATION OF SEVEN FOREST SENSITIVE PLANT SPECIES WESTLAND PROJECT NO. 1049.21

Dear Mr. Furgason:

Enclosed please find three copies of the Seven Forest Sensitive Plant Species memorandum for Rosemont Copper prepared by WestLand Resources, Inc.

Should you have any questions or require additional information, please do not hesitate to call.

Respectfully, West Land Resources, Inc.

·KinQ

for

James A. Tress, Jr. Principal

JAT:emr Enclosure: Seven Forest Sensitive Plant Species Memorandum (3 copies)

Q:\Jobs\1000's\1049.21\SWCA transmittal ltr..doc

LIST OF FIGURES

(follow text)

- Figure 1 Regional Map of Arizona Coral-root & Coleman's Coral Root Hexalectris Surveys in 2010
- Figure 2 Arizona Manihot Manihot davisiae
- Figure 3 Bartram's Stonecrop Graptopetulum bartramii
- Figure 4 Beardless Chinchweed Pectis imberbis
- Figure 5 Santa Rita Yellowshow Amoreuxia gonzalezii
- Figure 6 Southwestern Muhly Muhlenbergia dubioides
- Figure 7 Location of search tracks (linear canyon/wash searches and parallel transect searches) on the Rosemont project Survey Area and alternatives
- Figure 8 Detail map of location where 5-7 Beardless chinchweed plants were found outside of the immediate project Survey Area but near an alternative access road.

LIST OF APPENDICES

- Appendix A Species Descriptions
- Appendix B Bartram's stonecrop sampling protocol and datasheet
- Appendix C Daily Log Datasheet
- Appendix D List of drainages searched during this study, the canyon where they are located, and the UTM coordinates of their termini.

EXECUTIVE SUMMARY

At the request of Rosemont Copper Company (Rosemont), WestLand Resources, Inc. (WestLand) began a review of the known range of eight Forest Sensitive Species that were included in a Preliminary Determination Table (Table) sent by the Forest Service (Forest) to Rosemont Copper Company. Three of the species have been studied in detail in other documents. The finding for Pima pineapple cactus is consistent with what is currently known of its range and abundance and, therefore, this species is not considered here. Two species, *Hexalectris arizonica* and *H. colemanii* have been extensively studied previously and a separate report on these species has been submitted to Rosemont and the Forest Service (WestLand 2010). This previous study is summarized in this report. Detailed site specific information regarding the other five species was not included in the Table and was not available for our analysis. We undertook a study of the known distribution of those species and a survey of the primary proposed area of mine operations at Rosemont (Survey Area) to locate individuals of these species, if present, to support determinations to be made by the Forest Service during their review of the Rosemont Project in accordance with the requirements of the National Environmental Protection Act.

No individuals of *H. arizonica* have been found on the Rosemont property and, based on the survey, the project is not expected to impact any individuals of this species and thus will not be likely to result in a trend toward federal listing or loss of viability. A total of 124 individuals of *H. colemanii* were found in the Survey Area. Four individuals were found in the Pit area of Wasp Canyon. One hundred twenty (120) additional plants have been found in lower portions of Wasp Canyon and in McCleary Canyon within the Survey Area. Preparation of a Conservation Plan for *Hexalectris colemanii* is underway. The goal of the conservation plan commissioned by Rosemont is no loss of viability for this species. We presume that reconfiguration of the crusher/conveyor system and electrical substation will avoid/minimize impact to *Hexalectris colemanii* and that the conservation plan being prepared will adequately address, to the Forest's satisfaction, the potential indirect effects from mining activities will not be likely to result in a trend toward federal listing or loss of viability.

We determined the known ranges of: Arizona manihot – *Manihot davisiae;* Bartram's stonecrop – *Graptopetelum bartramii;* Beardless chinchweed – *Pectis imberbis;* Santa Rita yellowshow – *Amoureuxia gonzalezii;* and Southwestern (Box Canyon) muhly – *Muhlenbergia dubiodes* using published records and online databases of herbarium records. For each of the species, the available herbarium records indicates that their ranges are broad in southern Arizona, and the known ranges of Arizona manihot, Bartram's stonecrop, and Beardless chinchweed extend into Sonora, Mexico. In late September 2010, we initiated field surveys of portions of the Survey Area that contained habitats described in the published literature as suitable for these species. A team of 16 WestLand field biologists surveyed areas for a total of 32 calendar days, expending a total of 212 person days searching suitable habitats. Surveys ended on November 9, 2010.

No plants of four species were found during this extensive survey effort. We found 5-7 individuals of Beardless chinchweed (*Pectis imberbis*) in McCleary Canyon along the proposed alignment of the secondary access road. Considering the location of the plants relative to the existing road in this canyon and the requirements of the secondary access road, direct impacts to these individuals can likely be avoided with a revised road location.

It is impossible to exclude the possibility that some plants might be present but were not found despite the extensive survey, but if present they are most likely to be very rare. In the table below, we summarize the results and possible findings of this study

Species	Survey Results
Arizona coral-root – Hexalectris arizonica	No plants found
Arizona manihot - Manihot davisiae	No plants found
Bartram stonecrop - Graptopetelum bartramii	No plants found
Beardless chinchweed - Pectis imberbis	5-7 plants found
Coleman's coral-root – Hexalectris colemanii	124 plants found
Santa Rita yellowshow - Amoureuxia gonzalezii	No plants found
Southwestern muhly - Muhlenbergia dubiodes	No plants found

1. INTRODUCTION AND BACKGROUND

An undated copy of preliminary determinations of effect was provided to representatives of Rosemont Copper Company (Rosemont). The partial and undated Preliminary Determination Table (Table) considered eight species; seven forest sensitive species and one species listed as endangered. The endangered species, Pima pineapple cactus is only found along western portions of the project area over which utility lines proposed to serve the Rosemont mine will traverse. The Table provided concludes that the project may adversely affect Pima pineapple cactus. This determination is consistent with the best available information describing the location and distribution of this plant relative to proposed transmission line and water line corridors and it is expected that this species will be considered in formal consultation between the Forest Service (Forest) and cooperating federal agencies and the US Fish and Wildlife Service (USFWS). It will not be considered further in this memorandum.

In this memorandum, we focus our attention on the status of seven forest sensitive species that the Preliminary Determination Table provided concludes that the project "may result in a downward trend toward federally (sic) listing as threatened or endangered, or loss of viability."

The seven species considered in this analysis are:

Arizona coral-root – Hexalectris arizonica Arizona manihot – Manihot davisiae Bartram's stonecrop – Graptopetelum bartramii Beardless chinchweed – Pectis imberbis Coleman's coral-root – Hexalectris colemanii Santa Rita yellowshow - Amoreuxia gonzalezii Southwestern (Box Canyon) muhly – Muhlenbergia dubiodes

In this memorandum, we analyze the distribution each of the seven species considered and present results of extensive field surveys of five of the species. The distribution and abundance of the two *Hexalectris* species have studied in detail and the results of that work can be found in WestLand (2010). Additional supporting materials, including available specimen records, maps of known localities, and more detailed descriptions of the species, are also provided as appendices to this memorandum.

2. SPECIES DISTRIBUTION AND HABITAT ANALYSIS

For each of the seven species, we first briefly describe the species and its natural history. We then summarize available information regarding the distribution of the species and then conclude with our assessment of the determination/finding that is supported by the available information.

2.1. ARIZONA CORAL ROOT



Arizona coral-root

Arizona coral-root – *Hexalectris arizonica* (Figure 1 and Appendix A1) was recently raised from subspecies to species status based on a molecular study (Kennedy and Watson 2010). Arizona coral-root is found in oak woodlands, on the wooded sides of canyons, and on canyon bottoms, on limestone, to calcareous sandy or organic soils. This species is known to occur in Santa Rita Mountains and is typically found at elevations of 3,480 to 6,950 ft amsl (AGFD 2008). During a careful survey of the Rosemont property in 2010 (WestLand 2010), no Arizona coral-root were found within the project area. As many as 40 plants were discovered at multiple locations outside of the Rosemont property in the Santa Rita Mountains and in other mountain ranges (WestLand 2010).

2.2. ARIZONA MANIHOT



Arizona manihot

Arizona manihot - *Manihot davisiae* (Figure 2 and Appendix A2) is known from three mountain ranges in Arizona, from a site in New Mexico, and from several sites in Mexico. Plants are found on rocky limestone slopes and volcanic basalts in the Baboquivari Mountains, canyons in the Santa Rita Mountains and the Santa Catalina Mountains at elevations of from 3,500 to 4,000 ft amsl (Falk et al. 2001)). It is found in a variety of habitats ranging from open grasslands to desert thorn-scrub and is associated with palo verde, ocotillo, various cacti, and numerous other species.

We have reviewed the records of this species and found 12 herbarium records in SEINet in the U.S. and 17 records in Mexico. The records we are aware of in Mexico extend approximately 355 miles south of the Rosemont project area; approximately 21 mi SSE of Navojoa. The closest known record of this species to the Rosemont holdings is 5 miles away.

2.3. BARTRAM'S STONECROP



Bartram's stonecrop

Bartram's stonecrop - *Graptopetelum bartramii* (Figure 3 and Appendix A3) is widely distributed among the mountain ranges of southern Arizona where it grows in moist areas on rocky outcrops (Falk et al. 2001) in association with other moisture-requiring species (WestLand pers. obs.). We have reviewed the records of this species in SEINet and found 24 records. The closest known record of this species to the Rosemont holdings that we are currently aware of is 4.5 miles south of the Rosemont holdings in Box Canyon where WestLand biologists found 20 plants.

2.4. BEARDLESS CHINCHWEED



Beardless chinchweed

The available records for Beardless chinchweed - *Pectis imberbis* (Figure 4 and Appendix A4) from SEINet data and specimens at the University of Arizona Herbarium showed this species is present in Santa Cruz and Cochise Counties with a number of specimens from Mexico. Plants may occur in a wide variety of habitats, including: road cuts, stream banks, canyons, rocky hillsides, grasslands, and oak grasslands.

We have reviewed the records of this species and found 30 U.S. records in SEINet and 7 records from Mexico. In Mexico, the most southern record we found for this species is near the town of Alamos, Sonora, Mexico approximately 340 miles south of the Rosemont Holdings.

2.5. COLEMAN'S CORAL-ROOT



Coleman's coral-root

Coleman's coral-root - *Hexalectris colemanii* (Figure 1 and Appendix A5) was recently elevated to species status based on molecular work (Kennedy and Watson 2010) and the Coleman's coral-root has been petitioned for listing by the Center for Biological Diversity. This species is known to occur on Rosemont property. Coleman has surveyed populations in McCleary and Sawmill Canyons since 1996. In 2010, WestLand Resources, Inc. (WestLand) undertook the most widespread and thorough survey for this species in southern Arizona that has been completed to date (WestLand 2010). This survey effort included a detailed survey of the Rosemont property. This survey detected 134 flowering stalks on the Rosemont property and approximately 140 flowering stalks were found at a site in the Dragoon Mountains on public lands managed by the Coronado National Forest.

Four flowering stalks were detected during 2010 survey within the area of mine operations at Rosemont (Survey Area) of the proposed pit in a tributary of Wasp Canyon and will be impacted by the proposed plan operations and the configuration alternatives being considered by the Forest. Additional plants occur in McCleary Canyon and will be impacted by the crusher/conveyor system and the electrical substation. We understand from Rosemont that direct impacts of these plants can be largely avoided by redesign of these facilities. We have also been commissioned by Rosemont to develop a conservation plan that addresses the direct and indirect impacts of the proposed action to Coleman's coral-root. Ultimately, the determination of effect and finding for this species depends on the efficacy of the redesign of the mine facilities that impact the McCleary Canyon population and avoidance of potential indirect impacts to this species.

2.6. SANTA RITA YELLOWSHOW



Santa Rita yellowshow

The range of Santa Rita yellowshow - *Amoreuxia gonzalezii* (Figure 5 and Appendix A6) species distribution in Arizona is not well described or known and the herbaria records for this species are sparse. Plants are found in on rocky limestone hillsides in grasslands and oak grasslands. It is also known from desert thorn-scrub habitat. We have found 12 records for Santa Rita yellowshow in SEINet, 8 of which are from Mexico. The Arizona records occur south and west of the Rosemont project area. The closest known record of this species to the Rosemont holdings is approximately 13.5 miles southwest of the Rosemont Holdings. The other records occur far west of Rosemont on the eastern

slopes of the Baboquivari Mountains (approximately 4,500 ft amsl). Of the eight records in Mexico, the southernmost record is approximately 360 miles south of the Rosemont Holdings, approximately 32 miles SE of Navojoa. Portions of the Rosemont Holdings may contain suitable habitat for this species, though we are aware of no records from this portion of the Santa Rita Mountains.

2.7. SOUTHWESTERN (BOX CANYON) MUHLY



Southwestern (Box Canyon) muhly

Southwestern muhly - *Muhlenbergia dubiodes* (Figure 6 and Appendix A7) is found on rocky slopes in grassland and oak woodlands (Falk et al. 2001). We have reviewed the records of this species and found 32 records in SEINet. The records in Arizona are widely distributed across three southern counties. A single record from Yavapai County suggests that it may be even more widespread than previously thought.

The closest known record of this species to the Rosemont holdings is 0.7 miles.

3. FIELD SURVEY OF FIVE FOREST SENSITIVE SPECIES

In this section, we present results of our field survey of the five Forest Sensitive Species that have not been studied previously. Sections 3.1 - 3.5 describe our methods and approach to the survey and sections 3.6 and 3.7 present the results of the work.

3.1. HABITAT PREFERENCES OF SENSITIVE PLANT SPECIES

Each of the five Forest Sensitive Species is associated with specific vegetation communities and geographic features. Arizona manihot is typically found in open grassy areas with herbaceous plants intermixed and is often associated with limestone slopes. Bartram's stonecrop is typically found on north facing slopes in canyons and washes in shallow soils with thick duff and is often associated with Madrean evergreen woodland communities. Moreover, it requires a moist habitat and is often associated with moss and ferns found in seeps in cliffs. Beardless chinchweed is typically found in grasslands and oak grasslands in disturbed areas along granite slopes. Vegetation often associated with this species includes ocotillo, manzanita, and some oak. Santa Rita yellowshow is typically found in rocky limestone hillsides with low granitic soils and is often associated with open grassland and oak woodlands and is often found in shallow soils along stream courses. Table 1 provides more detail on the habitat and biological features of each species. Detailed descriptions for each species are provided in Appendix A.

Species Elevati range (Geographic features	Associated plants	Aspect/Soil	Phenology
Arizona manihot (Manihot davisiae)	3,500- 4,000 ft	Limestone slopes	Grassy, herbaceous open areas	Limestone slopes	Flowers July- Aug
Bartram's stonecrop (Graptopetalum bartramii)	Graptopetalum 6,700 ft Arroyos, and juniper,		Oaks, pinyon, juniper, moss, lichen	North facing slopes with evident moisture	Flowers Sept- Feb
Beardless chinchweed (Pectis imberbis)	3,000- 5,500 ft	Eroded granite South facing slopes	Grassland, oak/grassland, cane beard grass, manzanita, ocotillo	Rocky hillsides, disturbed area, road cuts	Flowers Aug- Oct
Santa Rita yellowshow (Amoreuxia gonzalezii)	4,200- 4,600 ft	Rocky, limestone hillsides South and southwest facing slopes	Agave sp, various shrubs, and ocotillo, and opuntia sp.	Limestone outcrops and fine granitic low soil	Flowers Aug- Sept Fruits Sept-Oct
Southwestern muhly (Muhlenbergia dubioides)	2,750- 6,000 ft	Rocky slopes, canyons, stream courses, often on cliffs	Grassland and oak woodland	Shallow soil pockets, gravelly soil, crevices	Flowers Aug- Nov

Table 1. Southern Arizona sensitive species characteristics found in the literatur	Table 1.	Southern	Arizona	sensitive s	pecies o	characte	ristics	found	in th	e literature
------------------------------------------------------------------------------------	----------	----------	---------	-------------	----------	----------	---------	-------	-------	--------------

Not all the Survey Area provided suitable habitat for the five species. Some areas were excluded from survey based on a variety of habitat characteristics that were determined to be unsuitable to the five species. The majority of the sensitive species are found in grassland habitat or on rocky slopes, therefore, survey efforts were focused on these habitat types to increase the probability of detection. Those areas deemed too steep with loose rocks were deemed unlikely habitat due to instability and low vegetation cover for the sensitive species and were therefore not surveyed. In general, these steep areas were concentrated around the western portions of the footprint. Areas with dense thickets of desert thornscrub, primarily wait-a-minute bush, (*Mimosa biuncifera*), whitethorn acacia (*Acacia constricta*), and/or catclaw acacia (*A. greggii*), were not surveyed because these species are not cited in the literature as associates of any of the species. In general, these areas are scattered in small pockets throughout the Survey Area. Portions with dense stands of pinyon and juniper were not surveyed due to low probability of detection because most of the sensitive species are associated with specific geological features and/or open grassland areas.

3.2. FIELD TRAINING

WestLand resources used a team of 16 field biologists and two project leaders for this project (Table 2). WestLand field crews observed Bartram's stonecrop in the field in Box Canyon south of the Rosemont Holdings in the Santa Rita range on September 27, 2010 to familiarize themselves with the plant and its habitat. Twenty plants were located and photographed. The habitat seemed to be quite specific for this

species making it highly likely that the WestLand biologists would be able to locate similar habitats on the Survey Area, should they exist. Field crew members unsuccessfully attempted to find Beardless chinchweed on Ruby Road, south of Pena Blanca Lake, on September 29, 2010 to examine its growth form and habitat. This was a site where the species had been collected previously based on SEINet records but no plants were found. In addition, WestLand biologists observed herbarium specimens of each species at the University of Arizona Herbarium collection prior to beginning surveys to confirm reported identifying characteristics of each species.

 Table 2. Names, credentials, and experience of the project team involved in the survey of five Forest Sensitive

 Species in 2010.

Species in 2010.
Project Leaders:
Robert S. Fritz, B.A., M.S., Ph.D >30 years of research and field experience
Gabrielle F. Diamond, B.S., M.S 12 years field experience
Field Crew:
Corey Archer, A.S. – 6 years field experience
Scott Carroll, B.A 20 years of experience in field botany surveys
Lindsay Carney, B.A. – 18 years of field experience
Mike Cross, B.S. – 20 years of field experience
Janet Fox, B.S. – 15 years field experience
Jonathan Haller, B.A. – 7 years field experience
Elizabeth Lewis, B.S. – 20 years field experience in botany
James Litel - 4 years field experience
Anna Martin, B.A. – 4 years field experience
Ben Rackham, B.S. – 1 year field experience
Kirk Smith, BLA – 11 years field experience
Peter Sundt, B.S., M.S. – 20 years field experience
David Ward – 30 years field experience
Rick Ward – 30 years field experience
Karl Yares, B.A. – 3 years field experience
John Zittere, B.S. – 16 years field experience

In the field, crews carried laminated sheets containing photographs of the plants, descriptions of habitats in which they occur for each of the five sensitive species. To maintain an accurate search image, field crews periodically returned to the known stonecrop and chinchweed (see below) sites to note plant appearance and overall growth stage during survey season. WestLand routinely took photographs and occasional plant samples for verification in the lab when necessary.

3.3. ADAPTIVE SEARCH PROTOCOL AND DATA COLLECTION

We used an adaptive cluster sampling method typically applied to the detection of rare plants. This adaptive method focuses survey efforts in areas where a rare plant has been located to see if other individuals of the species occur in the immediate vicinity. Random sampling has been shown to be less effective for discovering and estimating population sizes of rare species (Thompson 1990). The primary

purpose of the adaptive cluster sampling approach is to take advantage of clumped spatial patterns typical of rare plants to obtain a more precise measurement of population abundance and increase detection (Thompson 1990). Adaptive sampling methods increase efficiency for a given amount of effort above conventional random sampling designs (Thompson 1990).

We developed a specific protocol for Bartram's stonecrop (Appendix B) that was to be used in stonecrop or any other species were located. If a species was detected, field crews would survey an area within a 200 foot radius of the individual and record additional plants. If more plants are found, this process is repeated until no additional plants are found within the subsequent 200 foot radius.

3.4. PREPARATION AND PLANNING (TOPOGRAPHIC AND AERIAL MAPS, GPS, DATA BOOKS)

WestLand prioritized searches based on characteristics of known sites for each sensitive species and focused on high priority habitats to increase the probability of detection. A detailed description of habitat in which each species has been found is provided in Appendix A. Our survey plan was based on project areas (Figure 7), canyon and wash geography, and specific habitat features known or thought to be characteristic of the five species (Table 1). In general, we restricted our search to locations and suitable habitats occurring within the proposed primary project Survey Area boundaries. The project areas were divided as follows: Pit area (Pit); Crusher, Electric substation, Buildings area (Plant); Barrel Canyon tailings (West Barrel, East Barrel, and North Barrel); and McCleary Canyon tailings (McCleary) (Figure 7). Choices of survey locations were restricted by these areas, and we refer to them below in our discussion of our survey results, but we did not use these designations to select likely places to find the five forest sensitive species.

Before beginning surveys, WestLand made detailed evaluations of topographic and aerial maps to make a preliminary determination of potentially suitable habitats where we would begin our searches. For example, for Bartram's stonecrop we identified canyons and washes as being areas were rock outcrops and seeps might occur, which would be potentially suitable habitat for this species. Using the previously prepared maps of jurisdictional delineations (JDs), we obtained a map and list of all JDs and their UTM termini (Appendix D). We systematically surveyed each of these JDs with a team of two or more biologists equipped with maps, GPS units, a camera, field notebooks, and datasheets. Whenever a potential rock outcrop was found, the biologists would examine it in detail for the presence of Bartram's stonecrop before proceeding. Similarly, for the other species, we identified appropriate habitats from topographic maps and aerial photographs. Crews visited these sites and conducted parallel transect searches with 5m spacing between individuals searching for specimens of the plant species of interest.

3.5. DATA MANAGEMENT AND ARCHIVING

During the surveys, each person tracked their progress using a hand-held GPS unit (Garmin *E*trex Legend). Tracks were started at the office each morning and continued recording movement until surveys were terminated at the end of each survey day. Waypoints were taken when reaching a search location, when any feature of interest was noted, and before proceeding to the next survey destination. GPS data

were downloaded at the end of each day, when the crews returned to the office, and GPS units were cleared for the next day. Field maps were updated daily with the previous days' survey tracks.

Field crews filled out daily logs noting survey areas, dominant plants observed, and described their survey techniques (linear or parallel transects). Each crew member kept a field notebook and notes were taken daily. Crews used updated topographic maps, complete with previous GPS survey tracks, to ensure good coverage of all predetermined areas.

A designated field crew leader recorded areas surveyed and noted the general vegetation in field notes and daily log data sheets (Appendix C). Field maps, aerial photos, field photographs, field notebooks, and daily logs are stored at WestLand in designated areas each night. Field notes and annotated maps will be digitized and preserved at WestLand for future reference.

3.6. SURVEY EFFORT

Formal surveys of the Rosemont Survey Area began September 30 and have continued though November 9, 2010. Field biologists surveyed the Rosemont Area for approximately 7 to 8 hour days over the entire survey period. The field survey crew consisted of 2-12 WestLand field biologists who methodically inspected the delineated riparian corridors, canyons, rock-outcrops, areas of open grassland, areas of oak woodlands, and road cuts. To increase coverage, safety, and provide at least two visual perspectives on the ground, two or more people surveyed each of the areas on the Rosemont Survey Area. Crews slowly walked each area together maintaining a distance of approximately 5 meters apart.

Searches were conducted for each species individually or for two or more species simultaneously. For example, we first began searches for Bartram's stonecrop in the canyons and washes, but early in the process we found a few plants of Beardless chinchweed at the base of a rock-outcrop in McCleary Canyon. After that discovery, we searched for the two species together as we continued our search for Bartram's stonecrop. Because several of the species are described as occurring together in grassland areas or rocky slopes, we searched for these species simultaneously.

Canyon	Survey Dates	Total Field Survey Days
Barrel	10/04, 10/06, 10/07, 10/08, 10/11, 10/13, 10/14, 10/15, 10/18, 10/19, 10/20, 10/25, 10/26, 10/27, 10/28, 10/29, 11/02, 11/04, 11/05	20
McCleary	09/30, 10/01, 10/04, 10/11, 10/12, 10/13, 10/14, 10/21, 10/22, 10/29, 11/01, 11/04	13
Wasp	10/05, 10/06, 10/07, 10/08, 10/22, 11/01, 11/05, 11/08	7

Table 3. Rosemont rare plant field survey effort by three major drainages within Rosemont Survey Area, September 30 to November 09, 2010.

The extent of coverage of the Rosemont Survey Area can be seen in Figure 7. This figure illustrates the coverage of the canyons and JDs as well as the areas searched using the parallel transect method. We spent a total of 40 survey days on the canyon and wash system in the Survey Area (Table 3). The

distribution of days among the canyons depended on the time needed to complete surveys of all the JDs in each Canyon. Our latest records as of November 9, 2010 show that there have been a total of 4,378 plant species-hours (the equivalent of 547 species-days) and 212 person days spent searching for the five species over 32 calendar days (Table 4). These are hours spent at the Survey Area and do not include travel time to and from the office. The search effort based on species-hours in Table 3 is divided among the five plant species. The greatest number of species-hours was spent searching for Beardless chinchweed (about 1,400 hr) and Bartram's stonecrop (about 1,100 hr). The other species also had substantial time spent searching for them, ranging from 530-730 hr of search time for each species. Thus, we believe this amount of effort has been focused and extensive, such that we would have discovered rare clumps or individual plants. We cannot conclude that no individuals of these species are present on the Survey Area, but if they are present, they are extremely rare.

3.7. SURVEY RESULTS

Arizona manihot (Manihot davisiae)

- We found no individuals of Arizona manihot in the Survey Area.
- The leaves of this species are highly distinctive even when senescent.
- We found leaves of a similar looking plant, *Jatropha macrorhiza*, that was senescent but still distinctive at the time.

Bartram's stonecrop (Graptopetalum bartramii)

- We found no individuals of Bartram's stonecrop in the Survey Area.
- These plants have distinctive rosettes that are visible year round.
- They produce flower stalks at the time of year when these surveys were conduct and are therefore easy to spot.
- Survey effort 1,095 hours.

Beardless chinchweed (*Pectis imberbis*)

- We found five to seven individual plants of Beardless chinchweed (Figures 7 and 8).
- The actual number of individual plants is not known since they are perennial plants that produce ramets from underground rhizomes.
- The clump of ramets is located outside the Survey Area but near an alternative access road over Lopez Pass.
- Adaptive survey methods were applied and no additional plants were found within a 200 foot radius of the group (Figure 8).
- Our latest recheck of these plants on November 5, 2010 revealed that some of the diagnostic leaves bearing distinct glands were still present on the plants.
- Survey effort 1,408 hours.

Survey	Arizona mani davis	· · · · · · · · · · · · · · · · · · ·		s stonecrop um bartramii)		chinchweed mberbis)		yellowshow ia gonzalezii)	Southweste (Muhlenbergi		Total
Date	Techs	Field Hours	Techs	Field Hours	Techs	Field Hours	Techs	Field Hours	Techs	Field Hours	Field Survey Hours
09/24*	0		2	3.5	0		0		0		3.5
09/27*	0		4	31.5	0		0		0		31.5
09/29*	0		0		3	24.0	0		0		24.0
09/30	0		0		4	31.5	0		0		31.5
10/01	0		0		4	29.5	0		0		29.5
10/04	0		4	31.0	4	29.0	0		0		60.0
10/05	0		5	33.0	5	33.0	0		0		66.0
10/06	0		7	54.0	7	54.0	0		0		108.0
10/07	0		6	45.25	6	45.25	0		0		90.5
10/08	0		7	50.0	7	50.0	0		0		100.0
10/11	7	53.75	7	53.75	7	53.75	0		7	53.75	215.0
10/12	0		8	64.5	8	64.5	0		8	64.5	193.5
10/13	0		7	78.5	7	78.5	0		7	78.5	235.5
10/14	0		0		11	78.0	0		0		78.0
10/15	0		10	78.5	10	78.5	0		0		157.0
10/18	12	71.5	0		12	71.5	12	71.5	0		214.5
10/19	0		10	86.0	10	86.0	0		10	86.0	258.0
10/20	0		11	88.25	11	88.25	0		0		176.5
10/21	7	48.0	0		0		7	48.0	0		96.0
10/22	7	45.5	0		7	45.5	0		0		91.0
10/25	6	46.5	6	46.5	6	46.5	6	46.5	6	46.5	232.5
10/26	3	25.5	0		3	25.5	3	25.5	3	25.5	102.0
10/27	7	51.5	7	51.5	7	51.5	7	51.5	7	51.5	257.5
10/28	0		0		7	54.5	0		7	54.5	109.0
10/29	8	54.0	8	54.0	8	54.0	8	54.0	8	54.0	270.0
11/01	8	57.75	0		8	57.75	8	57.75	8	57.75	231.0
11/02	7	47.5	7	47.5	7	47.5	7	47.5	7	47.5	237.5
11/03	0		9	62.0	0		0		0		62.0
11/04	7	49.0	4	55.0	7	49.0	7	49.0	4	55.0	257.0
11/05	8	38.5	8	38.5	8	38.5	8	38.5	8	38.5	192.5
11/08	0		3	22.5	0	22.5	3	22.5	3	22.5	90.0
11/09	3	19.5	3	19.5	3	19.5	3	19.5	0		78.0
TOTALS	90 Techs	608.50 Hrs	143 Techs	1094.75 Hrs	187 Techs	1407.50 Hrs	79 Techs	531.75 Hrs	93 Techs	736.00 Hrs	4,378.50 Field Survey Hours

Table 4. Rosemont sensitive plant field effort within proposed Survey Area with respect to number of survey technicians and total survey hours per plant species per day. Totals do not include travel time for each technician (2 hours per day/technician).

*training

Santa Rita yellowshow (Amoureuxia gonzalezii)

- We found no individuals of Santa Rita yellowshow in the Survey Area.
- Dry leaves of this species are distinctive and the seed pods, which would still be present on the plants, have diagnostically shaped seeds that would be easy to use for accurate identification.
- Survey effort 532 hours.

Southwestern muhly (Muhlenbergia dubioides)

- We found no individuals of Southwestern muhly in the Survey Area.
- The inflorescence is persistent at this time of year.
- The awns present on the inflorescence are diagnostic.
- Survey effort 736 hours.

4. CONCLUSIONS FROM FOREST SENSITIVE PLANT SURVEYS

4.1. SUMMARY OF HEXALECTRIS STUDY

WestLand's (2010) earlier study of the distribution and abundance of *Hexalectris arizonica* found that no plants of this species were found on the Rosemont Holdings. WestLand biologists found 4 *H. colemanii* in Wasp Canyon within the Pit area. One hundred twenty (120) additional plants have been found in lower portions of Wasp Canyon and in McCleary Canyon within the Plan of Operations. Discussions are underway with Rosemont officials to prepare a Conservation Plan to redesign the processing facility to protect and conserve the 120 plants currently in the project zone. We believe that a redesign with appropriate safeguards can be implemented and will be effective in protecting these plants.

4.2. Results of Field Surveys

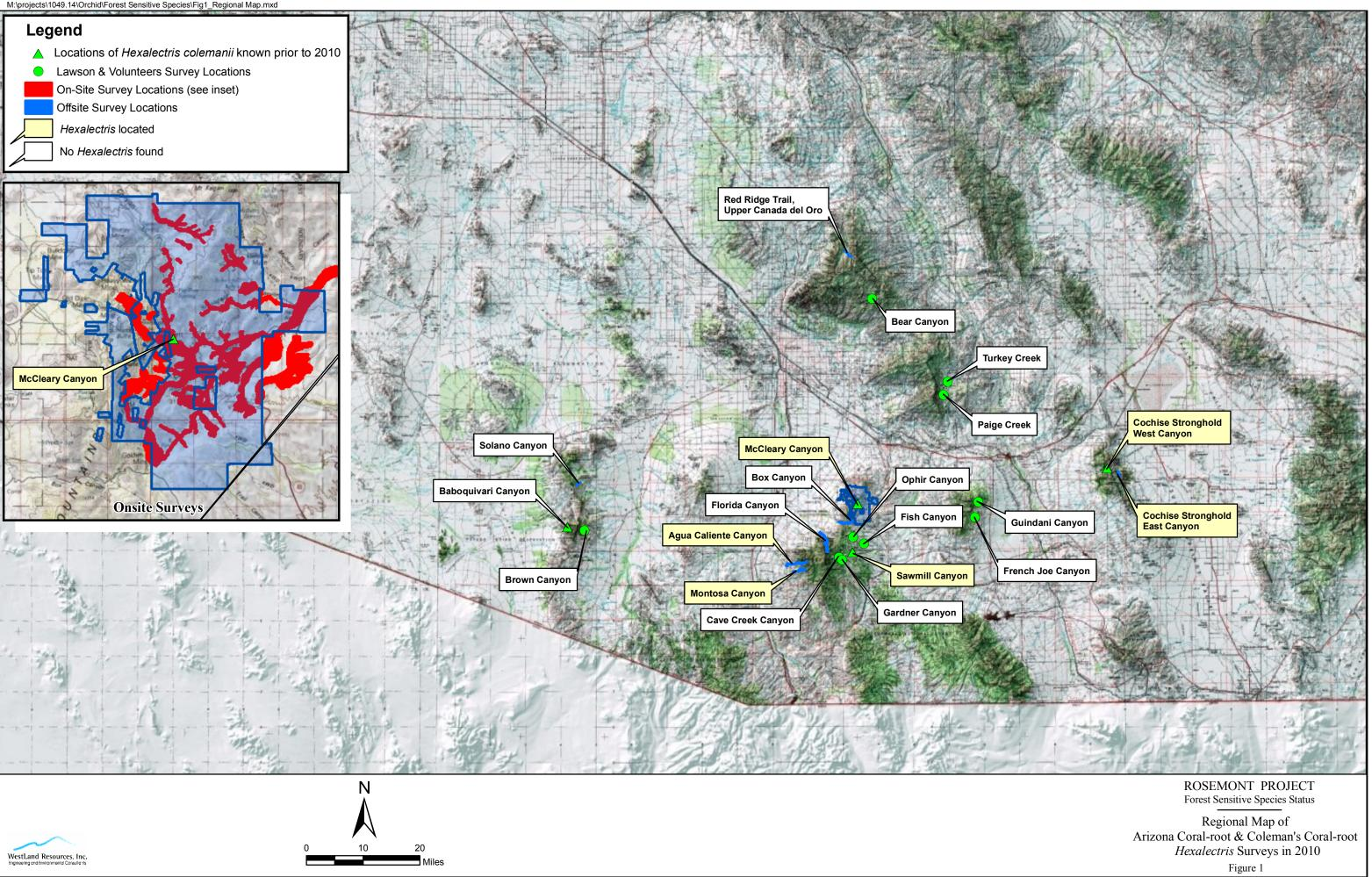
No other individuals of four species were found in the Rosemont Survey Area despite intensive survey effort. Five to seven Beardless chinchweed (*Pectis imberbis*) were observed at the based on a rock-outcrop in the upper reaches of McCleary Canyon. Though not within the Survey Area, these plants are located near a proposed secondary access road coming from the west over Lopez Pass. These plants can be protected by a relocation of the access road and appropriate dust suppression measures. Rosemont Copper Company will work with the Forest Service to prepare a Conservation Plan that will ensure protection of these plant species and looks forward to beginning those discussions.

3. REFERENCES

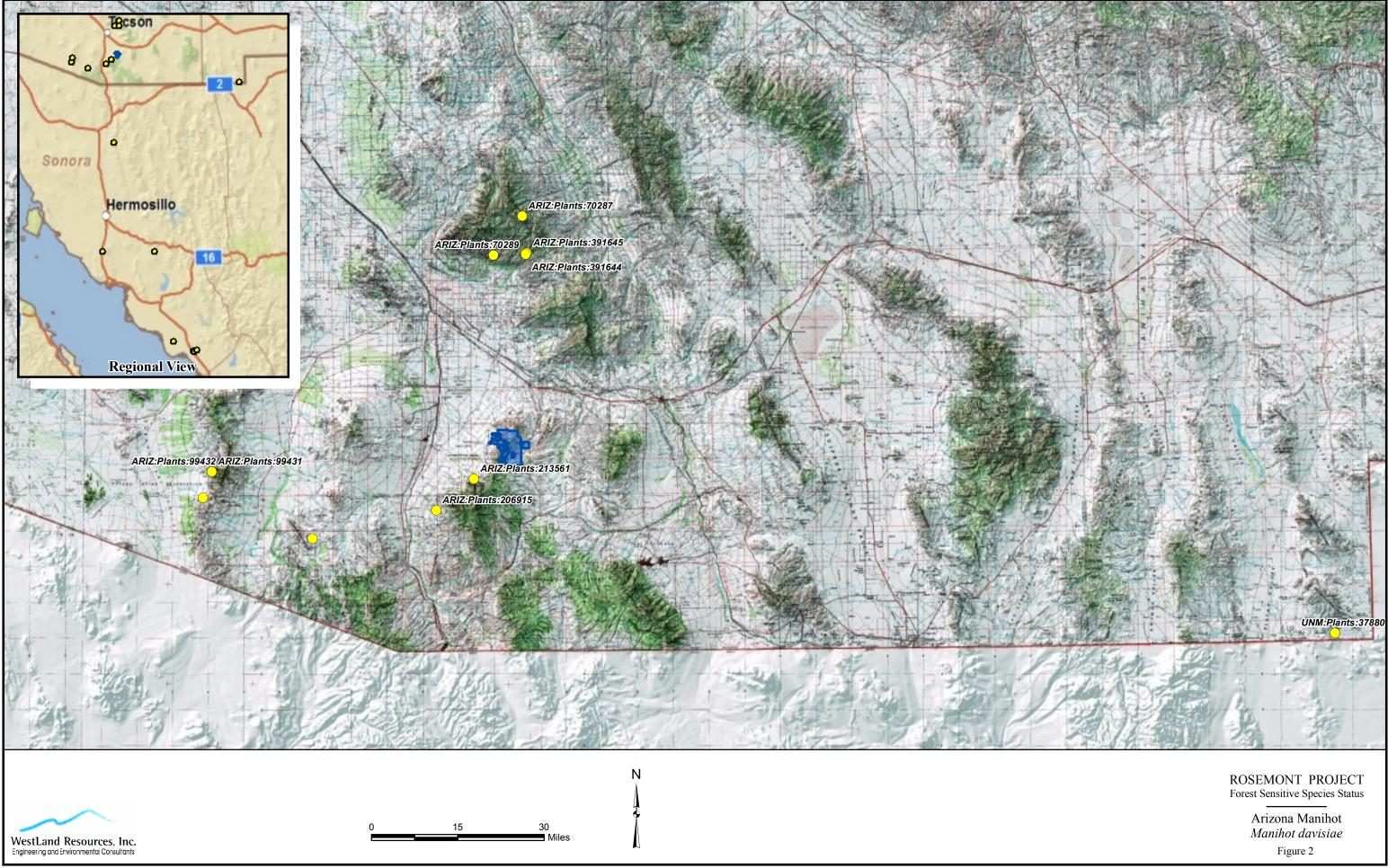
- Arizona Game and Fish Department (AGFD). 2008. Heritage Data Management System. Species abstracts. Internet site: <u>http://www.gf.state.az.us/w_c/edits/species_concern.shtml</u>. Accessed multiple dates.
- Falk, M. et al. 2001. Arizona Rare Plant Guide. Arizona Rare Plant Committee
- Kennedy, A. H. and L. E. Watson. 2010. Species delimitations and phylogenetic relationship within the fully myco-heterotrophic *Hexalectris* (Orchidaceae). Systematic Botany 35:64-76.
- Thompson, S.K. 1990. Adaptive cluster sampling. Journal of the American Statistical Association 85(412): 1050–1059.
- WestLand Resources. 2010. Field surveys for *Hexalectris colemanii* in southeastern Arizona. WestLand Resources, Inc. 16 pp plus maps, table, and appendices.

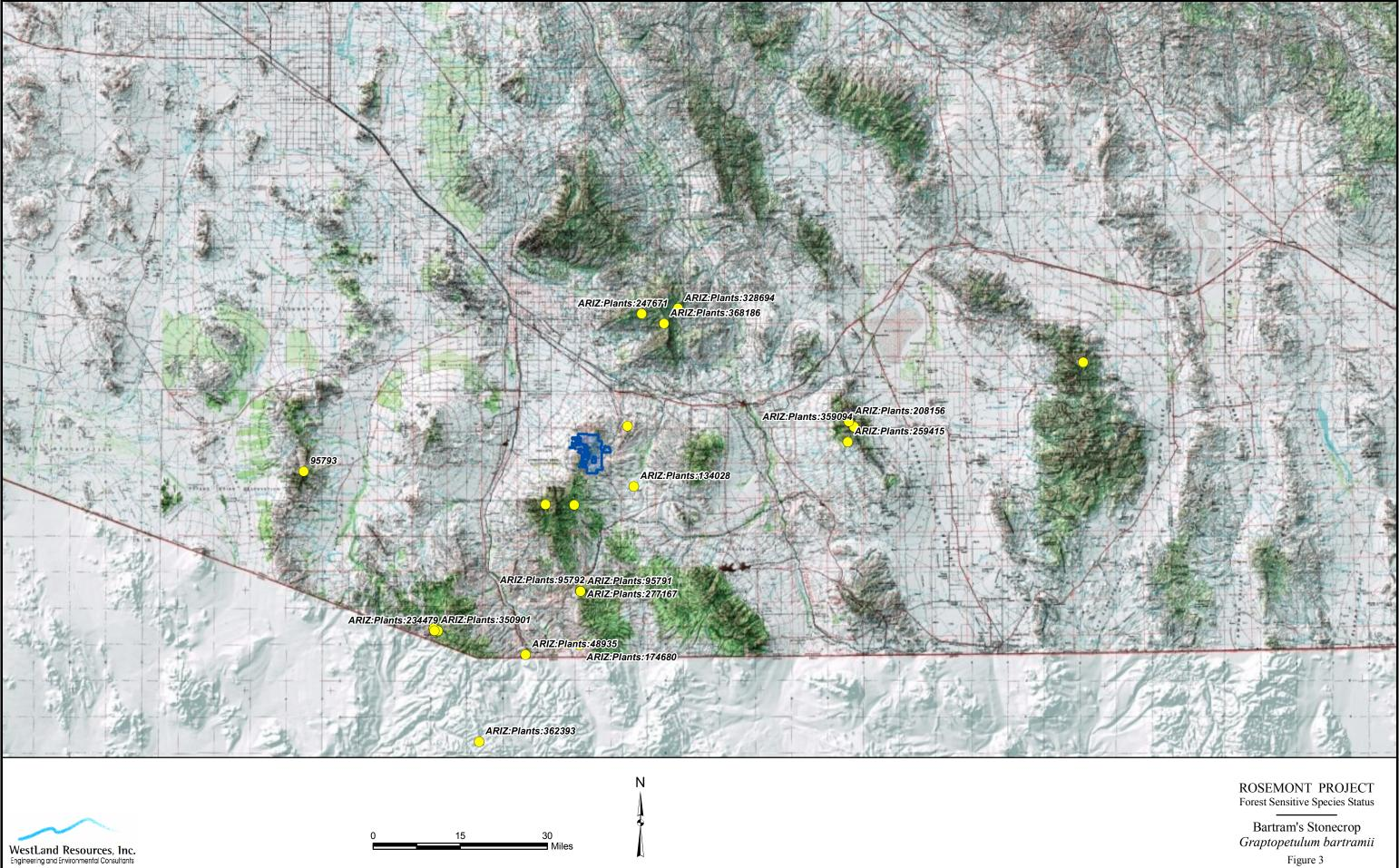
Additional references and literature provided in appendices.

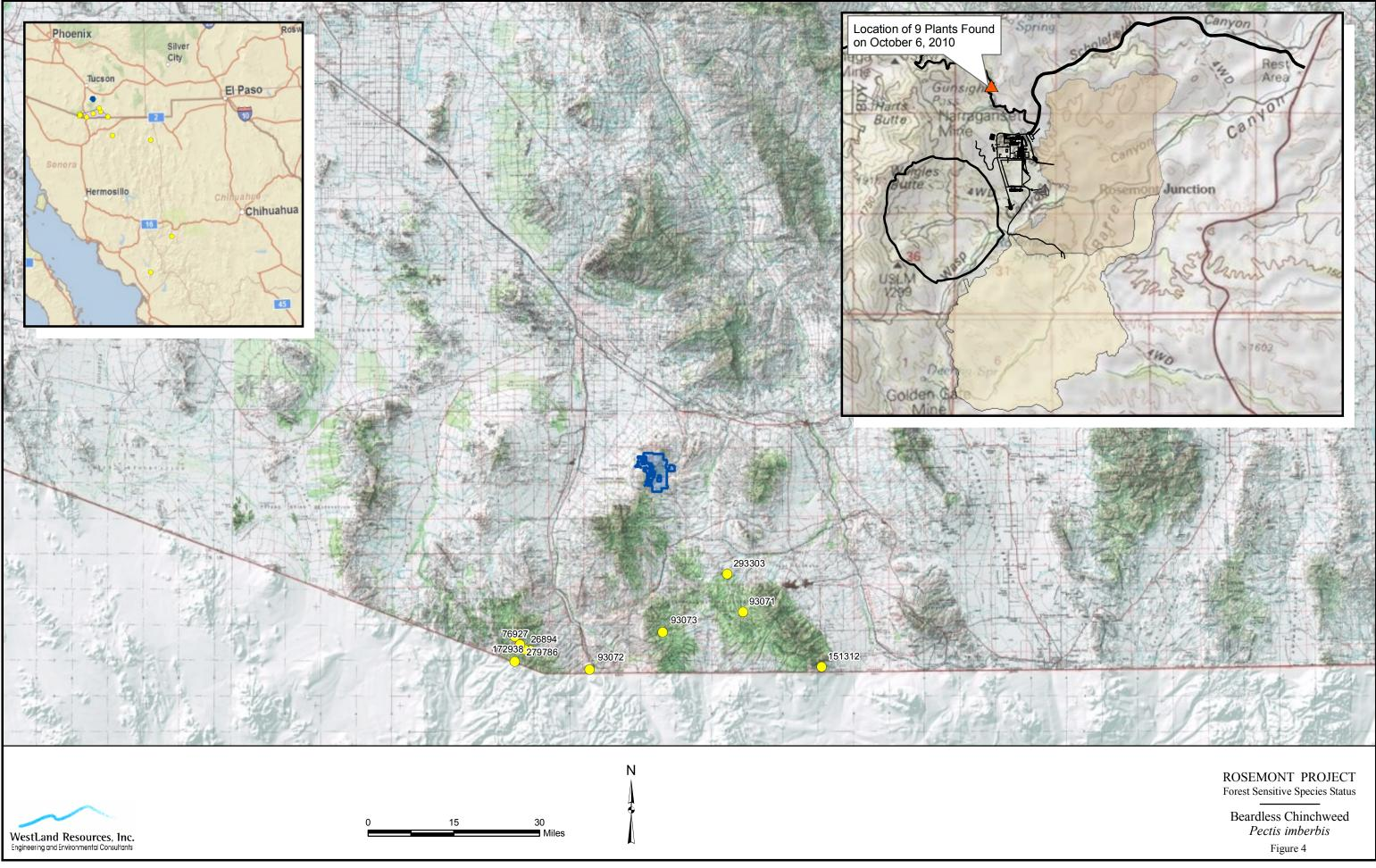
FIGURES

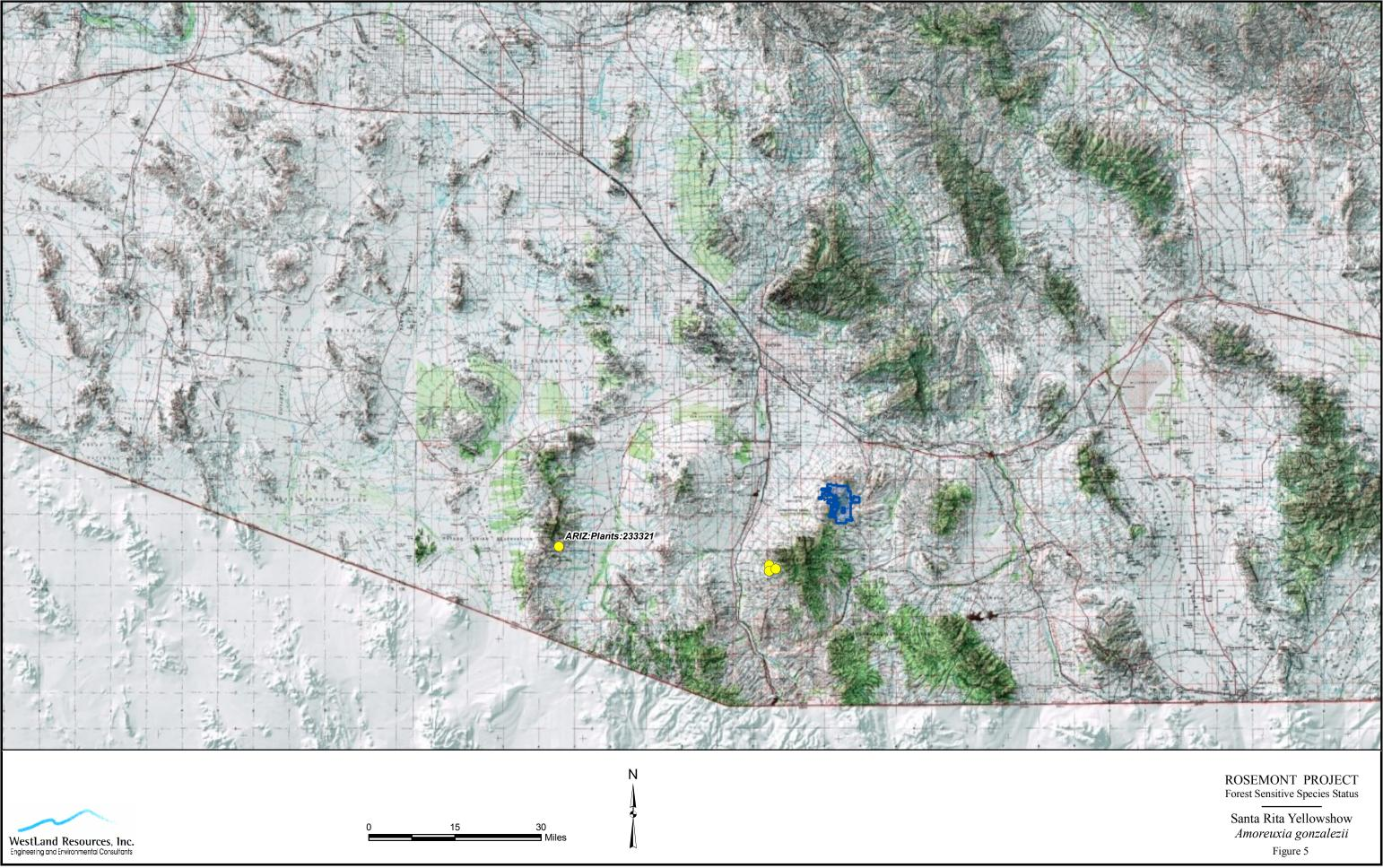


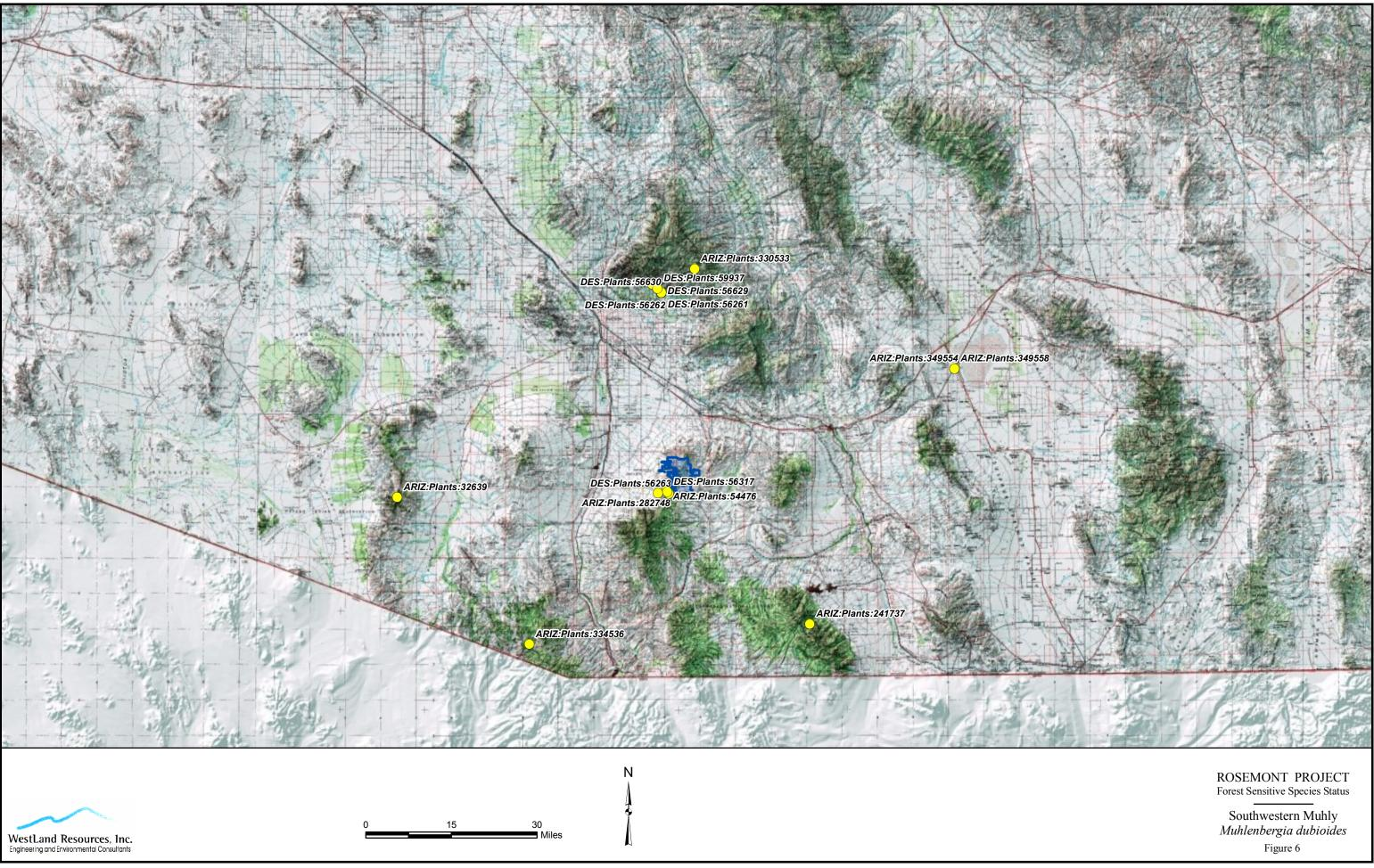
M:\projects\1049.14\SEINet Data\Manihot davisiae\Manihot_davisiae.mxd

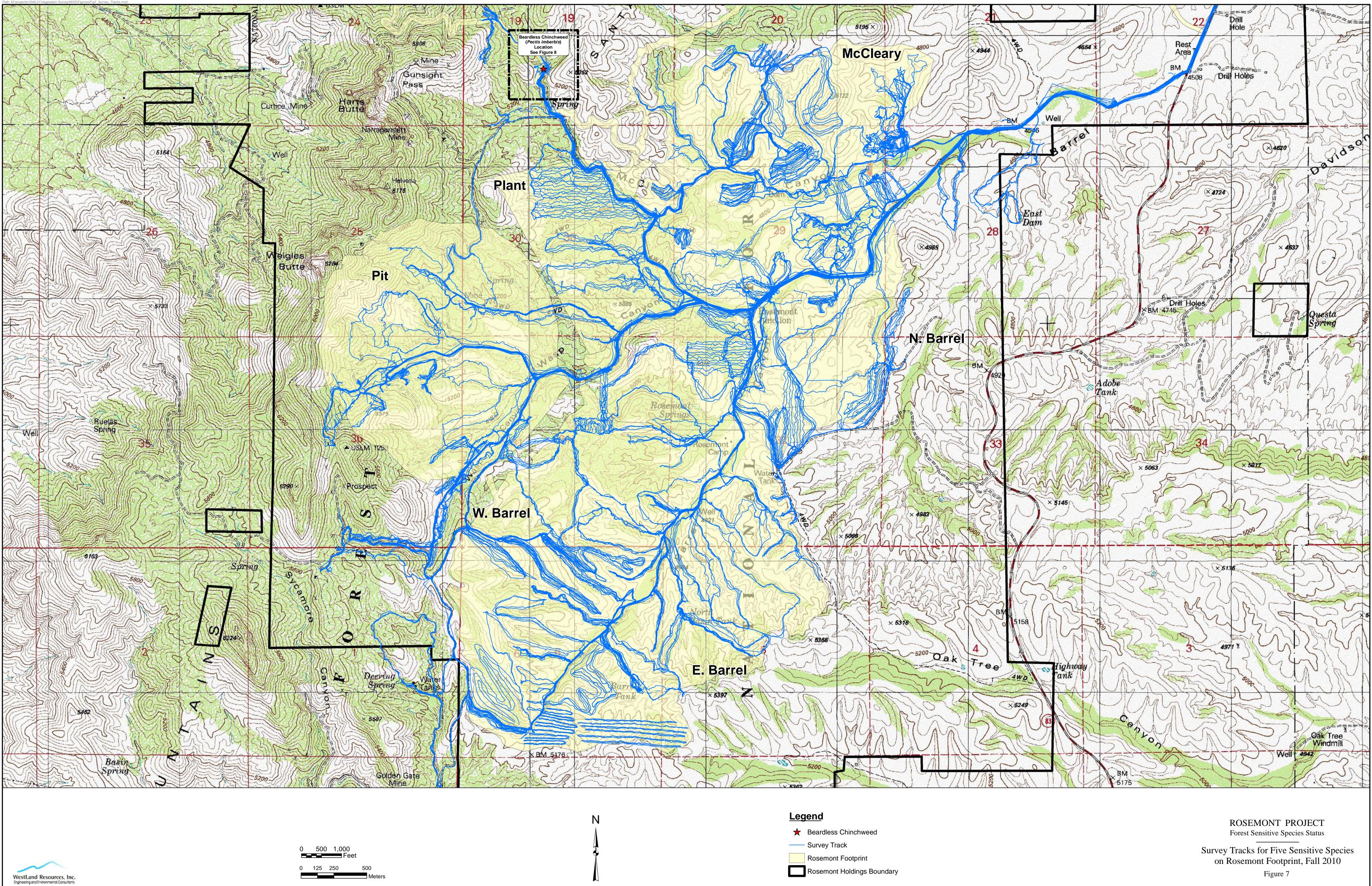


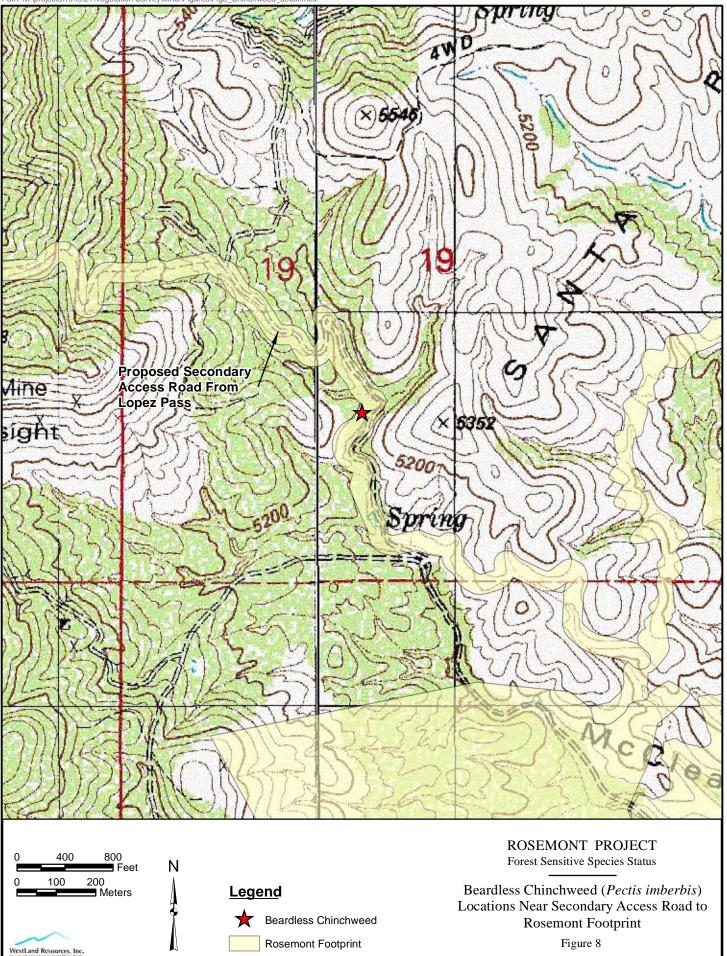












APPENDICES

APPENDIX A

SPECIES DESCRIPTIONS

APPENDIX A-1 Arizona Coralroot *Hexalectris arizonica* – Orchidaceae (Orchid family)

Species Description

- Perennial, herbaceous plant, subterranean except for above-ground, flowering stem pinkish-red or pale pinkish-yellow or pinkish-white, 15-70 cm tall, leafless, spicate, with 9 to 20 flowers that have sheathing bracts instead of leaves (AGFD 2005, Catling and Engel 1993).
- Sepals and petals pale creamy yellow or dull, pale pinkish-purple, with dull pinkish-red, pinkishbrown or pinkish-purple veins and with whitish margins connivent or spreading apically (Catling and Engel 1993), 1.5-2.5 x 2-2.5 cm, sepals recurved at less than a 90 degree angle (AGFD 2005).
- Flowers late July to late August (AGFD 2005).
- Similar to and overlaps mountain ranges with *H. colemanii* (WestLand 2010), in which sepals are revolute with the outer third rolled back to form a complete circle (AGFD 2004).

Distribution

- Pima, Santa Cruz, Cochise, and Yavapai counties (Kennedy and Watson 2010, WestLand 2010)
- Santa Catalina, Dragoon, and Santa Rita mountains
- 3480-6590 feet elevation (AGFD 2005)

Habitat Preference

• On the wooded sides of canyons and canyon bottoms in oak woodlands through mixed oak and conifers, in heavy leaf litter (Coleman 2002)

Current Regulatory Status and Listing History

- No official status with the US Fish and Wildlife Service
- Designated Forest Service Sensitive in 2004

Bibliography

- Arizona Game and Fish Department (AGFD). 2004. *Hexalectris revoluta*. Unpublished abstract compiled and edited by the Heritage Data Management System, Arizona Game and Fish Department, Phoenix, AZ. 5 pp.
- Arizona Game and Fish Department (AGFD). 2005. *Hexalectris spicata*. Unpublished abstract compiled and edited by the Heritage Data Management System, Arizona Game and Fish Department, Phoenix, AZ. 6 pp.
- Catling, P.M. and V.S. Engel. 1993. Systematics and distribution of *Hexalectris spicata* var. *arizonica* (Orchidaceae). *Lindleyana* 8: 119-125.
- Coleman, R.A. 2002. The wild orchids of Arizona and New Mexico. Comstock Publishing Associates, a division of Cornell University Press. Ithaca, New York. Pp. 98-102.
- Kennedy, A. and L. Watson. 2010. Species delimitations and phylogenetic relationships within the fully myco-heterotrophic *Hexalectris (Orchidaceae)*. Systematic Botany: 35(1): 64-67.
- WestLand Resources, Inc. 2010. Field surveys for *Hexalectris colemanii* in southeastern Arizona. Accessed on October 8, 2010 at: http://rosemonteis.us/techreports/westland_hexalectris.pdf.

List of records for *Hexalectris arizonica* Catling & V.S. Engel

Hexalectris ariz	Hexalectris arizonica Catling & V.S. Engel							
Source and Accession #	Date Collected:	Habitat:	Locality:					
ARIZ 247753	01 Aug 1982	Among boulders in pine-oak woodland	Pima Co.: Along the Rincon Peak Trail, Rincon Mtns, 6,001'					
ARIZ 141186	05 Aug 1958		Cochise Co.: U.S. Forest Service fenced administrative plot in lower Pinery Canyon at junction of Pima Canyon Road, Chiricahua Mtns					

ARIZ = University of Arizona Herbarium, ASU = Arizona State University Vascular Plant Herbarium, DES = Desert Botanical Garden Herbarium Collection, UCR = University of California, Riverside Plant Herbarium, NY = New York Botanical Garden, USON = Herbario de la Universidad de Sonora (DICTUS), UNM = University of New Mexico Herbarium

APPENDIX A-2 Arizona Manihot Manihot davisiae – Euphorbiaceae (Spurge family)

Description

- Perennial herb with underground tuber, palmately compound leaves 6-19cm long including petiole, primary leaf lobes broadly lobed toward the apex
- Monoecious flowers on spike with staminate flowers above and pistillate flowers below, no petals
- Flowers July-August (Arizona Rare Plant Committee [ARPC] 2001)

Distribution

- Arizona: Pima and Santa Cruz counties
- Las Guijas Mountains (Arizona State University Herbarium), Baboquivari and Santa Catalina mountains, canyons of Santa Rita Mountains, 3500-4000 feet elevation (ARPC 2001).
- Also in Sonora and Chihuahua, Mexico and New Mexico (Herbaria at Arizona State University, Universidad de Sonora, University of Arizona, University of California Riverside, and University of New Mexico). Distribution of *M. davisiae* and *M. angustiloba* seems to follow altitudinal lines (Croizat 1942).

Habitat Preference

• Limestone slopes (ARPC 2001), stony slope (Croizat 1942).

Current Regulatory Status and Listing History

- No status with the US Fish and Wildlife Service
- Forest Service Sensitive
- No status with Arizona Native Plant Law

Bibliography

Arizona Rare Plant Committee (2001). Arizona rare plant field guide: a collaboration of agencies and organizations. Washington: U.S. Government Printing Office.

Arizona State University Herbarium. Accessed online at: http://swbiodiversity.org

Croizat, L. 1942. A sudy of Manihot in North America. Journal of the Arnold Arboretum XIII: 216-225.

Universidad de Sonora Herbarium. Accessed online at: http://swbiodiversity.org

University of Arizona Herbarium. Accessed online at: http://swbiodiversity.org

University of California Riverside Herbarium. Accessed online at: http://swbiodiversity.org

University of New Mexico Herbarium. Accessed online at: http://swbiodiversity.org

Manihot davisid	e Croziat		
Source and Accession #	Date Collected:	Habitat:	Locality:
ARIZ 330274	28 Sep 1996	Foothills thornscrub on top of steep volcanic hill	Mexico; Sonora; Navojoa Municipio ca. 2 km north of Teachive, southwest end of Cerro Terucuchi, 26.8002780 - 109.2344440, 459'
ARIZ 192633	05 Sep 1974	Low shrubs on rocky hillside, east side of stream	Pima Co.: 0.1 miles below Molino Basin parking lot; Santa Catalina Mtns, 32.3356000 -110.6965000 (±500 m), 3,999'
ARIZ 1 31976	01 Sep 1941	Rocky hillside	Mexico; Sonora; 2.5 miles east of main highway between La Palma and Cienequita
ARIZ 206915	23 Aug 1977	Top of limestone hill	Santa Cruz Co.: South of Agua Caliente Canyon at the southwest end of the Santa Rita Mtns, 31.6882000 - 110.9614000 (±3000 m)
ARIZ 391805	11 Aug 2008	Beside a rock outcrop	Pima Co.: Catalina Mtns, Molino Basin, AZ trail near the road by the group ramada, 32.3345830 -110.6949330, 4,324'
ARIZ 391644	17 Jun 2008		Pima Co.: Catalina Mtns, Molino Basin, Arizona trail near the road past the group picnic area. One large plant by a rocky outcrop in Desert Grassland, 32.3333330 -110.6950000, 4,390'
ARIZ 391645	17 Jun 2008	One plant here	Pima Co.: Catalina Mtns, Molino Basin parking lot. Scattered herbaceous perennial, 32.3370670 -110.6914170, 4,324'
ARIZ 347189	05 Sep 1998	Unmodified hillslopes of basaltic hill at the archaeological site of Juanaquena	Mexico; Chihuahua, 7 km NE of the town of Janos, UTM 342460 mE 0774700 mN Zone 12S, 4,856'
ARIZ 70289	12 Aug 1908		Pima Co.: St. Catalina Mtns, Sabino Canyon Trail, Near the House, 32.3327000 -110.7908000 (±2000 m)
ARIZ 70288	11 Aug 1906		Pima. Co.: St. Catalina Mtns Carillos Research
ARIZ 99432	03 Aug 1932		Pima Co.: Baboquivari Canyon, 31.7834000 - 111.6240000 (±3000 m) -
ARIZ 369827	11 Aug 1985	Rhyolite mountain with desert-subtropical scrub ecotone	Mexico; Sonora; Guaymas Municipio Microondas Avispas, Sierra Baviso, south end of Sierra Libre; 11 km by road (Mex 15) south of La Pintada (ca 60 km by road south of Hermosillo) and 6 km by road eastward from highway, 28.4833300 - 111.0333330, 1,969'
ARIZ 334431	19 Jul 1993	Sinoloan thornscrub; Alvordia congesta, Croton sonorae, and Bursera laxiflora	Mexico; Sonora; Mesa Masiaca vicinity. Summit of Mesa Masiaca microwave tower. 6.5 km (by air) west-northwest of San Jose Masiace, 2.5 km (by air) northeast of Mexico 15. N29 62 400m E6 69 100m, 26.7816670 -109.2950000, 656'
ARIZ 70280	17 Jul 1938		Mexico; Sonora; Bavispe Municipio, Santa Rosa Canyon, near Bavispe

Source and Accession #	Date Collected:	Habitat:	Locality:
ARIZ 213561	15 Aug 1978	Fouquieria, Erythrina, Opuntia	Pima Co.: Florida Canyon, behind Santa Rita Experimental Range headquarters, Santa Rita Mountains, 31.7666000 - 110.8495000 (±1000 m), 4,400'
ARIZ 206489	17 Jul 1977		Mexico; Sonora; Magdalena Municipio, Palm Canyon, 17 m SE o fMagdalena, Cerro Cinta de Plata
ARIZ 243773	14 Aug 1983	On rocky slopes above wash	Mexico; Sonora; Magdalena Municipio, Palm Canyon, about 17 miles southeast of Magdalena on road to Cucurpe, Cerro Cinta de Plata, 30.3500000 -110.8000000, 3,937'
ARIZ 301542	08 Oct 1992	Sinaloan thornscrub on steep, rugged basalt slopes	Mexico; Sonora; Mesa Masiaca along road to microwave tower, 6.5 km (by air) west-northwest of San Jose de Masiaca, 2.5 (by air) northeast of Mexico 15, 26.7677780 -109.2858330, 656'
ARIZ 320552	29 Sep 1995	Foothills thornscrub on basalt lava bedrock	Mexico; Sonora; Navojoa Municipio, Base of Cerro (Mesa) Masiaca on road to microwave tower, 1.3 mi. east of Mexico 15 (southeast of Navojoa), 26.7763890 -109.3083330, 328'
ARIZ 243044	14 Aug 1983		Mexico; Sonora; Palm Canyon, about 17 mi SE of Magdalena, on road to Cucurpe, Cerro Cinta de Plata, 30.3500000 - 110.8000000
ARIZ 70287	14 Aug 1910	Stony slopes	Pima Co.: Along Soldiers Canyon trail, Soldier Canyon, Santa Catalina Mtns, 32.4302800 -110.7047200
ARIZ 337804	02 Sep 1996	Uncommon in rocks below the road; Desertscrub/thornscrub	Mexico; Sonora; Guaymas Municipio, Sierra Libre, ca. 2 km. (by road) east of the junction with MEX 15 along the road leading to Microondas Las Avispas, 28.4805560 -110.0286110, 984'
ASU 87929	08 Sep 1976	SW slope, bottom of small steep-walled canyon; Palo Verde and Saguaro	Pima Co.: Catalina Mtns, Bear Canyon Rd., 1.4 mi above Coronado National Forest boundary, 31.7175007 -111.6500015
ASU 107691	19 Aug 1979	One plant in detritus filled crevice of granite boulder in steep gully above intermittent stream in Desert Grassland; <i>Quercus, Prosopis, Mimosa, Fouquieria, Haplophyton</i>	Pima Co.: 4 miles north of Arivaca in the Las Guijas Mtns, Sec. 9 of R 10E, T 21 south of the Salt and Gila River Baseline and Meridian, 31.6158009 -111.3259964, 3,950'
USON 11018	11 Aug 1985		Mexico; Sonora; Municipio de Guaymas, Microondas Avispas, Sierra Basviso, south end of Sierra Librea; 11 km by road (Mex 15) south of La Pintada (ca 60 km by road south of Hermosillo) and 6 km by road eastward from highway, 28.4833330 - 111.0333330, 1,969'
USON 06999	29 Jul 1989		Mexico; Sonora; Etchojoa Basconcobe, 26.9522220 - 109.6716670

Source and Accession #	Date Collected:	Habitat:	Locality:
USON 07000	29 Sep 1995		Mexico; Sonora; Navojoa, Base of Cerro (Mesa) Masiaca on road to microwave tower, 1.3 mi east of Mexico 15 (Southeast of Navojoa), 26.7763890 -109.3083330, 328'
UCR 57567	20 Sep 1982		Mexico; Sonora; Palm Canyon, 15.5 miles, by dirt road, from Magdalena to Cucurpe, SE of Mex. Hwy 15 at Magdalena, SW slopes of Cerro Cinta de Plata, 3,842'
UNM 37880	15 Jul 1964	Around man-made pond near house	New Mexico: Hidalgo, 31.3501330 -108.3190433 (±1138 m), WGS84, 4,872'

ARIZ = University of Arizona Herbarium, ASU = Arizona State University Vascular Plant Herbarium, DES = Desert Botanical Garden Herbarium Collection, UCR = University of California, Riverside Plant Herbarium, NY = New York Botanical Garden, USON = Herbario de la Universidad de Sonora (DICTUS), UNM = University of New Mexico Herbarium

APPENDIX A-3

Bartram Stonecrop

Graptopetalum bartramii - Crassulaceae (Orpine family)

Species Description

- A perennial succulent with solitary or few 7-16 cm wide rosettes of 15-70 basal leaves on a stem 1-3 cm thick with distinctive leaf shape
- Somewhat glaucous, smooth leaves are cuneate-oblanceolate to obovate, acuminate, 3-9 cm long, 1-4 cm wide, and 2-4 mm thick
- Annual floral stems are 30 cm tall, with 5-15 leaves, 7-18 branches up to 8 cm long,
- 1-6 flowers per stalk with 4-18-mm-long pedicels
- Flowers are 5-merous, sepals triangular-lanceolate, 2-6 mm long and 1.5-2.5 mm wide
- The corolla is 19-28 mm wide with a 3-3.5 mm long tube
- The pistils abruptly narrowed to styles 0.5-1 mm long
- Flowering occurs August February (Moran 1994)

Habitat

- Rock crevices and gravelly slopes in mountains (Moran 1994)
- Specimens have been collected on lower canyon slopes and along banks of washes, in shallow soil and thin oak duff on bedrock outcrops, sometimes restricted to north-facing slopes
- Substrates from which they have been collected include granitic hills and along granite-limestone interface
- Suitable habitat is found in isolated pockets
- Elevation range of 3900-6700 feet (Moran 1994)
- In association with scrub oaks (Kearney and Peebles 1960), oak, pine-oak woodland, grassland, Madrean evergreen woodland communities (Center for Biological Diversity [CBD] 2010), oakpinyon pine association, riparian oak woodland, and in rock with *Selaginella* (Herbaria at Arizona State University [ASU] and University of Arizona [UA])
- Other associated plants include *Agave schottii and A. palmeri, Opuntia, Fouquieria, Dasylirion, Yucca, coral bean, silk tassel, and Eriogonum wrightii*

Distribution

- Known only from southern Arizona and northern Mexico (Kearney and Peebles 1960)
- Cochise, Pima, and Santa Cruz counties, Arizona, and Sonora and Chihuahua, Mexico (Moran 1994, Van Devender and Reina 2005).
- Found in the Patagonia, Tumacacori, Baboquivari, Santa Rita, Dragoon, Mule, Rincon, and Chiricahua mountains in Arizona (Arizona Game and Fish Department [AGFD] 2001).
- Specimens from the Atascosa Mountains are also on file at the ASU and UA Herbaria, and one from the Empire Mountains is at the UA Herbarium.
- AGFD Heritage Data Management System record within 1 mile of Rosemont.
- The UA and ASU Herbaria specimens from the Santa Rita Mountains include Gardner Canyon, Sweetwater Spring in Cave Creek (a tributary of Gardner Canyon), Madera Canyon, and Sycamore Canyon (a tributary of Box Canyon – but specimen sheet contains inconsistent location information), the latter of which is the nearest record to the mine project site, if it is a correct location.

Other

The CBD (2010) cites threats to the species are mainly collection and mining. They noted additional threats include grazing and pedestrian recreation trampling, OHVs, buffelgrass, herbicide application against illegal drugs, road construction, agricultural clearing, border patrol, rodent uprooting, cattle herbivory, floods, and drought (citing WestLand 2007).

Current Regulatory Status and Listing History

- No status with the US Fish and Wildlife Service
- Salvage Restricted by the Arizona Native Plant Law
- Forest Service Sensitive and Bureau of Land Management Sensitive (AGFD 2001)
- Petitioned for listing in 2010 (CBD 2010)

Bibliography

- Arizona Game and Fish Department. 2001. *Graptopetalum bartramii* (Bartram stonecrop) Unpublished abstract compiled and edited by the Heritage Data Management System, Arizona Game and Fish Department, Phoenix, AZ. 4 pp.
- Arizona Rare Plant Committee. 2001. Arizona rare plant field guide: a collaboration of agencies and organizations. Washington: U.S. Government Printing Office.
- Arizona State University Herbarium. Accessed online at: http://swbiodiversity.org
- Center for Biological Diversity. 2010. Petition to list two Arizona plants from the Sky Islands as Threatened or Endangered under the Endangered Species Act.
- Kearney, T.H. and R.H. Peebles. 1960. Arizona Flora. University of California Press. Berkeley and Los Angeles, CA.
- Moran, R. 1994. Crassulaceae stonecrop family. Journal of the Arizona-Nevada Academy of Science 27:190-194.
- New York Botanical Garden. Accessed online at: http://swbiodiversity.org.
- Rose, J.N. 1926. *Graptopetalum bartramii*. Addisonia 11(1):1-2, pl.253. Accessed at: http://www.biodiversitylibrary.org.
- US Fish and Wildlife Service. 2010.
- University of Arizona Herbarium. Accessed online at: <u>http://swbiodiversity.org</u> and visited for additional information.
- Van Devender, T.R. and A.L. Reina. 2005. The forgotten flora of la Frontera. USDA Forest Service Proceedings RMRS-P-36.

Graptopetalum	<i>bartramii</i> Rose				
Source and Accession #	Date Collected:	Habitat:	Locality:		
ARIZ 275171	09 Oct 2007	Granitic hills, north-facing slope; Agave Schottii	Pima Co.: Empire Mtns, ca 1.6 mi east of Hwy 83 on first left south of south Old Sonoita Highway turnoff, 31.9117355 - 110.6353683, 4,147'		
ARIZ 95792	21 Nov 1924		Santa Cruz Co.: Flax Canyon, Patagonia Mtns, 31.5000000 - 110.7750000		
ARIZ 174680	16 Nov 1956		Santa Cruz Co.: Sycamore Canyon, 31.3649999 -110.7756000 (±500 m)		
ARIZ 259415	29 Aug 1985	On local edges along granite-limestone interface; <i>Opuntia</i> , <i>Fouquieria</i> , <i>Pinus</i> , <i>Agave</i> , <i>Dasylirion</i> , <i>Yucca</i> , and grasses	Cochise Co.: Dragoon Mtns, just SE of Sheepshead pass on steep south-facing slope, 31.8682000 -109.9892000 (±1000 m), 6,152'		
ARIZ 95793	25 Sep 1927		AZ: Plant grown in greenhouse		
ARIZ 247671	26 Sep 1982	In shallow soil on bedrock outcrops	Pima Co.: Saguaro National Park, Rincon Mtns, Manning Camp Trail, 32.1916670 -110.5916670 (±6000 m), 5,259'		
ARIZ 48935	01 Oct 1940		Santa Cruz Co.: Near Nogales, 31.3404000 -110.9349000 (±1000 m)		
ARIZ 359094	20 Jul 2001	On steep granite knobs, ranging from 20 cm to 4 m above canyon bottom; <i>Sotol, Agave schottii,</i> coral bean, silk tassel	Cochise Co.: Coronado National Forest, Stronghold Canyon, Dragoon Mtns, 31.9049400 -109.9702800, 5,440'		
ARIZ 208156	27 Dec 1970		Cochise Co.: Indian Creek Canyon, near Cochise Head, Chiricahua Mtns, 31.9193000 -109.9862000 (±5000 m), 5,699'		
ARIZ 368186	24 Sep 2001		Pima Co.: Saguaro National Park, Rincon Mountain District, 32.1679400 -110.5263300, 6,598'		
ARIZ 234479	22 Oct 1981		Santa Cruz Co.: Penasco Canyon, Atascosa Mtns, 31.3992000 - 111.1898000 (±1000 m), 3,901'		
ARIZ 95791	19 Jan 1935	Quercus	Santa Cruz Co.: Flux Canyon, Patagonia Mtns, 31.4985000 - 110.7734000 (±500 m), 4,498'		
ARIZ 35901	31 Dec 1972	Rocky crevices or thin oak duff	Santa Cruz Co.: Sycamore Canyon, N. slope at confluence of Penasco Canyon, Tumacacori Mtns, 31.4000000 -111.2000000, 3,937'		
ARIZ 134028	06 Feb 1960	Oak-pinyon pine association	Pima Co.: Gardner Canyon, Santa Rita Mtns, 31.7608000 - 110.6169000 (±10000 m), 5000'		
ARIZ 277167	30 Jan 1954	Riparian Oak-woodland; common on rock lower canyon slopes with <i>Selaginella</i>	Santa Cruz Co.: Flux Canyon, Patagonia Mtns, 31.4985000 - 110.7734000 (±500 m)		
ARIZ 383706	30 Jan 1955	Common on banks of streams of lower part of rocky, narrow and deep canyon, oak woodland; <i>Selaginella</i>	Santa Cruz Co.: Flux Canyon, Patagonia Mtns		
ARIZ 328694	23 Jun 1988	On rocks just above canyon bottom; <i>Eriogonum wrightii</i> , <i>Agave palmeri</i>	Pima Co.: Sycamore Canyon (tributary of Box Canyon), Santa Rita Mtns, 32.2052800 -110.4850000, 5000'		

List of records for Graptopetalum bartramii Rose

Source and Accession #	Date Collected:	Habitat:	Locality:
ARIZ 362393	12 Sep 2002	On rock walls in shady canyon	Mexico; Sonora; Nogales, Sierra Las Avispas, 14.6 km W of Mex 15, on SON 43 (to Saric), Mpio. Nogales, Son. 31.1222200 -111.0694000
ASU 235579	14 Oct 1997	Growing along bank of a wash	Santa Cruz Co.: Madera Canyon, 31.7157993 -119.8750000, 5,600'
	14 Oct 1997	Along bank of a wash	Santa Crua Co.: Sweetwater Spring, 31.7150002 -110.7910004, 5,600'
ASU 27991	06 Oct 1967	Rocky canyon in oak woodland area	Santa Cruz Co.: Sycamore Canyon, 31.4060001 -111.2020035, 3,501'
ASU 86287	20 Jul 1975	Oak-pine woods	Cochise Co.: Echo Canyon, upper portion of Echo Creek between dam and parking lot, 6,699'
NY 387950			Arizona, 'Flowering prop. house.'
NY 387949	21 Nov 1924		Santa Cruz Co.: Flux Canyon, Patagonia Mtns

ARIZ = University of Arizona Herbarium, ASU = Arizona State University Vascular Plant Herbarium, DES = Desert Botanical Garden Herbarium Collection, UCR = University of California, Riverside Plant Herbarium, NY = New York Botanical Garden, USON = Herbario de la Universidad de Sonora (DICTUS), UNM = University of New Mexico Herbarium

APPENDIX A-4 Beardless Chinchweed Pectis imberbis – Asteraceae (Composite Family)

Species Description

- Erect, many-branched, perennial herb from a slender to stout woody caudex; ray corollas 6-11 mm long (Keil 1978)
- 1' to 4' high with yellow flowers and thick, narrow leaves that have visible oil glands
- Achenes usually partly of erect or subulate awns and partly of short squamellae ("beardless") (Phillips et al. 1982 in: Arizona Game and Fish Department [AGFD] 2003)
- Fernald (1897) references reports of a strong terebinthine odor, but Keil (1978) reports detecting no odor in Arizona specimens he examined.
- Flowers August-October (Kearney and Peebles 1960)
- Very difficult to see in field

<u>Habitat</u>

- Sonoran Desert and Mexican Highland sections of Basin and Range Province (AGFD 2003)
- Open grassland and oak grassland 4000-5500' (Arizona Rare Plant Committee [ARPC] 2001), disturbed area (road cuts) 3600-6475' (AGFD 2003)
- Eroded granite, generally steep, southern exposure (AGFD 2003)
- Dominants include Andropogon barbinodis (cane bluestem), Arctostaphylos pungens (point-leaf manzanita), Bothriochloa tenuifolia, Eragrostis sp. (lovegrass), Erythrina flabelliformis (coral bean), Fouquieria splendens (ocotillo), Prosopis velutina (velvet mesquite), Quercus sp. (oak), and Viguiera multiflora var. nevadensis (Nevada viquiera) (AGFD 2003).
- Fishbein and Warren(1994 in: CBD 2010) suggest that natural occurrence includes rocky slopes above arroyos.
- Ecosystem Management Area, Coronado National Forest, Arizona.
- Photo of habitat in Arizona Rare Plant Field Guide (ARPC 2001) shows flat grassland

Distribution

- Cochise, Santa Cruz, and Pima Counties
- 13 known locations in AZ, 8 in Coronado NF (Center for Biological Diversity [CBD] 2010)
- Several Coronado NF populations not confirmed since late 1970s (ARPC 2001)
- Atascosa, Huachuca, Santa Rita, Patagonia, Mtns, and Canelo Hills (ARPC 2001)
- Also Coronado NM, Audubon Research Ranch, possibly Ft Huachuca (AGFD 2003)
- Cited as having extremely broad range (AGFD 2003) but rarest U.S. Pectis (ARPC 2001)
- Known within 3 miles of Rosemont footprint (AGFD 2010 in: CBD 2010)

Current Regulatory Status and Listing History

- Petitioned for listing under the Endangered Species Act in 2010 (Center for Biological Diversity [CBD] 2010).
- *Pectis imberbis* has no official status with the US Fish and Wildlife Service and but is considered a Species of Concern by them (CBD 2010)
- Forest Service Sensitive (AGFD 2003)

<u>Other</u>

Threatened mainly by grazing, road maintenance (AGFD 2003), as well as OHVs, mining (CBD 2010)

Bibliography

Arizona Game and Fish Department. 2003. *Pectis imberbis* (beardless chinchweed). Unpublished abstract compiled and edited by the Heritage Data Management System, Arizona Game and Fish Department, Phoenix, AZ. 5 pp.

Arizona Game and Fish Department. 2010. Heritage Data Management System.

- Arizona Rare Plant Committee. 2001. Arizona rare plant field guide: a collaboration of agencies and organizations. Washington: U.S. Government Printing Office.
- Center for Biological Diversity. 2010. Petition to list two Arizona plants from the Sky Islands as Threatened or Endangered under the Endangered Species Act.
- Fishbein, M. and P. Warren. 1994. Population studies of sensitive plants of the Lone Mountain Ecosystem Management Area, Coronado National Forest, Arizona.
- Fernald, M.L. 1897. A systematic study of the United States and Mexican species of *Pectis*. Proc. Am. Acad. 33: 57 86.
- Keil, D.J. 1978. Revision of Pectis section Pectidium (Compositae: Tageteae). Rhodora 80:135-146.
- Kearney, T.H. and R.H. Peebles. 1960. Arizona Flora. University of California Press. Berkeley and Los Angeles, CA.
- Phillips, A.M. III, B.G. Phillips, L.T. Green III, J. Mazzoni and N. Brian. 1982. Status report on *Pectis imberbis* Gray. For U. S. Fish and Wildlife Service. Albuquerque, New Mexico. 13 pp.

List of records for Beardless Chinchweed – Pectis imberbis.

Pectis imberbis	A. Gray, Asteraceae					
Source and Accession #	Date Collected:	Habitat:	Locality:			
ARIZ 202106	09 Sep 1976	Grassland with oak and manzanita	Santa Cruz Co.: between Pena Blanca and Ruby (AZ 289) 2 mi. W of stream crossing from Pena Blanca Lake			
ARIZ 76927	13 July 1949		Santa Cruz Co.: along bank of the Nogales-Ruby Road near the start of the Atascosa Peak Trail, 4700'			
ARIZ 305151	06 Sep 1992		Sheet missing from herbarium			
ARIZ 102023	30 Sep 1950	Rocky soil on hillside, oak woodland association	Santa Cruz Co.: base of Atascosa Peak, Atascosa Mtns 23 mi. NW of Nagales, 4400'			
ARIZ 151312	09 Sep 1961	Timbered south-facing slope and in more open spaces	Cochise Co.: Coronado National Monument			
ARIZ 306821	03 Oct 1993					
ARIZ 26894	30 Sept 1944	Scattered along roadside banks	Santa Cruz Co.: Atascosa Mtns, 13 mi. from Nogales on Nogales-Ruby Road, 4300'			
ARIZ 93071	03 Oct 1937		Santa Cruz Co.: Sunnyside to Elgin, 5450'			
ARIZ 93073	24 Aug 1940		Santa Cruz Co.: Patagonia Mtns, 5450'			
ARIZ 172938	14 Aug 1962		Santa Cruz Co.: Below Summit Motor Way near Sonora border, Atascosa Mtns			
ARIZ 279786	14 Aug 1988	Roadside	Santa Cruz Co.: 3.7 mi. W of Pena Blanca Lake on Ruby Road, Atascosa Mtns, ~4800', T23S, R12Em, S30 NE ¹ / ₄			
ARIZ 93072	07 Aug 1927		Nogales			
ARIZ 293303	02 Sep 1988	Open oak woodlands and along stream	The Research ranch, 61 mi. SSE of Tucson and 6 mi. S of Elgin: Post Canyon, ~4800-4900'			
ARIZ 83318	06 Sep 1940		N of Horconcitos, Huachinera region of Rio Bavispe, Sonora, Mexico			
ARIZ 119858	15 Aug 1040		Cañon de Petaquilla, Mexico			
ARIZ 24667	26 Sep 1935	Steep oak slope, Upper Sonoran	Guasaremos, Rio Mayo, Chihuahua, Mexico			
ARIZ 24669	01 Oct 1933	Warm hillside, canyon, Upper Sonoran	Canyon Estrella, Distr. Alamos, Sonora, Mexico			
ARIZ 24668						
ARIZ 24666	09 Sep 1936	Upper Sonoran, oak savanna, rising out of tall and thriving grass	Batopilillas, Rio Mayo, Chihuahua, Mexico			
ARIZ 272007	26 Oct 1934	Upper Sonoran hill slopes and canyons	Los Conejos, Rio Mayo, Sonora, Mexico			
ASU 163546	31 August 1989	Oak, pinyon, juniper	USA; Arizona; Cochise County			

Source and Accession #	Date Collected:	Habitat:	Locality:
ASU 196185	15 September 1990	Oak grassland	USA; Arizona; Cochise County
ASU 78470	06 September 1975	Hillside in grassland area Oak, Ocotillo, manzanita, coral bean	USA; Arizona; Santa Cruz County
ASU 77861	06 September 1975	Oak-Mimosa grassland area; on rocky roadcut	USA; Arizona; Santa Cruz County
ASU 77862	06 September 1975	Oak-Mimosa grassland area; on rocky roadcut	USA; Arizona; Santa Cruz County
ASU 77860	06 September 1975	Oak-Mimosa grassland area; on rocky roadcut	USA; Arizona; Santa Cruz County
ASU 36161	19 September 1970	Grassland	USA; Arizona; Santa Cruz County
ASU 87697	09 September 1976	Grassland Oak, manzantia	USA; Arizona; Santa Cruz County
ASU 26012	18 August 1966	Hillside	USA; Arizona; Santa Cruz County
ASU 211297	06 September 1992	Quercus emoryi, Q arizonica, Nolina	USA; Arizona; Cochise County
ASU 208676	03 October 1993	S-facing slope on rocky soil and roadcut in oak woods Quercus emoryi, Juniperus deppeana, Bouteloua curtipendula, B hirsuta, Heteropogon contortus	USA; Arizona; Cochise County
DES 15127	09 September 1976	grassland with oak and manzanita	USA; Santa Cruz
DES 2905	19 September 1970	grassland	USA; Santa Cruz
DES 29345	11 September 1985	Roadside, on roadcut slope, soil powdery white <i>Prosopis</i> , <i>Quercus</i> , <i>Mimosa dysocarpa</i> , <i>Agave parviflora</i>	USA; Santa Cruz
UCR-54718	14 August 1988	perennial on roadside	USA; Arizona; Santa Cruz
UCR-42089	11 September 1985	Roadside, on roadcut slope, soil powderywhite, with Prosopis, Quercus, Mimosa dysocarpa, Agave parviflora locally common on slope	USA; Arizona; Santa Cruz
NY 230916	1851	isotype	Mexico; Sonora

ARIZ = University of Arizona Herbarium, ASU = Arizona State University Vascular Plant Herbarium, DES = Desert Botanical Garden Herbarium Collection, UCR = University of California, Riverside Plant Herbarium, NY = New York Botanical Garden, USON = Herbario de la Universidad de Sonora (DICTUS), UNM = University of New Mexico Herbarium

APPENDIX A-5 Coleman's Coralroot *Hexalectris colemanii* – Orchidaceae (Orchid family)

Species Description

- Perennial, herbaceous plant, subterranean except for above-ground, maroon flowering stem that is leafless, spicate, 40 to 50 cm tall, with 10 to 20 flowers that have sheathing bracts instead of leaves (AGFD 2004).
- Flowers pale pink to rose-tan to whitish, 2.1 cm x 2.0 cm x 1.8 cm. Sepals pale rose-tan with light veining, revolute with the outer third rolled back to form a complete circle (AGFD 2004).
- Flowers May-June (AGFD 2004).
- Similar to and overlaps mountain ranges with *H. arizonica* (WestLand 2010), in which sepals are recurved at less than a 90 degree angle (AGFD 2005).

Distribution

- Pima, Santa Cruz, and Cochise counties (WestLand 2010)
- Baboquivari, Santa Rita, and Dragoon mountains; Baboquivari population not confirmed since 1981 (WestLand 2010)
- 4500-5200 feet elevation (AGFD 2004)

Habitat Preference

• Edges of the canyon bottoms and on hillsides leading up from the canyon, often under oaks (*Quercus* spp.) in heavy leaf litter or very thin humus layers (Coleman 2002, WestLand 2010).

Current Regulatory Status and Listing History

- No official status with the US Fish and Wildlife Service, but petitioned for listing in September 2010 (CBD 2010). Prior to the taxonomic change separating *H. colemanii* from *H. revoluta* (Kennedy 2009, Kennedy and Watson 2010), the USFWS determined that listing *H. revoluta* may be warranted (74 FR 66866), although that determination does not automatically apply to *H. colemanii*.
- *H. revoluta* was listed as a Forest Service (FS) Sensitive Species in 2004 and Bureau of Land Management (BLM) Sensitive in 2005, also prior to the taxonomic change. It is therefore likely that the sensitive designations for both agencies apply to *H. colemanii*.
- No status under the Arizona Native Plant Law.

References

- Arizona Game and Fish Department (AGFD). 2004. *Hexalectris revoluta*. Unpublished abstract compiled and edited by the Heritage Data Management System, Arizona Game and Fish Department, Phoenix, AZ. 5 pp.
- Arizona Game and Fish Department (AGFD). 2005. *Hexalectris spicata*. Unpublished abstract compiled and edited by the Heritage Data Management System, Arizona Game and Fish Department, Phoenix, AZ. 6 pp.
- Center for Biological Diversity. 2010. Petition to list Coleman's coralroot *Hexalectris colemanii* as threatened or endangered under the Endangered Species Act [Online]. Available: <u>http://www.biologicaldiversity.org</u>
- Coleman, R.A. 2002. The wild orchids of Arizona and New Mexico. Comstock Publishing Associates, a division of Cornell University Press. Ithaca, New York. Pp. 98-102.
- Kennedy, A.H. 2009. Phylogeny and evolution of mycorrhizal associations in the myco-heterotrophic *Hexalectris* Raf. (Orchidae: Epidendroideae). PhD. Dissertation, Miami University, Oxford, Ohio.
- Kennedy, A.H. and L.E. Watson. 2010. Species delimitations and phylogenetic relationships within the fully myco-heterotrophic *Hexalectris (Orchidaceae)*. Systematic Botany: 35(1): 64-67.
- WestLand Resources, Inc. 2010. Field surveys for *Hexalectris colemanii* in southeastern Arizona. Accessed on October 8, 2010 at: http://rosemonteis.us/techreports/westland_hexalectris.pdf.

List of records for Coleman's Coral-root - Hexalectris colemanii Catling

Hexalectris colemanii Catling					
Source and Accession #	Date Collected:	Habitat:	Locality:		
ARIZ 252881	16 Jun 1981	Growing in leaf litter under Quercus oblondifolia in the stream bed in the bottom of Baboquivari Canyon	Pima Co.: in the Baboquivari Mtns 12 individuals—this is the westernmost population known for this species. About ½ mile up-canyon from the end of the road, 4,501'		
ARIZ 271012	03 May 1986	In dense litter below Quercus emoryi	Pima Co.: Northern Santa Rita Mountains, McCleary Canyon, 5,000'		

ARIZ = University of Arizona Herbarium, ASU = Arizona State University Vascular Plant Herbarium, DES = Desert Botanical Garden Herbarium Collection, UCR = University of California, Riverside Plant Herbarium, NY = New York Botanical Garden, USON = Herbario de la Universidad de Sonora (DICTUS), UNM = University of New Mexico Herbarium

APPENDIX A-6 Santa Rita Mountain Yellowshow Amoreuxia gonzalezii - Bixaceae (Lipsticktree family)

Species Description

- Small herbaceous perennial, up to 8 cm (3.2 in) tall with tuberous rootstock.
- Alternate, long-petioled, 5-7 parted leaves.
- Flowers bilaterally symmetrical, 5-petaled, bright yellow-orange with carmine spots at base, or pale salmon, closing after midday.
- Flowering triggered by mid-summer rain, late July-September, fruits mature September-mid October.
- Overlaps with the similar A. palmatifida and could be confused with Manihot (AGFD 2003).

Habitat Preference

- Rocky, limestone hillsides in Arizona and fine granitic, low soils (ARPFG 200x), decomposed granite on slopes in Sonora; in full sun on open, south- and southwest-facing slopes (AGFD 2003).
- Associated species in Arizona include Eysenhardtia, Erythrina, Cercidium floridum, Tecoma, Agave schottii, Heteropogon, Fouquieria, Calliandra, Opuntia ssp., Krameria, Janusia gracilis, Agave palmeri and Hibiscus coulteri (AGFD 2003).

Distribution

Pima and Santa Cruz counties, Santa Rita Mountains and Baboquivari Mountains, 4200-4500 feet elevation (ARPFG 2001), Sonora and probably Baja California, Mexico; one population on a single limestone outcrop known in Arizona (AGFD 2003). SEINet shows collection from two locations in Arizona.

Current Regulatory Status and Listing History

- No status with the US Fish and Wildlife Service
- Highly Safeguarded by the Arizona Native Plant Law
- Forest Service Sensitive

Other

Herbivory cited as the major threat, due to its limited range and high palatability to cattle (AGFD 2003).

Bibliography

- Arizona Game and Fish Department. 2003. *Amoreuxia gonzalezii* (Santa Rita yellowshow). Unpublished abstract compiled and edited by the Heritage Data Management System, Arizona Game and Fish Department, Phoenix, AZ. 5 pp.
- Arizona Rare Plant Committee. 2001. Arizona rare plant field guide: a collaboration of agencies and organizations. Washington: U.S. Government Printing Office.

SEINet. http://swbiodiversity.org/seinet/taxa/index.php?taxon=2422

Amoreuxia gonz	zalezii Sprague & Rile	ey				
Source and Accession #	Date Collected:	Habitat:	Locality: Mexico; Sonora; 1.5 km southwest of Santa Ana on road to Guadalupe Tayopa, 28.3816670 - 109.1583330, 2,543' Mexico; Sonora; 13.7 mi by Tecolote Rd. (1.2 mi N. of El Oasis) W of Mex. Hwy 15, about ½ mi. N of road at base of quartz outcrop, 29.7908330 -111.2619440, 2,362' to 2,428' Mexico; Sonora; 17 mi. E of Magdalena Mexico; Sonora; 7 miles south of Santa Ana			
ARIZ 331684	09 Sep 1996	Rocky canyon with <i>Populus brandegei</i> , tropical deciduous forest on slopes, on rocky slope				
ARIZ 240055	06 Aug 1982	Sonoran desertscrub; Olneya tesota, Mimosa laxiflora, Fouquieria diguettii, Stenocereus thurberi	Oasis) W of Mex. Hwy 15, about ¹ / ₂ mi. N of road at base of			
ARIZ 75535	11 Sep 1934		Mexico; Sonora; 17 mi. E of Magdalena			
ARIZ 131938	26 Aug 1941	Rocky hillside of fractured shale and quartz nodules and intrusives	Mexico; Sonora; 7 miles south of Santa Ana			
ARIZ 233321	28 Aug 1981	Oak woodland/grassland	Pima Co.: Area of Old Riggs Ranch in Thomas Canyon, E side of Baboquivari Mtns, Baboquivari Peak, 31.7340000 - 111.5750000, 4,199' to 4,498'			
ARIZ 302422	09 Aug 1992		Mexico; Sonora; Guirocoba crossing of Rio Cuchujaqui, 12.3 km (by air) south-southeast of Alamos, 26.9375000 - 108.8833330, 853'			
ARIZ 308452	24 Sep 1983	Tropical deciduous forest / Sinaloan thornscrub transition	Mexico; Sonora; 1 km south of Yocogigua, 26.7861110 - 109.0319440, 525'			
ARIZ 320273	23 Sep 1994	Tropical deciduous forest, on rocky slope	Mexico; Sonora; Arroya El Cobre, near Choquincahui, 26.9800000 -108.6813890, 1,837'			
ASU 183819	14 Aug 1988	Rocky, limestone soil; Agave schottii, Mammillaria grahamii, Heteropogon, Notholaena cochisensis	Santa Cruz Co.: Santa Rita Mtns, foothills called Devil's Cash Box, ridgetop, first ridge north of sadle, 31.6877003 - 110.9520035 (±700 m), 4,301'			
ASU 183818	27 Jul 1989	Limestone; top of ridge, also to N on same ridgetop and S- facing slope at S end of ridge; apparently absent on nearby ridge to S; Agave schottii, Mamillaria grahamii, Heteropogon, Notholawna cochisensis	Pima Co.: Santa Rita Mtns, foothills called Devil's Cash Box, between Forest Service Roads 183 and 184; first ridge top south of Forest Service Road 183, 31.6875000 -111.9329987, 4,301'			
ASU 186469	12 Oct 1991	Steep, S-facing limestone; 75-80° slope; deposited alluvium beneath large cobbles in open; <i>Jatropha cardiophylla</i> , <i>Acacia greggii, Ericameria, Brickellia baccaridea</i> , <i>Vauquelinia californica</i>	Santa Cruz Co.: Foothills of Santa Rita Mtns, Devil's Cash Box, southeast end, 31.6730995 -110.9520035 (±700 m), 4,600'			
USON 01774	24 Sep 1993		Mexico; Sonora; Alamos, 1 km. south of Yocogigua, Municipio de Alamos, 26.7861110 -109.0319440, 525'			

List of records for Santa Rita Yellowshow - Amoreuxia gonzalezii Sprague & Riley

ARIZ = University of Arizona Herbarium, ASU = Arizona State University Vascular Plant Herbarium, DES = Desert Botanical Garden Herbarium Collection, UCR = University of California, Riverside Plant Herbarium, NY = New York Botanical Garden, USON = Herbario de la Universidad de Sonora (DICTUS), UNM = University of New Mexico Herbarium

APPENDIX A-7 Southwestern (Box Canyon) Muhly Muhlenbergia dubioides – Poaceae (Grass family)

Species Description

- Perennial, erect grass, leaves up to 50 cm long and 1-2 mm wide
- Densely tufted panicle up to 35 cm long and 1.5 cm wide, straight awn 3-10 mm long
- Flowers August-November (Gould 1951)
- Similar to and overlaps with *M. rigens*, which is awnless

Distribution

- Pima, Santa Cruz, Cochise, and Yavapai counties
- Baboquivari, Santa Catalina, Santa Rita, Huachuca, Pajarita/Atascosa mountains, Canelo Hills (Arizona Game and Fish Department [AGFD] 2000)
- The Arizona State University Herbarium has one specimen collected in Copper Canyon south of Camp Verde, Prescott National Forest, Yavapai County
- 2800-6000 feet elevation (Arizona Rare Plant Committee [ARPC] 2001)

Habitat Preference

• Rocky slopes in grassland and oak woodland, along stream courses (ARPC 2001) where it can be found in sandy soil (Gould 1951)

Current Regulatory Status and Listing History

- No official status with the US Fish and Wildlife Service
- Forest Service Sensitive (AGFD 2000)

References

- Arizona Game and Fish Department. 2000. *Muhlenbergia dubioides* (Box Canyon muhly). Unpublished abstract compiled and edited by the Heritage Data Management System, Arizona Game and Fish Department, Phoenix, AZ. 3 pp.
- Arizona Rare Plant Committee. 2001. Arizona rare plant field guide: a collaboration of agencies and organizations. Washington: U.S. Government Printing Office.
- Gould, F.W. 1951. Grasses of the Southwestern United States. The University of Arizona Press. Tucson, AZ.

List of records for Southwestern (Box Canyon) Muhly - Muhlenbergia dubioides C.O. Goodding Muhlenbergia dubioides C.O. Goodding

٦

	gia dubioides C.		1
Source and Accession #	Date Collected:	Habitat:	Locality:
ARIZ	30 Sep 1942	South-facing slope, very rocky soil; Desert grassland plant association	Pima Co.: Santa Rita Experimental Station, Box Canyon, 31.8018000 -110.8084000, 4,698'
ARIZ 143014	02 Oct 1939		Pima. Co.: Box Canyon, 31.8083330 - 110.783330 (±2000 m)
ARIZ 109338	20 Sep 1954	Gravelly soil in Riparian Community, stream bed	Pima Co.: Lower end Bear Canyon, 32.3127000 -110.7976000 (±6000 m), 2,799'
ARIZ 62463	06 Oct 1948	Rocky streamside, in partial shade	Pima Co.: Sabino Canyon, Southwestern slopes of the Santa Catalina Mtns, 32.3333330 -110.7976000 (±6000 m), 3,199'
ARIZ 147741	27 Sep 1961	Prospopis sp., and Saguaro	Pima Co.: Lower Bear Canyon Picnic area, Santa Catalina Mtns, near Tucson, 32.3127000 -110.7976000 (±6000 m), 3,199'
ARIZ 330533	28 Nov 1936		Pima Co.: Bear Canyon, Catalina Mtns, 32.3720000 -110.6970000 (±8000 m)
ARIZ 349554	08 Oct 1998	Area of oaks, junipers, and scattered pines. Small colony at edge of a small rocky draw with considerable <i>M. rigens</i>	Cochise Co.: along A-83, ca. 2 km E of the Cochise-Santa Cruz Co. line, 32.1137000 - 109.9217000 (±5000 m), 5,249'
ARIZ 352434	21 Sep 1999	Growing in crevices on rock face, forming clumps, blades involute	Pima Co.: Box Canyon, along Greaterville to Continental Rd., ca. 11 km W of its jct. with AZ-83, 31.8083330 -110.783330 (±2000 m), 4,757'
ARIZ 282748	14 Sep 1986	Growing on precipitous wall	Pima Co.: Box Canyon, Santa Rita Mtns, 31.8083330 -110.783330 (±2000 m), 4,400'
ARIZ 215761	25 Sep 1977	Frequent on the precipitous canyon wall	Pim Co.: Santa Rita Mtns, Box Canyon, on the Greaterville road, 31.8083330 - 110.7833330 (±2000 m), 4,692'
ARIZ 141187	16 Oct 1939		Pima Co.: Box Canyon, 31.8083330 - 110.7833330 (±2000 m)
ARIZ 334536	09 Sep 1937		Santa Cruz Co.: Sycamore Canyon, 31.4166670 -111.1916670 (±5000 m)
ARIZ 241737	24 Sep 1949	Creek bottom	Cochise Co.: Garden Canyon, Huachuca Game Preserve, 31.4666670 -110.3583330 (±3000 m), 5,184' to 6,201'
ARIZ 32639	12 Nov 1945	Rocky sites	Pima Co.: Moristo Canyon, Baboquivari Mtns, 31.7897200 -111.5861100, 5,997'
ARIZ 54476	25 Sep 1938	Wet rocky bank, along road	Pima Co.: Box Canyon, Santa Rita Mtns, 31.8083330 -110.7833330 (±2000 m)
ASU 267317	17 Jun 2003	Creekbed; Salix sp., Quercus sp. (scrub), Mimosa biuncifera, Juniperus sp., Mimulus guttatus, Rhus trilobata, Melilotus sp., Fraxinus velutina	Yavapai Prescott National Forest, South of Camp Verde, Copper Canyon, UTM Zone 12S 414852E 3821663N, 3,901'

Source and Accession #	Date Collected:	Habitat:	Locality:
DES 56317	26 Oct 2005	Semidesert grassland; Muhlenbergia cf. monticola, Muhlenbergia dubioides, Muhlenbergia emersleyi, Muhlenbergia rigens, Gossypium thurberi, Leptochloa dubia, Feracactus wislizeni, Lycurus setosus, Bouteloua chondrosioides, Prosopis velutina, Dasylirion wheeleri, Eragrostis lehmanniana, Eragrostis intermedia, Bouteloua curtipendula, Agave palmeri, Opuntia engelmannii, Heliomeris longifolia annua, Quercus emoryi, Quercus grisea, Opuntia chlorotica, Artemesia ludoviciana, Schizachyrium cirratum, Boerhavia coccinea, Brickellia californica, Boerhavia coccinea, Yucca baccata, Eriogonum wrightii, Elytraria imbricate, Heteropogon melanocarpus, Chenopodium, Yucca sp., Bouteloua gracilis, Aristida ternipes	Pima Co.: Coronado National Forest, Foothills in the Santa Rita on a ridge north above the Greaterville Road, in a south- flowing drainage, 31.8045000 - 110.7808670, 4,997'
DES 59937	23 Oct 2006	Riparian within Arizona Upland, SOnoran Desert Scrub; Acacia angustissima, Ambrosia ambrosioides, Arundo donax, Baccharis sarothroides, Brickellia, Cylindropuntia, Cynodon dactylon, Dodonaea viscose, Fraxinus, Melinis repens, Muhlenbergia rigens, Pennisetum setaceum, Platanus wrightii, Populus fremontii, Salix gooddingii, Sorghum halapense, Toxicodendron rydbergii, Xanthium	Pima Co.: Sabino Canyon, Pusch Ridge Wilderness, Coronado National Forest, Santa Catalina Mtns, 32.3222000 - 110.8095830, 2,792'
DES 56629	04 Oct 2005	Desert riparian, sandy soil; Muhlenbergia sp., M. emersleyi, M. dubioides, Eragrostis mexicana(?), E. cilianensis, Panicum, Digitaria sanguinalis, Fraxinus velutina, Celtis pallida, Cercidium floridum, Prosopis velutina, Ambrosia ambrosioides, Cephalanthus occidentalis	Pima Co.: Coronado National Forest, Foothills of Santa Catalina Mtns, Bear Canyon, where saguaros meets riparian floor, 32.3111830 -110.7984330, 2,779'

Source and Accession #	Date Collected:	Habitat:	Locality:
DES 56263	05 Oct 2005	Exposed limestone cliff/wall, southfacing; Opuntia ellisiana, Agave palmeria, Anisacanthus thurberi, Leptochloa dubia, Fouquieria splendens, Erythrina flabelliformis, Brickellia californica, Baccharis sarothroides, Muhlenbergia rigens, Eysenhardtia orthocarpa, Leptochloa dubia, Yucca schottii, Heliomeris, Dasylirion wheeleri, Jatropha macrorhiza, Hibiscus, Bothriochloa barbinodis, Astrolepis cochisensis, Epilobium canum, Aloysia wrightii, Boerhaavia scandens, Trixis califonicus, eragrostis lehmaniana, E. intermedia	Pima Co.: Coronado National Forest, Foothills of Santa Rita Mtns, 15.2 miles east of I-19 and 7.1 miles east of Madera Canyon Road on Greaterville Road, north side of road at pullout, 31.7996670 - 110.7763500, 4,744'
NY 381384	25 Sep 1938		Box Canyon slopes, Santa Rita Mtns

ARIZ = University of Arizona Herbarium, ASU = Arizona State University Vascular Plant Herbarium, DES = Desert Botanical Garden Herbarium Collection, UCR = University of California, Riverside Plant Herbarium, NY = New York Botanical Garden, USON = Herbario de la Universidad de Sonora (DICTUS), UNM = University of New Mexico Herbarium

APPENDIX B

BARTRAM STONECROP SAMPLING PROTOCOL AND DATASHEET

APPENDIX B. BARTRAM STONECROP SAMPLING PROTOCOL AND DATASHEET.

SAMPLING FOR BARTRAM STONECROP

The sampling procedure we have chosen for searching for Bartram Stonecrop (BSC) is based on documented and verified habitat features and an adaptive cluster sampling approach. Based on the published literature (Falk et al. 2001) and a field visit to a documented site of BSC, we confirmed that BSC occurs on steep rock outcrops where evident moisture is present. Associated plants such as mosses on rock surfaces, which are able to be seen from a distance, may also be present. Narrow habitat requirements that are sporadically distributed result in highly patchy distributions of BSC. This is a principal consideration in our protocol to search for possible BSC localities on the Rosemont footprint.

PROTOCOL

- 1. Preparation
 - a. Identify steep, rocky areas along canyons and washes using aerial photographs covering the entire Rosemont property.
 - i. Select candidate sites along all canyons and washes.
 - ii. Examine each selected site with inspection of aerial photographs at smaller scales to confirm or reject site.
 - iii. Rank confirmed sites from 1 to 3 based on subjective judgment of site characteristics.
 - b. Create a search list for field crews based on proximity and rank.
- 2. Field Surveys
 - a. Crews of two will drive and walk washes to the locations indicated on the maps and the list.
 - i. Technicians will examine the length of the wash for other possible sites not initially identified in the Preparation phase of the work while traveling to the high priority sites.
 - ii. Additional sites will be inspected as describe below or marked using UTM coordinates for later visit.
 - b. When sites are reached, search for BSC will entail the following procedure
 - i. Conduct a thorough foot search for BSC.
 - ii. Record in field notes and photographically the presence of seeps and moisture and associated plants such as moss and ferns.
 - iii. If BSC is found, all plants will be counted and a UTM coordinate will be taken for the site.
 - iv. Notes will record plant size (SML), reproductive stage (flowering, fruiting, old reproductive stalk, and live/dead status).
 - v. If BSC is not found, technicians will record UTM for site, make notes on moisture status, presence of indicator species, and over story plants.

- c. Once all observable plants in the immediate locality are found and recorded, we will implement an adaptive, cluster sampling search routine.
 - i. A two hundred foot radius will be searched surrounding the center point of the BSC locality.
 - ii. Areas of the described circle laying outside of suitable habitat will be excluded from further search (e.g., open grassland, wash bottoms).
 - iii. Technicians will search each portion of the included within the circle on foot looking for additional plants.
 - iv. If plants are found procedures in section 2.b. will be followed
 - v. A new radius will be established and the process will be repeated until no additional plants are found.
- d. Go to next site on the list.

Data Sheet for Stonecrop

Date: _____

Techs: _____

Location Name:

Site UTM: Northing _____ Plant # Plant size ¹ Easting Reproduction Stalk # Bud or Comments Dead (S, M, L) (Y/N) (Y/N) fruit #

1 – S - 1-2", M - 2-3", L - >3"

APPENDIX C

DAILY LOG DATASHEET

APPENDIX C. DAILY LOG DATASHEET

Rosemont Footprint Sensitive Plant Survey Daily Field Log

Biologist	Date
Other team members:	Plants Surveyed
Areas Searched (provide canyo searched and how searches we	on or wash name, tributary number, or description of f ere performed).
Areas Searched (provide canyo searched and how searches we	on or wash name, tributary number, or description of f
Areas Searched (provide canyo searched and how searches we	on or wash name, tributary number, or description of fere performed).

Plant Codes:

Arizona Manihot - MADA Bartram Stonecrop – GRBA Beardless Chinchweed – PEIM Santa Rita Yellowshow – AMGO Southwestern Muhly - MUDU

APPENDIX D

LIST OF DRAINAGES SEARCH DURING THIS STUDY, THE CANYON WHERE THEY ARE LOCATED, AND THE UTM COORDINATES OF THEIR TERMINI

APPENDIX D.

LIST OF DRAINAGES SEARCH DURING THIS STUDY, THE CANYON WHERE THEY ARE LOCATED, AND THE UTM COORDINATES OF THEIR TERMINI.

Drainage ID	Easting	Northing	Canyon	Drainage ID	Easting	Northing	Canyon
A07	527030	3522809	Barrel	G01	522755	3519780	Barrel
A08	527010	3522859	Barrel	G02	522403	3519738	Barrel
A09	526957	3522957	Barrel	C01	522331	3520370	Wasp
A10	526832	3522707	Barrel	C02	524829	3521962	Wasp
A12	526760	3522978	Barrel	C03	523128	3520947	Wasp
A13	526729	3522981	Barrel	C05	522868	3521413	Wasp
A14	526180	3521319	Barrel	C06	523113	3521542	Wasp
A15	525806	3521218	Barrel	C07	522729	3521580	Wasp
A16	525847	3521413	Barrel	C09	522709	3521749	Wasp
A17	525749	3521536	Barrel	C11	522567	3521812	Wasp
A18	526048	3521768	Barrel	C12	522654	3521928	Wasp
A19	525718	3521675	Barrel	C14	522761	3522100	Wasp
A21	525649	3521687	Barrel	C15	522845	3522109	Wasp
A22	525628	3521815	Barrel	C16	524110	3521878	Wasp
A23	525541	3521866	Barrel	C17	522682	3522398	Wasp
A25	525560	3521298	Barrel	C19	523009	3522519	Wasp
A26	525597	3521305	Barrel	C20	523463	3522405	Wasp
A27	525841	3519910	Barrel	C22	524187	3522347	Wasp
A28	525274	3520701	Barrel	C23	524063	3522615	Wasp
A29	525636	3519923	Barrel	C24	524721	3522280	Wasp
A30	525051	3519924	Barrel	D02	525904	3522548	Wasp
A31	525266	3519488	Barrel	D04	525613	3522619	Wasp
A32	524610	3519899	Barrel	D05	525449	3522555	Wasp
A33	524301	3519425	Barrel	D06	525442	3522635	Wasp
A34	523154	3518968	Barrel	D08	524999	3522501	Wasp
A35	523193	3519680	Barrel	D09	524993	3522557	Wasp
A36	523454	3519556	Barrel	D10	524913	3522602	McCleary
A37	523779	3519903	Barrel	E02	525145	3522883	McCleary
A38	523910	3520163	Barrel	E04	523846	3522760	McCleary
A39	524254	3520093	Barrel	E05	523846	3522860	McCleary
A40	524027	3520349	Barrel	E06	523991	3522932	McCleary
A42	524126	3520577	Barrel	E07	523899	3523138	McCleary
A43	524118	3520635	Barrel	E09	523266	3523514	McCleary
A44	524541	3520670	Barrel	E10	523351	3523632	McCleary
A45	524797	3520801	Barrel	E11	523361	3524260	McCleary
A46	525165	3521972	Barrel	E12	523489	3524511	McCleary
A55	525907	3520503	Barrel	E14	524580	3523382	McCleary
A56	525920	3520675	Barrel	E15	524387	3523796	McCleary
B01	523900	3520873	Barrel	E16	524523	3524042	McCleary
B03	524229	3520827	Barrel	E17	525103	3523701	McCleary
B04	524346	3520960	Barrel	E18	525795	3523921	McCleary
B05	524289	3521150	Barrel	E19	526136	3523510	McCleary
B06	524570	3521021	Barrel	E21	526363	3523734	McCleary
B07	524536	3521265	Barrel	E22	526506	3524002	McCleary
A07	527030	3522809	Barrel	E23	526652	3523988	McCleary
A08	527010	3522859	Barrel				