17. NORTHERN SHENANDOAH VALLEY PLANNING REGION LOCAL ACTION PLAN SUMMARY

WILDLIFE ACTION PLAN AND LOCAL SUMMARIES OVERVIEW

Wildlife Action Plan

Virginia is fortunate to contain a wide variety of natural resources and landscapes that provide Virginians with a range of benefits, services, and economic opportunities. Natural resource conservation in Virginia, as in most states, is implemented by government agencies, nongovernmental organizations, private institutions, academic institutions, and private citizens. These groups work to enhance the quality of life within the Commonwealth by conserving Virginia's air, land, water, and wildlife. Adequate funding and human capital needed to manage and conserve these valuable resources are not always available. In 2005, Virginia's conservation community first came together to maximize the benefits of their actions and created the state's first Wildlife Action Plan (Action Plan). It was written to prioritize and focus conservation efforts to prevent species from declining to the point where they become threatened or endangered (DGIF 2005). The 2015 Action Plan is an update of the original Plan. The Action Plan must address eight specific elements mandated by Congress. They are:

1. Information on the distribution and abundance of species of wildlife, including low and declining populations as the state fish and wildlife agency deems appropriate, that are indicative of the diversity and health of the state's wildlife; and

2. Descriptions of locations and relative condition of key habitats and community types essential to conservation of species identified in (1); and

3. Descriptions of problems which may adversely affect species identified in (1) or their habitats, and priority research and survey efforts needed to identify factors which may assist in restoration and improved conservation of these species and habitats; and

4. Descriptions of conservation actions determined to be necessary to conserve the identified species and habitats and priorities for implementing such actions; and

5. Proposed plans for monitoring species identified in (1) and their habitats, for monitoring the effectiveness of the conservation actions proposed in (4), and for adapting these conservation actions to respond appropriately to new information or changing conditions; and

6. Descriptions of procedures to review the Plan-Strategy at intervals not to exceed ten years; and

7. Plans for coordinating, to the extent feasible, the development, implementation, review, and revision of the Plan-Strategy with federal, state, and local agencies and Indian tribes that manage significant land and water areas within the state or

administer programs that significantly affect the conservation of identified species and habitats.

8. Congress has affirmed through the Wildlife Conservation and Restoration Program (WCRP) and State Wildlife Grants (SWG), that broad public participation is an essential element of developing and implementing these Plans-Strategies, the projects that are carried out while these Plans-Strategies are developed, and the Species in Greatest Need of Conservation (SGCN) that Congress has indicated such programs and projects are intended to emphasize.

Each species included in the 2015 Action Plan (Species of Greatest Conservation Need or SGCN) has been evaluated and prioritized based upon two criteria: degree of imperilment and management opportunity.

To describe imperilment, SGCN are grouped into one of four Tiers: Critical (Tier I), Very High (Tier II), and Moderate (Tier IV).

Tier I - Critical Conservation Need. Species face an extremely high risk of extinction or extirpation. Populations of these species are at critically low levels, face immediate threat(s), and/ or occur within an extremely limited range. Intense and immediate management action is needed.

Tier II - Very High Conservation Need. Species have a high risk of extinction or extirpation. Populations of these species are at very low levels, face real threat(s), and/ or occur within a very limited distribution. Immediate management is needed for stabilization and recovery.

Tier III - High Conservation Need. Extinction or extirpation is possible. Populations of these species are in decline, have declined to low levels, and/ or are restricted in range. Management action is needed to stabilize or increase populations.

Tier IV - Moderate Conservation Need. The species may be rare in parts of its range, particularly on the periphery. Populations of these species have demonstrated a declining trend or a declining trend is suspected which, if continued, is likely to qualify this species for a higher tier in the foreseeable future. Long-term planning is necessary to stabilize or increase populations.

While degree of imperilment is an important consideration, it is often insufficient to prioritize the use of limited human and financial resources. In order to identify and triage conservation opportunities, development of the updated Action Plan (2015) included assigning a Conservation Opportunity Ranking to each species identified within the Plan. Rankings were assigned with input from taxa or species experts (biologists) and other members of Virginia's conservation community. They also are based on conservation or management actions and research needs identified for the species within the 2005 Action Plan. In addition, a literature review was conducted to garner any new information available since the first version of the Action Plan. The three Conservation Opportunity Rankings are described as follows:

A – Managers have identified "on the ground" species or habitat management strategies expected to benefit the species; at least some of which can be implemented with existing resources and are expected to have a reasonable chance of improving the species' conservation status.

B – Managers have only identified research needs for the species or managers have only identified "on the ground" conservation actions that cannot be implemented due to lack of personnel, funding, or other circumstance.

C – Managers have failed to identify "on the ground" actions or research needs that could benefit this species or its habitat or all identified conservation opportunities for a species have been exhausted.

Over 880 SGCN are listed in the 2015 Action Plan and are found in varying densities across the state (Figure 1). Of the Plan's SGCN, 23.4 percent are classified as Conservation Opportunity Ranking A; 7.1 percent are classified Conservation Opportunity Ranking B; and 69.5 percent are classified as Conservation Opportunity Ranking C. Additionally, of the 883 SGCN:

- Approximately 25% of the SGCN are already listed as threatened or endangered under the Federal or Virginia Endangered Species Act,
- Approximately 60% are aquatic,
- Approximately 70% are invertebrates, and
- All are impacted by the loss or degradation of their habitats.

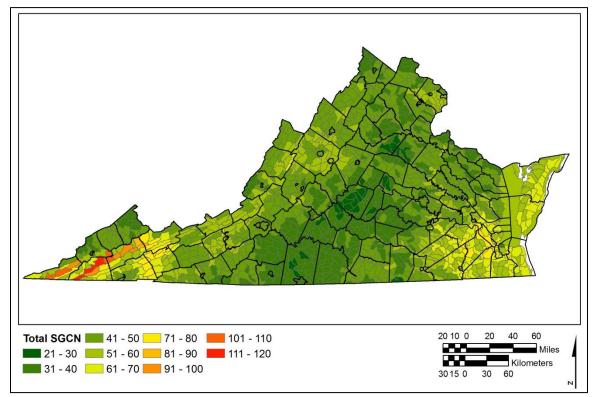


Figure 1. State Distribution of Species of Greatest Conservation Need by HUC12 Watersheds.

Wildlife Action Plan Implementation

Since its creation, the Wildlife Action Plan has helped Virginia acquire over \$17 million in new conservation funding through the State Wildlife Grants Program. These resources have been used to implement significant research, advance species recovery efforts via captive propagation, and restore and conserve important wildlife habitats. Despite these successes, many conservation practitioners feel the original Wildlife Action Plan never reached its full potential. One common concern is that it failed to focus at the habitat level where the needs of many species could be addressed at once. Further, many partners indicated the original Action Plan did not provide sufficient details to help prioritize conservation needs and opportunities at a local scale, where many land use decisions are made, and conservation efforts are implemented. Lacking these local insights, it was often difficult for agencies, municipalities, organizations, academic institutions, and landowners to identify and focus on the highest priority wildlife conservation opportunities for their geographic area. To address this concern and make the Action Plan more user-friendly and relevant at a finer scale, this version (2015) of the Action Plan was developed to include locally-based summaries. These summaries identify species that are local priorities, habitats required to conserve those species, regional threats impacting species and habitats, and priority conservation actions that can be taken to address those threats. The goal of these summaries is to facilitate and benefit the work of local governments, conservation groups, landowners, and other members of the conservation community who wish to support wildlife conservation within their regions.

Local Action Plan Summaries

In creating the updated Action Plan, the Virginia Department of Game and Inland Fisheries (DGIF) adopted a model developed by the Virginia Department of Conservation and Recreation (DCR) for the Virginia Outdoors Plan. The Virginia Outdoors Plan describes recreational resource issues for 21 multi-county Recreational Planning Regions. Each Recreational Planning Region is roughly analogous to one of Virginia's 21 local Planning District Commissions (PDC). The PDCs are voluntary associations of local governments intended to foster intergovernmental cooperation by bringing together local officials, agency staff, the public, and partners to discuss common needs and develop solutions to regional issues. With its focus on local-scale actions, the Virginia Outdoors Plan has become an important tool for identifying and addressing local recreational issues. This DCR model was adapted and used in this Action Plan to address wildlife and habitat issues for the benefit of planning region residents. More broadly, the new Action Plan's Local Action Plan Summaries will create a framework that Virginia's diverse conservation community can use to identify issues and locations of mutual conservation interest, enhance collaborative opportunities, develop new conservation resources, and craft "win-win" situations that can be beneficial for both the people and wildlife of Virginia.

NORTHERN SHENANDOAH VALLEY PLANNING REGION SUMMARY OVERVIEW

The Northern Shenandoah Valley Planning Region consists of 1,054,305 acres (1,647 square miles). It includes the counties of Clarke, Frederick, Page, Shenandoah, and Warren; city of Winchester; and towns of Front Royal, Luray, Middeltown, Stephens City, and Strasburg. The human population in this planning region is estimated to be almost 231,000 people (US Census Bureau 2015). Population growth rates have varied since 2000, but they have been increasing in all the counties (DCR 2013a).

Less developed and more rural areas often provide a diversity of valuable wildlife habitats, which can be degraded or lost as human populations grow or mining and other extractive uses expand. This planning region contains a range of SGCN, including the eight species that occur only within this region and nowhere else in the world. They include the Luray Caverns amphipod, Hubbard's cave beetle, mud-dwelling cave beetle, Petrunkevitch's cave beetle, thinneck cave beetle, cave pseudoscorpion, fisher, and Appalachian cave springsnail. The planning region has a variety of habitats such as spruce fir forests, mixed hardwood and conifer forests, young forests, retired agricultural land, karst, non-tidal wetlands, and warm and cold water streams and riparian habitats (Figure 2).

In developing conservation actions for habitats and priority species within this planning region, a number of factors must be considered to determine how limited resources can be allocated to best effect. A project's likely impact and probability of success, the effectiveness of historic and ongoing conservation actions, as well as logistical, economic, and political factors will all influence the selection and prioritization of conservation actions. Virginia's Wildlife Action Plan advocates a proactive approach that focuses conservation resources to manage species before they become critically imperiled and to implement projects that can simultaneously benefit multiple species and human communities. These factors were considered during development of the conservation actions included in the following sections as well as in analyzing the existing threats facing SGCN and their habitats. Threats and conservation actions are organized based on the habitat types found within this planning region upon which priority SGCN depend.

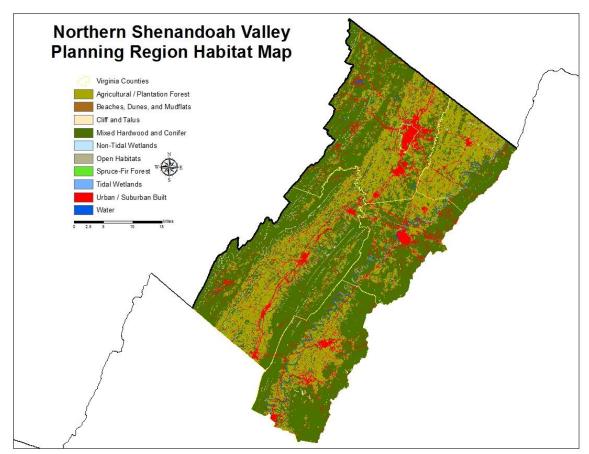


Figure 2. Northern Shenandoah Valley Planning Region Habitats (Anderson et al. 2013).

Priority Species of Greatest Conservation Need

Of Virginia's 883 SGCN, 90 are believed to either occur, or have recently occurred, within the Northern Shenandoah Valley Planning Region (Appendix A). Of these 91 species, *57 SGCN are dependent upon habitats provided within the Northern Shenandoah Planning Region (Table 2). These species constitute the priority SGCN for the region.* A summary of SGCN Tier and Conservation Opportunity Rankings is provided in Table 1, while Figure 3 demonstrates the density of the 56 priority species within this region.

Priority SGCNs within this Local Summary include species for which this planning region comprises a significant portion of its range in Virginia. To determine species priority, the authors implemented a 10 percent rule to identify locally important species. Under the 10 percent rule, an SGCN is included in a Local Summary if the planning region provides at least 10 percent of that species' range in Virginia. However, there are several other instances that warrant inclusion on a planning region's priority SGCN list. First, several SGCN occur statewide but in low numbers in each planning region and will never reach the 10 percent threshold in any single planning region. Species that fall in this category were manually added to priority SGCN lists where appropriate. Some species only occur in three or fewer planning regions. These SGCN are also included on priority lists for the planning regions in which they are found due to their rarity in the state and the importance of those few planning regions to their survival. For migrant species that may only be in Virginia for a matter of days, these migratory habitats are considered critical for their long-term conservation. When these circumstances were identified, specific migratory species were manually added to local SGCN lists as well. Finally, where a species may have a particularly strong population in a relatively small portion of a planning region, the population may be determined to be significant enough to warrant inclusion on the local SGCN list. Again, when these circumstances were identified, species were manually added to the local priority SGCN list.

Table 1. Tier and Conservation O	Opportunity Ranking	Distribution among	Priority SGCN.
----------------------------------	---------------------	--------------------	----------------

Tier and Conservation Opportunity Rank	Number of SGCN
la	5
lb	1
lc	3
lla	2
llb	2
llc	11
llla	5
IIIb	1
llic	5
IVa	12
IVb	7
IVc	3

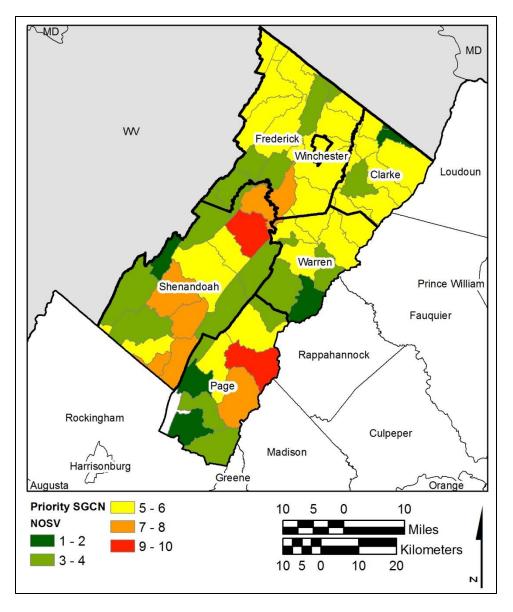


Figure 3. Priority SGCN Density in the Northern Shenandoah Valley Planning Region (HUC12 Watersheds).

Таха	Conservation Status	Tier	Opportunity Ranking	Common Name	Scientific Name	Habitat
Amphibian		I	С	Cow Knob salamander	Plethodon punctatus	Site specific - mixed hardwood forests in rocky areas in high elevations
Amphibian		IV	а	Jefferson salamander	Ambystoma jeffersonianum	West of Shenandoah River - high elevation hardwood forests
Amphibian		111	C	Shenandoah Mountain salamander	Plethodon virginia	Site specific - deciduous hardwood forests on mountain slopes and ravines in western Rockingham County
Amphibian	FESE	I	С	Shenandoah salamander	Plethodon shenandoah	Handful of sites in Shenandoah National Park
Bird		111	а	Barn owl	Tyto alba	Fields of dense grass. Open and partly open country (grassland, marsh, lightly grazed pasture, hayfields) in a wide variety of situations, often around human habitation.
Bird		111	b	Belted kingfisher	Megaceryle alcyon	Primarily along water, both freshwater and marine, including lakes, streams, wooded creeks and rivers, seacoasts, bays, estuaries, and mangroves. Perches in trees, on over hanging branches, posts and utility wires.
Bird		IV	а	Black-and-white warbler	Mniotilta varia	Habitat generalist with broad habitat tolerances
Bird		II	b	Black-billed cuckoo	Coccyzus erythropthalmus	Forest edge and open woodland, both deciduous and coniferous, with dense deciduous thickets
Bird		IV	a	Brown thrasher	Toxostoma rufum	Thickets and bushy areas in deciduous forest clearings and forest edge, shrubby areas and gardens; in migration and winter also in scrub
Bird		IV	b	Canada warbler	Cardellina canadensis	Breeding habitat includes moist thickets of woodland undergrowth (especially aspen-poplar), bogs, tall shrubbery along streams or near swamps, and deciduous second growth
Bird		II	а	Cerulean warbler	Setophaga cerulea	A structurally mature hardwood forest in a mesic or wetter situation, with a closed canopy
Bird		IV	b	Chimney swift	Chaetura pelagica	Inhabits rural and urban environments having both an abundance of flying arthropods and suitable roosting/nesting sites

Table 2. Priority Species of Greatest Conservation Need Distribution in the Northern Shenandoah Valley Planning Region.

Bird		IV	а	Eastern kingbird	Tyrannus tyrannus	Forest edge, open situations with scattered trees and shrubs, cultivated lands with bushes and fencerows, and parks; in winter more closely associated with forest clearings and borders
Bird		IV	а	Eastern meadowlark	Sturnella magna	Grasslands, savanna, open fields, pastures, cultivated lands, sometimes marshes
Bird		IV	а	Eastern towhee	Pipilo erythrophthalmus	Inhabits forest and swamp edges, regenerating clearcuts, open-canopied forests, particularly those with a well-developed understory, reclaimed strip mines, mid-late successional fields, riparian thickets, overgrown fencerows, shrub/small-tree thickets, and other brushy habitats.
Bird		111	а	Eastern whip-poor-will	Antrostomus vociferus	Forest and open woodland, from lowland moist and deciduous forest to montane forest and pine-oak association
Bird		IV	b	Eastern wood-pewee	Contopus virens	Inhabits a wide variety of wooded upland and lowland habitats including deciduous, coniferous, or mixed forests
Bird		IV	а	Field sparrow	Spizella pusilla	Old fields, brushy hillsides, overgrown pastures, thorn scrub, deciduous forest edge, sparse second growth, fencerows
Bird		IV	а	Grasshopper sparrow	Ammodramus	Grassland obligate
Bird		IV	а	Gray catbird	Dumetella carolinensis	Thickets, dense brushy and shrubby areas, undergrowth of forest edge, hedgerows, and gardens, dense second growth.
Bird		IV	b	Green heron	Butorides virescens	Swamps, mangroves, marshes, and margins of ponds, rivers, lakes, and lagoons
Bird		111	а	Kentucky warbler	Geothlypis formosa	Humid deciduous forest, dense second growth, swamps
Bird	ST	I	а	Loggerhead shrike	Lanius ludovicianus	Grasslands, orchards and open areas with scattered trees
Bird		IV	b	Northern Flicker	Colaptes auratus	Open forest, both deciduous and coniferous, open woodland, open situations with scattered trees and snags, riparian woodland, pine-oak association, parks
Bird		I	b	Northern saw-whet owl	Aegolius acadicus	Higher elevation coniferous woodlands in Blue Ridge and mountains west of Shenandoah River
Bird			С	Red crossbill	Loxia curvirostra	Spruce-fir or hemlock forests above 4000 feet

Bird		III	а	Ruffed grouse	Bonasa umbellus	Dense forest with some deciduous trees, in both wet and relatively dry situations from boreal forest (especially early seral stages dominated by aspen) and northern hardwood ecotone to eastern deciduous forest and oak-savanna woodland
Bird		IV	b	Wood thrush	Hylocichla mustelina	Deciduous or mixed forests with a dense tree canopy and a fairly well-developed deciduous understory, especially where moist
Bird		111	а	Yellow-billed cuckoo	Coccyzus americanus	Open woodland (especially where undergrowth is thick), parks, deciduous riparian woodland
Bird		IV	а	Yellow-breasted chat	Icteria virens	Second growth, shrubby old pastures, thickets, bushy areas, scrub, woodland undergrowth, and fence rows, including low wet places near streams, pond edges, or swamps; thickets with few tall trees; early successional stages of forest regeneration; commonly in sites close to human habitation.
Bird	ST	I	а	Peregrine falcon	Falco peregrinus	Human structures in the east and cliff sites in the west
Crustacean		IV	С	Allegheny crayfish	Orconectes obscurus	Clean flowing streams with rocky substrates
Crustacean	FS	II	b	Luray Caverns amphipod	Stygobromus pseudospinosus	Caves with clean abundant water flowing through the system
Crustacean	FTST	II	С	Madison Cave isopod	Antrolana lira	Caves with clean abundant water flowing through the system
Fish		IV	b	Allegheny pearl dace	Margariscus margarita	Pools of small creeks and rivers with sand or gravel substrate
Fish		IV	а	Brook trout	Salvelinus fontinalis	Clear, cool, well-oxygenated creeks, small to medium rivers, and lakes
Fish		IV	С	Slimy sculpin	Cottus cognatus	Spring fed cold water streams
FW Mollusk	FSSE	II	С	Appalachian springsnail	Fontigens bottimeri	Individual springs in Frederick county
FW Mollusk		111	С	Blue Ridge springsnail	Fontigens orolibas	Springs and cave streams in the Potomac basin and along the Blue Ridge
FW Mollusk	SE	I	а	Brook floater	Alasmidonta varicosa	Clear flowing water with sand or gravel substrates
FW Mollusk		IV	а	Pocketbook mussel	Lampsilis ovata	Either flowing or standing water with gravel, sand, silt, or mud substrates
FW Mollusk		II	а	Yellow lampmussel	Lampsilis cariosa	Large streams and rivers with low gradient and sand and gravel substrates
Insect	FSST	I	С	Appalachian grizzled skipper	Pyrgus wyandot	Dry open areas with shale soils, clear cuts, utility rights of way, and other areas with dwarf cinquefoil

Insect	FS	II	С	Avernus cave beetle	Pseudanophthalmus avernus	Caves with clean abundant water flowing through the system
Insect	FS	II	С	Hubbard's cave beetle	Pseudanophthalmus hubbardi	Caves with clean abundant water flowing through the system
Insect	FS	II	С	Mud-dwelling cave beetle	Pseudanophthalmus limicola	Caves with clean abundant water flowing through the system
Insect	FS	II	С	Petrunkevitch's cave beetle	Pseudanophthalmus petrunkevitchi	Caves with clean abundant water flowing through the system
Insect	FS	II	С	Tawny crescent	Phyciodes batesii batesii	Dry habitats including clearings, open woods and roadsides containing wavy-leaved asters
Insect	FS	II	С	Thin-neck cave beetle	Pseudanophthalmus parvicollis	Caves with clean abundant water flowing through the system
Mammal		II	С	Fisher	Martes pennanti pennanti	Spruce-fir forests, northern bogs and swamps, or mixed hardwood trees
Mammal	FE	I	а	Indiana Bat	Myotis sodalis	West of Shenandoah River - winter site specific caves, summer forested areas containing dead exfoliating trees.
Other Terrestrial Invertebrate	FS	II	С	A cave pseudoscorpion	Mundochthonius holsingeri	Caves with clean abundant water flowing through the system
Other Terrestrial Invertebrate	FS	II	С	Cave pseudoscorpion	Chitrella superba	Caves with clean abundant water flowing through the system
Other Terrestrial Invertebrate		III	С	Depressed glyph	Glyphyalinia virginica	No habitats have been identified for this terrestrial snail
Other Terrestrial Invertebrate		IV	С	Ribbed striate	Striatura exigua	No habitats have been identified for this terrestrial snail
Other Terrestrial Invertebrate		III	С	Variable mantleslug	Pallifera varia	Moist forest habitats
Reptile	ST	I	а	Wood turtle	Glyptemys insculpta	Clear streams with adjacent riparian forests and fields

** Federal Endangered (FE), State Endangered (SE), Federal Threatened (FT), State Threatened (ST), Federal Species of Concern (FS), Federal Candidate (FC), Federal Proposed (FP), and Species of Collection Concern (CC).

CONSERVED LANDS IN THE NORTHERN SHENANDOAH VALLEY PLANNING REGION

Recognizing the importance of the local habitats to resident and migratory wildlife, state, federal, and private entities have made significant investments to conserve lands within this planning region. Conservation mechanisms range from national forests and parks to state parks and forests to conservation easements. Significant conservation assets, in terms of size, include:

- George Washington National Forest,
- Shenandoah National Park,
- Cedar Creek and Belle Grove National Historic Park,
- Appalachian Trail,
- Skyline Drive,
- Andy Guest/Shenandoah River State Park,
- Seven Bends State Park, and
- Devil's Backbone State Forest.

These properties contain a diversity of open water, forest, agricultural, and wetland habitats (Figure 4). They have been conserved to provide a range of conservation, recreational, and economic benefits such as habitat protection and restoration, ecotourism, and fishing and hunting opportunities.

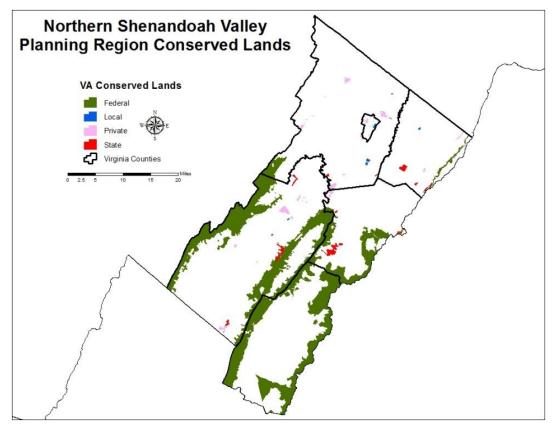


Figure 4. Conservation Lands in the Northern Shenandoah Valley Planning Region (DCR, Natural Heritage 2014).

These properties serve as an important component of wildlife conservation efforts on within Northern Shenandoah Valley Planning Region. Healthy and important habitats have been conserved within their boundaries; however, working to conserve other lands could be beneficial for many SGCN and habitats within the region. There may be concern over the economic and social impacts of putting more lands into conservation, but many of these areas provide recreation and ecotourism benefits (DCR 2013a; Carver and Caudill 2013). Through these mechanisms local economies could be bolstered; however, insufficient data exist to fully describe the benefits and drawbacks of lands held in conservation within the planning region. To balance these interests, especially as conditions change, it will be critical for the conservation community to actively engage with local governments and stakeholders to ensure that conservation spending is beneficial for both wildlife and localities.

Climate Change Impacts in the Northern Shenandoah Valley Planning Region

Changes in temperature and precipitation will likely negatively affect habitats and SCGN in the Northern Shenandoah Valley Planning Region. Based on scientific reports and research, it is clear that temperatures in the state will get warmer. The National Climate Assessment (NCA) is a national climate assessment that provides state level information. The NCA indicates Virginia's average temperature could increase by as much as 7°F by 2100 (Melilo et al. 2014). Earlier models used for Virginia's 2008 Climate Action Plan project that average temperatures may increase by 3.1°C (5.6°F) by the end of the century in Virginia (Governor's Commission on Climate Change 2008).

Temperature changes are likely to be even greater in the mountains than at lower elevations due to a range of factors such as snow albedo, water vapor changes and latent heat release, aerosols, among others (Pepin 2015; Staudinger et al. 2015). Projections also indicate a likely increase in summer high temperatures and longer growing seasons (Staudinger et al. 2015). These changes could affect depth of snow pack and earlier snow melt.

Increased temperatures may lead to heat stress for species and affect water temperature, temperature regime timing, and associated behaviors as well as potentially resulting in changes to food availability (Boicourt and Johnson, 2011; Kane, 2013). Temperature increases may also be problematic for species at the edge of their ranges. For example, if species are at the more southern end of their range, they may not survive significant increases in temperature that are greater than they can withstand (Pyke et al., 2008). Warmer temperatures may also result in warmer waters, which could favor parasites and other pests in aquatic environments (Pyke, et al. 2008; Najjar et al. 2010; Kane 2013). Additionally, if temperatures and precipitation change such that season length is altered, fish and other species reproductive cycles and other phenological processes may be affected. Ecological conditions may also be altered, including food supplies and sympatric animal behaviors (e.g., fish migrations and nest building).

CONSERVATION THREATS AND ACTIONS TO WILDLIFE AND HABITATS IN THE NORTHERN SHENANDOAH VALLEY PLANNING REGION

The following sections on threats, conservation actions, and conservation priorities are subdivided based on habitat type. Key habitat conservation strategies, actions, threats, and other impacts are summarized in Table 3. In many cases, actions taken to protect or enhance habitat will positively affect many of the Northern Shenandoah Valley Planning Region priority SGCN and other species. Many of these activities are also expected to benefit landowners and communities.

Conservation Strategy	Conservation Action	Threats Addressed	Economic/ Human Benefits	Priority Areas
Protect karst habitats	 Maintain vegetative cover within watersheds where subterranean species occur; 2) Establish vegetative buffers around springs and sinkholes; Minimize nutrients and sediments flowing into the system; 4) Establish parks, greenways, or other conserved lands above karst systems; 5) Develop water conservation and use strategies to help minimize groundwater depletion; and 6) Better control fecal matter and sewage. 	Increasing industrial/resid ential water consumption, sedimentation and pollutants, protection of cave entrances	Drinking water quality; sustainability of private landowner wells and residential water supply	Areas underlain by karst geology
Enhance, maintain, and restore aquatic and riparian habitats	1) Establish vegetative and/ or forested buffers along streams and sinkholes as well as in agricultural, urban and residential areas; 2) Restore/ stabilize eroding stream banks; 3) Reclaim/revegetate disturbed forest lands; 4) Exclude livestock from streams; 5) Improve pasture and loafing lot management to prevent manure-tainted runoff from flowing into streams; 6) Repair or replace failing septic systems and eliminating "straight pipes;" 7) Implement urban storm water management BMPs; 8) Restore/reclaim abandoned mine lands; 9) Prevent pet waste from entering streams; 10) Continue to identify impaired waters within the planning region; 11) Restore aquatic connections; 12) Monitor and address invasive species impacts; and 13) Adopt land use practices or policies through zoning or other means to help improve the health of aquatic systems.	Sedimentation, contaminants loading, water chemistry alteration, temperature regime alteration, stream nutrient dynamics alteration, land use changes, water withdrawals, climate change, invasive species	Address TMDL concerns by reducing amounts of sediment, nutrients, pesticides, and other pollutants that enter water ways; sustain sport fisheries and recreation opportunities	Abrams Creek, Lower Opequon Creek, Upper Opequon Creek, Hawksbill Creek, Mill Creek, Holman's Creek, Page Brook, Roseville Run, Spout Run, Smith Creek
Maintain and restore forest habitat	1) Protect land through acquisition, easement, incentives, or other mechanisms; 2) Implement vegetative buffers around extractive practices and development; 3) Work with state and federal agencies to ensure implementation of appropriate best management practices; 4) Maintain forest health to help ensure forest	Land use change and conversion, invasive species, climate change	Flood control; water quality; ecotourism/ wildlife viewing/other outdoor recreation	Forest patches adjacent to already protected parcels

Table 1. Summary of Conservation Strategies and Actions for the Northern Shenandoah Valley Planning Region.

	viability; and 5) Monitor and control invasive species.			
Maintain and restore open habitats	1) Restore native grasses, shrubs, and forbs; 2) Maintain existing open habitats with periodic disturbance (e.g., prescribed burning, mowing, disking, etc.); and 3) Conserve, via acquisition, easement, collaboration, or agreement, patches from 20 acres to 100 or more acres.	Land use changes, invasive species	Conservation of native pollinators; erosion control; sequestration of nutrients, pesticides, and other pollutants before they enter rivers or karst systems	Areas supporting SGCN that are not already protected

Protect Karst Habitats

The Northern Shenandoah Valley Planning Region contains cave/ karst habitats that are relatively unique in Virginia. These features are created by complex interactions of water, bedrock, vegetation, and soils. Karst areas contain sinkholes, sinking and losing streams, caves, and large flow springs (DCR 2015). Because cave entrances and karst habitats are sensitive systems, exact locations of karst habitats are not provided in this Action Plan; however, general areas that contain karst features are provided in Figure 5. Karst systems provide important habitats for many SGCN, including the Luray Caverns amphipod, Hubbard's cave beetle, thin-neck cave beetle, mud-dwelling cave beetle, and a wide variety other important species.

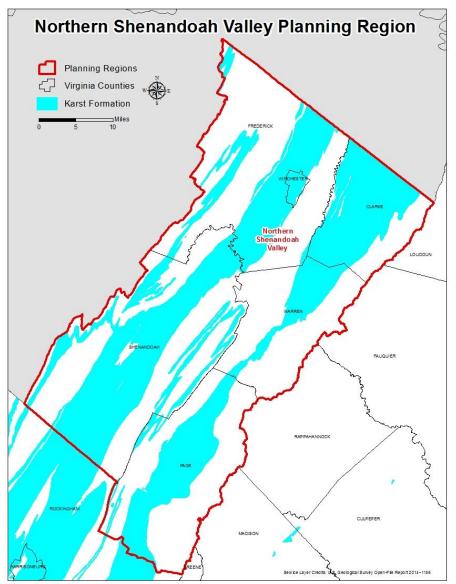


Figure 5. Karst Areas in the Northern Shenandoah Valley Planning Region (Weary and Doctor 2014).

Threats

Threats are primarily water-related for karst systems.

- <u>Water Quality Degradation</u>: Water is the most critical element influencing the health of a karst system. The quality of water entering, and flowing through, Virginia's karst systems is affected by a variety of issues. Nutrient pollution, especially from nitrogen and phosphorus, is a significant cause of water degradation as well as bacteria, fertilizer, and pesticides (DCR 2008). Nutrients often enter aquatic systems from lands without adequate best management practices (BMP), storm water runoff controls, and adequate waste treatment practices. Water quality degradation of karst systems also often occurs when sinkholes are used as disposal sites. Development and resulting pollutant-laden runoff also negatively affect water quality (DCR 2008).
- 2. <u>Altered Hydrology</u>: Development, which also likely plays a role in degraded water quality in the areas where karst occurs, can also result in altered hydrology which can affect water quantity and flows. The amount of water flowing through the system is also important. Withdrawals for human use have the potential to degrade subterranean habitats and change surface topography.
- 3. <u>Climate Change</u>: Changes to precipitation regimes that may cause more intense storm events could exacerbate already existing water quality problems. Higher amounts of precipitation in a short time frame could dramatically affect storm water runoff and nutrient run off from impervious surfaces.

Conservation Management Actions

The most efficient and cost effective means of conserving the integrity of karst and cave habitats is to focus on preserving the quality and quantity of water flowing into these systems. To improve water quality, important management actions include: minimizing use of fertilizers and pesticides near karst sites, minimizing runoff and other pollutants around the areas, preventing disposal of residential or agricultural waste near these sites, and ensuring vegetative buffer areas where there are extractive or other intensive land uses (Veni et al. 2001). It is also important to prevent sewage from community or municipal sewer systems from contaminating ecologically sensitive groundwater systems in karst areas (B. Beaty, The Nature Conservancy, personal communication, 2015). Vegetative buffers around sinkholes and entrances work to maintain the quality of water flowing into karst systems and provide vegetative cover in areas underlain by karst geology. However, it is important to note that it can be difficult to identify surface areas above the subterranean system well enough to install appropriate buffer areas.

Additionally, working with residents and municipalities to develop water conservation strategies will be important to control water withdrawals in the area (Veni et al. 2001). Adopting land use practices or policies through zoning or other guidelines focused on karst systems may also help protect and improve the health of karst systems in sensitive areas. Establishing protected areas around these karst systems may also be valuable. Additionally, local government policies or ordinances could include overlay districts, karst feature buffers, geotechnical surveys when in area that could contain karst systems, and/ or performance standards for development (Belo 2003).

Climate-Smart Management Actions

Karst systems are vulnerable to stressors such as poor water quality and changes to water flow that may be exacerbated by climate change. When considering planting vegetative buffers, managers will need to understand how conditions may change in the area and work with appropriate vegetation. For example, if stream flow is expected to become flashier due to increased precipitation, or more frequent flooding is projected to occur, tree and shrub species that can tolerate flood conditions and inundation should be included in the selected plant species. Vegetation species that are better able to withstand these conditions may be better suited to help mitigate the impacts of flooding and increased runoff. Minimizing impervious surface (see following section) will be even more important under climate change as with increased storm intensity will result in more stormwater runoff.

Enhance, Maintain, and Restore Aquatic and Riparian Habitats

Aquatic systems in the Northern Shenandoah Valley Planning Region include cold and warm water rivers, streams, and creeks. The majority of the planning region falls within the Shenandoah River watershed. Approximately 9,780 acres (0.9 percent) of the planning region is considered aquatic (Anderson et al. 2013). These systems provide important habitat for numerous species of wildlife, fish, and invertebrates. Priority SGCN that depend on these habitats include many mussels, snails, crayfish, and fish species, such as the Appalachian springsnail, pearl dace, brook floater, depressed glyph, and yellow lampmussel.

Threats

Aquatic and riparian habitats within the Northern Shenandoah Valley Planning Region face multiple threats from water quality related issues to invasive species.

- 1. <u>Water Quality Degradation:</u> Pollution is the most significant threat to aquatic species and riparian habitats within the Northern Shenandoah Valley Planning Region. Polluting materials include fertilizers, eroded sediment, and human and animal waste flowing into the region's creeks and rivers from storm water runoff, failing septic systems, and agricultural practices that do not conform to standard best management practices (DEQ 2014). In many cases, watersheds have insufficient riparian buffers and vegetative areas to stop these materials from flowing into the creek or stream (ACJV 2005). Once present in aquatic systems, these materials may concentrate in sediment and bottom-dwelling organisms where they can result in reduced levels of dissolved oxygen and altered pH levels (Chesapeake Bay Foundation 2014). In addition to the impacts on aquatic life, many of these substances pose a risk to human health and local economies (Chesapeake Bay Foundation 2014).
- 2. <u>Impervious Surface</u>: Impervious surfaces (i.e., land covers that do not permit water to permeate the ground) give a useful measure of the environmental condition of an area. In a developed watershed there is often significant impervious surface cover; thus, a greater amount of surface water, often laden with pollutants, arrives into a stream at a faster rate than in less developed watersheds, increasing the likelihood of more frequent and severe flooding. Substantial amounts of impervious surface area can also lead to degradation of water quality, changes in

hydrology, habitat structure, and aquatic biodiversity. Additionally, impervious surfaces often run along areas that directly interact with the stream or river through flooding, geomorphology, or material inputs. Although the Northern Shenandoah Valley Planning Region has some watersheds with a high percentage of impervious surface cover, the majority of the planning region has a low percentage of impervious surface cover (Figure 6).

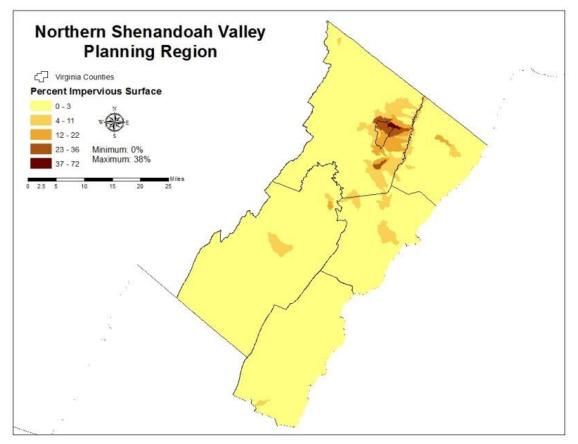


Figure 6. Impervious Surface Cover in Northern Shenandoah Valley Planning Region (SARP 2014).

- 3. <u>Catastrophic Spills</u>: Catastrophic spills from industrial sites or road crossings can result in extensive loss of species and habitat in a short time period.
- 4. <u>Habitat Conversion and Alteration</u>: Rivers are fragmented by dams, culverts, and other impediments that limit the connectivity of these aquatic habitats. This fragmentation can prevent aquatic species from accessing important aquatic habitats crucial to various life stages. Channelization, shoreline alteration, and extractive land use practices can alter aquatic habitats in terms of changes to hydrology, chemistry, and water temperature. These practices may also directly alter habitats through loss of vegetative riparian cover, filling of streams, or hardening of stream banks.
- 5. <u>Invasive Species</u>: Invasive species such as white perch threaten western warm water streams and rivers. Invasive species are less of a direct threat to fish within cold water systems, but invasive species cause significant impacts to the forests surrounding these systems. Defoliation

by the emerald ash borer, gypsy moth, hemlock woody adelgid, and southern pine beetle can alter river and stream hydrology and temperature, especially important to cold water streams.

- 6. <u>Stream Acidification</u>: Fish species are sensitive to water pH, and pH can play a role in species richness. Waters flowing through the non-karst areas in this planning region have experienced acid deposition over decades, making the waters more acidic and potentially harming or extirpating aquatic species such as brook trout (Webb 2014).
- 7. <u>Climate Change:</u> Climate change will also affect both warm and coldwater streams. Changes to precipitation regimes and temperatures will result in changes to flow patterns, erosion rates, and water temperatures.

Conservation Management Actions

Water Quality Improvement Plans have been developed by the Virginia Department of Environmental Quality (DEQ) and various partners. Watersheds within the planning region that have Water Quality Improvement Plans include: Abrams Creek, Lower Opequon Creek, and Upper Opequon Creek (Opequon Creek IP Steering Committee 2006); Hawksbill Creek and Mill Creek (MapTech 2007); Holman's Creek (Holman's Creek Citizens Watershed Committee and DCR 2002); Page Brook, Roseville Run, and Spout Run (DCR 2013b); and Smith Creek (Virginia Tech 2009) (Figure 7).

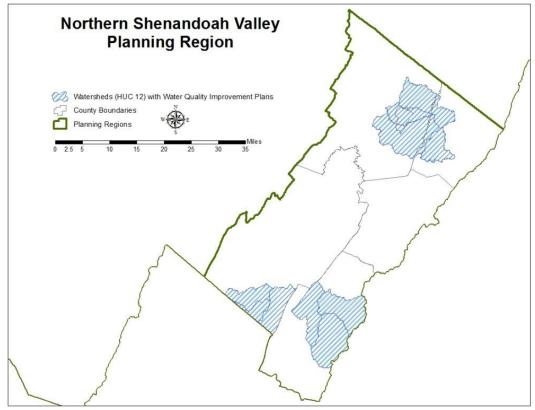


Figure 7. Watersheds with Water Quality Improvement Plans.

Each of these watersheds is designated as being impaired, and the primary actions needed to improve water quality within these watersheds include:

- Establishing vegetative and/ or forested buffers along streams and sinkholes as well as in agricultural, urban and residential areas;
- Restoring/stabilizing eroding stream banks;
- Reclaiming/revegetating disturbed forest lands;
- Excluding livestock from streams;
- Improving pasture and loafing lot management to prevent manure-tainted runoff from flowing into streams;
- Repairing or replacing failing septic systems and eliminating "straight pipes" discharging human waste into streams;
- Implementing storm water management BMPs;
- Restoring/reclaiming abandoned mine lands; and
- Preventing pet waste from entering streams.

Members of Virginia's conservation community may consider working in other watersheds of local significance that may not have a Water Quality Improvement Plan. The Virginia Watershed Integrity Model identifies high value watersheds within the planning region for conservation based on their proximity to headwater streams, drinking water source protection, and biological integrity indices (Ciminelli and Scrivani 2007). These areas provide a starting point for identifying additional areas to focus conservation efforts (Figure 8).

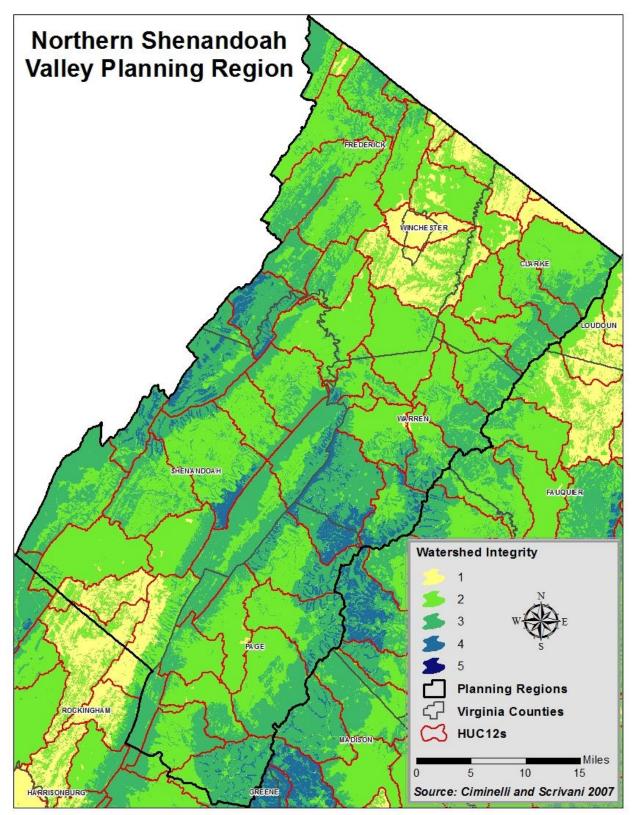


Figure 8. Watershed Integrity Model for Northern Shenandoah Valley Planning Region (Ciminelli and Scrivani 2007).

Several conservation actions common to most water quality and instream habitat enhancement plans can be implemented with little chance of ill consequence to wildlife or human communities downstream in these areas. Some of the most beneficial actions would include:

- Working with landowners to exclude livestock from streams;
- Restoring or enhancing vegetated riparian buffers; and
- Working to enhance the health of upland forests and grassland habitats.

Additionally, many agencies help landowners in the Northern Shenandoah Valley Planning Region establish vegetative buffers along waterways flowing through their properties. The Virginia Department of Forestry (DOF), Virginia Department of Agriculture and Consumer Services (VDACS), and DCR have established BMPs for various land uses which, if implemented serve to minimize land use impacts upon adjacent and downstream waters. In addition, landowners are encouraged to work with DOF through the Forest Stewardship Program to utilize timber production BMPs, such as implementation of buffers and careful planning of roads and stream crossings, and agricultural producers are encouraged to work with VDACS and the local Soil and Water Conservation Districts to control erosion and limit runoff through the various available programs (DOF 2014; DCR 2014). NRCS provides landowners with other opportunities including the Environmental Quality Incentives Program.

Additional actions to improve aquatic systems in the Northern Shenandoah Valley Planning Region include: restoring aquatic connections (i.e., removing culverts, dams, etc.), monitoring and addressing invasive species impacts, and working with the planning region to adopt use practices or policies through zoning or other guidelines (e.g., impervious surface limits) to help improve the health of aquatic systems within and downstream of regions that have significant impervious surface areas. Additionally, land acquisitions or easements that will help protect the land surrounding creeks should also be considered.

Climate-Smart Management Actions

When planting, restoring, or maintaining riparian buffers, managers should consider how conditions may change in the area and work with appropriate vegetation. For example, if stream flow is expected to become erratic due to increased precipitation or more frequent flooding as is projected to occur, native tree and shrub species that can tolerate flood conditions and inundation should be included in the selected plant species. Utilizing native species that may provide better erosion control (broader, deeper roots) than other species should be encouraged. Techniques and tools may be needed (e.g., fencing, biomats, etc.) to ensure success. Additionally, as stream temperatures will likely increase and hydrologic regimes may shift, it will be important to focus on maintaining and/ or improving stream connectivity to ensure aquatic organism can move to preferred habitats as these conditions change. Minimizing impervious surface will be even more important under climate change as increased storm intensity will likely result in increased levels of stormwater runoff. Improving stormwater control methods, to ensure they account for predicted changes in precipitation and flow, could help minimize the future impacts of storm water under climate change (Kane 2013).

Conserve and Manage Forest Habitats

Mixed hardwood and conifer forests make up over half of the Northern Shenandoah Valley Planning Region and are important for a broad range of species (Table 4). Young forest habitat can loosely defined as referring to areas dominated by woody seedlings and saplings (Oehler et al. 2006). Previously, young forests were often referred to as an early successional habitat for eastern portions of North America. The young forest component (age class) in most of the forests within the planning region is lacking, which will impact the tree species present within these forests in the future. Lack of young forest habitat has detrimental effects on the wildlife species that depend on this forest stage for survival. These forests help protect water resources within the region and provide habitat for species such as the cerulean warbler, red crossbill, Northern flicker, Northern saw-whet owl, wood turtle, Shenandoah salamander, and ribbed striate snail, among other species.

Table 4. Forest Acreage Totals in the Northern Shenandoah Valley Planning Region (Anderson et al. 2013.

Forest Type	Acreage	Percent of Planning Region
Mixed Hardwood and Conifer	591,821.53	56.16%

Threats

Forests within this planning region face a range of threats.

- Land Use Changes and Conversion: The largest threat to spruce fir and mixed hardwood and conifer forests within the Northern Shenandoah Valley Planning Region is fragmentation, mainly due to expanding residential and commercial development and resulting roads. In many cases, the losses can be complete and have profound impacts on local wildlife species composition, water quality, and outdoor recreational opportunities. If established BMPs are followed, impacts to waterways and adjoining properties can be prevented or mitigated such as through implementation of vegetative buffer areas (see below). Mining and other extractive uses could also degrade habitat and affect species composition and water quality.
- 2. <u>Invasive Species</u>: Invasive plant species and pests are also a significant problem in this region. Of particular note is the hemlock wooly adelgid. Although more prevalent in the western portion of the state, it may still affect oaks and other species within these forests (DOF 2014).
- 3. <u>Lack of Young Forest Conditions</u>: During recent decades, managers of federal and state-owned forests have managed properties for mature forest conditions. While mature forests provide habitat for a variety of species, the lack of young forest conditions in the western parts of Virginia has curtailed distribution of many species that rely upon open habitats. Forests with balanced age classes are critical for the health of the forest and the survival of forest dependent wildlife species.
- 4. <u>Overabundance of Deer</u>: Virginia's Draft 2015-2024 Deer Management Plan indicates deer populations in the Northern Shenandoah Valley Planning Region need to be reduced in order to meet a variety of social and ecological goals (DGIF 2015a). An overabundance of deer often hinders forest regeneration, impacts populations of sensitive native plants, and eliminates habitats for ground-nesting birds and other understory species. Deer overbrowse can facilitate colonization by

invasive species such as privet or Japanese stilt grass. These species are not palatable to deer, easily colonize these disturbed habitats, and provide few habitat benefits to native wildlife. Urban and suburban environments compound the issue as they often limit hunting opportunities that might otherwise help control deer numbers.

5. <u>Climate Change</u>: More intense storm events, higher temperatures, and the potential for droughts may exacerbate existing stressors as well as damage intact forests and result in more forest fires and an increase in incidence of pests.

Conservation Management Actions

Actions for conserving mixed hardwood and conifer forests (the majority of the spruce fir forests in the planning region are already under some form of conservation) in the Northern Shenandoah Valley Planning Region may include working to conserve, either through acquisition, easement, cooperative management, or incentives, intact forest patches capable of supporting a variety of Action Plan species. Land protection will help reduce conversion of forests to development.

Several agencies, including DGIF, NRCS, DOF, and the U.S. Forest Service (USFS) advocate that efforts be expanded to create young forest habitats on public lands. Managing forests via silvicultural practices and/or through the use of fire are the most economical options to create these desired conditions.

Working with landowners to ensure BMPs such as vegetative buffers are in place around agricultural or timber harvest areas will help prevent erosion and run off of sediments and nutrients into adjacent streams. Research demonstrates that vegetative riparian buffers can filter significant amounts of nutrient run off from timber operations and agricultural fields (DOF 2014). Some BMPs recommend a 50 foot buffer and allow some timber harvest within the buffers, while other BMPs encourage a 100 foot buffer with no harvest (DOF 2014; A. Ewing, Virginia Department of Game and Inland Fisheries, personal communication, 2015). BMPs also recommend building roads on areas with minimum slope and minimizing or avoiding stream crossings (DOF 2014). The *Reed Creek Watershed TMDL Implementation Plan Technical Report* developed by DEQ and stakeholders specifically highlights reforesting areas around eroding crop lands and pastures within the Reed Creek watershed to help decrease sediment run off as well as provide wildlife habitat (DEQ 2012). Similar actions are recommended for the Middle Fork Holston River and Wolf Creek watersheds (DCR 2013).

Working to maintain forest health (balance age classes and diversity of tree species) is also integral to ensuring forest habitat is available to be conserved and protected. DOF makes several key recommendations that relate to habitat health, including but not limited to using species within their native ranges, if feasible using a mix of tree species to help minimize susceptibility to pests, preventing unnecessary site disturbance, and protecting unusual (rare) forest habitats (DOF 2014). In terms of invasive species and pests, monitoring and control will be important to prevent its spread. Some of these forest habitats should be managed with thinning and prescribed burns to minimize outbreaks (DOF 2014).

In terms of addressing deer and their impacts to forested habitats, hunting is the most expedient and efficient means of controlling their populations. DGIF staff and partners feel there are sufficient numbers of hunters to affect a reduced population within this planning region. However, the efficiency of hunting is often limited by a lack of access to areas in need of herd reduction. DGIF currently works

with various public and private landowners, property managers, and public officials to facilitate hunting opportunities within the planning region. These efforts will continue. The control of deer numbers is also hindered by a lack of a practical and efficient means to assess deer impacts to local habitats across the state, making it difficult to prioritize areas in need of population control. This issue is discussed several times within Virginia's current Deer Management Plan and will be similarly addressed in the revised 2015-2024 Deer Management Plan (DGIF 2015a). DGIF has initiated research to better understand deer impacts to local ecosystems.

Climate-Smart Management Actions

To best manage forests in the Northern Shenandoah Valley Planning Region as the climate changes, it will be imperative to understand how climate may affect potential future composition of forests in Virginia and how that may affect SCGN. Conservation and management efforts may need to focus on trees that can better withstand increased temperatures and drought, among other impacts. Providing forest habitat at elevation gradients for species migration also will be an important factor for enhancing resilience to climate change. Managers may wish to consult the USFS's tree atlas when planning management and conservation of these forests. Additionally, harvest guidelines may need to be revised, depending on projections for future tree composition. Invasive species monitoring and prevention will also become even more important to include in forest management as climate change may favor some tree pests, diseases, and invasive species.

In terms of considering how to best manage for birds, mammals, and other species that depend on these forests, managers will want to try to provide refugia for SGCN as habitat is lost as well as establishing corridors both north/ south and east/west between protected areas to assist with species movements as conditions change (King and Finch 2013). Some SGCN will not be able to migrate without contiguous forests, so some species may still be lost, but implementing conservation management actions and developing corridors can help provide can them the best chance at continued existence. It will also be important to work to maintain species diversity and continue to reduce existing stressors that will likely exacerbate impacts from climate change (McKelvey et al. 2013).

Maintain and Restore Open Habitats

Open habitats represent an assortment of habitat types that are botanically characterized by grasses, forbs, and shrubs. Trees may be present, but they tend to be widely spaced and crowns do not form a canopy. DGIF biologists and partners have indicated several varieties of open habitats are important for action plan species. Open habitats are often comprised of post-agricultural lands, glades, and barrens and make up approximately 23,750 acres (2.25 percent) of the planning region (Anderson et al. 2013). These habitats are becoming rare in Virginia as agriculture and timber harvest practices change; however, they are important to a range of species that depend on these areas for nesting, feeding, protection, etc. These areas provide habitat for the loggerhead shrike, grasshopper sparrow, barn owl, and Appalachian grizzled skipper, among other species.

Threats

Changing land use patterns has played a large role in the loss of open habitats as has alteration to natural disturbance regimes.

- <u>Land Use Changes</u>: Dozens of open habitat species have been affected by changing land use and agricultural practices that resulted in either degraded or destroyed open habitats. The most serious threats to remaining open habitats within the planning region involve either development (where habitats are converted for human use) or natural succession (where trees are allowed to dominate and the site eventually becomes forest).
- 2. <u>Invasive Species</u>: Invasive species are also problematic, especially tree of heaven, Japanese stilt grass, garlic mustard, and privet. These species can out-compete native open habitat species and take over the landscape. Some species such as tree of heaven can change the landscape from an open habitat to a more closed habitat relatively quickly due to its ability to spread and colonize areas rapidly (VISWG 2012). Japanese stilt grass also grows quickly and in mats that can crowd out native grasses. It also alters soil pH inhibiting growth of other native plants (VISWG 2012).

Conservation Management Actions

Specific management practices could include the removal of non-native grasses, encouraging the growth of native warm-season grasses, shrubs and forbs, and periodic disturbance (e.g., burning, mowing, disking, etc.) to maintain the early successional communities and prevent the growth of forest trees (DGIF 2015b). Opportunities also exist with forest managers. Silviculture creates young forest conditions that can be managed to provide open habitat opportunities for the first 10 to 15 years after harvest (WMI 2014). Additional actions include working to protect open land patches at a minimum of 20 acres (Wolter et al. 2006). Focus also should be placed on protecting circular or square patches rather than rectangular areas to minimize edge effect (Wolter et al. 2006). NRCS provides landowners with opportunities to improve or restore open habitats via programs like the Conservation Reserve Program and the Environmental Quality Incentive Program.

Many glade habitats occur within this planning region on both public and private lands. Conserving these habitats will require with willing landowners or agency managers to control invasive species, maintain the vegetative communities with fire, and managing the recreations uses of these areas to prevent the unique plant communities from being trampled.

Climate-Smart Management Actions

Changes in temperature and precipitation regimes could negatively affect open lands as temperatures increase and summers become drier and more drought prone. However, research demonstrates that many species that make up open habitats are already relatively drought tolerant, meaning that open lands may not be as affected by climate change as other habitats if they can maintain their diverse make up of vegetation species (Craine et al. 2012). It is important to note that if there is extended severe drought, open lands may succumb over time (Craine et al. 2012). To maintain diversity and help build resiliency in open lands within this planning region, it will be important to implement the management options above, especially focusing on removing non-natives and ensuring a diverse mix of vegetation species. Additionally, working to protect and preserve larger tracts of grasslands will help provide refugia for the species that depend on this habitat.

EFFECTIVENESS MEASURES EXAMPLES

As discussed within the Action Plan's Introduction (see Measuring the Effectiveness of Conservation Actions), it is increasingly important for the conservation community to demonstrate the effectiveness of conservation actions. Elected officials, budget authorities, private donors, and members of the public want to know that their investments in wildlife conservation are having the desired effects. During 2011, the Association of Fish and Wildlife Agencies developed and tested a series of effectiveness measures meant to support the Wildlife Action Plan implementation and the State Wildlife Grants program (AFWA 2011).

Virginia's 2015 Wildlife Action Plan describes a diversity of conservation actions that should help keep species from becoming endangered. The majority of these involve habitat protection, habitat restoration, controlling invasive species, or implementing efforts to keep pollutants from flowing into Virginia's waterways. Important data that can demonstrate the effectiveness of these conservation actions can include the following:

Conservation Action	Indicators of Effectiveness
Creation of Vegetative/ Forest Buffers along Streams or Wetlands	 Before/ after photos of project site; Photos documenting changes as vegetation matures over multiple years; Before/ after measurements of sedimentation immediately downstream of site; and Changes in the number and diversity of species utilizing the site.
Control of Invasive Plants	 Before/ after photos of project site; Photos documenting changes as restored vegetation matures over multiple years; and Before/ after comparison of the number and diversity of species utilizing the site.
Remove Cattle from Streams	 Before/ after photos of project site; Photos of alternative watering systems (if appropriate) Photos documenting changes in shoreline as restored vegetation matures over multiple years; Before/ after comparison of sediment and water chemistry immediately downstream of site; and Before/ after comparison of the number and diversity of species utilizing the site.
Creating or Improving Open Habitats	 Before/after photos of project site; Photos documenting changes to the site as the vegetation matures; and Before/ after comparison of the number and diversity of species utilizing the site.

CONCLUSION

The development of the Virginia Wildlife Action Plan presented a unique opportunity for the Commonwealth—an opportunity not only to assess the condition and status of the state's wildlife and habitat resources, but to provide a shared vision and purpose in the management and conservation of this "common wealth." The true value of this initiative is this recognition of common interests and the

enhancement of existing and fostering of new partnerships to address issues of mutual concern. The Action Plan's long-term success will depend on the implementation of the recommended actions by partners across the state and the effectiveness with which conservation partners collectively manage these natural resources.

This Local Action Plan Summary aims to prioritize species, habitats, and conservation actions within this planning region, so that partners working within this region can use limited resources to greatest effect. However, Virginia faces serious issues. Not addressing these problems would risk more species becoming threatened or endangered, the quality of our land and water would decline, and Virginians could lose important pieces of our natural heritage that contribute to our quality of life. However, there are significant conservation opportunities to benefit wildlife and people in the planning region. Our problems are not insurmountable, and most can be addressed with proven conservation management techniques.

Working to maintain and protect existing high quality habitat will be a priority before restoration; however, restoration is still an important action and necessary in many cases. Within the Northern Shenandoah Valley Planning Region, priority conservation opportunities include:

- Protecting karst habitats.
- Protecting the quantity and quality of water.
- Maintain and conserve patches of spruce fir and mixed hardwood conifer forests.
- Enhance and protect open habitats.

References

Anderson, M.G. M. Clark, C.E. Ferree, A. Jospe, A. Olivero Sheldon and K.J. Weaver. 2013. Northeast Habitat Guides: A companion to the terrestrial and aquatic habitat maps. The Nature Conservancy, Eastern Conservation Science, Eastern Regional Office. Boston, MA. Available at http://easterndivision.s3.amazonaws.com/NortheastHabitatGuides.pdf.

Association of Fish and Wildlife Agencies (AFWA). 2011. Measuring the Effectiveness of State Wildlife Grants: Final Report. Washington, D.C. 40 p. Available at http://www.fishwildlife.org/files/Effectiveness-Measures-Report_2011.pdf.

Atlantic Coast Joint Venture. 2005. North American Waterfowl Management Plan: Atlantic Coast Joint Venture Waterfowl Implementation Plan Revision. Available at http://www.acjv.org/wip/acjv_wip_main.pdf.

Belo, B. 2003. Natural Hazard Mitigation Planning For Karst Terrains in Virginia. Virginia Polytechnic Institute and State University. Available at http://scholar.lib.vt.edu/theses/available/etd-05222003-230312/unrestricted/etd.pdf.

Boicourt, K. and Z. Johnson (eds.). 2010. Comprehensive Strategy for Reducing Maryland's Vulnerability to Climate Change, Phase II: Building Societal, Economic, and Ecological Resilience. Report of the Maryland Commission on Climate Change, Adaptation and Response and Scientific and Technical Working Groups. University of Maryland Center for Environmental Science, Cambridge, Maryland and Maryland Department of Natural Resources, Annapolis, Maryland. Available at http://www.dnr.state.md.us/climatechange/climatechange_phase2_adaptation_strategy.pdf.

Carver, E. and J. Caudill. 2013. Banking on Nature: The Economic Benefits to Local Communities of National Wildlife Refuge Visitation. U.S. Fish and Wildlife Service.

Chesapeake Bay Foundation. 2014. State of the Bay Report. Annapolis, MD. Available at http://www.cbf.org/document.doc?id=2289.

Ciminelli, J. and J. Scrivani. 2007. Virginia Conservation Lands Needs Assessment Virginia Watershed Integrity Model. Virginia Department of Conservation and Recreation, Nautral Heritage Program. Available at http://www.dcr.virginia.gov/natural_heritage/documents/WatershedIntegrityModel.pdf.

Craine, J.M., T.W. Ocheltree, J. B. Nippert, E.G. Towne, A.M. Skibbe, S.W. Kembel, and J.E. Fargione. 2013. Global diversity of drought tolerance and grassland climate-change resilience. Nature Climate Change: 3. 63–67.

Glick, P., J. Clough, and B. Nunley. 2008. Sea-Level Rise and Coastal Habitats in the Chesapeake Bay Region: Technical Report. National Wildlife Federation. Available at http://www.nwf.org/pdf/Reports/SeaLevelRiseandCoastalHabitats_ChesapeakeRegion.pdf.

Governor's Commission on Climate Change. 2008. A Final Report: Climate Action Plan. Available at http://www.sealevelrisevirginia.net/main_CCC_files/.

Hemond, H. F. and J. Benoit. 1986. Cumulative Impacts on Water Quality Functions of Wetlands. Environmental Management Vol. 12. No. 5, pp. 639-653.

Holman's Creek Citizens Watershed Committee and Virginia Department of Conservation and Recreation (Holman's Creek Citizens Watershed Committee and DCR). 2004. Holman's Creek Watershed Restoration Plan. Available at http://www.deg.virginia.gov/Portals/0/DEQ/Water/TMDL/ImplementationPlans/holmip.pdf

Kane, A. 2013. Managing Coastal Watersheds to Address Climate Change: Vulnerability Assessment and Adaptation Options for the Middle Patuxent Subwatershed of the Chesapeake Bay. National Wildlife Federation. Available at http://www.nwf.org/pdf/Climate-Smart-Conservation/Middle%20Patuxent%20Subwatershed%20Vulnerability%20Assessment%20and%20Adapt ation%20Report%20August%202013.pdf

King, D. and D. Finch. 2013. The Effects of Climate Change on Terrestrial Birds of North America. U.S. Department of Agriculture, Forest Service, Climate Change Resource Center. Available at http://www.fs.usda.gov/ccrc/topics/wildlife/birds.

McKelvey, K., R. Perry, and L. Mills. 2013. The Effects of Climate Change on Mammals. U.S. Department of Agriculture, Forest Service, Climate Change Resource Center. Available at http://www.fs.fed.us/ccrc/topics/wildlife/mammals/index.shtml.

MapTech, Inc. 2007. A Plan to Reduce Bacteria in the Mill and Hawksbill Creek Watersheds. http://www.deq.virginia.gov/Portals/0/DEQ/Water/TMDL/ImplementationPlans/hksmillip.pdf.

Melillo, J., T. Richmond, and G. Yohe (eds.). 2014. Climate Change Impacts in the United States: The Third National Climate Assessment. U.S. Global Change Research Program.

Najjar, R., C. Pyke, M.B. Adams, D. Breitburg, C. Hershner, M. Kemp, R. Howarth, M. Mulholland, M. Paolisso, D. Secor, K. Sellner, D. Wardrop, and R. Wood. 2010. Potential climate-change impacts on the Chesapeake Bay. Estuarine, Coastal and Shelf Science 86: 1–20.

Oehler, J.D., D.F. Covell, S. Capel, and B. Long. 2006. Managing Grasslands, Shrublands, and Young Forest Habitats for Wildlife: A Guide for the Northeast. The Northeast Upland Habitat Technical Committee & Massachusetts Division of Fisheries & 9 of 9 Wildlife. 148pp. Available at http://www.wildlife.state.nh.us/Wildlife/Northeast_Hab_Mgt_Guide.htm.

Opequon Creek IP Steering Committee, Virginia Tech Department of Biological Systems Engineering and Center for TMDL and Watershed Studies, University of Virginia Institute for Environmental Negotiation, and West Virginia University Division of Resource Management (Opequon Creek IP Steering Committee). 2006. Opequon Creek Watershed TMDL Implementation Plan. Available at http://www.deq.virginia.gov/Portals/0/DEQ/Water/TMDL/ImplementationPlans/opeqip.pdf

Pyke, C., R. Najjar, M. Adams, D. Breitburg, M. Kemp, C. Hershner, R. Howarth, M. Mulholland, M. Paolisso, D. Secor, K. Sellner, D. Wardrop, and R. Wood. 2008. Climate Change and the Chesapeake Bay:

State-of-the-Science Review and Recommendations. A Report from the Chesapeake Bay Program Science and Technical Advisory Committee. Annapolis, MD.

Southeast Aquatic Resources Partnership (SARP). 2014. Risk of Flow Alteration from Impervious Surface in Local Catchments of the SARP Region. This dataset was produced for the Southern Instream Flow Network with funding from the Gulf Coast Prairie and South Atlantic Landscape Conservation Cooperatives. Available at http://databasin.org/datasets/f49cb20b542b4e98b07cb98d1423f1fa.

Staudinger, M., T. L. Morelli, and A. M. Bryan. (eds.). 2015. Integrating Climate Change into Northeast and Midwest State Wildlife Action Plans. DOI Northeast Climate Science Center Report, Amherst, MA.

U.S. Census Bureau: State and County QuickFacts. Data derived from Population Estimates, American Community Survey, Census of Population and Housing, State and County Housing Unit Estimates, County Business Patterns, Nonemployer Statistics, Economic Census, Survey of Business Owners, Building Permits. Available at http://quickfacts.census.gov/qfd/states/51000.html (Accessed 11 March 2015).

Veni, G., H. DuChene, N. Crawford, C. Groves, G. Huppert, E. Kastning, R. Olson, and B. Wheeler. 2001. Living with Karst: A Fragile Foundation. American Geological Institute. Available at http://www.americangeosciences.org/sites/default/files/karst.pdf.

Virginia Department of Conservation and Recreation (DCR). 2013a. Virginia Outdoors Plan. Available at http://www.dcr.virginia.gov/recreational_planning/vop.shtml.

Virginia Department of Recreation and Conservation (DCR). 2013b. Spout Run Water Quality Improvement Plan – A Plan to Reduce Bacteria and Sediment in the Water. Available at http://www.deq.virginia.gov/Portals/0/DEQ/Water/TMDL/ImplementationPlans/spoutpublic.pdf.

Virginia Department of Conservation and Recreation (DCR). 2014. Program Year 2015 Virginia Agricultural Cost Share Program (VACS) BMP Manual. Virginia Soil and Water Conservation Board, Virginia Department of Conservation and Recreation. Available at http://dswcapps.dcr.virginia.gov/htdocs/agbmpman/csmanual.pdf.

Virginia Department of Conservation and Recreation, Natural Heritage (DCR, Natural Heritage). 2014. Virginia Conservation Lands Database website. Available at http://www.dcr.virginia.gov/land_conservation/tools02a.shtml.

Virginia Department of Conservation and Recreation (DCR). 2015. Virginia Natural Heritage Karst Program Cave and Karst Protection website. Available at http://www.dcr.virginia.gov/natural_heritage/karsthome.shtml.

Virginia Department of Environmental Quality (DEQ). 2011. Comprehensive Wetland Program Plan Commonwealth of Virginia. Submitted to U.S. Environmental Protection Agency. Available at http://water.epa.gov/type/wetlands/upload/virginia_wpp.pdf Virginia Department of Environmental Quality (DEQ). 2014. Virginia Water Quality Assessment 305(b)/303(d) Integrated Report 2014 to Congress and the EPA Administrator for the Period January 1, 2007 to December 31, 2012. Available at

http://www.deq.virginia.gov/Programs/Water/WaterQualityInformationTMDLs/WaterQualityAssessme nts/2014305(b)303(d)IntegratedReport.aspx.

Virginia Department of Forestry (DOF). 2014. Virginia Forest Stewardship Plan Appendix. Available at http://www.dof.virginia.gov/manage/stewardship/introduction.htm.

Virginia Department of Game and Inland Fisheries (DGIF). 2005. Virginia Comprehensive Wildlife Conservation Strategy. Available at http://www.bewildvirginia.org.

Virginia Department of Game and Inland Fisheries (DGIF). 2015a. Virginia Deer Management Plan, 2015-2024. Available at http://www.dgif.virginia.gov/wildlife/deer/management-plan/draft/2015-2024-draft-virginia-deer-management-plan.pdf.

Virginia Department of Game and Inland Fisheries. 2015b. Open Land Habitat Management website. Available at http://www.dgif.virginia.gov/quail/open-land-habitat-management.asp (Accessed 17 March 2015).

Virginia Invasive Species Working Group (VISWG). 2012. Twelve Invasive Species of High Concern in Virginia. Virginia Department of Conservation and Recreation. Available at http://www.dcr.virginia.gov/natural_heritage/vaisc/documents/VISWG-Invasives-Brochure.pdf.

Virginia Tech Department of Biological Systems Engineering, and University of Virginia Institute for Environmental Negotiation (Virginia Tech). 2009. Smith Creek – A Plan to Reduce Bacteria and Sediment in Smith Creek. Available at

http://www.deq.virginia.gov/Portals/0/DEQ/Water/TMDL/ImplementationPlans/smithip.pdf.

Weary, D.J., and Doctor, D.H., 2014, Karst in the United States: A digital map compilation and database: U.S. Geological Survey Open-File Report 2014–1156. Available at http://pubs.usgs.gov/of/2014/1156/.

Webb, R. 2014. The Shenandoah Watershed Study & The Virginia Trout Stream Sensitivity Study. University of Virginia. http://people.virginia.edu/~swas/POST/assets/docs/SWAS_VTSSS_20140105.pdf.

Weber, J. and J. Bulluck 2014. Virginia Wetlands Catalog: An Inventory of Wetlands and Potential Wetlands with Prioritization Summaries for Conservation and Restoration Purposes by Parcel, Subwatershed, and Wetland Boundaries. Natural Heritage Technical Report 14-4. Virginia Department of Conservation and Recreation, Division of Natural Heritage. Richmond, Virginia 49 pp.

Wildlife Management Institute (WMI). 2014. The Young Forest Project, Helping Wildlife Through Stewardship and Science. Wildlife Management Institute. 58 p.

Wolter, F., S. Capel, D. Pashley, and S. Heath. 2008. Managing Land in the Piedmont of Virginia for the Benefit of Birds and Other Wildlife. American Bird Conservancy. http://www.abcbirds.org/newsandreports/special_reports/PiedmontEnviroCouncil.pdf.

APPENDIX A. COMPLETE LIST OF SPECIES OF GREATEST CONSERVATION NEED IN NORTHERN SHENANDOAH VALLEY PLANNING REGION

Complete SGCN list for the Northern Shenandoah Valley Planning Region (SGCN=90). Table includes federal and state statuses, Wildlife Action Plan Tier, and Conservation Opportunity Rankings. Species are listed in alphabetical order by taxa.

Таха	Conservation Status	Tier	Opportunity Ranking	Common Name	Scientific Name
Amphibian		I	С	Cow Knob salamander	Plethodon punctatus
Amphibian		IV	а	Jefferson salamander	Ambystoma jeffersonianum
Amphibian		III	С	Shenandoah Mountain salamander	Plethodon virginia
Amphibian	FESE	I	С	Shenandoah salamander	Plethodon shenandoah
Bird		П	а	American black duck	Anas rubripes
Bird		П	а	American woodcock	Scolopax minor
Bird		III	а	Barn owl	Tyto alba
Bird		III	b	Belted kingfisher	Megaceryle lcyon
Bird		IV	а	Black-and-white warbler	Mniotilta varia
Bird		II	b	Black-billed cuckoo	Coccyzus erythropthalmus
Bird		IV	а	Brown thrasher	Toxostoma rufum
Bird		IV	b	Canada warbler	Wilsonia canadensis
Bird		П	а	Cerulean warbler	Dendroica cerulea
Bird		IV	b	Chimney swift	Chaetura pelagica
Bird		IV	а	Eastern kingbird	Tyrannus tyrannus
Bird		IV	а	Eastern meadowlark	Sturnella magna
Bird		IV	а	Eastern towhee	Pipilo erythrophthalmus
Bird		III	а	Eastern Whip-poor-will	Caprimulgus vociferus
Bird		IV	b	Eastern wood-pewee	Contopus virens
Bird		IV	а	Field sparrow	Spizella pusilla
Bird		I	а	Golden-winged warbler	Vermivora chrysoptera
Bird		IV	а	Grasshopper sparrow	Ammodramus savannarum
Bird		IV	а	Gray catbird	Dumetella carolinensis
Bird		IV	а	Greater scaup (winter)	Aythya marila
Bird		IV	b	Green heron	Butorides virescens
Bird	ST	Ι	а	Henslow's sparrow	Ammodramus henslowii
Bird		Ш	а	Kentucky warbler	Oporornis formosus
Bird	ST	I	а	Loggerhead shrike	Lanius Iudovicianus
Bird		Ш	а	Northern bobwhite	Colinus virginianus
Bird		Ш	а	Northern harrier	Circus cyaneus

CrustaceanFTSTIIcMadison Cave IsopodAntrolana liraFishIVbAllegheny pearl daceMargariscus margaritaFishIVcAmerican brook lampreyLampetra appendixFishIIIaAmerican eelAnguilla rostrataFishIVaBrook troutSalvelinus fontinalisFishIVaBrook troutSalvelinus fontinalisFishIVcLeast brook lampreyLampetra appendixFishIVcLeast brook lampreyLampetra appendixFishIVcLeast brook lampreyLampetra appendixFW MolluskFSSEIIcAppalachian springsnailFontigens bottimeriFW MolluskIIIcAtlantic spikeElliptio productaFW MolluskIIIcBlue Ridge springsnailFontigens orolibasFW MolluskIVcCarolina lance musselElliptio angustataFW MolluskIVaCreeperStrophitus undulatusFW MolluskIVaCreeperAlasmidonta varicosaFW MolluskIVaTriangle floaterAlasmidonta undulataFW MolluskIVaTriangle floaterAlasmidonta undulataFW MolluskIIaYellow lanceElliptio lanceolataFW MolluskIIaYellow lanceElliptio lanceolataFW MolluskIIaYellow lanceElliptio lanceolataFW MolluskFS <th></th> <th></th> <th></th> <th></th> <th></th> <th></th>						
Bird ST I a Peregrine falcon Filco peregrinus Bird III a Red crossbill Loxia curvirostra Bird IV b Ruffed grouse Banasa umbellus Bird IV b Rusty blackbird Euphagus carolinus Bird IV b Virginia rail Balus limicola Bird IV b Wood thrush Hylocichla mustelina Bird III a Yellow-billed cuckoo Caccyus americanus Bird IV b Wood thrush Hylocichla mustelina Bird IV c Allegheny cravifish Orconectes obscurus Crustacean FS II b Luray Cavens amphipod Stygobromus pseudospinosu Crustacean FTST II c Mallegheny pari dace Marzansa Marzansa Fish IV b Allegheny pari dace Marzansa Marzansa Marzansa Fish III a American brook lamprey Lampetra appendix Fish IV c Slimy sculpi	Bird		IV	С	Northern rough-winged swallow	Stelgidopteryx serripennis
Bird III c Red crossbill Loxia curvirostra Bird III a Ruffed grouse Bonasa umbellus Bird IV b Rusty blackbird Euphagus corolinus Bird IV b Virginia rail Ratlus limicola Bird IV b Wood thrush Hylackchla mustelina Bird IV a Yellow-biled cuckoo Cocsyus americanus Bird IV a Yellow-biled cuckoo Cocsyus americanus Bird IV a Yellow-biled cuckoo Cocsyus americanus Bird IV c Allegheny crayfish Orconectes obscurus Crustacean FS II b Luray Caverns amphipod Stygobromus pseudospinosu: Crustacean FIST II c American brook lamprey Lampetra appendix Fish IV b Allegheny pard dace Margoriscus margarita Fish III a American eel Anguilar rostrata Fish IV c Slimy sculpin Catura cognatus	Bird		I	b	Northern saw-whet owl	Aegolius acadicus
Bird III a Rule Activity Deficiency Bird III a Rule Activity Bonasa umbellus Bird IV b Rusy blackbird Euphagus corolinus Bird IV b Virginia rail Ralus limicola Bird IV b Wood thrush Hylocichlo mustelina Bird III a Yellow-breasted chat Icteria virens Crustacean FS II b Luray Caverns amphipod Stygabromus pseudospinosu Crustacean FS II b Luray Caverns amphipod Stygabromus pseudospinosu Crustacean FS II c Madison Cave isopod Antrolana lira Fish IV c American brook lamprey Lampetra oppedix Fish IV c American eel Anguillo rostrato Fish IV c Slimy sculpin Cottus cognatus Fish IV c Appalachian springsnail Fontigens bottimeri Fish IV c Slimy sculpin Cottus cognatus	Bird	ST	I	а	Peregrine falcon	Falco peregrinus
Bird IV b Rusty blackbird Euphagus carolinus Bird IV b Virginia rail Ralus limicola Bird IV b Wood thrush Hylocichla mustelina Bird III a Yellow-billed cuckoo Coccyzus americanus Bird IV a Yellow-breasted chat Icteria virens Crustacean FS II b Luray Caverns amphipod Stygobromus pseudospinosu Crustacean FS II c Madison Cave isopod Antrolana lira Fish IV c Allegheny pearl dace Margariscus margarita Fish IV c American brook lamprey Lampetra appendix Fish IV a Brook trout Sahelhus fonthalls Fish IV c Lampetra aegyptera Fish FW Mollusk FSE II c Appalachan springsnail Fotigens bottimeri FW Mollusk SE I a Brook floater Alasmidonta varicosa FW Mollusk ST II a Green Floater	Bird		III	С	Red crossbill	Loxia curvirostra
Bird IV b Virginia rail Railus limicola Bird IV b Wood thrush Hylocichia mustelina Bird III a Yellow-billed cuckoo Coccyzus americanus Bird IV a Yellow-breasted chat Icteria virens Crustacean FS II b Luray Caverns amphipod Stygobromus pseudospinosu Crustacean FS II c Madison Cave isopod Antrolana lira Fish IV b Allegheny crayfish Orconectes obscurus Crustacean FS II c Madison Cave isopod Antrolana lira Fish IV c American brook lamprey Lampetra appendix Fish IV c American eel Anguilla rostrata Fish IV c Least brook lamprey Lampetra appendix Fish IV c Slimy sculpin Cottus cognatus FW Mollusk FSE I c Appalachian springsnail Fontigens bottimeri FW Mollusk SE I a Brook	Bird		III	а	Ruffed grouse	Bonasa umbellus
Bird IV b Wood thrush Hylocichla mustelina Bird III a Yellow-billed cuckoo Coccyzus americanus Bird IV a Yellow-breasted chat Icteria virens Crustacean FS II b Luray Caverns amphipod Stygobronus pseudospinosus Crustacean FS II c Madison Cave isopod Antrolona Ira Fish IV c Allegheny crayfish Orconectes obscurus Crustacean FTST II c Madison Cave isopod Antrolona Ira Fish IV b Allegheny pearl dace Margariscus margarita Fish IV c American eel Anguilla rostrata Fish IV a Brook trout Solvelinus fontinalis Fish IV c Least brook lamprey Lampetra aepyptera Fish IV c Alpalachian springsnail Fontigens bottimeri FW Mollusk FSE II c Appalachian springsnail Fontigens orolibas FW Mollusk SE I a Brook floater Alasmidanta varicasa FW Mollusk ST II a Greener Straphitus undulatus	Bird		IV	b	Rusty blackbird	Euphagus carolinus
BirdIIIaYellow-billed cuckooCaccyzus americanusBirdIVaYellow-breasted chatIcteria virensCrustaceanIVcAllegheny crayfishOrconectes obscurusCrustaceanFSIIbLuray Caverns amphipodStygobromus pseudospinosusCrustaceanFTSTIIcMadison Cave isopodAntrolana liraFishIVbAllegheny pearl daceMargariscus margaritaFishIVcAmerican brook lampreyLampetra appendixFishIIIaAmerican eelAnguilla rostrataFishIVaBrook troutSalvelinus fontinalisFishIVcSlimy sculpinCattus cognatusFishIVcSlimy sculpinCattus cognatusFishIVcAllantic spikeElliptio productaFishIVcAllantic spikeElliptio productaFishIVcSlimy sculpinCattus cognatusFishIVcAlantic spikeElliptio productaFishIVcCarolina lance musselElliptio angustataFW MolluskFSEIaBrook floaterAlasmidonta varicosaFW MolluskSE1aGreener FloaterLasmigona subviridisFW MolluskSTIIaCreeperStraphiltus undulatusFW MolluskFSIIaGreener FloaterLasmidonta undulatusFW MolluskFS	Bird		IV	b	Virginia rail	Rallus limicola
BirdIVaYellow-breasted chatIcteria virensCrustaceanIVcAllegheny crayfishOrconectes obscurusCrustaceanFSIIbLuray Caverns amphipodStygobronus pseudospinosu:CrustaceanFTSTIIcMadison Cave isopodAntrolana liraFishIVbAllegheny pearl daceMargariscus margaritaFishIVcAmerican brook lampreyLampetra appendixFishIVaBrook troutSalvelinus fontinalisFishIVaBrook troutSalvelinus fontinalisFishIVcLampetra appendixFishIVaBrook troutSalvelinus fontinalisFishIVcLampetra appendixFishIVcLast brook lampreyLampetra appendixFishIVcLeast brook lampreyLampetra appendixFishIVcSlimy sculpinCattus cognatusFW MolluskFSEIIcAppalachian springsnailFontigens bottimeriFW MolluskIVcCarolina lance musselElliptio productaFW MolluskIVaCreeperStrophitus undulatusFW MolluskIVaGreen FloaterLasmigona subviridisFW MolluskIVaGreen FloaterAlasmidonta undulataFW MolluskIVaTriangle floaterAlasmidonta undulataFW MolluskIIaYeelow lampmusselEl	Bird		IV	b	Wood thrush	Hylocichla mustelina
CrustaceanIVcAllegheny crayfishOrconectes obscurusCrustaceanFSIIbLuray Caverns amphipodStygobromus pseudospinosusCrustaceanFTSTIIcMadison Cave isopodAntrolana liraFishIVbAllegheny pearl daceMorgariscus margaritaFishIVcAmerican eelAnguilla rostrataFishIIIaAmerican eelAnguilla rostrataFishIVcLeast brook lampreyLampetra appendixFishIVcSlimy sculpinCottus cognatusFishIVcSlimy sculpinCottus cognatusFW MolluskFSSEIIcAtlantic spikeElliptio productaFW MolluskSEIaBrook floaterAlasmidonta varicosaFW MolluskSEIaGreeperStrophitus undulatusFW MolluskSEIaGreeperStrophitus undulatusFW MolluskSTIIaGreeperStrophitus undulatusFW MolluskSTIIaGreeperStrophitus undulatusFW MolluskSTIIaGreeperStrophitus undulatusFW MolluskIVaTriangle floaterAlasmidonta undulataFW MolluskIIaYellow langelElliptio fisherianaFW MolluskIIaYellow langelElliptio isnerianaFW MolluskIIaGreeperStrophitus undulata	Bird		Ш	а	Yellow-billed cuckoo	Coccyzus americanus
CrustaceanFSIIbLuray Caverns amphipodStygobromus pseudospinosuCrustaceanFTSTIIcMadison Cave isopodAntrolana liraFishIVbAllegheny pearl daceMargariscus margaritaFishIVcAmerican brook lampreyLampetra appendixFishIIIaAmerican eelAnguilla rostrataFishIVaBrook troutSalvelinus fontinalisFishIVcLampetra aepypteraFishIVcLampetra aepypteraFishIVcSlimy sculpinCottus cognatusFW MolluskFSSEIIcAppalachian springsnailFontigens bottimeriFW MolluskIVcAtlantic spikeElliptio productaFW MolluskIIIcBrook floaterAlasmidonta varicosaFW MolluskIVcCarolina lance musselElliptio angustataFW MolluskIVaCreeperStrophitus undulatusFW MolluskIVaCreeperStrophitus undulatusFW MolluskIVaPocketbook musselElliptio fisherianaFW MolluskIIaYellow lanceElliptio fisherianaFW MolluskIIaYellow lanceElliptio fisherianaFW MolluskIIaYellow lanceElliptio fisherianaFW MolluskIIaYellow lanceElliptio fisherianaFW MolluskIIaYellow lanceEllipt	Bird		IV	а	Yellow-breasted chat	Icteria virens
CrustaceanFTSTIIcMadison Cave IsopodAntrolana liraFishIVbAllegheny pearl daceMargariscus margaritaFishIVcAmerican brook lampreyLampetra appendixFishIIIaAmerican eelAnguilla rostrataFishIVaBrook troutSalvelinus fontinalisFishIVaBrook troutSalvelinus fontinalisFishIVcLeast brook lampreyLampetra appendixFishIVcLeast brook lampreyLampetra appendixFishIVcLeast brook lampreyLampetra appendixFW MolluskFSSEIIcAppalachian springsnailFontigens bottimeriFW MolluskIIIcAtlantic spikeElliptio productaFW MolluskIIIcBlue Ridge springsnailFontigens orolibasFW MolluskIVcCarolina lance musselElliptio angustataFW MolluskIVaCreeperStrophitus undulatusFW MolluskIVaCreeperAlasmidonta varicosaFW MolluskIVaTriangle floaterAlasmidonta undulataFW MolluskIVaTriangle floaterAlasmidonta undulataFW MolluskIIaYellow lanceElliptio lanceolataFW MolluskIIaYellow lanceElliptio lanceolataFW MolluskIIaYellow lanceElliptio lanceolataFW MolluskFS <td>Crustacean</td> <td></td> <td>IV</td> <td>С</td> <td>Allegheny crayfish</td> <td>Orconectes obscurus</td>	Crustacean		IV	С	Allegheny crayfish	Orconectes obscurus
FishIVbAllegheny pearl daceMargariscus margaritaFishIVcAmerican brook lampreyLampetra appendixFishIIIaAmerican eelAnguilla rostrataFishIVaBrook troutSalvelinus fontinalisFishIVcLeast brook lampreyLampetra appendixFishIVcSlimy sculpinCottus cognatusFW MolluskFSSEIIcAppalachian springsnailFontigens bottimeriFW MolluskIVcAtlantic spikeElliptio productaFW MolluskSEIaBrook floaterAlasmidonta varicosaFW MolluskSEIaBrook floaterAlasmidonta varicosaFW MolluskSEIaGreeperStrophitus undulatusFW MolluskIVcCarolina lance musselElliptio angustataFW MolluskIVaCreeperStrophitus undulatusFW MolluskIVaPocketbook musselLampsilis ovataFW MolluskIVaTriangle floaterAlasmidonta undulataFW MolluskIIaYellow lampmusselLampsilis cariosaFW MolluskFSIIaYellow lampmusselElliptio lanceolataFW MolluskIIaYellow lampPyrgus wyandotFW MolluskIIaYellow lanceElliptio lanceolataFW MolluskFSIIcAppalachian grizzled skipperPyrgus wyandot	Crustacean	FS	II	b	Luray Caverns amphipod	Stygobromus pseudospinosus
FishIVcAmerican brook lampreyLampetra appendixFishIIIaAmerican eelAnguilla rostrataFishIVaBrook troutSalvelinus fontinalisFishIVcLeast brook lampreyLampetra aepypteraFishIVcSlimy sculpinCottus cognatusFW MolluskFSSEIIcAppalachian springsnailFontigens bottimeriFW MolluskIVcAtlantic spikeElliptio productaFW MolluskIIIcBlue Ridge springsnailFontigens oralibasFW MolluskSEIaBrook floaterAlasmidonta varicosaFW MolluskIVcCarolina lance musselElliptio angustataFW MolluskIVaCreeperStrophitus undulatusFW MolluskIVaGreen FloaterLampilis ovataFW MolluskIVaPocketbook musselElliptio fisherianaFW MolluskIVaTriangle floaterAlasmidonta undulataFW MolluskIIaYellow lampmusselLampilis cariosaFW MolluskIIaYellow lanceElliptio lanceolataFW MolluskFSIIaAppalachian grizzled skipperFW MolluskIIaYellow lanceElliptio lanceolataFW MolluskIIaYellow lanceElliptio lanceolataFW MolluskIIaYellow lanceElliptio lanceolataFW MolluskIIa<	Crustacean	FTST	II	С	Madison Cave isopod	Antrolana lira
FishIIIaAmerican eelAnguilla rostrataFishIVaBrook troutSalvelinus fontinalisFishIVcLeast brook lampreyLampetra aepypteraFishIVcSlimy sculpinCottus cognatusFW MolluskFSSEIIcAppalachian springsnailFontigens bottimeriFW MolluskIVcAtlantic spikeElliptio productaFW MolluskIIIcBlue Ridge springsnailFontigens bottimeriFW MolluskIVcCarolina lance musselElliptio angustataFW MolluskIVaCreeperStrophitus undulatusFW MolluskIVaCreeperStrophitus undulatusFW MolluskIVaGreen FloaterLampilis ovataFW MolluskIVaPocketbook musselElliptio fisherianaFW MolluskIVaTriangle floaterAlasmidonta undulatusFW MolluskIIaYellow lampmusselLampilis cariosaFW MolluskIIaYellow langenusselElliptio lanceolataFW MolluskFSIIaYellow langPyrgus wyandotInsectFSIIcAvernus cave beetlePseudanophthalmus avernusInsectFSIIcDotted skipperHesperia attalus slossonaeInsectFSIIcHubbardi' cave beetlePseudanophthalmus	Fish		IV	b	Allegheny pearl dace	Margariscus margarita
FishIVaBrook troutSalvelinus fontinalisFishIVcLeast brook lampreyLampetra aepypteraFishIVcSlimy sculpinCottus cognatusFW MolluskFSEIIcAppalachian springsnailFontigens bottimeriFW MolluskIVcAtlantic spikeElliptio productaFW MolluskIIIcBlue Ridge springsnailFontigens orolibasFW MolluskSEIaBrook floaterAlasmidonta varicosaFW MolluskSEIaBrook floaterAlasmidonta varicosaFW MolluskSEIaGreen FloaterLasmigona subviridisFW MolluskIVaCreeperStrophitus undulatusFW MolluskSTIIaGreen FloaterLasmigona subviridisFW MolluskIVaPocketbook musselElliptio fisherianaFW MolluskIVaTriangle floaterAlasmidonta undulataFW MolluskIIaYellow lanceElliptio lanceolataFW MolluskIIaYellow lanceElliptio lanceolataFW MolluskFSIIcAppalachian grizzled skipperPyrgus wyandatInsectFSIIcDetersed glyphGlyphyalinia virginicaInsectFSIIcDotted skipperHesperia attalus slossonaeInsectFSIIcDotted skipperHesperia attalus slossonaeInsectFSII	Fish		IV	С	American brook lamprey	Lampetra appendix
FishIVcLeast brook lampreyLampetra aepypteraFishIVcSlimy sculpinCottus cognatusFW MolluskFSSEIIcAppalachian springsnailFontigens bottimeriFW MolluskIVcAtlantic spikeElliptio productaFW MolluskIIIcBlue Ridge springsnailFontigens orolibasFW MolluskSEIaBrook floaterAlasmidonta varicosaFW MolluskIVcCarolina lance musselElliptio angustataFW MolluskIVaCreeperStrophitus undulatusFW MolluskIVaGreen FloaterLasmigona subviridisFW MolluskIVbNorthern lance musselElliptio fisherianaFW MolluskIVaTriangle floaterAlasmidonta undulataFW MolluskIVaTriangle floaterAlasmidonta undulataFW MolluskIVaTriangle floaterAlasmidonta undulataFW MolluskIIaYellow lampmusselLampsilis cariosaFW MolluskFSIIaYellow lanceElliptio lanceolataInsectFSIIcAvernus cave beetlePseudanophthalmus avernusInsectFSIIcDotted skipperHesperia attalus slossonaeInsectFSIIcDotted skipperHesperia attalus slossonaeInsectFSIIcDotted skipperHesperia attalus slossonae	Fish		III	а	American eel	Anguilla rostrata
FishIVcSlimy sculpinCottus cognatusFW MolluskFSSEIIcAppalachian springsnailFontigens bottimeriFW MolluskIVcAtlantic spikeElliptio productaFW MolluskIVcAtlantic spikeElliptio productaFW MolluskSEIaBrook floaterAlasmidonta varicosaFW MolluskSEIaGreeperStrophitus undulatusFW MolluskIVcCarolina lance musselElliptio angustataFW MolluskSTIIaGreeperStrophitus undulatusFW MolluskSTIIaGreen FloaterLamgiona subviridisFW MolluskSTIIaGreen FloaterLamgiona subviridisFW MolluskSTIIaPocketbook musselElliptio fisherianaFW MolluskIVaTriangle floaterAlasmidonta undulataFW MolluskIIaYellow lampmusselLampslis cariosaFW MolluskFSIIaYellow lanceElliptio lanceolataInsectFSIIcAvenus cave beetlePseudanophthalmus avernusInsectFSIIcDotted skipperHesperia attalus slossonaeInsectFSIIcDotted skipperHesperia attalus slossonaeInsectFSIIcDotted skipperHesperia attalus slossonaeInsectFSIIcDotted skipperHesperia attalus slosso	Fish		IV	а	Brook trout	Salvelinus fontinalis
FW MolluskFSSEIIcAppalachian springsnailFontigens bottimeriFW MolluskIVcAtlantic spikeElliptio productaFW MolluskIIIcBlue Ridge springsnailFontigens orolibasFW MolluskSEIaBrook floaterAlasmidonta varicosaFW MolluskIVcCarolina lance musselElliptio angustataFW MolluskIVaCreeperStrophitus undulatusFW MolluskIVaGreen FloaterLasmigona subviridisFW MolluskIVbNorthern lance musselElliptio fisherianaFW MolluskIVaPocketbook musselElliptio fisherianaFW MolluskIVaTriangle floaterAlasmidonta undulataFW MolluskIIaYellow lampmusselLampsilis ovataFW MolluskFSIIaYellow lanceElliptio fisherianaFW MolluskFSIIaYellow lanceElliptio lanceolataFW MolluskFSIIaYellow lanceElliptio lanceolataInsectFSIIcAvernus cave beetlePseudanophthalmus avernusInsectFSIIcDotted skipperHesperia attalus slossonaeInsectFSIIcDotted skipperHesperia attalus slossonaeInsectFSIIcHubbard's cave beetlePseudanophthalmusInsectFSIIcDotted skipperHesperia attalus slossona	Fish		IV	С	Least brook lamprey	Lampetra aepyptera
FW MolluskIVcAtlantic spikeElliptio productaFW MolluskIIIcBlue Ridge springsnailFontigens orolibasFW MolluskSEIaBrook floaterAlasmidonta varicosaFW MolluskSEIaCarolina lance musselElliptio angustataFW MolluskIVcCarolina lance musselElliptio angustataFW MolluskIVaCreeperStrophitus undulatusFW MolluskSTIIaGreen FloaterLasmigona subviridisFW MolluskIVbNorthern lance musselElliptio fisherianaFW MolluskIVaPocketbook musselLampsilis ovataFW MolluskIVaTriangle floaterAlasmidonta undulataFW MolluskIIaYellow lampmusselLampsilis cariosaFW MolluskFSIIaYellow lanceElliptio lanceolataInsectFSIIcAvernus cave beetlePseudanophthalmus avernusInsectFSIIcDotted skipperHesperia attalus slossonaeInsectFSIIcHubbard's cave beetlePseudanophthalmus hubbardi	Fish		IV	С	Slimy sculpin	Cottus cognatus
FW MolluskIIIcBlue Ridge springsnailFontigens orolibasFW MolluskSEIaBrook floaterAlasmidonta varicosaFW MolluskSEIaBrook floaterAlasmidonta varicosaFW MolluskIVcCarolina lance musselElliptio angustataFW MolluskIVaCreeperStrophitus undulatusFW MolluskSTIIaGreen FloaterLasmigona subviridisFW MolluskSTIIaPocketbook musselElliptio fisherianaFW MolluskIVaProtecktbook musselLampsilis ovataFW MolluskIVaTriangle floaterAlasmidonta undulataFW MolluskIIaYellow lampmusselLampsilis cariosaFW MolluskFSIIaYellow lanceElliptio lanceolataFW MolluskFSIIaYellow lanceElliptio lanceolataFW MolluskFSIIcAvernus cave beetlePseudanophthalmus avernusInsectFSIIcDepressed glyphGlyphyalinia virginicaInsectFSIIcDotted skipperHesperia attalus slossonaeInsectFSIIcHubbardi's cave beetlePseudanophthalmus	FW Mollusk	FSSE	II	C	Appalachian springsnail	Fontigens bottimeri
FW MolluskSEIaBrook floaterAlasmidonta varicosaFW MolluskIVcCarolina lance musselElliptio angustataFW MolluskIVaCreeperStrophitus undulatusFW MolluskSTIIaGreen FloaterLasmigona subviridisFW MolluskSTIIaGreen FloaterLasmigona subviridisFW MolluskIVbNorthern lance musselElliptio fisherianaFW MolluskIVaPocketbook musselLampsilis ovataFW MolluskIVaTriangle floaterAlasmidonta undulataFW MolluskIIaYellow lampmusselLampsilis cariosaFW MolluskFSIIaYellow lanceElliptio lanceolataFW MolluskFSIIcAppalachian grizzled skipperPyrgus wyandotInsectFSIIcDepressed glyphGlyphyalinia virginicaInsectFSIIcDotted skipperHesperia attalus slossonaeInsectFSIIcHubbard's cave beetlePseudanophthalmus hubbardi	FW Mollusk		IV	С	Atlantic spike	Elliptio producta
FW MolluskIVcCarolina lance musselElliptio angustataFW MolluskIVaCreeperStrophitus undulatusFW MolluskSTIIaGreen FloaterLasmigona subviridisFW MolluskIVbNorthern lance musselElliptio fisherianaFW MolluskIVaPocketbook musselLampsilis ovataFW MolluskIVaTriangle floaterAlasmidonta undulataFW MolluskIVaTriangle floaterAlasmidonta undulataFW MolluskIIaYellow lampmusselLampsilis cariosaFW MolluskFSIIaYellow lampmusselElliptio lanceolataFW MolluskFSIIaYellow lampmusselLampsilis cariosaFW MolluskFSIIaYellow lampmusselElliptio lanceolataInsectFSIIcAppalachian grizzled skipperPyrgus wyandotInsectFSIIcDepressed glyphGlyphyalinia virginicaInsectFSIIcDotted skipperHesperia attalus slossonaeInsectFSIIcHubbard's cave beetlePseudanophthalmusInsectFSIIcHubbard's cave beetlePseudanophthalmus	FW Mollusk		Ш	С	Blue Ridge springsnail	Fontigens orolibas
FW MolluskIVaCreeperStrophitus undulatusFW MolluskSTIIaGreen FloaterLasmigona subviridisFW MolluskIVbNorthern lance musselElliptio fisherianaFW MolluskIVaPocketbook musselLampsilis ovataFW MolluskIVaTriangle floaterAlasmidonta undulataFW MolluskIVaYellow lampmusselLampsilis cariosaFW MolluskIIaYellow lanceElliptio lanceolataFW MolluskFSIIcAppalachian grizzled skipperPyrgus wyandotInsectFSIIcDepressed glyphGlyphyalinia virginicaInsectFSIIcDotted skipperHesperia attalus slossonaeInsectFSIIcHubbard's cave beetlePseudanophthalmus	FW Mollusk	SE	I	а	Brook floater	Alasmidonta varicosa
FW MolluskSTIIaGreen FloaterLasmigona subviridisFW MolluskIVbNorthern lance musselElliptio fisherianaFW MolluskIVaPocketbook musselLampsilis ovataFW MolluskIVaTriangle floaterAlasmidonta undulataFW MolluskIIaYellow lampmusselLampsilis cariosaFW MolluskFSIIaYellow lanceElliptio lanceolatafw MolluskFSIIaYellow lanceElliptio lanceolataInsectFSSTIcAvernus cave beetlePseudanophthalmus avernusInsectFSIIcDotted skipperHesperia attalus slossonaeInsectFSIIcHubbardi's cave beetlePseudanophthalmus	FW Mollusk		IV	С	Carolina lance mussel	Elliptio angustata
FW MolluskIVbNorthern lance musselElliptio fisherianaFW MolluskIVaPocketbook musselLampsilis ovataFW MolluskIVaTriangle floaterAlasmidonta undulataFW MolluskIIaYellow lampmusselLampsilis cariosaFW MolluskFSIIaYellow lanceElliptio lanceolataFW MolluskFSIIaYellow lanceElliptio lanceolataInsectFSSTIcAppalachian grizzled skipperPyrgus wyandotInsectFSIIcDepressed glyphGlyphyalinia virginicaInsectFSIIcDotted skipperHesperia attalus slossonaeInsectFSIIcHubbard's cave beetlePseudanophthalmus hubbardi	FW Mollusk		IV	а	Creeper	Strophitus undulatus
FW MolluskIVaPocketbook musselLampsilis ovataFW MolluskIVaTriangle floaterAlasmidonta undulataFW MolluskIIaYellow lampmusselLampsilis cariosaFW MolluskFSIIaYellow lanceElliptio lanceolataInsectFSIIcAppalachian grizzled skipperPyrgus wyandotInsectFSIIcDepressed glyphGlyphyalinia virginicaInsectFSIIcDotted skipperHesperia attalus slossonaeInsectFSIIcHubbard's cave beetlePseudanophthalmus hubbardi	FW Mollusk	ST	II	а	Green Floater	Lasmigona subviridis
FW MolluskIVaTriangle floaterAlasmidonta undulataFW MolluskIIaYellow lampmusselLampsilis cariosaFW MolluskFSIIaYellow lanceElliptio lanceolataFW MolluskFSIIaYellow lancePyrgus wyandotInsectFSSTIcAppalachian grizzled skipperPyrgus wyandotInsectFSIIcDepressed glyphGlyphyalinia virginicaInsectFSIIcDotted skipperHesperia attalus slossonaeInsectFSIIcHubbard's cave beetlePseudanophthalmus hubbardi	FW Mollusk		IV	b	Northern lance mussel	Elliptio fisheriana
FW MolluskIIaYellow lampmusselLampsilis cariosaFW MolluskFSIIaYellow lanceElliptio lanceolataInsectFSSTIcAppalachian grizzled skipperPyrgus wyandotInsectFSIIcAvernus cave beetlePseudanophthalmus avernusInsectFSIIcDepressed glyphGlyphyalinia virginicaInsectFSIIcDotted skipperHesperia attalus slossonaeInsectFSIIcHubbard's cave beetlePseudanophthalmus hubbardi	FW Mollusk		IV	а	Pocketbook mussel	Lampsilis ovata
FW MolluskFSIIaYellow lanceElliptio lanceolataInsectFSSTIcAppalachian grizzled skipperPyrgus wyandotInsectFSIIcAvernus cave beetlePseudanophthalmus avernusInsectIIIcDepressed glyphGlyphyalinia virginicaInsectFSIIcDotted skipperHesperia attalus slossonaeInsectFSIIcHubbard's cave beetlePseudanophthalmus hubbardi	FW Mollusk		IV	а	Triangle floater	Alasmidonta undulata
InsectFSSTIcAppalachian grizzled skipperPyrgus wyandotInsectFSIIcAvernus cave beetlePseudanophthalmus avernusInsectIIIcDepressed glyphGlyphyalinia virginicaInsectFSIIcDotted skipperHesperia attalus slossonaeInsectFSIIcHubbard's cave beetlePseudanophthalmus hubbardi	FW Mollusk		II	а	Yellow lampmussel	Lampsilis cariosa
Insect FS II c Avernus cave beetle Pseudanophthalmus avernus Insect III c Depressed glyph Glyphyalinia virginica Insect FS II c Dotted skipper Hesperia attalus slossonae Insect FS II c Hubbard's cave beetle Pseudanophthalmus hubbardi	FW Mollusk	FS	II	а	Yellow lance	Elliptio lanceolata
Insect III c Depressed glyph Glyphyalinia virginica Insect FS II c Dotted skipper Hesperia attalus slossonae Insect FS II c Hubbard's cave beetle Pseudanophthalmus hubbardi	Insect	FSST	I	C	Appalachian grizzled skipper	Pyrgus wyandot
Insect FS II C Dotted skipper Hesperia attalus slossonae Insect FS II C Hubbard's cave beetle Pseudanophthalmus hubbardi	Insect	FS	II	C	Avernus cave beetle	Pseudanophthalmus avernus
Insect FS II c Hubbard's cave beetle Pseudanophthalmus hubbardi	Insect		III	С	Depressed glyph	Glyphyalinia virginica
hubbardi	Insect	FS	II	С	Dotted skipper	Hesperia attalus slossonae
	Insect	FS	II	С	Hubbard's cave beetle	•
	Insect	FS		С	Mud-dwelling cave beetle	hubbardi Pseudanophthalmus limicola

Insect	FS	Ш	С	Petrunkevitch's cave beetle	Pseudanophthalmus petrunkevitchi
Insect	FS	I	С	Regal fritillary	Speyeria idalia idalia
Insect		IV	С	Ribbed striate	Striatura exigua
Insect	FS	II	С	Tawny crescent	Phyciodes batesii batesii
Insect	FS	II	С	Thin-neck cave beetle	Pseudanophthalmus parvicollis
Mammal		IV	С	Allegheny woodrat	Neotoma magister
Mammal		IV	С	Appalachian cottontail	Sylvilagus obscurus
Mammal		IV	С	Eastern spotted skunk	Spilogale putorius putorius
Mammal		II	С	Fisher	Martes pennanti pennanti
Mammal	FESE	I	b	Indiana myotis	Myotis sodalis
Mammal		IV	С	Long-tailed shrew	Sorex dispar dispar
Mammal	FESE	II	а	Virginia big-eared bat	Corynorhinus townsendii virginianus
Other Terrestrial Invertebrates	FS	II	с	A cave pseudoscorpion	Mundochthonius holsingeri
Other Terrestrial Invertebrates	FS	II	С	Cave pseudoscorpion	Chitrella superba
Other Terrestrial Invertebrates		III	С	Variable mantleslug	Pallifera varia
Reptile		IV	а	Common ribbonsnake	Thamnophis sauritus sauritus
Reptile		III	а	Eastern box turtle	Terrapene carolina carolina
Reptile		IV	С	Eastern hog-nosed snake	Heterodon platirhinos
Reptile		I	а	Northern pinesnake	Pituophis melanoleucus melanoleucus
Reptile		IV	а	Queen snake	Regina septemvittata
Reptile		III	а	Smooth greensnake	Opheodrys vernalis
Reptile	CC	III	а	Spotted turtle	Clemmys guttata
Reptile	CC	IV	а	Timber rattlesnake	Crotalus horridus (timber)

APPENDIX B. SGCN SPATIAL ANALYSIS METHODS

Analysis Units

The species data was analyzed within three spatial units for Virginia: county, planning region, and hydrologic unit (HUC12). The source spatial data for these units were provided by Virginia Department of Game and Inland Fisheries (DGIF). The analysis extent was constrained to that of the Virginia counties, so that portions of the planning region and HUC12 units falling outside of the county boundaries were eliminated from the analysis. Each of the 21 planning region units was assigned an alphabetic code (e.g. Accomack-Northampton = "ACNO"). Nottoway County does not fall within the jurisdiction of any Virginia planning region and was not included in any of our analyses.

Species Data

The source data for the species analysis consisted of three datasets, all of which were provided by DGIF: aquatic tier I-II plus species, terrestrial potential and confirmed species, and peer-reviewed HUC12 species. Within these datasets, individual species are identified by Biota of Virginia (BOVA) code.

Methods

Aquatic Species

The aquatic species are represented in the source dataset by linear stream segments, or reaches. For each BOVA code present, the total length was calculated for all assigned reaches within the analysis extent. The dataset was then divided by the three analysis units, and the total BOVA length was summarized again by county, planning region, and HUC12. The BOVA percent of total length was calculated by dividing the species length for the analysis unit by the total species length.

Terrestrial Species

The terrestrial species are represented in the source dataset by area. For each BOVA code present, the total area was calculated within the analysis extent. The dataset was then divided by the three analysis units, and the total BOVA area was summarized again by county, planning region, and HUC12. The BOVA percent of total area was calculated by dividing the species area for the analysis unit by the total species area in Virginia.

Peer-Reviewed HUC12 Species

The peer-reviewed species are represented in the source dataset by 6th order hydrologic units. For each BOVA code present, the total area was calculated within the analysis extent. The dataset was then divided by the county and planning region analysis units, and the total BOVA area was summarized by county, planning region, and HUC12. The BOVA percent of total area was calculated by dividing the species area for the analysis unit by the total species area.

Priority SGCN

For each planning region, priority species were identified as those SGCNs with a total planning region unit area or length \geq 10% of the total SGCN area or length for Virginia. SGCN unit calculations were drawn from only one of the source datasets: if an SGCN was present in both the aquatic dataset and the HUC12 dataset, then the aquatic dataset took preference; and if an SGCN was present in the terrestrial dataset and the HUC12 dataset, then the terrestrial dataset took preference.