FLORA AND VEGETATION SURVEY

of the

Comet Vale Project

Prepared for

MLG Oz Ltd.



Prepared by

Goldfields Landcare Services

April 2022

TABLE OF CONTENTS

		Page
1.	<u>SUMMARY</u>	6
2.	INTRODUCTION	7
	2.1 Location	
	2.2 Objective	
	2.3 Survey Categories	
	2.4 Background Research	
	2.4.1 Rare and Priority Flora	
	2.4.2 Threatened and Priority Ecological Community Searches	
	2.4.3 Climate	
	2.4.4 Land Systems	
	2.4.5 Vegetation	
3.	METHODS	17
	3.1 Definitions of Survey Limitations	
	3.2 Survey Limitations	
4	RESULTS	22
т.		
	4.1 Flora	
	4.2 Vegetation Classification4.3 Statistical Analysis	
	4.4 Condition of the Plant Communities	
	4.4 Condition of the Flant Communities	
5.	<u>DISCUSSION</u>	61
6.	RECOMMENDATIONS	66
7.	PARTICIPANTS.	67
8	REFERENCES	68

TABLE OF CONTENTS (continued)

TABLES

Table 1: TEC and PEC nearest the Survey Area
Table 2: Survey Limitations
Table 3: Vegetation Type Proportions within Survey Area
Table 4: Priority Species Ranking and Abundance
Table 5: Vegetation Condition Scale61
Table 6: Species List for the Saline Depression65
MAPS
Map 1: Location Map 2021 Detailed Survey Area8
Map 2: PEC Search Results
Map 3: 2021 Detailed Survey Tracks
Map 4: Comet Vale Vegetation and Quadrat locations
Map 5: Persoonia leucopogon (P1) Regional Distribution
Map 6: Persoonia leucopogon (P1) Survey Area Distribution
Map 7: Apatelantha insignis (P2) Regional Distribution
Map 8: Apatelantha insignis (P2) Survey Area Distribution
Map 9: Thryptomene eremaea (P2) Regional Distribution
Map 10: Thryptomene eremaea (P2) Survey Area Distribution
Map 11: Acacia eremophila var. variablilis (P3) Regional Distribution41
Map 12: Acacia eremophila var. variablilis (P3) Survey Area Distribution42
Map 13: Alyxia tetanifolia (P3) Regional Distribution
Map 14: Alyxia tetanifolia (P3) Survey Area Distribution
Map 15: Homalocalyx grandiflorus (P3) Regional Distribution
TABLE OF CONTENTS (continued)

Map 16: Homalocalyx grandiflorus (P3) Survey Area Distribution	48
Map 17: Hysterobaeckea ochropetala subsp. cometes (P3) Regional Distribution	51
Map 18: Hysterobaeckea ochropetala subsp. cometes (P3) Survey Area Distribution	.52
Map 19: Eucalyptus jutsonii subsp. jutsonii (P4) Regional Distribution	.54
Map 20: Eucalyptus jutsonii subsp. jutsonii (P4) Survey Area Distribution	.55
Map 21: Grevillea secunda (P4) Regional Distribution	57
Map 22 Grevillea secunda (P4) Survey Area Distribution:	58
Map 23: Vegetation Condition	.60
FIGURES	
Figure 1: Menzies Mean Rainfall Graph	.14
Figure 2: Ward's Method Dendrogram	.28
Figure 3: Species Area Curve	.29
PLATES	
Plate 1: Persoonia leucopogon (P1)	.31
Plate 2: Apatelantha insignis (P2)	.34
Plate 3: Thryptomene eremaea (P2)	.37
Plate 4: Acacia eremophila var. variabilis (P3)	.50
Plate 5: Acacia eremophila var. variabilis (P3) Pods	.50
Plate 6: Alyxia tetanifolia (P3)	.43
Plate 7: Alyxia tetanifolia (P3) Flower	.43
Plate 8: Homalocalyx grandiflorus (P3)	46
Plate 9: Homalocalyx grandiflorus (P3) Flower	.46
Plate 10: Hysterobaeckea ochropetala subsp. cometes (P3) Growing in Old Borrow	

PLATES (continued)

Plate 11:	Hysterobaeckea ochropetala subsp. cometes (P3) Flower	49
Plate 12:	Hysterobaeckea ochropetala subsp. cometes (P3) Fruit	50
Plate 13:	Eucalyptus jutsonii subsp. jutsonii (P4)	53
Plate 14:	Eucalyptus jutsonii subsp. jutsonii (P4) Flowers	53
Plate 15:	Grevillea secunda (P4)	56
Plate 16:	Grevillea secunda (P4) Flower	56
Plate 17:	View of Saline Depression from NE	63
Plate 18:	Eremophila glabra subsp. tomentosa Growing in Saline Depression6	53
Plate 19:	Vegetation Fringing Saline Depression6	54

APPENDICES

- A: Species of Conservation Significance Database Search Results
- B: Quadrat Sampling Site Descriptions
- C: Plant Species List by Vegetation Type
- D: Conservation Code Definitions
- E: Vegetation Classification System

1. **SUMMARY**

Goldfields Landcare Services (GLS) conducted a Reconnaissance Flora and Vegetation Survey for MLG Oz Pty Ltd (MLG) on the Companies Exploration Lease, E 29/742, at Comet Vale, approximately 21 kilometres south-east of Menzies, over two areas covering 374 Ha. An additional 138 Ha was also surveyed within the adjacent Unoccupied Crown Land (UCL) making the total area surveyed 512 Ha. That survey was carried out between 04.10.2017 and 29.07. 2018.

A Detailed Flora and Vegetation Survey was subsequently commissioned and carried out between 17.09.2021 and 14.11.2021. This survey covered an area of 774 Ha. It excluded the previously surveyed UCL and included two proposed haulage corridors linking the surveyed areas to the Goldfields Highway.

Two Botanists conducted the fieldwork which consisted of quadrat surveys, traverses, a releve and opportunistic sampling, as well as recording the locations of the Priority plant species in and around the survey area.

Two hundred and fifteen vascular plant species have been recorded from within the survey areas. The most prevalent family was *Fabaceae* with 35 species.

No plant species gazetted as "Threatened" pursuant to Part 2 of the *Biodiversity Conservation Act 2016* Western Australia (W A) (The Conservation Codes for Western Australian Flora and Fauna) and no plant species listed as "Critically Endangered" under the *Environment Protection and Biodiversity Conservation Act 1999* (EPBC Act 1999, Commonwealth) have been recorded within the surveyed areas.

Nine plant species of conservation significance were recorded within the survey areas: *Persoonia leucopogon* (P1); *Apatelantha insignis* (P2); *Thryptomene eremaea* (P2); *Acacia eremophila* var. *variabilis* (P3); *Alyxia tetanifolia* (P3); *Homalocalyx grandiflorus* (P3); *Hysterobaeckea ochropetala* subsp. *cometes* (P3). *Eucalyptus jutsonii* subsp. *jutsonii* (P4) and *Grevillea secunda* (P4).

No Threatened Ecological Communities (TEC) or Priority Environmental Communities (PEC) were encountered during the survey.

No non-native introduced species were recorded within the survey areas.

Six vegetation types were recorded and described within the survey area.

The vegetation condition was rated as "Good" based on the Vegetation Condition Scale adapted from Keighery (1994) and Trudgen (1998) (Appendix B).

2. <u>INTRODUCTION</u>

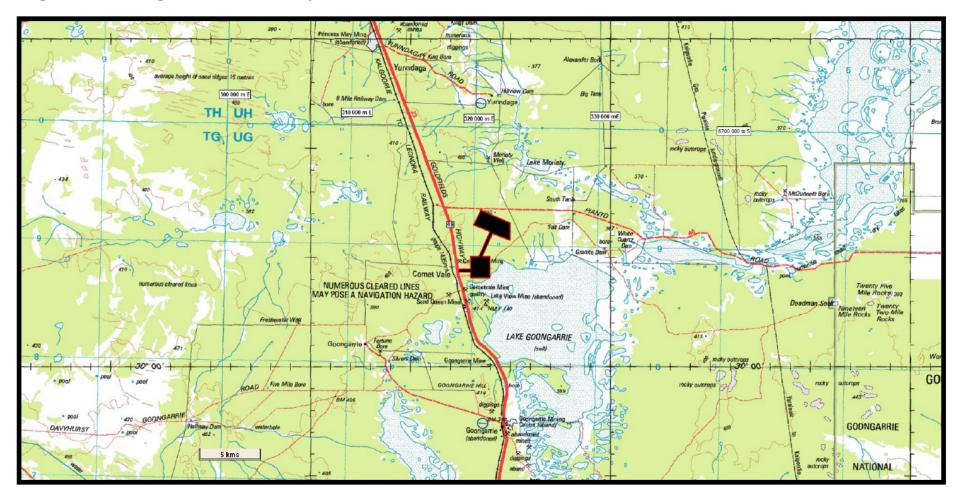
2.1 Location

The area surveyed is located 100 kilometres north of Kalgoorlie in Western Australia. It sits within the Shire of Menzies local government area and is 21 kilometres south-east of the town of Menzies. The area lies within MLG Oz Ltd.'s Exploration Lease E 29/742 where it is situated between the Goldfields Highway on the western side and Lake Goongarrie on the eastern.

The now abandoned townsite of Comet Vale, 1.5 kilometres south of the survey area, was gazetted shortly after the discovery of gold there in 1894, More recently, gold and sand have been mined locally, and extensive nickel and base metal exploration conducted throughout the area.

The pre-European vegetation mapped by Beard et al (2013) shows the vegetation type, within which this survey area lies, to have been Hummock grassland, (Triodia spp.) which is described as scattered low trees over dwarf shrubs or mixed short grass and spinifex mixed species. This vegetation type covers an area of 1.6 million hectares or 6.3% of the total area of WA. (Beard 2013, p.14)

Map 1: Location Map 2021 Detailed Survey Area



2.2 Objective

Following the 2017/18 Reconnaissance Survey, Goldfields Landcare Services (GLS) conducted a Detailed Flora and Vegetation Survey, together with Targeted surveys to delineate the boundaries of Priority plant species, over an area of 774 Ha on MLG's Exploration Lease E 29/742, as part of the company's assessment of a potential sand mining operation.

The surveys were conducted in compliance with EPA Technical Guidance Statement, December 2016, guidelines.

2.3 Survey Categories

Reconnaissance Survey

"A reconnaissance survey is undertaken to verify the information obtained from the desktop study, to characterise the flora and to delineate the vegetation units present. In some instances, a reconnaissance survey is necessary to determine the type of survey required. A reconnaissance survey generally involves a site visit by an experienced botanist to undertake low intensity sampling of the flora and vegetation, to describe the general vegetation characteristics and condition at an appropriate scale. The reconnaissance survey should clarify whether the area may support any significant flora or vegetation. If significant flora or vegetation is located or considered likely to be present during a reconnaissance survey, a targeted or detailed survey may be required." (EPA 2016, p. 5)

Targeted Survey

"A targeted survey is used to gather information on significant flora and/or vegetation. A targeted survey aims to determine the size and extent of all significant flora populations or vegetation in the survey area and to place any impacts into context" (EPA 2016, p. 5)

Detailed Survey

"A detailed survey is necessary for significant proposals to adequately address the EPA's objective for Flora and Vegetation, as a preliminary or key environmental factor of assessment." (EPA 2016, p.5)

2.4 Background Research

The purpose is to gather background information on the target area (usually at the locality scale). This involves a search of available sources of literature, data, and map-based information.

In the WA Department of Agriculture's *Technical Bulletin, No 87 An inventory and condition survey of the north-eastern Goldfields, Western Australia*, authors H. Pringle *et.al.* 1994 describe land systems according to their topography, soils and vegetation, reference to which, has provided the basis for the identification of the vegetation types described in this survey.

The other relevant survey report reviewed was Goldfields Landcare Services. (2017) "Flora and Vegetation survey of the Comet Vale Project" prepared for MLG Oz Ltd.

2.4.1 Rare and Priority Flora Searches

In WA, under the *Biodiversity Conservation Act 2016* WA (BC Act), all plants are protected. Some, which are under threat of extinction, are classified as Threatened Species. Others which are either under consideration to be declared as Threatened Species or still require monitoring are classified as Priority Flora species. The definitions of the five different classifications of Priority Species and that of Threatened Species and Presumed Extinct Species are shown in Appendix D.

A database search for Rare and Priority Flora potentially occurring within 50 kilometres of the centre of the survey area was carried out by the WA Department of Biodiversity Conservation and Attractions (DBCA) on 29.09.21, (Ref. No. 12-0921FL).

The search results were cross-checked against the results of a search of the *Environment Protection and Biodiversity Conservation Act 1999* (EPBC Act) list of Threatened Flora.

A Protected Matters Report was generated from the Department of Environment and Energy's online search facility on 07.03.2022. The report provides general guidance on matters of national environmental significance and other matters protected by the EPBC Act. The search area was located approximately at the centre of the survey area with a 40-kilometre buffer. Four plant species were listed as Endangered within the search area and three species as Vulnerable. See Appendix A.

There are 23 species classified as Threatened or Priority species recorded in the DBCA searches.

The W.A. Department of Parks and Wildlife (DPaW) Threatened and Priority Flora Database (TPFL) contained five species.

The West Australia Herbarium Database (WAHerb) contained 23.

A DBCA NatureMap Species Report was generated on 26.08.21 covering an area with a 40-km radius from the survey area which revealed 20 priority plant species occurring within it.

Some species occurred in more than one of the searches resulting in a total of 28 species of conservation significance from five searches, potentially occurring in the area (See Appendix A).

- Four species were listed as <u>Threatened (Rare)</u>
- Six plant species were listed as Priority 1
- Four plant species were listed as <u>Priority 2</u>
- Eleven plant species were listed as <u>Priority 3</u>
- Three plant species were listed as <u>Priority 4</u>

2.4.2 Threatened and Priority Ecological Communities Searches

Listed threatened species and ecological communities are recognized as a matter of national environmental significance. Consequently, any action that is likely to have a significant impact on listed threatened species and ecological communities under the *EPBC Act* must be referred to the Minister. The different categories of threatened species and threatened ecological communities and their respective definitions are shown in Appendices D.

The Australian Government Department of Environment and Energy's (DoEE) List of Threatened Ecological Communities (TEC) viewed online shows that the TEC nearest the survey area is Depot Springs stygofauna community, 237 kilometres north-west of the survey area.

A database search was conducted by the DBCA of TEC's and PEC's endorsed by the minister for the environment on 09.09 21 (Ref: 49-0821EC)

The search revealed that the nearest TEC to the survey area is the Depot Springs stygofauna complex which is located approximately 273 kilometres north-west.

Ten areas within 50 kilometres of the survey area were identified as PEC's. All were designated as Emu Land System (P3) threatened by overgrazing.

The nearest PEC to this survey area is located approximately 23 kilometres south of the survey area. (See map on page 13)

Table 1: TEC and PEC's Nearest the Survey Area.

Community Name	Status
Depot Springs stygofauna complex	Vulnerable (B)
(TEC)	
Emu Land System (405) (PEC)	Р3

Map 2: PEC Search Results



NB: Coloured areas south of the survey area represent individual locations designated as Emu Land System (P3)

2.4.3 Climate

Beard described the climate of the Murchison Region, (Austin Botanical District) in <u>Plant Life of Western Australia</u>, within which the survey area lies, as "Arid with summer and winter rains; annual precipitation 200 mm". (Beard 1990, p. 186)

The nearest Bureau of Meteorology (BOM) weather station, number 12052, is located at Menzies, which lies approximately 23 kilometres north-north-west of the survey area.

Records from the station for 105 years from 1896 to 2018 show that the mean annual rainfall is 254 mm with almost 80% of that normally falling within the eight months of January to August. The four months of September to December receive a combined total of just 52 mm constituting 20% of the annual total. The wettest month is February with a mean of 32.5 mm.

For 95 years from 1898 to 1996 the mean annual maximum temperature was 26.3° C, and the mean annual minimum temperature was 12.6° C (Bureau of Meteorology 2022).

Location: 012052 HENZIES

48

48

28

28

Jan Feb Har Apr Hay Jun Jul Aug Sep Oct Nov Dec

Honth

012052 Mean rainfall (MM)

Data for Year (2019)

Australian Government

Bureau of Meteorology

Created on Hon 21 Mar 2022 18:00 PM AEDT

Figure 1: Menzies Mean Rainfall Graph.

(BOM 2022)

2.4.4 Land Systems

Although lying within 30 kilometres of the northern boundary of the South West Interzone, the surveyed areas fall entirely within the Eastern Murchison (MUR01) sub-region of the Murchison (MUR) region as classified under the Interim Biogeographic Regionalisation of Australia (IBRA) Version 7, which states:

"Under the Convention of Biological Diversity, Australia has worked towards a target of 17 per cent of our continent to be protected as part of the National Reserve System. In building the National Reserve System, priority is given to under-represented bioregions that have less than 10 per cent of their remaining area protected in reserves." (Department of Environment and Energy (DEE) 2021).

The Murchison Bioregion is classed as Underrepresented with less than 1% protected in reserves (DWER 2021d). It is described as:

"Mulga low woodlands, often rich in ephemerals, on outcrop and fine-textured Quaternary alluvial and eluvial surfaces mantling granitic and greenstone strata of the northern part of the Yilgarn Craton. Surfaces associated with the occluded drainage occur throughout with hummock grasslands on Quaternary sandplains, saltbush shrublands on calcareous soils and Halosarcia low shrublands on saline alluvia. Areas of red sandplains with mallee-mulga parkland over hummock grasslands occur in the east." (Thackway and Cresswell 1995, p. 68)

In *Plant Life of Western Australia*, Dr. John Beard described and mapped the vegetation in the Austin Botanical District, now recognised as The Murchison Region which covers 316,239 square kilometres. He characterised the vegetation as "Predominantly mulga low woodland (*Acacia aneura*) on plains, reduced to scrub on hills. Tree steppe of *Eucalyptus* spp. and *Triodia basedowii* on sand plains." Referring to the Eastern half of the region he wrote that it has "catenas comprising sandplains on the higher ground, loam soils on the slopes and plains, and salt lakes in the valley bottoms. In some case there are "low level sandplains" in the valleys formed of sand transported from the upper parts of the landscape." (Beard 1990, p. 187)

In the WA Department of Agriculture's *Technical Bulletin, No. 87 An inventory* and condition survey of the north-eastern Goldfields, Western Australia, authors H. Pringle et.al. (Technical Bulletin No. 87) describe land systems according to their topography, soils and vegetation. The 1: 250 000 scale map of the land systems accompanying the report shows the areas surveyed for this project lie

almost entirely within the Marmion Land System with a portion of lake edge lying within the Carnegie Land System.

These land systems are described as follows:

"Marmion Land System: Extensive gently undulating sand plains (mixed spinifex, acacia, heath and mallees). (Pringle et al. p. 240)

"Carnegie Land System: Salt lakes with fringing saline flats and dunes." (Pringle et al. p.186)

2.4.5 Vegetation

Technical Bulletin No. 87 identifies six different landform units which may exist within the Marmion Land System and ten within the Carnegie Land System.

Each landform unit hosts a number of different vegetation types.

3. METHODS

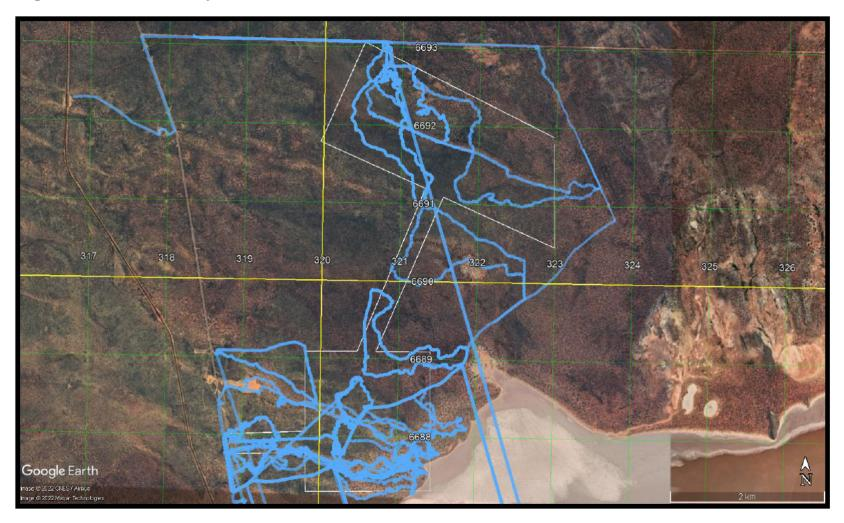
The field surveys were designed to provide data to facilitate the characterisation of the vegetation types present and produce a map depicting those units. Also, to search for Threatened or Priority plants species likely to occur in the area.

The fieldwork for the Reconnaissance Survey was carried out between 04.10.2017 and 29.07.2018 and for the Detailed and Targeted surveys from 17.09.21 to 14.11.22. They were designed to confirm the validity of the imagery interpretations made from satellite data of the area, to record and collect plant samples from traverses, and quadrat surveys, to determine the presence or otherwise of potential PEC's and flora of conservation significance and to record the condition of the vegetation.

Land Systems and associated Landform units were identified from the WA Department of Agriculture's *Technical Bulletin, No. 87 An inventory and condition survey of the north-eastern Goldfields, Western Australia.* Vegetation Types were interpreted from quadrat surveys and vegetation type boundaries defined using satellite imagery.

The survey areas were accessed from an existing track running north- east from the Goldfields Highway to Pianto/Tonkin Road and from fence line tracks. Traverses were conducted on foot within the survey areas.

Map 3: 2021 Detailed Survey Tracks



Key: tracks

Twenty-one quadrat surveys were conducted in 2017/18, and seven in 2021

Each 20m x 20m quadrat survey recorded descriptions of: Landscape, Surface, Rock Type, Soils, Overall Vegetation Type, Fire Age, Condition/Disturbances, Vegetation Stratum Height, Total Percentage Cover and Dominant Species from which a vegetation description was deduced using the Vegetation Classification System shown at Appendix E. A list of species together with their height and percentage foliar cover was also recorded.

Plant species were recorded or sampled, and locations were recorded using a Garmin GPSmap76csx device and a Garmin g66i device. Photographs were taken from the north – west corner of each quadrat. Opportunistic samples, notes, photographs, and GPS coordinates were also taken to aid the mapping and reporting.

Specimens collected in the field were subsequently identified using appropriate text references, plant keys and web sites.

Nine specimens collected during the reconnaissance survey and four from the Detailed and Targeted surveys were sent to the WA Herbarium for positive identification,

The methods adopted for the Targeted Surveys of the Priority plant species were determined by the abundance and distribution of each of the nine species. This varied from relatively few. spread over a large area e.g., *Persoonia leucopogon* (P1), where individual stems were recorded and boundaries mapped to extremely abundant and widespread, e.g., *Hysterobaeckea ochropetala* subsp. *cometes* (P3) where locations of stems were recorded in traverses and density estimates derived from that data.

3.1 Definitions of Survey Limitations

According to the EPA Guidance Statement June 2016 for Terrestrial Flora and Vegetation Surveys for Environmental Impact Assessment in Western Australia, flora and vegetation surveys may be limited by the following:

- sources of information and availability of contextual information (i.e. preexisting background versus new material);
- the scope (i.e. what life forms, etc., were sampled);
- Proportion of flora collected and identified (based on sampling, timing and intensity);
- completeness and further work which might be needed (e.g. was the relevant area fully surveyed);
- mapping reliability;

- timing, weather, season, cycle;
- disturbances (fire, flood, accidental human intervention etc.);
- intensity (in retrospect, was the intensity adequate);
- resources;
- access problems; and
- experience levels (e.g. degree of expertise in plant identification to taxon level). (EPA, pp.13-15)

An assessment of these aspects is detailed in the table below:

3.2 Survey Limitations

TABLE 2: Survey Limitations

ASPECT	CONSTRAINT	COMMENT
Sources and availability of contextual information	No	The WA Department of Agriculture's Technical Bulletin, No. 87 An inventory and condition survey of the northeastern Goldfields, Western Australia, provides extensive reference material for the area. The 2017/18 survey provided data for the 2021 Detailed and Targeted Surveys
Scope	No	The project comprised reconnaissance, detailed and targeted surveys and covered all aspects of flora and vegetation assessment and requirements for IBSA data submission. For practical purposes, the extent of the populations of some widely distributed Priority plant species, beyond the survey area, was not determined.
Proportion of flora collected and identified	No	Traverses and quadrats covered the six vegetation types encountered. Sampling was

		detailed and identification to species level was 99% complete.
Completeness	No	Twenty eight quadrat surveys and extensive foot traverses deemed sufficient.
Mapping reliability	No	Detail considered adequate for this level of survey in this region.
Timing	No	The recommended timing for the Eremaean botanical province is March-June, however the proximity of this survey area to the South-West Interzone influences flowering times and favours a Spring survey.
Disturbances	No	No impediments encountered.
Intensity	No	Survey intensity considered to be adequate.
Resources	No	Resources were adequate with 53-person days devoted to botanical survey work.
Access Problems	No	Survey areas accessible by foot and four-wheel drive vehicle.
Experience Levels	No	Personnel have combined over 32 years field surveying experience in the Eastern and North-Eastern Goldfields and Murchison Region.

4. **RESULTS**

4.1 Flora

Twenty-eight quadrats, each 20m x 20m were surveyed.

A total of 161 separate plant specimens (including duplicates) were collected from within and around the survey areas.

Two hundred and fifteen different species, including sub-species and varieties have been identified from 40 families and 102 genera.

NB These figures do not include the eight additional species located in a saline depression, outside the survey area, which are noted in the Discussion, Section 5, but were not included in the statistical analysis of the data shown in Section 4.3.

The most abundant genera were *Acacia* with 28 species followed by *Eremophila* with 14, *Eucalyptus* with 12 and *Grevillea* with 11 species.

A complete list of species recorded is shown in the attached Appendix C.

No non-native introduced species were recorded within the survey areas.

A database search was conducted by the DBCA of TEC's and PEC's endorsed by the minister for the environment on 09.09 21 (Ref: 49-0821EC)

The search revealed that the nearest TEC to the survey area is the Depot Springs stygofauna complex which is located approximately 273 kilometres north-west.

The nearest PEC to this survey area is the Emu Land System located approximately 23 kilometres south of the survey area.

No TEC's or PEC's were encountered during the survey.

No plant species gazetted as Declared Rare Flora pursuant to Part 2 of the *Biodiversity Conservation Act 2016* (W. A.) and no species listed as Threatened pursuant to the List of Threatened Flora of the *EPBC Act* (Department of Agriculture, Water and the Environment) has been recorded from within the survey area.

Nine plant species of conservation significance were recorded within and around the survey area. They are: *Persoonia leucopogon* (P1); *Apatelantha insignis* (P2); *Thryptomene eremaea* (P2); *Acacia eremophila* var. *variabilis* (P3); *Alyxia tetanifolia* (P3); *Homalocalyx grandiflorus* (P3) *Hysterobaeckea ochropetala* subsp *cometes* (P3); *Eucalyptus jutsonii* subsp. *jutsonii* (P4) and *Grevillea secunda* (P4). (See Maps 9-26)

4.2 Vegetation Classification

The Vegetation types described occur within different landforms, which, in turn, occur within different land systems as described below:

Land Systems

As mentioned in Section 2.4 above, two land systems were identified during the background research from the Department of Agriculture's Technical Bulletin 87 which covered the survey areas:

"Marmion Land System: Extensive gently undulating sand plains (mixed spinifex, acacia, heath and mallees)." (Pringle et al. p. 240)

<u>"Carnegie Land System</u>: Salt lakes with fringing saline flats and dunes." (Pringle et al. p. 186)

An additional land system, "Yilgangi", was found during the reconnaissance survey to be represented in a relatively small area (< 8 Ha), fringing the north-western corner of Lake Goongarrie, which was not identified on the 1:250 000 scale map accompanying the bulletin, probably due to the fact that it would have been too small to depict at that scale.

The <u>Yilgangi Land System</u> is described as: "Low breakaways with saline, gravelly lower plains, supporting predominantly halophytic low shrublands." (Pringle et al. p. 288)

Landforms

Six different **landform units** may occur within the Marmion Land System, eight within the Yilgangi Land System and ten within the Carnegie Land System.

Marmion Land System Landforms:

Three of the six Landform units were identified within the Marmion Land System:

Unit 1-Sand sheet – gently undulating sandplain. The vegetation was described as: "Scattered to moderately close acacia tall shrubland with occasional small mallees, a heath stratum, and spinifex and wanderrie grasses, each occasionally dominant." (Pringle et al. p. 241)

Unit 5-Dunes – occasional low (<10m) dunes occurring in the more extensive areas of Unit 1. The vegetation was described as: "Variable, often moderately close tall shrublands consisting of acacias, mallees, *Callitris collumelaris* (native pine), *Grevillea* spp. *Hakea* spp. with a heath stratum and spinifex." (Pringle et al. p. 241)

Unit 6 – Narrow drainage tracts- occasional narrow (<500 m wide), linear zones receiving concentrated run-on from Unit 2. The vegetation was described as: "Close *Acacia aneura* tall shrublands, understory may contain heath species, hardpan low shrubs, and wanderrie grasses." (Pringle et al. p. 241)

Although Unit 2, referred to above, barely encroached into the survey area, its influence in providing run-off, together with a lower elevation in the landscape, provide the conditions and vegetation consistent with that described in Unit 6.

Unit 2 was described as, "Stripped surfaces – exfoliating low (5 m) outcrops of granite with narrow fringing plains." (Pringle et al. p. 241)

Carnegie Land System Landforms

Of the ten different Landform units which may occur in the Carnegie Land System, two were identified:

Unit 1- Lake beds – lake floors. Unvegetated.

Unit 3- Saline plains- level to gently undulating highly saline lower plains and drainage zones. The vegetation was described as: "Scattered to moderately close low shrublands, usually *Halosarcia* spp. (samphire) but also *Frankenia* spp. (frankenia)." (Pringle et al. p. 187)

Yilgangi Land System Landforms

One of the eight Landform units possibly occurring within the Yilgangi Land System was mapped:

Unit 1- Breakaways – narrow, stripped, lateritised surfaces above escarpments (generally < 10 m high), with stony scree slopes. The vegetation was described as: "Scattered eucalypt woodland in the south... [of the Technical Bulletin No 87-survey area] Scattered mixed shrublands... elsewhere." (Pringle et al. p. 289)

Vegetation Types

Marmion Land System Vegetation Types

Occurring within the **Sand sheet landform**, the Vegetation Type classification of **Sandplain spinifex hummock grassland (SASP)** described in Technical Bulletin No.87 covers a number of different sub-types; typically determined by the depth of the underlying sand, the dominance of Spinifex, and represented by their upper strata, including Mallees and Mulga.

Three of these sub-types of SASP were identified and mapped within the surveyed area:

- Sandplain -gum stratum SAGS
- Sand dune shrubland SDSH
- Sandplain acacia shrublands SACS

One additional vegetation type was found within the Marmion Land System:

• Mulga wanderrie grassy shrublands – MUWA

Carnegie Land System Vegetation Types

The south-eastern corner of survey Area,1 encroaches on a salt lake, Lake Goongarrie.

One Vegetation Type was mapped within this land system: **Frankenia low shrublands** – **FRAN.** Although it is recognised that a similar vegetation type, Samphire low shrublands (SAMP) predominated in some sections of the lake edge it was not differentiated in the mapping at the scale of approximately 1:10 000.

Yilgangi Land System Vegetation Type

A small area of breakaways with stony foot slopes occurs on the north-western corner of Lake Goongarrie which is considered to be a landform described as occurring within the Yilgangi Land System. It appears to be an extension of the Yilgangi Land System that has been shown on the 1:250 000 map accompanying Technical Bulletin 87 as occurring approximately 2.5 kilometres to the east.

The Landform unit is described in Technical Bulletin 87 as:" Breakaways-narrow stripped, lateritised surfaces above escarpments (generally < 10 m high), with stony scree slopes."

Within this Landform unit, one Vegetation Type was identified and mapped:

• Greenstone hill (non - halophytic) eucalypt woodlands- GNEW

Find below the complete map of vegetation types with quadrats locations from the survey:

Map 4: Comet Vale Vegetation and Quadrat Locations.

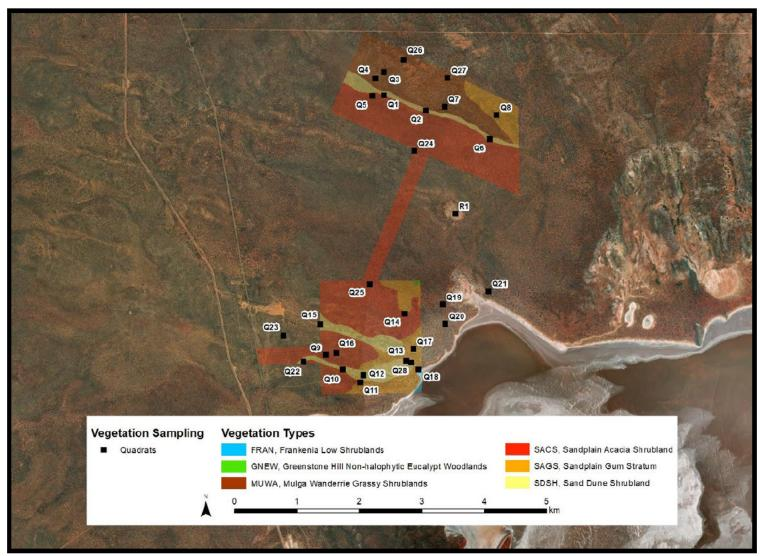


Table 3: Vegetation Type Proportions within the Survey Area

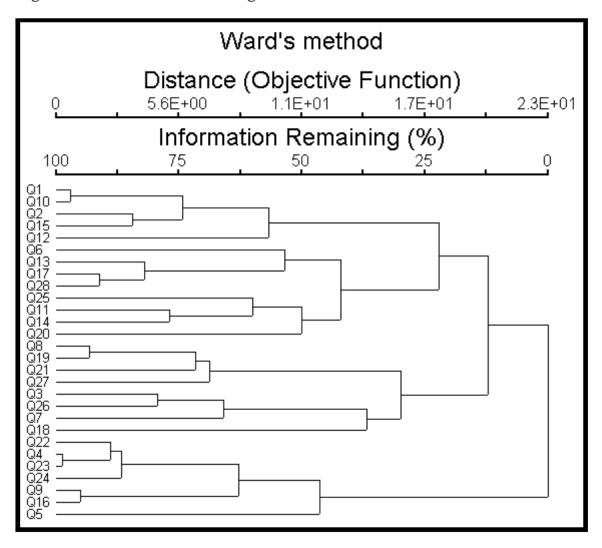
VEG TYPE	HECTARES
FRAN, Frankenia Low Shrublands	2.7
GNEW, Greenstone Hill Non-halophytic Eucalypt Woodlands	0.981
MUWA, Mulga Wanderrie Grassy Shrublands	150.184
SACS, Sandplain Acacia Shrubland	440.317
SAGS, Sandplain Gum Stratum	100.567
SDSH, Sand Dune Shrubland	78.532
Grand Total	773.281

4.3 Statistical analysis

A group cluster analysis was carried out on the data collected from the reconnaissance and detailed surveys, and a dendrogram was produced using Ward's method (Ward 1963). This is one of two methods recommended by McCune and Grace (2002),

Based on presence/absence of species, the dendrogram confirmed the grouping of 26 of the 28 quadrats into the vegetation types in which they had been previously mapped. The remaining two quadrats, 25 and 22, fell close to the mapped boundaries of the vegetation types to which they had been allocated.

Figure 2: Ward's Method Dendrogram



Quadrats 1,10, 2,15, 12, and 6 are in SDSH

Quadrats 13, 17, and 28 are in SAGS

Quadrat 25 is in SACS

Quadrats 11, 14, 20, 8 and 19 are in SAGS

Quadrat 21 is in GNEW

Quadrats 27, 3, 26, and 7 are in MUWA

Quadrat 18 is in FRAN

Quadrat 22 is in SDSH

Quadrats 4, 23, 24, 9,16 and 5 are in SACS

A species-area curve was produced using the Sorensen/Bray-Curtis distance measure with β set to -0.25, as recommended by McCune and Grace (2002)

One hundred and four species were collected opportunistically in addition to the 111 species collected within the quadrats giving a total of 215.

First and second order jack-knife estimates, calculated from the quadrat records, of the total number of species occurring within the survey area, were 159.2 and 190.4 respectively.

Chao2 classic form and Chao2 bias corrected form estimates were 184.5 and 176.6 respectively.

These figures indicate that the 111 taxa recorded from the quadrat surveys represent between 58.3 and 69.7% of the total taxa on the site.

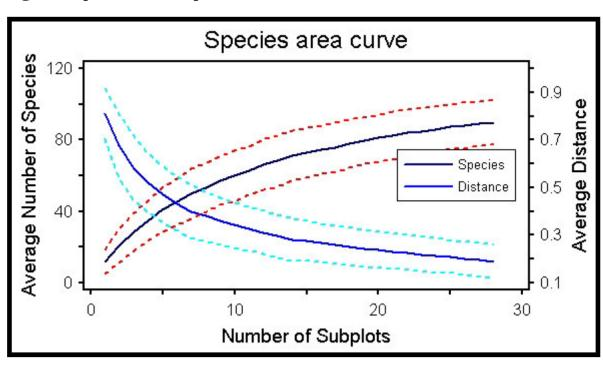


Figure 3: Species Area Graph

Priority Flora species

Nine Priority flora species were encountered within the area surveyed. *Persoonia leucopogon* (P1), *Apatelantha insignis* (P2), *Thryptomene eremaea* (P2), *Acacia eremophila* var. *variabilis* (P3), *Alyxia tetanifolia* (P3), *Homalocalyx grandiflorus* (P3), *Hysterobaeckea ochropetala* subsp. *cometes* (P3), *Eucalyptus jutsonii* subsp. *jutsonii* (P4), and *Grevillea secunda* (P4). Many of these were overlapping populations particularly in the south-eastern corner of the survey area.

The table below shows the total number of the various Priority species recorded within and around the survey area. Four species were found to extend well beyond the extent of the surveys: *Hysterobaeckea ochropetala* subsp. *cometes* (P3); *Eucalyptus jutsonii* subsp. *jutsonii* (P4); *Alyxia tetanifolia* (P3)and *Thryptomene eremaea* (P2).

Details of these species are shown below:

Table 4: Priority Species Ranking and Abundance

Priority ranking	Abundance
P1	30
Persoonia leucopogon	30
P2	4047
Apatelantha insignis	47
Thryptomene eremaea	4000
Р3	14834
Acacia eremophila var. variabilis	326
Alyxia tetanifolia	359
Homalocalyx grandiflorus	7703
Hysterobaeckea ochropetala subsp. cometes	6446
P4	1452
Eucalyptus jutsonii subsp. jutsonii	1001
Grevillea secunda	451
Total	20363

Plate 1: Persoonia leucopogon (P1)



Persoonia leucopogon (P1) was the least abundant of the Priority plant species observed with a total of 30 recordings. Although individual sightings were made in Sand Dune Shrubland and Sandplain Gum Stratum, the majority, 90%, occurred in one population which was growing on both sides of the access track at the base of a dune in the south-eastern part of the survey area, in Sandplain Acacia Shrublands.

Persoonia leucopogon (P1) is described in Florabase as: "Erect or decumbent shrub, 0.3-0.6 m high. Fl. Yellow/green-yellow, Oct to Dec. Yellow sand or sandy clay."

Map 5: Persoonia leucopogon (P1) Regional Distribution.

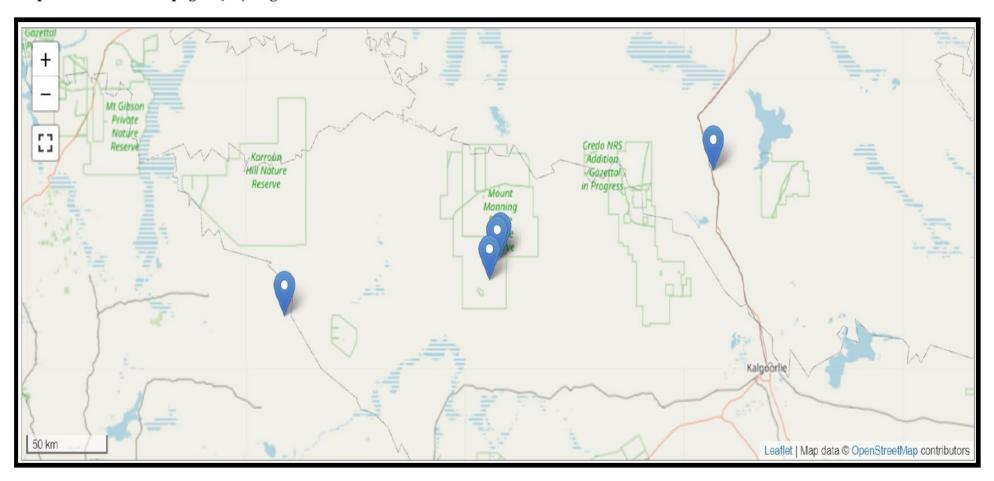


Image used with the permission of the Western Australian Herbarium, Department of Biodiversity, Conservation and Attraction (https://florabase.dpaw.wa.gov.au/browse/profile/2266) Accessed on Thursday 14 April 2022




Plate 2: Apatelantha insignis (P2)



Apatelantha insignis (P2)(previously Newcastelia insignis (P2)) was found predominantly on dunes with some juveniles and seedlings emerging on lower sandy areas between the dunes and Lake Goongarrie. Some specimens of this short-lived, disturbance specialist, recorded in the 2017/18 Reconnaissance Survey, were no longer present in 2021.

Map 7: Apatelantha insignis (P2) Regional Distribution



Image used with the permission of the Western Australian Herbarium, Department of Biodiversity, Conservation and Attraction (https://florabase.dpaw.wa.gov.au/browse/profile/50688) Accessed on Thursday 14 April 2022

Map 8: Apatelantha insignis (P2) Survey area distribution

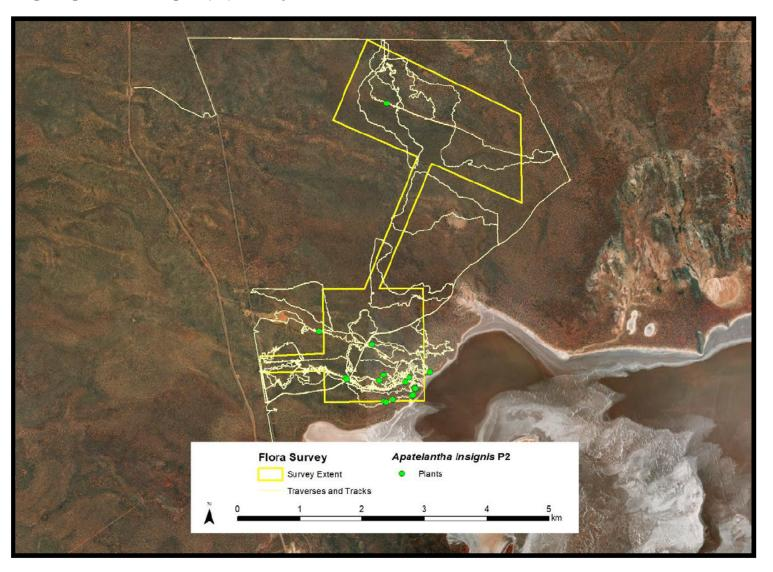
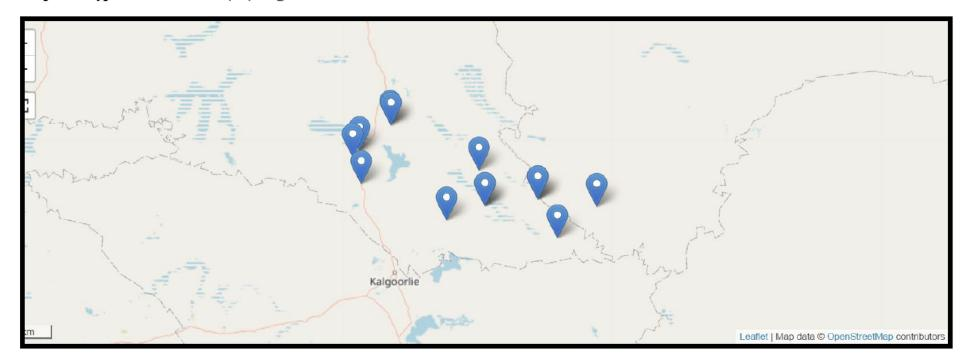


Plate 3: Thryptomene eremaea (P2)



Thryptomene eremaea (P2) was found to be growing in Mulga Wanderrie Grassy Shrublands on and around weathered granite platforms in the north of the survey area. The platforms and the *Thryptomene* that they hosted, extend beyond the northern boundary, where one large population estimated to cover approximately 17 hectares, is intersected by Tonkin Road. Estimates of the total number of stems within sub- populations in the survey area resulted in a range of 300-370 stems per hectare. Although discrete sub-populations were able to have stem counts conducted within them, each is within 500 m of another, and therefore considered to be one population with an estimated 4000 stems in total.

.



Map 9: Thryptomene eremaea (P2) Regional distribution

Image used with the permission of the Western Australian Herbarium, Department of Biodiversity, Conservation and Attraction (https://florabase.dpaw.wa.gov.au/browse/profile/19695) Accessed on Thursday 14 April 2022

Plate 4: Acacia eremophila var. variabilis (P3)



Acacia eremophila var. variabilis (P3) was confined to the Sandplain Acacia Gum Stratum in the south-east of the survey area. It extended beyond the eastern boundary of the survey area between dunes and Lake Goongarrie.

Plate 5: Acacia eremophila var. variabilis (P3) pods



Map 11: Acacia eremophila var. variabilis (P3) Regional Distribution

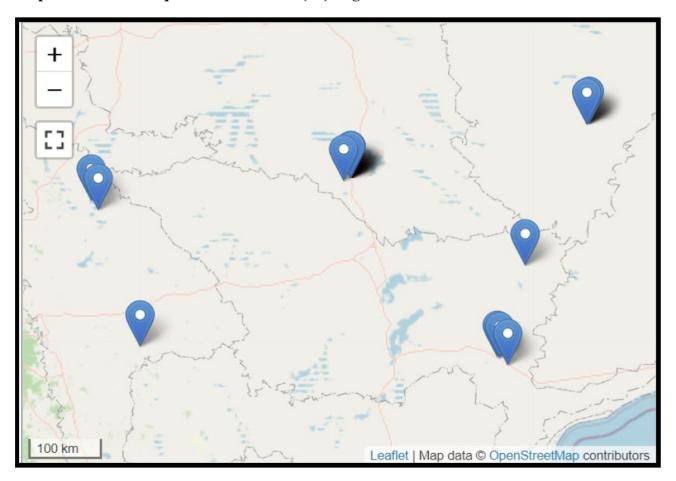


Image used with the permission of the Western Australian Herbarium, Department of Biodiversity, Conservation and Attraction (https://florabase.dpaw.wa.gov.au/browse/profile/16121) Accessed on Thursday 14 April 2022



Plate 6: Alyxia tetanifolia (P3)



In Florabase *Alyxia tetanifolia* (**P3**) is described as: "Erect, rigid, pungent shrub, 1-2 m high, to 2.5 m wide. Fl. white-cream, May to Jun or Nov. Sandy clay, loam, concretionary gravel. Drainage lines, near lakes."

In this survey it was found on or at the base of dunes, usually as single plants growing under Eucalypts and often with *A. buxifolia* which may indicate dispersal of the seed contained within the small berries of these species by birds. It occurred predominantly within the Sandplain Gum Strata vegetation type in the south-east of the survey area.

Plate 7: Alyxia tetanifolia (P3) flower.



Map 13: Alyxia tetanifolia (P3) Regional Distribution

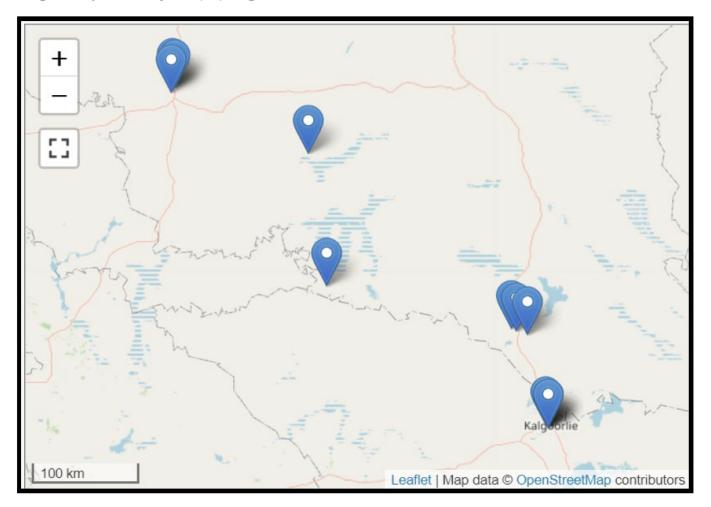



Image used with the permission of the Western Australian Herbarium, Department of Biodiversity, Conservation and Attraction (https://florabase.dpaw.wa.gov.au/browse/profile/14636) Accessed on Thursday 14 April 2022.




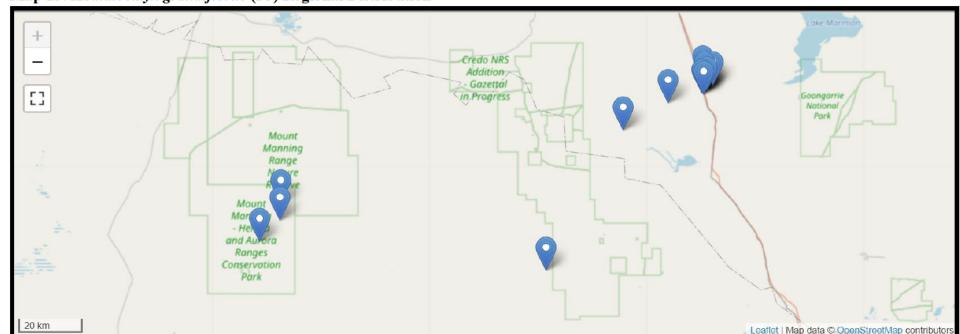
Plate 8: Homalocalyx grandiflorus (P3)



Homalocalyx grandiflorus (P3) was largely restricted to the Sand Dune Shrubland vegetation type, with some recordings in the adjacent Sandplain Acacia Shrubland and Sandplain Gum Stratum vegetation types. Florabase provides the description: Spreading shrub, 0.2-0.5(-2) m high. Fl. purple-red-pink, Oct to Dec. Yellow sand. Sandplains.

Plate 9: Homalocalyx grandiflorus (P3) flower





Map 15: Homalocalyx grandiflorus (P3) Regional Distribution

Image used with the permission of the Western Australian Herbarium, Department of Biodiversity, Conservation and Attraction (https://florabase.dpaw.wa.gov.au/browse/profile/5811) Accessed on Thursday 14 April 2022.




Plate 10: Hysterobaeckea ochropetala subsp. cometes (P3) growing in old borrow pit



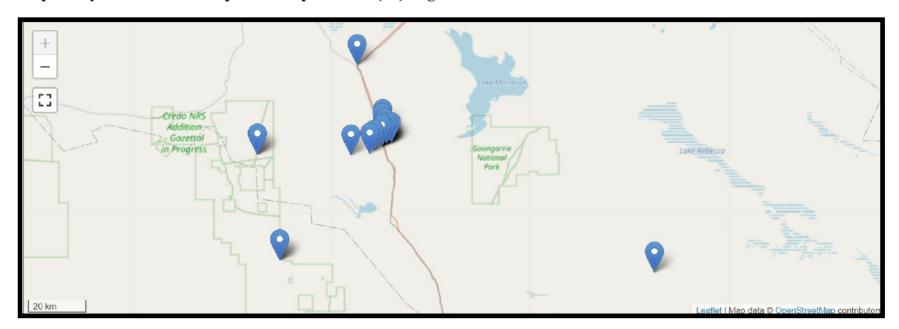
Plate 11: Hysterobaeckea ochropetala subsp. cometes (P3) flower



Plate 12: Hysterobaeckea ochropetala subsp. cometes (P3) fruit



Hysterobaeckea ochropetala subsp. cometes (P3) was found to be growing extensively throughout the largest of the vegetation types mapped, Sandplain Acacia Shrubland, with relatively few recordings in Sand Dune Shrubland. It extended beyond the survey boundaries and was dominant in some previously disturbed areas such as borrow pits and old mineral exploration grid lines. Traverses conducted in order to estimate the total number of stems per Ha yielded different results, reflective of the effect of disturbance on this species. A single traverse over 150 m in a previously disturbed area indicated a density of 6067 stems per Ha, while the average of three traverses in undisturbed shrubland indicated 1169 stems per Ha.



Map 17: Hysterobaeckea ochropetala subsp. cometes (P3) Regional Distribution

Image used with the permission of the Western Australian Herbarium, Department of Biodiversity, Conservation and Attraction (https://florabase.dpaw.wa.gov.au/browse/profile/48649) Accessed on Thursday 14 April 2022.




Plate 13: Eucalyptus jutsonii subsp. jutsonii (P4)

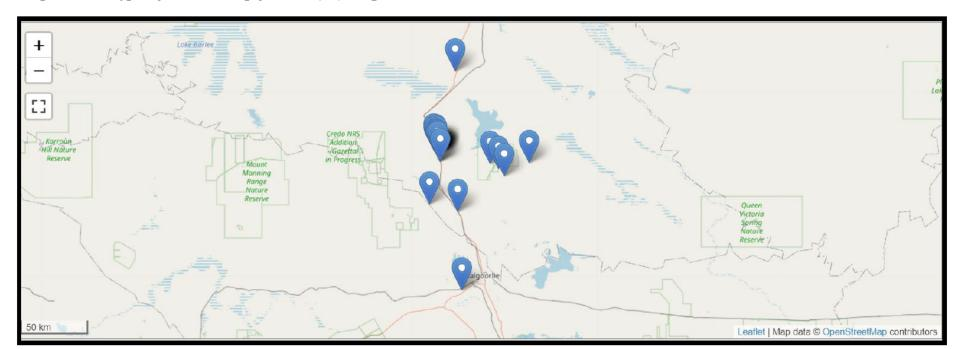


Plate 14: Eucalyptus jutsonii subsp. jutsonii (P4) flowers



Eucalyptus jutsonii subsp. jutsonii (P4) was only found in the southern part of the survey area where it occurred in the vegetation types Sand Dune Shrubland, Sandplain Gum Stratum and Sandplain Acacia Shrubland. Florabase describes this

species as: "(Mallee), 4-7 m high, bark rough over most stems, grey to light grey-brown. Red to pale orange deep sands. Undulating areas and on dunes."



Map 19: Eucalyptus jutsonii subsp. jutsonii (P4) Regional Distribution

Image used with the permission of the Western Australian Herbarium, Department of Biodiversity, Conservation and Attraction (https://florabase.dpaw.wa.gov.au/browse/profile/31815) Accessed on Thursday 14 April 2022.




Plate 15: Grevillea secunda (P4)



Plate 16: Grevillea secunda (P4) flower.



Grevillea secunda (P4) was found in the vegetation types, Sand Dune Shrubland and Sandplain Gum Stratum, in the south-east of the survey area. It is described in Florabase as: "Low spreading shrub, 0.3-0.8 m high. Fl. red, Sep to Oct. Yellow or red sand. Sand dunes, sandplains."

Map 21: Grevillea secunda (P4) Regional Distribution



Image used with the permission of the Western Australian Herbarium, Department of Biodiversity, Conservation and Attraction (https://florabase.dpaw.wa.gov.au/browse/profile/2092) Accessed on Thursday 14 April 2022.



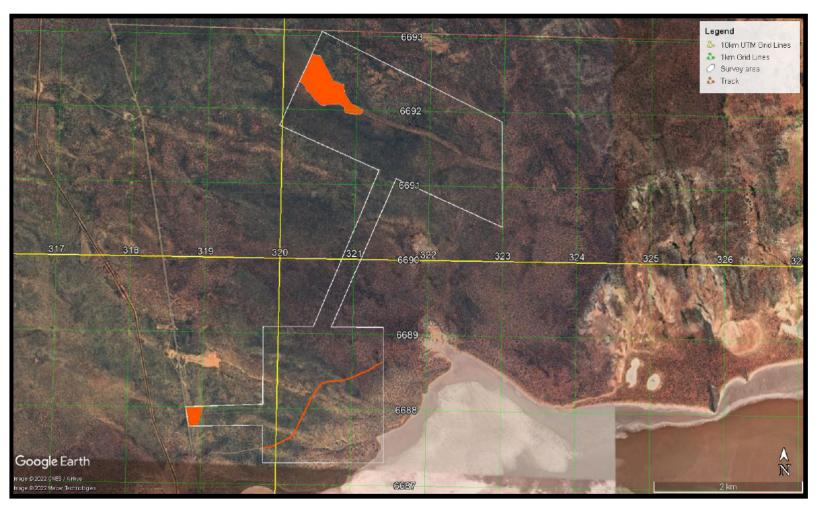
4.4 Condition of the Plant Communities

The vegetation in the area surveyed had been subjected to a variety of historical disturbances dating back to the discovery of gold in the area around 1894, (Wikipedia) and the subsequent requirement for mining timbers and condenser fuel. Sandalwood was also harvested from the area, and fence post cut to contain the sheep on the surrounding sheep stations. More recently, the mineral exploration boom of the late 1960's has left a number of old grid lines and drill sites throughout the area. Adjacent to the Goldfields Highway, which is within five kilometres of the furthest point of the survey area, some old borrow pits have been left to naturally revegetate. Sand has been mined from a now abandoned pit covering approximately 6.5 hectares which is located adjacent to the Goldfields Highway and within 500 m of this survey area

Near the north-western corner of the survey area, a bush fire, estimated to have occurred approximately 10 years ago, had burnt approximately 30 Ha of the survey area. The disturbance from the borrow pits covers approximately four hectares of the proposed southern haul road alignment. An additional 2.5 hectares has been classed as disturbed to cover the track passing through the southern part of the survey area, and only those grid lines which are still readily navigable on foot and discernable on Google Earth when viewed at a scale of approximately 1:13 000. Although these areas totalling 36.5 hectares or 4.7 % of the total survey area, have been disturbed, they are capable of regeneration and therefore not classified as Degraded.

Based on the vegetation condition scale adapted from Kieghery (1994) and Trudgen (1998), shown below, the condition of the vegetation in the area surveyed was classified as Good.

Map 23: Vegetation Condition



Highlighted portions indicate disturbed areas

Table 5: Vegetation Condition Scale for Eremaean and Northern Botanical Provinces (Keighery 1994, Trudgen 1988) taken from EPA (2016)

Excellent	Pristine or nearly so, no obvious signs of damage caused by human	
	activities since European settlement.	
Very Good	Some relatively slight signs of damage caused by human activities since European settlement. For example, some signs of damage to tree trunks caused by repeated fire, the presence of some relatively non-aggressive weeds, or occasional vehicle tracks.	
Good	More obvious signs of damage caused by human activity since European settlement, including some obvious impact on the vegetation structure such as that caused by low levels of grazing or slightly aggressive weeds.	
Poor	Still retains basic vegetation structure or ability to regenerate it after very obvious impacts of human activities since European settlement, such as grazing, partial clearing, frequent fires or aggressive weeds.	
Degraded	Severely impacted by grazing, very frequent fires, clearing or a combination of these activities. Scope for some regeneration but not to a state approaching good condition without intensive management. Usually with a number of weed species present including very aggressive species.	
Completely Degraded	Areas that are completely or almost completely without native species in the structure of their vegetation; i.e. areas that are cleared or 'parkland cleared' with their flora comprising weed or crop species with isolated native trees or shrubs.	

5. **DISCUSSION**

The WA Department of Agriculture's Technical Bulletin, No. 87 covers a survey area of 100 570 square kilometres. The Marmion Land System, within which this survey falls, occupies 4943 square kilometres or 4.9% of that area.

Six vegetation types were recorded and mapped within this Detailed Survey area of 774 hectares, which represents 0.16% of the land system.

Nine priority species were found growing in and around the survey area with the greatest concentration occurring where their populations overlapped in the southeast corner of the survey area. While some of these species are widespread regionally and abundant within

the survey area, one species, *Persoonia leucopogon* (P1) was restricted within the survey area to one small population of 27 stems in SACS (but within 50 metres of base of a dune) and three single stems, encountered elsewhere.

Given the nature of the proposed activity, i.e., shallow strip mining of sand, and associated haulage roads, any physical disturbance created would be confined to the Sand Dune Shrubland and Sandplain Acacia Shrubland vegetation types, with potential for indirect disturbance to the adjacent transition zones or vegetation types of Sandplain Gum Stratum and Mulga Wanderrie Grassland As referred to below, the high concentration of Priority species between the existing access track in the south of the survey area and Lake Goongarrie must be considered to be under threat if mining operations extended in to this area.

Although falling outside the Detailed Survey area, a feature observed on the Google Earth image of the area (51J 321965 m E; 6690160 m S) which appeared anomalous within the surrounding vegetation type of Sandplain Acacia Shrubland, was investigated and found to be a saline depression covering approximately five hectares. A releve' was conducted and recorded several species which had not been seen elsewhere during the survey.

It was subsequently determined that the depression was fed from a drainage tract funnelling water into it from the north-west, which, in turn, was fed from a broad valley, and that one of the proposed haulage roads would intersect that drainage tract approximately 600m up-slope from the depression.

Given the potential of the proposed haul road to divert the drainage and have a detrimental effect on the environment in and around this depression, consideration should be given to its construction in order to minimise any unintended consequences.

Photographs of the saline depression and a list of the species recorded around it are shown below, with those species not observed elsewhere marked with an asterisk:

Plate 17: View of Saline Depression from NE



Plate 18: Eremophila glabra subsp. tomentosa Growing in Saline Depression




Plate 19: Vegetation Fringing Saline Depression



.

List of species recorded in and around the saline depression located at 51J 321965 m E; 6690160 m S

Table 6: Species list for Saline Depression

Family	Genus	Species
Myrtaceae	Melaleuca	halmaturorum*
Frankeniaceae	Frankenia	fecunda*
Chenopodiaceae	Tecticornia	indica subsp. bidens
Asteraceae	Angianthus	tomentosus
Chenopodiaceae	Atriplex	bunburyana
Scrophulariaceae	Eremophila	glabra subsp. tomentose*
Asteraceae	Senecio	pinnatifolius*
Asteraceae	Senecio	lacustrinus*
Scrophulariaceae	Eremophila	decipiens subsp. decipiens
Chenopodiaceae	Maireana	sedifolia
Scrophulariaceae	Eremophila	metallicorum
Montiaceae	Calandrinia	translucens*
Solanaceae	Lyceum	austral*
Solanaceae	Solanum	lasiophyllum
Amaranthaceae	Ptilotus	obovatus
Chenopodiaceae	Enchylaena	tomentosa
Chenopodiaceae	Maireana	georgei*
Pittosporaceae	Pittosporum	angustifolium
Proteaceae	Grevillea	sarissa
Fabaceae	Senna	artemisioides subsp. filifolia
Fabaceae	Acacia	jennerae

^{*}Observed only at this location

6. <u>CONCLUSIONS AND RECOMMENDATIONS</u>

A total of 215 species (including sub-species and varieties) from 40 families and 106 genera have been recorded in the survey area. The most prevalent families recorded were *Fabaceae* and *Myrtaceae* (Appendix C).

- No plant species gazetted as Threatened or Declared Rare Flora pursuant to subsection (2) of section 23F of the *Biodiversity Conservation Act 2016* (W. A.) were recorded.
- No plant species listed as Threatened pursuant to Schedule 1 of the *Environment Protection and Biodiversity Conservation Act 1999* (Commonwealth) (Department of Agriculture, Water, and the Environment) were recorded.
- No species listed as Declared by the Department of Agriculture and Food Western Australia under the *Biosecurity and Agricultural Management Act 2007* were recorded.
- No plant species listed as a Weed of National Significance (WoNS) under the *EPBC Act* were encountered in the survey area. Weeds of National Significance are considered by the States and Territories to pose a significant threat to biodiversity.
- Nine species identified as Priority species, listed by DBCA (2019) have been recorded.
- No TECs listed by the DBCA (2019) were recorded.
- No TECs listed by the Australian Government Department of Environment and Energy were identified.
- No PECs listed by the DBCA (2019) were recorded.

An Index of Biodiversity Surveys for Assessment (I.B.S.A.) data package has been prepared in accordance with the requirements of *the Environmental Protection Act of 1986*. and the priority flora report forms will be submitted.

The following recommendations are made to protect and enhance the conservation and botanical values in the Comet Vale Project area:

- Ground disturbance and clearing of vegetation should be limited to that which is essential for the development of the project.
- If this project is to proceed and disturbance to the Priority Flora identified is unavoidable, an application to impact Priority Flora should be submitted to the Regional DBCA office.

- Retain and stockpile cleared vegetation for use in the later rehabilitation of disturbed areas as per techniques previously employed at other MLG operated sites.
- Where possible, maintain existing drainage systems e.g., do not allow roads etc. to disrupt or divert historic flow patterns.
- Apply weed control measures.

7. PARTICIPANTS

Mr Phil Stanley Dip Cart, Dip Hort and Ms Paula Pavlovic BA, MA of Goldfields Landcare Services carried out the field work, plant identification, mapping, report and IBSA data preparation for this project. Flora Taking (Biological Assessment) Licence numbers: FB2000231 and FB62000232.

Statistical analysis was conducted by Dr Chris Hancock, BSc, PhD and GIS mapping by Mr Andrew Waters, BSc, GradCertGIS, AdvCertHort. of Woodgis.

8. REFERENCES

Beard, J.S. Plant Life of Western Australia. Kenthurst, NSW: Kangaroo Press, 1990.

Beard, J.S. and GR Beeston, JM Harvey, AJM Hopkins, DP Shepherd. *The vegetation of Western Australia at the 1:3,000,000 scale*. Conservation Science Western Australia. 9(1): 1-152 (2013).

https://www.dpaw.wa.gov.au/images/documents/about/science/cswa/articles/CONSERVATION_SCIENCE_VOL_9.1print_ready_low.pdf_Retrieved_April 2022.

Bell, Una. *Common native grasses of southwest WA*. Perth: Department of Environment and Conservation, 2008.

Blackall, W.E. and Grieve, B.J. *How to know Western Australian wildflowers, part 1*. Perth: University of Western Australia, 1988.

Blackall, W.E. and Grieve, B.J. *How to know Western Australian wildflowers, part IIIA*. Perth: University of Western Australia, 1980.

Blackall, W.E. and Grieve, B.J. *How to know Western Australian wildflowers, part IIIB*. Perth: University of Western Australia, 1981.

Blackall, W.E. and Grieve, B.J. *How to know Western Australian wildflowers, part IV.* Perth: University of Western Australia, 1982.

Brooker, M.I.H. and D.A. Kleinig. *Field guide to Eucalypts, south-western and Southern Australia volume 2 ,second edition*. Melbourne: Bloomings Books, 2001.

Bureau of Meteorology. *Groundwater Dependent Ecosystems Atlas*. http://www.bom.gov.au/water/groundwater/gde/map.shtml Retrieved March 2022.

Chinnock, R.J. Eremophila and allied genera. Sydney: Rosenberg Publishing Pty Ltd, 2007

Debenham, C. The Language of Botany. The Society for Growing Australian Plants.

Department of Agriculture, Water and the Environment. *Australia's bioregions (IBRA)*, (Commonwealth) https://www.environment.gov.au/land/nrs/science/ibra Retrieved Sept 2021a.

Department of Agriculture, Water and the Environment. *Environment Protection and Biodiversity Conservation Act 1999*. (Commonwealth) http://www.environment.gov.au/epbc Retrieved Sept 2021b.

Department of Agriculture, Water and the Environment. *National Reserve System – IBRA Subregion Protection Level*. https://www.environment.gov.au/system/files/pages/5b3d2d31-2355-4b60-820c-e370572b2520/files/ibra-subregions-protection-2020.pdf Retrieved Sept 2021c.

Department of Agriculture, Water and the Environment. *National Reserve System – Underrepresented Bioregions*.

https://www.environment.gov.au/system/files/pages/5b3d2d31-2355-4b60-820c-e370572b2520/files/ibra-underrep-capad-2020.pdf Retrieved Sept 2021d.

Department of Agriculture, Water and the Environment. *Protected Matters Search Tool*. (Commonwealth) http://www.environment.gov.au/epbc/protected-matters-search-tool Retrieved March 2022a.

Department of Agriculture, Water and the Environment. http://www.environment.gov.au/cgi-bin/sprat/public/publiclookupcommunities.pl. Retrieved March 2022b

Department of Agriculture, Water and the Environment. *Threatened ecological communities in Western Australia*. (Commonwealth)

https://www.environment.gov.au/biodiversity/threatened/communities/wa Retrieved March 2022c

Department of Biodiversity, Conservation and Attractions. *Biodiversity Conservation Act* 2016 summary table. https://www.dbca.wa.gov.au/sites/default/files/2019-10/Biodiversity%20Conservation%20Act%202016%20summary%20table.pdf Retrieved Feb 2022

Department of Biodiversity, Conservation and Attractions. *Threatened and Priority Flora, Fauna and Ecological Communities Database Searches*. https://www.dpaw.wa.gov.au/images/Database%20Search%20request%20information%20sheet%20PDF%20213%20KB.pdf Retrieved Sept 2021.

Department of the Environment and Energy. *Interim Biogeographic Regionalisation for Australia, Version 7 419 subregions.* (Commonwealth) http://www.environment.gov.au/system/files/pages/5b3d2d31-2355-4b60-820c-e370572b2520/files/subregions-new.pdf Retrieved August 2021.

Department of Parks and Wildlife *Definitions of Conservation Codes*. https://www.dpaw.wa.gov.au/images/documents/plants-animals/threatened-species/Listings/Conservation%20code%20definitions.pdf, 2016. Retrieved April 2022.

Department of Parks and Wildlife *Definitions of Threatened and Priority Ecological Communities*. https://www.dpaw.wa.gov.au/images/plants-animals/threatened-species/definitions categories and criteria for threatened a priority ecological communities.pdf, 2013. Retrieved April 2022.

Department of Parks and Wildlife *Threatened species Listings*. https://www.dpaw.wa.gov.au/images/documents/plants-animals/threatened-species/Listings/Priority%20Ecological%20Communities%20list.pdf Retrieved April 2022.

Department of Primary Industries and Regional Development. Research Library. *Geographic Information Services Maps. Pre-European Vegetation of Western Australia*. https://researchlibrary.agric.wa.gov.au/gis maps/16/ Retrieved April 2022.

Environmental Protection Authority. *Technical Guidance Flora and Vegetation Surveys for Environmental Impact Assessment December 2016.*https://www.epa.wa.gov.au/sites/default/files/Policies_and_Guidance/Guideline-Flora-Vegetation-131216 4.pdf Retrieved August 2021.

Flora Base, Western Australia Herbarium online resource. https://florabase.dpaw.wa.gov.au/, Retrieved April 2022.

Green, J.W. Malleostemon, a new genus of Myrtaceae (subfamily Leptospermoideae, tribe Chamelaucieae) from south-western Australia. Nuytsia 4 (1983): 295-315.

Grieve, B.J. *How to know Western Australian wildflowers, part 2, second edition.* Perth: University of Western Australia, 1998.

Goldfields Landcare Services. *Flora and Vegetation Reconnaissance survey of the Comet Vale Project*. Unpublished report prepared for MLG Oz Pty. Ltd., 2018.

Google Earth image. Retrieved October to December 2018.

Guerin, Greg. (2006) *Systematics and biology of Hemigenia R. Br. And Microcorys*. [Unpublished doctoral dissertation]. R.Br.School of Earth and Environmental Sciences, Discipline of Environmental Biology.

Hunter, John T. and Jeremy J. Bruhl. *Three new species of Phyllanthus (Euphorbiaceae: Phyllantheae) for the Northern Terrritory, one new species for Western Australia, and notes on other Phyllanthus species occurring in these regions.* Nuytsia 11(2): 147-163 (1997).

Lander, N.S. New species of Olearia (Asteraceae: Astereae) endemic to Western Australia. Nuytsia 7(2): 141-159 (1990).

Maslin, Bruce R. Miscellaneous new species of Acacia (Fabaceae: Mimosoideae) from southwest Western Australia. Nuytsia 24 (2014): 139-159.

McCune, B. and Grace, J.B. *Analysis of Ecological Communities*. MjM Software Design. Gleneden Beach, Oregon (2002).

Meissner, Rachel and Jessica Wright. Flora and vegetation of banded iron formations of the Yilgarn Craton: Perseverance Greenstone Belt. Conservation Science W. Aust. 7 (3): 593-604 (2010).

Mitchell, A.A. and D.G. Wilcox. *Arid Shrubland Plants*. Nedlands: Department of Agriculture, 1994.

Obbens, F.J. A review of the tuberous Calandrinia species (section Tuberosae), including three new species for Western Australia. Nuytsia 16(1): 95–115 (2006).

Pringle, H.J.R., A.M.E. Van Vreeswyk and S.A.Gilligan. *Technical Bulletin No.87, An inventory and condition survey of the north-eastern Goldfields, Western Australia*. South Perth: Department of Agriculture, 1994.

Rye, B.L. A partial revision of the south-western Australian species of Micromyrtus (Myrtaceae: Chamelaucieae). Nuytsia 16(1): 117–147 (2006).

Rye, B. L. A revision of south-western Australian species of Micromyrtus (Myrtaceae) with five antisepalous ribs on the hypanthium. Nuytsia 15 (2002): 101-122.

Rye, Barbara L. *An update to the taxonomy of some Western Australian genera of Myrtaceae tribe Chamelaucieae. 1. Calytrix.* Nuytsia 23 (2013): 483-501.

Rye, B.L. New and priority taxa in the genera Cryptandra and Stenanthemum (Rhamnaceae) of Western Australia. Nuytsia 10 (1995): 255-305.

Rye, Barbara L. Reinstatement of Ericomyrtus (Myrtaceae: Chamelaucieae), with three new combinations. Nuytsia 25 (2015): 131-143.

Rye, B. L. and M. E. Trudgen. *Aluta, a new Australian genus of Myrtaceae*. Nuytsia 13 (2000): 345-266.

Urban, Anne. Wildflowers and Plants of Central Australia. Fishermen's Bend Victoria: Portside Editions Pty Ltd, 1993.

Wildlife Conservation Act of 1950 (Government of Western Australia). https://www.legislation.wa.gov.au/legislation/statutes.nsf/main_mrtitle_1080_homepage.html Retrieved August 2021.

World Wide Wattle. (www.worldwidewattle.com) Retrieved Nov 2021.

Appendix A: Species of Conservation Significance Database Search Result

Appendix A: Species of Conservation Significance recorded from DBCA data searches and DAWE Protected Matters Search. (See Key at bottom)

Taxon	Cons_Code	WAHERB	TPFL	NatureMap	EPBCA	Protected Matters
Acacia eremophila var. variabilis	3	X		X		
Alyxia tetanifolia	3	X	X	X		
Apatelantha insignis (prev. AKA Newcastelia insignis)	2	X	X	X		
Calandrinia quartzitica	1	X		X		
Chrysocephalum apiculatum subsp. norsemanense	3	X		X		
Elatine macrocalyx	3	X		X		
Eleocharis papillosa	3	X		X	V	
Eucalyptus educta	2	X		X		
Eucalyptus jutsonii subsp. jutsonii	4	X		X		Vulnerable
Eutaxia rubricarina	3	X		X		
Gastrolobium graniticum	T				T	Endangered
Grevillea erectiloba	4	X		X		
Grevillea subterlineata	3	X				
Homalocalyx grandiflorus	3	X	X	X		
Hysterobaeckea ochropetala subsp. cometes	3	X		X		
Malleostemon sp. Adelong (G.J. Keighery 11825)	2	X		X		
Myriophyllum lapidicola	T					Endangered
Notisia intonsa	3	X				
Persoonia leucopogon	1	X	X	X		
Philotheca coateana	3	X	X	X		
Ptilotus rigidus	1	X		X		

Taxon	Cons_Code	WAHERB	TPFL	NatureMap	EPBCA	Protected Matters
Ptilotus sp. Kalgoorlie (J. Jackson & B. Moyle						
260)	1	X				
Rhodanthe uniflora	1	X		X		
Ricinocarpos brevis	T				E	Endangered
Sowerbaea multicaulis	4	X		X		
Tecticornia flabelliformis	1				V	Vulnerable
Thelimytra stellata	T				Е	Endangered
Thryptomene eremaea	2	X		X		

KEY:

T: Threatened (DBCA)

P1, P2, P3, & P4: Priority rating (DBCA)

EPBC: Environment Protection and Biodiversity Conservation Act 1999

E: Endangered (EPBC)

CE: Critically Endangered

V: Vulnerable

WAHerb: WA Herbarium Database (DBCA)

NatureMap: NatureMap (DBCA)

TPFL: Threatened and Priority Flora Database (DBCA)



Appendix C: Species List by Vegetation Type

Appendix C: Species List by Vegetation Type

Family	Canada	Smaring	CDCII	CACC	CACC	MUW	GNE	EDAN
Family	Genus	Species	SDSH	SACS	SAGS	A	W	FRAN
Aizoaceae	Gunniopsis	quadrifida			X		X	X
Aizoaceae	Gunniopsis	rodwayi						X
Amaranthaceae	Ptilotus	drummondii			X			
Amaranthaceae	Ptilotus	exultatus			X			
Amaranthaceae	Ptilotus	obovatus			X	X		
Amaranthaceae	Ptilotus	polystachyus			X			
Amaranthaceae	Surreya	diandra						X
Apocynaceae	Alyxia	buxifolia	X	X	X	X	X	
Apocynaceae	Alyxia	tetanifolia (P3)	X		X		X	
Apocynaceae	Leichhardtia	australis	X		X			
Araliaceae	Hydrocotyle	glochidiata						X
Asparagaceae	Thysanotus	manglesianus		X		X		
Asteraceae	Calocephalus	francisii						X
Asteraceae	Cratystylis	subspinescens			X			
Asteraceae	Olearia	lanuginosa	X		X			
Asteraceae	Olearia	meullerii		X	X	X	X	
Asteraceae	Olearia	ramosissima	X					
Asteraceae	Olearia	stuartii			X			
Asteraceae	Olearia	subspicata	X	X	X			
Asteraceae	Rhodanthe	floribunda		X				
Asteraceae	Waitzia	accuminata				X		
Boraginaceae	Halgania	cyanea var. Allambi Station			X		X	

Appendix C: Species List by Vegetation Type (continued)

Family	Genus	Species	SDSH	SACS	SAGS	MUW A	GNE W	FRAN
Campanulaceae	Lobelia	fissiflora	SDSII		SAGS	A	**	TIXAL
				X				
Casuarinaceae	Allocasuarina	erioclamys	X					
Casuarinaceae	Allocasuarina	helmsii		X			X	
Casuarinaceae	Allocasuarina	Sp.				X		
Casuarinaceae	Allocasuarina	spinosissima	X		X			
Casuarinaceae	Casuarina	pauper			X		X	
Chenopodiaceae	Atriplex	bunburyana			X			X
Chenopodiaceae	Atriplex	nana						X
-		rhadinostachya subsp.						
Chenopodiaceae	Dysphania	rhadinostachya				X		
Chenopodiaceae	Enchylaena	tomentosa			X			
Chenopodiaceae	Maireana	amoena			X			X
Chenopodiaceae	Maireana	glomerifolia			X			
Chenopodiaceae	Maireana	sedifolia						X
Chenopodiaceae	Rhagodia	drummondii					X	X
Chenopodiaceae	Salsola	australis			X			
Chenopodiaceae	Sclerolaena	parviflora			X			
Chenopodiaceae	Tecticornia	indica subsp. bidens						X
Chenopodiaceae	Tecticornia	peltata						X
Chenopodiaceae	Tecticornia	pergranulata subsp. pergranulata						Х
Chenopodiaceae	Tecticornia	pterygosperma subsp. pterygosperma						X
Chenopodiaceae	Tecticornia	undulata						Х
Cupressaceae	Callitris	columellaris	X	X	X			
Cupressaceae	Callitris	preissii				X		

Appendix C: Species List by Vegetation Type (continued)

						MUW	GNE	
Family	Genus	Species	SDSH	SACS	SAGS	A	W	FRAN
Cyperaceae	Chrysitrix	distigmatosa			X			X
Cyperaceae	Schoenus	subaphyllus	X		X			
Ericaceae	Leucopogon	sp Coolgardie (M. Hislop & F. Hort MH 3917)	X					
Euphorbiaceae	Bertya	dimerostigma	X	X	X			
Fabaceae	Acacia	accuminata				X		
Fabaceae	Acacia	aneura					X	
Fabaceae	Acacia	burkittii	X	X		X	X	
Fabaceae	Acacia	caesaneura		X	X	X	X	
Fabaceae	Acacia	colletioides	X		X	X	X	
Fabaceae	Acacia	coolgardiensis subsp. coolgardiensis	X		X	X		
Fabaceae	Acacia	craspedocarpa	X			X		
Fabaceae	Acacia	effusifolia	X	X	X	X	X	
Fabaceae	Acacia	eremophila var. variabilis (P3)			X			
Fabaceae	Acacia	erinaceae					X	
Fabaceae	Acacia	fragilis		X	X			
Fabaceae	Acacia	hemiteles		X	X	X	X	
Fabaceae	Acacia	heteroneura var. jutsonii		X				
Fabaceae	Acacia	incurvaneura	X	X	X	X		
Fabaceae	Acacia	jennerae		X	X			
Fabaceae	Acacia	ligulata	X		X		X	X
Fabaceae	Acacia	longispinea	X	X	X		X	
Fabaceae	Acacia	murrayana		X				
Fabaceae	Acacia	oswaldii					X	

Family	Genus	Species	SDSH	SACS	SAGS	MUW A	GNE W	FRAN
Fabaceae	Acacia	oswaldii					Х	
Fabaceae	Acacia	prainii		X	X		Х	
Fabaceae	Acacia	quadrimarginea	x					
Fabaceae	Acacia	ramulosa var. ramulosa	X	X	X	X	X	Х
Fabaceae	Acacia	sibina	X	X				
Fabaceae	Acacia	sibirica				X		
Fabaceae	Acacia	steedmanii subsp. steedmanii			X			
Fabaceae	Acacia	stowardii				X	X	
Fabaceae	Acacia	tetragonaphylla	X		X	X	X	
Fabaceae	Bossiaea	walkeri			X		X	
Fabaceae	Daviesia	grahamii			X			
Fabaceae	Jacksonia	arida	X		X		X	X
Fabaceae	Leptosema	aculeatum	X		X			
Fabaceae	Leptosema	chambersii	X					
Fabaceae	Mirbelia	rhagodioides	X		X		X	
Fabaceae	Senna	artemisioides subsp. filifolia	X	X	X	X	X	
Fabaceae	Templetonia	incrassata					X	
Frankeniaceae	Frankenia	sessilis						X
Goodeniaceae	Brunonia	australis	X	X				
Goodeniaceae	Coopernookia	strophiolata	X					
Goodeniaceae	Dampiera	ramosa	X					
Goodeniaceae	Goodenia	berardiana				X		
Goodeniaceae	Goodenia	daviesii		X				
Goodeniaceae	Goodenia	havilandii				X	X	

Family	Genus	Species	SDSH	SACS	SAGS	MUWA	GNEW	FRAN
Goodeniaceae	Goodenia	rosea				X		
Goodeniaceae	Leschenaultia	striata	X					
Goodeniaceae	Scaevola	spinescens	X	X	X	X	X	
Gyrostemonaceae	Gyrostemon	ramulosus	X		X			
Haloragaceae	Haloragis	odontocarpa		X				
Hemerocallidaceae	Dianella	revoluta	X					
Lamiaceae	Apatelantha	insignis (P2)	X		X			
Lamiaceae	Apatelantha	viscida		X				
Lamiaceae	Dampiera	lavandulaceae			X			
Lamiaceae	Hemigenia	brachyphylla		X				
Lamiaceae	Pityrodia	lepidota	X					
Lamiaceae	Pityrodia	loricata		X				
Lamiaceae	Prostanthera	althoferi subsp. althoferi		X		X		
Lamiaceae	Prostanthera	campbellii	X	X	X	X		
Lamiaceae	Prostanthera	grylloana		X		X		
Lamiaceae	Teucrium	teucriiflorum			X			
Lamiaceae	Westringia	cephalantha	X	X	X		X	
Lamiaceae	Westringia	rigida	X	X	X	X	X	
Loranthaceae	Amyema	benthamii				X		
Loranthaceae	Атуета	fitzgeraldii	X		X			
Loranthaceae	Атуета	gibberula var. gibberula				X		
Loranthaceae	Amyema	linophylla				X		
Malvaceae	Brachychiton	gregorii	X			X	X	
Malvaceae	Hannafordia	quadrivalvis subsp. quadrivalvis			X			

						MUW	GNE	
Family	Genus	Species	SDSH	SACS	SAGS	A	W	FRAN
Malvaceae	Seringia	velutina	X					
Myrtaceae	Aluta	aspera subsp. aspera	X	X		X	X	
Myrtaceae	Calytrix	birdii	X		X			
Myrtaceae	Calytrix	watsonii	X		X			
Myrtaceae	Enekbatus	cryptandroides		X				
Myrtaceae	Enekbatus	eremaeus	X	X				
Myrtaceae	Eucalyptus	ceratocorys	X		X			
Myrtaceae	Eucalyptus	clelandiorum					X	
Myrtaceae	Eucalyptus	concinna			X	X	X	
Myrtaceae	Eucalyptus	aff. concinna				X		
Myrtaceae	Eucalyptus	hypolaena			X			
Myrtaceae	Eucalyptus	jutsonii subsp. jutsonii (P4)	X	X	X		X	
Myrtaceae	Eucalyptus	leptopoda	X	X	X	X	X	
Myrtaceae	Eucalyptus	moderata		X	X			
Myrtaceae	Eucalyptus	oldfieldii	X	X	X		X	
Myrtaceae	Eucalyptus	oleosa subsp. oleosa			X	X		
Myrtaceae	Eucalyptus	rigidula	X	X	X	X	X	
Myrtaceae	Eucalyptus	transcontinentalis	X		X		X	
Myrtaceae	Euryomyrtus	maidenii		X				
Myrtaceae	Homalocalyx	grandiflorus (P3)	X	X	X			
Myrtaceae	Homalocalyx	thryptomenoides	X	X		X		
Myrtaceae	Hysterobaeckea	ochropetala subsp. cometes (P3)	X	X				
Myrtaceae	Leptospermum	erubescens	X	X	X			

Family	Genus	Species	SDSH	SACS	SAGS	MUW	GNE W	FRAN
•		1		SACS	SAGS	A	VV	FKAN
Myrtaceae	Leptospermum	fastigiatum	X					
Myrtaceae	Malleostemon	roseus	X	X				
Myrtaceae	Melaleuca	uncinata	X	X	X		X	
Myrtaceae	Micromyrtus	clavata	X					
Myrtaceae	Micromyrtus	flaviflora		X	X	X		
Myrtaceae	Micromyrtus	maidenii		X				
Myrtaceae	Micromyrtus	monotaxis	X					
Myrtaceae	Thryptomene	eremaea (P2)				X		
Myrtaceae	Thryptomene	urceolaris	X	X	X		X	
Myrtaceae	Verticordia	helmsii	X		X	X		
Phyllanthaceae	Poranthera	leiosperma		X				
Pittosporaceae	Bursaria	occidentalis	X	X	X		X	
Pittosporaceae	Marianthus	bicolor	X		X			
Pittosporaceae	Pittosporum	angustifolium			X			
Poaceae	Amphipogon	caricinus		X	X			
Poaceae	Austrostipa	elegantissima			X	X		X
Poaceae	Eragrostis	eriopoda				X		
Poaceae	Eragrostis	falcata			X			X
Poaceae	Eriopoda	dielsii			X			
Poaceae	Monachather	paradoxus	X					
Poaceae	Rytidosperma	caespitosum	X	X	X	X		
Poaceae	Triodia	basedowii		X	X	X	X	X
Poaceae	Triodia	schinzii	X	X	X		X	

						MUW	GNE	
Family	Genus	Species	SDSH	SACS	SAGS	A	W	FRAN
Poaceae	Triodia	schinzii	X	X	X		X	
Proteaceae	Banksia	elderiana	X					
Proteaceae	Grevillea	acacioides	X	X				
Proteaceae	Grevillea	berryana		X	X	X		
Proteaceae	Grevillea	didymobotrya subsp. didymobotrya	X		X			
Proteaceae	Grevillea	eremophila	X		X			
Proteaceae	Grevillea	extorris	X	X				
Proteaceae	Grevillea	juncifolia	X	X	X			
Proteaceae	Grevillea	oligomera		X		X		
Proteaceae	Grevillea	pterosperma	X	X	X		X	
Proteaceae	Grevillea	sarissa	X		X		X	X
Proteaceae	Grevillea	secunda (P4)	X		X			
Proteaceae	Grevillea	stenobotrya	X					
Proteaceae	Hakea	francisiana	X	X	X		X	
Proteaceae	Persoonia	coriaceae			X			
Proteaceae	Persoonia	leucopogon (P1)	X	X	X			
Proteaceae	Persoonia	saundersiana	X		X			
Pteridaceae	Cheilanthes	sieberi				X		
Restionaceae	Lepidobolus	deserti	X					
Rhamnaceae	Cryptandra	distigma	X					
Rubiaceae	Psydrax	suaveolens			X	X		
Rutaceae	Phebalium	canaliculatum	X	X	X	X	X	
Rutaceae	Phebalium	laevigatum	X		X		X	

Family	Genus	Species	SDSH	SACS	SAGS	MUWA	GNEW	FRAN
Rutaceae	Philotheca	brucei subsp. brucei				X		
Rutaceae	Philotheca	tomentella	X			X		
Santalaceae	Exocarpos	aphyllus	X	X	X	X	X	X
Santalaceae	Exocarpos	sparteus			X			
Santalaceae	Santalum	accuminatum	X		X		X	
Santalaceae	Santalum	spicatum			X	X	X	
Sapindaceae	Dodonaea	amblyophylla	X		X			
Sapindaceae	Dodonaea	lobulata			X	X	X	
Sapindaceae	Dodonaea	rigida		X	X	X		
Sapindaceae	Dodonaea	stenozyga					X	
Sapindaceae	Dodonaea	viscosa subsp. angustissima	X		X		X	X
Scrophulariaceae	Eremophila	alternifolia					X	
Scrophulariaceae	Eremophila	caperata	X		X	X		
Scrophulariaceae	Eremophila	clarkei				X		
Scrophulariaceae	Eremophila	decipiens subsp. decipiens	X		X		X	X
Scrophulariaceae	Eremophila	eriocalyx		X				
Scrophulariaceae	Eremophila	forrestii subsp. forrestii		X	X	X	X	
Scrophulariaceae	Eremophila	glabra subsp. albicans		X				
Scrophulariaceae	Eremophila	latrobei subsp. latrobei			X	X		
Scrophulariaceae	Eremophila	metallicorum					X	
Scrophulariaceae	Eremophila	miniata					X	X
Scrophulariaceae	Eremophila	oppositifolia					X	
Scrophulariaceae	Eremophila	platythamnos subsp. platythamnos	X		X	X		

Appendix C: Species List by Vegetation Type (continued)

Family	Genus	Species	SDSH	SACS	SAGS	MUWA	GNEW	FRAN
Scrophulariaceae	Eremophila	scoparia			X		X	
Scrophulariaceae	Eremophila	sp. Mt Jackson (G.J. Keighery 4372)					X	
Solanaceae	Anthotroche	pannosa	X		X			
Solanaceae	Duboisia	hopwoodii	X					
Solanaceae	Solanum	lasiophyllum	X		X	X		
Solanaceae	Solanum	orbiculatum						X
Stylideaceae	Stylidium	warriedarense				X		
Thymelaeaceae	Pimelea	microcephala subsp. microcephala			X			
Zygophyllaceae	Zygophyllum	aurantiacum					X	X

Key:

SDSH: Sand dune shrublands.

SACS: Sandplain acacia shrublands

SAGS:. Sandplain gum stratum

MUWA: Mulga wanderrie grassy shrublands

GNEW: Greenstone hell eucalypt woodlands

FRAN: Frankenia low shrublands

Appendix D: Conservation Code Definitions

Appendix D1: Conservation Codes for Western Australian Flora and Fauna (Department of Biodiversity, Conservation and Attractions, 2016) Retrieved April 2022

Specially protected	Description
fauna and flora Code	2000-1-100
	Threatened species
T	Threatened species Listed by order of the Minister as Threatened in the category of critically endangered, endangered or vulnerable under section 19(1), or is a rediscovered species to be regarded as threatened species under section 26(2) of the Biodiversity Conservation Act 2016 (BC Act). Threatened fauna is that subset of 'Specially Protected Fauna' listed under schedules 1 to 3 of the Wildlife Conservation (Specially Protected Fauna) Notice 2018 for Threatened Fauna. Threatened flora is that subset of 'Rare Flora' listed under schedules 1 to 3 of the Wildlife Conservation (Rare Flora) Notice 2018 for Threatened Flora. The assessment of the conservation status of these species is based on their national extent and ranked according to their level of threat using IUCN Red List
	categories and criteria as detailed below.
	Critically endangered species
CR	Threatened species considered to be "facing an extremely high risk of extinction in the wild in the immediate future, as determined in accordance with criteria set out in the ministerial guidelines". Listed as critically endangered under section 19(1)(a) of the BC Act in accordance with the criteria set out in section 20 and the ministerial guidelines. Published under schedule 1 of the Wildlife Conservation (Specially Protected Fauna) Notice 2018 for critically endangered fauna or the Wildlife Conservation (Rare Flora) Notice 2018 for critically endangered flora.
	Endangered species
EN	Threatened species considered to be "facing a very high risk of extinction in the wild in the near future, as determined in accordance with criteria set out in the ministerial guidelines". Listed as endangered under section 19(1)(b) of the BC Act in accordance with the criteria set out in section 21 and the ministerial guidelines. Published under schedule 2 of the Wildlife Conservation (Specially Protected Fauna) Notice 2018 for endangered fauna or the Wildlife Conservation (Rare Flora) Notice 2018 for endangered flora.
	Vulnerable species
VU	Threatened species considered to be "facing a high risk of extinction in the wild in the medium-term future, as determined in accordance with criteria set out in the ministerial guidelines". Listed as vulnerable under section 19(1)(c) of the BC Act in accordance with the criteria set out in section 22 and the ministerial guidelines. Published under schedule 3 of the Wildlife Conservation (Specially Protected Fauna) Notice 2018 for vulnerable fauna or the Wildlife Conservation (Rare Flora) Notice 2018 for vulnerable flora.
	Extinct species
EX	Species where "there is no reasonable doubt that the last member of the species has died", and listing is otherwise in accordance with the ministerial guidelines (section 24 of the BC Act). Published as presumed extinct under schedule 4 of the Wildlife Conservation (Specially Protected Fauna) Notice 2018 for extinct fauna or the Wildlife Conservation (Rare Flora) Notice 2018 for extinct flora.
	Extinct in the wild species
EW	Species that "is known only to survive in cultivation, in captivity or as a naturalised population well outside its past range; and it has not been recorded in its known habitat or expected habitat, at appropriate seasons, anywhere in its past range, despite surveys over a time frame appropriate to its life cycle and form", and listing is otherwise in accordance with the ministerial guidelines (section 25 of the BC Act). Currently there are no threatened fauna or threatened flora species listed as extinct in the wild. If listing of a species as extinct in the wild occurs, then a schedule will be added to the applicable notice.

Appendix D2: Conservation Codes for Western Australian Flora and Fauna (Department of Biodiversity, Conservation and Attractions, 2016) Retrieved April 2022*continued*

Specially protected species	Description
	Migratory species
MI	Fauna that periodically or occasionally visit Australia or an external Territory or the exclusive economic zone; or the species is subject of an international agreement that relates to the protection of migratory species and that binds the Commonwealth; and listing is otherwise in accordance with the ministerial guidelines (section 15 of the BC Act). Includes birds that are subject to an agreement between the government of Australia and the governments of Japan (JAMBA), China (CAMBA) and The Republic of Korea (ROKAMBA), and fauna subject to the Convention on the Conservation of Migratory Species of Wild Animals (Bonn Convention), an environmental treaty under the United Nations Environment Program. Migratory species listed under the BC Act are a subset of the migratory animals, that are known to visit Western Australia, protected under the international agreements or treaties, excluding species that are listed as Threatened species. Published as migratory birds protected under an international agreement under schedule 5 of the Wildlife Conservation (Specially Protected Fauna) Notice 2018.
	Species of special conservation interest (conservation dependent fauna)
CD	Fauna of special conservation need being species dependent on ongoing conservation intervention to prevent it becoming eligible for listing as threatened, and listing is otherwise in accordance with the ministerial guidelines (section 14 of the BC Act). Published as conservation dependent fauna under schedule 6 of the Wildlife Conservation (Specially Protected Fauna) Notice 2018
os	Other specially protected species
	Fauna otherwise in need of special protection to ensure their conservation, and listing is otherwise in accordance with the ministerial guidelines (section 18 of the BC Act). Published as other specially protected fauna under schedule 7 of the Wildlife Conservation (Specially Protected Fauna) Notice 2018.

Appendix D3: Conservation Codes for Western Australian Flora and Fauna (Department of Biodiversity, Conservation and Attractions, 2016) Retrieved April 2022*continued*

Priority Species Codes	Description
	Priority 1: Poorly-known species
P1	Species that are known from one or a few locations (generally five or less) which are potentially at risk. All occurrences are either: very small; or on lands not managed for conservation, e.g. agricultural or pastoral lands, urban areas, road and rail reserves, gravel reserves and active mineral leases; or otherwise under threat of habitat destruction or degradation. Species may be included if they are comparatively well known from one or more locations but do not meet adequacy of survey requirements and appear to be under immediate threat from known threatening processes. Such species are in urgent need of further survey.
	Priority 2: Poorly-known species
P2	Species that are known from one or a few locations (generally five or less), some of which are on lands managed primarily for nature conservation, e.g. national parks, conservation parks, nature reserves and other lands with secure tenure being managed for conservation. Species may be included if they are comparatively well known from one or more locations but do not meet adequacy of survey requirements and appear to be under threat from known threatening processes. Such species are in urgent need of further survey.
	Priority 3: Poorly-known species
Р3	Species that are known from several locations, and the species does not appear to be under imminent threat, or from few but widespread locations with either large population size or significant remaining areas of apparently suitable habitat, much of it not under imminent threat. Species may be included if they are comparatively well known from several locations but do not meet adequacy of survey requirements and known threatening processes exist that could affect them. Such species are in need of further survey.
	Priority 4: Rare, Near Threatened and other species in need of monitoring
P4	 (a) Rare. Species that are considered to have been adequately surveyed, or for which sufficient knowledge is available, and that are considered not currently threatened or in need of special protection but could be if present circumstances change. These species are usually represented on conservation lands. (b) Near Threatened. Species that are considered to have been adequately surveyed and that are close to qualifying for Vulnerable but are not listed as
	Conservation Dependent.
	(c) Species that have been removed from the list of threatened species during the past five years for reasons other than taxonomy.

Appendix D4: Definition of Threatened Flora Species (Environment Protection and Biodiversity *Conservation Act 1999* (Commonwealth)) Retrieved April 2022

Category Code	Category
	Extinct
Ex	Species which at a particular time if, at that time, there is no reasonable doubt that the last member of the species has died.
	Extinct in the Wild
ExW	Species which is known only to survive in cultivation, in captivity or as a naturalized population well outside its past range; or it has not been recorded in its known and/or expected habitat, at appropriate seasons, anywhere in its past range, despite exhaustive surveys over a time frame appropriate to its life cycle and form.
	Critically Endangered
CE	Species which at a particular time if, at that time, it is facing an extremely high risk of extinction in the wild in the immediate future, as determined in accordance with the prescribed criteria.
	Endangered
E	Species which is not critically endangered and it is facing a very high risk of extinction in the wild in the immediate or near future, as determined in accordance with the prescribed criteria.
	Vulnerable
v	Species which is not critically endangered or endangered and is facing a high risk of extinction in the wild in the medium-term future, as determined in accordance with the prescribed criteria.
	Conservation Dependent
CD	Species which at a particular time if, at that time: a) the species is the focus of a specific conservation program, the cessation of which would result in the species becoming vulnerable, endangered or critically endangered; or b) the following subparagraphs are satisfied: (i) the species is a species of fish; (ii) the species is the focus of a plan of management that provides for management actions necessary to stop the decline of, and support the recovery of, the species so that its chances of long term survival in nature are maximized; (iii) the plan of management is in force under a law of the Commonwealth or of a State or Territory; (iv) cessation of the plan of management would adversely affect the conservation status of the species.

Appendix D5: Definitions and Criteria of Threatened Ecological Communities (Department of Environment and Conservation 2013) Retrieved April 2022

Category Code	Category
	Presumed Totally Destroyed
PD	An ecological community will be listed as Presumed Totally Destroyed if there are no recent records of the community being extant and either of the following applies:
	(i) Records within the last 50 years have not been confirmed despite thorough searches or known likely habitats or;
	(ii) All occurrences recorded within the last 50 years have since been destroyed
	Critically Endangered
CE	A) The estimated geographic range, and/or total area occupied, and/or number of discrete occurrences since European settlement have been reduced by at least 90% and either or both of the following apply (i or ii): i) geographic range, and/or total area occupied and/or number of discrete occurrences are continuing to decline such that total destruction of the community is imminent (within approximately 10 years); ii) modification throughout its range is continuing such that in the immediate future (within approximately 10 years) the community is unlikely to be capable of being substantially rehabilitated
	B) Current distribution is limited, and one or more of the following apply (i, ii or iii): i) geographic range and/or number of discrete occurrences, and/or area occupied is highly restricted and the community is currently subject to known threatening processes which are likely to result in total destruction throughout its range in the immediate future (within approximately 10 years); ii) there are very few occurrences, each of which is small and/or isolated and extremely vulnerable to known threatening processes; iii) there may be many occurrences but total area is very small and each occurrence is small and/or isolated and extremely vulnerable to known threatening processes
	C) The ecological community exists only as highly modified occurrences that may be capable of being rehabilitated if such work begins in the immediate future (within approximately 10 years)
	Endangered
EN	An ecological community will be listed as Endangered when it has been adequately surveyed and is not Critically Endangered but is facing a very high risk of total destruction in the near future. This will be determined on the basis of the best available information by it meeting any one or more of the following criteria (A, B, or C): A) The geographic range, and/or total area occupied, and/or number of discrete occurrences have been reduced by at least 70% since European settlement and either or both of the following apply (i or ii): i) the estimated geographic range, and/or total area occupied and/or number of discrete occurrences are continuing to decline such that total destruction of the community is likely in the short term future (within approximately 20 years); ii) modification throughout its range is continuing such that in the short term future (within approximately 20 years) the community is unlikely to be capable of being substantially restored or rehabilitated B) Current distribution is limited, and one or more of the following apply (i, ii or iii): i) geographic range and/or number of discrete occurrences, and/or area occupied is highly restricted and the community is currently subject to known threatening processes which are likely to result in total destruction throughout its range in the short term future (within approximately 20 years); ii) there are few occurrences, each of which is small and/or isolated and all or most occurrences are very vulnerable to known threatening processes; iii) there may be many occurrences but total area is small and all or most occurrences are small and/or isolated and very vulnerable to known threatening processes: C) The ecological community exists only as very modified occurrences that may be capable of being substantially restored or rehabilitated if such work begins in the short-term future (within approximately 20 years)
	Vulnerable
VU	An ecological community will be listed as Vulnerable when it has been adequately surveyed and is not Critically Endangered or Endangered but is facing a high risk of total destruction or significant modification in the medium to long-term future. This will be determined on the basis of the best available information by it meeting any one or more of the following criteria (A, B or C): A) The ecological community exists largely as modified occurrences that are likely to be capable of being substantially restored or rehabilitated B) The ecological community may already be modified and would be vulnerable to threatening processes, is restricted in area and/or range and/or is only found at a few locations C) The ecological community may be still widespread but is believed likely to move into a category of higher threat in the medium to long term future because of existing or impending threatening processes

Appendix D6: Definitions and Criteria for Priority Ecological Communities (Department of Environment and Conservation 2013) Retrieved April 2022

Category Code	Category					
	Poorly-known ecological communities:					
P1	Ecological communities that are known from very few occurrences with a very restricted distribution (generally \leq 5 occurrences or a total area of \leq 100ha). Occurrences are believed to be under threat either due to limited extent, or being on lands under immediate threat (e.g. within agricultural or pastoral lands, urban areas, active mineral leases) or for which current threats exist. May include communities with occurrences on protected lands. Communities may be included if they are comparatively well-known from one or more localities but do not meet adequacy of survey requirements, and/or are not well defined, and appear to be under immediate threat from known threatening processes across their range.					
	Poorly-known ecological communities:					
P2	Communities that are known from few occurrences with a restricted distribution (generally ≤10 occurrences or a total area of ≤200ha). At least some occurrences are not believed to be under immediate threat of destruction or degradation. Communities may be included if they are comparatively well known from one or more localities but do not meet adequacy of survey requirements, and/or are not well defined, and appear to be under threat from known threatening processes.					
	Poorly known ecological communities:					
Р3	(i)Communities that are known from several to many occurrences, a significant number or area of which are not under threat of habitat destruction or degradation or:					
	(ii) communities known from a few widespread occurrences, which are either—large or with significant remaining areas of habitat in which other occurrences may occur, much of it not under imminent threat, or; (iii) communities made up of large, and/or widespread occurrences, that may or may not be represented in the reserve system but are under threat of modification across much of their range from processes such as grazing by domestic and/or feral stock, and inappropriate fire regimes. Communities may be included if they are comparatively well known from several localities but do not meet adequacy of survey requirements and/or are not well defined, and known threatening processes exist that could affect them.					
P4	Ecological communities that are adequately known, rare but not threatened or meet criteria for Near Threatened, or that have been recently removed from the threatened list. These communities require regular monitoring.					
14	6. Rare. Ecological communities known from few occurrences that are considered to have been adequately surveyed, or for which sufficient knowledge is available, and that are considered not currently threatened or in need of special protection, but could be if present circumstances change. These communities are usually represented on conservation lands. (ii) Near Threatened. Ecological communities that are considered to have been adequately surveyed and that do not qualify for Conservation Dependent, but that are close to qualifying for Vulnerable. (iii) Ecological communities that have been removed from the list of threatened communities during the past five years.					
	Conservation Dependent ecological communities					
P5	Ecological communities that are not threatened but are subject to a specific conservation program, the cessation of which would result in the community becoming threatened within five years.					

Appendix E: Vegetation Classification System

Appendix E: Vegetation Classification System (Modified Muir 1977)

Form/Height	Canopy Cover					
	Dense	Mid-Dense	Sparse	Very Sparse	Scattered	
	70-100%	30-70%	10-30%	2-10%	<2%	
Trees>30m	Dense Tall Forest	Tall Forest	Tall Woodland	Open Tall Woodland	Scattered Tall Trees	
Trees 15-30m	Dense Forest	Forest	Woodland	Open woodland	Scattered Trees	
Trees 5-15m	Dense Low Forest A	Low Forest A	Low Woodland A	Open Low Woodland A	Scattered Low Trees A	
Trees <5m	Dense Low Forest B	Low Forest B	Low Woodland B	Open Low Woodland B	Scattered Low Trees B	
Mallee tree form	Dense Tree Mallee	Tree Mallee	Open Tree Mallee	Very Open Tree Mallee	Scattered Tree Mallees	
Mallee shrub form	Dense Shrub Mallee	Shrub Mallee	Open Shrub Mallee	Very Open Shrub Mallee	Scattered Shrub Mallees	
Shrubs >2m	Dense Thicket	Thicket	Scrub	Open Scrub	Scattered Tall Shrubs	
Shrubs 1-2m	Dense Heath	Heath	Low Scrub	Open Low Scrub	Scattered Shrubs	
Shrubs <1m	Dense Low Heath	Low Heath	Dwarf Scrub	Open Dwarf Scrub	Scattered Low Shrubs	
Mat plants, Bunch	Dense Mat Plants/	Mat Plants/Grass/	Open Mat Plants/	Very Open Mat Plants/	Scattered Mat Plants/	
Grass, Hummock	Grass/Hummock	Hummock Grass/	Grass/Hummock	Grass/Hummock Grass/	Grasses/Hummock	
Grass, Sedges, Herbs	Grass/Sedges/Herbs	Sedges/Herbs	Grass/Sedges/Herbs	Sedges/Herbs	Grasses/Sedges/Herbs	