



WG-EMM-15/38

21 June 2015

Original: English

Scientific background document in support of the development of a CCAMLR MPA in the Weddell Sea (Antarctica) - Version 2015 - Part A: General context of the establishment of MPAs and background information on the Weddell Sea MPA planning area-

K. Teschke (Germany), D. Beaver (Australia), M.N. Bester (South Africa), A. Bombosch, H. Bornemann, A. Brandt, P. Brtnik (Germany), C. de Broyer (Belgium), E. Burkhardt, G. Dieckmann (Germany), L. Douglass (Australia), H. Flores, D. Gerdes (Germany), H.J. Griffiths (United Kingdom), J. Gutt, S. Hain, J. Hauck, H. Hellmer, H. Herata, M. Hoppema (Germany), E. Isla (Spain), K. Jerosch, K.-H. Kock, R. Krause, G. Kuhn, P. Lemke, A. Liebschner (Germany), K. Linse (United Kingdom), H. Miller, K. Mintenbeck, U. Nixdorf, H. Pehlke (Germany), A. Petrov (Russia), M. Schröder (Germany), K.V. Shust (Russia), S. Schwegmann, V. Siegel, K. Thomisch, R. Timmermann (Germany), P.N. Trathan (United Kingdom), A. van de Putte (Belgium), J. van Franeker (The Netherlands), I.C. van Opzeeland, H. von Nordheim and T. Brey (Germany)



Scientific background document in support of the development of a CCAMLR MPA in the Weddell Sea (Antarctica) – Version 2015

-Part A: General context of the establishment of MPAs and background information on the Weddell Sea MPA planning area-

This report has been compiled by members of the German Weddell Sea MPA project team and by experts from other CCAMLR member states and acceding states:

K. Teschke¹, D. Beaver², M.N. Bester³, A. Bombosch¹, H. Bornemann¹, A. Brandt⁴, P. Brtnik⁵, C. de Broyer⁶, E. Burkhardt¹, G. Dieckmann¹, L. Douglass², H. Flores^{1,4}, D. Gerdes¹, H.J. Griffiths⁷, J. Gutt¹, S. Hain¹, J. Hauck¹, H. Hellmer¹, H. Herata⁸, M. Hoppema¹, E. Isla⁹, K. Jerosch¹, K.-H. Kock¹⁰, R. Krause¹, G. Kuhn¹, P. Lemke¹, A. Liebschner¹¹, K. Linse⁷, H. Miller¹, K. Mintenbeck¹, U. Nixdorf¹, H. Pehlke¹, A. Petrov¹², M. Schröder¹, K.V. Shust¹², S. Schwegmann¹, V. Siegel¹⁰, K. Thomisch¹, R. Timmermann¹, P.N. Trathan⁷, A. van de Putte⁶, J. van Franeker¹³, I.C. van Opzeeland¹, H. von Nordheim¹¹ & T. Brey¹

Please note that some chapters are incomplete yet and must be developed further Delivery of text pending: K. Mintenbeck¹, P. Lemke¹, L. Douglass² & D. Beaver² Text delivered, but not yet incorporated in BG paper: K.V. Shust¹²

¹ Alfred Wegener Institute, Helmholtz Centre for Polar and Marine Research, Bremerhaven, Germany

²Centre for Conservation Geography, Sydney, Australia

³ Mammal Research Institute, Dep. of Zoology and Entomology, Univ. of Pretoria, South Africa

⁴Zoological Institute and Museum, Biocentre Grindel, University of Hamburg, Germany

⁵ German Oceanographic Museum Stralsund, Germany

⁶ Royal Belgian Institute of Natural Sciences, Brussels, Belgium

⁷ British Antarctic Survey, Cambridge, United Kingdom

⁸ Federal Environment Agency, Section II 2.8, Dessau-Roßlau, Germany

⁹ Institut of Marine Science-CSIC, Barcelona, Spain

¹⁰ Johann Heinrich von Thünen Institute, Institute of Sea Fisheries, Hamburg, Germany

¹¹ German Federal Agency for Nature Conservation, Isle of Vilm - Branch Office, Putbus, Germany

¹² Russian Federal Research Institute of Fisheries and Oceanography, Moscow, Russia

¹³ Institute for Marine Resources and Ecosystem Studies, Den Burg (Texel), The Netherlands

Contents

1.	Bacl	kground and relevant international agreements	. 3	
	1.1	Global conventions and organisations	. 4	
	1.2	Antarctic Treaty and Environment Protocol	. 6	
	1.3	CCAMLR	. 7	
	1.3.	1 MPA planning domains	. 7	
	1.3.2	Relevant CCAMLR conservation objectives	. 8	
2.	Bou	ndaries of the Weddell Sea MPA planning area	10	
3.	Desc	cription of the Weddell Sea ecosystem	12	
	3.1	Environmental parameters	12	
	3.1.	Bathymetry, Geomorphology & Sedimentology	13	
	3.1.2	2 Oceanography	16	
	3.1.3	3 Sea ice	18	
	3.1.4	4 Ocean carbon uptake	20	
	3.2	Ecological parameters	22	
	3.2.	1 Sea ice ecosystem	22	
	3.2.2	Pelagic ecosystem	23	
	3.2.3	Benthic ecosystem	31	
	3.2.4	4 Birds	41	
	3.2.5	5 Marine Mammals	48	
	3.3	Biogeography	58	
	3.4	Human activities	58	
	3.4.	1 Historic activities	58	
	3.4.2	2 Modern-day activities (after 1980)	50	
	3.5	Climate change scenarios	57	
	3.6	Potential threats to the Weddell Sea ecosystem	58	
4.	Future	work	71	
R۷	oforonces 72			

1. Background and relevant international agreements

Stefan Hain

Alfred Wegener Institute, Helmholtz Centre for Polar and Marine Research, 27568 Bremerhaven, Germany; stefan.hain@awi.de

This background document is provided the scientific basis, rationale and justification for the evaluation and potential establishment of a marine protected area (MPA) in the Weddell Sea planning area. It has been prepared in accordance with the provisions of the CAMLR Convention and the relevant CCAMLR agreements and measures, such as the general framework for the establishment of CCAMLR MPAs (CM 91-04).

The contents and structure of the whole document reflect its main objectives, i.e. to set out the general context of the establishment of MPAs and to provide the scientific background information on the Weddell Sea MPA (WSMPA) planning area (Part A); to inform on the data retrieval process (Part B) and to describe the results of the scientific analyses and the MPA scenario development with the directly science-based aspects of the WSMPA proposal, e.g. the objectives and the boundaries and zones of the MPA (Part C).

The scientific background document has been prepared on purpose as a single volume, so that all information necessary for considering the establishment of a marine protected area (MPA) in the Weddell Sea planning area is available in one place. However, it should be noted that this document can only ever be a snapshot in time. Despite the scientific efforts over the last decades to improve our knowledge of Antarctica and its surrounding Southern Ocean, every expedition and research cruise into the Weddell Sea provides fascinating new data and information. If readers are aware of such new findings, please let us know, so that we can take this information into account in the regular review of this scientific background document.

Data, information and evidence summarized in this scientific background document constitute our actual scientific knowledge base regarding the Weddell Sea ecosystem. From this foundation, reasons and arguments will be developed, why certain habitats, communities and partial ecosystems in the Weddell Sea may require enhanced protection by means of MPAs.

The principal aim of the establishment of MPAs within the framework of the CCAMLR convention is to support the prime objective of this Convention, i.e. the conservation of Antarctic marine living resources, including their rational use. As specified in the Conservation Measure 91-04 (2011), the Commission, with the development of a representative system of Antarctic Marine Protected Areas (MPAs), aims to conserve marine biodiversity in the Convention Area.

However, establishment of Antarctic MPAs also helps to achieve and implement a number of international agreements, targets and goals. First and foremost, the Antarctic Treaty (1959) and its Environmental Protection Protocol (1991) designate Antarctica as a natural reserve, devoted to peace and science. In effect, in accordance with the advice by the Scientific Committee of CCAMLR (SC-CAMLR XXIV), the whole CAMLR Convention Area may be seen to be equivalent to an IUCN Category IV MPA, but there are areas within the Convention Area that require further special consideration in a representative system of MPAs (CM 91-04). The establishment of MPAs in Antarctica also is in line with further

international commitments, as outlined in Part A of the scientific background document (see chapter 1).

Part A of the document contains (i) a synopsis in terms of the establishment of MPAs (chapter 1); (ii) a description of the boundaries of the WSMPA planning area (chapter 2); (iii) a comprehensive, yet succinct, general description of the Weddell Sea ecosystem (chapter 3); (iv) and finally a guidance regarding the future work beyond the development of the scientific basis for the evaluation of a WSMPA (chapter 4).

Please note that the current state of Part A of the document presents a comprehensive yet incomplete version concerning chapters that have to be (further) developed or revised.

Part A of the document was prepared by members of the German WSMPA project team and working group, except of chapter 3, the general description of the Weddell Sea ecosystem. For chapter 3, many renown international scientific experts of several CCAMLR member states and acceding states kindly contributed the *state of the science* parts, in addition to scientists from the Alfred Wegener Institute and from other German science institutions.

1.1 Global conventions and organisations

Henning von Nordheim¹, Alexander Liebschner¹, Patricia Brtnik²

¹ German Federal Agency for Nature Conservation, Isle of Vilm – Branch Office, Putbus, Germany; henning.von.nordheim@bfn-vilm.de, alexander.liebschner@bfn-vilm.de

² German Oceanographic Museum Stralsund, Germany; patricia.brtnik@meeresmuseum.de

At the World Summit on Sustainable Development (WSSD) in 2002, the international community made the commitment to establish ecologically representative and effectively managed networks of MPAs by 2012 and to effectively conserve at least 10% of coastal and marine areas (A/CONF.199/20 2002). In 2004 the 7th Conference of Parties (COP 7) to the Convention on Biological Diversity (CBD) confirmed this target and adopted the Programme of Work on Protected Areas (PoWPA). The Parties further agreed that "...marine and coastal protected areas are one of the essential tools and approaches in the conservation and sustainable use of marine and coastal biodiversity..." (CBD 2004). The COP 10 to the CBD in 2010 adopted the "Strategic Plan for Biodiversity 2011-2020" reconfirming and including this objective within its Aichi Biodiversity Targets while setting a new timeframe for 2020 as goals had not been met globally (CBD 2010).

In parallel to those developments, various organisations and initiatives started enforcements to facilitate and further foster the establishment of ecologically representative networks of Marine Protected Areas. Since 2006 the General Assembly of the UN has been calling for the protection of Vulnerable Marine Ecosystems (VMEs) in Areas Beyond National Jurisdiction (ABNJ) while in 2009 the Food and Agriculture Organization of the United Nations (FAO) adopted criteria for its identification and developed Technical Guidelines on MPAs as a Fisheries Management Tool. The CBD elaborated and has been applying a set of scientific criteria to identify "Ecologically or Biologically Significant Areas" (EBSAS) in Areas Beyond National Jurisdiction which are in need of protection. The Global Ocean Biodiversity Initiative (GOBI) aims to advance the scientific basis for conserving biological diversity in

the deep seas and open oceans as well as to support countries and international relevant regional organizations to identify EBSAS (www.gobi.org).

Although there is a worldwide trend to establish further MPAs, to date only 2.8% of the world's oceans are protected by MPAs, of which the majority is located in coastal areas and under national legislation. The establishment of networks of MPAs in regional seas and in particular in Areas Beyond National Jurisdiction is still at its beginning and the process is far from meeting the goals. This is mainly caused by the lack of explicit mandates and international governance frameworks regarding the establishment and management of MPAs in ABNJ as well as the need of international cooperation and coordination.

Because of the lack of an explicit legal framework and as e.g. neither the CBD nor the United Nations Convention on the Law of the Sea (UNCLOS) do possess an explicit mandate, the task of establishing networks of MPAs regionally or in ABNJ is taken over by various global and regional conventions and organisations. Examples are OSPAR (Convention for the Protection of the marine Environment of the North-East Atlantic), HELCOM (Baltic Marine Environment Protection Commissions of the Helsinki Convention) or the Barcelona Convention (Convention for the Protection of the Marine Environment and the Coastal Region of the Mediterranean). In 2003 OSPAR and HELCOM adopted a Joint Work Program in order to establish a coherent network of well-managed MPA in the Baltic Sea and the North-East Atlantic by 2010 and by ministerial declaration are seeking to combine efforts with the EU. OSPAR, on the base of the EBSAS process, has so far designated 9 MPAs in ABNJ (plus 324 in national waters) in the North-East Atlantic. HELCOM has created a network of 163 MPAs including coastal as well as offshore areas covering more than 10% of the Baltic Sea. Under the Barcelona Convention, France, Italy and Monaco established the Pelagos Sanctuary containing next to territorial waters, Areas Beyond National Jurisdiction. Regional Fisheries Management Organisations (RFMOS) on the other hand are applying specific high seas protection measures including species-specific or area-specific fishery closures.

Nevertheless, the competencies and mandates of conventions and RFMOS for protecting and applying conservation measures are usually limited to specific aspects or areas. In order to overcome this gap, an integrated approach to the management of MPAs in ABNJ is often required. OSPAR e.g. established such an approach to enable effective and comprehensive conservation measures in its MPAs. OSPAR cooperates with relevant international authorities and bodies with sectoral competencies in the North-East Atlantic. Those include inter alia IMO, ISA and the North East Atlantic Fisheries Commission (NEAFC). The latter enabling the management of fisheries and all area-based management measures pertaining to fisheries in its areas overlapping with these 9 OSPAR MPAs, while OSPAR is managing measures for the protection of the marine environment, according to its competency.

CCAMLR as a further example of a relevant regional convention is in the unique and favourable position to possess mandates and competencies to establish a network of MPAs in the Southern Oceans and at the same time to implement conservation measures for marine living resources as well as management measures for fisheries and thus could contribute substantially to the above mentioned goals.

1.2 Antarctic Treaty and Environment Protocol

Heike Herata

Federal Environment Agency, Section I 3.5, 06844 Dessau, Germany; heike.herata@uba.de

The Antarctic Treaty (AT) provides the basis for the international law of Antarctica. The Antarctic Treaty System comprises the Treaty itself and a number of related agreements, particularly the Protocol on Environmental Protection to the Antarctic Treaty (EP), the Convention on the Conservation of Antarctic Marine Living Resources (CCAMLR) and the Convention for the Conservation of Antarctic Seals (CCAS). Within this legal system the designation of marine protected areas (MPA) are not only possible in the scope of CCAMLR. Article IX (1) f of the AT is the general legal basis for the designation of a MPA, because the Contracting Parties (CPs) are allowed to adopt "measures regarding the preservation and conservation of living resources in Antarctica". On the other hand areas of Antarctica which are particularly worthy of protection, including marine areas, could be designated as an Antarctic Specially Protected Area (ASPA) subject to the regulation of Article 3 of Annex V of the EP. But marine areas could only be designated as an ASPA with the prior approval of the CCAMLR-Commission (Article 6 (2) of Annex V of the EP). The entry into a protected marine area under Article 3 of Annex V of the EP is prohibited except in accordance with a permit of a CP.

Up to now the marine part of ASPAs or Antarctic Specially Managed Areas (ASMAs) are localized to small areas along the coast. During the ATCM in 2010 the United Kingdom and Belgium submitted Working Paper 44 ("Complementary Protection for Marine Protected Areas Designated by CCAMLR") in order to adopt provisions complementary to those in the MPA "South Orkney Islands southern shelf" designated by CCAMLR in 2009. The aim of the draft Measure annexed to this Working Paper was to adopt the provisions of the relevant CCAMLR MPA contained in the respective CCAMLR Conservation Measure by the ATCM. The draft ATCM Measure should apply to all non-fishing vessels in the defined area. Any scientific research activities should be allowed, but coordinated with the CCAMLR Scientific Committee (SC-CAMLR). The proposal does not contain a requirement for a permit to enter the protected area. For the purposes of monitoring traffic within the protected area, all nonfishing vessels transiting the area should inform the Antarctic Treaty Secretariat. The United Kingdom explained that the aim of the paper was to highlight the need to develop a mechanism for the ATCM and CCAMLR to adopt a harmonized approach to the protection of the marine environment. It also made clear, that the adoption of the Measure would not preclude the separate development of an ASPA or ASMA in the future. Several CPs expressed their support for the designation of the "South Orkney Islands southern shelf" as a MPA by CCAMLR, but in reference to other legal requirements (Annex V of the EP and the MARPOL-Convention) the CPs refused the mechanism proposed in this ATCM Paper.

After several years of unsuccessful negotiations within CCAMLR about further MPAs – both for Ross Sea and East Antarctica – the participants of ATCM 2014 have admitted to the legal framework of CCAMLR and the aim to develop a representative network of MPAs. The meeting encouraged all parties to continue the discussions on MPAs up to the CCAMLR meeting in autumn 2014, and to work constructively towards reaching a consensus on the establishment of MPAs. Also the Committee of Environmental Protection (CEP) has agreed to establish an Intersessional Contact Group (ICG) to identify the "outstanding values" of the

Antarctic marine environment, to analyze how they may be affected by activities and to discuss options to include these "outstanding values" when establishing or reviewing ASPAs, in accordance with Article 3 of Annex V of the EP. In addition a further workshop of the CEP and the SC-CAMLR will be held in 2015 continuing the discussion on the opportunities of the future cooperation between both bodies on this issue starting in 2009.

1.3 CCAMLR

Stefan Hain¹ & Thomas Brey¹

¹ Alfred Wegener Institute, Helmholtz Centre for Polar and Marine Research, 27570 Bremerhaven, Germany; stefan.hain@awi.de; thomas.brey@awi.de

1.3.1 MPA planning domains

At the 27th Meeting of the Scientific Committee in 2008 (Hobart, Australia) it was agreed that further work to identify marine areas for protection should be focused, but not be limited to, 11 priority areas identified by the Working Group on Ecosystem Monitoring and Management (WG-EMM) in 2008 (St Petersburg, Russia) (SC-CAMLR-XXVII, § 3.55 (iv), and § 3.77, Fig. 12 of Annex 4).

Then, at the Workshop on Marine Protected Areas (WS-MPA) in 2011 (Brest, France) the continued utility of the 11 priority areas designated in 2008 was discussed (see SC-CAMLR-XXX, § 6.5 - 6.8 of Annex 6). Subsequently, the Workshop agreed that the 11 priority areas are not sufficient anymore for ensuring comprehensive spatial planning throughout the Convention Area. As a result, the Workshop developed nine large-scale planning domains that cover the entire Convention Area, and were endorsed by the Scientific Committee in 2011 (SC-CAMLR-XXX, § 5.20, and Table 2, Figure 3 of Annex 6) (see also Fig. 2-1).

The planning domains cover all 11 priority areas, reflect well the scale and location of current and planned research efforts and, thus, can be helpful as reporting and auditing units. In addition, the planning domains provide comprehensive coverage of bioregions in the Southern Ocean and allow for effectively nesting fine-scale analyses of biological data within larger-scale analyses to help ensure that the system of MPAs developed for the Convention Area is representative as well as comprehensive. However, the boundaries of the planning domains are not intended to confine or restrict research or other work to develop MPAs.

In 2012, Belgium kindly hosted a MPA Technical Workshop - Circumpolar Gap Analysis (10 - 14 September 2012, Brussels). The main aim of this workshop was to examine those planning domains in which (at that time) conservation planning was not underway and thereby facilitate the completion of CCAMLRs circumpolar consideration of a representative system of MPAs. Scientists of the AWI attended this Technical Workshop and presented data and information from the Weddell Sea. The outcome of the Workshop was presented at the meeting of the CCAMLR Scientific Committee in 2012, at which Germany offered to take the lead on the MPA planning in Domain 3 (Weddell Sea) (SC-CAMLR XXXI, § 5.26-5.28).

1.3.2 Relevant CCAMLR conservation objectives

The establishment of marine protected areas under CCAMLR is guided by a number of objectives set out in the CCAMLR Convention itself and in subsequent measures adopted by CCAMLR.

Article II of the CCAMLR-Convention sets out that:

- "(1) The objective of the Convention is the conservation of Antarctic marine living resources.
- (2) For the purposes of this Convention, the term 'conservation' includes rational use.
- (3) Any harvesting and associated activities in the area to which this Convention applies shall be conducted in accordance with the provisions of this Convention and with the following principles of conservation"

Article IX of the Convention declares "The function of the Commission shall be to give effect to the objective and principles set out in Article II of this Convention. To this end, it shall:

- (a) facilitate research into and comprehensive studies of Antarctic marine living resources and of the Antarctic marine ecosystem;
- (b) compile data on the status of and changes in population of Antarctic marine living resources and on factors affecting the distribution, abundance and productivity of harvested species and dependent or related species or populations;
- (c) ensure the acquisition of catch and effort statistics on harvested populations;
- (d) analyse, disseminate and publish the information referred to in sub-paragraphs (b) and (c) above and the reports of the Scientific Committee;
- (e) identify conservation needs and analyse the effectiveness of conservation measures;
- (f) formulate, adopt and revise conservation measures on the basis of the best scientific evidence available, subject to the provisions of paragraph 5 of this Article;
- (g) implement the system of observation and inspection established under Article XXIV of this Convention;
- (h) carry out such other activities as are necessary to fulfil the objective of this Convention."

In 2011 CCAMLR adopted Conservation Measure 91-04 (General framework for the establishment of CCAMLR Marine Protected Areas), which sets out in paragraph 2 that "CCAMLR MPAs shall be established on the basis of the best available scientific evidence, and shall contribute, taking full consideration of Article II of the CAMLR Convention where conservation includes rational use, to the achievement of the following objectives:

- (i) the protection of representative examples of marine ecosystems, biodiversity and habitats at an appropriate scale to maintain their viability and integrity in the long term;
- (ii) the protection of key ecosystem processes, habitats and species, including populations and life-history stages;
- (iii) the establishment of scientific reference areas for monitoring natural variability and long-term change or for monitoring the effects of harvesting and other human activities on Antarctic marine living resources and on the ecosystems of which they form part;
- (iv) the protection of areas vulnerable to impact by human activities, including unique, rare or highly biodiverse habitats and features;
- (v) the protection of features critical to the function of local ecosystems;
- (vi) the protection of areas to maintain resilience or the ability to adapt to the effects of climate change."

The overarching objectives given in the CCAMLR Convention and the objectives set out in CM 91-04 to be achieved by a MPA were taken into account in the preparation of this background document, which intends to provide the best scientific data and information available for establishing a MPA in the Weddell Sea planning area.

The present state of our scientific evaluation provides convincing evidence already that the Weddell Sea planning area includes features and regions that may be relevant to the achievement of objectives formulated in CM 91-04. As indicated by this background paper,

- there are representative examples of (Antarctic) marine ecosystems, biodiversity and habitats located in the Weddell Sea, e.g., the complex "sponge communities" on the southeastern shelf or the rich diverse Deep Sea communities to the east of the Antarctic Peninsula,
- key ecosystem processes, habitats and species include, e.g., crabeater seals with 50% of the Antarctic stock located in the Weddell Sea, the largely unknown life cycle of *Dissostichus mawsoni*, or the spawning grounds of demersal Notothenoid fishes,
- *scientific reference areas*, e.g., regarding the effects of ice berg scouring on the shelf benthos, and reference areas might be meaningful tools to monitor effects of further *Dissostichus* research and exploratory fisheries in the Weddell Sea planning area,
- the protection of areas vulnerable to impact by human activities appeared to be of less significance in the Weddell Sea planning area as compared to other planning domains at least at the beginning of the WSMPA process. There are few permanent research stations located in this area and tourism is negligible. Activities related to marine living resources were limited to a few krill fishery operations in the past at the northern fringe and to exploratory fishieries for *Dissostichus* spp. in the eastern and northern part of the planning domain (CCAMLR statistical area 48.6). In the southern and western part of the planning domain (CCAMLR statistical area 48.5), there has never been any fishing for marine living resources, until the Russian Federation carried out toothfish research in the 2012/13 and the

2013/14 season. However, the information and data obtained by this fisheries were quaranteed by CCAMLR in 2014 (see CCAMLR-XXXIII, § 3.12) and therefore was not reflected in this background document, nor were the data taken into account in the scientific analyses carried out in the context of establishing the WSMPA proposal. At the time of revising this chapter (June 2015), the Russian Federation, the Republic of Korea and Japan have all submitted ambitious proposals for initiating new research and extending / expanding existing exploratory fisheries for *Dissostichus* in the Weddell Sea planning area, which highlight the need for the WSMPA to consider the protection of areas vulnerable to impact by human activities.

• the protection of areas to maintain resilience or the ability to adapt to the effects of climate change may refer to large areas of the Weddell Sea planning area, as it is assumed that its particular oceanography – the Weddell gyre - will maintain cold polar conditions in this region much longer than in adjacent areas, making it a potential refuge for Antarctic organisms (e.g., Emperor penguins) from ocean warming. However, the north-western part of the planning area is affected by the rapid warming in the region of the Western Antarctic Peninsula (WAP) and scientific research indicates, that climate change might seriously affect in the next decades the distribution and flow of warm water masses especially in the southern part (Filchner trough and overflow area) of the planning area. This would cause increased melting of the Ronne-Filchner ice shelf and potentially a reduction in the formation of cold Antarctic Bottom Water, which is the main driver for the thermohaline circulation of the Worlds oceans.

Further analyses of these scientific data and information, outlined in Part C of the document, led to the formulation of specific objectives for the Weddell Sea MPA and the conservation measures needed to achieve these, including any management, research and monitoring activities.

2. Boundaries of the Weddell Sea MPA planning area

Katharina Teschke

Alfred Wegener Institute, Helmholtz Centre for Polar and Marine Research, 27570 Bremerhaven, Germany; katharina.teschke@awi.de

At the 2013 Ecosystem Monitoring and Management (EMM) Meeting in Bremerhaven the area to be considered in the scientific data compilation and analyses to form the base line study for a potential Weddell Sea MPA (WSMPA) was discussed (see SC-CAMLR-XXXII/03, Annex 5, §§ 3.4-3.6).

The WSMPA project group stressed the fact that the boundary between MPA Planning Domain 3 (Weddell Sea) and Planning Domain 4 (Bouvet-Maud) cut right through the middle of a biogeographically homogeneous region, particularly on the Antarctic shelf. Therefore, the WS-MPA project group proposed to extend the planning area into Planning Domain 4. The EMM recognized these difficulties, but asked for a meaningful and distinct definition of the extended planning area (see SC-CAMLR-XXXII/03, Annex 5, § 3.6).

Correspondingly, the WSMPA project group proposes the planning area for the evaluation of a WSMPA to consist of Planning Domain 3 (Weddell Sea) and that part of Priority Area 6

(one of 11 priority areas identified by WG-EMM / SC-CAMLR-XXVII, later substituted by the 9 MPA Planning Domains, SC-CAMLR-XXX) located in Planning Domain 4 (Fig. 2-1). **Please note** that these boundaries do **not** resemble the boundaries of any proposed WSMPA.

Northern border

- o 64°S from The Antarctic Peninsula to 20°W (= northern border of Planning Domain 3)
- o 64°S from 20°W to 20°E (covers Priority Area 6 in Planning Domain 4)

• Eastern border

o 20°E (= eastern border of Priority Area 6 in Planning Domain 4)

Western border

Antarctic Peninsula

Southern border

o Continental margin and shelf ice margin respectively

The whole WSMPA planning area covers an area of approximately 4.2 million km², which almost corresponds to the current size of the European Union.

The Scientific Committee (SC-CAMLR-XXXII) noted that the progress report on the scientific data compilation and analyses carried out by Germany in support of the development of a CCAMLR MPA in the Weddell Sea (SC-CAMLR-XXXII/BG/07) described the boundaries of the planning area (SC-CAMLR-XXXII, paragraph 5.23). The extension of the planning area, beyond MPA Planning Domain 3 into the southern parts of Planning Domain 4, ensures that the specific oceanographic and ecological conditions as well as the biological communities of the Weddell Gyre system (Geibert et al. 2010) as a whole can be considered as one entity in the data compilation and analyses.

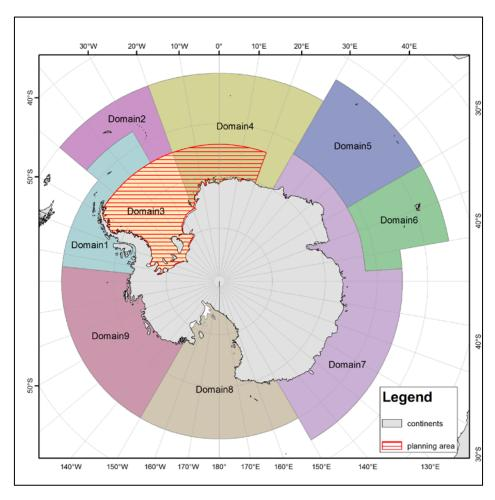


Figure 2-1 CCAMLR MPA Planning Domains and the proposed planning area for the evaluation of a Weddell Sea MPA (red shaded area). <u>Please note</u> that the boundaries of the proposed planning area do not resemble the boundaries of any proposed Weddell Sea MPA. Domain 1: Western Peninsula - South Scotia Arc, Domain 2: North Scotia Arc, Domain 3: Weddell Sea, Domain 4: Bouvet Maud, Domain 5: Crozet - del Cano, Domain 6: Kerguelen Plateau, Domain 7: Eastern Antarctica, Domain 8: Ross Sea, Domain 9: Amundsen - Bellingshausen.

3. Description of the Weddell Sea ecosystem

3.1 Environmental parameters

The Weddell Sea MPA (WSMPA) planning area covers an area of approximately 4.2 million km². For details of the boundaries of the WSMPA planning area see chapter 2.

Water depths in the WSMPA planning area range from about 100 m at the edge of the ice shelf to about 5.300 m in the Weddell Sea abyssal plain (see Fig. 3-1). Prominent bathymetric features of the WSMPA planning area are the relative narrow, complex structured shelf and steep slope in the eastern Weddell Sea, and the broad shelf in the southern Weddell Sea that extends up to 500 km from the coast and is cut through by the deeper Filchner Trench.

The Weddell Sea plays an important role for driving global thermohaline circulation ("global ocean conveyor belt") and ventilating the global abyssal ocean, as a considerable part of the Antarctic Bottom Water is generated in the Weddell Sea (Knox 2007, Fahrbach et al. 2009).

The formation of those dense water masses in the Weddell Sea is facilitated by the large-scale cyclonic Weddell Gyre (see Fig. 3-3).

Probably the most pronounced feature of the Weddell Sea is the sea ice and its extreme seasonal variability (see Fig. 3-4). Each summer, sea ice cover with more than 75 % shrinks to a minimum of approx. 1.420.000 km² (Feb - Mar), representing approx. one third of its maximum winter extent in September (approx. 4.480.000 km², i.e. ~ 98 % of total MPA planning area). Multi-year sea ice (ice surviving the summer melt) with more than 3 m ice thickness predominantly occurs in the western Weddell Sea and covers approx. 595.000 km² (~ 13 % of total planning area). The maximum sea-ice formation rates (up to 0.1 m/day) occur in the coastal polynyas that have a width of only a few km (Haid & Timmermann, 2013).

3.1.1 Bathymetry, Geomorphology & Sedimentology

Kerstin Jerosch¹ and Gerhard Kuhn¹

¹ Alfred Wegener Institute, Helmholtz Centre for Polar and Marine Research, Bremerhaven, Germany; kerstin.jerosch@awi.de; gerhard.kuhn@awi.de

Water depths in the Weddell Sea range from about 100 m at the edge of the ice shelf to 800 - 4.000 m on the continental shelf and slope and to about 5.300 m in the Weddell Sea abyssal plain. The Weddell Sea shelf is comparatively deep with a mean depth of 500 m (Haid 2013), and thus the shelf break is located approx. two to four times deeper than the 200 m seen in other oceans (Knox 2007). This is caused by the immense weight of the ice sheet burdening the continent and depressing the earth's crust to where the isostatic equilibrium with the mantle is reached. For the Weddell Sea shelf the vertical displacement amounts to 100 – 400 m (increasing toward the continent) (Huybrechts 2002). However, the area underlies a constant deglacial process that causes an uplift rate of several mm yr⁻¹ (Whitehouse et al. 2012a, 2012b).

Prominent bathymetric features of the Weddell Sea are the relative narrow, complex structured shelf and steep slope in the eastern Weddell Sea and the broad shelf in the southern Weddell Sea (IBCSO, Arndt et al. 2013; see Fig. 3-1). The southern continental shelf extends up to 500 km from the coast and is composed of two cross shelf valleys (Filchner Trough in the East and low-gradient Ronne Basin in the West) and plain areas (Berkner Bank, General Belgrano Bank) with lower slopes in between (Fig. 3-2, Jerosch et al. 2015). In the south, two large ice shelves adjoin the continental shelf, the Ronne Ice Shelf and the Filchner Ice Shelf. They are often collectively called Filchner-Ronne Ice Shelf (or Ronne-Filchner Ice Shelf) since they are divided at their seaward front by Berkner Island, but connected at their grounding line where they are fed by various ice streams draining the West and East Antarctic Ice Sheets.

During former glaciations Antarctica's ice sheets extended mostly to the shelf break in the Weddell Sea (Hillenbrand et al. 2014). They shaped the seafloor and created typical glacial-geomorphological features like mega scale glacial lineations (MSGLs) or grounding zone wedges (GZWs) on the shelf (Larter et al. 2012). Icebergs since the last ice sheet retreat continously scour the mostly shallower outer parts of the shelf that is structured in gullies and shows structures of submarine landslides (Gales et al. 2014).

The Western and central part of the continental slope contains in general of a broad flat ridge terminating the shelf followed by slopes of steep (around 3%) and lower slope values (1%), respectively, and adjacent canyons (approx. 40-70 km width) in perpendicular positions to the slope classified as depressions in the map (see Fig. 3-2). Only the Eastern part of the continental slope features a narrow ridge with slope values around 15 % that separates the flat ridge from the complex pattern of troughs, flat ridges, pinnacles, steep slopes, seamounts, outcrops, and narrow ridges (structures in approx. 5-7 km wide) (Jerosch et al. 2015).

The abyssal plain of the Weddell Sea up to 5300 m depth is an extensive flat area of about 2 Mio km² with slopes less than 0.4° surrounded by the continental slope in the Southeast, the South and the Southwest as well as in the Northern directions by the South Sandwich Fracture Zone with alternating geomorphic features such as troughs, local depressions, plateaus, narrow ridges with steep slopes up 40° to outcrops and seamounts. The abyssal plain has to be featured since it is a section of the exclusive deep connection between the great ocean basins. Only here, a latitudinal circum-navigation of the globe is possible and the west wind belt, which also is unobstructed by continents, gives rise to the world's strongest current system, the Antarctic Circumpolar Current (ACC) (Haid 2013).

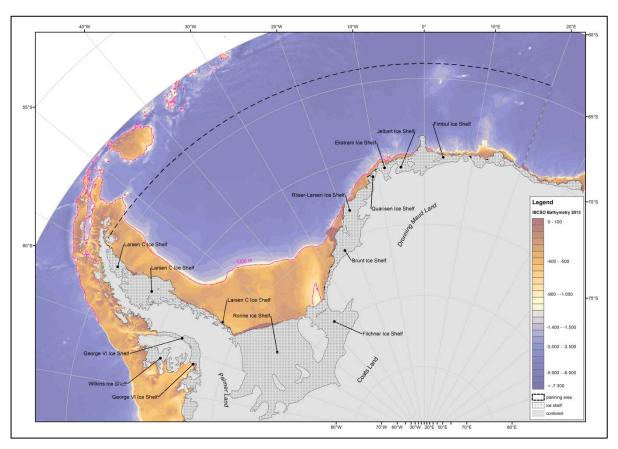


Figure 3-1 Bathymetry (in m) in the proposed planning area for the evaluation of a Weddell Sea MPA (WSMPA) (black dashed box). <u>Please note</u> that the boundaries of the proposed planning area do not resemble the boundaries of any proposed WSMPA. The bathymetric chart of the Southern Ocean (IBCSO) is published by Arndt et al. (2013). The ice shelves are labelled and shown in grey. Black dashed box: Planning area for the evaluation of a WSMPA. Boundaries of the planning area do not resemble the boundaries of any proposed WSMPA.

Next to the continental shelf, slope and abyssal plain small scale geomorphic features characterise the Weddell Sea MPA planning area. Those geomorphic features at smaller spatial scales are of particular importance since they govern physical attributes such as the type of substratum, erosion or deposition of sediment, currents and nutrients, and thus may affect the composition of benthic organisms. For example, depressions on the continental shelf - with low currents eroded during glacial maxima -forming sediment traps for fine sediments, and provide appropriate habitats for mobile deposit feeder and infaunal communities (Gutt 2007, Post et al. 2011). Furthermore, the steepness of slope provides hints for the occurrence of hard rock surfaces which also influences the benthic community structure. In general, (slightly) gravelly muddy sands occur in the cross shelf valley and at the shelf ridge. Slightly gravelly sandy mud is deposited at the plain bank areas of the shelf. In the deeper shelf basins gravelly mud occurs as it dominates the abyssal basin.

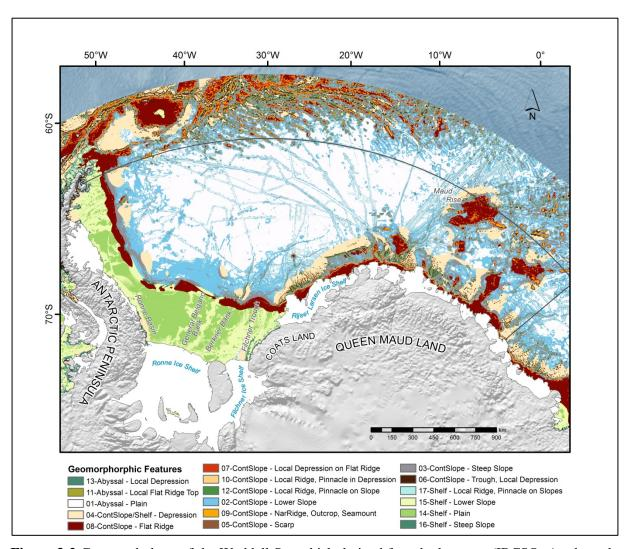


Figure 3-2 Geomorphology of the Weddell Sea which derived from bathymetry (IBCSO; Arndt et al. 2013) and its bathymetric derivatives, i.e. slope and bathymetric position index (Jerosch et al. 2015). Black box: Planning area for the evaluation of a Weddell Sea MPA. Boundaries of the planning area do not resemble the boundaries of any proposed Weddell Sea MPA.

3.1.2 Oceanography

Hartmut Hellmer¹ and Michael Schröder¹

The circulation in the Weddell Sea is dominated by the cyclonic (clockwise rotating) Weddell gyre (Fig. 3-3) that below the surface shows a double-cell structure with centers on both sides of the Greenwich Meridian (Beckmann et al. 1999). The southern branch of the gyre is part of the circumpolar slope front current, following a water mass boundary that separates cold shelf waters (-1.85°C) from warmer open ocean waters (0.5°C to 0.7°C) and coincides with the position of the continental shelf break. The northern branch is guided by the topography of the South Scotia Ridge, the American Antarctic Ridge and the Mid-Ocean Ridge interacting at most places directly with the Antarctic Circumpolar Current (ACC). The recirculation to the south is poorly defined due to the lack of strong currents but may cover the region between 20°E and the Kerguelen Plateau (~80°E), which represents a natural eastern barrier for dense water masses newly formed in the Weddell Sea. The transport of the Weddell gyre based on in-situ observations and numerical model studies is estimated to 50 Sverdrup (1 Sverdrup (Sv) = 1 million m³ s-1) with an interannual variability of ~15% (Klatt et al. 2005). On the broad southern continental shelf additional cyclonic circulation cells exist transporting between 2 Sv and 5 Sv (Carmack & Foster 1977). Their centers correspond to the position of the deep Filchner and Ronne Troughs. The cells interact with a separate circulation beneath the Filchner-Ronne Ice Shelf, driven by the thermohaline differences between the water masses on the continental shelf and within the deep sub-ice shelf cavern. Although still to be investigated, similar cavern circulations may exist beneath the smaller ice shelves fringing the eastern and western Weddell Sea.

Predominately on the southern Weddell Sea continental shelf intensive atmospheric cooling of the ocean surface below the freezing temperature (~ -1.9 °C for salty Antarctic shelf waters) initiates the formation of sea ice while a northward drift shifts its melting to the fringes of the Weddell Sea. The growth rate determines how much brine is expelled to the ocean, resulting in the densification of the surface waters as salinity determines the density at low sea water temperatures. Due to a weakly stratified shelf water column, this density increase causes deep convection, the main oceanic process for bringing heat to the surface and dense water to lower strata.

¹ Alfred Wegener Institute, Helmholtz Centre for Polar and Marine Research, 27570 Bremerhaven, Germany; hartmut.hellmer@awi.de; michael.schroeder@awi.de

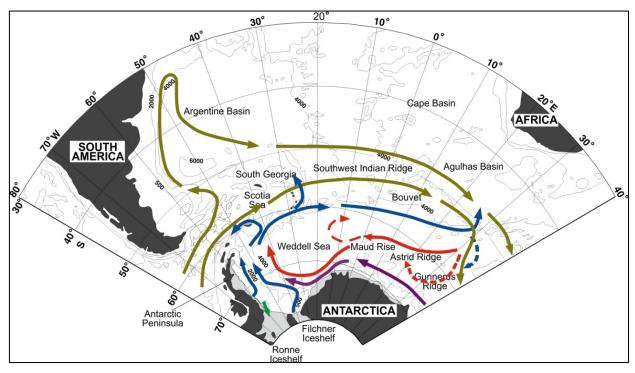


Figure 3-3 Schematic circulation of different water masses in the Atlantic sector of the Southern Ocean: Circumpolar Deep Water (olive), Warm Deep Water (red), Weddell Sea Deep/Bottom Water (blue), and High Salinity Shelf Water (green). The course of the Antarctic Slope Current is shown by the purple arrows. Dashed lines represent unproved paths

The route dense shelf water takes on the Weddell Sea continental shelf determines by which mixing process this water mass is transformed to new deep and bottom waters. The direct route towards the continental shelf break ends in mixing with open ocean components of circumpolar origin at the slope front causing the formation of Weddell Sea Deep Water (WSDW) (Gordon 1998). This process mainly occurs in the western Weddell Sea where the shelf water masses are modified on the broad continental shelf in front of Larsen Ice Shelf (Absy et al. 2008). Supported by the southward sloping shelf topography, salty shelf water also flows into the Filchner-Ronne cavern participating there in the sub-ice shelf circulation (Nicholls et al. 2001). With a temperature above the pressure dominated in-situ freezing point (-2.6°C at 1000-m depth) this water melts the deep ice shelf base initiating the rise of a melt water plume, defined as Ice Shelf Water (ISW). Depending on the density of the plume and configuration of the Filchner Trough, ISW may reach the sill at the continental shelf break where mixing with open ocean components results in the formation of Weddell Sea Bottom Water (WSBW) (Foldvik et al. 2004). Numerical model studies indicate that the export of sub-ice melt water affects the stability of the shelf water column with consequences for deep convection and sea-ice thickness (Hellmer 2004). The total sub-ice shelf freshwater flux in to the Weddell Sea is simulated to be roughly 10 mSv (1 mille Sverdrup (mSv) = 1 thousand m^3 s-1) representing a significant contribution to the freshwater budget of the Weddell Sea continental shelf (Timmermann et al. 2001). Net precipitation in the coastal seas yields 7.5 mSv based on the NCAR/NCEP 20-year annual mean, but most precipitation falls in winter as snow transported off the continental shelf on top of the sea ice. A reduced sub-ice freshwater flow due to the decay of northern Larsen Ice Shelf might contribute to the temperature and salinity variability observed in the deep north western Weddell Sea (Schröder et al. 2002). Therefore, the processes on the Weddell Sea continental shelf significantly influence the southern water mass characteristics, the ventilation of the deep world ocean, and the transport of natural and anthropogenic substances (tracers) from the ocean surface to the abyss where these can be stored for centuries. Such storage is of climatic relevance in the view of increasing concentrations of greenhouse gases in the global atmosphere.

New bottom water is formed at a rate of 2–5 Sverdrups (Foldvik et al. 2004), depending on the method and data used, which corresponds to 25-60% of the total production of dense bottom water in the Southern Ocean. Though confined to the Weddell Abyssal Plain, WSBW mixes with overlying water masses on its cyclonic voyage within the Weddell gyre. The mixing decreases the density resulting in the ascend to lower strata. From the 55 Sverdrups of ventilated water masses transported by the northern limb of the gyre nearly 10 Sverdrups escape through gaps in the confining ridges (Naveira Garabato et al. 2002). This is a lower estimate based on in situ observations and numerical model studies, because the narrow eastern gaps in the South Scotia Ridge still await an intensive hydrographic survey. Outside the Weddell Sea this water mass is historically called Antarctic Bottom Water which, participating in the global thermohaline circulation has been observed in the Atlantic as far as 40°N.

3.1.3 Sea ice

Ralph Timmermann¹ and Sandra Schwegmann¹

¹ Alfred Wegener Institute, Helmholtz Centre for Polar and Marine Research, 27570 Bremerhaven, Germany; ralph.timmermann@awi.de; sandra.schwegmann@awi.de

The seasonal cycle of the sea ice cover in the Southern Ocean represents one of the most pronounced signals of variability in the Earth's climate system. This is also true for the Weddell Sea, which is covered by thick, partly immobile ice in winter but returns to ice-free conditions in large areas during summer. Formation of sea ice controls the deep and bottom water formation in coastal polynyas and on the southwestern continental shelf (Haid & Timmermann 2013). The importance of these processes for the global thermohaline circulation and the difficulties in directly observing them has motivated numerous modelling studies and international long-term remote sensing efforts. Field studies, however, remain as a crucial contribution to the aim of unveiling the secrets of this remote area.

Substantially lagging behind the seasonal cycle of incoming solar radiation, minimum and maximum sea ice extent occur in February and September, respectively (Fig. 3-4). Typical ice thickness in the central Weddell Sea is found to be 1.5 m in winter (Behrendt et al. 2013). However, mean ice thickness can increase to 4 m and more in areas where convergent drift causes a lot of sea ice deformation and the extensive formation of pressure ridges. Maximum ice thickness is usually found in the western Weddell Sea along the Antarctic Peninsula; the signature of highly deformed ice being exported northward and eastward can clearly be seen in QuikSCAT data (Fig. 3-5).

Superimposed to the mean seasonal cycle is a substantial interannual variability, most of which is composed of year-to-year fluctuations with a close-to-zero long-term mean.

However, there is increasing evidence that sea ice extent (i.e. the area with at least 15 % ice coverage) and sea ice concentration in the Weddell Sea have increased over the last decades, except for the northwestern part near the tip of the Antarctic Peninsula (e.g. Zwally et al. 2002, Parkinson & Cavalieri 2012, Schwegmann 2012). For the period 1979 through 2013, sea ice concentration derived from passive microwave data using the bootstrap algorithm (Comiso 2012) increased by about 2.5% per decade along the eastern coast of the Weddell Sea (Fig. 3-6a). This trend is statistically significant at the 95% confidence level (Schwegmann 2012). For summer, trends are considerably larger than for the long-term mean (e.g. Zwally et al. 2002, Schwegmann et al. 2013). Summer sea ice concentration has increased strongly in the eastern Weddell Sea, with trends exceeding 15 % per decade (Fig. 3-6b). Together with a southeastward trend in sea ice velocities (Holland & Kwok 2012, Schwegmann 2012), these findings indicate a tendency towards a redistribution of sea ice, especially in summer, from the northwestern to the southeastern Weddell Sea.

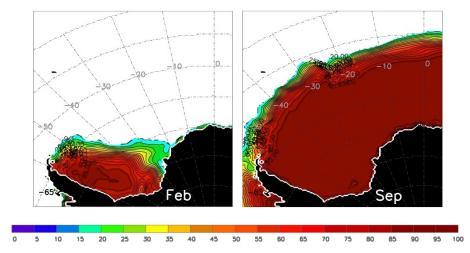


Figure 3-4 Long-term averaged sea-ice concentration (1979 – 2013, in %) at sea ice minimum (February) and sea ice maximum (September). Mean ice concentrations below 15 % have been cut off.

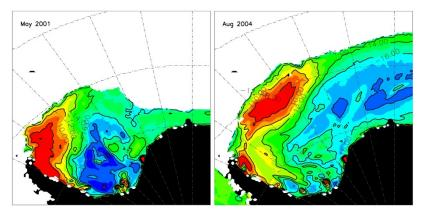


Figure 3-5 Two examples of backscatter maps (dB) derived from QuikSCAT data for May 2001 and August 2004. Patches of highly deformed, multi-year ice are formed along the Antarctic Peninsula and transported northeastward with the large-scale clockwise sea ice drift (after Schwegmann 2012).

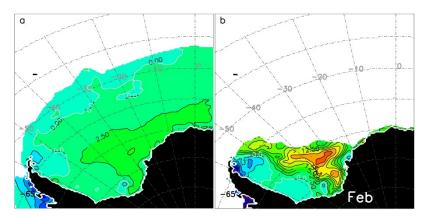


Figure 3-6 Long-term (a) and summer (b) trend in observed Weddell Sea ice concentration (% per decade for 1979-2013). Contour interval is 2.5 %, identical color scales are used in both panels.

3.1.4 Ocean carbon uptake

Judith Hauck¹ and Mario Hoppema¹

¹ Alfred Wegener Institute, Helmholtz Centre for Polar and Marine Research, 27570 Bremerhaven, Germany; judith.hauck@awi.de; mario.hoppema@awi.de

The Weddell Sea is a (weak) sink for atmospheric CO₂, thereby slowing the CO₂ growth rate in the atmosphere to some extent and providing an invaluable service to humans. This has not always been the case. The Weddell Sea is an upwelling region, which brings deep water with high carbon loading to the surface, where it starts to equilibrate with the atmosphere. In preindustrial times, i.e., at lower atmospheric CO₂ concentrations, this led to outgassing of so-called 'natural' (= preindustrial) CO₂ into the atmosphere (Hoppema 2004a). At present-day atmospheric CO₂ concentrations, the surface layer of the Weddell Sea is undersaturated with respect to CO₂ on an annual basis and acts as a carbon sink. The bottleneck for more and faster carbon uptake is the transport of carbon to the deep ocean and the Weddell Sea is one of the few regions where a conduit to the abyss of the world oceans exists. Bottom and deep water formation takes place along the shelves of Antarctica (see chapter 3.1.2) and constitutes a shortcut for anthropogenic carbon (i.e., excess CO₂) transport to the deep sea (van Heuven et al. 2014).

While there is a long-term trend of increasing atmospheric CO₂ and marine carbon uptake, the largest mode of variability for air-sea CO₂ exchange in the Weddell Sea is the seasonal cycle. The seasonal course of biological activity with high phytoplankton growth in spring and early summer, followed by remineralization of the earlier produced organic matter in late summer and autumn, has major impact on the carbon cycle of the Weddell Sea (Takahashi et al. 2009, Lenton et al. 2013). CO₂ uptake by phytoplankton lowers the CO₂ levels in the surface layer, which in turn induces uptake of CO₂ from the atmosphere. Later in the season the CO₂ levels may become so high that some CO₂ will be released to the atmosphere again. On the other hand, rapid cooling in autumn can cause additional CO₂ uptake locally (Hoppema et al. 2000). When sea ice is formed, the CO₂ release is strongly impeded and CO₂ concentrations under the ice are high throughout the winter due to entrainment of high-CO₂ waters from deeper layers. In spring, sea-ice retreat is responsible for quickly evolving phytoplankton blooms and rapid carbon uptake (Bakker et al. 2008). On an annual basis, the net export of biological

material from the surface to deeper layers causes a depletion of CO_2 and, eventually, uptake of CO_2 from the atmosphere (Hoppema et al. 1999).

The biological carbon pump, i.e., the transfer of CO₂ via organic matter from the surface to the deep ocean where the organic carbon is remineralized and returned to the dissolved inorganic carbon pool, is inefficient in the Southern Ocean due to the limitation of phytoplankton growth by the micronutrient iron (e.g., Smetacek et al. 2012). This holds for the offshore Weddell Sea (De Baar et al. 1990), but not for the extensive coastal regions, the latter of which receive sufficient iron. Those coastal regions are very important sinks of (anthropogenic and natural) CO₂ (Arrigo et al. 2008). An outstanding feature of the Weddell Gyre is that it exports subsurface products of remineralized organic matter also directly to the abyssal Antarctic Circumpolar Current and from there to the world oceans by the lateral outflow of Central Intermediate Water (CIW), a variant of the ubiquitous Circumpolar Deep Water. This process contributes substantially to the abyssal branch of the biological carbon pump on a global scale (Hoppema 2004b)

Whereas air-sea exchange of 'natural' (i.e., preindustrial) carbon undergoes the pronounced seasonal cycle, the uptake of 'anthropogenic carbon' (i.e., excess CO₂) occurs at similar rates throughout the year, if not impeded by sea-ice coverage that functions as a lid to the ocean. In the more acidic ocean of the future ('ocean acidification'), however, the ocean will have a lower chemical buffering capacity against carbon perturbations and this will introduce a strong seasonality in the anthropogenic carbon uptake (Hauck & Völker, 2015). Model simulations have shown that in this less well buffered system, biological carbon drawdown in summer will cause a twice as high dissolved CO₂ (CO_{2 (aq)}) reduction, hence biology will play a much larger role for CO₂ uptake. Specifically the southern part of the Southern Ocean (south of 58°S) will contribute a larger share to the total CO₂ uptake (Hauck & Völker 2015, Hauck et al. 2015).

Climate change affects the carbon uptake by a manifold of processes, such as warming effects on CO₂ solubility. One of the specific perturbations in the Southern Ocean is the observed strengthening of the subpolar westerlies that enhances the overturning circulation. As one of the consequences, stronger upwelling brings more carbon-rich deep water to the surface which might moderate the expected increase of the carbon sink (Le Quéré et al. 2007). The deep waters, however, are also enriched in nutrients, particularly the growth-limiting micronutrient iron, and model studies suggest that this enhanced fertilization effect on biological production may partly counteract the effect of carbon upwelling on CO₂ uptake (Hauck et al. 2013). The sign of future changes in export production will depend on the interplay between the warming and the wind effects on upper ocean stratification. Stronger stratification as expected from warming and sea-ice melting would increase the light level experienced by algal cells, but reduce the amount of nutrients as deep mixing is prevented. A strengthening of the winds works in the opposite direction leading to less light and higher nutrient availability. Currently, models agree on an increase of export production south of 58°S, but not on a dominance of either of these mechanisms at the end of the 21st century (Hauck et al. 2015).

3.2 Ecological parameters

The Weddell Sea MPA (WSMPA) planning area constitutes a unique region in the Southern Ocean in terms of marine biota, their adaption to short-term environmental variation, and their likely response to long-term climate change.

The Weddell Sea zooplankton communities differ distinctly in species composition and abundance, *inter alia* in the occurrence of Antarctic krill and ice krill. Although the Antarctic krill abundance seems to be relatively low in the Weddell Sea when compared to other regions (e.g. west coast of Antarctic Peninsula, Scotia Sea), the Weddell Sea planning area have to be regarded as a transition zone between the Southwest Atlantic and the Indian Ocean with a briskly exchange rate of krill larvae in either direction.

The most obvious characteristic of the macrobenthos communities on the Weddell Sea shelf is their high spatial heterogeneity in biodiversity, species composition and biomass. Here, world record levels of biomass can be reached e.g. in the structurally and ecologically complex sponge associations. Regarding the deep-sea macrozoobenthos biodiversity is comparable to tropical regions in some areas of the Weddell Sea, and there is an apparent significant number of endemic species, i.e. unique to the Antarctic or even to the Weddell Sea.

The fish assemblages of the WSMPA planning area are diverse. They are distinctly clustered by water depth. In shallower waters (down to 500 - 600 m) the most dominant species are the Antarctic silverfish and bottom fish species of the families Nototheniidae and Channichthyidae. The Antarctic silverfish is an important prey species in the pelagic realm making up significant parts of the diet of other notothenioid fishes, seals and penguins.

Moreover, the Weddell Sea plays an important role for flying seabirds and penguins, as a substantial part of global populations directly or indirectly depending on the marine sector of the planning area. Large breeding populations of seabirds and penguins do exist in and close of the WSMPA planning area. For example, more than over 300,000 pairs of Antarctic Petrels (i.e. > 50 % of the world population) and approx. 33 % of the global population of emperor penguins (IUCN threat status: 'Near Threatened') are known to breed in the WSMPA planning area.

3.2.1 Sea ice ecosystem

Gerhard Dieckmann

Alfred Wegener Institute, Helmholtz Centre for Polar and Marine Research, 27570 Bremerhaven, Germany; gerhard.dieckmann@awi.de

Sea ice cover plays a central role in atmosphere-ocean interaction in polar regions and in the structuring and governing of polar ecosystems (Thomas & Dieckmann 2003). However, the sea ice also constitutes an ecosystem in itself, harbouring a diverse and uniquely adapted biological community, which comprises organisms ranging from viruses to small metazoans. Probably one of its most significant biological features, however, is that it provides a grazing "ground" for pelagic organisms, of which Krill is the pivotal representative.

The physical boundaries for biological activity within sea ice are set by irradiance which is controlled by the optical properties of the snow and ice on the one hand and temperature

which controls the salinity and brine volume and indirectly the space available for colonization on the other.

Sea ice all around the Antarctic continent essentially undergoes the same seasonal cycle of growth and decay and the four recognised sea-ice regimes; seasonal pack ice, coastal zone, perennial pack ice and marginal ice zone basically apply everywhere. However, the Weddell Sea and its sea ice cover have specific features, which can be considered unique. One of these are its tremendous expanse relative to other sea ice covered sectors around Antarctica and its oceanographic features, which affect regional sea ice dynamics. A major feature is the Weddell Gyre which ensures a northerly drift of sea ice along the Antarctic Peninsula and consequently a continuous replenishment of highly productive sea ice in the marginal sea ice zone. This fact is probably one of the explanations why the area of the Weddell Gyre outflow between the tip of the Antarctic Peninsula and the Sub Antarctic islands is more densely populated by Krill, in particular the larval stages as well as associated predators than other sectors. For more details of oceanographic features, sea ice characteristics and Antarctic krill in the Weddell Sea MPA planning area, see Chapter 4.1.3, 4.1.4 and 4.2.3, respectively.

The sea ice ecosystem in the Weddell Sea as such otherwise, however, does not differ substantially from the circumpolar Antarctic sea ice in general. Fundamental to the sea ice productivity is a diverse microbial community, which thrives in brine pockets and the peripheries associated with the surrounding ocean. This community forms the nutritional basis for protozoans and small metazoans within the brine pockets and ultimately larger metazoans ranging from copepods to krill and fish.

The top end of the food web or sea ice ecosystem entails larger predators, which live on and from the sea ice in that they either consume organisms closely associated with the sea ice, in particularly krill and some pelagic fish or require sea ice as a haul out and breeding substrate. This applies particularly to different penguin species, especially Emperor penguins, which breed solely on sea ice.

The significance of the Weddell Sea sea ice ecosystem as a component of the circumpolar sea ice cover is therefore in some senses unique and substantial for the entire Antarctic region.

3.2.2 Pelagic ecosystem

Zooplankton in general

Hauke Flores^{1, 2}, Volker Siegel³, Anton van de Putte⁴

- ¹ Alfred Wegener Institute, Helmholtz Centre for Polar and Marine Research, 27570 Bremerhaven, Germany; hauke.flores@awi.de
- ²University of Hamburg, Zoological Institute and Museum, 20146 Hamburg, Germany
- ³ Johann Heinrich von Thünen Institute, Institute of Sea Fisheries, 22767 Hamburg, Germany; volker.siegel@ti.bund.de
- ⁴ Royal Belgian Institute of Natural Sciences, OD Natural environment, 1000 Brussels, Belgium; anton.vandeputte@naturalsciences.be

In relation to the enormous size of the Weddell Sea, the amount of available zooplankton data is low. In the absence of a co-ordinated sampling programme, zooplankton data collection in the Weddell Sea relies on sampling opportunities during individual research expeditions and is therefore rather discontinuous in time and space. On a circumantarctic scale, the eastern

Weddell Sea represents an area of high species richness that is not associated with high numbers of samples. As for other regions in the Southern Ocean, pelagic samples reflect the position of national research bases and the logistical routes used to reach them (Griffiths et al. 2014). An overview of digitally archived data (biodervisity.aq; Fig. 3-7) shows that sampling concentrated in 3 regions: 1) The north-western Weddell Sea with the Weddell-Scotia Confluence Zone, 2) the coastal region of the south-eastern Weddell Sea, and 3) the Lazarev Sea surrounding the Prime Meridian.

Macrozooplankton species richness in the epipelagic layer of the Weddell Sea ranges between 22 species (Fisher et al. 2004) and 53 species (Siegel et al. 1992). Mesozooplankton species richness is typically higher. In the north-western and north-eastern Weddell Sea, species numbers of calanoid copepods ranged between 55 and 70 (Schnack-Schiel et al. 2008 and references therein). The copepod *Calanus propinquus*, the siphonophore *Diphyes antarctica*, and the euphausiids Antarctic krill (*Euphausia superba*) and *Thysanoessa macrura* show a wide distribution across the entire Weddell Sea area.

Horizontal and vertical patterns in zooplankton distribution

The distribution of pelagic samples from the Southern Ocean reflects the methodologies used to sample planktonic invertebrates, such as the CPR and CCAMLR krill sampling protocols (Griffiths et al. 2014). High zooplankton biomass can be associated with shelves, hydrographic fronts, or seamounts. At the Maud Rise seamount for example, current jets at its flanks and ice edge blooms enhance primary production, and subsequently zooplankton abundance. A stable Taylor Column over the central rise enhances vertical export and stabilises a midwater food web reaching from the surface to the seafloor at about 2000 m depth (Brandt et al. 2011).

Boysen-Ennen & Piatkowski (1988) and Boysen-Ennen et al. (1991) provide one of the few large-scale studies of Weddell Sea epipelagic zooplankton composition and abundance. Three different zooplankton communities were distinguished in the seasonally and permanently icecovered parts of the Weddell Sea: an oceanic community, a northeastern shelf community, and a southern shelf community. The oceanic community samples consisted of 61 zooplankton species on average. In terms of abundance and biomass, the oceanic community of the central Weddell Sea was dominated by copepods smaller than 5 mm, which accounted for about 50% of the total biomass there (2.8 g DWm⁻²). Antarctic krill accounted for 14% of the biomass. The north-eastern shelf community had highest abundances (Boysen-Ennen & Piatkowski 1988). It was dominated by large copepods (Calanus propinguus and Calanoides acutus). The faunal composition was characterized by both oceanic and neritic species (64 species on average). The northeastern shelf community also showed the highest zooplankton biomass of the three different plankton communities (3.4 g DWm⁻²). The biomass composition was dominated by juvenile and adult ice krill Euphausia crystallorophias. The southern shelf community had lowest abundances. Ice krill and the copepod Metridia gerlachei were predominating. Compared with the low overall abundance, the number of regularly occurring species was high (55 species on average per sample). The southern shelf community also had the lowest biomass values (1.2 g DWm⁻²). Species with the highest biomass contribution were ice krill (25%) and the pteropod Limacina helicina (17%) (Boysen-Ennen et al. 1991).

The pelagic zooplankton fauna is not only characterized by latitudinal/horizontal zonation of communities, but species composition also changes with depth from the epipelagic to the mesopelagic layers (e.g. Siegel & Piatkowski 1990, Schnack-Schiel et al. 2008). From the multi-seasonal Lazarev Sea Krill Study (LAKRIS), a change in species composition within the epipelagic zone was evident (Flores et al. 2014). Changes in zooplankton community structure occurred with depth from a euphausiid-dominated community in near-surface waters (0-2 m) to a siphonophore-dominated community in the epipelagic layer (0-200 m). The deeper layers below 200 m down to 3000 m again experienced another change to a community dominated by chaetognaths (arrow worms). The diversity in these deeper water layers is significantly higher than in the epipelagic depth range. In the Lazarev Sea, about 68% of all macrozooplankton species were confined to depths between 200 and 3000 m (Flores et al. 2014). Meso- and bathypelagic zooplankton communities, however, are sampled rarely, and their diversity is probably heavily under-estimated.

Zooplankton and sea ice

Besides hydrography and bottom topography, sea ice is an important factor structuring oceanic zooplankton communities in the Weddell Sea. In the north-western Weddell Sea, Siegel et al. (1992) described a gradual change from a copepod-dominated community in open waters to a krill-dominated community in closed pack-ice. In the Lazarev Sea, two separate ecological zooplankton zones have been described south of the Polar Front: the northern permanently ice-free zone between the Polar Front and approximately 60°S, and the marginal ice zone (MIZ) to the south of 60°S (Pakhomov et al. 2000). LAKRIS results indicated that changes in the epipelagic community were associated with hydrographical gradients, such as temperature, salinity and particle concentration (Flores et al. 2014). In contrast, the community of the largely ice-covered 0-2 m surface layer mainly changed along gradients of sea surface temperature and sea ice conditions, indicating a decisive role of sea ice for structuring near-surface zooplankton communities (Flores et al. 2014). The ice underside can often accommodate the bulk of zooplankton abundance (Flores et al. 2012, Flores et al. 2014). Besides Antarctic krill (e.g. Marschall 1988, Meyer et al. 2010), abundant copepods, such as Stephos longipes and Paralabidocera antarctica, as well as amphipods (e.g. Eusirus spp.) spend at least a part of their life cycle in close association with sea ice (Hoshiai et al. 1987, Krapp et al. 2008, Schnack-Schiel et al. 2008, Flores et al. 2011).

Conclusions

The oceanic zooplankton community of the Weddell Sea is highly influenced by the Weddell Gyre, which constitutes its own biogeographical domain (Grant et al. 2006). This biogeographic peculiarity is reflected in a unique community structure compared to other regions of the Southern Ocean. In contrast to the well-investigated Western Antarctic Peninsula – Scotia Arc domain, the information available from the Weddell Sea indicates that copepods rather than Antarctic krill dominate the zooplankton community in abundance, and often also in biomass. Sea ice is an important factor controlling zooplankton distribution and productivity. This habitat, however, is extremely dynamic due to seasonal fluctuations, but is also highly susceptible to global warming. Hence, the pelagic and under-ice habitats of the Weddell Sea are representative of a largely copepod-based food web under strong influence of sea ice. This system may respond differently to environmental change than the 'classical' krill-based ecosystem in the southwest Atlantic sector. At the current low level of detected environmental change in this region, systematic baseline studies of the present system state in

selected areas are timely. Such areas could serve as excellent observatories of potential ecosystem change, if human perturbation is kept to a minimum.

Antarctic krill (Euphasia superba)

Volker Siegel

Johann Heinrich von Thünen Institute, Institute of Sea Fisheries, 22767 Hamburg, Germany; volker.siegel@ti.bund.de

Despite the collection of some Antarctic krill data in the southern Lazarev and Weddell Sea by the 'Discovery' research (Fraser 1936, Marr 1962, Mackintosh 1973), this region of the Atlantic sector is poorly studied compared to other regions of the Southern Ocean. Even less information is available on euphausiid larvae distribution and abundance. Around the 0-degree meridian in the Southeast Atlantic krill is present from the Polar Front at approximately 51°S all the way to the Antarctic continent at 70°S and up to 74°S in the southeastern Weddell Sea, which is the widest latitudinal coverage in its entire circumpolar distribution.

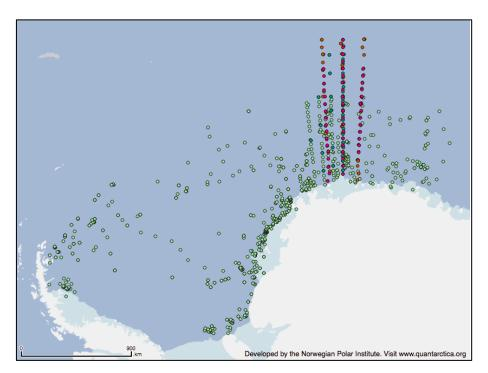


Figure 3.7 Locations of Weddell Sea zooplankton samples included in the SCAR Biogeographic Atlas of the Southern Ocean (green) as well as samples collected in the framework of the LAKRIS expeditions 2004-2008 (red) (source: biodiversity.aq; map was made using quantarctica).

In general, krill abundance seems to be relatively low in high latitudes of the Weddell Sea and the Southeast Atlantic when compared with long-term results from west of the Antarctic Peninsula and Scotia Sea region. All abundance and biomass values from the Lazarev and Weddell Sea are well below the long-term mean density of the Antarctic Peninsula/Scotia Sea surveys. During the multi-year LAKRIS cruises average numerical or biomass densities in the

southern Lazarev Sea never exceeded 7 adult krill m⁻² and 2 g m⁻², respectively (Siegel 2012). The symptom of the lower abundance and biomass in the Southeast Atlantic and Indian Ocean sector can also be deduced from studies on krill aggregation characteristics. Miller & Hampton (1989) found that mean length, size, density and biomass of krill aggregations were substantially smaller, and inter-aggregation spacing substantially greater than those observed for the West Atlantic. However, aggregation characteristics are certainly another proximate cause for lower abundance values in the east, and the ultimate cause is probably the difference in primary production, hence food concentration and growth potential for the species as indicated by Atkinson et al. (2008).

In autumn, greatest abundance of krill larvae was located in the central part of the Lazarev Sea between 62° and 68°S. Highest and average densities of larvae were relatively low compared to the historic data of the FIBEX 1981 or the CCAMLR 2000 surveys in the Scotia Sea. To the west - in the eastern Weddell Sea - records on *E. superba* larvae had been given for the Coastal Current by Fevolden (1979, 1980) and Hempel & Hempel (1982), although it was quite obvious that south of 73°S *E. superba* larvae became extremely sparse. North of 63°S krill larvae diminished quickly from the diverging Weddell Flow.

The krill length composition is spatially and temporally not uniform across the Lazarev and Weddell Sea with substantial interannual differences. Obviously, large interannual variations occur in the recruitment success of the species, similar to those described for lower latitude areas (Siegel & Loeb 1995). The 20- to 30-mm size group of recruits concentrated in the central and northern part of the Lazarev Sea, although according to published data at least in some years juvenile krill can be found up to the continental shelf and to the west of the survey area in the eastern Weddell Sea (Fevolden 1979, Siegel 1982). In general, the distribution pattern of krill size classes in the Lazarev and Weddell Sea is different to the concept described by Siegel (1988) for the Antarctic Peninsula, where small/juvenile krill concentrate in coastal waters and the large sized spawning stock occurs in slope and oceanic regions. The stock composition in the eastern Weddell Sea tends to show the reverse with smaller krill to the north and larger krill size classes further south and closer to the continent.

Comparison of published data from adjacent areas indicate some long-distance connection of krill stocks across ocean boundaries, which can be explained by the major current system related to the Weddell Gyre. In the following, the Weddell Gyre and its sphere of influence on the krill population shall be discussed in some detail. Waters from the southern Lazarev Sea flow across the Weddell Sea and form the outflow of the Weddell Sea into the Scotia Sea (see Fig. 3-3 in chapter 3.1.2). Between the South Orkneys and South Sandwich Islands (Deacon 1979, Beckmann et al. 1999) the outflow of the Weddell Sea join water masses and the krill population derived from the Antarctic Peninsula / Drake Passage and side by side these current branches transport krill via South Georgia / South Sandwich Islands to the Bouvet area. From there, krill can be traced via the Prime Meridian until 45°E into the Indian Ocean sector (Williams et al. 2010). The medium sized krill from 30°E are transported back into the Lazarev Sea where they meet the slightly larger krill from the narrow but strong Coastal Current originating from East Antarctic waters, thus indicating a coherence of the krill population over a vast geographical range in the Weddell Gyre system.

In their detailed analysis on the oceanic circumpolar habitats of krill, Atkinson et al. (2008) realised that the sector between 20°W and 50°E has been neglected in the past, despite

containing a large part of the Antarctic krill stock – at least in its northern habitat - and representing a potential connection between the two postulated subpopulations in the Scotia Sea and the Indian Ocean. If, however, the Weddell Gyre is the source of high krill densities in the Scotia Sea (Mackintosh 1973, Maslennikov 1980), then the westward moving water masses of the Lazarev Sea should be inhabited by a recognizable krill spawning stock that seeds substantial amounts of krill larvae into the system to sustain the large population observed at the northern outflow of the Weddell Gyre.

Ocean circulation models suggest that krill may be transported into the area around Bouvet Island from the Weddell Sea via the northern eastward flow of the Weddell Gyre (Thorpe et al. 2007). This is supported by published krill net sampling data that show a high proportion of very large krill in the waters around Bouvet Island (Marr 1962, Fevolden 1979, Krafft et al. 2010).

In the waters of the Coastal Current - according to Makarov et al. (1985), Beckmann et al. (1999) and Schröder & Fahrbach (1999), which is the Antarctic Slope Current according to Williams et al. (2010) - krill sizes of 30-50 mm dominate. They are similar to those in the adjacent northern area; however, often a larger size mode of 50 mm is found in the area slightly to the north of the Coastal Current. The distribution of this size group extends north to 68° or 67°S; however, Makarov et al. (1985) indicated that the boundary between the Coastal Current and the adjacent Weddell Drift is not sharp, but forms a broad transition zone. So these krill concentrations are probably not only confined to the Coastal Current, but also inhabit the transition zone. One important point is that this size class has also been observed by Kawaguchi et al. (2010) in the western Indian Ocean around 30°E in connection with the Coastal Current. This leads to the conclusion that we do not only have a long-distance connection between the krill stocks of the Atlantic and Indian Ocean sectors at the northern fringes (large adult krill west and east of Bouvet), but a similar connection in the opposite direction along the continental margin following the drift of the Coastal Current (see Fig. 3-3 in chapter 3.1.2). The two southern current bands south of 63°S are transported westward into the southern and central Weddell Sea and krill are finally advected to the Scotia Sea mainly between 30° and 45°W, that is between the South Orkney and the South Sandwich Islands. Around 75°S the Coastal Current splits into two branches, one turns west in the direction to the Antarctic Peninsula following the deep continental slope, whereas the other branch flows south to the Filchner/Ronne ice shelf. For the first current we have no sampling data for krill, since this current is entering the permanently multi-year ice covered central Weddell Sea. For the southward moving current, data show that Antarctic krill is almost absent from these waters and is solely replaced by the ice-krill Euphausia crystallorophias (Fevolden 1979, Siegel 1982).

For the northern outflow areas of the Weddell Sea data are sparse, and few earlier studies have managed to penetrate into the marginal ice zone of the north-western Weddell Sea to study krill by net sampling, divers or ROV observations such as the EPOS project in early spring 1988 (Bergström et al. 1990) or the AMERIEZ project that studied the area in spring, autumn and winter 1983–1988 with random net samples and acoustic methods (Daly & Macaulay 1990). Melnikov & Spridonov (1996) reported on the occurrence of low densities of old furcilia and post-larval stages under the permanent sea ice of the western Weddell Sea. This could have been an effect of a poor year-class, but it may be that the composition of the stock in the Weddell Sea during February-April was very typical for late winter early spring

situation in a permanently ice covered zone (Daly 1990). Furthermore, these late furcilia did neither grow nor develop further during the study period. Therefore, Melnikov & Spiridonov (1996) concluded that these krill could not belong to the 0 group originating from the studied season, but must have been born in the summer before and developed extremely slowly under poor feeding conditions under perennial sea ice. The authors further suggested that the observed larvae in the north-western Weddell Sea could not be krill of local origin, but are subject of advection from the eastern Weddell Sea where krill are known to be spawning (Hempel & Hempel 1982). These findings contradict the assumptions made by Capella et al. (1992) for modelling the drift of early krill life stages and which resulted in a hypothesis that the Weddell Sea is an important source of krill larvae in the Bransfield Strait. Most probably these larvae had taken the long and ice-covered route through the southernmost Weddell Sea and drifted north again along the eastern Antarctic Peninsula.

In summary, the Lazarev and Weddell Sea have to be regarded as a transition zone between the Southwest Atlantic and the Indian Ocean with a briskly exchange rate in either direction. This flux contradicts the hypothesis that the Weddell Sea might be inhabited by a local self-maintaining krill stock. Krill are actively spawning in the southeastern high-latitude areas; however, prevailing currents will carry the offspring westwards into the Weddell Sea and new recruits are transported in from the Indian Ocean. Krill in the Antarctic Peninsula/Scotia Sea region attain a larger maximum size than krill in the high-latitude areas of the southern Weddell Sea. The occurrence of larger size classes in the Peninsula/Scotia Sea also means that the proportion of adult mature specimens increases and because of the exponential relationship between size and fecundity the reproductive output should be substantially greater (Ross & Quetin 1983, Siegel 1985). Maybe, this difference in additional spawning capacity between the Scotia Sea and Lazarev Sea populations can at least explain part of the lower abundance of krill larvae in the Weddell Sea, although the actual overall density of the spawning stock will also have a great influence on the reproductive output.

Pelagic fish

Katja Mintenbeck¹ and Konstantin V. Shust²

¹ Alfred Wegener Institute, Helmholtz Centre for Polar and Marine Research, 27570 Bremerhaven, Germany; katja.mintenbeck@awi.de

² Russian Federal Research Institute of Fisheries and Oceanography, 107140 Moscow, Russia; antarctica@vniro.ru

[&]quot;Editor Note: This chapter has to be developed further".

Squid

Volker Siegel

Johann Heinrich von Thünen Institute, Institute of Sea Fisheries, 22767 Hamburg, Germany; volker.siegel@ti.bund.de

Knowledge about Antarctic squids in general is rather limited. Very few records exist for adult squid. During an ice drifting station in the western Weddell Sea two large squids were caught in an ice hole. The two specimens had a mantle length of 42 and 47 cm, respectively and were identified as adult mated spent females of the cranchiid squid *Galiteuthis glacialis* (Nesis et al. 1998). *G. glacialis* is one of the most numerous and widely distributed Antarctic squids. Its distribution range is circumpolar. The paralarvae and juveniles are eurybathic and live in the epi- and mesopelagic zones between 0 and 400 m depth. Adolescent and adult squids move deeper into the lower mesopelagic and bathypelagic water layers between 500 and 2500 m.

Usually data on the occurrence of squids are obtained from stomach sample analysis, e.g. emperor penguins *Aptenodytes forsteri* (Piatkowski & Pütz 1994). Mostly the occurrence of squid as food item can only be recorded from the presence of beaks in the stomachs. The squid diet of adult emperor penguins on the fast ice of the Drescher Inlet, Vestkapp Ice Shelf in the eastern Weddell Sea consisted principally of *Psychroteuthis glacialis*. Other species were *Kondakovia longimana* (50% of total estimated squid mass in the diet), *Alluroteuthis antarcticus*, and *Gonatus antarcticus*. Stomach analyses of seals, such as the Weddell Seals *Leptonychotes weddellii* proved that *Psychroteuthis glacialis* was represented in samples from the eastern Weddell Sea (Plötz et al. 1991).

Small squid specimens are sometimes caught in epipelagic plankton samples. In those cases we are usually observing juvenile specimens or paralarvae. Boysen-Ennen & Piatkowski (1988) reported paralarvae from three species in the southeastern Weddell Sea, i.e. *Psychroteuthis glacialis*, *Alluroteuthis antarcticus*, *Galiteuthis glacialis*. During the LAKRIS study RMT 8 samples from the Lazarev Sea east of the Weddell Sea revealed *Galiteuthis glacialis* (52% presence in summer, 92% in winter), *Mesonychoteuthis hamiltoni* (54% presence in summer, 6% in winter), *Alluroteuthis antarcticus* (35% presence in summer, 9% in winter), *Slosarczkovia circumantarctica* and *Onychoteuthis sp.* (Siegel unpublished data). The regular occurrence of paralarvae and juveniles suggests that all the species reproduce in the Antarctic. Juvenile vertical distribution appears to differ between species with *P. glacialis* concentrated relatively near the surface.

3.2.3 Benthic ecosystem

Zoobenthos – Shelf and slope

Julian Gutt^{1*}, Claude DeBroyer², Dieter Gerdes¹, Huw Griffiths³ and Enrique Isla⁴

Continuous research on benthos has been carried out in the Weddell Sea since the 1980s. The first scientific exploratory surveys were followed by question driven studies (see e.g., Arntz & Gallardo 1994), whose results were already partially suited to be later uploaded to data repositories (e.g., Gutt et al. 2000, Gutt et al. 2014) and their scientific products (DeBroyer et al. 2014). Traditional sampling with grabs and towed nets as well as the use of imaging methods, experiments, analyses in the labs and modelling approaches contributed to a comprehensive knowledge of the structure and functioning of the benthic system. The regional focus of the macrobenthos surveys was the shelf of the South-eastern Weddell Sea but also the most difficultly reachable South was sampled at an early stage. Recently the areas of disintegrating Larsen A & B iceshelves east of the tip of the Antarctic Peninsula in the Western Weddell Sea were added to the portfolio of this research approach.

The most obvious characteristic of the macrobenthos communities on the Weddell Sea shelf is their high spatial heterogeneity in biodiversity, species composition and biomass at all spatial scales ranging from meters to hundreds of kilometres (Gutt et al. 2013a, Fig. 3-8). The most conspicuous community is that dominated by suspension feeders (Voss 1988, Gili et al. 2006); it resembles coral reefs due to its high abundance of sessile animals living on the sediment and the three-dimensional structure but is differently organised. This community comprises a variety of types; it can be dominated by barrel shaped glass-sponges or more diversely shaped demosponges (Barthel 1992), solitary and colonial sea-squirts, coral-related cnidarians or erect soft or calcified bryozoans. In such communities world record levels of biomass can be reached (Gerdes et al. 1992). Rarely, "true" (hydro-) corals, bivalve-like brachiopods and goose barnacles can also be abundant. Contrasting to such sessile assemblages are communities dominated by mobile animals such as ophiuroids or the generally rare mobile holothurians of the deep-sea type and infauna. However, boundaries between all these assemblages are mostly not discrete instead a decrease in the biomass of sessile suspension feeders coincides with an increase in relative abundance of mobile and infaunal animals (Galéron et al. 1992).

¹ Alfred Wegener Institute, Helmholtz Centre for Polar and Marine Research, 27568 Bremerhaven, Germany; julian.gutt@awi.de; dieter.gerdes@awi.de; *corresponding author

² Royal Belgian Institute of Natural Sciences, Rue Vautier 29, 1000 Brussels, Belgium; claude.debroyer@naturalsciences.be

³ British Antarctic Survey, High Cross, Madingley Road, Cambridge CB3 0ET, United Kingdom; hjg@bas.ac.uk

⁴ Institut de Ciències del Mar, Passeig Maritim de la Barceloneta, 37-49, Barcelona, Spain; isla@icm.csic.es

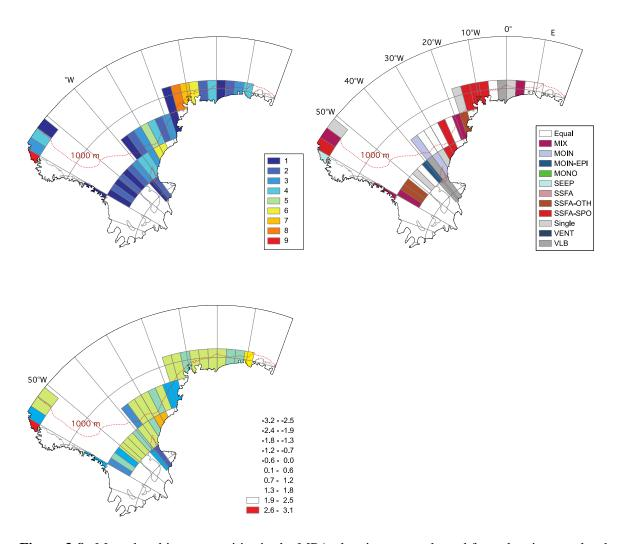


Figure 3-8 Macrobenthic communities in the MPA planning area, adopted from the circumpolar data set published by Gutt et al. (2013a). Dominant community types per cell are shown as well as species richness expressed as absolute number of community types and as residuals of the expected number of community types at a given number of records. For data repository see: http://ipt.biodiversity.aq/resource.do?r=macrobenthos.

For all these communities an estimation based on extrapolations revealed up to 14000 macrobenthic species, which is high compared to known estimations for comparable areas in the Arctic and temperate seas but low compared to the deep-sea and coral reefs. Generalities in the spatial occurrence and composition of these communities are difficult to make due to the heterogeneity of their ecological drivers (Gutt 2000, 2006), even the dominance of high species and biomass richness along the eastern shelf is not consistent and exceptions exist everywhere along the coast. Despite an obvious eurybathy of many, but not all species, (Brey et al. 1996) a clear decrease of biomass and abundances with increasing water depth exists, however the depth at which this decline becomes most obvious can vary between approximately 250 and 450m.

The spatial patchiness emphasized above indicates a high complexity of ecological driving forces, of which some important have been deciphered in comprehensive ecological studies. The sessile suspension feeder community seems to be most abundant on the narrow shelf

above which in intensive coastal current provides food in the form of horizontally drifting phytodetritus. Erect species which have a stalk or simply large sessile animals extend with their main body and feeding apparatus into the current a few decimetres above the sea-bed, where an advective food supply for the filter feeders, which at least partially differ in their food demands (Orejas et al. 2003), is much higher than at the sediment surface food. A similar feeding strategy of other organisms is to settle on elevated substrata, which can be larger animals or big drop stones.

Mainly echinoderms developed this epibiotic life style. Modern feather stars can opportunistically search for the best microhabitat because they can swim and change the habitat when necessary. Mostly cnidarians and sponges, but also bryozoans and ascidians serve as a living substratum for such species. Some highly specific relationships have developed including; sea-cucumbers adapted to live only on the spines of pencil sea-urchins, polychaetes and isopods living on sea-fans and amphipods encapsuling in the tissue surface of sponges (Kunzmann 1996). The ophiuroid Ophiuroplinthus is often overgrown by the encrusting sponge *Iophon spatulatus*. A total of 374 of such symbioses have been found by imaging methods (Gutt & Schickan 1998). Some of such epibiotically living animals do not feed on phytodetritus but on living zooplankton such as the snake star Astrotoma or the multiarmed sea-star Labidiaster which feeds on krill. Some demersal fish use elevated biological structures for a sit-observe-and-hide strategy (Gutt & Ekau 1996) by which they save energy in the cold environment and can hide inside a sponge when necessary; some even lay their eggs in the big osculum of the glass sponges. This three-dimensional structure also provides the habitat for specific trophic interactions, e.g. the snail Margarella feeds on the surface of sponges and the amphipod Gnathiphimedia mandibularis is specialised on calcareous bryozoans. The relatively high number of such specific symbiotic relationships indicates a long-term stability of environmental conditions over evolutionary time scales, which allowed them to evolve. The continuous change between glacial and interglacial conditions obviously did not hamper such developments, it rather supported the speciation by vicariance events. Examples of communities shaped by predation pressure exist but are rare, e.g. where predatory sea-stars feed on sponges and may control their population growth. At a larger spatial scale habitats like inner-shelf depressions and areas on the broader flat shelf seem to function like fjords systems elsewhere in coastal systems, where in a low current velocity regime phytodetritus sinks vertically to the seabed from which mainly grazers such as deepsea holothurians or infaunal polychaetes and echiuroids benefit, rather than filter feeders. Such a scenario can be superimposed by increased currents along the flanks of the depressions which, in contrast, support filter feeders but close to the ice shelf edge the direction of the current is important. Water masses that flow from under the ice shelf are poor in nutrients and do not allow any rich benthos community whilst benthic life can be rich where the current flows from the open water under the iceshelf.

Some inner-shelf depressions or overdeepened basins close ice shelf edge are generally extremely poor in macrobenthic fauna but have a specific composition of species which can be much more abundant in other areas such as the Ross Sea or area West of the Antarctic Peninsula, as the epibenthic clam *Adamussium* and the infaunal bivalve *Latrunculia*. As a consequence such areas in the Weddell Sea could act as important stepping stone habitats for a dispersal of species in a future with changing environmental regimes. In contrast to such poor communities habitats close to the coast or iceshelf edge can be very rich in biomass and

species numbers because the local pelagic conditions might support a high productivity indicated by hyperbenthic krill aggregations close to the sea floor. In the western Weddell Sea krill and mysids displayed a behaviour that is interpreted as benthic feeding.

Besides the small-scale interactions and large scale environmental regimes discussed above iceberg scouring is a specific driver known to be important in the South-eastern Weddell Sea. After calving from the iceshelves icebergs of all sizes drift around the continent in the East Wind Drift Current. When they run aground they devastate the benthic fauna and modify the sediment composition and bottom topography. They either "scalp" elevations producing parallel furrows or plough up to 30m deep scars and through up piles of sediment. This disturbance leads to an obvious habitat fragmentation and increase in regional biodiversity (Gutt et al. 1998, Gutt & Piepenburg 2003). First invaders are fish species a such as Prionodraco evansii, and ophiuroids. In a next stage pioneers recruit and start growing, which can vary in their species composition from scour to scour. First recruits of sessile organisms are some specific bryozoans, ascidians, gorgonians and the stalked sponge Stylocordyla chupachups. The development and succession of such assemblages depends on the dispersal capacity of such pioneers (Potthoff et al. 2006) and is almost impossible to predict until they reach a final stage with the architecturing species such as sponges at their adult size. It was recently proved that these sponges can grow fast during an early life stage but their longevity has not been falsified. Under the assumptions that each metre squared is disturbed once in 320 years statistically the entire sea-bed is permanently affected. The relatively small size of glass sponges in the entire Eastern Weddell Sea compared to the Ross Sea might support this hypothesis. Also other kinds of patchiness can be explained by iceberg disturbance even if the direct effect is not visible anymore. This is the case if the sediment experienced a specific sorting and the bottom topography was permanently changed with consequences for the small-scale food supply by the near-bottom current. It must also not be necessarily assumed that the system returns to its previous state following disturbance. A long-lasting effect results also from an early occurrence of vagrant species in the scours, which behave like bulldozers, feed on the juvenile recruits of sessile animals and hamper their establishment in that area. In contrast vagrant but gelatinous bulldozers such as the locally abundant deep-sea holothurian Rhipidothuria permanently avoid habitats, where a spiny epifauna is the first to become established.

Particularly exposed to iceberg disturbance are the very rare shallow-water sites of less than 150m depth. Only two such sites are known in the Eastern Weddell Sea where the coast is shaped by floating iceshelf or glaciated. A distinct topographic elevation on the Norsel Bank was discovered in the 1980s during an intensive ecological survey applying sea bed photography (Fig. 3-9). It is situated close to the ice shelf, occasionally even covered by the ice. Due to a combination of grounding icebergs, the dynamics of the advancing and retreating iceshelf coast, the light regime and wave action at its shallowest part of less than 60m it is an area of extremely high habitat heterogeneity, so-called beta diversity or species turnover (Raguá-Gil et al. 2004).

Due to its shallow depth also this site can act as a stepping stone for shallow water specific species such as the soft coral *Clavularia* and the hydrozoan *Tubularia* in a surrounding characterised by deeper water where different species with a more obvious eurybathy exist. A similar structure was recently described in the Western Weddell Sea, which also provides a habitat for a heterogeneous fauna including macroalgae but not for a shallow-specific fauna

despite being situated much closer to a true coast along the Antarctic Peninsula and shallower depth than the comparable site in the Eastern Weddell Sea (Dorschel et al. 2014). A computer-based ecological model sowed that the disturbance with an intermediate magnitude as on the Norsel Bank increases the regional diversity due to the coexistence of different successional stages each with a peculiar fauna, whilst the local diversity within each stage is reduced. It is highest in the final stage where in contrast to the well-known Intermediate Disturbance Hypothesis outcompetition of sensitive species by the most robust sponges does not lead to a reduced diversity; obviously these sponges act as a three-dimensional habitat and attract additional species.

Another "large-scale natural ecological experiment" is the climate-induced disintegration of iceshelves, which changes an extremely oligotrophic system to a normal high-latitude Antarctic marine ecosystem with a rich phytoplankton bloom in summer (Smetacek et al. 1992) and the occurrence of pelagic key species as krill and the Antarctic silverfish (Gutt et al. 2011, Gutt et al. 2013b). The effect of the iceshelves collapse was studied in the Western Weddell Sea in the Larsen A and B areas at the Eastern coast of the tip of the Antarctic Peninsula. The fauna associated to the conditions before the ecosystem shift was comprised of more deep-sea type organisms compared to a "normal" Antarctic shelf community. Genetic analyses must show whether these are unique cryptic species closely related to their deep-sea relatives or whether they belong to the same interbreeding populations as those living at 1000 to 8000 m depth. It is assumed that glass sponges already lived in this area when it was still ice covered. However, their extremely rare occurrence is especially interesting. If there is enough food for a walnut-sized organism (when it is still young) in an area of the size of a tennis court there must be enough food for more than only one specimen. A hypothesis that can explain this rarity is that early-life stages of these animals are especially sensitive to a predictable food supply, which cannot be guaranteed everywhere. A first response of the benthic system is the fast reproduction of deep-sea holothurians, a phenomenon which was so far only known from the northern hemisphere. Also ascidian populations can grow rapidly but also experience immediate mortality. An ancient cold seep was sampled for the first time in this area at the margin of an overdeepened basin with a unique composition of meiofauna (Hauquier et al. 2011) but no hints for living seep-specific megafauna (Niemann et al. 2009); in addition small spots of bacterial mats were observed in shallow water of approximately 150m.




Figure 3-9 A specifically shallow site on the Norsel Bank in the South-eastern Weddell Sea and its megabenthic assemblages. Bathymetric data: AWI bathymetric working group; for data repository of sea-bed photographs see http://doi.pangaea.de/10.1594/PANGAEA.820693. a) Bottom topography with positions of the photographs b)-h). White areas at the right margin indicate the floating ice shelf coast, white spots in the centre indicate the presence of grounded icebergs and, thus, areas could not be surveyed. b) Orange gorgonians dominate this site at the Eastern slope; other organisms are tube worms and feather stars. c) Here an iceberg run aground and disturbed the benthos; a brittle star that feeds with his arms on plankton hangs on a piece of sediment. d) Mostly mobile pink and red sea-stars colonise the almost shallowest area, but also dark and light brown sedentary seacucumbers. e) Only a few 10s of metres downhill on the Western side the macrobenthos is abundant comprising compound and solitary sea-squirts, various coral-related cnidarians as the dead-mans-hand and few sponges. f) A "nest" of the generally most abundant demosponge Cinachyra demonstrates how patchy even at a small spatial scale the Weddell Sea benthos can be. Spicule mats formed by the "roots" of the sponges become visible at the right margin and below the spheric bodies of the sponges. g) At the slightly deeper site glass sponges occur, which are dominant structures in the Southeastern Weddell Sea that form a three-dimensional habitat for many other species, such as

here a feather star. h) Down to approximately 250m icebergs scour frequently the seafloor. Here such an area is recolonised by a high abundance of little juveniles of the seafan *Ainigmaptilon*; an adult specimen is photography at the right margin. Other organisms being also pioneer species are stalked sponges, anemones and the mobile immigrant *Ophioplinthus* overgrown by the sponge *Iophon*.

Another very peculiar environmental condition is sponge spicule mats that form locally the sediment. When sponges die their glass "needles", which can reach decimetres in length, remain in dense concentrations and for long periods of time in the sediment and provide an especially favourable substratum for the next generation of some sponges and their associated benthic fauna (Gutt et al. 2013c). In essence, the Weddell Sea shelf is the habitat of a wide range of communities, which differ in biodiversity and ecosystem functioning and are shaped by a variety of physical and biological "ecological drivers" (Gutt 2000). Some of these communities are unique in their proportions and occurrence of species and life forms, some play a significant role in the entire Antarctic benthic system and some are typical for the entire Antarctic shelf but never occur with the exactly same proportions or composition.

Acknowledgements

We thank all those who contributed to an enormous accumulation of scientific knowledge on the Weddell Sea macrobenthos and its environment in more than the past three decades.

Zoobenthos - Deep Sea

Angelika Brandt¹, Huw Griffiths² and Katrin Linse²

- ¹ Zoological Institute and Museum, Biocentre Grindel and Zoological Museum, Martin-Luther-King-Platz 3, 20146 Hamburg, Germany; abrandt@uni-hamburg.de
- ² British Antarctic Survey, High Cross, Madingley Road, Cambridge, CB3 0ET, United Kingdom; hjg@bas.ac.uk; kl@bas.ac.uk

The Southern Ocean (SO) deep sea covers 34.8 million km², the abyssal area about 27.9 million km² (Clarke & Johnston 2003). Most of our knowledge on abyssal benthic deep-sea fauna in the Weddell Sea available to date, is based on ANDEEP I-III (ANtarctic benthic DEEP-sea biodiversity: colonization history and recent community patterns) expeditions, the most extensive biological deep-sea survey in the SO, incorporating 41 biological, sedimentological and geological stations in 2002 and 2005 (Brandt & Hilbig 2004, Brandt & Ebbe 2007).

SO deep-sea biodiversity is reported to be high, higher than in more northern areas of the South Atlantic (Brandt et al. 2007a, b, c). Biodiversity is usually highest at around 3000-4000 m, but this might reflect a sampling artefact, as few stations have been sampled at very deep abyssal and hadal depths (Fig. 3-10, 3-11). Species accumulations curves in the SO deep sea are far from levelling off (Brandt et al. 2007a, b, Brandt et al. 2009), possibly because > 50% of the species sampled are rare (Glover et al. 2002, Brandt et al. 2007a-c, Brandt et al. 2012). In many taxa far more than 90 % of species collected are new to science, however, the high degree of "apparent" endemism reflects undersampling of the area.

At higher taxonomic level the SO deep-sea fauna resembles that of other deep-sea regions of the world oceans. Holocene climate changes increased eurybathy of many SO invertebrate species, and faunal exchange between shelf and deep-sea occurs deeper than elsewhere (1500-2500 m) and is facilitated through the almost isothermal water column. Contrary to the Antarctic shelf where organisms are isolated, the SO deep sea is connected to the adjacent deep-sea basins.

Large-scale biodiversity and biogeography patterns are highly diverse and the biogeography of SO deep-sea meio-, macro- and megafaunal taxa differ (Brandt et al. 2007b). Contrary to the Northern Hemisphere where we find a strong poleward decline in biodiversity (Poore & Wilson 1993, Rex et al. 1993) patterns in the Southern Hemisphere are different (Brey et al. 1994, Brandt et al. 2007b) and increasing species richness with increasing latitude has been observed for some taxa, like Isopoda and Gastropoda (Brandt et al. 2007b, Schrödl et al. 2011).

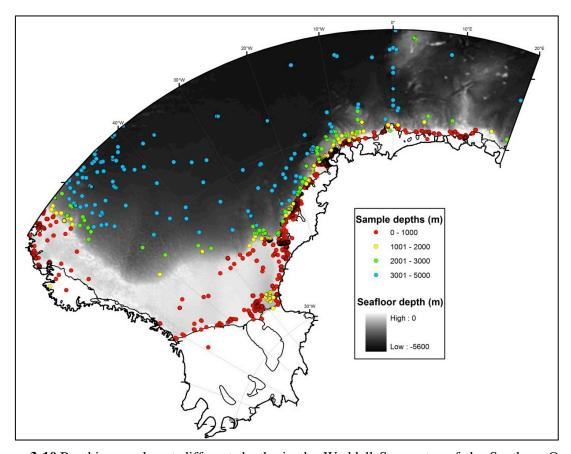


Figure 3-10 Benthic samples at different depths in the Weddell Sea sector of the Southern Ocean. Coloured points show individual sampling locations from which benthic organisms were recorded. On the shelf sampling locations overlap, while in the deep sea stations are more sparse and individual stations are visible.

Twenty-nine meiofaunal taxa have been reported from the SO deep sea, 3-22 co-occur in individual samples (Gutzmann et al. 2004). Within meiofaunal protists foraminiferans dominate (Gooday 2001) and metazoans are dominated by nematodes which occur with 83 - 97% of the total metazoan meiofauna in the Weddell Sea (compared to 56 - 97% in the deep Ross Sea (Fabiano & Danovaro 1999), followed by harpacticoid copepods (Vincx et al. 1994) in frequency. However, knowledge of these taxa below 3000 m is anecdotal. Nevertheless,

diversity of nematode genera (e.g. Vanhove et al. 2004, De Mesel et al. 2006, Ingels et al. 2006) reveals very high local and regional species diversity, for example, off Vestkapp where high species turnover is reported between sites (beta-diversity). Similar patterns have been observed for harpacticoid copepods and a number of new species are described for the area (e.g. Willen 2009). Other frequently occurring meiofaunal taxa include Polychaeta, Kinorhyncha, Ostracoda, Loricifera, Gastrotricha, Tardigrada and Bivalvia.

Macrofaunal diversity differs across taxa. Decapod crustaceans became impoverished at high latitudes since the Tertiary climatic deterioration (Thatje et al. 2005). Their ecological niche was filled by peracarid crustaceans, of which Isopoda for example are an important component and include 674 species identified from the ANDEEP material. Of these, only 89 (13 %) were previously known, 585 species were new to the area or new to science and 43 genera were recorded for the first time in the Southern Ocean. Asellota comprised 97 % of all ANDEEP Isopoda – as typical for deep-sea areas - and 87 % of the SO deep-sea Isopoda appear to be "endemic" (Brandt et al. 2007b). Depth was the most important factor determining isopod communities, and abundance and diversity are highest around 3000 m (83 isopod species). Isopods brood their young and this limits their dispersal capacities and might lead to evolution of species in situ at bathyal or abyssal depths (Brandt 1991, Raupach et al. 2009 and references therein). Low sampling effort below 3000 m is illustrated (Fig. 3-10, 3-11). Amphipod crustaceans are among the most speciose taxa in Antarctic coastal and shelf communities (De Broyer et al. 2014) and more than 17,500 amphipod specimens were collected during the ANDEEP expeditions (Brandt & Ebbe 2007) including 53 scavenger species below 1000 m depth (De Broyer et al. 2006 and references therein), mostly belong to the Lysianassoidea including 42 species from 19 genera and 9 families. Hilbig (2001) investigated 800 individuals of SO polychaetes belonging to 115 species from 28 families from depths > 1000 m. Later, Schüller et al. (2009) attributed 11,000 individuals of ANDEEP III polychaetes to at least 241 species in 46 families. More than 270 molluscan macrofaunal species inhabit the SO deep sea. With 150 macrofaunal morphospecies belonging to 37 families, gastropods are the dominant class (e.g. Schrödl 2006, Schwabe & Engl 2008) in terms of species numbers, followed by bivalves (82 species from 17 families; Linse et al. 2006 and references therein; Schwabe et al. 2007).

More than 26 taxa are recognised among the megafauna of the SO deep sea, and echinoderms dominate in terms of abundance, biomass and species richness (Linse et al. 2007). Within these, holothurians are more diverse than ophiuroids, asteroids and echinoids. The most diverse components of the sessile megafauna are anthozoan taxa including the Alcyonaria, Pennatularia and Actinaria, while sponges are important in terms of biomass. Stalked ascidians and stalked crinoids are rare in occurrence and biomass, with the exception of two sites in the Weddell and Bellingshausen Seas, where dense beds of stalked crinoids were discovered (Bohn 2006). Within porifera Demospongiae are most diverse with about 420 Antarctic species (Janussen & Tendal, 2007) followed by the Hexactinellida (~ 60 spp.) and the Calcarea (~ 25 spp.) (Brandt et al. 2007b). Only seven cnidarian species are endemic to the SO deep sea (Pena Cantero 2004). Bryozoans, stalked ascidians and stalked crinoids are rare in the deep sea.

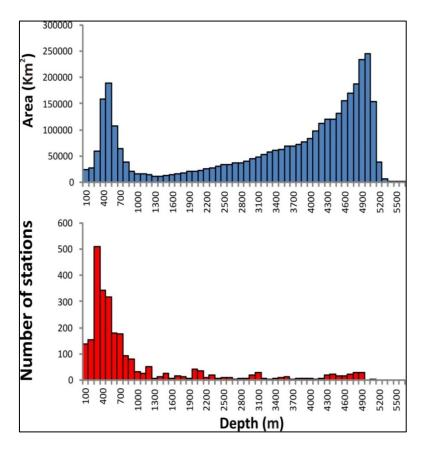


Figure 3-11 Area of seafloor in the Weddell Sea planning area with ocean depth in km² and sampling effort at these depths.

Acknowledgements

The crew of RV *Polarstern* is thanked for their help and logistic support during the expeditions ANT XIX/2-3 and XXII-3 (ANDEEP I - III) and the AWI for logistics. The German Research Foundation is thanked for financial support (Br 1121/22 and 31). All ANDEEP collaborators are thanked for collaboration. This is ANDEEP publication # 201.

Demersal fish

Katja Mintenbeck

Alfred Wegener Institute, Helmholtz Centre for Polar and Marine Research, 27570 Bremerhaven, Germany; katja.mintenbeck@awi.de

"Editor Note: This chapter has to be developed".

3.2.4 Birds

Seabirds

Jan van Franeker¹ and Philip N. Trathan²

- ¹ Institute for Marine Resources and Ecosystem Studies (IMARES), PO BOX 167, 1790 AD Den Burg (Texel), The Netherlands; jan.vanfraneker@wur.nl
- ² British Antarctic Survey, High Cross, Madingley Road, Cambridge, CB3 0ET, United Kingdom; pnt@bas.ac.uk

Any assessment of the spatial patterns and seasonal abundances of flying seabirds within the Weddell Sea MPA (WSMPA) planning area present a number of challenges. Large breeding populations do exist within the area, but details concerning distribution and abundance are generally not very well known. Birds breeding at the colonies on the continent, in the south of the Weddell Sea, are thought to be critically dependent upon the marine sector considered here. Other seabirds from populations breeding along the northern boundary of the planning area (i.e. near the tip of Antarctic Peninsula, at the South Shetland Islands, South Orkney Islands, South Sandwich Islands, South Georgia and Bouvet Island) also make seasonal use of the area. Some seabird species also migrate long distances to visit the Weddell Sea, as shown in the extreme example of the Arctic Tern, which annually migrates from the high Arctic to the marginal sea ice zones of the Antarctic, including those in the Weddell Sea. However, for most species, quantitative information is sparse.

Continental breeders, obligate users of the WSMPA planning area

Perhaps less well known than the penguins, but at least as spectacular in their extreme adaptation to harsh Antarctic environments, are several species of 'tube-nosed' seabirds, the petrels or Procellariiformes. Three species of petrel breed on mountain peaks that protrude through the Antarctic icecap like isolated islands. These 'nunataks' may be situated hundreds of kilometres distance from the nearest open water, even in the middle of summer, requiring breeders to regularly commute over very long distances to forage for and provide food for their chicks. Although all three species might be considered colonial breeders, only one, the Antarctic Petrel, breeds in dense groups. However, even for this species, estimates of colony sizes are sparse, and there are probably other colonies that remain undetected on other nunataks. Antarctic Petrels breed in the open, but other species such as Snow Petrels and Wilson's Storm Petrels, nest between boulders or in rock crevices and are thus even more difficult to assess. However, one thing is certain these birds depend totally on the marine environment nearest to their breeding locations.

Antarctic Petrel - Thalassoica antarctica

Over 300,000 pairs of Antarctic Petrels are known to breed on nunataks close to the coastline of the Weddell Sea planning area (Table 3-1) (Van Franeker et al. 1999). Almost all breed in a relatively small sector of Dronning Maud Land in and near the Mühlig Hofmann Mountains at 72°S and between 2°E and 6°E (see Fig. 3-12); there are also smaller breeding aggregations far south in Coats Land at 80°S 30°W. These two sectors hold more than half of the world population of this species, estimated to be about 500,000 breeding pairs (Table 3-1). However, as many colonies are still poorly known and some almost certainly remain undetected, the true population size is uncertain. Based on existing data, the world population, including immatures and non-breeders is probably between 10 and 20 million individuals (Van Franeker et al. 1999). New work utilising satellite remote sensing may facilitate

improved population estimates in the future, but this work is only just becoming possible (Fretwell et al. 2014). Detailed counts at sea indicate that up to 5 million Antarctic petrels may aggregate in the marginal sea ice zone of the Weddell Sea in spring in an area close to the Greenwich Meridian (Van Francker 1996). These birds probably feed here in preparation for their first visits to the nesting areas in early October. At this time of year, these trips may represent almost 2000 km of flying, over sea ice and ice cap. During the breeding season, between October and February, birds regularly commute to the Weddell Sea planning area, on which they completely depend for food.

Snow Petrel – Pagodroma nivea

Snow Petrels, like the Antarctic Petrel, breed in nunatak areas as far south as 80°S (Fig. 3-12); however, they also breed on some of the Sub-Antarctic islands. Snow Petrel breeding numbers are hard to assess, as most breed hidden between rocks. As a consequence, there is considerable discrepancy between the counts of breeding pairs and the probable true numbers of birds in the population. Existing counts total to just over 63,000 breeding pairs around all of the Antarctic (Table 3-1); nearly half of this figure breed south of, and thus are users of, the Weddell Sea MPA planning area (Croxall et al. 1995). Based on other evidence, including counts at sea, the population is estimated to be at least 4 million individuals (Croxall et al. 1995, Croxall et al. 2012). In the Weddell Sea they are widely distributed within the dense pack ice zones all year.

Wilson's Storm Petrel – Oceanites oceanicus

Possibly the most abundant, but certainly the most enigmatic of the three petrel species breeding along the continental margin of the WSMPA planning area, is Wilson's Storm Petrel. Though similar in size to a swallow, this tiny bird can exist and breed in the high latitude Antarctic. They breed inconspicuously deep down in rock crevices and between boulders; though population estimates are probably underestimates, the species is undoubtedly abundant, with a global estimate of over 13 million breeding pairs (Croxall et al. 2012). No population estimates are currently available for the nunataks and mountain ranges south of the Weddell Sea planning area. Wilson's Storm Petrel also breed, albeit in smaller numbers, on Sub-Antarctic islands, with estimates of 1,000,000 pairs at the South Shetland Islands, 100,000-1,000,000 pairs on the South Sandwich Islands, 100,000 pairs on the South Orkney Islands, and 1,000,000-10,000,000 pairs on Antarctic Peninsula (Del Hoyo et al. 2014). In winter, the species disperses over a very wide area, even into the northern hemisphere.

South Polar Skua - Catharacta maccormicki

The South Polar Skua also breeds south of the Weddell Sea planning area. During the penguin and petrel breeding season the species predates eggs and chicks, but also adults of some species. Virtually all petrel colonies, even those in the distant nunatak areas, have breeding pairs of skuas closely associated, but there are no details for local populations. The overall Antarctic population has been estimated at 7,550 breeding pairs (Croxall et al. 2012).

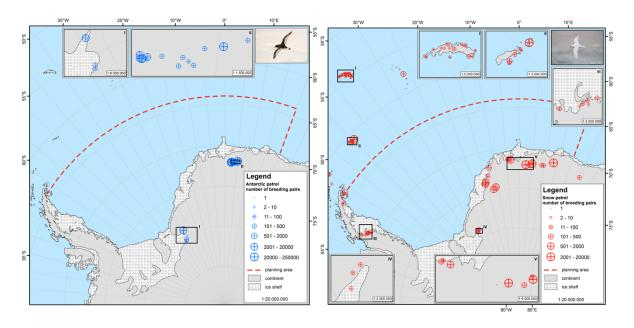


Figure 3-12 Spatial distribution patterns of breeding pairs of Antarctic petrel (left; van Franeker et al. 1999) and Snow petrel (right; Croxall et al. 1995). Snow Petrels have breeding locations also to the north of the planning area, e.g. on South Orkneys and South Sandwich Islands, but birds from these locations are not obligatory users of the planning area. Size of breeding population was set to one in case of missing abundance data. Red dashed box: Planning area for the evaluation of a Weddell Sea MPA. Boundaries of the planning area do not resemble the boundaries of any proposed Weddell Sea MPA.

Flying seabirds breeding on nearby Sub-Antarctic islands and the Antarctic Peninsula

In summer and autumn seabirds breeding to the west (Antarctic Peninsula and South Shetland Islands) and north of the Weddell Sea planning area (South Orkney and South Sandwich Islands, South Georgia and Bouvetoya) may utilize the marine sector south of 64°S. Few quantitative observations have been carried out in the western part of the region to the south of the main colonies, but some data are available to the east. Nevertheless, spatial quantitative mapping within the planning area will be difficult for these species. Table 3-1 contains information for species from more distant areas utilizing the planning area (Croxall et. al 2012, Del Hoyo et al. 2014). Species with substantial breeding populations that utilize the planning area are: Southern Fulmar (Fulmarus glacialoides; Creuwels et al. 2007), Cape Petrel (Daption capense), Southern Giant Petrel (Macronectes giganteus; Patterson et al. 2008), Antarctic Prion (Pachyptila desolata), and Black-bellied Stormpetrel Fregetta tropica. Furthermore, distant species include Blue Petrel (Halobaena caerulea), Kerguelen Petrel (Pterodroma brevirostris) and Arctic Tern (Sterna paradisaea).

Food

Many of the flying seabirds feed on krill. However, during the breeding season Antarctic Petrels, Snow Petrels and Southern Fulmars have a diet that contains a high proportions of fish, including Antarctic Silverfish (*Pleuragramma antarctica*) and lantern fish (Myctophid species, in particular *Electrona antarctica*) (e.g. Ainley et al. 1992, Lorentsen et al. 1998, Van Franeker et al. 2001). Non-breeding individuals often have a more diverse diet including fish, squid and gelatinous prey. Many of the fish species consumed have diets that include different life-stages of Antarctic krill.

Table 3-1 Flying seabird species that strongly or partially depend on the Weddell Sea MPA (WSMPA) planning area.

	Breeding population at southern rim of WSMPA planning area	Breeding population close north of WSMPA planning area (a)	Global Population estimated number of breeding pairs (b, c)
Substantial part of global pop	ulation directly depending o	on planning area	
Antarctic Petrel	310,016	0	491,082
Snow Petrel	28,525	21,378	65,462
Wilsons Storm Petrel	breed	2,700,000	13,200,000
South Polar Skua	breed	20	7,550
Substantial part of global pop	ulation breeding close north	of planning area	
Southern Fulmar	0	286,685	396,386
Cape Petrel	0	155,300	481,800
S. Giant Petrel	0	15,159	30,575
Antarctic Prion	0	22,100,000	25,100,000
Black-bellied Storm Petrel	0	39,600	150,000
Blue Petrel	0	70,000	2,170,000
Kerguelen Petrel	0	0	1,000,000
Arctic Tern	0	0	500,000

⁽a) Estimates include: South Shetland Islands, South Orkney Islands, South Sandwich Islands, Bouvet Island and South Georgia.

Note: The number of individuals is much higher than twice the number of breeding pairs due to immatures and non-breeders.

Penguins

Philip N. Trathan

British Antarctic Survey, High Cross, Madingley Road, Cambridge, CB3 0ET, United Kingdom; pnt@bas.ac.uk

Two penguin species utilize the Weddell Sea Planning Region; these are the emperor penguin and the Adélie penguin. Emperor penguins potentially spend much of their year within the Weddell Sea, feeding, breeding and moulting there, however they may also undertake extended migrations after breeding is complete, including into areas beyond the Weddell Sea. Adélies occupy breeding colonies along the northern boundary of the Weddell Sea and relatively few actually breed within the Weddell Sea itself. During winter, Adélies from breeding sites outside the Weddell may be found actually within the Weddell, either where they moult on stable pack, or when they are foraging within the pack ice zone. No scientific studies have been undertaken on either penguin species at any of their breeding locations within the Weddell Sea. Therefore, better understanding of both species within the Weddell Sea is a priority, especially as the Weddell may become important as a refuge for pagophillic (ice loving) species such as these penguins, especially as the consequences of regional climate

⁽b) Global estimates derived from colony figures in species reviews or from Croxall et al. (2012) or Del Hoyo et al. (2014).

⁽c) All listed species have an IUCN Red List Status of 'Least Concern' (IUCN 2014).

change become more apparent over the course of this century. Some of the key ecological interactions that require focussed study will be with their prey, especially with Antarctic krill and Antarctic silverfish.

Emperor penguins – Aptenodyptes forsterii

Emperor penguins breed in coastal locations around the Antarctic with most colonies found on stable fixed or 'fast' ice; currently 54 colonies are known to exist. Three small colonies (now just two with the loss of the Dion colony at Emperor Island, Dion Island, Marguerite Bay) occur on land (Trathan et al. 2011). Recently, four colonies have also been recorded as existing on ice-shelves, including the colony on the Jason Peninsula in the Weddell Sea (Fretwell et al. 2014). The global population of emperor penguins has been estimated to be ~238,000 breeding pairs (Fretwell et al. 2012), of which 15 colonies with more than ~78,000 pairs (~33%) breed in the Weddell Sea Planning Region (Fig. 3-13). Emperor penguins have been classified by the IUCN to have a threat status of 'Near Threatened'.

All colonies show a similar breeding schedule regardless of their colony location. Birds gather in autumn, with the development of stable fast ice, usually from April onwards. Courtship, egg laying and incubation take place as winter proceeds, while hatching, brooding and crèche formation occur as spring and early summer approach. Chicks are tended by both parents until fledging occurs in mid-summer, usually during November or December coincident with the breakup of the stable fast ice into 'pack' (i.e. ice floes that drift with the winds and currents); however, chicks may still be fed while taking refuge on drifting ice floes. Adults moult in late summer, during February, again usually on fast ice or on consolidated pack. Thus, emperor penguins depend upon stable fast ice for approximately eight months of the year, so late fast ice formation in winter and/or early breakup in spring can strongly reduce the chances of successful breeding at any given colony location (see Trathan et al. 2011).

Recently, changes in sea ice duration and distribution, associated with climate change, have been reported as important factors affecting emperor penguin population processes, with the main drivers of change thought to be reductions in sea ice (Jenouvrier et al. 2014). Emperors forage in polynyas, tide cracks and leads and within the pack ice so other consequences of climate change might also be important, particularly those that alter relationships within the sea ice community, including with their prey which in most locations are principally Antarctic silverfish (*Pleuragramma antarctica*) and Antarctic krill (*Euphausia superba*) (Trathan et al. 2011).

Emperor penguin diet comprises fish (mostly nototheniids, particularly Antarctic silverfish), crustaceans (mostly Antarctic krill) and squid (most commonly *Psychroteuthis glacialis*). The different proportions vary between studies due to season and location: crustaceans tend to dominate in winter at sites close to the continental shelf edge, whereas fish and squid dominate in summer in colonies adjacent to more extensive shelf areas (Ratcliffe & Trathan 2011).

Foraging movements and habitat vary according to season. After laying in the early austral winter, females walk tens of kilometres across fast ice to forage in pack ice or polynyas over shelf areas, usually within 150 km of the colony, in trips lasting c. 76 days. Meanwhile males remain on fast ice to incubate their eggs. Upon hatching in the austral spring, males and females both forage for their chick in trips of shorter duration (2–25 days) in similar areas and

habitats. After completion of breeding, adults undertake long pre-moult foraging movements, often into deep water north of the ice edge, to gain mass before the moult. Moulting occurs in sea areas that support stable areas of fast ice throughout the summer, often far from the colony. Juveniles travel further north, even to the Antarctic Polar Front (APF) for the remainder of the austral summer. With the onset of the austral winter, adults return to the breeding colonies, while juveniles return to the marginal ice and pack ice zones.

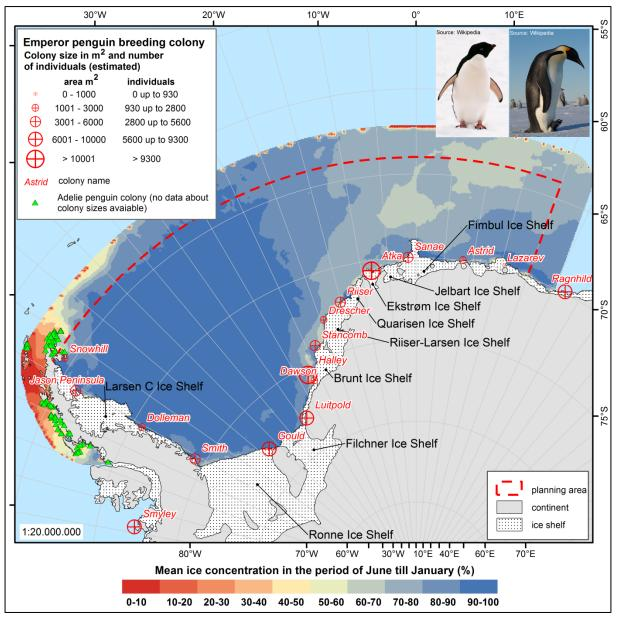


Figure 3-13 Mean sea ice concentration calculated for the breeding period of emperor penguin (Jun-Jan) based on daily data (2002-2011). Data availability: Institute of Environmental Physics, University of Bremen (Kaleschke et al. 2001, Spreen et al. 2008). Spatial distribution patterns of Adélie penguin colonies (green triangles; unpublished data held by H. Lynch, Stony Brook University, USA) and emperor penguin population estimates (cross hairs; Fretwell et al. 2012, 2014). Red dashed box: Planning area for the evaluation of a Weddell Sea MPA. Boundaries of the planning area do not resemble the boundaries of any proposed Weddell Sea MPA.

Adélie penguins – Pygoscelis adeliae

Adélie penguins have a circumpolar distribution, with major breeding aggregations occurring on ice-free land adjacent to the Ross Sea, along the coast of the Antarctic continent, on the west coast of the Antarctic Peninsula, and at the peri-insular islands of the Scotia Arc. The most southerly breeding colonies occur in the Ross Sea at Cape Royds (77° S) whilst the most northerly is at Bouvetøya (54° S) (Trathan & Ballard 2013). Outside the breeding season the distribution is less well documented, but is mainly pelagic, and restricted to areas of seasonal pack ice (Ballard et al. 2010; Dunn et al. 2011).

The global population of Adélie penguins has been estimated to be ~3,790,000 breeding pairs (Lynch & La Rue 2014), of which only a relatively small percentage (approx. 35,098 breeding pairs) actually breeding in the Weddell Sea Planning Region (Fig. 3-13). However, almost ~25% of the global population breeds in areas adjacent to the Weddell Sea with ~57,000 (~1.5%) breeding at the South Sandwich Islands, ~190,000 (~ 5%) at the South Orkney Islands and ~805,000 (~18%) along the Antarctic Peninsula of which most (~641,000; 17%) are on the east side of the Peninsula immediately bordering the northern Weddell Sea. Adélie penguins have been classified by the IUCN to have a threat status of 'Near Threatened'.

The breeding schedule is similar across the species range, but the onset of breeding varies with latitude, being later at higher latitude sites (Trathan & Ballard 2013). Birds begin to gather in spring, as ice-free land starts to appear. At the South Orkneys, this is usually from late-September onwards. Courtship, egg laying and incubation take place as spring proceeds, while hatching, brooding and crèche formation occur as summer continues. Chicks are tended by both parents until fledging occurs in late-summer, usually during January or February. Adults moult in late summer, during February, usually on fast ice or on consolidated pack. Birds tracked from the South Orkney Islands (Dunn et al. 2011) leave their colonies and head south, spending time recovering body condition in the South Orkney Island southern shelf Marine Protected Area before moulting on consolidated pack. The moulting areas are on the northern boundary of the Weddell Sea Planning Region and appear annually consistent (BAS unpublished data).

Recently, changes in sea ice duration and distribution, associated with climate change, have been reported as important factors affecting Adélie population processes, with the main drivers of change thought to be reductions in sea ice (Fraser et al. 1992), especially in winter (Trathan et al. 1996), and linked with prey availability (Forcada et al. 2006; Forcada & Trathan 2009).

No studies on Adélie penguin population processes, diet, or foraging behaviour have been undertaken within the Weddell Sea Planning Region. Thus it is not known how far Adélie penguins range from their breeding colonies into the Weddell Sea, though based on telemetry studies elsewhere, it is highly likely that they range widely, depending upon the time of the year. The breeding colonies at the northern tip of the Peninsula may well utilize the Weddell Sea Planning Region during summer, and it is clear that penguins from the South Orkney Islands use the Weddell Sea in winter (Dunn et al. 2011; BAS unpublished data).

Elsewhere, diet is dominated by euphausiid crustaceans and fish, with squid and amphipods also occasionally important (Ratcliffe & Trathan 2012). The local habitat also influences diet:

in general, birds foraging over the continental shelf feed mostly on crystal krill (*Euphausia crystallorophias*) and fish, especially Antarctic silverfish, while those feeding over the shelf slope or in oceanic waters feed on Antarctic krill. The relative contribution of fish in the diet varies among years and seasonally. A single study of winter diet suggests squid may become more important at that time, though krill and fish dominate (Ainley et al. 1992).

Foraging is mainly confined to the seasonal pack ice, and variations in the distribution of ice cause marked temporal and spatial variation in foraging distribution, migration routes and wintering areas (Ratcliffe & Trathan 2012). Foraging ranges during incubation are generally large (often >100 km), and where necessary, birds commute by walking over fast ice. Fast ice break out in summer often results in birds foraging in pack ice or open water nearer to the colony (often <100 km), although at some colonies ice persists throughout the breeding season forcing birds to forage in tide cracks very close to the colony (<20 km).

3.2.5 Marine Mammals

Pinnipeds

Horst Bornemann¹, Elke Burkhardt¹, Ilse C. van Opzeeland¹ and Marthán N. Bester²

¹Alfred Wegener Institute, Helmholtz Centre for Polar and Marine Research, 27568 Bremerhaven, Germany horst.bornemann@awi.de; elke.burkhardt@awi.de; ilse.van.opzeeland@awi.de

²Mammal Research Institute. Department of Zoology and Entomology, University of Pretoria, South Africa

Six species of seals are considered as "true Antarctic species" according to Boyd (2002), i.e., "species whose populations rely on the Southern Ocean as a habitat, i.e., critical to a part of their life history, either through the provision of habitat for breeding or through the provision of the major source of food". These include one species from the family Otariidae (Antarctic fur seal), and five species from the family Phocidae (Weddell seal, Ross seal, crabeater seal, leopard seal, southern elephant seal), all of which belong to a single subfamily, the Monachinae (Boyd 2002; Berta & Churchill 2012). All six species have been recorded within the Weddell Sea MPA planning area (Ropert-Coudert et al. 2014). Timing of their presence in the Weddell Sea depends on species specific life histories and association with sea ice, and hence differs between the ice breeding (Weddell seal, Ross seal, crabeater seal, leopard seal), and the land breeding species (Antarctic fur seal, southern elephant seal).

The population of Antarctic fur seals at South Georgia contains more than 70% of the breeding stock. Numerous smaller populations exist on islands off the Antarctic Peninsula (South Shetlands, South Orkneys) and further afield at the South Sandwich Islands. Adult males and females also frequent the northern fringes of pack-ice (Ropert-Coudert et al. 2014). Foraging dives concentrate on the upper water column with overall mean dive depth and dive duration of around 30 m and 90 sec, respectively (Boveng et al. 1996). Maximum dive depths range between 70 and 170 m with a preference for shallower dives during night, likely as a response to the vertical migration of krill (Croxall et al. 1985), the main prey. Depending on the island locality around the fringes of the Weddell Sea, dietary preference for krill is followed by fish (lanternfish and Antarctic silverfish), penguins and cephalopods (Casaux et al. 2003).

Weddell seals breed on fast ice along the coast of the Weddell Sea. Their foraging dives can reach depths in excess of 900 m (Årthun et al. 2012; Årthun et al. 2013) and dive durations (studied at other locations) can exceed 80 min, albeit dive durations of around 20 min correspond with the individual's aerobic dive limit. (cf. Kooyman 1966; Schreer & Kovacs 1997). Their preferred foraging depths correspond with the respective environmental features on site. Weddell seals at Drescher Inlet (Riiser-Larsen Ice Shelf) show a tidal activity pattern (Bornemann et al. 1998) and a bimodal dive depth distribution with one mode at 130 to 160 m as a result of foraging excursions under the shelf ice and another one at 340 to 450 m representing foraging at the sea floor, respectively (Plötz et al. 2001; Watanabe et al. 2006). Foraging dives of seals at the Eckström Ice Shelf are mainly shallower to around 50 m within Atka Bay and deeper to the seafloor inside and outside Atka Bay (Naito et al. 2010; McIntyre et al. 2013). Weddell seals dive even deeper around the Filchner Trough (Filchner Ice Shelf) as a reflection of the seabed topography (Nicholls et al. 2008). Dietary studies on Weddell seals in the eastern and southern Weddell Sea highlight the importance of Pleuragramma antarctica as a pelagic food resource over a broad variety of demersal and benthic fish species, cephalopods, and to a small extent, crustaceans (Plötz 1986, Plötz et al. 1991, Plötz et al. 2001, Watanabe et al. 2006).

Among the Antarctic pinnipeds, the Ross seal is the least known (Southwell 2005a; Bester and Hofmeyr 2007). Its circumpolar population status remains enigmatic (Southwell et al. 2008; Bengtson et al. 2011), while their ranging and diving behaviour is poorly known (Southwell et al. 2012). The diving behaviour of only a few animals was investigated in the Weddell Sea off Queen Maud Land (Blix & Nordøy 2007). Ross seals breed on pack ice, and they are more pelagic rather than ice-loving (Nordøy & Blix 2001) outside of the breeding and moulting seasons, and described as commuters (Kooyman & Kooyman 2009). Most of the dives in deep water reach depths between 100 and 300 m and take 10 - 15 min. The deepest dive recorded is 792 m, while some dives were very shallow during the time the seals spent in pack ice (Bengtson & Stewart 1997; Southwell 2005b; Blix & Nordøy 2007). Apart from the description of a few stomach contents and scats (Øritsland 1977; Skinner & Klages 1994), stable isotope analyses (Rau et al. 1992) and inferences from diving patterns (Bengtson & Stewart 1997; Blix & Nordøy 2007) and some haul-out data (Southwell 2003), the diet and foraging behaviour of the Ross seal still remains largely unknown. The evidence is consistent with feeding primarily on squid, then fish (Pleuragramma antarctica, myctophid fish), and to some extent krill (Blix & Nordøy 2007) and benthic invertebrates (Øritsland 1977). Despite the low detection probability of pack ice seals (Southwell et al. 2007), Ross seals are predictably found in relatively high numbers in the eastern Weddell Sea, off Princess Martha Coast (Bester & Odendaal 2000; Bester et al. 2002), where their density increases progressively from west to east (Condy 1977; Bester et al. 2002).

Despite the high abundance of crabeater seals in the Weddell Sea, where approximately 50 % of the circum-Antarctic population is found (*cf.* Bester & Odendaal 2000; Southwell et al. 2012), studies on their foraging behaviour in the Weddell Sea are scare. Just a few animals have been instrumented at the marginal sea ice zone south of the South Orkneys (Bengtson & Stewart 1992) and off Queen Maud Land for foraging studies (Nordøy et al. 1995; Bornemann & Plötz 1999). Crabeater seals breed on pack ice, and tend to be associated with medium to high sea ice concentrations throughout the year. They move extensively within the Antarctic sea ice zone, and individuals may have a potential range extending throughout the

entire area of the Antarctic pack ice (Boyd 2002). Foraging dives of crabeater seals concentrate on depths shallower than 50 m, but may extend to depths beyond 500 m exceptionally. The average dive lasts around 5 min and the longest dives recorded were up to 11 min (Bengtson & Stewart 1992; Nordøy et al. 1995). Crabeater seals are believed to feed almost exclusively on Antarctic krill, but evidently eat fish and cephalopods when krill is not available, although geographic or temporal variability in their diet is data deficient (Southwell et al. 2012).

Information on leopard seal foraging behaviour within the Weddell Sea is restricted to two adult females (Nordøy & Blix 2009). These individuals remained mainly within the pack ice for some time before moving to the north with the advancing winter sea ice edge. They performed mostly short (<5 min) dives to depths of 10 - 50 m and only occasionally dived deeper than 200 m, with the deepest dive recorded being 304 m. Short duration dives of less than 5 min dominated and contributed 70 - 90% of all dives. A significant proportion of dives (5 - 25% on a monthly basis) were of 5 - 10 min duration, and only one dive was longer than 15 min (Nordøy & Blix 2009). Their diving behaviour and foraging movements suggest that they feed on krill, penguins, juvenile crabeater seals and a variety of fish (Nordøy & Blix 2009). Data from scat analyses at Danco Coast (western Antarctic Peninsula) confirm a strong reliance on krill (Casaux et al. 2009; Casaux et al. 2011).

Southern elephant seal foraging movements are more closely related to sea ice than previously assumed (Bornemann et al. 2000), despite their occasional occurrence in the Weddell Sea pack ice (Cline et al. 1970; Kohnen 1982; Jonker & Bester 1998; Bester & Odendaal 2000). The tendency of southern elephant seals to forage on the Antarctic continental shelf within the Weddell Sea pack ice was illustrated for seals from King George Island (Tosh et al 2009), Marion Island (McInytre et al. 2010), and Bouvetøya (Biuw et al. 2010). Their foraging behaviour varies in the context of the physical environment (e.g. Tosh et al. 2009; Biuw et al. 2010); i.e. deepest dives of seals satellite tracked from King George Island to the Filchner Trough (Filchner Ice Shelf) reflect sea-floor depths between 1,000 and 1,700 m taking up to >40 min (James et al. 2012), though modal depths range between 300 and 700 m (McIntyre et al. 2010 for animals from Marion Island) with mean durations of 30 min. Southern elephant seal foraging behaviour in the Weddell Sea is assumed to be linked to the Antarctic silverfish P. antarctica (Tosh et al. 2009; Biuw et al. 2010). This dominant pelagic fish species forms an important part of the pelagic fish diet of southern elephant seals from King George Island (Daneri & Carlini 2002) and its distribution appears to affect the movement patterns of female elephant seals from King George Island as well (Bornemann et al. 2000). Moreover, the individuals instrumented at Bouvetøya dived to depths of 400 - 500 m on the continental shelf of Dronning Maud Land and are assumed to feed on P. antarctica but also on myctophid fish (especially *Electrona antarcticus*), glacier squid (*Psychroteuthis* glacialis), various mesopelagic fishes, and Antarctic toothfish Dissostichus mawsoni (Biuw et al. 2010).

All Antarctic ice seals (Weddell, Ross, crabeater, leopard) give birth between September and December, and lactation lasts three to eight weeks. Weaning is more or less abrupt, and mating takes place immediately at around weaning. The land breeding seal species give birth between September and November. Southern elephant seals mate just before weaning their pups after a three week lactation period, whereas Antarctic fur seals mate seven to ten days after giving birth and pups are weaned at about 4 months of age. Life history parameters and

acoustic ecology are provided in Van Opzeeland et al. (2010). Southwell et al. (2012) prepared an in depth compilation of all data related to abundance, trends in abundance, habitat utilisation and diet of Antarctic ice seals. As they are among the dominant top predators in Southern Ocean ecosystems, fluctuations in population sizes, growth patterns, life histories, and behaviour constitute a potential source of information on environmental variability integrated over a wide range of spatial and temporal scales (Van Francker 1992; Bengtson et al. 2011). Furthermore, it is widely anticipated that natural and anthropogenic impacts on marine mammals (Bester 2014) will be mediated primarily via changes in prey distribution and abundance (Simmonds & Isaac 2007; Siniff et al. 2008; Forcada et al. 2012; Kovacs et al. 2012), which has management implications (Trathan & Agnew 2010). Additionally, environmental changes linked to increased water (and air) temperature and to ocean acidification may alter the forage base of marine mammals, ranging from shifts in density and distribution to a potential loss of favoured prey species (Kovacs & Lydersen 2008). Therefore, continued studies of Antarctic ice seals within the Weddell Sea are required, particularly in order to better identify their preferred habitats (cf. Raymond et al. 2014).

Whales

Elke Burkhardt¹, Ilse C. van Opzeeland¹, Karolin Thomisch¹ and Annette Bombosch¹

¹Alfred Wegener Institute, Helmholtz Centre for Polar and Marine Research, 27568 Bremerhaven, Germany elke.burkhardt@awi.de; ilse.van.opzeeland@awi.de; karolin.thomisch@awi.de; annette.bombosch@gmail.com

14 species of whales are considered as "true Antarctic species" (Table 3-2), i.e., ,.... species whose populations rely on the Southern Ocean as a habitat, i.e., critical to a part of their life history, either through the provision of habitat for breeding or through the provision of the major source of food" (Boyd 2002). Given their large size and their intensive feeding in the Southern Ocean, most Antarctic cetacean species remove substantial amounts of biomass from the ecosystem (e.g. Laws 1977). The ecological role of cetaceans within Antarctic waters, however, is not limited to their influence as predators. Cetaceans interact with the Southern Ocean ecosystem in several ways and play important roles, e.g. in nutrient recycling and in controlling the structure of the living community (e.g. Bowen 1997, Katona & Whitehead 1988).

Most cetacean sighting data – the fundamental data source for population estimates - stem from large survey programs; the International Decade for Cetacean Research (IDCR), Southern Ocean Whale and Ecosystem Research (SOWER), CCAMLR 2000 Survey, Southern Ocean Global Ocean Ecosystems Dynamics (SO-GLOBEC), with additions from smaller survey programs (e.g. Southern Ocean Cetacean Ecosystem Program SOCEP, Baseline Research on Oceanography, Krill and Environment BROKE). Our knowledge about the functional role and the spatial patterns of cetacean activities in the Southern Ocean ecosystem is still sparse. The animal's high mobility, their often elusive behaviour, the vastness of the Southern Ocean and the limited access to sea ice covered areas all collude to hamper visual surveys, the backbone of information gathering.

Table 3-2 Taxonomic classification of true Antarctic cetaceans (based on Brownell Jr. (1974), Boyd (2002) and Pitman & Ensor (2003).

	Order Cetacea			
Suborder Mysticeti				
Family	Species (incl. subspecies)	Common name		
	Megaptera novaeangliae	Humpback whale		
Balaenopteridae	Balaenoptera physalus	Fin whale		
	Balaenoptera musculus intermedia	Antarctic blue whale		
	Balaenoptera musculus brevicauda	Pygmy blue whale		
	Balaenoptera bonaerensis	Antarctic minke whale		
	Balaenoptera acutorostrata ssp.	Dwarf minke whale		
	Balaenoptera borealis	Sei whale		
Balaenidae	Eubalaena australis	Southern right whale		
	Suborder Odontoceti			
Physeteridae	Physeter macrocephalus*	Sperm whale		
	Orcinus orca	Killer whale (ecotype A,B,C)		
Delphinidae	Lagenorhynchus cruciger	Hourglass dolphin		
Deipniniaae	Globicephala melas	Long-finned pilot whale		
	Cephalorhynchus commersonii	Commerson's dolphin		
Ziphiidae	Berardius arnuxii	Arnoux's beaked whale		
	Hyperoodon planifrons	Southern bottlenose wha		
	Mesoplodon layardii	Strap-toothed whale		
Phocoenidae	Phocoena dioptrica	Spectacled porpoise		

^{*} Only males are assumed to enter Antarctic waters

The following chapters summarize our current knowledge on the "true Antarctic" cetaceans.

Baleen Whales

Antarctic blue whales (*Balaenoptera musculus intermedia*) are migratory with a circumpolar distribution. They spend the austral summer in their feeding grounds between the Antarctic Convergence and the pack ice zone, where they feed on their staple food krill. Density increases pole ward south of the Antarctic Convergence, with highest encounter rates observed between 66° and 70°S and in January (Kasamatsu et al. 1996). After February blue whales are thought to migrate to their winter breeding grounds north of 30°S (Stafford et al. 2004), but some animals may overwinter in Antarctic waters (Širović et al. 2004, 2006). Most recent population estimates range from 1700 (Branch et al. 2007b) to 2300 (IWC, http://iwc.int/estimate). Annual population growth rate is estimated at 7.3% (Branch et al. 2004) to 8.2% (IWC). Antarctic blue whale calls and choruses have been recorded regularly and year round at the PALAOA Recording Station at Neumayer Base (Van Opzeeland pers. com.). Antarctic blue whales are listed as *critically endangered* (IUCN Red List of Threatened Species. Version 2014.2). Observation maps (Ropert-Coudert et al. 2014) indicate this species' occurrence in the Weddell Sea MPA (WSMPA) planning area.

Pygmy blue whales (*B. m. brevicauda*) seem to occur in more northerly waters, while only about 1% of blue whales south of 60°S were identified as pygmy blue whales. (Branch et al. 2007a, b). Historic catches indicate that pygmy blue whales were caught quite frequently south of 60°S (Ropert-Coudert et al. 2014) also in the WSMPA planning area. In the Southern Ocean, pygmy blue whales feed on krill, *Euphausia valentini* in particular. No dedicated population estimates exist, but present data suggest that pygmy blue whales are not as depleted as Antarctic blue whales (Branch et al. 2007a, b). Pygmy blue whales are listed as *data deficient* (IUCN Red List of Threatened Species. Version 2014.2).

Fin whales (*Balaenoptera physalus*) spend the austral summer in Antarctic waters. They roam between 40°S-60°S in the Indian and Atlantic sector and between 50°-65°S in the South Pacific, but rarely close to the pack ice edge (Miyashita et al. 1995). Their breeding grounds are situated north of 40°S. Fin whales have been detected acoustically in the Antarctic Peninsula region between February and June/July (Thiele et al. 2001, Širović et al. 2004) and their calls have been recorded regularly at the PALAOA observatory near Neumayer Base (Van Opzeeland pers. comm.). Fin whales feed more diversely than blue whales, yet in Antarctic waters their predominant resource is Antarctic krill *Euphausia superba*, whereas in the sub-Antarctic *E. valentini* and *E. frigida* are more important. The population is estimated at about 4000-8000 individuals (Branch & Butterworth 2001). High densities of fin whales were observed between 0°E and 5°E south of Bouvet Island (Ensor et al. 2007), and northwest of Elephant Island (Burkhardt & Lanfredi 2012). Fin whales are listed as *endangered* (IUCN Red List of Threatened Species. Version 2014.2). The species occurs in the WSMPA planning area (Ropert-Coudert et al. 2014).

Sei whales (*Balaenoptera borealis*) migrate towards Antarctic waters in great numbers during austral summer, but not as far south as the other baleen whale species. They are found between the subtropical and the Antarctic Convergence mainly, in particular between 40° und 50°S (Leatherwood & Reeves 1983). South of 50°S they appear in specific areas only and they are hardly seen in the pack ice (e.g. Gill & Evans 2002, Gambell 1985). Survey data show highest encounter rates for the area 60-80°E and 50-54°S (Horwood 1987). South of

50°S, encounter rates for sei whales peak in February, later the whales migrate back to their winter breeding grounds north of 30°S. Sei whales preferably feed on copepods but also on krill, amphipods, pelagic decapods, cephalopods and even schooling fish (Ropert-Coudert et al. 2014). The population size is unknown (Leaper et al. 2008). Sei whales are listed as *endangered* (IUCN Red List of Threatened Species. Version 2014.2). The species is likely to occur in the WSMPA planning area.

The Antarctic minke whale (Balaenoptera bonaerensis) is the most abundant cetacean in Antarctic waters. They are observed within dense sea ice regularly (e.g., Williams et al. 2014, Gutt et al. 2011, Scheidat et al. 2011). During austral summer their distribution concentrates between 62°S and the pack ice (Gill & Evans 2002), with highest encounter rates in late January/early February south of 66°S between 66°E-80°E (Kasamatsu et al. 1996). There are no systematic surveys for the ice-covered regions of the Weddell Sea so far, but minke whale calls have been recorded regularly at the PALAOA observatory near Neumayer Base (Van Opzeeland pers. comm., Risch et al. 2014). During austral winter, most Antarctic minke whales leave for their breeding grounds (10°-30°S), but some have been reported to overwinter in Antarctic waters (Thiele & Gill, 1999). Minke whales in the Southern Ocean feed on the Antarctic krill Euphausia superba primarily but on smaller zooplankton, too (Ohsumi et al. 1970, Stewart & Leatherwood 1985). Abundance is estimated to 515.000 individuals (95% CI 360.000 - 730.000) by IWC but may be higher as surveys do not include ice-covered areas. Antarctic minke whales are listed as data deficient (IUCN Red List of Threatened Species. Version 2014.2). Observation maps (Ropert-Coudert et al. 2014) and habitat models (Bombosch et al. 2014, see Fig. 3-14) indicate that Minke whales occur in the WSMPA planning area. Highly favourable conditions for minke whales throughout the season are predicted for an area around 70°S and 40°W.

Dwarf minke whales (*Balaenoptera acutorostrata* ssp.) are encountered in higher latitudes occasionally (Ropert-Coudert et al. 2014). Usually they stay north of 60°S, but have been observed as far south as 65°S (Kato & Fujise 2000). Sightings include the South Shetland Islands, the Gerlache Strait, in the Bellingshausen Sea (during austral winter) and the Antarctic Peninsula region (Acevedo et al. 2011), and peak between December and March (Kato & Fujise 2000). Observation maps (Ropert-Coudert et al. 2014) indicate that this species may occur in the WSMPA planning area, but to a much lesser extent than Antarctic minke whales. Migration patterns of dwarf minke whales are unknown so far. In Antarctic waters they feed on myctophid fish and to some extend on euphausids (Kato & Fujise, 2000). Abundance estimates are not available. Dwarf minke whales are listed as *least concern* (IUCN Red List of Threatened Species. Version 2014.2).

The high latitude feeding area of Humpback whales (*Megaptera novaeangliae*) ranges from the Antarctic Convergence to the pack ice region. Higher densities are found in the southern Indian Ocean, around the Antarctic Peninsula and in the northern Ross Sea and highest encounter rates are reported for December to January (see Branch 2011). So far seven distinct feeding grounds corresponding to six breeding stocks are suggested (International Whaling Commission 2011). Humpback breeding stocks A, B and C are of relevance for the WSMPA planning area, since these individuals migrate between the Weddell Sea and their breeding grounds further north. Some individuals may stay in the Antarctic year-round, presumably to avoid the energetic demands of migration (Van Opzeeland et al. 2013). Humpback whales in the Southern Ocean feed on pelagic crustaceans, mainly krill *Euphausia superba* (Clapham

2002). The 1997/96 IWC population estimate is 42.000 for the Southern Ocean, with approximately 26.630 individuals allocated to breeding stocks A, B and C (Branch 2011). Humpback whales are listed as *least concern* (IUCN Red List of Threatened Species. Version 2014.2). Habitat suitability models indicate that favourable habitat conditions for humpback whales exist in open waters near Larsen C Ice Shelf and in the eastern part of the planning area throughout January and February (Fig. 3-14, Bombosch et al. 2014).

During austral summer, the southern right whale (*Eubalaena australis*) is found in higher latitudes, usually between 50-60 °S, while remaining north of the Antarctic Convergence and avoiding pack ice regions. Very few sightings are reported south of 60°S (Gill & Evans 2002, Ropert-Coudert et al. 2014). During austral winter, southern right whales are in their breeding areas, e.g., coasts off South Africa, Argentina/Brazil and Australia. In the Southern Ocean they feed on krill and on copepods (Tormosov et al. 1998). The 2009 IWC population estimate for the Southern Hemisphere quotes 12.000 individuals; the average annual increase is about 7% (International Whaling Commission 2001). The species is listed as *least concern* (IUCN Red List of Threatened Species. Version 2014.2).

Toothed Whales

The Sperm whale (*Physeter macrocephalus*) is an open ocean species, occurring in ice-free waters with depths >1000m. Information on the occurrence of sperm whales south of 60°S refer to maturing and mature males during austral summer. The Southern Ocean population has been divided into nine 'stocks' (Donovan 1991) and the southward extent of their occurrence corresponds with age and size of the males (Whitehead 2002). Highest densities were observed in the area bounded by 62-66°S, 90-12°E, and south of 66°S, 150-180°E (Kasamatsu & Joyce 1995). Peak encounter rates in Antarctic waters are reported for January-February (Kasamatsu & Joyce 1995). Sperm whales in the Antarctic feed on various squid species as well as on mesopleagic fish (Korabelnikov 1959). Current population estimates south of 60°S are about 10.000 individuals (Branch & Butterworth 2001, Van Waerebeek et al. 2004). Population size increases with rates <1% per year presumably (Whitehead 2002). Sperm whales are listed as *vulnerable* (IUCN Red List of Threatened Species. Version 2014.2). Occasional recordings of sperm whale vocalisations at the PALAOA observatory near Neumayer Base (Van Opzeeland pers. comm.) along with observation maps (Ropert-Coudert et al. 2014) indicate their occurrence in the WSMPA planning area.

In the Southern Ocean, killer whales (*Orcinus orca*) are found up to the pack ice edge (Mikhalev et al. 1981) and may extend well into ice-covered waters, even into dense pack ice and under fast ice (Ford 2002, Fischer & Hureau 1985). Pitman & Ensor (2003) describe three Antarctic ecotypes A, B, and C, differing in size, body pattern and prey preferences. The three forms occur throughout the Antarctic during summer, with concentrations in the Antarctic Peninsula Area (B), and in the East Antarctic Area (C), whereas ecotype A seems to be an open water species. Killer whale occurrence coincides with the northern fringe of the pack ice, peaking at 66°S over the period of November to February, and indicate an almost circumpolar distribution (Kasamatsu & Joyce 1995, Mikhalev et al. 1981). Most killer whales migrate into Antarctic waters in early January and leave in late February, but there is evidence for wintering in the pack ice of ecotype B and C individuals (Pitman & Ensor 2003). Breeding occurs in warmer waters (Fischer & Hureau 1985). Killer whales show a characteristic prey specialization dependent on the various ecotypes; Ecotype A is thought to hunt other cetaceans, mainly minke whales (Pitman & Ensor 2003). Ecotype B preys on a variety of

seals, minke whales, probably humpback whales and penguins (Ainley & Blight 2009, Pitman & Ensor 2003, Visser et al. 2008, Pitman & Durban 2010). Ecotype C feeds on fish mainly, e.g., Antarctic tooth fish (Thomas et al. 1981). The Killer whale population in waters south of 60°S is estimated at ±25.000 animals (Branch & Butterworth 2001), but many of the ice covered areas have not been surveyed properly. This species is listed as *data deficient* (IUCN Red List of Threatened Species. Version 2014.2). Occasional killer whale vocalisation recordings at the PALAOA observatory near Neumayer Base (Schall 2013) along with observation maps (Ropert-Coudert et al. 2014) indicate their occurrence in the WSMPA planning area.

The hourglass dolphin (*Lagenorhynchus cruciger*) is a predominantly oceanic species with a circumpolar distribution in Antarctic and sub-Antarctic regions (Fernández et al. 2003). Most sightings fall between 45° S and 65°S (Rice 1998). Their range extends south to the ice edge but apparently the species seems to keep some distance to the pack ice (Goodall 1997, 2002, Kasamatsu et al. 1988). Hourglass dolphins are spotted around the Antarctic Peninsula regularly in fairly shallow water, clustering along the 200m contour line. However, most sightings occurred in the Drake's Passage at 1200-1400 m water depth (Goodall 1997). Hourglass dolphins prey on squid, crustaceans and small fish (Goodall 1997, 2002). This species is listed as *least concern* (IUCN Red List of Threatened Species. Version 2014.2). Observation maps (Ropert-Coudert et al. 2014) indicate their occurrence in the WSMPA panning area.

The spectacled porpoise (*Phocoena dioptrica*) has a circumpolar distribution in cold and temperate waters of the Southern Hemisphere. Little is known about this species and few sightings at sea have been reported. It may feed on cuttlefish, fish and tunicates (Best & Folkens 2007). The southernmost sighting was recorded at 64°34'S (Sekiguchi et al. 2006). This species is listed as *data deficient* (IUCN Red List of Threatened Species. Version 2014.2). Observation maps (Ropert-Coudert et al. 2014) indicate that they do not occur in the WSMPA planning area.

Four species of beaked whales - the southern bottlenose whale, Arnoux's beaked whale, Layard's beaked whale and Gray's beaked whale - may occur in the WSMPA planning area. All four show a circumpolar distribution, but information on these species is scare, as species identification is rather difficult due to their long and deep dives, wariness of vessels, overall similarity and limited number of physical characteristics to enable differentiation. Therefore many sightings are basically reported as "beaked whales" (Kasamatsu et al. 2000).

The Southern bottlenose whale (*Hyperoodon planifrons*) is the most abundant beaked whale species in the Southern Ocean. It occurs between 30°S and the ice edge, with high encounter rates between 58°S and 62°S (Kasamatsu & Joyce 1995) and migrates northwards in late austral summer (Sekiguchi et al. 1993). Southern bottlenose whales prey on squid, which often occur in deeper water and hence favour water depths >1000m (Culik 2005, Van Waerebeek et al. 2004). Population size south of 60°S is estimated at 54.000-72.000 individuals (Branch & Butterworth 2001, Leaper et al. 2008). The species is listed as *least concern* (IUCN Red List of Threatened Species. Version 2014.2.). Observation maps in Ropert-Coudert et al. (2014) indicate the occurrence of this species in the WSMPA planning area.

Arnoux's Beaked whale (*Berardius arnuxii*) occurs from 30°S to the Antarctic continent, preferrably between 58°S and 62°S. Sightings have been associated with shallow regions, coastal waters, continental slopes or seamounts (Rogers & Brown 1999). Arnoux's beaked whales perform deep and prolonged dives (Hobson & Martin 1996) and most likely feed on squid (McCann 1975, Van Waerebeek et al. 2004). No abundance estimates are available. The species is listed as *data deficient* (IUCN Red List of Threatened Species. Version 2014.2.). Observation maps (Ropert-Coudert et al. 2014) indicate the occurrence of this species in the Weddell-Sea MPA planning area.

The strap toothed whale (*Mesoplodon layardii*) occurs between 30°S and the Antarctic Convergence (Mead 1989a, Carwardine 1996) presumably. Generally, they are rarely seen in the wild and little is known about their ecology. Probably they inhabit deep ocean waters or continental slopes and feed on squid, and a seasonal migration pattern is likely (Pitman 2002). This species is listed as *data deficient* (IUCN Red List of Threatened Species. Version 2014.2). Observation maps (Ropert-Coudert et al. 2014) indicate that this species may occur in the Weddell-Sea MPA planning area.

Gray's beaked whale (*Mesoplodon grayi*) occurs throughout cold and temperate waters of the Southern Hemisphere (MacLeod & Mitchell 2006, Mead 1989b), with sightings at sea recorded between 31°S and 65°S (Dalebout et al. 2004, Gambell et al. 1975). They usually inhabit deep waters or continental slopes (Pitman 2002) and prey on oceanic squid, particularly on *Taonius pavo* and *Histioteuthis* spp., and on mesopelagic fish (Pitman 2002). There are no population or abundance estimates. The species is listed as *data deficient* (IUCN Red List of Threatened Species. Version 2014.2.). Observation maps (Ropert-Coudert et al. 2014) indicate that this species may occur in the WSMPA planning area.

The long-finned pilot whale (*Globicephala meals edwardi*) is found throughout the Southern Hemisphere as far south as the Antarctic Convergence (Olson & Reilly 2002, Van Waerebeek et al. 2004) and more closely associated with the Polar Front than with the sea ice edge (Boyd 2002). South of the Antarctic Convergence, high encounter rates were observed at $90^{\circ}E - 100^{\circ}E$ and $160^{\circ}W$ to $170^{\circ}W$ during December to February (Kasamatsu & Joyce 1995). Long-finned pilot whales prey mainly on pelagic squid. Abundance is estimated at ± 200.000 individuals in summer south of the Antarctic Convergence (Best & Folkens 2007). This species is listed as *data deficient* (IUCN Red List of Threatened Species, Version 2014.2). Only occasional observations are recorded for the WSMPA planning area (Ropert-Coudert et al. 2014).

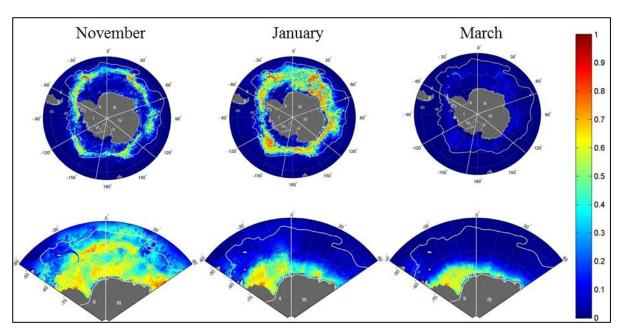


Figure 3-14 Maxent spatial prediction maps for humpback whales (upper row) and Antarctic minke whales from 60°W to 60°E (lower row) for the 15th of November, January and March 2006/2007. Habitat suitability is colour-coded with blue colours indicating less suitable to unsuitable habitat, greenish colours depicting 'typical' conditions for humpback whales and red colours indicating more suitable to highly suitable habitat conditions. The white line represents the Polar Front (Harris & Orsi 2001). Grey areas indicate land areas or regions for which values for one of the environmental variables are missing. The white lines extending from the South Pole indicate the 6 IWC management areas. Westerly and southerly coordinates are indicated as negative numbers (from Bombosch 2013).

3.3 Biogeography

Lucinda Douglass¹ & Daniel Beaver¹

3.4 Human activities

3.4.1 Historic activities

Reinhard Krause

Alfred Wegener Institute, Helmholtz Centre for Polar and Marine Research, 27568 Bremerhaven, Germany; reinhard.krause@awi.de

The first known activities in the South Atlantic region of the Weddell Sea go back to the British captain James Weddell (1787-1834)). In 1823 he successfully reached 75°15'S in a small sailing vessel, and, referring to his account, he was not hindered by ice. This voyage suggested the idea this sea would extend until the South Pole which consequently could be approached by ship – an idea that still had followers until the beginning of the 20th century. Weddell named his discovery the "Georg IV Sea". The name Weddell Sea was suggested by the German geographer K. Fricker in his book "Antarktis" published 1898. The Weddell Sea

¹ Centre for Conservation Geography, Sydney, Australia; lucinda.douglass@conservationgeography.org; daniel.beaver@conservationgeography.org

[&]quot;Editor Note: This chapter has to be developed".

was discussed as a possible objective for a first German Antarctic Expedition which eventually became true in 1901 under the command of Erich v. Drygalski (1865-1949): The expedition tried to advance south of Kerguelen, presuming that there would exist a passage to the Weddell Sea. This proved to be a fundamental error, as known today.

In 1903 the Scottish Antarctic Expedition led by the biologist William S. Bruce (1867-1921) reached Coat's Land. But only in 1911/12 the Second German Antarctic Expedition under Wilhelm Filchner (1877-1957) was able to prove the southern limits of the Weddell Sea. The construction of a sophisticated station building failed, as the construction area near the ice shelf edge broke off and started to drift away. Filchner's vessel overwintered in the central part of the Weddell Sea captured in densely packed sea ice. Observatory buildings as well as stables for horses and dogs were erected nearby. By tracking the ships drift they got a first hint on a large current system – the Weddell Gyre.

As Filchner before, the 1914/16 expedition under the command of Sir Ernest Shackleton (1874-1922) entered the Weddell Sea with a similar geographic task, namely the exploration of the region between Ross- and Weddell Sea. But Shackleton was not able to reach the Filchner Barrier, as the ice shelf was then called. His ship was crushed by the pack of the Weddell Sea. The interwar period was mainly marked by activities of huge European whaling fleets which also extended into the Weddell Sea. Only in 1947 the American Finn Ronne (1899-1980) managed to discover the southern limits of the Weddell Sea by an aircraft survey in full length. U.S. American activities after WW II resulted in a first comprehensive description of the whole Antarctic Continent, but it was not until 1949/52 that a Norwegian-British-Swedish scientific overwintering took place in the area of the present Neumayer Station. Some material left by these activities can still be found in the hinterland.

Extensive activities on the ice shelf border of the inner Weddell Sea took place in the 1950's associated with the British Commonwealth Transantarctic Expedition. Here Sir Vivian Fuchs (1908-1999) established the Shackleton Station (77°58'S, 37°12'), his basic camp. The remains of a pylon construction could be found in 1985 still. In subsequent years the British founded Halley Bay Station, which, several times renewed, is still occupied today. Remarkably, on their first voyage in 1955 with the polar icebreaker General San Martin (constructed in Bremerhaven), the Argentineans were able to reach the coast of the inner Weddell Sea. Here they built on solid ground Belgrano Station, replaced by Belgrano II in 1979.

Especially in the 1970's the Weddell Sea area became a target for Soviet scientific activities. Extended aerial surveys were performed in which also GDR scientists took part actively. As late as in 1985, Drushnaya Station in Gould Bay area was still in use.

See e.g. Headland (2009) and Krause (2012) for further details.

3.4.2 Modern-day activities (after 1980)

Scientific Research

Stefan Hain

Alfred Wegener Institute, Helmholtz Centre for Polar and Marine Research, 27570 Bremerhaven, Germany; stefan.hain@awi.de

The difficult and treacherous sea ice conditions in the Weddell Sea were the main reason, why the scientific study of this part of the Southern Ocean was limited for decades to individual and opportunistic expeditions. This situation changed with the engagement of the Federal Republic of Germany in modern Antarctic research. In 1980, the Alfred Wegener Institute for Polar and Marine Research (AWI) was established. One year later, the overwintering Antarctic research station *Georg von Neumayer* on the Ekström shelf ice in the north east corner of the Weddell Sea was inaugurated and (West) Germany became a consultative member of the Antarctic Treaty. However, the real breakthrough for marine scientific research in the Weddell Sea was the commission of the research vessel and ice breaker *Polarstern* in 1982 (Fig. 3-15). Since then, *Polarstern* has supplied the *Neumayer* station in nearly every Antarctic summer season and carried out research cruises in the Weddell Sea. The particular environmental winter conditions in the Weddell Sea were studied in 1992, 2006 and 2013. Over the last 30 years, the *Polarstern* research cruises in the Weddell Sea visited around 12.000 locations/stations, resulting in over 6000 data sets. These cover a wide

variety of environmental and ecological parameters, including those compiled and analysed in this scientific background document.

Figure 3-15 German research vessel and icebreaker *Polarstern*.



Sice her launch in December 1982, *Polarstern* has travelled more than 1.5 million nautical miles (2.7 million kilometres, which corresponds more than 67 circumnavigations of the globe at the equator) in the duty of scientific research (Fig. 3-16). She is still one of the highest-performance polar research vessels in the world and spends an average of 320 days a year at sea. However, even the best and most loved 'work horse' has to retire eventually, and Germany is currently planning a new ship which is scheduled to replace *Polarstern* in 2019.

In addition to *Polarstern*, numerous other research vessels - operated by the national Antarctic programmes of CCAMLR members - have worked since 1980 regularly or occasionally in the Weddell Sea. Besides scientific studies carried out on way to land-based stations, there have been a large number dedicated marine scientific research cruises in the area of the Antarctic Peninsula, in the area of Maud Rise and along the coast of Queen Maud Land, and in the Weddell Sea. Just one example of many is the UK marine geoscience and physical

oceanography research cruise 244 with RRS *James Clark Ross*, which in 2011 investigated large areas in the eastern and southern Weddell Sea.

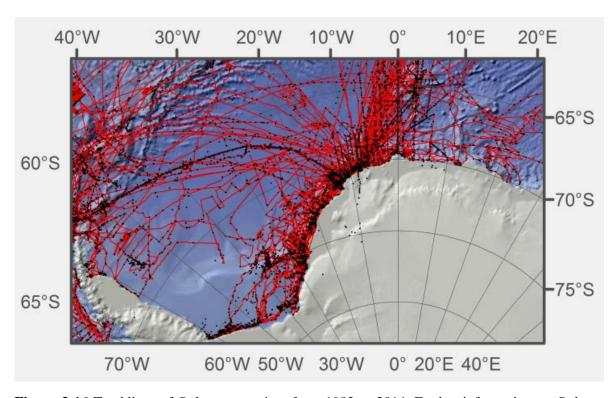


Figure 3-16 Tracklines of *Polarstern* cruises from 1982 to 2014. Further information on *Polarstern* research cruises can be obtained from http://www.pangaea.de/PHP/CruiseReports.php?b = Polarstern.

Most of the ship borne observations were carried out in areas of the Weddell Sea, which are relatively easy to access, e.g. along the shelf ice in the eastern and southern part of the Weddell Sea, where often during the austral summer less sea ice or even ice free waters (polynyas) are encountered. This is also one of the reasons, why the majority of data on marine biota have been obtained on the continental shelf of the Weddell Sea in water depths shallower than 500 meters. Deep sea areas with perennial sea ice cover, such as the central and western Weddell Sea, have been studied in much less detail. One of the few base-line surveys of the deep-sea fauna conducted in these areas were the ANDEEP cruises in 2002 and 2005 (Brandt & Hilbig 2004, Brandt & Ebbe 2007).

Besides basic research studies on the Weddell Sea biota, CCAMLR members have carried dedicated research on marine living resources in the Weddell Sea MPA planning area. Since 2005/06 appreciable research and stock assessments of Antarctic toothfish (*Dissostichus* spp.) are being carried out by Japan, the Republic of Korea and South Africa, as main fishing nations, in CCAMLR statistical area 48.6. In 2012/13, the Russian Federation started a five-year longline survey of Antarctic toothfish in the Weddell Sea (CCAMLR statistical area 48.5). However, it should be noted that this research programme has currently been suspended and the data reported by the Russian Federation in 2013 and 2014 have been quaranteed by CCAMLR (see CCAMLR-XXXIII, § 3.12) and were therefore not considered in this background document and the WSMPA analyses. More information on this specific research

on marine living resources under CCAMLR is given in the "Fisheries" chapter. All these research activities on living marine resources are subject to control and regulation by CCAMLR, and the results of these research operations are being regularly reported to the CCAMLR Commission.

In addition to ship borne observations, the use of air borne or satellite-based data has increased our knowledge of the Weddell Sea enormously. Nowadays, a large variety of environmental and ecological parameters can be observed remotely, including atmospheric and climate related studies, gravimetry analyses to improve bathymetric mapping, and biological observations in the water column (e.g. chlorophyll-a concentration) and on land (e.g. distribution of penguin colonies). To obtain time-series of environmental data, the AWI and research institutes of other CCAMLR members regularly deploy oceanographic moorings and ocean or sea ice based automatic measuring stations / buoys, which drift with the currents. An example of the latter is the ARGO float programme which is a key component of the Global Ocean Observing System (GOOS) to observe temperature, salinity, and currents in the oceans, also in the Weddell Sea.

A special trademark of the scientific research carried out in the Weddell Sea since the early 80s is that the studies are often part of large international research projects or programmes. One example of such a large, multidisciplinary research project was the European *Polarstern* Study (EPOS). EPOS was carried out in 1988/89 under the auspices of the European Science Foundation and brought together 131 scientists from 14 countries, who participated in a series of three cruises to the Weddell Sea (Hempel 1993).

Research Stations and Activities

Heinrich Miller¹ and Uwe Nixdorf¹

¹ Alfred Wegener Institute, Helmholtz Centre for Polar and Marine Research, 27568 Bremerhaven, Germany; heinrich.miller@awi.de; uwe.nixdorf@awi.de

There are 12 active research stations and facilities bordering the Weddell Sea MPA planning area (Table 3-3 and Fig. 3-17). These research stations are operated, either year-round or seasonal, by the National Antarctic Programmes (NAPs) of various CCAMLR- and Antarctic Treaty members as part of their interest in and commitment to research in Antarctica. The logistical supply of these research stations and facilities is mostly done via vessel (Fig. 3-18).

Furthermore, research in connection with understanding processes of ocean – sea ice – ice shelf interaction would require frequent and rather continuous logistical ships operations in any future MPA area in order to support land based operations, e.g. scientific expeditions and traverses on the shelf ice and the Antarctic ice cap. In addition, supporting and logistical ship operations will also be required for other research at sea, e.g. in the context of the International Ocean Discovery Program: Exploring the Earth under the Sea (IODP).

In addition to these installations and activities on land (shelf ice), occasionally large ice flows in the western part of the Weddell Sea were used as base for temporary research stations, such as the Ice Station Weddell-I (ISW-I), which was jointly established and operated by the US and Russia from February to late May 1992.

Table 3-3 Research stations bordering the Weddell Sea MPA planning area.

Name	Operated by	Lat / Long	Since	Current status	Population (winter)	Population (peak)
Aboa	Finland	73° 2.537' S 13° 24.441' W	1989	Seasonal	0	20
Belgrano II	Argentina	77° 52.467' S 34° 37.617' W	1955	Year-round	12	12
Dakshin Gangotri ¹⁾	India	70° 5.000' S 12° 0.000' E	1983	Discontinued	0	-
Halley	United Kingdom	75° 34.789' S 26° 43.717' W	1956	Year-round	15	65
Maitri	India	70° 46.010' S 11° 43.847' E	1989	Year-round	25	65
Marambio	Argentina	64° 14.506' S 56° 37.393' W	1969	Year-round	55	150
Matienzo	Argentina	64° 58.552' S 60° 4.257' W	1961	Seasonal	0	15
Neumayer III	Germany	70° 40.635' S 8° 16.296' W	1981	Year-round	9	50
Novolazarevskaya	Russia	70° 46.616' S 11° 49.420' E	1961	Year-round	30	70
Princess Elisabeth ²⁾	Belgium	71° 56,997' S 23° 20,850' E	2009	Seasonal	0	16
Sanae IV	South Africa	71° 40.372' S 2° 50.419' W	1962	Year-round	10	80
Tor	Norway	71° 53.371' S 5° 9.594' E	1985	Seasonal (Refuge)	0	4
Troll	Norway	72° 0.717' S 2° 31.984' E	1990	Year-round	7	40
Wasa	Sweden	73° 2.568' S 13° 24.775' W	1989	Seasonal	0	20

Source: COMNAP Antarctic Facilities List,

 $\underline{https://www.comnap.aq/Information/SiteAssets/SitePages/Home/} Antarctic_Facilities_List_13Feb2014.xls.$

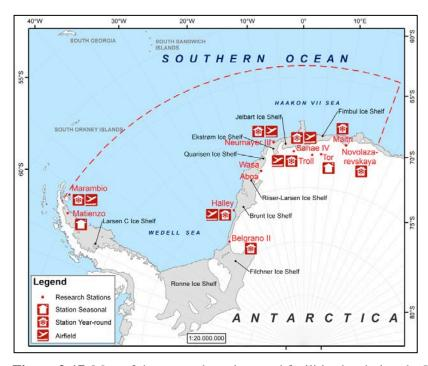


Figure 3-17 Map of the research stations and facilities bordering the Weddell Sea MPA planning area (modified after COMNAP Antarctic Facilities Map, Edition 5 (24 July 2009), available at https://www.comnap.aq/Publications/ Comnap%20Publications/ comnap_map_ edition5_ a0_ 2009-07-24.pdf).

The research being carried out at these stations and facilities and on land- or sea-based expeditions contributes to a better understanding of the environmental conditions in the Weddell Sea. For example, the results of meteorological, atmospheric and glaciological studies will provide important data to study whether and how the Weddell Sea environment and ecosystems will be affected by climate change. In addition, there are marine biological investigations carried out at some stations, such as the recording of the underwater soundscape in the vicinity of the shelf ice edge near the Germany research station Neumayer III. For this purpose, the PerenniAL Acoustic Observatory in the Antarctic Ocean (PALAOA) was established in 2005 to allow long-term recordings and continuous studies of the acoustic repertoire of whales and seals in an environment almost undisturbed by humans. The data will be analysed to (1) register species specific vocalizations, (2) infer the approximate number of animals inside the measuring range, (3) calculate their movements relative to the observatory, and (4) examine possible effects of the sporadic shipping traffic on the acoustic and locomotive behaviour of marine mammals.



Figure 3-18 The Russian-flagged transport vessel "Vasily Golovnin" in the southern Weddell Sea (photographed by the German Research plane *Polar 6* on February 2nd 2014 at approx. S 77.75° S, 035.2° W). This vessel had been chartered by Argentina for supplying and shipment of cargoes to the Argentine Antarctic stations.

The necessary work to operate and maintain these research stations and facilities and to carry out large scientific expeditions/programmes is internationally coordinated by the Council of Managers of National Antarctic Program (COMNAP). COMNAP was formed in 1988 and brings together the NAPs of most Antarctic Treaty members. These NAPs have responsibility for delivering and supporting scientific research in the Antarctic Treaty Area on behalf of their respective governments and in the spirit of the Antarctic Treaty. COMNAP's purpose – as stated in in its constitution - is to "develop and promote best practice in managing the support of scientific research in Antarctica". It does this by:

- Serving as a forum to develop practices that improve effectiveness of activities in an environmentally responsible manner;
- Facilitating and promoting international partnerships;

- Providing opportunities and systems for information exchange; and
- Providing the Antarctic Treaty System with objective and practical, technical and non-political advice drawn from the National Antarctic Programs' pool of expertise.

Taking into account the importance of the research stations and facilities on the shelf ice areas bordering the Weddell Sea MPA planning area, it is imperative, that their operation, including the logistical movements necessary to supply them, is not hindered or jeopardised by any marine protected area (MPA) and conservation / management measures adopted under CCAMLR.

Fisheries

Karl-Hermann Kock¹ and Andrei Petrov²

- ¹ Johann Heinrich von Thünen Institute, Institute of Sea Fisheries, 22767 Hamburg, Germany; karl-hermann.kock@ti.bund.de
- ² Russian Federal Research Institute of Fisheries and Oceanography, 107140 Moscow, Russia; petrov@vniro.ru

The Weddell Sea Domain 3 and the southern part of Domain 4 encompass CCAMLR Statistical Areas 48.5 and the southern part of Statistical Area 48.6 although they are not fully congruent. An exploratory long line fishery targeting Antarctic toothfish, *Dissostichus mawsoni*, has developed in the High-Antarctic Province in the second half of the 1990s, starting in the Ross Sea in 1997/98. This exploratory fishery became extended successively to all statistical subareas and divisions around the Antarctic continent by 2012/13. North of 60° S, the proportion of its more northerly distributed congener Patagonian toothfish, *D. eleginoides*, increases and replaces *D. mawsoni* the further north the fishery is conducted.

Exploratory fishery in CCAMLR Subarea 48.6

Exploratory longline fishery started in Subarea 48.6 in 2003/04. Only 7 tonnes were taken north of 60° S (SC-CAMLR 2004). The catch limit for the subarea was set at 455 tonnes north of 60° S and 455 tonnes south of 60° S from 2004/05. The annual catch until 2007/08 did not exceed 163 tonnes. Main fishing nations were Japan, Republic of Korea, and South Africa. Until 2007/08, most exploratory fishing had been conducted north of 60° S and took D. mawsoni and to a lesser extent D. eleginoides (Table 3-4). The announcement to extend the fishery further to the south prompted CCAMLR in October 2008 to subdivide Subarea 48.6 into small scale research units (SSRUs), SSRUs A and G north of 60° S and SSRUs B-F south of 60° S. The catch limit was reduced to 200 tonnes for SSRUs A and G and 200 tonnes for SSRUs B-F. A map of Subarea 48.6 showing the SSRUs is provided in the Fishery Report, Annex P. Conservation Measure (CM) 41-04 applied with respect to the conduct of the fishery, the data collection and a research plan. CM 33-03 applied with respect to by-catch, just as CMs 21-02, 24-01 and 41-01 (see CCAMLR Conservation Measures 2013). From 2008/09, most fishing was conducted south of 60° S. Consequently, the catch of the more southerly distributed Antarctic toothfish increased while those of Patagonian toothfish rapidly declined. Catch figures are provided in Table 3-4.

Table 3-4 Catch of *Dissostichus* spp. taken in exploratory longline fisheries in Subarea 48.6 from 2003/04 to 2013/14 (from CCAMLR Fishery Reports 2013 and CCAMLR data base).

Fishing season	Dissostichus mawsoni Total catch (tonnes)	Dissostichus eleginoides Total catch (tonnes)	Sum (tonnes)
2003/04	0	7	7
2004/05	2	49	51
2005/06	63	100	163
2006/07	34	78	112
2007/08	11	12	24
2008/09	265	17	282
2009/10	342	50	392
2010/11	359	33	392
2011/12	376	5	381
2012/13	275	15	290
2013/14	145	9	154

First attempts to assess stocks of *D. eleginoides* and *D. mawsoni* in Subarea 48.6 north of 60° S (SSRUs A and G), and *D. mawsoni* in Subarea 48.6 south of 60° S (SSRUs B, C, D, and E) were conducted by Japanese scientists in 2013. Their assessment methods (the Petersen method and the CPUE x seabed analogy method) were developed in direct response to advice provided by WG-SAM in 2012. They closely resemble assessments currently taking place in South Africa. The *Working Group on Fish Stock Assessment* (WG-FSA) provided a number of suggestions how to improve the assessments. The developers were advised to submit their stock assessments first for evaluation by WG-SAM and using the CCAMLR exploitation rates to estimate yields. Currently estimated yields based on their assessments were used for decision for catch limits in this Subarea. The developers plan an assessment implemented in CASAL stock assessment software near future. This would offer the opportunity to compare results from the two different assessment methods.

CCAMLR re-estimated catch limits for *D. eleginoides* in SSRUs 48.6A and 48.6G and for *D. mawsoni* in SSRUs 48.6B, 48.6C, 48.6D, and 48.6E in 2013. The catch limit for *D. eleginoides* for the 2014/15 season was set at 28 tonnes and *D. mawsoni* at 170 tonnes in Subarea 48.6 north of 60° S (SSRUs A and G). Once the catch of *D. eleginoides* reaches 27 tonnes in research block 486_1, fishing would move to research block 486_2 and research lines would be set in deeper water in order to avoid areas where *D. eleginoides* are known to occur.

Research fishery in CCAMLR Subarea 48.5

According to CM 24-01 the Russian Federation started a research programme on *Dissostichus* spp. (primarily *D. mawsoni*) in Subarea 48.5 in 2012/13 based on a plan approved by CCAMLR in 2011/12. The programme is envisaged to last for five years; its main objective is a first stock assessment for *Dissostichus* spp. in this data-poor area. Given the rapidly changing sea-ice conditions in Subarea 48.5, the research plan was kept flexible and included three optional fishing areas (Petrov et al. 2012, Fig. 3-19). The Russian Federation reported

data and information from this research fishery in 2013 and 2014. Upon evalution of the latter, CCAMLR quaranteed in 2014 all data obtained by the Russian Federation in the 48.5 research fisheries (see CCAMLR-XXXIII, § 3.12) and therefore these data are not been reflected in this background document, nor were they considered in the WSMPA analyses.

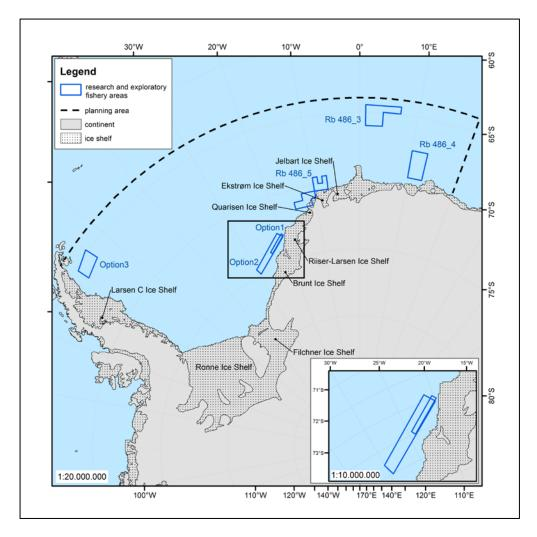


Figure 3-19 Map of the Weddell Sea MPA planning area (black dashed box) indicating the areas (Option 1, 2 and 3) selected for the Russian exploratory longline fishery. The boundaries of the planning area do not resemble the boundaries of any proposed Weddell Sea MPA. The ice shelves are labelled and are shown as grey dotted areas.

3.5 Climate change scenarios

Peter Lemke

Alfred Wegener Institute, Helmholtz Centre for Polar and Marine Research, 27570 Bremerhaven, Germany; peter.lemke@awi.de

"Editor Note: This chapter has to be developed".

3.6 Potential threats to the Weddell Sea ecosystem

Thomas Brey

Alfred Wegener Institute, Helmholtz Centre for Polar and Marine Research, 27570 Bremerhaven, Germany; thomas.brey@awi.de

There are a number of known and on-going developments and activities that constitute a potential threat to the Weddell Sea ecosystem. These may be categorized as either (i) consequences of large-scale climate and/or oceanographic change or (ii) consequences of on-site human activity.

(i) Consequences of large-scale climate and oceanographic change

The current general trend in ocean warming and acidification will affect the Weddell Sea marine organisms at the ecophysiological level (e.g., Wittmann & Pörtner 2013) in the same way as in other polar seas, with consequences for ecosystem structure, stability and productivity (Storch et al. 2014, Woodward et al. 2010). However, as the Weddell gyre (chapter 3.1.2) is assumed to maintain cold polar conditions much longer that adjacent regions owing to its capacity to transfer surface heat to deeper water layers quite efficiently (Fahrbach et al. 2011), at least parts of the Weddell Sea may show a distinct time lag in their response to global ocean change. Nevertheless, there are developments of specific significance for the Weddell Sea MPA (WSMPA) planning area.

The most obvious current large-scale trend in the Antarctic climate and ocean system is the rapid warming in the region of the Western Antarctic Peninsula (WAP) that also affects the north-western part of the Weddell Sea planning area (Fig. 3-21). Over the past half century, surface air and seawater temperatures increased, glaciers on the WAP and the adjacent islands retreated and the annual period of sea ice cover shortened in the area northwest to the WAP (e.g., Turner et al. 2005, Whitehouse et al. 2008, Stammerjohn et al. 2008). The most spectacular consequences of this warming so far were the disintegration of the Larsen A and Larsen B Ice Shelfs, but in addition there are a multitude of effects both at smaller scales, e.g., increased sedimentation rates owing to higher coastal erosion (Monien et al. 2011) and with potentially wider impact, e.g., increased release of iron from suboxic sediments (Monien et al. 2014). We already see ecological response locally, e.g., in the plankton and benthos of small coves at King George Island (Brey et al., 2011, Schloss et al. 2012), as well as at regional scales, e.g., in plankton and benthos on the shelf formerly covered by Larsen A and B Ice Shelfs (e.g., Gutt et al. 2013b, see also chapter 3.2.3). Continued warming in the WAP region will impose further adaptation stress on the ecosystem, particularly for that biota adapted to shelf ice areas (e.g., the still enigmatic fauna on the underside of the shelf ice, Watanabe et al. 2006) or on organisms depending on the seasonal cycle in sea ice cover (e.g., krill), see Schofield et al. (2007) for a synopsis.

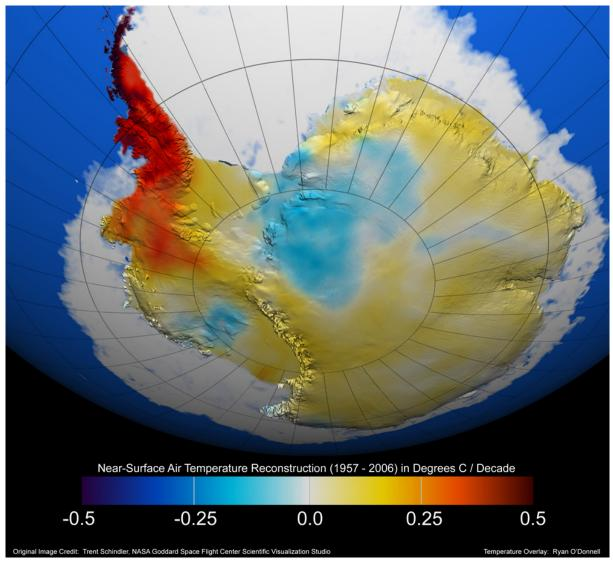


Figure 3-21 Antarctic land and shelf ice surface temperature anomalies 1957 – 2006 (°C / decade) according to O'Donnell et al. (2006). Image created by T Schindler, NASA-Goddard Space Flight Center Scientific Visualization Studio.

Modelling studies by Hellmer et al. (2012) indicate that in the 2nd half of the 21th century a redirection of the Weddell Sea coastal current could lead to increased movement of warm waters under the Filchner-Rønne Ice Shelf, staring to melt this ice shelf. With >430.000 km², the Filchner-Rønne Ice Shelf constitutes the second largest ice shelf in Antarctica. The melting of this up to 600 m thick ice layer would release enormous amounts of freshwater into the Weddell Sea (with potential effects on the oceanographic current system and the Weddell Sea gyre) and would add significantly to the global sea level. In the long run, the loss of this southernmost ice shelf of the Weddell Sea would cause dramatic changes in these high-Antarctic pelagic and benthic shelf communities (see chapter 3.2.2 and 3.2.3) on a much larger scale than those observed in the WAP region. The loss and gain (invaders) of temperature sensitive species would lead to severe alterations in biodiversity and would reduce community stability substantially, thereby disrupting the food web through cascading loss of species (Jacob et al. 2011, Woodward et al. 2010).

A further long-term trend in the Weddell Sea ecosystem is constituted by the change in sea ice extent and concentration over the last decades. Contrary to the situation in the Arctic, the sea ice around Antarctica is increasing with a 30-year record high of approximately 20 Million km² recorded in September 2014. In the Weddell Sea, sea ice extent and concentration increased particularly in the north-eastern part (Schwegmann 2012, see chapter 3.1.3). Over the last 35 years, the sea ice edge moved further north west of 30°W, but retreated further south east of 30°W (Turner et al. 2013). Such change in sea ice may have various consequences: e.g., it can alter the export of organic matter from the pelagic realm to the deep sea, or it may affect air breathing marine predators, i.e., penguins, seals, and whales, forcing these animals to relocate foraging and/or breeding activities.

(ii) Consequences of on-site human activity

Today and in the foreseeable future, human activity in the WSMPA planning area is restricted to research, fisheries and tourism. Mineral resource activities (other than scientific research) and military activities are prohibited under the Antarctic Treaty and its Protocol on Environmental Protection. To our knowledge, such activities have not been reported for this area.

Fisheries in the Weddell Sea planning area are currently limited to research and exploratory long-line fisheries on the Antarctic toothfish *Dissostichus* spp. (see chapter 3.4.2) and to commercial krill fishery at the northern fringe of the area. This may change, however, in forthcoming decades. Projected long-term climate change may shift the most favourable krill habitats further south into the Weddell Sea (Hill et al. 2013), and the krill fishery would have to follow. The exploratory long-line fisheries for *Dissostichus* spp. carried out in the 48.6 part of the WSMPA planning area indicate a reasonable sized standing stock of *Dissostichus mawsoni* (see chapter 3.4.2 and references therein).

However, long-lived, slow-growing species with late maturity such as the Antarctic toothfish have to be managed extremely carefully to avoid overexploitation, as stocks would take a long time to recover. Hence, in particular illegal, unreported and unregulated (IUU) fishing



may become a major concern if access to Weddell Sea fishing grounds becomes less restricted by sea ice. The consequences of overfishing may reach well beyond the toothfish stock, as reducing / eliminating of this key top predator may cause irreversible changes in the marine community structure and energy flow and may also reduce the food base of its mammal predators.

Figure 3-22 Weddell seal with captured Antarctic toothfish (photo by Jessica Meir).

There are thirteen active research stations situated in the vicinity of the Weddell Sea planning area, eight of which are manned permanently year round (Table 3-3, Fig.3-17). In addition, research expeditions take place on the shelf ice or the Antarctic ice cap. On the scale of the Weddell Sea planning area, these activities seem negligible. However, research stations / expeditions and the human activity associated with them (e.g., logistical operations) may lead locally to disturbance or destruction of habitats and biota. The Antarctic Treaty System has adopted rules and regulations to eliminate or reduce the environmental impact of research stations and expeditions, e.g., regarding the disturbance of birds and pinnipeds, especially in places where they rest, forage or breed (e.g., Giese and Riddle 1999, Viblanc et al. 2012). Regular international inspections ensure the compliance with these ATS rules and regulations.

So far, organized commercial tourism barely penetrates our WSMPA planning area (see summary in Deininger 2015), albeit chartered yacht tour operators offer trips that go as far south as Paulet Island (63°35'S) and Seymour Island (64°14'S), see e.g. www.charterworld.com. Tourism may increase, however, with improving sea ice conditions that would make the waters close to the West Antarctic Peninsula more navigable in particular, allowing larger tourist ships to access this area.

4. Future work

Thomas Brey

Alfred Wegener Institute, Helmholtz Centre for Polar and Marine Research, 27570 Bremerhaven, Germany; thomas.brey@awi.de

For almost 30 years, the Weddell Sea has constituted one focus area of international Antarctic research. Nevertheless, our actual knowledge of the Weddell Sea environment and ecology is far from being comprehensive. Size, remoteness, and restricted accessibility (regarding time and space) constrain on-site research work in the Weddell Sea seriously and thus scientific progress towards a thorough understanding of the system is comparatively slow compared to non-polar regions.

Kennicutt & Chown (2014) formulated "six priorities for Antarctic science" that address the Antarctic itself as well as its global significance. Obviously, future research on the Weddell Sea ecosystem with a particular view on potential effects of environmental change constitutes a subset of these priorities. It should address a number of major issues, i.e.:

- Shelf ice disintegration. We need a better understanding and prediction of this process as it will affect the productive and diverse shelf communities on large scales. Three processes are of particular concern, (i) the advancement of deep warm water on the continental shelf below the shelf ice, (ii) shelf ice thawing owing to further atmospheric warming in the Peninsula region, and (iii) changes in the dynamics of the Antarctic ice shield.
- Long term development of sea ice. Seasonal sea ice dynamics are a key factor in the Weddell Sea ecosystem. Hence, future research should address (i) the high resolution observation and prediction of sea ice long term development and (ii) the coupling of key species life cycles (e.g., Antarctic krill) to sea ice.

- Uniqueness of the Weddell Sea fauna. Growing evidence points towards the uniqueness of the fauna, but the picture remains extremely patchy. Future research should focus on biodiversity, regional endemisms and evolutionary history and should apply advanced quantitative bioinformation methods.
- Resilience and adaptive capacity of the Weddell Sea ecosystem. Resilience and adaptive capacity decides the fate of an ecosystem facing environmental change and disturbance. Hence, efforts should focus on (i) future environmental change to be expected in specific parts of the Weddell Sea, and (ii) applied and theoretical studies on the response of affected ecysytems and communities, in particular on processes mediated by gain and loss of species.
- The role of exploited species in the Weddell Sea food web. So far, *Dissostichus* spp. is the only species subjected to research and exploratory fisheries in the Weddell Sea. However, the trophic role of this species remains enigmatic so far. Future research on the role of *Dissostichus* spp. in the Weddell Sea food web is essential for a proper evaluation of the systemic effects of any future fishery on this species.

References

- Absy JM, Schröder M, Muench R, Hellmer HH (2008) Early summer thermohaline characterisites and mixing in the western Weddell Sea. Deep Sea Research II, 55(8), 1117-1131. doi:10.1016/j.dsr2.2007.12.023.
- Acevedo J, Olavarría C, Plana J, Aguayo-Lobo A, Larrea A, Pastene L (2011) Occurrence of dwarf minke whales (*Balaenoptera acutorostrata* subsp.) around the Antarctic Peninsula. Polar Biology, 34(2), 313-318.
- A/Conf.199/20 (2002) Report of the World Summit on Sustainable Development. Johannesburg, South Africa, 26 Aug-4 Sept, United Nations Publication, New York, 167 pp.
- Ainley DG, Ribic CA, Fraser WR (1992) Does prey preference affect habitat choice in Antarctic seabirds? Marine Ecology Progress Series, 90, 207-221.
- Ainley DG, Blight LK (2009) Ecological repercussions of historical fish extraction from the Southern Ocean, Fish and Fisheries 10(1), 13-38.
- Arndt JE, Schenke HW, Jakobsson M, Nitsche F, Buys G, Goleby B, Rebesco M, Bohoyo F, Hong JK, Black J, Greku R, Udintsev G, Barrios F, Reynoso-Peralta W, Morishita T, Wigley R (2013) The International Bathymetric Chart of the Southern Ocean (IBCSO) Version 1.0 A new bathymetric compilation covering circum-Antarctic waters. Geophysical Research Letters, doi: 10.1002/grl.50413.
- Arntz WE, Gallardo VA (1994) Antarctic benthos: present position and future prospects. In: Hempel G (ed) Antarctic Science. Springer, Berlin, pp 243-277.
- Arrigo KR, van Dijken G, Long M (2008) Coastal Southern Ocean: A strong anthropogenic CO2 sink. Geophysical Research Letters, 35, L21602, doi:10.1029/2008gl035624.
- Årthun M, Nicholls KW, Makinson K, Fedak MA, Boehme L (2012) Seasonal inflow of warm water onto the southern Weddell Sea continental shelf, Antarctica. Geophysical Research Letters, 39, L17601
- Årthun M, Nicholls KW, Boehme L (2013) Wintertime water mass modification near an Antarctic ice front. Journal of Physical Oceanography, 43, 359-365.
- Atkinson A, Siegel V, Pakhomov EA, Rothery P, Loeb V, Ross RM, Quetin LB, Schmidt K, Fretwell P, Murphy EJ, Tarling GA, Fleming AH (2008) Oceanic circumpolar habitats of Antarctic krill. Marine Ecology Progress Series, 362, 1-23.
- Bakker DCE, Hoppema M, Schröder M, Geibert W, de Baar HJW (2008) A rapid transition from ice covered CO2–rich waters to a biologically mediated CO2 sink in the eastern Weddell Gyre. Biogeosciences, 5, 1373-1386, doi:10.5194/bg-5-1373-2008.
- Ballard G, Toniolo V, Ainley DG, Parkinson CL, Arrigo KR, Trathan PN (2010) Responding to climate change: Adélie Penguins confront astronomical and ocean boundaries. Ecology, 91, 2056-2069.
- Barthel D (1992) Do hexactinellids structure Antarctic sponge associations? Ophelia, 36, 111-118.
- Beckmann A, Hellmer HH, Timmermann R (1999) A numerical model of the Weddell Sea: Large scale circulation and water mass distribution, Journal of Geophysical Research, 104(C10), 23375-23391.
- Behrendt A, Dierking W, Fahrbach E, Witte H (2013) Sea ice draft in the Weddell Sea, measured by upward looking sonars. Earth System Science Data, 5 (1), pp. 209-226, doi:10.5194/essd-5-209-2013.
- Bengtson JL, Stewart BS (1992) Diving and haul-out behaviour of crabeater seals in the Weddell Sea. Polar Biology, 12, 635-644.
- Bengtson JL, Stewart BS (1997) Diving patterns of a Ross seal (*Ommatophoca rossii*) near the eastern coast of the Antarctic Peninsula. Polar Biology, 18, 214-218.
- Bengtson JL, Laake JL, Boveng P, Cameron MF, Stewart BS (2011) Distribution, density, and abundance of pack-ice seals in the Amundsen and Ross Seas, Antarctica. Deep-Sea Research Part II, 58, 1261-1276.
- Bergström BI, Hempel G, Marschall HP, North A, Siegel V, Strömberg JO (1990) Spring distribution, size composition and behaviour of krill *Euphausia superba* in the western Weddell Sea. Polar Record, 26, 85-89.

- Berta A, Churchill M (2012) Pinniped taxonomy: review of currently recognized species and subspecies, and evidence used for their description. Mammal Review, 42, 207–234, doi: 10.1111/j.1365-2907.2011.00193.x.
- Best PB, Folkens PA (2007) Whales and dolphins of the Southern African subregion. University Press, Cambridge, 352 pp.
- Bester MN (2014) Marine Mammals: Natural and Anthropogenic Influences. In: Freedman B (ed) Handbook of Global Environmental Pollution, Vol 1, Global Environmental Change. DOI 10.1007/978-94-007-5784-4-40.
- Bester MN, Odendaal PN (2000) Abundance and distribution of Antarctic pack ice seals in the Weddell Sea. In: Davison W, Howard-Williams C, Broady P (eds). Antarctic Ecosystems: Models for Wider Ecological Understanding. Caxton Press, Christchurch, 51-55.
- Bester MN, Ferguson JWH, Jonker FC (2002) Population densities of pack ice seals in the Lasarev Sea, Antarctica. Antarctic Science, 14, 123-127.
- Bester MN, Hofmeyr GJG (2007) Ross Seal. In: Riffenburgh B (ed). Encyclopedia of the Antarctic. Taylor & Francis Books Inc., New York, 815-816.
- Biuw M, Nøst OA, Stien A, Zhou Q, Lydersen C, Kovacs KM (2010) Effects of hydrographic variability on the spatial, seasonal and diel diving patterns of southern elephant seals in the eastern Weddell Sea. PLoS ONE, 5, e13816.
- Blix AS, Nordøy ES (2007) Ross seal (Ommatophoca rossii) annual distribution, diving behaviour, breeding and moulting, off Queen Maud Land, Antarctica. Polar Biology, 30, 1449-1458.
- Bohn JM (2006) The Crinoidea and Holothuroidea (Echinodermata) collected during the ANDEEP III expedition. In: Fahrbach E (ed). The Expedition ANTARKTIS XXII-3 of RV 'Polarstern' in 2005. Reports on Polar and Marine Research, 533, 184–187.
- Bombosch A (2013) Modelling habitat suitability of humpback and Antarctic minke whale feeding grounds in the southern ocean. PhD thesis, University of Bremen, Germany, 173 pp.
- Bombosch A, Zitterbart DP, van Opzeeland I, Frickenhaus S, Burkhardt E, Wisz MS, Boebel O (2014) Predictive habitat modelling of humpback (*Megaptera novaeangliae*) and Antarctic minke (*Balaenoptera bonaerensis*) whales in the Southern. Deep-Sea Research I, 91, 101-114.
- Bornemann H, Mohr E, Plötz J, Krause G (1998) The tide as *zeitgeber* for Weddell seals. Polar Biology, 20, 396-403.
- Bornemann H, Plötz J (1999) Satellite tracking of crabeater seals. In: Arntz W, Gutt J (eds) The expedition ANTARKTIS XV/3 (EASIZ II) of RV "Polarstern" in 1998. Reports on Polar Research, 301, 98-102.
- Bornemann H, Kreyscher M, Ramdohr S, Martin T, Carlini A, Sellmann L, Plötz J (2000) Southern elephant seal movements and Antarctic sea ice, Antarctic Science, 12, 3-15.
- Boveng PL, Walker BG, Bengtson JL (1996) Variability in Antarctic fur seal dive data: implications from TDR studies. Marine Mammal Science, 12, 543-554.
- Bowen WD (1997) Role of marine mammals in aquatic ecosystems. Marine Ecology Progress Series 158, 267-274.
- Boyd IL (2002) Antarctic Marine Mammals. In: Perrin WF, Würsig B, Thewissen JGM . (eds) Encyclopedia of Marine Mammals, Academic Press, London, 30-36.
- Boysen-Ennen E, Piatkowski U (1988) Meso- and macrozooplankton communities in the Weddell Sea, Antarctica. Polar Biology, 9, 17-35.
- Boysen-Ennen E, Hagen W, Hubold G, Piatkowski U (1991) Zooplankton biomass in the ice-covered Weddell Sea. Marine Biology, 111, 227-235.
- Branch TA (2011) Humpback whale abundance south of 60°S from three complete circumpolar sets of surveys. Journal of Cetacean Research and Management, 3, 53-69.
- Branch TA, Butterworth DS (2001) Estimates of abundance south of 60° S for cetacean species sighted frequently on the 1978/79 to 1997/98 IWC/IDCR-SOWER sighting surveys. Journal of Cetacean Research and Managemen, 3(3), 251-270.
- Branch TA, Matsuoka K, Miyashita T (2004) Evidence for increases in Antarctic blue whales based on Bayesian modelling, Marine Mammal Science, 20(4), 726-754.
- Branch TA, Abubaker EMN, Mkango S, Butterworth DS (2007a) Separating southern blue whale subspecies based on length frequencies of sexually mature females. Marine Mammal Science, 23(4), 803-833.

- Branch TA et al. (2007b) Past and present distribution, densities and movements of blue whales *Balaenoptera musculus* in the Southern Hemisphere and northern Indian Ocean. Mammal Review, 37(2), 116-175.
- Brandt A (1991) Zur Besiedlungsgeschichte des antarktischen Schelfes am Beispiel der Isopoda (Crustacea, Malacostraca). Berichte zur Polarforschung, 98, 1–240.
- Brandt A, Hilbig B (2004) ANDEEP (<u>AN</u>tarctic benthic <u>DEEP</u>-sea biodiversity: colonization history and recent community patterns) a tribute to Howard L. Sanders. Deep-Sea Research II, 51 (14-16), 1457-1919.
- Brandt A, Ebbe B (2007) ANDEEP III ANtarctic benthic DEEP-sea biodiversity: colonisation history and recent community patterns. Deep-Sea Research II, 54 (16-17), 1645–1904.
- Brandt A, De Broyer C, De Mesel I, Ellingsen KE, Gooday A, Hilbig B, Linse K, Thomson M, Tyler P (2007a) The deep benthos. In: Rogers A (ed): Antarctic Ecology: From Genes to Ecosystems, Royal Society, London. Phil. Trans. R. Soc. B, 362, 39–66
- Brandt A, Gooday AJ, Brix SB, Brökeland W, Cedhagen T, Choudhury M, Cornelius N, Danis B, De Mesel I, Diaz RJ, Gillan DC, Ebbe B, Howe J, Janussen D, Kaiser S, Linse K, Malyutina M, Brandao S, Pawlowski J, Raupach M (2007b) The Southern Ocean deep sea: first insights into biodiversity and biogeography. Nature, 447, 307–311.
- Brandt A, Brix S, Brökeland W, Choudhury M, Kaiser S, Malyutina M (2007c) Deep-sea isopod biodiversity, abundance and endemism in the Atlantic sector of the Southern Ocean results from the ANDEEP I III expeditions. Deep-Sea Research II, 54, 1760–1775.
- Brandt A, Linse K, Schüller M (2009) Bathymetric distribution patterns of Southern Ocean macrofaunal taxa: Bivalvia, Gastropoda, Isopoda and Polychaeta. Deep-Sea Research I, 56, 2013–2025.
- Brandt A, Bathmann U, Brix S, Cisewski B, Flores H, Göcke C, Janussen D, Krägefsky S, Kruse S, Leach H, Linse K, Pakhomov E, Peeken I, Riehl T, Sauter E, Sachs O, Schüller M, Schrödl M, Schwabe E, Strass V, van Franeker JA, Wilmsen E (2011) Maud Rise a snapshot through the water column. Deep-Sea Res Part II, 58, 1962-1982.
- Brandt A, Blazewicz-Paszkowycz M, Bamber RN, Mühlenhardt-Siegel U, Malyutina MV, Kaiser S, de Broyer C, Havermans C (2012) Are there widespread peracarid species in the deep sea (Crustacea: Malacostraca)? Polish Polar Research, 33 (2), 139–162.
- Brey T, Klages M, Dahm C, Gorny M, Gutt J, Hain S, Stiller M, Arntz WE (1994) Antarctic benthic diversity. Nature, 368, 297.
- Brey T, Dahm C, Gorny M, Klages M, Stiller M, Arntz WE (1996) Do Antarctic benthic invertebrates show an extended level of eurybathy? Antarctic Science, 8, 3-6.
- Brey T, Voigt M, Jenkins K, Ahn I-Y (2011) The bivalve *Laternula elliptica* at King George Island A biological recorder of climate forcing in the West Antarctic Peninsula region. Journal of Marine Systems, 88, 542-552, doi: 10.1016/j.jmarsys.2011.07.004.
- Brownell RL Jr. (1974) Small odontocetes of the Antarctic. Antarctic Map Folio Series, 18, 13-19.
- Burkhardt E, Lanfredi C (2012) Fall feeding aggregations of fin whales off Elephant Island (Antarctica). Paper SC/64/SH9 WS56 presented to the IWC Scientific Committee, 6 pp.
- Capella JE, Quetin LB, Hoffman EE, Ross RM (1992) Models of the early life history of *Euphausia superba* Part II. Lagrangian calculations. Deep-Sea Research II, 39, 1201-1220.
- Carmack E, Foster TD (1977) Water masses and circulation in the Weddell Sea, In: Dunbar MJ (ed) Polar Oceans. Arctic Institute of North America, 151-165.
- Carwardine M (1996) Whales, Dolphins and Porpoises: The visual guide to all the world's cetaceans. Dorling Kindersley Limited, London, 256 pp.
- Casaux R, Baroni A, Arrighetti F, Ramón A, Carlini A (2003) Geographical variation in the diet of the Antarctic fur seal *Arctocephalus gazella*. Polar Biology, 26, 753-758.
- Casaux R, Baroni A, Ramón A, Carlini A, Bertolin M, DiPrinzio CY (2009) Diet of the leopard seal *Hydrurga leptonyx* at the Danco Coast, Antarctic Peninsula. Polar Biology, 32, 307–310.
- Casaux R, Bertolin AL, Carlini A (2011) Feeding habits of three seal species at the Danco Coast, Antarctica: a re-assessment. Polar Biology, 34, 1615-1620.
- CBD (2004) Convention on Biological Diversity Decision, COP VII/5 para 21 (b). http://www.cbd.int/doc/decisions/cop-07/cop-07-dec-05-en.doc.
- CBD (2010) Convention on Biological Diversity, COP 10 Decision X/2. http://www.cbd.int/decision/cop/?id=12268

- CCAMLR Conservation Measures (2013) Schedule of Conservation Measures in Force 2013/14 Season, Hobart, Australia, 238 pp.
- CCAMLR-XXXIII (2014) Report of the thirty-third meeting of the Commission. Hobart, Australia, 20-31 October, 261 pp.
- CCAMLR Fishery Reports (2013) Exploratory fishery for *Dissostichus* spp. in Subarea 48.6. CCAMLR, Hobart, Australia, 11 pp.
- Clapham PJ (2002) Humpback whale *Megaptera novaeangliae*. In: Perrin WF, Würsig B, Thewissen JGM (eds), Encyclopedia of Marine Mammals, Academic Press, London, 589-592.
- Clarke A, Johnston NM (2003) Antarctic marine benthic diversity. Oceanography and Marine Biology, 41, 47-114.
- Cline DR, Erickson AW, Hoffman RJ (1970) Elephant seals in the Weddell Sea. Journal of Mammalogy, 51, 204.
- Comiso JC (2012) Bootstrap sea ice concentrations from Nimbus-7 SMMR and DMSP SSM/I, 1979-2006. Boulder, Colorado USA: National Snow and Ice Data Center; digital media.
- Condy PR (1977) Results of the fourth seal survey in the King Haakon VII Sea, Antarctica. South African Journal of Antarctic Research, 7, 10–13.
- Creuwels JCS, Poncet S, Hodum PJ, Van Franeker JA (2007) Distribution and abundance of the Southern Fulmar *Fulmarus glacialoides*. Polar Biology, 30, 1083-1097.
- Croxall JP, Everson I, Kooyman G, Ricketts C, Davis R (1985) Fur seal diving behaviour in relation to vertical distribution of krill. Journal of Animal Ecology, 54, 1-8.
- Croxall JP, Steele WK, McInnes SJ, Prince PA (1995) Breeding distribution of the Snow Petrel *Pagodroma nivea*. Marine Ornithology, 23, 69-99.
- Croxall JP, Butchart SHM, Lascelles B, Stattersfield AJ, Sullivan B, Symes A, Taylor P (2012) Seabird conservation status, threats and priority actions: a global assessment. Bird Conservation International, 22, 1-34.
- Culik B (2005) Review on small cetaceans: distribution, behaviour, migration and threats. Marine Mammal Action Plan. Regional Seas Reports and Studies, 177, 343 pp.
- Dalebout ML, Russel KG, Little MJ, Ensor P (2004) Observation of live Gray's beaked whales (*Mesoplodon grayi*) in Mahurangi Harbour, North Island, New Zealand, with a summary of atsea sigthings. Journal of the Royal Society of New Zealand, 34(4), 347-356.
- Daly KL (1990) Overwintering development, growth, and feeding of larval *Euphausia superba* in the Antarctic marginal ice zone. Limnology Oceanography, 35, 1564-1576.
- Daly KL, Macaulay MC (1990) Influence of physical and biological mesoscale dynamics on the seasonal distribution and behavior of *Euphausia superba* in the Antarctic marginal ice zone. Marine Ecology Progress Series, 79, 37-66.
- Daneri GA, Carlini AR (2002) Fish prey of southern elephant seals, *Mirounga leonina*, at King George Island. Polar Biology, 25, 739-743.
- Deacon GER (1979) The Weddell Gyre. Deep-Sea Research Part A, 26, 981-995.
- De Baar HJW, Buma AGJ, Nolting RF, Cadée GC, Jacques G, Tréguer PJ (1990) On iron limitation of the Southern Ocean: Experimental observations in the Weddell and Scotia Seas. Marine Ecology Progress Series 65, 105-122.
- De Broyer C, Danis B, Hétérier V (2006) Biodiversity, phylogeny and trophodynamics of amphipod crustaceans of the Antarctic deep sea. In: Fahrbach E. (ed.) (2005) The Expedition ANTARKTIS XXII/3 of the Research Vessel "Polarstern" in 2005. Berichte zur Polar- und Meeresforschung, 533, 135-141.
- De Broyer C, Koubbi P, Griffiths H, Raymond B, Udekem d'Acoz C d', Van de Putte A, Danis B, David B, Grant S, Gutt J, Held C, Hosie G, Huettmann F, Post A, Ropert-Coudert Y (2014) Biogeographic Atlas of the Southern Ocean. SCAR, Cambridge, 510 pp.
- Deininger M (2015) Mapping and assessing ecosystem services provided by the Weddell Sea area. MSc thesis, University of Bayreuth, Germany.
- Del Hoyo J, Elliott A, Sargatal J, Christie DA, de Juana E (eds) (2014) Handbook of the birds of the world alive. Lynx Edicions, Barcelona (retrieved from http://www.hbw.com/ on 10 Aug 2014).
- De Mesel I, Hee Joong, AE, Vanhove S, Vincx M, Vanreusel, A (2006) Species diversity and distribution within the deep-sea nematode genus *Acantholaimus* on the continental shelf and slope in the Weddell Sea. Polar Biology, 29, 860–871.

- Donovan GP (1991) A review of IWC stock boundaries. In: Genetic ecology of whales and dolphins (Hoelzel RA ed.), The International Whaling Commission, Cambridge, 39-68.
- Dorschel B, Gutt J, Piepenburg D, Schröder M, Arndt J-E (2014) The influence of the geomorphological and sedimentological settings on the distribution of epibenthic assemblages on a flat topped hill on the over-deepened shelf of the western Weddell Sea. Biogeosciencies, 11, 3797-3817.
- Dunn MJ, Silk JRD, Trathan PN (2011) Post-breeding dispersal of Adélie penguins (Pygoscelis adeliae) nesting at Signy Island, South Orkney Islands. Polar Biology, 34, 205-214, doi: 10.1007/s00300-010-0870-4.
- Ensor P et al. (2007) 2006-2007 International Whaling Commission-Southern Ocean Whale and Ecosystem Research (IWC-SOWER) Cruise. Paper SC/59/IA1 presented to the IWC, Scientific Committee (SC59 meeting, Anchorage, Alaska), 58.
- Fabiano M, Danovaro, R (1999) Meiofauna distribution and mesoscale variability in two sites of the Ross Sea (Antarctica) with contrasting food supply. Polar Biology, 22, 115-123.
- Fahrbach E, Beszczynska-Möller A, Rohardt G (2009) Polar oceans an oceanographic overview. In: Hempel G, Hempel I (eds). Biological studies in polar oceans: exploration of life in icy waters. Wirtschaftsverlag NW, Bremerhaven, 17-36.
- Fahrbach E, Hoppema M, Rohardt G, Boebel O, Klatt O, Wisotzki A (2011) Warming of deep and abyssal water masses along the Greenwich meridian on decadal time scales: The Weddell gyre as a heat buffer. Deep Sea Research Part II, 58, 2509-2523; doi: 10.1016/j.dsr2.2011.06.007.
- Fernández M, Berón-Vera B, García NA, Raga JA, Crespo EA (2003) Food and parasites from two hourglass dolphins *Lagenorhynchus cruciger* (Quoy and Gaimard, 1824), from patagonian waters. Marine Mammal Science 19(4), 832-836.
- Fevolden SE (1979) Investigations on krill (Euphausiacea) sampled during the Norwegian Antarctic Research Expedition 1976/77. Sarsia, 64, 189-198.
- Fevolden SE (1980) Krill off Bouvetoya and in the southern Weddell Sea with a description of larval stages of *Euphausia crystallorophias*. Sarsia, 65, 149–162.
- Fischer W, Hureau JC (1985) Southern Ocean CCAMLR convention area fishing areas 48, 58 and 88. FAO, Rome, 472 pp.
- Fisher EC, Kaufmann RS, Smith KL (2004) Variability of epipelagic macrozooplankton/micronekton community structure in the NW Weddell Sea, Antarctica (1995-1996). Marine Biology, 144, 345-360.
- Flores H, van Franeker JA, Cisewski B, Leach H, Van de Putte AP, Meesters EHWG, Bathmann U, Wolff WJ (2011) Macrofauna under sea ice and in the open surface layer of the Lazarev Sea, Southern Ocean. Deep-Sea Res Part II, 58, 1948-1961.
- Flores H, van Franker JA, Siegel V, Haraldsson M, Strass VH, Meesters EHWG, Bathmann U, Wolff WJ (2012) The association of Antarctic krill *Euphausia superba* with the under-ice habitat. Plos One, 7:e31775.
- Flores H, Hunt BPV, Kruse S, Pakhomov EA, Siegel V, van Franeker JA, Strass V, Van de Putte AP, Meesters EHWG, Bathmann U (2014) Seasonal changes in the vertical distribution and community structure of Antarctic macrozooplankton and micronekton. Deep-Sea Research I, 84, 127-141.
- Foldvik A, Gammelsrød T, Østerhus S, Fahrbach E, Rohardt G, Schröder M, Nicholls KW, Padman L, Woodgate RA (2004) Ice shelf water overflow and bottom water formation in the southern Weddell Sea, Journal of Geophysical Research, 109(C02015), doi:10.1029/2003JC002008.
- Forcada J, Trathan PN, Reid K, Murphy EJ (2006) Contrasting population changes in sympatric penguin species with climate warming. Global Change Biology, 12, 411-423, doi:10.1111/j.1365-2486.2006.01108.x.
- Forcada J, Trathan PN (2009) Penguin responses to climate change in the Southern Ocean. Global Change Biology, 15, 1618–1630, doi: 10.1111/j.1365-2486.2009.01909.x.
- Forcada J, Trathan PN, Boveng PL, Boyd IL, Burns JM, Costa DP, Fedak M, Rogers TL, Southwell CJ (2012). Responses of Antarctic pack-ice seals to environmental change and increasing krill fishing. Biological Conservation, 149, 40-50.
- Ford JBK (2002) Killer whale *Orcinus orca*. In: Perrin WF, Würsig B, Thewissen JGM (eds), Encyclopedia of marine mammals, Academic Press, London, 669-676.

- Fraser FC (1936) On the development and distribution of the young stages of krill (*Euphausia superba*). Discovery Reports, 14, 1-192.
- Fraser WR, Trivelpiece WZ, Ainley DG, Trivelpiece SG (1992) Increases in Antarctic penguin populations: reduced competition with whales of loss of sea ice due to environmental warming? Polar Biology, 11, 525-531.
- Fretwell PT, LaRue MA, Morin P, Kooyman GL, Wienecke B, Ratcliffe N, Fox AJ, Fleming AH, Porter C, Trathan PN (2012) An Emperor Penguin Population Estimate: The First Global, Synoptic Survey of a Species from Space. PLoS ONE, 7(4), e33751, doi:10.1371/journal.pone.0033751.
- Fretwell PT, Trathan PN, Wienecke B, Kooyman GL (2014) Emperor Penguins Breeding on Iceshelves. PLoS ONE 9(1), e85285, doi:10.1371/journal.pone.0085285.
- Galéron J, Herman RL, Arnaud PM, Arntz WE, Hain S, Klages M (1992) Macrofaunal communities on the continental shelf and slope of the southeastern Weddell Sea, Antarctica. Polar Biology, 12, 283-290.
- Gales JA, Leat PT, Larter RD, Kuhn G, Hillenbrand CD, Graham AGC, Mitchell NC, Tate AJ, Buys GB, Jokat W (2014). Large-scale submarine landslides, channel and gully systems on the southern Weddell Sea margin, Antarctica. Marine Geology, 348, 73-87.
- Gambell R (1985) Sei whale *Balaenoptera borealis* (Lesson,1828). In: Ridgway SH, Harrison R (eds), Handbook of Marine Mammals, Vol 3: The sirenians and baleen whales, Academic Press, London, 155-170.
- Gambell R, Best PB, Rice DW (1975) Report on the International Indian Ocean Whale marking cruise 24-Nov-1973 to 3-Feb-1974. Report of the International Whaling Commission, 25, 240-252.
- Gerdes D, Klages M, Arntz WE, Herman RL, Galéron J, Hain S (1992) Quantitative investigations on macrobenthos communities of the southeastern Weddell Sea shelf based on multibox corer samples. Polar Biology, 12, 291-301.
- Geibert W, Assmy P, Bakker DCE, Hanfland C, Hoppema M, Pichevin LE, Schröder M, Schwarz JN, Stimac I, Usbeck R, Webb A (2010). High productivity in an ice melting hot spot at the eastern boundary of the Weddell Gyre. Global Biogeochemical Cycles, 24, GB3007.
- Giese M, Riddle M (1999) Disturbance of emperor penguin *Aptenodytes forsteri* chicks by helicopters. Polar Biology, 22, 366-371
- Gili J-M, Arntz WE, Palanques A, Orejas C, Clarke A, Dayton P, Isla E, Teixidó N, Rossi S, López-González (2006) A unique assemblage of epibenthic sessile suspension feeders with archaic features in the high-Antarctic. Deep-Sea Research II, 53, 1029-1052.
- Gill A, Evans PGH (2002) Marine mammals of the Antarctic in relation to hydro-acoustic activities. Report for the German Federal Agency for Nature Conservation, Oxford, 226 pp.
- Glover A, Smith CR, Paterson GJL, Wilson GDF, Hawkins L, Sheader M (2002) Polychaete species diversity in the central Pacific abyss: local and regional patterns, and relationships with productivity. Marine Ecology Progress Series, 240, 157-170.
- Goodall RNP (1997) Review of sightings of the hourglass dolphin, *Lagenorhynchus cruciger*, in the South American Sector of the Antarctic and sub-Antarctic. Reports of the International Whaling Commission, 47, 1001-1014.
- Goodall RNP (2002) Hourglass dolphin *Lagenorhynchus cruciger*. In: Perrin WF, Würsig B, Thewissen JGM (eds). Encyclodedia of Marine Mammals, Academic Press, San Diego, 583-585.
- Gooday AJ (2001) Deep-Sea benthic foraminifera. In: Steele, J., Thorpe SA, Turekian KK (eds) An Encyclopedia of Ocean Science. Academic Press, 274-286.
- Gordon AL (1998) Western Weddell Sea thermohaline stratification, Ocean, Ice, and Atmosphere: Interactions at the Antarctic continental margin. Jacobs SS, Weiss RF (eds) Antarctic Research Series, AGU, Washington DC, USA, 75, 215-240.
- Grant S, Constable A, Raymond B, Doust S (2006) Bioregionalisation of the Southern Ocean: Report of Experts Workshop. WWF-Australia and ACR CRC, Hobart, September 2006.
- Griffiths HJ, Van de Putte AP, Danis B (2014) Chapter 2.2. Data distribution: Patterns and implications. In: De Broyer C, Koubbi P, Griffiths HJ, Raymond B, Udekem d'Acoz C d', et al. (eds). Biogeographic Atlas of the Southern Ocean. Scientific Committee on Antarctic Research, Cambridge, pp. 16-26.

- Gutt J (2000) Some "driving forces" structuring communities of the sublittoral Antarctic macrobenthos. Antarctic Science, 12, 297-313.
- Gutt J (2006) Coexistence of macro-zoobenthic species on the Antarctic shelf: An attempt to link ecological theory and results. Deep-Sea Research II, 53, 1009-1028.
- Gutt J (2007) Antarctic macro-zoobenthic communities: a review and an ecological classification. Antarctic Science, 19, 165-182.
- Gutt J, Ekau W (1996) Habitat partitioning of dominant high Antarctic demersal fish in the Weddell Sea and Lazarev Sea. Journal of Experimental Marine Biology and Ecology, 206, 25-37.
- Gutt J, Schickan T (1998) Epibiotic relationships in the Antarctic benthos. Antarctic Science, 10, 398-405.
- Gutt J, Storch V, Arntz WE (1998) QRSTUVWXYWZX[V\T]Q^_Q`\abcWdeZ_SSZ: Störung schafft Vielfalt. Biologie in unserer Zeit, 28, 362-370.
- Gutt J, Sirenko BI, Arntz WE, Smirnov IS, De Broyer C (2000) Biodiversity of the Weddell Sea: macrozoobenthic species (demersal fish included) sampled during the expedition ANT XIII/3 (EASIZ I) with RV "Polarstern". Berichte zur Polarforschung, 372, 1-103.
- Gutt J, Piepenburg D (2003) Scale-dependent impact on diversity of Antarctic benthos caused by grounding of icebergs. Marine Ecology Progress Series, 253, 77-83.
- Gutt J, Barratt I, Domack E, d'Udekem d'Acoz C, Dimmler W, Grémare A, Heilmayer O, Isla E, Janussen D, Jorgensen E, Kock K-H, Lehnert LS, López-Gonzáles P, Langner S, Linse K, Manjón-Cabeza ME, Meißner M, Montiel A, Raes M, Robert H, Rose A, Sañé Schepisi E, Saucède T, Scheidat M, Schenke H-W, Seiler J, Smith C (2011) Biodiversity change after climate-induced ice-shelf collapse in the Antarctic. Deep Sea Research II, 58, 74-83.
- Gutt J, Griffiths HJ, Jones CD (2013a) Circum-polar overview and spatial heterogeneity of Antarctic macrobenthic communities. Marine Biodiversity, 43, 481-487.
- Gutt J, Cape M, Dimmler W, Fillinger L, Isla E, Lieb V, Lundälv T, Pulcher C (2013b) Shifts in Antarctic megabenthic structure after ice-shelf disintegration in the Larsen area east of the Antarctic Peninsula. Polar Biology, 36, 895-906.
- Gutt J, Böhmer A, Dimmler W (2013c) Antarctic sponge spicule mats shape macrobenthic diversity and act as a silicon trap. Marine Ecology Progress Series, 480, 57-71.
- Gutt J, Piepenburg D, Voß J (2014) Asteroids, ophiuroids and holothurians from the South-Eastern Weddell Sea (Southern Ocean). ZooKeys, 434, 1-15, doi: 10.3897/zookeys.434.7622.
- Gutzmann E, Martínez Arbizu P, Rose A, Veit-Köhler G (2004) Meiofauna communities along an abyssal depth gradient in the Drake Passage. Deep-Sea Research II, 51, 1617-1628.
- Haid V (2013) Coastal polynyas in the southwestern Weddell Sea: Surface fluxes, sea ice production and water mass modification, Dissertation, Universität Bremen, 160 pp, http://elib.suub.uni-bremen.de/edocs/00103445-1.pdf
- Haid V, Timmermann R (2013) Simulated heat flux and sea ice production at coastal polynyas in the southwestern Weddell Sea, Journal of Geophysical Research, 118(5), 2640-2652, doi:10.1002/jgrc.20133.
- Harris U, Orsi AH (2001, updated 2008) Locations of the various fronts in the Southern Ocean Australian Antarctic Data Centre CAASM Metadata (https://data.aad.gov.au/aadc/metadata/metadata_redirect.cfm?md=/AMD/AU/southern_ocean_fronts).
- Hauck J, Völker C, Wang T, Hoppema M, Losch M, Wolf-Gladrow DA (2013) Seasonally different carbon flux changes in the Southern Ocean in response to the southern annular mode. Global Biogeochemical Cycles 27 (4), 1236–1245, doi:10.1002/2013GB004600.
- Hauck J, Völker C (2015) Rising atmospheric CO2 leads to large impact of biology on Southern Ocean CO2 uptake via changes of the Revelle factor. Geophysical Research Letters, doi:10.1002/2015GL063070
- Hauck J, Völker C, Wolf-Gladrow DA, Laufkötter C, Vogt M., Aumont O, Bopp L, Buitenhuis E, Doney SC, Dunne J, Gruber N, Hashioka T, John J, Le Quéré C, Lima ID, Nakano H, Séférian S, Totterdell I (2015) On the Southern Ocean CO2 uptake and the role of the biological carbon pump in the 21st century. In review at Global Biogeochemical Cycles.
- Hauquier F, Ingels J, Gutt J, Raes M, Vanreusel A (2011) Characterisation of the nematode community of a low-activity cold seep in the recently ice-shelf free Larsen B area, Eastern Antarctic Peninsula. PLoS ONE 6(7), DOI: 10.1371/journal.pone.0022240.
- Headland R (2009) A Chronology of Antarctic Exploration. London 2009, 722 pp.

- Hellmer H (2004) Impact of Antarctic ice shelf melting on sea ice and deep ocean properties, Geophysical Research Letters, 31(10), L10307, doi:10.1029/2004GL019506.
- Hellmer H, Kauker F, Timmermann R, Determann J, Rae J (2012) Twenty-first-century warming of a large Antarctic ice-shelf cavity by a redirected coastal current. Nature, 485, 225-228.
- Hempel I, Hempel G (1982) Distribution of euphausiid larvae in the southern Weddell Sea. Meeresforschung, 29, 253-266.
- Hempel G (ed.) (1993) Weddell Sea ecology: Results of EPOS, European "Polarstern" Study. Polar Biology, 12, 333pp.
- Hilbig B (2001) Deep-sea polychaetes in the Weddell Sea and Drake Passage: first quantitative results. Polar Biology, 24, 538-544.
- Hill S, Phillips T, Atkinson A (2013) Potential Climate Change Effects on the Habitat of Antarctic Krill in the Weddell Quadrant of the Southern Ocean. PlosOne, 8, e72246
- Hillenbrand C-D, Bentley MJ, Stolldorf TD, Hein AS, Kuhn G, Graham AGC, Fogwill CJ, Kristoffersen Y, Smith JA, Anderson JB, Larter RD, Melles M, Hodgson DA, Mulvaney R, Sugden DE (2014). Reconstruction of changes in the Weddell Sea sector of the Antarctic Ice Sheet since the Last Glacial Maximum. Quaternary Science Reviews, 100, 111-136.
- Hobson RP, Martin AR (1996) Behaviour and dive times of Armoux's beaked whales, *Berardius arnuxii*, at narrow leads in fast ice. Canadian Journal Zoolgy 74, 388-393.
- Holland PR, Kwok R (2012) Wind-driven trends in Antarctic sea-ice drift. Nature Geoscience 5, 872–875, doi:10.1038/ngeo1627.
- Hoppema M (2004a) Weddell Sea turned from source to sink for atmospheric CO2 between preindustrial time and present. Global and Planetary Change 40, 219–231, doi:10.1016/j.gloplacha.2003.08.001.
- Hoppema M (2004b) Weddell Sea is a globally significant contributor to deep-sea sequestration of natural carbon dioxide. Deep-Sea Research I 51, 1169–1177, doi:10.1016/j.dsr.2004.02.011.
- Hoppema M, Fahrbach E, Stoll MHC, de Baar HJW (1999) Annual uptake of atmospheric CO2 by the Weddell Sea derived from a surface layer balance, including estimations of entrainment and new production. Journal of Marine Systems 19, 219-233, doi:10.1016/S0924-7963(98)00091-8.
- Hoppema M, Stoll MHC, de Baar HJ W (2000) CO2 in the Weddell Gyre and Antarctic Circumpolar Current: austral autumn and early winter. Marine Chemistry 72, 203–220, doi:10.1016/S0304-4203(00)00082-7.
- Horwood J (1987) The Sei Whale: Population Biology, Ecology & Management. Croom Helm, London, 375 pp.
- Hoshiai T, Tanimura A, Watanaba K (1987) Ice algae as food of an Antarctic ice-associated copepod, *Paralabidocera antarctica* (I.C. Thompson). Proceedings of the NIPR Symposium on Polar Biology, 1, 105-111.
- Huybrechts P (2002) Sea-level changes at the LGM from ice-dynamic reconstructions of the Greenland and Antarctic ice sheets during the glacial cycles. Quaternary Science Reviews, 21(1-3), 203–231, doi:10.1016/S0277-3791(01)00082-8.
- Ingels J, Vanhove S, De Mesel I, Vanreusel A (2006) The biodiversity and biogeography of the free-living nematode genera Desmodora and Desmodorella (family Desmodoridae) at both sides of the Scotia Arc. Polar Biology, 29, 936-949.
- International Whaling Commission (2001) Report of the workshop on the comprehensive assessment of right whales: A worldwide comparison. Journal of Cetacean Research and Management Special Issue 2, 1-60.
- International Whaling Commission (2011) Report on the workshop on the comprehensive assessment of Southern Hemisphere humpback whales. Journal of Cetacean Research and Management Special Issue 3, 1-50.
- IUCN (2014) The IUCN Red List of Threatened Species. Version 2014.2, retrieved from www.iucnredlist.org.
- Jacob U, Thierry A, Brose U, Arntz WE, Berg S, Brey T, Fetzer I, Jonsson T, Mintenbeck K, Möllmann C, Petchey O, Riede JO, Dunne JA (2011). The role of body size in complex food webs: a cold case. Advances in Ecological Research, 45, 182-223, doi: 10.1016/B978-0-12-386475-8.00005-8

- James BS, McIntyre T, Tosh CA, Bornemann H, Plötz J, Bester MN (2012) Inter-population differences in diving behaviour of adult male southern elephant seals (*Mirounga leonina*). Polar Biology, 35, 1759–1766.
- Janussen D, Tendal OS (2007) Diversity and distribution of Porifera in the bathyal and abyssal Weddell Sea and adjacent areas. Deep-Sea Research II, 54 (16/17), 1864-1875.
- Jenouvrier S, Holland M, Stroeve M, Serreze M, Barbraud C, Weimerskirch H, Caswell1 H (2014) Projected continent-wide declines of the emperor penguin under climate change. Nature Climate Change, doi: 10.1038/NCLIMATE2280.
- Jerosch K, Kuhn G, Krajnik I, Scharf FK, Dorschel B (2015) A geomorphological seabed classification for the Weddell Sea, Antarctica. Marine Geophysical Research, doi: 10.1007/s11001-015-9256-x.
- Jonker FC, Bester MN (1998) Seasonal movements and foraging areas of adult southern female elephant seals, *Mirounga leonina*, from Marion Island. Antarctic Science, 10, 21-30.
- Kaleschke L, Lupkes C, Vihma T, Haarpaintner J, Bochert A, Hartmann J, Heygster G (2001) SSM/I sea ice remote sensing for mesoscale ocean-atmosphere interaction analysis. Canadian Journal of Remote Sensing, 27, 526-537.
- Kasamatsu F, Joyce GG (1995) Current status of odontocetes in the Antarctic Antarctic Science, 7(4), 365-379.
- Kasamatsu F, Hembree D, Joyce GG, Tsunoda L, Rowlett R, Nakano T (1988) Distribution of cetacean sightings in the Antarctic: Results obtained from the IWC/IDCR minke whale assessment cruises, 1978/79 to 1983/84. Report of the International Whaling Commission, 38, 449-473.
- Kasamatsu F, Joyce GG, Ensor P, Memorez J (1996) Current occurence of baleen whales in Antarctic waters. Report of the International Whaling Commission, 46, 293-303.
- Kasamatsu F, Matsuoka K, Hakamada T (2000) Interspecific relationship in density among the whale community in the Antarctic. Polar Biology, 23, 466-473.
- Kato H, Fujise Y (2000) Dwarf minke whales: morphology, growth and life history with some analyses on morphometric variations among the different froms and regions. International Whaling Commission Meeting document SC/52/OS3, 1-30.
- Katona S, Whitehead H (1988) Are cetacea ecologically important? Oceanography and Marine Biology, 26, 553-568.
- Kawaguchi S, Nicol S, Virtue P, Davenport SR, Casper R, Swadling KM, Hosie GW (2010) Krill demography and large-scale distribution in the Western Indian Ocean sector of the Southern Ocean (CCAMLR Division 58.4.2) in austral summer of 2006. Deep-Sea Research II, 57, 934-947
- Kennicutt MC, Chown SL (2014) Six priorities for Antarctic science. Nature, 513, 23-25.
- Klatt O, Fahrbach E, Hoppema M, Rohardt G (2005) The transport of the Weddell Gyre across the Prime Meridian, Deep-Sea Research II, 52, 513-528. doi:10.1016/j.dsr2.2004.12.015.
- Knox GA (2007) Biology of the Southern Ocean. CRC press, 621pp.
- Kohnen H (1982) Die Filchner-Schelfeisexpedition 1980/81. Berichte zur Polarforschung, 1, 1-50
- Kooyman GL (1966) Maximum diving capacities of the Weddell seal (*Leptonychotes weddellii*). Science, 151, 1553-1554.
- Kooyman MM, Kooyman GL (2009) History of pinniped studies in Antarctica. Aquatic Mammals 35, 523–556.
- Korabelnikov LV (1959) The food of sperm whales in Antarctic seas. Priroda, 3, 103-104.
- Kovacs KM, Lydersen C (2008) Climate change impacts on seals and whales in the North Atlantic Arctic and adjacent shelf seas. Science Progress, 91, 117–150.
- Kovacs KM, Aguilar A, Aurioles D, Burkanov V, Campagna C, Gales N, Gelatt T, Goldsworthy SD, Goodman SJ, Hofmeyr GJG, Härkönen T, Lowry L, Lydersen C, Schipper J, Sipilä T, Southwell C, Stuart S, Thompson D, Trillmich F (2012) Global threats to pinnipeds. Marine Mammal Science, 28, 414-436.
- Krafft BA, Melle W, Knutsen T, Bagøien B, Broms C, Ellertsen B, Siegel V (2010) Distribution and demography of Antarctic krill in the Southeast Atlantic sector of the Southern Ocean during the austral summer 2008. Polar Biology, 33, 957-968.
- Krapp RH, Berge J, Flores H, Gulliksen B, Werner I (2008) Sympagic occurrence of Eusirid and Lysianassoid amphipods under Antarctic pack ice. Deep Sea Res Part II, 55, 1015-1023.

- Krause R (2012) Zum hundertjährigen Jubiläum der Deutschen Antarktischen Expedition unter der Leitung von Wilhelm Filchner, 1911-12. Polarforschung 81 (2),103-126.
- Kunzmann K 1996. Die mit ausgewählten Schwämmen (Hexactinellida und Demospongiae) aus dem Weddellmeer, Antarktis, vergesellschaftete Fauna. Berichte zur Polarforschung, 210, 93 S.
- Larter RD, Graham AGC, Hillenbrand C-D, Smith JA, Gales JA (2012). Late Quaternary grounded ice extent in the Filchner Trough, Weddell Sea, Antarctica: new marine geophysical evidence. Quaternary Science Reviews, 53, 111-122.
- Laws RM (1977) Seals and Whales of the Southern Ocean. Philosophical Transactions of the Royal Society of London B, Biological Sciences, 279(963), 81-96.
- Leaper R, Bannister JL, Branch TA, Clapham P, Donovan G, Reilly S, Zerbini AN (2008) A review of abundance, trends and foraging parameters of baleen whales in the Southern Hemisphere. International Whaling Commission Meeting document SC/60/EM3, Jun 2008.
- Leatherwood S, Reeves RR (1983) The Sierra Club handbook of whales and dolphins. Sierra Club Books, San Francisco, 320 pp.
- Le Quéré CL, Rödenbeck C, Buitenhuis ET, Conway TJ, Langenfelds R, Gomez A, Labuschagne C, Ramonet M, Nakazawa T, Metzl N, Gillett N, Heimann M (2007) Saturation of the Southern Ocean CO2 sink due to recent climate change. Science 316, 1735-1738, doi:10.1126/science.1136188.
- Linse K, Griffiths HJ, Barnes DKA, Clarke A (2006) Biodiversity and biogeography of Antarctic and Sub-Antarctic Mollusca. Deep-Sea Research II, 53, 985-1008.
- Linse K, Brandt A, Bohn J, Danis B, De Broyer C, Heterier V, Hilbig B, Janussen D, López González PJ, Schüller M, Schwabe E, Thomson MRA (2007) Macro- and megabenthic communities in the abyssal Weddell Sea (Southern Ocean) Deep-Sea Research II doi: 10.1016/j.dsr2.2007.07.011.
- Lorentsen S-H, Klages N, Röv N (1998) Diet and prey consumption of Antarctic petrels *Thalassoica* antarctica at Svarthamaren, Dronning Maud Land, and at sea outside the colony. Polar Biology, 19, 414-420.
- Lynch HJ, LaRue MA (2014) First global survey of Adélie Penguin populations. The Auk.
- Mackintosh NA (1973) Distribution of post-larval krill in the Antarctic. Discovery Reports, 36, 95-156.
- MacLeod CD, Mitchell G (2006) Key areas for beaked whales worldwide. Journal of Cetacean Research Management, 7(3), 309-322.
- Makarov RR, Solyankin EV, Shevtsov VV (1985) Environmental conditions and adaptive features of the biology of *Euphausia superba* Dana in the Lazarev Sea (in Russian). Antarktika. Doklady Komissii, 24, 158-171.
- Marr JWS (1962) The natural history and geography of the Antarctic krill (Euphausia superba Dana). Discovery Reports, 32, 33-464.
- Marschall HP (1988) The overwintering strategy of Antarctic krill under the pack-ice of the Weddell Sea. Polar Biology, 9, 129-135.
- Maslennikov VV (1980) Modern concepts on the large-scale circulation of the Antarctic waters and the routes of mass drift of the Antarctic krill (in Russian). In: Lubimova TG (ed) Biological resources of the Antarctic krill. Moscow, VNIRO, 8-27.
- McCann C (1975) A study of the genus *Berardius* Duvenoy. Scientific Reports of the Whales Research Institute, Tokyo, 27, 111-137.
- McIntyre T, Tosh CA, Bester MN, Bornemann H, Plötz J (2010) Segregation in a sexually dimorphic mammal: a mixed-effects modelling analysis of diving behaviour in southern elephant seals. Marine Ecology Progress Series, 412, 293-304.
- McIntyre T, Stansfield LS, Bornemann H, Plötz J, Bester MN (2013) Hydrographic influences on the summer dive behaviour of Weddell seals (*Leptonychotes weddellii*) in Atka Bay, Antarctica, Polar Biology, 36, 1693-1700.
- Mead JG (1989a) Beaked whales of the genus *Mesoplodon*. In: Ridgway SH, Harrison R (eds). Handbook of Marine Mammals, Academic Press, London.
- Mead JG (1989b) Bottlenose whales *Hyperoodon ampullatus* (Forster, 1779) and *Hyperoodon planifrons* Flower, 1882. In: Ridgway SH, Harrison R (eds). Handbook of Marine Mammals, Academic Press, London, 321-348.

- Melnikov IA, Spiridonov VA (1996) Antarctic krill under perennial sea ice in the western Weddell Sea. Antarctic Science, 8, 323-329.
- Meyer B, Auerswald L, Siegel V, Spahic S, Pape C, Fach BA, Teschke M, Lopata AL, Fuentes V (2010) Seasonal variation in body composition, metabolic activity, feeding, and growth of adult krill Euphausia superba in the Lazarev Sea. Marine Ecology Progress Series, 398, 1-18.
- Mikhalev YA, Ivashin MV, Savusin VP, Zelenaya FE (1981) The distribution and biology of killer whales in the southern hemisphere. Report of the International Whaling Commission, 31, 551-566
- Miller DGM, Hampton I (1989) Biology and ecology of Antarctic krill (*Euphausia superba* Dana): A review. BIOMASS Science Series 9, 1-166.
- Miyashita TH, Kato H, Kasuya T (1995) Worldwide map of cetacean distribution based on Japanese sighting data. National Research Institute of Far Seas Fisheries, Shizuoka, Japan.
- Monien P, Brumsack HJ, Schnetger B, Hass C, Kuhn G (2011) A geochemical record of Late Holocene paleoenvironmental changes at King George Island (maritime Antarctica). Antarctic Science, 23, 255–267, doi:10.1017/S095410201100006X.
- Monien P, Lettermann KA, Monien D, Asendorf S, Wölfl A-C, Lim CH, Thal J, Schnetger B, Brumsack H-J (2014) Redox conditions and trace metal cycling in coastal sediments from the maritime Antarctic. Geochimica et Cosmochimica Acta, 141, 26–44, doi: 10.1016/j.gca.2014.06.003.
- Naito Y, Bornemann H, Takahashi A, McIntyre T, Plötz J (2010) Fine-scale feeding behaviour of Weddell seals revealed by mandible accelerometer. Polar Science, 4, 309-316.
- Naveira Garabato AC, McDonagh EL, Stevens DP, Heywood KJ, Sanders RJ (2002) On the export of Antarctic Bottom Water from the Weddell Sea, Deep-Sea Research II, 49(21), 4715-4742.
- Nesis KN, Nigmatullin CM, Nikitina IV (1998) Spent females of deepwater squid *Galiteuthis glacialis* under the ice at the surface of the Weddell Sea (Antarctic). Journal of Zoology, 244, 185–200.
- Nicholls KW, Østerhus S, Makinson K, Johnson MR (2001) Oceanographic conditions south of Berkner Island, beneath Filchner-Ronne Ice Shelf, Antarctica, Journal of Geophysical Research, 106(C6), 11481-11492.
- Nicholls KW, Boehme L, Biuw M, Fedak MA (2008) Wintertime ocean conditions over the southern Weddell Sea continental shelf, Antarctica. Geophysical Research Letters, 35, L21605.
- Niemann H, Fischer D, Graffe D, Knittel K, Montiel A, Heilmayer O, Nöthen K, Pape T, Kasten S, Bohrmann G, Boetius A, Gutt J (2009) Biogeochemistry of a low-activity cold seep in the Larsen B area, western Weddell Sea, Antarctica. Biogeosciences, 6, 2383-2395.
- Nordøy ES, Folkow L, Blix AS (1995) Distribution and diving behaviour of crabeater seals (*Lobodon carcinophaga*) off Queen Maud Land. Polar Biology, 15, 261-268.
- Nordøy ES, Blix AS (2001) The previously pagophilic Ross seal is now rather pelagic. Proceedings of the VIII SCAR International Biology Symposium. Amsterdam, The Netherlands, August 27-September 1, 2001, S5O14.
- Nordøy ES, Blix AS (2009) Movements and dive behaviour of two leopard seals (*Hydrurga leptonyx*) off Queen Maud Land, Antarctica. Polar Biology, 32, 263-270.
- O'Donnell R, Lewis N, McIntyre S, Codon J (2011) Improved methods for PCA-based reconstructions: case study using the Steig et al. (2009) Antarctic temperature reconstruction. Journal of Climate 24, 2099-2115; doi: 10.1175/2010JCLI3656.1.
- Ohsumi S, Masaki Y, Kawamura A (1970) Stock of the Antarctic minke whale. Scientific Reports of the Whales Research Institute, Tokyo, 22, 75-125.
- Olson PA, Reilly SB (2002) Pilot whales *Globicephala melas* and *G. macrorhynchus*. In: Encyclopedia of Marine Mammals, edited by W. F. Perrin, B. Würsig and J. G. M. Thewissen, Academic Press, London.
- Orejas C, Gili J-M, Arntz W (2003) Role of small-plankton communities in the diet of two Antarctic octocorals (*Primnoisis antarctica* and *Primnoella* sp.) Marine Ecology Progress Series, 250, 105-116.
- Øritsland T (1977) Food consumption of seals in the Antarctic pack ice. In: Llano GA (ed) Adaptations Within Antarctic Ecosystems. Smithsonian Institute, Washington DC, 749-768.
- Pakhomov EA, Perissinotto R, McQuaid CD, Froneman PW (2000) Zooplankton structure and grazing in the Atlantic sector of the Southern Ocean in late austral summer 1993. Part 1. Ecological zonation. Deep-Sea Research I, 47, 1663-1686.

- Parkinson CL, Cavalieri DJ (2012) Antarctic sea ice variability and trends, 1979-2010, Cryosphere, 6(4), 871-880.
- Patterson DL, Woehler EJ, Croxall JP, Cooper J, Poncet S, Hunter S, Fraser WR (2008) Breeding distribution and population status of the Northern Giant Petrel *Macronectes halli* and Southern Giant Petrel *M. giganteus*. Marine Ornithology, 36, 115-124.
- Peno Cantero AL (2004) How rich is the deep-sea Antarctic benthic hydroid fauna? Polar Biology, 27, 767-774.
- Petrov AF, Tatarnikov VA, Gordeev II (2012) Plan of research program of the Russian Federation in Subarea 48.5 (Weddell Sea) in season 2012/2013. CCAMLR, WG-FSA-12/12.
- Piatkowski U, Pütz K (1994) Squid diet of emperor penguins (*Aptenodytes forsteri*) in the eastern Weddell Sea, Antarctica during late summer. Antarctic Science, 6, 241-247.
- Pitman RL (2002) Mesoplodont whales (*Mesoplodon* ssp.). In: Perrin WF, Würsig B, Thewissen JGM. Encyclopedia of Marine Mammals, Academic Press, San Diego, 738-742.
- Pitman RL, Ensor P (2003) Three forms of killer whales in Antarctic waters. Journal of Cetacean Research and Management, 5, 1-9.
- Pitman RL, Durban J (2010) Killer whale predation on penguins in Antarctica. Polar Biology, 33(11), 1589-1594.
- Plötz J (1986) Summer diet of Weddell seals (*Leptonychotes weddellii*) in the eastern and southern Weddell Sea, Antarctica. Polar Biology, 6, 97-102.
- Plötz J, Ekau W, Reijnders PJH (1991) Diet of Weddell Seals *Leptonychotes weddellii* at Vestkapp, eastern Weddell Sea (Antarctica), in relation to local food supply. Mammal Science, 7, 136-144.
- Plötz J, Bornemann H, Knust R, Schröder A, Bester M (2001) Foraging behaviour of Weddell seals, and its ecological implications. Polar Biology, 24, 901-909.
- Poore GCB, Wilson GDF (1993) Marine species richness. Nature, 361, 597-598.
- Post AL, Beaman RJ, O'Brien PE, Eléaume M, Riddle MJ (2011) Community structure and benthic habitats across the George V Shelf, East Antarctica: Trends through space and time. Deep Sea Research Part II: Topical Studies in Oceanography, 58, 105-118.
- Potthoff M, Johst K, Gutt J (2006) How to survive as a pioneer species in the Antarctic benthos: Minimum dispersal distance as a function of lifetime and disturbance. Polar Biology, 29, 543-551.
- Raguá-Gil JM, Gutt J, Clarke A, Arntz WE (2004) Antarctic shallow-water megaepibenthos: shaped by circumpolar dispersion or local conditions? Marine Biology, 144, 829-839.
- Ratcliffe N, Trathan PN (2011) A review of the diet and foraging movements of penguins breeding within the CCAMLR area. CCAMLR Science, 18, 75–114.
- Rau GH, Ainley DG, Bengtson JL, Torres JJ, Hopkins TL (1992) ¹⁵N/¹⁴N and ¹³C/¹²C in Weddell Sea birds, seals, and fish: implications for diet and trophic structure. Marine Ecology Progress Series, 84, 1–8.
- Raupach MJ, Mayer C, Malyutina M, Wägele J-W (2009) Multiple origins of deep-sea Asellota (Crustacea: Isopoda) from shallow waters revealed by molecular data. Proceedings of the Royal Society. B., 276, 799–808. doi:10.1098/rspb.2008.1063.
- Raymond B, Lea MA, Patterson T, Andrews-goff V, Sharples R, Charrassin J, Cottin M, Emmerson L, Gales N, Gales R, Goldsworthy SD, Harcourt R, Kato A, Kirkwood R, Lawton K, Ropert-Coudert Y, Southwell C, Van den Hoff J, Wienecke B, Woehler EJ, Wotherspoon S, Hindell MA (2014) Important marine habitat off east Antarctica revealed by two decades of multispecies predator tracking. Ecography, 37, 1-9.
- Rex MA, Stuart CT, Hessler RR, Allen JA, Sanders HL, Wilson GDF (1993) Global-scale latitudinal patterns of species diversity in the deep-sea benthos. Nature, 365, 636-639.
- Rice DW (1998) Marine mammals of the world systematics and distribution. Society for Marine Mammalogy, Lawrence, 231 pp.
- Risch D, Gales NJ, Gedamke J, Kindermann L, Nowacek DP, Read AJ, Siebert U, Van Opzeeland IC, Van Parijs SM, Friedlaender AS (2014). Mysterious bioduck sound attributed to the Antarctic minke whale (*Balaenoptera bonaerensis*). Biology Letters 10(4), 1-8.
- Rogers TL, Brown SM (1999) Acoustic Observations of Arnoux's Beaked Whale (*Berardius arnouxii*) Off Kemp Land, Antarctica. Marine Mammal Science, 15(1), 193-198.
- Ropert-Coudert Y, Hindell MA, Phillips R, Charrassin JB, Trudelle L, Raymond B (2014) Biogeographic patterns of birds and mammals. In: De Broyer C & Koubbi P (eds) The

- Biogeographic Atlas of the Southern Ocean. Scientific Committee on Antarctic Research, http://atlas.biodiversity.aq, pp 364 387.
- Ross RM, Quetin LB (1983) Spawning frequency and fecundity of the Antarctic krill *Euphausia superba*. Marine Biology, 77, 201-205.
- SC-CAMLR-XXVII (2008) Report of the Working Group on Ecosystem Monitoring and Management, Annex 4, 175-304.
- SC-CAMLR-XXX (2011) Report of the Workshop on Marine Protected Areas, Annex 6, 259-311.
- SC-CAMLR-XXXI (2012) Report of the thirty-first meeting of the Scientific Committee. Hobart, Australia, 22-26 October, 406 pp.
- SC-CAMLR-XXXII (2013) Report of the thirty-second meeting of the Scientific Committee. Hobart, Australia, 21-25 October, 342 pp.
- SC-CAMLR-XXXII/03 (2013) Report of the Working Group on Ecosystem Monitoring and Management, Annex 5, 155-219.
- SC-CAMLR-XXXII/BG/07 (2013) Progress report on the scientific data compilation and analyses in support of the development of a CCAMLR MPA in the Weddell Sea (Antarctica). Delegation of Germany, 29 pp.
- SC-CAMLR-XXXIII (2014) Report of the thirty-third meeting of the Scientific Committee. Hobart, Australia, 20-24 October, 397 pp.
- SC-CAMLR-XXXIII/BG/02 (2014) Scientific background document in support of the development of a CCAMLR MPA in the Weddell Sea (Antarctica) Version 2014. Delegation of Germany, 110 pp.
- Schall E (2013) Compilation of a call catalogue for Antartic killer whales (*Orcinus orca*) Ecotype C. University of Bremen, Bremen, 83 pp.
- Scheidat M, Friedlaender A, Kock K-H, Lehnert L, Boebel O, Roberts J, Williams R (2011) Cetacean surveys in the Southern Ocean using icebreaker-supported helicopters. Polar Biology, 34, 1513-1522.
- Schloss IR, Abele D, Moreau S, Demers S, Bers AV, González O, Ferreyra G (2012). Response of phytoplankton dynamics to 19-year (1991–2009) climate trends in Potter Cove (Antarctica). Journal of marine Systems, 92, 53-66, doi:10.1016/j.jmarsys.2011.10.006.
- Schnack-Schiel SB, Haas C, Michels J, Mizdalski E, Schünemann H, Steffens M, Thomas DN (2008) Copepods in sea ice of the western Weddell Sea during austral spring 2004. Deep-Sea Res Part II, 55, 1056-1067.
- Schofield O, Ducklow HW, Martinson DG, Meredith MP, Moline MA, Fraser WR (2007) How do polar marine ecosystems respond to rapid climate change? Science, 328, 1520; doi: 10.1126/science.1185779.
- Schreer JF, Kovacs KM (1997) Allometry of diving capacity in air-breathing vertebrates. Canadian Journal of Zoology, 75, 339-358.
- Schröder M, Fahrbach E (1999) On the structure and the transport of the eastern Weddell Gyre. Deep Sea Research I, 46, 501-527.
- Schröder M, Hellmer HH, Absy JM (2002) On the near-bottom variability in the northwestern Weddell Sea, Deep-Sea Research II, 49(21), 4767-4790.
- Schrödl M (2006) Antarctic Mollusks. Part 8. Melanella karolinae sp.nov., Melanella nilae sp.nov. and Hemiaclis katrinae sp.nov. three further bathyal-abyssal Eulimids from the Antarctic. Club Conchylia Informationen, 37, 45-49.
- Schrödl M, Bohn JM, Brenke N, Rolán E, Schwabe E (2011) Abundance, diversity, and latitudinal gradients of southeastern Atlantic and Antarctic abyssal gastropods. Deep-Sea Research Part II: Topical Studies in Oceanography, 58, 49-57.
- Schüller M, Ebbe B, Wägele J-W (2009) Community structure and diversity of polychaetes (Annelida) in the deep Weddell Sea (Southern Ocean) and adjacent basins. Marine Biodiversity DOI 10.1007/s12526-009-0009-4.
- Schwabe E, Engl W (2008) Description of two new species of the genus *Brookula* Iredale, 1912 (Mollusca, Gastropoda, Skeneidae) from the Antarctic sector of the South Atlantic Ocean. Zootaxa, 1866, 187-204.
- Schwabe E, Bohn JM, Engl W, Linse K, Schroedl M (2007) Rich and rare first insights into species diversity and abundance of Antarctic abyssal Gastropoda (Mollusca) Deep-Sea Research II, 54, 1831-1847.

- Schwegmann S (2012) Interannual and decadal variability of sea ice drift, concentration and thickness in the Weddell Sea, Reports on Polar Research 648, 169pp.
- Schwegmann S, Timmermann R, Gerdes R, Lemke, P (2013) Summer sea ice concentration changes in the Weddell Sea and their causes. In: Grosfeld K, Lohmann G, Wolf-Gladrow D, Unnithan V, Notholt J, Wegner A (eds) Earth System Science: Bridging the Gaps between Disciplines Perspectives from a Multi-disciplinary Helmholtz Research School, SpringerBriefs in Earth System Science, Heidelberg, Springer, 138 p., ISBN: ISBN 978-3-642-32234. doi:10.1007/978-3-642-32235-8.
- Sekiguchi K, Klages N, Findlay K, Best PB (1993) Feeding habitats and possible movements of southern bottlenose whales (*Hyperoodon planifrons*). Proceedings of the NIPR Symposium on Polar Biology, 6, 84-97.
- Sekiguchi K, Olavarria C, Morse L, Olson P, Ensor P, Matsuoka K, Pitman RL, Findlay K, Gorter U (2006) The spectacled porpoise (*Phocoena dioptrica*) in Antarctic waters. Journal of Cetacean Research and Management, 8, 265-271.
- Siegel V (1982) Investigations on krill (*Euphausia superba*) in the southern Weddell Sea. Meeresforschung, 29, 244-252.
- Siegel V (1985) On the fecundity of Antarctic krill, *Euphausia superba* (Euphausiacea). Archiv für Fischereiwissenschaft, 36, 185–193.
- Siegel V (1988) A concept of seasonal variation of krill (*Euphausia superba*) distribution and abundance west of the Antarctic Peninsula. In: Sahrhage D (ed) Antarctic Ocean and Resources Variability. Springer, Berlin Heidelberg, 219-230.
- Siegel V (2012) Krill stocks in high latitudes of the Antarctic Lazarev Sea: seasonal and interannual variation in distribution, abundance and demography. Polar Biology, 35(8), 1151-1177.
- Siegel V, Piatkowski U (1990) Variability in the macrozooplankton community off the Antarctic Peninsula. Polar Biology, 10, 373-386.
- Siegel V, Skibowski A, Harm U (1992) Community structure of the epipelagic zooplankton community under the sea-ice of the northern Weddell Sea. Polar Biology, 12, 15-24.
- Siegel V, Loeb V (1995) Recruitment of Antarctic krill *Euphausia superba* and possible causes for its variability. Marine Ecology Progress Series, 123, 45–56.
- Simmonds MP, Isaac SJ (2007) The impacts of climate change on marine mammals: early signs of significant problems. Oryx, 41, 19-26.
- Siniff DB, Garrott RA, Rotella YJ, Fraser WR, Ainley DG (2008) Projecting the effects of environmental change on Antarctic seals. Antarctic Science, 20, 425–435.
- Širović A, Hildebrand JA, Wiggins SM, McDonald MA, Moore SE, Thiele D (2004) Seasonality of blue and fin whale calls and the influence of sea ice in the Western Antarctic Peninsula. Deep Sea Research Part II: Topical Studies in Oceanography, 51, 2327-2344.
- Širović A, Hildebrand J, Thiele D (2006) Baleen whales in the Scotia Sea during January and February 2003. Journal of Cetacean Research and Management, 8(2), 161-171.
- Skinner JD, Klages NTW (1994) On some aspects of the biology of the Ross seal *Ommatophoca rossii* from King Haakon VII Sea, Antarctica. Polar Biology, 14, 467-472.
- Smetacek V, Scharek R, Gordon LI, Eicken H, Fahrbach E, Rohard G, Moore S (1992) Early spring phytoplankton blooms in ice platelet layers of the southern Weddell Sea, Antarctica. Deep-Sea Research, 38, 153-168.
- Smetacek V, Klaas C, Strass VH, Assmy P, Montresor M, Cisewski B, Savoye N, Webb A, d'Ovidio F, Arrieta JM, Bathmann U, Bellerby R, Berg GM, Croot P, Gonzalez S, Henjes J, Herndl GJ, Hoffmann LJ, Leach H, Losch M, Mills MM, Neill C, Peeken I, Röttgers R, Sachs O, Sauter E, Schmidt MM, Schwarz J, Terbruggen A, Wolf-Gladrow D (2012) Deep carbon export from a Southern Ocean iron-fertilized diatom bloom. Nature 487, 313-319, doi:10.1038/nature11229.
- Southwell C (2003) Haul-out behaviour of two Ross seals off eastern Antarctica. Antarctic Science, 15, 257-258.
- Southwell C (2005a) Diving behaviour of two Ross seals off east Antarctica. Wildlife Research, 32, 63-65.
- Southwell C (2005b) Optimising the timing of visual surveys of crabeater seal abundance: haulout behaviour as a consideration. Wildlife Research, 32, 333-338.

- Southwell C, Borchers D, Paxton CGM, Burt L & de la Mare W (2007) Estimation of Detection Probability in Aerial Surveys of Antarctic Pack-Ice Seals. Journal of Agricultural, Biological, and Environmental Statistics, 12, 41-54.
- Southwell C, Paxton CGM, Borchers D, Boveng P, Nordøy ES, Blix AS (2008) Estimating population status under conditions of uncertainty: the Ross seal in east Antarctica. Antarctic Science, 20, 123-133.
- Southwell C, Bengtson J, Bester MN, Shytte Blix A, Bornemann H, Boveng P, Cameron M, Forcada J, Laake J, Nordøy E, Plötz J, Rogers T, Steinhage D, Stewart B, Trathan P (2012) A review of data on abundance, trends in abundance, habitat use and diet of ice-breeding seals in the Southern Ocean. CCAMLR Science, 19, 26 pp.
- Spreen G, Kaleschke L, Heygster G (2008) Sea ice remote sensing using AMSR-E 89-GHz channels. Journal of Geophysical Research-Oceans, 113: C02S03, doi:10.1029/2005JC003384.
- Stafford KM, Bohnenstiehl DR, Tolstoy M, Chapp E, Mellinger DK, Moore SE (2004) Antarctic-type blue whale calls recorded at low latitudes in the Indian and eastern Pacific Oceans. Deep Sea Research Part I: Oceanographic Research Papers, 51(10), 1337-1346.
- Stewart BS, Leatherwood S (1985) Minke whale *Balaenoptera acutorostrata* Lacépède, 1804. In: Ridgeway SH, Harrison R (eds), Handbook of Marine Mammals. Academic Press, London. 91-136.
- Stammerjohn SE, Martinson DG, Smith RC, Yuan X, Rind D (2008) Trends in Antarctic annual sea ice retreat and advance and their relation to El Niño—southern oscillation and southern annular mode variability. Journal of Geophysical Research, 113 (C03S90), doi:10.1029/2007JC004269.
- Storch D, Menzel L, Friickenhaus S, Pörtner H-O (2014) Climate sensitivity across marine domains of life: limits to evolutionary adaptation shape species interactions. Global Change Biology, 20, 3059-3067; doi: 10.1111/gcb.12645.
- Takahashi T, Sutherland SC, Wanninkhof R, Sweeney C, Feely RA, Chipman DW et al. (2009) Climatological mean and decadal change in surface ocean pCO2, and net sea—air CO2 flux over the global oceans. Deep Sea Research Part II: Topical Studies in Oceanography, 56(8), 554-577, doi:10.1016/j.dsr2.2008.12.009.
- Thatje S, Anger K, Calcagno JA, Lovrich GA, Pörtner H-O, Arntz WE (2005) Challenging the cold: crabs re-conquer the Antarctic. Ecology, 86 (3), 619-625.
- Thiele D, Gill P (1999) Cetacean observations during a winter voyage into Antarctic sea ice south of Australia. Antarctic Science, 11(1), 48-53.
- Thiele D, Hofmann E, Friedlaender A, Moore S, McDonald M (2001) Preliminary report on IWC-GLOBEC collaborative research in the Western Antarctic Peninsula Study Area, Mar-Jun 2001. IWC Scientific Committee document SC/53/E8, 10 pp.
- Thomas DN, Dieckmann G (2003) Sea Ice: An introduction to its Physics, Chemistry, Biology and Geology. Thomas DN, Dieckmann G (eds), Oxford, UK, Backwell Publishing, 402 pp.
- Thomas JA, Leatherwood S, Evans WE, Jehl JR Jr, Awbrey FT (1981) Ross Sea killer whale distribution, behavior, color pattern and vocalizations. Antarctic Journal of the United States, 157-158.
- Thorpe SE, Murphy EJ, Watkins JL (2007) Circumpolar connections between Antarctic krill (*Euphausia superba* Dana) populations: investigating the roles of ocean and sea ice transport. Deep-Sea Research I, 54, 792-810.
- Timmermann R, Beckmann A, Hellmer HH (2001) The role of sea ice in the fresh water budget of the Weddell Sea, Annals of Glaciology, 33, 419-424.
- Tormosov DD, Mikhaliev YA, Best PB, Zemsky VA, Sekiguchi K, Brownell RL Jr (1998) Soviet catches of southern right whales *Eubalaena australis*, 1951–1971. Biological data and conservation implications. Biological Conservation, 86(2), 185-197.
- Tosh CA, Bornemann H, Ramdohr S, Schröder M, Martin T, Carlini A, Plötz J, Bester MN (2009) Adult male southern elephant seals from King George Island utilize the Weddell Sea, Antarctic Science, 21, 113-121.
- Trathan PN, Ballard G (2013) The Adélie penguin. In: Boersma PD, Borboroglu PG (eds) Biology and conservation of the world's penguins. University of Washington Press, Seattle.
- Trathan PN, Agnew D (2010) Climate change and the Antarctic marine ecosystem: an essay on management implications. Antarctic Science, 22, 387-398.

- Trathan PN, Croxall JP, Murphy EJ (1996) Dynamics of Antarctic penguin populations in relation to the inter-annual variability in sea-ice distribution. Polar Biology, 16, 321-330.
- Trathan PN, Fretwell PT, Stonehouse B (2011) First recorded loss of an emperor penguin colony in the recent period of Antarctic regional warming: implications for other colonies. PLoS ONE 6, e14738.
- Turner J, Colwell SR, Marshall GJ, Lachlan-Cope TA, Carleton AM, Jones PD, Lagun V, Reid PA, Iagovinka S (2005) Antarctic climate change during the last 50 years. International Journal of Climatology, 25, 279–294. doi:10.1002/joc.965.
- Turner J, Hosking JS, Phillips T, Marshall GJ (2013) Temporal and spatial evolution of the Antarctic sea ice prior to the September 2012 record maximum extent. Geophysial Research Letters, 40, 5894-5898, doi: 10.1002/2013GL058371.
- Van Franker JA (1992) Top predators as indicators for ecosystem events in the confluence zone and marginal ice zone of the Weddell and Scotia Seas, Antarctica, November 1988 to January 1989 (EPOS Leg 2). Polar Biology, 12, 93-102.
- Van Franeker JA (1996) Pelagic distribution and numbers of the Antarctic Petrel Thalassoica antarctica in the Weddell Sea during spring. Polar Biology, 16, 565-572.
- Van Francker JA, Gavrilo M, Mehlum F, Veit RR, Woehler EJ (1999) Distribution and abundance of the Antarctic Petrel. Waterbirds, 22, 14-28.
- Van Franeker JA, Williams R, Imber MJ, Wolff WJ (2001) Diet and foraging ecology of Southern Fulmar *Fulmarus glacialoides*, Antarctic Petrel *Thalassoica antarctica*, Cape Petrel Daption capense and Snow Petrels *Pagodroma nivea* ssp on Ardery Island, Wilkes Land, Antarctica.. Chapter 11 (58pp) in: van Franeker JA, Mirrors in ice. PhD-Thesis, University of Groningen. Alterra, Texel. ISBN 90-367-1352-8.
- Van Heuven SM, Hoppema M, Jones EM, de Baar HJ (2014) Rapid invasion of anthropogenic CO2 into the deep circulation of the Weddell Gyre. Philosophical Transactions of the Royal Society of London A: Mathematical, Physical and Engineering Sciences, 372: 20130056, doi:10.1098/rsta.2013.0056.
- Van Opzeeland I, Van Parijs SM, Bornemann H, Frickenhaus S, Kindermann L, Klinck H, Plötz J, Boebel O (2010) Acoustic ecology of Antarctic pinnipeds. Marine Ecology Progress Series, 414, 267-291.
- Van Opzeeland I, Van Parijs SM, Kindermann L, Burkhardt E, Boebel O (2013) Calling in the cold: pervasive acoustic presence of humpback whales (*Megaptera novaeangliae*) in Antarctic coastal waters. PLoS ONE, 8(9), e73007. doi:10.1371/journal.pone.0073007.
- Vanhove S, Vermeeren H, Vanreusel A (2004) Meiofauna towards the South Sandwich Trench (750-6300m), focus on nematodes. Deep-Sea Research II, 51, 1665-1687.
- Van Waerebeek K, Leaper R, Baker AN, Papastavrou V, Thiele D (2004) Odontocetes of the Southern Ocean Sanctuary. IWC Scientific Committee document SC/56/SOS1, July 2004, Sorrento, Italy, 25 pp.
- Viblanc VA, Smith AD, Gineste B, Groscolas R (2012) Coping with continuous human disturbance in the wild: insights from penguin heart rate response to various stressors. *BMC Ecology*, 12, 10, doi: 10.1186/1472-6785-12-10.
- Vincx M, Bett BJ, Dinet A, Ferrero T, Gooday AJ, Lambshead PJD, Pfannkuch, O, Soltwedel T, Vanreusel A (1994) Meiobenthos of the deep northeast Atlantic: a review. Advances in Marine Biology, 30, 1-88.
- Visser IN, Smith TG, Bullock ID, Green GD, Carlsson OGL, Imberti S (2008) Antarctic Peninsula killer whales (*Orcinus orca*) hunt seals and a penguin on floating ice. Marine Mammal Science, 24(1), 225-234.
- Voß J (1988) Zoogeographie und Gemeinschaftsanalyse des Makrozoobenthos des Weddellmeeres (Antarktis). Berichte zur Polarforschung, 45, 1–145.
- Watanabe Y, Bornemann H, Liebsch N, Plötz J, Sato K, Naito Y, Miyazaki N (2006) Seal-mounted cameras detect invertebrate fauna on the underside of an Antarctic ice shelf. Marine Ecology Progress Series, 309, 297-300.
- Whitehead H (2002) Sperm whale *Physeter macrocephalus*. In: Perrin WF, Würsig B, Thewissen JGM (eds), Encyclopedia of Marine Mammals. Academic Press, London, 1165-1172.
- Whitehouse MJ, Meredith MP, Rothery P, Atkinson A, Ward P, Korb RE (2008) Rapid warming of the ocean around South Georgia, Southern Ocean, during the 20th century: forcings,

- characteristics and implications for lower trophic levels. Deep Sea Research I, 55, 1218-1228, doi:10.1016/j.dsr.2008.06.002.
- Whitehouse PL, Bentley MJ, Le Brocq AM (2012a). A deglacial model for Antarctica: geological constraints and glaciological modelling as a basis for a new model of Antarctic glacial isostatic adjustment. Quaternary Science Reviews, 32, 1-24.
- Whitehouse PL, Bentley MJ, Milne GA, King MA, Thomas ID (2012b). A new glacial isostatic adjustment model for Antarctica: calibrated and tested using observations of relative sea-level change and present-day uplift rates. Geophysical Journal International, 190, 1464-1482.
- Willen E (2009) Nyxis rostrocularis, a new genus and species of Paranannopinae Por, 1986 (Copepoda, Harpacticoida) from the Southern Atlantic deep sea. Zootaxa, 2096, 299-312.
- Williams GD, Nicol S, Aoki S, Meijers AJS, Bindoff NL, Iijima Y, Marsland SJ, Klocker A (2010) Surface oceanography of BROKE-West, along the Antarctic margin of the south-west Indian Ocean (30-80°E). Deep-Sea Research II, 57, 738-757.
- Williams R, Kelly N,, Boebel O, Frielaender AS, Herr H, Kock K-H, Lehnert, LS, Maksym T, Roberts J, Scheidat M, Siebert U, Brierley AS (2014) Counting whales in a challenging, changing environment. Scientific Reports, 4, 4170.
- Wittmann A, Pörtner H-O (2013) Sensitivities of extant animal taxa to ocean acidification. Nature Climate Change, 3, 995-1001; doi: 10.1038/NCLIMATE1982.
- Woodward G, Benstead JP, Beveridge OS, Blanchard J, Brey T, Brown L, Cross WF, Friberg N, Ings TC, Jacob U, Jennings S, Ledger ME, Milner AM, Montoya JM, Pichler DE, O'Gorman E, Petchey OL, Olesen JM, Reuman DC, Thompson MS, Van Veen FJF, Yvon-Durocher G (2010) Ecological networks in a changing climate. Advances in Ecological Research, 42, 71-138, doi: 10.1016/S0065-2504(10)42002-4
- Zwally HJ, Comiso JC, Parkinson CL, Cavalieri DJ, Gloersen P (2002) Variability of Antarctic sea ice 1979-1998, Journal of Geophysical Research, 107, doi:10.1029/2000JC000733.