
Puerto Rico Water Resources and Environmental Research Institute

Watershed Symposium Marzo 10, 2022 Dr. Walter Silva Director and PI





About Us

The Water Resources and Environmental Research Institute is one of 54 similar research centers in the States, DC, Puerto Rico, Virgin Islands, and Guam/Federated States of Micronesia.

It was established in 1964 by the Water Resources Research Act and presently operating under Section 104B of the Water Research and Development Act of 1984 (P.L. 98-242).



Objectives

Plan, conduct, and facilitate competent research that foster...

- Entry of new research scientists into the water resources and environmental fields.
- Training and education of future water scientists, engineers, and technicians.
- Preliminary exploration of new ideas that address water problems or expand understanding of water and water-related phenomena.
- Dissemination of research results to water managers, professional community, and the public.





PRWRERI Externally funded by...

- ► USGS
- ► USEPA
- ► USCoE
- ► USDA-NRCS
- ► FEMA

- PRASA
- PREQB
- PRDNER
- PRPB
- CARICOOS
- Municipalities

- Private
 - citizens
- Private
 - Professional
 - Firms
- Commerce
- Industry

WRRI 104B RESEARCH PROGRAM Research Interest

- 1. Natural disasters: Extreme events.
- 2. Water quality: TMDL's, health agents
- 3. Climatologic effects on water resources. Local & regional effects.
- 4. Definition, effects and prediction of droughts
- 5. Surface water: Urban runoff, river engineering.
- ▶ 6. Erosion and sediment transport.
- 7. Water supply and distribution systems.
- ▶ 8. Design of water treatment processes.
- 9. Groundwater

- 10. Storm and wastewater infrastructure for tropical areas.
- 11. Watershed and water sources management.
- ▶ 12. Aquatic ecosystems.
- 13. Development of education programs.
- 14. Strategies for reforestation and effects on Low Flows.
- 15. Estuaries and associated wetlands.
- 16. Use of sinkholes as drainage systems.
- 17 Economic solutions to water problems.





Research Interest



WATER AND WASTEWATER (W&WW) TREATMENT



SURFACE WATER QUALITY



104B RESEARCH PROGRAM Atrazine and glyphosate monitoring in surface water bodies in the Western Region of Puerto Rico



Scope



Develop and establish a database for water quality parameters including herbicides such as atrazine and glyphosate in different waters streams passing near or throughout crop and farm sites in the western region of PR.

Tasks

Select and identify crop and farm sites with water streams to be monitored.

Establish a monitoring protocol and frequency.

Establish and develop appropriate techniques/protocols for the detection/quantification of our target contaminants (these substances will be atrazine and glyphosate).

Train the people (graduate and undergraduate students) that will be executing the water sampling, monitoring and analyses.

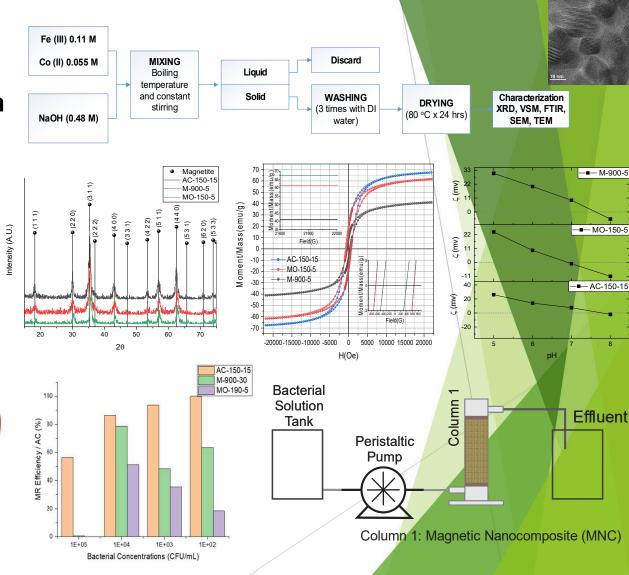
104B RESEARCH PROGRAM

Synthesis and Characterization of Biopolymer-based Magnetic Nanocomposites for Water Disinfection

Identify an alternative approach, involving a magnetic nanocomposite with the combined capacity to remove inorganic, organic and biological pollutants from water.

Bacteria

Cobalt Ferrite Nanoparticle

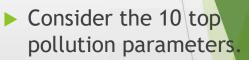


104В RESEARCH PROGRAM Water Quality Index for Surface Streams in Puerto Rico

WQI	Condition	Color Code
90-100	Good	GREEN
70-90	Moderate	BLUE
30-70	Average	
15-30	Caution	ORANGE
0-15	Poor	RED







- Water quality experts consulted using the Delphi method.
- Allows monitoring of WQ changes with time.

$$VQI = \left(1 - N + \sum_{i=1}^{n} S_i^{-2.5}\right)$$



104B Research Program




Field Demonstration of Removal of MS2 Bacteriophage and *Bacillus subtilis* with a <u>Solar-powered</u> Engineered Experimental Drum Filtration and <u>D</u>isinfection (SEED) Unit

Surface Water Quality

- Non-point pollutant sources identification
- Optimization techniques for waste allocation
- Pollutant transport simulation
- Pollution prevention

Research Interest (other topics)





Erosion and Sediment

Hydrologic/Hydraulic modeling

Research Interest



Batis maritima

Sessivium portulacastrum

Paspalum vaginatum.

Demonstration project using recommended flat salt species for Puerto Rico as vegetative erosion protection method at the coastal area of Boquerón Wildlife Refuge (BWR) in Cabo Rojo, Puerto Rico.

Coastal Erosion Control

Using halophytic plants to helps coastal landowners preventing soil erosion USDA-NRCS Caribbean, Conservation Innovation Grants



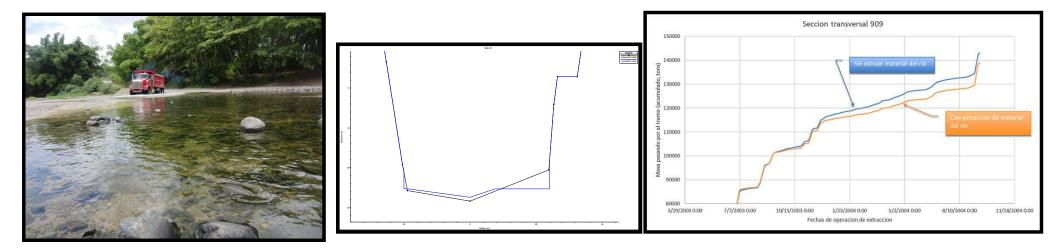




Río Grande de Loíza, San Lorenzo

Dredging and River Mining Operations:

Extracción de materiales del Río Loíza en San Lorenzo, Puerto Rico



Modeling of dredging for sustainable river mining

Dredging and River Mining Operations

Extracción de materiales del Río Loíza en San Lorenzo, Puerto Rico



Modelación Hidráulica para la Extracción Sostenible de Agregados para Construcción provenientes de ríos aluviales X Seminario: La Sostenibilidad un Punto de Encuentro, Institución Universitaria Colegio Mayor de Antioquia, Medellin, Colombia, 2018.



Field survey at Lajas Valley Irrigation System

- Algorithm to analyze and design hydraulic structures within a channel system, such as lateral weirs, sluice gates and inverted siphons.
- Applied to irrigation systems or channel networks.

Hydraulic Modeling of complex channel irrigation systems

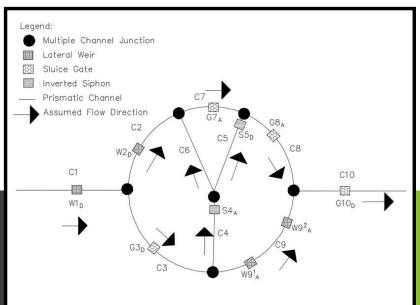

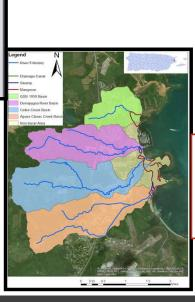
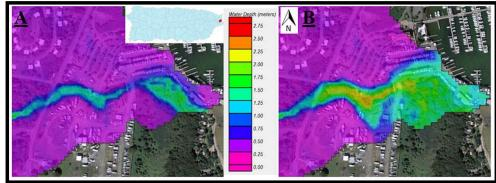


Figure 7.3. Schematic of the complex channel network system.

Santiago-Collazo, Felix and Silva-Araya, Walter, Computational Model for Gradually Varied Flow in Channel Networks with Hydraulic Structures, Journal of Irrigation and Drainage Engineering 2019, 145(6), DOI: 10.1061/(ASCE)IR.1943-4774.0001388.







Maximum flood depth for the different flooding scenario at the Demajagua River watershed.

- A) Without storm surge inland penetration.
- B) Considering storm surge inland penetration.

CARICOOS

Dynamic Modeling of Surface Runoff and Storm Surge during Hurricane and Tropical Storm Events

- Determined coastal flood levels caused by the combination of storm surge and surface runoff.
- Coupled: A Waves Nearshore model and the Advanced Circulation (ADCIRC) with a 2D hydrologic model Gridded Surface Subsurface Hydrologic Analysis (GSSHA) using radar precipitation.
- The method was applied to delineate the flood zone affected by Hurricane Georges (1998) in the east coast of Puerto Rico.

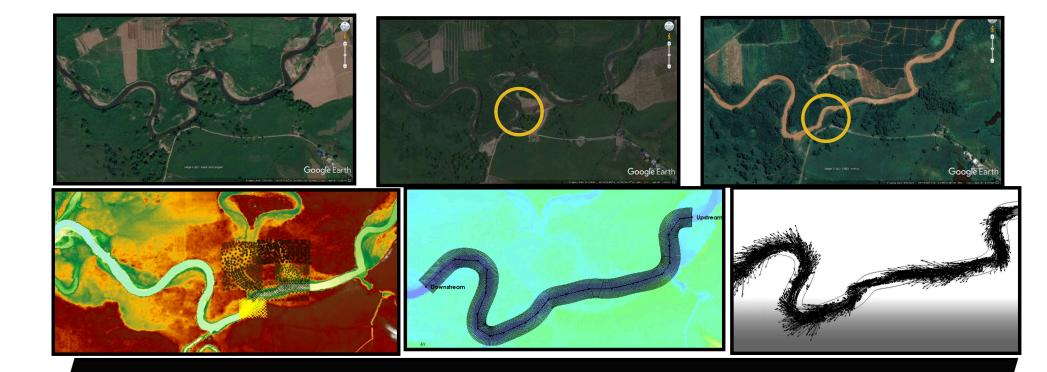
Meander evolution in watershed flood plains

The project objective is to study meander migration in the lower valley of the Añasco river by using field data and state-of-the-art movable boundary models capable of simulating meander evolution.










Meander evolution in watershed flood plains

- Localized study at PRASA's raw water intake in Añasco River.
- On going project



Alternativas para controlar presiones en sistemas de bombeo del Rio Añasco y Rio Culebrinas Proponer medidas de protección contra presiones transitorias durante el arranque y la parada de las bombas en los sistemas de abasto de aguas crudas ubicados en el Río Grande de Añasco y el Río Culebrinas.


El proyecto incluye tres sistemas de bombeo que suplen aguas crudas a las plantas de Miradero, Montaña y Culebrinas.

Other Topics

- Multi-objective optimization for decision making.
- Sustainable watershed management.
- Renewable power generation
- Solar distillation technology

Research Interest





Contributions of PRWRERI to water resources regulations in Puerto Rico

- Guías para la Elaboración de Estudios Hidrológicos -Hidráulicos
- Guías para la Elaboración de Estudios de Transporte de Sedimentos para la Extracción de Materiales de los Rios de Puerto Rico
- Reglamento para el Diseño, Criterios de Operación y mantenimiento de Sistemas de Alcantarillados Pluviales en Puerto Rico

Request for Proposals

The Puerto Rico Water Resources and Environmental Research Institute (PRWRERI) has issue the Request for Proposal for the Water Resources Research Institutes 104b Program for Fiscal Year 2022.

The deadline for submitting your application is April 13, 2022, at 4:30 pm.

This year, three projects will be funded.

Each award is expected to be maximum of \$22,000.

For more information contact us at prwreri@upr.edu.

Access the full RFP below: http://prwreri.uprm.edu/documents/PRWRERI104b.pdf PUERTO RICO WATER RESOURCES AND ENVIRONMENTAL RESEARCH INSTITUTE REQUEST FOR PROPOSAL FY 2022

U.S. Geological Survey STATE WATER RESOURCES RESEARCH INSTITUTE PROGRAM

> under Section 104B of the Water Resources Research Act of 1984, as Amended



APPLICATION PACKAGE CLOSING DATE: APRIL 13, 2022, 11:59 PM

Contact us

- Dr. Walter Silva, Director
 Tel. (787) 832-4040 ext. 5901
 Email: prwreri@uprm.edu Walter.silva2@upr.edu
 - http://prwreri.uprm.edu





