


# SEAMOUNTS OF THE BALEARIC ISLANDS | 2010

Proposal for a Marine Protected Area in the Mallorca Channel (Western Mediterranean)








# SEAMOUNTS OF THE BALEARIC ISLANDS | 2010

Proposal for a Marine Protected Area in the Mallorca Channel (Western Mediterranean)

# CONTENTS

Red mullet (Mullus surmuletus). Balearic Islands. © OCEANA/ Juan Cuetos



INTRODUCTION	5
SEAMOUNTS OF THE BALEARIC PROMONTORY	9
ightarrow The seamounts of the Mallorca Channel	
ightarrow Oceanographic characteristics	
ightarrow Ecological characteristics	
ightarrow Oceana samplings	
- Other species of interest in the area	
<ul> <li>Habitats and communities in the Mallorca Channel</li> </ul>	
ightarrow Economic activities and threats	
THE IMPORTANCE OF PROTECTING SEAMOUNTS	39
CONCLUSION AND PROPOSAL FOR A NATIONAL MARINE PARK OF	
THE SEAMOUNTS OF THE MALLORCA CHANNEL	47
REFERENCES	53



*Oceana Ranger* crewmembers lowering the ROV into the Mallorca Channel. © OCEANA/ Iñaki Relanzón



# INTRODUCTION

Seamounts, usually of volcanic origin, are underwater elevations that are either isolated or join together to form archipelagos. These structures rise above the surrounding seabeds and constitute unique habitats in seas and oceans around the world. These submarine structures have different names depending on their height, where seamounts rise over 1,000 meters from the seabed; mounts rise between 500 and 1,000 meters and banks rise to a maximum of 500 meters. The popular names given to these structures do not always follow the same criteria, and the denominations given to them take into account not only their height but also their typology, including elevations, mounts, banks, hills, mounds, mountains, volcanoes or ridges.

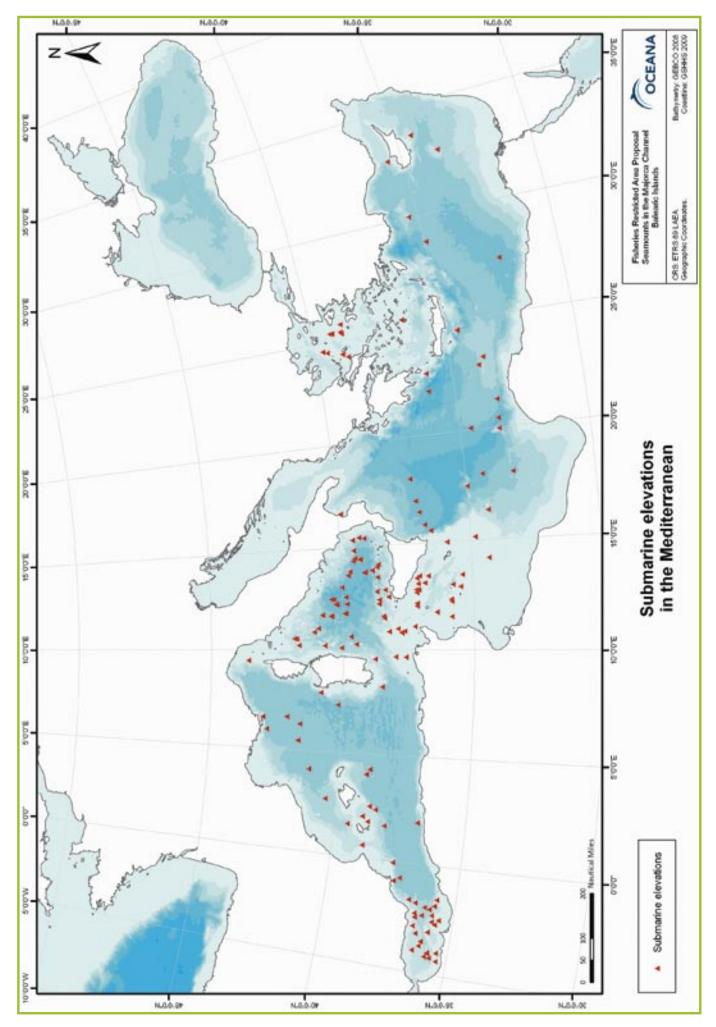
Seamounts harbour high levels of biodiversity and constitute a refuge for marine life because their isolated location in deep waters causes a change in ocean currents that leads to upwellings of nutrients. Thanks to increased productivity in adjoining waters, these elevations are veritable marine biodiversity "hotspots". They attract large schools of fish and groups of sharks, cetaceans, and marine turtles and birds, present high levels of endemism<sup>1</sup> and harbour species of commercial interest. As such, these areas are both ecologically and economically valuable.

Estimates point to the existence of at least 100,000 seamounts worldwide<sup>2</sup>, although this figure could increase significantly if smaller elevations were taken into account. A variety of international research projects focus on these elevations, given their importance for biodiversity and economy on a global scale, making their protection an urgent matter.

Over 150 seamounts have been identified in the Mediterranean, with representation of all the classifications mentioned above according to type and height. Of these, at least 59 rise over 1,000 meters above the surrounding seabed<sup>3</sup> and as such, are considered true seamounts. One of the most prominent elevations is the Eratosthenes seamount, located SW of Cyprus, in the eastern Mediterranean. At roughly 2,000 meters high, this seamount starts at a depth of 2,700 m. and its peak is located at -690 m. deep<sup>4</sup>.

The highest concentration of these types of elevations occurs in the Alboran and Tyrrhenian Seas, as well as in the Central Mediterranean.

Proposal for a Marine Protected Area in the Mallorca Channel (Western Mediterranean)






Launching the ROV over Emile Baudot from the *Marviva Med* oceanographic research vessel during Oceana's Mediterranean expedition in 2008. © OCEANA/ Carlos Minguell

6×

l EMS



# SEAMOUNTS OF THE BALEARIC PROMONTORY

In the Western Mediterranean, the highest concentration of seamounts occurs in the Alboran Sea and adjoining areas, as is the case of Seco de los Olivos seamount off Almeria or the seamounts and volcanic cones off Alboran. The LIFE+INDEMARES project focuses on these mounts and from 2009 to 2013 the project will study 10 Spanish marine areas for their inclusion in the Natura 2000 network, along with other areas of special ecological interest.

Currently, there are 10 named seamounts in the Balearic promontory or adjoining areas: Four are in the Mallorca Channel (Emile Baudot, Ausias March, Ses Olives and Guyot Bel), one is in the Ibiza Channel (Xabia), one is south of Formentera (Prunnes), one is north of Mallorca (Cresques), one is north of Ibiza (Morrot de Sa Dragonera) and two are south of the Menorca canyon (Jaume 1 and Colom), although other seamounts are pending designation.

## THE SEAMOUNTS OF THE MALLORCA CHANNEL

The seamounts in the Mallorca Channel are especially unique: Emile Baudot, Ausias March and Ses Olives are located in the heart of the Mallorca Channel, between the islands of Ibiza, Formentera and Mallorca. Furthermore, up to 118 pinnacles were identified near Emile Baudot, forming a veritable volcanic field<sup>5</sup>.

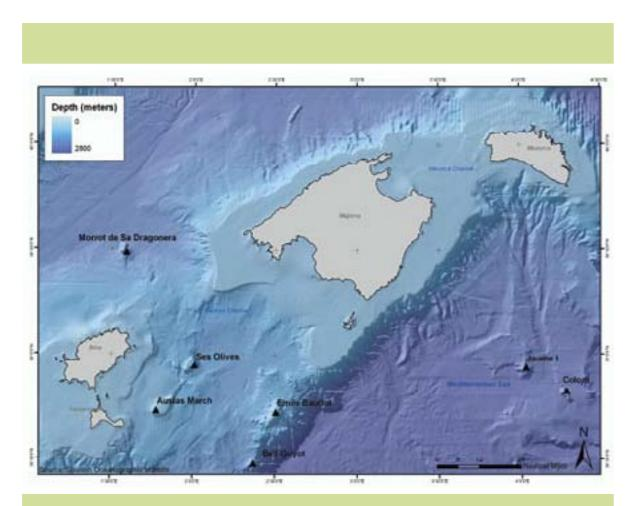


Figure 1. Location of the seamounts in the Mallorca Channel.

# Proposal for a Marine Protected Area in the Mallorca Channel (Western Mediterranean)

The peaks of two of these mounts, Emile Baudot and Ausias March, are located at a depth which allows the development of red algae.



Shamefaced crab (Calappa granulata). © OCEANA



Tunicate (Salpa maxima). © OCEANA



Cerianthid (*Cerianthus membranaceus*). © OCEANA

## Emile Baudot

This is the southernmost of the three seamounts. It is located roughly 40 nautical miles SW of the Cabrera archipelago at  $38^{\circ}42$ 'N and  $002^{\circ}20$ 'E. Of volcanic origin, this seamount is found W of the Cabrera canyon, atop the crest of the Emile Baudot escarpment, from which the seabed falls almost vertically to over 2,000 meters deep. Both the seamount and the escarpment have been the subject of various geological studies<sup>6</sup>.

## Ausias March

Continental in origin, it is located roughly 10nm ENE of Formentera at 38° 44'N and 001° 48'E. It extends between 90 and 120 meters deep and from there, it falls softly down to 400 meters, and continues falling more slowly after that.

### Ses Olives

Located 20 nautical miles E of Ibiza, at 38°.57'N and 002°.00'E, it is the smallest of the seamounts of the Mallorca Channel, although it is located in the deepest waters. Like Ausias March, it is continental in origin.

Tab	Table 1. General characteristics of the seamounts in the Mallorca Channel				
	Coordinates	Distance from coast	Average depth at base	Approximate height	Approximate peak/ base surface are
Emile Baudot	038°42'N 002°30'E	30 mn, SW Cabrera.	700-1,000 m.	>800 m.	20/140 km² [500 km² including volcanic field]
Ausias March	038° 44'N 001° 48'E	9 mn ENE Formentera.	400-500 m.	300 m.	50/100 km²
Ses Olives	038° 57'N 002° 00'E	18 mn, E Ibiza	600-900 m.	500-600 m.	15/55 km²

# **OCEANOGRAPHIC CHARACTERISTICS**

The waters of the Balearic Islands are located in a transition area between the Western Mediterranean's two main sub-basins<sup>7</sup>: the Algerian basin and the Ligurian-Provencal basin. The colder and more saline Surface Mediterranean Waters (SMW) from the Gulf of Lyons and the warmer less saline Modified Atlantic Waters (MAW) from the south, enter and mix through the channels between islands, making this a hydrographically complex area with strong currents and fronts, as well as *eddies*<sup>8</sup> and variations in salinity between 36.7 and 38 psu (practical salinity units)<sup>9</sup>. These oceanographic conditions are especially strong during the summer, when there is significant stratification, with surface temperatures that can reach 22-27°C in August, compared to the 13-14°C in winter<sup>10</sup>, while summer temperatures at 100 meters depth are usually around 13.0-13.9°C<sup>11</sup>.

Due to these conditioning factors, the Balearic Sea and promontory have special characteristics and the area can be considered isolated from the rest of the western Mediterranean<sup>12</sup>. However, its oceanographic conditions depend largely on the processes that occur in the rest of Europe and are strongly tied to meteorological changes and how these influence the water's conditioning factors, such as temperature, salinity or nutrients<sup>13</sup>. In fact, processes of cold, deep water formations<sup>14</sup> may occur and temporarily alter the usual patterns of exchange between water masses.

Furthermore, population dynamics of some commercial species, like hake (*Merluccius merluccius*) and red shrimp (*Aristeus antennatus*), fluctuations in recruitment success, and fishery accessibility have been associated with macro and meso-scale climate regimes that depend on North Atlantic and Mediterranean Oscillation, associated with increased or decreased inflow of colder Western Mediterranean intermediate waters or warmer Levantine intermediate waters<sup>15</sup>.

Although the abundance of plankton in this area is low, it is nevertheless comparable to other Mediterranean oligotrophic areas, with an average of 953-1.842 indiv/m<sup>3</sup> of zooplankton and 5.4 mg dry weight/m<sup>3</sup>, with some peaks in productivity during the inflow of cold, nutrient-rich waters, that are usually over 1,200 indiv/m<sup>3</sup>, but sometimes reach over 5,000-6,000 indiv/m<sup>3</sup>. Copedods are especially prevalent (*Clausocalanus furcatus, C. pergens, C. arcuicornis, C. paululus, Paracalanus parvus, Centropages typicus, Acartia clausi, A. danae, Oncaea mediterranea, Temora stylifera, Oithona plumifera, O. nana, Ctenocalanus vanus, Diaixis hibernica, Neocalanus gracilis, Microsetella sp., Farranula rostrata,* 


Ischnocalanus tenuis, Nannocalanus minor, Conchoecia sp., Calanus helgolandicus, Calocalanus styliremis, Mecynocera clausi, etc.), and may represent 54%-64% of the biomass, followed by cladocerans (Evadne spinifera, E. nordmanni, E. tergestina, Penilia avirostris, Podon intermedius, etc.), appendicularians (Fritillaria sp., F. Pellucida, Oikopleura sp.), doliolids (Doliolum nationalis), ostracods (Conchoecia sp.), pteropods (Creseis acicula), salps (Thalia democratica, Salpa maxima, S. fusiformis, Isias zonaria, Pegea confederata, Ihlea punctata, etc.), chaetognaths (Sagitta sp.), siphonophores (genera Mugiaea, Lensia, Eudoxia y Abylopsis) and other mesoplankton<sup>16</sup>.

As far as phytoplankton is concerned, chlorophyll is usually less than 3 mg l<sup>-1</sup>, with particular presence of dinoflagellates, as well as coccolithophores and diatoms (*Pseudonitzschia* spp., *Chaetoceros* spp. and *Guinardia striata*)<sup>17</sup>.

Despite this oligotrophic environment, various scientific works<sup>18</sup> have shed light on the importance of the Balearic Islands as reproductive areas for both resident and migratory species, as well as its unique aspects compared to other spawning areas in the Mediterranean. These waters are extremely important for species of high commercial value like bluefin tuna (*Thunnus thynnus*), albacore (*Thunnus alalunga*), dolphinfish (*Coryphaena hippurus*), bullet tuna (*Auxis rochei*), swordfish (*Xiphias gladius*) and marlin (*Tetrapturus* sp.).



Spotted ray (*Raja montagui*). © OCEANA



Yellow tree coral (*Dendrophyllia cornigera*). © OCEANA

The oceanographic conditions in the Mallorca Channel lead to variations in the distribution patterns of fish larvae throughout the year as well as in the habits of the species, where mesopelagic and neritic species show the most significant variations. Thus, at the beginning of summer, larval distribution mainly depends on depth and the distribution of the two main bodies of water found in this channel; while at the end of summer, distribution depends more on the salinity gradient<sup>19</sup>.

The Mallorca Channel and areas surrounding the Balearic Islands are especially important spawning areas for bluefin tuna, where optimum oceanographic conditions occur thanks to the warm waters and formation of oceanic fronts and gyres<sup>20</sup>. It is also an important spawning area for other species of commercial interest<sup>21</sup>, and petitions have been made to create a sanctuary or marine reserve to conserve the spawning areas of these overexploited species.

In addition, the area is also well known for its crustacean fisheries. At least five of the Balearic fleet's main fishing grounds for red shrimp are located in the Mallorca Channel<sup>22</sup>: Cabrera, la Badia, es Gambussí, Formentera and Ibiza nord.

## **ECOLOGICAL CHARACTERISTICS**

A wide variety of studies have been completed concerning the formation and current geological structure of the oceans. Seamounts have been the subject of many oceanographic campaigns starting a few decades ago, although only 350 of the thousands of existing seamounts have been sampled and only 100 of these in detail<sup>23</sup>. As such, detailed knowledge about the habitats and species present on these structures, and their distribution, is still lacking.

As far as the Mediterranean is concerned, the lack of information is even more serious, although some projects have been implemented to conserve Mediterranean seamounts. This is the case, for example, of Eratosthenes, south of Cyprus, which the General Fisheries Commission for the Mediterranean (GFCM) established as a fisheries restricted area to conserve deep sea sensitive habitats<sup>24</sup>.

Biological samplings<sup>25</sup> from Eratosthenes, although few, have reported roughly 40 differenttaxa, many of which are pending identification, including foraminiferans, sponges (*Hamacantha implicans, Rhizaxinella* sp.), cnidarians (cf. *Nausithoe* sp., *Kadophellia bathyalis, Caryophylliacalveri, Desmophyllum cristagalli*, etc.), molluscs (*Argonauta argo, Acar scabra, Bathyarca philippiana, Cardiomya* cf. *costellata, Kelliella abyssicola, Mycroyoldia micrometrica, Notolinea crassa, Propeamussium fenestratum*), polychaetes (*Jasmineira caudata, Filogranula stellata, Hyalopomatus variorugosus, Metavermilia multicristata, Protis* sp., *Semicermilia agglutiata*, etc.), sipunculans (*Apionsoma murinae*), crustaceans (*Odontaster mediterraneus*) and fish (*Hoplotethus mediterraneus*). This sheds new light on the distribution of some species in the Eastern Mediterranean basin and reinforces the uniqueness and richness of these areas.

Scientific work regarding the seamounts of the Mallorca Channel has mainly focused on geology, including sedimentology, mineralogy, petrography, morphogenesis, volcanology etc<sup>26</sup>. However, apart from the samplings carried out by Oceana<sup>27</sup>, the biology of these structures has never been studied.

Despite the lack of other biological studies concerning the seabeds of the three seamounts of the Mallorca Channel, the work carried out concerning the channel's slope by means of scientific trawling<sup>28</sup>, as well as larval samplings<sup>29</sup> or biological samplings of certain species<sup>30</sup> between Mallorca and the Pitiusas, offers a sample of some of the species of macrofauna present in the area. Other more general studies<sup>31</sup> concerning species in the Balearic waters do not distinguish between areas, so they have not been included in the following tables.

#### Table 2. Species identified in the area of the Mallorca Channel during scientific expeditions prior to the work completed by Oceana Fish Alepocephalus rostratus Anacanthini s.d. Anthias anthias Apogon imberbis Antonogadus megalokyinodon Argentina sp. Argentina sphyraena Argyropelecus hemigymnus Arnoglossus ghromanni Arnoglossus imperialis Arnoglossus laterna Arnoglossus rueppelli Arnoglossus sp. Arnoglossus thori Aspitrigla cuculus Auxis rochei Bathophyllus nigerrimus Bathypterois mediterraneus Benthosema glaciale Blennidae s.d. Blennius gattorougine Blennius ocellaris Blennius spp. Boops boops Bothus podas Brama raji Callionymiidae s.d. Callionymus maculatus Cataetyx alleni Capros aper Cataetyx laticeps Centrolophus niger Centrophorus uyato Centroscymnus coelolepis Cepola rubescens Ceratoscopelus maderensis Chalinura mediterranea Chauliodus sloani Cheilopogon heterurus Chelidomychthys lastoviza Chlorophthalmus agassizii Chromis chromis Coelorinchus labiatus Citharus linguatula Coelorinchus caelorhincus Conger conger Conger sp. Coris julis Coryphaenoides mediterraneus Coryphaena hippurus Coryphaenoides guentheri Cyclothone braueri Cyclothone pygmaea *Cyclothone* sp. Dactylopterus volitans Dalatias licha Diaphus holti Diplodus sp. Dysomma brevjrostre Engraulis encrasicholus Epigonus denticulatus Epigonus telescopus Epinephelus sp. Etmopterus spinax Euthynnus alleteratus Evermannella balbo Gadiculus argenteus Galeus melastomus Giplodys vulgaris Glossanodon leioglossus Gobiidae s.d. Gobius sp. Helicolenus dactylopterus Hoplostethus mediterraneus *Hygophum* spp. *Hymenocephalus italicus* Katsuwonus pelamis Laemonema sp. Lampanyctus alatus Lampanyctus crocodilus Lampanyctus pusillus Lebetus guilletti Lepidion guentheri Lepidion lepidion Lepidopus caudatus Lepidorhombus boscii Lepidopus sp. *Lepidorhombus* sp. Lepidorhombus wiffiagonis Lepidotrigla cavillone Lestidiops jayakari Lestidiops sp. Lesueurigobius friesii Lipophris pholis Lobianchia dofleiini Lophius budegassa Lophius piscatorius Macroramphosus scolopax Maurolicus muelleri

Table 2. Species identified in the area of the Mallorca Channel during scientific expeditions prior to the work completed by Oceana				
Merluccius merluccius	Micromesistius poutassou	<i>Microstoma</i> sp.		
Molva dipterygia	Mora moro	<i>Mugil</i> sp.		
Mullus barbatus	Mullus surmuletus	Myctophum punctatum		
Naucrates doctor	Nemichthys scolopaceus	Nettastoma melanurum		
Nezumia aequalis	Notacanthus bonapartei	Notolepis rissoi		
Notoscopelus elongatus	Oblada melanura	<i>Ophidion</i> sp.		
Pagellus acarne	Pagellus erythrinus	Pagrus pagrus		
Parablennius tentacularis	Paralepididae s.d.	Paraliparis leptochirus		
Paraophidion vassali	Peristedion cataphractum	Phycis blennoides		
Polyacanthonotus rissoanus	Pomatoschistus minutus	Raja asterias		
Raja clavata	Raja naevus	Raja polystigma		
Regalecus glesne	Sarda sarda	Sardinella aurita		
Scomberesox saurus	Scorpaena elongata	Scorpaena notata		
Scorpaena porcus	Scorpaena scrofa	<i>Scorpaena</i> sp.		
Scyliorhinus canicula	Seriola dumerilii	Serranus cabrilla		
Serranus hepatus	<i>Solea</i> sp.	Sparidae s.d.		
Spicara smaris	Squalus blainvillei	Sternptychidae s.d.		
Stomias boa	Symbolophorus veranyi	Symphodus sp.		
Symphurus ligulatus	Symphurus nigrescens	Synchiropus phaeton		
Syngnathus sp.	Thunnus alalunga	Thunnus thynnus		
Trachinus draco	Trachinus radiatus	Trachinus vipera		
Trachurus mediterraneus	Trachurus picturatus	Trachurus trachurus		
Trachyrhynchus scabrus	Trachyrhynchus trachyrhynchus	Trigla lyra		
Trisopterus minutus	Uranoscopus scaber	Vinciguerria attenuatta		
Xiphias gladius	Xyrichthis novacula	Zeus faber		
Zu cristatus				
Crustaceans				
Acanthephyra eximia	Acanthephyra pelagica	Alpheus glaber		
Aristaeomorpha foliacea	Aristeus antennatus	Bathynectes maravigna		
Boreomysis arctica	Calocaris macandreae	Chlorotocus crassicornis		
Dardanus arrosor	Dorhynchus thomsoni	Euphausia krohni		
Funchalia woodwardii	Gennadas elegans	Geryon longipes		
Goneplax rhomboides	Hymenopenaeus debilis	Ligur ensiferus		
Macropipus tuberculatus	Macropodia longipes	Meganyctiphanes norvegica		

Table 2. Species identified in the area of the Mallorca Channel during scientific expeditions prior to the work completed by Oceana				
Monodaeus couchi	Monopodia longipes	Munida intermedia		
Munida iris	Munida tenuimana	Munnopsurus atlanticus		
Nematocarcinus exilis	Nephrops norvegicus	Pandalina profunda		
Paramola cuvieri	Parapenaeus longirostris	Pasiphaea multidentata		
Pasiphaea sivado	Philocheras echinulatus	Plesionika acanthonotus		
Plesionika antigai	Plesionika edwardsi	Plesionika gigliolii		
Plesionika heterocarpus	Plesionika martia	Plesionika narval		
Polycheles typhlops	Pontocaris lacazei	Pontophilus norvegicus		
Procampylaspis armata	Processa canaliculata	Processa nouveli		
Rhachotropis caeca	Richardina fredericii	Sergestes arcticus		
Sergestes henseni	Sergia robusta	Solenocera membranacea		
Stereomastis sculpta				
Molluscs				
Abralia veranyi	Abraliopsis pfeffer	Alloteuthis media		
Ancistroteuthis lichtensteinii	Bathypolypus sponsalis	Brachioteuthis riisei		
Chiroteuthis veranyi	Chtenopteryx sicula	Eledone cirrhosa		
Eledone moschata	Heteroteuthis dispar	Histioteuthis bonnellii		
Histioteuthis reversa	Illex coindetii	Loligo forbesi		
Loligo vulgaris	Neorossia caroli	Octopus salutii		
Octopus vulgaris	Onychotethis banksii	Opisthoteuthis agassizii		
Pteroctopus tetracirrhus	Rossia macrosoma	Scaeurgus unicirrhus		
Sepia elegans	Sepia officinalis	Sepia orbignyana		
Sepietta oweniana	Todarodes sagittatus	Todaropsis eblanae		
Echinoderms				
Astropecten aranciacus	Luidia ciliaris	Echinaster sepositus		
Stichopus regalis	Sphaerechinus granularis	Spatangus purpureus		
Ascidians				
Botryllus schlosseri	Diazona violacea	Phallusia mamillata		
Ascidia mentula	Molgula appendiculata	Microcosmus vulgaris		
Algae				
Codium bursa	Laminaria rodriguezi	Phyllopora nervosa		
Peyssonnelia spp.	Corallinace s.d.	Osmundaria volubilis		
Mesophyllum sp.	<i>Lithophyllum</i> sp.	Lithothamnion sp.		

Some species that have been identified in the Mallorca Channel, such as the green algae *Codium bursa*, are only found at depths of 40-50 meters and as such, do not reach as far down as the seamounts, which have a minimum depth of 80 meters. Some samplings have identified this type of algae at greater depths, although this is probably due to dragging from shallower areas. This is not the case of many species of coralline algae, however. Apart from being identified during Oceana samplings (see below), these algae are known for the important communities they form on the deep seabeds of the Balearic Islands<sup>32</sup>.

In addition to the species listed above, it is also worth highlighting the presence of gorgonian mud facies (*Isidella elongata*) given its importance as a "sensitive habitat" that is home to large communities of fish and invertebrates, including commercially valuable species such as red shrimp (*Aristeus antennatus*), white shrimp (*Parapenaeus longirostris*), Norway lobster (*Nephrops norvegicus*), the whiting (*Micromesistius poutassou*) and hake (*Merluccius merluccius*)<sup>33</sup>.

Other sensitive habitats are located in other areas of the Balearic promontory<sup>34</sup>, like facies of deep-sea crinoids (*Leptometra phalangium*).

Scientific research points to the increased oligotrophy of the southern area of the Balearic Islands compared to the northern area, as well as decreased biomass<sup>35</sup> and increased dependence of the planktonic biomass on trophic chains compared to the benthic biomass<sup>36</sup>. This may however, lead to the development of more specific and sensitive communities and species, as proven by the presence of carnivorous sponges on Ausias March, a species that is protected by the Barcelona Convention<sup>37</sup>.

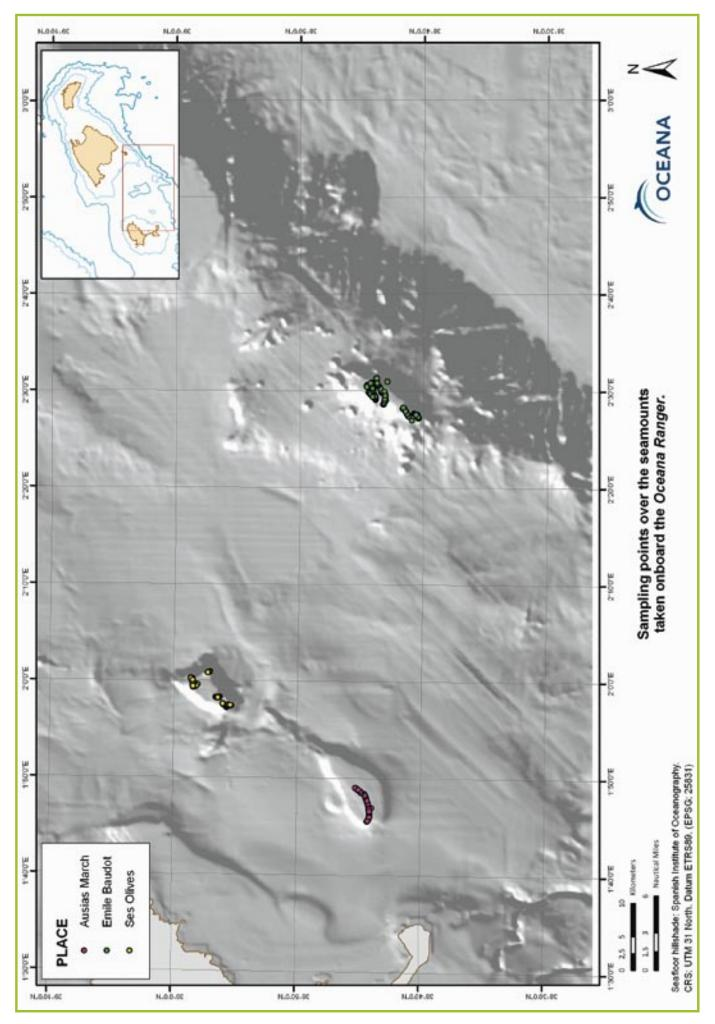
Given the variety of habitats present on these seamounts, it should be stressed that many other species are likely to be identified in future research. In addition, due to the depth of the Emile Baudot escarpment, where the seamount is located, some deep-sea species can also be found here, including the Portuguese dogfish (*Centroscymnus coelolepis*). Until now, this species has only been found in the southern part of the Balearic Islands because it is restricted to depths of over 1,400 meters<sup>38</sup>.

Furthermore, the Mallorca Channel is one of the areas with the highest density of sea turtles, with strong interaction between loggerhead turtles (*Caretta caretta*) and fishing gear, especially surface longlines<sup>39</sup>. This is also an important distribution area of bottlenose dolphin populations in the Balearic Islands (*Tursiops truncatus*), which also strongly interact with some of the islands' fisheries<sup>40</sup>. In addition, it is the most important distribution area of the Balearic shearwater (*Puffinus mauretanicus*) in the islands<sup>41</sup>. A more detailed study of the area's avifauna would allow the verification of the presence and abundance of these and other species on seamounts.

## **OCEANA SAMPLINGS**

Oceana identified approximately 200 taxa over the course of more than 20 hours of seamount sampling in the Mallorca Channel with an ROV (Remote Operated Vehicle). Of these, 26 are included in national and European legislation, international conventions, red lists or protection proposals formulated by experts.

Proposal for a Marine Protected Area in the Mallorca Channel (Western Mediterranean)



19

## SEAMOUNTS OF THE BALEARIC ISLANDS | 2010

Table 3. Species identified by Oceana on Emile Baudot, Ausias March and Ses Olives. Protected species are indicated in green42.				
Green algae				
Palmophyllum crassum				
Brown algae				
Halopteris filicina				
Red algae				
Corallinacea s.d.	<i>Kallymenia</i> sp.	Lithophyllum cabiochae		
<i>Lithophyllum</i> sp.	Mesophyllum alternans (9)	Mesophyllum sp.		
Neogoniolithon mamillosum (9)	<i>Peyssonellia</i> sp.	Rodophycea s.d.		
Poriferans				
Aplysia cavernicola (3,4)	Aplysilla spinifera	Aplysina aerophoba		
Asbestopluma hypogea (3,4)	Asconema sp.	Axinella infundibuliformis		
Axinella polypoides (4)	Axinella sp.	Cacospongia sp.		
Chondrosia reniformis	Clathrina clathrus	Demospongiae s.d.		
<i>Geodia</i> sp.	Halichondria sp.	Haliclona oculata		
Haliclona sp.	Hexactinellidae s.d.	Hymedesmia paupertas		
Petrosia ficiformis	Phakellia sp.	Spongia agaricina (3,4)		
Spirastrella sp.	Spongosorites sp.	Suberites carnososus		
<i>Suberites</i> sp.	<i>Tedania</i> sp.	Terpios gelatinosa		
Foraminiferans				
Miniacina miniacea				
Brachipods				
Brachiopda s.d.	Gryphus vitreus	Terebratulina rettusa		
Annelids				
Filograna implexa	Hyalinoecia tubicola	Lanice conchilega		
Megalomma vesiculosum	Polichaetes s.d.	<i>Protula</i> sp.		
Sabella pavonina	Sabellidae s.d.	Serpula vermicularis		
Echiuroids				
Bonellia viridis				
Cnidarians				
Acanthogorgia sp.	Adamsia carciniopados (9)	Alcyonium palmatum		
Amphianthus dohrni	Antenella sp.	Arachnanthus sp.		
Bebryce mollis	Callogorgia verticillata	Caryophyllia cyathus (6)		
Cerianthus membranaceus	<i>Cerianthus</i> sp.	Cervera atlantica		
<i>Clavularia</i> sp.	Cornularia cornucopiae	Dendrophyllia cornigera		

Table 3. Species identified by Oceana on Emile Baudot, Ausias March and Ses Olives. Protected species are indicated in green <sup>42</sup> .				
<i>Edwardsia</i> sp.	Epizoanthus arenaceus	Eunicella verrucosa (7,9)		
Funiculina quadrangularis	Hexacorallaria s.d.	Hidrozoa s.d.		
Leiopathes glaberrima (4,6,7)	Muriceides lepida	Octocorallaria s.d.		
Paralcyonium spinulosum	Paramuricea clavata (9)	Paramuricea macrospina (9)		
Paramuricea sp.	Parerythropodium coralloides	Pelagia noctiluca		
Savalia savaglia (3,4)	Sertularella cf. gayi	<i>Sertularella</i> sp.		
Solmissus albescens	Swiftia pallida (9)	Viminella flagellum		
Ctenophores				
Ctenophora s.d.	Leucothea multicornis			
Bryozoans				
Briozoa sd.	Caberea ellissi	<i>Caberea</i> sp.		
Hornera reticulata	Myriapora truncata	Reteporella grimaldii		
Smittina cervicornis				
Echinoderms				
Antedon mediterranea	Antedon sp.	Chaetaster longipes		
Cidaris cidaris	Echinacea s.d.	Echinaster sepositus		
Echinus melo	Hacelia attenuata	Holothuria polii		
Holothuria cf. sanctori	Holothuria forskali	Holothuria tubulosa		
Leptometra phalangium	Ophiothrix fragilis	Ophiothrix quinquemaculata		
Ophiuroidea s.d.	Parastichopus cf. tremulus	Parastichopus regalis		
Spatangus purpureus				
Molluscs				
Charonia lampas (2,3,4)	Eledone cirrhosa	Erosaria spurca (3,4)		
Fasciolaria lignaria	Gastropoda s.d.	Pteropoda s.d.		
Ranella olearia (3,4)	<i>Sepia</i> sp.	Sepiola atlantica		
Solenogastridae s.d.				
Arthropods				
Calappa granulata	Dardanus arrosor	Dardanus sp.		
Derilambrus angulifrons	Dromia personata	Galathea sp.		
Galathea strigosa	Inachus sp.	Liocarcinus depurator		
Munida sarsi	Munida rugosa	<i>Munida</i> sp.		
Mysidacea s.d.	Pagurus prideauxi	Palinurus elephas (3,4)		
Paramola cuvieri	Periclemenes sp.	Plesionika cf. antigai		
Plesionika narval				

Tunicates		
Ascidia mentula	Diazona violacea	Halocynthia papillosa
Pyrosoma atlanticus	Rhopalaea neapolitana	Salpa maxima
Tunicata s.d.		
Chordates		
Acantholabrus palloni	Anthias anthias	Arnoglossus cf. rueppelli
Arnoglossus imperialis	Aspitrigla cuculus	Aspitrigla sp.
Aulopus filamentosus	Blennius ocellaris	Callanthias ruber
Callyoniums lyra	Capros aper	Caretta caretta (1,2,4,5)
Chelidonichthys lastoviza	Coelorinchus caelorhincus	Coris julis
Epigonus cf. constanciae	Epinephelus caninus (7,8)	Gadiculus argenteus
Gobius gasteveni	Helicolenus dactylopterus	Lapanella fasciata
<i>Lepadogaster</i> sp.	Lepidorhombus boscii	Lepidorhombus whiffiagonis
Lepidotrigla cavillone	Lepidotrigla dieuzeidei	<i>Lepidotrigla</i> sp.
Lophius piscatorius	Macroramphosus scolopax	Merluccius merluccius
Mullus barbatus	Muraena helena	Peristedion cataphractum
Phycis blennoides	Phycis phycis	Polyprion americanus (7)
Pontinus kuhli	Raja montagui (7)	Scomber scombrus (8)
Scorpaena notata	Scorpaena scrofa (8)	<i>Scorpaena</i> sp.
Scorpaena porcus	Scyliorhinus canicula	Serranus cabrilla
Synchiropus phaeton	Trachinus draco	Trachurus trachurus
Trigla lucerna (8)	Trigla lyra	Triglidae s.d.
Tursiops truncatus (1,2,3,4,5)		

# Table 3. Species identified by Oceana on Emile Baudot, Ausias March and

(1) Habitats Directive./ (2) Spanish Catalogue of Endangered Species./ (3) Berne Convention./ (4) Barcelona Convention./ (5) Bonn Convention./ (6) CITES./ (7) IUCN Red List./ (8) Red List of the Government of the Balearic Island./ (9) Proposed by experts.

Apart from the seamount samplings done by Oceana in the Balearic Islands, close to 30 transects were completed including over 60 hours of observation by means of the ROV, at depths between 60 and 250 meters in the Mallorca Channel to collect new information about the area's biodiversity.

# Table 4. List of species observed by Oceana in other areas of the Mallorca Channel (excluding the ones found in the infralittoral and upper circalittoral zones)<sup>43</sup>.

Green algae		
Caulerpa racemosa	Codium bursa	Flabellia petiolata
Palmophyllum crassum	Valonia macrophysa	<i>Valonia</i> sp.
Valonia utricularis		
Red algae		
Chondracanthus acicularis	Chrysimenia sp.	Corallinacea s.d.
Fauchea repens	Gelidium pusillum	Gracialaria dura
<i>Gracilaria</i> sp.	Halymenia floresia	Halymenia sp.
<i>Hypnea</i> sp.	Kallymenia sp.	Lithophyllum cabiochae
<i>Lithophyllum</i> sp.	Lithophyllum stictaeformis	Lithothamnion cf valens
<i>Lomentaria</i> sp.	Lophocladia lallemandi	Mesophyllum sp.
Mesophylum alternans	Neogoniolithon mamillosum	Neurocaulon sp.
Osmundaria volubilis	Palmaria palmata	Peyssonnelia rubra
<i>Peyssonnelia</i> sp.	Peyssonnelia squamaria	Phyllopora crispa
Phymatolithon calcareum	Rhodymenia pseudopalmata	Schottera nicaeensis
<i>Schottera</i> sp.		
Brown algae		
Arthrocladia villosa	Cutleria multifida	Dictyopteris membranacea
Dictyota dichotoma	Halopteris filicina	Laminaria rodriguezii
Nereis filiformis	Phyllariopsis purpurascens	Sporochnus pedunculatus
Annelids		
Bispira vlutacornis	Filograna implexa	Hyalinoecia tubicola
Lanice conchilega	Megalomma vessiculosum	Myxicola aesthetica
Myxicola infundibulum	Polichaeta s.d.	Protula intestinum
<i>Protula</i> sp.	Sabella pavonina	Sabella spalanzani
Sabellidae s.d.	<i>Serpula</i> sp.	Serpula vermicularis
Terebellidae s.d.		
Poriferans		
Agelas oroides	Aplysina aerophoba	Axinella damicornis
Axinella polypoides	Axinella sp.	Axinella verrucosa

# Table 4. List of species observed by Oceana in other areas of the Mallorca Channel (excluding the ones found in the infralittoral and upper circalittoral zones)<sup>43</sup>.

(energing the energine		
Axinellidae s.d.	Chondrosia reniformis	Ciocalypta penicillus
<i>Clathrina</i> sp.	Cliona celata	Crella elegans
<i>Crellla</i> sp.	Demospongiae s.d.	Dysidea avara
Dysidea fragilis	<i>Geodia</i> sp.	Guancha lacunosa
Haliclona fulva	Haliclona mediterranea	Haliclona simulans
Haliclona sp.	Hemymicale columella	Hexadella racovitzai
Hymedesmia paupertas	Ircinia variabilis	Pachastrella monolifera
Petrosia ficiformis	Phorbas tanacior	Polymastia mamillaris
<i>Raspailia</i> sp.	Spongia agaricina	Suberites domuncula
<i>Suberites</i> sp.	Tethya aurantium	<i>Tethya</i> sp.
Cnidarians		
Adamsia carciniopados	Aglaophenia sp.	Alcyonium palmatum
Amphianthus dohrni	Andresia parthenopea	Antipathella subpinnata
Arachnanthus nocturnus	Arnoglossus imperialis	Arnoglossus kessleri
Arnoglossus sp.	Bebryce mollis	<i>Bouganvillia</i> sp.
Calliactis parasitica	Caryophyllia cyathus	<i>Caryophyllia</i> sp.
Cereus pedunculatus	Cerianthus membranaceus	<i>Cerianthus</i> sp.
Corallium rubrum	Dendrophyllia cornigera	Epizoanthus arenaceus
<i>Epizoanthus</i> sp.	Eudendrium racemosum	<i>Eudendrium</i> sp.
Eunicella cavolini	<i>Eunicella</i> sp.	Eunicella verrucosa
Eutrigla gunarndus	<i>Eutrigla</i> sp.	Funiculina quadrangularis
Halecium sp.	Hidrozoa s.d.	Hoplangia durotrix
Hormathia digitata	Leptosammia pruvoti	Mesacmaea mitchelli
Nemertesia ramosa	<i>Nemertesia</i> sp.	Pachycerianthus sp.
Paralcyonium spinulosum	Paramuricea clavata	Paramuricea macrospina
Parazoanthus anguicomus	Parazoanthus axinellae	Parazoanthus sp.
Pelagia noctiluca	Pennatula phosphorea	Pennatula rubra
<i>Pennatula</i> sp.	Phymanthus pulcher	Pteroides griseum
Sagartia elegans	Scleractinia s.d.	<i>Sertularella</i> sp.
Serturalella ellissii	Serturalella gayi	Serturalella rugosa
Swiftia pallida	Veretillun cynomorium	Villogorgia brebicoides
Molluscs		
Alloteuthis sp.	Anamenia gorgonophila	Aporrhais pes-pelecani
Aplysia depilans	Bivalvia s.d.	Bulma rugosa

Calliostoma sp.	Cerithium lividunum	Charonia lampas
Cardiidae s.d.	Discodoris atromaculata	Facellina sp.
Gastropoda s.d.	Gastropteron rubrum	Hypselodoris fontandraui
oligo sp.	Octopus vulgaris	Pectinida s.d.
Phallum granulatum	Pleurobranchaea meckelii	Pteria hirundo
epia officinalis	<i>Sepia</i> sp.	Serpulorbis arenarius
Fethys fimbria	<i>Turritella</i> sp.	Veneridae s.d.
Arthropods		
Anomura s.d.	Balanomorpha s.d.	Brachyura s.d.
Calappa granulata	Caprelidae s.d.	Conchoderma virgatum
Dardanus sp.	Galathea sp.	Inachus sp.
Lepadomorpha s.d.	Lissa chiragra	Lysmata seticauda
Macropodia sp.	Munida rugosa	Mysidacea s.d.
Natantia s.d.	Pagurus prideauxi	<i>Pagurus</i> sp.
Palinurus elephas	Periclemenes sp.	Portunus hastatus
Echinoderms		
Antedon mediterranea	Astropecten aranciacus	Astropecten bispinosus
Astropecten irregularis	Brissus unicolor	Centrostephanus longispinus
Chaetaster longipes	Cidaris cidaris	Echinaster sepositus
chinus acutus	Echinus melo	Hacelia attenuata
lolothuria forskali	Holothuria sanctori	<i>Holothuria</i> sp.
Holothuria tubulosa	Leptometra phalangium	Luidia ciliaris
uidia sarsi	Marthasterias glacialis	Ophiocomina nigra
Ophioderma longicauda	Ophiopholis aculeata	Ophiopsila aranea
<i>Ophiopsila</i> sp.	Ophiothrix fragilis	Ophiothrix quinquemaculata
Dphiura albida	<i>Ophiura</i> sp.	Ophiura texturata
Peltaster placenta	Spatangus purpureus	Sphaerechinus granularis
Parastichopus regalis	Stylocidaris affinis	
- unicates		
plidium elegans	Aplidium punctum	Aplidium sp.
Ascidia mentula	Ciona edwardsi	Ciona intestinalis
Ciona sp.	Clavellina lepadiformis	Clavellina nana
Cystodites dellechiajei	Diazona violacea	<i>Didemnum</i> sp.
D <i>iplosoma</i> sp.	Ectenoascidia turbinata	Halocynthia papillosa

# Table 4. List of species observed by Oceana in other areas of the Mallorca Channel(excluding the ones found in the infralittoral and upper circalittoral zones)43.

Microcosmus sabatieri	<i>Microcosmus</i> sp.	<i>Mulgula</i> sp.
Phallusia mamillata	Polycarpa sp.	<i>Polycitor</i> sp.
Polysynchraton lacazei	Pseudodistoma ctynusense	Pseudodistoma obscurum
<i>Pyura</i> sp.	Rhopalaea neapolitana	Salpa fusiformis
Salpa maxima	<i>Styela</i> sp.	<i>Sydnium</i> sp.
Synoicum blochmani	Synoicum sp.	<i>Trididemnum</i> sp.
Tunicado s.d.		
Echiuroids		
Bonellia viridis		
Brachipods		
Brachiopoda s.d.	Terebratulina rettusa	
Bryozoans		
Briozoa s.d.	Caberea boryi	<i>Caberea</i> sp.
<i>Celleporina</i> sp.	Hornera frondiculata	Myriapora truncata
Reteporella grimaldii	<i>Reteporella</i> sp.	Smittina cervicornis
Turbicellepora magnicostata		
Foraminiferans		
Miniacina minacea		
Phoronids		
Phoronis australis		
Chordates		
Acantholabrus palloni	Anguilla anguilla	Anthias anthias
Aspitrigla cuculus	Aspitrigla sp.	Aulopus filamentosus
Blennius ocellaris	Boops boops	Buglossidium luteum
Capros aper	Cepola rubescens	Chelidonichthys lastoviza
Conger conger	Coris julis	Cynoglosidae s.d.
Dactylopterus volitans	Dasyatis pastinaca	Dentex dentex
Diplodus vulgaris	Gadella maraldi	Gobiidae s.d.
Gobius gasteveni	Helicolenus dactylopterus	Labrus bimaculatus
Lapanella fasciata	Lepidotrigla cavillone	Lepidotrigla dieuzeidei
Lophius piscatorius	Macrorhamphosus scolopax	Merluccius merluccius
<i>Microchirus</i> sp.	Mullus barbatus	Mullus surmuletus
Muraena helena	Osteichthia s.d.	<i>Pagellus</i> sp.
Parablennius rouxei	Peristedion cataphractum	Phrynorhombus regius

Table 4. List of species observed by Oceana in other areas of the Mallorca Channel (excluding the ones found in the infralittoral and upper circalittoral zones)43.				
Phycis phycis	Pleuronectes platessa	Pleuronectiforme s.d.		
Raja clavata	Raja miraletus	Raja montagui		
Raja radula	<i>Raja</i> sp.	Scorpaena loppei		
Scorpaena notata	Scorpaena scrofa	Scyliorhinus canicula		
Scyliorhinus stellaris	Seriola dumerili	Serranus cabrilla		
Serranus hepatus	<i>Solea</i> sp.	Soleidae s.d.		
Spicana maena	Spicara smaris	<i>Spicara</i> sp.		
Symphodus cinereus	Syngnathus acus	Thorogobius ephittatus		
Thorogobius iphippiatus	Trachinus araneus	Trachinus draco		
Trachinus radiatus	<i>Trachinus</i> sp.	<i>Trachurus</i> sp.		
Triglidae s.d.	Trisopterus minutus	Zeus faber		

It should be pointed out that in certain areas of the Mallorca Channel, some species of green and brown algae, that are usually bathymetrically distributed in shallower areas, were identified in deep waters of the circalittoral. For example, some specimens of *Codium bursa, Sporochnus pedunculatus, Arthrocladia villosa* and *Dictyota dichotoma* (or even the invasive species *Caulerpa racemosa* and *Lophocladia lallemandi*) were located at depths over 70 meters.

## Other species of interest in the area

Excluding sturgeon, practically all the fish, crustaceans and molluscs included in the priority species list of the General Fisheries Commission for the Mediterranean (GFCM)<sup>44</sup> are found on these seamounts or are expected to be found, because these locations are within the species' distribution ranges.

The following are included among the species already documented on the seamounts: *Eledone cirrhosa, Lophius piscatorius, Merluccius merluccius, Mullus barbatus, Palinurus elephas, Scomber scombrus* and *Trachurus trachurus*. In addition, the species identified in the Mallorca Channel and expected to be found here include *Anguilla anguilla, Aristaeomorpha foliacea, Aristeus antennatus, Boops boops, Coryphaena hippurus, Eledone moschata, Engraulis encrasicholus, Loligo vulgaris, Lophius budegassa, Micromesistius poutassou, Mullus surmuletus, Nephrops norvegicus, Pagellus erythrinus, Palinurus mauritanicus, Parapenaeus longirostris, Sardinella aurita, Sepia officinalis, Sprattus sprattus, Thunnus alalunga, Thunnus thynnus, Trachurus mediterraneus and Xiphias gladius. Others that are also expected to be identified in this area but have not yet been recorded include <i>Isurus oxyrhinchus, Lamna nasus, Merlangius merlangus, Pagellus bogaraveo, Pomatomus saltatrix, Prionace glauca, Psetta maxima, Sardina pilchardus and Solea vulgaris* 

Other species also documented<sup>45</sup> in the southeast area of the Balearic Islands include various cartilaginous fish including *Cetorhinus maximus, Carcharodon carcharias* and *Chimaera monstrosa*, among others. The first two species are included in the list of endangered or threatened species (Annex 2) of the protocol on Specially Protected Areas of Mediterranean Interest (SPAMI).

## Habitats and communities in the Mallorca Channel

The following table includes more than 100 communities and habitats classified by EUNIS<sup>46</sup> that have been identified on these seamounts. At least 50 more that are pending confirmation (indicated with an asterisk) could also be found here.

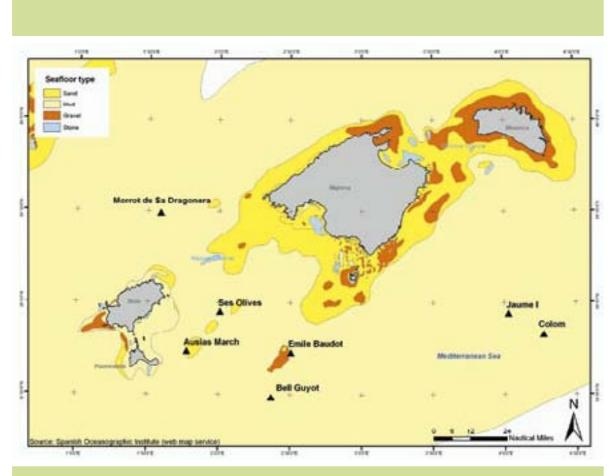


Figure 2. Nature of the seabed of the Balearic Islands.

	Table 5. List of marine habitats observed by Oceana classified according to EUNIS
Codes	Marine Habitats
A4	Circalittoral rock and other hard substrata
A4.12	Sponge communities on deep circalittoral rock
A4.121	<i>Phakellia ventilabrum</i> and axinellid sponges on deep, wave-exposed circalittoral rock
A4.13	Mixed faunal turf communities on circalittoral rock
A4.1311	<i>Eunicella verrucosa</i> and <i>Pentapora foliacea</i> on wave-exposed circalittoral rock
A4.139*	Sponges and anemones on vertical circalittoral bedrock
A4.2	Atlantic and Mediterranean moderate energy circalittoral rock
A4.21	Echinoderms and crustose communities on circalittoral rock
A4.214	Faunal and algal crusts on exposed to moderately wave-exposed circalittoral rock
A4.23*	Communities on soft circalittoral rock
A4.232*	Polydora sp. tubes on moderately exposed sublittoral soft rock
A4.26	Mediterranean coralligenous communities moderately exposed to hydrodynamic action
A4.266*	Association with Mesophyllum lichenoides
A4.26D	Coralligenous platforms
A4.3	Atlantic and Mediterranean low energy circalittoral rock
A4.31	Brachipod and ascidian communities on circalittoral rock
A4.311*	Solitary ascidians, including <i>Ascidia mentula</i> and <i>Ciona intestinalis</i> , on wave-sheltered circalittoral rock
A4.3111*	Solitary ascidians, including <i>Ascidia mentula</i> and <i>Ciona intestinalis</i> , with <i>Antedon</i> sp. on wave-sheltered circalittoral rock
A4.3112*	Dense brittlestars with sparse <i>Ascidia mentula</i> and <i>Ciona intestinalis</i> , on sheltered circalittoral mixed substrata
A4.312	Large solitary ascidians and erect sponges on wave-sheltered circalittoral rock
A4.313	<i>Antedon</i> sp., solitary ascidians and fine hydroids on sheltered circalittoral rock
A4.32	Mediterranean coralligenous communities sheltered from hydrodynamic action
A4.33	Faunal communities on deep low energy circalittoral rock
A4.7	Features of circalittoral rock
A4.71	Communities of circalittoral caves and overhangs
A4.711	Sponges, cup corals and anthozoans on shaded or overhanging circalittoral rock
A4.712*	Caves and overhangs with Parazoanthus axinellae
A4.713*	Caves and overhangs with Corallium rubrum
A4.714*	Caves and overhangs with Leptosammia pruvoti

	Table 5. List of marine habitats observed by Oceana classified according to EUNIS		
Codes	Marine Habitats		
A4.715	Caves and ducts in total darkness (including caves without light or water movement at upper levels)		
A4.72	Circalittoral fouling faunal communities		
A4.73	Vents and seeps in circalittoral rock		
A4.733	Vents in circalittoral rock		
A5.	Sublittoral sediment		
A5.14	Deep circalittoral coarse sediment		
A5.146	Scallops on shell gravel and sand with some sand scour		
A5.15	Deep circalittoral coarse sediment		
A5.25	Circalittoral fine sand		
A5.26	Circalittoral muddy sand		
A5.262*	Amphiura brachiata with Astropecten irregularis and other echinoderms in circalittoral muddy sand		
A5.27	Deep circalittoral sand		
A5.36	Circalittoral fine mud		
A5.361	Seapens and burrowing megafauna in circalittoral fine mud		
A5.3611	Seapens, including <i>Funiculina quadrangularis</i> , and burrowing megafauna in undisturbed circalittoral fine mud		
A5.363*	Brissopsis lyrifera and Amphiura chiajei in circalittoral mud		
A5.37	Deep circalittoral mud		
A5.38	Mediterranean communities of muddy detritic bottoms		
A5.381	Facies with Ophiothrix quinquemaculata		
A5.39*	Mediterranean communities of coastal terrigenous muds		
A5.391*	Facies of soft muds with Turritella tricarinata communis		
A5.392*	Facies of sticky muds with <i>Virgularia mirabilis</i> and <i>Pennatula phosphorea</i>		
A5.393	Facies of sticky muds with <i>Alcyonium palmatum</i> and <i>Stichopus regalis</i>		
A5.44	Circalittoral mixed sediments		
A5.441 *	<i>Cerianthus lloydii</i> and other burrowing anemones in circalittoral muddy mixed sediment		
A5.4411*	<i>Cerianthus lloydii</i> with <i>Nemertesia</i> spp. And other hydroids in circalittoral muddy mixed sediment		
A5.445*	<i>Ophiothrix fragilis</i> and/or <i>Ophiocomina nigra</i> brittlestar beds on sublittoral mixed sediment		
A5.45	Deep circalittoral mixed sediments		
A5.451	Polychaete-rich deep Venus community in offshore mixed sediments		
A5.46	Mediterranea animal communities of coastal detritic bottoms		

	Table 5. List of marine habitats observed by Oceana classified according to EUNIS
Codes	Marine Habitats
A5.461	Facies with <i>Ophiura texturata</i>
A5.462	Facies with synascidies
A5.463	Facies with large bryozoa
A5.47	Mediterranean communities of shelf-edge detritic bottoms
A5.471*	Facies with Neolampas rostellata
A5.472	Facies with Leptometra phalangium
A5.51	Maerl beds
A5.515	Association with rhodolithes in coarse sands and fine gravels under the influence of bottom currents
A5.516	Association with rhodolithes on coastal detritic bottoms
A5.63	Circalittoral coral reefs
A5.631	Circalittoral Lophelia pertusa reefs
A6.	Deep-sea bed
A6.1	Deep-sea rock and artificial hard substrata
A6.11*	Deep-sea bedrock
A6.13*	Deep-sea manganese nodules
A6.14*	Boulders on the deep-sea bed
A6.2	Deep-sea mixed substrata
A6.21*	Deep-sea lag deposits
A6.22	Deep-sea biogenic gravels (shells, coral debris)
A6.31	Communities of bathyal detritic sands with Gryphus vitreus
A6.4	Deep-sea muddy sand
A6.5	Deep-sea mud
A6.511*	Facies of sandy muds with Thenea muricata
A6.512*	Facies of fluid muds with Brissopsis lyrifera
A6.513*	Facies of soft muds with <i>Funiculina quadrangularis</i> and <i>Apporhais</i> seressianus
A6.52	Communities of abyssal muds
A6.6	Deep-sea bioherms
A6.61	Communities of deep-sea corals
A6.62	Deep-sea sponge aggregations
A6.621*	Facies with Pheronema grayi
A6.7	Raised features of the deep-sea bed
A6.72	Seamounts, knolls and banks
A6.721	Summit communities of seamount, knoll or bank within euphotic zone

Table 5. List of marine habitats observed by Oceana classified according to EUNIS		
Codes	Marine Habitats	
A6.722	Summit communities of seamount, knoll or bank within the mesopelagic zone, (i.e. interacting with diurnally migrating plankton)	
A6.723	Deep summit communities of seamount, knoll or bank (i.e. below mesopelagic zone)	
A6.724	Flanks of seamount, knoll or bank	
A6.725	Base of seamount, knoll or bank	
A6.7251	Moat around base of seamount, knoll or bank	
A6.75*	Carbonate mounds	
A6.8	Deep-sea trenches and canyons, channels, slope failures and slumps on the continental slope	
A6.81	Canyons, channels, slope failures and slumps on the continental slope	
A6.811*	Active downslope channels	
A6.812*	Inactive downslope channels	
A6.813*	Alongslope channels	
A6.814*	Turbidites and fans	
A6.82*	Deep-sea trenches	
A6.9*	Vents, seeps, hypoxic and anoxic habitats of the deep sea	
A6.91*	Deep-sea reducing habitats	
A6.911*	Seeps in the deep-sea bed	
A6.9111*	Cold seep benthic communities of hadal zone	
A6.912*	Gas hydrates in deep-sea	
A6.913*	Cetacean and other carasses on the deep-sea bed	
A6.92*	Deep-sea bed influenced by hypoxic water column	
A6.93*	Isolated "oceanic" features influenced by hypoxic water column	
A6.94	Vents in the deep sea	
A6.941*	Active vent fields	
A6.942	Inactive vent fields	
A7.	Pelagic water column	
A7.1	Neuston	
A7.11	Temporary neuston layer	
A7.12*	Permanent neuston layer	
A7.3	Completely mixed water column with full salinity	
A7.31*	Completely mixed water column with full salinity and short residence time	
A7.32	Completely mixed water column with full salinity and medium residence time	
A7.33	Completely mixed water column with full salinity and long residence time	

Table 5. List of marine habitats observed by Oceana classified according to EUNIS		
Codes	Marine Habitats	
A7.8	Unstratified water column with full salinity	
A7.81	Euphotic (epipelagic) zone in unstratified full salinity water	
A7.82*	Mesopelagic zone in unstratified full salinity water	
A7.83*	Bathypelagic zone in unstratified full salinity water	
A7.84*	Abyssopelagic zone in unstratified full salinity water	
A7.9	Vertically stratified water column with full salinity	
A7.91*	Water column with ephemeral thermal stratification and full salinity	
A7.92	Water column with seasonal thermal stratification and full salinity	
A7.93*	Water column with permanent thermal stratification and full salinity	
A7.A	Fronts in full salinity water column	
A7.A1*	Ephemeral fronts in full salinity water column	
A7.A2	Seasonal fronts in full salinity water column	
A7.A3*	Persistent fronts in full salinity water column	



Chelidonichthys lastoviza. © OCEANA

Black coral (*Leiopathes glaberrima*) with hexactinellid sponges. © OCEANA

Narcomedusa (*Solmissus albescens*). © OCEANA

Pteropod *Cymbulia peroni* in waters of Ses Olives. © OCEANA

## ECONOMIC ACTIVITIES AND THREATS

Numerous species of commercial interest aggregate on or around seamounts. These species are extremely vulnerable to bottom trawling. As such, the most obvious and urgent impact to be taken into account in terms of conservation and management is caused by both commercial and recreational fishing.

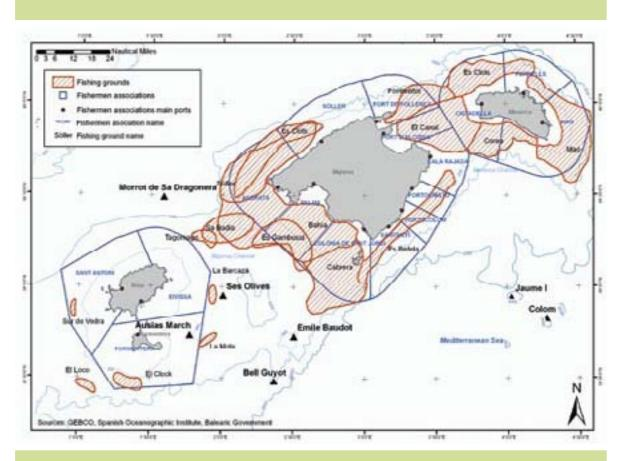


Figure 3. Fishing grounds and fishermen's associations in the Balearic area.

Bottom trawling is one of the most destructive fishing methods for benthic ecosystems. It is widely known that bottom trawling alters ecosystems, reduces the abundance of benthic species and causes mechanical impacts due to the use of heavy doors that can penetrate substrates over 20 cm<sup>47</sup> thick, while also significantly increasing turbidity in the surrounding environment<sup>48</sup>.

Seamounts are even more vulnerable because these are areas where species of commercial interest aggregate in all depth ranges, making them a focal point for the extractive fleet. In the Balearic area, despite the existence of a trawling fleet with the potential to exploit the fishing resources of Emile Baudot, Ausias March and Ses Olives, the rocky nature of the bottoms, the distance from major ports and the increased cost of fuel, among other factors, seem to have discouraged exploitation up to now.

The overlying water column around seamounts may also constitute an important pelagic habitat for various tuna and tuna-like species. The seabed's topography and the hydrodynamic characteristics of the area work together to create a habitat that is essential for the reproduction of these species<sup>49</sup>. In the specific case of bluefin tuna (*Thunnus thynnus*), it has been proven that the species prefers to spawn in areas with fronts and eddies, as is the case of the Balearic Islands, one of the most important spawning areas for this species in the Mediterranean<sup>50</sup>.

The Spanish Oceanographic Institute has developed various oceanographic campaigns in the Balearic area (TUNIBAL). The results of these campaigns shed light on the importance of the Balearic promontory as a spawning area for species like bluefin tuna (*Thunnus thynnus*), albacore (*Thunnus alalunga*), bullet tuna (*Auxis rochei*) and swordfish (*Xiphias gladius*). Specifically, high levels of larval concentration have been detected in the Mallorca Channel<sup>51</sup> and, in particular, the area around the three seamounts that are the subject of this document.

Little information is available about the real extent of fishing activities targeting tuna and tuna-like species around the Ausias March, Ses Olives and Emile Baudot seamounts, apart from seining and longlining during the summer months. Oceana has observed the seabeds of the three seamounts and concludes that, although they are all being affected by more or less intense fishing activities, they have yet to be fully exploited and conserve highly valuable ecosystems.

While carrying out sampling activities, Oceana observed various fishing operations that had different effects on the water column and benthic communities and species.

The strongest impact on the area was caused by bottom trawling, a fishery that has left its mark on the Ausias March peak. These observations were compared to other sources that confirm the presence of bottom trawling on this seamount at different depths from the peak to the base, probably depending on the targeted species and with marked seasonal variability, where the seamount's base was the most intensely targeted by trawling.



Sponge on coralligenous bed. © OCEANA



Flat fish (Arnoglossus sp.). © OCEANA

The most intense trawling in the area occurs in the red shrimp fishing grounds known as "Ia Mola" located approximately between 440 and 600 meters deep<sup>52</sup> on the elevation's eastern slope. Therefore, studies at greater depths could reveal the strong impact on this seamount's benthic ecosystems. Trawling activities seem to take place in shallower areas in winter and spring.

Although there is a red shrimp trawling fleet in the Pitiusas, the fleet that operates on Ausias March most likely comes from peninsular ports like La Vila Joiosa, Santa Pola or Xávea, authorised to operate in these red shrimp fishing grounds at isobaths over 400 m<sup>53</sup>. Nevertheless, trawling marks that may have been caused by the local trawling fleet, have also been identified in shallower areas.

In the case of Ses Olives, fishing activities consist of traps to catch Plesionika shrimp and surface longlines for large migratory species like swordfish (*Xiphias gladius*). Lost fishing gear, mainly lines, were also documented on these seabeds.

Emile Baudot was in fact subjected to bottom trawling during the 80's to target shrimp (*Aristeus antennatus*), although this activity ceased when new management measures limiting fishing effort entered into force, such as the implementation of time restrictions for fishing, which made the fleet abandon this fishing ground because it was located too far away.<sup>54</sup>

Today, the most important fishing activity on Emile Baudot is recreational fishing targeting large species such as wreckfish and groupers (*Polyprion americanus*, *Epinephelus* spp.). Oceana observations have however, revealed that some of the larger rocks are completed covered by fishing gear, including nets and lines.

As mentioned above, fishing constitutes one of the main threats to the conservation of seamount ecosystems. Thus, specific management measures must be implemented for these areas, not only to conserve biodiversity, but also to conserve the live resources these seamounts harbour. Taking into account the importance of the ecosystems in these areas and the role they play in the different stages of the life cycles of overexploited commercial species, these measures must necessarily include partial or total restriction of fishing activities, depending on the type of fishing gear used and the different impacts the activity has on the exploited area.

As indicated by the Food and Agriculture Organization of the United Nations (FAO)<sup>55</sup>, fishing is not the only threat to vulnerable marine ecosystems; waste dumping, contamination, mineral drilling/exploitation and climate change must also be taken into account.

The most obvious anthropogenic effects identified on these seamounts are remnants of waste and fishing gear (buoys, lines, nets, hooks, etc.)- plastics, food packaging, bottles, fabrics, jars, canisters, metal waste, etc.

Although there is no data available on how the communities present on these seamounts are affected by this waste, one of the most serious threats may be acidification. Ses Olives is an area where an important presence of pteropods has been observed, a taxa that is extremely vulnerable to changes in sea water pH. Important coral and gorgonian communities have also been observed on both Emile Baudot and Ausias March, species that are very sensitive to modifications in sea water chemistry and temperature.

In fact, important extensions of dead corals were identified on Emile Baudot between 250 and 350 meters deep, although their cause of death is unknown.



Longliner in Balearic waters. © OCEANA/ Carlos Suárez






Garbage found on the seabeds of the Mallorca Channel. © OCEANA



Tug boat with bluefin tuna cages in the spawning area in Balearic waters. © OCEANA/ Keith Ellenbogen





# THE IMPORTANCE OF PROTECTING SEAMOUNTS

All international organisations involved in marine issues and biodiversity conservation are developing strategies to protect seamounts worldwide because of their ecological importance in maintaining global marine biodiversity and their socio-economic importance for industries like high seas fisheries. Traditionally, seamounts have always been areas of intense maritime traffic of large vessels, including those dedicated to fishing and other important extractive industries like mining.

Seamounts are seriously threatened marine ecosystems because they harbour species with slow growth rates and late sexual maturity, making them highly vulnerable to anthropogenic impacts. As such, more and more initiatives are been undertaken to set up a global network of protected seamounts, as the only possible way of guaranteeing their conservation and recovery.

Currently, only a few seamounts have been designated marine protected areas (MPAs) with the goal of conserving the biodiversity they harbour. In 2008 for example, 2,350 km<sup>2</sup> around "El Cachucho" a seamount 36 nm off the coast of Asturias, were declared as a MPA by the Spanish government once the importance and complexity of the communities that live there was proven. Other examples include the Tasmanian Seamounts Marine Reserve in Australia, protected since 1999 and currently part of a much larger marine reserve; and Bowie seamount, which makes up a unique habitat on the high seas because it rises from the seabed at 3,100 meters and almost reaches the surface, 180 km off the western coast of Canada.

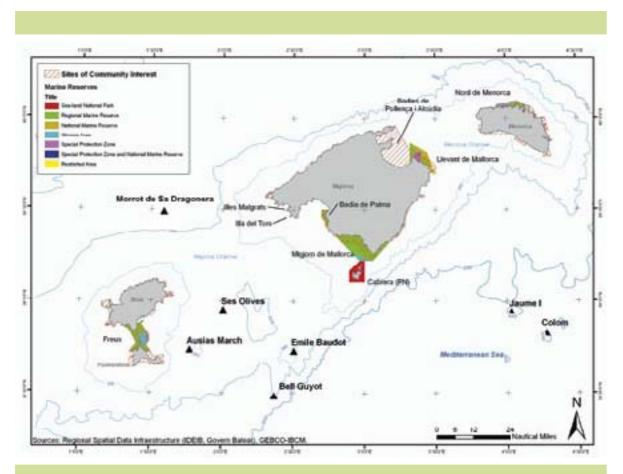


Figure 4. Marine protected areas.



Black coral (Leiopathes glaberrima). © OCEANA

Boarfish (Capras aper). © OCEANA

Furthermore, other protection treaties are being applied to seamounts and focus mainly on recovering fish stocks. Recently, various regional fishing organisations around the world have temporarily or permanently prohibited bottom trawling and other aggressive fishing techniques on seamounts, as a precautionary measure due to the imminent depletion of stocks or as a result of it. These measures are focused on halting the destruction and contributing to the recovery of habitats that are essential for overexploited fishing resources, such as deep sea coral or sponge beds, commonly found on seamounts.

On a global scale, the protection of seamounts is based on only a few legislative tools that obligate countries around the world to halt the negative effects of their activities at sea, particularly the effects of fishing, mining and transportation.

- In 1995, the **FAO** published the Code of Conduct for Responsible Fisheries to guide governments towards the sustainble use of marine live resources by protecting and conserving marine ecosystems.
- In resolution A/57/141 on oceans and the law of the sea of 2003<sup>56</sup>, the **United Nations General Assembly** urges the most important international organisations involved in marine<sup>57</sup> affairs to improve the management of risks that maritime activities pose to marine biodiversity associated with seamounts, within the framework of the United Nations Convention on the Law of the Sea. Consequently, resolution 61/105<sup>58</sup> was adopted in 2006, by which Member States are required to adopt immediate measures to protect vulnerable marine ecosystems, seamounts included, from destructive fishing activities, acknowledging the importance and value of the ecosystems they harbour.
- The United Nations Convention on Biological Diversity<sup>59</sup> (CBD; Rio de Janeiro, 1992), an international treaty for the conservation of world biodiversity, establishes the requirement to protect at least 10% of world marine ecoregions before 2012. The main objective is to halt the loss of biodiversity and for this, the protection of world hotspots of biodiversity, i.e. seamounts, is essential.

In the EU, there are a variety of directives that are directly related to the conservation of marine species and habitats, and these must be applied and developed by all Member States. These include:

- The Marine Strategy Framework Directive<sup>60</sup>, which establishes the objective of integrating and improving all EU policies concerning the management of the oceans. Among its main objectives is the creation of a network of marine protected areas that comply with all European and international agreements, conventions and legislations.
- Annex I of Directive 92/43/CEE<sup>61</sup> on the Conservation of Natural Habitats and Wild Species of Fauna and Flora (Habitats Directive) includes the types of habitats of community interest whose conservation requires the designation of Special Areas of Conservation (SAC). Unfortunately, of the 230 habitats included for protection, only five are marine habitats: sandbanks which are slightly covered by sea water all the time, Posidonia beds, reefs, submarine structures made by leaking gases, fully or partly submerged caves. All submarine structures are considered reefs according to the *Interpretation Manual of European Union Habitats* and as such, seamounts are habitats of community interest whose conservation requires their designation as MPAs. In addition, annexes II, IV and V, list animal and vegetable species of community interest, and Member States are required to designate special areas for their conservation or establish management measures. Of these, only 30 are marine species, and some are found on seamounts including the bottlenose dolphin (*Tursiops truncatus*) and the loggerhead turtle (*Caretta caretta*).
- The **Birds Directive**<sup>62</sup> also lists dozens of marine species including some found in the Mallorca Channel, as indicated above, and the endangered Balearic shearwater (*Puffinus mauretanicus*).

At the Mediterranean level, there are various international conventions and agreements that have been transposed into European law. Mediterranean coastal Member States are required to strengthen the protection of the marine environment, including seamounts among other ecosystems.

- The Barcelona Convention for the protection of the marine environment and the coastal region of the Mediterranean, in its Protocol on Specially Protected Areas and Biological Diversity, also contemplates the protection of highly valuable natural areas, representative marine ecosystems that are important for marine biodiversity and habitats that are essential for the survival, reproduction and recovery of endangered and endemic species of fauna and flora. Seamounts are globally acknowledged as hotspots of marine biodiversity, areas of high primary production and elevated rates of speciation due to their isolated location. They are therefore essential environments for countless marine species and conserving them is essential for maintaining biodiversity in the Mediterranean Sea.
- The Agreement on the Conservation of Cetaceans of the Black Sea, Mediterranean Sea and Contiguous Atlantic Area (ACCOBAMS) indicates that "Parties will make an effort to create and manage specially protected areas for cetaceans corresponding to the areas which serve as habitat and/or which provide important food resources for them," thereby increasing the possibility that seamounts may be considered MPAs.

- The General Fisheries Commission for the Mediterranean (GFCM)<sup>63</sup> is responsible for managing fisheries resources in the Mediterranean, according to FAO directives. For this, it requires the parties, including Spain, to establish fisheries restricted areas to protect sensitive deep-sea habitats. Until now, only three habitats have been protected under this designation, including one of the tallest seamounts in the Mediterranean, the Eratosthenes. Furthermore, as indicated above, the commission classifies over one hundred fish, molluscs and crustaceans as priority species and seven of these have already been documented on these submarine structures, while roughly 40 species include these areas within their distribution range.



Gorgonian (Callogorgia verticilata). © OCEANA

Coralligenous bed. © OCEANA

At the national level, apart from the laws and conventions mentioned above and with which Spain must comply, there are also various laws and texts that establish the urgent need to include seamounts in the Spanish network of marine protected areas.

- The Ley del Patrimonio Natural y la Biodiversidad<sup>64</sup> (Law on Natural Heritage and Biodiversity) of 2007, includes the designation MPA in Spanish law, complying with EU directives and creating a network of marine protected areas. Since then, only one area, "El Cachucho" off Asturias, has been declared a marine protected area, affording protection to a wide variety of marine species, many of which are listed as protected.
- La Estrategia Española para la Conservación y el Uso Sostenible de la Diversidad Biológica<sup>65</sup> (the Spanish Strategy for the Conservation and Sustainable Use of Biological Diversity) acknowledges that, with roughly 80,000 taxa, Spain is responsible for conserving the widest range of diversity on the European continent. It also specifically mentions the marine environment and indicates the importance of complying with national, European and international conservation agreements as "an urgent requirement", including the designation of SCI's, and with the commitments established by the IV Protocol of the Barcelona Convention on the Protection of the marine environment and the coastal region of the Mediterranean and the Agreement for the Protection of Small Cetaceans in the Mediterranean, within the framework of the Bonn Convention; among others.

- The Ley de la Red de Parques Nacionales<sup>66</sup> (Law on the Network of National Parks), approved in 2007, lists in its annexes the marine ecosystems that should be included in the protection network, expressly mentioning "large seamounts and submarine caves, tunnels and canyons" among other criteria that correspond to the Balearic seamounts (see below).
- The results of different research projects focused on defining the ecology of the seamounts show that they harbour most of the ecosystems included in the law's annex, and large seamounts themselves are one of these ecosystems. Since its approval, no seamount has been included in this network. Of the 14 Spanish national parks, only three include a marine environment, though they are limited in reach and are always associated with land:
  - Doñana National Park in the Gulf of Cadiz: with only 3,700 marine hectares legally protected as part of the park's terrestrial zone, it leaves important marine fauna unprotected outside its limits.
  - The National Park of the Atlantic Islands in Galicia, where 7,285 marine hectares around the islands harbour extraordinary biological richness. Numerous sandbanks close to the islands also harbour high levels of diversity of endangered marine fauna and flora, although these are located outside the limits of the park and are therefore not protected.
  - The Cabrera Archipelago National Park, in the Balearic Islands, includes 8,703 marine hectares in its protected area. Again, important habitats like kelp forests, rhodolith beds and gorgonian gardens or protected species like red corals (*Corallium* spp.) and the knobbed triton (*Charonia lampas*) are not protected because they are outside the park's limits.



Dying jellyfish (Pelagia noctiluca). © OCEANA





Echinoderm (Holothuria tubulosa). © OCEANA

Rattail (Coelorinchus caelorhincus). © OCEANA

### Other laws protecting biodiversity

As indicated in table 3, 25 of the species identified so far on the seamounts of the Mallorca Channel are included in conventions, directives, laws or lists of endangered or protected species of fauna and flora.

Apart from those already mentioned, other important laws that can be applied in this case include:

- Law 4/1989 on the Conservation of Natural Spaces and Wild Species of Flora and Fauna<sup>67</sup> and subsequent modifications, through the National Catalogue of Threatened Species<sup>68</sup>, includes more than 50 marine species in its lists, especially birds and mammals, but also invertebrates like the knobbed triton (*Charonia lampas*) found on Ausias March or the sea urchin (*Centrostephanus longispinus*) present in the Mallorca Channel.
- Concerning protected habitats, the **Comprehensive Management Plan for the conservation of fishery resources in the Mediterranean**<sup>69</sup> establishes in its article 5 that "fishing with trawling nets, dredges or seining nets over *Posidonia oceanica* beds or any other seagrass beds, coralligenous and maerl beds is prohibited". These last two ecosystems are abundant on the seamounts of the Balearic Islands.
- The Convention on the Conservation of European Wildlife and Natural Habitats or the Berne Convention lists roughly 130 marine species in its annexes (and dozens of birds), including all cetaceans and sea turtles, anthozoans like Savalia savaglia (present on Ses Olives), the carnivorous sponge Asbestopluma hypogea (found on Ausias March), the sponge Spongia agaricina (documented on Emile Baudot and Ausias March), etc.
- The **Convention on Migratory Species** (CMS)<sup>70</sup> or the Bonn Convention. Apart from ACCOBAMS (see above), which depends on this convention, its annexes include many species of birds, mammals, reptiles and elasmobranchs present or potentially present on these seamounts.
- The Convention on International Trade in Endangered Species of Wild Fauna and Flora (CITES)<sup>71</sup> or the Washington Convention: although it only regulates international trade, CITES clearly indicates which species are endangered and are hence in need of management measures. Various species listed in its annexes are found on the seamounts of the Mallorca Channel, including black corals (*Antipathes* spp., *Leiopathes glaberrima*) and button cup corals (*Caryophyllia* spp). It also lists various vertebrates commonly found in the Mallorca Channel, including birds, turtles, mammals and fish.
- We should also mention the various red lists of fauna and flora, such as the one compiled by the International Union for Conservation of Nature (IUCN)<sup>72</sup> or the one compiled by the Regional Government of the Balearic Islands<sup>73</sup> which lists 8 species found on the seamounts of the Mallorca Channel.





CONCLUSION AND PROPOSAL FOR A NATIONAL MARINE PARK OF THE SEAMOUNTS OF THE MALLORCA CHANNEL All marine areas currently protected in the Balearic Islands are located on the coasts or are related to archipelagos, islands or islets, so the habitats and communities they harbour are not usually found outside the infralittoral zone.

This proposal aims to include these three seamounts within the Natura 2000 network so they may be subsequently included in the Network of National Parks. The seamounts of the Mallorca Channel are located within the territorial sea (Ausias March), in the contiguous area (Ses Olives) and in the fishery protected zone (Ses Olives and Emile Baudot). Declaring this a marine protected area would would allow it to fall under various types of conservation designations, including the combination of National Park with other national and international designations (Marine Reserve, SPAMI, etc.). Taking into account the oceanographic and biological characteristics of these seamounts and the species they harbour, described in this report, the proposed area is also an ideal candidate for protection by the GFCM as a fisheries restricted area in order to protect deep-sea vulnerable habitats. This would mean the Spanish government is actively promoting marine conservation away from the coasts and shallow areas, establishing a precedent for environmental protection of the seamounts and deep waters of the Mediterranean.

Rhodolith beds. © OCEANAImage: Second se

The designation of a national park of the seamounts on the high seas of the Mallorca Channel would substantially increase the ecosystemic diversity of the protected spaces, including almost fifty habitats and marine communities, and hundreds of species. In addition, apart from complying with Law 42/2007 on Natural Heritage and Biodiversity<sup>74</sup>, the "Cibeles" priorities of the Spanish government to halt the loss of biodiversity<sup>75</sup>, the Order ARM/143/2010 for the establishment of a Comprehensive Fishery Plan for the Mediterranean<sup>76</sup> and the draft bill on the Law of Maritime Fishing and Aquaculture of the Balearic Islands<sup>77</sup>, the proposal to create this protected area would also respond to 11 of the 13 natural Spanish

marine systems to be represented in the network of national parks, according to the law<sup>78</sup>. Only seagrass beds and communities of photophilic or laminarian algae would be left out of the bathymetric distribution range of these seamounts and would not meet the criteria to create a national park (except species like *Laminaria rodriguezii* and possibly *Phyllariopsis purpurascens*, not yet identified on these structures). The rest would be:

- Systems associated with submarine gas seeps.

Found in the mud volcano fields north of Emile Baudot. These systems may also be found in other areas because both Emile Baudot and Ausias March are of volcanic origin.

- Detritic and sedimentary bottoms.

All of the walls and bases of these seamounts are heavily covered by sediments. In fact, most of the peak of Ses Olives is covered by soft sediment. The deeper area, especially the slope, is dominated by planktonic sediment generating a mud bottom with biogenic material with strong presence of foraminiferans like *Orbulina universa*<sup>79</sup>.

- Deep-sea coral beds.

Some deep areas of Emile Baudot show high concentrations of deep-sea scleractinian corals, sometimes alive, but also large extensions of dead colonies. Furthermore, the shallow areas of both Emile Baudot and Ausias March harbour important communities of soft corals or gorgonians that should be protected. We should also mention the presence of large black corals (*Leiopathes glaberrima*) on the walls of Ses Olives.

- Maerl beds.

This type of coralligenous bed has been documented on both Emile Baudot and Ausias March, covering large extensions between 80 and 130 meters depth.

- Coralligenous communities.

Like maerl beds, coralligenous communities cover large areas of Emile Baudot and especially Ausias March, and some coralline algae can be found close to 150 meters depth.

- Pelagic passing areas, spawning areas or areas with regular presence of cetaceans or large migratory fish.

Apart from the fact that the Mallorca Channel is an important spawning ground for large pelagic species like bluefin tuna (*Thunnus thynnus*), albacore (*Thunnus alalunga*) and swordfish (*Xiphias gladius*), cetaceans are also commonly found around these seamounts. During the samplings completed by Oceana, groups of bottlenose dolphin (*Tursiops truncatus*) were often seen around Ses Olives; and a dolphin skull was found on Emile Baudot. Other species of cetaceans can also be found in this channel including striped dolphins (*Stenella coeruleoalba*), pilot whales (*Globicephala melas*), etc.

Although not specifically mentioned in any law, other highly migratory species also present on these seamounts, like sea turtles, should also be taken into account. - Large seamounts, submarine caves, tunnels and canyons.

The three structures can be considered seamounts and banks and can be included within this category. Caves, tunnels and other cavities can also be found on seamounts.

- Large filtering communities: Sponges, ascidians and bryozoans.

The three seamounts harbour important and abundant communities of poriferans, creating sponge fields on coralligenous or maerl beds in some areas. These are also common on other substrates. The presence of some species protected by international conventions should also be mentioned, including *Spongia agaricina, Axinella polypoides* and *Asbestopluma hypogea* (although this last is not a filter feeder, but a carnivorous "hunter").

Ascidians and bryozoans, although less abundant, are also present.

- Communities on hard substrates with populations of photophilic or shadetolerant algae.

As indicated above, sunlight reaches the shallower parts of Emile Baudot and Ausias March, allowing the development of algal communities, coralligenous communities and other sciaphilic species.

- Shoals and sharp escarpments.

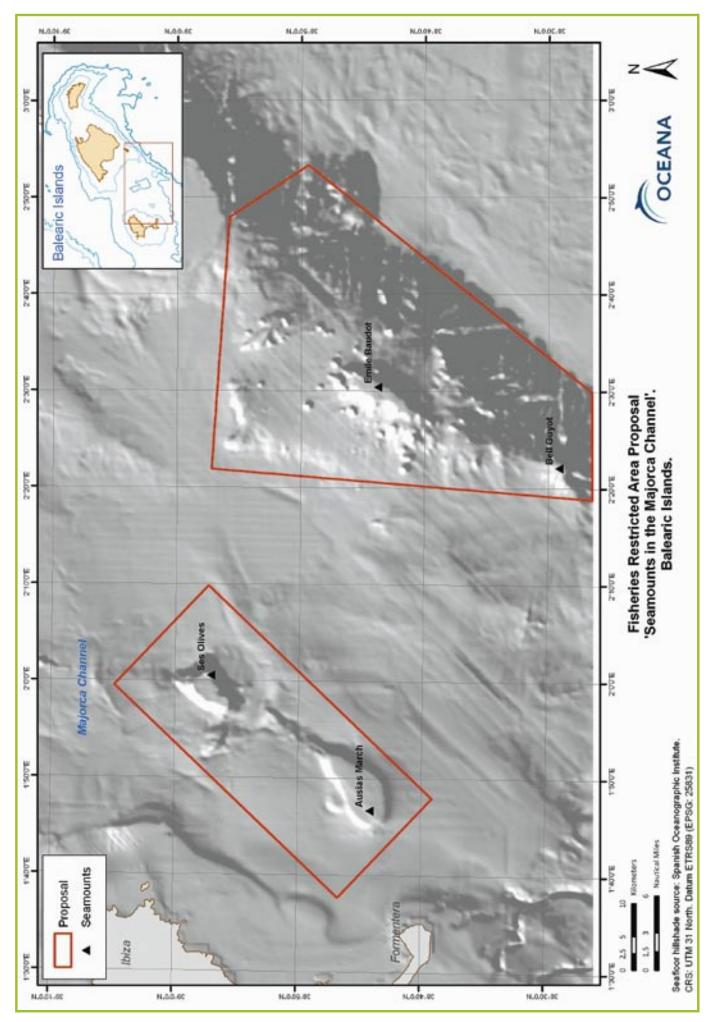
The Emile Baudot escarpment is possibly the largest and deepest one in the Spanish Mediterranean. The shoals and smaller escarpments of the other seamounts in this channel should also be taken into account.


- Rocky banks.

By nature, seamounts are rocky banks and, in addition, their bottoms are comprised of hard substrates perfect for the development of a wide variety of communities (gorgonian gardens, sponge fields, deep-sea corals, etc.).

As we have explained in this document, because seamounts are unique habitats of biological importance included in agreements and conventions on marine conservation, a marine protected area should be created in the Mallorca Channel. This area should be considered a National Park.

Proposal for a Marine Protected Area in the Mallorca Channel (Western Mediterranean)







# REFERENCES

#### INTRODUCTION

- 1.\_ Richer de Forges B., Koslow J. A. & G. C. B. Poore (2000). Diversity and endemism of the benthic seamount fauna in the southwest Pacific. Nature 405:944-947.
- Wessel, P., D. T. Sandwell, and S.-S. Kim. 2010. The global seamount census. Oceanography 23(1):24-33.
- 3.\_\_Kitchingman A., Lai S., Morato T. & D. Pauly (2007). How many seamounts are there and where are they located? Chapter 2 in *Seamounts: Ecology, Conservation and Management*, T. J. Pitcher, T. Morato, P. J. B. Hart, M. R. Clark, N. Haggan, and R. S. Santos, eds, Fish and Aquatic Resources Series, Blackwell, Oxford, UK.
- 4.\_ Hall J. K., Udintsev G. B. & Y. Y. Odinikov (1994). The bottom relief of the Levantine Sea. In Krasheninnikov V.A. & J. K. Hall (Eds). Geologic Structure of the Northeastern Mediterranean: Jerusalem (Historical Productions- Hall Ltd.), 5-32.

#### SEAMOUNTS OF THE BALEARIC PROMONTORY

- 5.\_ Acosta J., Canals M., López-Martínez J., Muñoz A., Herranz P., Urgeles R., Palomo C. & J. L. Casamor (2003). The Balearic Promontory geomorphology (western Mediterranean): morphostructure and active processes, Geomorphology 49 (3-4) (2003) 177-204.
- Acosta J., Ancochea E., Canals M., Huertas M. J. & E. Uchupi (2004). Early Pleistocene volcanism in the Emile Baudot Seamount, Balearic Promontory (western Mediterranean Sea). Marine Geology, Vol. 207 (1-4): 247-257; Acosta J., Munoz A., Herranz P., Palomo C., Ballesteros M., Vaquero M. & E. Uchupi (2002) Geodynamics of the Emile Baudot Escarpment and the Balearic Promontory, western Mediterranean, Mar Petrol Geol, 18 (3):349-369.
- 7.\_ Millot C. (1994). Models and data: a synergetic approach in the western Mediterranean Sea. In Malanotte-Rizzoli, P. and Robinson, A. R. (eds), Ocean Processes in Climate Dynamics: Global and Mediterranean Examples. Kluwer, Amsterdam, pp. 407-425; Garcia-Lafuente J. M., López-Jurado J. L., Cano N., Vargas M. & J. Aguiar (1995). Circulation of water masses through the Ibiza Channel. Oceanol. Acta 18, 245–254; García-Ladona, E., Castellón, A., Font, J. et al. (1996) The Balearic current and volume transports in the Balearic basin. Oceanol. Acta, 19, 489-497; López-Jurado J. L., Garcia-Lafuente J. M., Pinot J. M. & A. Álvarez (1996). Water exchanges in the Balearic channels. In Briand, F. (ed.), Dynamics of Mediterranean Straits and Channels. CIESM Science Series 2. Bull. Inst. Oceanogr. Monaco., 17, 41-63; Pinot J. M., López-Jurado J. L. & M. Riera (2002). The CANALES experiment (1996-1998). Interannual, seasonal and mesoscale variability of the circulation in the Balearic channels. Prog. Oceanogr., 55, 335-370; García E., Tintoré J., Pinot J. M., Font J. & M. Manriquez (1994). Surface circulation and dynamic of the Balearic Sea. Seasonal and interannual variability of the Western Mediterranean Sea. Coastal and Estuarine Studies, 46: 73-91; Lopez-Jurado J. L. (2002). Interannual variability in waters of the Balearic Islands. In Tracking Long-term Hydrological Change in the Mediterranean Sea. Monaco. Ciesm Workshop Series, 16, special issue: 33-36; Lopez-Jurado J. L., Pinot J. M., Gonzalez-Pola C., Jansa J. & M. L. Fernández de Puelles (2001). Interannual variability of the circulation in the Balearic channels (1996e2000). Rapport Commission International Mer Mediterranee, 36: 74 ; Marcos M., Monserrat S., López-Jurado J. L., Massutí E., Oliver P. & J. Morante (2007). A mesoscale index to describe the regional ocean circulation around the Balearic islands. Rapp. Comm. int. Mer Médit., 38, 168 pp.
- Pascual A., Buongiorno Nardelli B., Larnicol G., Emelianov M. & D. Gomis (2002). A case of an intense anticyclonic eddy in the Balearic Sea (western Mediterranean), J. Geophys. Res., 107(C11), 3183: 4.1-4-12.
- 9.\_ Fernández-Puelles, M. L.; Jansá, J.; Gomis, G.; Gras, D.; Amengual, B (1997). Variación anual de las principales variables oceanográficas y planctónicas en una estación nerítica del mar Balear. Boletín del Instituto Español de Oceanografía, 1997; 13 (1-2): 13-33.
- 10.\_ Fernández de Puelles M. L., Valencia J. & L. Vicente (2004). Zooplankton variability and climatic anomalies during the period 1994 to 2001 in the Balearic Sea (Western Mediterranean). ICES Journal of Marine Science, 61: 492-500.
- 11.\_ Fernández de Puelles M. L., Valencia J., Jansá J. & A. Morillas (2001). Hydrographical characteristics and zooplankton distribution in the Mallorca Channel (Western Mediterranean): spring 2001. ICES Journal of Marine Science, 61: 654-666.
- 12.\_ Pinot J. M., Tintore J. & D. Gomis (1994) Quasi-synoptic mesoscale variability in the Balearic Sea. Deep-Sea Res Part I Oceanogr Res Pap 41:897–914; Galarza J. A., Carreras-Carbonell J., Macpherson E., Pascual M., Roques S., Turner G. F. & Ciro Rico (2009). The influence of oceanographic fronts and early-life-history traits on connectivity among littoral fish species. PNAS, 106 (5): 1473–1478
- 13. López-Jurado J. L., González-Pola C. & P.Vélez-Belchí (2005). Observation of an abrupt disruption of the longterm warming trend at the Balearic Sea, western Mediterranean Sea, in summer 2005, Geophys. Res. Lett., 32, L24606. 4 pp.; Fernández de Puelles M. L. & J. C. Molinero (2007), North Atlantic climate control on plankton variability in the Balearic Sea, western Mediterranean, *Geophys. Res. Lett.*, 34, L04608.
- 14.\_ Salat J., Emelianov M. & J. L. López-Jurado (2006). Unusual extension of Western Mediterranean deep waterformation during winter 2005. 5" Asamblea hispano-portuguesa de geodesia y geofísica. Sevilla 2006. 1-4 pp.

- 15. Massutí E., Monserrat S., Oliver P., Moranta J., López-Jurado J. L., Marcos M., Hidalgo M., Guijarro B, Carbonell A. & P. Pereda (2008). The influence of oceanographic scenarios on the population dynamics of demersal resources in the western Mediterranean: Hypothesis for hake and red shrimp off Balearic Islands. Journal of Marine Systems, 71 (3-4): 421-438.
- 16.\_ Fernández de Puelles M. L. & J. Molinero (2008). Decadal changes in hydrographic and ecological time-series in the Balearic Sea (western Mediterranean), identifying links between climate and zooplankton. ICES Journal of Marine Science, 65: 311–317; Fernández de Puelles M. L., Valencia J. & L. Vicente L. (2004). Zooplankton variability and climatic anomalies during the period 1994 to 2001 in the Balearic Sea (Western Mediterranean). ICES Journal of Marine Science, 61: 492-500; Fernández Puelles M. L., Grás D. & S. Hernández-León (2003). Annual Cycle of Zooplankton Biomass, Abundance and Species Composition in the Neritic Area of the Balearic Sea, Western Mediterranean. Marine Ecology, 24 (2): 123-139. Fernández-Puelles M. L., Jansá J., Gomis G., Gras D. & B. Amengual (1997). Variación anual de las principales variables oceanográficas y planctónicas en una estación nerítica del mar Balear. Boletín del Instituto Español de Oceanografía, 1997; 13 (1-2): 13-33; Fernández de Puelles M. L., Valencia J., Jansá J. & A. Morillas (2001). Hydrographical characteristics and zooplankton distribution in the Mallorca Channel (Western Mediterranean): spring 2001. ICES Journal of Marine Science, 61: 654-666; Fernández de Puelles M. L., Alemany F. & J. Jansá (2007). Zooplankton time-series in the Balearic Sea (Western Mediterranean): Variability during the decade 1994-2003. Progress In Oceanography, Volume 74, Issues 2-3, August-September 2007, Pages 329-354.
- 17.\_ Fernández de Puelles M. L., Valencia J., Jansá J. & A. Morillas (2001). Hydrographical characteristics and zooplankton distribution in the Mallorca Channel (Western Mediterranean): spring 2001. ICES Journal of Marine Science, 61: 654-666.
- 18. \_ Dicenta, A (1977). Zonas de puesta del atún (*Thunnus thynnus* L.) y otros túnidos en el Mediterráneo occidental y primer intento de evaluación del stock de reproductores de atún. Bol. Inst. Esp. Oceanogr., 234: 109-135; Dicenta A., Franco C. & A. Lago de Lanzós (1983). Distribution and abundance of the families Thunnidae and Mullidae in the Balearic waters. Rapp. Comm. Int. Mer. Médit., 28, 149-153; Dicenta A., Piccinetti C. & G. Piccinetti-Manfrin (1975). Observaciones sobre la reproducción de los túnidos en las islas Baleares. Bol. Inst. Esp. Oceanogr., 204, 27-37; Alemany, F. (1997) Ictioplancton del Mar Balear. PhD Thesis. University of Illes Balears, Palma de Mallorca, Spain. Alemany, F. and Massutí, E. (1998) First record of larval stages of Coryphaena hippurus (Pisces: Coryphaenidae) in the Mediterranean Sea. Sci. Mar., 62, 181-184; Alemany F., Deudero S., Morales-Nin B., López-Jurado J. L., Jansà J., Palmer M & I. Palomera (2006). Influence of physical environmental factors on the composition and horizontal distribution of summer larval fish assemblages off Mallorca island (Balearic archipelago, western Mediterranean). Journal of Plankton Research, 28 (5): 473-487.
- 19.\_ Alemany F., Deudero S., Morales-Nin B., López-Jurado J. L., Jansà J., Palmer M & I. Palomera (2006). Influence of physical environmental factors on the composition and horizontal distribution of summer larval fish assemblages off Mallorca island (Balearic archipelago, western Mediterranean). Journal of Plankton Research, 28 (5): 473-487.
- 20.\_ García A., Alemany F., Velez-Belchí P., López Jurado J. L., Cortés D., de la Serna J. M., González Pola C., Rodríguez J. M., Jansá J. & T. Ramírez (2005). Characterization of the bluefin tuna spawning habitat off the Balearic archipelago in relation to key hydrographic Features and associated environmental conditions. Col. Vol. Sci. Pap. ICCAT, 58 (2): 535-549.
- 21. Garcia A., Alemany F., de la Serna J. M., Oray I., Karakulak S., Rollandi L., Arigò A. & S. Mazzola (2005). Preliminary results of the 2004 bluefin tuna larval surveys off different Mediterranean sites (Balearic archipelago, Levantine sea and the Sicilian Channel). Col. Vol. Sci. Pap. ICCAT, 58 (4): 1420-1428; García A., Alemany F. & J. M. Rodríguez (2002). Distribution of tuna larvae off the Balearic sea: preliminary results of the tunibal 0600 larval survey. Col. Vol. Sci. Pap. ICCAT, 54 (2): 554-560; García A., Alemany F., Velez-Belchí P., López Jurado J. L., de la Serna J. M., González Pola C., Rodríguez J. M. & J. Jansá (2003). Bluefin tuna and associated species spawning grounds in the oceanographic scenario of the Balearic archipelago during June 2001. Col. Vol. Sci. Pap. ICCAT, 55 (1): 138-148; García A., Alemany F., Velez-Belchí P., Rodríguez J. M., López Jurado J. L., González Pola C. & J. M. de la Serna (2003). Bluefin and frigate tuna spawning off the Balearic archipelago in the environmental conditions observed during the 2002 spawning season. Col. Vol. Sci. Pap. ICCAT, 55 (3): 1261-1270; García A., Alemany F., Rodríguez J. M., Cortes D., Corregidor F., Ceballos E., Quintanilla L. & P. Velez-Belchí (2008). Distribution and abundance of bullet tuna larvae (Auxis rochei) off the Balearic Sea during the 2003-2005 spawning seasons. Joint GFCM/ICCAT meeting on small tunas fisheries SCRS/008/042. 8 pp; García A., Alemany F., Rodríguez J. M., Cortes D., Corregidor F., Ceballos E., Quintanilla L. & P. Velez-Belchí (2009). Distribution and abundance of bullet tuna larvae (Auxis rochei) off the Balearic sea during the 2003-2005 spawning seasons. Collect. Vol. Sci. Pap. ICCAT, 64 (7): 2184-2191.
- 22.\_ Carbonell A. (2005). Evaluación de la gamba roja, Aristeus antennatus (Risso, 1816), en el Mar. Balear. PhD Dissertation, Universitat de les Illes Balears. 212 pp.
- 23.\_ CenSeam: a Global Census of Marine Life on Seamounts. http://censeam.niwa.co.nz/home
- 24.\_ GFCM (2006). Establishment of fisheries restricted areas in order to protect the deep sea sensitive habitats. Recommendation GFCM/2006/3. General Fisheries Commission for the Mediterranean. 30th Session (FI-716-30). Istanbul, Turkey . 24-26 January 2006. 4-5 pp.
- 25.\_ Galil B. & H. Zibrowius (1998). First Benthos Samples from Eratosthenes Seamount, Eastern Mediterranean. Senckenbergiana marina N°28 (4/4): 111-121.

- 26. Díaz J. I. & A. Maldonado (1985). Facies y procesos en los márgenes continentales del Mediterráneo suroccidental: tratamiento estadístico de variables sedimentológicas. Acta Geológica Hispana 20 (1): 41-57; Zamarreño I., Plana F. & A. Vázquez (1985). Motukoreaita, Filipsita y Calcita: una Secuencia de Alteración Submarina de Basaltos en el margen Sur-Balear. Acta Geológica Hispana 20 (1): 81-93; Camerlenghi A., Accettella D., Costa S., Lastras G. Acosta J., Canals M. & N. Wardell (2009). Morphogenesis of the SW Balearic continental slope and adjacent abyssal plain, Western Mediterranean Sea. Int J Earth Sci (Geol Rundsch) 98: 735-750; Lastras G., Canals M., Urgeles R., Hughes-Clarke J. E. & J. Acosta (2004). Shallow slides and pockmark swarms in the Ibiza Channel, western Mediterranean Sea. Sedimentology, 51 (4): 837-850; Acosta J., Canals M., López-Martinez J., Muñoz A., Herranz P., Urgeles R., Palomo C. & J. L. Casamor (2002). The Balearic Promontory geomorphology (western Mediterranean): morphostructure and active processes. Geomorphology 49, 177–204; Acosta J., Muñoz A., Herranz P., Palomo C., Ballesteros M., Vaquero M. & E. Uchupi (2001). Geodynamics of the Emile Baudot Escarpment and the Balearic Promontory, Western Mediterranean. Mar. Pet. Geol. 128, pp. 349-369; Acosta J., Ancochea E., Canals M., Huertas M.J. & E. Uchupi (2004). Early Pleistocene volcanism in the Emile Baudot Seamount, Balearic Promontory (western Mediterranean Sea). Marine Geology, 207 (1-4): 247-257; Acosta J., Canals M., Carbó A., Muñoz Martín A. & R. Urgeles (2004). Sea floor morphology and Plio-Quaternary sedimentary cover of the Mallorca Channel, Balearic Islands, Western Mediterranean. Marine Geology, 206: 165-179; Zamarreño I., Plana F., Vasquez A. & D. A. Clague (1989): Motukoreaite: a common alteration product in submarine basalts. Am. Mineral. 74, 1054-1058.
- 27.\_ Aguilar R., Torriente A. & S. García (2008). Propuesta de Áreas Marinas de Importancia Ecológica. Atlántico sur y Mediterráneo español. Oceana - Fundación Biodiversidad. 132 pp; Aguilar R., de Pablo M. J. & M. J. Cornax (2007). Illes Balears. Propuesta para la gestión de hábitats amenazados y la pesca. Oceana - Obras Social Fundación La Caixa. 200 pp.
- 28.\_ Guijarro B, & E. Massutí (2006). Selectivity of diamond- and square-mesh codends in the deepwater crustacean trawl fishery off the Balearic Islands (western Mediterranean). ICES Journal of Marine Science, 63: 52-67; Massutí, E., and Moranta, J. 2003. Demersal assemblages and depth distribution of elasmobranchs from the continental shelf and slope off the Balearic Islands (western Mediterranean). ICES Journal of Marine Science, 60: 753-766; Maynou F. & J. E. Cartes (2000). Community structure of bathyal decapod crustaceans off south-west Balearic Islands (western Mediterranean): seasonality and regional patterns in zonation. J. Mar. Biol. Ass. 80: 789-798; Morales-Nin B., Maynou F., Sardà F., Cartes J., Moranta J., Massutí E., Company J., Rotllant G., Bozzano A. & C. Stefanescu (2003). Size Influence in Zonation Patterns in Fishes and Crustaceans from Deep-water Communities of the Western Mediterranean. J. Northw. Atl. Fish. Sci., 31: 413.430; Quetglas A., Carbonell A. & P. Sánchez (2000). Demersal Continental Shelf and Upper Slope Cephalopod Assemblages from the Balearic Sea (North-Western Mediterranean). Biological Aspects of Some Deep-Sea Species. Estuarine, Coastal and Shelf Science 50, 739-749; Moranta J., Quetglas A., Massutí E., Guijarro B., Hidalgo M. & P. Diaz (2008). Spatio-temporal variations in deep-sea demersal communities off the Balearic Islands (western Mediterranean). Journal of Marine Systems 71 (2008) 346-366; Massutí E., Mas R., Reñones O. & F. Ordines (2007). Evaluación de la pesca de arrastre de plataforma en el área comprendida entre Cala Rajada, Cabrera y la bahía de Palma (Este y Sur de Mallorca). Conselleria d'Agricultura i Pesca del Govern de les Illes Balears. Septiembre, 2007: 287 pp; Moranta J., Stefanescu C., Massutí E., Morales-Nin B. & D. Lloris (1998). Fish community structure and depth-related trends on the continental slope of the Balearic Islands (Algerian basin, western Mediterranean). Mar Ecol Prog Ser, 171: 247-250; Cartes J.E., Maynou F., Morales-Nin B., Massutí E. & J. Moranta (2001). Trophic structure of a bathyal benthopelagic boundary layer community south of the Balearic Islands (southwestern Mediterranean). Mar Ecol Prog Ser, 215: 23-35; Massutí E., Gordon J. D. M., Moranta J., Swan S. C. & C. Stefanescu (2004). Mediterranean and Atlantic deep-sea fish assemblages: differences in biomass composition and size-related structure. Scientia Marina 68 (Suppl.3): 101-115.
- 29.\_ Alemany F., Deudero S., Morales-Nin B., López-Jurado J. L., Jansà J., Palmer M & I. Palomera (2006). Influence of physical environmental factors on the composition and horizontal distribution of summer larval fish assemblages off Mallorca island (Balearic archipelago, western Mediterranean). Journal of Plankton Research, 28 (5): 473-487; García A., Alemany F., Rodríguez J. M., Cortés D., Ramírez T., Corregidor F., López-Jurado J. L., Vélez-Balchí P. & C. González-Pola (2005). Larval fish assemblage of the surface waters off the Balearic archipelago during the TUNIBAL 07/2003 survey. Póster. 29<sup>th</sup> Annual Larval Fish Conference. Barcelona, 11-14 July, 2005.
- 30.\_ Cartes J. E., Hidalgo M., Papiol V., Massutí E. & J. Moranta (2009). Changes in the diet and feeding of the hake *Merluccius merluccius* at the shelf-break of the Balearic islands: Influence of the mesopelagic-boundary community. Deep Sea Research Part I: Oceanographic Research Papers, 56 (3): 344-365; Hidalgo M., Tomás J., Høie H., Morales-Nin B. & S. Ulysses (2008). Environmental influences on the recruitment process inferred from otolith stable isotopes in *Merluccius merluccius* off the Balearic Islands. Aquat Biol 3: 195-207. Cartes J. E., Madurell T., Fanelli E. & J. L. López-Jurado (2008). Dynamics of suprabenthos-zooplankton communities around the Balearic Islands (western Mediterranean): Influence of environmental variables and effects on the biological cycle of *Aristeus antennatus* Journal of Marine Systems, 71 (3-4): 316-335.
- 31.\_ Massutí E. & O. Reñones (2005). Demersal resource assemblages in the trawl fishing grounds off the Balearic Islands (western Mediterranean). Scientia Marina, 60 (1): 167-181; Massutí E., Guijarro B., Mas R. & M.M. Guardiola (2005). Selectividad de artes de arrastre en aguas de Mallorca (Illes Balears). Inf. Téc. Inst. Esp. Oceanogr., 184: 58 pp; Carbonell A., Alemany F., Merella P., Quetglas A. & E. Román (2003). The by-catch of sharks in the western Mediterranean (Balearic Islands) trawl fishery.Fisheries Research 61: 7-18.

- 32. Ballesteros E. (1992). Els fons rocosos profunds amb Osmundaria volubilis (Linné) R. E. Norris a les Balears. Boll. Soc. Hist. Nat. Balears, 35: 33-50; Ballesteros E. (1994). The deep-water Peyssonnelia beds from the Balearic Islands (western Mediterranean). P. S. Z. N. Mar. Ecol., 15(3/4): 233-253.
- 33. Maynou F. & J. Cartes (2006). Fish And Invertebrate Assemblages From Isidella elongata Facies In The Western Mediterranean. Report of the Working Group of Sgmed 0 -01 (of the Scientific, Technical and Economic Committee for Fisheries-STECF) on Sensitive and Essential Fish Habitats in the Mediterranean Sea. Rome 6-10 March 2006. Pages 289-307.
- 34.\_ Massutí E. & F. Ordinas (2006). Demersal resources and sensitive habitats on trawling grounds along the continental shelf off Balearic Islands (western Mediterranean). Report of the Working Group of Sgmed 0 -01 (of the Scientific, Technical and Economic Committee for Fisheries-STECF) on Sensitive and Essential Fish Habitats in the Mediterranean Sea. Rome 6-10 March 2006. Pages 271-279; Aguilar R., de Pablo M. J. & M. J. Cornax (2007). Illes Balears. Propuesta para la gestión de hábitats amenazados y la pesca. Oceana - Obras Social Fundación La Caixa. 200 pp.
- 35.\_ Fernández de Puelles M. L., Valencia J., Jansá J. & A. Morillas (2001). Hydrographical characteristics and zooplankton distribution in the Mallorca Channel (Western Mediterranean): spring 2001. ICES Journal of Marine Science, 61: 654-666; Massutí, E., and Moranta, J. 2003. Demersal assemblages and depth distribution of elasmobranchs from the continental shelf and slope off the Balearic Islands (western Mediterranean). ICES Journal of Marine Science, 60: 753-766.
- 36.\_ Cartes J. E., Maynou F., Morales-Nin B., Massutí E. & J. Moranta (2001). Trophic structure of a bathyal benthopelagic boundary layer community south of the Balearic Islands (southwestern Mediterranean). Mar Ecol Prog Ser, 215: 23-35;
- 37.\_ Aguilar R., Pastor X., Torriente A. & S. García (2009). Deep-sea Coralligenous Beds observed with ROV on four Seamounts in the Western Mediterranean. In Oceana, The First Mediterranean Symposium on the Coralligenous and other Calcaereous Bioconcretions. Tabarka, Tunisia January 2009. UNEP RAC/SPA.
- 38.\_ Carrasón M., Stefanescu C. & J. E. Cartes (1992). Diets and bathymetric distributions of two bathyal sharks of the Catalan deep sea (western Mediterranean). Marine Ecology Progress Series, 82: 21-30.
- 39.\_ Aguilar R., Mas J. & X. Pastor (1992). Impact of Spanish swordfish longline fisheries on the loggerhead sea turtle Caretta caretta population in the Western Mediterranean. 12<sup>th</sup> Annual Workshop on Sea Turtle Biology and Conservation. February 25-29. 1992. Jekyll Island (GA) USA. Edited by Richardson. J. L. Richardson. T. R. and Nejat, M. NOAAA. NMFS. SFSC. Miami; Carreras C., Cardona L. & A. Aguilar (2004). Incidental catch of the loggerhead turtle Caretta caretta off the Balearic Islands (western Mediterranean). Biological Conservation 117 (2004) 321-329.
- 40.\_ Brotons J. M., Grau A. M. & L. Rendell (2007). Estimating the impact of interactions between bottlenose dolphins and artisanal fisheries around the Balearic Islands. Marine Mammal Science, 24 (1):112–127.
- 41.\_Louzao Arsuaga M. (2006). Conservation biology of the critically endangered Balearic shearwater Puffinus mauretanicus: bridging the gaps between breeding colonies and marine foraging grounds. Programa de Ciències Marines. Tesi Doctoral. IMEDEA, Setembre 2006. Universitat de les Illes Balears.
- 42. EC (1992). Council Directive 92/43/EEC of 21 May 1992 on the conservation of natural habitats and of wild fauna and flora. Official Journal L 206 , 22/07/1992 P. 0007-0050; MARM (no date). Catálogo Nacional de Especies Amenazadas. Listado de taxones por categorías de amenaza. http://www.mma.es/portal/secciones/biodiversidad/especies\_amenazadas/catalogo\_especies/ vertebrados\_aves/pdf/Listado\_CNEA\_web.pdf; CE (1982) Council of Europe 1982. Convention on the Conservation of European Wildlife and Natural Habitats, http://conventions.coe.int/ Treaty/en/Treaties/Html/104.html; BOE (1999). Instrumento de Ratificación del Protocolo sobre las zonas especialmente protegidas y la diversidad biológica en el Mediterráneo y anexos, adoptado en Barcelona el 10 de junio de 1995 y en Montecarlo el 24 de noviembre de 1996, respectivamente. Boletín Oficial del Estado. BOE núm. 302. Sábado 18 diciembre 1999: pp. 44534-44545; CMS (2003) Convention on the Conservation of Migratory Species of Wild Animals (CMS), October 2003. http://www.cms.int/pdf/convtxt/cms\_convtxt\_english.pdf; CITES (1973). Convention on International Trade in Endangered Species of Wild Fauna and Flora. Signed at Washington, D.C., on 3 March 1973. Amended at Bonn, on 22 June 1979. http://www.cites.org/eng/ disc/text.shtml#texttop; IUCN (2010). Red List of Threatened Species. International Union for Conservation of Nature and Natural Resources. http://www.iucnredlist.org/; Govern de Les Illes Balears (2000). Llista vermella dels peixos de les Balears. Documents tècnics de conservació II época, num. 7. Quaderns de Pesca. Núm. Especial 4. Conselleria de Medi Ambient - Conselleria d'Agricultura i Pesca. Govern de les Illes Balears. 126 pp.; y Especies propuestas por expertos a causa de su estado de conservación, vulnerabilidad, fragilidad o ser formadoras de hábitats. Ver Pardo E. & R. Aguilar (2009). Especies Amenazadas. Propuesta para su protección en Europa y España. Oceana - Caixa Catalunya Obra social. Diciembre 2009. 120 pp.
- 43.\_ Aguilar R., Torriente A. & S. García (2008). Estudio Bionómico de Cabrera. Estudio Bionómico de los fondos profundos del Parque Nacional Marítimo-Terrestre del Archipiélago de Cabrera y sus alrededores. Oceana. Govern de les Illes Balears - Conselleria de Medi Ambient. 60 pp ; Aguilar R. de Pablo M. J. & M. J. Cornax (2007). Illes Balears. Propuesta para la gestión de hábitats amenazados y la pesca. Oceana - Obras Social Fundación La Caixa. 200 pp; y observaciones no publicadas.

- 44.\_FAO-GFCM (2006). Report of the ninth session of the Scientific Advisory Committee. Food and Agriculture Organization - General Fisheries Commission for the Mediterranean. Rome, 24-27 October 2006. FAO Fisheries Report No. 814. Rome, FAO.106 p.
- 45.\_ Mancusi C., Clo S., Affronte M., Bradai M. N., Hemida F., Serena F., Soldo A. & M. Vacchi (2005). On the presence of Basking Shark (Cetorhinus maximus) in the Mediterranean Sea. Cybium. 29(4). pp 399-405; Morey G., Martínez M., Massutí E. & J. Moranta (2003). The occurrence of white sharks, *Carcharodon carcharias*, around the Balearic Islands (western Mediterranean Sea). *Environmental Biology of Fishes* 68: 425-432; Bozzano A., D'Onghia G., Sion L., Capezzuto F. & M. Panza (2004). Chondrichthyes species in deep waters of the Mediterranean Sea. Sci. Mar. 68(Suppl.3): 153-162.
- 46.\_ EUNIS (2010). European Nature Information System. http://eunis.eea.europa.eu/
- 47.\_S. Løkkeborg (2005). Impacts of trawling and scallop dredging on benthic habitats and communities. FAO Fisheries Technical Paper N0.477. Food and Agriculture Organisation of the United Nations. Rome, 2005.
- 48.\_ Palanques A., J. Guillén & J. P. Puig (2001). Impact of bottom trawling on water turbidity and muddy sediment of an unfished continental sheld. Limnol. Oceanogr., 46 (2), 2001, 1100-1110.
- 49.\_ A. Dinatale (2006) Report of the Working Group of Sgmed 0 -01 (of the Scientific, Technical and Economic Committee for Fisheries-STECF) on Sensitive and Essential Fish Habitats in the Mediterranean Sea. Rome 6-10 March 2006.
- **50**.\_ Bakun A. (2006). Fronts and eddies as key structures in the habitat of marine fish larvae: Opportunity, adaptive response and competitive advantage. *Scientia Marina* 70 (S2): 105-122.
- 51.\_ Rooker, J. R., Alvarado, J. R., Block, B. A., Dewar, H., De Metrio, G., Corriero, A., Kraus, R. T., Prince, E. D., Rodriguez-Marín, E., Secor, D. H., 2007. Life history and stock structure of Atlantic bluefin tuna (*Thunnus thynnus*). Reviews in Fisheries Science 15, 265-310.
- 52.\_M. García Rodríguez (2004) La gamba roja "Aristeus antennatus" (Risso, 1816) (Crustacea, Decapoda): distribución, demografía, crecimiento, reproducción y explotación en el Golfo de Alicante, Canal de Ibiza y Golfo de Vera. Tesis Doctoral. Universidad Complutense de Madrid.
- 53. Aguilar R., De Pablo M. J. & M. J. Cornax (2007). Illes Balears: propuesta para la gestión de hábitats amenazados y la pesca. Oceana- Obra Social Fundación La Caixa. 200 pp.
- 54. \_ Guijarro B., Massutí E, Moranta J & P. Díaz (2008). Population Dynamics of the red shrimp Aristeus antennatus in the Balearic Islands (Western Mediterranean): Short spatio-temporal differences and influence of environmental factors. Journal of Marine Systems, 71(3-4), pp. 385-402.
- 55.\_ Bensch A., Gianni M., Gréboval D., Sanders J. S. & A. Hjort (2008). Worldwide review of bottom fisheries in the high seas. FAO Fisheries and Aquaculture Technical Paper. No. 522. Rome, FAO. 2008. 145p.

#### THE IMPORTANCE OF PROTECTING SEAMOUNTS

- 56.\_ UN General Assembly Resolution A/57/141. Oceans and the Law of the Sea.
- 57.\_ Organización de Naciones Unidas para la Agricultura y la Alimentación (FAO), Organización Hidrográfica Internacional, la Organización Marítima Internacional (IMO), Autoridad International de los Fondos Marinos (ISA), Programa de Medio Ambiente de Naciones Unidas (UNEP), Secretaría del Convenio sobre la Diversidad Biológica (CBD), Organización Meteorológica Mundial (WMO), Secretariado de Naciones Unidas (División de Asuntos Oceánicos y Derecho del Mar) y la asistencia de Organizaciones Regionales y Subregionales de Pesca.
- 58.\_ UN General Assembly Resolution on Sustainable Fisheries A/61/105.
- 59.\_CBD (2004). COP 7 Decision VII/28 Protected areas (Articles 8 (a) to (e)). Convention on Biological Diversity. United Nations. Kuala Lumpur, 9 20 February 2004.
- 60.\_ EC (2008). Directive 2008/56/EC of the European Parliament and of The Council of 17 June 2008 establishing a framework for community action in the field of marine environmental policy (Marine Strategy Framework Directive). Official Journal of the European Union. 25th of June of 2008. 164/19-40.
- 61.\_EC (1992). Directiva 92/43/CEE del Consejo, de 21 de mayo de 1992, relativa a la conservación de los hábitats naturales y de la fauna y flora silvestres. Diario Oficial n° L 206 de 22/07/1992 pp. 7-50.
- 62.\_ EC (1979). Directiva 79/409/CEE del Consejo, de 2 de abril de 1979, relativa a la conservación de las aves silvestres. Diario Oficial n° L 103 de 25/04/1979: pp. 1-18.
- 63.\_General Fisheries Commission for the Mediterranean (GFCM) http://www.gfcm.org/gfcm
- 64.\_ BOE (2007). Ley 42/2007, de 13 de diciembre, del Patrimonio Natural y de la Biodiversidad. Boletín Oficial del Estado. BOE núm. 299. Viernes 14 diciembre 2007: pp. 51275-51326.
- 65.\_MMA (1998). Estrategia Española para la Conservación y el Uso Sostenible de la Diversidad Biológica Ministerio de Medio Ambiente. Secretaría General de Medio Ambiente. Dirección General de Conservación de la Naturaleza. Gobierno de España.
- 66.\_ BOE (2007). Ley 5/2007, de 3 de abril, de la Red de Parques Nacionales. Boletín Oficial del Estado. BOE núm. 81 Miércoles 4 abril 2007: pp. 14639-14649.

- 67.\_ BOE (1989). Ley 4/1989, de 27 de marzo, de Conservación de los Espacios Naturales y de la Flora y Fauna Silvestre. Boletín Oficial del Estado (BOE) nº 74, de 28 de marzo de 1989. Págs. 8262-8269.
- 68.\_ BOE (1990). Real Decreto 439/1990, de 30 de marzo, por el que se regula el Catálogo Nacional de Especies Amenazadas. Boletín Oficial del Estado Nº 82, de 5 de abril de 1990: 9468-9471.
- 69.\_ BOE (2010). Orden ARM/143/2010, de 25 de enero, por la que se establece un Plan Integral de Gestión para la conservación de los recursos pesqueros en el Mediterráneo. Boletín Oficial del Estado (BOE) Núm. 27 de Lunes 1 de febrero de 2010 Sec. III. Págs. 9163-9167.
- 70.\_CMS (2003) Convention on the Conservation of Migratory Species of Wild Animals (CMS), October 2003. http://www.cms.int/pdf/convtxt/cms\_convtxt\_english.pdf;
- 71.\_ CITES (1973). Convention on International Trade in Endangered Species of Wild Fauna and Flora. Signed at Washington, D.C., on 3 March 1973. Amended at Bonn, on 22 June 1979. http://www. cites.org/eng/disc/text.shtml#texttop
- 72.\_ IUCN (2010). Red List of Threatened Species. International Union for Conservation of Nature and Natural Resources. http://www.iucnredlist.org/
- 73.\_ Govern de Les Illes Balears (2000). Llista vermella dels peixos de les Balears. Documents tècnics de conservació II época, num. 7. Quaderns de Pesca. Núm. Especial 4. Conselleria de Medi Ambient Conselleria d'Agricultura i Pesca. Govern de les Illes Balears. 126 pp.

## CONCLUSION AND PROPOSAL FOR A NATIONAL MARINE PARK OF THE SEAMOUNTS OF THE MALLORCA CHANNEL

- 74.\_BOE (2007). Ley 42/2007, de 13 de diciembre, del Patrimonio Natural y de la Biodiversidad. Viernes, 14 diciembre 2007. BOE N° 299: 51275-51327.
- 75.\_ Gobierno de España (2010). Prioridades "Cibeles". Parar la pérdida de biodiversidad en Europa. Conferencia de la Presidencia Española de la Unión Europea. "Meta y visión post - 2010 en materia de Biodiversidad. El papel de las Áreas Protegidas y de las Redes Ecológicas en Europa". 26-27 de Enero de 2010, IFEMA, Centro de Convenciones Norte. Feria de Madrid, España.
- 76.\_ BOE (2010). Orden ARM/143/2010, de 25 de enero, por la que se establece un Plan Integral de Gestión para la conservación de los recursos pesqueros en el Mediterráneo. Núm. 27 Lunes 1 de febrero de 2010, Sec. III. Pág. 9163-9167.
- 77.\_ GOIB (2010). Esborrany de l'Avantprojecte de Llei de pesca marítima, marisqueig i aqüicultura a les Illes Balears. Conselleria d'Agricultura i Pesca. Govern de les Illes Balears. 143 pp.
- 78.\_ BOE (2007). Ley 5/2007, de 3 de abril, de la Red de Parques Nacionales. Miércoles, 4 abril 2007. BOE N° 81: 14639-14649.
- 79.\_ Cartes J. E., Maynou F., Morales-Nin B., Massutí E. & J. Moranta (2001). Trophic structure of a bathyal benthopelagic boundary layer community south of the Balearic Islands (southwestern Mediterranean). Mar Ecol Prog Ser, 215: 23-35.

### SEAMOUNTS OF THE BALEARIC ISLANDS | 2010

This publication and all related research was completed by **Oceana** with the collaboration of **Fundación Biodiversidad, Fundación MarViva and Fundación La Caixa**.

We would like to thank the *Oceana Ranger* and *MarViva Med* crewmembers, the divers and ROV technicians, as well as the General Directorate of Fisheries of the Regional Government of the Balearic Islands and the Spanish Oceanographic Institute for providing us with documentation and information.

Project Director • Xavier Pastor

Authors • Ricardo Aguilar, Enrique Pardo, María José Cornax, Silvia García, Jorge Ubero

Editor • Marta Madina

Editorial Assistants • Aitor Lascurain, Ángeles Sáez, Natividad Sánchez

Cover • Individuals soft sea star (*Hacelia attenuata*) Ausias March, Channel of Mallorca, Balearic Islands. © OCEANA

Design and layout • NEO Estudio Gráfico, S.L.

Photo montage and printer • Imprenta Roal, S.L.

Portions of this report are intellectual property of ESRI and its licensors and are used under license. Copyright © 2010 ESRI and its licensors. All rights reserved.

Reproduction of the information gathered in this report is permitted as long as © OCEANA is cited as the source.

November 2010



Plaza de España - Leganitos, 47 28013 Madrid (Spain) Tel.: + 34 911 440 880 Fax: + 34 911 440 890 europe@oceana.org www.oceana.org

Rue Montoyer, 39 1000 Bruselas (Belgium) Tel.: + 32 (0) 2 513 22 42 Fax: + 32 (0) 2 513 22 46 europe@oceana.org

1350 Connecticut Ave., NW, 5th Floor Washington D.C., 20036 USA Tel.: + 1 (202) 833 3900 Fax: + 1 (202) 833 2070 info@oceana.org

175 South Franklin Street - Suite 418 Juneau, Alaska 99801 (USA) Tel.: + 1 (907) 586 40 50 Fax: + 1(907) 586 49 44 northpacific@oceana.org

Avenida General Bustamante, 24, Departamento 2C 750-0776 Providencia, Santiago (Chile) Tel.: + 56 2 795 7140 Fax: + 56 2 795 7144 americadelsur@oceana.org

