Chapter 62-340, F.A.C. Data Form Guide

Wetland and Other Surface Water Delineation Version: August 2018 ©



From the Staff of
Wetland Evaluation and Training
Submerged Lands and Environmental Resources Coordination
Florida Department of Environmental Protection

The content of this guide was compiled by members of the Florida Department of Environmental Protection, Submerged Lands and Environmental Resources Coordination, Wetland Evaluation and Training Team. The express purpose of this document is to provide guidance to regulatory staff in order to maintain consistency in the applied field methodologies for wetland delineation pursuant to Chapter 62-340, F.A.C. The information contained in this guide was garnered from various sources pertinent to the field application of wetland delineation methodology outlined in Chapter 62-340, F.A.C. FDEP does not warrant data provided by other sources for accuracy or for any particular use that may require accurate information. This guide is for information purposes only.

Table of Contents Page
Appendix A: subsection 62-340.450(1), (2), (3), F.A.C
<u>Chapter 62-340, F.A.C.</u>
62-340.100 Intent
62-340.200 Definitions
62-340.300 Delineation of Wetlands
62-340.400 Selection of Appropriate Vegetative Stratum
62-340.450 Vegetative Index
62-340.500 Hydrologic Indicators
62-340.550 Wetland Hydrology
62-340.600 Surface Waters
62-340.700 Exemptions for Treatment or Disposal Systems
62-340.750 Exemptions for Surface Waters or
Wetlands Created by Mosquito Control Activities
Surface Water Definitions
Field Identification of Hydric Soils35
Estimating Seasonal High Saturation (SHWT depth)
Stand-alone D Test Indicators
Field Determination of Soil Indicator Texture
Tips for Texturing Soils with High Organic Content ("Rub Tests")
Tips for Approximating Composition of Soil ("Decant Tests")
Tips for Determining Boundary Types of Features in Soil
Tips for Determining Contrast Between Soil Colors
Round 10X % Coating Charts
Feature % Volume Charts
Tips for Determining Shapes of Features in Soil
Tips for Determining Areal Extent of Plants
Map of Land Resource Regions
Map of Major Land Resource Areas
Hydric Soil Field Indicators for LRRs: PTU
Hydric Soil Field Indicators Starting Depth Summary Table
Hydric Soil Field Indicators Simplified Checklist
Glossary from NRCS Field Indicators of Hydric Soils
Appendix B: Histosol and Histic Epipedon Definitions
NRCS Hydric Soil Technical Notes #4 & #13
Appendix C: Hydric Soils Criteria and Technical Standard
Root Size Estimation Chart and Quantity Classes
Supplemental Soil Data
FNAI Natural Communities of Florida List
Appendix A2: Common Name Listing of Vegetative Index
Recommended 5-Step Field Wetland Delineation Procedure
Required and Suggested Field Equipment

Appendix A: subsection 62-340.450(1), (2), (3), F.A.C.

Vegetative Index Plant List (See Appendix A2 (p. 79) for plants listed by common name)

Botanical Name/ Common Name/ Wetland Status

Abildgaardia ovata flat-spike rush FACW

Acacia auriculiformis ear-leaved acacia FAC

Acer negundo box-elder FACW

Acer rubrum red maple FACW

Acer saccharinum silver maple OBL

Acoelorraphe wrightii paurotis palm OBL

Acrostichum spp. leather fern OBL

Aeschynomene indica India joint-vetch FACW

Aeschynomene pratensis meadow joint-vetch OBL

Agalinis aphylla scale-leaf false-foxglove FACW

Agalinis linifolia flax-leaf false-foxglove OBL

Agalinis maritima saltmarsh false-foxglove OBL

Agalinis pinetorum (A. pulchella) false-foxglove FACW

Agalinis purpurea large purple false-foxglove FACW

Agarista populifolia hobble-bush FACW

Agrostis stolonifera redtop FACW

Aletris spp. colic-root FAC

Alisma subcordatum subcordate water-plantain OBL

Alnus serrulata hazel alder OBL

Alopecurus carolinianus tufted foxtail FAC

Alternanthera maritima beach alternanthera FACW - Keys only

Alternanthera paronychioides smooth chaff-flower FAC - Keys only

Alternanthera philoxeroides alligator-weed OBL

Alternanthera sessilis sessile alligator-weed OBL

Amaranthus australis southern amaranth OBL

Amaranthus cannabinus tidemarsh amaranth OBL

Amaranthus floridanus Florida amaranth OBL

Ammannia spp. toothcup OBL

Amorpha fruticosa indigo-bush FACW

Amphicarpum muhlenbergianum blue maidencane FACW

Amsonia rigida stiff slimpod FACW

Amsonia tabernaemontana eastern slimpod FACW

Anagallis pumila Florida pimpernel FAC

Andropogon arctatus (Campbell) savannah bluestem FAC

Andropogon brachystachys (Campbell) short-spike bluestem FAC

Andropogon gerardii (Campbell) big bluestem FAC

Andropogon glomeratus (Campbell) bushy bluestem FACW

Andropogon liebmanii var. pungensis (Campbell)

(A. mohrii) Mohr's bluestem FACW

Andropogon perangustatus (Campbell) slim bluestem FAC

Andropogon virginicus (Campbell) broom-sedge FAC

Annona glabra pond apple OBL

Anthaenantia rufa purple silky-scale FACW

Apteria aphylla nodding nixie FACW

Ardisia spp. marlberry FAC

Arenaria godfreyi Godfrey's stitchwort FACW

Arisaema spp. jack-in-the-pulpit; green-dragon FACW

Aristida affinis long-leaf three-awn grass OBL

Aristida purpurascens (s.l.) wand-like three-awn grass FACW

Aristida rhizomophora rhizomatous three-awn grass FAC

Aristida spiciformis three-awn bottlebrush FAC

Aristida stricta pineland three-awn grass FAC

Armoracia aquatica lakecress OBL

Arnoglossum diversifolium variable-leaf indian-plantain FACW

Arnoglossum ovatum egg-leaf indian-plantain FACW

Arnoglossum sulcatum indian-plantain, Georgia OBL

Aronia arbutifolia red chokeberry FACW

Arundinaria gigantea giant cane FACW

Arundo donax giant reed FAC

Asclepias connivens large-flower milkweed FACW

Asclepias incarnata swamp milkweed OBL

Asclepias lanceolata fen-flower milkweed OBL

Asclepias longifolia long-leaf milkweed FACW

Asclepias pedicellata savannah milkweed FACW

Asclepias perennis aquatic milkweed OBL

Asclepias rubra red milkweed OBL

Asclepias viridula southern milkweed FACW

Aster carolinianus climbing aster OBL

Aster chapmanii savannah aster FACW

Aster dumosus bushy aster FAC

Aster elliottii Elliott's aster OBL

Aster eryngiifolius coyote-thistle aster FACW

Aster lateriflorus calico aster FACW

Aster spinulosus bog aster FACW

Aster subulatus saltmarsh aster OBL

Aster tenuifolius saltmarsh aster OBL

Aster umbellatus flat-top white aster FAC

Aster vimineus small white aster FACW

Athyrium filix-femina subarctic lady fern FACW

Atriplex patula halberd-leaf saltbush FACW

Avicennia germinans black mangrove OBL

Axonopus spp. carpet grass FAC

Baccharis angustifolia false-willow OBL

Baccharis dioica broom-bush false-willow FAC

Baccharis glomeruliflora groundsel tree FAC

Baccharis halimifolia eastern false-willow FAC

Bacopa spp. water-hyssop OBL

Balduina atropurpurea purple honeycomb-head FACW

Balduina uniflora one-flower honeycomb-head FACW

Bartonia spp. screwstem FACW

Batis maritima saltwort OBL

Betula nigra river birch OBL

Bidens bipinnata Spanish needles U

Bidens pilosa white beggar-ticks FAC

Bidens spp. beggar-ticks OBL

Bigelowia nudata rayless golden-rod FACW

Blechnum serrulatum swamp fern FACW

Boehmeria cylindrica small-spike false-nettle OBL

Boltonia spp. boltonia FACW

Borrichia spp. sea oxeye OBL

Brachiaria purpurascens paragrass FACW

Bucida buceras gregory wood FAC

Bumelia celastrina coastal bumelia FAC

Bumelia lycioides buckthorn bumelia FAC

Bumelia reclinata bumelia FAC

Burmannia spp. burmannia OBL

Byrsonima lucida locust-berry FAC - Keys only

Cacalia suaveolens sweet-scent indian-plantain FACW

Calamovilfa curtissii Curtiss' reed grass FACW

Callitriche spp. water-starwort OBL

Calopogon spp. grass-pinks FACW

Calycocarpum lyonii cupseed FACW

Campanula americana American bellflower FAC

Campanula floridana bellflower OBL

Canna spp. canna OBL

Canna x generalis common canna FAC

Caperonia spp. caperonia FACW

Capparis flexuosa caper-tree FACW

Cardamine bulbosa bitter-cress OBL

Cardamine pensylvanica spring-cress OBL

Carex atlantica prickly bog sedge OBL

Carex comosa bearded sedge OBL

Carex crinita fringed sedge OBL

Carex crus-corvi raven-foot sedge OBL

Carex decomposita cypress-knee sedge OBL

Carex elliottii Elliott's sedge OBL

Carex folliculata long sedge OBL

Carex gigantea large sedge OBL

Carex howei Howe's sedge OBL

Carex hyalinolepis sedge, shoreline sedge OBL

Carex leptalea bristly-stalk sedge OBL

Carex louisianica Louisiana sedge OBL

Carex lupulina hop sedge OBL

Carex lurida shallow sedge OBL

Carex spp. sedges FACW

Carex stipata stalk-grain sedge OBL

Carex walteriana Walter's sedge OBL

Carphephorus carnosus pineland chaffhead FACW

Carphephorus odoratissimus vanilla plant FAC

Carphephorus paniculatus deer-tongue FAC

Carphephorus pseudoliatris bristle-leaf chaffhead FACW

Carpinus caroliniana American hornbeam FACW

Carya aquatica water hickory OBL

Casuarina spp. casuarina FAC

Cayaponia quinqueloba five-lobe cayaponia FAC

Celtis laevigata sugar-berry; hackberry FACW

Centella asiatica coinwort FACW

Cephalanthus occidentalis buttonbush OBL

Cestrum diurnum day jessamine FAC

Chamaecyparis thyoides Atlantic white cedar OBL

Chaptalia tomentosa sunbonnet; pineland daisy FACW

Chasmanthium latifolium spanglegrass FAC

Chasmanthium sessiliflorum long-leaf Chasmanthium FAC

Chasmanthium spp. spanglegrass FACW

Chiococca spp. snowberry FAC

Chrysobalanus icaco cocoplum FACW

Cicuta spp. water-hemlock OBL

Cirsium lecontei Leconte's thistle FACW

Cirsium muticum swamp thistle OBL

Cirsium nuttallii Nuttall's thistle FACW

Cladium spp. sawgrass OBL

Cleistes divaricata rosebud OBL

Clethra alnifolia sweet pepper bush FACW

Cliftonia monophylla buckwheat-tree FACW

Colocasia esculenta elephant's ear OBL

Colubrina asiatica Asian snakewood FAC

Commelina erecta sandhill dayflower U

Commelina spp. dayflower FACW

Conocarpus erectus buttonwood FACW

Conoclinium coelestinum mistflower FAC

Coreopsis falcata sickle tickseed FACW

Coreopsis floridana Florida tickseed FACW

Coreopsis gladiata southeastern tickseed FACW

Coreopsis integrifolia ciliate-leaf tickseed FACW

Coreopsis leavenworthii Leavenworth's tickseed FACW

Coreopsis linifolia Texas tickseed FACW

Coreopsis nudata Georgia tickseed OBL

Coreopsis tripteris tall tickseed FAC

Cornus amomum silky dogwood OBL

Cornus foemina swamp dogwood FACW

Crataegus aestivalis mayhaw OBL

Crataegus marshallii parsley haw FACW

Crataegus viridis green haw FACW

Crinum americanum southern swamp-lily OBL

Croton elliottii Elliott's croton FACW

Ctenitis submarginalis brown-hair comb fern FACW

Ctenium spp. toothache grass FACW

Cupaniopsis anacardioides carrotwood FAC

Cuphea aspera common waxweed FACW

Cuphea carthagenensis Columbia waxweed FAC

Cyperus alternifolius alternate-leaf flatsedge OBL

Cyperus articulatus jointed flatsedge OBL

Cyperus cuspidatus coastal-plain flatsedge FAC

Cyperus difformis variable flatsedge OBLCyperus distinctus marshland flatsedge OBL

Cyperus drummondii flatsedge OBLCyperus entrerianus flatsedge OBL

Cyperus erythrorhizos red-root flatsedge OBL

Cyperus esculentus flatsedge FAC

Cyperus filiculmis sandhill flatsedge U

Cyperus giganteus flatsedge FAC

Cyperus globulosus Baldwin's flatsedge FAC

Cyperus haspan sheathed flatsedge OBL

Cyperus huarmensis black knotty-root flatsedge FAC

Cyperus lanceolatus epiphytic flatsedge OBL

Cyperus metzii flatsedge FAC Cyperus ovularis flatsedge U

Cyperus papyrus papyrus flatsedge OBL

Cyperus reflexus flatsedge UCyperus refractus flatsedge U

Cyperus retrofractus flatsedge U

Cyperus retrorsus flatsedge FAC

Cyperus rotundus purple flatsedge FAC

Cyperus spp. flatsedge FACW

Cyperus tetragonus flatsedge U

Cypselea humifusa panal FAC

Cyrilla racemiflora swamp cyrilla FAC

Decodon verticillatus swamp-loosestrife OBL

Dichondra caroliniensis pony-foot FAC

Dichromena colorata starbrush white-top sedge FACW

Dichromena floridensis Everglades white-top sedge FACW

Dichromena latifolia giant white-top sedge OBL

Dicliptera brachiata wild mudwort FACW

Digitaria pauciflora everglades grass FACW

Digitaria serotina dwarf crabgrass FAC

Diodia virginiana button-weed FACW

Dionaea muscipula Venus' flytrap FACW

Diospyros virginiana common persimmon FAC

Distichlis spicata seashore saltgrass OBL

Drosera brevifolia dwarf sundew FACW

Drosera capillaris pink sundew FACW

Drosera filiformis thread-leaf sundew OBL

Drosera intermedia spoon-leaf sundew OBL

Drosera tracyi Gulf coast sundew OBL

Drymaria cordata West Indian chickweed FAC

Dryopteris ludoviciana southern shield-fern FACW

Dulichium arundinaceum three-way sedge OBL

Dyschoriste humistrata swamp dyschoriste FACW

Echinochloa spp. jungle-rice; cockspur grass FACW

Echinodorus spp. burhead OBL

Eclipta alba yerba de Tajo FACW

Eleocharis spp. spikerush OBL

Elyonurus tripsacoides Pan-American balsam-scale FACW

Elytraria caroliniensis Carolina scaly-stem FAC

Equisetum hyemale horsetail FACW

Eragrostis spp. lovegrass FAC

Erechtites hieraciifolia fireweed FAC

Erianthus brevibarbis short-beard plumegrass FACW

Erianthus giganteus sugarcane plumegrass OBL

Erianthus strictus narrow plumegrass OBL

Erigeron quercifolius fleabane FAC

Erigeron vernus early whitetop fleabane FACW

Eriocaulon spp. pipewort OBL

Eriochloa spp. cupgrass FACW

Erithalis fruticosa black torchwood FAC

Ernodea littoralis golden-creeper FAC - Keys only

Eryngium aquaticum corn snakeroot OBL

Eryngium baldwinii Baldwin's coyote-thistle FAC

Eryngium integrifolium blue-flower coyote-thistle FACW

Eryngium prostratum creeping coyote-thistle FACW

Eryngium yuccifolium rattlesnake master FACW

Erythrodes querceticola low erythrodes FACW

Eulophia alta wild coco FACW

Eupatoriadelphus fistulosus joe-pye-weed FACW

Eupatorium leptophyllum marsh thoroughwort OBL

Eupatorium leucolepis white-bract thoroughwort FACW

Eupatorium mikanioides semaphore thoroughwort FACW

Eupatorium perfoliatum boneset FACW

Eupatorium spp. thoroughworts FAC

Euphorbia humistrata (Chamaesyce humistrata) spreading broomspurge FACW

Euphorbia inundata Florida spurge FACW

Euphorbia polyphylla many-leaved spurge FACW

Eustachys glauca (Chloris glauca) saltmarsh fingergrass FACW

Eustachys petraea fingergrass FAC

Eustoma exaltatum prairie-gentian FACW

Euthamia spp. bushy goldenrod FAC

Evolvulus convolvuloides evolvulus FACW

Evolvulus sericeus silky bindweed FACW

Ficus aurea Florida strangler fig FAC

Fimbristylis annua annual fringe-rush FACW

Fimbristylis puberula Vahl's hairy fringe-rush FACW

Fimbristylis spathacea hurricane-grass FAC

Fimbristylis spp. fringe-rush OBL

Flaveria bidentis yellowtop FAC

Flaveria floridana yellowtop FACW

Flaveria linearis yellowtop FACW

Flaveria trinervia yellowtop FAC

Forestiera acuminata swamp privet FACW

Forestiera segregata Florida privet FAC

Fothergilla gardenii dwarf witch-alder FACW

Fraxinus americana white ash U

Fraxinus spp. ash OBL

Fuirena spp. umbrella-sedge OBL

Galium tinctorium stiff marsh bedstraw FACW

Gaylussacia dumosa dwarf huckleberry FAC

Gaylussacia frondosa dangleberry FAC

Gaylussacia mosieri woolly-berry FACW

Gentiana spp. gentian FACW

Gleditsia aquatica water-locust OBL

Gleditsia triacanthos honey-locust FACW

Glyceria striata fowl mannagrass OBL

Gordonia lasianthus loblolly bay FACW

Gratiola hispida hispid hyssop FAC

Gratiola spp. hedgehyssop FACW

Guapira discolor blolly FAC - Keys only

Habenaria spp. rein orchid FACW

Halesia diptera silver-bell FACW

Harperocallis flava Harper's beauty FACW

Hartwrightia floridana Florida hartwrightia FACW

Hedychium coronarium ginger FACW

Helenium amarum pasture sneezeweed FAC

Helenium spp. sneezeweed FACW

Helianthus agrestis southeastern sunflower FACW

Helianthus angustifolius swamp sunflower FACW

Helianthus carnosus lakeside sunflower FACW

Helianthus floridanus Florida sunflower FAC

Helianthus heterophyllus wetland sunflower FACW

Helianthus simulans muck sunflower FACW

Heliotropium curassavicum seaside heliotrope FAC

Heliotropium polyphyllum heliotrope FAC

Heliotropium procumbens four-spike heliotrope FACW

Hemicarpha spp. dwarf-bulrush FACW

Heteranthera reniformis kidney-leaf mud-plantain OBL

Hibiscus aculeatus rosemallow FACW

Hibiscus coccineus scarlet rosemallow OBL

Hibiscus grandiflorus swamp rosemallow OBL

Hibiscus laevis halberd-leaf rosemallow OBL

Hibiscus moscheutos swamp rosemallow OBL

Hibiscus tiliaceus sea rosemallow FAC

Hydrochloa caroliniensis watergrass OBL

Hydrocleis nymphoides water-poppy OBL

Hydrocotyle ranunculoides floating pennywort OBL

Hydrocotyle spp. pennywort FACW

Hydrolea spp. false-fiddle-leaf OBL

Hygrophila spp. hygrophila OBL

Hymenachne amplexicaulis trompetilla OBL

Hymenocallis spp. spider-lily OBL

Hypericum chapmanii Chapman's St. John's-wort OBL

Hypericum cumulicola scrub St. John's-wort U

Hypericum drummondii Drummond's St. John's-wort U

Hypericum edisonianum Edison's St. John's-wort OBL

Hypericum fasciculatum marsh St. John's-wort OBL

Hypericum gentianoides pineweed U

Hypericum hypericoides St. Andrew's cross FAC

Hypericum lissophloeus smooth-bark St. John's-wort OBL

Hypericum microsepalum small-sepal St. John's-wort U

Hypericum nitidum Carolina St. John's-wort OBL

Hypericum prolificum shrubby St. John's-wort U

Hypericum punctatum dotted St. John's-wort U

Hypericum reductum Atlantic St. John's-wort U

Hypericum spp. St. John's-wort FACW

Hypericum tetrapetalum four-petal St. John's-wort FAC

Hypolepis repens bead fern FACW

Hypoxis spp. yellow stargrasses FACW

Hyptis alata musky mint FACW

Ilex amelanchier sarvis holly OBL

Ilex cassine dahoon holly OBL

Ilex coriacea bay-gall holly FACW

Ilex decidua deciduous holly FACW

Ilex myrtifolia myrtle holly OBL

Ilex opaca var.*opaca* American holly FAC

Ilex verticillata winterberry OBL

Ilex vomitoria yaupon holly FAC

Illicium floridanum Florida anise OBL

Illicium parviflorum star anise FACW

Impatiens capensis spotted touch-me-not OBL

Iris spp. iris OBL

Iris verna dwarf iris U

Isoetes spp. quillwort OBL

Itea virginica virginia willow OBL

Iva frutescens marsh elder OBL

Iva microcephala little marsh elder FACW

Jacquinia keyensis joewood FAC

Juncus marginatus rush FACW

Juncus spp. rush OBL

Juncus tenuis rush FAC

Justicia brandegeana shrimp plant U

Justicia spp. water-willow OBL

Kalmia latifolia mountain laurel FACW

Kosteletzkya pentasperma coastal mallow FAC

Kosteletzkya virginica seashore mallow OBL

Lachnanthes caroliniana redroot FAC

Lachnocaulon anceps white-head bogbutton FACW

Lachnocaulon beyrichianum southern bogbutton FACW

Lachnocaulon digynum pineland bogbutton OBL

Lachnocaulon engleri Engler's bogbutton OBL

Lachnocaulon minus Small's bogbutton OBL

Laguncularia racemosa white mangrove OBL

Laportea canadensis Canada wood-nettle FACW

Leersia spp. cutgrass OBL

Leitneria floridana corkwood OBL

Leptochloa spp. sprangle-top FACW

Leptochloa virgata tropic sprangle-top FAC

Leucothoe spp. dog-hobble FACW

Liatris garberi Garber's gayfeather FACW

Liatris gracilis blazing star FAC

Liatris spicata spiked gayfeather FAC

Lilaeopsis spp. lilaeopsis OBL

Lilium catesbaei southern red lily FAC

Lilium iridollae panhandle lily OBL

Limnobium spongia frogbit OBL

Limnophila spp. marshweed OBL

Limonium carolinianum sea-lavender OBL

Lindera benzoin northern spicebush FACW

Lindera melissifolia southern spicebush OBL

Lindernia crustacea Malayan false-pimpernel FAC

Lindernia spp. false-pimpernel FACW

Linum carteri Carter's flax FACW

Linum floridanum Florida yellow flax FAC

Linum medium stiff yellow flax FAC

Linum striatum ridged yellow flax FACW

Linum westii West's flax OBL

Liparis elata (L. nervosa) tall liparis OBL

Lipocarpha spp. lipocarpha FACW

Liquidambar styraciflua sweetgum FACW

Liriodendron tulipifera tulip tree FACW

Listera spp. twayblade FACW

Litsea aestivalis pondspice OBL

Lobelia cardinalis cardinal flower OBL

Lobelia floridana Florida lobelia OBL

Lobelia spp. lobelia FACW

Lophiola americana golden-crest FACW

Ludwigia hirtella hairy seedbox FACW

Ludwigia maritima seaside seedbox FACW

Ludwigia spp. ludwigia; water-primrose OBL

Ludwigia suffruticosa headed seedbox FACW

Ludwigia virgata savanna seedbox FACW

Lycium carolinianum Christmas berry OBL

Lycopodium spp. clubmoss FACW

Lycopus spp. bugleweed OBL

Lyonia ligustrina maleberry FAC

Lyonia lucida fetter-bush FACW

Lyonia mariana fetter-bush FACW

Lysimachia spp. loosestrife OBL

Lythrum spp. marsh loosestrife OBL

Macbridea spp. birds-in-a-nest FACW

Macranthera flammea flameflower OBL

Magnolia virginiana var. australis sweetbay magnolia OBL

Malaxis spicata Florida adder's-mouth OBL

Manilkara bahamensis wild dilly FAC - Keys only

Manisuris cylindrica pitted jointgrass FAC

Manisuris spp. jointgrass FACW

Marshallia graminifolia grass-leaf barbara's-buttons FACW

Marshallia tenuifolia slim-leaf barbara's-buttons FACW

Maxillaria crassifolia hidden orchid OBL

Maytenus phyllanthoides Florida mayten FAC

Mecardonia spp. mecardonia FACW

Melaleuca quinquenervia punk tree FAC

Melanthera nivea squarestem FACW

Melanthium virginicum Virginia bunchflower OBL

Melochia corchorifolia chocolate-weed FAC

Metopium toxiferum poison wood FAC

Micranthemum spp. baby tears OBL

Micromeria brownei (Satureja brownei) Brown's savory OBL

Mimosa pigra black mimosa FAC

Mimulus alatus monkey-flower OBL

Mitreola spp. hornpod FACW

Monanthochloe littoralis keygrass OBL

Morinda royoc Keys rhubarb FACW - Keys only

Morus rubra red mulberry FAC

Muhlenbergia capillaris muhly grass OBL

Muhlenbergia expansa cutover muhly FAC

Muhlenbergia schreberi nimblewill FACW

Murdannia spp. dewflower FAC

Myosurus minimus tiny mouse-tail FAC

Myrica cerifera southern bayberry FAC

Myrica heterophylla evergreen bayberry FACW

Myrica inodora odorless bayberry FACW

Myrsine guianensis guiana myrsine FAC

Nasturtium spp. water-cress OBL

Nelumbo spp. water-lotus OBL

Nemastylis floridana fall-flowering pleatleaf FACW

Nemophila aphylla small-flower baby-blue-eyes FACW

Nephrolepis spp. sword ferns FAC

Neyraudia reynaudiana silk reed FAC

Nuphar luteum yellow cow-lily OBL

Nymphaea spp. water-lily OBL

Nymphoides spp. floating-hearts OBL

Nyssa aquatica water tupelo OBL

Nyssa ogeche ogeechee tupelo OBL

Nyssa sylvatica var. biflora swamp tupelo OBL

Oldenlandia spp. water bluets FACW

Onoclea sensibilis sensitive fern FACW

Oplismenus setarius woods grass FAC

Orontium aquaticum golden club OBL

Oryza sativa cultivated rice FAC

Osmunda cinnamomea cinnamon fern FACW

Osmunda regalis royal fern OBL

Oxypolis spp. water drop-wort OBL

Panicum abscissum (Hall) cut-throat grass FACW

Panicum anceps beaked panicum FAC

Panicum commutatum panicum FAC

Panicum dichotomiflorum fall panicum FACW

Panicum dichotomum panicum FACW

Panicum ensifolium panic grass OBL

Panicum erectifolium erect-leaf witchgrass OBL

Panicum gymnocarpon savannah panicum OBL

Panicum hemitomon maiden-cane OBL

Panicum hians gaping panicum FAC

Panicum longifolium tall thin panicum OBL

Panicum pinetorum panicum FACW

Panicum repens torpedo grass FACW

Panicum rigidulum red-top panicum FACW

Panicum scabriusculum woolly panicum OBL

Panicum scoparium panicum FACW

Panicum spretum panicum FACW

Panicum strigosum panicum FAC

Panicum tenerum bluejoint panicum OBL

Panicum tenue panicum FAC

Panicum verrucosum warty panicum FACW

Panicum virgatum switchgrass FACW

Parietaria spp. pellitory FAC

Parnassia spp. grass-of-Parnassus OBL

Paspalidium geminatum water panicum OBL

Paspalum acuminatum brook paspalum FACW

Paspalum boscianum bull paspalum FACW

Paspalum conjugatum sour paspalum FAC

Paspalum dilatatum dallisgrass FAC

Paspalum dissectum mudbank paspalum OBL

Paspalum distichum joint paspalum OBL

Paspalum fimbriatum Panama paspalum FAC

Paspalum floridanum Florida paspalum FACW

Paspalum laeve field paspalum FACW

Paspalum monostachyum gulf paspalum OBL

Paspalum plicatulum brown-seed paspalum FAC

Paspalum praecox early paspalum OBL

Paspalum pubiflorum hairy-seed paspalum FACW

Paspalum repens water paspalum OBL

Paspalum setaceum thin paspalum FAC

Paspalum urvillei vasey grass FAC

Pavonia spicata mangrove mallow FACW

Peltandra spp. arum; spoon flower OBL

Pennisetum purpureum elephant ear grass FAC

Penthorum sedoides ditch stonecrop OBL

Pentodon pentandrus Hall's pentodon OBL

Persea palustris swamp bay OBL

Phalaris spp. canary grass FAC

Philoxerus vermicularis silverhead FACW

Phragmites australis common reed OBL

Phyla spp. frog-fruit FAC

Phyllanthus caroliniensis Carolina leaf-flower FACW

Phyllanthus liebmannianus Florida leaf-flower FACW

Phyllanthus urinaria water leaf-flower FAC

Physostegia godfreyi Godfrey's dragon-head OBL

Physostegia leptophylla slender-leaf dragon-head OBL

Physostegia purpurea purple dragon-head FACW

Physostegia virginiana false dragon-head FACW

Pieris phillyreifolia climbing fetter-bush FACW

Pilea spp. clearweed FACW

Pinckneya bracteata (P. pubens) fever-tree OBL

Pinguicula spp. butterwort OBL

Pinus glabra spruce pine FACW

Pinus serotina pond pine FACW

Piriqueta caroliniana piriqueta FAC

Pisonia rotundata pisonia FAC - Keys only

Pithecellobium keyense blackbead FAC - Keys only

Pithecellobium unguis-cati catclaw FAC - Keys only

Planera aquatica planer tree OBL

Platanthera spp. fringed orchid OBL

Platanus occidentalis sycamore FACW

Pleea tenuifolia rush-featherling OBL

Pluchea spp. camphor-weed FACW

Pogonia ophioglossoides rose pogonia OBL

Polygala cymosa tall milkwort OBL

Polygala leptostachys sandhill milkwort U

Polygala lewtonii scrub milkwort U

Polygala polygama racemed milkwort U

Polygala spp. milkwort FACW

Polygala verticillata whorled milkwort U

Polygonum argyrocoleon silversheath smartweed U

Polygonum spp. smartweed OBL

Polygonum virginianum jumpseed FACW

Polypogon spp. rabbit-foot grass FAC

Polypremum procumbens rustweed FAC

Pontederia cordata pickerelweed OBL

Ponthieva racemosa shadow-witch FACW

Populus deltoides eastern cottonwood FACW

Populus heterophylla swamp cottonwood OBL

Proserpinaca spp. mermaid-weed OBL

Psidium cattleianum strawberry guava FAC

Psilocarya spp. baldrush OBL

Psychotria spp. wild coffee FAC

Pteris tripartita giant brake FACW

Ptilimnium capillaceum mock bishop-weed FACW

Pycnanthemum nudum coastal-plain mountain-mint FACW

Quercus laurifolia laurel oak FACW

Quercus lyrata overcup oak OBL

Quercus michauxii swamp chestnut oak FACW

Quercus nigra water oak FACW

Quercus pagoda cherry-bark oak FACW

Quercus phellos willow oak FACW

Randia aculeata box briar FAC - Keys only

Ranunculus spp. butter-cup FACW

Reimarochloa oligostachya Florida reimar grass FACW

Reynosia septentrionalis darling plum FAC - Keys only

Rhapidophyllum hystrix needle palm FACW

Rhexia parviflora white meadow-beauty OBL

Rhexia salicifolia panhandle meadow-beauty OBL

Rhexia spp. meadow-beauty FACW

Rhizophora mangle red mangrove OBL

Rhododendron viscosum swamp azalea FACW

Rhodomyrtus tomentosus downy rose-myrtle FAC

Rhynchospora cephalantha clustered beakrush OBL

Rhynchospora chapmanii Chapman's beakrush OBL **Rhynchospora corniculata** short-bristle beakrush OBL

Rhynchospora decurrens swamp-forest beakrush OBL

Rhynchospora divergens spreading beakrush OBL

Rhynchospora grayi Gray's beakrush U

Rhynchospora harperi Harper's beakrush OBL

Rhynchospora intermedia pinebarren beakrush U

Rhynchospora inundata horned beakrush OBL

Rhynchospora macra large beakrush OBL

Rhynchospora megalocarpa giant-fruited beakrush U

Rhynchospora microcarpa southern beakrush OBL

Rhynchospora miliacea millet beakrush OBL

Rhynchospora mixta mingled beakrush OBL

Rhynchospora oligantha few-flower beakrush OBL

Rhynchospora spp. beakrush FACW

Rhynchospora stenophylla Chapman's beakrush OBL

Rhynchospora tracyi Tracy's beakrush OBL

Rorippa spp. yellow-cress OBL

Rosa palustris swamp rose OBL

Rotala ramosior toothcup OBL

Roystonea spp. royal palm FACW

Rubus spp. blackberries FAC

Rudbeckia fulgida orange coneflower FACW

Rudbeckia graminifolia grass-leaf coneflower FACW

Rudbeckia laciniata cut-leaf coneflower FACW

Rudbeckia mohrii Mohr's coneflower OBL

Rudbeckia nitida shiny coneflower FACW

Ruellia brittoniana Britton's wild-petunia FAC

Ruellia caroliniensis wild-petunia FAC

Ruellia noctiflora night-flowering wild-petunia FACW

Rumex spp. dock FACW

Sabal minor dwarf palmetto FACW

Sabal palmetto cabbage palm FAC

Sabatia bartramii Bartram's rose-gentian OBL

Sabatia calycina coast rose-gentian OBL

Sabatia dodecandra large rose-gentian OBL

Sabatia spp. rose-gentian FACW

Sacciolepis indica glenwood grass FAC

Sacciolepis striata American cupscale OBL

Sachsia polycephala sachsia FACW

Sagittaria spp. arrowhead OBL

Salicornia spp. glasswort OBL

Salix spp. willow OBL

Sambucus canadensis elderberry FAC

Samolus spp. water pimpernel OBL

Sapium sebiferum Chinese tallow-tree FAC

Sarracenia minor hooded pitcher-plant FACW

Sarracenia spp. pitcher-plant OBL

Saururus cernuus lizard's tail OBL

Schinus terebinthifolius Brazilian pepper-tree FAC

Schizachyrium spp. bluestem FAC

Schoenolirion croceum sunny bells FACW

Schoenolirion elliottii sunny bells FACW

Schoenus nigricans black-sedge FACW

Scirpus spp. bulrush OBL

Scleria spp. nutrush FACW

Sclerolepis uniflora one-flower hardscale FACW

Scoparia dulcis sweet broom FAC

Scutellaria floridana skullcap FAC

Scutellaria integrifolia rough skullcap FAC

Scutellaria lateriflora blue skullcap OBL

Scutellaria racemosa skullcap OBL

Sebastiania fruticosa gulf sebastian-bush FAC

Selaginella apoda meadow spike-moss FACW

Senecio aureus golden ragwort OBL

Senecio glabellus butterweed OBL

Sesbania spp. rattle-bush FAC

Sesuvium spp. sea-purslane FACW

Setaria geniculata bristle grass FAC

Setaria magna foxtail OBL

Seymeria cassioides black senna FAC

Sisyrinchium atlanticum eastern blue-eye-grass FACW

Sisyrinchium capillare blue-eye-grass FACW

Sisyrinchium mucronatum Michaux's blue-eye-grass FACW

Sium suave water-parsnip OBL

Solanum bahamense canker-berry FACW

Solanum erianthum shrub nightshade FACW

Solidago elliottii Elliott's goldenrod OBL

Solidago fistulosa marsh goldenrod FACW

Solidago leavenworthii Leavenworth's goldenrod FACW

Solidago patula rough-leaf goldenrod OBL

Solidago rugosa wrinkled goldenrod FAC

Solidago sempervirens seaside goldenrod FACW

Solidago stricta willow-leaf goldenrod FACW

Sophora tomentosa coast sophora FACW

Sparganium americanum burreed OBL

Spartina alterniflora saltmarsh cordgrass OBL

Spartina bakeri sand cordgrass FACW

Spartina cynosuroides big cordgrass OBL

Spartina patens saltmeadow cordgrass FACW

Spartina spartinae gulf cordgrass OBL

Spergularia marina saltmarsh sandspurry OBL

Spermacoce glabra smooth button-plant FACW

Sphagnum spp. sphagnum moss OBL

Sphenoclea zeylanica chicken-spike FACW

Sphenopholis pensylvanica swamp wedgescale OBL

Sphenostigma coelestinum Bartram's ixia FACW

Spigelia loganioides pink-root FACW

Spilanthes americana creeping spotflower FACW

Spiranthes spp. ladies'-tresses FACW

Sporobolus floridanus Florida dropseed FACW

Sporobolus virginicus seashore dropseed OBL

Stachys lythroides hedgenettle OBL

Staphylea trifolia American bladdernut FACW

Stenandrium floridanum stenandrium FACW

Stenanthium gramineum eastern feather-bells FACW

Stillingia aquatica corkwood OBL

Stillingia sylvatica var. tenuis marsh queen's-delight FAC

Stipa avenacioides Florida needle grass FACW

Stokesia laevis stokesia FACW

Strumpfia maritima strumpfia FACW - Keys only

Styrax americana snowbell; storax OBL

Suaeda spp. sea-blite OBL

Suriana maritima bay-cedar FAC

Syngonanthus flavidulus bantam-buttons FACW

Syzygium spp. Java plum FAC

Taxodium ascendens pond cypress OBL

Taxodium distichum bald cypress OBL

Teucrium canadense American germander FACW

Thalia geniculata thalia; fire flag OBL

Thalictrum spp. meadow-rue FACW

Thelypteris spp. shield fern FACW

Thespesia populnea seaside mahoe FAC

Thrinax radiata Florida thatch palm FAC - Keys only

Tilia americana American basswood FACW

Tofieldia racemosa coastal false-asphodel OBL

Toxicodendron vernix poison sumac FACW

Trachelospermum difforme climbing-dogbane FACW

Tradescantia fluminensis trailing spiderwort FAC

Trema spp. trema FAC

Trepocarpus aethusae aethusa-like trepocarpus FACW

Triadenum spp. marsh St. John's-wort OBL

Trianthema portulacastrum horse-purslane FACW

Tridens ambiguus savannah tridens FACW

Tridens strictus long-spike tridens FACW

Triglochin striata arrow-grass OBL

Triphora spp. nodding pogonias FACW

Tripsacum dactyloides eastern gama grass FAC

Typha spp. cattail OBL

Ulmus rubra slippery elm U

Ulmus spp. elm FACW

Urechites lutea wild allamanda FACW

Utricularia spp. bladderwort OBL

Uvularia floridana Florida bellwort FACW

Vaccinium corymbosum highbush blueberry FACW

Vaccinium elliottii Elliott's blueberry FAC

Verbena scabra sandpaper vervain FACW Verbesina chapmanii Chapman's crownbeard FACW Verbesina heterophylla diverse-leaf crownbeard FACW Verbesina virginica white crownbeard FAC Vernonia angustifolia narrow-leaf ironweed U Vernonia spp. ironweed FACW Veronica anagallis-aquatica water speedwell OBL Veronicastrum virginicum culver's-root FACW Viburnum dentatum arrow-wood FACW Viburnum nudum possum-haw viburnum FACW Viburnum obovatum walter viburnum FACW Vicia acutifolia four-leaf vetch FACW Vicia floridana Florida vetch FACW Vicia ocalensis Ocala vetch OBL Viola affinis Leconte's violet FACW Viola esculenta edible violet FACW Viola lanceolata lance-leaf violet OBL Viola primulifolia primrose-leaf violet FACW Websteria confervoides water-meal OBL Wedelia trilobata creeping ox-eye FAC Woodwardia areolata chainfern OBL Woodwardia virginica chainfern FACW Xanthorhiza simplicissima shrubby yellow-root FACW Xanthosoma sagittifolium elephant ear FACW Xyris caroliniana Carolina yellow-eyed grass FACW tropical yellow-eyed grass FACW Xyris jupicai Xyris spp. yellow-eyed grass OBL Yeatesia viridiflora green-flower yeatesia FACW Zephyranthes atamasco atamasco lily FACW Zigadenus densus crow poison FACW

Zigadenus glaberrimus atlantic deathcamas FACW

Zizania aquatica wildrice OBL

Zizaniopsis miliacea

Any plant not specifically listed is considered an upland plant except vines, aquatic plants, and any plant species not introduced into the State of Florida as of the effective date of Chapter 62-340, F.A.C. (Effective Date July 1, 1994)

southern wildrice OBL

Chapter 62-340, F.A.C.

Delineation of the Landward Extent of Wetlands and Surface Waters

62-340.100 Intent.

62-340.200 Definitions.

62-340.300 Delineation.

62-340.400 Selection of Appropriate Vegetative Stratum.

62-340.450 Vegetative Index.

62-340.500 Hydrologic Indicators.

62-340.550 Wetland Hydrology.

62-340.600 Surface Waters.

62-340.700 Exemptions for Treatment or Disposal Systems.

62-340.750 Exemption for Surface Waters or Wetlands Created by Mosquito Control Activities.

62-340.100 Intent.

- (1) This rule's intent is to provide a unified statewide methodology for the delineation of the extent of wetlands and surface waters to satisfy the mandate of Section 373.421, F.S. This delineation methodology is intended to approximate the combined landward extent of wetlands as determined by a water management district and the Department immediately before the effective date of this rule. Before implementing the specific provisions of this methodology, the regulating agency shall attempt to identify wetlands according to the definition for wetlands in subsection 373.019(27), F.S., and subsection 62-340.200(19), F.A.C., below. The landward extent of wetlands shall be determined by the dominance of plant species, soils and other hydrologic evidence indicative of regular and periodic inundation or saturation. In all cases, attempts shall be made to locate the landward extent of wetlands visually by on site inspection, or aerial photointerpretation in combination with ground truthing, without quantitative sampling. If this cannot be accomplished, the quantitative methods in paragraph 62-301.400(1)(c), F.A.C., shall be used unless the applicant or petitioner and regulating agency agree, in writing, on an alternative method for quantitatively analyzing the vegetation on site. The methodology shall not be used to delineate areas which are not wetlands as defined in subsection 62-340.200(19), F.A.C., nor to delineate as wetlands or surface waters areas exempted from delineation by statute or agency rule.
- (2) The Department shall be responsible for ensuring statewide coordination and consistency in the delineation of surface waters and wetlands pursuant to this rule, by providing training and guidance to the Department, Districts,

and local governments in implementing the methodology. *Specific Authority 373.421 FS. Law Implemented 373.421, 373.4211 FS. History–New 7-1-94, Formerly 17-340.100.*

62-340.200 Definitions.

When used in this chapter, the following terms shall mean:

- (1) "Aquatic plant" means a plant, including the roots, which typically floats on water or requires water for its entire structural support, or which will desiccate outside of water.
- (2) "Canopy" means the plant stratum composed of all woody plants and palms with a trunk four inches or greater in diameter at breast height, except vines.
- (3) "Diameter at Breast Height (DBH)" means the diameter of a plant's trunk or main stem at a height of 4.5 feet above the ground.
- (4) "**Facultative plants**" means those plant species listed in subsection 62-340.450(3), F.A.C., of this chapter. For the purposes of this rule, facultative plants are not indicators of either wetland or upland conditions.
- (5) "Facultative Wet plants" means those plant species listed in subsection 62-340.450(2), F.A.C., of this chapter.
- (6) "Ground Cover" means the plant stratum composed of all plants not found in the canopy or subcanopy, except vines and aquatic plants.
- (7) "Ground truthing" means verification on the ground of conditions on a site.
- (8) "**Hydric Soils**" means soils that are saturated, flooded, or ponded long enough during the growing season to develop anaerobic conditions in the upper part of the soil profile.
- (9) "**Hydric Soil Indicators**" means those indicators of hydric soil conditions as identified in *Soil and Water Relationships of Florida's Ecological Communities* (Florida Soil Conservation ed. Staff 1992).
- (10) "**Inundation**" means a condition in which water from any source regularly and periodically covers a land surface.
- (11) "**Obligate plants**" means those plant species listed in subsection 62-340.450(1), F.A.C., of this chapter.
- (12) "**Regulating agency**" means the Department of Environmental Protection, the water management districts, state or regional agencies, local governments, and any other governmental entities.
- (13) "**Riverwash**" means areas of unstabilized sandy, silty, clayey, or gravelly sediments. These areas are flooded, washed, and reworked by rivers or streams so frequently that they may support little or no vegetation.
- (14) "Saturation" means a water table six inches or less from the soil surface for soils with a permeability equal to or greater than six inches per

hour in all layers within the upper 12 inches, or a water table 12 inches or less from the soil surface for soils with a permeability less than six inches per hour in any layer within the upper 12 inches.

- (15) "Seasonal High Water" means the elevation to which the ground and surface water can be expected to rise due to a normal wet season.
- (16) "**Subcanopy**" means the plant stratum composed of all woody plants and palms, exclusive of the canopy, with a trunk or main stem with a DBH between one and four inches, except vines.
- (17) "**Upland plants**" means those plant species, not listed as Obligate, Facultative Wet, or Facultative by this rule, excluding vines, aquatic plants, and any plant species not introduced into the State of Florida as of the effective date of this rule.
- (18) "**U.S.D.A.-S.C.S.**" means the United States Department of Agriculture, Soil Conservation Service.
- (19) "Wetlands," as defined in subsection 373.019(27), F.S., means those areas that are inundated or saturated by surface water or ground water at a frequency and a duration sufficient to support, and under normal circumstances do support, a prevalence of vegetation typically adapted for life in saturated soils. Soils present in wetlands generally are classified as hydric or alluvial, or possess characteristics that are associated with reducing soil conditions. The prevalent vegetation in wetlands generally consists of facultative or obligate hydrophytic macrophytes that are typically adapted to areas having soil conditions described above. These species, due to morphological, physiological, or reproductive adaptations, have the ability to grow, reproduce or persist in aquatic environments or anaerobic soil conditions. Florida wetlands generally include swamps, marshes, bayheads, bogs, cypress domes and strands, sloughs, wet prairies, riverine swamps and marshes, hydric seepage slopes, tidal marshes, mangrove swamps and other similar areas. Florida wetlands generally do not include longleaf or slash pine flatwoods with an understory dominated by saw palmetto.

Specific Authority 373.421 FS. Law Implemented 373.421, 373.4211 FS. History—New 7-1-94, Formerly 17-340.200.

62-340.300 Delineation of Wetlands.

The landward extent (i.e., the boundary) of wetlands as defined in subsection 62-340.200(19), F.A.C., shall be determined by applying reasonable scientific judgment to evaluate the dominance of plant species, soils, and other hydrologic evidence of regular and periodic inundation and saturation as set forth below. In applying reasonable scientific judgment, all reliable information shall be evaluated in determining whether the area is a wetland as defined in subsection 62-340.200(19), F.A.C.

- (1) Before using the wetland delineation methodology described below, the regulating agency shall attempt to identify and delineate the landward extent of wetlands by direct application of the definition of wetlands in subsection 62-340.200(19), F.A.C., with particular attention to the vegetative communities which the definition lists as wetlands and non-wetlands. If the boundary cannot be located easily by use of the definition in subsection 62-340.200(19), F.A.C., the provisions of this rule shall be used to locate the landward extent of a wetland. In applying the provisions of this rule, the regulating agency shall attempt to locate the landward extent of wetlands visually by on site inspection, or aerial photointerpretation in combination with ground truthing.
- (2) The landward extent of a wetland as defined in subsection 62-340.200(19), F.A.C., shall include any of the following areas:
- (a) Those areas where the areal extent of obligate plants in the appropriate vegetative stratum is greater than the areal extent of all upland plants in that stratum, as identified using the method in Rule 62-340.400, F.A.C., and either:
- 1. The substrate is composed of hydric soils or riverwash, as identified using standard U.S.D.A.-S.C.S. practices for Florida, including the approved hydric soil indicators, except where the hydric soil is disturbed by a nonhydrological mechanical mixing of the upper soil profile and the regulating agency establishes through data or evidence that hydric soil indicators would be present but for the disturbance;
- 2. The substrate is nonsoil, rock outcrop-soil complex, or the substrate is located within an artificially created wetland area; or
- 3. One or more of the hydrologic indicators listed in Rule 62-340.500, F.A.C., are present and reasonable scientific judgment indicates that inundation or saturation is present sufficient to meet the wetland definition of subsection 62-340.200(19), F.A.C.
- (b) Those areas where the areal extent of obligate or facultative wet plants, or combinations thereof, in the appropriate stratum is equal to or greater than 80% of all the plants in that stratum, excluding facultative plants, and either:
- 1. The substrate is composed of hydric soils or riverwash, as identified using standard U.S.D.A.-S.C.S. practices for Florida, including the approved hydric soil indicators, except where the hydric soil is disturbed by a nonhydrologic mechanical mixing of the upper soil profile and the regulating agency establishes through data or evidence that hydric soil indicators would be present but for the disturbance;
- 2. The substrate is nonsoil, rock outcrop-soil complex, or the substrate is located within an artificially created wetland area; or
 - 3. One or more of the hydrologic indicators listed in Rule 62-340.500,

- F.A.C., are present and reasonable scientific judgment indicates that inundation or saturation is present sufficient to meet the wetland definition of subsection 62-340.200(19), F.A.C.
- (c) Those areas, other than pine flatwoods and improved pastures, with undrained hydric soils which meet, in situ, at least one of the criteria listed below. A hydric soil is considered undrained unless reasonable scientific judgment indicates permanent artificial alterations to the on site hydrology have resulted in conditions which would not support the formation of hydric soils.
- 1. Soils classified according to United States Department of Agriculture's *Keys to Soil Taxonomy* (4th ed. 1990) as Umbraqualfs, Sulfaquents, Hydraquents, Humaquepts, Histosols (except Folists), Argiaquolls, or Umbraquults.
 - 2. Saline sands (salt flats-tidal flats).
- 3. Soil within a hydric mapping unit designated by the U.S.D.A.-S.C.S. as frequently flooded or depressional, when the hydric nature of the soil has been field verified using the U.S.D.A.-S.C.S. approved hydric soil indicators for Florida. If a permit applicant, or a person petitioning for a formal determination pursuant to subsection 373.421(2), F.S., disputes the boundary of a frequently flooded or depressional mapping unit, the applicant or petitioner may request that the regulating agency, in cooperation with the U.S.D.A.-S.C.S., confirm the boundary. For the purposes of subsection 120.60(2), F.S., a request for a boundary confirmation pursuant to this subparagraph shall have the same effect as a timely request for additional information by the regulating agency. The regulating agency's receipt of the final response provided by the U.S.D.A.-S.C.S. to the request for boundary confirmation shall have the same effect as a receipt of timely requested additional information.
- 4. For the purposes of this paragraph only, "pine flatwoods" means a plant community type in Florida occurring on flat terrain with soils which may experience a seasonal high water table near the surface. The canopy species consist of a monotypic or mixed forest of long leaf pine or slash pine. The subcanopy is typically sparse or absent. The ground cover is dominated by saw palmetto with areas of wire grass, gallberry, and other shrubs, grasses, and forbs, which are not obligate or facultative wet species. Pine flatwoods do not include those wetland communities as listed in the wetland definition contained in subsection 62-340.200(19), F.A.C., which may occur in the broader landscape setting of pine flatwoods and which may contain slash pine. Also for the purposes of this paragraph only, "improved pasture" means areas where the dominant native plant community has been replaced with planted or natural recruitment of herbaceous species which are not obligate or facultative wet species and which have been actively

maintained for livestock through mechanical means or grazing.

- (d) Those areas where one or more of the hydrologic indicators listed in Rule 62-340.500, F.A.C., are present, and which have hydric soils, as identified using the U.S.D.A.-S.C.S. approved hydric soil indicators for Florida, and reasonable scientific judgment indicates that inundation or saturation is present sufficient to meet the wetland definition of subsection 62-340.200(19), F.A.C. These areas shall not extend beyond the seasonal high water elevation.
- (3)(a) If the vegetation or soils of an upland or wetland area have been altered by natural or man-induced factors such that the boundary between wetlands and uplands cannot be delineated reliably by use of the methodology in subsection 62-340.300(2), F.A.C., as determined by the regulating agency, and the area has hydric soils or riverwash, as identified using standard U.S.D.A.-S.C.S. practices for Florida, including the approved hydric soil indicators, except where the hydric soil is disturbed by a non hydrologic mechanical mixing of the upper soil profile and the regulating agency establishes through data or evidence that hydric soil indicators would be present but for the disturbance, then the most reliable available information shall be used with reasonable scientific judgment to determine where the methodology in subsection 62-340.300(2), F.A.C., would have delineated the boundary between wetlands and uplands. Reliable available information may include, but is not limited to, aerial photographs, remaining vegetation, authoritative site-specific documents, or topographical consistencies.
- (b) This subsection shall not apply to any area where regional or site-specific permitted activity, or activities which did not require a permit, under Sections 253.123 and 253.124, F.S. (1957), as subsequently amended, the provisions of Chapter 403, F.S. (1983), relating to dredging and filling activities, Chapter 84-79, Laws of Florida, and Part IV of Chapter 373, F.S., have altered the hydrology of the area to the extent that reasonable scientific judgment, or application of the provisions of Section 62-340.550, F.A.C., indicate that under normal circumstances the area no longer inundates or saturates at a frequency and duration sufficient to meet the wetland definition in subsection 62-340.200(19), F.A.C.
- (c) This subsection shall not be construed to limit the type of evidence which may be used to delineate the landward extent of a wetland under this chapter when an activity violating the regulatory requirements of Sections 253.123 and 253.124, F.S. (1957), as subsequently amended, the provisions of Chapter 403, F.S. (1983), relating to dredging and filling activities, Chapter 84-79, Laws of Florida, and Part IV of Chapter 373, F.S., has disturbed the vegetation or soils of an area.
- (4) The regulating agency shall maintain sufficient soil scientists on staff to

provide evaluation or consultation regarding soil determinations in applying the methodologies set forth in subsection 62-340.300(2) or (3), F.A.C. Services provided by the U.S.D.A.-S.C.S., or other competent soil scientists, under contract or agreement with the regulating agency, may be used in lieu of, or to augment, agency staff.

Specific Authority 373.421 FS. Law Implemented 373.421, 373.4211 FS. History—New 7-1-94, Formerly 17-340.300.

62-340.400 Selection of Appropriate Vegetative Stratum.

Dominance of plant species, as described in paragraphs 62-340.300(2)(a) and 62-340.300(2)(b), F.A.C., shall be determined in a plant stratum (canopy, subcanopy, or ground cover). The top stratum shall be used to determine dominance unless the top stratum, exclusive of facultative plants, constitutes less than 10 percent areal extent, or unless reasonable scientific judgment establishes that the indicator status of the top stratum is not indicative of the hydrologic conditions on site. In such cases, the stratum most indicative of on site hydrologic conditions, considering the seasonal variability in the amount and distribution of rainfall, shall be used. The evidence concerning the presence or absence of regular and periodic inundation or saturation shall be based on in situ data. All facts and factors relating to the presence or absence of regular and periodic inundation or saturation shall be weighed in deciding whether the evidence supports shifting to a lower stratum. The presence of obligate, facultative wet, or upland plants in a lower stratum does not by itself constitute sufficient evidence to shift strata, but can be considered along with other physical data in establishing the weight of evidence necessary to shift to a lower stratum. The burden of proof shall be with the party asserting that a stratum other than the top stratum should be used to determine dominance. Facultative plants shall not be considered for purposes of determining appropriate strata or dominance.

Specific Authority 373.421 FS. Law Implemented 373.421, 373.4211 FS. History—New 7-1-94, Formerly 17-340.400.

62-340.450 Vegetative Index.

- (1) Obligate Species (See Appendix A)
- (2) Facultative Wet Species (See Appendix A)
- (3) Facultative Species (See Appendix A)
- (4) Nomenclature. Use of plants in this rule is based solely on the scientific names. Common names are included in the above lists for information purposes only. The following references shall be used by the regulating agency to resolve any uncertainty about the nomenclature or taxonomy of any plant listed by a given scientific name in this section: R.

Godfrey, Trees, Shrubs and Woody Vines of Northern Florida and Adjacent Georgia & Alabama (Univ. Ga. Press, Athens 1988) and D. Lellinger, Ferns & Fern-Allies of the United States & Canada (Smithsonian Institution Press, Washington D.C. 1985) for all species covered by these references. For all other listed scientific names the following references will be followed unless the species list in this section designates a different authority next to an individual species name: R. Godfrey & J. Wooten, Aquatic and Wetland Plants of Southeastern United States: Monocotyledons (Univ. Ga. Press, Athens 1979); R. Godfrey & J. Wooten, Aquatic and Wetland Plants of Southeastern United States: Dicotyledons (Univ. Ga. Press, Athens 1979); D. & H. Correll, Flora of the Bahama Archipelago (A.R. Gantner, Germany 1982). When the species list in this section designates a different authority next to an individual species name, the regulating agency shall resolve any ambiguity in nomenclature by using the name identified in D. Hall, The Grasses of Florida (Doctoral Dissertation, Univ. of Fla., Gainesville 1978); or C. Campbell, Systematics of the Andropogon Virginicus Complex (GRAMINEAE), 64 Journal of the Arnold Arboretum 171-254 (1983). Specific Authority 373.421 FS. Law Implemented 373.421, 373.4211 FS. History-New 7-1-94, Formerly 17-340.450.

62-340.500 Hydrologic Indicators.

The indicators below may be used as evidence of inundation or saturation when used as provided in Rule 62-340.300, F.A.C. Several of the indicators reflect a specific water elevation. These specific water elevation indicators are intended to be evaluated with meteorological information, surrounding topography and reliable hydrologic data or analyses when provided, to ensure that such indicators reflect inundation or saturation of a frequency and duration sufficient to meet the wetland definition in subsection 62-340.200(19), F.A.C., and not rare or aberrant events. These specific water elevation indicators are not intended to be extended from the site of the indicator into surrounding areas when reasonable scientific judgment indicates that the surrounding areas are not wetlands as defined in subsection 62-340.200(19), F.A.C.

- (1) **Algal mats**. The presence or remains of nonvascular plant material which develops during periods of inundation and persists after the surface water has receded.
- (2) Aquatic mosses or liverworts on trees or substrates. The presence of those species of mosses or liverworts tolerant of or dependent on surface water inundation.
- (3) Aquatic plants. Defined in subsection 62-340.200(1), F.A.C.
- (4) **Aufwuchs**. The presence or remains of the assemblage of sessile, attached or free-living, nonvascular plants and invertebrate animals

- (including protozoans) which develop a community on inundated surfaces.
- (5) **Drift lines and rafted debris**. Vegetation, litter, and other natural or manmade material deposited in discrete lines or locations on the ground or against fixed objects, or entangled above the ground within or on fixed objects in a form and manner which indicates that the material was waterborne. This indicator should be used with caution to ensure that the drift lines or rafted debris represent usual and recurring events typical of inundation or saturation at a frequency and duration sufficient to meet the wetland definition of subsection 62-340.200(19), F.A.C.
- (6) **Elevated lichen lines**. A distinct line, typically on trees, formed by the water-induced limitation on the growth of lichens.
- (7) **Evidence of aquatic fauna**. The presence or indications of the presence of animals which spend all or portions of their life cycle in water. Only those life stages which depend on being in or on water for daily survival are included in this indicator.
- (8) **Hydrologic data**. Reports, measurements, or direct observation of inundation or saturation which support the presence of water to an extent consistent with the provisions of the definition of wetlands and the criteria within this rule, including evidence of a seasonal high water table at or above the surface according to methodologies set forth in *Soil and Water Relationships of Florida's Ecological Communities* (Florida Soil Conservation Staff 1992).
- (9) **Morphological plant adaptations**. Specialized structures or tissues produced by certain plants in response to inundation or saturation which normally are not observed when the plant has not been subject to conditions of inundation or saturation.
- (10) **Secondary flow channels**. Discrete and obvious natural pathways of water flow landward of the primary bank of a stream watercourse and typically parallel to the main channel.
- (11) **Sediment deposition**. Mineral or organic matter deposited in or shifted to positions indicating water transport.
- (12) **Vegetated tussocks or hummocks**. Areas where vegetation is elevated above the natural grade on a mound built up of plant debris, roots, and soils so that the growing vegetation is not subject to the prolonged effects of soil anoxia.
- (13) **Water marks**. A distinct line created on fixed objects, including vegetation, by a sustained water elevation.
- Specific Authority 373.421 FS. Law Implemented 373.421, 373.4211 FS. History—New 7-1-94, Formerly 17-340.500.

62-340.550 Wetland Hydrology.

A wetland delineation using the methodology described above, can be refuted by either reliable hydrologic records or site specific hydrologic data which indicate that neither inundation for at least seven consecutive days, nor saturation for at least twenty consecutive days, occurs during conditions which represent long-term hydrologic conditions. Hydrologic records or site specific hydrologic data must be of such a duration, frequency, and accuracy to demonstrate that the records or data are representative of the long-term hydrologic conditions, including the variability in quantity and seasonality of rainfall. When sufficient amounts of either reliable hydrologic records or site specific hydrologic data are not available to prove that the wetland area of concern does not inundate or saturate as described above, a site-specific field-verified analytic or numerical model may be used to demonstrate that the wetland area no longer inundates or saturates regularly or periodically under typical long-term hydrologic conditions. Before initiating the use of a model to evaluate if a wetland delineation should be refuted based on hydrologic conditions, the applicant or petitioner shall first meet with the appropriate regulating agency and reach an agreement on the terms of study, including data collection, the specific model, model development and calibration, and model verification. If the data, analyses, or models are deemed inadequate based on the hydrologic conditions being addressed, the regulating agency shall provide a case-by-case review of the applicability of any data, analyses, or models and shall provide specific reasons, based on generally accepted scientific and engineering practices, why they are inadequate.

Specific Authority 373.421 FS. Law Implemented 373.421, 373.4211 FS. History—New 7-1-94, Formerly 17-340.550.

62-340.600 Surface Waters.

- (1) For the purposes of Section 373.421, F.S., surface waters are waters on the surface of the earth, contained in bounds created naturally or artificially, including, the Atlantic Ocean, the Gulf of Mexico, bays, bayous, sounds, estuaries, lagoons, lakes, ponds, impoundments, rivers, streams, springs, creeks, branches, sloughs, tributaries, and other watercourses. However, state water quality standards apply only to those waters defined in subsection 403.031(13), F.S.
- (2) The landward extent of a surface water in the State for the purposes of implementing Section 373.414, F.S., shall be the more landward of the following:
 - (a) Wetlands as located by Rule 62-340.300, F.A.C., of this chapter;
 - (b) The mean high water line elevation for tidal water bodies;
 - (c) The ordinary high water line for non-tidal natural water bodies;

- (d) The top of the bank for artificial lakes, borrow pits, canals, ditches and other artificial water bodies with side slopes of 1 foot vertical to 4 feet horizontal or steeper, excluding spoil banks when the canals and ditches have resulted from excavation into the ground; or
- (e) The seasonal high water line for artificial lakes, borrow pits, canals, ditches, and other artificial water bodies with side slopes flatter than 1 foot vertical to 4 feet horizontal along with any artificial water body created by diking or impoundment above the ground.
- (3) Determinations made pursuant to paragraphs (2)(b) and (2)(c) shall be for regulatory purposes and are not intended to be a delineation of the boundaries of lands for the purposes of title.
- Specific Authority 373.421 FS. Law Implemented 373.421, 373.4211, 403.031(13) FS. History–New 7-1-94, Formerly 17-340.600.

62-340.700 Exemptions for Treatment or Disposal Systems.

- (1) Alteration and maintenance of the following shall be exempt from the rules adopted by the department and the water management districts to implement subsections 373.414(1) through 373.414(6), 373.414(8) and 373.414(10), F.S.; and subsection 373.414(7), F.S., regarding any authority to apply state water quality standards within any works, impoundments, reservoirs, and other watercourses described in this subsection and any authority granted pursuant to Section 373.414, F.S. (1991):
- (a) Works, impoundments, reservoirs, and other watercourses constructed and operated solely for wastewater treatment or disposal in accordance with a valid permit reviewed or issued under Rules 62-28.700, 62-302.520, F.A.C., Chapters 62-17, 62-600, 62-610, 62-640, 62-650, 62-660, 62-670, 62-671, 62-673, or 62-701, F.A.C., or Section 403.0885, F.S., or rules implementing Section 403.0885, F.S., except for treatment wetlands or receiving wetlands permitted to receive wastewater pursuant to Chapter 62-611, F.A.C., or Section 403.0885, F.S., or its implementing rules;
- (b) Works, impoundments, reservoirs, and other watercourses constructed solely for wastewater treatment or disposal before a construction permit was required under Chapter 403, F.S., and operated solely for wastewater treatment or disposal in accordance with a valid permit reviewed or issued under Rules 62-28.700, 62-302.520, F.A.C., Chapters 62-17, 62-600, 62-610, 62-640, 62-650, 62-660, 62-670, 62-671, 62-673, or 62-701, F.A.C., or Section 403.0885, F.S., or rules implementing Section 403.0885, F.S., except for treatment wetlands or receiving wetlands permitted to receive wastewater pursuant to Chapter 62-611, F.A.C., or Section 403.0885, F.S., or its implementing rules;
- (c) Works, impoundments, reservoirs, and other watercourses of less than 0.5 acres in combined area on a project-wide basis, constructed and operated

- solely for stormwater treatment in accordance with a noticed exemption under Chapter 62-25, F.A.C., or a valid permit issued under Chapters 62-25 (excluding Rule 62-25.042), 62-330, 40B-4, 40C-4, 40C-42 (excluding Rule 40C-42.0265), 40C-44, 40D-4, 40D-40, 40D-45, or 40E-4, F.A.C., except those permitted as wetland stormwater treatment systems; or
- (d) Works, impoundments, reservoirs, and other watercourses of less than 0.5 acres in combined area on a project-wide basis, constructed and operated solely for stormwater treatment before a permit was required under Chapters 62-25, 40B-4, 40C-4, 40C-42, 40C-44, 40D-4, 40D-40, 40D-45, or 40E-4, F.A.C.
- (2) Alteration and maintenance of the following shall be exempt from the rules adopted by the department and the water management districts to implement subsections 373.414(1), 373.414(2)(a), 373.414(8), and 373.414(10), F.S.; and subsections 373.414(3) through 373.414(6), F.S.; and subsection 373.414(7), F.S., regarding any authority to apply state water quality standards within any works, impoundments, reservoirs, and other watercourses described in this subsection and any authority granted pursuant to Section 373.414, F.S. (1991), except for authority to protect threatened and endangered species in isolated wetlands:
- (a) Works, impoundments, reservoirs, and other watercourses of 0.5 acre or greater in combined area on a project-wide basis, constructed and operated solely for stormwater treatment in accordance with a noticed exemption under Chapter 62-25, F.A.C., or a valid permit issued under Chapters 62-25 (excluding Rule 62-25.042), 62-330, 40B-4, 40C-4, 40C-42 (excluding Rule 40C-42.0265), 40C-44, 40D-4, 40D-40, 40D-45, 40E-4, except those permitted as wetland stormwater treatment systems; or
- (b) Works, impoundments, reservoirs, and other watercourses of 0.5 acres or greater in combined area on a project-wide basis, constructed and operated solely for stormwater treatment before a permit was required under Chapters 62-25, 40B-4, 40C-4, 40C-42, 40C-44, 40D-4, 40D-40, 40D-45, or 40E-4, F.A.C.
- (3) The exemptions in subsections 62-340.700(1) and (2) shall not apply to works, impoundments, reservoirs or other watercourses that
- (a) Are currently wetlands which existed before construction of the stormwater treatment system and were incorporated in it;
- (b) Are proposed to be altered through expansion into wetlands or other surface waters; or
- (c) Are wetlands created, enhanced, or restored as mitigation for wetland or surface water impacts under a permit issued by the Department or a water management district.
- (4) Alterations and maintenance of works, impoundments, reservoirs, and other watercourses exempt under this subsection shall not be considered in

determining whether any wetland permitting threshold is met or exceeded under part IV of Chapter 373, F.S.

- (5) Works, impoundments, reservoirs, and other watercourses exempt under this subsection, other than isolated wetlands in systems described in subsection 62-340.700(2), F.A.C., above, shall not be delineated under Section 373.421, F.S.
- (6) This exemption shall not affect the application of state water quality standards, including those applicable to Outstanding Florida Waters, at the point of discharge to waters as defined in subsection 403.031(13), F.S.
- (7) As used in this subsection, "solely for" means the reason for which a work, impoundment, reservoir, or other watercourse is constructed and operated; and such construction and operation would not have occurred but for the purposes identified in subsection 62-340.700(1) or 62-340.700(2), F.A.C. Furthermore, the phrase does not refer to a work, impoundment, reservoir, or other watercourse constructed or operated for multiple purposes. Incidental uses, such as occasional recreational uses, will not render the exemption inapplicable, so long as the incidental uses are not part of the original planned purpose of the work, impoundment, reservoir, or other watercourse. However, for those works, impoundments, reservoirs, or other watercourses described in paragraphs 62-340.700(1)(c) and 62-340.700(2)(a), F.A.C., use of the system for flood attenuation, whether originally planned or unplanned, shall be considered an incidental use, so long as the works, impoundments, reservoirs, and other watercourses are no

more than 2 acres larger than the minimum area required to comply with the

purposes of this subsection, reuse from a work, impoundment, reservoir, or

stormwater treatment requirements of the district or department. For the

Specific Authority 373.414(9) FS. Law Implemented 373.414(9) FS. History–New 7-1-94, Formerly 17-340.700.

other watercourse is part of treatment or disposal.

62-340.750 Exemption for Surface Waters or Wetlands Created by Mosquito Control Activities.

Construction, alteration, operation, maintenance, removal, and abandonment of stormwater management systems, dams, impoundments, reservoirs, appurtenant works, or works, in, on or over lands that have become surface waters or wetlands solely because of mosquito control activities undertaken as part of a governmental mosquito control program, and which lands were neither surface waters nor wetlands before such activities, shall be exempt from the rules adopted by the department and water management districts to implement subsections 373.414(1) through 373.414(6), 373.414(8), and 373.414(10), F.S.; and subsection 373.414(7), F.S., regarding any authority granted pursuant to Section 373.414, F.S. (1991). Activities exempted under

this section shall not be considered in determining whether any wetland permitting threshold is met or exceeded under part IV of Chapter 373, F.S. This exemption shall not affect the regulation of impacts on other surface waters or wetlands, or the application of state water quality standards to waters as defined in subsection 403.031(13), F.S., including standards applicable to Outstanding Florida Waters.

Specific Authority 373.414(9) FS. Law Implemented 373.414(9) FS. History–New 7-1-94, Formerly 17-340.750.

See The Florida Wetlands Delineation Manual for further clarification.

Data Form Guide Notes: Surface Water Definitions

Definition from §373.019(19) Florida Statutes

"Surface water" means water upon the surface of the earth, whether contained in bounds created naturally or artificially or diffused. Water from natural springs shall be classified as surface water when it exits from the spring onto the earth's surface.

Definition from §373.019(14) Florida Statutes

"Other watercourse" means any canal, ditch, or other artificial watercourse in which water usually flows in a defined bed or channel. It is not essential that the flowing be uniform or uninterrupted.

Definition from §62.340.200(15) Florida Administrative Code

"Seasonal High Water" means the elevation to which the ground and surface water can be expected to rise due to a normal wet season.

From The Florida Wetlands Delineation Manual pg. 37

Ordinary high water is that point on the slope or bank where the surface water from the water body ceases to exert a dominant influence on the character of the surrounding vegetation and soils. The OHWL frequently encompasses areas dominated by non-listed vegetation and non-hydric soils. When the OHWL is not at a wetland edge, the general view of the area may present an "upland" appearance.

Definition from §403.803(14) Florida Statutes

- "Swale" means a manmade trench which:
- (a) Has a top width-to-depth ratio of the cross-section equal to or greater than 6:1, or side slopes equal to or greater than 3 feet horizontal to 1 foot vertical;
- (b) Contains contiguous areas of standing or flowing water only following a rainfall event;
- (c) Is planted with or has stabilized vegetation suitable for soil stabilization, stormwater treatment, and nutrient uptake; and
- (d) Is designed to take into account the soil erodibility, soil percolation, slope, slope length, and drainage area so as to prevent erosion and reduce pollutant concentration of any discharge.

Data Form Guide Notes:

Tips from Field Indicators of Hydric Soils in the United States V8.1, 2017

- As long as the soil meets the definition of a hydric soil, the lack of an indicator does not preclude the soil from being hydric.
- Concentrate sampling efforts near the wetland edge and, if these soils are hydric, assume that soils in the wetter, interior portions also are hydric. The indicators were developed mostly to identify the boundary of hydric soil areas and generally work best on the margins. Not all of the obviously wetter hydric soils will be identified by the indicators.

SOIL AND WATER RELATIONSHIPS OF FLORIDA'S ECOLOGICAL COMMUNITIES

July, 1992 Adapted

Field Identification of Hydric Soils

Hydric Soil Indicator Concept

The Hydric Soil Indicator concept is based on the premise that hydric soils develop and exhibit characteristic morphologies that result from repeated periods of saturation and/or inundation for more than a few days. Saturation or inundation when combined with anaerobic microbiological activity in the soil causes a depletion of oxygen. This anaerobiosis promotes biogeochemical processes such as the accumulation of organic matter and the reduction, translocation, and/or accumulation of iron and other reducible elements. These processes result in characteristic morphologies which persist in the soil during both wet and dry periods, making them particularly useful for identifying hydric soils.

Hydric soil indicators are formed predominantly by the accumulation or loss of iron, manganese, sulfur, or carbon compounds. The presence of hydrogen sulfide gas (rotten egg odor) is a strong indicator of a hydric soil, but this indicator is found in only the wettest sites containing sulfur.

Hydric Soil Indicator Identification Procedure

To document a hydric soil, dig a hole and describe the soil profile to a depth of approximately 50 cm (20 inches). Using the completed soil description specify which of the Hydric Soil Indicators have been matched. Deeper examination of soil may be required where Hydric Soil Indicators are not easily seen within 50 cm (20 in.) of the surface. It is always recommended that soils be excavated and described as deep as necessary to make reliable interpretations. Examination to less than 50 cm (20 in.) may suffice in soils with surface horizons of organic material or mucky mineral material because these shallow organic accumulations only occur in hydric soils. Depths used in are measured from the muck or mineral soil surface unless otherwise indicated. All colors refer to moist Munsell colors.

Estimating Seasonal High Saturation

Introduction

Seasonal High Water Table (SHWT) is the shallowest depth to free water that stands in an unlined borehole or where the soil moisture tension is zero for a significant period (more than a few weeks). The depth to the estimated SHWT is the used soil interpretation in Florida. This method of estimating SHWT applies only to areas lacking hydrologic modifications. Hydrologic modifications such as ditches and dikes can make the soil either wetter or drier.

By observing soil features, SHWT predictions can be made for hydric soils as well as other soils.

Field Identification of SHWT

The procedure for field Identification of SHWT is based on the assumption that, when soils are wet enough, for a long enough duration to develop SHWT, they should exhibit certain visible properties that are to be used to determine on-site SHWT. All SHWT determinations should be based on field observations of moist soils.

Procedure

SHWT is determined by examining soils with a hydric soil indicator in a freshly dug pit for the SHWT indicators listed below. Presence of the shallowest of the SHWT indicators listed below indicates the depth to SHWT.

1. Soils with the following hydric soil indicators have SHWT at or above the surface:

A1 (Histosol or Histel), A2 (Histic Epipedon), A3 (Black Histic), A4 (Hydrogen Sulfide), A7 (5 cm Mucky Mineral), A8 (Muck Presence) or A9 (1 cm Muck), S4 (Sandy Gleyed Matrix), and F2 (Loamy Gleyed Matrix).

2. Soils with the following hydric soil indicators have SHWT within 6 inches of the surface:

A5 (Stratified Layers), A6 (Organic Bodies), A11 (Depleted Below Dark Surface), A12 (Thick Dark Surface), S5 (Sandy Redox), S6 (Stripped Matrix), S7 (Dark Surface), S8 (Polyvalue Below Surface), S9 (Thin Dark Surface), F10 (Marl), and F13 (Umbric Surface). Depth to SHWT is the depth at which all requirements of a particular indicator are met.

For example, if S6 (Stripped Matrix) starts at 4 inches, depth to SHWT is 4 inches or if S7 (Dark Surface) starts at the soil surface, depth to SHWT is the soil surface.

3. Soils with the following hydric soil indicators have SHWT within 12 inches of the surface:

F3 (Depleted Matrix), F6 (Redox Dark Surface), and F7 (Depleted Dark Surface). Depth to SHWT is the depth at which all requirements of a particular indicator are met.

For example, if F3 (Depleted Matrix) starts at 8 inches, depth to SHWT is 8 inches.

4. Soils with the following hydric soil indicators lack significant saturation but are inundated for long or very long duration: F8 (Redox Depressions) and F12 (Iron/Manganese Masses).

Data Form Guide Note:

A stand-alone D Test soil field indicator is both a hydric soil field indicator and a hydrologic indicator.

The hydric soil field indicators below indicate SHWT at or above the surface, and therefore may also be used as evidence of hydrologic data under subsection 62-340.500(8), F.A.C. per Soil and Water Relationships of Florida's Ecological Communities (Florida Soil Conservation Staff 1992 Adapted):

A1 – Histosol or Histel

A2 – Histic Epipedon

A3 – Black Histic

A4 – Hydrogen Sulfide

A7 – 5 cm Mucky Mineral

A8 – Muck Presence

A9 – 1 cm Muck

S4 – Sandy Gleyed Matrix


F2 – Loamy Gleyed Matrix

Or any NRCS hydric soil field indicator in which all requirements of that indicator are met starting at the soil surface (see Data Form Guide page 36)

The hydric soil field indicator below is also a hydrologic indicator under subsection 62-340.500(11), F.A.C. evidence of sediment deposition:

A5 - Stratified Layers

Field Determination of Soil Indicator Texture



Soil Textures and Their Hydric Soil Indicator Prefix Designations:

- **A All texture soils** "All soils" refers to soils with any USDA soil texture, including muck, mucky peat, and peat.
- **S Sandy texture soils (soils that will not ribbon)** "Sandy soils" refers to those soils with a USDA soil texture of loamy fine sand and coarser, and does not include muck, mucky peat, or peat.
- **F Fine texture soils (soils that will ribbon)** "Loamy and clayey soils" refers to those soils with USDA soil texture of loamy very fine sand and finer, and does not include muck, mucky peat, or peat.

Tips for Determining Texture of Soil Materials High in Organic Carbon

"Five Rub Texture Test"

If soil appears dark, gently (minimal pressure) 1 rub wet soil material between forefinger and thumb (max. 5 times) and note how it feels.

# of Rubs	Feeling	Texture
≤ 2	Gritty	Sandy Mineral ¹
2	Greasy	Continue to next rows
$3 \text{ to } \leq 5$	Gritty	Sandy Mucky Mineral ¹
$3 \text{ to } \leq 5$	Plastic ²	Check % Organic
		Carbon ³ to determine if
		Fine Mineral ¹ or Fine
		Mucky Mineral ¹
5	Greasy	Muck ¹

- Results of this test only indicate texture; check NRCS hydric soil field indicators to determine if all requirements of an indicator are met
- ² Plastic: able to be molded or deformed into various shapes by moderate pressure
- ³ Sufficiency of organic carbon* can be approximated using the "Color Test"⁴

"Ten Rub Fiber Test"

If soil material is all or nearly all organic, firmly rub a moist sample 10 times in the palm of one hand with the thumb of the other and estimate proportion of fibers visible with a hand lens.

| Description of visible fibers | Organic acid textures |

⁵ Live roots are not considered

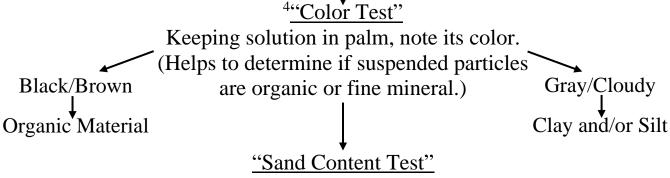
Proportion of visible fibers ⁵	Organic soil texture
Less than 1/6 (<17%)	Sapric (Muck)
1/6 to 3/4 (17% - 75%)	Hemic (Mucky Peat)
More than 3/4 (>75%)	Fibric (Peat)

Tips for Approximating Composition of Soil

"Decant Tests"

Place a pea sized amount of soil in cupped palm of hand. Holding spray bottle close (~3 in.), thoroughly wet soil, filling but not overflowing palm.

Break apart soil material to make a souplike suspension of particles.



Gently decant liquid solution while keeping solid material in palm.

Spray, muddle, examine, drain, and repeat until solution runs nearly clear.

Spread remaining soil material across palm. Compare amount of sand in relation to original pea sized clump, considering the relative loss of fine soil material (clay & silt) indicated by the "Color Test", to approximate organic vs. mineral (sand, silt, & clay) content. See Figure 7 pg. 71 for the dry weight soil texture ratio requirements.

^{*}not to be confused with organic coating

Tips for Determining Boundary Types of Features in Soil




Figure 1: Diagram for determining boundary types of features in the matrix.

Tips for Determining Contrast Between Soil Colors

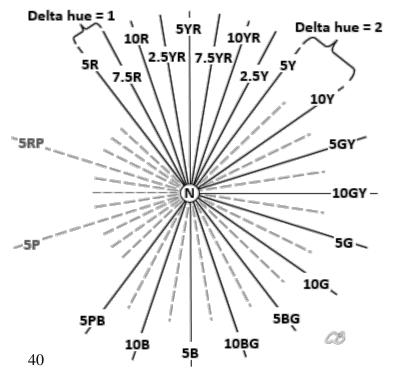
Table 1: Chart of delta hue (Figure 2), delta value, and delta chroma required for each level of color contrast. The last column in each row states what level of contrast exists between two colors when the Δ hue, Δ value, and Δ chroma criteria within that row are met.

*Note: If both colors have value ≤ 3 and chroma ≤ 2 , the contrast is faint, regardless of the change in hue.

Figure 2: Relationships among the hues of the Munsell Color System. Solid lines represent hues contained in the *Munsell Soil Color Charts* (2009). Dotted lines represent all other possible 2.5 unit steps. Moving from one hue line to the adjacent hue line represents a delta hue of 1 (2.5 units). Moving from hue N to any other hue the delta hue is 1.

Adapted from the *Soil Survey Manual* (Soil Survey Staff, 1993)

ΔHue	ΔValue	ΔChroma	Contrast
0	≤2	≤1	Faint
	≤2	>1 to <4	Distinct
	>2 to <4	<4	Distinct
	any	≥4	Prominent
	≥4	any	Prominent
1	≤1	≤1	Faint
	≤1	>1 to <3	Distinct
	>1 to <3	<3	Distinct
	any	≥3	Prominent
	≥3	any	Prominent
2	0	0	Faint
	0	>0 to <2	Distinct
	>0 to <2	<2	Distinct
	any	≥2	Prominent
	≥2	any	Prominent
3+	any	any	Prominent



Tips for Determining Contrast Between Soil Colors (continued)

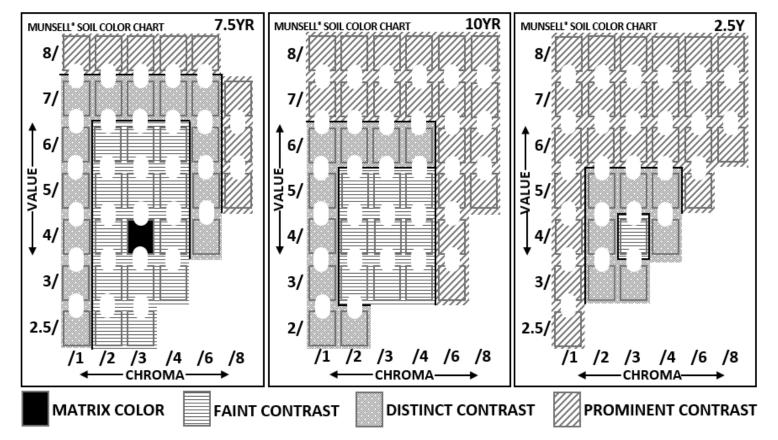


Figure 3: Using the 7.5 YR 4/3 color chip as an example matrix color, an illustration of faint, distinct, and prominent contrast between colors in relation to the matrix color in the *Munsell Soil Color Charts* (2009).

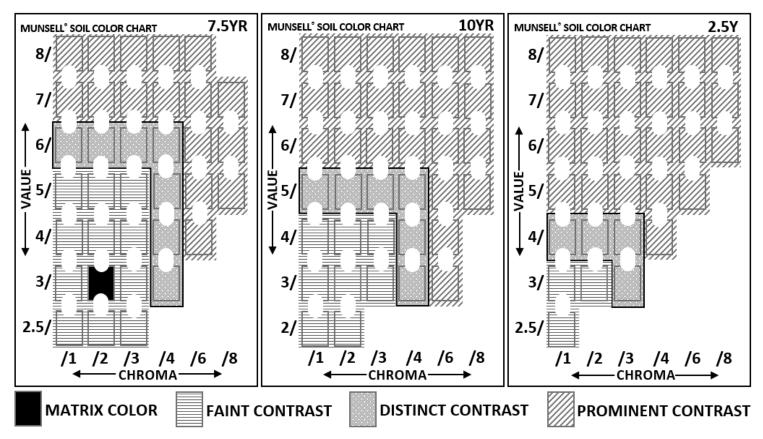
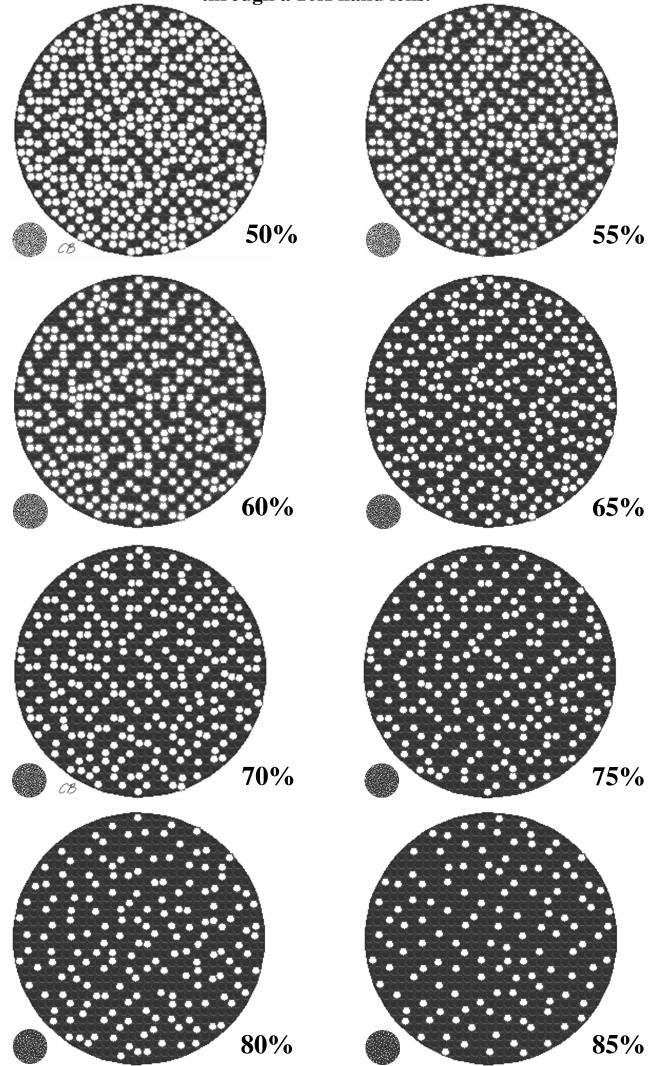
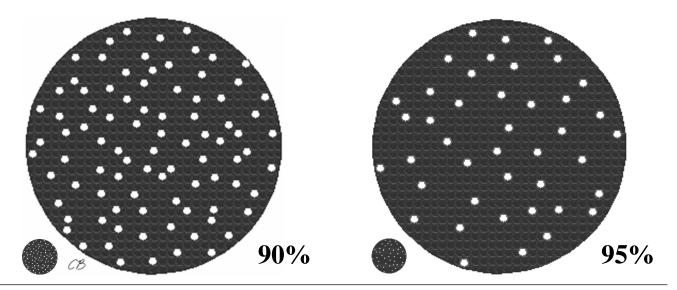


Figure 4: Using the 7.5 YR 3/2 color chip as an example matrix color, an illustration of faint, distinct, and prominent contrast between colors in relation to the matrix color in the *Munsell Soil Color Charts* (2009). Note that because the matrix has value ≤ 3 and chroma ≤ 2 , all other colors with value ≤ 3 and chroma ≤ 2 are faintly contrasting despite the change in hue.

Estimating Percent Organic Coating


The round diagrams represent the appearance of uncoated (clear or white) sand grains versus coated (gray to black) sand grains within a ped face as viewed through a 10X hand lens.






Estimating Percent Volume


The squares represent part of a grid drawn on the soil profile to estimate volume of light areas, dark areas, or redox concentrations of larger and smaller sizes.







15%







20%







30%






40%







(Note: when a feature (e.g. stripped areas) composes more than 50% of the volume, its color is considered to be the matrix color of the soil profile. When more than two colors are present, the color composing the majority of the volume is the matrix color.)



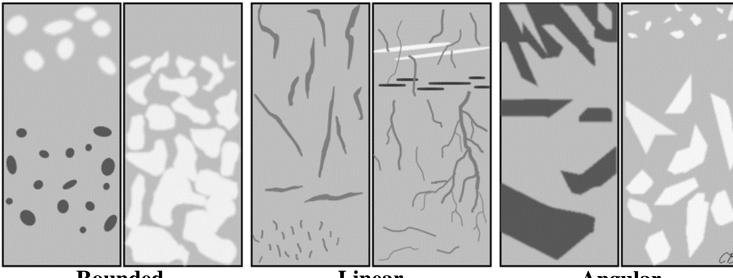
The squares represent part of a grid drawn on the soil profile to estimate volume of plant fibers, oxidized rhizospheres, or other linear features.



Each square is divided into quarters which depict the same percent volume using features of different sizes. These can also represent areal extents for plants.



Tips for Determining Shapes of Features in Soil

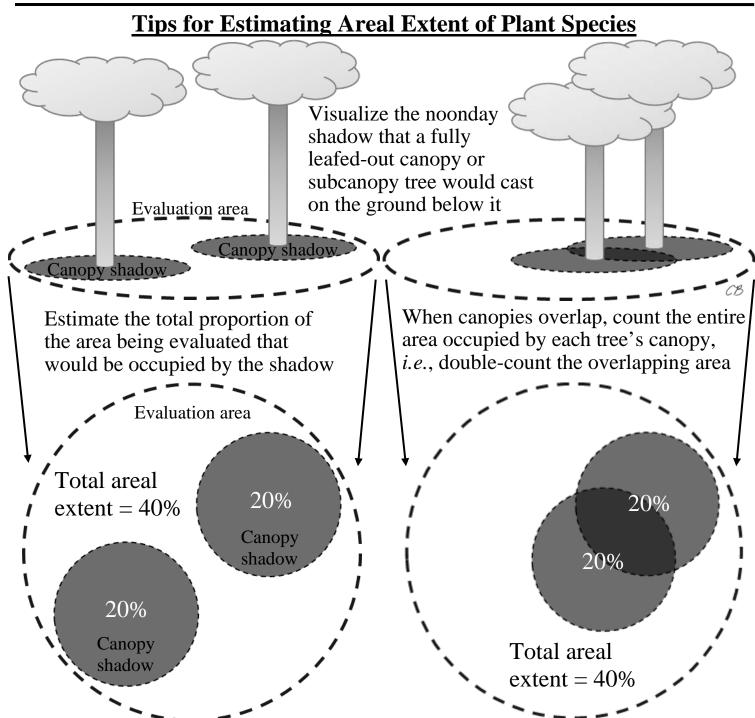


Rounded
Features with generally curved outlines (do not have to be circular; often amorphous)

Features that are generally long & narrow (typically associated with roots or burrows, sometimes mixing or deposition)

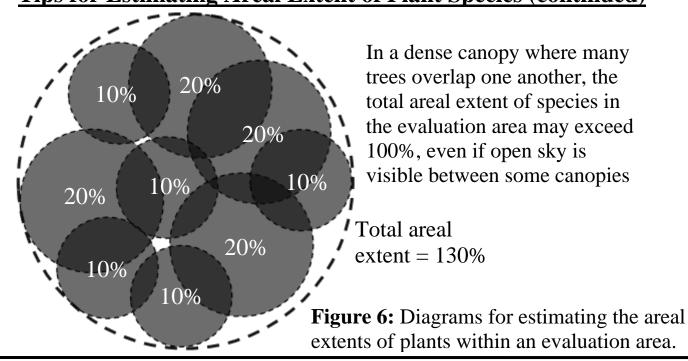
Angular
Features with generally straight outlines & defined angles (often resulting from physical mixing of soils)

Figure 5: Diagram for determining shape categories of features in the matrix.

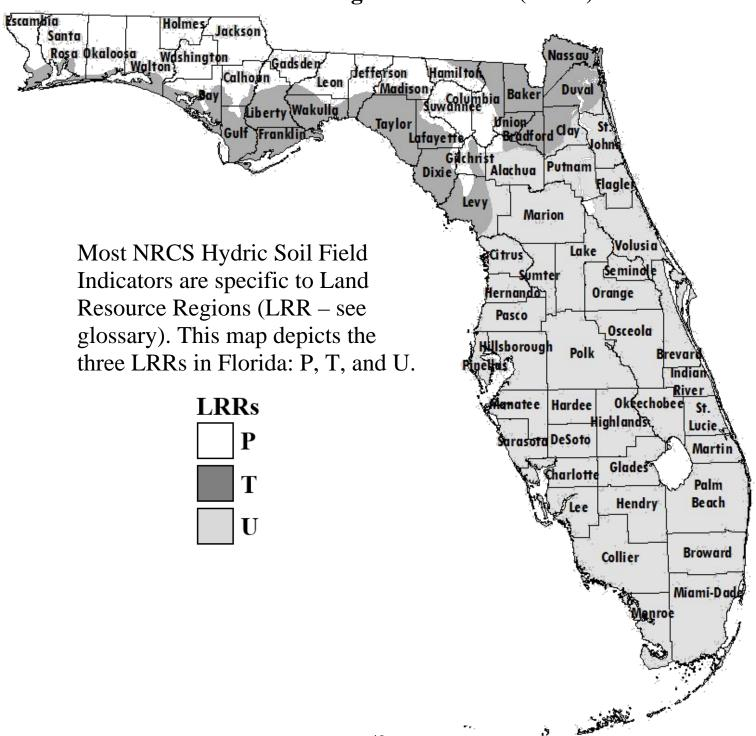


48

Tips for Estimating Areal Extent of Plant Species (continued)

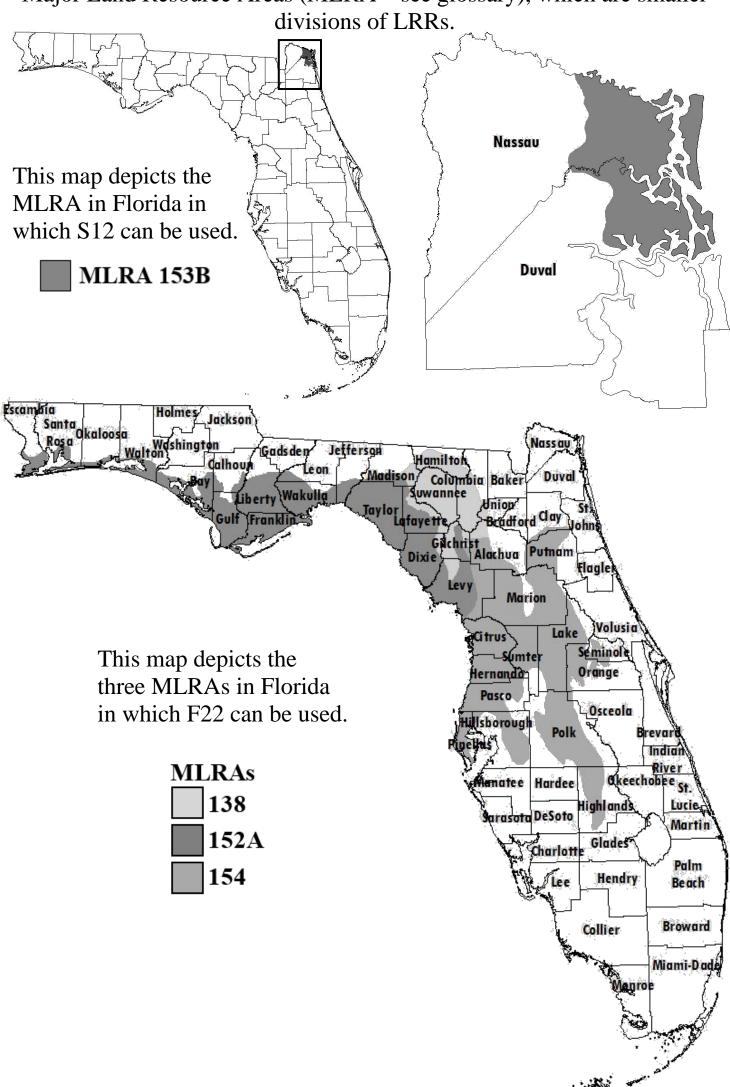


NRCS Hydric Soil Field Indicators Land Resource Regions of Florida (LRRs)



Major Land Resource Areas (MLRAs)

Two Hydric Soil Field Indicators in Florida (S12 and F22) are specific to Major Land Resource Areas (MLRA – see glossary), which are smaller



Hydric Soil Field Indicators:

Adapted from Field Indicators of Hydric Soils in the United States, Version 8.1 (USDA NRCS, 2017) to include Florida-specific indicators per

Rule 62-340.300(2)(a)1, (b)1, (c)3, and (d), F.A.C.

These indicators are subdivided by prefix:

A - for <u>All</u> texture soils

S - for Sandy texture soils

F - for Fine texture soils

LRR or MLRA – refer to the "Land Resource Region" or the "Major Land Resource Area" in which the indicator may be used

Data Form Guide Notes

Soil profile documentation: The top of the uppermost muck (sapric) or mineral surface is the soil surface, or 0 inch depth for purposes of Chapter 62-340, F.A.C. Other materials, such as peat (fibric) or mucky peat (hemic) are documented by a "+" before the thickness in inches of each additional layer above the soil surface. (For example: +4 - 0 inches mucky peat, 0 - 3 inches muck)

Overlying layer(s) requirement: All mineral layers above any of the layers meeting the requirements of any indicators, except S6, F8, and F12, must have a dominant chroma of 2 or less, or the thickness of the layer(s) with a dominant chroma of more than 2 is less than 6 inches.

-----For use in <u>All texture</u> soils-----

A1. Histosol - LRR: P, T, U

Note: This is a stand-alone D Test indicator Classifies as a Histosol (except Folist).

User Notes: In a Histosol, typically 40 cm (16 inches) or more of the upper 80 cm (32 inches) is organic soil material. Organic soil materials have organic-carbon contents (by weight) of 12 to 18 percent or more, depending on the clay content of the soil. These materials include muck (sapric soil material), mucky peat (hemic soil material), and peat (fibric soil material). See *Keys to Soil Taxonomy* (Soil Survey Staff, 2014) for a complete definition.

A2. Histic Epipedon - LRR: P, T, U

Note: This is a stand-alone D Test indicator

A histic epipedon underlain by mineral soil material with chroma of 2 or less.

User Notes: Most histic epipedons are surface horizons 20 cm (8 inches) or more thick of organic soil material. Aquic conditions or artificial drainage is required. See *Keys to Soil Taxonomy* (Soil Survey Staff, 2014) for a complete definition.

A3. Black Histic - LRR: P, T, U

Note: This is a stand-alone D Test indicator

A layer of peat, mucky peat, or muck 20 cm (8 inches) or more thick that starts at a depth of ≤ 15 cm (6 inches) from the soil surface; has hue of 10YR or yellower, value of 3 or less, and chroma of 1 or less; and is underlain by mineral soil material with chroma of 2 or less. User Notes: Unlike indicator A2, this indicator does not require proof of aquic conditions or artificial drainage.

A4. Hydrogen Sulfide - LRR: P, T, U

Note: This is a stand-alone D Test indicator

A hydrogen sulfide odor starting at a depth ≤ 30 cm (12 inches) from the soil surface.

User Notes: This "rotten egg smell" indicates that sulfate-sulfur has been reduced and therefore the soil is anaerobic.

A5. Stratified Layers - LRR: P, T, U

Note: This is a stand-alone D Test indicator (qualifies as sediment deposition)

Several stratified layers starting at a depth \leq 15 cm (6 inches) from the soil surface. At least one of the layers has value of 3 or less and chroma of 1 or less, or it is muck, mucky peat, peat, or a mucky modified mineral texture. The remaining layers have chroma of 2 or less. For any sandy material that constitutes the layer with value of 3 or less and chroma of 1 or less, at least 70 percent of the visible soil particles must be masked with organic material, viewed through a 10x or 15x hand lens. Observed without a hand lens, the particles appear to be close to 100 percent masked.

User Notes: Use of this indicator may require assistance from a trained soil scientist with local experience. A stratified layer is depositional and not pedogenic. The minimum organic-carbon content of at least one layer of this indicator is slightly less than is required for indicator A7 (5 cm Mucky Mineral). An undisturbed sample must be observed. Individual strata are dominantly less than 2.5 cm (1 inch) thick. A hand lens is an excellent tool to aid in the identification of this indicator. Many alluvial soils have stratified layers at greater depths; these soils do not meet the requirements of this indicator. Many alluvial soils have stratified layers at the required depths but do not have chroma of 2 or less; these do not meet the requirements of this indicator. The stratified layers occur in any soil texture.

A6. Organic Bodies - LRR: P, T, U

Presence of 2 percent or more organic bodies of muck or a mucky modified mineral texture starting at a depth \leq 15 cm (6 inches) from the soil surface.

User Notes: Organic bodies typically occur at the tips of fine roots. In order to meet the Organic Bodies indicator, the organic carbon content in organic bodies must meet the requirements of muck or mucky modified textures. The size of the organic body is not specifically defined, but the bodies are commonly 1 to 3 cm (0.5 to 1 inch) in diameter. Many organic bodies do not have the required content of organic carbon and as a result do not meet this indicator. For example, organic bodies of mucky peat (hemic material) and/or peat (fibric material) do not meet the requirements of this indicator, nor does material consisting of partially decomposed root tissue. The Organic Bodies indicator includes the indicator previously named "accretions" (Florida Soil Survey Staff, 1992).

A7. 5 cm Mucky Mineral - LRR: P, T, U

Note: This is a stand-alone D Test indicator

A layer of mucky modified mineral soil material 5 cm (2 inches) or more thick, starting at a depth \leq 15 cm (6 inches) from the soil surface.

User Notes: "Mucky" is a USDA texture modifier for mineral soils. The content of organic carbon is at least 5 percent and ranges to as high as 18 percent. The percentage required depends on the clay content of the soil; the higher the clay content, the higher the content of organic carbon required. For example, a mucky fine sandy soil contains between 5 and 12 percent organic carbon. When the amount of clay is increased as in a mucky sandy loam, the organic carbon content increases to between 7 and 14 percent.

A8. Muck Presence - LRR: U

Note: This is a stand-alone D Test indicator

A layer of muck with value of 3 or less and chroma of 1 or less, starting at a depth \leq 15 cm (6 inches) from the soil surface.

User Notes: The presence of muck of any thickness at a depth \leq 15 cm (6 inches) is the only requirement. Normally, this expression of anaerobiosis is at the soil surface; however, it may occur at any depth \leq 15 cm (6 inches). Muck is sapric soil material with a minimum content of organic carbon that ranges from 12 to 18 percent, depending on the content of clay. Organic soil material is called muck if virtually all of the material has undergone sufficient decomposition to prevent the identification of plant parts. Mucky peat (hemic material) and/or peat (fibric material) do not qualify. Generally, muck is black and has a "greasy" feel; sand grains should not be evident.

A9. 1 cm Muck - LRR: P, T

Note: This is a stand-alone D Test indicator

A layer of muck 1 cm (0.5 inch) or more thick with value of 3 or less and chroma of 1 or less and starting at a depth \leq 15 cm (6 inches) from the soil surface.

User Notes: Unlike indicator A8 (Muck Presence), this indicator has a minimum thickness requirement of 1 cm. Normally, this expression of anaerobiosis is at the soil surface; however, it may occur at any depth ≤ 15 cm (6 inches). Muck is sapric soil material with a minimum content of organic carbon that ranges from 12 to 18 percent, depending on the content of clay. Organic soil material is called muck if virtually all of the material has undergone sufficient decomposition to limit the recognition of plant parts. Mucky peat (hemic material) and/or peat (fibric material) do not qualify. Generally, muck is black and has a "greasy" feel; sand grains should not be evident.

A11. Depleted Below Dark Surface - LRR: P, T, U

A layer with a depleted or gleyed matrix that has 60 percent or more chroma of 2 or less, starting at a depth \leq 30 cm (12 inches) from the soil surface, and having a minimum thickness of either:

- a. 15 cm (6 inches), or
- b. 5 cm (2 inches) if the 5 cm consists of fragmental soil material.

Organic, loamy, or clayey layer(s) above the depleted or gleyed matrix must have value of 3 or less and chroma of 2 or less starting at a depth \leq 15 cm (6 inches) from the soil surface and extend to the depleted or gleyed matrix. Any sandy material above the depleted or gleyed matrix must have value of 3 or less and chroma of 1 or less starting at a depth \leq 15 cm (6 inches) from the soil surface and extend to the depleted or gleyed matrix. Viewed through a 10x or 15x hand lens, at least 70 percent of the visible sand particles must be masked with organic material. Observed without a hand lens, the sand particles appear to be close to 100 percent masked.

User Notes: This indicator often occurs in Mollisols but also applies to soils with umbric epipedons and dark colored ochric epipedons. For soils with dark colored epipedons more than 30 cm (12 inches) thick, use indicator A12. A depleted matrix requires value of 4 or more and chroma of 2 or less. Redox concentrations, including soft iron-manganese masses and/or pore linings, are required in soils with matrix colors of 4/1, 4/2, or 5/2. A, E, and calcic horizons may have low chromas and high values and may therefore be mistaken for a depleted matrix; however, they are excluded from the concept of depleted matrix unless the soil has common or many distinct or prominent redox concentrations occurring as soft masses or pore linings.

A12. Thick Dark Surface - LRR: P, T, U

A layer at least 15 cm (6 inches) thick with a depleted or gleyed matrix that has 60 percent or more chroma of 2 or less starting below 30 cm (12 inches) of the surface. The layer(s) above the depleted or gleyed matrix and starting at a depth \leq 15 cm (6 inches) from the soil surface must have value of 2.5 or less and chroma of 1 or less to a depth of at least 30 cm (12 inches) and value of 3 or less and chroma of 1 or less in any remaining layers above the depleted or gleyed matrix. In any sandy material above the depleted or gleyed matrix, at least 70 percent of the visible soil particles must be masked with organic material, viewed through a 10x or 15x hand lens. Observed without a hand lens, the particles appear to be close to 100 percent masked.

User Notes: This indicator applies to soils that have a black layer 30 cm (12 inches) or more thick and have value of 3 or less and chroma of 1 or less in any remaining layers directly above a depleted or gleyed matrix. This indicator is most often associated with overthickened soils in concave landscape positions. A depleted matrix requires value of 4 or more and chroma of 2 or less. Redox concentrations, including soft iron-manganese masses and/or pore linings, are required in soils with matrix colors of 4/1, 4/2, or 5/2. A, E, and calcic horizons may have low chromas and high values and may therefore be mistaken for a depleted matrix; however, they are excluded from the concept of depleted matrix unless the soil has common or many distinct or prominent redox concentrations occurring as soft masses or pore linings.

------For use in <u>Sandy texture</u> soils------

S4. Sandy Gleyed Matrix - LRR: P, T, U

Note: This is a stand-alone D Test indicator

A gleyed matrix that occupies 60 percent or more of a layer starting at a depth \leq 15 cm (6 inches) from the soil surface.

User Notes: Gley colors are not synonymous with gray colors. They are the colors on the gley color pages in the Munsell color book (X-Rite, 2009) that have hue of N, 10Y, 5GY, 10GY, 5G, 10G, 5BG, 10BG, 5B, 10B, or 5PB and value of 4 or more. For this indicator, the gleyed matrix only has to be present at a depth \leq 15 cm (6 inches) from the surface. Soils with gleyed matrices are saturated for periods of a significant duration; as a result, there is no thickness requirement for the layer.

S5. Sandy Redox - LRR: P, T, U

A layer starting at a depth \leq 15 cm (6 inches) from the soil surface that is at least 10 cm (4 inches) thick and has a matrix with 60 percent or more chroma of 2 or less and 2 percent or more distinct or prominent redox concentrations occurring as soft masses and/or pore linings.

User Notes: "Distinct" and "prominent" are defined in the Glossary. Redox concentrations include iron and manganese masses (reddish mottles) and pore linings (Vepraskas, 1994). Included within the concept of redox concentrations are iron-manganese bodies occurring as soft masses with diffuse boundaries. Common (2 to less than 20 percent) or many (20 percent or more) redox concentrations are required (USDA, NRCS, 2002). If the soil is saturated at the time of sampling, it may be necessary to let it dry to a moist condition for redox features to become visible.

This is a very common indicator of hydric soils and is often used to identify the hydric/nonhydric soil boundary in sandy soils.

S6. Stripped Matrix - LRR: P, T, U

A layer starting at a depth ≤ 15 cm (6 inches) from the soil surface in which iron-manganese oxides and/or organic matter have been stripped from the matrix and the primary base color of the soil material has been exposed. The stripped areas and translocated oxides and/or organic matter form a faintly contrasting pattern of two or more colors with diffuse boundaries. The stripped zones are 10 percent or more of the volume and are rounded. User Notes: This indicator includes the indicator previously named "polychromatic matrix" as well as the term "streaking." Common or many areas of stripped (unmasked) soil materials are required. The stripped areas are typically 1 to 3 cm (0.5 to 1 inch) in size but may be larger or smaller. Commonly, the stripped areas have value of 5 or more and chroma of 2 or less, and the unstripped areas have chroma of 3 and/or 4. The matrix (predominant color) may not have the material with chroma of 3 and/or 4. The mobilization and translocation of oxides and/or organic matter is the important process and should result in a splotchy pattern masked and unmasked soil areas. This may

S7. Dark Surface - LRR: P, T, U

A layer 10 cm (4 inches) thick, starting at a depth less than or equal to the upper 15 cm (6 inches) of the soil surface, with a matrix value of 3 or less and chroma of 1 or less. At least 70 percent of the visible soil particles must be masked with organic material, viewed through a 10x or 15x hand lens. Observed without a hand lens, the particles appear to be close to 100 percent masked. The matrix color of the layer directly below the dark layer must have the same colors as those described above or any color that has chroma of 2 or less.

be a difficult pattern to recognize and is more evident when a horizontal slice is observed.

User Notes: An undisturbed sample must be observed. Many wet soils have a ratio of about 50 percent soil particles that are masked with organic matter and about 50 percent unmasked soil particles, giving the soils a salt-and-pepper appearance. Where the coverage is less than 70 percent, a Dark Surface indicator does not occur.

S8. Polyvalue Below Surface - LRR: T, U

A layer with value of 3 or less and chroma of 1 or less starting at a depth \leq 15 cm (6 inches) from the soil surface. At least 70 percent of the visible soil particles must be masked with organic material, viewed through a 10x or 15x hand lens. Observed without a hand lens, the particles appear to be close to 100 percent masked. Directly below this layer, 5 percent or more of the soil volume has value of 3 or less and chroma of 1 or less, and the remainder of the soil volume has value of 4 or more and chroma of 1 or less to a depth of 30 cm (12 inches) or to the spodic horizon, whichever is less.

User Notes: This indicator applies to soils with a very dark gray or black surface or near-surface layer that is less than 10 cm (4 inches) thick and is underlain by a layer in which organic matter has been differentially distributed within the soils by water movement. The mobilization and translocation of organic matter result in splotchy coated and uncoated soil.

S9. Thin Dark Surface - LRR: T, U

A layer 5 cm (2 inches) or more thick, starting at a depth \leq 15 cm (6 inches) from the soil surface, with value of 3 or less and chroma of 1 or less. At least 70 percent of the visible soil particles must be masked with organic material, viewed through a 10x or 15x hand lens. Observed without a hand lens, the particles appear to be close to 100 percent masked. This layer is underlain by a layer or layers with value of 4 or less and chroma of 1 or less to a depth of 30 cm (12 inches) or to the spodic horizon, whichever is less.

User Notes: This indicator applies to soils with a very dark gray or black near-surface layer that is at least 5 cm (2 inches) thick and is underlain by a layer in which organic matter has been carried downward by flowing water. The mobilization and translocation of organic matter result in an even distribution of organic matter in the eluvial (E) horizon. The chroma of 1 or less is critical because it limits application of this indicator to only those soils that are depleted of iron. This indicator commonly occurs in hydric Spodosols, but a spodic horizon is not required.

S12. Barrier Islands 1 cm Muck - MLRA: 153B

In the swale portion of dune-and-swale complexes of barrier islands, a layer of muck 1 cm (0.5 inch) or more thick with value of 3 or less and chroma of 2 or less and starting at a depth ≤ 15 cm (6 inches) from the soil surface.

User notes: This indicator is similar to A9 but allows chroma of greater than 1, but not greater than 2. The indicator is limited to dune-and-swale complexes on barrier islands.

-----For use in <u>Fine texture</u> soils-----

F2. Loamy Gleyed Matrix - LRR: P, T, U

Note: This is a stand-alone D Test indicator

A gleyed matrix that occupies 60 percent or more of a layer starting at a depth \leq 30 cm (12 inches) from the soil surface.

User Notes: Gley colors are not synonymous with gray colors. They are the colors on the gley color pages of the Munsell color book (X-Rite, 2009). They have hue of N, 10Y, 5GY, 10GY, 5G, 10G, 5BG, 10BG, 5B, 10B, or 5PB and value of 4 or more. The gleyed matrix only has to be present at a depth \leq 30 cm (12 inches) from the surface. Soils with gleyed matrices are saturated for periods of a significant duration; as a result, there is no thickness requirement for the layer.

F3. Depleted Matrix - LRR: P, T, U

A layer that has a depleted matrix with 60 percent or more chroma of 2 or less and that has a minimum thickness of either:

- a. 5 cm (2 inches) if the 5 cm starts at a depth \leq 10 cm (4 inches) from the soil surface, or
- b. 15 cm (6 inches), starting at a depth \leq 25 cm (10 inches) from the soil surface.

User Notes: A depleted matrix requires a value of 4 or more and chroma of 2 or less. Redox concentrations, including soft iron-manganese masses and/or pore linings, are required in soils

with matrix colors of 4/1, 4/2, or 5/2. A, E, and calcic horizons may have low chromas and high values and may therefore be mistaken for a depleted matrix; however, they are excluded from the concept of depleted matrix unless the soil has common or many distinct or prominent redox concentrations occurring as soft masses or pore linings. The low-chroma matrix must be the result of wetness and not a weathering or parent material feature.

F6. Redox Dark Surface - LRR: P, T, U

A layer that is at least 10 cm (4 inches) thick, starting at a depth \leq 20 cm (8 inches) from the mineral soil surface, and has:

- a. Matrix value of 3 or less and chroma of 1 or less and 2 percent or more distinct or prominent redox concentrations occurring as soft masses or pore linings, or
- b. Matrix value of 3 or less and chroma of 2 or less and 5 percent or more distinct or prominent redox concentrations occurring as soft masses or pore linings.

User Notes: This is a very common indicator used to delineate wetland soils that have a dark surface layer. Redox concentrations in mineral soils with a high content of organic matter and a dark surface layer are commonly small and difficult to see. The organic matter masks some or all of the concentrations that may be present. Careful examination is required to see what are commonly brownish redox concentrations in the darkened materials. If the soil is saturated at the time of sampling, it may be necessary to let it dry at least to a moist condition for redox features to become visible. Soils that are wet because of ponding or have a shallow, perched layer of saturation may have any color below the dark surface. It is recommended that delineators evaluate the hydrologic source and examine and describe the layer below the dark colored surface layer when applying this indicator.

F7. Depleted Dark Surface - LRR: P, T, U

Redox depletions with value of 5 or more and chroma of 2 or less in a layer that is at least 10 cm (4 inches) thick, starting at a depth \leq 20 cm (8 inches) from the mineral soil surface, and has:

- a. Matrix value of 3 or less and chroma of 1 or less and 10 percent or more redox depletions, or
- b. Matrix value of 3 or less and chroma of 2 or less and 20 percent or more redox depletions.

User Notes: Care should be taken not to mistake mixing of an E or calcic horizon into the surface layer for depletions. The "pieces" of E and calcic horizons are not redox depletions. Knowledge of local conditions is required in areas where E and/or calcic horizons may be present. In soils that are wet because of subsurface saturation, the layer directly below the dark surface layer should have a depleted or gleyed matrix. Redox depletions should have associated redox concentrations that occur as Fe pore linings or masses within the depletion(s) or surrounding the depletion(s).

F8. Redox Depressions - LRR: P, T, U

In closed depressions subject to ponding, 5 percent or more distinct or prominent redox concentrations occurring as soft masses or pore linings in a layer that is 5 cm (2 inches) or more thick and starts at a depth \leq 10 cm (4 inches) from the soil surface.

User Notes: This indicator occurs on depressional landforms, such as vernal pools, playa lakes, rainwater basins, "Grady" ponds, and potholes. It does not occur in microdepressions (approximately 1 m) on convex or plane landscapes.

F10. Marl - LRR: U

A layer of marl with value of 5 or more and chroma 2 or less starting at a depth \leq 10 cm (4 inches) from the soil surface.

User Notes: Marl is a limnic material deposited in water by precipitation of CaCO3 by algae as defined in *Soil Taxonomy* (Soil Survey Staff, 1999). It has a Munsell value of 5 or more and reacts with dilute HCl to evolve CO2. Marl is not the carbonatic substrate material associated with limestone bedrock. Some soils have materials with all of the properties of marl, except for the required Munsell value. These soils are hydric if the required value is present at a depth \leq 10 cm (4 inches) from the soil surface. Normally, this indicator occurs at the soil surface.

F12. Iron/Manganese Masses - LRR: P, T

On flood plains, a layer 10 cm (4 inches) or more thick with 40 percent or more chroma of 2 or less and 2 percent or more distinct or prominent redox concentrations occurring as soft iron-manganese masses with diffuse boundaries. The layer starts at a depth \leq 20 cm (8 inches) from the soil surface. Iron-manganese masses have value and chroma of 3 or less. Most commonly, they are black. The thickness requirement is waived if the layer is the mineral surface layer.

User Notes: These iron-manganese masses generally are small (2 to 5 mm in size) and have value and chroma of 3 or less. They can be dominated by manganese and therefore have a color approaching black. The low matrix chroma must be the result of wetness and not be a weathering or parent material feature. Iron-manganese masses should not be confused with the larger and redder iron nodules associated with plinthite or with concretions that have sharp boundaries. This indicator occurs on flood plains along rivers, such as the Apalachicola, Congaree, Mobile, Savannah, and Tennessee Rivers.

F13. Umbric Surface - LRR: P, T, U

In depressions and other concave landforms, a layer 25 cm (10 inches) or more thick, starting at a depth \leq 15 cm (6 inches) from the soil surface, in which the upper 15 cm (6 inches) has value of 3 or less and chroma of 1 or less and in which the lower 10 cm (4 inches) has the same colors as those described above or any other color that has chroma of 2 or less. User Notes: The thickness requirements may be slightly less than those for an umbric epipedon. Microlows (approximately 1 m) are not considered to be concave landforms. Umbric surfaces in the higher landscape positions, such as side slopes dominated by Humic Dystrudepts, are excluded.

F22. Very Shallow Dark Surface - MLRA: 138, 152A, 154

In depressions and flood plains subject to frequent ponding and/or flooding, one of the following must be observed:

- a. If bedrock occurs between 15 cm (6 inches) and 25 cm (10 inches) of the soil surface, a layer at least 15 cm (6 inches) thick starting at a depth \leq 10 cm (4 inches) from the soil surface with value 2.5 or less and chroma 1 or less, and the remaining soil to bedrock must have the same colors as above or any other color that has chroma 2 or less. Or,
- b. If bedrock occurs at a depth \leq 15 cm (6 inches) from the soil surface, more than half of the soil thickness must have value 2.5 or less and chroma 1 or less, and the remaining soil to bedrock must have the same colors as above or any other color that has a chroma 2 or less.

NRCS Hydric Soil Field Indicators Deepest Starting Depth Summary Table

Depth (in)	Indicator			
0	A2			
< 3	F22(b)			
4	F3(a), F8, F10, F22(a)			
6	A3, A5, A6, A7, A8, A9, A11, A12, S4, S5, S6, S7, S8, S9, S12, F13			
8	F6, F7, F12			
10	F3(b)			
12	A4, F2			
16	A1			

Hydric Soil Field Indicators Simplified Checklist:

Hydric Soil Field Indicators Simplified Checklist is adapted from Field Indicators of Hydric Soils in the United States, Version 8.1 (USDA NRCS, 2017) using Florida-specific indicators per Rule 62-340.300(2)(a)1., (b)1., (c)3., and (d), F.A.C. The checklist is composed of Yes/No questions for each indicator. If any question in an indicator is answered No then the indicator is not met. If <u>all</u> of the questions for an indicator are answered Yes then the indicator is met.

Data Form Guide Notes:

Mineral soil texture refers to either sandy, fine, or mucky mineral textures.

Adjacent layers within a soil profile description may be combined to meet a hydric soil field indicator's layer thickness requirements provided the adjacent layers share the required properties referred to in the indicator (E.g., 2 inches of sandy mucky mineral soil and 3 inches of sand with \geq 70% organic coating may be combined to meet S7 provided both layers have matrix values of 3 or less and chromas of 1 or less.)

------ soils-----

A1. Histosol

Note: This is a stand-alone D Test indicator

- ✓ Is there a layer(s) of organic soil material (peat, mucky peat, and/or muck soil texture)
- ✓ Does the layer(s) satisfy either **Option A or B**
 - **A.**Layer(s) is 16 inches or more thick AND
 - Starts \leq 16 inches from the ground surface (ground surface begins at the peat, mucky peat, muck, or mineral surface)
 - **B.** Organic soil material layer(s) constitutes 2/3 or more of the total thickness of the soil from the ground surface to a layer dense or cemented enough to inhibit root growth (e.g. bedrock, sandstone)

AND

Total combined thickness of any mineral soil texture layer(s) between the ground surface and the dense/cemented layer is 4 inches or less

- ✓ Above the starting depth of this indicator, is either **Option A**, **B**, **or C** satisfied:
 - A. There are no mineral soil layers above this indicator
 - B. All mineral soil above this indicator has a dominant chroma of 2 or less
 - **C.** There are less than 6 inches of mineral soil material with a dominant chroma of more than 2 above this indicator
- See Appendix B for complete requirements to classify as a Histosol

A2. <u>Histic Epipedon</u>

Note: This is a stand-alone D Test indicator

- ✓ Is there a layer(s) of organic soil material (peat, mucky peat, and/or muck soil texture)
- ✓ Did the layer(s) form near the ground surface (ground surface begins at the peat, mucky peat, muck, or mineral surface)

- ✓ Is the layer(s) 8 to 16 inches thick
- ✓ Is the layer(s) underlain by mineral soil texture with chroma of 2 or less
- ✓ Above the starting depth of this indicator, is either **Option A**, **B**, **or C** satisfied:
 - A. There are no mineral soil layers above this indicator
 - **B.** All mineral soil above this indicator has a dominant chroma of 2 or less
 - **C.** There are less than 6 inches of mineral soil material with a dominant chroma of more than 2 above this indicator
- ❖ See Appendix B for complete requirements to classify as a histic epipedon

A3. Black Histic

Note: This is a stand-alone D Test indicator

- ✓ Is there a layer(s) of organic soil material (peat, mucky peat, and/or muck soil texture)
- ✓ Does the layer(s) have matrix hue of 10YR or yellower, value of 3 or less, and chroma of 1 or less
- ✓ Is the layer(s) 8 inches or more thick
- ✓ Does the layer(s) start \leq 6 inches from the ground surface (ground surface begins at the peat, mucky peat, muck, or mineral surface)
- ✓ Is the layer(s) underlain by mineral soil texture with chroma of 2 or less

A4. Hydrogen Sulfide

Note: This is a stand-alone D Test indicator

- ✓ Is there a hydrogen sulfide odor (rotten egg smell)
- ✓ Does the hydrogen sulfide odor start \leq 12 inches from the soil surface
- ✓ Above the starting depth of this indicator, is either **Option A, B, or C** satisfied:
 - A. There are no mineral soil layers above this indicator
 - **B.** All mineral soil above this indicator has a dominant chroma of 2 or less
 - **C.** There are less than 6 inches of mineral soil material with a dominant chroma of more than 2 above this indicator

A5. Stratified Layers

Note: This is a stand-alone D Test indicator (as sediment deposition)

- ✓ Are there several stratified layers due to the alternating deposition of organic matter and mineral soil material deposited by flowing water
- ✓ Do one or more of the stratified layers satisfy either **Option A, B, and/or C**
 - **A.**Layer(s) is composed of organic soil material (peat, mucky peat, and/or muck soil texture)
 - **B.** Layer(s) is composed of mucky mineral soil texture
 - **C.**Layer(s) is composed of sandy or fine soil texture AND

Has value of 3 or less and chroma of 1 or less AND

If layer(s) texture is sandy at least 70% of the visible sand particles are masked with organic material when viewed through a 10x or 15x hand lens

- ✓ Other than the layer(s) meeting Option A, B, and/or C, do all of the remaining stratified layers have chroma of 2 or less
- ✓ Do the stratified layers start \leq 6 inches from the soil surface

A6. Organic Bodies

- ✓ Is there a layer(s) with organic bodies composed of muck or mucky mineral soil texture
- ✓ Are there 2% or more organic bodies within the layer(s)
- ✓ Does the layer(s) start \leq 6 inches from the soil surface

A7. 5 cm Mucky Mineral

Note: This is a stand-alone D Test indicator

- ✓ Is there a layer(s) of mucky mineral soil texture
- ✓ Is the layer(s) 2 inches or more thick
- ✓ Does the layer(s) start \leq 6 inches from the soil surface

A8. Muck Presence

Note: This is a stand-alone D Test indicator

- ✓ Is the soil profile located within Land Resource Region U
- ✓ Is there a layer(s) of muck soil texture
- ✓ Does the layer(s) have value of 3 or less and chroma of 1 or less
- ✓ Does the layer(s) start \leq 6 inches from the soil surface

A9. 1 cm Muck

Note: This is a stand-alone D Test indicator

- ✓ Is the soil profile located within Land Resource Region P or T
- ✓ Is there a layer(s) of muck soil texture
- ✓ Does the layer(s) have value of 3 or less and chroma of 1 or less
- ✓ Is the layer(s) 0.5 inch or more thick
- ✓ Does the layer(s) start \leq 6 inches from the soil surface

A11. Depleted Below Dark Surface

- ✓ Is there a dark layer(s) that satisfies either Option A and/or B
 - **A.**Layer(s) is composed of muck, fine mucky mineral, and/or fine soil texture AND

Has value of 3 or less and chroma of 2 or less

B. Layer(s) is composed of sandy and/or sandy mucky mineral soil texture AND

Has value of 3 or less and chroma of 1 or less AND

Has at least 70% of the visible sand particles masked with organic material when viewed through a 10x or 15x hand lens

- ✓ Does the dark layer(s) start \leq 6 inches from the soil surface
- ✓ Does the layer(s) immediately below the dark layer(s) satisfy either **Option A** and/or B
 - **A.**The layer(s) has a gleyed matrix (value of 4 or more on the Gley 1 or Gley 2 page in the Munsell Soil Color Book, 2009)

- **B.** The layer(s) has a depleted matrix (value of 4 or more and chroma of 2 or less, along with 2% or more distinct or prominent redox concentrations occurring as soft masses and/or pore linings, or a reduced matrix)
- ✓ Does the underlying layer(s) with the gleyed or depleted matrix have 60% or more chroma of 2 or less
- ✓ Does the underlying layer(s) satisfy either **Option A or B**
 - **A.**Layer(s) is 6 inches or more thick
 - **B.** Layer(s) is 2 inches or more thick AND

Is composed of fragmental soil material

✓ Does the underlying layer(s) with the gleyed or depleted matrix start ≤ 12 inches from the soil surface

A12. Thick Dark Surface

- ✓ Is there a dark layer(s) that has value of 2.5 or less and chroma of 1 or less
- ✓ Does the dark layer(s) satisfy either **Option A and/or B**
 - A.Layer(s) is composed of muck, fine mucky mineral, and/or fine soil texture
 - **B.** Layer(s) is composed of sandy and/or sandy mucky mineral soil texture AND

Has at least 70% of the visible sand particles masked with organic material when viewed through a 10x or 15x hand lens

- ✓ Does the dark layer(s) start ≤ 6 inches from the soil surface and extend to a depth of at least 12 inches
- ✓ Is there a layer(s) below the dark layer(s) that satisfies either **Option A and/or B**
 - **A.** The layer(s) has a gleyed matrix (value of 4 or more on the Gley 1 or Gley 2 page in the Munsell Soil Color Book, 2009)
 - **B.** The layer(s) has a depleted matrix (value of 4 or more and chroma of 2 or less, along with 2% or more distinct or prominent redox concentrations occurring as soft masses and/or pore linings, or a reduced matrix)
- ✓ Does the lower layer(s) with the gleyed or depleted matrix have 60% or more chroma of 2 or less
- ✓ Is the lower layer(s) with the gleyed or depleted matrix 6 inches or more thick
- ✓ Do all remaining layers between the aforementioned dark layer(s) and the layer(s) with the gleyed or depleted matrix have value of 3 or less and chroma of 1 or less

------- soils-----For use in <u>Sandy texture</u> soils-----

S4. Sandy Gleyed Matrix

Note: This is a stand-alone D Test indicator

- ✓ Is there a layer(s) of sandy soil texture in which 60% or more of the layer is a gleyed matrix (value of 4 or more on the Gley 1 or Gley 2 page in the Munsell Soil Color Book, 2009)
- ✓ Does the layer(s) start \leq 6 inches from the soil surface

S5. Sandy Redox

- ✓ Is there a layer(s) of sandy and/or sandy mucky mineral soil texture with 2% or more distinct or prominent redox concentrations occurring as soft masses and/or pore linings
- ✓ Does the matrix of the layer(s) have 60% or more chroma of 2 or less
- ✓ Is the layer(s) 4 inches or more thick
- ✓ Does the layer(s) start \leq 6 inches from the soil surface

S6. Stripped Matrix

- ✓ Is there a layer(s) of sandy and/or sandy mucky mineral soil texture with two or more **faintly¹ contrasting** colors (Contrast is due to organic matter and/or iron-manganese oxides having been stripped away from the matrix and the primary base color of the soil material has been exposed)
- ✓ Are there rounded, diffuse² boundaries between the faintly contrasting colors
- ✓ Do the stripped (lighter colored) areas of the faintly contrasting colors compose 10% or more of the layer(s)'s volume
- ✓ Does the layer(s) start \leq 6 inches from the soil surface
- ¹ See Table 1 (p 40) to determine if contrast is faint
- ² See Figure 1 (p 40) to determine if boundaries are diffuse

S7. Dark Surface

- ✓ Is there a dark layer(s) of sandy, sandy mucky mineral, and/or muck soil texture with matrix value of 3 or less and chroma of 1 or less
- ✓ Does the dark layer(s)'s matrix have at least 70% of the visible sand particles masked with organic material when viewed through a 10x or 15x hand lens
- ✓ Does the dark layer(s) satisfy either **Option A or B**
 - **A.** The dark layer(s) is more than 4 inches thick
 - **B.** The dark layer(s) is exactly 4 inches thick AND

The layer directly below has chroma of 2 or less

✓ Does the dark layer(s) start \leq 6 inches from the soil surface

S8. Polyvalue Below Surface

- ✓ Is the soil profile located within Land Resource Region T or U
- ✓ Is there a dark layer(s) of sandy, sandy mucky mineral, and/or muck soil texture with value of 3 or less and chroma of 1 or less

- ✓ Does the dark layer(s) have at least 70% of the visible sand particles masked with organic material when viewed through a 10x or 15x hand lens
- ✓ Does the dark layer(s) start \leq 6 inches from the soil surface
- ✓ Does the soil volume directly below this dark layer(s) to a depth of 12 inches from the soil surface or to the spodic horizon, whichever is less, meet both

Criteria 1 and 2

- **1.** 5% or more of the soil volume has value of 3 or less and chroma of 1 or less AND
- 2. The remainder of the soil volume has value of 4 or more and chroma of 1 or less

S9. Thin Dark Surface

- ✓ Is the soil profile located within Land Resource Region T or U
- ✓ Is there a dark layer(s) of sandy, sandy mucky mineral, and/or muck soil texture with value of 3 or less and chroma of 1 or less
- ✓ Does the dark layer(s) have at least 70% of the visible sand particles masked with organic material when viewed through a 10x or 15x hand lens
- ✓ Is the dark layer(s) 2 inches or more thick
- ✓ Does the dark layer(s) start \leq 6 inches from the soil surface
- ✓ Directly below this dark layer(s) is there a layer(s) with value of 4 or less and chroma of 1 or less
- ✓ Does the underlying layer(s) extend to a depth of 12 inches from the soil surface or to the spodic horizon, whichever is less

S12. Barrier Islands 1 cm Muck

- ✓ Is the soil profile located within the swale portion of dune-and-swale complexes of barrier islands in Major Land Resource Area 153B (See p 50)
- ✓ Is there a layer(s) of muck soil texture
- ✓ Does the layer(s) have value of 3 or less and chroma of 2 or less
- ✓ Is the layer(s) 0.5 inch or more thick
- ✓ Does the layer(s) start \leq 6 inches from the soil surface

------ soils-----

F2. Loamy Gleyed Matrix

Note: This is a stand-alone D Test indicator

- ✓ Is there a layer(s) of fine soil texture in which 60% or more of the layer is a gleyed matrix (value of 4 or more on the Gley 1 or Gley 2 page in the Munsell Soil Color Book, 2009)
- ✓ Does the layer(s) start \leq 12 inches from the soil surface
- ✓ Above the starting depth of this indicator, is either **Option A**, **B**, **or C** satisfied:
 - A. There are no mineral soil layers above this indicator
 - **B.** All mineral soil above this indicator has a dominant chroma of 2 or less
 - **C.** There are less than 6 inches of mineral soil material with a dominant chroma of more than 2 above this indicator

F3. Depleted Matrix

- ✓ Is there a layer(s) of fine soil texture with a depleted matrix (value of 4 or more and chroma of 2 or less, along with 2% or more distinct or prominent redox concentrations occurring as soft masses and/or pore linings, or a reduced matrix)
- ✓ Does the layer(s)'s matrix have 60% or more chroma of 2 or less
- ✓ Does the layer(s) satisfy either **Option A or B**
 - **A.**Layer(s) is 2 inches or more thick AND

Starts \leq 4 inches from the soil surface

B. Layer(s) is 6 inches or more thick AND

Starts ≤ 10 inches from the soil surface

- ✓ Above the starting depth of this indicator, is either **Option A, B, or C** satisfied:
 - A. There are no mineral soil layers above this indicator
 - **B.** All mineral soil above this indicator has a dominant chroma of 2 or less
 - **C.** There are less than 6 inches of mineral soil material with a dominant chroma of more than 2 above this indicator

F6. Redox Dark Surface

- ✓ Is there a layer(s) of fine and/or fine mucky mineral soil texture with distinct or prominent redox concentrations occurring as soft masses and/or pore linings
- ✓ Does the layer(s) with redox concentrations satisfy either **Option A and/or B**
 - **A.**Layer(s)'s matrix has value of 3 or less and chroma of 1 or less AND

Has 2% or more redox concentrations

B. Layer(s)'s matrix has value of 3 or less and chroma of 2 or less AND

Has 5% or more redox concentrations

- \checkmark Is the layer(s) 4 inches or more thick
- ✓ Does the layer(s) start \leq 8 inches from the soil surface

- ✓ Above the starting depth of this indicator, is either **Option A**, **B**, **or C** satisfied:
 - A. There are no mineral soil layers above this indicator
 - **B.** All mineral soil above this indicator has a dominant chroma of 2 or less
 - **C.** There are less than 6 inches of mineral soil material with a dominant chroma of more than 2 above this indicator

F7. Depleted Dark Surface

- ✓ Is there a layer(s) of fine and/or fine mucky mineral soil texture with redox depletions (lighter areas with associated redox concentrations)
- ✓ Do the redox depletions have value of 5 or more and chroma of 2 or less
- ✓ Does the layer(s) with redox depletions satisfy either **Option A and/or B**
 - **A.**Layer(s)'s matrix has value of 3 or less and chroma of 1 or less AND

Has 10% or more distinct or prominent redox depletions

B. Layer(s)'s matrix has value of 3 or less and chroma of 2 or less AND

Has 20% or more distinct or prominent redox depletions

- ✓ Is the layer(s) 4 inches or more thick
- ✓ Does the layer(s) start \leq 8 inches from the soil surface
- ✓ Above the starting depth of this indicator, is either **Option A**, **B**, **or C** satisfied:
 - A. There are no mineral soil layers above this indicator
 - **B.** All mineral soil above this indicator has a dominant chroma of 2 or less
 - **C.** There are less than 6 inches of mineral soil material with a dominant chroma of more than 2 above this indicator

F8. Redox Depressions

- ✓ Is the soil profile located within a closed depression subject to ponding
- ✓ Is there a layer(s) of fine and/or fine mucky mineral soil texture with 5% or more distinct or prominent redox concentrations occurring as soft masses and/or pore linings
- ✓ Is the layer(s) 2 inches or more thick
- ✓ Does the layer(s) start \leq 4 inches from the soil surface

F10. <u>Marl</u>

- ✓ Is the soil profile located within Land Resource Region U
- ✓ Is there a layer(s) of marl material
- \checkmark Does the layer(s) have value of 5 or more and chroma of 2 or less
- ✓ Does the layer(s) start \leq 4 inches from the soil surface

F12. Iron/Manganese Masses

- ✓ Is the soil profile located within Land Resource Region P or T
- ✓ Is the soil profile located within a flood plain

- ✓ Is there a layer(s) of fine and/or fine mucky mineral soil texture with 2% or more distinct or prominent redox concentrations occurring as soft masses and/or pore linings
- ✓ Do the redox concentrations occur as soft iron-manganese masses
- ✓ Do the iron-manganese masses have value and chroma of 3 or less
- \checkmark Do the iron-manganese masses have diffuse boundaries³
- ✓ Does 40% or more of the layer(s) have chroma of 2 or less
- ✓ Does the layer(s) with iron-manganese masses satisfy either **Option A or B**
 - **A.**Layer(s) starts at the soil surface
 - **B.** Layer(s) is 4 inches or more thick AND

Starts ≤ 8 inches from the soil surface

³ See Figure 1 (p 40) to determine if boundaries are diffuse

F13. <u>Umbric Surface</u>

- ✓ Is the soil profile located within a depression or other concave landform
- ✓ Is there a layer(s) of fine, fine mucky mineral, and/or muck soil texture
- ✓ Is the layer(s) 10 inches or more thick
- ✓ Does the layer(s) satisfy both Criteria 1 and 2
 - **1.** The upper 6 inches of the layer(s) has value of 3 or less and chroma of 1 or less AND
 - 2. The lower 4 inches of the layer(s) has chroma of 2 or less
- ✓ Does the layer(s) start \leq 6 inches from the soil surface

F22. Very Shallow Dark Surface

- ✓ Is the soil profile located within Major Land Resource Area 138, 152A, or 154 (See p 50)
- ✓ Is the soil profile located within a depression or flood plain subject to frequent ponding and/or flooding
- ✓ Is there a dark layer(s) of fine, fine mucky mineral, and/or muck soil texture with value of 2.5 or less and chroma of 1 or less
- ✓ Does bedrock occur \leq 10 inches from the soil surface
- ✓ Does the soil profile satisfy either **Option A or B**
 - **A.**The bedrock occurs between 6 and 10 inches from the soil surface AND

The dark layer(s) is 6 inches or more thick AND

Starts ≤ 4 inches from the soil surface

B. The bedrock occurs \leq 6 inches from the soil surface AND

The dark layer(s) constitutes more than half of the soil thickness

✓ Does all remaining soil between the dark layer(s) and the bedrock have chroma of 2 or less

Glossary from NRCS <u>Field Indicators of Hydric Soils in the United States</u> Version 8.1, 2017

As defined in this Glossary, terms marked with an asterisk (*) have definitions that are slightly different from the definitions in the referenced materials. The definitions in the Glossary are intended to assist users of this document and are not intended to add to or replace definitions in the referenced materials.

Data Form Guide Note: Definitions expressed in Chapter 62-340, F.A.C. supersede all other definitions contained within this guide when applying the rule.

A horizon. A mineral soil horizon that formed at the surface or below an O horizon where organic material is accumulating. See *Soil Taxonomy* (Soil Survey Staff, 1999) for a complete definition.

Accreting areas. Landscape positions in which soil material accumulates through deposition from higher elevations or upstream positions more rapidly than the rate at which soil material is being lost through erosion.

Anaerobic. A condition in which molecular oxygen is virtually absent from the soil.

Anaerobiosis. Microbiological activity under anaerobic conditions.

Aquic conditions. Conditions in the soil represented by depth of saturation, occurrence of reduction, and redoximorphic features. See *Soil Taxonomy* (Soil Survey Staff, 1999) for a complete definition.

*Artificial drainage. The use of human efforts and devices to remove free water from the soil surface or from the soil profile. The hydrology may also be modified by levees and dams, which keep water from entering a site.

CaCO3 equivalent. The acid neutralizing capacity of a soil expressed as a weight percentage of CaCO3 (molecular weight of CaCO3 equals 100).

Calcic horizon. An illuvial horizon in which carbonates have accumulated to a significant extent. See *Soil Taxonomy* (Soil Survey Staff, 1999) for a complete definition.

Calcium carbonate. Calcium carbonate has the chemical formula CaCO3. It effervesces when treated with cold hydrochloric acid.

Closed depressions. Low-lying areas that are surrounded by higher ground and have no natural outlet for surface drainage.

COE. U.S. Army Corps of Engineers.

Common. When referring to redox concentrations, redox depletions, or both, "common" represents 2 to 20 percent of the observed surface.

Concave landscapes. Landscapes in which the surface curves downward.

*Depleted matrix. For loamy and clayey material (and sandy material in areas of indicators A11 and A12), a depleted matrix refers to the volume of a soil horizon or subhorizon in which the processes of reduction and translocation have removed or transformed iron, creating colors of low chroma and high value. A, E, and calcic horizons may have low chromas and high values and may therefore be mistaken for a depleted matrix; however, they are excluded from the concept of depleted matrix unless the soil has common or many distinct or prominent

redox concentrations occurring as soft masses or pore linings. In some areas the depleted matrix may change color upon exposure to air (see Reduced matrix); this phenomenon is included in the concept of depleted matrix. The following combinations of value and chroma identify a depleted matrix:

- 1. Matrix value of 5 or more and chroma of 1 or less with or without redox concentrations occurring as soft masses and/or pore linings; or
- 2. Matrix value of 6 or more and chroma of 2 or less with or without redox concentrations occurring as soft masses and/or pore linings; or
- 3. Matrix value of 4 or 5 and chroma of 2 and 2 percent or more distinct or prominent redox concentrations occurring as soft masses and/or pore linings; or
- 4. Matrix value of 4 and chroma of 1 and 2 percent or more distinct or prominent redox concentrations occurring as soft masses and/or pore linings.

Diffuse boundary. (Figure 1 *p.40*) Used to describe redoximorphic features that grade gradually from one color to another. The color grade is commonly more than 2 mm wide. "**Clear**" is used to describe boundary color gradations intermediate between sharp and diffuse.

Distinct.¹ (Table 1 p.40) Readily seen but contrasting only moderately with the color to which compared. The contrast is distinct if:

- 1. Delta hue² = 0, then a) Delta value ≤2 and delta chroma >1 to <4, or b) Delta value >2 to <4 and delta chroma <4.
- 2. Delta hue = 1, then a) Delta value ≤ 1 and delta chroma > 1 to < 3, or b) Delta value > 1 to < 3 and delta chroma < 3.
- 3. Delta hue = 2, then a) Delta value = 0 and delta chroma >0 to <2, or b) Delta value >0 to <2 and delta chroma <2.

¹Regardless of the magnitude of hue difference, where both colors have value ≤ 3 and chroma ≤ 2 , the contrast is faint.

²Data Form Guide Note: A delta hue of 1 is equal to 2.5 units (Figure 2 *p.40*), as defined in the *Soil Survey Manual* (Soil Survey Staff, 1993)

E horizon. A mineral horizon in which the dominant process is loss of silicate clay, iron, and/or aluminum, leaving a concentration of sand and silt particles. See *Soil Taxonomy* (Soil Survey Staff, 1999) for a complete definition.

EPA. U.S. Environmental Protection Agency.

Epipedon. A horizon that has developed at the soil surface. See *Soil Taxonomy* (Soil Survey Staff, 1999) for a complete definition.

Faint. (Table 1 *p.40*) Evident only on close examination. The contrast is faint if:

- 1. Delta hue = 0, then delta value ≤ 2 and delta chroma ≤ 1 , or
- 2. Delta hue = 1, then delta value ≤ 1 and delta chroma ≤ 1 , or
- 3. Delta hue = 2, then delta value = 0 and delta chroma = 0, or Any delta hue if both colors have value ≤ 3 and chroma ≤ 2 .

Fe-Mn concretions. Firm to extremely firm, irregularly shaped bodies with sharp to diffuse boundaries. When broken in half, concretions have concentric layers. See Vepraskas (1994) for a complete discussion.

- **Fe-Mn nodules.** Firm to extremely firm, irregularly shaped bodies with sharp to diffuse boundaries. When broken in half, nodules do not have visibly organized internal structure. See Vepraskas (1994) for a complete discussion.
- **Few.** When referring to redox concentrations, redox depletions, or both, "few" represents less than 2 percent of the observed surface.

Fibric. See Peat.

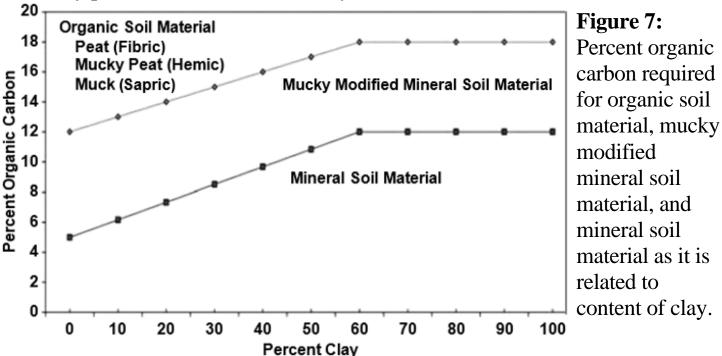
- **Flood plain.** The nearly level plain that borders a stream and is subject to inundation under flood-stage conditions unless protected artificially. It is usually a constructional landform built of sediment deposited during overflow and lateral migration of the stream.
- **Fragmental soil material.** Soil material that consists of 90 percent or more rock fragments. Less than 10 percent of the soil consists of particles 2 mm or smaller.
- **Frequently flooded or ponded.** A frequency class in which flooding or ponding is likely to occur often under usual weather conditions (a chance of more than 50 percent in any year, or more than 50 times in 100 years).
- FWS. U.S. Department of the Interior, Fish and Wildlife Service.
- *g. A horizon suffix indicating that the horizon is gray because of wetness but not necessarily that it is gleyed. All gleyed matrices (defined below) should have the suffix "g"; however, not all horizons with the "g" suffix are gleyed. For example, a horizon with the color 10YR 6/2 that is at least seasonally wet, with or without other redoximorphic features, should have the "g" suffix.
- **Glauconitic.** Refers to a mineral aggregate that contains a micaceous mineral resulting in a characteristic green color, e.g., glauconitic shale or clay.
- *Gleyed matrix. Soils with a gleyed matrix have the following combinations of hue, value, and chroma (the soils are not glauconitic):
 - 1. 10Y, 5GY, 10GY, 10G, 5BG, 10BG, 5B, 10B, or 5PB with value of 4 or more and chroma of 1; or
 - 2. 5G with value of 4 or more and chroma of 1 or 2; or
 - 3. N with value of 4 or more

In some places the gleyed matrix may change color upon exposure to air. (See Reduced matrix). This phenomenon is included in the concept of gleyed matrix.

- *Hemic. See Mucky peat.
- **Histels.** Organic soils that overlie permafrost and show evidence of cryoturbation. See *Soil Taxonomy* (Soil Survey Staff, 1999) for a complete definition.
- **Histic epipedon**. A thick (20- to 60-cm, or 8- to 24- inch) organic soil horizon that is saturated with water at some period of the year (unless the soil is artificially drained) and that is at or near the surface of a mineral soil.
- **Histosols.** Organic soils that have organic soil materials in more than half of the upper 80 cm (32 inches) or that have organic materials of any thickness if they overlie rock or fragmental materials that have interstices filled with organic soil materials. See *Soil Taxonomy* (Soil Survey Staff, 1999) for a complete definition.

- **Horizon.** A layer, approximately parallel to the surface of the soil, distinguishable from adjacent layers by a distinctive set of properties produced by soil-forming processes. See *Soil Taxonomy* (Soil Survey Staff, 1999) for a complete definition.
- **Hydric soil definition** (**1994**). (See also Ch 62-340, F.A.C. definition) A soil that formed under conditions of saturation, flooding, or ponding long enough during the growing season to develop anaerobic conditions in the upper part.
- **Hydrogen sulfide odor.** The odor of H_2S . It is similar to the smell of rotten eggs.
- Hydromorphic features. Features in the soil caused or formed by water.
- **Layer(s).** A horizon, subhorizon, or combination of contiguous horizons or subhorizons sharing at least one property referred to in the indicators.
- **Lithologic discontinuity.** Occurs in a soil that has developed in more than one type of parent material. Commonly determined by a significant change in particle-size distribution, mineralogy, etc. that indicates a difference in material from which the horizons formed.
- **LRR.** Land resource region. LRRs are geographic areas characterized by a particular pattern of soils, climate, water resources, and land use. Each LRR is assigned a different letter of the alphabet (A-Z). LRRs are defined in U.S. Department of Agriculture Handbook 296 (USDA, NRCS, 2006b).
- **Many.** When referring to redox concentrations, redox depletions, or both, "many" represents more than 20 percent of the observed surface.
- **Marl.** An earthy, unconsolidated deposit consisting chiefly of calcium carbonate mixed with clay in approximately equal proportions; formed primarily under freshwater lacustrine conditions. See *Soil Taxonomy* (Soil Survey Staff, 1999) for a complete definition.
- *Masked. Through redoximorphic processes, the color of soil particles is hidden by organic material, silicate clay, iron, aluminum, or some combination of these.
- **Matrix.** The dominant soil volume that is continuous in appearance. When three colors occur, such as when a matrix, depletions, and concentrations are present, the matrix may represent less than 50 percent of the total soil volume.
- MLRA. Major land resource areas. MLRAs are geographically associated divisions of land resource regions. MLRAs are defined in U.S. Department of Agriculture Handbook 296 (USDA, NRCS, 2006b).
- **Mollic epipedon.** A mineral surface horizon that is relatively thick, dark colored, and humus rich and has high base saturation. See *Soil Taxonomy* (Soil Survey Staff, 1999) for a complete definition.
- **Mollisols.** Mineral soils that have a mollic epipedon. See *Soil Taxonomy* (Soil Survey Staff, 1999) for a complete definition.
- *Muck. Sapric organic soil material in which virtually all of the organic material is so decomposed that identification of plant forms is not possible. Bulk density is normally 0.2 or more. Muck has less than one-sixth fibers after rubbing, and its sodium pyrophosphate solution extract color has lower value and chroma than 5/1, 6/2, and 7/3.

*Mucky modified mineral soil material. (Figure 7) A USDA soil texture modifier, e.g., mucky sand. Mucky modified mineral soil material that has 0 percent clay has between 5 and 12 percent organic carbon. Mucky modified mineral soil material that has 60 percent clay has between 12 and 18 percent organic carbon. Soils with an intermediate amount of clay have intermediate amounts of organic carbon. Where the organic component is peat (fibric material) or mucky peat (hemic material), mucky mineral soil material does not occur.



*Mucky peat. Hemic organic material, which is characterized by decomposition that is intermediate between that of peat (fibric material) and that of muck (sapric material). Bulk density is normally between 0.1 and 0.2 g/cm3. Mucky peat does not meet the fiber content (after rubbing) or sodium pyrophosphate solution extract color requirements for either peat (fibric) or muck (sapric) soil material.

Nodules. See Fe-Mn nodules.

NRCS. USDA, Natural Resources Conservation Service (formerly Soil Conservation Service).

NTCHS. National Technical Committee for Hydric Soils.

Organic matter. Plant and animal residue in the soil in various stages of decomposition.

Organic soil material. (Figure 7) Soil material that is saturated with water for long periods or artificially drained and, excluding live roots, has 18 percent or more organic carbon with 60 percent or more clay or 12 percent or more organic carbon with 0 percent clay. Soils with an intermediate amount of clay have an intermediate amount of organic carbon. If the soil is never saturated for more than a few days, it contains 20 percent or more organic carbon. Organic soil material includes muck, mucky peat, and peat.

Data Form Guide Note: Generally, organic soil material is 2 cm or smaller and decomposing.

- *Peat. Fibric organic soil material. The plant forms can be identified in virtually all of the organic material. Bulk density is normally <0.1. Peat has three-fourths or more fibers after rubbing, or it has two-fifths or more fibers after rubbing and has sodium pyrophosphate solution extract color of 7/1, 7/2, 8/2, or 8/3.
- **Ped.** A unit of soil structure such as a block, column, granule, plate, or prism, formed by natural processes (in contrast with a clod, which is formed artificially).
- **Plinthite.** The sesquioxide-rich, humus-poor, highly weathered mixture of clay with quartz and other diluents. See *Soil Taxonomy* (Soil Survey Staff, 1999) for a complete discussion.
- **Ponding.** Standing water in a closed depression that is removed only by percolation, evaporation, or transpiration. The ponding lasts for more than 7 days.
- **Pore linings.** Zones of accumulation that may be either coatings on a ped or pore surface or impregnations of the matrix adjacent to the pore or ped. See Vepraskas (1994) for a complete discussion.
- **Prominent.** (Table 1 p.40) Contrasts strongly in color. Color contrasts more contrasting than faint and distinct are prominent.
- Red parent material. The parent material with a natural inherent reddish color attributable to the presence of iron oxides, typically hematite (Elless and Rabenhorst, 1994; Elless et al., 1996), occurring as coatings on and occluded within mineral grains. Soils that formed in red parent material have conditions that greatly retard the development and extent of the redoximorphic features that normally occur under prolonged aquic conditions. They typically have a Color Change Propensity Index (CCPI) of <30 (Rabenhorst and Parikh, 2000). Most commonly, the material consists of dark red, consolidated Mesozoic or Paleozoic sedimentary rocks, such as shale, siltstone, and sandstone, or alluvial materials derived from such rocks. Assistance from a local soil scientist may be needed to determine where red parent material occurs.
- **Redox concentrations.** Bodies of apparent accumulation of Fe-Mn oxides. Redox concentrations include soft masses, pore linings, nodules, and concretions. For the purposes of the indicators, nodules and concretions are excluded from the concept of redox concentrations unless otherwise specified by specific indicators. See Vepraskas (1994) for a complete discussion.
- **Redox depletions.** Bodies of low chroma (2 or less) having value of 4 or more where Fe- Mn oxides have been stripped or where both Fe-Mn oxides and clay have been stripped. Redox depletions contrast distinctly or prominently with the matrix. See Vepraskas (1994) for a complete discussion.
- **Redoximorphic features.** Features formed by the processes of reduction, translocation, and/or oxidation of Fe and Mn oxides; formerly called mottles and low-chroma colors. See Vepraskas (1994) for a complete discussion.
- **Reduced matrix.** A soil matrix that has low chroma and high value, but in which the color changes in hue or chroma when the soil is exposed to air. See Vepraskas (1994) for a complete discussion.

- *Reduction. For the purpose of the indicators, reduction occurs when the redox potential (Eh) is below the ferric-ferrous iron threshold as adjusted for pH. In hydric soils, this is the point when the transformation of ferric iron (Fe3+) to ferrous iron (Fe2+) occurs.
- **Relict features.** Soil morphological features that reflect past hydrologic conditions of saturation and anaerobiosis. See Vepraskas (1994) for a complete discussion.
- *Sapric. See Muck.
- **Saturation.** (See also Ch 62-340, F.A.C. definition) Wetness characterized by zero or positive pressure of the soil water. Almost all of the soil pores are filled with water.
- **Sharp boundary.** Used to describe redoximorphic features that grade sharply from one color to another. The color grade is commonly less than 0.1 mm wide.
- **Soft masses.** Noncemented redox concentrations, frequently within the soil matrix, that are of various shapes and cannot be removed as discrete units.
- **Soil texture.** The relative proportions, by weight, of sand, silt, and clay particles in the soil material less than 2 mm in size.
- **Spodic horizon.** A mineral soil horizon that is characterized by the illuvial accumulation of amorphous materials consisting of aluminum and organic carbon with or without iron. The spodic horizon has a minimum thickness, a minimum quantity of oxalate extractable carbon plus aluminum, and/or specific color requirements.
- **Stream Terrace.** Flat-topped landforms in a stream valley that flank and are parallel to the stream channel, originally formed by a previous stream level, and representing the abandoned flood plain, stream bed, or valley floor produced during a past state of fluvial erosion or deposition (i.e., currently very rarely or never flooded; inactive cut and fill and/or scour and fill processes). Stream terraces may occur singularly or as a series. Erosional surfaces cut into bedrock and thinly mantled with stream deposits (alluvium) are called "strath terraces." Remnants of constructional valley floors thickly mantled with alluvium are called alluvial terraces.
- **Umbric epipedon.** A thick, dark mineral surface horizon with base saturation of less than 50 percent. See *Soil Taxonomy* (Soil Survey Staff, 1999) for a complete definition.
- **Vertisol.** A mineral soil with 30 percent or more clay in all layers. These soils expand and shrink, depending on moisture content, and have slickensides or wedge-shaped peds. See *Soil Taxonomy* (Soil Survey Staff, 1999) for a complete definition.
- *Wetland. (See also Ch 62-340, F.A.C. definition) An area that has hydrophytic vegetation, hydric soils, and wetland hydrology, as per the *National Food Security Act Manual* and the 1987 Corps of Engineers Wetlands Delineation Manual (Environmental Laboratory, 1987).

Appendix B: Histosol and Histic Epipedon Definition

From Keys to Soil Taxonomy (Soil Survey Staff, 2014)

Histosols

- 1. Do not have andic soil properties in 60 percent or more of the thickness between the soil surface and either a depth of 60 cm or a densic, lithic, or paralithic contact or duripan if shallower; *and*
- 2. Have organic soil materials that meet one or more of the following:
 - a. Overlie cindery, fragmental, or pumiceous materials and/or fill their interstices and directly below these materials, have a densic, lithic, or paralithic contact; or
 - b. When added with the underlying cindery, fragmental, or pumiceous materials, total 40 cm or more between the soil surface and a depth of 50 cm; *or*
 - c. Constitute two-thirds or more of the total thickness of the soil to a densic, lithic, or paralithic contact *and* have no mineral horizons or have mineral horizons with a total thickness of 10 cm or less; *or*
 - d. Are saturated with water for 30 days or more per year in normal years (or are artificially drained), have an upper boundary within 40 cm of the soil surface, and have a total thickness of *either*:
 - 1) 60 cm or more if three-fourths or more of their volume consists of moss fibers or if their bulk density, moist, is less than 0.1 g/cm³; *or*
 - 2) 40 cm or more if they consist either of sapric or hemic materials, or of fibric materials with less than three-fourths (by volume) moss fibers and a bulk density, moist, of 0.1 g/cm³ or more.

Folists (excluded from meeting indicator A1)

Histosols that are saturated with water for less than 30 cumulative days during normal years (and are not artificially drained).

Histic Epipedon

The histic epipedon is a layer (one or more horizons) that is characterized by saturation (for 30 days or more, cumulative) and reduction for some time during normal years (or is artificially drained) and either:

- 1. Consists of organic soil material that:
 - a. Is 20 to 60 cm thick and either contains 75 percent or more (by volume) *Sphagnum* fibers or has a bulk density, moist, of less than 0.1; *or*
 - b. Is 20 to 40 cm thick; or
- 2. Is an Ap horizon that, when mixed to a depth of 25 cm, has an organic-carbon content (by weight) of:
 - a. 16 percent or more if the mineral fraction contains 60 percent or more clay; or
 - b. 8 percent or more if the mineral fraction contains no clay; or
 - c. 8 + (clay percentage divided by 7.5) percent or more if the mineral fraction contains less than 60 percent clay.

Most histic epipedons consist of organic soil material. Item 2 provides for a histic epipedon that is an Ap horizon consisting of mineral soil material. A Histic epipedon consisting of mineral soil material can also be part of a mollic or umbric epipedon.

NRCS National Technical Committee for Hydric Soils

Hydric Soils Technical Notes contain National Technical Committee for Hydric Soils (NTCHS) updates, insights, and clarifications of the publication "Field Indicators of Hydric Soils in the United States" (USDA, NRCS, 1996 and 1998).

Hydric Soils Technical Note 4: Indicator Insights for Hydric Soil Identification

Question: I have a soil with layers that meet the color and redoximorphic requirements of several indicators; however, they do not meet any of the thickness requirements. What guidance is there regarding combining layers to meet a hydric soil indicator?

Answer: <u>If layers/indicators are combined, the combination needs to meet</u> the most stringent depth/thickness requirements of the combined indicators.

Example (The following table and guidance were adapted by FDEP staff to summarize Technical Note 4 and do not contain the exact text from this Note):

Layer	Depth	Matrix	Matrix	Notes (RC = redox concentrations)
		Color	Texture	
1	0-6	10YR 2/1	fine	None
2	6-8	10YR 3/1	fine	RC: 10YR 6/8, 5%, diffuse boundaries
3	8-12	10YR 5/2	fine	RC: 10YR 6/8, 10%, diffuse boundaries
4	12-20+	10YR 6/3	fine	RC: 10YR 6/8, 15%, diffuse boundaries

In this example, Layer 2 meets the requirements (except thickness) of indicator F6 – Redox Dark Surface. Layer 3 meets the requirements (except thickness) of indicator F3 – Depleted Matrix. Examining the indicator language, F6 requires a layer 4 inches thick starting within 8 inches; F3 requires a layer 6 inches thick starting within 10 inches. In this case, the soil has F6 starting within 8 inches (at 6) and has F3 starting within 10 inches (at 8); the combined thickness is 6 inches. Therefore, this soil meets the combined color, depth, and thickness requirements and should be documented as meeting hydric soil indicator(s) F6 and F3 (combined).

Hydric Soils Technical Note 13: Altered Hydric Soils

(The following tables were created by FDEP staff to summarize Technical Note 13 and do not contain the exact text from this Note):

Altered Hydric Soil Type		Modified by what?	Modified how?	Soil status*	Example
Artificial	Hydrology or Soil	Human activities	Wetter or lower surface elevation	Hydric	Excavation/irrigation/water impoundment
Drained/ protected	Hydrology	Human activities	Drier or barriers against flooding	Hydric	Ditches/roads/dams/ pumps/levees
Historic/ buried	Soil	Human activities	Soil placed on ground surface	Not hydric	Fill/erosional depositions
Relict	Hydrology	Geologic activities	Hydrology gone by natural means	Not hydric	Stream downcutting/ seismic activity

^{*}See Appendix C for NRCS Hydric Soil Criteria

Soils that are no longer hydric may still exhibit redoximorphic features (called relict features), but these can be differentiated from those in contemporary (currently) hydric soils by the following characteristics:

Feature	Boundary	Nodule and Concretion Surfaces	Macropore Associated Depletions	Pore Linings	Value and Chroma
Contemporary		Irregular, or smooth w/	Not overlain by	Continuous around live roots	Value ≥4 Chroma ≥4
Relict	Sharp			Broken, unrelated to live roots	Value <4 Chroma<4

Appendix C: Hydric Soils Criteria and Technical Standard

Note: Hydric soil criteria, standards, and definitions used by the NRCS may differ from and do not supersede the criteria, standards, and definitions outlined in Chapter 62-340, F.A.C. to identify and delineate wetlands in Florida.

Soils are considered hydric by the NRCS if they:

- 1. Have a hydric soil indicator, or
- 2. Meet hydric soils list criteria 3 or 4, or
- 3. By data meet the Hydric Soil Technical Standard (HSTS).

Hydric Soils List Criteria

(Updated by NTCHS February 2012)

- 1. All Histels except Folistels and Histosols except Folists; or
- 2. Map unit components in Aquic suborders, great groups, or subgroups, Albolls suborder, Historthels great group, Histoturbels great group, or Andic, Cumulic, Pachic, or Vitrandic subgroups that:
 - a. Based on the range of characteristics for the soil series, will at least in part meet one or more Field Indicators of Hydric Soils in the United States, or
 - b. Show evidence that the soil meets the definition of a hydric soil;
- 3. Map unit components that are frequently ponded for long duration or very long duration during the growing season that:
 - a. Based on the range of characteristics for the soil series, will at least in part meet one or more Field Indicators of Hydric Soils in the United States, or
 - b. Show evidence that the soil meets the definition of a hydric soil; or

- 4. Map unit components that are frequently flooded for long duration or very long duration during the growing season that:
 - a. Based on the range of characteristics for the soil series, will at least in part meet one or more Field Indicators of Hydric Soils in the United States, or
 - b. Show evidence that the soils meet the definition of a hydric soil.

Glossary of Terms Used in Hydric Soils List Criteria

Note: The following definitions are specific to the NRCS Hydric Soils List Criteria and do not supersede any conflicting definitions contained within Chapter 62-340, F.A.C.

Flooded means a condition in which the soil surface is temporarily covered with flowing water from any source, such as streams overflowing their banks, runoff from adjacent or surrounding slopes, inflow from the high tides, or any combination of sources.

Frequently flooded, ponded, saturated: a frequency class in which flooding, ponding, or saturation is likely to occur often under usual weather conditions (more than 50 percent chance in any year, or more than 50 times in 100 years).

Ponded means a condition in which water stands in a closed depression. The water is removed only by percolation, evaporation, or transpiration.

Long duration means a duration class in which inundation for a single event ranges from 7 days to 1 month.

Map unit components means the collection of soils and miscellaneous areas found within a map unit. Very long duration means a duration class in which inundation for a single event is greater than 1 month.

Hydric Soil Technical Standard (HSTS)

(Updated by NTCHS December 2015)

For a soil to be considered hydric by the Natural Resources Conservation Service (NRCS), Anaerobic Conditions and Saturated Conditions must exist for at least 14 consecutive days.

- 1. Anaerobic Conditions (as documented by a, b, or c below)
 - a. Indicator of Reduction in Soils (IRIS) tubes
 - b. Oxidation-reduction potential (Eh) measurements using platinum electrodes
 - c. Alpha-alpha-dipyridyl dye

Roots: Average Count per Area*

- 2. Saturated Conditions
 - Confirmed by piezometer data.
 - NTCHS recommends that the piezometer data be verified by open well data.

(Onsite precipitation data are needed to confirm normal rainfall conditions)

Root Size Estimation and Quantity Classes Adapted from Field Book for Describing Sampling Soils version 3.0 (NRCS 2012) Very Fine Fine Medium Coarse Very Coarse (<1mm) (1 to <2mm) (≥10mm) (2 to < 5 mm)(5 to < 10 mm)2 mm 10 mm 1 mm 5 mm Common Many **Quantity Class** Few

*Root assessment area = 1x1cm for roots <2mm, 10x10cm for 2 to <10mm, 100x100cm for $\ge 10mm$

 $| < 1 \text{ per area*} | 1 \text{ to } < 5 \text{ per area*} | \ge 5 \text{ per area*}$

Data Form Guide Note: SUPPLEMENTAL SOIL DATA

HORIZON CRITERIA – MASTER HORIZON DESIGNATIONS

O Organic soil materials (not limnic)

A Mineral; organic matter (humus) accumulation, loss of Fe, Al, clay

E Mineral; loss of Fe, Al, clay, or organic matter

B Subsurface accumulation of clay, Fe, Al, Si, humus, CaCO3, CaSO4; or loss of CaCO3; or accumulation of sesquioxides; or subsurface soil structure

C Little or no pedogenic alteration, unconsolidated earthy material, soft bedrock

L Limnic soil materials

R Bedrock, Strongly Cemented to Indurated

HORIZON CRITERIA – SUFFIX DESIGNATIONS

a Highly decomposed organic matter

b Buried genetic horizon (not used with C horizons) **o** Residual sesquioxide accumulation (pedogenic)

c Concretions or nodules

e Moderately decomposed organic matter

g Strong gley

h Illuvial organic matter accumulation

i Slightly decomposed organic matter

k Pedogenic carbonate accumulation

m Strong cementation (pedogenic, massive)

ma Marl (Used only with L)

n Pedogenic, exchangeable sodium accumulation

p Plow layer or other artificial disturbance

r Weathered or soft bedrock

s Illuvial sesquioxide accumulation

t Illuvial accumulation of silicate clay

v Plinthite

w Weak color or structure within B (used only with B)

z Pedogenic accumulation of salt more soluble

than gypsum

FNAI NATURAL COMMUNITIES OF FLORIDA

HARDWOOD FORESTED **UPLANDS**

Slope Forest

Upland Hardwood Forest

Mesic Hammock

Rockland Hammock

Xeric Hammock

HIGH PINE AND SCRUB

Upland Mixed Woodland

Upland Pine

Sandhill

Scrub

PINE FLATWOODS AND

DRY PRAIRIE

Wet Flatwoods

Mesic Flatwoods

Scrubby Flatwoods

Pine Rockland

Dry Prairie

COASTAL UPLANDS

Beach Dune

Coastal Berm

Coastal Grassland

Coastal Strand

Maritime Hammock

Shell Mound

SINKHOLES AND

OUTCROP COMMUNITIES

Upland Glade

Sinkhole

Limestone Outcrop

Keys Cactus Barren

FRESHWATER NON-

FORESTED WETLANDS

PRAIRIES AND BOGS

Seepage Slope

Wet Prairie

Marl Prairie

Shrub Bog

MARSHES

Depression Marsh

Basin Marsh

Coastal Interdunal Swale

Floodplain Marsh

Slough Marsh

Glades Marsh

Slough

FRESHWATER FORESTED

WETLANDS

CYPRESS/TUPELO

Dome Swamp

Basin Swamp

Strand Swamp

Floodplain Swamp

HARDWOOD

Baygall

Hydric Hammock

Bottomland Forest

Alluvial Forest

MARINE AND ESTUARINE

VEGETATED WETLANDS

Salt Marsh

Mangrove Swamp

Keys Tidal Rock Barren

LACUSTRINE

Clastic Upland Lake

Coastal Dune Lake

Coastal Rockland Lake

Flatwoods/Prairie Lake and

Marsh Lake

River Floodplain Lake and

Swamp Lake

Sandhill Upland Lake

Sinkhole Lake

RIVERINE

Alluvial Stream

Blackwater Stream

Seepage Stream

Spring-run Stream

Appendix A2: subsection 62-340.450(1), (2), (3), F.A.C.

Vegetative Index Plant List by Common Name Common Name / Botanical Name / Wetland Status acacia, ear-leaved Acacia auriculiformis FAC Alnus serrulata OBL alder, hazel Websteria confervoides OBL algal bulrush allamanda, wild Urechites lutea FACW Thalia geniculata OBL alligator flag alligator-weed Alternanthera philoxeroides OBL Alternanthera sessilis OBL alligator-weed, sessile amaranth, Florida Amaranthus floridanus OBL amaranth, southern Amaranthus australis OBL amaranth, tidemarsh Amaranthus cannabinus OBL Illicium floridanum OBL anise. Florida Illicium parviflorum FACW anise, star arrowhead Sagittaria spp. OBL Viburnum dentatum FACW arrow-wood Peltandra spp. OBL arum Fraxinus spp. OBL Fraxinus americana U ash, white aster, bog Aster spinulosus FACW aster. bushv Aster dumosus FAC aster, calico Aster lateriflorus FACW aster, climbing Aster carolinianus OBL aster, covote-thistle Aster ervngiifolius FACW aster, Elliott's Aster elliottii OBL aster, flat-top white Aster umbellatus FAC aster, saltmarsh Aster subulatus OBL Aster tenuifolius OBL aster, saltmarsh Aster chapmanii FACW aster, savannah Aster vimineus FACW aster, small white Australian pine Casuarina spp. FAC Mecardonia spp. FACW axilflower Rhododendron viscosum FACW azalea, swamp *Micranthemum* spp. OBL baby tears Nemophila aphylla FACW baby-blue-eyes, small-flower balsam-scale, Pan-American Elionurus tripsacoides FACW Syngonanthus flavidulus FACW bantam-buttons barbara's-buttons, grass-leaf Marshallia graminifolia FACW Marshallia tenuifolia FACW barbara's-buttons, slim-leaf basswood, American Tilia americana FACW Persea palustris OBL bay, swamp **bayberry, evergreen** Myrica heterophylla FACW Myrica inodora FACW bayberry, odorless Myrica cerifera FAC bayberry, southern bav-cedar Suriana maritima FAC Alternanthera maritima FACW beach alternanthera Ernodea littoralis FAC beach creeper bedstraw, stiff marsh Galium tinctorium FACW beefwood Guapira discolor FAC beggar-ticks Bidens spp. OBL beggar-ticks, white Bidens pilosa (B. alba) FAC bellflower, American Campanula americana FAC bellflower, Florida Campanula floridana OBL bellwort, Florida Uvularia floridana FACW bindweed, dwarf Evolvulus convolvuloides FACW bindweed, silky Evolvulus sericeus FACW birch, river Betula nigra OBL Macbridea spp. FACW birds-in-a-nest Cardamine bulbosa OBL bitter-cress

This index is for reference purposes only. Scientific names shall be used in all applications of Ch. 62-340, F.A.C. This index contains all plant species in subsection 62-340.450(1), (2), (3), F.A.C., listed alphabetically by their most widely used common names. In this index, plant species within a genus that has a consistent common name are listed by the common name of their genus, followed by the descriptor. For example, Quercus nigra is listed as oak, water. For families or larger taxonomic divisions in which all members are collectively referred to by a consistent common name, such as grasses, sedges, palms, orchids, and ferns, all members are listed under that group name, with the last member alphabetically being underlined to denote the end of the group. Plant species may appear multiple times within this list, as many have multiple common names. However, this list is not exhaustive.

black senna Seymeria cassioides FAC

blackbead Pithecellobium keyensis FAC

blackbead, catclaw Pithecellobium unguis-cati FAC

blackberry Rubus spp. FAC

blackgum Nyssa sylvatica var. biflora OBL

bladdernut, American Staphylea trifolia FACW

bladderpod Sesbania spp. FAC

bladderwort *Utricularia* spp. OBL

blazing star Liatris gracilis FAC

blolly Guapira discolor FAC

blueberry, Elliott Vaccinium elliottii FAC

blueberry, highbush Vaccinium corymbosum FACW

blue-eye-grass Sisyrinchium capillare FACW

blue-eye-grass, eastern Sisyrinchium atlanticum FACW

blue-eye-grass, Michaux's Sisyrinchium mucronatum FACW

bluestar, eastern Amsonia tabernaemontana FACW

bluethread Burmannia spp. OBL

bluets, water Oldenlandia spp. FACW

bog hemp Boehmeria cylindrica OBL

bogbutton, Engler's Lachnocaulon engleri OBL

bogbutton, pineland Lachnocaulon digynum OBL

bogbutton, Small's Lachnocaulon minus OBL

bogbutton, southern Lachnocaulon beyrichianum FACW

bogbutton, white-head Lachnocaulon anceps FACW

boneset Eupatorium perfoliatum FACW

box briar Randia aculeata FAC

box-elder Acer negundo FACW

bractspike, yellow Yeatesia viridiflora FACW

Brazilian pepper-tree Schinus terebinthifolius FAC

broomspurge, spreading Euphorbia humistrata FACW

buckwheat-tree Cliftonia monophylla FACW

bugleweed *Lycopus* spp. OBL

bully, buckthorn Bumelia lycioides FAC

bully, Florida Bumelia reclinata FAC

bumelia, buckthorn Bumelia lycioides FAC

bumelia, coastal Bumelia celastrina FAC

bumelia, smooth Bumelia reclinata FAC

bunchflower, Virginia Melanthium virginicum OBL

burhead Echinodorus spp. OBL

burnweed, American Erechtites hieraciifolia FAC

burreed Sparganium americanum OBL

bushy goldenrod Euthamia spp. FAC

butter-cup Ranunculus spp. FACW

butterweed Senecio glabellus OBL

butterwort Pinguicula spp. OBL

buttonbush Cephalanthus occidentalis OBL

button-plant, smooth Spermacoce glabra FACW

button-weed *Diodia virginiana* FACW

buttonwood Conocarpus erectus FACW

cajeput Melaleuca quinquenervia FAC

camphor-weed *Pluchea* spp. FACW

canker-berry Solanum bahamense FACW

canna Canna spp. OBL

canna, common Canna x generalis FAC

caperonia Caperonia spp. FACW

caper-tree Capparis flexuosa FACW

cardinal flower Lobelia cardinalis OBL

carrotwood Cupaniopsis anacardioides FAC

catsclaw Pithecellobium unguis-cati FAC

cattail *Typha* spp. OBL

cayaponia, five-lobe Cayaponia quinqueloba FAC

celestial lily Nemastylis floridana FACW chaff-flower, beach Alternanthera maritima FACW **chaffhead, bristle-leaf** Carphephorus pseudoliatris FACW Carphephorus paniculatus FAC chaffhead, hairy **chaffhead, pineland** Carphephorus carnosus FACW chamber-bitter Phyllanthus urinaria FAC Sphenoclea zeylandica FACW chicken-spike chickweed, West Indian Drymaria cordata FAC Melochia corchorifolia FAC chocolate-weed chokeberry, red Aronia arbutifolia FACW **Christmas berry** Lycium carolinianum OBL Pilea spp. FACW clearweed climbing-dogbane Trachelospermum difforme FACW Lycopodium spp. FACW clubmoss cocoplum Chrysobalanus icaco FACW coinwort Centella asiatica FACW colic-root Aletris spp FAC colicwood Myrsine guianensis FAC coneflower, cut-leaf Rudbeckia laciniata FACW coneflower, grass-leaf Rudbeckia graminifolia FACW coneflower, Mohr's Rudbeckia mohrii OBL coneflower, orange Rudbeckia fulgida FACW Rudbeckia nitida FACW coneflower, Shiny Ardisia spp. FAC coralberry corkwood Leitneria floridana OBL Stillingia aquatica OBL corkwood cottonwood, eastern Populus deltoides FACW cottonwood, swamp Populus heterophylla OBL coughbush Ernodea littoralis FAC cowbane Oxypolis spp. OBL Nuphar luteum OBL cow-lily, yellow coyote-thistle, Baldwin's Eryngium baldwinii FAC covote-thistle, blue-flower Eryngium integrifolium FACW coyote-thistle, creeping Eryngium prostratum FACW creeping ox-eye Wedelia trilobata FAC croton. Elliott's Croton elliottii FACW crow poison Zigadenus densus FACW crownbeard, Chapman's Verbesina chapmanii FACW crownbeard, diverse-leaf Verbesina heterophylla FACW crownbeard, white Verbesina virginica FAC Veronicastrum virginicum FACW culver's-root Calycocarpum lyonii FACW cupseed cypress, bald Taxodium distichum OBL cypress, pond Taxodium ascendens OBL Gaylussacia frondosa FAC dangleberry Sesbania spp. FAC danglepod darling-plum Reynosia septentrionalis FAC Colocasia esculenta OBL dasheen Commelina spp. FACW dayflower dayflower, sandhill Commelina erecta U deathcamas, Atlantic Zigadenus glaberrimus FACW deer-tongue Carphephorus paniculatus FAC desert-thorn, Carolina Lycium carolinianum OBL devil's claws Pisonia rotundata FAC dewberry Rubus spp. FAC Murdannia spp. FAC dewflower Penthorum sedoides OBL ditch stonecrop dock Rumex spp. FACW dog-fennel Eupatorium capillifolium FAC Leucothoe spp. FACW dog-hobble dogwood, silky Cornus amomum OBL 81

dogwood, swamp Cornus foemina FACW *Hydrocotyle* spp. FACW dollarweed doll's daisy Boltonia spp. FACW dragon-head, false Physostegia virginiana FACW dragon-head, Godfrey's Physostegia godfreyi OBL dragon-head, purple Physostegia purpurea FACW dragon-head, slender-leaf Physostegia leptophylla OBL Drymaria cordata FAC drymary duck potato Sagittaria spp. OBL Evolvulus convolvuloides FACW dwarf morning-glory, bindweed dwarf morning-glory, silver Evolvulus sericeus FACW elder, American Sambucus canadensis FAC elderberry Sambucus canadensis FAC **elephant's ear** Colocasia esculenta OBL elephant's ear Xanthosoma sagittifolium FACW *Ulmus* spp. FACW elm, slippery *Ulmus rubra* U Spermacoce glabra FACW false buttonweed, smooth false daisy Eclipta alba FACW **false indigo, bastard** Amorpha fruticosa FACW false-asphodel, coastal Tofieldia racemosa OBL Caperonia spp. FACW false-croton Eupatorium leptophyllum OBL falsefennel false-fiddle-leaf Hydrolea spp. OBL false-foxglove Agalinis pinetorum FACW false-foxglove, flax-leaf Agalinis linifolia OBL false-foxglove, large purple Agalinis purpurea FACW false-foxglove, saltmarsh Agalinis maritima OBL false-foxglove, scale-leaf Agalinis aphylla FACW false-nettle Boehmeria cylindrica OBL false-pimpernel *Lindernia* spp. FACW false-pimpernel, Malayan Lindernia crustacea FAC false-willow, broom-bush Baccharis dioica FAC false-willow, eastern Baccharis halimifolia FAC false-willow, saltwater Baccharis angustifolia OBL **feather-bells, eastern** Stenanthium gramineum FACW **FERNS** bead fern Hypolepis repens FACW **Boston fern** Nephrolepis exaltata FAC brake, giant Pteris tripartita FACW bramble fern, creeping Hypolepis repens FACW chainfern, netted Woodwardia aereolata OBL chainfern, Virginia Woodwardia virginica FACW cinnamon fern Osmunda cinnamomea FACW comb fern, brown-hair Ctenitis submarginalis FACW lady fern, subarctic Athyrium filix-femina FACW leather fern Acrostichum spp. OBL Thelypteris spp. FACW maiden fern marsh fern Thelypteris spp. FACW royal fern Osmunda regalis OBL sensitive fern Onoclea sensibilis FACW shield fern Thelypteris spp. FACW **swamp fern** Blechnum serrulatum FACW **sword fern** Nephrolepis spp. FAC wood fern, southern Dryopteris ludoviciana FACW fetter-bush Lyonia lucida FACW fetter-bush, climbing Pieris phillyreifolia FACW fever-tree Pinckneya bracteata OBL fig, Florida strangler Ficus aurea FAC fire flag Thalia geniculata OBL **fireweed** Erechtites hieraciifolia FAC

Macranthera flammea OBL flameflower flattop goldenrod Euthamia spp. FAC flax, Carter's Linum carteri FACW flax, Florida yellow Linum floridanum FAC flax, ridged yellow Linum striatum FACW flax, stiff yellow Linum medium FAC Linum westii OBL flax, West's fleabane, early whitetop Erigeron vernus FACW **fleabane, oakleaf** Erigeron quercifolius FAC **floating hearts** Nymphoides spp. OBL frogbit Limnobium spongia OBL frog-fruit Phyla spp. FAC frostweed Verbesina virginica FAC gayfeather, garber's Liatris garberi FACW gayfeather, slender Liatris gracilis FAC gayfeather, spiked Liatris spicata FAC **gentian** Gentiana spp. FACW germander, American Teucrium canadense FACW Hedychium coronarium FACW gingerlily, white Hedychium coronarium FACW glasswort Salicornia spp. OBL goat-weed Scoparia dulcis FAC golden club Orontium aquaticum OBL golden creeper Ernodea littoralis FAC Lophiola americana FACW golden-crest golden-rod, Elliott's Solidago elliottii OBL golden-rod, leavenworth's Solidago leavenworthii FACW golden-rod, marsh Solidago fistulosa FACW golden-rod, rough-leaf Solidago patula OBL golden-rod, seaside Solidago sempervirens FACW Solidago stricta FACW golden-rod, willow-leaf golden-rod, wrinkled Solidago rugosa FAC grass-of-parnassus Parnassia spp. OBL Lilaeopsis spp. OBL grasswort **GRASSES** arrowfeather grass Aristida purpurascens FACW Triglochin striatam OBL arrow-grass barnyardgrass Echinochloa spp. FACW basketgrass Oplismenus setarius FAC **blue maidencane** Amphicarpum muhlenbergianum FACW Schizachyrium spp. FAC bluestem bluestem, big Andropogon gerardii FAC bluestem, broom-sedge Andropogon virginicus FAC bluestem, bushy Andropogon glomeratus FACW bluestem, Mohr's Andropogon liebmanii var. pungensis (A. mohrii) FACW bluestem, savannah Andropogon arctatus FAC **bluestem, short-spike** Andropogon brachystachys FAC bluestem, slim Andropogon perangustatus FAC bristlegrass Setaria geniculata FAC **broom-sedge** Andropogon virginicus FAC Burma reed Neyraudia reynaudiana FAC carpet grass Axonopus spp. FAC cockspur grass Echinochloa spp. FACW **common reed** *Phragmites australis* OBL cordgrass, big Spartina cynosuroides OBL cordgrass, gulf Spartina spartinae OBL cordgrass, saltmarsh Spartina alterniflora OBL Spartina patens FACW cordgrass, saltmeadow cordgrass, sand Spartina bakeri FACW Digitaria serotina FAC crabgrass, dwarf crabgrass, twospike Digitaria pauciflora FACW

cupgrass Eriochloa spp. FACW cupscale, American Sacciolepis striata OBL cupscale, Indian Sacciolepis indica FAC cutgrass Leersia spp. OBL cut-throat grass Panicum abscissum FACW Paspalum dilatatum FAC dallisgrass dropseed, Florida Sporobolus floridanus FACW dropseed, seashore Sporobolus virginicus OBL **elephantgrass** Pennisetum purpureum FAC Digitaria pauciflora FACW everglades grass fingergrass, pinewoods Eustachys petraea FAC fingergrass, saltmarsh Eustachys glauca FACW fluffgrass, pineland Tridens ambiguus FACW foxtail, giant Setaria magna OBL foxtail, knotroot Setaria geniculata FAC foxtail, tufted Alopecurus carolinianus FAC gamagrass, eastern Tripsacum dactyloides FAC giant cane Arundinaria gigantea FACW giant cutgrass Zizaniopsis miliacea OBL Arundo donax FAC giant reed hilograss Paspalum conjugatum FAC indian rice Zizania aquatica OBL Manisuris spp. FACW jointgrass; jointtailgrass jointgrass, pitted Manisuris cylindrica FAC iungle-rice Echinochloa spp. FACW Monanthochloe littoralis OBL keygrass kissimmeegrass Paspalidium geminatum OBL knotgrass Paspalum distichum OBL lovegrass Eragrostis spp. FAC maidencane Panicum hemitomon OBL mannagrass, fowl Glyceria striata OBL muhly grass, hairawn Muhlenbergia capillaris OBL muhly grass, nimblewill Muhlenbergia schreberi FACW muhly, cutover Muhlenbergia expansa FAC Pennisetum purpureum FAC napiergrass needlegrass, Florida Stipa avenacioides FACW panic grass, cypress Panicum ensifolium OBL panicum, beaked Panicum anceps FAC panicum, bluejoint Panicum tenerum OBL panicum, Eaton's Panicum spretum FACW panicum, fall Panicum dichotomiflorum FACW Panicum strigosum FAC panicum, fringed panicum, Ft Myers Panicum pinetorum FACW panicum, gaping Panicum hians FAC Panicum rigidulum FACW panicum, red-top panicum, savannah Panicum gymnocarpon OBL panicum, shining Panicum dichotomum FACW panicum, tall thin Panicum longifolium OBL panicum, variable Panicum commutatum FAC panicum, velvet Panicum scoparium FACW panicum, warty Panicum verrucosum FACW panicum, white-edge Panicum tenue FAC panicum, woolly Panicum scabriusculum OBL **paragrass** Brachiaria purpurascens FACW paspalum, brook Paspalum acuminatum FACW paspalum, brown-seed Paspalum plicatulum FAC paspalum, bull Paspalum boscianum FACW paspalum, early Paspalum praecox OBL paspalum, field Paspalum laeve FACW paspalum, Florida Paspalum floridanum FACW paspalum, gulf Paspalum monostachyum OBL

paspalum, hairy-seed Paspalum pubiflorum FACW paspalum, joint Paspalum distichum OBL paspalum, mudbank Paspalum dissectum OBL paspalum, Panama Paspalum fimbriatum FAC paspalum, sour Paspalum conjugatum FAC paspalum, thin Paspalum setaceum FAC paspalum, water Paspalum repens OBL plumegrass, narrow Erianthus strictus OBL plumegrass, short-beard Erianthus brevibarbus FACW plumegrass, sugarcane Erianthus giganteus OBL rabbit-foot grass *Polypogon* spp. FAC Agrostis stolonifera FACW redtop Calamovilfa curtissii FACW reed grass, Curtiss' reimargrass, Florida Reimarochloa oligostachya FACW Oryza sativa FAC rice, cultivated saltgrass, seashore Distichlis spicata OBL sandgrass, Curtiss' Calamovilfa curtissii FACW Neyraudia reynaudiana FAC silk reed silky-scale, purple Anthaenantia rufa FACW Chasmanthium spp. FACW spanglegrass spanglegrass, indian Chasmanthium latifolium FAC spanglegrass, long-leaf Chasmanthium sessiliflorum FAC Arundinaria gigantea FACW switchcane switchgrass Panicum virgatum FACW three-awn grass, bottlebrush Aristida spiciformis FAC three-awn grass, long-leaf Aristida affinis OBL Aristida stricta FAC three-awn grass, pineland three-awn grass, rhizomatous Aristida rhizomophora FAC three-awn grass, wand-like Aristida purpurascens FACW Ctenium spp. FACW toothache grass Panicum repens FACW torpedograss tridens, long-spike Tridens strictus FACW tridens, savannah Tridens ambiguus FACW trompetilla Hymenachne amplexicaulis OBL Paspalum urvillei FAC vaseygrass watergrass Hydrochloa caroliniensis OBL West Indian marsh grass Hymenachne amplexicaulis OBL wildrice, annual Zizania aquatica OBL wildrice, southern Zizaniopsis miliacea OBL wiregrass Aristida stricta FAC witchgrass, cypress Panicum ensifolium OBL witchgrass, erect-leaf Panicum erectifolium OBL witchgrass, roughhair Panicum strigosum FAC witchgrass, shining Panicum dichotomum FACW witchgrass, variable Panicum commutatum FAC witchgrass, velvet Panicum scoparium FACW witchgrass, woolly Panicum scabriusculum OBL Chasmanthium spp. FACW woodoats woodoats, indian Chasmanthium latifolium FAC woodoats, long-leaf Chasmanthium sessiliflorum FAC woodsgrass Oplismenus setarius FAC green-dragon Arisaema spp. FACW Crataegus viridis FACW green-haw gregory wood Bucida buceras FAC groundsel tree Baccharis glomeruliflora FAC guava, strawberry Psidium cattleianum FAC Celtis laevigata FACW hackberry hardscale, one flower Sclerolepis uniflora FACW **Harper's beauty** Harperocallis flava FACW hartwrightia, Florida Hartwrightia floridana FACW hatpin Eriocaulon spp. OBL

hatpins, yellow Syngonanthus flavidulus FACW haw, green Crataegus viridis FACW Crataegus aestivalis OBL haw, may **haw, parsley** Crataegus marshallii FACW Alnus serrulata OBL hazel-alder Gratiola spp. FACW hedgehyssop hedgehyssop, rough Gratiola hispida FAC **hedgenettle** Stachys lythroides OBL heliotrope, four-spike Heliotropium procumbens FACW **heliotrope**, **pineland** *Heliotropium polyphyllum* FAC heliotrope, seaside Heliotropium curassavicum FAC hickory, water Carya aquatica OBL hobble-bush Agarista populifolia FACW **holly, American** *Ilex opaca var. opaca* FAC holly, bay-gall *Ilex coriacea* FACW **holly, dahoon** *Ilex cassine* OBL holly, deciduous Ilex decidua FACW holly, myrtle *Ilex myrtifolia* OBL holly, sarvis *Ilex amelanchier* OBL holly, yaupon Ilex vomitoria FAC honeycomb-head, one-flower Balduina uniflora FACW honeycomb-head, purple Balduina atropurpurea FACW honey-locust Gleditsia triacanthos FACW hornbeam, American Carpinus caroliniana FACW Mitreola spp. FACW hornpod Trianthema portulacastrum FACW horse-purslane Equisetum hyemale FACW horsetail **huckleberry, dwarf** Gaylussacia dumosa FAC **hummingbird-flower** Macranthera flammea OBL hygrophila Hygrophila spp. OBL Gratiola hispida FAC hyssop, hispid indian-plantain, egg-leaf Arnoglossum ovatum FACW indian-plantain, Georgia Arnoglossum sulcatum OBL indian-plantain, sweet-scent Cacalia suaveolens FACW indian-plantain, variable-leaf Arnoglossum diversifolium FACW indigoberry, white Randia aculeata FAC indigo-bush Amorpha fruticosa FACW Iris spp. OBL iris iris, dwarf Iris verna U Vernonia spp. FACW ironweed ironweed, narrow-leaf Vernonia angustifolia U ironwood Carpinus caroliniana FACW ixia, Bartram's Sphenostigma coelestinum FACW ixia, fall-flowering Nemastylis floridana FACW jack-in-the-pulpit *Arisaema* spp. FACW Java plum Syzygium spp. FAC jessamine, day Cestrum diurnum FAC jewel weed Impatiens capensis OBL joe-pye-weed Eupatoriadelphus fistulosus FACW Joewood Jacquinia keyensis FAC joint-vetch, India Aeschynomene indica FACW joint-vetch, meadow Aeschynomene pratensis OBL joyweed, seaside Alternanthera maritima FACW joyweed, sessile Alternanthera sessilis OBL iovweed, smooth Alternanthera paronychioides FAC Polygonum virginianum FACW jumpseed Polypremum procumbens FAC juniperleaf justiceweed Eupatorium leucolepis FACW kevgrass Monanthochloe littoralis OBL lakecress Armoracia aquatica OBL

large gallberry

Ilex coriacea FACW

latherleaf Colubrina asiatica FAC leaf-flower, Carolina Phyllanthus caroliniensis FACW leaf-flower, Florida Phyllanthus liebmannianus FACW leaf-flower, water Phyllanthus urinaria FAC **lily, atamasco** Zephyranthes atamasco FACW Lilium iridollae OBL lily, panhandle lily, southern red Lilium catesbaei FAC lizard's tail Saururus cernuus OBL Lobelia spp. FACW lobelia lobelia, Florida Lobelia floridana OBL Gordonia lasianthus FACW loblolly-bay locust-berry Byrsonima lucida FAC **loosestrife** Lysimachia spp. OBL **loosestrife, marsh** *Lythrum* spp. OBL lotus, American *Nelumbo* spp. OBL **magnolia, sweetbay** Magnolia virginiana var. australis OBL Malabar plum Syzygium spp. FAC maleberry Lyonia ligustrina FAC Kosteletzkya pentasperma FAC mallow, coastal mallow, mangrove Pavonia spicata FACW mallow, seashore Kosteletzkya virginica OBL mangrove, black Avicennia germinans OBL Rhizophora mangle OBL mangrove, red Laguncularia racemosa OBL mangrove, white maple, red Acer rubrum FACW maple, silver Acer saccharinum OBL marlberry Ardisia spp. FAC marsh elder Iva frutescens OBL marsh elder, little Iva microcephala FACW marsh loosestrife Lythrum spp. OBL marsh St. John's-wort *Triadenum* spp. OBL marsh-gentian Eustoma exaltatum FACW marshpennywort Hydrocotyle spp. FACW Limnophila spp. OBL marshweed mayhaw Crataegus aestivalis OBL Maytenus phyllanthoides FAC mayten, Florida Rhexia spp. FACW meadow-beauty meadow-beauty, panhandle Rhexia salicifolia OBL meadow-beauty, white Rhexia parviflora OBL meadow-rue Thalictrum spp. FACW Cayaponia quinqueloba FAC melonleaf, five-lobe Proserpinaca spp. OBL mermaid-weed milkweed, aquatic Asclepias perennis OBL Asclepias lanceolata OBL milkweed, fen-flower milkweed, large-flower Asclepias connivens FACW milkweed, long-leaf Asclepias longifolia FACW milkweed, red Asclepias rubra OBL milkweed, savannah Asclepias pedicellata FACW milkweed, southern Asclepias viridula FACW milkweed, swamp Asclepias incarnata OBL milkwort Polygala spp. FACW milkwort, racemed Polygala polygama U milkwort, sandhill Polygala leptostachys U milkwort, scrub Polygala lewtonii U milkwort, tall Polygala cymosa OBL Polygala verticillata U milkwort, whorled mille graines Oldenlandia spp. FACW mimosa, black Mimosa pigra FAC mistflower Conoclinium coelestinum FAC Mitreola spp. FACW miterwort mock bishop-weed Ptilimnium capillaceum FACW

Mimulus alatus OBL monkey-flower mountain-laurel Kalmia latifolia FACW mountain-mint, coastal-plain Pycnanthemum nudum FACW mouse-tail, tiny Myosurus minimus FAC mudflower *Micranthemum* spp. OBL mud-plantain, kidney-leaf Heteranthera reniformis OBL Dicliptera brachiata FACW mudwort, wild Morus rubra FAC mulberry, red musclewood Carpinus caroliniana FACW musky mint Hyptis alata FACW Myrsine guianensis FAC myrsine, guiana Colubrina asiatica FAC nakedwood, Asian necklacepod, yellow Sophora tomentosa FACW nettletree *Trema* spp. FAC Orontium aquaticum OBL neverwet **nightshade, Bahama** Solanum bahamense FACW nightshade, shrub Solanum erianthum FACW nodding nixie Apteria aphylla FACW oak, cherry-bark Quercus pagoda FACW oak, laurel Quercus laurifolia FACW Quercus lyrata OBL oak, overcup oak, swamp chestnut Quercus michauxii FACW Quercus nigra FACW oak, water oak, willow Quercus phellos FACW obedient plant Physostegia virginiana FACW **ORCHIDS** adder's-mouth, Florida Malaxis spicata OBL fringed orchid Platanthera spp. OBL grass-pinks Calopogon spp. FACW hidden orchid Maxillaria crassifolia OBL Erythrodes querceticola FACW jug orchid ladies'-tresses Spiranthes spp. FACW liparis, tall Liparis elata OBL noddingcaps *Triphora* spp. FACW pogonia, rose Pogonia ophioglossoides OBL pogonias, nodding *Triphora* spp. FACW rein orchid Habenaria spp. FACW rosebud orchid Cleistes divaricata OBL Ponthieva racemosa FACW shadow-witch snakemouth orchid Pogonia ophioglossoides OBL twayblade *Listera* spp. FACW widelip orchid Liparis elata OBL wild coco Eulophia alta FACW ox-eye, creeping Wedelia trilobata FAC oxeye, seaside Borrichia spp. OBL **PALMS** palm, bluestem Sabal minor FACW palm, cabbage Sabal palmetto FAC palm, Florida thatch Thrinax radiata FAC Rhapidophyllum hystrix FACW palm, needle palm, paurotis Acoelorraphe wrightii OBL palm, royal Roystonea spp. FACW palmetto, dwarf Sabal minor FACW Cypselea humifusa FAC panal paperbark tree Melaleuca quinquenervia FAC parslev-haw Crataegus marshallii FACW Sphagnum spp. OBL peatmoss pellitory Parietaria spp. FAC pennywort Hydrocotyle spp. FACW penny-wort, floating Hydrocotyle ranunculoides OBL pentodon, Hall's Pentodon pentandrus OBL

persimmon, common Diospyros virginiana FAC Pontederia cordata OBL pickerelweed picklewort Salicornia spp. OBL pimpernel, Florida Anagallis pumila FAC pimpernel, water Samolus spp. OBL Pinus serotina FACW pine, pond pine, spruce Pinus glabra FACW pineland daisy Chaptalia tomentosa FACW Hypericum gentianoides U pineweed Spigelia loganioides FACW pink-root Agarista populifolia FACW pipestem Eriocaulon spp. OBL pipewort pitcher-plant Sarracenia spp. OBL pitcher-plant, hooded Sarracenia minor FACW planer tree Planera aquatica OBL planetree, American Platanus occidentalis FACW **pleatleaf, fall-flowering** Nemastylis floridana FACW poison sumac Toxicodendron vernix FACW poisonwood Metopium toxiferum FAC **pond apple** Annona glabra OBL Lindera melissaefolia OBL pondberry pondlily, yellow Nuphar luteum OBL pondspice Litsea aestivalis OBL Dichondra caroliniensis FAC pony-foot Sapium sebiferum FAC popcorn tree Thespesia populnea FAC portia tree possum-haw Viburnum nudum FACW potatotree Solanum erianthum FACW **prairie-gentian** Eustoma exaltatum FACW **pride-of-Big-Pine** Strumpfia maritima FACW primrosewillow Ludwigia spp. OBL Forestiera acuminata FACW privet, swamp Melaleuca quinquenervia FAC queen's-delight, marsh Stillingia sylvatica var. tenuis FAC quillwort Isoetes spp. OBL ragwort, golden Senecio aureus OBL rainlily Zephyranthes atamasco FACW raspberry Rubus spp. FAC rattlebox; rattle-bush Sesbania spp. FAC rattlesnake master Eryngium yuccifolium FACW Bigelowia nudata FACW rayless golden-rod Morinda royoc FACW redgal redroot Lachnanthes caroliniana FAC Ammannia spp. OBL redstem rose myrtle, downy Rhodomyrtus tomentosus FAC Rosa palustris OBL rose, swamp Syzygium spp. FAC rose-apple **rose-gentian** Sabatia spp. FACW rose-gentian, Bartram's Sabatia bartramii OBL rose-gentian, coast Sabatia calycina OBL rose-gentian, large Sabatia dodecandra OBL Hibiscus aculeatus FACW rosemallow rosemallow, crimson-eved Hibiscus moscheutos OBL rosemallow, halberd-leaf Hibiscus laevis OBL rosemallow, scarlet Hibiscus coccineus OBL rosemallow, sea Hibiscus tiliaceus FAC rosemallow, swamp Hibiscus grandiflorus OBL rush Juncus spp. OBL rush, grassleaf Juncus marginatus FACW rush, path Juncus tenuis FAC rush, shore Juncus marginatus FACW

rush-featherling Pleea tenuifolia OBL rustweed Polypremum procumbens FAC sachsia Sachsia polycephala FACW saffron plum Bumelia celastrina FAC saltbush Baccharis halimifolia FAC saltbush, halberd-leaf Atriplex patula FACW Batis maritima OBL saltwort sandmat, spreading Euphorbia humistrata FACW sandspurry, saltmarsh Spergularia marina OBL sandwort, Godfrey's Arenaria godfreyi FACW savory, Brown's Micromeria brownei OBL sawgrass Cladium spp. OBL scaly-stem, Carolina Elytraria caroliniensis FAC scouring-rush Equisetum hyemale FACW Bartonia spp. FACW screwstem Baccharis halimifolia FAC sea myrtle Borrichia spp. OBL sea oxeve sea-blite Suaeda spp. OBL sea-lavender Limonium carolinianum OBL Sesuvium spp. FACW sea-purslane seaside mahoe Thespesia populnea FAC sebastian-bush, gulf Sebastiana fruticosa FAC **SEDGES**

baldrush Psilocarya spp. OBL Rhynchospora spp. FACW beakrush beakrush, Chapman's Rhynchospora chapmanii OBL Rhynchospora cephalantha OBL beakrush, clustered beakrush, few-flower Rhynchospora oligantha OBL beakrush, giant-fruited Rhynchospora megalocarpa U beakrush, Gray's Rhynchospora grayi U beakrush, Harper's Rhynchospora harperi OBL beakrush, horned Rhynchospora inundata OBL Rhynchospora macra OBL beakrush, large beakrush, millet Rhynchospora miliacea OBL beakrush, mingled Rhynchospora mixta OBL beakrush, narrow Rhynchospora stenophylla OBL beakrush, pinebarren Rhynchospora intermedia U beakrush, short-bristle Rhynchospora corniculata OBL Rhynchospora microcarpa OBL beakrush, southern beakrush, spreading Rhynchospora divergens OBL beakrush, swamp-forest Rhynchospora decurrens OBL beakrush, Tracy's Rhynchospora tracyi OBL black-sedge Schoenus nigricans FACW bogrush, black Schoenus nigricans FACW Scirpus spp. OBL bulrush dwarf-bulrush Hemicarpha spp. FACW fimbry Fimbristylis spp. OBL fimbry, annual Fimbristylis annua FACW fimbry, hairy Fimbristylis puberula FACW flatsedge Cyperus spp. FACW flatsedge, alternate-leaf Cyperus alternifolius OBL flatsedge, Asian Cyperus metzii FAC flatsedge, baldwin Cyperus globulosus FAC Cyperus reflexus U flatsedge, bentawn flatsedge, black Cyperus huarmensis FAC flatsedge, coastal-plain Cyperus cuspidatus FAC flatsedge, Drummond's Cyperus drummondii OBL flatsedge, epiphytic Cyperus lanceolatus OBL flatsedge, giant Cyperus giganteus FAC

Cyperus ovularis U

flatsedge, hammock Cyperus tetragonus U

flatsedge, globe

flatsedge, jointed Cyperus articulatus OBL flatsedge, marshland Cyperus distinctus OBL flatsedge, papyrus Cyperus papyrus OBL flatsedge, pinebarrenf Cyperus retrorsus FAC flatsedge, purple Cyperus rotundus FAC flatsedge, red-root Cyperus erythrorhizos OBL flatsedge, rough Cyperus retrofractus U Cyperus filiculmis U flatsedge, sandhill flatsedge, sheathed Cyperus haspan OBL flatsedge, variable Cyperus difformis OBL flatsedge, woodrush Cyperus entrerianus OBL flatsedge, yellow Cyperus esculentus FAC flatspike rush Abildgaardia ovata FACW Fimbristylis spp. OBL fringe-rush fringe-rush, annual Fimbristylis annua FACW fringe-rush, Vahl's Fimbristylis puberula FACW **halfchaff sedge** *Lipocarpha* spp. FACW hurricane-grass Fimbristylis spathacea FAC nut-grass, purple Cyperus rotundus FAC nut-grass, yellow Cyperus esculentus FAC nutrush Scleria spp. FACW sedge Carex spp. FACW sedge, bearded Carex comosa OBL sedge, bristly-stalk Carex leptalea OBL sedge, cypress-knee Carex decomposita OBL sedge, Elliott's Carex elliottii OBL Carex crinita OBL sedge, fringed sedge, hop Carex lupulina OBL sedge, Howe's Carex howei OBL sedge, large Carex gigantea OBL sedge, long Carex folliculata OBL sedge, Louisiana Carex louisianica OBL sedge, prickly bog Carex atlantica OBL sedge, raven-foot Carex crus-corvi OBL sedge, shallow Carex lurida OBL sedge, shoreline Carex hyalinolepis OBL sedge, stalk-grain Carex stipata OBL sedge, Walter's Carex walteriana OBL spikerush Eleocharis spp. OBL three-way sedge Dulichium arundinaceum OBL umbrella-sedge Fuirena spp. OBL white-top sedge, Everglades Dichromena floridensis FACW white-top sedge, giant Dichromena latifolia OBL Dichromena colorata FACW white-top sedge, starbrush Ludwigia spp. OBL seedbox Ludwigia hirtella FACW seedbox, hairy seedbox, headed Ludwigia suffruticosa FACW seedbox, savanna Ludwigia virgata FACW seedbox, seaside Ludwigia maritima FACW seepweed Suaeda spp. OBL seven-sisters Crinum americanum OBL shaggytuft Stenandrium floridanum FACW she-oak Casuarina spp. FAC shrimp plant Justicia brandegeana U silver-bell Halesia diptera FACW silverhead Philoxerus vermicularis FACW silverling Baccharis glomeruliflora FAC skullcap, blue Scutellaria lateriflora OBL skullcap, Florida Scutellaria floridana FAC skullcap, rough Scutellaria integrifolia FAC skullcap, South American Scutellaria racemosa OBL

skyflower Hydrolea spp. OBL **slimpod, eastern** Amsonia tabernaemontana FACW slimpod, stiff Amsonia rigida FACW **smartweed** *Polygonum* spp. OBL smartweed, silversheath Polygonum argyrocoleon U Alternanthera paronychioides FAC smooth chaff-flower **snakeherb, swamp** Dyschoriste humistrata FACW snakeroot, corn Eryngium aquaticum OBL **snakewood, Asian** Colubrina asiatica FAC **sneezeweed** Helenium spp. FACW **sneezeweed, pasture** Helenium amarum FAC Styrax americana OBL snowbell snowberry Chiococca spp. FAC Centella asiatica FACW spadeleaf Spanish needles Bidens bipinnata U **spatterdock** Nuphar luteum OBL speedwell, water Veronica anagallis-aquatica OBL Sphagnum spp. OBL sphagnum moss spicebush, northern Lindera benzoin FACW **spicebush, southern** *Lindera melissaefolia* OBL spider-lily Hymenocallis spp. OBL spiderwort, trailing Tradescantia fluminensis FAC spike-moss, meadow Selaginella apoda FACW Ludwigia hirtella FACW spindle-root spoon flower Peltandra spp. OBL spotflower, creeping Spilanthes americana FACW sprangle-top Leptochloa spp. FACW sprangle-top, tropic Leptochloa virgata FAC **spring-cress** Cardamine pensylvanica OBL spurge, Florida Euphorbia inundata FACW spurge, many-leaved Euphorbia polyphylla FACW squarestem Melanthera nivea FACW Hypericum hypericoides FAC St. Andrew's cross Hypericum spp. FACW St. John's-wort St. John's-wort, Atlantic Hypericum reductum U Hypericum nitidum OBL St. John's-wort, Carolina St. John's-wort, Chapman's Hypericum chapmanii OBL St. John's-wort, dotted Hypericum punctatum U St. John's-wort, Drummond's Hypericum drummondii U **St. John's-wort, Edison's** *Hypericum edisonianum* OBL St. John's-wort, four-petal Hypericum tetrapetalum FAC St. John's-wort, marsh Triadenum spp. OBL St. John's-wort, peelbark Hypericum fasciculatum OBL St. John's-wort, scrub Hypericum cumulicola U St. John's-wort, shrubby Hypericum prolificum U St. John's-wort, small-sepal Hypericum microsepalum U **St. John's-wort, smooth-bark** *Hypericum lissophloeus* OBL St. John's Susan Rudbeckia nitida FACW staggerbush, piedmont Lyonia mariana FACW stargrasses, yellow Hypoxis spp. FACW stitchwort, Godfrey's Arenaria godfreyi FACW Stokesia laevis FACW Stoke's aster storax Styrax americana OBL Crinum americanum OBL string-lily Piriqueta caroliniana FAC stripeseed **sugar-berry** Celtis laevigata FACW sumpweed, bigleaf Iva frutescens OBL sunbonnet Chaptalia tomentosa FACW **sundew, dwarf** Drosera brevifolia FACW sundew, Gulf coast Drosera tracyi OBL **sundew, pink** Drosera capillaris FACW

sundew, spoon-leaf Drosera intermedia OBL sundew, thread-leaf Drosera filiformis OBL sunflower, Florida Helianthus floridanus FAC sunflower, lakeside Helianthus carnosus FACW sunflower, muck Helianthus simulans FACW sunflower, southeastern Helianthus agrestis FACW sunflower, swamp Helianthus angustifolius FACW sunflower, wetland Helianthus heterophyllus FACW sunny bells, white Schoenolirion elliottii FACW sunny bells, yellow Schoenolirion croceum FACW **swamp-lily, southern** Crinum americanum OBL swamp-loosestrife Decodon verticillatus OBL swampprivet, eastern Forestiera acuminata FACW swampprivet, Florida Forestiera segregata FAC Hygrophila spp. OBL swampweed **sweet broom** Scoparia dulcis FAC Clethra alnifolia FACW sweet pepper bush Magnolia virginiana var. australis OBL sweetbay Liquidambar styraciflua FACW sweetgum sycamore, American Platanus occidentalis FACW tallow-tree, Chinese Sapium sebiferum FAC thistle, Leconte's Cirsium lecontei FACW thistle, Nuttall's Cirsium nuttallii FACW thistle, swamp Cirsium muticum OBL thoroughwort, marsh Eupatorium leptophyllum OBL thoroughwort, semaphore Eupatorium mikanioides FACW thoroughwort, white-bract Eupatorium leucolepis FACW thoroughworts Eupatorium spp. FAC tickseed, ciliate-leaf Coreopsis integrifolia FACW tickseed, Florida Coreopsis floridana FACW tickseed, Georgia Coreopsis nudata OBL Coreopsis leavenworthii FACW tickseed, Leavenworth's tickseed, sickle Coreopsis falcata FACW tickseed, southeastern Coreopsis gladiata FACW tickseed, tall Coreopsis tripteris FAC tickseed, Texas Coreopsis linifolia FACW Cliftonia monophylla FACW titi, black Cyrilla racemiflora FAC titi, swamp Ammannia spp. OBL toothcup toothcup Rotala ramosior OBL torchwood, black Erithalis fruticosa FAC touch-me-not, spotted Impatiens capensis OBL *Trema* spp. FAC trema tulip tree Liriodendron tulipifera FACW tupelo, ogeechee Nyssa ogeche OBL tupelo, swamp Nyssa sylvatica var. biflora OBL tupelo, water Nyssa aquatica OBL turtleweed Batis maritima OBL twinflower, swamp Dyschoriste humistrata FACW vanillaleaf; vanilla plant Carphephorus odoratissimus FAC **Venus' flytrap** Dionaea muscipula FACW vervain, sandpaper Verbena scabra FACW vetch. Florida Vicia floridana FACW vetch, four-leaf Vicia acutifolia FACW vetch, Ocala Vicia ocalensis OBL viburnum, possum-haw Viburnum nudum FACW viburnum, walter Viburnum obovatum FACW violet, edible Viola esculenta FACW violet, lance-leaf Viola lanceolata OBL Viola affinis FACW violet, Leconte's violet, primrose-leaf Viola primulifolia FACW

Virginia willow Itea virginica OBL water drop-wort Oxypolis spp. OBL Nymphoides spp. OBL water snowflake Nasturtium spp. OBL water-cress Planera aquatica OBL water-elm Cicuta spp. OBL water-hemlock water-hoarhound Lycopus spp. OBL Bacopa spp. OBL water-hyssop water-lily *Nymphaea* spp. OBL water-locust Gleditsia aquatica OBL Nelumbo spp. OBL water-lotus Websteria confervoides OBL water-meal water-parsnip Sium suave OBL water-plantain, subcordate Alisma subcordatum OBL waterpod Hydrolea spp. OBL water-poppy Hydrocleis nymphoides OBL water-primrose Ludwigia spp. OBL Callitriche spp. OBL water-starwort water-willow Justicia spp. OBL Myrica cerifera FAC wax myrtle waxweed, Columbia Cuphea carthagenensis FAC Cuphea aspera FACW waxweed, common wedgescale, swamp Sphenopholis pensylvanica OBL white-cedar, Atlantic Chamaecyparis thyoides OBL Trepocarpus aethusae FACW whitenymph wild coffee Psychotria spp. FAC wild corndog Typha spp. OBL wild dilly Manilkara bahamensis FAC wild petunia Ruellia caroliniensis FAC wild taro Colocasia esculenta OBL Ruellia brittoniana FAC wild-petunia, Britton's wild-petunia, night-flowering Ruellia noctiflora FACW willow Salix spp. OBL winterberry *Ilex verticillata* OBL witch-alder, dwarf Fothergilla gardenii FACW wood-nettle, Canada Laportea canadensis FACW wood-sage Teucrium canadense FACW woolly-berry Gaylussacia mosieri FACW yellow stargrasses Hypoxis spp. FACW vellow-cress Rorippa spp. OBL **yellow-eyed grass** *Xyris* spp. OBL yellow-eyed-grass, Carolina Xyris caroliniana FACW yellow-eyed-grass, Richard's Xyris jupicai FACW vellow-poplar Liriodendron tulipifera FACW Xanthorhiza simplicissima FACW vellow-root, shrubby yellowtop, clustered Flaveria trinervia FAC yellowtop, coastalplain Flaveria bidentis FAC vellowtop, Florida Flaveria floridana FACW yellowtop, narrowleaf Flaveria linearis FACW

Eclipta alba FACW

verba de Tajo

Recommended 5-Step Field Wetland Delineation Procedure

- 1. Identify the indisputable wetland area and the indisputable upland area.
- 2. In the area between the indisputable wetlands and uplands, identify the most landward boundary of where the <u>vegetation</u> meets A or B test criteria.
- 3. In the area between the indisputable wetlands and uplands, identify the most landward boundary of where hydrologic indicators are present.
- 4. Between the vegetation test boundary and the hydrologic indicator boundary, identify the most landward hydric soil boundary.
- 5. Applying the wetland definition and reasonable scientific judgment, evaluate and modify if necessary the most landward boundary of the wetland based on the A, B, C, or D tests delineated by the previous steps.

Required Equipment for the Implementation of Chapter 62-340, F.A.C.

Sharpshooter Shovel (minimum soil examination of 20 inch+)

Munsell Soil Color Charts

Hand Lens (10x-15x)

Soil survey map for inspection area

Soil knife

Spray bottle (misting)

Tape measure

Suggested Equipment for the Implementation of Chapter 62-340, F.A.C.

FDEP Data Form Guide

FDEP Chapter 62-340, F.A.C. Data Form

Appropriate plant identification manuals

Appropriate soil information documents

A copy of Chapter 62-340, F.A.C.

Florida Wetlands Delineation Manual

Compass

Camera with extra batteries

Towel

Pens and pencils

Permanent Markers – two colors preferably

GPS Units

Flagging tape

Pin flags

4-foot level

First Aid

Sunscreen

Insect Repellent

Plant presses

Auger

Waterproof equipment case