

TERRESTRIAL FAUNA STUDY

FORM GHANA, FOREST RESTORATION, TAIN II RESERVE

NOVEMBER 2021



CONTENTS

1	INTRO	ODUCTION	7
2	METH	HODOLOGY¶	9
	2.1	Avifaunal survey	
	2.1.1	Desktop research	
	2.1.2	2 Fieldwork	
	2.1.3	B Data analysis	
	2.2	Mammal survey	
	2.2.1	Active Sampling	11
	2.2.2	Passive Sampling	11
	2.2.3	B Interviews	
	2.3	Herpetofauna survey	11
	2.3.1	Desktop Assessment	11
	2.3.2	2 Active Sampling	12
	2.3.3	Adhoc sampling	
	2.3.4	Live Trapping	12
	2.3.5	5 Interviews	13
	2.3.6	6 Habitat Terminology	13
	2.3.7	Sampling	14
	2.3.8	8 Red Data Assessment	14
3	ASSU	JMPTIONS AND LIMITATIONS	15
4	BASE	ELINE CONDITIONS	16
	4.1	Location	16
	4.1.1	Local Climate	16
	4.1.2	2 Hydrological Setting	16
	4.2	Habitats analysis	
	4.2.1	Site Coverage	
	4.2.2	Broader Landscape	20
	4.2.3	B Local Landscape	20
5	RESU	JLTS AND DISCUSSION	25



	5.1	Avifauna		25
	5.1.1	National		25
	5.1.2	Regional to Local Context		25
	5.1.3	Avifaunal Guilds		31
	5.1.4	Species of Conservation Concern		31
	5.1.5	Indicator species		33
	5.2	Mammals		34
	5.2.1	National to regional context		34
	5.2.2	Local context		35
	5.2.3	Species of Conservation Concern		37
	5.3	Herpetofauna		41
	5.3.1	Reptiles		42
	5.3.2	Amphibians		44
	5.4	Invertebrates		48
	5.4.1	Odonata		48
6	CURF	RENT IMPACTS AND HABITAT QUALITY		52
	6.1	Management and mitigation plans for stressors		54
	6.2	Current habitat sensitivity and importance		54
7	MON	IITORING PLAN		56
	7.1 to supp	Management and monitoring plans to enhance or maintain conservation areas i.e. l ort the fauna individuals and populations	•	
	7.2 definec	Management and monitoring plans to enhance or maintain fauna biodiversity Error!	Bookmark	not
8	REFE	RENCES		65

LIST OF TABLES

Figure 1-1: Local setting of the Project	8
Figure 2–1: Examples of some of the active and passive sampling techniques employed during the field sur A) Bat acoustic surveys using ultrasonic bat detector; B) Motion cameras; C) Mist net; D) installing array tra	• •
Figure 2–2: Diagram of trap array and examples of each trap element	13
Figure 2–3: Photographs of the four trap arrays: A) A2; B) A4; C) A1; D) A3	13



Figure 4-1: Temperature and Rainfall distribution for the project area	16
Figure 4-2: Field coverage	19

Figure 4-4: Representative aerial habitat photos for the project area. A) Control site in Asukase Forest Reserve showing logged forest; B) Disturbed forest with a broken upper canopy layer; C) Disturbed forest lacking emergent canopy cover; D) Belt of riparian forest; E) Forest in early to mid succession; F) Habitat mosaic including forest in early to mid succession (currently wooded savanna) and bushland areas; G) Teak plantation block ...24

Figure 5–10: White-lipped Frog (Amnirana albolabris)41

Figure 5–14: Examples of amphibian species detected during the survey: A) Broad-banded Grass Frog (Ptychadena bibroni), B) Green Tree Frog (Leptopelis viridis), C) Ridged Puddle Frog (Phrynobatrachus plicatus),



D) Snoring Puddle Frog (Phrynobatrachus natalensis), E) Dotted Reed Frog (Hyperolius guttulatus), F)	Striped
Spiny Reed Frog (Afrixalus dorsalis)	47

LIST OF FIGURES

-	ualitative disturbance categories with associated forest conditions (adapted from Tchouto (2004)) 						
Table 2-2: Re	ed Data Categories used in this report (IUCN, 2010)15						
Table 4-1: Lo	ocal habitats identified for the Project Area20						
Table 4-2: Di	sturbance levels and conditions of local habitats identified for the Project Area22						
Table 5-1	Top 20 most abundant avifauna observed in the Tain II Reserve during the current survey27						
Table 5-2 Shannon's H	Summary of the avifaunal diversity of each habitat (ranked from highest to lowest) as indicated by 29						
Table 5-3	Present and potentially occurring conservation important avifauna						
Table 5-4	Biome restricted avifauna known to occur in the Tain II Reserve						
Table 5-5	Mammal species recorded during the current survey						
Table 5-6	Present and potentially occurring mammal SCC						
Table 5-7	Reptile species recorded during the current survey43						
Table 5-8	Present and potentially occurring reptile SCC43						
Table 5-9	Amphibian species recorded during the current survey44						
Table 5-10	Present and potentially occurring amphibian SCC47						
Table 5-11	Present and potentially occurring amphibian SCC48						
Table 5-12: Habitat preferences and sensitivity of dragonfly species recorded during the survey							
Table 5-13: Odonata SCC previously recorded within Ghana51							
Table 6-1: St	Table 6-1: Stressor A - Exploitive activities52						
Table 6-2: St	Table 6-2: Stressor B - Inappropriate management						
Table 6-3: Stressor C - Pest and problem species							



Table 6-4: St	ressor D - Mass movement of material in/out of habitats	53
Table 6-5: Mi	itigation recommendations	
	Fauna monitoring plan for forest restoration efforts in the Tain II Reserve	



1 INTRODUCTION

HCV Africa was approached by Ms Rosa Diemont, the Manager of Landscape Restoration Programme for Tain II Forest Reserve in Ghana to conduct a biodiversity baseline study to update and amend the existing studies completed in 2018. The approach presented in this document and specifically the field survey methodologies are in line with international best practices such as the International Finance Corporation Performance Standard 6 (IFC PS6) and High Conservation Value (HCV) methodologies.

The landscape restoration program for Tain II forest reserve is an initiative of Form International and Form Ghana and is active in the transitional zone between the humid forested ecozones and the savannah zone of Ghana, in and around the Tain II Forest Reserve. The Forest Reserve is located in the Berekum District, Western Ghana and has been previously described as a "highly degraded forest". To support Ghana in sustainable forest management, FORM Ghana (Form) is leading private international funding programmes to develop forest plantation in the reserve, which previously hosted some significant tropical rainforest fragments of the Upper Guinea Forest Ecosystem.

Form Ghana manages forest plantations and have actively restored approximately 12,000 hectares of degraded Forest within their 20 000 ha lease area ¹. The project area is located approximately 45 km northwest of Sunyani Town, Ghana (Figure 1-1). The assessment focussed around the fauna biodiversity within the remnant natural forest patches and natural forest restoration areas within the Tain II Forest Reserve.

¹ https://forminternational.nl/portfolio/form-ghana/



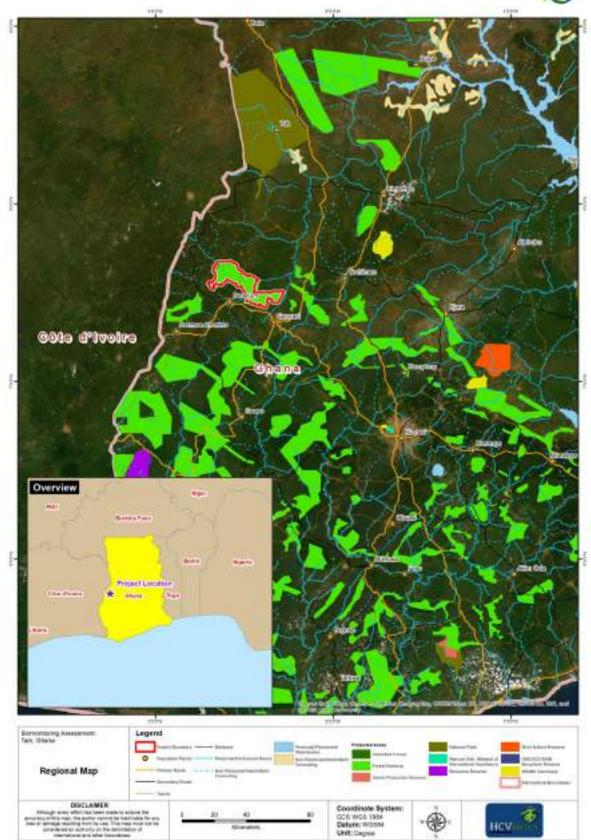


Figure 1-1: Local setting of the Project



2 METHODOLOGY¶

Desktop studies and research on fauna for the Project, broader landscape and provincial ecology included:

- Global Biodiversity Information Facility (GBIF) database, for point-based distribution data that formed the basis on which expected species lists were expanded on.
- IUCN (2018) International Union for Conservation of Nature (IUCN) Red List of Threatened Species
- GIS data sets used included the following:
 - Mayaux et al. (2004) A new land cover map of Africa for the year 2000;
 - Arino et al. (2012) GlobCover 2009 land cover map;
 - o Sayre et al. (2013) A New Map of Standardized Terrestrial Ecosystems of Africa;
 - o Olson et al. (2001) Terrestrial ecoregions of the world: a new map of life on Earth; and
 - IUCN (2018) Spatial datasets for distribution of fauna species according to the International Union for the Conservation of Nature (IUCN).
 - Sentinel satellite imagery is procured from the European Space Agency (ESA) via Amazon S3². The botanist also used:
 - National Aeronautics and Space Administration (NASA) Shuttle Radar Topography Mission (SRTM) (V3.0, 1 arcsec resolution); and
 - o Digital Elevation Model (DEM) (United States Geological Survey (USGS) Earth Explorer website³).

The use of GBIF to create an expected species list likely inflates the expected species list due to inclusion of habitat types possible to the AOI but not actually present in the AOI. Thus, the species lists expected should be refined after the planned site survey based on species-specific habitat requirements along with a good understanding of the habitat types and quality in the AOI.

Basic terrain analysis was performed on the DEM using the SAGA GIS software that encompasses slope and channel network analyses to detect hillslopes and potential drainage lines. Drainage channels produced from the DEM are classified according to their branching complexity or Strahler Order where a Strahler Order of five is normally used as the threshold for detecting a channel (Strahler, 1957).

A supervised semi-automatic classification is performed by defining Regions of Interest (ROI) and performing a maximum likelihood classification. The resulting habitats are interpreted in conjunction with the results from the terrain analysis, these adjusted manually, where needed.

Fieldwork was conducted over a five-day period during the wet season wet season (13-17 October 2021). Surveys involved a combination of both active (point counts, opportunistic sampling and live trapping) as well as passive (traps and motion cameras) sampling techniques. The conservation status of present and potentially occurring species was based on the IUCN Red List of threatened species (IUCN, 2021).

² http://sentinel-pds.s3-website.eu-central-1.amazonaws.com/

³ http://earthexplorer.usgs.gov/





Figure 2–1: Examples of some of the active and passive sampling techniques employed during the field survey; A) Bat acoustic surveys using ultrasonic bat detector; B) Motion cameras; C) Mist net; D) installing array trap

2.1 Avifaunal survey

2.1.1 Desktop research

Prior to fieldwork a desktop research was conducted on the available literature for the region and its potentially occurring species. Key literary sources included:

- Sinclair and Ryan (2010), primarily for distribution and taxonomic ordering but also habitat preferences and migratory status.
- Baidu et al. (2001), for information on biome-restricted species and general information on the country's birdlife.
- Lepage (2021) for the national inventory. Taxonomy and nomenclature were based on Clements, (2021).
- The IUCN Red List of threatened species (IUCN, 2021), for the conservation status and nomenclature of the various species.

2.1.2 Fieldwork

Sampling consisted of standardized point counts as well as random diurnal and nocturnal incidental surveys. Standardized point counts (following Buckland et al. 1993) were conducted to gather data on the species composition and relative abundance of species within the three broad habitat types identified within the concession. Each point count was run over a 5 min period. The horizontal detection limit was set a 100 m. At each point the observer documented the date, start time and end time, habitat, numbers of each species, detection method (seen or heard), behavior (perched or flying) and flight direction and general notes on habitat and nesting suitability for conservation important species. To supplement the species inventory with cryptic and illusive species that may not have been detected during the rigid point count protocol, diurnal and nocturnal incidental searches were conducted. This involved the opportunistic sampling of species between point count periods, river scanning, spotlighting and road cruising.

2.1.3 Data analysis

Point count data was arranged into a matrix with point count samples in rows and species in columns. The table formed the basis of the various subsequent statistical analyses. This data was first used to generate a species



accumulation curve to assess sampling adequacy. Random accumulation was assumed over 100 permutations. Next, to distinguish similarities / differences in the species composition between the four identified avifaunal habitats the matrix was converted into a Bray-Curtis dissimilarity matrix and used to generate a two-axis non-metric multidimensional scaling (NMDS) ordination. Thirdly count data were used to establish dominant species and calculate the diversity of each habitat. Shannon's Diversity Index H was the metric used to estimate diversity. All statistical analyses were performed in the R statistical environment.

2.2 Mammal survey

2.2.1 Active Sampling

2.2.1.1 Opportunistic Sampling

Between checking traps, most mammal survey time was spent actively searching for species, particularly those of conservation concern (SCC), by looking in key habitats (otherwise known as target species searches). Incidental observations were made while traversing the site. Mammals were detected from visual observations, tracks, droppings, burrows and any other signs of their presence. Spotlighting during slow night drives was used to detect crepuscular and nocturnal species.

2.2.1.2 Mist netting for bats

A specialized ultra-fine gauge, 6 m mist net was installed on two occasions one in the Tain II reserve and once in the Asukese Forest Reserve. The net was erected at sunset and was monitored constantly for three hours thereafter. An ultrasonic time expansion bat detector was left running aside the net for the duration of the mist netting.

2.2.1.3 Live trapping for small terrestrial mammals

Live trapping was conducted for small mammals using Sherman traps. Trapping of small mammals was conducted at one site within the AOI. Traps were installed in locations where trapping success was expected to be highest. The small mammal trapping sites consisted of a series of collapsible stainless-steel Sherman traps, spaced at approximately 25 m intervals. Each Sherman trap was covered by plant material to provide shade and baited (daily, if necessary) with a mixture of peanut butter, oats, canola oil and syrup.

2.2.2 Passive Sampling

Passive sampling involved the use of motion sensitive cameras and acoustic recordings at various locations within the project area. Motion-sensitive cameras were deployed along paths, streams and road junctions deemed likely to channel local wildlife to detect shy, cryptic and / or illusive species. Cameras were baited.

2.2.3 Interviews

Select members of the local community (hunters and elders) were interviewed to glean as much local knowledge on mammals as possible. Questions centered on establishing presence / absence of SCC species, location of observed SCC, date / time last seen, approximate numbers, uses, opinions and superstitions regarding mammals.

2.3 Herpetofauna survey

2.3.1 Desktop Assessment

The desktop assessment involved the collation all relevant data and literature as pertaining to the occurrence of amphibian and reptile species, particularly those of conservation concern (SCC) in the region. The main aim of the desktop analysis was to establish potential site sensitivity, level of assessment / field protocol and to inform target species searches for Species of Conservation Concern (SCC). The conservation status of herpetofauna was obtained from the IUCN Red List of Threatened Species (IUCN 2021). Important resources used in the desktop assessment included:



- Channing and Rödel (2019) A comprehensive field guide to the amphibians of Africa. Used for identification, nomenclature, taxonomy and natural history information of present and potentially occurring amphibians.
- iNaturalist (2021). Global online biodiversity portal. Used for species information, identifications and submissions of records of reptiles and amphibian on site.
- IUCN (2021). Global red list. Used secondarily for distribution ranges and species conservation status
 of both reptiles and amphibians.
- Channing (2001). Comprehensive book on the frogs of Central and Southern Africa. Used secondarily to aid identification of amphibians.
- Trape et al. (2012). Used as primary resource for identification and distribution of lizards (includes chameleons, geckos, skinks and varanids)

2.3.2 Active Sampling

The majority of fieldwork time was spent actively sampling. This involved four main survey approaches which are detailed below.

2.3.2.1 Timed Diurnal and Nocturnal Habitat Searches

This involved searching as many representative portions of each main habitat type as possible while recording the location and time spent doing so. Searches involved looking under rocks and bark, in tree holes, scraping debris, spotlighting in rock crevices, burrow investigations, looking for shedding's and eggs and photographing herpetofauna from a distance with a telephoto lens. Due to the secretive and often nocturnal nature of many herpetofauna species this protocol was repeated at night.

2.3.2.2 Timed Nocturnal Amphibian Counts

Amphibian diversity represents a good surrogate for habitat integrity. This together with the vocal and congregatory nature of amphibians makes them a prime candidate for more rigid and quantifiable survey protocols that are otherwise difficult to achieve for reptiles within the timeframes typically associated with basic assessments. Sampling at each site was performed for a similar duration of time. Numbers of each detected species were recorded together with the method of detection (heard or seen). The walked length / position as well as the duration of the search was recorded along with prevailing weather conditions, habitat type, photographs and impacts.

2.3.3 Adhoc sampling

All herpetofauna detected in the time between the above-mentioned sampling protocols were be considered adhoc incidental records. This included all observations made while road cruising at night (driving at slower speeds on surrounding roads). Additionally, other members of the biodiversity specialist team actively participated in reporting / documenting any incidental observations of herpetofauna (photographs, GPS points).

2.3.4 Live Trapping

Reptiles are one of the more challenging biodiversity groups to monitor. They are cryptic, illusive and notoriously difficult to detect. As such considerable effort was initially invested on passive sampling. This involved the installation and checking of four array trap arrays. Each array trap consisted of three 8 m long drift fences arranged in the shape of a "Mercedes" sign. Each of the three arms of the array was fitted with two funnel traps on either side of the fence such that there were six funnel traps per array. In addition, pitfall traps were installed at each end as well as in the centre of the array. Each pitfall and funnel were covered.

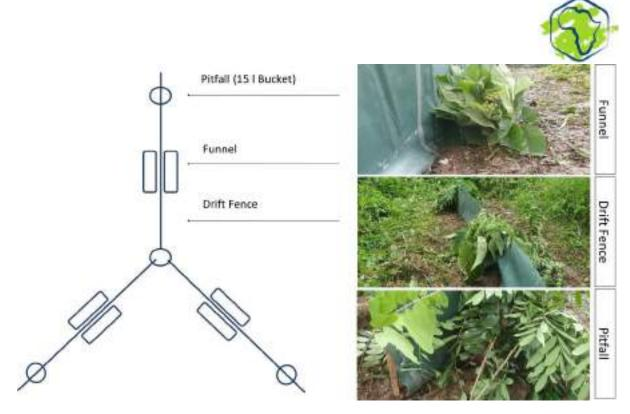


Figure 2–2: Diagram of trap array and examples of each trap element



Figure 2–3: Photographs of the four trap arrays: A) A2; B) A4; C) A1; D) A3

2.3.5 Interviews

Select members of the local community (hunters and elders) were interviewed to glean as much local knowledge on herpetofauna as possible. Questions centered on establishing presence / absence of SCC species, location of observed SCC, date / time last seen, approximate numbers, uses.

2.3.6 Habitat Terminology

"Primary forest" or "virgin forest" are terms often used to describe forests that have not been disturbed through anthropogenic activity (Voorhoeve, 1965; Hall & Swaine, 1981). Hall & Swaine presented two arguments against this usage, namely that such forests are unlikely to exist in Africa and that natural disturbance (e.g., tree fall) is often hard to distinguish from forest changes due to anthropogenic disturbances. They therefore use the term "primary" to differentiate forests with a high and more or less closed canopy from "secondary" forests consisting of a more broken canopy with a well-defined lower and tangled undergrowth layer. They further imply that



secondary forest species are mostly absent from primary forest, but that primary forest species may be present in secondary forest. Estimates suggest that the successional period from pioneer to mature high forest can last between 300 and 400 years (Voorhoeve, 1965).

Conventional terminology refers to primary forest as undisturbed forest. In the strict definition of primary forest, no such forest patches were recorded or are expected to occur in the AOI. Although areas of closed evergreen forest were observed by the HCV Africa biodiversity team, these have been impacted by anthropogenic activities (e.g. logging and charcoal production) and are moderately to severely disturbed forest patches that lack continuous upper stratum. The forest patches in the AOI are mostly closed evergreen forest patches embedded in degraded secondary forest patches.

Habitats for this assessment are assessed and classified into two parent categories namely "Natural" and "Modified" habitats and follows the definitions used by the IFC (IFC GN6 (2019)⁴):

- Natural habitats as "areas composed of viable assemblages of plant and/or animal species of largely native origin, and/or where human activity has not essentially modified an area's primary ecological functions and species composition"; and
- Modified habitats are "areas that may contain a large proportion of plant and/or animal species of non-native origin, and/or where human activity has substantially modified an area's primary ecological functions and species composition".

In line with the IFC definitions, all areas in AOI comprising obvious secondary regrowth (e.g., bush that has grown after forest clearance) were assigned to modified habitats. In addition, natural habitats are assigned a qualitative disturbance level ranging from Very Low to Very High (Table 2-1). The rationale behind this is to identify natural habitats that may be vulnerable to conversion into modified habitat.

Table 2-1: Qualitative disturbance categories with associated forest conditions (adapted from Tchouto (2004))

Disturbance class	Forest/Stream condition	Summary description		
Very low	Excellent	Virtually undisturbed		
Low	Good	Less than 25% disturbed		
Moderate	Slightly degraded	25-50% disturbed		
High	Mostly degraded	More than 50% disturbed		
Very high	Very poor	Farmland and/or areas close to being modified		

2.3.7 Sampling

The assessment was conducted over a single season by traversing the site on foot and by vehicle. Based on preliminary interpretation of satellite imagery, sampling sites were selected that were, by the ecologists, perceived as being ecologically sensitive. The focus of the field survey was to obtain coverage and navigate to as many target areas as time and access permitted.

2.3.8 Red Data Assessment

The following parameters were used to assess the Probability of Occurrence of each Red Data species in the observed and expected species lists of fauna:

Habitat requirements (HR) – Most Red Data fauna have very specific habitat requirements and the
presence of these habitat characteristics in the Project Area was evaluated.

⁴ Guidance Note 6 Biodiversity Conservation and Sustainable Management of Living Natural Resources (IFC, 2019)



- Habitat status (HS) The status or ecological condition of available habitat in the area is assessed.
 Often a high level of habitat degradation prevalent in a specific habitat will negate the potential presence of Red Data species (this is especially evident in wetland habitats).
- Habitat linkage (HL) Movement between areas for breeding and feeding forms an essential part of the existence of many species. Connectivity of the Project Area to surrounding habitat and the adequacy of these linkages were evaluated for the ecological functioning of Red Data species habitat in the Project Area.

Probability of occurrence is presented in four categories, namely:

- 1 = Present (recorded on site)
- 2 = High
- 3 = Moderate
- 4 = Unlikely

The IUCN Red Data categories that were used for the status identification of fauna:

Table 2-2: Red Data Categories used in this report (IUCN, 2010)

Category		Description			
Extinct	(EX)	No known individuals remaining.			
Extinct in the Wild	(EW)	Known only to survive in captivity.			
Critically Endangered	(CR)	Extremely high risk of extinction in the wild.			
Endangered (EN)		High risk of extinction in the wild			
Vulnerable (VU)		High risk of endangerment in the wild.			
Near Threatened (NT)		Likely to become endangered soon.			
Least Concern (LC)		Lowest risk. Does not qualify for a more at-risk category.			
Data Deficient (DD)		Not enough data to assess its risk of extinction.			
Not Evaluated (NE)		Has not yet been evaluated against the criteria.			

The online IUCN database was referenced to identify Red Data species and their various threat status categorisations as well as their known distribution range.

3 ASSUMPTIONS AND LIMITATIONS

- It is assumed that all third-party information obtained (e.g. spatial data) and discussed, is correct at the time of writing this report;
- The biodiversity surveys conducted to date have only assessed areas that are accessible and therefore already compromised ecologically (to some extent), due mostly to influences of local people (subsistence agriculture, timber logging etc). In addition, the region is very poorly surveyed with limited good literature references with any reliability;
- Some of the habitats found in the Project Area did not undergo sampling with the same scientific methods as others. This limitation is axiomatic to a study such as this one, where field related limitations such as poor access (due to roads or vegetation), distance to sites and available time dictate the methods applied. However, impacts as a result of the project on this area can be predicted with a moderate degree of confidence and monitoring during construction and operation are therefore recommended to allow for an adaptive management approach; and
- As no other high resolution multi-spectral imagery was available for the Project Area, the spatial resolution
 of imagery used in the classification of habitat types is limited to the 10 and 20 m pixel size as provided by
 Sentinel 2 imagery. However, habitat delineations (specifically the riparian forests) within the main project
 area were refined with a terrain analysis using 30m SRTM data.

0

4 BASELINE CONDITIONS

4.1 Location

The Project is in the vicinity of the town Berekum, approximately 45km by road, northwest of Sunyani Town.

4.1.1 Local Climate

The long rainy season starts March and ends in June, with the second short rainy season between September and October. The monthly mean rainfall of the project area is presented in Figure 4-1.

The mean minimum and maximum temperatures are presented in Figure 4-1. The highest temperatures are recorded during February, and March with a temperature of 34.8 °C during the day and 22.7 °C at night time). The coldest temperatures are recorded during August with average minimum temperature of 28.2 °C during the day and 21.2 °C at night. On average the standard deviation between the different months of a year is reasonably low resulting in a generally stable climate.



Figure 4-1: Temperature and Rainfall distribution for the project area

4.1.2 Hydrological Setting

Based on the reviewed desktop information, the rivers in the Project Area are likely to comprise of tropical lowland rivers with gallery riparian forest.

The rainfall patterns and subsequent hydrological flood regime is typical of the Tropical Transitional dahomean sub-type hydrological region which results in two distinct flooding periods that occur between March and June and September to October with very dry conditions between November and March (Figure 5–2 and Figure 5–3).



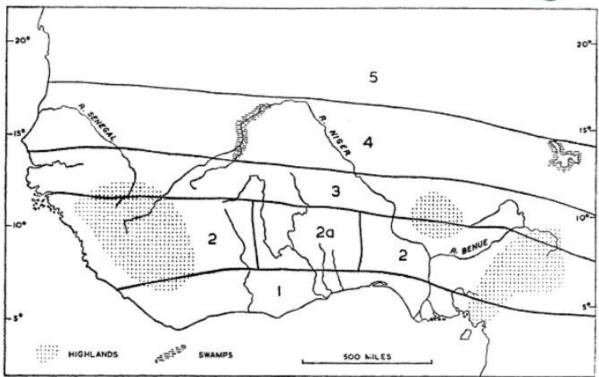


Figure 5–2: Hydrological regions of West Africa. 1 – Equatorial type; 2 – tropical transitional type; 2a – Tropical transitional, dahomean sub-type; 3 – classical tropical type; 4 Sahelian type, 5 Desert and Sub-desert type

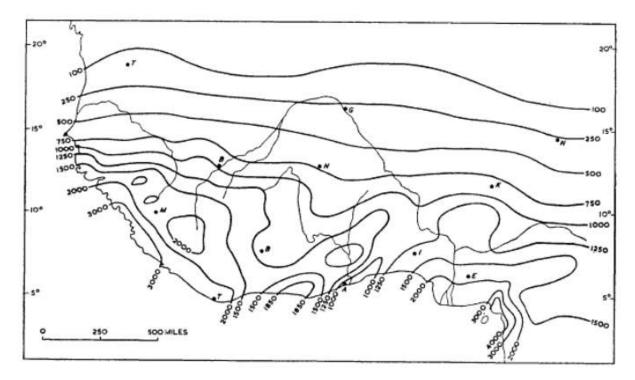


Figure 5–3: Mean annual rainfall in West Africa in millimeters (Ledger, 1964)



4.2 Habitats analysis

This section presents the habitat analysis for the Project Area, as follows:

- Section 4.2.1–field survey coverage of the assessment;
- Section 4.2.2 the broader landscape (terrestrial ecosystems of African and the world); and
- Section 4.2.3 the local landscape comprises three major realms (i.e., terrestrial, freshwater (i.e. aquatic), and freshwater-terrestrial (i.e. transitional aquatic-terrestrial interface) which have been sub-divided into 10 ecosystem functional groups (EFG) types comprising eight natural habitat types and 2 modified habitat types.

4.2.1 Site Coverage

A field survey was performed over a period of 5 days from 12th to 16th of October 2021 where the faunal aspects of the Project Area were evaluated (Figure 4-2).

A medium level of confidence for the presence or absence assessment of SCC occurring in the Project Area was achieved. The likelihood of occurrence for SCC not recorded during the assessment was also based on known records for the region as well as the presence of suitable habitat.



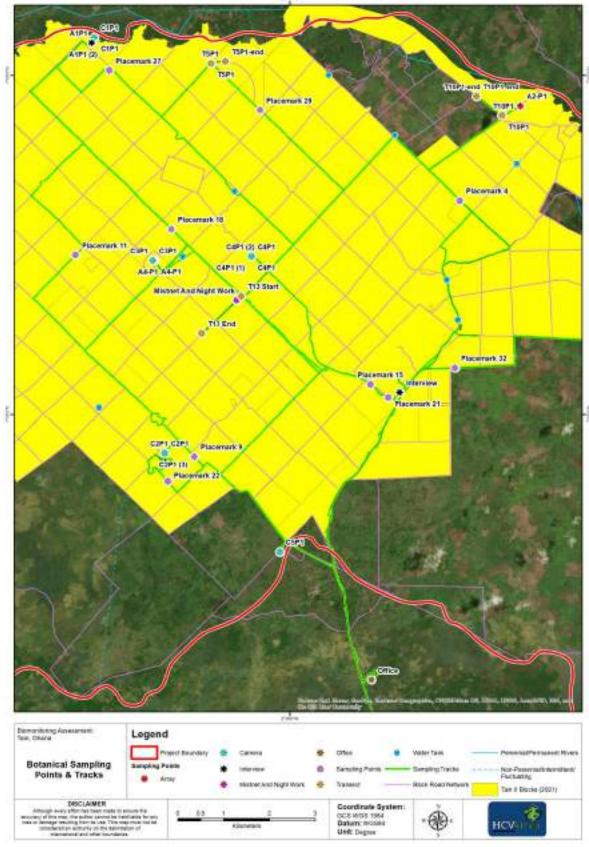


Figure 4-2: Field coverage



4.2.2 Broader Landscape

Africa Terrestrial Ecosystems (Sayre et al., 2013)

According to Sayre, et al. (2013), the Project Area forms part of two macro-ecosystems namely the Guineo-Congolian Evergreen & Semi-Evergreen Rainforest and West-Central African Mesic Woodland & Savanna ecosystems.

The Guineo-Congolian Evergreen & Semi-Evergreen Rainforest macrogroup type is "formed by broadleaf evergreen forest communities that can attain 30-40 m in height, occurring from the coasts of Western Africa to the Central Congo basin (Guinea through Nigeria, Cameroon, Gabon, Congo and DRC)."

The West-Central African Mesic Woodland & Savanna macrogroup "corresponds to the savanna types occurring in the north of the Congo Basin and on to Western Africa, within an annual precipitation range from 800-1500 mm; the dry season lasts several months, and the mean annual temperature is 26-29 degrees C. The types vary from very open to more closed woodlands and shorter bushlands. Among the dominant woody species are Anogeissus leiocarpus and Anogeissus spp., accompanied by Acacia spp., Balanites aegyptiaca, Combretum glutinosum, Commiphora africana, Prosopis africana, Tamarindus indica, and Ziziphus mucronata (White 1983). Wetter woodlands, usually distributed to the south of the range of this type, include Afzelia africana, Burkea africana, Combretum spp., and Terminalia spp. and Isoberlinia woodland. The most common grass genus is Hyparrhenia, which grows very tall."

Terrestrial Ecoregions of the World

According to Olson (2001), the Tain II forms part of the Eastern Guinean Lowland Forest ecoregion. This ecoregion contains comparatively less endemic fauna and flora species than the Western Guinean Lowland Forest ecoregion and is regarded as a Critical/Endangered ecoregion on a global scale according to the World Wide Fund for Nature (WWF; [Lebbie, 2016]). Canopy trees within this ecoregion are frequently 30 m tall, with emergents reaching heights greater than 40 m. However, the density and species diversity of trees per hectare are generally regarded as low. Embedded within the main moist evergreen and semi-deciduous forests of the Eastern Guinean Lowland Forest ecoregion, are swamp and riparian forests. Degraded secondary growth because of slash-and-burn agriculture, known as 'farmbush', is becoming an increasingly dominant vegetation type and was observed throughout the AOI.

4.2.3 Local Landscape

Three major realms occur in the Project Area namely, terrestrial, freshwater and the freshwater-terrestrial (i.e. transitional aquatic-terrestrial interface). These realms were subdivided as part of the GIS analysis into 9 ecosystem functional groups (EFG) (). The IFC classification, level of disturbance and current condition of these EFG's are summarised in Table 4-2. The delineation and extent of the EFG's and the IFC classification of these are indicated in Figure 4-3.

The remnant natural vegetation patches in the AOI can be classified as a mosaic between tropical/sub-tropical forests and savanna. Edaphic habitat types in the AOI include flooded forests and floodplain marshes which follow the drainage lines embedded in the lowland forests and savannas. These edaphic habitats represent the aquatic-terrestrial ecosystems and play significant roles in the local fauna biodiversity.

Group	Biome	Realm	Habitat	Forest successional stage	Description
Seasonal upland streams	Rivers and streams biome	Freshwater	Forest streams	N/A	Rivers and streams with clear signs of recent disturbance. Disturbance levels range from low in areas with good riparian buffers and canopy cover and limited sedimentation to areas with riparian zones cleared of

Table 4-1: Local habitats identified for the Project Area



	1	1	1		famatuith dann sinns af
					forest with clear signs of
Seasonal lowland	Rivers and	Freeburgton	Divers	A1/A	sedimentation.
		Freshwater	Rivers	N/A	Rivers and streams with clear
rivers	streams				signs of recent disturbance.
	biome				Disturbance levels range from
					low in areas with good riparian
					buffers and canopy cover and
					limited sedimentation to areas
					with riparian zones cleared of
					forest with clear signs of
					sedimentation.
Tropical/Subtropical	Tropical-	Terrestrial	Intact	Disturbed	Forests with large areas of
lowland rainforests	subtropical		forest/	forest	recent degradation consisting of
,	forests		disturbed		a highly patchy and disrupted
	biome		forests		canopy layer. A continuous
	Diome		<i>JOIOIOIOIOIOIOIOIOIOIOIOIOIOIOIOIOIOIOIOIOIOIOIOIOIOIOIOIOIOIOIOIOIOIOIOIOIOIOIOIOIOIOIOIOIOIOIOIOIOIOIOIOIOIOIOIOIOIOIOIOIOIOIOIOIOIOIOIOIO<i>IOIOIOIOIOIOIOIOIOIOIOIOIOIOIOIOIOIOIOIOIOIOIOIOIOIOIOIOIOIOIOIOIOIOIOIOIOIOIOIOIOIOIOIOIOIOIOIOIOIOIOIOIOIOIOIOIOIOIOIOIOIOIOIOIOIOIOIOIOIOIOIOIOIOIOIOIOIOIOIOIOIOIOIOIOIOIOIOIOIOIOIOIOIOIOIOIOIOIOIOIOIOIOIOIOIOIOIOIOIOIOIOIOIOIOIOIOIOIOIOIOIOIOIOIOIOIOIOIOIOIOIOIOIOIOIOIOIOIOOIOOIOOOOOOOOOOOOO</i></i>		stand of trees at least 10 m tall,
					their crowns interlockings.
Tropical/Subtropical	Tropical-	Terrestrial	Forest/	Forest early	Former subtropical or tropical
		Terrestriai	Forest/		
dry forests and	subtropical		savanna	mid/succession	forest that has been extensively
thickets	forests				cleared or impacted by human
	biome				activities. Often there is some
					degree of regeneration or there
					are small fragments of forest
					remaining. Includes mostly
					forest types between the
					plantation blocks; characterized
					by dominance of introduced
					tree, shrub and herb species.
Trophic savannas	Savannas	Terrestrial	Savanna	Forest early	Land covered with grasses and
	and	. en countai	Carama	mid/succession	other herbs, with woody plants
	grasslands			may succession	covering between 10 and 40 per
	biome				
Annual grandanda	Intensive	Terrestrial	Agricultural	Bare/open	cent of the ground.
Annual croplands		Terrestriai	Agricultural		Includes cereal fields, rice
	land-use		fields	ground	paddies, perennial crops,
5 4 4	biome			- /	orchards and groves
Plantations	Intensive	Terrestrial	Plantations	Teak	Plantations are intentionally
	land-use				planted crops, on large scales,
	biome				usually for uses other than
					cereal production or pasture.
Urban and industrial	Intensive	Terrestrial	Urban	Bare/open	Occurs throughout the world.
ecosystems	land-use			ground	Usually metropolitan and
	biome			-	commercial areas dominated by
					asphalt, concrete and roof.
					Includes buildings, lawns and
					parks.
Derived semi-natural	Intensive	Terrestrial	Savanna	Forest early	Semi-natural' grasslands and
pastures and old	land-use	rerrestriur	Savanna	mid/succession	open shrublands, which arose
•				mu/succession	
fields	biome				following the removal of
					historical woody elements
					(either forest or savanna
					species). Consist of a
					combination of indigenous and
					exotic species. Mostly cultivated
	1				grasslands and shrublands in
			1		fields under annual cultivation.
					-
					In varying stages of cultivation
					In varying stages of cultivation and/or fallow land. Includes
					In varying stages of cultivation and/or fallow land. Includes secondary grasslands that have
					In varying stages of cultivation and/or fallow land. Includes secondary grasslands that have regenerated as a result of
					In varying stages of cultivation and/or fallow land. Includes secondary grasslands that have



Tropical flooded forests and peat	Palustrine wetlands	Terrestrial- Freshwater	Riparian forest	Riparian forest	Forests with considerable areas of recent and past disturbance,
forests	biome				ranging from areas with contiguous intact canopy to predominantly patchy forest with a heavily disrupted canopy to areas that have been converted on large scales for subsistence farming, with
					limited ecologically viable forest patches remaining.

Table 4-2: Disturbance levels and conditions of local habitats identified for the Project Area

Group	Habitat	IFC Habitat	Disturbance level	Forest/stream condition	
Seasonal upland streams	Forest streams	Natural	Moderate to very high	Slightly degraded to very poor	
Seasonal lowland rivers	Rivers	Natural	Moderate to very high	Slightly degraded to very poor	
Tropical/Subtropical lowland rainforests	Intact forest/ disturbed forests	Natural	Moderate to high	Slightly degraded to poor	
Tropical/Subtropical dry forests and thickets	Forest/ savanna	Natural	Moderate to very high	Slightly degraded to very poor	
Trophic savannas	Savanna	Natural	High to very high	Poor to very poor	
Annual croplands	Agricultural fields	Natural	Very high	Very poor	
Plantations	Plantations	Modified	N/A	N/A	
Urban and industrial ecosystems	Urban	Modified	N/A	N/A	
Derived semi-natural pastures and old fields	Savanna	Natural	High to very high	Poor to very poor	
Tropical flooded forests and peat forests	Riparian forest	Natural	Moderate to very high	Slightly degraded to very poor	



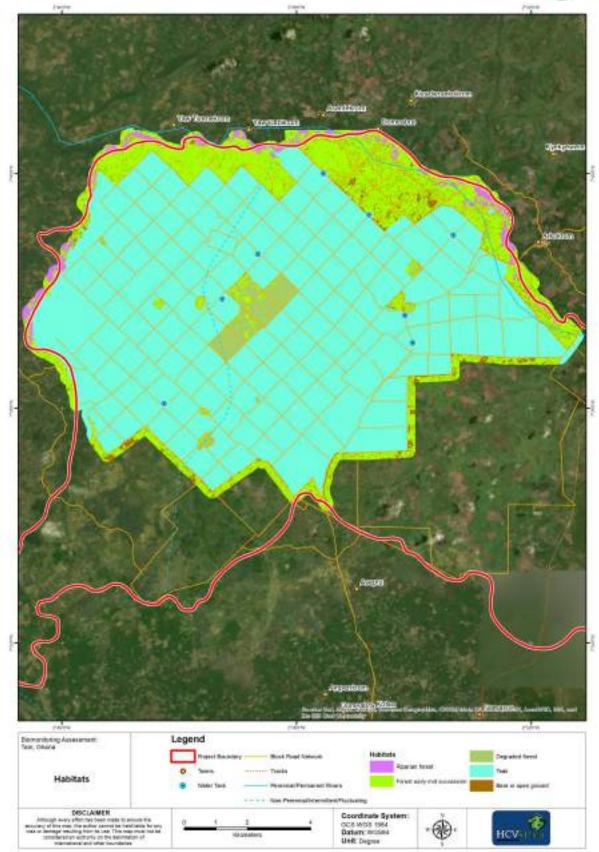


Figure 4-3: Local habitats in relationn to their successional forest stage





Figure 4-4: Representative aerial *habitat photos* for the project area. A) Control site in Asukase Forest Reserve showing logged forest; B) Disturbed forest with a broken upper canopy layer; C) Disturbed forest lacking emergent canopy cover; D) Belt of riparian forest; E) Forest in early to mid succession; F) Habitat mosaic including forest in early to mid succession (currently wooded savanna) and bushland areas; G) Teak plantation block. Note photographs B-E are taken in the Tain II reserve.



5 RESULTS AND DISCUSSION

5.1 Avifauna

5.1.1 National

Ghana supports a rich avifaunal assemblage. At present, 773 species are known to occur in the country (Lepage (2021), ranking Ghana 13th in Africa (Butler, 2019). Of these just over 500 species are thought to be resident with the remainder accounted for by intra-African and Palearctic migrants (Baidu et al. 2001). The southern portion of Ghana is situated along the East Atlantic Flyway and the Mediterranean Flyway (Smit and Piersma 1989) and wetlands in this area are known to support high abundances of waterbirds. Ghana's rich birdlife is likely product of the country's position along a distinct bioclimatic gradient from moist forests in the south to dry savannas in the north.



Figure 5–1: Northern White-faced Owl (Ptilopsis leucotis)

5.1.2 Regional to Local Context

5.1.2.1 Expected Diversity

The position of the Tain II Reserve in the Brong Ahafo region of west-central Ghana places it in the transitional boundary (or ecotone) between the forest and savanna biomes. Strictly speaking the reserve is situated in a narrow belt of Dry Semi-Deciduous Inner Zone Forest that separates the moist Upper Guinea Forests from the drier Guinea Savanna woodland to the north (Pappoe et al 2010 Hall and Swaine, 1981). The Upper Guinea Forests in Ghana are under severe pressure with as little as 11% of the original closed canopy forest persisting (in an intact form) in a fragmented network of reserves. Despite this, the region still harbor an impressive inventory of 161 Guinea-Congo Forest endemics and 23 Sudan Guinea Savanna species. Extensive deforestation within this transitional zone (and the Tain II reserve itself) has been accompanied by an influx in savannah species as swathes of deciduous forest are reduced to a dense savanna-like setting, known as farm bush.

Analysis of distribution and habitat information as provided in the literature (IUCN 2021; Sinclair and Ryan, 2010) suggests an exceptional diversity of over 520 species for the region (Appendix 1). However, this includes many



habitat specialists found only in the more contiguous and intact forest reserves further south. Of these, approximately 320 species are considered highly likely to occur within the Tain II Reserve based on habitat suitability⁵. It should be noted that many of these species are wide-ranging, nomadic or seasonal species that are not resident and as such the actual number of species that are likely to occur in the reserve at any given time is probably far lower.

The country hosts 40 Important Bird Areas (IBAs), the closest of which being the Bui National Park (GH025) situated approximately 40 km north of the Tain II reserve. The IBA is recognised on account of its importance in supporting White-bellied Bustard (*Eupodotis senegalensis*) and Abyssinian Ground-Hornbill (*Bucorvus abyssinicus*).

5.1.2.2 Observed Diversity

Previous avifaunal surveys conducted in the Tain II by Attuquayefio (2008) and Oduro and Danqhua (2012) yielded 32 and 59 species respectively such that the known species richness prior to this survey was 76 species. The current (2021) wet season survey (five days) yielded 78 species (including 33 previously unrecorded species), increasing the known avifauna species richness of the Tain II Reserve by 43% to 109 species (Appendix 1).

Photographs of some of the birdlife observed during the survey are shown in Figure 5–2 and Figure 5–3. Data gathered during the current survey indicates that the Tain II avifaunal assemblage is characterized by a mix of hardy and adaptable Upper Guinea forest species and generalist savannah species having presumably infiltrated from the drier climates to the north. This mixed assemblage was to be expected given the Tain II's naturally transitional bioclimatic regime coupled with the high levels of prior deforestation in the Reserve.



Figure 5–2: Examples of some of the avifauna observed during the survey A) Senegal Parrot (Poicephalus senegalensus), B) African Pied Hornbill (Lophoceros fasciatus), C) Grey-headed Bristlebill (Bleda canicapillus), D) Splendid Starling (Lamprotornis splendidus), E) Green Woodhoopoe (Phoeniculus purpureus)

⁵ Indicated in Appendix 1 by a likelihood of occurrence (LO) rating of 1(present) or 2 (high).





Figure 5–3: Examples of some of the avifauan observed during the survey continued: A) Pin-tailed Whydah (Vidua macroura), B) Lizard Buzzard (Kaupifalco monogrammicus), C) African Hobby (Falco cuvierii), D) Vieillot's Weaver (Ploceus nigerrimus), E) Shining Drongo (Dicrurus atripennis), F) Blue-bellied Roller (Coracias cyanogaster)

Overall, the reserve (in its current state) supports a high abundance, but low diversity of birds comprised mainly of seed, fruit and insect eating species. This trend is typical of pioneer to early succession farm bush and secondary forest habitats. Here dense tangles of weedy annuals provide an abundance of seed, insects and refuge for the select few hardy and adaptable species capable of exploiting it. Encouragingly raptor abundance and diversity was moderately high which suggests a healthy small mammal assemblage that would appear to be responding positively to habitat restoration. Table 2 1 provides a list of the top 20 most abundant species for the project area together with the frequency with which each species appeared in the point count samples. Together these species account for 80% of the 230 individuals from 118 observations. The table is sorted from highest to lowest relative abundance.

Table 5-1Top 20 most abundant avifauna observed in the Tain II Reserve during the current survey

Common Name	Scientific Name	Relative Abundance
Pin-tailed Whydah	Vidua macroura	9.6491228
Little Greenbul	Eurillas virens	7.4561404



Common Name	Scientific Name	Relative Abundance
Bronze Mannikin	Spermestes cucullata	6.1403509
Village Weaver	Ploceus cucullatus	5.7017544
Common Bulbul	Pycnonotus barbatus	5.7017544
Blue-spotted Wood-dove	Turtur afer	5.7017544
Vieillot's Weaver	Ploceus nigerrimus	5.2631579
Ahanta Francolin	Pternistis ahantensis	5.2631579
Red-eyed Dove	Streptopelia semitorquata	4.8245614
Green-backed Camaroptera	Camaroptera brachyura	4.8245614
Yellow-mantled Widowbird	Euplectes macroura	3.5087719
Guinea Turaco	Tauraco persa	3.0701754
African Pied Hornbill	Lophoceros fasciatus	2.1929825
Senegal Coucal	Centropus senegalensis	2.1929825
African Palm-Swift	Cypsiurus parvus	2.1929825
Black-crowned Tchagra	Tchagra senegalus	1.754386
Red-faced Cisticola	Cisticola erythrops	1.754386
African Grey Hornbill	Lophoceros nasutus	1.754386
African Paradise-Flycatcher	Terpsiphone viridis	1.3157895
Tawny-flanked Prinia	Prinia subflava	1.3157895

5.1.2.3 Sampling Adequacy

The unavoidable limitation associated with rapid surveys such as this is that they provide only a glimpse of the full spectrum of species likely to occur. Nevertheless, a species accumulation curve (Figure 5–4) generated for the point counts within the AOI shows that species accumulation (Figure 5–4) reached a plateau (where the curve has a gradient of one or less) at 16 point count samples. However, it was evident while on site that considerable scope for the detection of other species remains with increased survey duration and seasonal sampling.

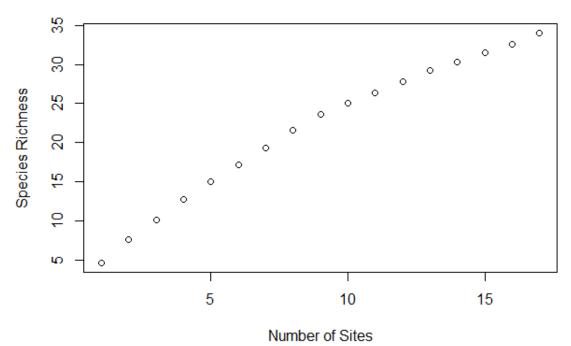


Figure 5–4: Species accumulation curve for the avifaunal point counts

5.1.2.4 Habitat diversity

A summary the avifaunal diversity (as indicated by Shannon's H) within each of the main avifaunal habitats within each area is given in Table 5-2. From this table it is apparent that the highest avian diversity was observed in the



Early-Mid Succession Forest (restoration areas). Diversity here exceeded even that of the control at Asukese Forest and that of the more mature Mid-Late Succession forest within the Tain II reserve. This is likely due to the intermediary nature of the habitat which provides suitable conditions for both savanna and forest species. The degraded secondary forest and weedy pioneer regrowth in this habitat provides a high food availability for seed and insect-eating species as well as raptors. The Asukese Forest, Mid-Late Succession Forest and Degraded forests all supported a similar level of avian diversity but where still more diverse than the Teak Forests which supported a low diversity. The low diversity within the Riparian Forest is more likely an artifact of too few samples in this habitat type and likely supports a similar diversity to the Mid-Late Succession Forests.

Table 5-2	Summary of th	e avifaunal	diversity	of each	habitat	(ranked	from	highest t	to lowest) as
indicated by Sha	nnon's H									

Habitat	Diversity Shanon's (H)		
Forest Early-Mid Succession	3.127		
Control Asukese Forest (outside)	2.271		
Forest Mid-Late Succession	2.189		
Degraded Forest	2.127		
Teak	1.979		
Riparian Forest	1.922		

5.1.2.5 Habitat Uniqueness

The non-metric multidimensional scaling (NMDS) ordination shown in Figure 5-5 provides a visual representation of the difference / similarity (or uniqueness) of the species composition between the habitat types. From the ordination it is evident that the control at Asukese Forest supports the most unique avifaunal assemblage which is distinctly different from that within the Tain II Reserve. The forest at Asukese (although degraded by logging) represents a far more intact and contiguous forest landscape and consequently supports a more specialized and unique avifaunal assemblage comprised mainly of Guinea Forest species. Within the Tain II Reserve there is considerable overlap among the bird assemblages occupying the various habitats which is in part due to it being situated in an ecotone but also due to the disturbed and early succession nature of the reserve. With time the avifaunal assemblages occupying each habitat are expected to become more unique (greater dissimilarity) which will be indicated by greater distances between the groupings on the ordination plot. Nevertheless, some generalities can still be deduced. Notably the Riparian and Mid-Late succession forests support a similar assemblage of forest-adapted species that is largely unique from the remaining habitats. The Early-Mid Succession Forests, Degraded Forests and Teak Plantations are ubiquitous (found in all other habitats within the reserve).



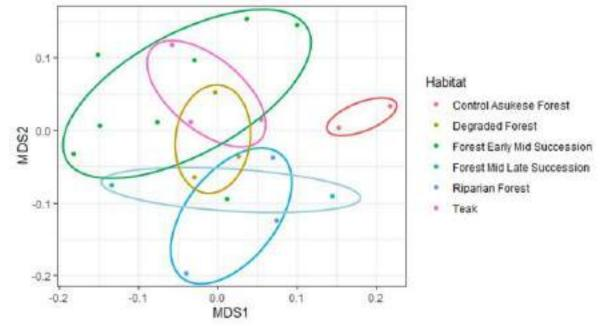


Figure 5-5Non-metric multidimensional scaling ordination contrasting the avifaunal speciesassemblages within the Tain II Reserve

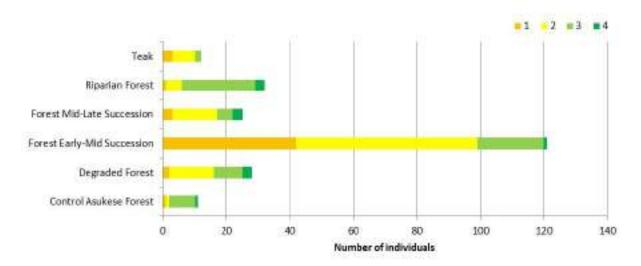


5.1.3 Avifaunal Guilds

To better monitor the effects of forest restoration efforts on the local avian diversity as vegetation structure changes, the various present and potentially occurring bird species were categorised into one of four guilds. The guilds represent a gradient from lowest to highest forest-dwelling affinity. Guild 1 includes species that are mainly restricted to savanna habitats, Guild 2 includes species that frequently occupy both savanna and forest habitats, Guild 3 includes species that only occur in forest habitats but are tolerant to forest degradation and Guild 4 includes only obligate forest species that tend to occupy only intact forest.

Should the forest restoration measures successfully result in an increase in closed canopy forest habitat then, theoretically, this should be accompanied by an increase in the prevalence of Guild 3 and 4 species. The ultimate objective would be for the restored forests to support a higher proportion of Guild 3 and especially Guild 4 species in high abundances.

Figure 5–6 provides a graphical representation of both the abundance and proportion of each bird guild occupying each main habitat type. The control at Asukese Forest Reserve illustrates the dominance in forest guilds that one would expect for an established forest. However, the abundances are uncharacteristically low at the control site, but this is simply due to the low sample numbers from the brief sampling (one afternoon). From this graph it is evident that the Early-Mid Succession Forest supports a high overall abundance but is currently dominated by non-forest obligate Guild 1 and 2 species. Some Guild 3 and 4 are, however, present and their proportion will likely increase with time. The Riparian Forest along the Tain River although narrow is still fairly intact and well connected and as such supports a high proportion of forest dwelling species in Groups 3 and 4. The Teak plantations are comprised of a mix of savanna and generalist species (Groups 1 and 2), but distinctly lack obligate forest specialists (Group 4).





5.1.4 Species of Conservation Concern

This section provides an overview of the project area's potential to support species of conservation concern (SCC), a term which is extended to include red-listed species (Globally or locally Threatened or Near-threatened species), endemic and biome-restricted species and other species deemed to be of conservation importance.

5.1.4.1 Red-listed species

The distributions ranges of 30 red-listed species overlap the project area (as indicated by Sinclair and Ryan, 2010 and / or the IUCN, 2021). Of these, 20 species are at least some potential to occur within the AOI but only three are considered highly likely to occur based on habitat suitability. These include Beaudouin's Snake-Eagle (*Circaetus beaudouini*), Rufous Fishing-Owl (*Scotopelia ussheri*) and Red-footed Falcon (*Falco vespertinus*).



However, no bird SCC were observed within the Tain II Reserve during the current survey, nor have any been recorded during preceding surveys (Attuquayefio, 2008; Oduro and Danqhua, 2012). The fact that no bird SCC were recorded from three independent surveys since 2008 suggests localised extirpation of all regionally occurring SCC avifauna. This is a concerning observation. However, the highly vagile nature of most of these species provides hope that at least some SCC will return as the forest restoration programme matures. Encouragingly interviews with local community members suggest the sporadic occurrence of Grey Parrot (*Psittacus erithacus*) and, due to the highly secretive nature of many of these species, it is likely that some species (e.g. Rufous Fishing-Owl) may have been overlooked. The most likely occurrence of any persisting SCC would be along the Riparian Forests of the Tain River and in the few remaining pockets of natural forest. However, these forest patches are, in their current state too small and fragmented to support resident populations of the larger regionally occurring SCC such as Brown-cheeked Hornbill (*Bycanistes cylindricus*) and Yellow-casqued Hornbill (*Ceratogymna elata*).

Six of the regionally occurring threatened species are considered unlikely to occur for the following reasons. Shelley's Eagle-Owl (*Bubo shelleyi*), Ghana Cuckooshrike (*Lobotos lobatus*), Yellow-bearded Greenbul (*Criniger olivaceus*), White-breasted Guineafowl (*Agelastes meleagrides*) and White-necked Rockfowl (*Picathartes gymnocephalus*) are precluded by a lack suitably natural, tall and contiguous closed canopy forest while Abyssinian Ground-Hornbill (*Bucorvus abyssinicus*) is precluded by a lack of open dry savanna and grassland habitat.

Common Name	Scientific Name	LO	Status
White-backed Vulture	Gyps africanus	3	CR (D)
Hooded Vulture	Necrosyrtes monachus	3	CR (D)
White-headed Vulture	Trigonoceps occipitalis	3	CR (D)
Bateleur	Terathopius ecaudatus	3	EN (D)
Timneh Parrot	Psittacus erithacus	3	EN (D)
Tawny Eagle	Aquila rapax	2	VU (D)
Baudouin's Snake-Eagle	Circaetus beaudouini	2	VU (D)
Abyssinian Ground-Hornbill	Bucorvus abyssinicus	4	VU (D)
Brown-cheeked Hornbill	Bycanistes cylindricus	3	VU (D)
Yellow-casqued Hornbill	Ceratogymna elata	3	VU (D)
White-breasted Guineafowl	Agelastes meleagrides	4	VU (D)
Ghana Cuckooshrike	Lobotos lobatus	4	VU (D)
White-necked Rockfowl	Picathartes gymnocephalus	4	VU (D)
Yellow-bearded Greenbul	Criniger olivaceus	4	VU (D)
Shelley's Eagle-Owl	Bubo shelleyi	4	VU (D)
Rufous Fishing-Owl	Scotopelia ussheri	2	VU (D)
Pallid Harrier	Circus macrourus	3	NT (D)
Crowned Eagle	Stephanoaetus coronatus	3	NT (D)
Great Snipe	Gallinago media	3	NT (D)
Long-tailed Cuckoo	Cercococcyx lemaireae	3	NT (D)
Red-footed Falcon	Falco vespertinus	2	NT (D)
Denham's Bustard	Neotis denhami	4	NT (D)
Red-fronted Antpecker	Parmoptila rubrifrons	3	NT (D)
Lagden's Bushshrike	Malaconotus lagdeni	4	NT (D)
Rufous-winged Illadopsis	Illadopsis rufescens	3	NT (D)
Green-tailed Bristlebill	Bleda eximius	4	NT (D)
Copper-tailed Starling	Hylopsar cupreocauda	3	NT (D)
Yellow-footed Honeyguide	Melignomon eisentrauti	4	NT (D)
Black-capped Rufous-Warbler	Bathmocercus cerviniventris	4	DD (D)
Maned Owl	Jubula lettii	3	DD (S)

Table 5-3 Present and potentially occurring conservation important avifauna



Key: IUCN (2021) global status, letters in parentheses indicate population trend, D= Decreasing, S = Stable, U = Uncertain. Endemicity; End = Endemic, N-end = Near Endemic. Likelihood of occurrence (LO): 1 = Present; 1a = Present Anecdotal; 2 = High; 3 = Moderate 4 = Unlikely.

5.1.4.2 Biome restricted species

The region supports 184 biome restricted species. These include 161 Guinea–Congo Forest biome and 23 Sudan–Guinea Savanna biome restricted species, alluding to the region's historically more forested rather than open savannah nature. The current survey added five new biome restricted species, bringing the total number of bio restricted species known to occur in the Tain II reserve to 31 species. These species are listed in Table 5-4.

Common Name	Scientific Name	LO	Status	BR
African Pied Hornbill	Lophoceros fasciatus	1	LC (U)	GCFB
Black-headed Paradise-Flycatcher	Terpsiphone rufiventer	1	LC (D)	GCFB
Shining Drongo	Dicrurus atripennis	1	LC (D)	GCFB
Vieillot's Weaver	Ploceus nigerrimus	1	LC (S)	GCFB
Guinea Turaco	Tauraco persa	1	LC (S)	GCFB
Speckled Tinkerbird	Pogoniulus scolopaceus	1	LC (D)	GCFB
Green Hylia	Hylia prasina	1	LC (S)	GCFB
Cassin's Hawk-Eagle	Aquila africana	1	LC (D)	GCFB
Chocolate-backed Kingfisher	Halcyon badia	1	LC (D)	GCFB
Tiny Sunbird	Cinnyris minullus	1	LC (S)	GCFB
Blue-bellied Roller	Coracias cyanogaster	1	LC (D)	SGSB
Senegal Parrot	Poicephalus senegalus	1	LC (D)	SGSB
Honeyguide Greenbul	Baeopogon indicator	1p	LC (S)	GCFB
Grey-headed Bristlebill	Bleda canicapillus	1p	LC (S)	GCFB
Blue-headed Wood-Dove	Turtur brehmeri	1p	LC (D)	GCFB
Blue-throated Roller	Eurystomus gularis	1p	LC (D)	GCFB
Red-rumped Tinkerbird	Pogoniulus atroflavus	1p	LC (S)	GCFB
Yellow-billed Barbet	Trachyphonus purpuratus	1p	LC (D)	GCFB
Ahanta Francolin	Pternistis ahantensis	1p	LC (D)	GCFB
Simple Greenbul	Chlorocichla simplex	1p	LC (S)	GCFB
Black-throated Coucal	Centropus leucogaster	1p	LC (S)	GCFB
Hairy-breasted Barbet	Tricholaema hirsuta	1p	LC (D)	GCFB
Buff-throated Sunbird	Chalcomitra adelberti	1p	LC (S)	GCFB
Little Green Sunbird	Anthreptes seimundi	1p	LC (S)	GCFB
Fire-bellied Woodpecker	Chloropicus pyrrhogaster	1p	LC (I)	GCFB
Buff-spotted Woodpecker	Campethera nivosa	1p	LC (S)	GCFB
Slender-billed Greenbul	Stelgidillas gracilirostris	1p	LC (S)	GCFB
Olive-green Camaroptera	Camaroptera chloronota	1p	LC (U)	GCFB
Icterine Greenbul	Phyllastrephus icterinus	1p	LC (S)	GCFB
Lavender Waxbill	Glaucestrilda caerulescens	1p	LC (S)	SGSB
Splendid Sunbird	Cinnyris coccinigastrus	1p	LC (S)	SGSB

Table 5-4 Biome restricted avifauna known to occur in the Tain II Reserve

Key: IUCN (2021) global status, letters in parentheses indicate population trend, D= Decreasing, S = Stable, U = Uncertain. Endemicity; End = Endemic, N-end = Near Endemic. LO (Likelihood of Occurrence): 1 = Present Current Survey; 1p = Present Previous Survey; 2 = High; 3 = Moderate; 4 = Low.

5.1.5 Indicator species

A significant increase in the abundances of all bird species listed in Appendix 1 under Guilds 3 and 4 should be considered an indication of successful forest restoration.



5.2 Mammals

5.2.1 National to regional context

Ghana is situated on the western edge of the Guinean Forests of West Africa, one of the most important and threatened biodiversity hotspots on earth Myers et al, 2000) from a mammal perspective. In fact, with over 550 species (45 endemic spp.) these forests host half of Africa's mammalian taxa and supports the highest mammalian diversity of all the biodiversity hotpots. Additionally, the Guinea forests rank 7th in the world in terms of mammal density with an average of 4.3 individuals per km² (CEPF, 2000). By far the greatest proportion of these species are represented by rodents and bats.

Although Ghana lacks a recent peer-reviewed annotated inventory or atlas of its mammal fauna scientific research in the country is proceeding rapid pace and progress to this end is being made with the production of numerous much needed localised surveys (mostly within reserves) in the last two decades. Consequently, the regional species inventory for this project was compiled using distribution data, habitat information and species status' as provided by the IUCN (2021). Based on this information some 120 mammal species are considered to have the potential to occur in the Brong Ahofo region. This does however include some species that are only likely to occur in some of the larger more contiguous forest patches in the region and therefore the on-site diversity is likely to be considerably lower.



Figure 5–7: Mega-colony of African Straw-coloured Fruit Bat (Eidolon helvum)



5.2.2 Local context

5.2.2.1 Expected Diversity

Due to its position along a forest-savanna ecotone the Tain II reserve has the potential to support a high diversity of small to medium-sized mammals. Indeed, a published survey conducted by Attuquayefio (2008) on the mammals of the Brong Ahofo highlighted the Tain II reserve as supporting the highest mammal diversity of the five reserves assessed in the region. Based on distribution and habitat preferences a total of 122 species of mammals are considered highly likely to occur within the project area. Most of these species are comprised of bats and to a lesser extent rodents and shrews which are notoriously difficult to survey comprehensively. Of these, the presence of 13 species was confirmed within the AOI during fieldwork. Some examples of mammals encountered on site are shown in Figure 5–9.

5.2.2.2 Observed Diversity

Previous mammal surveys conducted in the Tain II by Attuquayefio (2008) and Oduro and Danqhua (2012) yielded 6 and 13 species respectively such that the known species richness prior to this survey was 19 species. The current (2021) wet season survey (five days) yielded 24 species (including 11 previously unrecorded species), increasing the known avifauna species richness of the Tain II Reserve by 61% to 30 species (Appendix 2).





Figure 5–8: Mammals caught on camera trap: A) Cusimanse (Crossarchus obscurus) and B) Giant Gambian Pouched Rat (Cricetomys gambianus)






Figure 5–9: Examples of mammal species detected in the reserve: A) African Straw-coloured Fruit Bat (Eidolon helvum), B) Brown Pipistrelle (Neoromicia brunnea), C) Egyptian Slit-faced Bat (Nycteris thebaica), D) West African Pygmy Shrew (Crocidura cf. obscurior), E) Temminck's Mouse (Mus musculoides), F) African Civet (Civettictis civetta), G) Bushbuck (Tragelaphus scriptus), H) Maxwell's Duiker (Philantomba maxwellii)

A list of the mammals observed during the current survey together with the total number of individuals recorded per sampling site is given in Table 5-5.

Common Name	Scientific Name	A1	A2	A3	AV14	C1	C2	C5	T13	0	со	I
Water Mongoose	Atilax paludinosus	1					1					
Kusimanse	Crossarchus obscurus					3	4					
Slender Mongoose	Herpestes sanguineus											
Cape Clawless Otter	Aonyx capensis											
African Civet	Civettictis civetta											х
Forest Buffalo	Syncerus caffer nanus											х
Bushbuck	Tragelaphus scriptus							1				х
Maxwell's Duiker	Philantomba maxwellii							1	2			х
Common Warthog	Phacochoerus africanus											х
Cyclops Roundleaf Bat	Hipposideros cyclops										1	
African Straw-coloured Fruit Bat	Eidolon helvum						30		>2000			x
Hammer-headed Fruit Bat	Hypsignathus monstrosus											
Egyptian Slit-faced Bat	Nycteris thebaica										3	
Brown Pipistrelle	Neoromicia brunnea									1		
Cape Serotine	Neoromicia capensis										1	
Thomas's Bushbaby	Galagoides thomasi						2				2	
Western Potto	Perodicticus potto										1	
Black Rat	Rattus rattus											
Giant Gambian Pouched Rat	Cricetomys gambianus						1					
Temminck's Mouse	Mus musculoides		1									
Green Bush Squirrel	Paraxerus poensis								1			
Striped Ground Squirrel	Xerus erythropus		2									
Greater Cane Rat	Thryonomys swinderianus				1							x
African White-bellied Pangolin	Phataginus tricuspis						1					x
West African Pygmy Shrew	Crocidura cf. obscurior		1	1								

Table 5-5 Mammal species recorded during the current survey

A = Array; C = Camera Trap Site; CO = Control at Asukese Reserve; I = Interview; O = Offices; T = Transect

5.2.3 Species of Conservation Concern

A total of 41 IUCN Red-listed species may occur in the Brong Ahafo region based on known distribution ranges as provided by the IUCN (2021). However, the high degree of forest fragmentation from commercial and subsistence cultivation practices within the reserve limits the number of potentially occurring red-listed mammals to 30 species of which 20 are considered highly likely to occur in the reserve.

The current wet season survey revealed the presence of five red-listed mammal species within the Tain II reserve (discussed below). Of these four were recorded by means of direct evidence (in the form visual observation, capture or signs) while one was confirmed through multiple, independent, anecdotal accounts given by interviewed locals. Red-listed species recorded by means of direct evidence included African White-bellied



Pangolin (*Phataginus tricuspis*), Brown Pipistrelle (*Neoromicia brunnea*), Western Potto (*Perodicticus potto*) and African Straw-coloured Fruit Bat (*Eidolon helvum*) while anecdotal reports centred on the sporadic presence of Forest Buffalo (*Syncerus caffer nanus*). Interviews further suggest that Chimpanzee (*Pan troglodytes*) and Bongo (*Tragelaphus eurycerus*), although once present, have not been seen in several years and have likely been locally extirpated. Patas Monkey (*Erythrocebus patas*) and Large-headed Forest Shrew (*Crocidura grandiceps*) have previously been recorded in the reserve.

Other potentially occurring threatened mammals include Baer's Wood Mouse (*Hylomyscus baeri*) and Blackbellied Pangolin (*Phataginus tetradactyla*) as well as three primates that frequently go to ground and venture into farm bush, croplands and degraded forest namely Lowe's Monkey (*Cercopithecus lowei*) and Van Beneden's Colobus (*Procolobus verus*). All other threatened species are considered unlikely to occur. Giant Pangolin (*Smutsia gigantea*) is unlikely to occur based on a lack of open savannah habitat. Roloway Monkey (*Cercopithecus roloway*), White-thighed Colobus (*Colobus vellerosus*), Miss Waldron's Red Colobus (*Piliocolobus waldroni*) and White-naped Mangabey (*Cercocebus lunulatus*) are arboreal primates that are typically associated with primary and mature secondary forest with a low tolerance for forest degradation. Similarly, a lack of suitably large forest patches occurs within the AOI to support African Golden Cat (*Caracal aurata*).

5.2.3.1.1 African White-bellied Pangolin (Phataginus tricuspis) - Endangered

This species was detected in Forest Block NF3 (-2.624599664; 7.592408182) by means of signs in the form of scratching, tree hole den and termite discards. According to a knowledgeable farmer Mr Aboagye Williams (Block F26) the species is frequently observed in the small forest patches that persist within the reserve particularly at night. this secretive species is typically associated with moist lowland forest but does appear somewhat adaptable as it is often reported to occur in secondary forests and even abandoned oil palm plantations (IUCN, 2019). Like all other pangolins this species is threatened by persecution for the bushmeat market and for trafficking. It is the most commonly available pangolin in the African bushmeat markets (IUCN, 2019).

5.2.3.1.2 Forest Buffalo (Syncerus caffer nanus)

Forrest Buffalo are known to occur in the reserve based on two independent and corroborating accounts provided by local farmers namely Mr. Isaac KwakuAdje (from Tainso) and Mr Aboagye Williams (Block F26). Both farmers report having seen a small herd of Forest Buffalo a year ago (2020) near the southern boomed entrance to the reserve (inside the reserve). Both farmers, however, mention that the buffalos were shot at by other farmers due to fears of Inter-breeding with cattle. The species may well return provided persecution is abated. These large, secretive animals are one of the least studied large mammals in Africa. The species typically inhabits large stands of dense forest. A study on the habitat preferences of this species by Melletti et al. (2007) reveals that open canopy forest clearings surrounded by large trees appear to be an important prerequisite for the occurrence of the species with the authors suggesting that they play a role in facilitating social interactions between the members of the herd and allowing the herd to rest and ruminate together. Although the conservation status of this species is poorly known it is clear that their numbers have declined substantially due to poaching and deforestation (Melletti et al. 2007). Although buffalo bulls may harass and even attempt to breed with domestic cows, the prevailing understanding is that the pairing will not result in hybrid offspring. Fertilisation will occur but the embryo will not develop past the blastula stage due to chromosal mismatch. A more immediate and pressing cause for conflict usually stems from disease transmission (buffalo can be reservoirs for zoonotic diseases for domestic cattle). Solutions to ease conflict generally center on keeping them seperate by partitioning grazing areas and water holes and using kraals and fences. Zoonotic disease transmission can also be achieved by administering prophylaxis especially during wet season. Clear zones for buffalos and cattle should be decided upon. One saving grace is that the buffalo in Tain II should be able to persist in forested areas and along the Tain River riparian zone, areas that are generally sub-optimal for cattle production.

5.2.3.1.3 Straw-coloured Fruit Bat (Eidolon helvum)

A very large maternal roost colony of Straw-coloured Fruit Bat was discovered near Transect T13 (Block PF78). This roost supports several thousand individuals and mass congregations of this magnitude should be considered important on a regional to national scale. The large forest block/s occupied as a roost by these bats needs to be



conserved in-situ. Human access should be discouraged so as not to disturb the bats but also because megachiropteran bats such as these are well known and prolific vectors for some of Africa's most dangerous human-infecting zoonotic viruses (e.g. Ebola and Marburg Viruses). Pesticides, vermicides and hunting are a threat to this species.

5.2.3.1.4 Brown Pipistrelle (Neoromicia brunnea)

A single individual was captured at the plantation office accommodation. This species is listed as Near Threatened on account of its global population which is rapidly declining (25% over the past 10 years) due to loss of its preferred forest habitat (IUCN, 2021).

5.2.3.1.5 Western Potto (Perodicticus potto) - Outside Tain II Reserve

A single individual was heard calling when leaving the Asukese Forest control site at night. The species listed as Near Threatened due to rapid rates of forest loss across a large part of its range (IUCN 2021).

Table 5-6	Present and	potentially	occurring	mammal SCC
-----------	-------------	-------------	-----------	------------

Common Name	Scientific Name	LO	Status
Roloway Monkey	Cercopithecus roloway	4	CR (D)
White-thighed Colobus	Colobus vellerosus	4	CR (D)
Miss Waldron's Red Colobus	Piliocolobus waldroni	4	CR (D)
Forest Elephant	Loxodonta cyclotis	4	CR (D)
African White-bellied Pangolin	Phataginus tricuspis	1	EN (D)
Giant Pangolin	Smutsia gigantea	4	EN (D)
White-naped Mangabey	Cercocebus lunulatus	4	EN (D)
Chimpanzee	Pan troglodytes	2	EN (D)
Baer's Wood Mouse	Hylomyscus baeri	2	EN (D)
Golden Cat	Caracal aurata	4	VU (D)
Leopard	Panthera pardus	4	VU (D)
Black-bellied Pangolin	Phataginus tetradactyla	2	VU (D)
Lowe's Monkey	Cercopithecus lowei	2	VU (D)
Van Beneden's Colobus	Procolobus verus	2	VU (D)
Hippopotamus	Hippopotamus amphibius	4	VU (S)
Cape Clawless Otter	Aonyx capensis	1	NT (D)
Bay Duiker	Cephalophus dorsalis	3	NT (D)
Yellow-backed Duiker	Cephalophus silvicultor	3	NT (D)
Forest Buffalo	Syncerus caffer nanus	1a	NT (D)
Bongo	Tragelaphus eurycerus	2	NT (D)
Jones' Roundleaf Bat	Hipposideros jonesi	2	NT (D)
Large-eared Free-tailed Bat	Otomops martiensseni	2	NT (D)
African Straw-coloured Fruit Bat	Eidolon helvum	1	NT (D)
Pohle's Fruit Bat	Scotonycteris ophiodon	3	NT (D)
Brown Pipistrelle	Neoromicia brunnea	1	NT (D)
Lesser Spot-nosed Guenon	Cercopithecus petaurista	3	NT (D)
Patas Monkey	Erythrocebus patas	1p	NT (D)
Western Potto	Perodicticus potto	1	NT (D)
Large-headed Forest Shrew	Crocidura grandiceps	1p	NT (U)
Slender-tailed Squirrel	Protoxerus aubinnii	3	NT (U)
Trevor's Mops Map	Mops trevori	3	DD (D)
Royal Genet	Genetta poensis	4	DD (U)
Russet Wrinkle-lipped Bat	Chaerephon russatus	3	DD (U)
Mouselike pipistrelle	Hypsugo musciculus	2	DD (U)
Aellen's Pipistrelle	Pipistrellus inexspectatus	2	DD (U)
Light-winged Lesser House Bat	Scotoecus albofuscus	2	DD (U)
Robbins's House Bat	Scotophilus nucella	2	DD (U)
Pel's Scaly-tailed Squirrel	Anomalurus pelii	4	DD (U)
Ghana Rufous-nosed Rat	Oenomys ornatus	3	DD (U)

			T
Jackson's Fat Mouse	Steatomys jacksoni	3	DD (U)
Small Sun Squirrel	Heliosciurus punctatus	3	DD (U)

Key: IUCN (2021) global status, letters in parentheses indicate population trend, D= Decreasing, S = Stable, U = Uncertain. Endemicity; End = Endemic, N-end = Near Endemic. Likelihood of occurrence (LO): 1 = Present; 1a = Present Anecdotal; 1p = Present previous study only; 2 = High; 3 = Moderate 4 = Unlikely.



5.3 Herpetofauna

The Tain II reserve is situated on the edge of the Guinean Forest Biodiversity hotspot, one of the most biodiverse areas on earth (Myers et al. 2000). The herpetofauna assemblage occupying this hotspot are highly unique supporting at least 20 endemic reptiles and 118 endemic amphibians (Carr et al. 2015). Most of the herpetofauna in these forests show very close genetic affinities to those within the Central African Forests (Rödel and Ernst, 2000).

Ghana has a long history of herpetological research with the first formal collections stretching back as far as the 15th century (detailed by Hughes, 1988).In spite having being the hub for herpetological collections in West Africa, until recently (at least post-millennium), the body of scientific literature remained scant, directionless and largely anecdotal (Hughes, 1988; Rodel and Agyei, 2003). However, this appears to have changed following the first Conservation Priority Setting Workshop in Ghana (Bakarr et al. 2001). Since then, there has been a resurgence in directed, systematic herpetofauna surveys as the scientific community comes to realise just how diverse and understudied Ghanaian herpetofauna really is (Rodel and Agyei, 2003). The last published attempt at a nation-wide inventory of herpetofauna was made by Hughes (1988) who listed 150 Reptiles and 70 amphibians for the country. Current estimates provided by the IUCN (2021) lists 147 reptiles and 85 amphibian species for the country.



Figure 5–10: White-lipped Frog (Amnirana albolabris)



5.3.1 Reptiles

5.3.1.1 Local Context

The known distribution ranges of 122 species of reptile overlap the Brong Ahafo region. Of these some 39 species are considered highly likely to occur based on habitat availability and suitability (indicated by a likelihood of occurrence or LO value of 2 in Appendix 3). This represents a moderate-high reptile diversity in the West African Context. None of the highly likely species are national endemics but many are Guinean Forest endemics. The previous herpetofauna surveys conducted in the Tain II by Oduro and Danqhua (2012) yielded six reptile species. The current (2021) wet season survey (five days) yielded ten species (two from Asukese Forest). The findings of the current survey raise the total reptile inventory for Tain II to 16 species (Appendix 3).



Figure 5–11: Examples of reptile species observed in the reserve: A) Tropical House Gecko (Hemidactylus mabouia), B) Panaspis cf. togoensis (Togo Snake-eyed Skink), C) Marsh Terrapin (Pelomedusa subrufa), D) Guinea Leaf-toed Gecko (Hemidactylus muriceus), E) Ball Python (Python regius), F) Forest Cobra (Naja melanoleuca)

A list of the reptiles observed during the current survey together with the total number of individuals recorded per sampling site is given in Table 2-8. The most common and ubiquitous species in the Tain II is Senegal Skink (*Trachylepis affinis*). This and Togo Snake-eyed Skink (*Panaspis* cf. *togoensis*) were caught at all trap sites and were particularly abundant at A2 (Early-Mid Succession Forest habitat). The mature riparian forest at site AV14 (along the Tain River) yielded the only records of Common Agama (*Agama agama*) and the forest specialist Guinea Leaf-toed Gecko (*Hemidactylus muriceus*). Tropical House Gecko (*Hemidactylus mabouia*) is abundant on the walls of the Form Ghana office buildings. The hardy and adaptable Marsh Terrapin (*Pelomedusa subrufa*),



a savanna species, can be found in some of the larger ponds and road puddles in the reserve. Sampling at the control site in Asukese Forest yielded Senegal Skink and an exceptionally large Forest Cobra (*Naja melanoleuca*) shedding. The presence of the four remaining species was ascertained through discussions with Form Ghana staff and interviews with local farmers.

Common Name	Scientific Name	A1	A2	A3	A4	AV14	T5	0	со	Ι
Common Agama	Agama agama					1				
	Mecistops									
West African Slender-snouted Crocodile	cataphractus									х
Tropical House Gecko	Hemidactylus mabouia							>10		
Guinea Leaf-toed Gecko	Hemidactylus muriceus					1				
Forest Cobra	Naja melanoleuca								1	
Ball Python	Python regius									х
African Rock Python	Python sebae									х
Senegal Skink	Trachylepis affinis	2	7	2	2				2	
Togo Snake-eyed Skink	Panaspis cf. togoensis	1	5	1	1					
Home's Hinge-back Tortoise	Kinixys homeana									х
Marsh Terrapin	Pelomedusa subrufa						2			

Table 5-7 Reptile species recorded during the current survey

5.3.1.2 Species of Conservation Concern

Based on the available distribution data eleven reptile species of conservation concern (SCC) have the potential to occur within the Brong Ahafo region. Of these, four are known to occur in the reserve. These include the Critically Endangered West African Slender-snouted Crocodile (*Mecistops cataphractus*) and Home's Hinge-back Tortoise (*Kinixys homeana*) as well as the Near-Threatened Ball Python (*Python regius*) and African Rock Python (*Python sebae*). Multiple farmers along the Tain River attest to seeing what they believe are West African Slender-snouted Crocodile when the river fills during the rainy season. The species is notoriously secretive an illusive and its presence and abundance can only be ascertained through a dedicated crocodile survey. Home's Hinge-back Tortoise (*Kinixys homeana*) are equally difficult to detect and simply requires long-term adhoc sampling in forested areas during the onset of the rainy season when millipede abundance is high. The presence of these strictly forest dwelling tortoises suggests highlights the importance of the patches of natural forest which persist and suggest they still support a functional leaf litter ecosystem. Other SCC considered highly likely to occur but not found to occur include African Softshell Turtle (*Trionyx triunguis*) and Senegal Flapshell Turtle (*Cyclanorbis senegalensis*). Both are likely to move up the Tain River when it floods.

Table 5-8 Present and potentially occurring reptile SCC

Common Name	Scientific Name	LO	Status
West African Slender-snouted Crocodile	Mecistops cataphractus	1a	CR (D)
Home's Hinge-back Tortoise	Kinixys homeana	1a	CR (D)
Nubian Flapshell Turtle	Cyclanorbis elegans	4	CR (D)
African Dwarf Crocodile	Osteolaemus tetraspis	4	VU (0)
Senegal Flapshell Turtle	Cyclanorbis senegalensis	2	VU (D)
African Softshell Turtle	Trionyx triunguis	2	VU (D)
Ball Python	Python regius	1p	NT (D)
African Rock Python	Python sebae	1p	NT (D)
Lined Centipede-eater	Aparallactus lineatus	3	NT (U)
William's Worm Lizard	Cynisca williamsi	3	DD (U)
Chabanaud's Fringe-fingered Lizard	Acanthodactylus boueti	3	DD (U)



5.3.2 Amphibians

5.3.2.1 Local Context

The known distribution ranges of 55 species of amphibians overlap the Brong Ahafo region. Of these 42 species are considered highly likely to occur based on habitat availability and suitability (indicated by a likelihood of occurrence or LO value of 2 in Appendix 3). This represents a high diversity in the West African Context. The previous herpetofauna surveys conducted in the Tain II by Oduro and Danqhua (2012) yielded 12 amphibian species. The current (2021) wet season survey yielded 13 species. The findings of the current survey raise the total amphibian inventory for Tain II to 20 species (Appendix 3).

Species found during the current survey are listed in Table 5-9 along with the sites from which they were recorded and their abundances.

Although the highest amphibian abundances were encountered at depressions within open degraded habitats the most unique assemblages were encountered at wetlands within forested habitats. Open degraded habitats were characterised by a high abundance of common, tolerant species such as Northern Flat-backed Toad (*Sclerophrys maculata*), Common Toad (*Sclerophrys regularis*), Crowned Bullfrog (*Hoplobatrachus occipitalis*), Dotted Reed Frog (*Hyperolius guttulatus*). More closed canopy habitats were characterised by species such as Green Tree Frog (*Leptopelis viridid*), Uniform Reed Frog (*Hyperolius concolor*), Lime Reed Frog (*Hyperolius fusciventris*).

Common Name	Scientific Name		A2	A3	A4	F1	F2	T10	со
Mottled squeaker	Arthroleptis poecilonotus	4	18	1	3				
Green Tree Frog	Leptopelis viridis		1			2			2
Northern Flat-backed Toad	Sclerophrys maculata					20	4		
Common Toad	Sclerophrys regularis					1	1		
Crowned Bullfrog	Hoplobatrachus occipitalis					6	5		
Marbled Piglet Frog	Hemisus marmoratus	3	5						
Striped Spiny Reed Frog	Afrixalus dorsalis					30	40		15
Lime Reed Frog	Hyperolius fusciventris						15		10
Dotted Reed Frog	Hyperolius guttulatus					1	10		20
Snoring Puddle Frog	Phrynobatrachus natalensis		1			10		4	
Ridged Puddle Frog	Phrynobatrachus plicatus	3	1						2
Broad-banded Grass Frog	Ptychadena bibroni							2	2
White-lipped Frog	Amnirana albolabris								4

Table 5-9Amphibian species recorded during the current survey

5.3.2.2 Amphibian Guilds

Amphibians, like birds, are another faunal group that lend themselves well to quantitative assessment. Similarly, all present and potentially occurring amphibians have been classified into one of four guilds along a gradient from lowest to highest forest-dwelling affinity. Guild 1 includes species that are mainly restricted to savanna habitats, Guild 2 includes species that frequently occupy both savanna and forest habitats, Guild 3 includes species that only occur in forest habitats but are tolerant to forest degradation and Guild 4 includes only obligate forest species that tend to occupy only intact forest. Successful re-establishment of forest habitat should see an increase in the prevalence of Guild 3 and 4 species. The ultimate objective would be for the restored forests to support a higher proportion of Guild 3 and especially Guild 4 species in high abundances.

Figure 5–12 provides a graphical representation of both the abundance and proportion of each amphibian guild occupying each main habitat type. Interestingly all four trap sites showed a high proportion of forest dwelling species which makes sense given that they were installed in forest settings. Sites T10, F1 and F2 were dominated by savanna/forest generalists (Guild 2) which was to be expected as they were ponds in open habitat previously cleared for teak production. The control site at Asukese Forest Reserve (outside of the Tain II reserve) showed some forest species (Guild 3) including the only record of *Amnirana albolabris* but was otherwise dominated by habitat generalists (Guild 2).

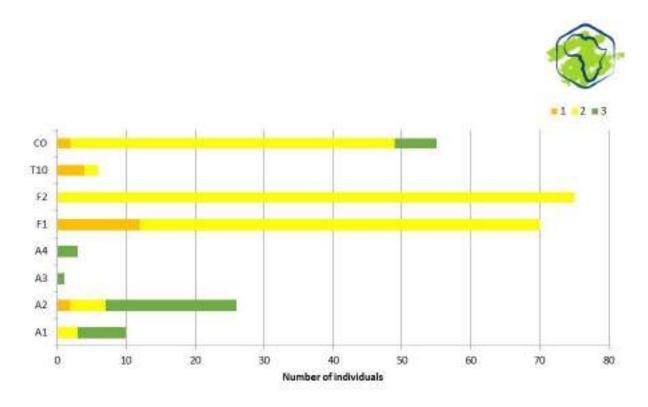


Figure 5–12: Amphibian guild assemblages per habitat. Guild 1, savanna (orange); guild 2, forest/savanna (yellow); guild 3, disturbed forest (light green); guild 4, intact Forest (dark green)





Figure 5–13: Examples of amphibian species detected during the survey: A) Northern Flat-backed Toad (Sclerophrys maculata), B) Common Toad (Sclerophrys regularis), C-D) Mottled squeaker (Arthroleptis poecilonotus), E) Marbled Piglet Frog (Hemisus marmoratus), F) Dotted Reed Frog (Hyperolius guttulatus), G) Lime Reed Frog (Hyperolius fusciventris), H) White-lipped Frog (Amnirana albolabris)





Figure 5–14: Examples of amphibian species detected during the survey: A) Broad-banded Grass Frog (Ptychadena bibroni), B) Green Tree Frog (Leptopelis viridis), C) Ridged Puddle Frog (Phrynobatrachus plicatus), D) Snoring Puddle Frog (Phrynobatrachus natalensis), E) Dotted Reed Frog (Hyperolius guttulatus), F) Striped Spiny Reed Frog (Afrixalus dorsalis)

5.3.2.3 Species of Conservation Concern

A total of five amphibian SCC have the potential to occur within the region. No SCC amphibians have been recorded in Tain II nor where they found during the current survey. In its current state, the Tain II is only likely to support two species namely Ghana Puddle Frog (*Phrynobatrachus ghanensis*) and Tai Forest Treefrog (*Leptopelis occidentalis*) but with time and success of the forest restoration program forest within the reserve may prove suigtable for forest obligate SCC such as Forest Running Frog (*Kassina arboricola*), Laurent's Reed Frog (*Hyperolius laurenti*) and Green-throated Reed Frog (*Hyperolius viridigulosus*).

Table 5-10 Present and potentially occurring amphibian SCC

Scientific Name	Common Name	LO	Status
Kassina arboricola	Forest Running Frog	4	VU (D)
Phrynobatrachus ghanensis	Ghana Puddle Frog	2	NT (D)



Scientific Name Common Name		LO	Status
Leptopelis occidentalis	Tai Forest Treefrog	3	NT (D)
Hyperolius laurenti	Laurent's Reed Frog	4	NT (D)
Hyperolius viridigulosus	Green-throated Reed Frog	4	NT (D)

5.3.2.4 Species of Conservation Concern

The following species are highlighted as amphibian indicators of forest habitats. Although four Guild 3 species have been recorded within the Tain II reserve no Guild 4 have yet been detected suggesting a lack of suitably intact forest at present.

Table 5-11 Present and potentially occurring amphibian SCC

Scientific Name	Common Name	LO	Status
	Guild 3		
Arthroleptis poecilonotus	Mottled squeaker	1	LC (S)
Leptopelis spiritusnoctis	Ghostly Tree Frog	1p	LC (U)
Afrixalus nigeriensis	Nigeria Banana Frog	2	LC (D)
Afrixalus vibekensis	Vibeke's Spiny Reed Frog	2	LC (D)
Afrixalus weidholzi	Weidholz's Banana Frog	2	LC (U)
Hyperolius concolor	Uniform Reed Frog	1p	LC (I)
Phrynobatrachus calcaratus	Boutry Puddle Frog	1p	LC (D)
Phrynobatrachus plicatus	Ridged Puddle Frog	1	LC (U)
Phrynobatrachus villiersi	Villier's Puddle Frog	3	LC (D)
Xenopus tropicalis	Tropical Clawed Frog	2	LC (S)
Amnirana albolabris	White-lipped Frog	1c	LC (U)
Amnirana occidentalis	Western White-lipped Frog	3	LC (D)
	Guild 4		
Cardioglossa occidentalis	Western Long-fingered Frog	4	LC (D)
Leptopelis occidentalis	Tai Forest Treefrog	3	NT (D)
Sclerophrys superciliaris	Cameroon Toad	2	LC (U)
Sclerophrys togoensis	Togo Toad	3	LC (D)
Hyperolius viridigulosus	Green-throated Reed Frog	4	NT (D)
Kassina arboricola	Forest Running Frog	4	VU (D)
Phrynobatrachus alleni	Allen's Puddle Frog	2	LC (D)
Phrynobatrachus ghanensis	Ghana Puddle Frog	2	NT (D)

5.4 Invertebrates

5.4.1 Odonata

5.4.1.1 Local context

The known distribution ranges of 186 species of Odonata overlap the Ghana region. Of these some 50 species are considered highly likely to occur based on habitat availability and suitability (indicated by a likelihood of occurrence or LO value of 2 in Appendix 5). This represents a moderate Odonata diversity in the West African Context.

Dragonfly species were recorded during the transects as well as through incidental findings while meandering through the project area. This invertebrate group was chosen as part of the monitoring as they are valuable indicators of water quality and habitat disturbance (Steytler & Samways 1995). Dragonfly habitat preferences differ amongst species (refer to Table 5-12), and the following variables play an important role in habitat selection and therefore presence:

- Waterflow characteristics (e.g. flowing vs stagnant water)
- Fringing vegetation type and quality (e.g. natural vs alien vegetation, grasses vs herbs vs sedges)



- Open vs closed canopy cover (e.g. percentage shade)
- Water quality (e.g. pH)

They are like butterflies in that they are mostly diurnal and activity increases during sunny and dry conditions. The guild assemblages of the dragonflies recorded during the assessment are indicated in Figure 5-15. Representative photographs of species recorded are shown in Figure 5-16.

 Table 5-12: Habitat preferences and sensitivity of dragonfly species recorded during the survey

Species	Sensitivity	Habitat
Chlorocyphidae sp.	Somewhat tolerant	Require flowing water and cover
Pseudagrion sp1	Sensitive	Require more complex habitat including aquatic-marginal vegetation
Copera sp.	Somewhat tolerant	Favours swampy habitats
Pseudagrion sp2	Sensitive	Require more complex habitat including aquatic-marginal vegetation
Umma cincta	Sensitive	Forest species adapted to full forest cover
Orthetrum sp2	Tolerant	Small ponds in open habitat
Orthetrum sp3	Tolerant	Small ponds in open habitat
Ceriagrion sp.	Tolerant	Small ponds in open habitat
Orthetrum cf hintzii	Tolerant	Open and closed habitat
Orthetrum cf. hintzii female	Tolerant	Open and closed habitat
Orthetrum sp1	Tolerant	Open and closed habitat
Palpopleura lucia	Tolerant	Small ponds in open habitat
Palopleura portia	Tolerant	Small ponds in open habitat
Phaon camerunensis	Sensitive	Forest species adapted to full forest cover
Trithemis arteriosa	Tolerant	Small ponds in open habitat

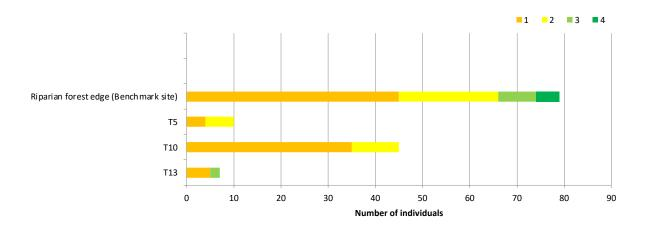


Figure 5-15: Odonata guild assemblages per transect. Guild 1, savanna (orange), Guild 2, forest/ savanna (yellow), Guild 3, disturbed forest (light green), Guild 4, intact forest (dark green). Note the benchmark site is in the Tain II reserve





Figure 5-16: Photographs of conspicuous Odonata recorded during the survey: A) Copera sp.; B) Orthetrum sp2.; C) Ceriagrion sp.; D) Pseudagrion sp2.; E) Orthetrum cf. hintzii (female); F) Pseudagrion sp1.; G) Orthetrum cf. hintzii (male); H) Trithemis arteriosa; I) Palopleura portia; J) Orthetrum sp1; K) Palopleura lucia; L) Phaon camerunensis; M) Orthetrum sp3; N) Chlorocyphidae sp.; O) Umma cincta



5.4.1.2 Species of conservation concern

Only one Odonata SCC is known to occur within Ghana. The species is the Legrand's Cruiser and is currently listed as Data Deficient according to the IUCN. It prefers streams with course detritus and/or a gravelly stream floor bottom with good overlying forest cover. It has a LO within the project area.

Table 5-13: Odonata SCC previously recorded within Ghana

Scientific Name	Common Name	LO	Status
Phyllomacromia legrandi	Legrand's Cruiser	4	DD (U)



6 CURRENT IMPACTS AND HABITAT QUALITY

Various stressors (i.e. threats and/or risks) were observed and recorded in the project area during the October 2021 survey. These stressors are grouped into four broad categories with summary descriptions of the various sub-categories of each stressor in the tables below.

The four main stressors are

- A. Exploitive activities;
- B. Inappropriate management;
- C. Pest and problem species; and
- D. Mass movement of material in and out of habitats

Table 6-1: Stressor A - Exploitive activities

Stressor A: Exploitive	Stressor A: Exploitive activities (Tier 1)					
Tier 2	Tier 3	Tier 4	Summary description			
Farming	Cultivation		Monoculture plantations negatively impact on ecosystem function and biological diversity.			
Harvesting	Timber harvesting	Furniture/housing/ charcoal production	Signs of timber harvesting (illegal) were noted in the AOI (mostly within Asukase Reserve). Numerous valuable large forest timber species are selectively targeted by illegal loggers and felled for use in local construction, for making furniture, and for commercial or illegal export. Local communities within the project region rely on the production of charcoal as a fuel source for cooking and as means to generate income. Felled trees are cut into sizable chunks which are set alight and left to smoulder in deep charcoal pits or heaps covered with earth. Besides the loss of high value and RTE timber species, uncontrolled logging within forests (e.g. Asukase Reserve) significantly affects forest structure and therefore viable habitat needed for the survival of biological communities.			
Hunting			Trapping signs, signs of firearm use, and hunting dogs were observed in the remaining forest patches of the project area.			

Table 6-2: Stressor B - Inappropriate management

Stressor B: Inappropr	Stressor B: Inappropriate management ⁶ (Tier 1)				
Tier 2	Tier 3	Tier 4	Summary description		
Inappropriate fire regime	Frequency		Slash and burn agriculture comprised clearing vegetation which is left for a period to dry and then burned. The process of burning creates a carbon- and phosphorous-rich layer in otherwise		

⁶ Inappropriate management is an umbrella term used in this context to group different stressors related to poor land management irrespective of knowledge. The term on its own does not imply specific persons/organisations.



Stressor B: Inapprop	riate management ⁶ (T	ïer 1)	
Tier 2	Tier 3	Tier 4	Summary description
			nutrient-poor topsoil which improves agricultural productivity. Soils are depleted within two to three growing seasons, so the cycle is repeated. When the farmers abandon the land, a pioneer succession stage begins which is characterised by high disturbance levels and greater susceptibility to colonisation from alien/invasive plant species.
Inappropriate water regime	Drainage		Historically wetter swampy areas have been drained to develop commercial plantations and increase the area of land available. Although these channels are mostly unlined and still vegetated, construction has caused significant alteration in the terrain and watercourses.
	River regulation		Lack of riparian reserve (i.e., buffer zones) due to a combination of clearance for plantation establishment, roads and reserves or general access, was noted in places; riparian reserves are needed for ecological functioning of aquatic ecosystems.

Table 6-3: Stressor C - Pest and problem species

Stressor C: Pest and	Stressor C: Pest and problem species (Tier 1)				
Tier 2	Tier 3	Tier 4	Summary description		
Plants		species	The remaining natural forest habitats (i.e. remnant lowland, riparian and swamp forest habitats between the planted blocks) are dominated by alien and/or invasive plant species.		

Table 6-4: Stressor D - Mass movement of material in/out of habitats

Stressor D: Mass mov	Stressor D: Mass movement of material in/out of habitats (Tier 1)				
Tier 2	Tier 3	Tier 4	Summary description		
Mass movement of material to habitat	Soil	Erosion, sedimentation, and dust	Access roads, commercial and subsistence agricultural activities have led to erosion and sedimentation (through dust and runoff) of watercourses. Soil from areas stripped of vegetation, is transported to streams and carried in rivers as suspended solids that impact downstream lakes and aquatic environments. Negative impacts from the suspended solids impacts aquatic fauna and flora, through decreased visibility and oxygen depletion (e.g., eutrophication).		



6.1 Management and mitigation plans for stressors

Management and mitigation measures are proposed for each of the stressors identified above and summarized in Table 6-5.

Table 6-5: Mitigation recommendations

Stressor	Mitigation
Farming - Cultivation	Remnant forest patches serve as important steppingstones in the landscape to allow for the dispersal of plants and their protection should be part of plantation management (of blocks).
Timber harvesting	Control access by local people to reduce incidence of illegal timber harvesting.
Hunting	
Inappropriate fire regime	
Inappropriate water regime	Establishing and maintaining buffer zones in the riparian forests; swamp forests and degraded lowland forests should be prioritised for this work. Ortho-rectified aerial imagery for conservation target areas should be obtained (easily through the use of UAV technology) to identify and delineate habitats where restoration is required; and The imagery and spatial data would serve as a baseline against which restorative actions can be measured/monitored.
Pest and problem species	Develop and implement an integrated alien invasive species (AIS) management plan that clearly identifies target species. Options for controlling AIS should be reviewed so that the most suitable methods are used (e.g., physical, chemical, biological and cultural control methods, or combination of any, depending on the location, access, prevailing environment, and available skills). Opportunities for using local communities / labour for weed control should be assessed when reviewing options. Opportunities for training staff and local should be assessed as managing pests and AIS will be an ongoing task.
Mass movement of material into habitats	Refer to aquatic specialist report for details regarding mitigation against erosion, dust and sedimentation

6.2 Current habitat sensitivity and importance

The current habitat sensitivity and importance for maintaining the fauna biodiversity within the Project Area is indicated in Figure 6-1. The importance and sensitivity were evaluated based on current habitat quality defined here as the ability of the ecosystem to provide and maintain the conditions necessary for the persistence of fauna individuals and populations. It is assumed to be a variable that continuously ranges between low, medium, and high dependent on the resources available to fauna. Habitat with a high quality is therefore regarded as being relatively intact with functional and structural characteristics within the range of historical values. The areas indicated at present as having very high and high sensitivities are therefore regarded as areas where conservation efforts should be focused around. Management and monitoring plans are also tailored mostly around these areas.



Habitat importance and sensitivity Legend	Was Info: Created on 2021 11-18 far : WOS 84 Sources QSB 3:32-0-Bolowoots SHGA Q/E: More// schust oppensicult eu/
Sensitivity Very high Moderate Low Teak	

Figure 6-1: Habitat sensitivity



7 MONITORING PLAN

The overarching aim of fauna monitoring within the Tain II reserve should be to track changes in faunal species assemblages to gauge success and status of forest regeneration efforts in reserve. Presented in Table 8-1 below is a monitoring plan to act as a guide for the continuation of long-term monitoring in the reserve. It has been designed to accommodate a rapid assessment approach geared towards prioritizing species detection over quantitative rigour while at the same time being cost effective, practical and repeatable.

Sampling sites will likely be added, removed or changed as time goes by but it is important to try and keep as many the same as possible.

7.1 Management and monitoring plans to enhance or maintain conservation areas i.e. habitats required to support the fauna individuals and populations

Management and monitoring objectives for

Conservation management	t and monitoring objectives
Overarching goal	Objective
Habitat protection	Protection from fire
	Protect from human intrusion
Habitat reconstruction	Reconstruction of ecosystems in degraded areas, through the re-establishment of dominant, indigenous vegetation types. Identifying and propagating faster growing pioneer tree and shrub species in the on-site nursery: planting such species will encourage in rapid ecological succession at the outset of rehabilitation projects. This is important to provide a resilient ecological framework for the establishment of more complex ecological layers.
Habitat maintenance	Restore natural processes through the safeguarding of natural successional stages within riparian reserves and areas that have been cleared in the past. E.g. by implementing strict riparian buffers and safeguarding designated areas, natural succession from pioneer forest stage towards secondary and ultimately mature stages is expedited. This process increases ecological complexity and diversity to allow for the establishment of resilient habitats that can facilitate complex natural processes (e.g. nutrient cycling, species recruitment etc.).
	Remove threatening processes (e.g., stressors discussed in Table 6-1, Table 6-2, Table 6-3, Table 6-4).
Population manipulation	Reintroduction of tree and shrub species. This adds an additional layer of complexity on top of habitat reconstruction wherein specific plant species are reintroduced to increase overall biodiversity.
Education	Raise public awareness of threats to species and habitats.
	Highlight the need for sustainable use of natural resources.
	Encourage active participation and interest in environmental care and protection.
Reduce illegal collection	Identify target plant species and protect Conservation areas from public.



Monitoring plan		
Monitoring protocol code	Form_Hab_1	
Stressor(s)	Physical modification of habitat & reduction in connectivity of habitats.	
Receptor(s)	Forest morphology, contiguous terrestrial flora communities (habitat types).	
Variables	Area (ha) and locations of detectable changes.	
Sampling method	 Web-based monitoring of medium resolution (10-20 m) satellite imagery using a change detection algorithm; use free open source GIS tools that automatically acquire and analyse free Sentinel imagery from the European Space Agency (ESA). Images are captured every 5 days which should enable cloud-free sections of the Concession to be recorded throughout the year; On-site evaluations are required when large-scale vegetation changes are recognised; the 0.1 ha method should be used to describe and map vegetation communities (Gentry, 1982); and Tree species-richness (species ha⁻¹), tree density (number of trees ha⁻¹) and diameter of trees at breast height (dbh; in cm) should be recorded. Emphasis should be placed on changes in vegetation structure and species composition. 	
Sampling frequency	 Bi-annual monitoring using remote sensing imagery; Ad hoc on-site evaluations in response to changes in vegetation change detected through remote sensing; and Annual in-field vegetation monitoring. 	
Sampling site(s)	Monitor entire project area (remote sensing) and target sampling sites as needed.	
Vegetation change and action thresholds	 Changes in contiguous patches of vegetation outside of specific project-related activities with a footprint area of > 1 ha should be investigated infield; and Cumulative changes in area > 5% from the original contiguous cluster of a specific vegetation type requires investigation (i.e., the cause of the disturbance(s) so if they are due to project-related activities (directly or indirectly), change can be quantified. 	
Data analysis	 Newly acquired aerial/satellite imagery should be compared to the original baseline (land cover of the assessment) using GIS. All areas where change has been detected (e.g., infrastructure, vegetation clearing) should be mapped and categorized; Areas of vegetation change that are not project-related should be flagged and investigated through a site visit to determine their cause; and Georeferenced photographs should be taken to document any changes because this will assist with the characterisation of the vegetation community. 	
Reporting requirements	 Bi-annual reporting, indicating: areas of change expressed as percentage change (%) for each contiguous cluster of specific vegetation type; areas of change, including cause, which are not directly attributable to project activities (e.g., illegal logging); actions to be developed and implemented (e.g., stopping activities to avoid non-compliance according to good practice standards); and All reports should include GIS shapefiles and original georeferenced photographs. 	



Health & safety (H&S) considerations	Using Unmanned Aerial Vehicle (UAV) to acquire aerial imagery requires environmental health and safety (EHS) approval from local aviation authorities; comply with national legislation and regulations.
Indicator or performance criteria	 Positive performance will be indicated through: Increased tree density (number of trees ha−1) in forest habitats; Increased number of large trees (trees ≥ 10 cm DBH ha−1) in forest habitats; Increased plant species diversity or species richness (species ha−1); and Increased annual AGLB (Mg dry weight ha−1).
Monitoring protocol code	Form_Hab_2
Stressor(s)	Alien/invasive species becoming established.
Receptor(s)	Terrestrial and aquatic flora communities (composition and distribution).
Variables	Date, location, species, density estimate, size of area.
Sampling method	Visual inspection of road verges, construction sites (e.g., plantation roads and other infrastructure development) and operational areas, particularly where vegetation clearing has occurred; such activities create opportunities for AIS to grow (e.g., through importing materials which contain AIS, vehicles coming in from other areas), disturbing ground and clearing vegetation).
Sampling frequency	 Bi-annual inspections; Ongoing daily inspections, on an ad hoc basis, will be beneficial as new aliens/invaders could be readily removed. (before taking over). Observations should be made by all staff on the plantation; identification and the means of reporting such species should be part of staff training / induction; and Posters illustrating alien / invader species would help reinforce the message (and is cost-effective).
Sampling site(s)	All infrastructure sites (e.g., housing, processing plant), roads and roadsides, and plantations should be monitored; this should include a 20 m buffer around each of these areas.
Population density trigger and action thresholds	No specific threshold is required as presence alone dictates the need for management actions geared towards eradication.
Data analysis	 Graphical inspection of summary statistics (e.g., number of species detected, total extent of infested area); Geospatial analysis of AIS infestations to determine eradication actions and implementing controls to minimise spread; Specific analyses to consider seed dispersal mechanisms (e.g., wind/water) is required to predict future spreading patterns and therefore, enable proactive measures to be implanted to prevent spreading; and Evaluation of the effectiveness of AIS control measures that have been implemented.
Reporting requirements	Bi-annual reporting summarising data that has been collected / recorded and recommendations for corrective actions, where required.
Health & safety considerations	 No H&S requirements beyond the standard operation protocols; Standard field safety precautions regarding weather, insects, heat, potentially dangerous animals, and dehydration are applicable and should be followed when areas are investigated on site.
Indicator or performance criteria	 Decrease in number of AIS species detected; Decrease in total extent of infested area



8 CONCLUSION

The Tain II forest reserve was found to support high faunal diversity. This diversity is attributable to the reserve's position along a major bioclimatic ecotone between moist Guinean Forests to the south and drier Sudan-Guinean Savannas to the north. Consequently, the faunal assemblages, although predominantly associated with the Guinean Forest Biome are comprised of a mix of forest and savanna species. The higher than expected prevalence of savanna species within the reserve is attributed mainly to the high levels of deforestation that has occurred within the project area which has created vast areas of savanna-like habitat known as farm bush. These areas, particularly nearer the Tain River in the north have been the focus of the Form Ghana forest restoration efforts. Avifaunal assemblage, in particular, attest to the significant progress which has been made in this regard. Data from systematic avifaunal point counts throughout the reserve reveals that the early succession forest regeneration areas support by far the highest avian diversity of all the identified habitats. The most unique faunal assemblages are still, however, associated with the small remnant patches of natural semi-deciduous Guinean Forests. These forest patches host resident populations of threatened species such as the endangered Whitebellied Pangolin and transitory populations of Forest Buffalo, while the Tain River system likely supports Slender Snouted Crocodile (based on anecdotal accounts) when it floods during the wet season. It is important to note that the reserve supports an exceptionally high diversity of butterflies. Other noteworthy faunal observations include a very large colony of African Straw-Coloured Fruit Bats, as well as a very high small mammal abundance and diversity which is evidenced by a high diversity and abundance of birds of prey. Overall, although the Tain II reserve remains heavily impacted by deforestation, forest restoration efforts such as this are making significant progress as evidenced by the high faunal abundances in these habitats compared with non-restored areas and highlights the importance of continued efforts and monitoring



Table 8-1 Fauna monitoring plan for forest restoration efforts in the Tain II Reserve

		FAUNA MONITORING PLAN	
		Herpetofauna	
WHERE?	WHEN?	HOW?	WHO?
Field work			
At each herpetofauna sampling site as listed in the methods section of the report. This includes the control site in Asukese Forest Reserve	Sites must be surveyed at least annually in the height of the rainy season in June. Preferably however, sampling should be done bi-annually at the peak of each of the two rainy seasons (June and September) At night, amphibian diversity and prevailing weather conditions must be recorded.	 At each site perform visual- and acoustic-based counts of amphibian species as well as counts of reptiles Sample for at least 1 hour per site Record at each site: site code, observer names, distance traversed, species, number of individuals of each species, date, time start, time stop, weather conditions, habitat condition and any obvious impacts Record location of each sampling site with GPS Take photo at same position each time (preferably with good quality phone as the pictures are georeferenced) Photograph at least one representative of each species at each site. Catch all species which look different and take them back to camp, take diagnostic photographs ID, release Required: Smart Phone Camera: (preferably digital SLR with macro lens) Headlamps Ziploc bags, water and sampling bottles 	Form Ghana Biodiversity Team: A dedicated faur monitoring team comprising at least two persons who both must perform field work.
Data analysis an	d reporting		
For the Form Ghana focal portion of the Tain II reserve, compare to control at Asukese Forest Reserve	Annually, within a month after completing all the field work.	 Refer to baseline report for guidance, use as template and update accordingly. Describe any assumptions, limitations, and differences in the monitoring methodology used. Compare the following with baseline and provide possible explanations for significant differences Latest total number of species detected in the study area, with the baseline value Latest overall abundances with the baseline abundances Relative proportion of each amphibian guild at each site, as defined by their abundances. Prevalence of each of the nominated indicator species in the study area Conclude by highlighting all significant changes in amphibian diversity, habitat and impacts, and provide recommendations for the way forward. Required: Computer Microsoft Excel Microsoft Word 	Form Ghana Biodiversity Team: Comprising tw persons, including one data analyser and report compiler, and one report reviewer.



WHER? WHEN? HOW? At the avifaunal point count localities as listed in the methodologies section of this report At least annually in rainy season when migrants are in (October) Re-visit the point count localities, add new ones as desired (but remember you must re-sample them each time Form Ghana Biodiversity October) At each point counts for 10 min at each point (October) At each point count record: October) Conduct point count record: October) Conduct point count record: October Comprising tw persons o Date, time, position (if using Bird Lasser, all recorded automatically) Obte, time, position (if using Bird Lasser, all recorded automatically) Comprising tw persons o Date, time, position (if using Bird Lasser App (to log species) and Avenza App (GPS) Otherwise: Notepad and pen Compressing (Person) o Camera (preferably with at least 200 mm zoom lens) Bird book: Either Birds of Africa South of the Sahara or Birds of Ghana Form Ghana Data analysis and reporting • Refer to baseline report for guidance, use as template and update accordingly. Biodiversity Compare the following with baseline and provide possible explanations for significant differences: O Latest total number of species detected in the study area, with the				Avifauna	
At the avrianal point count localities as listed in the methodologies section of this report At least annually in rainy season when migrants are in (October), but preferably but prefera	Fieldwork				
avifaunal point count (October), but preferably both dry (August) and wet seasons listed in the methodologies section of this report time itime Biddiversity Team: Comprising tw persons avifaunal point (October), but preferably both dry (August) and wet seasons (October) time Conduct point counts for 10 min at each point (In the title) Biddiversity Team: Comprising tw persons Team: Comprising tw persons wethodologies section of this report Computers Section of this report Number of each species Section of this report Team: Section of the Section of the Section of the Section of the Comprising tw Section of the Comprising tw Section of the Section of the Tain Il reserve, compare to compret to Some the following with baseline report for guidance, use as template and update accordingly. Form Ghana Biddiversity Team: Section of the Tain Il reserve, Some the following with baseline and provide possible explanations for significant differences: Some the following with baseline and provide possible explanations for significant differences: Some the following with baseline and provide possible explanations for significant differences: Some the following with baseline addiversity Team: Comprising tw Suesses Forest Reserve Section of the taits total number of species detected in the study area, with the baseline abundances Some the following with baseline addiversity for a site) with the baseline abundances Some the following with baseline addiversity for a site) with the baseline abundances Some calcute proprior of each of the nominated indicator species in the reserve Some the study proprior of each bird guid at each site, as defined by their relative abundances Some report Somputer Somputer Somputer Some report Somputer Some report <t< th=""><th>WHERE?</th><th>WHEN?</th><th>HOW?</th><th></th><th>WHO?</th></t<>	WHERE?	WHEN?	HOW?		WHO?
Data analysis and reporting Bird book: Either Birds of Africa South of the Sahara or Birds of Ghana Data analysis and reporting Annually, within a month after completing all the field work. Refer to baseline report for guidance, use as template and update accordingly. Describe any assumptions, limitations, and differences in the monitoring methodology used. Biodiversity Compare the following with baseline and provide possible explanations for significant differences: Comprising two compare to control at Asukese Latest total number of observations (each species entry for a site) with the baseline abundances Referice: Prevalence of each of the nominated indicator species in the reserve Conclude by highlighting all significant changes in avian diversity, habitat and impacts, and provide one report reviewer. Required: Computer Required: Computer Restrictal software (free) R studio (free) Microsoft Excel 	At the avifaunal point count localities as listed in the methodologies section of this report	season when migrants are in (October), but preferably both dry (August) and wet seasons	•	time Conduct point counts for 10 min at each point At each point count record: o Site code and habitat (in the title) o Date, time, position (if using Bird Lasser, all recorded automatically) o Number of each species o Take Photos of each new species observed Required: o Binoculars o Smartphone loaded with Bird Lasser App (to log species) and Avenza App (GPS) o Otherwise: Notepad and pen	Biodiversity Team: Comprising two
For the Form Annually, within a month after Refer to baseline report for guidance, use as template and update accordingly. Form Ghana Ghana focal completing all the field work. Describe any assumptions, limitations, and differences in the monitoring methodology used. Form Ghana Tain II reserve, compare the following with baseline and provide possible explanations for significant differences: Compare the following with baseline and provide possible explanations for significant differences: Comprising tw control at Asukese Latest total number of species detected in the study area, with the baseline abundances including one Asukese Reletive proportion of each of the nominated indicator species in the reserve Teal. Comprising tw Porest Reserve Conclude by highlighting all significant changes in avian diversity, habitat and impacts, and provide recommendations for the way forward. Teviewer. Teviewer. Bo diversity Teal. Computer Computer Computer Bo diversity Required: Computer Computer Computer Bo diversity R statistical software (free) R statistical software (free) R statistical software (free) R statistical software (free)	Data analysis an	d reporting			
	For the Form Ghana focal portion of the Tain II reserve, compare to control at Asukese	Annually, within a month after	•	Describe any assumptions, limitations, and differences in the monitoring methodology used. Compare the following with baseline and provide possible explanations for significant differences: o Latest total number of species detected in the study area, with the baseline value o Latest overall abundances with the baseline abundances o Latest number of observations (each species entry for a site) with the baseline abundances o Relative proportion of each bird guild at each site, as defined by their relative abundances. o Prevalence of each of the nominated indicator species in the reserve Conclude by highlighting all significant changes in avian diversity, habitat and impacts, and provide recommendations for the way forward. Required: o o Computer o R statistical software (free) o R studio (free) o Microsoft Excel	Biodiversity Team: Comprising two persons, including one data analyser and report compiler, and one report



	WHEN?	HOW?	WHO?
ield work			1
vifaunal ampling site s listed in the	At least annually in rainy season when migrants are in (October), but preferably both dry (August) and wet seasons (October)	 Active searching: At each non-avifaunal sampling site look for any signs of mammal presence in the form of tracks, dung, fruit discards, scratchings, burrows, dens, tree holes, termite excavations, calls and visual observations Take photo of site name and take photo of the site (facing same way each time) Record date, time, observer, habitat conditions and impacts, number of each sign of each species and what type of sign it was Photograph each mammal sign then ID each sign and note as an observation Mistnetting: Mistnet at a minimum of three locations per survey (one night each) install mistnet at safe location free of local motorbike and foot traffic At least one person should monitor mist net constantly (installer / handler must be one of the trained personnel) The other person can herp in close proximity or search for nocturnal mammals and birds Ensure a bat detector is running near the net for the duration of the trapping Sherman trapping: Install at least five Sherman traps at four locations (preferably more if possible 20) Set each trap at 25 m intervals Bait with a mixture of cat food and fruit Service every two weeks to check SD cards and battery power, refresh as necessary Download every two weeks and back up to cloud (e.g. google drive) Required: Mistnet and ropes / poles (6m ultrafine gauge) Bat detector 	Form Ghana Biodiversity Team: Comprising two persons

		 Motion cameras and bait (form has three Browning Trail Cameras as issued following current survey) Sherman traps and bait Handling and measuring gear: Gloves, callipers, small scale (100g), ruler 	V
Data analysis an	d reporting		
For theForm Ghana focal portion of the Tain II reserve, compare to control at Asukese	Annually, within a month after completing all the field work.	 Refer to baseline report for guidance, use as template and update accordingly. Describe any assumptions, limitations, and differences in the monitoring methodology used. Compare the following with baseline and provide possible explanations for significant differences Latest total number of species detected in the study area, with the baseline value Latest overall abundances with the baseline abundances Relative proportion of each mammal guild at each site, as defined by their abundances. Prevalence of each of the nominated indicator species in the study area 	Form Ghana Biodiversity Team: Comprising two persons, including one data analyser
Forest Reserve		 Conclude by highlighting all significant changes in amphibian diversity, habitat and impacts, and provide recommendations for the way forward. Required: Computer Microsoft Excel Microsoft Word 	and report compiler, and one report reviewer.

	INVERTEBRATE MONITORING PLAN							
	Odonata							
WHERE?	WHEN?	HOW?	WHO?					
Field work								



At each Odonata sampling site as listed in the methods section of the report. Sampling should be done around freshwater where adults often congregate in	Sites must be surveyed at least annually in the height of the rainy season in June. Preferably however, sampling should be done bi-annually at the peak of each of the two rainy seasons (June and September) During the day and prevailing weather conditions must be recorded. Most species prefer warm (sunny) weather and are most	 A butterfly net with a net opening of 0.5 m is suitable for most occasions. The net should preferably have a telescopic lens in order to extend or shorten as needed. At each site perform a visual inspection in order to record general habitat characteristics e.g. flowing vs stagnant water, open vs closed vegetation cover etc.) Sample for at least 1 hour per site Record at each site: site code, observer names, distance traversed, species, number of individuals of each species, date, time start, time stop, weather conditions, habitat condition and any obvious impacts Record location of each sampling site with GPS Take photo at same position each time (preferably with good quality phone as the pictures are georeferenced) Photograph at least one representative of each species at each site. Catch all species which look different and take them back to camp using small envelopes. Back at camp take diagnostic photographs for identification Required: 	Form Ghana Biodiversity Team: A dedicated fauna monitoring team comprising at least two persons who both must perform field work.
often congregate in (or at the edges of) open areas, such as forest clearings,		 Catch all species which look different and take them back to camp using small envelopes. Back at camp take diagnostic photographs for identification 	work.
roadsides and grassy fields, to feed on insects. Data analysis an For the Form	d reporting Annually, within a month after	 Catch net Envelopes Refer to baseline report for guidance, use as template and update accordingly. 	Form Ghana
Ghana focal portion of the Tain II reserve, compare to control at Asukese Forest Reserve	completing all the field work.	 Describe any assumptions, limitations, and differences in the monitoring methodology used. Compare the following with baseline and provide possible explanations for significant differences Latest total number of species detected in the study area, with the baseline value Latest overall abundances with the baseline abundances Relative proportion of each guild at each site, as defined by their abundances. Prevalence of each of the nominated indicator species in the study area Conclude by highlighting all significant changes in Odonata diversity, habitat and impacts, and provide recommendations for the way forward. Required: Computer 	Biodiversity Team: Comprising two persons, including one data analyser and report compiler, and one report reviewer.
		 Microsoft Excel Microsoft Word 	



9 **REFERENCES**

African Chiroptera Report (ACR). 2018. AfricanBats NPC, Pretoria.

Amusa, T. O., (2011); Effects of three pre-treatment techniques on dormancy and germination of seeds of *Afzelia Africana*.. *Journal of Horticulture and Forestry*, 3(4): 96-103.

Arino, O. et al., (2012). Global Land Cover Map for 2009 (GlobCover 2009); European Space Agency (ESA) & Université catholique de Louvain (UCL).

Attuquayefio D. 2008. Biodiversity assessment (rodents and avifauna) of five forest reserves in the Brong-Ahafo Region, Ghana. Ghana Journal of Science 48, 37-45.

HUGHES, B. (1988): Herpetology in Ghana (West Africa). – British Herpetological Society Bulletin, 25: 29-38.

Baidu et al. 2001. Important Bird Areas of Ghana. BirdLife International, Cambridge.

Brown E, Dudley N, Lindhe A, Muhtaman DR, Stewart C, Synnott T, (2013; Common guidance for the identification of High Conservation Values. HCV Resource Network.

Butler, R. 2019. Total number of bird species by country. Website: https://rainforests.mongabay.com

Carr et al. 2015. Ecosystem Profile Guinean Forests of West Africa Biodiversity Hotspot. Critical Ecosystem Partnership Fund. DOI:10.13140/RG.2.1.1724.8889

CEPF (2000) Ecosystem Profile: Upper Guinean Forest ecosystem of the Guinean Forests of West Africa Biodiversity Hotspot. Critical Ecosystem Partnership Fund, Arlington, USA.

Channing A, Rödel M-O. 2019. Field Guide to the Frogs & Other Amphibians of Africa. Penguin Random House South Africa.

Channing A. 2001. Amphibians of Central and Southern Africa. Cornell University Press, Ithaca.

Clements, J. F., T. S. Schulenberg, M. J. Iliff, S. M. Billerman, T. A. Fredericks, J. A. Gerbracht, D. Lepage, B. L. Sullivan, and C. L. Wood. 2021. The eBird/Clements checklist of birds of the world: v2021. Downloaded from https://www.birds.cornell.edu/clementschecklist/download/https://www.birds.cornell.edu/clementschecklist/download/https://www.birds.cornell.edu/clementschecklist/download/https://www.birds.cornell.edu/clementschecklist/download/https://www.birds.cornell.edu/clementschecklist/download/https://www.birds.cornell.edu/clementschecklist/download/https://www.birds.cornell.edu/clementschecklist/download/https://www.birds.cornell.edu/clementschecklist/download/https://www.birds.cornell.edu/clementschecklist/download/https://www.birds.cornell.edu/clementschecklist/download/https://www.birds.cornell.edu/clementschecklist/download/https://www.birds.cornell.edu/clementschecklist/download/https://www.birds.cornell.edu/clementschecklist/download/https://www.birds.cornell.edu/clementschecklist/download/https://www.birds.cornell.edu/clementschecklist/download/https://www.birds.cornell.edu/clementschecklist/download/https://www.birds.cornell.edu/clementschecklist/download/https://www.birds.cornell.edu/clementschecklist/download/https://www.birds.cornell.edu/clementschecklist/download/https://www.birds.cornell.edu/clementschecklist/download/https://www.birds.cornell.edu/clementschecklist/download/https://www.birds.cornell.edu/clementschecklist/download/https://www.birds.cornell.edu/clementschecklist/download/https://www.birds.cornell.edu/clementschecklist/download/https://www.birds.cornell.edu/clementschecklist/download/https://www.birds.cornell.edu/clementschecklist/download/https://www.birds.cornell.edu/clementschecklist/download/https://www.birds.cornell.edu/clementschecklist/download/https://www.birds.cornell.edu/clementschecklist/download/https://www.birds.cornell.edu/clementschecklist/download/https://www.birds.cornell.edu/clementschecklist/download/https://www.birds.cornell.edu/clementschecklist/downlo

Dean, W.R. 2001. Sierra Leone. In: Fishpool, L.D.C. and Evans, M.I. (eds) Important Bird Areas in Africa and Associated Islands: Priority Sites for Conservation. BirdLife Conservation Series No. 11, pp. 897-945. Pisces Publications and BirdLife International, Newbury and Cambridge, UK

Du Preez, L.H. & Carruthers, V. (2017); A complete guide to the frogs of southern Africa, Random House Struik, Cape Town.

Eaglestone Securities Reseach (2014); State of the Union Address

Edwards, E. (1983); A broad-scale structural classification of vegetation for practical purposes. Bothalia, 14 (3/4).

Fick, S.E and Hijmans, R.J. 2017. Wordclim 2: New 1 km Spatial Resolution Surfaces for Global Land Areas. International Journal of Climatology.

Gentry, A. (1982); Patterns of Neotropical Plant Species Diversity. In M. Hecht, B. Wallace, & G. Prance (Eds.), Evolutionary Biology (pp. 1-84). Plenum Press, New York: Springer US.

Global Forest Watch (2021); https://www.globalforestwatch.org/



Goff, F.G., Dawson, G.A., and Rochow, J.J., (1982); Site examination for threatened and endangered plant species. Environmental Management 6(4):307–316.

Grubb P, Jones TS, Davies AG, Edberg E, Starin ED, Hill JE (1998) Mammals of Ghana, Sierra Leone and the Gambia. The Trendrine Press, Zennor, St. Ives, Cornwall, 265 pp.

Hall JB, Swaine MD (1981). Distribution and ecology of plants in tropical rain forest. Junk, The Hague

Hall, J., & Swaine, M., (1981); Distribution and ecology of vascular plants in a tropical rain forest (1st ed.). The Hague: W. Junk.

Hawthorne, W., & Jongkind, C., (2006); Woody plants of Western African forests (1st ed.). Richmond: Kew Pub.

HCV Resource Network (2011); High Conservation Value Practical Handbook for Conserving High Conservation Value Species and Habitats within oil Palm Landscapes. Available online at https://www.hcvnetwork.org/resources/folder.2006-09-29.6584228415/practical-handbookforconserving-hcv-species-and-habitats-within-oil-palm-landscapes.

IFC, (2019); Guidance Note 6: Biodiversity Conservation and Sustainable Management of Living Natural Resources Guideline. World Bank Group.

iNaturalist. 2021. A Community for Naturalists. Website: iNaturalisthttps://www.inaturalist.org

IUCN Red List of Threatened Species. Version (2017) ; <u>http://www.iucnredlist.org</u>.

IUCN. (2019); From The IUCN Red List of Threatened Species: <u>http://www.iucnredlist.org/</u>

IUCN. 2021. The IUCN Red List of Threatened Species. [Online], Available at: www.iucnredlist.org

Kent, M. (2012); Vegetation description and data analysis: a practical approach (2nd ed.). Chichester, West Sussex, UK: John Wiley & Sons.

Kershaw, John, Ducey, Mark, W. Beers, Thomas & Husch, Bertram. (2016); Forest Mensuration.

KEW. (2019). From Royal Botanic Gardens: https://www.kew.org/science

Lepage, D. 2021. Avibase - Bird Checklists of the World: Ghana. Website: https://avibase.bsc-eoc.org

Mayaux, P., Bartholomé, E., Fritz, S., & Belward, A. (2004); A new land-cover map of Africa for the year 2000. Journal of Biogeography, 31 (6), 861-877.

Melletti, Mario & Penteriani, V. & Boitani, Luigi. 2007. Habitat preferences of the secretive Forest Buffalo (Syncerus caffer nanus) in Central Africa. Journal of Zoology. 271. 178 - 186.

Newbery DM, Songwe NS, Chuyong GB. (1998); Phenology and dynamics of an African rainforest at Korup, Cameroon. In: Newbery DM, Prins HHT, Brown ND, eds. Dynamics of tropical communities. Oxford, UK: Blackwell Science, 267–308.

Nwoboshi, L.C. (1982); Tropical Silviculture: Principles and Techniques. Ibadan University press, Nigeria. 333p

Oboho, E. G. and Urughu, J. A. (2010); Effects of pre-germination treatments on the germination and early growth of *Garcinia kola* (Heckel), *African Journal of General Agriculture, 6: 211-218*.

Oduro, W. and Danquah, E. 2012. Ecological Studies for the Form Ghana Agro-Forestry Project in Tain II Forest Reserve, Ghana. Department of Wildlife and Range Management FRNR – KNUST – Ghana

Oduro, W., Danquah, E., Nutsuakor, M.E., Ossom, B., Kyere-Diabor, A. 2018. Flora and Fauna Study in the Tain II Reserve.



Olson, D. M. (2001). Terrestrial ecoregions of the world: a new map of life on Earth. Bioscience , 51 (11), 933-938.

Osaigbovo A. U. and Nwaoguala C. N. C. (2011); Growth response of black velvet tamarind (*Dialium guineense* Willd) seedling to different potting media. *Journal of Applied and Natural Science*, 3 (2): 166-170.

Owonubi J.J. and Otegbeye G.O. (2004); Disappearing Forests: A Review of the Challenges for Conservation of Genetic Resources and Environmental Management, J. For. Res. Manage. 1 & 2: 1-11.

Pappoe ANM, Armah FA, Quaye EC, Kwakye PK and Buxton GNT (2010), Composition and stand structure of a tropical Moist Semi-deciduous forest in Ghana. International Research Journal of Plant Science 4, 95–106.

Plant Resources of Tropical Africa (PROTA), (2019); [Online] Available at: http://www.prota.org/.

Poorter, L., Bongers, F., Kouame, F., & Hawthorne, W. (2004); Biodiversity of West African Forests: An Ecological Atlas of Woody Plant Species (1st ed.). Wallingford, Oxon, UK: CABI Pub.

RÖDEL, M.-O. & A.C. AGYEI (2003): Amphibians, of the Togo-Volta highlands, eastern Ghana. – Salamandra, 39: 207-234.

Rödel, M.-O., & R. Ernst. 2000. Bufo taiensis n. sp., eine, neue Kröte aus dem Taï-Nationalpark, Elfenbeinküste. herpetofauna 22 (125): 9–16.

Rödel, M.-O., and R. Ernst. 2002. A new Phrynobatrachus from the Upper Guinean rain forest, West Africa, including a description of a new reproductive mode for the genus. Journal of Herpetology 36:561–571

Rosoman, G., Sheun, S.S., Opal, C., Anderson, P., and Trapshah, R. (2017); The HCS Approach Toolkit. Singapore: HCS Approach Steering Group.

Sayre, R., Comer, P., Hak, J., Josse, C., Bow, J., Warner, H., et al. (2013); A New Map of Standardized Terrestrial Ecosystems of Africa. Association of American Geographers, Washington, DC.

Schiøtz, A. 1964. A preliminary list of amphibians collected in Sierra Leone. Videnskabelige Meddelelser fraDansk Naturhistorisk Forening 129:19–33.

Sinclair, I. & Ryan, P. 2010. Birds of Africa south of the Sahara: a comprehensive illustrative guide. 2nd edition. Struik Publishers, Cape Town.

Skinner, J.D. & Smithers, R.H.N. 1990. The Mammals of the Southern African Subregion. University of Pretoria, Pretoria.

Strahler, A. (1957); Quantitative analysis of watershed geomorphology. Transactions, American Geophysical Union , 38 (6), 913-920.

Tchouto, M.G.P. (2004); Plant diversity in a Central African rain forest: implications for biodiversity conservation in Cameroon. Ph.D. thesis

Trape J, Trape S, Chirio L. 2012. Le´zards, crocodiles et tortues d'Afrique occidentale et du Sahara. Marseille: IRD Orstom.

Voorhoeve, A. (1965); Liberian High Forest Trees - a Systematic Botanical Study of the 75 Most Important or Frequent High Forest Trees, With Reference to Numerous Related Species.

Wadsworth, R & Lebie, A. 2019 What Happened to the Forests of Sierra Leone?

Webb, L., Tracey, J., Williams, W., & Lance, G. (1970); Studies in the Numerical Analysis of Complex Rain-Forest Communities: V. A Comparison of the Properties of Floristic and Physiognomic-Structural Data. The Journal of Ecology, 58 (1), 203-232.

WWF (2018); WWF Global 200. Retrieved from http://www.worldwildlife.org/pages/wwf-s-global-200





Appendix 1: Present and potentially occurring avifauna

Family	Common Name	Scientific Name	LO	BR	Guild	Status ¹	2008 ²	2012 ³	2021 ⁴	Total
ACCIPITRIDAE	Shikra	Accipiter badius	2		2	LC (S)				
ACCIPITRIDAE	Red-thighed Sparrowhawk	Accipiter erythropus	4	GCFB	4	LC (D)				
ACCIPITRIDAE	Black Goshawk	Accipiter melanoleucus	2		2	LC (D)				
ACCIPITRIDAE	Red-chested Goshawk	Accipiter toussenelii	3		2	LC (D)				
ACCIPITRIDAE	Cassin's Hawk-Eagle	Aquila africana	1	GCFB	4	LC (D)			х	x
ACCIPITRIDAE	Tawny Eagle	Aquila rapax	2		1	VU (D)				
ACCIPITRIDAE	African Hawk-Eagle	Aquila spilogaster	1		1	LC (D)			х	х
ACCIPITRIDAE	African Cuckoo-Hawk	Aviceda cuculoides	2		2	LC (S)				
ACCIPITRIDAE	Grasshopper Buzzard	Butastur rufipennis	2		2	LC (D)				
ACCIPITRIDAE	Red-necked Buzzard	Buteo auguralis	2		2	LC (I)				
ACCIPITRIDAE	Beaudouin's Snake-Eagle	Circaetus beaudouini	2		1	VU (D)				
ACCIPITRIDAE	Banded Snake-Eagle	Circaetus cinerascens	2		2	LC (D)				
ACCIPITRIDAE	Brown Snake-Eagle	Circaetus cinereus	2		1	LC (D)				
ACCIPITRIDAE	Eurasian Marsh-Harrier	Circus aeruginosus	3		1	LC (I)				
ACCIPITRIDAE	Pallid Harrier	Circus macrourus	3		1	NT (D)				
ACCIPITRIDAE	Congo Serpent-Eagle	Dryotriorchis spectabilis	3	GCFB	4	LC (D)				
ACCIPITRIDAE	Black-winged Kite	Elanus caeruleus	1		1	LC (S)			х	х
ACCIPITRIDAE	Palm-nut Vulture	Gypohierax angolensis	1		2	LC (S)			х	х
ACCIPITRIDAE	White-backed Vulture	Gyps africanus	3		1	CR (D)				
ACCIPITRIDAE	African Fish-Eagle	Haliaeetus vocifer	2		1	LC (S)				
ACCIPITRIDAE	Ayres's Hawk-Eagle	Hieraaetus ayresii	3		1	LC (S)				
ACCIPITRIDAE	Booted Eagle	Hieraaetus pennatus	2		1	LC (U)				
ACCIPITRIDAE	Wahlberg's Eagle	Hieraaetus wahlbergi	2		1	LC (S)				
ACCIPITRIDAE	Lizard Buzzard	Kaupifalco monogrammicus	2		2	LC (S)				
ACCIPITRIDAE	Long-crested Eagle	Lophaetus occipitalis	2		2	LC (I)				
ACCIPITRIDAE	Bat Hawk	Macheiramphus alcinus	2		3	LC (S)				
ACCIPITRIDAE	Dark Chanting-Goshawk	Melierax metabates	2		2	LC (S)				
ACCIPITRIDAE	Gabar Goshawk	Micronisus gabar	2		2	LC (S)				
ACCIPITRIDAE	Yellow-billed Kite	Milvus aegyptius	1		2	LC (D)		х	х	х
ACCIPITRIDAE	Black Kite	Milvus migrans	2		2	LC (S)				
ACCIPITRIDAE	Hooded Vulture	Necrosyrtes monachus	3		1	CR (D)				
ACCIPITRIDAE	European Honey-buzzard	Pernis apivorus	3		1	LC (D)				



Family	Common Name	Scientific Name	LO	BR	Guild	Status ¹	2008 ²	2012 ³	2021 ⁴	Total
ACCIPITRIDAE	African Harrier-Hawk	Polyboroides typus	1		2	LC (S)	х		х	х
ACCIPITRIDAE	Crowned Eagle	Stephanoaetus coronatus	3		3	NT (D)				
ACCIPITRIDAE	Bateleur	Terathopius ecaudatus	3		1	EN (D)				
ACCIPITRIDAE	White-headed Vulture	Trigonoceps occipitalis	3		1	CR (D)				
ACCIPITRIDAE	Long-tailed Hawk	Urotriorchis macrourus	3	GCFB	4	LC (D)				
PANDIONIDAE	Osprey	Pandion haliaetus	4		1	LC (I)				
ANATIDAE	Fulvous Whistling-Duck	Dendrocygna bicolor	4		1	LC (D)				
ANATIDAE	White-faced Whistling-Duck	Dendrocygna viduata	3		1	LC (I)				
ANATIDAE	African Pygmy-Goose	Nettapus auritus	4		3	LC (D)				
ANATIDAE	Spur-winged Goose	Plectropterus gambensis	2		1	LC (I)				
ANATIDAE	Hartlaub's Duck	Pteronetta hartlaubii	3	GCFB	4	LC (D)				
ANATIDAE	Garganey	Spatula querquedula	4		1	LC (D)				
BUCEROTIDAE	Abyssinian Ground-Hornbill	Bucorvus abyssinicus	4		1	VU (D)				
BUCEROTIDAE	Brown-cheeked Hornbill	Bycanistes cylindricus	3	GCFB	4	VU (D)				
BUCEROTIDAE	Piping Hornbill	Bycanistes fistulator	3	GCFB	4	LC (D)				
BUCEROTIDAE	Black-and-white-casqued Hornbill	Bycanistes subcylindricus	3	GCFB	4	LC (U)				
BUCEROTIDAE	Black-casqued Hornbill	Ceratogymna atrata	3	GCFB	4	LC (D)				
BUCEROTIDAE	Yellow-casqued Hornbill	Ceratogymna elata	3	GCFB	4	VU (D)				
BUCEROTIDAE	White-crested Hornbill	Horizocerus albocristatus	3	GCFB	4	LC (D)				
BUCEROTIDAE	Black Dwarf Hornbill	Horizocerus hartlaubi	3	GCFB	4	LC (D)				
BUCEROTIDAE	Red-billed Dwarf Hornbill	Lophoceros camurus	2	GCFB	3	LC (D)				
BUCEROTIDAE	African Grey Hornbill	Lophoceros nasutus	1		1	LC (S)		х	х	х
BUCEROTIDAE	African Pied Hornbill	Lophoceros fasciatus	1	GCFB	3	LC (U)	х	х	х	х
PHOENICULIDAE	White-headed Woodhoopoe	Phoeniculus bollei	2		4	LC (D)				
PHOENICULIDAE	Green Woodhoopoe	Phoeniculus purpureus	1		2	LC (D)		х	х	х
PHOENICULIDAE	Black Scimitarbill	Rhinopomastus aterrimus	1		1	LC (D)		х	х	х
PHOENICULIDAE	Forest Scimitarbill	Rhinopomastus castaneiceps	2		4	LC (D)				
UPUPIDAE	Eurasian Hoopoe	Upupa epops	2		2	LC (D)				
APODIDAE	Little Swift	Apus affinis	1		1	LC (I)			х	х
APODIDAE	Common Swift	Apus apus	1		1	LC (S)			х	х
APODIDAE	African Swift	Apus barbatus	2		1	LC (D)				
APODIDAE	Bates's Swift	Apus batesi	2	GCFB	4	LC (D)				
APODIDAE	Pallid Swift	Apus pallidus	2		1	LC (S)				
APODIDAE	African Palm-Swift	Cypsiurus parvus	1		1	LC (I)	х	х	х	х



Family	Common Name	Scientific Name	LO	BR	Guild	Status ¹	2008 ²	2012 ³	2021 ⁴	Total
APODIDAE	Cassin's Spinetail	Neafrapus cassini	2	GCFB	3	LC (S)				
APODIDAE	Sabine's Spinetail	Rhaphidura sabini	2	GCFB	3	LC (S)				
APODIDAE	Alpine Swift	Apus melba	2		1	LC (S)				
APODIDAE	Black Spinetail	Telacanthura melanopygia	2	GCFB	3	LC (S)				
APODIDAE	Mottled Spinetail	Telacanthura ussheri	2		2	LC (D)				
CAPRIMULGIDAE	Long-tailed Nightjar	Caprimulgus climacurus	2		2	LC (S)				
CAPRIMULGIDAE	Eurasian Nightjar	Caprimulgus europaeus	2		2	LC (D)				
CAPRIMULGIDAE	Plain Nightjar	Caprimulgus inornatus	2		2	LC (S)				
CAPRIMULGIDAE	Standard-winged Nightjar	Caprimulgus longipennis	2		1	LC (S)				
CAPRIMULGIDAE	Brown Nightjar	Caprimulgus binotatus	2	GCFB	3	LC (D)				
BURHINIDAE	Senegal Thick-knee	Burhinus senegalensis	2		1	LC (U)				
CHARADRIIDAE	Little Ringed Plover	Charadrius dubius	2		1	LC (S)				
CHARADRIIDAE	Forbes's Plover	Charadrius forbesi	4		1	LC (U)				
CHARADRIIDAE	Common Ringed Plover	Charadrius hiaticula	2		1	LC (D)				
CHARADRIIDAE	White-fronted Plover	Charadrius marginatus	4		1	LC (D)				
CHARADRIIDAE	Kittlitz's Plover	Charadrius pecuarius	3		1	LC (U)				
CHARADRIIDAE	White-headed Lapwing	Vanellus albiceps	4		1	LC (S)				
CHARADRIIDAE	Wattled Lapwing	Vanellus senegallus	3		1	LC (S)				
CHARADRIIDAE	Spur-winged Lapwing	Vanellus spinosus	4		1	LC (I)				
GLAREOLIDAE	Temminck's Courser	Cursorius temminckii	4		1	LC (S)				
GLAREOLIDAE	Gray Pratincole	Glareola cinerea	4		2	LC (U)				
GLAREOLIDAE	Rock Pratincole	Glareola nuchalis	4		2	LC (D)				
GLAREOLIDAE	Collared Pratincole	Glareola pratincola	4		2	LC (D)				
GLAREOLIDAE	Bronze-winged Courser	Rhinoptilus chalcopterus	4		1	LC (S)				
JACANIDAE	African Jacana	Actophilornis africanus	2		2	LC (S)				
LARIDAE	Whiskered Tern	Chlidonias hybrida	4		1	LC (S)				
LARIDAE	White-winged Tern	Chlidonias leucopterus	4		1	LC (S)				
LARIDAE	Caspian Tern	Hydroprogne caspia	4		1	LC (I)				
LARIDAE	Lesser Black-backed Gull	Larus fuscus	4		1	LC (I)				
PLUVIANIDAE	Egyptian Plover	Pluvianus aegyptius	4		1	LC (D)				
RECURVIROSTRIDAE	Black-winged Stilt	Himantopus himantopus	3		1	LC (I)				
ROSTRATULIDAE	Greater Painted-Snipe	Rostratula benghalensis	2		1	LC (D)				
SCOLOPACIDAE	Common Sandpiper	Actitis hypoleucos	2		1	LC (D)				
SCOLOPACIDAE	Little Stint	Calidris minuta	2		1	LC (I)				



Family	Common Name	Scientific Name	LO	BR	Guild	Status ¹	2008 ²	2012 ³	2021 ⁴	Total
SCOLOPACIDAE	Ruff	Calidris pugnax	2		1	LC (D)				
SCOLOPACIDAE	Temminck's Stint	Calidris temminckii	4		1	LC (U)				
SCOLOPACIDAE	Common Snipe	Gallinago gallinago	2		1	LC (D)				
SCOLOPACIDAE	Great Snipe	Gallinago media	3		1	NT (D)				
SCOLOPACIDAE	Jack Snipe	Lymnocryptes minimus	3		1	LC (S)				
SCOLOPACIDAE	Spotted Redshank	Tringa erythropus	4		1	LC (S)				
SCOLOPACIDAE	Wood Sandpiper	Tringa glareola	2		1	LC (S)				
SCOLOPACIDAE	Common Greenshank	Tringa nebularia	2		1	LC (S)				ĺ
SCOLOPACIDAE	Green Sandpiper	Tringa ochropus	4		1	LC (I)				
SCOLOPACIDAE	Marsh Sandpiper	Tringa stagnatilis	2		1	LC (D)				
SCOLOPACIDAE	Common Redshank	Tringa totanus	4		1	LC (U)				
TURNICIDAE	Black-rumped Buttonquail	Turnix nanus	2		2	LC (D)				
TURNICIDAE	Small Buttonquail	Turnix sylvaticus	2		2	LC (D)				
CICONIIDAE	Abdim's Stork	Ciconia abdimii	2		1	LC (D)				
CICONIIDAE	White Stork	Ciconia ciconia	2		1	LC (I)				
CICONIIDAE	Woolly-necked Stork	Ciconia episcopus	2		2	LC (S)				
COLUMBIDAE	Speckled Pigeon	Columba guinea	2		2	LC (S)				ĺ
COLUMBIDAE	Bronze-naped Pigeon	Columba iriditorques	2		3	LC (S)				
COLUMBIDAE	Afep Pigeon	Columba unicincta	2	GCFB	3	LC (D)				
COLUMBIDAE	Namaqua Dove	Oena capensis	1		1	LC (I)			х	х
COLUMBIDAE	Laughing Dove	Streptophelia senegalensis	1		1	LC (S)		х	х	х
COLUMBIDAE	Red-eyed Dove	Streptopelia semitorquata	1		2	LC (I)	х	х	х	х
COLUMBIDAE	Vinaceous Dove	Streptopelia vinacea	2		1	LC (S)				ĺ
COLUMBIDAE	African Green-Pigeon	Treron calvus	1p		3	LC (D)		х		х
COLUMBIDAE	Bruce's Green-Pigeon	Treron waalia	2		3	LC (D)				
COLUMBIDAE	Black-billed Wood-Dove	Turtur abyssinicus	2		3	LC (S)				ĺ
COLUMBIDAE	Blue-spotted Wood-Dove	Turtur afer	1		3	LC (S)	х		х	х
COLUMBIDAE	Blue-headed Wood-Dove	Turtur brehmeri	1p	GCFB	3	LC (D)		х		х
COLUMBIDAE	Tambourine Dove	Turtur tympanistria	1		3	LC (S)		х	х	х
ALCEDINIDAE	Shining-blue Kingfisher	Alcedo quadribrachys	2		3	LC (S)				
ALCEDINIDAE	Pied Kingfisher	Ceryle rudis	2		2	LC (U)				
ALCEDINIDAE	Malachite Kingfisher	Corythornis cristatus	1		2	LC (S)			x	х
ALCEDINIDAE	White-bellied Kingfisher	Corythornis leucogaster	2	GCFB	3	LC (S)				
ALCEDINIDAE	Chocolate-backed Kingfisher	Halcyon badia	1	GCFB	4	LC (D)			х	x



Family	Common Name	Scientific Name	LO	BR	Guild	Status ¹	2008 ²	2012 ³	2021 ⁴	Total
ALCEDINIDAE	Striped Kingfisher	Halcyon chelicuti	2		1	LC (S)				
ALCEDINIDAE	Gray-headed Kingfisher	Halcyon leucocephala	2		1	LC (S)				
ALCEDINIDAE	Blue-breasted Kingfisher	Halcyon malimbica	1		3	LC (D)			х	х
ALCEDINIDAE	Woodland Kingfisher	Halcyon senegalensis	2		2	LC (S)				
ALCEDINIDAE	African Dwarf Kingfisher	Ispidina lecontei	2	GCFB	4	LC (S)				
ALCEDINIDAE	African Pygmy Kingfisher	Ispidina picta	1р		2	LC (S)		х		х
ALCEDINIDAE	Giant Kingfisher	Megaceryle maxima	2		1	LC (D)				
CORACIIDAE	Abyssinian Roller	Coracias abyssinicus	4		1	LC (I)				
CORACIIDAE	Blue-bellied Roller	Coracias cyanogaster	1	SGSB	1	LC (D)			х	х
CORACIIDAE	European Roller	Coracias garrulus	2		1	LC (D)				
CORACIIDAE	Rufous-crowned Roller	Coracias naevius	2		2	LC (D)				
CORACIIDAE	Broad-billed Roller	Eurystomus glaucurus	1p		2	LC (S)		х		х
CORACIIDAE	Blue-throated Roller	Eurystomus gularis	1p	GCFB	3	LC (D)		х		х
MEROPIDAE	White-throated Bee-eater	Merops albicollis	1p		2	LC (S)		х		х
MEROPIDAE	Red-throated Bee-eater	Merops bulocki	2	SGSB	1	LC (S)				
MEROPIDAE	Black Bee-eater	Merops gularis	4	GCFB	4	LC (S)				
MEROPIDAE	Swallow-tailed Bee-eater	Merops hirundineus	2		1	LC (S)				
MEROPIDAE	Rosy Bee-eater	Merops malimbicus	4	GCFB	4	LC (U)				
MEROPIDAE	Northern Carmine Bee-eater	Merops nubicus	3		1	LC (D)				
MEROPIDAE	Blue-cheeked Bee-eater	Merops persicus	2		2	LC (S)				
MEROPIDAE	Little Bee-eater	Merops pusillus	1		1	LC (D)			х	х
CUCULIDAE	Black-throated Coucal	Centropus leucogaster	1p	GCFB	3	LC (S)	х			х
CUCULIDAE	Blue-headed Coucal	Centropus monachus	2		2	LC (S)				
CUCULIDAE	Senegal Coucal	Centropus senegalensis	1		1	LC (S)	х	х	х	х
CUCULIDAE	Long-tailed Cuckoo	Cercococcyx lemaireae	3		1	NT (D)				
CUCULIDAE	Olive Long-tailed Cuckoo	Cercococcyx olivinus	2	GCFB	3	LC (S)				
CUCULIDAE	Blue Malkoha	Ceuthmochares aereus	1		3	LC (S)			х	х
CUCULIDAE	Diederic Cuckoo	Chrysococcyx caprius	1		2	LC (S)		х	х	х
CUCULIDAE	African Emerald Cuckoo	Chrysococcyx cupreus	1		3	LC (S)			х	х
CUCULIDAE	Yellow-throated Cuckoo	Chrysococcyx flavigularis	3	GCFB	4	LC (D)				
CUCULIDAE	Klaas's Cuckoo	Chrysococcyx klaas	1		1	LC (S)	х	х	х	х
CUCULIDAE	Great Spotted Cuckoo	Clamator glandarius	3		1	LC (S)				
CUCULIDAE	Pied Cuckoo	Clamator jacobinus	3		2	LC (S)				
CUCULIDAE	Levaillant's Cuckoo	Clamator levaillantii	2		2	LC (S)				



Family	Common Name	Scientific Name	LO	BR	Guild	Status ¹	2008 ²	2012 ³	2021 ⁴	Total
CUCULIDAE	Common Cuckoo	Cuculus canorus	2		2	LC (D)				
CUCULIDAE	Black Cuckoo	Cuculus clamosus	2		2	LC (S)				
CUCULIDAE	African Cuckoo	Cuculus gularis	2		2	LC (S)				
CUCULIDAE	Red-chested Cuckoo	Cuculus solitarius	2		2	LC (S)				
CUCULIDAE	Thick-billed Cuckoo	Pachycoccyx audeberti	2		2	LC (D)				
FALCONIDAE	Fox Kestrel	Falco alopex	2	SGSB	1	LC (S)				
FALCONIDAE	Grey Kestrel	Falco ardosiaceus	1		1	LC (S)		х	х	х
FALCONIDAE	Lanner Falcon	Falco biarmicus	2		2	LC (I)				
FALCONIDAE	African Hobby	Falco cuvierii	1		2	LC (D)			х	х
FALCONIDAE	Peregrine Falcon	Falco peregrinus	2		2	LC (S)				
FALCONIDAE	Red-knecked Falcon	Falco ruficollis	2		2	LC (D)				
FALCONIDAE	Eurasian Kestrel	Falco tinnunculus	2		2	LC (D)				
FALCONIDAE	Red-footed Falcon	Falco vespertinus	2		2	NT (D)				
NUMIDIDAE	White-breasted Guineafowl	Agelastes meleagrides	4	GCFB	4	VU (D)				
NUMIDIDAE	Crested Guineafowl	Guttera pucherani	2		3	LC (S)				
NUMIDIDAE	Helmeted Guineafowl	Numida meleagris	2		1	LC (S)				
ODONTOPHORIDAE	Stone Partridge	Ptilopachus petrosus	4		1	LC (S)				
PHASIANIDAE	White-throated Francolin	Campocolinus albogularis	2		2	LC (S)				
PHASIANIDAE	Latham's Francolin	Peliperdix lathami	2	GCFB	3	LC (D)				
PHASIANIDAE	Ahanta Francolin	Pternistis ahantensis	1p	GCFB	3	LC (D)		х		х
PHASIANIDAE	Double-spurred Francolin	Pternistis bicalcaratus	1		2	LC (D)	х		х	х
PHASIANIDAE	Blue Quail	Synoicus adansonii	2		2	LC (S)				
HELIORNITHIDAE	African Finfoot	Podica senegalensis	4		2	LC (D)				
RALLIDAE	Gray-throated Rail	Canirallus oculeus	3	GCFB	4	LC (D)				
RALLIDAE	African Crake	Crex egregia	3		1	LC (S)				
RALLIDAE	Eurasian Moorhen	Gallinula chloropus	3		1	LC (S)				
RALLIDAE	Nkulengu Rail	Himantornis haematopus	3	GCFB	4	LC (D)				
RALLIDAE	Allen's Gallinule	Porphyrio alleni	3		1	LC (D)				
RALLIDAE	White-spotted Flufftail	Sarothrura pulchra	4	GCFB	4	LC (D)				
RALLIDAE	Black Crake	Zapornia flavirostra	2		2	LC (U)				
MUSOPHAGIDAE	Great Blue Turaco	Corythaeola cristata	1		3	LC (S)	х		х	х
MUSOPHAGIDAE	Western Plantain-eater	Crinifer piscator	1		2	LC (S)			х	х
MUSOPHAGIDAE	Violet Turaco	Musophaga violacea	3	SGSB	1	LC (S)				
MUSOPHAGIDAE	Yellow-billed Turaco	Tauraco macrorhynchus	3	GCFB	4	LC (D)				



Family	Common Name	Scientific Name	LO	BR	Guild	Status ¹	2008 ²	2012 ³	2021 ⁴	Total
MUSOPHAGIDAE	Guinea Turaco	Tauraco persa	1	GCFB	4	LC (S)		х	х	х
OTIDIDAE	Black-bellied Bustard	Lissotis melanogaster	4		1	LC (D)				
OTIDIDAE	Denham's Bustard	Neotis denhami	4		1	NT (D)				
ACROCEPHALIDAE	Great Reed Warbler	Acrocephalus arundinaceus	3		1	LC (D)				
ACROCEPHALIDAE	Sedge Warbler	Acrocephalus schoenobaenus	3		1	LC (S)				
ACROCEPHALIDAE	Eurasian Reed Warbler	Acrocephalus scirpaceus	3		1	LC (S)				
ACROCEPHALIDAE	Icterine Warbler	Hippolais icterina	3		1	LC (D)				
ACROCEPHALIDAE	Melodious Warbler	Hippolais polyglotta	3		1	LC (I)				
ACROCEPHALIDAE	Western Olivaceous Warbler	Iduna opaca	3		1	LC (D)				
ALAUDIDAE	Flappet Lark	Mirafra rufocinnamomea	2		1	LC (D)				
CALYPTOMENIDAE	African Broadbill	Smithornis capensis	3		3	LC (D)				
CALYPTOMENIDAE	Rufous-sided Broadbill	Smithornis rufolateralis	3	GCFB	4	LC (D)				
CAMPEPHAGIDAE	Red-shouldered Cuckooshrike	Campephaga phoenicea	4		3	LC (S)				
CAMPEPHAGIDAE	Purple-throated Cuckooshrike	Campephaga quiscalina	4		3	LC (D)				
CAMPEPHAGIDAE	White-breasted Cuckooshrike	Coracina pectoralis	4		3	LC (D)				
CAMPEPHAGIDAE	Blue Cuckooshrike	Cyanograucalus azureus	4	GCFB	4	LC (D)				
CAMPEPHAGIDAE	Ghana Cuckooshrike	Lobotos lobatus	4		4	VU (D)				
CISTICOLIDAE	Yellow-breasted Apalis	Apalis flavida	2		2	LC (I)				
CISTICOLIDAE	Black-capped Apalis	Apalis nigriceps	2	GCFB	3	LC (S)				
CISTICOLIDAE	Sharpe's Apalis	Apalis sharpii	3	GCFB	4	LC (D)				
CISTICOLIDAE	Black-capped Rufous-Warbler	Bathmocercus cerviniventris	4	GCFB	4	DD (D)				
CISTICOLIDAE	Green-backed Camaroptera	Camaroptera brachyura	1		2	LC (I)	х	х	х	х
CISTICOLIDAE	Olive-green Camaroptera	Camaroptera chloronota	1p	GCFB	4	LC (U)		x		x
CISTICOLIDAE	Yellow-browed Camaroptera	Camaroptera superciliaris	4	GCFB	4	LC (S)				
CISTICOLIDAE	Siffling Cisticola	Cisticola brachypterus	3		1	LC (S)				
CISTICOLIDAE	Zitting Cisticola	Cisticola juncidus	1		1	LC (S)		x	x	x
CISTICOLIDAE	Singing Cisticola	Cisticola cantans	3		1	LC (S)				
CISTICOLIDAE	Red-faced Cisticola	Cisticola erythrops	1		1	LC (S)			х	х
CISTICOLIDAE	Whistling Cisticola	Cisticola lateralis	3		1	LC (S)				
CISTICOLIDAE	Winding Cisticola	Cisticola marginatus	3		1	LC (S)				
CISTICOLIDAE	Croaking Cisticola	Cisticola natalensis	3		1	LC (S)				
CISTICOLIDAE	Rufous-crowned Eremomela	Eremomela badiceps	3	GCFB	4	LC (S)				
CISTICOLIDAE	Senegal Eremomela	Eremomela pusilla	3	SGSB	1	LC (S)				
CISTICOLIDAE	Oriole Warbler	Hypergerus atriceps	2	SGSB	1	LC (S)				



Family	Common Name	Scientific Name	LO	BR	Guild	Status ¹	2008 ²	2012 ³	2021 ⁴	Total
CISTICOLIDAE	Red-winged Prinia	Prinia erythroptera	1p		1	LC (S)	х			x
CISTICOLIDAE	Tawny-flanked Prinia	Prinia subflava	1		1	LC (S)	x		x	x
CORVIDAE	Pied Crow	Corvus albus	1		2	LC (S)			х	x
CORVIDAE	Piapiac	Ptilostomus afer	4	SGSB	1	LC (S)				
DICRURIDAE	Shining Drongo	Dicrurus atripennis	1	GCFB	3	LC (D)		х	х	х
DICRURIDAE	Velvet-mantled Drongo	Dicrurus modestus	2		3	LC (S)				
DICRURIDAE	Fork-tailed Drongo	Dicrurus adsimilis	1		2	LC (S)		х	х	х
EMBERIZIDAE	Cabanis's Bunting	Emberiza cabanisi	2		2	LC (S)				
ESTRILDIDAE	Orange-cheeked Waxbill	Estrilda melpoda	1		2	LC (S)		х	х	х
ESTRILDIDAE	Lavender Waxbill	Glaucestrilda caerulescens	1p	SGSB	1	LC (S)		х		х
ESTRILDIDAE	Black-bellied Firefinch	Lagonosticta rara	2	SGSB	1	LC (S)				
ESTRILDIDAE	African Firefinch	Lagonosticta rubricata	1		2	LC (S)			х	х
ESTRILDIDAE	Bar-breasted Firefinch	Lagonosticta rufopicta	2	SGSB	1	LC (S)				
ESTRILDIDAE	Red-billed Firefinch	Lagonosticta senegala	2		2	LC (S)				
ESTRILDIDAE	Green-backed Twinspot	Mandingoa nitidula	2		3	LC (S)				
ESTRILDIDAE	Chestnut-breasted Nigrita	Nigrita bicolor	3	GCFB	4	LC (S)				
ESTRILDIDAE	Grey-headed Nigrita	Nigrita canicapillus	1		4	LC (S)	х	х	х	х
ESTRILDIDAE	White-breasted Nigrita	Nigrita fusconotus	3	GCFB	4	LC (S)				
ESTRILDIDAE	Red-fronted Antpecker	Parmoptila rubrifrons	3	GCFB	4	NT (D)				
ESTRILDIDAE	Black-bellied Seedcracker	Pyrenestes ostrinus	3		2	LC (S)				
ESTRILDIDAE	Red-faced Pytilia	Pytilia hypogrammica	3	SGSB	1	LC (S)				
ESTRILDIDAE	Black-and-white Mannikin	Spermestes bicolor	2		3	LC (S)				
ESTRILDIDAE	Bronze Mannikin	Spermestes cucullata	1		2	LC (S)		х	х	х
ESTRILDIDAE	Magpie Mannikin	Spermestes fringilloides	2		3	LC (S)				
ESTRILDIDAE	Western Bluebill	Spermophaga haematina	3	GCFB	4	LC (S)				
ESTRILDIDAE	Red-cheeked Cordonbleu	Uraeginthus bengalus	2		1	LC (S)				
FRINGILLIDAE	West African Seedeater	Crithagra canicapilla	3		2	LC (S)				
FRINGILLIDAE	Yellow-fronted Canary	Crithagra mozambica	3		1	LC (D)				
HIRUNDINIDAE	Lesser Striped Swallow	Cecropis abyssinica	1		2	LC (I)			х	х
HIRUNDINIDAE	Red-rumped Swallow	Cecropis daurica	2		2	LC (S)				
HIRUNDINIDAE	Rufous-chested Swallow	Cecropis semirufa	1		1	LC (I)			х	x
HIRUNDINIDAE	Common House-Martin	Delichon urbicum	1		1	LC (D)			х	х
HIRUNDINIDAE	Pied-winged Swallow	Hirundo leucosoma	2	SGSB	1	LC (I)				
HIRUNDINIDAE	White-throated Blue Swallow	Hirundo nigrita	4	GCFB	4	LC (I)				



Family	Common Name	Scientific Name	LO	BR	Guild	Status ¹	2008 ²	2012 ³	2021 ⁴	Total
HIRUNDINIDAE	Barn Swallow	Hirundo rustica	1		1	LC (D)			х	х
HIRUNDINIDAE	Wire-tailed Swallow	Hirundo smithii	2		2	LC (I)				
HIRUNDINIDAE	Banded Martin	Neophedina cincta	2		1	LC (I)				
HIRUNDINIDAE	Preuss's Swallow	Petrochelidon preussi	2		2	LC (I)				
HIRUNDINIDAE	Square-tailed Sawwing	Psalidoprocne nitens	2	GCFB	3	LC (D)				
HIRUNDINIDAE	Fanti Sawwing	Psalidoprocne obscura	2	GCFB	3	LC (S)				
HIRUNDINIDAE	Bank Swallow	Riparia riparia	2		2	LC (D)				
HYLIOTIDAE	Yellow-bellied Hyliota	Hyliota flavigaster	3		2	LC (D)				
HYLIOTIDAE	Violet-backed Hyliota	Hyliota violacea	3	GCFB	4	LC (D)				
LANIIDAE	Yellow-billed Shrike	Lanius corvinus	3	SGSB	1	LC (U)				
LANIIDAE	Woodchat Shrike	Lanius senator	3		2	LC (D)				
LEIOTRICHIDAE	Brown Babbler	Turdoides plebejus	3		2	LC (S)				
LEIOTRICHIDAE	Blackcap Babbler	Turdoides reinwardtii	3	SGSB	1	LC (D)				
LOCUSTELLIDAE	Little Rush Warbler	Bradypterus baboecala	2		1	LC (S)				
MACROSPHENIDAE	Gray Longbill	Macrosphenus concolor	3	GCFB	4	LC (S)				
MACROSPHENIDAE	Kemp's Longbill	Macrosphenus kempi	3	GCFB	4	LC (S)				
MACROSPHENIDAE	Moustached Grass-Warbler	Melocichla mentalis	3		1	LC (S)				
MACROSPHENIDAE	Northern Crombec	Sylvietta brachyura	1p		2	LC (S)	х			х
MACROSPHENIDAE	Lemon-bellied Crombec	Sylvietta denti	3	GCFB	4	LC (S)				
MACROSPHENIDAE	Green Crombec	Sylvietta virens	2	GCFB	3	LC (S)				
MALACONOTIDAE	Marsh Tchagra	Tchagra minutus	2		1	LC (D)				
MALACONOTIDAE	Many-colored Bushshrike	Telophorus multicolor	2		2	LC (S)				
MALACONOTIDAE	Sulphur-breasted Bushshrike	Telophorus sulfureopectus	2		1	LC (S)				
MALACONOTIDAE	Northern Puffback	Dryoscopus gambensis	1		2	LC (S)			х	х
MALACONOTIDAE	Sabine's Puffback	Dryoscopus sabini	2	GCFB	3	LC (S)				
MALACONOTIDAE	Yellow-crowned Gonolek	Laniarius barbarus	3		3	LC (S)				
MALACONOTIDAE	Lowland Sooty Boubou	Laniarius leucorhynchus	3	GCFB	4	LC (S)				
MALACONOTIDAE	Gray-headed Bushshrike	Malaconotus blanchoti	2		2	LC (I)				
MALACONOTIDAE	Fiery-breasted Bushshrike	Malaconotus cruentus	2	GCFB	3	LC (D)				
MALACONOTIDAE	Lagden's Bushshrike	Malaconotus lagdeni	4		4	NT (D)				
MALACONOTIDAE	Brubru	Nilaus afer	2		1	LC (S)				
MALACONOTIDAE	Brown-crowned Tchagra	Tchagra australis	2		1	LC (S)				
MALACONOTIDAE	Black-crowned Tchagra	Tchagra senegalus	1		1	LC (S)			х	х
MONARCHIDAE	Black-headed Paradise-Flycatcher	Terpsiphone rufiventer	1	GCFB	4	LC (D)	х	х	х	х



Family	Common Name	Scientific Name	LO	BR	Guild	Status ¹	2008 ²	2012 ³	2021 ⁴	Total
MONARCHIDAE	African Paradise-Flycatcher	Terpsiphone viridis	1		2	LC (S)		х	х	х
MONARCHIDAE	Blue-headed Crested-Flycatcher	Trochocercus nitens	2	GCFB	3	LC (D)				
MOTACILLIDAE	Red-throated Pipit	Anthus cervinus	3		1	LC (S)				
MOTACILLIDAE	Plain-backed Pipit	Anthus leucophrys	3		1	LC (S)				
MOTACILLIDAE	Tree Pipit	Anthus trivialis	3		1	LC (D)				
MOTACILLIDAE	Yellow-throated Longclaw	Macronyx croceus	2		1	LC (S)				
MOTACILLIDAE	African Pied Wagtail	Motacilla aguimp	2		2	LC (S)				
MOTACILLIDAE	Western Yellow Wagtail	Motacilla flava	2		2	LC (D)				
MUSCICAPIDAE	Pale Flycatcher	Agricola pallidus	1		2	LC (S)		х	х	х
MUSCICAPIDAE	White-tailed Alethe	Alethe diademata	2	GCFB	3	LC (D)				
MUSCICAPIDAE	Dusky-blue Flycatcher	Bradornis comitatus	2	GCFB	3	LC (S)				
MUSCICAPIDAE	Ussher's Flycatcher	Bradornis ussheri	2	GCFB	3	LC (S)				
MUSCICAPIDAE	Brown-chested Alethe	Chamaetylas poliocephala	2		3	LC (D)				
MUSCICAPIDAE	White-crowned Robin-Chat	Cossypha albicapillus	2	SGSB	1	LC (S)				
MUSCICAPIDAE	Blue-shouldered Robin-Chat	Cossypha cyanocampter	2	GCFB	3	LC (D)				
MUSCICAPIDAE	Snowy-crowned Robin-Chat	Cossypha niveicapilla	2		3	LC (S)				
MUSCICAPIDAE	European Pied Flycatcher	Ficedula hypoleuca	1p		2	LC (D)		х		х
MUSCICAPIDAE	Ashy Flycatcher	Fraseria caerulescens	2		1	LC (S)				
MUSCICAPIDAE	White-browed Forest-Flycatcher	Fraseria cinerascens	2	GCFB	3	LC (S)				
MUSCICAPIDAE	Gray-throated Tit-Flycatcher	Fraseria griseigularis	2	GCFB	3	LC (D)				
MUSCICAPIDAE	African Forest-Flycatcher	Fraseria ocreata	2	GCFB	3	LC (S)				
MUSCICAPIDAE	Olivaceous Flycatcher	Fraseria olivascens	2	GCFB	3	LC (S)				
MUSCICAPIDAE	Gray Tit-Flycatcher	Fraseria plumbea	2		2	LC (S)				
MUSCICAPIDAE	Tessmann's Flycatcher	Fraseria tessmanni	2	GCFB	3	LC (U)				
MUSCICAPIDAE	Common Nightingale	Luscinia megarhynchos	2		2	LC (S)				
MUSCICAPIDAE	Northern Black-Flycatcher	Melaenornis edolioides	1р		2	LC (S)		х		х
MUSCICAPIDAE	Swamp Flycatcher	Muscicapa aquatica	2		2	LC (S)				
MUSCICAPIDAE	Cassin's Flycatcher	Muscicapa cassini	2	GCFB	3	LC (S)				
MUSCICAPIDAE	Little Flycatcher	Muscicapa epulata	2	GCFB	3	LC (S)				
MUSCICAPIDAE	Spotted Flycatcher	Muscicapa striata	2		2	LC (D)				
MUSCICAPIDAE	White-fronted Black-Chat	Oenanthe albifrons	2	SGSB	1	LC (S)				
MUSCICAPIDAE	Whinchat	Saxicola rubetra	4		1	LC (D)				
MUSCICAPIDAE	Forest Robin	Stiphrornis erythrothorax	2	GCFB	3	LC (D)				
MUSCICAPIDAE	Forest Scrub Robin	Tychaedon leucosticta	2		3	LC (D)				



Family	Common Name	Scientific Name	LO	BR	Guild	Status ¹	2008 ²	2012 ³	2021 ⁴	Total
NECTARINIIDAE	Mouse-brown Sunbird	Anthreptes gabonicus	4	GCFB	4	LC (S)				
NECTARINIIDAE	Western Violet-backed Sunbird	Anthreptes longuemarei	4		3	LC (S)				
NECTARINIIDAE	Green Sunbird	Anthreptes rectirostris	3	GCFB	4	LC (S)				
NECTARINIIDAE	Little Green Sunbird	Anthreptes seimundi	1p	GCFB	3	LC (S)		х		x
NECTARINIIDAE	Buff-throated Sunbird	Chalcomitra adelberti	1p	GCFB	3	LC (S)	х			x
NECTARINIIDAE	Scarlet-chested Sunbird	Chalcomitra senegalensis	2		2	LC (S)				
NECTARINIIDAE	Bates's Sunbird	Cinnyris batesi	2	GCFB	3	LC (S)				
NECTARINIIDAE	Olive-bellied Sunbird	Cinnyris chloropygius	1p		2	LC (S)	х			x
NECTARINIIDAE	Splendid Sunbird	Cinnyris coccinigastrus	1p	SGSB	1	LC (S)	х			х
NECTARINIIDAE	Copper Sunbird	Cinnyris cupreus	1		2	LC (S)		х	х	х
NECTARINIIDAE	Johanna's Sunbird	Cinnyris johannae	2	GCFB	3	LC (D)				
NECTARINIIDAE	Tiny Sunbird	Cinnyris minullus	1	GCFB	3	LC (S)			х	х
NECTARINIIDAE	Superb Sunbird	Cinnyris superbus	2	GCFB	3	LC (D)				
NECTARINIIDAE	Variable Sunbird	Cinnyris venustus	1		2	LC (S)			х	x
NECTARINIIDAE	Blue-throated Brown Sunbird	Cyanomitra cyanolaema	2	GCFB	3	LC (S)				
NECTARINIIDAE	Olive Sunbird	Cyanomitra olivacea	1		2	LC (S)	х		х	х
NECTARINIIDAE	Green-headed Sunbird	Cyanomitra verticalis	2		2	LC (S)				
NECTARINIIDAE	Fraser's Sunbird	Deleornis fraseri	2	GCFB	3	LC (D)				
NECTARINIIDAE	Collared Sunbird	Hedydipna collaris	1		2	LC (S)	х	х	х	х
NICATORIDAE	Western Nicator	Nicator chloris	2	GCFB	3	LC (S)				
ORIOLIDAE	African Golden Oriole	Oriolus auratus	3		2	LC (D)				
ORIOLIDAE	Western Black-headed Oriole	Oriolus brachyrynchus	2	GCFB	3	LC (S)				
ORIOLIDAE	Black-winged Oriole	Oriolus nigripennis	3	GCFB	4	LC (S)				
ORIOLIDAE	Eurasian Golden Oriole	Oriolus oriolus	3		2	LC (S)				
PARIDAE	Dusky Tit	Melaniparus funereus	2	GCFB	3	LC (D)				
PARIDAE	White-shouldered Black-Tit	Melaniparus guineensis	1p		2	LC (S)		х		x
PASSERIDAE	Northern Gray-headed Sparrow	Passer griseus	1		1	LC (S)		х	х	х
PELLORNEIDAE	Blackcap Illadopsis	Illadopsis cleaveri	3	GCFB	4	LC (D)				
PELLORNEIDAE	Brown Illadopsis	Illadopsis fulvescens	3	GCFB	4	LC (S)				
PELLORNEIDAE	Puvel's Illadopsis	Illadopsis puveli	3	GCFB	4	LC (S)				
PELLORNEIDAE	Rufous-winged Illadopsis	Illadopsis rufescens	3	GCFB	4	NT (D)				
PELLORNEIDAE	Pale-breasted Illadopsis	Illadopsis rufipennis	3		2	LC (S)				
PHYLLOSCOPIDAE	Wood Warbler	Phylloscopus sibilatrix	3		2	LC (D)				
PHYLLOSCOPIDAE	Willow Warbler	Phylloscopus trochilus	2		1	LC (D)				



Family	Common Name	Scientific Name	LO	BR	Guild	Status ¹	2008 ²	2012 ³	2021 ⁴	Total
PICATHARTIDAE	White-necked Rockfowl	Picathartes gymnocephalus	4	GCFB	4	VU (D)				
PITTIDAE	African Pitta	Pitta angolensis	3		2	LC (D)				
PLATYSTEIRIDAE	West African Batis	Batis occulta	2	GCFB	3	LC (S)				
PLATYSTEIRIDAE	Senegal Batis	Batis senegalensis	2		2	LC (D)				
PLATYSTEIRIDAE	Red-cheeked Wattle-eye	Platysteira blissetti	2	GCFB	4	LC (D)				
PLATYSTEIRIDAE	West African Wattle-eye	Platysteira hormophora	2		3	LC (S)				
PLATYSTEIRIDAE	Brown-throated Wattle-eye	Platysteira cyanea	2	GCFB	4	LC (S)				
PLOCEIDAE	Grosbeak Weaver	Amblyospiza albifrons	3		2	LC (S)				
PLOCEIDAE	Red-collared Widowbird	Euplectes ardens	1p		1	LC (S)		х		х
PLOCEIDAE	Northern Red Bishop	Euplectes franciscanus	1		1	LC (S)		х	х	х
PLOCEIDAE	Black-winged Bishop	Euplectes hordeaceus	1		1	LC (S)		х	х	x
PLOCEIDAE	Yellow-mantled Widowbird	Euplectes macroura	1		1	LC (S)		х	х	х
PLOCEIDAE	Crested Malimbe	Malimbus malimbicus	2	GCFB	3	LC (S)				
PLOCEIDAE	Blue-billed Malimbe	Malimbus nitens	2	GCFB	3	LC (S)				
PLOCEIDAE	Red-headed Malimbe	Malimbus rubricollis	2	GCFB	3	LC (S)				
PLOCEIDAE	Red-vented Malimbe	Malimbus scutatus	2	GCFB	3	LC (S)				
PLOCEIDAE	Chestnut-crowned Sparrow-Weaver	Plocepasser superciliosus	2		3	LC (S)				
PLOCEIDAE	Maxwell's Black Weaver	Ploceus albinucha	2	GCFB	4	LC (S)				
PLOCEIDAE	Black-necked Weaver	Ploceus brachypterus	2		2	LC (S)				
PLOCEIDAE	Vieillot's Weaver	Ploceus nigerrimus	1	GCFB	3	LC (S)		х	х	x
PLOCEIDAE	Black-headed Weaver	Ploceus melanocephalus	1p		2	LC (S)		х		х
PLOCEIDAE	Village Weaver	Ploceus cucullatus	1		2	LC (S)	х		х	х
PLOCEIDAE	Heuglin's Masked-Weaver	Ploceus heuglini	2	SGSB	1	LC (S)				
PLOCEIDAE	Preuss's Weaver	Ploceus preussi	2	GCFB	4	LC (S)				
PLOCEIDAE	Chestnut-crowned Sparrow-Weaver	Plocepasser superciliosus	2		2	LC (S)				
PLOCEIDAE	Yellow-mantled Weaver	Ploceus tricolor	2	GCFB	3	LC (S)				
PLOCEIDAE	Red-headed Quelea	Quelea erythrops	1		1	LC (S)			х	х
PYCNONOTIDAE	Yellow-throated Greenbul	Atimastillas flavicollis	2		3	LC (S)				
PYCNONOTIDAE	Honeyguide Greenbul	Baeopogon indicator	1p	GCFB	3	LC (S)	x	х		x
PYCNONOTIDAE	Grey-headed Bristlebill	Bleda canicapillus	1p	GCFB	3	LC (S)	х	х		х
PYCNONOTIDAE	Green-tailed Bristlebill	Bleda eximius	4	GCFB	4	NT (D)				
PYCNONOTIDAE	Red-tailed Bristlebill	Bleda syndactylus	2	GCFB	3	LC (S)				
PYCNONOTIDAE	Golden Greenbul	Calyptocichla serinus	1		3	LC (S)			х	х
PYCNONOTIDAE	Simple Greenbul	Chlorocichla simplex	1р	GCFB	3	LC (S)		х		x



Family	Common Name	Scientific Name	LO	BR	Guild	Status ¹	2008 ²	2012 ³	2021 ⁴	Total
PYCNONOTIDAE	Western Bearded-Greenbul	Criniger barbatus	2	GCFB	3	LC (S)				
PYCNONOTIDAE	Red-tailed Greenbul	Criniger calurus	2	GCFB	3	LC (S)				
PYCNONOTIDAE	Yellow-bearded Greenbul	Criniger olivaceus	4	GCFB	4	VU (D)				
PYCNONOTIDAE	Ansorge's Greenbul	Eurillas ansorgei	2		3	LC (S)				
PYCNONOTIDAE	Plain Greenbul	Eurillas curvirostris	3	GCFB	4	LC (S)				
PYCNONOTIDAE	Gray Greenbul	Eurillas gracilis	3	GCFB	4	LC (S)				
PYCNONOTIDAE	Yellow-whiskered Greenbul	Eurillas latirostris	4		3	LC (S)				
PYCNONOTIDAE	Little Greenbul	Eurillas virens	1		3	LC (S)	х	х	х	х
PYCNONOTIDAE	Spotted Greenbul	Ixonotus guttatus	2	GCFB	3	LC (S)				
PYCNONOTIDAE	White-throated Greenbul	Phyllastrephus albigularis	2	GCFB	3	LC (S)				
PYCNONOTIDAE	Baumann's Greenbul	Phyllastrephus baumanni	4	GCFB	4	LC (S)				
PYCNONOTIDAE	Icterine Greenbul	Phyllastrephus icterinus	1p	GCFB	4	LC (S)		х		х
PYCNONOTIDAE	Common Bulbul	Pycnonotus barbatus	1		2	LC (I)	х	х	х	х
PYCNONOTIDAE	Leaf-love	Phyllastrephus scandens	3	GCFB	4	LC (S)				
PYCNONOTIDAE	Slender-billed Greenbul	Stelgidillas gracilirostris	1p	GCFB	3	LC (S)	х			х
PYCNONOTIDAE	Swamp Greenbul	Thescelocichla leucopleura	2	GCFB	3	LC (S)				
REMIZIDAE	Forest Penduline-Tit	Anthoscopus flavifrons	3	GCFB	4	LC (S)				
SCOTOCERCIDAE	Chestnut-capped Flycatcher	Erythrocercus mccallii	3	GCFB	4	LC (D)				
SCOTOCERCIDAE	Green Hylia	Hylia prasina	1	GCFB	4	LC (S)	х		х	х
SCOTOCERCIDAE	Tit-hylia	Pholidornis rushiae	2	GCFB	3	LC (S)				
SITTIDAE	African Spotted Creeper	Salpornis salvadori	2		3	LC (D)				
STENOSTIRIDAE	African Blue Flycatcher	Elminia longicauda	4		1	LC (S)				
STENOSTIRIDAE	Dusky Crested-Flycatcher	Elminia nigromitrata	2	GCFB	3	LC (D)				
STURNIDAE	Violet-backed Starling	Cinnyricinclus leucogaster	2		2	LC (D)				
STURNIDAE	Copper-tailed Starling	Hylopsar cupreocauda	3	GCFB	4	NT (D)				
STURNIDAE	Bronze-tailed Starling	Lamprotornis chalcurus	2	SGSB	1	LC (S)				
STURNIDAE	Lesser Blue-eared Starling	Lamprotornis chloropterus	2		2	LC (S)				
STURNIDAE	Purple Starling	Lamprotornis purpureus	2	SGSB	1	LC (S)				
STURNIDAE	Splendid Starling	Lamprotornis splendidus	2		2	LC (U)				
STURNIDAE	Chestnut-winged Starling	Onychognathus fulgidus	2	GCFB	4	LC (D)				
STURNIDAE	Narrow-tailed Starling	Poeoptera lugubris	2	GCFB	3	LC (D)				
SYLVIIDAE	Eurasian Blackcap	Sylvia atricapilla	4		1	LC (I)				
SYLVIIDAE	Garden Warbler	Sylvia borin	3		1	LC (D)				
TURDIDAE	Gray Ground-Thrush	Geokichla princei	3	GCFB	4	LC (D)				



Family	Common Name	Scientific Name	LO	BR	Guild	Status ¹	2008 ²	2012 ³	2021 ⁴	Total
TURDIDAE	White-tailed Ant-Thrush	Neocossyphus poensis	3	GCFB	4	LC (U)				
TURDIDAE	Finsch's Flycatcher-Thrush	Neocossyphus finschi	3		2	LC (D)				
TURDIDAE	African Thrush	Turdus pelios	2		2	LC (U)				
VANGIDAE	Black-and-white Shrike-flycatcher	Bias musicus	4		1	LC (D)				
VANGIDAE	African Shrike-flycatcher	Megabyas flammulatus	2	GCFB	3	LC (D)				
VANGIDAE	Red-billed Helmetshrike	Prionops caniceps	2	GCFB	3	LC (D)				
VIDUIDAE	Pin-tailed Whydah	Vidua macroura	1		2	LC (S)		х	х	х
VIDUIDAE	Togo Paradise-Whydah	Vidua togoensis	3	SGSB	1	LC (S)				
ZOSTEROPIDAE	Northern Yellow White-eye	Zosterops senegalensis	2		3	LC (S)				
ARDEIDAE	Great Egret	Ardea alba	2		1	LC (U)				
ARDEIDAE	Intermediate Egret	Ardea intermedia	2		2	LC (D)				
ARDEIDAE	Gray Heron	Ardea cinerea	2		2	LC (U)				
ARDEIDAE	Goliath Heron	Ardea goliath	4		1	LC (S)				
ARDEIDAE	Black-headed Heron	Ardea melanocephala	2		2	LC (I)				
ARDEIDAE	Purple Heron	Ardea purpurea	2		2	LC (D)				
ARDEIDAE	Squacco Heron	Ardeola ralloides	2		2	LC (U)				
ARDEIDAE	Cattle Egret	Bubulcus ibis	2		2	LC (I)				
ARDEIDAE	Striated Heron	Butorides striata	3		2	LC (D)				
ARDEIDAE	White-backed Night-Heron	Gorsachius leuconotus	4		2	LC (D)				
ARDEIDAE	Black Heron	Egretta ardesiaca	4		1	LC (S)				
ARDEIDAE	Little Egret	Egretta garzetta	3		2	LC (I)				
ARDEIDAE	Little Bittern	Ixobrychus minutus	3		2	LC (D)				
ARDEIDAE	Dwarf Bittern	Ixobrychus sturmii	3		2	LC (U)				
ARDEIDAE	Black-crowned Night-Heron	Nycticorax nycticorax	3		2	LC (D)				
ARDEIDAE	White-crested Bittern	Tigriornis leucolopha	4		2	LC (D)				
PELECANIDAE	Great White Pelican	Pelecanus onocrotalus	4		1	LC (U)				
SCOPIDAE	Hamerkop	Scopus umbretta	2		1	LC (S)				
THRESKIORNITHIDAE	Hadada Ibis	Bostrychia hagedash	2		2	LC (I)				
THRESKIORNITHIDAE	Spot-breasted Ibis	Bostrychia rara	4	GCFB	4	LC (D)				
THRESKIORNITHIDAE	African Spoonbill	Platalea alba	2		2	LC (S)				
THRESKIORNITHIDAE	Glossy Ibis	Plegadis falcinellus	2		2	LC (D)				
INDICATORIDAE	Least Honeyguide	Indicator exilis	4		2	LC (U)				
INDICATORIDAE	Greater Honeyguide	Indicator indicator	2		1	LC (I)				
INDICATORIDAE	Spotted Honeyguide	Indicator maculatus	2	GCFB	3	LC (D)				



Family	Common Name	Scientific Name	LO	BR	Guild	Status ¹	2008 ²	2012 ³	2021 ⁴	Total
INDICATORIDAE	Lesser Honeyguide	Indicator minor	2		1	LC (S)				
INDICATORIDAE	Willcocks's Honeyguide	Indicator willcocksi	4	GCFB	4	LC (U)				
INDICATORIDAE	Yellow-footed Honeyguide	Melignomon eisentrauti	4	GCFB	4	NT (D)				
INDICATORIDAE	Cassin's Honeyguide	Prodotiscus insignis	3	GCFB	4	LC (D)				
LYBIIDAE	Yellow-spotted Barbet	Buccanodon duchaillui	3	GCFB	4	LC (D)				
LYBIIDAE	Naked-faced Barbet	Gymnobucco calvus	2	GCFB	3	LC (D)				
LYBIIDAE	Bristle-nosed Barbet	Gymnobucco peli	2	GCFB	3	LC (U)				
LYBIIDAE	Vieillot's Barbet	Lybius vieilloti	3		2	LC (U)				
LYBIIDAE	Red-rumped Tinkerbird	Pogoniulus atroflavus	1p	GCFB	3	LC (S)		х		х
LYBIIDAE	Yellow-rumped Tinkerbird	Pogoniulus bilineatus	1		3	LC (S)	х		х	х
LYBIIDAE	Yellow-fronted Tinkerbird	Pogoniulus chrysoconus	2		3	LC (S)				
LYBIIDAE	Speckled Tinkerbird	Pogoniulus scolopaceus	1	GCFB	4	LC (D)	х		х	х
LYBIIDAE	Yellow-throated Tinkerbird	Pogoniulus subsulphureus	2	GCFB	3	LC (S)				
LYBIIDAE	Double-toothed Barbet	Lybius bidentatus	2		2	LC (S)				
LYBIIDAE	Bearded Barbet	Lybius dubius	3	SGSB	1	LC (U)				
LYBIIDAE	Yellow-billed Barbet	Trachyphonus purpuratus	1p	GCFB	3	LC (D)		х		х
LYBIIDAE	Hairy-breasted Barbet	Tricholaema hirsuta	1p	GCFB	3	LC (D)	х			х
PICIDAE	Brown-eared Woodpecker	Campethera caroli	3	GCFB	4	LC (D)				
PICIDAE	Little Green Woodpecker	Campethera maculosa	3	GCFB	4	LC (I)				
PICIDAE	Buff-spotted Woodpecker	Campethera nivosa	1p	GCFB	4	LC (S)	х			х
PICIDAE	Fine-spotted Woodpecker	Campethera punctuligera	3		2	LC (S)				
PICIDAE	Cardinal Woodpecker	Chloropicus fuscescens	1		2	LC (S)		х	х	х
PICIDAE	African Gray Woodpecker	Chloropicus goertae	3		2	LC (S)				
PICIDAE	Melancholy Woodpecker	Chloropicus lugubris	3		2	LC (S)				
PICIDAE	Brown-backed Woodpecker	Chloropicus obsoletus	3		2	LC (S)				
PICIDAE	Fire-bellied Woodpecker	Chloropicus pyrrhogaster	1p	GCFB	4	LC (I)		х		х
PICIDAE	Eurasian Wryneck	Jynx torquilla	2		1	LC (D)				
PODICIPEDIDAE	Little Grebe	Tachybaptus ruficollis	3		2	LC (D)				
PSITTACIDAE	Red-headed Lovebird	Agapornis pullarius	2		2	LC (D)				
PSITTACIDAE	Black-collared Lovebird	Agapornis swindernianus	3	GCFB	4	LC (D)				
PSITTACIDAE	Rose-ringed Parakeet	Psittacula krameri	3		2	LC (I)				
PSITTACIDAE	Brown-necked Parrot	Poicephalus fuscicollis	3		2	LC (D)				
PSITTACIDAE	Red-fronted Parrot	Poicephalus gulielmi	3		3	LC (D)				
PSITTACIDAE	Senegal Parrot	Poicephalus senegalus	1	SGSB	1	LC (D)			x	х



Family	Common Name	Scientific Name	LO	BR	Guild	Status ¹	2008 ²	2012 ³	2021 ⁴	Total
PSITTACIDAE	Gray Parrot	Psittacus erithacus	3	GCFB	4	EN (D)				
STRIGIDAE	Grayish Eagle-Owl	Bubo cinerascens	2		2	LC (S)				
STRIGIDAE	Akun Eagle-Owl	Bubo leucostictus	3	GCFB	4	LC (D)				
STRIGIDAE	Fraser's Eagle-Owl	Bubo poensis	3	GCFB	4	LC (D)				
STRIGIDAE	Shelley's Eagle-Owl	Bubo shelleyi	4	GCFB	4	VU (D)				
STRIGIDAE	Pearl-spotted Owlet	Glaucidium perlatum	2		1	LC (S)				
STRIGIDAE	Red-chested Owlet	Glaucidium tephronotum	3	GCFB	4	LC (S)				
STRIGIDAE	Maned Owl	Jubula lettii	3	GCFB	4	DD (S)				
STRIGIDAE	Sandy Scops-Owl	Otus icterorhynchus	2	GCFB	3	LC (S)				
STRIGIDAE	Eurasian Scops-Owl	Otus scops	2		1	LC (D)				
STRIGIDAE	African Scops-Owl	Otus senegalensis	2		2	LC (S)				
STRIGIDAE	Northern White-faced Owl	Ptilopsis leucotis	1		2	LC (S)			х	х
STRIGIDAE	Pel's Fishing-Owl	Scotopelia peli	2		2	LC (D)				
STRIGIDAE	Rufous Fishing-Owl	Scotopelia ussheri	2	GCFB	4	VU (D)				
STRIGIDAE	African Wood-Owl	Strix woodfordii	1		3	LC (S)			х	х
TYTONIDAE	Barn Owl	Tyto alba	2		2	LC (S)				
ANHINGIDAE	African Darter	Anhinga rufa	4		1	LC (D)				
PHALACROCORACIDAE	Long-tailed Cormorant	Microcarbo africanus	4		1	LC (D)				
TROGONIDAE	Narina Trogon	Apaloderma narina	2		3	LC (S)				
MEROPIDAE	European Bee-eater	Merops persicus	1		1	LC (S)			х	х

Key: IUCN (2021) global status, letters in parentheses indicate population trend, D= Decreasing, S = Stable, U = Uncertain. Endemicity; End = Endemic, N-end = Near Endemic. Likelihood of occurrence (LO): 1 = Present; 1a = Present Anecdotal; 1p = Present Previous Studies Only; 2 = High; 3 = Moderate 4 = Unlikely. BR: Biome Restricted. GCFB = Guinea-Congolese Forest Biome; SGSB: Sahel Grassland Savannah Biome. Source: ¹IUCN (2021); ²Attuquayefio (2008); ³Oduro and Danqhua (2012); ⁴Current (2021)



Appendix 2: Present and potentially occurring mammal species

Order	Family	Scientific Name	Common Name	LO	Guild	Status	2008 ²	2012 ³	2021 ⁴	Total
CARNIVORA	CANIDAE	Canis adustus	Side-striped Jackal	4	1	LC (S)				
CARNIVORA	FELIDAE	Caracal aurata	Golden Cat	4	4	VU (D)				
CARNIVORA	FELIDAE	Felis silvestris	Wild Cat	3	2	LC (D)				
CARNIVORA	FELIDAE	Leptailurus serval	Serval	3	2	LC (S)				
CARNIVORA	FELIDAE	Panthera pardus	Leopard	4	2	VU (D)				
CARNIVORA	HERPESTIDAE	Atilax paludinosus	Water Mongoose	1	2	LC (D)		х	x	х
CARNIVORA	HERPESTIDAE	Crossarchus obscurus	Cusimanse	1	3	LC (U)		x	x	х
CARNIVORA	HERPESTIDAE	Herpestes ichneumon	Large Grey Mongoose	2	1	LC (S)				
CARNIVORA	HERPESTIDAE	Herpestes sanguineus	Slender Mongoose	1	1	LC (S)			x	х
CARNIVORA	HERPESTIDAE	Ichneumia albicauda	White-tailed Mongoose	2	1	LC (S)				
CARNIVORA	HERPESTIDAE	Mungos gambianus	Gambian Mongoose	2	2	LC (S)				
CARNIVORA	HYAENIDAE	Crocuta crocuta	Spotted Hyaena	4	1	LC (D)				
CARNIVORA	MUSTELIDAE	Aonyx capensis	Cape Clawless Otter	2	2	NT (D)				
CARNIVORA	MUSTELIDAE	lctonyx striatus	Striped Polecat	2	1	LC (S)				
CARNIVORA	MUSTELIDAE	Mellivora capensis	Honey Badger	2	1	LC (D)				
CARNIVORA	NANDINIIDAE	Nandinia binotata	Palm Civet	2	3	LC (U)				
CARNIVORA	VIVERRIDAE	Civettictis civetta	African Civet	1	2	LC (U)		х	x	х
CARNIVORA	VIVERRIDAE	Genetta pardina	West African Large-spotted Genet	1p	2	LC (U)		x		
CARNIVORA	VIVERRIDAE	Genetta poensis	Royal Genet	4	2	DD (U)				
CARNIVORA	VIVERRIDAE	Genetta thierryi	Hausa Genet	4	2	LC (U)				
CETARTIODACTYLA	BOVIDAE	Alcelaphus buselaphus	Hartebeest	4	1	LC (D)				
CETARTIODACTYLA	BOVIDAE	Cephalophus dorsalis	Bay Duiker	3	3	NT (D)				
CETARTIODACTYLA	BOVIDAE	Cephalophus niger	Black Duiker	3	3	LC (D)				
CETARTIODACTYLA	BOVIDAE	Cephalophus ogilbyi	Ogilby's Duiker	3	3	LC (D)				
CETARTIODACTYLA	BOVIDAE	Cephalophus rufilatus	Red-flanked Duiker	2	3	LC (D)				
CETARTIODACTYLA	BOVIDAE	Cephalophus silvicultor	Yellow-backed Duiker	3	4	NT (D)				
CETARTIODACTYLA	BOVIDAE	Hippotragus equinus	Roan Antelope	4	1	LC (D)				
CETARTIODACTYLA	BOVIDAE	Kobus ellipsiprymnus	Waterbuck	4	1	LC (D)				
CETARTIODACTYLA	BOVIDAE	Kobus kob	Кор	4	1	LC (D)				
CETARTIODACTYLA	BOVIDAE	Neotragus pygmaeus	Royal Antelope	1p	2	LC (D)		х		
CETARTIODACTYLA	BOVIDAE	Ourebia ourebi	Oribi	4	1	LC (D)				



Order	Family	Scientific Name	Common Name	LO	Guild	Status	2008 ²	2012 ³	2021 ⁴	Total
CETARTIODACTYLA	BOVIDAE	Philantomba maxwellii	Maxwell's Duiker	1	2	LC (D)		х	х	х
CETARTIODACTYLA	BOVIDAE	Redunca redunca	Bohor Reedbuck	4	1	LC (D)				
CETARTIODACTYLA	BOVIDAE	Sylvicapra grimmia	Common Duiker	2	2	LC (D)				
CETARTIODACTYLA	BOVIDAE	Syncerus caffer nanus	Forest Buffalo	1a	4	NT (D)			х	х
CETARTIODACTYLA	BOVIDAE	Tragelaphus eurycerus	Bongo	2	4	NT (D)				
CETARTIODACTYLA	BOVIDAE	Tragelaphus scriptus	Bushbuck	1	2	LC (S)		х	х	х
CETARTIODACTYLA	HIPPOPOTAMIDAE	Hippopotamus amphibius	Hippopotamus	4	2	VU (S)				
CETARTIODACTYLA	SUIDAE	Hylochoerus meinertzhageni	Giant Forest Hog	4	3	LC (D)				
CETARTIODACTYLA	SUIDAE	Phacochoerus africanus	Common Warthog	1	1	LC (D)			х	х
CETARTIODACTYLA	SUIDAE	Potamochoerus porcus	Red River Hog	1р	4	LC (D)		х		
CETARTIODACTYLA	TRAGULIDAE	Hyemoschus aquaticus	Water Chevrotain	4	4	LC (D)				
CHIROPTERA	EMBALLONURIDAE	Coleura afra	African Sheath-tailed Bat	4	2	LC (U)				
CHIROPTERA	EMBALLONURIDAE	Saccolaimus peli	Pel's Pouched Bat	3	2	LC (U)				
CHIROPTERA	EMBALLONURIDAE	Taphozous perforatus	Egyptian Tomb Bat	2	2	LC (S)				
CHIROPTERA	HIPPOSIDERIDAE	Hipposideros abae	Aba Roundleaf Bat	2	3	LC (U)				
CHIROPTERA	HIPPOSIDERIDAE	Hipposideros beatus	Benito Roundleaf Bat	2	3	LC (D)				
CHIROPTERA	HIPPOSIDERIDAE	Hipposideros cyclops	Cyclops Roundleaf Bat	1	3	LC (D)			х	х
CHIROPTERA	HIPPOSIDERIDAE	Hipposideros fuliginosus	Sooty Roundleaf Bat	2	3	LC (D)				
CHIROPTERA	HIPPOSIDERIDAE	Hipposideros jonesi	Jones' Roundleaf Bat	2	3	NT (D)				
CHIROPTERA	HIPPOSIDERIDAE	Hipposideros ruber	Noack's Roundleaf Bat	3	3	LC (U)				
CHIROPTERA	HIPPOSIDERIDAE	Macronycteris gigas	Giant Leaf-nosed Bat	2	3	LC (U)				
CHIROPTERA	MEGADERMATIDAE	Lavia frons	Yellow-winged Bat	2	2	LC (S)				
CHIROPTERA	MOLOSSIDAE	Chaerephon aloysiisabaudiae	Duke of Abruzzi's Wrinkle-lipped Bat	2	2	LC (D)				
CHIROPTERA	MOLOSSIDAE	Chaerephon ansorgei	Ansorge's Wrinkle-lipped Bat	2	2	LC (S)				
CHIROPTERA	MOLOSSIDAE	Chaerephon major	Large Wrinkle-lipped Bat	2	2	LC (S)				
CHIROPTERA	MOLOSSIDAE	Chaerephon nigeriae	Nigerian Free-tailed Bat	2	2	LC (U)				
CHIROPTERA	MOLOSSIDAE	Chaerephon pumilus	Lesser Free-tailed Bat	2	2	LC (U)				
						DD				
CHIROPTERA	MOLOSSIDAE	Chaerephon russatus	Russet Wrinkle-lipped Bat	3	2	(U)				
CHIROPTERA	MOLOSSIDAE	Mops brachypterus	Short-winged Mops Bat	3	2	LC (U)				
CHIROPTERA	MOLOSSIDAE	Mops condylurus	Angolan Free-tailed Bat	2	2	LC (U)				
CHIROPTERA	MOLOSSIDAE	Mops nanulus	Dwarf Free-tailed Bat	3	2	LC (U)				
CHIROPTERA	MOLOSSIDAE	Mops spurrelli	Spurrell's Free-tailed Bat	3	2	LC (U)				
CHIROPTERA	MOLOSSIDAE	Mops thersites	Railer Mops Bat	3	2	LC (S)				



Order	Family	Scientific Name	Common Name	LO	Guild	Status	2008 ²	2012 ³	2021 ⁴	Total
CHIROPTERA	MOLOSSIDAE	Mops trevori	Trevor's Mops Map	3	2	DD (D)				
CHIROPTERA	MOLOSSIDAE	Otomops martiensseni	Large-eared Free-tailed Bat	2	2	NT (D)				
CHIROPTERA	NYCTERIDAE	Nycteris arge	Bate's Slit-faced Bat	2	2	LC (S)				
CHIROPTERA	NYCTERIDAE	Nycteris gambiensis	Gambian Slit-faced Bat	2	2	LC (U)				
CHIROPTERA	NYCTERIDAE	Nycteris grandis	Large Slit-faced Bat	2	2	LC (D)				
CHIROPTERA	NYCTERIDAE	Nycteris hispida	Hairy Long-eared Bat	2	2	LC (S)				
CHIROPTERA	NYCTERIDAE	Nycteris intermedia	Intermediate Slit-faced Bat	2	2	LC (D)				
CHIROPTERA	NYCTERIDAE	Nycteris macrotis	Large-eared Slit-faced Bat	2	2	LC (U)				
CHIROPTERA	NYCTERIDAE	Nycteris nana	Dwarf Slit-faced Bat	2	2	LC (U)				
CHIROPTERA	NYCTERIDAE	Nycteris thebaica	Egyptian Slit-faced Bat	1	2	LC (U)			х	х
CHIROPTERA	PTEROPODIDAE	Eidolon helvum	African Straw-coloured Fruit Bat	1	3	NT (D)			х	х
CHIROPTERA	PTEROPODIDAE	Epomophorus gambianus	Gambian Epauletted Fruit Bat	2	2	LC (U)				
CHIROPTERA	PTEROPODIDAE	Epomops buettikoferi	Buettikofer's Epauletted Fruit Bat	2	2	LC (D)				
CHIROPTERA	PTEROPODIDAE	Epomops franqueti	Franquet's Fruit Bat	2	3	LC (S)				
CHIROPTERA	PTEROPODIDAE	Hypsignathus monstrosus	Hammer-headed Fruit Bat	2	3	LC (U)				
CHIROPTERA	PTEROPODIDAE	Lissonycteris angolensis	Angolan Fruit Bat	3	2	LC (D)				
CHIROPTERA	PTEROPODIDAE	Megaloglossus azagnyi	Azagnyi Fruit Bat	3	2	LC (U)				
CHIROPTERA	PTEROPODIDAE	Micropteropus pusillus	Peter's Dwarf Epauletted Fruit Bat	2	2	LC (S)				
CHIROPTERA	PTEROPODIDAE	Myonycteris leptodon	Sierra Leone Collared Fruit Bat	3	3	LC (U)				
CHIROPTERA	PTEROPODIDAE	Nanonycteris veldkampii	Veldkamp's Bat	3	2	LC (U)				
CHIROPTERA	PTEROPODIDAE	Rousettus aegyptiacus	Egyptian Fruit Bat	2	2	LC (S)				
CHIROPTERA	PTEROPODIDAE	Scotonycteris occidentalis	Hayman's Tear-drop Fruit Bat	2	2	LC (U)				
CHIROPTERA	PTEROPODIDAE	Scotonycteris ophiodon	Pohle's Fruit Bat	3	3	NT (D)				
CHIROPTERA	RHINOLOPHIDAE	Rhinolophus alcyone	Halcyon Horseshoe Bat	3	3	LC (U)				
CHIROPTERA	RHINOLOPHIDAE	Rhinolophus fumigatus	Rüppell's horseshoe bat	3	2	LC (U)				
CHIROPTERA	RHINOLOPHIDAE	Rhinolophus landeri	Lander's Horseshoe Bat	3	2	LC (U)				
CHIROPTERA	VESPERTILIONIDAE	Glauconycteris beatrix	Beatrix's bat	3	2	LC (U)				
CHIROPTERA	VESPERTILIONIDAE	Glauconycteris poensis	Abo Bat	3	2	LC (U)				
CHIROPTERA	VESPERTILIONIDAE	Glauconycteris variegata	Variegated butterfly bat	3	2	LC (U)				
						DD				
CHIROPTERA	VESPERTILIONIDAE	Hypsugo musciculus	Mouselike pipistrelle	2	2	(U)				ļ'
CHIROPTERA	VESPERTILIONIDAE	Kerivoula lanosa	Lesser Woolly Bat	2	2	LC (U)				ļ'
CHIROPTERA	VESPERTILIONIDAE	Kerivoula phalaena	Spurrell's Woolly Bat	3	2	LC (U)				
CHIROPTERA	VESPERTILIONIDAE	Mimetillus moloneyi	Moloney's Flat-headed Bat	3	2	LC (U)				



					1	1				
Order	Family	Scientific Name	Common Name	LO	Guild	Status	2008 ²	2012 ³	2021 ⁴	Total
CHIROPTERA	VESPERTILIONIDAE	Myotis bocagii	Bocage's Banana Bat	2	2	LC (U)				
CHIROPTERA	VESPERTILIONIDAE	Neoromicia brunnea	Brown Pipistrelle	1	4	NT (D)			х	х
CHIROPTERA	VESPERTILIONIDAE	Neoromicia capensis	Cape Serotine	1	2	LC (S)			х	х
CHIROPTERA	VESPERTILIONIDAE	Neoromicia guineensis	Guinean Pipistrelle Bat	2	2	LC (U)				
CHIROPTERA	VESPERTILIONIDAE	Neoromicia nana	Banana Bat	2	2	LC (U)				
CHIROPTERA	VESPERTILIONIDAE	Neoromicia rendalli	Rendall's Serotine	2	2	LC (U)				
CHIROPTERA	VESPERTILIONIDAE	Neoromicia tenuipinnis	White-winged Bat	2	2	LC (U)				
CHIROPTERA	VESPERTILIONIDAE	Pipistrellus inexspectatus	Aellen's Pipistrelle	2	2	DD (U)				
CHIROPTERA	VESPERTILIONIDAE	Pipistrellus nanulus	Tiny Pipistrelle	2	2	LC (U)				
						DD				
CHIROPTERA	VESPERTILIONIDAE	Scotoecus albofuscus	Light-winged Lesser House Bat	2	2	(U)				
CHIROPTERA	VESPERTILIONIDAE	Scotoecus hirundo	Dark-winged Lesser House Bat	2	2	LC (U)				
CHIROPTERA	VESPERTILIONIDAE	Scotophilus dinganii	Yellow-bellied House Bat	2	1	LC (U)				
CHIROPTERA	VESPERTILIONIDAE	Scotophilus nigrita	Giant House Bat	2	2	LC (D)				
						DD				
CHIROPTERA	VESPERTILIONIDAE	Scotophilus nucella	Robbins's House Bat	2	2	(U)				
CHIROPTERA	VESPERTILIONIDAE	Scotophilus nux	Nut-coloured House Bat	2	2	LC (U)				
CHIROPTERA	VESPERTILIONIDAE	Scotophilus viridis	Green House Bat	2	2	LC (U)				
EULIPOTYPHLA	ERINACEIDAE	Atelerix albiventris	Four-toed Hedgehog	2	2	LC (S)				
EULIPOTYPHLA	SORICIDAE	Crocidura buettikoferi	Buettikofer's Shrew	2	2	LC (U)				
EULIPOTYPHLA	SORICIDAE	Crocidura crossei	Crosse's Shrew	2	2	LC (U)				
EULIPOTYPHLA	SORICIDAE	Crocidura foxi	Fox's Shrew	2	3	LC (U)				
EULIPOTYPHLA	SORICIDAE	Crocidura grandiceps	Large-headed Forest Shrew	1р	3	NT (U)				
EULIPOTYPHLA	SORICIDAE	Crocidura lamottei	Lamotte's Shrew	2	2	LC (U)				
EULIPOTYPHLA	SORICIDAE	Crocidura muricauda	Mouse-tailed Shrew	2	2	LC (U)				
EULIPOTYPHLA	SORICIDAE	Crocidura cf. obscurior	West African Pygmy Shrew	1	3	LC (U)			х	х
EULIPOTYPHLA	SORICIDAE	Crocidura olivieri	African Giant Shrew	2	2	LC (U)				
EULIPOTYPHLA	SORICIDAE	Crocidura poensis	Fraser's Musk Shrew	2	2	LC (U)				
EULIPOTYPHLA	SORICIDAE	Crocidura theresae	Therese's Shrew	2	2	LC (U)				
EULIPOTYPHLA	SORICIDAE	Suncus megalura	Climbing Shrew	2	2	LC (U)				
HYRACOIDEA	PROCAVIIDAE	Dendrohyrax dorsalis	Western Tree Hyrax	2	4	LC (U)				
HYRACOIDEA	PROCAVIIDAE	Procavia capensis	Rock Hyrax	4	1	LC (S)				
LAGOMORPHA	LEPORIDAE	Lepus victoriae	African Savanna Hare	2	1	LC (S)				



Order	Family	Scientific Name	Common Name	LO	Guild	Status	2008 ²	2012 ³	2021 ⁴	Total
PHOLIDOTA	MANIDAE	Phataginus tetradactyla	Black-bellied Pangolin	2	4	VU (D)				
PHOLIDOTA	MANIDAE	Phataginus tricuspis	African White-bellied Pangolin	1	4	EN (D)			x	x
PHOLIDOTA	MANIDAE	Smutsia gigantea	Giant Pangolin	4	1	EN (D)				
PRIMATES	CERCOPITHECIDAE	Cercocebus lunulatus	White-naped Mangabey	4	4	EN (D)				
PRIMATES	CERCOPITHECIDAE	Cercopithecus lowei	Lowe's Monkey	2	3	VU (D)				
PRIMATES	CERCOPITHECIDAE	Cercopithecus petaurista	Lesser Spot-nosed Guenon	3	4	NT (D)				
PRIMATES	CERCOPITHECIDAE	Cercopithecus roloway	Roloway Monkey	4	4	CR (D)				
PRIMATES	CERCOPITHECIDAE	Chlorocebus sabaeus	Green Monkey	2	3	LC (D)				
PRIMATES	CERCOPITHECIDAE	Colobus vellerosus	White-thighed Colobus	4	4	CR (D)				
PRIMATES	CERCOPITHECIDAE	Erythrocebus patas	Patas Monkey	1p	3	NT (D)				
PRIMATES	CERCOPITHECIDAE	Papio anubis	Olive Baboon	3	2	LC (S)				
PRIMATES	CERCOPITHECIDAE	Piliocolobus waldroni	Miss Waldron's Red Colobus	4	4	CR (D)				
PRIMATES	CERCOPITHECIDAE	Procolobus verus	Van Beneden's Colobus	2	3	VU (D)				
PRIMATES	GALAGIDAE	Galago senegalensis	Northern Lesser Galago	2	2	LC (D)				
PRIMATES	GALAGIDAE	Galagoides demidoff	Demidoff's Galago	4	3	LC (S)				
PRIMATES	GALAGIDAE	Galagoides thomasi	Thomas's Bushbaby	1	3	LC (S)			x	x
PRIMATES	HOMINIDAE	Pan troglodytes	Chimpanzee	2	2	EN (D)				
PRIMATES	LORISIDAE	Perodicticus potto	Western Potto	1	3	NT (D)			х	х
PROBOSCIDEA	ELEPHANTIDAE	Loxodonta cyclotis	Forest Elephant	4	4	CR (D)				
RODENTIA	ANOMALURIDAE	Anomalurus beecrofti	Beecroft's Flying Squirrel	4	2	LC (U)				
RODENTIA	ANOMALURIDAE	Anomalurus derbianus	Derby's Flying Squirrel	4	4	LC (U)				
RODENTIA	ANOMALURIDAE	Anomalurus pelii	Pel's Scaly-tailed Squirrel	4	4	DD (U)				
RODENTIA	ANOMALURIDAE	Idiurus macrotis	Long-eared Flying Squirrel	4	4	LC (U)				
RODENTIA	GLIRIDAE	Graphiurus Iorraineus	Lorrain Dormouse	3	2	LC (U)				
RODENTIA	GLIRIDAE	Graphiurus nagtglasii	Nagtglas's African Dormouse	3	2	LC (U)				
RODENTIA	HYSTRICIDAE	Atherurus africanus	African Brush-tailed Porcupine	1p	3	LC (U)		х		
RODENTIA	HYSTRICIDAE	Hystrix cristata	Crested Porcupine	1	3	LC (U)				
RODENTIA	MURIDAE	Arvicanthis rufinus	Guinean Grass Rat	2	2	LC (U)				
RODENTIA	MURIDAE	Dasymys rufulus	West African Shaggy Rat	1p	2	LC (U)	x			x
RODENTIA	MURIDAE	Dephomys defua	Defua Rat	1p	2	LC (U)	x			x
RODENTIA	MURIDAE	Gerbilliscus guineae	Guinean Gerbil	2	2	LC (S)				
RODENTIA	MURIDAE	Gerbilliscus kempi	Kemp's Gerbil	2	2	LC (U)			1	
RODENTIA	MURIDAE	Grammomys kuru	Eastern Rainforest Grammomys	4	4	LC (U)				



Order	Family	Scientific Name	Common Name	LO	Guild	Status	2008 ²	2012 ³	2021 ⁴	Total
RODENTIA	MURIDAE	Hybomys trivirgatus	Temminck's Striped Mouse	2	2	LC (S)				
RODENTIA	MURIDAE	Hylomyscus alleni	Allen's Hylomyscus	1p	2	LC (S)	х			х
RODENTIA	MURIDAE	Hylomyscus baeri	Baer's Wood Mouse	2	2	EN (D)				
RODENTIA	MURIDAE	Lemniscomys bellieri	Bellier's Striped Grass Mouse	2	2	LC (S)				
RODENTIA	MURIDAE	Lemniscomys striatus	Typical Lemniscomys	2	2	LC (I)				
RODENTIA	MURIDAE	Lemniscomys zebra	Heuglin's Striped Grass Mouse	2	2	LC (S)				
RODENTIA	MURIDAE	Lophuromys sikapusi	Rusty-bellied Brush-furred Rat	2	3	LC (U)				
RODENTIA	MURIDAE	Malacomys cansdalei	Cansdale's Swamp Rat	2	2	LC (U)				
RODENTIA	MURIDAE	Malacomys edwardsi	Edward's Swamp Rat	2	2	LC (U)				
RODENTIA	MURIDAE	Mastomys erythroleucus	Reddish-white Mastomys	1p	2	LC (S)	х			х
RODENTIA	MURIDAE	Mastomys natalensis	Natal Mastomys	2	2	LC (S)				
RODENTIA	MURIDAE	Mus baoulei	Baoule's Mouse	2	2	LC (S)				
RODENTIA	MURIDAE	Mus mattheyi	Matthey's Mouse	2	2	LC (S)				
RODENTIA	MURIDAE	Mus musculoides	Temminck's Mouse	1	1	LC (U)	х		х	х
RODENTIA	MURIDAE	Mus setulosus	Peter's Mouse	2	2	LC (S)				
RODENTIA	MURIDAE	Mylomys dybowskii	African Groove-toothed Rat	2	2	LC (U)				
						DD				
RODENTIA	MURIDAE	Oenomys ornatus	Ghana Rufous-nosed Rat	3	2	(U)				
RODENTIA	MURIDAE	Praomys daltoni	Dalton's Mouse	2	2	LC (S)				
RODENTIA	MURIDAE	Praomys rostratus	Forest Soft-furred Mouse	3	2	LC (U)				
RODENTIA	MURIDAE	Praomys tullbergi	Tullberg's Praomys	1p	2	LC (S)	х			x
RODENTIA	MURIDAE	Rattus rattus	Black Rat	1	2	LC (S)			х	x
RODENTIA	MURIDAE	Taterillus gracilis	Gracile Taterile	3	2	LC (S)				
RODENTIA	MURIDAE	Uranomys ruddi	Rudd's Mouse	3	2	LC (D)				
RODENTIA	NESOMYIDAE	Cricetomys emini	Forest Giant Pouched Rat	4	2	LC (S)				
RODENTIA	NESOMYIDAE	Cricetomys gambianus	Giant Gambian Pouched Rat	1	2	LC (S)		х	х	x
						DD				
RODENTIA	NESOMYIDAE	Steatomys jacksoni	Jackson's Fat Mouse	3	2	(U)				ļ
RODENTIA	SCIURIDAE	Epixerus ebii	Ebian's Palm Squirrel	3	2	LC (U)				
RODENTIA	SCIURIDAE	Funisciurus pyrropus	Fire-footed Rope Squirrel	4	2	LC (S)				<u> </u>
RODENTIA	SCIURIDAE	Heliosciurus gambianus	Gambian Sun Squirrel	3	2	LC (U)				<u> </u>
				_		DD				
RODENTIA	SCIURIDAE	Heliosciurus punctatus	Small Sun Squirrel	3	2	(U)	<u> </u>			───
RODENTIA	SCIURIDAE	Heliosciurus rufobrachium	Crab-eating Mongoose	2	2	LC (U)				<u> </u>



Order	Family	Scientific Name	Common Name	LO	Guild	Status	2008 ²	2012 ³	2021 ⁴	Total
RODENTIA	SCIURIDAE	Paraxerus poensis	Green Bush Squirrel	1	3	LC (U)			х	х
RODENTIA	SCIURIDAE	Protoxerus aubinnii	Slender-tailed Squirrel	3	4	NT (U)				
RODENTIA	SCIURIDAE	Protoxerus stangeri	African Giant Squirrel	3	2	LC (U)				
RODENTIA	SCIURIDAE	Xerus erythropus	Striped Ground Squirrel	1	1	LC (S)		х	х	х
RODENTIA	THRYONOMYIDAE	Thryonomys swinderianus	Greater Cane Rat	1	2	LC (U)		х	х	х
TUBULIDENTATA	ORYCTEROPODIDAE	Orycteropus afer	Aardvark	4	1	LC (U)				

Key: IUCN (2021) global status, letters in parentheses indicate population trend, D= Decreasing, S = Stable, U = Uncertain. Endemicity; End = Endemic, N-end = Near Endemic. Likelihood of occurrence (LO): 1 = Present; 1a = Present Anecdotal; 1p = Present Previous Studies Only; 2 = High; 3 = Moderate 4 = Unlikely. BR: Biome Restricted. GCFB = Guinea-Congolese Forest Biome; SGSB: Sahel Grassland Savannah Biome. Source: ¹IUCN (2021); ²Attuquayefio (2008); ³Oduro and Danqhua (2012); ⁴Current (2021)



Appendix 3: Present and potentially occurring reptile species

Family	Scientific Name	Common Name	LO	Guild	Status ¹	2012 ²	2021 ³	Total
CROCODYLIDAE	Mecistops cataphractus	West African Slender-snouted Crocodile	1a	4	CR (D)		х	х
CROCODYLIDAE	Osteolaemus tetraspis	African Dwarf Crocodile	4	4	VU (0)			
AGAMIDAE	Agama africana	Red-headed Agama	3	2	LC (S)			
AGAMIDAE	Agama agama	Common Agama	1	2	LC (S)		х	х
AGAMIDAE	Agama picticauda	Peter's Rock Agama	4	1	LC (I)			
AGAMIDAE	Agama sankaranica	Senegal Agama	4	2	LC (U)			
AMPHISBAENIDAE	Cynisca leucura	Coast Worm Lizard	3	2	LC (S)			
AMPHISBAENIDAE	Cynisca williamsi		3	2	DD (U)			
ATRACTASPIDIDAE	Amblyodipsas unicolor	Dull Purple-glossed Snake	2	3	LC (U)			
ATRACTASPIDIDAE	Aparallactus lineatus	Lined Centipede-eater	3	2	NT (U)			
ATRACTASPIDIDAE	Aparallactus lunulatus	Reticulated Centipede-eater	3	2	LC (U)			
ATRACTASPIDIDAE	Aparallactus modestus	Western Forest Centipede-eater	3	3	LC (U)			
ATRACTASPIDIDAE	Atractaspis aterrima	Slender Burrowing Asp	2	2	LC (U)			
ATRACTASPIDIDAE	Atractaspis corpulenta	Fat Burrowing Asp	2	2	LC (U)			
ATRACTASPIDIDAE	Atractaspis dahomeyensis	Dahomey Burrowing Asp	2	2	LC (U)			
ATRACTASPIDIDAE	Atractaspis irregularis	Variable Stiletto Asp	2	2	LC (D)			
ATRACTASPIDIDAE	Polemon acanthias	Reinhardt's Snake-eater	3	2	LC (U)			
ATRACTASPIDIDAE	Polemon barthii	Guinea Snake-eater	3	2	LC (U)			
ATRACTASPIDIDAE	Polemon neuwiedi	Ivory Coast Snake-eater	3	2	LC (U)			
BOIDAE	Calabaria reinhardtii	Calabar Ground Python	3	2	LC (D)			
CHAMAELEONIDAE	Chamaeleo africanus	African Chameleon	3	1	LC (S)			
CHAMAELEONIDAE	Chamaeleo gracilis	Slender Chameleon	2	1	LC (S)			
CHAMAELEONIDAE	Chamaeleo senegalensis	Senegal Chamaeleon	3	1	LC (U)			
COLUBRIDAE	Crotaphopeltis hippocrepis		3	2	LC (U)			
COLUBRIDAE	Crotaphopeltis hotamboeia	Red-lipped Snake	2	2	LC (S)			
COLUBRIDAE	Dasypeltis fasciata	Western Forest Egg Eater	3	2	LC (S)			
COLUBRIDAE	Dasypeltis parascabra		3	2	LC (S)			
COLUBRIDAE	Dipsadoboa brevirostris		3	2	LC (U)			
COLUBRIDAE	Dipsadoboa underwoodi		3	2	LC (S)			
COLUBRIDAE	Dipsadoboa unicolor	Günther's Green Tree Snake	3	2	LC (S)			
COLUBRIDAE	Dispholidus typus	Boomslang	2	2	LC (S)			
COLUBRIDAE	Hapsidophrys lineatus	Black-lined Green Snake	3	2	LC (U)			



Family	Scientific Name	Common Name	LO	Guild	Status ¹	2012 ²	2021 ³	Total
COLUBRIDAE	Hapsidophrys smaragdinus	Emerald Snake	2	3	LC (U)			
COLUBRIDAE	Meizodon coronatus	Western Crowned Snake	3	2	LC (U)			
COLUBRIDAE	Meizodon regularis	Eastern Crowned Smooth Snake	3	2	LC (U)			
COLUBRIDAE	Philothamnus carinatus	Thirteen-scaled Green Snake	3	2	LC (U)			
COLUBRIDAE	Philothamnus heterodermus	Emerald Green Snake	3	2	LC (U)			
COLUBRIDAE	Philothamnus irregularis	Northern Green Bush Snake	3	2	LC (U)			
COLUBRIDAE	Philothamnus nitidus	Green Bush Snake	3	2	LC (U)			
COLUBRIDAE	Philothamnus semivariegatus	Spotted Bush Snake	2	2	LC (U)			
COLUBRIDAE	Rhamnophis aethiopissa	Large-eyed Green Treesnake	3	2	LC (U)			
COLUBRIDAE	Scaphiophis albopunctatus	African Shovel-nosed Snake	4	1	LC (U)			
COLUBRIDAE	Telescopus variegatus	Variable Cat Snake	3	2	LC (U)			
COLUBRIDAE	Thelotornis kirtlandii	Forest Vine Snake	3	4	LC (U)			
COLUBRIDAE	Thrasops occidentalis	Black Tree Snake	2	4	LC (U)			
COLUBRIDAE	Toxicodryas blandingii	Blandings Tree Snake	2	4	LC (U)			
COLUBRIDAE	Toxicodryas pulverulenta	Fischer's Cat Snake	2	4	LC (U)			
ELAPIDAE	Dendroaspis viridis	Western Green Mamba	1p	2	LC (S)	х		х
ELAPIDAE	Naja katiensis	Mali Cobra	4	1	LC (S)			
ELAPIDAE	Naja melanoleuca	Forest Cobra	1p	3	LC (D)	х		x
ELAPIDAE	Naja nigricollis	Black-necked Spitting Cobra	2	2	LC (U)			
ELAPIDAE	Naja savannula	West African Banded Cobra	3	1	LC (S)			
ELAPIDAE	Pseudohaje goldii	Goldies Tree Cobra	3	4	LC (U)			
ELAPIDAE	Pseudohaje nigra	Black Tree Cobra	3	4	LC (U)			
EUBLEPHARIDAE	Hemitheconyx caudicinctus	Fat-tail Gecko	3	1	LC (U)			
GEKKONIDAE	Hemidactylus mabouia	Tropical House Gecko	1	2	LC (U)		х	x
GEKKONIDAE	Hemidactylus albituberculatus		3	2	LC (U)			
GEKKONIDAE	Hemidactylus angulatus	House Gecko	2	2	LC (S)		х	x
GEKKONIDAE	Hemidactylus ansorgii	Nigeria Leaf-toed Gecko	3	3	LC (U)			
GEKKONIDAE	Hemidactylus fasciatus	Banded Leaf-toed Gecko	3	4	LC (U)			
GEKKONIDAE	Hemidactylus muriceus	Guinea Leaf-toed Gecko	1	3	LC (U)		х	х
GEKKONIDAE	Lygodactylus conraui	Cameroon Dwarf Gecko	3	4	LC (U)			
GEKKONIDAE	Lygodactylus gutturalis	Chevron-throated Dwarf Gecko	3	3	LC (S)			
GERRHOSAURIDAE	Broadleysaurus major	Rough-scaled Plated Lizard	3	1	LC (U)			
GRAYIIDAE	Grayia smithii	Smith's African Water Snake	1	3	LC (S)		х	х
LACERTIDAE	Acanthodactylus boueti	Chabanaud's Fringe-fingered Lizard	3	3	DD (U)			



Family	Scientific Name	Common Name	LO	Guild	Status ¹	2012 ²	2021 ³	Total
LACERTIDAE	Gastropholis echinata		3	3	LC (U)			
LACERTIDAE	Heliobolus nitidus	Glittering Sand Lizard	3	1	LC (U)			
LACERTIDAE	Holaspis guentheri	Sawtail Lizard	3	4	LC (U)			
LAMPROPHIIDAE	Boaedon fuliginosus	African House Snake	2	2	LC (S)			
LAMPROPHIIDAE	Boaedon lineatus	Striped House Snake	3	2	LC (S)			
LAMPROPHIIDAE	Boaedon virgatus	Hallowell's House Snake	2	2	LC (U)			
LAMPROPHIIDAE	Bothrophthalmus lineatus		3	2	LC (U)			
LAMPROPHIIDAE	Chamaelycus fasciatus	African Banded Snake	3	2	LC (U)			
LAMPROPHIIDAE	Gonionotophis grantii	Grant's File Snake	3	2	LC (U)			
LAMPROPHIIDAE	Hormonotus modestus	Uganda House Snake	2	2	LC (U)			
LAMPROPHIIDAE	Limaformosa crossi	Crosse's File Snake	3	2	LC (U)			
LAMPROPHIIDAE	Limaformosa guirali	Guiral's File Snake	3	2	LC (U)			
LAMPROPHIIDAE	Lycophidion irroratum	Leach's Wolf Snake	3	2	LC (U)			
LAMPROPHIIDAE	Lycophidion laterale	Flat Wolf Snake	3	2	LC (U)			
LAMPROPHIIDAE	Lycophidion nigromaculatum	Black-spotted Wolf Snake	3	2	LC (U)			
LAMPROPHIIDAE	Lycophidion semicinctum	Semi-annulated Wolf Snake	3	2	LC (U)			
LAMPROPHIIDAE	Mehelya poensis	Western Forest Filesnake	3	2	LC (U)			
LEPTOTYPHLOPIDAE	Myriopholis narirostris	Boulenger's Blind Snake	3	2	LC (S)			
NATRICIDAE	Afronatrix anoscopus	African Brown Water Snake	3	2	LC (S)			
NATRICIDAE	Natriciteres fuliginoides	Collared Marsh-Snake	3	2	LC (S)			
NATRICIDAE	Natriciteres olivacea	Olive Marsh Snake	3	2	LC (U)			
NATRICIDAE	Natriciteres variegata	Variable Marsh Snake	3	2	LC (U)			
PHYLLODACTYLIDAE	Tarentola ephippiata	African Wall Gecko	3	2	LC (S)			
PROSYMNIDAE	Prosymna meleagris	Ghana Shovel-snout	3	1	LC (U)			
PSAMMOPHIIDAE	Kladirostratus togoensis	Northern Sharp-nosed Skaapsteker	3	1	LC (U)			
PSAMMOPHIIDAE	Psammophis elegans	Elegant Sand Racer	3	1	LC (S)			
PSAMMOPHIIDAE	Psammophis lineatus	Lined Olympic Snake	3	1	LC (S)			
PSAMMOPHIIDAE	Psammophis phillipsi	Olive Grass Racer	3	1	LC (U)			
PSAMMOPHIIDAE	Rhamphiophis oxyrhynchus	Western Beaked Snake	3	1	LC (U)			
PYTHONIDAE	Python regius	Ball Python	1	2	NT (D)	х		х
PYTHONIDAE	Python sebae	African Rock Python	1	2	NT (D)	х		х
SCINCIDAE	Mochlus brevicaudis	Short-tailed Writhing Skink	2	2	LC (U)			
SCINCIDAE	Mochlus fernandi	Fire Skink	2	1	LC (U)			
SCINCIDAE	Mochlus guineensis	Guinean Forest Skink	2	3	LC (U)			



Family	Scientific Name	Common Name	LO	Guild	Status ¹	2012 ²	2021 ³	Total
SCINCIDAE	Panaspis tristaoi	Tristoi's Snake-eyed Skink	3	3	LC (U)			
SCINCIDAE	Panaspis cf. togoensis	Togo Snake-eyed Skink	1	3	-		х	х
SCINCIDAE	Trachylepis affinis	Senegal Skink	1	2	LC (S)		х	х
SCINCIDAE	Trachylepis aureogularis	Orange-throated Skink	2	2	LC (U)			
SCINCIDAE	Trachylepis buettneri		3	2	LC (U)			
SCINCIDAE	Trachylepis maculilabris	Speckled Lip Skink	2	2	LC (S)			
SCINCIDAE	Trachylepis paucisquamis		4	2	LC (U)			
SCINCIDAE	Trachylepis perrotetii	Teita Mabuya	3	2	LC (S)			
SCINCIDAE	Trachylepis quinquetaeniata	Five-lined Skink	3	2	LC (S)			
TYPHLOPIDAE	Afrotyphlops lineolatus	Common Lined Worm Snake	3	2	LC (U)			
TYPHLOPIDAE	Afrotyphlops punctatus	Spotted Blind Snake	3	2	LC (U)			
VARANIDAE	Varanus exanthematicus	Savannah Monitor	3	1	LC (U)			
VARANIDAE	Varanus niloticus	Nile Monitor	1p	2	LC (S)	х		х
VIPERIDAE	Atheris chlorechis	Green Bush Viper	2	4	LC (U)			
VIPERIDAE	Bitis rhinoceros	Rhinoceros Viper	3	4	LC (U)			
VIPERIDAE	Bitis arietans	Puff Adder	1p	1	-	х		х
TESTUDINIDAE	Kinixys homeana	Home's Hinge-back Tortoise	1a	4	CR (D)		х	х
PELOMEDUSIDAE	Pelomedusa subrufa	Marsh Terrapin	1	2	-		х	х
PELOMEDUSIDAE	Pelusios castaneus	West African Mud Turtle	2	2	-			
PELOMEDUSIDAE	Pelusios gabonensis	Gabon Terrapin	3	3	-			
PELOMEDUSIDAE	Pelusios niger		3	3	-			
TRIONYCHIDAE	Cyclanorbis elegans	Nubian Flapshell Turtle	4	2	CR (D)			
TRIONYCHIDAE	Cyclanorbis senegalensis	Senegal Flapshell Turtle	2	2	VU (D)			
TRIONYCHIDAE	Trionyx triunguis	African Softshell Turtle	2	2	VU (D)			

Key: IUCN (2021) global status, letters in parentheses indicate population trend, D= Decreasing, S = Stable, U = Uncertain. Endemicity; End = Endemic, N-end = Near Endemic. Likelihood of occurrence (LO): 1 = Present; 1a = Present Anecdotal; 1p = Present Previous Studies Only; 2 = High; 3 = Moderate 4 = Unlikely. BR: Biome Restricted. GCFB = Guinea-Congolese Forest Biome; SGSB: Sahel Grassland Savannah Biome. Source: ¹IUCN (2021); ²Oduro and Danqhua (2012); ³Current (2021)



Appendix 4: Present and potentially occurring amphibian species

Family	Scientific Name	Common Name	LO	Guild	Status ¹	2012 ²	2021 ³	Total
ARTHROLEPTIDAE	Arthroleptis poecilonotus	Mottled squeaker	1	3	LC (S)		x	x
ARTHROLEPTIDAE	Cardioglossa occidentalis	Western Long-fingered Frog	4	4	LC (D)			
ARTHROLEPTIDAE	Leptopelis occidentalis	Tai Forest Treefrog	3	4	NT (D)			
ARTHROLEPTIDAE	Leptopelis spiritusnoctis	Ghostly Tree Frog	1p	3	LC (U)	x		х
ARTHROLEPTIDAE	Leptopelis viridis	Green Tree Frog	1	2	LC (U)		х	х
BUFONIDAE	Sclerophrys maculata	Northern Flat-backed Toad	1	2	LC (S)		x	х
BUFONIDAE	Sclerophrys regularis	Common Toad	1	2	LC (S)		x	x
BUFONIDAE	Sclerophrys superciliaris	Cameroon Toad	2	4	LC (U)			
BUFONIDAE	Sclerophrys togoensis	Togo Toad	3	4	LC (D)			
DICROGLOSSIDAE	Hoplobatrachus occipitalis	Crowned Bullfrog	1	2	LC (S)	х	x	x
HEMISOTIDAE	Hemisus guineensis	Guinea Piglet Frog	2	2	LC (U)			
HEMISOTIDAE	Hemisus marmoratus	Marbled Piglet Frog	1	2	LC (U)		х	х
HYPEROLIIDAE	Afrixalus dorsalis	Striped Spiny Reed Frog	1	2	LC (I)	х	х	х
HYPEROLIIDAE	Afrixalus nigeriensis	Nigeria Banana Frog	2	3	LC (D)			
HYPEROLIIDAE	Afrixalus vibekensis	Vibeke's Spiny Reed Frog	2	3	LC (D)			
HYPEROLIIDAE	Afrixalus vittiger	Savanna Spiny Reed Frog	2	1	LC (U)			
HYPEROLIIDAE	Afrixalus weidholzi	Weidholz's Banana Frog	2	3	LC (U)			
HYPEROLIIDAE	Hyperolius concolor	Uniform Reed Frog	1p	3	LC (I)	х		x
HYPEROLIIDAE	Hyperolius fusciventris	Lime Reed Frog	1	2	LC (U)	х	x	х
HYPEROLIIDAE	Hyperolius guttulatus	Dotted Reed Frog	1	2	LC (U)	х	x	х
HYPEROLIIDAE	Hyperolius igbettensis	Igbetti Long Reed Frog	2	2	LC (U)			
HYPEROLIIDAE	Hyperolius laurenti	Laurent's Reed Frog	4	4	NT (D)			
HYPEROLIIDAE	Hyperolius nitidulus	Plain Reed Frog	1р	2	LC (S)	х		х
HYPEROLIIDAE	Hyperolius picturatus	Painted Reed Frog	1p	2	LC (U)	x		х
HYPEROLIIDAE	Hyperolius sylvaticus	Forest reed Frog	3	2	LC (U)			
HYPEROLIIDAE	Hyperolius viridigulosus	Green-throated Reed Frog	4	4	NT (D)			
HYPEROLIIDAE	Kassina arboricola	Forest Running Frog	4	4	VU (D)			
HYPEROLIIDAE	Kassina senegalensis	Senegal Running Frog	1р	1	LC (U)	х		х
HYPEROLIIDAE	Phlyctimantis boulengeri	Boulengers Wot Wot	4	4	LC (U)			
MICROHYLIDAE	Phrynomantis microps	West African Rubber Frog	2	1	LC (U)			
PHRYNOBATRACHIDAE	Phrynobatrachus alleni	Allen's Puddle Frog	2	4	LC (D)			
PHRYNOBATRACHIDAE	Phrynobatrachus calcaratus	Boutry Puddle Frog	1p	3	LC (D)	х		х



Family	Scientific Name	Common Name	LO	Guild	Status ¹	2012 ²	2021 ³	Total
PHRYNOBATRACHIDAE	Phrynobatrachus ghanensis	Ghana Puddle Frog	2	4	NT (D)			
PHRYNOBATRACHIDAE	Phrynobatrachus gutturosus	Chabanaud's Puddle Frog	1p	2	LC (U)	х		х
PHRYNOBATRACHIDAE	Phrynobatrachus latifrons	Ahl's Puddle Frog	2	2	LC (S)			
PHRYNOBATRACHIDAE	Phrynobatrachus liberiensis	Liberia Puddle Frog	2	2	LC (D)			
PHRYNOBATRACHIDAE	Phrynobatrachus natalensis	Snoring Puddle Frog	1	1	LC (S)		х	х
PHRYNOBATRACHIDAE	Phrynobatrachus phyllophilus	Leaf-loving Puddle Frog	2	2	LC (D)			
PHRYNOBATRACHIDAE	Phrynobatrachus plicatus	Ridged Puddle Frog	1	3	LC (U)	х	х	x
PHRYNOBATRACHIDAE	Phrynobatrachus villiersi	Villier's Puddle Frog	3	3	LC (D)			
PIPIDAE	Xenopus tropicalis	Tropical Clawed Frog	2	3	LC (S)			
PTYCHADENIDAE	Ptychadena aequiplicata	Victoria Grassland Frog	2	1	LC (D)			
PTYCHADENIDAE	Ptychadena bibroni	Broad-banded Grass Frog	1	2	LC (U)		х	х
PTYCHADENIDAE	Ptychadena longirostris	Snouted Grass Frog	2	1	LC (U)			
PTYCHADENIDAE	Ptychadena mascareniensis	Mascarene Grass Frog	2	1	LC (U)			
PTYCHADENIDAE	Ptychadena oxyrhynchus	Sharp-nosed Grass Frog	2	1	LC (S)			
PTYCHADENIDAE	Ptychadena pumilio	Western Dwarf Grass Frog	2	2	LC (U)			
PTYCHADENIDAE	Ptychadena tellinii	Tellini's Puddle Frog	2	2	LC (U)			
PTYCHADENIDAE	Ptychadena tournieri	Tournier's Grass Frog	2	2	LC (U)			
PYXICEPHALIDAE	Aubria occidentalis	West African Brown Frog	3	4	LC (U)			
RANIDAE	Amnirana albolabris	White-lipped Frog	1	3	LC (U)		х	x
RANIDAE	Amnirana galamensis	Galam White-lipped Frog	3	1	LC (U)			
RANIDAE	Amnirana occidentalis	Western White-lipped Frog	3	3	LC (D)			
RHACOPHORIDAE	Chiromantis rufescens	African Foam-nest Treefrog	3	1	LC (U)			
DERMOPHIIDAE	Geotrypetes seraphini	Gaboon Caecilian	2	3	LC (D)			

Key: IUCN (2021) global status, letters in parentheses indicate population trend, D= Decreasing, S = Stable, U = Uncertain. Endemicity; End = Endemic, N-end = Near Endemic. Likelihood of occurrence (LO): 1 = Present; 1a = Present Anecdotal; 1p = Present Previous Studies Only; 2 = High; 3 = Moderate 4 = Unlikely. BR: Biome Restricted. GCFB = Guinea-Congolese Forest Biome; SGSB: Sahel Grassland Savannah Biome. Source: ¹IUCN (2021); ²Oduro and Danqhua (2012); ³Current (2021).