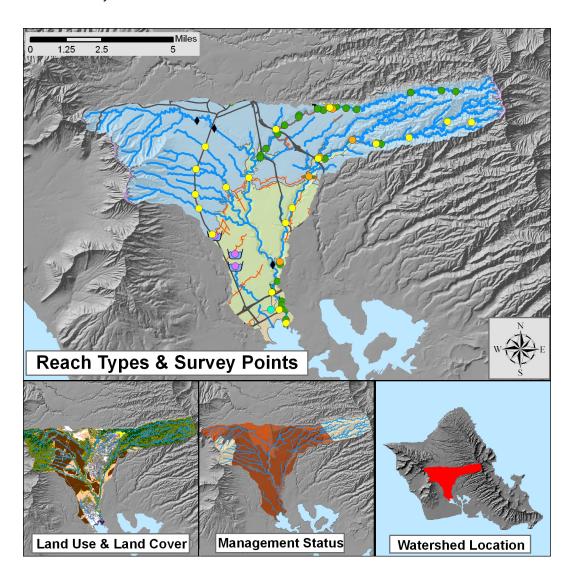
Waikele, O'ahu



WATERSHED FEATURES

Waikele watershed occurs on the island of Oʻahu. The Hawaiian meaning of the name is "muddy water". The area of the watershed is 48.2 square mi (124.8 square km), with maximum elevation of 3045 ft (928 m). The watershed's DAR cluster code is 7, meaning that the watershed is very large, steep in the upper watershed, and with large embayments. The percent of the watershed in the different land use districts is as follows: 46% agricultural, 27% conservation, 0% rural, and 27% urban.

Land Stewardship: Percentage of the land in the watershed managed or controlled by the corresponding agency or entity. Note that this is not necessarily ownership.

<u>Military</u>	<u>Federal</u>	<u>State</u>	<u>OHA</u>	County	Nature Conservancy	Other Private
7.3	25.7	0.0	0.0	3.8	6.6	56.4

Land Management Status: Percentage of the watershed in the categories of biodiversity protection and management created by the Hawaii GAP program.

Permanent Biodiversity	Managed for Multiple	Protected but	
<u>Protection</u>	<u>Uses</u>	<u>Unmanaged</u>	<u>Unprotected</u>
21.1	0.0	22.4	56.4

Land Use: Areas of the various categories of land use. These data are based on NOAA C-CAP remote sensing project.

	Percent	Square mi	Square km
High Intensity Developed	4.8	2.30	5.96
Low Intensity Developed	11.7	5.65	14.63
Cultivated	17.5	8.43	21.83
Grassland	11.3	5.47	14.16
Scrub/Shrub	34.6	16.67	43.17
Evergreen Forest	19.1	9.23	23.89
Palustrine Forested	0.0	0.00	0.00
Palustrine Scrub/Shrub	0.0	0.00	0.00
Palustrine Emergent	0.0	0.00	0.00
Estuarine Forested	0.3	0.13	0.33
Bare Land	0.6	0.29	0.75
Unconsolidated Shoreline	0.0	0.00	0.01
Water	0.1	0.04	0.11
Unclassified	0.0	0.00	0.00

STREAM FEATURES

Waikele is a perennial stream. Total stream length is 134.7 mi (216.8 km). The terminal stream order is 4.

Reach Type Percentages: The percentage of the stream's channel length in each of the reach type categories.

<u>Estuary</u>	Lower	<u>Middle</u>	<u>Upper</u>	<u>Headwaters</u>				
0.5	0.0	23.6	75.9	0.0				
The follo	The following stream(s) occur in the watershed:							
'Ēkaha I	Nui	Hō'ae'ae)	Huliwai	Kīpapa	Manuwaiahu		
Poliwai		Waiakak	alaua	Waikakalaua	Waikele			

BIOTIC SAMPLING EFFORT

Biotic samples were gathered in the following year(s):						
1960	1961	1962	1989	1990	1991	1992
1993	1998	1999	2001	2002		

Distribution of Biotic Sampling: The number of survey locations that were sampled in the various reach types.

Survey type	<u>Estuary</u>	Lower	<u>Middle</u>	<u>Upper</u>	<u>Headwaters</u>
Damselfly Surveys	1	2	7	9	0
HDFG	0	0	4	2	0
Published Report	3	6	9	24	0
Reservoir	0	0	3	0	0
USGS Surveys	0	1	0	0	0

BIOTA INFORMATION

Species List

Native Species	Native Species
----------------	----------------

Native Specie	s	Native Specie	S
Crustaceans	Amphipod sp.	Insects	Anax junius
	Atyoida bisulcata		Anax sp.
	Ligia hawaiiensis		Chironomus hawaiiensis
	Macrobrachium grandimanus		Collembola sp.
	Periclimenes sp.		Dolichopodid sp.
	Thalamita crenata		Empidid sp.
Fish	Awaous guamensis		Ephydrid sp.
	Dorosoma petenense		Forcipomyia sp.
	Eleotris sandwicensis		Hemerodromia sp.
	Kuhlia sandvicensis		Hydroptila sp.
	Mugil cephalus		Megalagrion blackburni
	Saurida gracilis		Megalagrion sp.
	Sicyopterus stimpsoni		Microvelia vagans
	Sphyraena barracuda		Orthocladius sp.
	Stenogobius hawaiiensis		Saldula exulans
			Scatella sexnotata
Snails	Erinna newcombi		Tipulid sp.
	Ferrissia sharpi		
	Snail sp.		
Sponges	Heteromeyenia baileyi		
Worms	Myzobdella lugubris		
	Namalycastis abiuma		
	Namalycastis sp.		

Introduced Species Introduced Species

Amphibians	Bufo marinus	Insects	Aedes albopictus
	Rana catesbiana		Cheumatopsyche analis
	Ranid sp.		Cheumatopsyche pettiti
Clams	Corbicula fluminea		Chironomid larvae
Crustaceans	Hyalella azteca		Cricotopus bicinctus
	Macrobrachium lar		Crocothemis servilia

Oligochaete sp. Prostoma sp.

Procaridina denticulata
Procambarus clarkii
Ancistrus cf. temminckii
Clarias fuscus
Gambusia affinis

Lepomis sp.
Micropterus dolomieu
Misgurnus anguillicaudatus
Mugilogobius cavifrons

Oreochromis mossambicus

Poecilia reticulata Poecilia sphenops Poeciliid sp.

Pterygoplichthys multiradiatus Sarotherodon melanotheron

Tilapia sp.

unidentified cyprinid unidentified poeciliid Valamugil engeli Xiphophorus helleri Xiphophorus sp.

Snails Gastropod sp.

*Melania sp.*Physid sp.

Pomacea canaliculata

Pomacea sp.
Tarebia granifera
Thiarid sp.

Species found in Impoundments

Fish Lepomis sp.

Tilapia sp.

unidentified cyprinid

Enallagma civile

Goeldichironomus holoprasinus

Ischnura posita
Ischnura ramburi
Limonia advena
Mesovelia amoena
Mesovelia mulsanti
Orthemis ferruginea
Pantala flavescens
Trichocorixa reticulata
Trichoptera larvae

Tropisternus lateralis humeralis Tropisternus salsamentus

Species Distributions: Presence (P) of species in different stream reaches.

	. .				
Scientific Name	<u>Status</u>	<u>Estuary</u>	Lower	<u>Middle</u>	<u>Upper</u> <u>Headwaters</u>
Myzobdella lugubris	Cryptogenic	Р			
Atyoida bisulcata	Endemic				Р
Ligia hawaiiensis	Endemic	Р			
Macrobrachium grandimanus	Endemic	Р	Р		
Eleotris sandwicensis	Endemic	Р	Р		
Sicyopterus stimpsoni	Endemic				Р
Stenogobius hawaiiensis	Endemic	Р	Р		
Chironomus hawaiiensis	Endemic	Р			
Megalagrion blackburni	Endemic			Р	

Megalagrion sp.	Endemic			Р	Р
Microvelia vagans	Endemic				Р
Orthocladius sp.	Endemic	Р	Р	Р	
Saldula exulans	Endemic				Р
Erinna newcombi	Endemic			Р	
Ferrissia sharpi	Endemic		Р	Р	
Amphipod sp.	Indigenous		Р	Р	
Periclimenes sp.	Indigenous	Р			
Thalamita crenata	Indigenous	Р			
Awaous guamensis	Indigenous	Р	Р		Р
Dorosoma petenense	Indigenous	Р			
Kuhlia sandvicensis	Indigenous	Р	Р		
Mugil cephalus	Indigenous	Р	Р		
Saurida gracilis	Indigenous	Р			
Sphyraena barracuda	Indigenous	Р			
Anax junius	Indigenous	Р	Р	Р	Р
Anax sp.	Indigenous			Р	Р
Scatella sexnotata	Indigenous	Р			
Heteromeyenia baileyi	Indigenous			Р	Р
Namalycastis sp.	Indigenous		Р	Р	
Bufo marinus	Introduced	Р	Р	Р	Р
Rana catesbiana	Introduced	Р	Р	Р	
Ranid sp.	Introduced				Р
Corbicula fluminea	Introduced	Р	Р		
Hyalella azteca	Introduced	Р			
Macrobrachium lar	Introduced	Р	Р	Р	
Neocaridina denticulata	Introduced	Р	Р	Р	Р
Procambarus clarkii	Introduced	Р	Р	Р	
Ancistrus cf. temminckii	Introduced	Р	Р	Р	Р
Clarias fuscus	Introduced			Р	Р
Gambusia affinis	Introduced	Р	Р	Р	Р
Lepomis sp.	Introduced			Р	
Micropterus dolomieu	Introduced		Р		
Misgurnus anguillicaudatus	Introduced			Р	Р
Mugilogobius cavifrons	Introduced	Р	Р		

Oreochromis mossambicus	Introduced		Р		
Poecilia reticulata	Introduced	Р	Р	Р	Р
Poecilia sphenops	Introduced		Р		
Poeciliid sp.	Introduced		Р	Р	
Pterygoplichthys multiradiatus	Introduced				Р
Sarotherodon melanotheron	Introduced				Р
Tilapia sp.	Introduced	Р	Р	Р	
unidentified cyprinid	Introduced			Р	
unidentified poeciliid	Introduced	Р	Р		Р
Valamugil engeli	Introduced	Р			
Xiphophorus helleri	Introduced	Р	Р	Р	Р
Xiphophorus sp.	Introduced		Р	Р	
Aedes albopictus	Introduced	Р			
Cheumatopsyche analis	Introduced		Р	Р	Р
Cheumatopsyche pettiti	Introduced	Р			
Chironomid larvae	Introduced		Р	Р	
Cricotopus bicinctus	Introduced		Р		
Crocothemis servilia	Introduced	Р	Р		
Enallagma civile	Introduced	Р	Р	Р	
Ischnura posita	Introduced	Р	Р	Р	Р
Ischnura ramburi	Introduced	Р	Р		
Limonia advena	Introduced	Р			
Mesovelia amoena	Introduced				Р
Mesovelia mulsanti	Introduced				Р
Orthemis ferruginea	Introduced	Р	Р		
Pantala flavescens	Introduced	Р	Р	Р	Р
Trichoptera larvae	Introduced		Р		
Tropisternus lateralis humeralis	Introduced	Р			
Tropisternus salsamentus	Introduced	Р			
Melania sp.	Introduced			Р	Р
Physid sp.	Introduced			Р	
Pomacea canaliculata	Introduced	Р			
Pomacea sp.	Introduced	Р	Р		
Tarebia granifera	Introduced		Р		

Thiarid sp.	Introduced	Р	Р		Р
Dolichopodid sp.	Undetermined	Р			
Empidid sp.	Undetermined		Р	Р	
Ephydrid sp.	Undetermined		Р		
Hydroptila sp.	Undetermined		Р	Р	Р
Snail sp.	Undetermined			Р	
Oligochaete sp.	Undetermined		Р	Р	

HISTORIC RANKINGS

Historic Rankings: These are rankings of streams from historical studies. "Yes" means the stream was considered worthy of protection by that method. Some methods include non-biotic data in their determination. See Atlas Key for details.

Multi-Attribute Prioritization of Streams - Potential Heritage Streams (1998): No Hawaii Stream Assessment Rank (1990): Without Data U.S. Fish and Wildlife Service High Quality Stream (1988): No The Nature Conservancy- Priority Aquatic Sites (1985): No National Park Service - Nationwide Rivers Inventory (1982): No

Current DAR Decision Rule Status: The following criteria are used by DAR to consider the biotic importance of streams. "Yes" means that watershed has that quality.

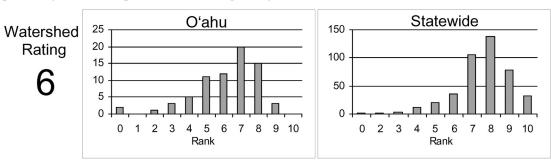
Native Insect Diversity > 19 spp.	Native Macrofauna <u>Diversity > 5 spp.</u>	Absence of Priority 1 Introduced
No	Yes	No
Abundance of Any Native Species	Presence of Candidate Endangered Species	Endangered Newcomb's Snail Habitat
No	No	No

CURRENT WATERSHED AND STREAM RATINGS

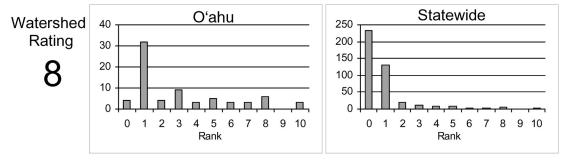
The current watershed and stream ratings are based on the data contained in the DAR Aquatic Surveys Database. The ratings provide the score for the individual watershed or stream, the distribution of ratings for that island, and the distribution of ratings statewide. This allows a better understanding of the meaning of a particular ranking and how it compares to other streams. The ratings are standardized to range from 0 to 10 (0 is lowest and 10 is highest rating) for each variable and the totals are also standardized so that the rating is not the average of each component rating. These ratings are subject to change as more data are entered into the DAR Aquatic Surveys Database and can be automatically recalculated as the data improve. In addition to the ratings, we have also provided an estimate of the confidence level of the ratings. This is called rating strength. The higher the rating strength the more likely the data and rankings represent the actual condition of the watershed, stream, and aquatic biota.

WATERSHED RATING: Waikele, O'ahu

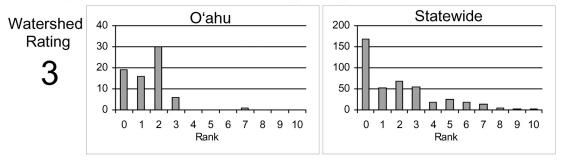
<u>Land Cover Rating</u>: Rating is based on a scoring sytem where in general forested lands score positively and developed lands score negatively.



<u>Shallow Waters Rating</u>: Rating is based on a combination of the extent of estuarine and shallow marine areas associated with the watershed and stream.



<u>Stewardship Rating</u>: Rating is based on a scoring system where higher levels of land and biodiversity protection within the watershed score positively.

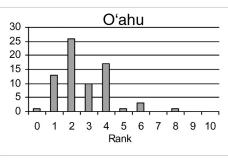


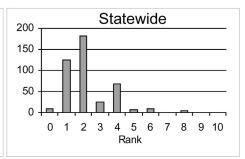
WATERSHED RATING (Cont): Waikele, O'ahu

<u>Size Rating</u>: Rating is based on the watershed area and total stream length. Larger watersheds and streams score more positively.

Watershed Rating

6

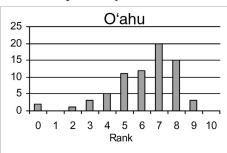


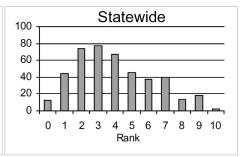


<u>Wetness Rating</u>: Rating is based on the average annual rainfall within the watershed. Higher rainfall totals score more positively.

Watershed Rating

3

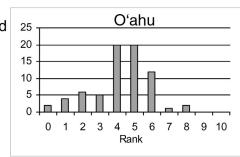


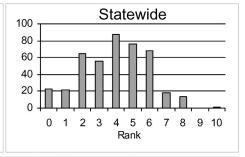


<u>Reach Diversity Rating</u>: Rating is based on the types and amounts of different stream reaches available in the watershed. More area in different reach types score more positively.

Watershed Rating

5

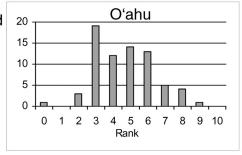


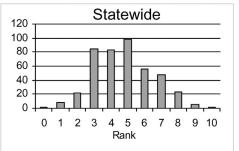


<u>Total Watershed Rating</u>: Rating is based on combination of <u>Land Cover Rating</u>, <u>Shallow Waters Rating</u>, <u>Stewardship Rating</u>, <u>Size Rating</u>, <u>Wetness Rating</u>, and <u>Reach Diversity Rating</u>.

Watershed Rating

8



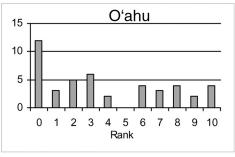


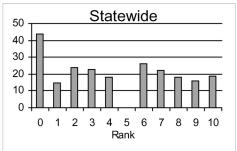
BIOLOGICAL RATING: Waikele, O'ahu

<u>Native Species Rating</u>: Rating is based on the number of native species observed in the watershed.

Stream Rating

7

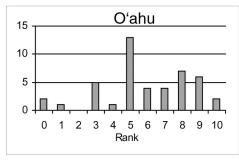


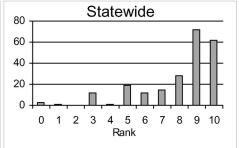


<u>Introduced Genera Rating</u>: Rating is based on the number of introduced genera observed in the watershed.

Stream Rating

0

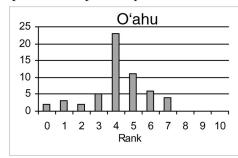


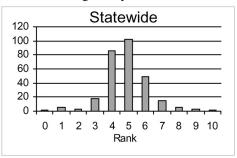


<u>All Species' Score Rating:</u> Rating is based on the Hawaii Stream Assessment scoring system where native species score positively and introduced species score negatively.

Stream Rating

1

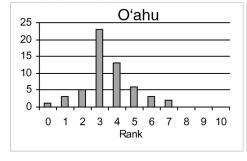


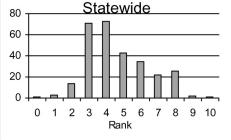


<u>Total Biological Rating</u>: Rating is the combination of the <u>Native Species Rating</u>, <u>Introduced Genera Rating</u>, and the <u>All Species' Score Rating</u>.

Stream Rating

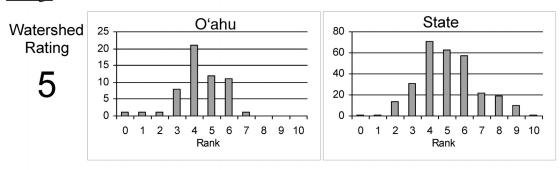
1





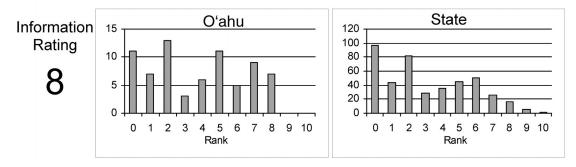
OVERALL RATING: Waikele, O'ahu

Overall Rating: Rating is a combination of the <u>Total Watershed Rating</u> and the <u>Total Biological Rating</u>.



RATING STRENGTH: Waikele, O'ahu

<u>Rating Strength:</u> Represents an estimate of the overall study effort in the stream and is a combination of the number of studies, number of different reaches surveyed, and the number of different survey types.



REFERENCES

- 1961. Shima, S.I. Limnological Survey for Introduction of Exotic Species of Fish.
- 1991. Brasher, A.M. Aquatic Survey of Waikakalaua Stream Oahu, Hawaii.
- 1991. Dames & Moore. Report Aquatic Assessment of Waikakalaua Stream between the Kamehameha Highway and Headwaters, Oʻahu, Hawaiʻi.
- 1992. Engineering Concepts, Inc. In Support of the Application for a Stream Channel Alteration, Stream Divisions Works Construction and Petition to Amend Interim Instream Flow Standards for the Mililani Mauka Drain Line No. 2..

- 1996. Polhemus, D.A. The Orangeblack Hawaiian Damselfly, Megalagrion xanthomelas (Odonata: Coenagrionidae): Clarifying the Current Range of a Threatened Species. Bishop Museum Occasional Papers: No. 45. 30-53.
- 1998. Englund, R.A. Biological assessment and the effects of water withdrawals in Waikele Stream, Oahu aquatic biota.
- 1999. Englund, R.A. and R.B. Filbert. Flow Restoration and Persistence of Introduced Species in Waikele Stream, O'ahu. Micronesia 32 (1). 143-154.
- 2003. Henderson, K.D. Final Waikele Stream Bioassessment.
- 2004. Brasher, A.M.D., Wolff, R.H., and C.D. Luton. Associations Among Land Use, Habitat Characteristics, and Invertebrate community Structure in Nine Streams on the Island of Oahu, Hawaii, 1999-2001.
- 2005. USGS. Stream Quality Indicators of Hawaii.
- 2006. Brasher, A.M.D., Luton, C.D., Goodbred, S.L., and R.H. Wolff. Invasion Patterns Along Elevation and Urbanization Gradients in Hawaiian Streams. Transactions of the American Fisheries Society. 135. 1109-1129.
- 2006. Polhemus, D.A. Maps of Damselfly Locations.
- 2008. Hawai'i Division of Aquatic Resources. DAR Point Quadrat Survey Data from the DAR Aquatic Surveys Database.
- 2008. Hawai'i Division of Aquatic Resources. Impoundment Surveys in DAR Aquatic Surveys Database.