# **Draft for Comment**



# **Kimberley Natural Resource**

# **Management Plan**

# December 2004



For further information on the Plan and to provide feedback, please contact:

Gill Holmes Kimberley NRM Strategist PO Box 620 Kununurra WA 6743 Ph: 08 9168 1044 Fx: 08 9168 1437 Em: gill@kdc.wa.gov.au

A copy of this draft document, plus feedback form, is available at www.rangelandswa.info

This publication was produced for the Rangelands Co-ordinating Group and the Interim Kimberley Natural Resource Management Group, and is a component of and funded by:







An Australian Geveniment Initiative

**Disclaimer:** The information in this document is provided in good faith. The document is not policy of the Australian and Western Australian Government or the Rangeland Co-ordinating Group. They do not accept responsibility for the accuracy or completeness of any material contained in this document.

# FOREWORD

In introducing this '**DRAFT' Kimberley NRM Plan** I am aware that you may be one of the many stakeholders who, due to other priority commitments, missed the opportunity to participate in one of a series of NRM workshops held throughout the Kimberley this year. Your views are of course of paramount importance to the process therefore we ask that you take advantage of this chance to review the 'Draft' and forward your comments and suggestions.

This is a unique opportunity for early comment before the draft Kimberley NRM Plan is integrated with the broader Rangelands Strategy.

I must acknowledge the huge contribution from those who attended the workshops, it was a great effort that achieved a worthwhile framework for attracting Natural Resource Management funding for this region. You are now encouraged to review the outcomes and make further comments if you wish.

The issues identified in this document were recommended by NRM workshop participants as priorities in dealing with the current natural resource condition of the Kimberley. We recognise the time frame for developing the **Draft Kimberley NRM Plan** was far too short. This was due, in part, for the need for this plan to be amalgamated with others prepared by the Gascoyne/Murchison, Goldfields/Nullarbor and Pilbara NRM groups towards the development of the **Rangeland NRM Strategy**.

My sincere thanks to Gill Holmes for her tireless effort in pulling this complete plan together, a mammoth task due to time constraints and the inevitable travel for frequent visits to each town in the region...and its not over yet. The facilitators (named elsewhere in this document) were intensely involved in the process and deserve special thanks for also going beyond their normal course of duty to ensure timelines were maintained and thank you the reader for your interest and time. We look foreword to your endorsement of a final plan that will serve as a tool that will enable community groups and organisations to access funding for important NRM projects in the region.

### Peter Kneebone Chair, Interim Kimberley NRM Group

TABLE OF CONTEN	ΓS

FOREWORD	
ACKNOWLEDGEMENTS	
INTRODUCTION	
THE KIMBERLEY REGION	
PEOPLE AND PLACE	
INDUSTRY AND ECONOMY	
CLIMATE	
NATURAL RESOURCES	
MAJOR CHALLENGES FOR NATURAL RESOURCE MANAGEMENT	
WHAT WE WANT TO PROTECT AND SUBSEQUENT THREATS	
SUMMARY OF RESOURCE CONDITION TARGETS	.30
1. RIVER AND RANGELANDS COUNTRY	
ORD RIVER CATCHMENT	
FITZROY RIVER CATCHMENT	
NORTHERN AND EASTERN RIVER CATCHMENTS	
1.1 LAND	
1.1.1 LAND WITH PRODUCTIVE FOCUS	
1.1.2 IRRIGATED LAND	
1.1.3 INDIGENOUS LAND WITH SOCIAL FOCUS	
1.1.4 LAND WITH CONSERVATION FOCUS	.54
1.1.5 LAND USED FOR TOWNS, COMMUNITIES AND INFRASTRUCTURE	
1.2. WATER	
1.2.1 WATERWAYS	
1.2.2 WETLANDS	
1.2.3 GROUNDWATER	
1 3. BIODIVERSITY	
1.3.1 LIVING ASSEMBLAGES	.79
1.3.2 SPECIES	
1.3.3 AIR	
2. DESERT COUNTRY	.87
2.1 LAND	
2.2 WATER	
2.3 DESERT BIODIVERSITY	
3. SALTWATER COUNTRY	.94
3.1 MARINE WATER QUALITY	100
3.2 MARINE HABITAT	
3 3 MARINE BIODIVERSITY	
3.4 SEASCAPES/COASTAL	
3 5 FISH RESOURCES Error! Bookmark not defin	ed.
4. COMMUNITY, CAPACITY AND CO-ORDINATION	112
4.1 CAPACITY	
4.2 COMMUNITY	
5. THE KIMBERLEY NATURAL RESOURCE MANAGEMENT PLAN	117
5.2 IMPLEMENTING THE PLAN	
5.3 PLAN REVIEW AND REPORTING	
6. REFERENCES	118
7. APPENDICES	
7.1 ROLES AND RESPONSIBILITIES	
7.2 NATIONAL AND STATE STRATEGIES, POLICIES AND LEGISLATION '	
7.2.1 Australian Government list of policies and programs	
7.2.2 State Government list of policies and programs	
7.2.3 List of information, data, tools resources	
7.2.4 List of funded initiatives / projects	132
7.3 THREATENED FLORA IN THE KIMBERLEY	
7.4 THREATENED FAUNA IN THE KIMBERLEY	137

# DRAFT FIGURES

Figure 1 – Rangelands sub-regions	
Figure 2 - Kimberley NRM PlanError! Bookmark not defin	
Figure 3 – East Kimberley LCDC meeting at Springvale Station	
Figure 4 – The Region of the Kimberley addressed in the Kimberley NRM Plan	
Figure 5 - Boab Tree – Iconic species of the Kimberley	
Figure 7 - Horizontal Falls – a major tourist attraction during the dry season	
Figure 8 – A Handsome Beast	
Figure 9 – Spinifex country near Halls Creek	19
Figure 10 – freshwater springs at a popular feature of the Kimberley	
Figure 11 - Sunset – Halls Creek	
Figure 12 – late season fires impact on the biodiversity of the region	
Figure 13 – Architecture of the Kimberley	
Figure 14 – Mountains along the Gibb River Road	
Figure 15 – Rangeland landscape	
Figure 16 – Lower Ord River	
Figure 18 – Average concentrations of Nutrients from Ord river	
Figure 19 – The mighty Ord River	
Figure 20 – Fitzroy River Catchment	
Figure 21 – Northern and Eastern River Catchments	39
Figure 22 – Kimberley 'Wild River' Catchments	39
Figure 23 – Working together to protect Country	
Figure 24 – Photo records of changes in landscape	41
Figure 25 – Distribution of WARMS sites throughout the Kimberley	42
Figure 26 – Crops in the Ord River Irrigation Area	47
Figure 27 – Workshop participants at Bungarun	51
Figure 28 – Conservation Land throughout the Kimberley	54
Figure 29 – Brolga – Migratory species	55
Figure 30 – Derby jetty	57
Figure 31 – Kimberley Wild River Catchments	60
Figure 32 – Lake Kununurra at sunset	
Figure 33 – Kimberley watering point	
Figure 34 – Ornate Frog	
Figure 35 – Biodiversity Hierarchy	
Figure 36 – Bush Tucker	
Figure 37 – Magnificent Tree Frog	
Figure 38 – The frequency of fires impact on air quality	
Figure 39 – Desert Country region	
Figure 40 – the contorted Kimberley Coast	
Figure 41 – North Kimberley coast	
Figure 42 – Prominent features of the Kimberley Coastline	
Figure 43 – Tidal influences can take many by surprise	
Figure 44 – Broome Town Beach	
Figure 45 – Saltwater Crocodile	
Figure 46 – Kimberley Region Aboriginal Communities	
Figure 47 – Desert Country	
Figure 48 – Landscape of the Kimberley	
	. 120

# TABLES

Table 1 – RELATIONSHIP OF NATIONAL, STATE AND LO	OCAL PLANS11
Table 2 - POPULATION STATISTICS	
Table 3 – THEME – VALUES AND ASSETS	
Table 4 – SYMBOL REPRESENTING PROJECT AREAS.	
Table 5 – SUMMARY OF RESOURCE CONDITION TARG	ETS
Table 6 - 1.1.1 LAND WITH PRODUCTIVE FOCUS	43
Table 7 - 1.1.2 IRRIGATED LAND	
Table 8 - 1.1.3 INDIGENOUS LAND WITH SOCIAL FOCU	S52
Table 9 - 1.1.4 LAND WITH CONSERVATION FOCUS	
Table 10 - 1.1.5 LAND USED FOR TOWNS	
Table 11 - 1.2.1 WATERWAYS	
Table 12 - 1.2.2 WETLANDS	
Table 13 - 1.2.3 GROUNDWATER	74
Table 14 - 1.3.1 LIVING ASSEMBLAGES	
Table 15 - 1.3.2 SPECIES	
Table 16 - 1.3.3 AIR	
Table 17 - 2.1 LAND	
Table 18 - 2.2 WATER	90
Table 19 - 2.3 DESERT BIODIVERSITY	
Table 20 - 3.1 MARINE WATER QUALITY	
Table 21- 3.2 MARINE HABITAT	
Table 22 - 3.3 MARINE BIODIVERSITY	
Table 23 - 3.4 SEASCAPES/COASTAL	
Table 24 - 3.5 FISH RESOURCES	
Table 25 - 4.1 CAPACITY	
Table 26 – 4.2 COMMUNITY	

# DRAFT ACKNOWLEDGEMENTS

The development of this plan has involved the contribution of many people. To assist with the gathering of information and informing the community about the development of the plan, theme facilitators have been kept busy:

- # Biodiversity Facilitator Karin Carnes
- # Coastal and Marine Facilitator Troy Sinclair
- # Communications Officer Kate Golson
- # Fitzroy Rivercare Facilitators Hugh Wallace-Smith (past) & Jean Fenton (present)
- # Indigenous Land Management Facilitator Charles Prouse
- ∉# NRM Officer Emma Hichens
- # Regional Facilitator, Northern Rangelands Paul Bateson
- ∉ Rivercare Facilitator Jane Rapkins (past)
- # Sustainable Land Use Facilitator Margaret Jukes

During the development of the draft plan there has been active participation and feedback from the Interim Kimberley NRM Group and Technical Working Group which includes:

- ∉# Argyle Diamond Company
- ∉# Environs Kimberley
- ∉# Kimberley Diamond Company
- ∉# Kimberley Land Council
- # Kimberley Primary Industry Association
- ∉ Local Government
- ∉# Ord River Reference Group
- $\not \in \!\!\! \# \quad \text{Ord Land and Water}$
- ∉# Pastoralists
- ∉# Pearl Producers Association
- ∉# Recreational Fishing
- ∉# WWF
- *∉*# State Government bodies:
  - ♥ #CALM
    - ♥ #DAWA
  - ♥ #DIA
  - ♥ #DoF
  - ♥ #DoE
  - ♥ #DPI
  - ♥ #KDC
  - ♥ #Tourism WA

The Kimberley Community has also provided a lot of time and effort put into the development of the Draft plan.

# ACRONYMS

	· · · · · · · · · · · · · · · · · · ·		
ACC	Area Consultative Committee	KNRM	Kimberley Natural Resource Management Group
AGO	Australian Greenhouse Office	ΚΡΙΑ	Kimberley Primary Industry Association
ALT	Aboriginals Lands Trust	KLRC	Kimberley Language Resource Centre
ВМР	Best Management Practices	LCDC	Land Conservation District Committee
CALM	Department of Conservation and Land Management	МАТ	Management Action Target
CSIRO	Commonwealth Science and Industry Research Organisation	NAP	National Action Plan for Salinity and Water Quality
DAWA	Department of Agriculture	NAQS	Northern Australia Quarantine Strategy
DEH	Department of Environment and Heritage	NHT	Natural Heritage Trust
DHW	Department of Housing and Works	NLP	National Landcare Program
DoE	Department of Environment	NRM	Natural Resource Management
DIA	Department of Indigenous Affairs	OIC	Ord Irrigation Co-operative
DPI	Department of Planning and Infrastructure	OLW	Ord Land and Water
EMS	Environmental Management Systems	OLWMP	Ord Land and Water Management Plan 2000
EPBC	Environment Protection and Biodiversity Conservation	ORIA	Ord River Irrigation Area
FESA	Fire and Emergency Services Authority	РМР	Property Management Plan
DoF	Department of Fisheries	RCG	Rangelands Co-ordinating Group
IBRA	Interim Biogeographic Regionalisation for Australia	RCT	Resource Condition Target
IMCRAS	Interim Coastal and Marine Regionalisation for Australia	SEEKS	Save Endangered East Kimberley Species
KALACC	Kimberley Aboriginal Law and Cultural Council	TWG	Technical Working Group
KDC	Kimberley Development Commission	wc	Water Corporation
KLC	Kimberley Land Council	WWF	World Wildlife Fund

# INTRODUCTION

Welcome to the Draft Kimberley Natural Resource Management (NRM) Plan which has been developed, by and with the community. The Plan contains the goals and aspirations of the Kimberley Community for the protection and sustainable management of Natural Resources in the region.

This Plan will be used as a tool for future planning and the sustainable management of natural resources in the Kimberley.

This Plan draws together a wealth of information relating to the management of natural resources in the Kimberley. All of the information in the Plan has been gathered from State and Local Government, land managers, community groups and industry.

### Background

In the past, land and water management has often been undertaken in isolation. Resources such as the land, rivers, wetlands and the marine environment are all interconnected. The Kimberley Natural Resource Management (NRM) Plan recognises these connections; it will be an integrated approach to natural resource management (NRM) where the whole environment is managed, not just separate, isolated parts of it.

### The Purpose and Role of the Kimberley NRM Plan

The State and Australian Government have signed a bi-lateral agreement to work as investment partners in the development of Natural Resource Management Strategies across Western Australia. There are two agreements distinctly for this plan, the Natural Heritage Trust (NHT) and the National Action Plan for Salinity and Water Quality (NAPSWQ). It must be noted though, that there are other funding opportunities for natural resource management across Australia.

Investment for the protection of natural resources is available once NRM Strategies are developed. In Western Australia there are seven regional groups developing NRM Strategies. The Rangelands is one region (Figure 1). Due to the size and complexity of the region, the Rangelands Co-ordinating Group have decided on four sub-regional Plans, to make up the overarching Rangelands Strategy. The sub-regions in the Rangeland are the Kimberley, Pilbara, Gascoyne-Murchison and Goldfields-Nullarbor. The development of all the sub-regional strategies achieved through strong consultation with the community and other stakeholders and guided by sub-regional NRM Groups.

The purpose of the Kimberley NRM Plan will be to provide the overarching co-ordination direction for natural resource management specific to the Kimberley region in the Rangelands of Western Australia.

Currently there are some other key Plans being developed alongside the Kimberley NRM Plan, for example:

- # Kija and Jaru Plants and Animals (2004)
- # Draft Kimberley Regional Management Plan (CALM 1988)
- *∉*# Derby Revitalisation Project
- # North Kimberley Issues Investigation
- *∉*# Local Government Planning Strategies
- # Regional Tourism Strategy for Kimberley Region
- # Draft Integrated Fisheries Management Policy

It is anticipated that these plans and others will all feed into and be linked with each other through the Rangelands NRM Strategy. To this end, discussions have been held with most of the bodies responsible for these other Plans.

DRAFT Kimberley NRM Plan, December 2004

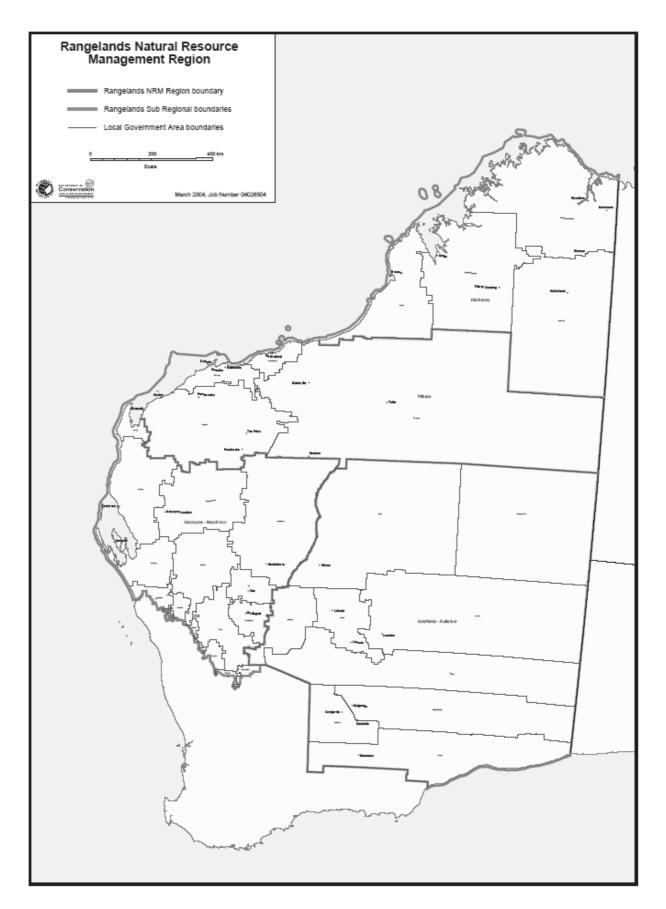


Figure 1 – Rangelands sub-regions

## DRAFT EXISTING NATURAL RESOURCE MANAGEMENT PLANNING ARRANGEMENTS

An array of existing plans are relevant to the development of a regional NRM Strategy for the Rangelands. The following information provides a brief overview of current policy, legislation and planning for Australia and Western Australia and the Kimberley.

The Kimberley NRM Plan will address the sustainable management of assets at a sub-regional level. It will operate within a broader planning context, and is aligned with other strategic planning activities, which operate at different scales, from the paddock to the catchment.

The Plan will compliment and link to all current planning for the Kimberley with a focus on natural resource management specific to the Kimberley. Table 1 provides a visual representation of the relationship between different plans/strategies/policies that are relevant to natural resource planning in the Kimberley. Appendix 5.2 lists all National and State Strategies, Policies and Legislation.

	Global	International Conventions and Treaties			
		(eg. Convention on Biological Diversity, Ramsar			
		Wetlands)			
	National	National Policy, Planning and guidelines and Commonwealth Legislation			
		(eg. Rangelands Management, EPBC Act 1999, National Oceans Policy)			
	State	WA State Level Policy, Planning and NRM legislation (eg. Local Government Act, Fisheries Act)			
★	Regional	Regional, Rangelands wide planning			
		(eg. Rangelands NRM Strategy – future accredited			
		NRM Plan for the Rangelands of WA, Kimberley			
Sub-Regional		Aquaculture Management Plan)			
	Sub-regional	Sub-regional and catchment based voluntary NRM			
<b>A</b>	Ū	Planning (eg. NRM Strategies for the Kimberley,			
<b>•</b>		Pilbara, Gascoyne/Murchison and Goldfields/Nullarbor			
	District/Shire	Local Planning Schemes and Strategies, Coastal			
		Management Plans – North Kimberley Issues			
		Investigation			
	Local	Voluntary or legally required local, property, enterprise			
		and site-based planning (eg. EMS & PMP)			

Table 1 – Relationship of National, State and local plans and strategies

# **COMMUNITY - Working Together**

The community had a key role in the development of this Draft Plan, and will continue to have a key role in the implementation of the Plan.

For the development of the Kimberley NRM Plan there has been an Interim Kimberley NRM Group and Technical Working Group guiding the development of the Plan. Members on the interim group include:

- ∉# Argyle Diamond Company
- ∉# Environs Kimberley
- ∉# Kimberley Diamond Company
- ∉# Kimberley Land Council
- # Kimberley Primary Industry Association
- ∉# Local Government
- ∉# Ord River Reference Group
- *∉*# Ord Land and Water
- ∉# Pastoralists
- ∉# Pearl Producers Association
- *∉*# Recreational Fishing
- ∉# WWF
- ∉# State Government bodies:
  - ♥ #CALM
  - ♥ #DAWA
  - ♥ #DoE
  - ♥ #DIA
  - ♥ #DoF
  - ♥ #DPI
  - ♥ #KDC
  - ♥ #Tourism WA

The continuing role of the Interim Kimberley NRM Group includes:

- 1. Review and endorsement of the Kimberley NRM Plan development and processes;
- 2. Assess and prioritise NRM projects against recommended sub-regional priorities;
- 3. Make recommendations to the Rangelands Co-ordinating Group (RCG) regarding funding proposals for the Kimberley Subregion, in line with priority projects and other NRM funding (both prior to and post plan development);
- 4. Provide a direct link between sub-region and region through the Chair of the Kimberley Natural Resource Management (KNRM) Group who is also a community member of the RCG;
- 5. Provide guidance to the RCG and by definition, State and Commonwealth governments on NRM planning, through the Kimberley NRM Plan;

The responsibilities of the Kimberley NRM Group will change over time in response to changes or progress in Plan development.

The Group is currently only interim, as the membership structure is still being finalised.



Figure 2: Kimberley NRM Plan Workshop participants

# DRAFT DEVELOPMENT PROCESS

The development of the Kimberley NRM Plan has included several steps. The main steps in the plan have included:

# Review of past and present planning in the region – **Discussion Paper** available

# Workshops to identify Assets and Threats – A Workshop Summary document is available

# Development of a State of Environment Paper – currently being finalised

# Workshops for the development of Resource Condition and Management Action Targets

# Draft Kimberley NRM Plan completed and distributed for public comment.



Figure 3 – East Kimberley LCDC meeting at Springvale Station

# THE LANGUAGE OF THE PLAN

A language has been developed by the Commonwealth and State Government which guides what information is needed in Regional Natural Resource Management Plans that are being developed throughout Australia.

This document tries to reduce terminology into a more understandable language. Below, the language is broken down with an explanation on what it all means and how it is used in the document.

**Asset** – an *asset* is defined as something that a *value* can be assigned to, or something that is useful and contributes to the success of something. In a Natural Resource context an asset could be a good water source and the values are good quality drinking water, recreation and aquaculture. An *asset* in the context of this plan is "what *values* do we want **to protect**?'.

**Threat** – a *threat* is defined as something; a person, plant, animal or activity/event, likely to cause harm. In a natural resource context, this could be cane toads impacting on biodiversity. A *threat* in this plan is determined by asking? 'what *impacts* on what we want to protect?'.

**Current Condition and Trend** – this is what the region is like at the moment and how it has been changing overtime to get to this stage. Questions to ask include, 'Where are we now?' 'What do *we already know*?'

**Aspirational Targets** – an Aspirational Target is like a *vision* statement. The question asked is 'what do we want the region to look like in 50 years?' 'What do we want in the future?' 'Where do we want to be?'

**Resource Condition Target** – these targets are meant to be specific, time bound and measurable, and relate to the condition of the natural resources in the Kimberley. The timeframe for these targets is usually 10-20 years. '*What do we want the environment to look like* in 20 years?'

**Management Action Targets** – these are short term *action areas* that the region would like to undertake in the next 1-5 years. These actions will assist the region in achieving the resource condition targets and the 50 year vision.

The language in the plan tells a story about the aspirations of the Kimberley community and how this will be achieved through the protection of natural resources.

# How the Plan works

The Plan is broken up into the following sections:

- ♥ # The Kimberley and Natural Resource Planning why this plan now
- ♥ # Links to other Plans plans that influence and link to this plan
- ♥ # Kimberley Overview characteristic of the region
- ♥ # Assets and Threats what the region wants to protect
- ♥ # Vision of the Kimberley desire of the Kimberley Community
- # Objectives and Goals what the region hopes to achieve
- ♥ # Actions to address NRM actions to protect natural resources
- ♥ # How the Plan will be reviewed are we meeting our targets

# THE KIMBERLEY REGION

# PEOPLE AND PLACE

The Kimberley Region of Western Australia, which encompasses an area of 424,517 square kilometres, is the State's most northern region. The coastline faces the Indian Ocean to the west and the Timor Sea to the north. It is bordered by the Pilbara Region to the south and the Northern Territory to the east (KDC, 2003).

Aboriginal people have inhabited the region for at least the past 40,000 years. There is abundant archaeological evidence for people's occupation of the Kimberley over a long period of time. The region is scattered with old campsites and often rock overhangs contain a rich assortment of wall paintings. The area between the Kimberley and Arnhem Land most likely contained the points of entry for Aboriginal people from the islands to the north probably more than 40,000 years ago (Shaw 1981,p.20)



Figure 4 – The Region of the Kimberley addressed in the Kimberley NRM Plan

The Kimberley was first explored by non-indigenous people in the late 1800s, with pastoralists being the first major settlers of the land. During this time pastoralists from across Australia declared land and started to move cattle into the region. The first stations in the region were settled along the major river systems of the Ord and Fitzroy Rivers (Taylor 2003, p.13).

As country was being opened up to settlers, gold was found in Halls Creek in 1885. This again brought many fossickers across and up from more settled country. The major towns at the time were Derby and Wyndham, with cattle and supplies being shipped in through their ports to the region.

Today the major towns of the Kimberley are Broome and Kununurra. Kununurra was established in 1963, to service the Ord River Irrigation Area. It continues to grow today with agriculture, mining and tourism being the main economic industries. The major industry in Broome was initially pearling

with Japanese and Chinese fleets battling the cyclones and harsh conditions. Broome was recognised for its tourism potential in the early 1970s (The Shire of Broome 2004 Directory, p.302). The Broome Visitor Information Centre was opened in 1976 in an old DC3, which had crashed in Broome. Today tourism is the major industry for Broome. Many tourists travel there to spend time at Cable Beach, purchase pearl jewellery and as a base for wider Kimberley travel.

The Kimberley population demographics are unique and vastly different from the rest of Australia. The Australian Bureau of Statistics estimated in 2002 that the total population of the Kimberley was approximately 33,705, with the majority of people living in and around major urban areas. Of the total population, 15,942 or 47% are indigenous people living in, often remote, communities throughout the Kimberley.

The Kimberley environment holds great cultural significance for Aboriginal people. Protection of Country, clean and healthy water and the protection of cultural and conservation significance are important to Aboriginal and non-Aboriginal people of the Kimberley.

Prior to 1960 pastoral activities were the main source of employment and With income. the development of the Ord River Irrigation Area at Kununurra and a major upsurge in mining activity total population numbers increased to about 16,000 (Kimberley in 1979 Economic Perspective, 2003). The population of Kimberlev the has increased steadily over the last 20 years although it is still very sparse. There has been a steady drift of people from the stations and outside the region to move into the towns where the bulk of the population is now concentrated.




Figure 5 - Boab Tree – Iconic species of the Kimberley

The Kimberley sub-region of the Rangelands NRM Strategy covers the four shires as shown in Figure 4. Table 2 shows population distribution throughout the region.

Kimberley Region	Area (a) sq km	Population Density - Persons/ Kms	Population in Urban Areas	Population in Rural Areas	Total Population
Shire of Broome	55794.8	0.2	10,906	2,767	13,673
Shire of Derby West Kimberley	104080.8	0.1	5,274	3,243	8,517
Shire of Halls Creek	143030.4	0.0	1,273	2,829	4,102
Shire of Wyndham East Kimberley	117513.7	0.1	5255	2158	7,413
TOTAL	420419.6	0.1	27875	14094	33,705

Table 2 - Population Statistics – Source: ABS 2002 census data.

The Kimberley region has a young population relative to Australia and Western Australia. The median age of the Kimberley population is 28 years compared to 34 years for WA (2001 Census). Halls Creek Shire has the youngest average age for any shire in Australia; the average age being 24 years old.

### INDUSTRY AND ECONOMY

The Kimberley region has a diverse regional economy. Mining, tourism, agriculture, aquaculture, fishing and retail are major contributors to the regions' economic output.

### **Economic Overview**

The economy of the Kimberley region has steadily improved since 1960's. Mining, tourism, agriculture, pearling, commercial fishing and government services are the major contributors to a vibrant Kimberley economy. Mining is by far the largest revenue earner and exploration activities include searching for diamonds, gold, iron ore, nickel, off-shore gas and crude oil.

Pearling and commercial fishing predominantly generate the highest revenue off the West Kimberley Coastline. Tourism provides the second greatest all-round contributor to the economy with great potential to increase. Pastoralism is iconic and a way of life in the Kimberley and continues to make a significant contribution to the local economy. Agricultural activities, horticulture and sugar cane provide substantial economic input into the region, especially in the Ord River Irrigation Area (ORIA).

### Mining

Mining activity in the Kimberley has a long history, commencing with the discovery of gold near Halls Creek in 1885. Construction of an iron ore mine on Cockatoo Island began in 1944, with the first shipments of iron ore being made in 1951 (Kimberley Economic Perspective, 2003). In the 1980s, diamonds and zinc/lead deposits were discovered and mines were commissioned at Argyle (diamonds) and Cadjebut (zinc/lead).

Currently, the major mineral and petroleum exploration and production activities are diamonds, iron ore, nickel, off-shore gas, and crude oil.

Kimberley mining and petroleum production was valued at \$665.1 million in 2001/02, which represents 2.5 per cent of the State's total. Diamond production at the Argyle Diamond Mine was valued at \$488.5 million and zinc/lead mining on the Lennard Shelf near Fitzroy Crossing was

valued at \$120.7 million. Other activities include iron ore production at Cockatoo Island and onshore crude oil production in the Canning Basin. At the time of the 1996 Census the mining industry employed 247 people in the region (excluding processing).

### Tourism

Tourism is by far the fastest developing industry within the Kimberley. As such it has the potential to provide both significant advantages and disadvantages to the sustainability of the ecosystems. The natural values of the region are increasingly being recognised, and remote Kimberley destinations are attracting travellers from both domestic and international origins. A rapid improvement in the accessibility of many remote areas in the Kimberley is leading to a significant increase in the number of people visiting region.

In 2002 there were 325,000 domestic and international visitors to the Kimberley. Total overnight domestic visitor expenditure for 2002 was estimated at \$237 million compared to \$203 million in 2001.



Figure 7 - Horizontal Falls – a major tourist attraction during the dry season

From the thousand islands of the Buccaneer Archipelago to the spectacular falls of the King George River, the romance of the pearling industry and the white sandy beaches of Broome, the Kimberley offers a wide variety of outdoor recreation including swimming, exploring, mud crabbing, whale watching, camping and some of Australia's best Barramundi, sailfish and reef fishing. The main tourism activities include four wheel drive and camping safaris, scenic flights, fishing and boating, wilderness camps and adventure tours. Many pastoral enterprises are now involved in eco-tourism ventures further increasing the accessibility of previously unvisited areas. The majority of tourism is based on the larger towns of Broome and Kununurra although large numbers of transient tourists visit many of the remote sites. Cultural tourism is emerging as a prominent draw card to the region and has potential for significant growth in the

and has potential for significant growth in the future.

The Kimberley Sustainable Tourism Strategy a new plan developed in partnership with key organisations outlines recommendations for sustainable tourism. Recommendations include Environmental Awareness and Promotion, Understanding and researching market for sustainable the outcomes. developing indigenous tourism and industry participation, sustainable tours and sustainable environment and connecting Kimberley tourism with the world.

### Agriculture

The major agricultural activities of the Kimberley include horticulture, pastoral and agriculture. Horticultural activities comprising of market gardening and fruit production are



Figure 8 – A Handsome Beast

centred on the Ord River Irrigation Area and Broome. Major aquaculture activities are based on the pearling industry around Broome and along the north Kimberley coastline. Commercial fishing is conducted throughout the Kimberley.

In 2000/01, there were 180 agricultural establishments in the Kimberley, covering 21.3 million hectares. Irrigated agricultural production has increased significantly over the last ten years and was valued at \$57.0 million in 2001/02.

Approximately 224,000 km2 of the total 320,000km2 is covered by 93 pastoral leases, 32 of which are recognised as being under Aboriginal management. The Kimberley cattle herd is between 550-600,000 head of beef cattle (Kimberley Economic Perspective, 2003). Cattle production is now focused on the live export trade, supplying mainly younger animals to South East Asian and Middle Eastern markets. The value of cattle disposals from the Region was \$59.2 million in 1999/00, being 16.5 per cent of the State total.

There has been a shift out of agricultural employment, by Aboriginal people, from a generation ago. This has not yet been replaced with any firm engagement by local Aboriginal people in the emergent regional labour market which is dominated by employment in irrigated agriculture, mining, tourism and government services.

### **Fisheries and Aquaculture**

The fishing industry in the Kimberley includes catches of wild stocks and an aquaculture industry dominated by pearling (KDC, 2003). The cultured pearling industry is the most significant part of the Kimberley aquaculture industry. Pearling has been an important industry in the West Kimberley since the 1880s. It has grown to a value of around \$150 million, and directly employs approximately 300 people in the Kimberley. It also employs many people indirectly through servicing and downstream processing (eg. jewellery trade).

The total live catch of commercial fishery for the 2001/02 season was 1,731 tonnes, estimated to have a value of \$9.5 million (KDC, 2003).

The region provides rich commercial, customary and recreational fishing opportunities. Fishing is the most popular recreational activity of the region and provides a drawcard for many tourists to visit the region.

The marine environment abounds with corals, shell and fish. Recreational diving is restricted to mostly offshore areas due to turbid waters of inshore areas.

### CLIMATE

The Kimberley has a strongly arid to semi-arid monsoonal climate that is characteristically hot and wet in the summer (wet season) and warm and dry in the winter (dry season). The months of May to August are relatively cool with average temperatures between  $16^{\circ}$ C and  $32^{\circ}$ C. In the remaining months maximum temperatures exceed  $35^{\circ}$ C and in October-November often exceed  $38^{\circ}$ C.

Annual average rainfall ranges from 1,500mm in the north-west coastal areas to less than 350mm on the southern perimeter and is generally confined to the six-month 'wet' period November to April, with January and February being the wettest months. It has a pronounced north-south rainfall gradient, so that



Figure 9 – Spinifex country near Halls Creek

southern parts of the zone are semi-arid, with a shorter growing season, less reliable rainfall and higher annual temperature range than the northern parts.

DRAFT Kimberley NRM Plan, December 2004

# NATURAL RESOURCES

The sustainable management and protection of natural resources in the Kimberley region is a priority for many people living or having visited the region. Significant areas of the Kimberley are still barely explored or documented.

### Land

The geology of the Kimberley is guite complex and unique. For this reason it is probably more interesting than most other areas of Western Australia, with geological formations and rocks ranging from extremely ancient to relatively recent. Rocks exposed in the Kimberley record a geological story that takes in the last 1900 million years of the Earth's history. The oldest rocks form the Lennard Hills in the western Kimberley and the Bow River Hills and the Halls Creek ridges in the east Kimberley. They were formed between 1920 and 1790 million years ago, when the Kimberley was part of a larger continent to the north, which was drifting towards the rest of northern Australia. The collision between the Kimberley and northern Australia finally occurred about 1830 million years ago.

The landscape of the Kimberley is ancient and has been evolving for the last 250 million years. The present landscape of hills, valleys and gorges was produced by erosion that resulted in an uplift of the Low Kimberley surface that started 20 million years ago, as Australia began to drift north toward Asia. A rise in sea level about 17,000 years ago, following the last ice age, drowned the Kimberley coastline, with the sea filling what once were river valleys. The Fitzroy River floodplain and the Cambridge Gulf Lowlands, which form the floodplain of the Ord River, started to form at this time.

To complete the picture we see today, a more recent uplift resulted in the rivers and streams, which usually flow only after heavy rain during the cyclone season, cutting down below the level of their floodplains. (CALM, 2002)

### Water

Large river systems are a significant feature of the landscape. The value of water resources in the Kimberley is enhanced by the hot climate and long dry season. Historically, rivers and wetlands were relied upon for water and food resources, and for navigation. Today, they remain important for cultural and recreational activities, and as water sources for irrigation and stock and as habitat for native birds and animals. Groundwater is used for town water supply, stock, domestic and irrigation purposes.

The Kimberley includes over one hundred rivers Figure 10 - freshwater springs at a and many more creeks and streams which flow north or west, forming the Timor Sea drainage division. The largest river in terms of flow in the Kimberley, and in WA, is the Fitzroy - which has



popular feature of the Kimberley during the wet and dry

floodplains several kilometres wide. The Ord is the second largest river in WA and one of the most well known. Water from the Ord River is used in the economically important Ord River Irrigation Area.

Kimberley rivers and wetlands exhibit a freshwater fauna with high levels of endemism. In particular, the fish fauna of nearly 50 species has about 25 per cent endemism. Notable for their endemicity are several families of fish, including gudgeons (Eleotridae), grunters (Terapontidae), hardyheads (Atherinidae), and rainbowfish (Melanotaeniidae). Kimberley is a regional centre of diversity with high levels of endemism among fishes and other taxa.

There are four declared Ramsar sites (listed as International wetlands of significance under a global treaty) in the Kimberley – Lake Kununurra & Lake Argyle, the Ord River Floodplain, Roebuck Bay and Eighty Mile Beach. Paruku (Lake Gregory) also satisfies criteria for listing as a Ramsar site.

### Biodiversity

Biodiversity in the Kimberley Region is unique and highly varied. It supports a diverse and spectacular flora of more than 2000 plant species and the fauna is unique and rich in species diversity, including many threatened and endangered species. Unlike the rest of the State, the tropical north experiences heavy rainfall in the months from December to March. With the onset of this "wet' season the main flush of growth and flowering comes.

Vegetation can be generally characterised as tropical savannah, although given differences in rainfall, topography and soils there is incredible variation throughout the region. The most extensive vegetation is eucalypt woodland and open woodland, but there are extensive areas of hummock grassland, tussock grassland and acacia open woodland. Grasses almost always dominate ground layers, with grazing mostly based on native perennial tussock grasses and the introduced buffel and birdwood grasses.

Many Kimberley plants and animals have an important place in the culture of local Aboriginal people and are used as food sources, in the manufacture of implements, traditional medicine and for the indication of changes in seasons. The Region's plants also have environmental immense value, providing habitat and food sources for many of the animals (CALM, 2002).

### **Coastal and Marine**

The Kimberley coast is one of the most contorted of anywhere on the

Australian coastline and its history is

unique in every respect – geologically,




Figure 11 - Sunset – Halls Creek

biologically and human. The coastline is approximately 2,500 kilometres long with in excess of 3000 islands (Zell 2003).

Access to coastal areas of the North Kimberley is restricted to only a few visitors getting there to explore. Most access is achieved via boats, and this is gradually increasing the number of visitors. Currently there are in excess of 16 commercial boat operators offering cruises out of Broome, Derby and Wyndham along North Kimberley coastal areas. There are also 138 licensed boats operating in the Prawn Managed Fishery (KDC, 2003).

The Region's coastal environment also provides habitat for many important fauna species, considered world-class assets including:

- # Migratory waders, notably at Eighty-Mile Beach & Roebuck Bay.
- # Breeding seabirds, notably at Adele Island & Lacepede Islands.
- ∉# Benthic intertidal fauna at Roebuck Bay.
- *∉*# Breeding turtles, notably at Browse Island & Lacepede Islands.
- ∉# Pearl oysters (*Pinctada maxima*) at Eighty Mile Beach

Cyclones often occur over the Kimberley coastline – it is one of the most cyclone-prone coasts anywhere in the world. They form to the northwest and an average of two per year cross the coastline. There is usually one with destructive force about every two years (Zell, 2003).

# MAJOR CHALLENGES FOR NATURAL RESOURCE MANAGEMENT

### Tourism

As noted previously tourism is one of the fastest growing industries in the Kimberley. Today many people are attracted to the Kimberley for a 'Wilderness' experience. Ensuring that this attraction is maintained and appropriately managed is considered to be one of the most crucial challenges facing the Region's natural resources.

Currently there is little co-ordinated management of the increasing number of tourists accessing remote areas in the region by both vehicle and boat. Interagency discussions have recently started to develop a Gibb River Road Management Plan. Many more plans, strategies and policies will need to be developed in the near future to ensure appropriate protection of our important natural resources. There is also a lack of community based coastal management planning resulting in unregulated tourism pressures on coastal areas.

### **Fire Management**

Changing fire regimes over the last decade have seen a change in the landscape. Burnina practices have changed considerably in the Kimberley region since colonisation. The effects frequent late of drv season fires on populations of plants and animals is now seen as having a major impact on biodiversity and sustainable land management (Palmer et is widespread agreement

that many of the fires



al 2002). Given that there Figure 12 – late season fires impact on the biodiversity of the region is widespread agreement

occurring today are harmful, management needs to reintroduce more traditional fire management to sustain our biodiversity. This will require coordination with other fire management agencies, local landholders, land managers and the general community.

### Cane Toads

Cane toads are a real threat to the biodiversity of the Kimberley. Research has been conducted, for different reasons, throughout the Kimberley but most of the work is done in areas where there is relatively easy access. Many areas of the Kimberley are yet to be explored or understood. With the inevitable arrival of the cane toad, the management of endemic species is becoming an even higher priority.

In 1935 about 101 Cane Toads were deliberately introduced from Hawaii in an attempt to control grey backed cane beetles that were considered a pest of the sugar industry in Queensland. All attempts to use cane toads for controlling pests have been failures – in the Philippines, cane toads were introduced to kill rats. Instead, they poisoned the village cats and rat numbers soared (Gueho, 2004)

### DRAFT Weeds

The Kimberley Region is fortunate to have large areas of relatively natural vegetation. Increased weeds and exotic vegetation have been recorded in the Ord River as a result of damming and changed hydrological processes (Doupe & Petit 2002; WRC 2003).

Weeds including the prickly bushes, have however been moving across Northern Australia rapidly. Some infestations have been spreading more quickly than they can be controlled. There are many significant sites that are impacted on by weeds. For example, access to the Fitzroy River is restricted by the increasing occurrence of Noogoora Burr, Prickly acacia and Parkinsonia.

Weed control management is essential in protecting the Kimberley's natural resources. Much work is currently underway in terms of educating the community about the importance of weed control. Additionally, many community groups are undertaking 'hands on' programs to control and manage weeds. Such work needs to continue and be built upon to ensure the threat of weeds to the Region's natural resources is controlled.

Current Weeds of National Significance (WONS) in the Kimberley are:

- *∉*# Mesquite
- ∉# Parkinsonia
- *∉*# Prickly Acacia (*acacia nilotica*)
- ∉# Rubber Vine
- ∉# Salvinia

Other significant weeds in the Kimberley are:

- # Belly-ache Bush (regionally significant, declared in the West Kimberley)
- *∉*# Noogoora Burr (regionally significant)
- *∉*# Neem (environmental weed)
- ∉# Leucaena (environmental weed)
- ∉# Calotropis (environmental weed)

### **Climate Change/Greenhouse Gases**

Many human activities produce gases (called greenhouse gases) that can reduce the amount of infrared radiation from the sun that can escape from the atmosphere. Because the earth's climate system is finely balanced, increased temperatures can cause changes to the weather and climate. Over the last 100 years, there have been changes in Australia's rainfall and temperature. There seems to be reasonable agreement among scientists that climate change is already affecting species and ecosystems. There is however uncertainty as to how individual species might respond in the future.

# WHAT WE WANT TO PROTECT AND SUBSEQUENT THREATS

From discussions at the workshops, it is evident that a wide variety of natural resource assets with associated values and threats exist in the Kimberley Region. It has also become apparent that these individual assets are part of broader classes. On this basis the broad asset classes of Land, Water, Biodiversity, Coastal and Marine and Community have been adopted.

Using the broad asset classes the following tables provide a summary of the individual assets and values the Kimberley community have identified and aspire to protect. Potential impacts to the protection of the assets are also listed. More detailed information on these assets, values and impacts is provided before the Resource Condition Targets and Management Action Targets developed in this Plan.

### LAND – Values and Threats

Assets to protect	Associated Values	Threatening Impacts	Addressed
Land with a Productive Focus	Grazing, Irrigation, Cropping, Mining, Agriculture, Tourism, Horticulture, Pastoral, Biodiversity, Medicinal Plant Potential	Tourism, Pest Plants and Animals Climate Change, Fire, Unsustainable Land Use	1.1.1, 2.1
Irrigated Land	Irrigation, Good Water Quality, Produce, Soil Health	Pest Plants and Animals, Salinity, Water Logging Climate Change, Fire, Unsustainable Land Use, Siltation	1.1.2
Indigenous Land with Social Focus	Bush Tucker, Art, Natural Healing, Traditional Sites, Sacred Places and Sites, Knowledge	Overutilisation, Mining, Unmanaged Tourism, Inappropriate Development	1.1.3, 2.1
Land with Conservation Focus	Land Forms, Variety, Habitat, Geology Aesthetics Wilderness, Open and Relatively Unmodified, Beauty of the Region, Tourism	Pest Plant and Animals, Fire, Clearing of Native Vegetation, Unmanaged Tourism, Inappropriate Development, Climate Change	1.1.4, 1.3.1, 1.3.2
Land used for Towns, Communities And Infrastructure	Towns, Communities, Tourism, Energy Potential	Pest Plant and Animals, Unresolved Native Claims, Ad Hoc Development, Lack of Coordinated Land Use Planning	1.1.5, 2.1

### WATER – Values and Threats

Assets to protect	Associated Values	Threatening Impacts	Addressed
Waterways	Free of Chemicals, Drinking Water, Cooking and Food Preparation, High Rainfall – Seasonal Dynamics, Industrial Use, Pastoral Use, Water Re-Use, Aquaculture, Clean Water Flows, Water Availability Fitzroy River, Ord River, Riparian Areas, Wild Rivers, Environmental Flows, Species Abundance Swimming, Fishing, Boating, Water Falls, Tourism, Water Holes, Meeting Place, Calming,	Dams, Erosion, Irrigation, Pest Plants and Animals, Unmanaged Tourism Inappropriate Development, Clearing of Native Vegetation, Pastoralism/Cattle	1.2.1, 2.2
Wetlands	Bird and Migratory Patterns Fish Stocks, Availability of Plants and Animals	Grazing, Changed Fire Regimes, Siltation, Pest Plants and Animals, Pollution, Unmanaged Tourism	1.2.2
Groundwater	Drinking Water, Irrigation	Contamination/ Pollution, Inappropriate Land Uses in Water Source Protection Areas, Excessive Pumping of Wells, Salinity, Over Allocation, Mining, Perth Water Supply	1.2.3, 2.2

### **BIODIVERSITY – Values and Threats**

Assets to protect	Associated Values	Threatening Impacts	Addressed
Species	Threatened Species, Diversity of Species, Endemic species, Key Habitats, Rare Species, Richness, Health of Species, Tourism, Fishing, River systems,	Growing Population, Development Climate Change, Native Vegetation Clearing, Inadequate Knowledge, Fire, Pest Plants and Animals, Limited Knowledge	1.3.1, 2.3
Living Assemblages	Access to Icons, Eco tourism, Employment, Habitats and Species, Bright Colours, Natural Wonders of the Kimberley, Open and Relatively Unmodified, Nature-based Tourism, Health of Species, Native Flora and Fauna, Savannah, Floodplains, Riparian areas	Tourism, Pollution, Inadequate Knowledge, Fire, Pest Plants and Animals, Altered Hydrology, Unsustainable Water Extraction	1.3.2, 1.1.4, 2.3
Air	Clean Air, Health	Climate Change, Pollution, Fire, Capitalisation	1.3.3

### **COASTAL AND MARINE – Values and Threats**

Assets to protect	Associated Values	Threatening Impacts	Addressed
Marine Water Quality	Fishing, Boating Species Richness, Estuaries, Mangrove Forests	Human Activity, Pollution, Nutrient Enrichment	3.1
Marine Habitat	Eighty Mile Beach, Roebuck Bay, Lower Ord Floodplain	Lack of Priority Management Actions and Resources	3.2
Marine Biodiversity	Buccaneer Archipelago, Off-Shore Islands, Mangrove Habitats, Relatively Unspoilt, Species Richness, Estuaries, Mangrove Forests, Tides,	Lack of Resources, Tourism	3.3
Seascapes/coastal	Bird Watching, Shell Collecting, Oyster Eating, Fishing, Boating Nature Based, Employment, Isolation, Frontier (Perception)	Lack of Knowledge Lack of Training	3.4
Fish resources	Pearling, Fishing, Diving, Recreation	Over exploitation, Defining Sustainability Targets	3.5

### **COMMUNITY – Values and Threats**

Assets to protect	Associated Values	Threatening Impacts	Addressed
Capacity	Education TAFE, Schools, Employment, Transfer of Knowledge from Old People to Young People (Cultural Exchange), Employment	Increased Population, Transient Nature of Population, Lack of Ownership	4.1
Community	Interaction, Language, The People, Hunting Sites, Diversity of People, Value of Knowledge, Bush Tucker, Natural Medicine, Access to Riverbanks, Story Telling, History Recreation, Isolation, Remote Living, Rugged, Inaccessibility, Fishing, Community Spirit, Sense of Place, Bird Watching, Space, Clean Air and Water, Small Population, Outdoor Living,	Access, Lack of Knowledge, Lack of Training, Lack of Coordination	4.2

Table 3 – Theme – Values and assets

# THE KIMBERLEY NATURAL RESOURCE MANAGEMENT PLAN

### VISION

Working together to care for, protect and sustain the Kimberley's rich cultural heritage and biodiversity, ancient landscapes and valuable natural resources for future generations

### **Principles**

The plan is based on the following guiding principles:

- i. The importance of our natural resources
- ii. The need for ecologically sustainability of our natural resources
- iii. The recognition of the extent of degradation of natural resources in the Kimberley
- iv. The need to develop and sustain partnerships to achieve outcomes
- v. The importance of building capacity and community action
- vi. The importance of adaptive management

### Objectives

- 1) Represent the interests of the community in natural resource management
- 2) Create effective partnerships
- 3) Provide leadership in natural resource management
- 4) Improve wetland health
- 5) Improve the control of salinity
- 6) Protect Threatened Ecological Communities
- 7) Reduce soil loss
- 8) Maintain and improve riverine environments
- 9) Protect native and endemic species in the Kimberley
- 10) Increase the skills and knowledge in the region
- 11) Support the growth of sustainable regional industries
- 12) Reduce the impacts of pest plants and animals
- 13) Effectively monitor the health of natural resources in the Kimberley
- 14) Increase the involvement of Indigenous, urban and rural communities in the management of natural resources
- 15) Maintain and improve the quality of surface and groundwater in the Kimberley
- 16) Preserve marine ecosystems integrity through sustainable use



Figure 13 – Architecture of the Kimberley

### DRAFT PROJECT IDENTIFICATION

The symbols provide a visual link to projects addressing specific issues and areas.

Symbol	Explanation	Symbol	Explanation
	Pest Plants and Animal	Ch.	Representative areas
1	Kimberley produce	※	Energy
<b>E</b>	Fire management		Documents
Contraction of the second seco	Salinity management		Irrigation
$\mathbf{x}$	Fishing		Ranger Programs
™ 🏵 T	Mining		Tourism
%0	Planning/partnerships	F.	Water
æ	Chemicals/Nutrients		Rangelands
į	Information/Knowledge		Target to be established
Kellen Kellen	Climate Change		Waste Management

Table 4 – Symbol representing project areas

# HOW TO READ THE PLAN – REGIONS OF THE KIMBERLEY

From discussions at the workshops, it has become evident that there are very distinct areas, with different management needs in the Kimberley. For this reason, the Plan has been broken up into specific areas of the Kimberley, as outlined below. Each area looks at resource condition and management actions addressing the broad asset classes of Land, Water, Biodiversity, Coastal and Marine and Community.

### 1. Rivers and Rangelands

- # There is the **Ord River Catchment**, with two dams and holds value to people in East Kimberley.
- # The **Fitzroy River Catchment** is still in a relatively natural state, and this is something that many people want to protect.
- # The Northern and Eastern Kimberley Rivers area is a very distinct area with many of the States 'Wild Rivers' located here.

Assets addressed:

- <sup>3</sup> Land
- <sup>з ·</sup> Water
- <sup>3</sup> Biodiversity

### 2. Desert Country

∉# The Desert Country/Paruku is an area, with a small population base, covering the southern part of the Kimberley region.

Assets addressed:

- <sup>3</sup> Land
- <sup>3</sup> · Water
- <sup>3</sup> Biodiversity



Figure 14 – Mountains along the Gibb River Road

### 3. Coastal and Marine

# Saltwater Country includes the coastal and marine areas of the Kimberley.

Assets addressed:

<sup>3</sup> Coastal and Marine

### 4. Community and Capacity

# The understanding and involvement in natural resource management, **Community, Capacity and Co-ordination**, is important to people in the Kimberley. How do we continue to address and understand NRM in the Kimberley?

Assets addressed:

- <sup>3</sup> Community
- <sup>3</sup> Capacity

There will be overlaps between each of the areas, and many actions that look at the management of natural resources across the entire Kimberley are **Regional** actions.

# SUMMARY OF RESOURCE CONDITION TARGETS

ŝ
Ö
č
a
<u> </u>
Ð
σ
C
a
2
σ
2
g
Ē
Ð
Ξ.
-
r
-

	Sub-Asset	Resource Condition Targets
1.1 Land	1.1.1 Land with a	RCT1: Western Australian Rangelands Monitoring Systems (WARMS) sites show a stable condition and upward trend, with the
	<b>Productive Focus</b>	number of sites in poor condition being < 10% by 2020
		RCT2: Average of ground cover on land in the Kimberley is greater than 40% by 2014
		RCT3: Reduction in area of Mesquite by 3,000Ha and density of Prickly Acacia from medium to isolated plants by 2015
		RCT4: Donkeys eradicated from the Kimberley by 2014
	1.1.2 Irrigated Land	RCT5: No new occurrences of salinity in the ORIA by 2014
		RCT6: A reduction in the area of salinity affected land in the ORIA by 2014
		RCT7: Maintain and improve the condition of soil in the Ord Catchment, with monitoring guidelines to be developed by 2008
		RCT8: Groundwater levels in the ORIA are to be maintained at/or below 2 metres by 2015
	1.1.3 Indigenous	RCT9: Traditional cultural practices continue on Country to improve and enhance social wellbeing by 2007
	Land with Social Focus	
	1.1.4 Land with	RCT10: The comprehensiveness, adequateness and representativeness (CAR) of the protected area systems (including formal
	<b>Conservation Focus</b>	reserves, off-reserves and Indigenous Protected Areas) is improved by a minimum of 50% by 2015, based on 2005 baseline data.
		<b>RCT11:</b> Maintain and improve the condition of high priority native vegetation (including reserve and off-reserve) by 2020, based on 20
	1.1.5 Land used for	RCT12: Land use for urban expansion and infrastructure is developed/consistent with its sustainable land use capacity by 2020 as
	Towns, Communities	measured by appropriate benchmarks developed in 2006
	and Infrastructure	RCT13: All land developed for urban expansion and new and improved infrastructure is consistent with sustainable land use
		capability by 2010.
1.2 Water	1.2.1 Waterways	RCT14: Water Quality levels meet guidelines set for Ord/Keep and Fitzroy Catchments by 2010
		RCT15: The quality and extent of riparian ecosystems is maintained and improved by 2014 on reference reaches contexted by
		remote sensing
		<b>CUTO</b> : Maintain, and improve where appropriate, the diversity of aquatic species as measured against periorimarks established by 2010.
		RCT17: Maintain storage volumes and reduce siltation levels contributed by the catchment by 20% into Lake Argyle by 2024
		RCT18: Natural river flows are maintained or in close to natural state and water allocation does not diminish environmental flows by
		2020
	<b>1.2.2 Wetlands</b>	RCT19: Maintain or improve the condition of 21 nationally important wetlands and 7 sub-regionally important wetlands by 2025, with
		benchmark established by 2006
		RCT20: Maintain or improve important wetlands, as identified by the community and tropical rivers/CALM/WWF wetland projects, with
		benchmarks established by 2006
	1.2.3 Groundwater	RCT21: Groundwater levels at agreed reference bores meet levels set for the Kimberley by 2020 with benchmarks set by 2006
		RCT22: Groundwater quality at agreed reference bores meet levels set for the Kimberley by 2020 with benchmarks set by 2006 PCT23: Maintain or improve groundwater diversity at priority sites by 2015, with benchmarks established by 2006

1.3 Bush	1.3.1 Species	RCT24: Reduce the rate of loss of habitat for native species measured by existing surveys by 2010, with benchmarks established
Biodiversity		by 2006 RCT25: Threatened Ecological Communities are showing positive trends in condition by 2010
	1.3.2 Living Assemblages	RCT26: Maintain or improve diversity and condition of native species and ecological communities as measured by existing surveys by 2020, with a need for more comprehensive information developed by 2006 RCT27: Distribution and abundance of threatened species are maintained or improved by 2025
	1.3.3 Air	RCT28: Air quality is within International Standards for human use across the Kimberley by 2020
2. Desert Country	untry	
2.1 Land		RCT29: Establish baseline information for condition of country by 2006
2.2 Water		RCT30: Understand flow quantities, and level and pattern of flow needed for ecosystem health in ephemeral creeks, springs, seasonal lakes and rock holes by 2020 RCT31: Maintain waterbird species diversity and numbers at desert wetlands by 2010, as recorded by current survevs
2.3 Biodiversity	ty	RCT32: Maintain or enhance diversity and condition of native species and Threatened Ecological Communities by 20% by 2020, with benchmarks established by 2006
3. Coast and Marine	Marine	
3.1 Marine Water Quality	ter Quality	RCT33: Nearshore marine water quality in prioritised areas is maintained, benchmarked against marine water quality guidelines developed specific to the Kimberley Coast by 2010
<b>3.2 Marine Habitat</b>	bitat	RCT34: No decline, and where possible an improvement of 80 Mile Beach habitats, beyond natural fluctuations by 2020
3.3 Marine Biodiversity	diversity	RCT35: Maintain and improve condition of marine fauna in the region, as measured at representative/priority/strategic sites, by 2020
3.4 Seascapes/Coastal	s/Coastal	RCT36: Maintenance and improve the health of priority estuarine and coastal habitats by 2020
<b>3.5 Fish Resources</b>	urces	RCT37: No decrease in the stock status of targeted fishing species by 2020

4.1 Capacity	RCT38: Increased knowledge and understanding of Natural Resource Management by 2020 from a benchmark established in 2006
	RCT39: Empower the community in the management and understanding of the diverse values of the natural environment by 2020
4.2 Community	RCT40: A vibrant and healthy community working together by 2010
Table 5 _ Summary of Resource Condition Taracte	urce Condition Taraets

Table 5 – Summary of Resource Condition Targets

# **1. RIVER AND RANGELANDS COUNTRY**

The River and Rangelands area identified in this plan encompasses the broad areas of the Ord River Catchment, Fitzroy River Catchment and the Northern and Eastern Kimberley River Catchments. Each catchment is valued for the economic, environmental, social and cultural significance to the people who live there.

Each Management Action Target identifies a catchment or region of focus. This first section provides a brief overview of each catchment and region and the current understanding of the condition of resources.

Waterway condition in the rangelands is not well understood, especially in the Kimberley. Some condition assessment has been completed. 'Pristine and near pristine' catchments have been identified throughout Australia, with 33 of these catchments in the Kimberley. The waterways within these catchments are referred to as 'Wild Rivers'.

Pasture condition assessments are done by the Department of Agriculture. However, health and condition assessment of riparian and aquatic parts of waterways is not included in these current assessments carried out in the rangelands. There is minimal data on the impacts of rangelands management on water quality and quantity. This is one issue that the plan tries to address, a more integrated approach to natural resource management.

Environmental Management Systems (EMS) or whole farm plans are part of an overall approach to align good farm management with better management of our soil, water and biodiversity at the individual and community level.




Figure 15 – Rangeland landscape

# DRAFT ORD RIVER CATCHMENT

The Ord Catchment has been identified as a priority catchment under the National Action Plan for Salinity and Water Quality (NAP). The Ord is the second largest river in WA and one of the most well known.

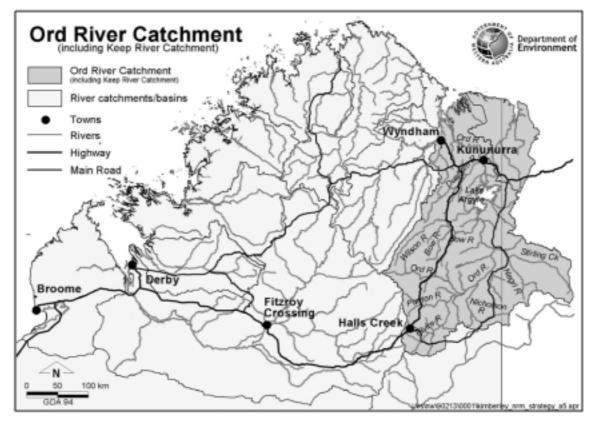


Figure 17 – Ord River and Keep River Catchment

The construction of two dams on the Ord River in 1963 and 1972 created Lake Kununurra and Lake Argyle, and supports the Ord River Irrigation Area (ORIA), as well as hydro-electricity generation. The Arthur Creek Pilot Dam in the Dunham/Ord River catchment is also a supply source for irrigation and aquaculture. The Moochoolabra Dam in the East Kimberley was constructed in 1971 to provide a reliable, good quality water supply to the town of Wyndham.

Damming of the Ord River has restricted certain species from following their usual migration path, such as the barramundi and freshwater crayfish (Cherabun) (OBP 2002). This can result in genetic isolation, restricted access to breeding waters and in extreme droughts, the localised loss of species in a reach upstream from a migratory barrier (Storey et al 2001). The damming of the Ord River also is thought to have resulted in a loss of habitat and reduction in some fish and other species (WRM 2003, unpub.).

The loss in seasonality for the lower Ord River has caused a considerable change in riverine flora. Regulated river systems are shown to be more prone to weed invasions than unregulated sites elsewhere in the Kimberley (WRC 2003). The reduced frequency and magnitude of flooding has also limited the potential for riparian tree seed dispersal into the riparian zone and surrounding floodplain (Doupé & Pettit 2002). An associated change in composition and distribution of aquatic fauna would be expected. Ecosystem processes such as flooding, maintenance of floodplain habitat, vegetation dynamics, composition and distribution of aquatic fauna and control of weed infestations are all impacted upon by regulation.

Changed flow dynamics has resulted in significant changes in geomorphology for the Ord river (Doupé & Pettit 2002, Trayler et al 2002, Wolanski et al 2001, WRC 1998, WRC 1997). An altered hydrological regime in the Ord River has resulted in a significant reduction of floodplain inundation frequency and extent (WRC 2003) impacting on the health of the ecosystem through the inability to

disperse seeds and juvenile aquatic fauna as widely. Sediment build up and associated vegetation colonisation has resulted from cessation of regular flood events (WRC 1997) resulting in a decrease in channel capacity, in stream habitat area and diversity (Trayler et al 2002).

The average annual sediment load downstream of the Diversion Dam has changed from 24Mt predams to 0.6Mt post-dams. Of the 0.6Mt, approximately 0.015Mt comes from Lake Argyle, the rest from the Dunham River (Rodgers et al 2000). Since the completion of the dams, sediment in Lake Argyle has been deposited at a rate of 24 million m<sup>3</sup>/yr. This sediment deposition effectively reduces the useable storage by 600 million m<sup>3</sup>, a little over 10% of the original volume of the dam (Doupé and Pettit 2002; WRC 1998; WRC 1997).

### Ord River Catchment - Water Quality Monitoring Information

Nutrient concentrations in the lower Ord River, which is the area below the Diversion Dam, have been relatively constant over the past 6 years, since water sampling commenced (Department of Environment, 2004). Nutrient concentrations, namely nitrogen and phosphorous, generally increase between the upstream (un-affected by irrigation) to the downstream sites (irrigation affected). Downstream sites area affected by nutrient inputs from irrigation drainage outfall, the Dunham River and a variety of small creeks.

The Australian and New Zealand guidelines for fresh and marine water quality (ANZECC 2002) provide trigger values for nutrients in tropical Australian high land and low land river systems. This area includes northern Queensland, Northern Territory and north-west Western Australia. The ANZECC guidelines acknowledge that if locally relevant guidelines have been developed, they should be used in preference to the ANZECC guidelines.

A comparison of ANZECC guidelines and the average values of nitrogen and phosphorous from the upstream sites of the Ord River, unaffected by irrigation (Figure 17) shows that the nutrient concentrations are generally above the ANZECC guidelines. This identifies a need to develop locally relevant water quality targets.

Several different Projects have been undertaken in recent years to collect and monitor data from the Ord River and Irrigation Area.

The Ord Bonaparte Program (OBP) undertook 2 main water quality, monitoring projects in the Ord River:

### The Lower Ord and Estuary Project

∉#This project was designed to improve the understanding of the status and function of the Lower Ord River and estuary and its response to changers in flows and loads of sediments and nutrients from the The data catchment. collected under this project will also enable comparative projects to be undertaken in the future to understand how the river has changed over time.

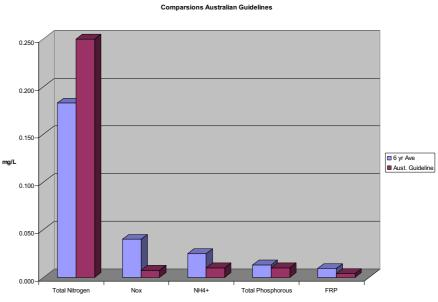


Figure 18 – Average concentrations of Nutrients from Ord river sampling compared to ANZECC Guideline trigger levels

- ∉# Data was collected on a monthly basis over a 2 and a half year period. Two intensive field surveys were conducted within this period to capture both wet and dry season flows. The project continues on a scaled down basis, involving the collection of data approximately every 3 months.
- # Monitoring stations for the project are generally evenly spaced from the Mambi Island to the mouth of the Lower Ord River. These locations do not overlap with other existing monitoring sites for projects undertaken by Water and Rivers Commission/ Department of Environment.
- # The types of parameters being monitored in this project include: water quality, nutrients, salinity, total suspended solids (sediment), water depth and physical parameters such as pH, dissolved oxygen, temperature, conductivity, chlorophyll a (algae), organic carbon etc.
- # Data collected was analysed and any trends described mathematically. Predictive models were developed from the trends. The final report including the collated data and modelling is titled "The response of the Lower Ord River and Estuary to Management of Catchment Flows and Sediment Nutrient Loads."

### Irrigation Area Ground water Project

- # This project aims to obtain a better understanding of the interactions between ground water and surface water within the irrigation area. The information will be used to develop management strategies to combat rising groundwater and salinity issues.
- # This project has been lead by a CSIRO research team, funded originally by the Ord Bonaparte Program (OBP). Since the OBP ceased in December 2003, the project has carried on with funding from the National Action Plan for Salinity and Water Quality (NAP).
- # Groundwater bores and surface water monitoring stations are located across the Irrigation Area.
- # Baseline data is collected for the following parameters: drainage flows, salinity, surface water, ground water depth etc.
- # The project aims to use the data collected to develop models and management scenarios for future issues.
- # Department of Environment officers advise that the main change which has occurred since the establishment of the Irrigation Area would be the rise in ground water.

### **Other Monitoring Programs**

The former Water and Rivers Commission, now Department of Environment currently undertakes several water quality monitoring projects in the Ord River:

### Lower Ord Water Quality Program

- # This program is undertaken in partnership with the Ord Irrigation Cooperative (OIC) and commenced in 1998.
- # Data is collected on a monthly basis from about 11 sites, 5 of which are on the river and 6 of which are located in drainage areas.
- ∉# The types of parameters being monitored in this project include nutrients, salinity, total suspended solids (sediment), water depth and physical parameters such as pH, dissolved oxygen, temperature, conductivity, etc. Approximately 30 different types of pesticides are also monitored.
- ## The program commenced in response to the 1997 fish kill in the Ord River. This was a significant fish kill event. It would appear that farming practices have changed since then as a reaction to reduce the risk of another fish kill event occurring. This has led to an improvement in the quality of the water over the past 7 years and is confirmed by monitoring results.

### **Flood Events Monitoring**

- # This program was funded by Land and Water Australia as part of the National Program of Irrigation Research and Development and is no longer operational.
- # Three stations were set up to collect data regarding the composition of the river during flood event and the ecological risks associated with irrigation return.
- # Two flood events were monitored, however logistical issues prevented the program continuing.
- # A report written about the monitoring program is titled "Assessment of the Ecological Risk Associated with Irrigation in the Ord River Catchment".

### **Environmental Flows Initiative**

- # A Commonwealth funded initiative to determine the minimum level of water flow in various rivers to maintain healthy ecosystems.
- # The proposed Stage 2 of the Ord River Irrigation Area was the main driver for this project on the Ord River. The proposed extension of the Irrigation Area would significantly affect the continued supply of water during a period of drought.
- # The initiative involved shutting of the Diversion Dam gates to cease water flow into the Lower Ord. Both fish and water quality was monitored to determine the results of reduced and ceased water flow.

### Ord Land and Water Management Plan 2000

The Ord Land and Water Management Plan (OLWMP) 2000 plays a strong role is developing and implementing 'best practices'. One of the key actions in this plan is to continue to implement the OLWMP. The OLWMP is the outcome of a four year community process that developed a series of goals to address a wide range of environmental issues. The goals addressed –

# The sustainability of the irrigation area through a 'Land' component.

- # Healthy river systems through a 'Water' component.
- # Sustainable native ecosystems through a 'Conservation' component
- # An environmentally responsible community through a 'Town' component.

The development of the plan was conducted in a number of stages from an initial information and communication phase.

identification of management issues and setting of goals, through to the implementation of recommendations. The Ord Land and Water Board, of local people, was established to over see the implementation of the Plan.

With the release of the OLWMP came а commitment from industry and the community to protect, maintain and manage the Ord Catchment environment. Goals from the Plan that specifically address this intent are:



Figure 19 – The mighty Ord River

- # To improve irrigation management to achieve 65% average annual water use efficiency on all irrigation farms within five years.
- # To improve irrigation infrastructure and management to achieve a water delivery efficiency of 75% within five years.
- # To reduce the load of chemical contamination in tailwater by 40% within five years.
- # To reduce the load of nutrient contamination in tailwater by 40% within five years.
- $\notin$  To reduce sediment loads in tailwater by 40% within five years.
- # Reduce ground water levels to below two metres from the surface across the whole irrigation area within five years while preventing any new areas from rising above that level.
- # Hold the quality of ground water at or above the high quality present in 2000.
- # To prevent further damage and modification to the natural riparian vegetation.
- # To develop a plan to allocate water from the Ord River to competing uses including the environment. To develop the plan with full community involvement within 5 years.
- # Reduce the off farm exports of chemicals nutrients and soil into the Dunham River during the dry season by 50% within 5 years
- # Within ten years develop a full catchment plan for the Dunham River that involves all the stakeholders.

Commitment to achieving these goals is demonstrated by outcomes already achieved by the implementation of the OLWMP 2000.

## Pressures

Current environmental problem within the ORIA in addition to those relating to changed hydrology from the dams, include rising groundwater, salinity, decreased water quality (nutrients, chemicals and sediments returned to the Ord river via the drains) and air quality (sugarcane fires and chemical spraying) (WRM 2003, unpub). The Ord River Dam (ORD), Kununurra Diversion Dam (KDD) and construction of the M1 channel have resulted overall in rising groundwater levels and changed flow (Salma et al 2002). Some salinity has already begun in the Packsaddle area and other areas are also expected to experience this (Salma et al 2002).

The sensitivity of fish populations to irrigation practices in the Ord is highlighted fish deaths having occurred periodically in the Ord river near irrigation drains and strongly implicated pesticides as the cause (mainly DDT in the 1960s and 1970s and Endosulfan in 1997) (OBP 2001, Doupé et al 1998). Studies on the Ord river have also shown that irrigation increases the loads of phosphorus and total oxidized nitrogen going into the Ord river, and increased concentrations of nutrients (Lund & McCrea 2001, Doupé et al 1998).

Competition for the rights to use waters of the Ord River continues to increase. The area of land used for irrigation has increased.

## Gaps

The impact of the Ord River dams on the ecology of the lower Ord wetlands has never been comprehensively evaluated (Watkins et al 1997) and there is presently no comprehensive monitoring regime to identify the range and rate of community changes in these areas. The lack of baseline data and the relatively short timeframe of regulation means that an accurate assessment of the magnitude of threats to the ecosystem is difficult.

## FITZROY RIVER CATCHMENT

The Fitzroy River was discovered in 1837 by George Grey in the H.M.S. Beagle and named after a former Commander of the ship, Captain Robert Fitzroy R.N. The Fitzroy River basin is a vast normally semi-arid country but during the summer monsoon from February to April the river can rise to dramatic heights as the large catchment with a very high run-off is deluged by more than 80% of its annual quota of rain.

The largest river in terms of flow in the Kimberley, and in WA, is the Fitzroy - which has floodplains several kilometres wide. It flows through rugged hills and plains for a distance of 750 kilometres before discharging into King Sound, south of Derby. The Margaret, Leopold, Mary, Hann, Adcock and O'Donnell Rivers, and Christmas and Geegully Creeks, all flow into the Fitzroy River.

The 17 Mile Dam and the Fitzroy barrage constructed at Camballin in the Fitzroy catchment in the early 1970's provide water for irrigation. Larger water impoundment and irrigation enterprises have been proposed along the Fitzroy to create a larger irrigation development. With dams, comes restricted access for fish passage. Investigation into the increasing fish access through fish ladders is currently being looked at.

There is a lack of traditional and scientific research on the wide range of social, cultural, ecological and economic values of the Fitzroy River.

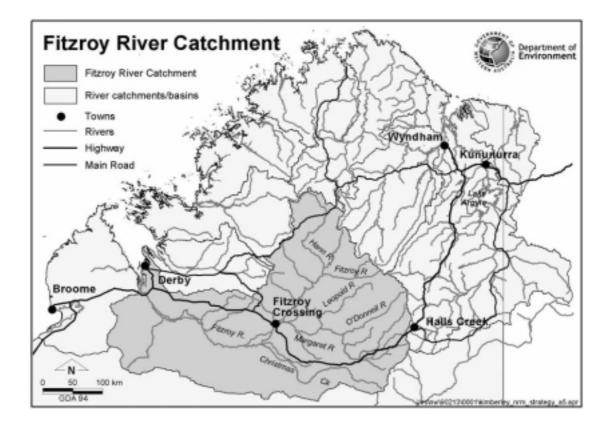


Figure 20 – Fitzroy River Catchment

## NORTHERN AND EASTERN RIVER CATCHMENTS

The major rivers of the north Kimberley include the Prince Regent, Mitchell, King Edward, Drysdale, King George and Berkeley Rivers. In the past, different groups of indigenous people depended on these rivers for their livelihoods, and until recently their remoteness and rugged catchments have protected them.

The Durack. Salmond. Chamberlain, Pentecost, Forrest, and King are part of the East Kimberley Rivers.

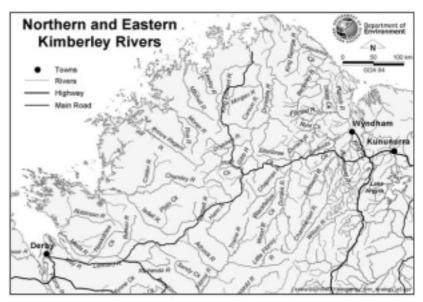
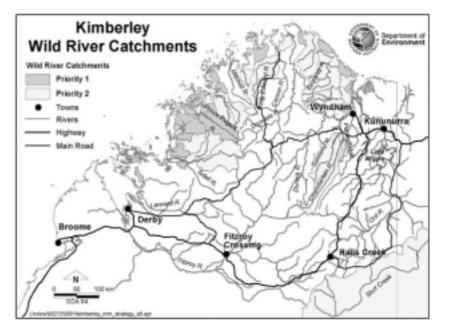


Figure 21 – Northern and Eastern River Catchments

## **Kimberley 'Wild Rivers'**

Scientific data on the 'condition' or 'robustness' of Kimberley rivers has not been comprehensively researched or documented. In 1999 the Australian Heritage Commission program of identifying 'Wild River' catchments listed 33 Wild Rivers in the Kimberley. 17 of these are Priority 1 (out of the 26 in WA). The high number of Wild River catchments indicates that much of the Kimberley is in а 'pristine to near pristine' condition. Limited accessibility to these Wild River catchments has ensured that they remain unmodified. however largelv detailed information on the catchment characteristics and Figure 22 – Kimberley 'Wild River' Catchments condition of these sites has not been undertaken.



## 1.1 LAND

## **Aspirational Target**

The management of the region's land resources is ecologically, socially and economically integrated, sustainable and able to support a diverse range of uses by 2050.

With the diversity of the Kimberley, there is a diverse range of land uses. The Kimberley region is highly dependent on the natural resource base. In 1995, the natural resource-based industries accounted for 43% of total production value generated in the Kimberley (OBP, 2003).

The productive value of the land includes:

- ∉# mining,
- ∉# cattle production
- ∉# horticulture
- ∉# tourism.

Major impacts of the land include pest plants and animals. The climate in the region provides ideal conditions for the spread of weeds, impacting on pastoral land and access to waterways. The National Prickle Bush Management Group and the East Kimberley Weed Working Group are management groups working towards the control and eradication of weeds and feral animals.

Fire use as a means of managing the landscape has a long history in the Kimberley. The Ord Land and Water Plan 2000, highlights that there is a need to 'maintain a frequency of fire that is conducive to natural population regeneration and enable native species to out compete



Figure 23 – Working together to protect Country

weeds'. The main concern at the present is that there are too many hot and too many large late season fires, which appear to adversely impact on the land and biodiversity. The Kimberley Regional Fire Management Project is an extension of the NHT funded project. The project has been running for three years and the main outcomes are:

- # Database which includes fire scar mapping, Biodiversity mapping, satellite mapping,
- # Indigenous fire management, working with children and elders and training of rangers
- ∉# Training of a fire control team

A new and real threat to the Kimberley is the Cane Toad. This resilient specie has been working across the top of Australia for the past few years and it is anticipated to arrive in the East Kimberley in 2006. The cane toad was introduced into the sugar cane region of Queensland in 1935 to reduce a specific pest there.

## **1.1.1 LAND WITH PRODUCTIVE FOCUS**

Approximately 224,000 km2 of the total 320,000km2 is covered by 93 pastoral leases, 32 of which are recognised as being Aboriginal managed.

Figure 23 provides a visual documentation of changes in rangelands condition over a period of 20 years (DAWA, 2004).

A tool that can be used for land management are Property Management Plans. Property Management Plans (PMP) can take the form of Environmental Management Systems (EMS), Whole Farm Plans, and Property Resource Management Plans to name a few. Plans include nutrient management, fire management, weed management, mapping and soil health and condition etc. These tools will support appropriate pastoral diversification through practical alignment of instruments to integrate and manage impacts on land, water and vegetation in a sustainable land context.

## What we know

The condition of the land is variable. Quantitative information on the change in land can be found in the Western Australian Regional Monitoring System (WARMS). Currently there are 379 sites throughout the Kimberley and there has been monitoring of the sites every 3 years. Photos are taken, and there are permanent transects on which assessments of perennial species frequency and woody crown cover as well as Landscape Function Analysis measurements. Measures of resource condition other than WARMS include:

FITZBOY RIVER CATCHNEST	EITE 335 & (Second view)
LUBBOCK LAND SYSTEM	LOUISA DOWNS STRTION
27th Sept	omber 1972





Figure 24 – Photo records of changes in landscape Source: DAWA, 2002

- West Kimberley land degradation, Allan Payne 1972. Data was collected by querying the 250k landsystem sheets which had the traverse points overlaid
- 2) Station Resource Assessment Reports circa 1988 to 1996. Station data for the Fitzroy Valley assessed by Andrew McClaughlan, 1998
- 3) Pastoral Lease Reporting and Range Condition Reports, 1999 to current.
- 4) GIS based interpretation of satellite imagery eg. Veg Machine

Gaps in the data include:

- # Not all data fields have been collected over time,
- # WARMS only identifies trend and is only collected on pastoral productive land systems

The WARMS survey classifies land condition as Good, Fair or Poor. These classifications can be used for the development of Resource Condition Targets for productive land. A long-term goal of the plan will be to have all country in the Good to Fair range.

Land mangers work together in partnership through Land Conservation Districts Committees (LCDCs) LCDCs also make recommendations to the Commissioner of Soils for the management and improvement of catchment areas.

The management of Pest Plants and Animals has been a high priority for a long time in the Kimberley.

There are currently two main groups in the Kimberley, working on the management of weeds through Best Management Practice and education and awareness. There is the National Prickle Bush Management Group and the East Kimberley Weed Working Group.

Also, pastoralists pay the Agricultural Protection Board a levy for Declared Plant and Animal Control (DPACF) on stations. This program has been successful and will continue to operate.

Weed infestations are measured by density and area. National density standards have been agreed upon for Mesquite, Parkinsonia and Prickly acacia to aid land managers in deciding best management practices for control. The National Prickle Bush Management Group have developed BMP manuals with NHT funding, to enable land managers to identify best control method in relation to density of weed infestations.

## Feral Animal Management

Donkey Management Program (DPAF) uses radio collars to track donkeys throughout the Kimberley. The tracking program has been moving from South to North and the last region, North Kimberley is currently being targeted. This has been a successful project and remains a priority.

## Gaps

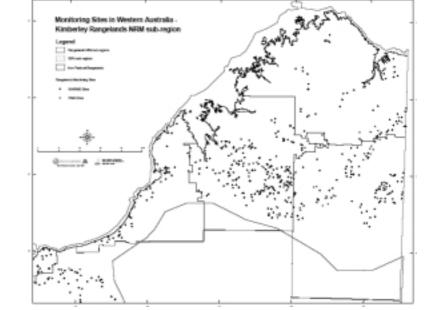
There is limited information on the condition of country. An increase in the use of land management tools by land holders would be valuable for the sustainability of land management and an increase in the understanding of changing land conditions.

Also, very little is known about the impact of climate change on the condition of land and could be a real threat in the future.

## What we want



- # We want to protect country, and deal with land management on a regional basis, made up of smaller areas (like the West Kimberley, East Kimberley and North Kimberley)
- # We want to avoid environmental problems before they are created rather than fix up damage after it has happened.



$\vdash$
ц
₹
цĽ
С

## Table 6 - 1.1.1 LAND WITH PRODUCTIVE FOCUS

## **Resource Condition Targets**

RCT1: WARMS sites show a stable range condition and an upward trend, with the number of sites in poor condition being < 10% by 2020

RCT2: Average of ground cover on land in the Kimberley is greater than 40% by 2014

RCT3: Reduction in area of Mesquite by 3,000Ha and density of Prickly Acacia from medium to isolated plants by 2015

RCT4: Donkeys eradicated from the Kimberley by 2014

Recon	Recommended Actions/ Management Targets	Focus	Performance Indicators/Actions	Potential Partner Groups	Links to other targets	Priority
Benchr	Benchmark & Monitoring			-		
T	L1. Greater co-ordination and	Regional	Distribution of Pest Plants and Animals is	DAWA	L3	
Ę	communication of regional monitoring		communicated to the community	KPIA		
	program for pest plants, diseases and					
	L2. Review WARMS and the Pastoral	Regional	Review use of data already collected	DAWA	RCT1	
	Lease Inspection Program and develop	þ				
	and expand if necessary by 2008		Condition of the soil and plant health is			
			monitored and reported to land managers			
	<b>L3.</b> Review the effectiveness of	Regional	Identification of appropriate remote sensing	DAWA	RCT1	
	new/current remote sensing technology		technology for assessing rangeland condition			
	for assessing rangeland condition by 2007					
1	L4. Weeds of National Significance	Regional	Weed mapping concentrated on Weeds of	DAWA	L1, B14	
Ę	(WONS) infestations in the Kimberley	I	National Significance (WONS)			
;	surveyed, mapped and eradicated					
	programs in place by 2010		Development of a Regional Weed			
			Management Plan			

DRAFT	L5. Identify, prioritise and undertake rehabilitation of high priority erosion areas throughout the Kimberley by 2008	Regional	Management of cattle on high erosion areas Exclusion of stock at certain times	DAWA, Land Managers	RCT2	
On-Gro	On-Ground Actions					
	L6. 40% of land managers using satellite data to monitor ground cover by 2010	Regional	Guidelines for measuring and monitoring soil health are developed	landholders, DAWA,	RCT2	
e No	L7. 80% of land mangers are implementing approved fire management	Regional	Single fire authority proposal investigated	FESA, CALM,	B14, L10	
	plans by 2009		Fire management included in property plans	Landholders, Shires		
	L8. Adoption of Property Management Plans, which include Best Management Practice Guidelines, by 50% of land managers by 2012	Regional	No. of Property Management Plans developed	DAWA, KPIA	L31	
Ł	L9. Continue Donkey Eradication Program throughout the Kimberley – on-going	Regional	Review donkey eradication program in 2008	DAWA	RCT4	
:			Donkeys eradicated form the Kimberley			
Instituti	Institutional Framework, Planning and Policy					
₩ K	L10. Develop best practice fire regimes for all land uses informed by traditional	Regional	Guidelines developed and distributed	CALM, DAWA, Land	L4, B14	
	knowledge by 2007		Endorsement process established	managers, CRC, FESA, Shires		
₹ <b>€</b>	L11 Well managed development proposals supported by realistic rehabilitation guidelines and partnerships – on-going	Regional	Mining and exploration continue to improve compliance with current management protocols	Mining Industry,		
$\textcircled{\textbf{O}}$	L12. Road authorities to adopt rehabilitation of borrow pits and work/site camps as standard in operation by 2010	Regional	Rehabilitation of land	Shires, Main Roads		
	L13. Have in place Best Management Practice Modules, using sustainability indicators which will lead to a subsequent industry certification or accreditation for Pastoral Land by 2010	Ord and Regional	BMP Modules include: Fire Management, Nutrient Management, Sediment Control, Ground Cover, Chemical Management	KPIA, DAWA, KAPA, PGA		

DRAFT Kimberley NRM Plan, December 2004

DRAFT						
Educat	Education and Awareness					
Č.	L14. Improved understanding of the management options for WONS and other high priority weeds in the Kimberley by 2007	Regional	Information sourced, compiled and distributed No. of nublications distributed	DAWA, CALM	B20	
%00		Regional	No. of training programs undertaken which include: Fire management, nutrient management	DAWA	L21	
	L16. Implementation of the Kimberley Sustainable Tourism Project by 2006	Regional	<ul> <li>Tour operators accredited</li> <li>Leave no Trace - Educate visitors on camping etiquette</li> <li>Signage and information campaigns to raise awareness of sustainable tourism</li> <li>Identification and participation with Indicenous</li> </ul>	Tourism Industry, main roads, Shires, LCDCs, DoE, CALM, DEH	CM7	
<b>F</b>	L17. Development of Gibb River Road Management Plan by 2007	Gibb River Road	任 Gibb River Road Management Plan finalised and implemented	LCDCs, Main Roads, Tourism Industry, Traditional Owners, DEH, Shires		
	L18Assessment of potential impacts of climate change on land management in the Kimberley by 2010	Regional	Greater understanding of the impacts of Climate Change Trial Sites established	DAWA, Australian Greenhouse Office, CSIRO, CALM, DoE	W7, W38, B5	
Č.	L19. Best Management Practice Guidelines developed for weed control by 2008	Regional	Education package developed including: workshops, brochures, field days, bio- control, ranger programs	DAWA		
Ċ,	L20. Public Awareness programs developed for the movement of pest plants and animals by 2008	Regional	No introduction of new species No. movement of pest species from down south	DAWA	B11	
Cultura	Cultural Heritage					
	L21. An Indigenous Land Management Traineeships program established by 2006	Regional	Traineeship programs underway Ranger Programs Encourage work opportunities	DAWA, KAPA, ILC, KLC	L15	
DRAFT	DRAFT Kimberlev NRM Plan. December 2004					45

DRAFT Kimberley NRM Plan, December 2004

## 1.1.2 IRRIGATED LAND

The main area of irrigation is in the Ord River Irrigation Area (ORIA) around Kununurra. The irrigated area increased from 1865 hectares in 1978 to 4407 hectares in 1990 to the current potential of the ORIA of approximately 13,000 hectares. Horticulture remains the predominant source of income for farmers in the ORIA.

Average annual growth in production value for 1982-2000 was above 21.4% (DAWA, 2003).

Recognised and potential threats to the region include:

- # Eutrophication increased run-off of nutrients entering waterways can produce algal blooms,
- # Modified flows Impacts on the changed flow regime down stream of the Ord Dam and Diversion Dam,
- ∉ # Pollution little is known of the impacts of fire on water quality,
- ∉# Salinity and rising groundwater tables,
- # Lack of knowledge of current condition and impacts of threats,
- # Invasion of exotic weeds, insects, disease and vertebrate pests.

Potential weed, insect, disease and animal threats include:

*Weeds* - Parthenium (WONS), Mimosa Pigra (this weed has the potential to choke all waterways, Cabomoba caroliniana (currently in the Northern Territory and would choke out all water courses)

*Vertebrates* - Cane Toads (threaten biodiversity and obstruction of irrigation systems), Sparrows (attack grain crops, and out compete native birds)

**Disease** - Citrus canker (effect viability of trees and market accessibility), Citrus greening (bacterial disease that causes trees to die, currently in Indonesia)

*Insects* - Exotic fruit fly (maggots in fruit, impacts on market access), mango pulp weevil (makes fruit unsaleable, impact on international markets)

Salinity is not currently a major threat in the region, but has been identified as a potential threat. There has been an increase in the identification of salinity 'hot spots'. One of the key outcomes of the plan is to identify potential saline areas and develop techniques to manage this. A greater understanding of groundwater is an important tool in managing waterlogging, rising watertable and the impact of salinity.

## Table 7 - 1.1.2 IRRIGATED LAND

## **Resource Condition Targets**

RCT5: No new occurrences of salinity in the ORIA by 2014

RCT6: A reduction in the area of salinity affected land in the ORIA by 2014

RCT7: Maintain and improve the condition of soil in the Ord Catchment, with monitoring guidelines to be developed by 2008

RCT8: Groundwater levels in the ORIA are to be maintained at/or below 2 metres by 2015

Recomr Targets	Recommended Actions/ Management Targets	Focus	Performance Indicators/Actions	Potential Partner Groups	Links to other targets	Priority
Bench	Benchmark & Monitoring					
25	L23. Identify priority areas for protection and remedial action based on salinity risk assessment by 2006	ORIA	Salinity risk areas are identified	OIC, OLW, DAWA	RCT6	
0	L24. Assess whole catchment for salinity risk areas by 2010	Ord	Ord Catchment assessed and mapped for salinity risk	DAWA	RCT6	
æ	L25. BMPs for chemical use adopted by industry and implemented by 100% of users by 2005 (RCT2)	Ord Fitzroy	Appropriate chemical use	Landholders, Industry, KPIA		
<b>₽</b> \$\$	L26. Mapping of soil texture in the ORIA is completed by 2010	ORIA	Soil Pack developed	DAWA		
On-Gr	On-Ground Actions					
F	L27. Priority actions implemented as outlined in the Ord Land and Water Management Plan 2000 by 2007	ORIA	Continued implementation of the Ord Land and Water Plan 2000	OIC, OLW		
Q.	L28. Trail recommendations from salinity strategies/actions across Australia in known saline areas in the ORIA by 2006	ORIA	Facts sheets developed outlining salinity practices	DAWA, OIC	L29	

DRAFT Kimberley NRM Plan, December 2004

ent succe and risk a	al in known y 2009	ORIA	No. of trials for Australia implemented in the ORIA	DAWA	L28
	L30. Develop and implement groundwater management options by 2007	ORIA	No. of groundwater management options implemented	DoE, DAWA, OIC, OLW, CSIRO	W45
	Institutional Framework, Planning and Policy				
	L31. Develop Property Management Planning tools, using sustainability indicators which will lead to a	Ord	Property Management Plans developed	DAWA, KPIA, OLW, Land Managers	L8, L34
ΨΞ	subsequent industry certification or accreditation for Irrigated Land by 2007		Nutrient management plans, bio- security, pesticide management are adopted and present in property management plans	)	
	L32. Develop management actions for saline sites or those at risk by 2008	Ord	Adoption of whole farm plans	DAWA	L29
	L33. Review salinity actions/strategies around Australia to ascertain recommendations/actions for saline sites in the ORIA by 2006	ORIA	Salinity options reviewed	DAWA, OIC	L28, L29
0 0 =	L34. Ensure adoption of salinity management recommendations/actions by 70% of land managers by 2010 in property plans (EMS)	ORIA	% of land managers adopting salinity management actions	KPIA, CALM	L29
<u> </u>	L35. Produce grown in the ORIA recognised for taste, quality and consistency by 2010– in accordance with a certified EMS program	Ord	50% of produce grown in the Ord Valley in accordance with EMS accreditation	KPIA, CALM	
	L36. BMP guidelines for nutrient and pesticide management developed by 2008	Ord	No. of guidelines developed and distributed	DAWA	W4
	L37. Use the current Draft Bio-security Protection Plan for the Ord valley as a framework for the development of a Bio- security Protection Plan for the Kimberley region by 2008	Regional	Bio-security Protection Plan developed for the Kimberley region	DAWA, KPIA	

DRAFT Kimberley NRM Plan, December 2004

## 1.1.3 INDIGENOUS LAND WITH SOCIAL FOCUS

Aboriginal land throughout the Kimberley is used for a multitude of purposes. Of the pastoral stations in the Kimberley, 30% are managed by and for Indigenous purposes. Indigenous pastoral stations are not only commercial cattle businesses, but also home to communities with the land serving a range of cultural uses and non-commercial economic activities, including hunting and gathering.

The involvement of Aboriginal peoples regional in the economy comprises both contemporary market involvement and a long and ongoing history of nonmarket use. An indication of the extent of the nonmarket Aboriginal economy can be found when looking at rights and interests that Aboriginal peoples are seeking to have recognised through the Native Title process. There are number of а practices, beliefs. customs and usages define that Indigenous people.



Figure 27 – Workshop participants at Bungarun

- *∉* Hunting and gathering of food
- ∉# Building and using shelter

including activities such as:

- ∉# Using water
- # Digging for and using stone, ochres and minerals, caring for country through spiritual obligations, environmental requirements, harvesting produce
- # Sharing and exchanging resources derived from country.

Each of these derives from specific social and cultural obligations Aboriginal peoples have to themselves and country.

These activities are asserted to be part of the on-going tradition and heritage of Aboriginal people. Indigenous people are the largest land holders in the regions and there is potential to develop eco-tourism ventures based on bushfood and culture that other tourist providers may not have the skills to do.

One of the main aims is to increase activities on country, which in turn will improve the transfer of knowledge from one generation to the next.

# Table 8 - 1.1.3 INDIGENOUS LAND WITH SOCIAL FOCUS

## **Aspirational Target**

RCT9: Traditional cultural practices continue on Country to improve and enhance social, economic, environmental wellbeing by 2007.

Recom	Recommended Actions/ Management Targets	Focus	Performance Indicators/Actions	Potential Partner Groups	Links to other targets	Priority
Benchn	Benchmark & Monitoring					
	L39. Establish a Resource Condition for the portion of people/communities carrying out traditional cultural practices on Country by 2006	Regional	Resource Condition Target developed by 2006	KLC, KLRC, DIA, KALACC< AOED	RCT9	
	L40. Identification of commercial farming opportunities for a range of bush products completed by 2008	Regional	Viable and sustainable bush product production identified	KPIA, KLC, DAWA		
	L41 Raise awareness of opportunities for sustainable bush products by 2010	Regional	Identify options for educating about bush tucker	KLC, KLRC		
On-Gro	On-Ground Actions					
%00	L42. Aboriginal people are involved in making decisions about land development by 2005	Regional	Agreements and partnerships established to enable Aboriginal people to have a say in decisions relating to land use – incorporate Indigenous people in decision making structures (surveys of lessees and communities)	KLC		
	L43. Investigate options for cultural awareness trips to Country by 2007	Regional	No. of options identified	КГС	L46	
	L44. Develop co-ordinated Indigenous Ranger programs and traineeships by 2006	Regional	Pilot programs in place Framework for co-ordination developed	TAFE, Tourism Industry, KLC		
	L45. Bush tucker nurseries developed in local communities by 2012	Urban areas	No. of nurseries established	Shire, TAFE, KLC		

DRAFT Kimberley NRM Plan, December 2004

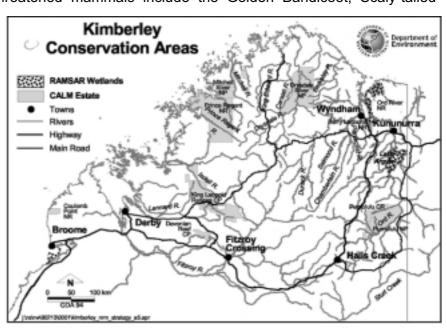
Word         L46. Indigenous people have improved environmental knowledge flow by 2008         Appropriate access methods investigated environmental knowledge flow by 2006         L43.           Institutional Framework, Planning and Policy, environmental knowledge flow by 2006         Regional         Culturally sensitive areas identified on province and by 2006         L44.         L44.           Mode and the idgenous stand by 2006         Mass province areas identified on community layout plans.         Regional         Culturally sensitive areas identified on provinces for distribution throughout         Layout plans.         Layout culturally by 2006         Layout culturally communities and anvareness.         Layout culturally culturally sensitive sites identified on cultural layout culturally communities and anvareness.         Layout culturally culturally sensitive sites identified in Towin blans.         Layout culturally culturally sensitive sites identified in Towin cultural leteration cultural leteration and Anvareness.         Layout cultural cultural cultural leteration cultural leteration cultural leteration communities and towns by 2008         Layout cultural cultural cultural cultural leteration cultural leterat	DRAFT					
anning and Policyanning and Policywrism options for y 2006RegionalReport on options availabley 2006utitisation of culturally culturally sensitive sites identified on community PlansLitturally sensitive sites identified on community layout plansTown Plans by 2008Eulturally sensitive sites identified on community PlansLuturally sensitive sites identified on community layout plansTown Plans by 2008Eulturally sensitive sites identified in Town Plansn English environmental ibution throughoutRegionalBrochures include information on: Impacts of rubbish, erosion, salinity, weedsublication of Aboriginal cowns by 2008RegionalNo. of seasonal calendars publishedublication of Aboriginal coultural and implementedNo. of seasonal calendars publishedally of cultural and implemented ation by 2007No. of management plans developedagement plans for cultural toson Native Title LandsNo. of communities for which this is undertakenof educational harvesting of educations by 2008No. of communities for which this is undertaken	%00			Appropriate access methods investigated	DAWA	L43
virsim options for y 2006RegionalReport on options availablevy 2006niffication of culturally rareas on CommunityRegionalCulturally sensitive areas identified on community layout plansTown Plans by 2008Culturally sensitive sites identified in Town PlansTown Plans by 2008Brochures include information on: Impacts of rubbish, erosion, salinity, weedsTown blans by 2008No. of seasonal calendars publishedTown bullication of Aboriginal owns by 2008No. of seasonal calendars publishedublication of Aboriginal or sourceNo. of seasonal calendars publishedublication of Aboriginal or sourceNo. of seasonal calendars publishedublication of Aboriginal or sourceNo. of seasonal calendars publishedublication of Aboriginal or cultural and intellectual ation by 2007No. of seasonal calendars publishedagement plans for cultural and intellectual ation by 2008No. of management plans developedof educational harvesting of educational harvestingNo. of communities for which this isof educational harvesting of educational harvestingNo. of communities for which this is	Institut	tional Framework, Planning and Policy				
Intification of culturally t areas on Community Town Plans by 2008Regional community layout plans community layout plans Culturally sensitive sites identified in Town PlansTown Plans by 2008Culturally sensitive sites identified in Town plansn English environmental ibution throughout cowns by 2008Regional meddsEnchures include information on: limpacts of rubbish, erosion, salinity, weedsn English environmental ibution throughout cowns by 2008Regional meddsNo. of seasonal calendars publishedn Ending natural resource ally eloped and implemented ation by 2007No. of seasonal calendars publishedation by 2007Option identified of cultural and intellectual ation by 2007of educational harvesting of educational harvestingNo. of management plans developed of communities for which this is undertaken		L47. Investigate tourism options for Indigenous land by 2006	Regional	Report on options available	Tourism WA, Industry	
Town Plans by 2008Culturally sensitive sites identified in Town Plansn English environmental ibution throughoutRegional Impacts of rubbish, erosion, salinity, weedsn English environmental ibution throughoutRegional Impacts of rubbish, erosion, salinity, 	%00		Regional	Culturally sensitive areas identified on community layout plans	Shire, DIA	
Tenglish environmental ibution throughout towns by 2008Regional Impacts of rubbish, erosion, salinity, weedsublication of Aboriginal - what is eaten, can be ncluding natural resource allyNo. of seasonal calendars published- what is eaten, can be ncluding natural resource allyNo. of seasonal calendars published- what is eaten, can be ncluding natural resource allyNo. of seasonal calendars published- what is eaten, can be ncluding natural resource allyNo. of seasonal calendars published- what is eaten, can be ncluding natural resource allyNo. of seasonal calendars published- what is eaten, can be ncluding natural resource allyNo. of seasonal calendars published- what is eaten, can be ncluding natural resource allyNo. of seasonal calendars published- what is eaten, can be ncluding natural resource allyNo. of seasonal calendars published- what is eaten, can be nclutral and intellectual ation by 2007No. of management plans developedof cultural and intellectual of educational harvestingNo. of communities for which this is undertaken		Layout Plans and Town Plans by 2008		Culturally sensitive sites identified in Town Plans		
Relop plain English environmental s for distribution throughout tites and towns by 2008Regional Impacts of rubbish, erosion, salinity, 	Educat	tion and Awareness				
Ites and towns by 2008Impacts of rubbish, erosion, salinity, weedsities and towns by 2008No. of seasonal calendars publishedcourage publication of Aboriginal d when, including natural resource ig - annuallyNo. of seasonal calendars publishedcolors developed and implemented ocols developed and intellectual ge/information by 2007No. of management plans developedge/information by 2007No. of management plans developedrelop management plans for cultural ral resources on Native Title LandsNo. of communities for which this is undertaken		L49. Develop plain English environmental	Regional	Brochures include information on:	KLC	
courage publication of Aboriginal Calendar- what is eaten, can be d when, including natural resource ig - annuallyNo. of seasonal calendars publishedI calendar- what is eaten, can be d when, including natural resource ig - annuallyNo. of seasonal calendars publishedocols developed and implemented ortection of cultural and intellectual ge/information by 2007Regional Poption identifiedrelop management plans for cultural ral resources on Native Title LandsNo. of management plans developedrification of educational harvesting rounger generations by 2008No. of communities for which this is undertaken		brochures for distribution throughout communities and towns by 2008		Impacts of rubbish, erosion, salinity, weeds		
L50. Encourage publication of Aboriginal seasonal calendar- what is eaten, can be eaten and when, including natural resource harvesting - annuallyRegional 	Culture	al Heritage				
eaten and when, including natural resourceeaten and when, including natural resourceharvesting - annually- barvesting - annuallyL51 Protocols developed and implementedRegionalfor the protection of cultural and intellectualRegionalknowledge/information by 2007No. of management plans developedand natural resources on Native Title LandsNo. of management plans developedby 2010L53. Identification of educational harvestingNo. of communities for which this isundertakennundertakenNo. of communities for which this is		L50. Encourage publication of Aboriginal seasonal calendar- what is eaten, can be	Regional	No. of seasonal calendars published	KLC, KLRC, KALACC	
L51 Protocols developed and implemented for the protection of cultural and intellectual knowledge/information by 2007Regional how of cultural 		eaten and when, including natural resource harvesting - annually				
Tor the protection of cultural and intellectual knowledge/information by 2007       Iso intellectual knowledge/information by 2007         L52. Develop management plans for cultural and natural resources on Native Title Lands by 2010       Regional No. of management plans developed         L53. Identification of educational harvesting areas for younger generations by 2008       No. of communities for which this is undertaken	Ċ	L51 Protocols developed and implemented	Regional	Option identified	KLC,	
L52. Develop management plans for cultural and natural resources on Native Title Lands by 2010Regional No. of management plans developed No. of management plans developed No. of management plans developed by 2010L53. Identification of educational harvesting areas for younger generations by 2008Regional undertakenNo. of communities for which this is undertaken	$\mathbf{D}$	tor the protection of cultural and intellectual knowledge/information by 2007			Communities, Language Centre, DIA	
L53. Identification of educational harvesting Regional No. of communities for which this is areas for younger generations by 2008 undertaken		L52. Develop management plans for cultural and natural resources on Native Title Lands bv 2010	Regional	No. of management plans developed	KLC, KLRC, KALACC	
	$\odot$	L53. Identification of educational harvesting areas for younger generations by 2008	Regional	No. of communities for which this is undertaken	KLC	

## 1.1.4 LAND WITH CONSERVATION FOCUS (links with Bush Biodiversity)

The North Kimberley has a variety of rare features including mound springs, swamp rainforests including, the Airfield Swamp, a large wetland with a paperbark forest. Populations of the endangered Gouldian Finch live here, and endemic and threatened mammals include the Golden Bandicoot, Scaly-tailed

Possum and Monjon (a rock wallaby). The Kimberley has a high population of endemic species, that occur only in a particular locality.

This area is characterised by savannah woodland with significant rainforest patches in the northern area. With unmanaged grazing and fire regimes there has been a general deterioration of the landscape. Extensive dry late season fires have damaged sensitive tropical and sub-tropical forests and woodlands. Rainforest patches provide refuaes for invertebrates, now under threat from fire and stock. Feral cats are common across the Kimberley, and feral pig populations are still expanding, while colonisation cane toads is a future threat. There is a need to inform the community of benefits of managing the



by Figure 28 – Conservation Land throughout the Kimberley

conservation land, especially in relation to other land uses.

## **Current Conservation Estate**

The current situation is:

**National Parks: Nine** : Drysdale River, Geikie Gorge, Lawley River, Mirima, Mitchell River, Purnululu, Tunnel Creek, Windjana Gorge, Wolfe Creek Meteorite Crater.

**Purnululu National Park** was inscribed on the World Heritage List in July 2003. Purnululu National Park is a site representing: 'natural features consisting of physical and biological formations, or groups of such formations, that are of outstanding universal value from the aesthetic or scientific point of view'. Purnululu is 'an outstanding example representing major stages of earth's history, including the record of life, significant on-going geological processes in the development of landforms.

**Conservation Parks - Six:** Brooking Gorge, Camp Creek, Devonian Reef, Geikie, King Leopold Ranges (former Mt Hart lease), Laterite.

**Nature Reserves - 16**: Adele Island, Browse Island, Caffarelli Island (Buccaneer Archipelago), Coulomb Point, Dragon Tree Soak, Lacepede Islands, Lesuer Island, Low Rocks (near Long Reef), Ord River (Mouth), Parry Lagoons, Pelican Island, Point Springs, Prince Regent, Scott Reef, Swan Island, Tanner Island (Buccaneer Archipelago).

Crocodile Reserve - One: King River (near Wyndham).

Marine Park - One : Rowley Shoals.

DRAFT Kimberley NRM Plan, December 2004

Pastoral Lease - One : Charnley River (Walcott Inlet; intended to become a Conservation Park).

Section 16A (Co-operative Management) Reserve: Coastal sand-dunes of Anna Plains Station (Eighty-Mile Beach).

Miscellaneous Reserves: Broome Bird Observatory, Broome Wildlife Care & Rescue Centre.

Indigenous Protected Area - One - Lake Gregory/Paraku

The **Australian Wildlife Conservancy (AWC) pastoral property**, Mornington, which is now being managed principally for its conservation values - including significant Gouldian Finch habitat.

Under the 2015 pastoral acquisition process, a number of areas of high identified conservation values are under negotiation - including Cockburn and Ningbing Ranges, Eighty- Mile Beach coastal dunes and Roebuck Bay coastal areas. Separate from the 2015 process, Lake Gladstone (significant wetland) and part of Waterbank (north of Broome) have also been proposed as potential Conservation Parks.



Figure 29 – Brolga – Migratory species

DRAFT Table 9 - 1.1.4 LAND WITH CONSERVATION FOCUS

## **Resource Condition Targets**

RCT10: The comprehensiveness, adequateness and representativeness (CAR) of the protected area systems (including formal reserves, off-reserves and Indigenous Protected Areas) is improved by a minimum of 50% by 2015, based on 2005 baseline data.

RCT11: Maintain and improve the condition of high priority native vegetation (including reserve and off-reserve) by 2020, based on 2006 baseline data

Recon	Recommended Actions/ Management Targets	Focus	Performance Indicators/Actions	Potential Partner Groups	Links to other targets	Priority
Benchr	Benchmark & Monitoring					
	<ul> <li>L54. GIS based interpretation of satellite</li> <li>imagery indication improved vegetation cover</li> <li>developed by 2006</li> </ul>	Regional	GIS system used for interpretation	CALM	RCT11	
%00	L55 Develop detailed and comprehensive management on Conservation Land including	Regional	Management plans for conservation land developed	CALM, Land managers, KLC		
	Legislation and joint management arrangements by 2010		No. of conservation lands jointly managed			
T)	L56. Investigate different approaches to increase CAR protected areas from around Australia by 2008	Regional	Different models for land conservation established	CALM, Land managers	RCT10	
On-Gro	On-Ground Actions					
TU.	L57. Improve areas acquired for reserve systems and off-reserve land under long term management by 2008	Regional	% of area improved	CALM, Land Managers	L56	
T.	L58. Improve vegetation cover and condition by 2010	Regional	Vegetation cover monitored by GIS	CALM, Land Managers	L54	
1			Monitoring sites established for condition	1		
Culture	Cultural Heritage					
)	L59 Develop and implement agreed protocols for Indigenous engagement in biodiversity research and monitoring by 2010	Regional	Protocol developed	CALM, Land managers, KLC		

## 1.1.5 LAND USED FOR TOWNS, COMMUNITIES AND INFRASTRUCTURE

The boundary of the Kimberley Region for the purpose of this plan is the four local government shire areas. These are:

- # Shire of Wyndham-East Kimberley, which includes the towns of Kununurra and Wyndham
- # Shire of Halls Creek, which includes the townsite of Halls Creek
- # Shire of Derby-West Kimberley, which includes the towns of Derby and Fitzroy Crossing
- # Shire of Broome, which includes the townsite of Broome

All towns within the Kimberley, except Fitzroy Crossing have Town Planning Schemes, which to some extent allow for the protection of natural resources. Other projects and plans, which have recently been completed or are underway include the Derby Revitalisation Plan, Fitzroy Futures and the Lake Argyle Structure Plan.

The Shire's of Broome, Halls Creek and Wyndham-East Kimberley are all currently undertaking the development of Local Planning Strategies [LPS]. The Shire of Derby-West Kimberley is looking to commence development of an LPS in the near future. Department for Planning and Infrastructure's guidelines state that LPS's are the core of the local planning framework and their purpose is to set out the local governments general aims and intentions for future long term growth and change.

Future land use and development aspirations of the Region's large permanent aboriginal communities are being addressed in Community Layout Plans [CLP's]. The Department for Planning and Infrastructure undertake the development of these Plans in partnership with the Department of Indigenous Affairs and the Department of Housing and Works. Locations of existing and proposed essential service infrastructure is also mapped and protected from impacts of future developments.

Whilst the population of the Kimberley has been growing rapidly in recent years, development of the Region's towns has been somewhat restricted over the past ten years. In the main part this can be attributed to long processes involved in achieving satisfactory outcomes for Native Title Claims. Given the general inability to develop Unallocated Crown Land [ULC] until recently, many towns continued internal growth and development in ad hoc ways. Often this would have impacts on natural resources such as incompatible uses being located in close proximity to groundwater supplies. It is hoped that the development of Local Planning Strategies will assist in finding balances between appropriate township growth and protecting natural resources of the Region.

Significant infrastructure has been developed in the Region. Notably in terms of transport; airports service all

the Region's main towns, the largest being located in Broome. Many large aboriginal communities also have airstrips. Ports are located in Broome, Derby and Wyndham, they play an important role in the export of the Region's cattle and mining outputs.

Regional road networks are also important with the Great Northern Highway traveling the length of the Kimberley. The Highway, as well as the Gibb River Road and Tanami Road have significant roles in the movement of both freight and tourists.

Most township supplies of water come from groundwater. Water source protection needs to be incorporated into land use and development planning. Some of the main environmental



Figure 30 – Derby jetty

issues seen by communities are weed management, water management, fire management and waste management.

# Table 10 - 1.1.5 LAND USED FOR TOWNS, COMMUNITIES AND INFRASTRUCTURE

## **Resource Condition Targets**

RCT12: Land use for urban expansion and infrastructure is developed/consistent with its sustainable land use capacity by 2020 as measured by appropriate benchmarks developed in 2006

RCT13: All land developed for urban expansion and new and improved infrastructure is consistent with sustainable land use capability by 2010.

Recom	Recommended Actions/ Management Targets	Focus	Performance Indicators/Actions	Potential	Links to	Priority
					ouner targets	
Benchn	Benchmark & Monitoring					
	L60. Sustainable land use capability benchmarks established by 2006	Regional	Benchmark established for sustainable development	Shires, DPI		
淡田	L61. Develop a region renewable (sustainable) energy plan for regional towns and communities in the Kimberley by 2008	Regional	Renewable energy plan developed	Western Power, Shires, Community, KDC, AGO		
On-Gro	On-Ground Actions					
L	L62. Increase use of local indigenous species in urban environs plantings and rehabilitation works by 2008	Regional	A native species planting program/guide is developed for regional towns and	Shire, Community, Kimharlav		
				Environmental		
			All new plantings to be native species	Horticulture, SEEKS, Broome		
			Native species to be used in mining	Botanical		
			rehabilitation works	Society, Mining companies		
A)	L63. Nursery industry to develop state-wide bio-security plan, only supply native plants species by 2008	Regional	Nurseries only supplying native species	Industry, Shires		
U	L64. Continue community plantings and preservation of existing townsite native bush –	Regional	Community groups undertaking local plantings	SEEKS, Broome Botanical	B21	
DRAFT	DRAFT Kimberley NRM Plan, December 2004					58

DRAFT					
	on-going			Society	
£	L65. Water sensitive urban design guidelines adopted for 30% of communities and towns by 2008	Regional	No. of education programs to raise awareness of water urban design guidelines	Shires, WALGA, DPI, DHW, Water	
Inctituti	ional Eramowork Dianning and Doliov			Corporation	
<u>%00</u>	<ul> <li>L66. Refine development approval processes</li> <li>L66. Refine development approval processes</li> <li>to a consistent standard across the region to ensure development is appropriate to the canacity of the region by 2005</li> </ul>	Regional	Uniform development guidelines developed for the Kimberley	Shires	
%00	L67. Regional and local planning strategies and Town Planning Schemes reviewed to ensure consistency with NRM plans in the	Regional	Natural Resource Management incorporated in planning schemes	Shire	
	region by 2006		Recycling opportunities, waste management		
Educat	Education and Awareness				
£	L68. A community 'water wise for gardens' program developed by 2006	Regional	'Waterwise' program implemented in the Kimberley	Shire, DoE, Water Corporation	B11
$\odot$	L69. Stormwater education programs developed in urban areas by 2005	Urban	Educational Tools developed Weed management undertaken in stormwater drains	Shires, DoE	
			Sewage discharge		
Cultura	Cultural Heritage L70. Culturally sensitive areas are identified on Community Layout Plans	Regional	Areas identified and present on layout plans	Shires	

## 1.2. **WATER**

## **Aspirational Target**

All currently unmodified rivers in the Kimberley maintain natural flows free of barriers, into the future.

*"Our River holds our culture, our lives, our future"* Quote from Bungarun NRM meeting September 2004

The Kimberley NRM sub-region includes over one hundred rivers and many more creeks and streams which flow north or west, out of the Timor Sea drainage division. Kimberley Rivers exhibit high seasonal flow variations with the river systems and their associated flora and fauna having adapted to the floods.

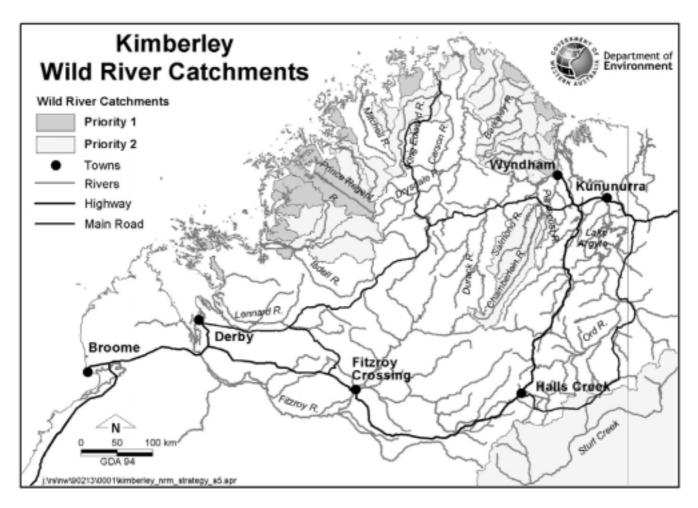


Figure 31 – Kimberley Wild River Catchments

Scientific research on the region's rivers has not been extensive, with most interest shown on the Ord and Fitzroy prompted by existing and proposed developments. Gauging stations are located at 24 sites for flood warning and resource information purposes. 13 of these are located in the Fitzroy catchment and 9 in the Ord. Water quality monitoring has been focussed on the Ord River around the irrigation area. The Ord upstream and downstream of the irrigation area is monitored monthly for physical and chemical parameters including nutrients and pesticides.

Riverine landscapes in much of the Kimberley remain largely unmodified. Rivers with catchments in near to natural state have been classified by the Department of Environment and Heritage as "Wild Rivers".

Many cultural beliefs and stories are focussed on rivers, and fishing continues to provide resources and enjoyment to the Aboriginal communities within the Kimberley.

The Kimberley region is an area of unique natural and cultural heritage values including many important wetlands and coastal areas which support some of Australia's highest populations of migratory shorebirds and waterfowl (Lane *et al.* 1996). However, there is currently insufficient recognition of water-related assets in this region and in northern Australia generally. Many other economic and social values such as commercial fisheries, tourism, recreation, human health and cultural heritage rely on the health of the river systems. Hence, there is a need to protect the high biodiversity freshwater ecosystems of tropical and arid Australia to also protect a wide range of economic, social and cultural values.

When water is used by industry they may have a responsibility as a licence condition issued under the Rights in Water and Irrigation Act 1914 to measure storage, usage, release and other flows caused by use and regulation (control) of river flows.

## 1.2.1 WATERWAYS

Rivers are the focus of tourism, fishing and boating activities. The majority of visiting and local campers choose to stay alongside rivers, for aesthetic reasons as well as access to water for swimming, fishing, cooking and washing. Fishing and boating, particularly in the East Kimberley, is a significant leisure activity.

Properties use many of the rivers for stock water, fattening paddocks and transport routes. The rivers on some leases also define the property boundaries.

Tour companies run boat and fishing charters on major Kimberley rivers, including the Ord, Fitzroy, Berkely and Chamberlain.

## What we know

The different land types within

catchments underlie their robustness. Sandy plains and river banks in the east and west Kimberley catchments are more susceptible to catchment deterioration and soil erosion from the impacts of cattle and flooding.

It has been noted that the most serious cause of river degradation in the Kimberley was the removal of the natural riverine and catchment vegetation resulting in soil erosion and sedimentation. Overgrazing by domestic and feral herbivores prior to the 1970s over wide areas had destroyed the vegetation and exposed the fragile soil structure to the impact of highly intense rainfall. This resulted in widespread sheet and gully erosion across much of the Kimberley. Once eroded from the landscape, soil washed into the rivers, making them highly turbid when flowing, and was then deposited along river banks, in pools and across estuaries.

The AusRivAS monitoring of Kimberley Rivers between 1994-99 selected 50 Reference sites. These sites are intended to indicate the expected natural state. Assessment of these found 37 sites to be ranked 'A' ie close to expected natural state, and 13 sites ranked 'B'. An additional 34 test sites produced results of 19 A's, 13 B's, one C and one site with results greater than expected in a natural state. These AusRivAS results tend to indicate that Kimberley rivers are in good condition. Unfortunately not enough research on sites in the Kimberley has been done to validate the model used and therefore the results conclusively. Currently no widespread program of monitoring river condition exists and therefore knowledge of systems, and any changes or impacts from land use, are not well documented.

## Pressures

Kimberley rivers are subjected to pressures from both natural and human impacts. Natural conditions that provide stress to riverine systems include long dry periods, intense rains, flooding and fire.

Across the Kimberley, the majority of catchment impacts and potential pollutants of rivers come from diffuse sources including broad scale grazing. Human activities that can threaten river condition include tourism, pastoralism, irrigation and mining. Potential impacts include exacerbated erosion, pollutants, litter, vegetation and biodiversity loss.

In terms of tourism, river reaches at road crossings are particularly susceptible to impacts and pollution from vehicles and campers. Vehicle tracks disturb vegetation, spread weeds and may increase erosion. Visitors

River story (River womens' words)
When you sing out (rock in water) introduce yourself to the river.
When it's flowing, you don't cross the river after midday – bad luck otherwise –
can't cross even a creek (must walk around).

When the river is not flowing, you still have to sing out - still dangerous.

Land and water still. Fishing - no fresh bait - bad news - go home.

River sand, throw a handful of sand into the water as a greeting.

Junba - sing for river - Martawarda (health for river).

may leave litter at campsites and can pollute the waterway with soaps, detergents, sunscreen and insect repellent.

Unmanaged animals such as feral pigs, donkeys, horses and cattle, are mostly concentrated along rivers – their source of food and water. These animals can cause fouling of waters and erosion of banks around river pools, destroy riparian vegetation and cause soil compaction.

As already discussed, the major irrigation area in the Kimberley is based on the Ord River. Programs and initiatives are currently being implemented to reduce run-off from irrigation properties returning via drains to the lower Ord River. This aims to minimise the risk of increased sediment, nutrient and pesticide loads in the waterway. Smaller irrigation developments such at Camballin may also provide a threat of pollutants entering the Fitzroy. Changed hydrology and weeds are major impacts as well.

Environmental effects from mining in the Kimberley are intensely managed. The Department of Environment licence all groundwater abstraction, as well as surface water diversions in proclaimed catchments. Rivers in unproclaimed catchments (all except the Ord and Fitzroy) are not managed in terms of water diversion or extraction permits and are therefore potentially at risk from mining or other water dependent developments. Some mining enterprises require large volumes of water and whether extracted from groundwater or surface water supplies, this can affect waterways in the immediate area of the mine.

As the water demand increases on ground and surface resources by industry, measures taken to manage water use and impact will also increase. This may cause other catchments to be proclaimed under the Rights in Water Irrigation Act 1914.

⊢
Ľ,
2

## Table 11 - 1.2.1 WATERWAYS

## **Resource Condition Targets**

RCT14: Water Quality levels meet guidelines set for Ord/Keep and Fitzroy Catchments by 2010

RCT15: The quality and extent of riparian ecosystems is maintained and improved by 2014 on reference reaches contexted by remote sensing RCT16: Maintain, and improve where appropriate, the diversity of aquatic species as measured against benchmarks established by 2010 RCT17: Maintain storage volumes and reduce siltation levels contributed by the catchment by 20% into Lake Argyle by 2024

RCT18: Natural river flows are maintained or in close to natural state and water allocation does not diminish environmental flows by 2020

Recom	Recommended Actions/ Management Targets	Focus	Performance Indicators/Actions	Potential Partner Groups	Links to other targets	Priority
Benchm	Benchmark & Monitoring					
	<b>W1.</b> Guidelines are developed for river water quality specifically for the Ord Catchment by	Ord	Total Phosporus, Total Nitrogen, Electrical Conductivity and pH	DoE	RCT14	
	2006		guidelines are developed using information already sought for the Ord			
			River			
₹ -	W2. Guidelines are developed for river water	Keep and	Develop knowledge and understanding	DoE	RCT14	
	quality specifically for the Keep and Fitzroy	Fitzroy	similar to information already sought on			
	Catchments by 2008		the Ord			
Ŕ	W3. Improve the understanding of sediment	Ord	Reliability of water supply	DAWA, Water		
<b>ן</b>	loads and declining water volumes into Lake			Corporation		
•	Argyle by 2010		Key indicator of catchment health			
5	W4. Monitor and assess pesticide and nutrient	Ord and	Benchmarks established in line with	CSIRO,	L36	
В	impacts on ecosystem function/process to set	Fitzroy	tropical river information	DAWA, OIC,		
	benchmarks by 2010			DoE, OLW		

DRAFT						
Ħ	W5. Identify priority rivers and river reaches to develop techniques to assess river health at a	Regional	Techniques developed	DoE, KLRC, Communities		
)•	regional scale by 2009		Support and resource Aboriginal			
			organisations and community to			
			undertake monitoring			
	W6. Monitor recreational and commercial	Regional	Benchmarks developed	DoF,		
	fishing impacts on ecosystem function/process to set benchmarks by 2010		Local knowledge sought			
) ((	WT Invoctionto the important of alimate abanda		Dovolos atratacios to mitizato accinat		00/01 01 1	
	W /. Investigate the impacts of climate change on waterways, understanding the impacts on current and future activity by 2008	Kegional	Develop strategies to mitigate against impacts	agu, snires, DoE	ста, w.за, В5	
On-Grou	On-Ground Actions					
5	W8. BMPs for chemical use adopted by	Ord	Appropriate chemical use undertaken in	Landholders,	L25	
ß	industry and implemented by 100% of users by 2007		the ORIA	OLW, KPIA		
	Ň		Establish guidelines for best			
			management of tertiliser use			
R	W9 Industry developed guidelines for BMPs	Fitzroy	Appropriate chemical use undertaken in	Landholders,	L25	
3	for chemical use adopted prior to future development by 2007		the Fitzroy	KPIA		
			Establish guidelines for best management of fertiliser use			
	W10 Develop and implement or trial methods	Ord	No. of Trials		1 25 M/A	
R	designed to strip nutrients and toxins from run-off by 2009	D)	No. Or mais Report on success of trials developed	DUE, CIC	LZ 0, VV 4	
	W11 Drinthy works and a suctoincide by monocool	Docional	Doduce control imposts on waterway		UC/VI	
	W11. Priority waterways sustainably managed by 2010	Keglonal	Reduce calle impacts on waterways	UAWA, UOE, KLRC, KLC,	w30 W5	
			Investigate alternative water sources	Communities		
			No. of Kms protected and restored			
			Greater collaboration and partnerships between government, NRM agencies			
			and Aboriginal organisations			
Q	<b>W12</b> . Establish and support a network of Indigenous Rangers to manage high value	Regional	Rangers distributed around the Kimberley	AFFA, Shires,, CALM		
	aquatic systems where the need is identified locally by 2006		Management of weeds			

DRAFT Kimberley NRM Plan, December 2004

	<b>W13.</b> Impacts of fire on riparian health, water quality and weeds is benchmarked by 2008	Regional	Greater understanding of the impacts of fire	OLW		
> @	W14. Multi lingual signage at a minimum of 10 active fishing and tourist areas across the	Regional	No. of signs developed and erected	North West Tourism.		
· <b>上</b>	Kimberley by 2007		Signs include information on bag limits, rubbish, catch sizes, species, weeds and history of the area	Fisheries, CALM, KLRC, Tourism WA,		
			Ensure that the intellectual and cultural	CALM, Land managers,		
			recognised	Education, RFAC, Shires		
			Promotion and survival of endangered languages of the Kimberley			
	W15. Community driven management plans developed for priority rivers and implementation commenced by 2007	Regional	Management plans for priority areas developed	DoE, DoF	W11	
-	W16. Collaborative research between	Regional	Research undertaken in partnership	DoE, Communities		
	government, oniversities, incompoutes and Aboriginal people regarding species of concern in riparian areas by 2008			Communes, Land managers		
5	nstitutional Framework, Planning and Policy			>		
	W17. Legislative protection and management for all Priority 1 and 2 freshwater assets	Regional	Management plans developed	DEH, DoE, CALM		
	(identified through DEH), through community driven models as part of the National Reserve Svstem bv 2010.		Aboriginal people involved in all levels of planning and implementation			
	W18. Develop specific catchment management plan to address different land	Regional	No. of plans developed	DoE, CALM, Community	W11	
	uses by 2010		Protect 'Wild Rivers' catchments	KLC		
			Increased involvement of River people in research, planning and management of waterways			

DRAFT						
	W19. BMP guidelines developed for commercial and recreational activities conducted on waterways by 2009	Regional	No. of guidelines developed and published	DoF, DoE, OIC		
			Guidelines developed for appropriate irrigation management			
Ŵ	<b>W20</b> . Four fish management plans developed for threatened and iconic species by 2008	Regional	Protection plans developed for threatened and iconic species	DoF		
%00	<b>W21</b> . Guidelines established for future development to ensure that development is undertaken in a sustainable and appropriate manner by 2007	Regional	Guidelines developed for future development proposals	Shires		
f	W22. Water Allocation Plans developed and finalised for all surface and groundwater – as	Regional	No. of plans developed	DoE	W51	
€	required		Water Allocation Plans completed for future sources prior to development proposals			
			Reduce poorly planned development of water resources			
			Incorporate Aboriginal values and priorities for water resources			
£	<b>W23</b> . Protection plans in place for all public water supply areas by 2009	Regional	Water supply areas protected	DoE		
T)	<b>W24</b> . Representation in conservation reserve systems improved for river reaches currently poorly represented – priority sites identified by 2006	Regional	No. of site identified	DoE	BG	
Educat	Education and Awareness					
£	W25. Conduct community water understanding/capacity building programs over	Regional	No. of schools and groups monitoring water quality	DoE		
¢	next 5 years eg. Ribbons on Blue, Indigenous cultural and heritage		Water quality training programs			

DRAFT					
Q	W26. Develop and extend educational programs on riverine fauna, flora and aquatic	Regional	Education programs developed	DoF, KLC, CALM	
	life, focussing on environmental, social and cultural aspects by 2007		Culturally appropriate communication of ecosystem processes associated with rivers.		
f	W27. Sediment loss educated to the broader community by 2008	Regional		DAWA, DoE	
F	<b>W28.</b> Continue to implement the Water Use Improvement Program – on-going	Ord	No. of programs in the Plan implemented	DoE, OLW, OIC	
f	<b>W29.</b> Continue to implement the Ord Land and Water Management Plan – on-going	Ord	Continue education programs as identified in the Ord Land and Water Plan	OLW, Community	
Cultura	Cultural Heritage				
Q	<b>W30</b> . Aboriginal fishing management integrated on sector, regional or fishery basis into mainstream management plans by 2008	Regional	Implementation of the Indigenous Fishing Management Strategy by	DoF	
	<b>W31.</b> Resource Aboriginal people to develop protocols for tour operators in the appropriate use of Aboriginal cultural information in marketing campaigns and tourism products by 2008	Regional	Cultural training workshops undertaken Cultural awareness raising Develop cultural awareness raising programs Develop a regional Aboriginal authenticity label Cultural training workshops undertaken	Tourism WA, CN North West Tourism, KLRC, Communities, KLC	CM22

## 1.2.2 WETLANDS

Kimberley wetlands are unique ecosystems with special aesthetic and conservation values. With rainfall in the Kimberley restricted to four to six months of the year, waterholes, river pools, marshes and cave systems are vital to the existence of numerous mammal, bird, fish, reptile, amphibian and invertebrate species. The ecology of many seasonal claypans and other ephemeral wetlands is also currently poorly documented and inadequately understood.

Within the Kimberley there are a number of internationally recognised wetlands and many of national importance. The Kimberley has four wetlands listed under the Ramsar Convention, 21 listed in the Commonwealth Department of Environment and Heritage (formerly Environment Australia) Directory for Important Wetlands, and 9 on the Register of National Estate Wetlands.

Some of the more prominent wetlands, such as the Ord and Roebuck Bay, have had a number of studies undertaken, and ecological, social, cultural and economic values have been considered. Many of the less accessible wetlands in the Kimberley, however remain largely undocumented.

The ecological communities supported by these wetlands are often quite unique combinations of plants and animals. Springs, marshes and floodplains support a diverse establishment of sedges and herbs that help to stabilise the sediment and provide habitat for animals. Reeds and grasses, and algae grow in or around these wetlands. Some invertebrates found in the springs include small crustaceans such as isopods, ostracods and snails which are sometimes endemic to one group of springs. Wetlands provide important habitat diversity and refuge areas to many native birds and animals during the long dry season.

Wetlands are culturally significant areas through provision of food and water resources, and often being spiritual places of importance. Most wetlands in the Kimberley have cultural stories associated with their formation and features.

Residents and visitors to the Kimberley region of north west Australia value wetlands to swim in, take water to wash, cook and clean-up with, and then bed down for the night next to. Wetlands are valued as places to do some birdwatching or exploring, or relax and enjoy the natural environment.

The most comprehensive understanding of the condition of wetlands is by Traditional Owners and land managers, however in most cases this has not been documented. Limited research using western science has been undertaken, with most studies on areas under pressure or proposed for future development

Pressures or threats to wetlands vary with a range of factors, including the geomorphology of the wetland and land use or tenure. Many of the



Figure 32 – Lake Kununurra at sunset

registered wetlands are located on CALM Estate and therefore are managed for ecological sustainability. Organic mound springs can easily become threatened because they are located on pastoral land, and may be impacted by trampling stock or modification of the spring flow. Other types of wetlands including estuaries and rock-based pools are more resilient to impacts. Wetlands located within major waterways are subject to the natural pressures of high velocity flows and consequent changes to the site characteristics. Limited research using western science or Indigenous knowledge systems has been undertaken.

establis	RCT19: Maintain or improve the condition of 21 nationally important wetlands and 7 sub-regionally important wetlands by 2025, with benchmark established by 2006	important w	etlands and 7 sub-regionally important we	tlands by 2025, wi	th benchmark	
RCT20 benchm	<b>RCT20</b> : Maintain or improve important wetlands by 2020, as identified by the community and tropical rivers/CALM/WWF wetland projects, with benchmarks established by 2006	as identified	l by the community and tropical rivers/CAL	.M/WWF wetland p	orojects, with	
Recom	Recommended Actions/ Management Targets	Focus	Performance Indicators/Actions	Potential Partner Groups	Links to other targets	Priority
On-Gro	On-Ground Actions					
	<b>W32</b> . Techniques and methods identified by 2007 for the management of large animal access to wetlands	Regional	Access guidelines to important wetlands developed Look at alternative off-site watering	DAWA, Land managers, CALM	W11	
	W33. Community driven management plans commenced and implemented for four regionally significant wetlands by 2010	Priority wetlands	No. of plans developed and implemented	DoE, WWF, CALM		
T)	W34. Two new Ramsar sites established through culturally appropriate and community based processes by 2008	Regional	Sites taken from National Directory of Important Wetlands	Land managers, CALM, WWF	RCT20	
%00	<b>W35.</b> Wetland conservation and management actions developed on leasehold or private land by 2008	Regional	Funding opportunities such as Envirofund and National Landcare Program accessed			
Institutio	Institutional Framework, Planning and Policy					
TU.	<b>W36.</b> Undertake traditional and cultural surveys and monitoring programs of priority wetlands in the Kimberley region as identified in the NHT Funded project "Establishing priorities for wetland conservation and management, Kimberley Region" to inform management and conservation of rivers by2006.	Regional	Establishment of priority wetlands Increased knowledge on wetland extent, values and threats	Rangelands Co-ordinating Group	RCT20	

DRAFT Table 12 - 1.2.2 WETLANDS DRAFT Kimberley NRM Plan, December 2004

DRAFT	<b>W37</b> . Documentation and nomination of additional wetlands to the national Directory of Important Wetlands and increased representation in conservation reserves by 2010	Regional	Directory of wetlands developed	DoE, WWF, CALM, DEH		
	<b>W38</b> . Assessment of potential impacts of climate change on wetlands in the Kimberley by 2010	Regional	Greater understanding of the impacts of Climate Change Trial Sites established	DAWA, Australian Greenhouse Office, CSIRO, CALM, DoE		
	<b>W39</b> . Community driven Ramsar management plans developed at all Ramsar sites in the Kimberley by 2010	Regional	Review existing Ramsar Management Plan Management Advisory Committees established for Ramsar wetlands No. of management plans developed	Land managers, CALM, WWF	W33	
Educati	Education and Awareness		-			
al and a second	<b>W40</b> . Raise awareness of the importance of wetland ecosystems and cultural importance by 2010	Regional	Develop a series of educational tools for the Environmental, Economic and Social importance of wetlands - Ribbons of Blue, Brochures, signage Increased understanding of ecosystem processes for the protection and management of wetlands	DoE, KLC, Communities, CALM	W41	
Cultural	Heritage					
D	<b>W41</b> Culturally appropriate communication to promote the importance of wetlands through Back to Country Camps by 2010	Regional	Signage and interpretation	KLC, DoE, Communities	L43	
D	<b>W42</b> Promote and implement conservation and heritage mechanisms for wetlands by 2008	Regional	No. of wetlands identified No. of wetlands listed for conservation and heritage mechanisms	WWF, KLC		
$\textcircled{\textbf{O}}$	W43 Develop Cultural Indicators for wetland health by 2008	Regional	Document the cultural importance of wetlands Identify what makes wetlands healthy No. of indicators developed for specific wetlands	KLC, WWF		

DRAFT Kimberley NRM Plan, December 2004

## 1.2.3 GROUNDWATER

Groundwater ecosystems and groundwater-dependent ecosystems are an integral part of natural and cultural resource management of the Kimberley. Many wetlands and vegetation communities are fully or partly reliant on groundwater for their survival – these springs and soaks are termed "groundwater dependent ecosystems". Mangrove systems are even thought to be dependent on groundwater. Some of these groundwater dependent ecosystems include world renowned sites such as the Ramsar-listed Mandora Salt Marsh, however there are many more that are known but for which traditional or scientific knowledge has not been documented.

Groundwater ecosystems are thought to contain unique biodiversity values containing rare or endemic fauna (stygofauna). Some preliminary studies have been undertaken in the East Kimberley (Ord River Irrigation Area and Argyle minesite) looking at the stygofauna, in an attempt to understand the biodiversity of these ecosystems. Four of the eight bores investigated in the Ord River Irrigation Area were found to have stygofauna present. At the Argyle mine sixty five sites, including three springs, were sampled. Of these, 17 samples yielded stygofauna.

The Canning-Kimberley Groundwater Area covers the entire Kimberley region. It was proclaimed in 1997 under the *Rights in Water and Irrigation Act 1914* to protect public water supplies. Broome and Derby also have proclaimed Groundwater Areas. The majority of the Kimberley hydrogeology is fractured rock, with a small area north of Kununurra and the area around Broome, Cape Leveque and south of Fitzroy Crossing sedimentary basin.

Groundwater ecosystems are culturally significant either in spiritual relationships or through contemporary traditional usage. "We have to look after this water. If the water go, everything will be finished. Life gone.

Spirit gone. People gone. The country will have no meaning." (Interview with John Dudu Nangkiriny, Bidyadanga, 8/10/99 quoted from Ngapa Kunangkul, Sarah Yu (see below).

Literature on Kimberley water ecosystems, including groundwater and groundwater dependent ecosystems is scarce. However, groundwater is widely used in the Kimberley for domestic, stock, irrigation, mining and other purposes. Irrigated agriculture developments using groundwater currently operate near Broome, Derby and Kununurra, as well as trial areas on several pastoral stations and at Beagle Bay community. A number of mines in the Kimberley utilise mine processes and groundwater for accommodation supplies. The Department of Environment manages the protection and use of the resource.

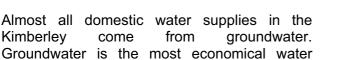




Figure 33 – Kimberley watering point

supply option for many remote towns and communities. Public Drinking Water Supply areas have been proclaimed over urban groundwater supplies for Kununurra, Halls Creek, Derby and Broome.

The potential of the resource has not been fully scoped. The fractured rock areas are unlikely to be able to support high yields for substantial industry or irrigation use. The sedimentary basin aquifer may have future potential for uses such as expanded irrigation or aquaculture. However, information on the risks to endemic species and groundwater systems due to abstraction has not been undertaken. With such limited scientific

research, there is minimal understanding of what can be reallocated away from the environment for other uses.

The health of the groundwater ecosystems including biodiversity maintenance, groundwater levels and quality are all important for the continuing use of this water resource. Other associated issues with groundwater use include the impacts on biodiversity from broad scale clearing and irrigated agriculture such as species and habitat loss, erosion, salinity and pesticide contamination.

Groundwater de-watering infrastructure exists at some mine sites and in the Ord River Irrigation area in an attempt to lower the static water level.

DRAFT Table 13 - 1.2.3 GROUNDWATER
Resource Condition Targets
RCT21: Groundwater levels at agreed reference bores meet levels set for the Kimberley by 2020 with benchmarks set by 2006
RCT22: Groundwater quality at agreed reference bores meet levels set for the Kimberley by 2020 with benchmarks set by 2006

RCT23: Maintain or improve groundwater diversity at priority sites by 2015, with benchmark information established by 2006

					•	
Recom	Recommended Actions/ Management Targets	Focus	Performance Indicators/Actions	Potential Partner Groups	Links to other targets	Priority
Benchm	Benchmark & Monitoring				0	
H	W44. Continue to monitor water quality of	Ord	Evaluate trends, risks and levels	DoE, OIC,		
ſ	groundwater in and around the ORIA – on-going			DAWA		
•			Groundwater quality meet ANZECC guidelines			
$\odot$	W45. Implement options for groundwater level	Ord Regional	Guidelines developed	DoE, DAWA, OIC, OI W	L30	
)			Management plans in place for			
			groundwater system			
			management areas			
			No. of trials established			
<b>Ž</b>	W46. Groundwater diversity monitored and	Regional	Diversity monitored at	DoE, CALM,	RCT23	
	understood to develop benchmarks by 2006		representative sites	OIC		
On-Gro	On-Ground Actions					
€	W47. Investigate the use of treated effluent on ovals	Urban	Guidelines developed for treated	Water		
<b>ן</b>	and golf courses		effluent reuse	Corporation,		
D				Community,		
			Investigate the impact on effluent pond diversity	Shires		
Q	W48. Cap 50% of free flowing bores by 2010	Regional	Investigate the feasibility of	DAWA, Water		
<b>ן</b>			capping bores	Corporation, OLW		

DRAFT						
Ð	<b>W49.</b> Encourage the uptake of the State Governments initiatives to use grey water in townships and communities by 2007	Regional	Grey water used in towns and communities % of houses using grey water	Water Corporation, DoE		
£	<b>W50.</b> Manage mine dewatering to reduce changes to water regimes and associated vegetation from uncontrolled discharge by focusing on improvements to water use efficiency on site through best practice tools and water licences by 2010.	Regional	Mine dewatering managed	Mining companies, DoE		
Instituti	Institutional Framework, Planning and Policy					
	W51. Water Allocation Plans developed and finalised for all surface and groundwater - as required	Regional	Identify local plans and respective time frames	DoE	W22	
			Environmental requirements for all surface and groundwater a priority when developing plans			
£	W52. Ensure the monitoring of groundwater wells through licensing of bores by 2010	Regional	Audits conducted on bore licences	OIC		
Educat	Education and Awareness					
<u></u> %00	W53. Empower local communities to participate in defining values of groundwater systems, and communicating those values by 2007	Regional	Participation of community in groundwater management	DoE, Community	RCT23	
	5		Identify the cultural, social and biodiversity values of groundwater			
$\textcircled{\textbf{O}}$	<b>W54.</b> Develop education package for Waterwise management and use of bore water from wells by 2008	Urban	Education delivered	DoE		

### **1 3. BIODIVERSITY**

### **Aspirational Target**

The cultural, social, environmental and economic choices we make are integral to maintaining the diversity of plant and animal species by 2020.

The northern and western part of the Kimberley comprises marine plains, mangrove creeks, coastal dunes with vine thickets and mound springs with monsoon forest. Further inland red and black soil plains with savanna woodlands dominate the landscape intersected by sandstone and limestone ranges with a network of permanent springs and riparian zones supporting an outstanding diversity of native plants, animals and ecosystems. Large areas of the region, especially the north-western margins, are still intact and essentially uninhabited. The proportion of threatened and endemic species is high. 126 endangered fauna species, four declared rare and 132 priority listed flora species, 11 threatened ecological communities and a further 46 communities at risk have been listed within the Kimberley. In addition there are four wetlands of international

significance, listed on the Ramsar convention, 21 nationally important wetlands and 7 wetlands of subregional significance (see Appendices 5.3, 5.4,5.5).

The Region includes the North Kimberley, Central Kimberley and Dampierland and parts of the Victoria Bonaparte and Ord Victoria Plain, Interim Biogeographic Regions of Australia (IBRA). IBRA regions represent a landscape based approach to classify the land surface from a range of continental data on environmental attributes.

The **North Kimberley** bioregion is identified as an Australian Biodiversity Hotspot (DEH), based on species richness, a high presence of threatened and endemic species and a high level of threats to species and ecological communities. A sunken coastline with extensive coastal archipelagos presents an opportunity to



Figure 34 – Ornate Frog

protect intact ecosystems on islands. Mound springs, swamp rainforests and rainforests on laterite and volcanics, including the largest single rainforest patch in the Kimberley, support a unique biodiversity. Many animals of special interest have been recorded such as the Golden Bandicoot (*Isoodon auratus*), the Scaly-tailed Possum (*Wyulda squamicaudata*), the Monjon (*Petrogale burbidgei*), the Nabarlek (*Perodorcas concinna*) and the Golden-backed Tree-rat (*Mesembriomys macrurus*).

The geology of the **Central Kimberley** bioregion includes shales, granites, sandstones, extensive areas of dolerite outcropping and volcanics. The exposed folding of the rock strata within the King Leopold Ranges is a unique geological feature. Extensive woodland savannas with tussock and hummock grasslands dominate this region.

The **Dampierland** bioregion comprises patches of rainforests, coastal vine thickets, mangrove communities, large floodplains at Camballin, a cave system in the Lawford Ranges, extensive mudflats at Roebuck Bay and Eighty Mile Beach supporting an enormous number of migratory birds and the stranded remnants of a Devonian barrier reef system including Geikie Gorge, Windjana Gorge and Tunnel Creek. Tunnel Creek is an important location for bat colonies and the only known example in Western Australia of a river passing through a range via a cave. Extensive Pindan woodlands dominate large areas of this bioregion.

The Ramsar listed wetlands of the Ord Floodplain and Lake Kununurra are situated within the **Victoria Bonaparte** bioregion. An extensive mangrove community of the False Mouths of the Ord, mound springs

with rainforest and the Devonian reef system of the Ningbing Range with an extensive cave system and rainforest patches are some of the rare features of this region.

Purnululu National Park, world heritage listed in July 2003 and famous for the unique structure of the Bungle Bungle range, is part of the **Ord Victoria Plains** bioregion. Permanent springs supporting remnant rainforest vegetation in the Osmond ranges, the enormous, man-made freshwater Lake Argyle and unique geological formations within the Halls Creek Fault are also within this region.

### Gaps

Significant data gaps exist within natural resource mapping and flora and fauna surveys. This means that ecological many species and communities have not yet been described and the conservation status of others is unknown. Soil and environmental geology maps do not vet exist at a finer scale than 1:250 000 scale. A much finer scale is needed for vegetation and regional ecosystem mapping. No systematic flora and quadrat based fauna sampling data across the region exists as a basis for modelling species distribution and status.

### Threats

The existing reserve system is biased towards unproductive habitats, so that majority of ecosystems the are unreserved within most bioregions. There is reasonable evidence about a of species and continuina loss changes to assemblages at а

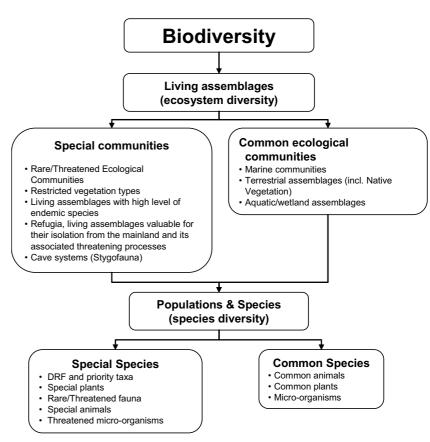


Figure 35 – Biodiversity Hierarchy

landscape level due to threatening processes like changed fire regimes, feral animals, exotic weeds and grazing pressure.

In recent history the frequency, extent and intensity of fires has increased on a broad landscape level. This change in fire regime has a significant impact on many vegetation communities, changing their species composition and reducing habitat size and quality for many animals. The range of numerous plant and animal species is now reduced and often restricted to fire protected areas.

Introduced predators like feral cats pose a serious threat to native wildlife. Many smaller mammals and lizards have lost large areas of their shelter habitat, like large Spinifex tussocks and vegetation thickets, due to changed fire regimes and grazing pressure and are therefore an easy target for predators. Habitat loss has also critically reduced the range of many medium and larger sized mammals. With the inevitable arrival of the cane toad, native fauna will be faced with another major threat to their survival.

Exotic weeds are posing a major threat to many vegetation communities. Seeds are often spread by birds, grazing animals and waterways, enabling introduced weed plants to spread quickly and colonise even very remote and hardly accessible areas.

There is general agreement that climate change will impact on the biodiversity of the region, but to what extent it is unknown. Will species adapt to the changes, or does a slight change in climate impact dramatically on specific species?

### **Biodiversity 'Hotspots'**

Many land holders understand the importance of conserving biodiversity and representative land systems. The biodiversity hotspot program will provide an opportunity to increase areas managed specifically for biodiversity conservation.

Action is being taken through regional funding from the Australian Government's Natural Heritage Trust. Examples of conservation action being undertaken in hotspots are:

- # habitat protection for endangered species
- # improvement of knowledge of fire management practices
- # research into the impacts of and control measures for feral animals and weeds
- # supporting private landholders in protecting biodiversity

### 'Land for Wildlife'

Land for Wildlife is a voluntary property registration scheme. By registering in the scheme, landholders show their interest in managing areas for wildlife on their property, alongside their other land management objectives.

The Land for Wildlife scheme is free to join and is not legally binding. On sale of the property, the registration ceases - although the new owners can join the scheme if they wish.

Land for Wildlife supports people who want information about wildlife management on their property. It also allows landholders to share their experiences with other land managers. If you register, you gain:

- # access to education programs and activities
- # information about wildlife management
- # information about the role of wildlife and native vegetation in controlling pest species, provide shade and shelter, manage salinity and control wind and water erosion
- # links and contacts with like-minded people
- # notes and news on particular management issues and ecology
- ∉# 'Land for Wildlife' signs

### **Existing NRM actions**

- ∉# Threatened species recovery plans including the Gouldian Finch Recovery Plan, the Recovery Plan for the Greater Bilby and Action Plans for Australian Bats, Birds, Marsupials and Monotremes and Reptiles
- ∉# Pastoral lease inspection
- # The Western Australian Rangelands Monitoring System (WARMS)
- # Concerted and coordinated effort by the Department of Agriculture in the control of Donkeys
- ∉# Land Conservation District Committees (LCDC) providing a venue for discussion on conservation matters and integration of land management activities

### NRM aims

- # Reverse degradation of natural ecosystems and the ongoing loss of habitat
- # Identify, protect and better manage threatened species and ecological communities
- # Identify and control the impact of feral animals and exotic weeds on ecological communities
- # Develop and implement biodiversity driven approaches to fire management strategies, avoiding frequent, broad scale, hot, late dry-season burning at a landscape level
- # Improved communication between all stakeholders
- ∉# Involvement and capacity building within all stakeholder groups



Figure 36 – Flowering Kapok Tree

## **1.3.1 LIVING ASSEMBLAGES**

All freshwater mound springs and permanent soak systems clearly exhibit an array of vegetation assemblages and are gradually being studied to determine the level of fauna and flora complexity.

Eighty Mile Beach, Roebuck Bay, Lakes Argyle and Kununurra and the Ord River Floodplain are wetlands of international significance, listed on the Ramsar convention. The extensive coastal mudflats in Roebuck Bay, supporting an enormous number of migratory birds, have also been listed as a Threatened Ecological community.

Threatened Ecological communities include also vine thickets on coastal sand dunes of Dampier Peninsular, rainforest swamps of Theda Soak, Walcott Island and Roe River and organic mound springs of Dragon Tree Soak, Bunda Bunda, Big Springs, Black Spring, North Kimberley mounds and Mandora.

# Table 14 - 1.3.1 LIVING ASSEMBLAGES

## **Resource Condition Targets**

RCT24: Reduce the rate of loss of habitat for native species measured by existing surveys by 2010, with benchmarks to be developed by 2006.

RCT25: Threatened Ecological Communities are showing positive trends in condition by 2010

Recom	Recommended Actions/ Management Targets	Focus	Performance Indicators/Actions	Potential Partner Groups	Links to other targets	Priority
Benchm	Benchmark & Monitoring					
	<ul> <li>B1. Ecosystem health indicators developed</li> <li>and reference sites identified by 2006</li> </ul>	Regional	Indicators developed	CALM	RCT24	
D	<b>B2</b> . Biodiversity priority areas identified through community based processes and management plans developed by 2007	Regional	No. of areas identified	CALM, Community	L55	
E.	<b>B3.</b> Regional monitoring systems for biodiversity priority areas, identified in Biodiversity Audit 2002 in place by 2010	Regional	No. of monitoring sites in place	CALM, DEH		
<b>K</b>	B4. Weed and pest occurrences identified and mapped in an accessible data base by 2008	Regional	Database developed is accessible to all organisations and land managers	CALM, DAWA, Fire Management Project	۲4	

DRAFT Kimberley NRM Plan, December 2004

CALM, W7, L18, Greenhouse W38 Office		CALM, DoF, CM24, B6, Land W24 managers,	Community, Aboriginal communities.	DoF		DAWA,			DAWA, Fire L10 Management Project, Land Managers, Shires, Department of Defence,	FESA, CALM	Biodiversity	Advisory Group, Land	managers		CALM, KLC, B2 KALACC. DoF
Greater understanding of the impact G G Or		eserves established entative areas cleared of feral	Co At Representative areas of the Kimberlev Co	2	Identify and support two new water based Indigenous Protected Areas (IPAs).	ed	e erosion		No. of implemented fire management D, plan M. Pr Pr O O	Pronzistion of management alone that D		grazing, tire management and weed Gontrol G	Etewardship programs established		Management of Conservation Land C/ done in partnership with Indigenous K/ communities Do
Regional		Regional				Regional		-	Regional	North	Kimberley				Conservation Land
<b>B5</b> . Assess impacts of climate change on biodiversity by 2012	On-Ground Actions	B6. Comprehensive and representative conservation reserve systems (including formal reserves, off-reserves and Indigenous	Protected Areas) expanded across the region by 2015			<b>B7.</b> Criteria developed to identify high risk	the maintenance and improvement of riparian		<b>B8</b> . 70% of land managers are implementing approved and endorsed fire management plans by 2009	B0 Stowardshin navmants for Traditional	Owners, land holders and land managers in	the North Kimberley Blodiversity Hotspot are agreed upon in a consultative way and	implemented by 2005	Institutional Framework, Planning and Policy	<b>B10.</b> Conservation Land management is done in partnership with Traditional Owners and community groups by 2008
	On-Gro	E.				Ħ	<b>]</b> • •			2	00%			Institutic	%0

Continue to educate the community on identification and removal programs - identification and removal programs - identification and removal programs on the importance Education programs on the importance springs and mound springs oped and accessible to land managers oped and accessible to land managersDAWA, Shires, Shires, CALM, Land and fencedDAWA, Shires, Shires, CALM, Land managersEducation programs on the importance tands, springs and mound springs oped and accessible to land managersRegional not fencedIncrease number of springs protected managersDAWA, Shires, CALM, Land managersEducation programs on the use of so species in gardens and parks by 2006 ire management practices by 2006Regional fencedIncrease in number of native trees fence, No of fence, DIAShires, Shires, DIASource and distribute information on ire management practices by 2006Regional fire information on websitesCALM fence, DIASource and distribute information on ire management practices by 2006Regional fire information on websitesCALM for ALTGueDocument cultural and traditionalRegional fire information on websitesManagersGueDocument	DRAFT Educati	DRAFT Education and Awareness					
ucation programs on the importance dds, springs and mound springs and mound springs ed and accessible to land managers ed and accessible to land managersRegional fencedCALM, Land managersed and accessible to land managers 	<b>E</b>	<b>B11.</b> Continue to educate the community on weed identification and removal programs – on-going	Regional	Education programs developed	DAWA, Shires, CALM	L20	
ucation programs on the use of species in gardens and parks by 2008Regional hore and distribute information on RegionalRegional Funce and distributed / Educational programs in place / No of EESA, 	T)	<b>B12.</b> Education programs on the importance of wetlands, springs and mound springs developed and accessible to land managers by 2008	Regional	Increase number of springs protected and fenced Ecological communities protected	CALM, Land managers		
urce and distribute information on Regional Regional Fegnologies accessing regularly fire Regional Fire Project, DIA for ALT estate actional and traditional regional Fire Project, DIA for ALT estate actional and traditional Regional Regional Regional Fire Project, DIA for ALT estate actional and traditional Regional	Ę	<b>B13</b> . Education programs on the use of natives species in gardens and parks by 2008	Regional	Increase in number of native trees	Shires, CALM	B11	
cument cultural and traditional Regional Knowledge is transferred ge to be transferred across nity to facilitate NRM outcomes by		<b>B14.</b> Source and distribute information on best fire management practices by 2006	Regional		CALM, FESA, Regional Fire Project, DIA for ALT estate	B25, L10	
Document cultural and traditional Regional Knowledge is transferred ledge to be transferred across nunity to facilitate NRM outcomes by	Cultura	l Heritage					
	$\odot$	<b>B15.</b> Document cultural and traditional knowledge to be transferred across community to facilitate NRM outcomes by 2005	Regional	Knowledge is transferred	KLC, KALACC, KLRC		

### **1.3.2 SPECIES**

Many endangered and threatened species like the Bilby, the Gouldian finch and medium sized mammals are affected by changed fire regimes and grazing pressure operating at a broad landscape scale. Wetlands and sandstone communities may provide some protection of fire and often display high species and ecosystem diversity. Rainforests with their distinct vegetation associations are resource centres for a large variety of fauna, either directly linked to rainforests or dependant on them in some aspects.

This could be in form of property management plans that include areas managed for conservation or land stewardship over and above normal land management responsibilities and promoting active management of Incentive programs, through lease agreements or voluntary management agreements, may pose an opportunity to expand land managed with a conservation focus outside the existing formal reserve system. and with high biodiversity values.

Figure 37 – Magnificent Tree Frog

## Table 15 - 1.3.2 SPECIES

## **Resource Condition Targets**

RCT26: Maintain or improve diversity and condition of native species and ecological communities as measured by existing surveys by 2015, with a need for more comprehensive information to be developed by 2006

RCT27: Distribution and abundance of threatened species (World Conservation Union - IUCN) are maintained or improved by 2025

Recom	Recommended Actions/ Management Targets	Focus	Performance Indicators/Actions	Potential Links Partner Groups other target	Links to other targets	Priority
Benchm	Benchmark & Monitoring					
A A A A	🏂 🖪 B16. An accessible database developed	Regional	Species identified and documented on CALM, Fire	CALM, Fire	RCT26	
	identifying native species populations and distribution by 2006		a database	Management Project		
) (	B17: Current knowledge and understanding of Regional	Regional	Improved involvement and awareness		RCT26	
	common native species is improved and more	1	by local people	Management		
	accessible by 2015			Project,		
				community		

DRAFT	<b>B18.</b> Identify key threatening processes on native species by 2008	Regional	Plans developed to mitigate against threats	CALM		
A.	<b>B19.</b> Increase research (scientific and ethno- ecological) into population status, pressures and protection mechanisms for threatened species listed under state legislation and National EPBC Act by 2006.	Regional	Greater understanding developed	CALM, DEH		
On-Gro	On-Ground Actions					
E	<b>B20</b> . Innovative control methods for halting entry into the Kimberley, and reducing the extent of cane toads by 2006	Regional	Trial innovative control methods for halting cane toad entry into the Kimberley	CALM, DoE. TWA, Shires, Universities		
		-				
C.	<b>B21</b> . Removal of invasive weeds from residential communities and reward use of native plants – on-going	Kegional	Examples include Neem and Leuceana Area of weed removed	Shires, CALM, DAWA	B22 L64	
T,	<b>B22.</b> Weed management plans are developed and implemented by 50% of land managers by 2010	Regional	% of managers with weed plans	DAWA	L13	
T.	<b>B23.</b> Weed management implemented by remaining 50% of land managers by 2015	Regional	% of managers with weed plans	DAWA	L13	
T)	<b>B24.</b> Develop and implement incentives that promote active management for biodiversity conservation outcomes on priority off-reserve land by 2005	Regional	Preparation of management plans that identify removal of stock, uncontrolled grazing, fire management and weed control Stewardship programs established	DEH, CALM, Biodiversity Advisory Group, Land managers		
No.	<b>B25.</b> Increase knowledge of best fire management practices for endangered and threatened species by 2008	Regional	Development of recommendations for best fire management practices with a focus on biodiversity conservation	CALM, Fire Management Project, community, FESA	B14, L10	
Instituti	Institutional Framework, Planning and Policy					
T.	<b>B26</b> . Management plans developed and implemented for four threatened species in	Regional	No. of management plans developed	CALM		
N.	the region by 2007		Endangered and vulnerable species breeding programs underway if			

DRAFT Kimberley NRM Plan, December 2004

			feasible		-
<b>B27</b> . Public awareness campaign on weed Reg and pest identification, potential impacts and appropriate control methods implemented by 2007	Keg	Kegional	No. of brochures developed Media campaign	DAWA	
<b>B28.</b> Education programs on the benefits of local native species in gardens and parks by 2008	Re	Regional	Education programs implemented	Shires	B21
B29. Education programs on Cane Toad Ea identification implemented throughout the Ki Kimberley - 2005	К Кі	East Kimberley	Brochure, signage, forums run	DAWA, CALM, DoE	
B30. Expansion of freshwater sawfish Ca community education and scientific research Gu undertaken in the King Sound and Cambridge So Gulf systems by 2006	Ca Gu Soi	Cambridge Gulf, King Sound	Sawfish recognised as a threatened species in WA	KLC, DoE, KLRC, Universities	
B31. Develop and distribute information on keet fire management practices with a focus on biodiversity conservation by 2006	Re	Regional	Educational programs in place No of publications distributed	CALM, FESA, Regional Fire Project, DIA for ALT estate	L10
<b>B32.</b> Undertake long term collaborative programs, linking traditional and science knowledge, to assist in the recording of and transfer of traditional knowledge – on-going	Re	Regional	Traditional land management knowledge is maintained	KLC, KLRC, ILC, KAPA	

### 1.3.3 AIR

Air quality continues to be a key environmental concern for the community. Research has clearly shown that air pollution, depending on its nature and concentration, can adversely affect human health and the environment.

Pollutants are emitted to the air from various sources. These include the combustion of wood and fossil fuels (e.g. coal, petrol emissions of and diesel), hydrocarbons from oil and gas refining, odours from industrial processes intensive or agriculture, transport networks, planes for tourism and dust associated with mining or land clearing. When these emissions are discharged during periods of poor dispersion, or conditions conducive to smog formation, episodes of poor air quality may result

Figure 38 – The frequency of fires impact on air quality

Regional areas of WA can also experience poor air quality at times. Pollution can be caused by natural sources like bushfires and windblown dust, or by man-made sources such as industrial facilities and hazard reduction burns.

### Table 16 - 1.3.3 AIR

## **Resource Condition Target**

RCT28: Air quality is within International Standards for human use across the Kimberley by 2020

Reco	Recommended Actions/ Management Targets	Focus	Performance Indicators/Actions	Potential Partner Groups	Links to other targets	Priority
Bench	Benchmark & Monitoring					
si al	A1. Document the impacts of fire on air quality by 2007	Regional	Report impacts	Shire, Fire Management Project, DoE	L10	
	A2. Document the impacts of fire on tourism by 2007	Regional	Report impacts	Tourism Industry, Shires, Tourism WA, CALM		
淡田	A3. Alternative sources of transport fuels are investigated by 2008	Regional	Report on alternative fuel developed	Industry, DoTARS		
On-G	On-Ground Actions					
	A4. Best Management Practice guidelines developed for sugar cane burning in the ORIA by 2005	Ord	Guidelines developed	Industry, KPIA		
Ŵ	A5. Best practice fire regimes are implemented by 70% of land managers throughout the Kimberley by 2009	Regional	% of land managers who have best practice fire regimes	Fire Management Project, Land managers	٢1	
Institu	nstitutional Framework, Planning and Policy					
淡田	A6. Develop options and appropriate guidelines for the use of green sugar cane harvesting by 2006	Ord	Options and guidelines developed	Industry, KPIA		
G) X	A7. Assess impacts of climate change on air quality by 2012	Regional	Campaigns developed	AGO, Industry		

### 2. DESERT COUNTRY

The Region includes parts of the Tanami and Great Sandy Desert Interim Biogeographic Regions of Australia (IBRA). Paruku Indigenous Protected Area (IPA) was established in September 2001 and is situated within the **Tanami** bioregion, including the Lake Gregory system, a potential Ramsar wetland site. Within the **Great Sandy Desert** bioregion lays the very complex and diverse wetland system associated with the Mandora Marsh area. It features the most inland distribution of mangroves and a salt creek. Dragon Tree Soak and several mound springs and permanent pools are of particular importance within the desert environment.

The Paruku region is an Indigenous Protected Area (IPA). Through this program, Indigenous landowners are being supported to manage their lands for the protection of natural and cultural features in accordance with internationally recognised standards and guidelines for the benefit of all Australians.

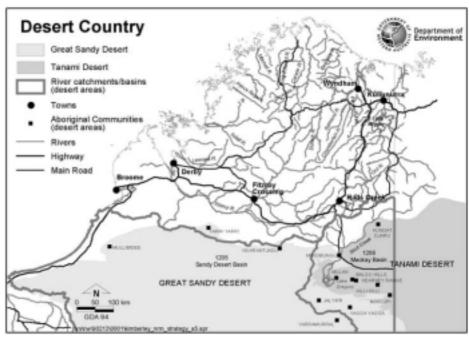
The Paruku IPA was established in September 2001 and covers 434 600 hectares, including a potential Ramsar Site, south of Halls Creek. It was the first IPA declared in WA and the 15<sup>th</sup> in Australia. The Paruku IPA provides an opportunity for the Aboriginal Traditional Owners to protect their places of cultural significance, to develop an ecologically sustainable pastoral enterprise, and to conserve the Paruku wetlands.

Apart from specific survey work there has been no systematic review of biodiversity resulting in a lack of adequate data on the

condition of this region. Widespread vegetation types exist and are affected by widespread threats such as changed fire regimes. Little is known on the status of critical weight range mammals. There is reasonable evidence about continuing loss of species and changes to assemblages at a landscape level.

Action is required to identify in detail existing more biodiversity and threatening processes, like changed fire regimes, exotic weeds, feral animals uncontrolled and grazing, and develop to appropriate management practices. A priority will be the

need to identify and implement appropriate fire regimes. The next most important may well be



### Figure 39 – Desert Country region

predation of fauna by cats. This calls for practical management research, an improved implementation of existing legislation and better coordinated efforts between Government agencies, Traditional owners and the wider community.

$\vdash$	
ц	
⋧	
Ъ	
-	

### 2.1 LAND

### Table 17 - 2.1 LAND

### **Aspirational Target**

RCT29: Establish baseline information for condition of country by 2006

Recomn	Recommended Actions/ Management Targets	Focus	Performance Indicators/Actions	Potential Partner Groups	Links to other targets	Priority
Benchm	Benchmark & Monitoring					
	L71. Local and historical knowledge mapped/documented so as to include traditional land management across	Desert Country	Identify the most appropriate way to monitor rangeland condition	KLC DAWA	RCT29	
)	Desert Country by 2006		Establish a series of monitoring points across the region			
On-Grou	On-Ground Actions					
%n	L72. Develop and implement a strategic	Desert	Extent of vehicle activity impacting on	DAWA, KLC,		
))	access management plan that limits the number of roads required to access	Country	sand dune integrity	ILC		
	country by 2008		No. of tracks closed			
	L73. Develop an Indigenous Ranger program for desert country in priority	Desert	Enhance surveys of desert country	KLC, CALM		
	areas by 2007		No. of Indigenous Rangers			
E	L74. Develop a strategy for weed and feral animal control in the Desert Country by 2010	Desert	Areas fencing for stock and feral animal control	DAWA, Communities	۲1	
$\textcircled{\textbf{o}}$	L75 Establish sustainable harvesting protocols for subsistence and commercial use by 2010	Desert	Protocols developed	KLC		
Institutio	Institutional Framework, Planning and Policy					
%00	L76. MoU between Aboriginal people and station people developed to define access	Desert	No. Of Memorandum of Understanding developed and signed	KLC, KALACC	L72	

DRAFT					
	to places and working together to look after country by 2008				
÷,	<ul> <li>L77 Implement a waste management</li> <li>plan by 2007</li> </ul>	Regional	Plan developed and implemented	Shires, Communities	
$\odot$	L78. Undertake long term collaborative programs, linking traditional and science knowledge, to assist in the recording of and transfer of traditional knowledge – on-going	Desert	Traditional land management knowledge is maintained	KLC, KLRC, ILC, KAPA	
Educati	Education and Awareness	Desert			
	<b>L79</b> . Best Practice fire regimes developed by 2006 and adopted by 70% of communities and land managers by 2012	Desert	% using best management practice fire regimes	DAWA,FESA, CALM, Fire Management Project	٢2

### 2.2 WATER

### Table 18 - 2.2 WATER

## **Resource Condition Target**

RCT30: Understand flow quantities, and level and pattern of flow needed for ecosystem health in ephemeral creeks, springs, seasonal lakes and rock holes by 2020

RCT31: Maintain waterbird species diversity and numbers at desert wetlands by 2010, as recorded by current surveys

Recom	Recommended Actions/ Management Targets	Focus	Performance Indicators/Actions	Potential Partner Groups	Links to other targets	Priority
Benchr	Benchmark & Monitoring					
	W55. Best Management Practice Guidelines developed for the management and provision of water guality/guantity specific for Desert Country	Desert	Investigate and document fauna changes (ecological impacts) associated with increased water points	DoE, Communities	RCT30	
	by 2008		Identify impacts on desert water systems, current and projected usage including irrigation			
			Traditional Owners and land mangers working collaboratively in the development of management plans			
On-Gro	On-Ground Actions					
£	W56. Best Management Practice Guidelines implemented for the management and provision of water	Desert	Investigate and document fauna changes (ecological impacts) associated with increased water points	DoE, Communities		
	quality/quartity specific for Desert Country by 2008		Look at alternative off-site watering points			
			Control access to waterholes and dams			
f	W57. Increase Aboriginal peoples participation in managing, rehabilitating	Desert	Aboriginal people managing waterholes	DoE, Communities		
,	and nooking and waternoies - on-going					

DRAFT						
Instituti	Institutional Framework, Planning and Policy					
K	W58. Community water quality monitoring	Region	No. of schools and groups monitoring water	DoE, KLC		
ſ	programs established within schools –	al	quality			
•	ribbons of blue					
Educat	Education and Awareness					
	W59. Map recreational localities and	Desert	Areas identified	Tourism WA,		
y	identify high use areas through culturally			North West		
	appropriate community input, to develop			Tourism,		
	management plans for tourist areas by			Communities		
	2010					
%	W60. Undertake long term science and	Desert	Maintain and increase the transfer of traditional	Communities,	L78	
	cultural collaborative programs to assist in		land management knowledge	KLRC, KLC		
	the recording of and transfer of traditional					
	knowledge relating to water hole					
	management – on-going					

## 2.3 DESERT BIODIVERSITY

# Table 19 - 2.3 DESERT BIODIVERSITY

## **Resource Condition Target**

RCT32: Maintain or enhance diversity and condition of native species and Threatened Ecological Communities by 20% by 2020, with benchmarks developed by 2006

Recom	Recommended Actions/ Management Targets	Focus	Performance Indicators/Actions	Potential Partner	Links to other	Priority
				Groups	targets	
Benchn	Benchmark & Monitoring					
	<b>B33.</b> Establish current desert condition through appropriate survey techniques by 2008	Desert	Target developed	DAWA, CALM	RCT32	
On-Gro	On-Ground Actions					
	<b>B34</b> . Research and experimentation to identify sustainable use for a range of bush products completed by 2008	Regional	Marketing of bush foods established if feasible	KLC		
The second secon	<b>B35</b> . Undertake flora and fauna surveys to improve knowledge of biodiversity values across poorly	Desert	Monitoring program established	CALM, Communities.	B1	
S)	documented areas of Desert Country by 2007		Collation of traditional knowledge systems and	KLRC, DIA, KLC, KALACC,		
				Lanurouers, Universities		
$\odot$	<b>B36.</b> Develop protection policies and strategies for Intellectual Property by 2006	Regional	Policies developed	KLC, KALACC		
Ĩ,	<b>B37</b> . Reintroduction of missing animals – management programs developed in conjunction with cat and fox control by 2020	Desert	No. of animals introduced	Communities, CALM		
No.	<b>B38.</b> Develop and implement appropriate fire management practices for Spinifex country by 2010	Desert	Guidelines developed	Kimberley Fire Project, DAWA, FESA, CALM	L7	
Instituti	Institutional Framework, Planning and Policy					

ModelB40. Survey and identify priority areas for futureRegionalNo. of areas identifiedCALM,Education by 2010conservation by 2010Education and AwarenessNo. of areas identifiedCALM,Education and AwarenessB41. Connection to Country understanding developedNo. of brochures developedKLCL43Education and AwarenessB42. Tourism training programs developed andNo. of training programsIAEE, Tourism WAL43Education to Country understanding developed andRegionalNo. of training programsIAEE, Tourism WAL43Education to country understanding programs developed andRegionalNo. of training programsIAEE, Tourism WAL43Education to country understanding programs ration programs ration programs - learn and be educated on tourRegionalNo. of training programsIAEE, Tourism WAL47Mentoring programs - learn and be educated on tourRegionalNo. of training brograms businessesNo. of training brograms businessesNo. of training brogramsNo. of training brogramsNo. of training brogramsNo. of training programsNo.	DRAFT	R B39. Investigate tourism options for Desert Country by 2006	Desert	Report on options available	Tourism WA, Industry		
tion and Awareness       tion and Awareness         B41. Connection to Country understanding developed       Regional       No. of brochures developed       KLC         by 2007       B42. Tourism training programs developed and       Regional       No. of training programs       TAFE, Tourism training programs         B42. Tourism training programs developed and       Regional       No. of training programs       TAFE, Tourism WA         B43. Tourism training programs developed and       Regional       No. of training programs       TAFE, Tourism WA         B43. Establish link with other tour businesses,       Regional       Mentoring – adopt 5       DPI, Dept.         Mentoring programs – learn and be educated on tour       Mentoring – adopt 5       DPI, Dept.       Tourism & A         Mentoring programs – learn and be educated on tour       Indigenous tourism businesses       Tourism & A       Tourism & A         Mentoring programs – learn and be educated on tour       Mentoring – adopt 5       DPI, Dept.       Tourism & A         Mentoring programs – learn and be educated on tour       Mentoring – adopt 5       DPI, Dept.       Tourism & A         Mentoring programs – learn and be educated on tour       Mentoring – adopt 5       DPI, Dept.       Tourism & A         Mentoring programs – learn and be educated on tour       Mentoring + adopt 6       Mentoring       Mentoring + adopt 6	E.	<b>B40.</b> Survey and identify priority areas for future conservation by 2010	Regional	No. of areas identified	CALM,		
B41. Connection to Country understanding developed by 2007       Regional       No. of brochures developed       KLC         B42. Tourism training programs developed and implemented by 2008       Regional       No. of training programs       TAFE, Tourism Industry, Undertaken         B43. Tourism training programs developed and implemented by 2008       Regional       No. of training programs       TAFE, Tourism Industry, Industry, Tourism WA         B43. Establish link with other tour businesses, management       Regional       Nentoring – adopt 5       DPI, Dept.         Mentoring programs – learn and be educated on tour management       Mentoring – adopt 5       DPI, Dept.       Dept.         Mentoring programs – learn and be educated on tour management       Mentoring – adopt 5       DPI, Dept.       Dept.         Mentoring programs – learn and be educated on tour management       Mentoring – adopt 5       DPI, Dept.       Dept.         Mentoring programs – learn and be educated on tour management       Mentoring – adopt 5       DPI, Dept.       Dept.         Mentoring programs – learn and be educated on tour       Mentoring – adopt 5       DPI, Dept.       Dept.         Mentoring programs – learn and be educated on tour       Mentoring – adopt 5       DPI, Dept.       Dept.         Mentoring programs – learn and be educated on tour       Mentoring – adopt 5       DEME       DEME         Mentoring program	Educat	ion and Awareness					
B42. Tourism training programs developed and implemented by 2008Regional undertakenNo. of training programsTAFE, Tourism industry, Tourism WAB43. Establish link with other tour businesses, Mentoring programs - learn and be educated on tour managementRegional Mentoring - adopt 5DPI, Dept. DPI, Dept. Tourism WAB43. Establish link with other tour businesses, Mentoring programs - learn and be educated on tour managementRegional Mentoring - adopt 5DPI, Dept. Tourism WAB44. Develop management action priorities for heritage sites by 2010Mentoring programs established to get young people back onto Country and learn about their heritageCountry and learn about their heritage		<b>B41</b> . Connection to Country understanding developed by 2007	Regional	No. of brochures developed	KLC	L43	
B43. Establish link with other tour businesses, Mentoring programs - learn and be educated on tour managementRegionalMentoring - adopt 5DPI, Dept.Mentoring programs - learn and be educated on tour managementIndigenous tourism businessesIndustry, Tourism & Resources, Tourism WAMentoring programs - learn and be educated on tourEducated on tourIndigenous tourism businessesIndustry, Tourism & Resources, Tourism WAMentageEducated on tourEducated on tourIndigenous tourism businessesIndustry, Tourism & Resources, Tourism WAMentageEducated on tourIndigenous tourism businessesIndisenseIndisenseMentageEducated on tourIndigenous tourism businessesIndisenseIndisenseMentageEducated on tourIndigenous tourism businessesIndisenseIndisenseMentageIndisenseRegionalPrograms established to getKLCSites by 2010Sound people back onto Country and learn about theirIndia	P	<b>B42</b> . Tourism training programs developed and implemented by 2008	Regional	No. of training programs undertaken	TAFE, Tourism Industry, Tourism WA		
al Heritage al Heritage Heritage Regional Programs established to get young people back onto sites by 2010 Country and learn about their heritage heritage		<b>B43.</b> Establish link with other tour businesses, Mentoring programs – learn and be educated on tour management	Regional	Mentoring – adopt 5 Indigenous tourism businesses	DPI, Dept. Industry, Tourism & Resources,	L47	
al Heritage EB44. Develop management action priorities for heritage Regional Programs established to get young people back onto sites by 2010 Country and learn about their heritage heritage bereform about their heritage bereform about their heritage bereform beref	:				Tourism WA		
<b>B44.</b> Develop management action priorities for heritage       Regional       Programs established to get         sites by 2010       young people back onto       country and learn about their	Cultura	al Heritage					
	<u>%00</u>	<b>B44</b> . Develop management action priorities for heritage sites by 2010	Regional	Programs established to get young people back onto Country and learn about their heritage	KLC		

### **3. SALTWATER COUNTRY**

### **Aspirational Target**

Integrated and sustainable management of the marine environment to ensure the maintenance of the natural integrity and species diversity by 2050

The Kimberley coast is approximately 2,500 km in length and it is one of the most contorted of anywhere on the Australian coastline and its history is unique in every respect - geologically, biologically and culturally.

The coastal and marine resources of the Kimberley region are important from both an environmental and social/economic perspective. It is unique from a Western Australian perspective due its large tidal range, with a movement of up to 12m.

The inshore coastal areas contains habitats for important marine species such as turtle, dugong, ands

sharks. The area has some of the largest populations of these species left in the world. The coastline also offers many protected areas that are suitable calving grounds for humpback whales.

Access to the coastal area of the North Kimberley is restricted due to the rough terrain, which reduces the number of people who live or travel in the region although the number of visitors is on the increase. The coastline of the West Kimberley is more accessible and prone to public pressure.

The coast has important connections to about different 18 language groups of Aboriginal people that traditionally lived along the coast. Many of these groups still live in or near their traditional lands and rely on the coastal and marine resources for their sustenance and spiritual connection. This has not been



Figure 40 – The contorted Kimberley Coast

the case for many North Kimberley people due to logistics of living in the remote region and circumstances of history. Despite this disconnection the people of this region still have strong feelings to their country and have desires to reconnect with their homelands.

### Saltwater Country Coastal Project

This project is intended to conserve traditional knowledge pertaining to the use and future management of the Kimberley coastline from the Buccaneer Archipelago (north of Derby) to Wyndham.

The project targets coastline culturally significant to the traditional owners of the Kimberley coast and will compliment and effectively integrate into the larger NRM planning process currently underway in the Kimberley. This will be achieved by providing a better definition of indigenous coastal country and it's assets and documenting their associated values. The impact that current and future uses have or may have on these assets and values will also be defined. A series of suggested management actions to reduce the impacts of the threats on the assets will be detailed.

The project and its associated final document will significantly assist the traditional owners of the Kimberley coast in expressing their natural and cultural resource management planning aspirations and concerns to the wider community and NRM processes in the Kimberley region.

The regions coastal and marine resources have been classified into discrete areas by the Interim Coastal and Marine Regionalisation for Australia (IMCRA). This uses an ecosystem-based classification for marine and coastal environments, similar to the processes used for lans areas (IBRAS); These areas are:

Eighty Mile, Canning, King Sound, Kimberley, Bonaparte Gulf, Cambridge and Off-shore.

### **Eighty Mile Beach coast**

Almost all the Eighty-mile Beach consists of a white siliceous sand beach about 100 metres wide with a 0.5 metres drop to tidal mudflats on the western side. Sand dunes occur behind the beach. However, there are a few small bays where mud collects and mangroves have become established.

In terms of bird numbers, Eighty-mile Beach is the most important area for waders in north-western Australia It is especially important as a landfall for southwards-migrating birds. Around 500,000 birds are counted on the beach during annual surveys. These surveys have shown there can be large fluctuations from year to year due to seasonal variations. Based on counts taken during 1981-83, 98 and 01 the most abundant species are:

Species	1982*	1998**	2001**
Great Knot	161068	158082	169044
Red Knot	80700	24891	39679
Curlew Sandpiper	60510	2859	7984
Red-necked Stint	60035	16766	24005
Greater Sand Plover	41170	63482	64584
Bar-tailed Godwit	34267	110290	97403
Oriental Plover	18410	57619	41278
Red-capped Plover	15182	2512	3077
Grey Tailed Tattler	8466	10436	14647
Greenshank	5296	1738	2432
Terek Sandpiper	3000	7989	9820

\*Source: Watkins 1993

\*\*Source: Minton et. al. 2003

80 Mile Beach is mostly bounded by pastoral leases, which reduces public access to around 6 areas.

A feature of the area is the Mandora Salt Marsh, which consists of a number of spring fed fresh-water swamps. It is the most western portion of a palaeo-drainage system extending from the East Kimberley, through Lake Gregory to Eighty Mile Beach. Thus the springs in the Salt marsh date from the Holocene. The most spectacular of these is Mandora Soak, one of the Eil Eil Springs, which is a classical raised peat bog thought to be 7000 years old.

These springs drain into Salt Creek which is lined with mangroves that cover an area about 20-50 m wide and stretch over 5 km. It is not directly connected to the ocean but is possibly indirectly connected by an aquifer. Salt Creek contains the most inland mangroves that are isolated from the coast (by up to 40km) in Western Australia. The springs support unusual plant assemblages, however their principal conservation value is the seasonal presence of many wader birds

### Canning

This region runs from South of Bidyadanga to One Arm Point and it features rocky headlands, wide bays and v shaped creek systems. One of the key areas of coast is Roebuck Bay located adjacent to Broome, it holds a great diversity of cultural and natural heritage values for all peoples. Covering an area of approximately 66,000ha, a large area is comprised of intertidal mudflats with a rich diversity of marine life. The mudflats, together with big tides, mangroves, red cliffs and aqua blue water, makes Roebuck Bay a natural and visual wonder.

The invertebrate-rich tidal mudflats make the Bay an outstanding and internationally renowned shorebird location. Roebuck Bay is the first place many migratory birds land during their annual migration from breeding grounds as far away as Arctic Siberia. The sheer numbers of birds qualified the Bay for listing in 1990 under the international Ramsar treaty for the protection and wise use of wetlands.

Roebuck Bay has also been nominated to join the East Asian-Australasian Shorebird Site Network, as it is recognised as one of the three most important sites in Australia for shorebirds, both in terms of the number of shorebirds occurring there, and in terms of the number of shorebird species it supports in internationally significant numbers (Watkins 1993a). The Action Plan for the Conservation of Migratory Shorebirds in the East Asian-Australasian Flyway: 2001-2005 states under Action 7 that as a Network Site it is a priority to provide "...management planning information to all Network sites to promote the development of a management plan".

The species-rich faunal community of the intertidal mudflats of Roebuck Bay is recognised by CALM as a Threatened Ecological Community and listed as vulnerable. This listing will facilitate the preparation of a Recovery Plan or Interim Recovery Plan to ensure the ecosystem is maintained and managed appropriately. At present, no recovery plan exists.

There is increasing concern about appropriate management of the Bay, particularly in relation to shorebirds given the expansion of Broome to accommodate tourism as a major industry in the area. The shorebirds of Roebuck Bay are becoming increasingly vulnerable to the effects of expanding development in Broome and high visitor numbers to the Bay. The Roebuck Bay Shorebird Conservation Project proposes to raise community and visitor awareness of the importance of the Bay to shorebirds and to ensure appropriate management of the Bay to maintain the values for which it is admired (ecological, cultural, social, heritage and economic).

Other iconic areas and industries include Roebuck Bay, Cable Beach, Willie Creek, Cape Leveque, and Pearling. Access to areas is usually 4WD tracks leading to coastal camping sites, especially on the Dampier Peninsula. The coast of the Dampier Peninsular is mostly reserves.

### King Sound

This region runs from One Arm Point around the Fitzroy River mouth to about 50 km North of Derby. It features large tidal ranges, low wave action and turbid sediment laden waters (especially in its more southern reaches). The coast is a mixture of Aboriginal reserves and Pastoral Leases and accommodates pearling leases. The mud crab, usually found in the intertidal mud and mangroves, is popular for eating and can grow to 200mm.

### Kimberley coast

Runs from the Buccaneer Archipelago close to Kalumburu, which the locals refer to broadly as the North Kimberley Coast. It has a very complex shoreline with many islands. There are sandstone and dolerite escarpments, with the protected inlets characteristic of turbid waters and muddy banks. There is large fluvial run-off through the 6 major rivers and many smaller creeks, creating a stunning display of waterfalls during the wet season.

Tidal range becomes more predominant along the north coast, with tides ranging up to 12.5 metres. The port of Derby at 10.8m has the highest tidal range at any port in the southern hemisphere. The

coastline is known for spectacular scenery and the iconic areas of the Montgomery reef. Horizontal falls. King George Falls and Buccaneer The Archipelago. North Kimberley has been identified as a biodiversity 'hotspot' for its uniqueness, variety of habitats and relatively intact mammal populations. There are abundant mangrove communities and Adele Island is renowned for seabird nesting.

There are only four established Aboriginal communities due to logistics of access; many people are living isolated from their country such at Mowanjum, near Derby

There are approximately six pearl farm leases bases along the



Figure 41 – North Kimberley coast

coast, one iron ore mine and four charter fishing camps. Main road access to the coast is via Kalumburu and limited 4WD access tracks, due to the very rough terrain.

The area is mostly bordered by Aboriginal Lands Trust lands; there is also the Prince Regent Nature Reserve (medium coastal frontage) and Kimbolton Defense Reserve (large coastal frontage).

### **Bonaparte Gulf, Cambridge Gulfs**

These two regions run from near Kalumburu to beyond the Northern Territory border. There is very little coastal access (apart from near Wyndham) due to the rough terrain. The land to the Northwest of Wyndham is Aboriginal Lands Trust; to the Northeast is nature reserve (False mouths of the Ord) and Pastoral leases to the East

### **Offshore Atolls**

North to South order of reefs and atolls

∉# Ashmore reef is NT state waters

# Scott Reef and Browse Islands are WA state waters

# Rowley Shoals made up of three reefs, two WA state waters (Imperieuse & Clerke), one Commonwealth (Mermaid)

The Rowley Shoals are unique in that they are located on the outer edge of the continental shelf and are recognized as a high conservation area. There is limited visitation by 5 licensed charter boats. There is very little visitation to the other areas except for differing levels of fishing activity from Indonesian fishermen (some legal and some illegal). There are large natural gas reserves near Scott Reef and Browse Island.

### Pressures

The Kimberley regions local and visitor populations place a high value on the coastal and marine resources of the region. There are several reasons for this:

- # large resident and tourist population located on the Broome and Dampier Peninsular coastlines
- # inaccessible interiors and harsh landscapes push people to the coastal fringe, and the rivers that drain into them
- ∉# Ideal climate for water related activities
- # High participation rates in recreational fishing eg Broome boat ownership rate
- # Reliance on marine and coastal resources for income by many sectors of Kimberley community
- # Enjoyment of swimming, surfing and diving

These factors combine to exert a potential for impact on the regions coastal marine resources if they not managed correctly

The annual change of seasons also heavily affects the coast and how people utilize it:

# The prevailing winds swap from Easterlies during dry to Westerlies during the buildup and wet, which influences the preferred location for coastal activities during

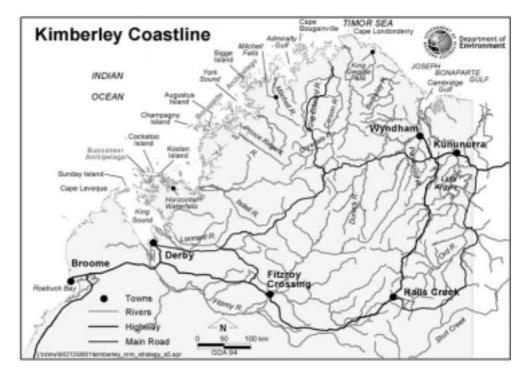


Figure 42 – Prominent features of the Kimberley Coastline

the year eg Westerly facing boat moorings are preferred during the dry.

## Cyclones, which most often occur Dec-March, usually run parallel to the Kimberly coast affecting large areas of the marine environment. They do cross the Kimberley coast, but usually on its more southern areas eg Eighty Mile Beach. The wind, swell and or storm surge can cause substantial environmental damage to shallow and coastal areas such eg dune vegetation and shallow fringing coral reefs. Cyclones have a substantial economic impact on coastal industries such as pearling, requiring the costly evacuation of boats and people, and through damage to pearling lines and stock as the sand movement buries oysters. They also result in increases in river flows, which can push large bodies of turbid, nutrient rich fresh water offshore into marine areas.

### What we want

There is limited information available to set many resource condition targets at the current time. A priority action for the management of the coastal and marine environment is the development of a Coastal and Marine Management Plan for the Kimberley Coast. The type of plan that has been discussed for the future management of the coast will include information on:

The social, economic, cultural and environmental importance of the Kimberley Coast;

Identification of conservation areas – Fish and Fish Habitat Protection Areas, National Parks and Marine Parks;

Current fish stock status and the sustainable management of fish stocks, including pearl oysters;

Control and access to country and marine sites for industry;

The management of increased tourism on the Kimberley Coast;

Future development and planning guidelines;

Pest plant and animal management.

The plan will provide the first step towards co-ordinating the current effort for sustainable management of the Kimberley Coast.



Figure 43 – Tidal influences can take many by surprise

# **3.1 MARINE WATER QUALITY**

There is very little data on water quality and its seasonal changes for the marine waters of the Kimberley. There are currently no significant fixed point sources of pollution due to limited coastal based industry that output wastewater into Kimberley coastal

waters. The main source of pollution would possibly occur during large rainfall events that wash sediments, rubbish and nutrients into estuaries.

# Table 20 - 3.1 Marine Water Quality

## **Resource Condition Target**

RCT33: Nearshore marine water quality in prioritised areas is maintained, and benchmarked against marine water quality guidelines developed specific to the Kimberley Coast by 2010 There is not enough data available about marine water quality on the Kimberley coast to be able to set an appropriate RCT at present- one will be set by 2006

Recomr Targets	Recommended Actions/ Management Targets	Focus	Performance Indicators/Actions	Potential Partner Groups	Links to other targets	Priority
Bench	Benchmark & Monitoring					
	CM1. National Water Quality Management Strategy (NWQMS)	Regional	Priority areas for water quality monitoring are identified by 2005	CALM, DoF, DoE,	CM12	
)	guidelines are adopted and monitoring commenced in prioritised areas by 2006		Review current sampling programs along the Kimberley coast	Community, ARFAC, WWF, Industry		
			Identify aspects of water quality that should be monitored in each prioritised area, ensuring consistency.			
			Encourage adoption/Support continuation of water quality monitoring in prioritised areas.			
			Gain an understanding of natural environmental changes to water quality and			

DRAFT Kimberley NRM Plan, December 2004

DRAFT	L					
			nutrient values due to the dynamic nature of tidal flows			
	<b>CM2</b> . Encourage development of guidelines for appropriate tourism development at six specific sites across the Kimberley by 2010	Regional	No. of guidelines developed for specific sites	Tourism WA, DoF, CALM, DoE, DPI		
Institut	Institutional Framework, Planning and Policy					
	CM3. Environmental Management	Regional	Drafting plans	Shires, Port		
	adopted by 2006		On-going implementation	Admonues, Industry, State Agency		
	<b>CM4.</b> Manage the impact of tour boat operations on remote coastal areas by 2006	Regional	Develop a Code of Practice for Tour boat operators in the coastal regions by 2007	Tourism operators, DoF, CALM. Tourism	CM12	
			Tour operators 'eco' accredited and licensed to limit numbers against management objectives	WA		
Educat	Education and Awareness					
$\textcircled{\textbf{O}}$	<b>CM5</b> . Increase community understanding on local water quality issues by 2008	Regional	Water quality issues of near community areas assessed by consulting with locals on rubbish, sediment, nutrient runoff and changes to water cycle.	CALM, DoF, DoE, DPI	CM1	
			Review consultations and report to local community			
			Improve catchment management of town areas			
	<b>CM6.</b> Better understanding of water quality monitoring results of prioritised areas in the community and	Regional	Results of marine water quality monitoring are promoted to the community	CALM, DoF, DoE	CM1	
))	stakeholders of the Kimberley by 2006		Promote adoption of best practice catchment management of priority areas			

DRAFT Kimberley NRM Plan, December 2004

## **3.2 MARINE HABITAT**

There is a diverse range of marine habitats along the Kimberley coast, with it containing substantial representation of WA habitat resources. For example it contains large assemblages of mangroves, which have been estimated to be 80% of WA's mangrove area (Pedretti and Paling, 2001). The region also has large intertidal habitats due to its large tidal ranges. Examples of important intertidal areas are Roebuck Bay and 80 Mile Beach,

which have been recognised by the Ramsar convention. There is a lack of base line information, planning and active management of the Kimberley coast, which has implications in the management of the developing tour operating sector and recreational access to the coast.

## Table 21- 3.2 MARINE HABITAT

## **Resource Condition Target**

RCT34. No decline, and were possible an improvement of 80 Mile Beach habitats, beyond natural fluctuations by 2020

\*There is not enough information for other marine habitat in the Kimberley to be able to set a resource condition target at this stage. One shall be set by 2006.

Recon	Recommended Actions/ Management Targets	Focus	Performance Indicators/Actions	Potential Partner Links to Priority Groups other targets	Links to other targets	Priority
Benchi	Benchmark & Monitoring					
$\textcircled{\textbf{O}}$	<b>CM7.</b> Prioritised areas of the Kimberley coast requiring marine habitat mapping identified by 2005	Regional	Determine priority areas for management/mapping based on threat analysis	CALM, DoF, DEH	CM12	
			Eg. Roebuck bay and 80 mile			
	CM8. Marine habitat mapping undertaken in prioritised areas by 2006	Regional	Develop habitat maps and undertake CALM, DoF, threat analysis to those habitats DEH	CALM, DoF, DEH		
			Marine habitat data of prioritised area available for marine planning purposes by 2007			
Ĩ,	<b>CM9.</b> Identify 100% of marine habitat areas 'at risk' from introduced marine pests by 2008	Regional	Identify at risk areas and establish/support monitoring program (in collaboration with	DoF, AQIS, Customs		
				-		00

DRAFT Kimberley NRM Plan, December 2004

DRAFT			National IMP initiatives)			
On-Gr	On-Ground Actions					
	<b>CM10</b> . Community based Rangers are distributed around the coast by 2008	Regional	Similar program to the Northern Territory Sea Rangers is implemented on the Kimberley Coast	DoF, CALM, Customs		
Institut	Institutional Framework, Planning and Policy					
	<b>CM11.</b> Implement Sustainable Tourism project by 2006	Regional	Tour operators accredited and licensed	CALM, DoF, Tourism WA, North West Tourism	L14	
	<b>CM12.</b> Development and implementation of a Kimberley Sustainable Resource Management Plan (KSRMP) for the Kimberley Coast by 2008	Regional	Management Plan developed and implemented through adoption by State agencies in specific management processes eg. Pearling Management Plan Updated or current coastal management plans are reviewed to prioritize implementation of On- ground action recommendations by 2006 Involvement of local government in coastal planning	State Agencies, Industry, Community	CM1, CM4, CM7, CM17, CM18, CM19, CM24	
Educa	Education and Awareness					
%00	<b>CM13.</b> Reduce conflict and impacts of resource users by education and understandings of access into key management areas by 2008	Regional	Use the KSRMP to develop coastal maps which include prohibited areas, access areas and user responsibilities eg how to report problems by 2007	KLC, CALM, DoF		

$\vdash$	
Щ	
∢	
Ľ	
Δ	
$\Box$	

## 3 3 MARINE BIODIVERSITY

The tropical waters of the Kimberley supports a wide variety of flora an fauna. From diverse coral cays, productive mollusc populations of intertidal areas, seagrass beds and extensive sponge and marine algae populations. It also contains a variety of threatened species including: turtle, dugong, crocodiles, speartooth sharks and humpback whales. Also, as already discussed, there are very

Table 22 - 3.3 MARINE BIODIVERSITY

arge populations of migratory wader birds. Unfortunately little is very little known about some of the near shore populations, such as seagrass beds, due to turbid water and threats posed by predatory animals. Also with some of the threatened species such as turtle and dugong there is still a limited understanding of population dynamics and migration patterns.

## **Resource Condition Target**

RCT35: Maintain and improve condition of marine fauna in the region, as measured at representative/priority/strategic sites, accounting for natural fluctuations by 2020

\*A quantified target to be set by 2006

Recommended Actions/ Management Targets	Focus	Performance Indicators/Actions	Potential Partner Links to Groups other targets	Links to other targets	Priority
Benchmark & Monitoring					
CM14 Establishment of marine community monitoring programs undertaken along the Kimberley coast by 2006	Regional	Programs to monitor local intertidal areas and other key areas of interest.	DoF, CALM, DEH	CM1	
On-Ground Actions					
<b>CM15</b> Identification of keys areas for marine	Regional	Considers Biodiversity 'Hotspots' and	CALM, DoF,	CM12	
Kimberley coast and marine waters by 2007		species.	Indigenous		
		Refinement of potential RCA reserves for 80 mile and Dampier Peninsula	Community		
		And plans for bioregional planning process			

<b>CM16.</b> Improved protection and management of resources by Community based Sea Rangers positions are established at strategic locations along the Kimberley coast to promote the values of	Regional	Sea Rangers positions similar program to the Northern Territory Sea Rangers are established at strategic locations along the Kimberley coast	DoF, CALM, Customs, NAQS, DIA		
CM17 Protection of key species by 2010	Regional	Turtle and dugong management plans- indigenous catch NAILSMA project	CALM, KLC, NAILSMA	CM12	
<b>CM18.</b> Continue to Implement the National Ballast Water Policy and Marine Pest Incursion Strategy – on-going	Regional	Continued management of exotics	DoF, CALM, DoE	CM12	
Institutional Framework, Planning and Policy					
<b>CM19.</b> 100% of marine threatened species (as listed by State and Commonwealth governments) occurrence in the Kimberley identified with recovery plans established by 2008	Regional	Implement prioritised actions in existing recovery plans for threatened species (State and commonwealth listed species – including turtle and dugong) Support the development or review of new or existing recovery plans.	CALM, DoF, KLC	CM12	
<b>CM20</b> Improved protection/management of the Ramsar listed Roebuck Bay and 80 Mile Beach commenced by 2006.	Roebuck Bay	Management planning for the establishment of a marine protected area at Ramsar listed sites within Roebuck Bay and coastal parts of 80 Mile beach commenced by 2006 Management planning involving the community	WWF, CALM, Broome Bird Observatory, DoF, Shires, Roebuck Bay Working Party		
Education and Awareness					
<b>CM21</b> 30% increase in community and stakeholder participation in education, awareness and remediation activities related to marine biodiversity protection by 2006	Regional	General public has better understanding of activities Greater participation rates in activities	CALM, DoF, KLC		
<b>CM22.</b> Investigate the feasibility of Community cultural centres established on the Coast by 2007	Regional	Centres include cultural knowledge, language, art, awareness raising and heritage protection	Tourism WA, North West Tourism, CALM, KLC, DoF		

DRAFT Kimberley NRM Plan, December 2004

⊢
Ŀц.
≤
Ř
$\Box$

## 3.4 SEASCAPES/COASTAL

photographing the wide variety of coastal scenes. It is this resource that is the main drawcard for coastal The high value of the seascapes of the Kimberley is reflected in the high rates of artists painting and tours, such as live-aboard charters, as well as one of the reasons for the high participations rates of coastal recreation by locals and tourists.

### Pressures

- # Lack of planning protection eg. marine parks or Fish & Fish habitat protection Areas
  - ∉# High usage of certain areas eg Broome coast
- # Increasing pressures on the remote Kimberley coast
- # Construction of unauthorised structures overlooking the coast
- Loss of cultural knowledge of coastal Aboriginal people, especially in remote locations like the North Kimberley ŧ
- # Lack of active management.

# Table 23 - 3.4 SEASCAPES/COASTAL

## Figure 44 – Entrance Point Beach


## **Resource Condition Target**

RCT36: Maintain and improve the health of priority estuarine and coastal habitats beyond natural fluctuations by 2020

\*A quantified target set by 2006

Recommended Actions/ Management Targets	Focus	Performance Indicators/Actions	Potential Partner Links to Groups other targets		Priority
Benchmark & Monitoring					
<b>CM23.</b> Improve understanding of flora and fames of the North Kimberley by 2008	Regional	Gaps in data assessed	CALM, KLC,	Salt water	
		Continue data collection by surveying remote coastal areas	Coc., Communities, Universities	country	
		At-threat iconic species prioritised			
		Indigenous information of flora and fauna included in surveys			

DRAFT Kimberley NRM Plan, December 2004



DRAFT Kimberley NRM Plan, December 2004

DRAFT						
	<b>CM30</b> All local governments of the Kimberley region have current coastal	Regional	Promote Coastal Planning Program	Shires. DPI, WAPC		
	management plans by 2006		Assistance provided to local governments on the development of			
Educat	Education and Awareness					
Ś	CM31. Improve knowledge of resource	Regional	Use the KSRMP to develop coastal	CALM, DoF		
	users by 2007		maps which include prohibited areas, access areas and user responsibilities			
			eg how to report problems by 2007			
Cultura	Cultural Heritage					
	<b>CM32.</b> Investigate the feasibility of	Regional	Centres include cultural knowledge,	Tourism WA,	CM22	
P T	Community cultural centres established on		language, art, awareness raising and	North West		
	the Coast – by 2007		heritage protection	Tourism, KLC,		
				Community, DoF		

⊢	
Ĺ	
$\triangleleft$	
Ľ	
Ω	

## **3 5 FISH RESOURCES**

substantial, for example the Ord River barramundi fishery was estimated to generate \$1.14 million in spending by including pealring, generates \$109.5 million (01/02). Whilst the value of recreational fishing is unquantified but local residents in 1996 (Kewagama Research). Recent trends in recreational fishing (ie last 10y) have seen a The fisheries resources of the Kimberley are important to people of the region. Commercial fishing industry, substantial shift in attitudes of:

- # Widespread acceptance of tighter fishing regulations eg reduced bag limits and tighter size limits
- # Increasing level of catch and release
- # Enjoyment of the fishing experience over the actual take of fish
- Recognition of the need to take of fish for cultural reasons by indigenous people Pressures ŧ
- # Lack of knowledge on sustainable rates of harvesting for some species
- # Increasing fishing pressure in highly visited recreational areas
  - the sectors of the sectors of
    - # Illegal fishing near offshore atolls, especially for shark fin

# Table 24 - 3.5 FISH RESOURCES

### **Resource Condition Target**

RCT37: Maintain fish stocks at sustainable levels against ESD principles/criteria by 2020

\*A quantified target set by 2006

Recon	Recommended Actions/ Management Targets	Focus	Performance Indicators/Actions	Potential Partner Groups	Links to other targets	Priority
Benchr	Benchmark & Monitoring					
Ř.	🏂 CM33 Identify key fish habitats, breeding	Regional	Breeding areas of major sp ID	DoF, CALM,	CM12	
	and fishing areas along the Kimberley		ID changes historical in Marine environment	Industry,		
	coast using community knowledge by			Community		
	2006.					
The	CM34 Quantify the impact of fishing	Regional	Review the accidental take of by-catch both of	DoF, CALM	CM12	
U	activities on non- target species by 2006		iconic species (eg turtle and dugong) and non	Industry		

DRAFT Kimberley NRM Plan, December 2004



Figure 45 – Soldier Crab

109

DRAFI	ŀ				
			target fish Review the impact of people on intertidal areas Collate ideas from stakeholders to reduce by-catch and impacts on intertidal reef areas		
<b>(</b> )	CM35 Determine the level of impact of fishing on stocks- by 2009	Regional	Better understand the effect of fishing on individual species	DoF, Industry	CM12
On-Gr	On-Ground Actions				
T)	<b>CM36</b> Reduce the impact of fishing activities on non-target species by 2008	Regional	Develop and trial ideas to reduce by-catch Record by-catch data Accredit fisheries that meet standards of low by- catch (EMS)	DoF, Industry	CM12
<b>S</b>	<ul> <li>CM37 Encourage best practice to minimise the impacts of commercial fisheries by their adoption of Environmental Management Systems (EMS) by 2012</li> </ul>	Regional	Assist key fisheries to adopt best practice for current operational methods that fit within an EMS Assess management options for aspects which require improvement for an EMS Develop markets that offer a premium for EMS products	DoF, Industry	
Institut	Institutional Framework, Planning and Policy				
%0	<b>CM38</b> Protection of offshore atolls by cooperating with International parties by 2008	Regional	Review current shark fin fishery Liaise with Indonesian Government on current issues including improved protection for breeding Green Turtles at Browse Island Develop policies to respond to issues	DoF	
Q	<b>CM39.</b> Protection of fisheries resources by the support of Integrated Fisheries Management by 2008	Regional	Assess the resources required to apply IFM to NW fish stocks	DoF	
Educa	Education and Awareness				
%00	<b>CM40</b> Protect fish stocks by promoting sustainable take fishing activities by 2006	Regional	Kimberley Recreational fishing review adopted and extended to the public Promotion of the sporting and enjoyment aspects of modern fishing methods rather than the take	Recreational Fisheries, DoF	CM12
					-

110

DRAFT	T					
			Education of best practice fish release methods			
Cultura	Cultural Heritage					
%00	CM41. Formal recognition and involvement of Indigenous people in fisheries management process by 2005	Regional	Implement recommendations from the Aboriginal Fishing Strategy – on-going Support the development of Indigenous Aquaculture developments	DoF, KLC, Community	Saltwater Country	

### 4. COMMUNITY, CAPACITY AND CO-ORDINATION

### **Aspirational Target**

A dynamic region that is socially integrated, environmentally responsible and economically prosperous and diverse by 2050

### Background

The management of natural resources in the Kimberley region is a priority for anyone living or having visited the region. Significant areas of the Kimberley are still barely explored or documented.

### **Social Values**

The socio-economic situation of the Kimberley is vastly different from the rest of Australia. The current population of the Kimberley is approximately 30,000 with the majority living in and around major urban areas. Of this, 48% of the population are Aboriginal people living in remote communities throughout the Kimberley.

### **Economic Values**

The economy of the Kimberley is strongly tied to its natural resources, with tourism, mining, fishing, pearling, irrigation and pastoralism the primary industries in the region. Tourism is growing everyday in the region, providing the highest employment. The pearling industry is the major marine economic activity.

### **Culture Values**

The Kimberley environment holds great cultural significance for Aboriginal people. Protection of country, clean and healthy water and the protection of cultural and conservation significant areas are maintained and managed sustainably. This is important to the people of the Kimberley.

### **Environmental Values**

The diversity of the Kimberley landscape and marine embayments, provides opportunities for experiencing may different environments when travelling through the region.

> Figure 46 – Kimberley Region Aboriginal Communities

### 4.1 CAPACITY

### Table 25 - 4.1 CAPACITY

### **Aspirational Target**

RCT38: Increased knowledge and understanding of and capacity to participate in Natural Resource Management by 2020 from a benchmark established in 2006

RCT39: Empower the community in the management and understanding of the diverse values of the natural environment by 2020

Recom	Recommended Actions/ Management Targets	Focus	Performance	Potential	Links to	Priority
			Indicators/Actions	Partner	other	
				Groups	targets	
Benchn	Benchmark & Monitoring					
Å	C1. Benchmark the current understanding of	Regional	Benchmark completed and	Community,		
	Natural Resource Management throughout the		education programs	Kimberley NRM		
	community by 2006		developed	Group		
Ċ	<b>C2.</b> Development of a Resource Library – bring	Regional	Resource information on the	Kimberley NRM		
9	together all work, research and investigation for		Kimberley accessible	Group		
	the Kimberley Region by 2005					
On-Gro	On-Ground Actions					
0%0	C3. All organisations and people looking after	Regional	Partnerships in land	State and Local		
00/	country working in partnership – on-going		management continue	Government,		
				Community,		
				Industry		
0//0	C4. Empower the Aboriginal community by	Regional	No. of Ranger Programs	KLC,		
202	financing administrative arrangements within		Amount of science and	Communities,		
	Aboriginal organisations to support and participate		traditional research	State		
	in NRM programs as identified in the plan – on-		Resource representatives on	Government		
	going		decision making structures			
Institutio	Institutional Framework, Planning and Policy					
Ċ	C5. Promote and record endangered languages	Regional	No. of languages recorded	KLRC		
)	in the Kimberley by 2008					

DRAFT					
<u>%00</u>	<b>C6.</b> Increased assistance to Aboriginal organisations and Land and Sea Units to build the capacity and resources for Aboriginal people to actively and equally manage land and sea country sustainably, especially for the Aboriginal owned, or managed land by 2005	Regional	Assistance provided	DAWA, CALM, DIA, DoE, DoF, DPI	
	<b>C7.</b> Develop an Information package for Consultants from outside the area – when undertaking work in the Kimberley by 2006	Regional	Package developed	Kimberley NRM Group	
	<b>C8.</b> Develop and implement local government capacity building program for integration of NRM in local planning and Council operations for on-ground outcomes by 2009.	Regional	Land managed by local government, included in local planning schemes, will integrate NRM principles.	Shires, Kimberley Zone of WALGA, DPI	
Educati	Education and Awareness				
$\textcircled{\textbf{i}}$	<b>C9.</b> Support intergenerational transfer of skills and knowledge on natural and cultural resource management practices - on-going	Regional	Flow of information – caring for country trips	KLC, Communities, KLRC	
	<b>C10.</b> Protection and increased understanding of Heritage and Culture practices – Continue expand and support Ranger Training Programs –	Regional	No. of rangers trained and employed	KLC, Communities, Government	
	on-going		Continue to record Traditional Owner's natural and cultural practices and aspirations		
			Continue to raise community awareness		
<u>%</u> 0	<b>C11.</b> Facilitate community understanding and appreciation of the values of the natural environment and their participation in natural resource management, by providing assistance to the NGO sector for the development and delivery of programs identified in the NRM Plan by 2006	Regional	No. of programs developed No. of projects undertaken by NGO sector No. of community education programs developed and delivered by NGO sector	State and Local Government	
%00	<b>C12.</b> Continue to involve the community in management and understanding of the natural environment – media, brochures, field days –on-going	Regional	Education programs developed	Kimberley NRM Group	

DRAFT Kimberley NRM Plan, December 2004

114

IAFE, State and Local Government
INO. OI packages developed
Keglonal
<b>C13.</b> I raineesnip/ support officer package developed by major government stakeholders for NRM by 2008

DRAFT 4.2 COMMUNITY

## Table 26 – 4.2 COMMUNITY

**Resource Condition Target** 

RCT40: A vibrant and healthy community working together by 2010

Recom	Recommended Actions/ Management Targets	Focus	Performance Indicators/Actions	Potential Partner Groups	Links to other targets	Priority
On-Gro	On-Ground Actions					
	<b>C14.</b> Cultural museum/resource centres established throughout the Kimberley by 2010	Regional	No. of centres opened	KLC, State and Local Government, Communities		
Instituti	Institutional Framework, Planning and Policy					
%00	<b>C15.</b> Ensure that the Kimberley community has the opportunity to be engaged/involved/included in a culturally appropriate way in the development and implementation of any projects-on-going	Regional	Consultation protocols developed	State and Local Government		
Educat	Education and Awareness					
<u></u> %00	<b>C16.</b> School curriculum includes Aboriginal; History, languages and heritage and ecological values of the Kimberley and threats to these values by 2008	Regional	All schools in the Kimberley teaching Indigenous local history 2010	TAFE, Department of Education		
Cultura	Cultural Heritage					
	<b>C17.</b> Community Layout Plans – ensure future appropriate planning of Aboriginal communities by 2010	Regional	No. of plans developed	Shires, Communities		

### 5. The Kimberley Natural Resource Management Plan

### 5.2 Implementing the Plan

The Kimberley NRM Plan will be a reference for the community in developing and implementing actions and programs for natural resource management. The plan will be adaptive to reflect current and new information, and be reviewed and revised on an on-going basis as more information becomes available.

Implementation of the plan will require effective partnerships. The plan will be implemented through voluntary action by land managers and the community, through partnerships with peak bodies and industry and through the implementation of funding applications.

There are many elements to successful implementation of the plan:

- # Effective capacity building to provide relevant information, support, skills and tools to increase participation increase the capacity of people to manage the natural resources
- # Access to appropriate resources prioritisation of projects and the development of an Investment Strategy outlining the resources needed to implement the plan
- # Benchmarking, monitoring and evaluation to provide assessment of progress a reporting tool for the implementation of the plan.

The sustainable management of natural resources will be driven by all actions in the Plan, not just by one area. All management actions are interrelated with other management actions.

### 5.3 Plan review and reporting

This plan provides an assessment of natural resource management priorities in the Kimberley. The plan sets out actions and targets designed to guide stakeholders involved in NRM and provide a framework for investment.



This plan will be subject to an on-going review process. The plan refers to instances where many more information is needed, or where resource condition targets need to be set, as there is not enough information Many of the actions will available. assist in the development of good baseline data that will provide a better information base to improve on-ground action and target setting.

Figure 47 – Landscape near Fitzroy Crossing

### 6. REFERENCES

Australian Bureau of Statistics, 2004, National Regional Profile, cat. No. 1379.0.55.001, ABS, Canberra

Australian Nature Conservation Agency, 1996, *A Directory of Important Wetlands in Australia*, 2<sup>nd</sup> Ed, ANCA, Canberra <u>http://www.deh.gov.au/about/water/wetlands/database/directory/wa</u>

Beckwith and Associates, 1999, *Kimberley Water Allocation Plan, Overview of Stakeholder Issues*, prepared for Waters and Rivers Commission.

Burbidge, A.A., McKenzie, N.L. and Keneally, K.F, 1991, *Nature Conservation Reserves in the Kimberley, Western Australia*, CALM, Western Australia

*Climate Change Impacts on biodiversity in Australia,* 2004, Retrieved: October 2004 from <a href="http://www.ea.gov.au/biodiversity/science/bdac/greenhouse/index.html">http://www.ea.gov.au/biodiversity/science/bdac/greenhouse/index.html</a>

Community of Kununurra, 2000, Ord Land and Water Management Plan, Ord Land and Water, Kununurra

Co-operative Research Centre for the Sustainable Development of Tropical Savannas, 2000, *Defining and measuring the health of savanna landscapes: A north Australian perspective*, Tropical Savanna CRC Discussion Paper, Darwin.

Co-operative Research Centre for the Sustainable Development of Tropical Savannas, 2001, *Savanna Burning*, Tropical Savanna CRC, Darwin.

Craig, A.B., 1997, A review of information on the effect of fire in relation to the management of rangelands in the Kimberley high-rainfall zone, Tropical Grasslands, Volume 31, 161-187.

Craig, A.B., 1999, *Fire Management of Rangelands in the Kimberley Low-Rainfall Zone: A Review,* Rangel.J. 21(1) 1999. 39-70

Department of Agriculture, 2002, Rangelands Strategy, Final Draft, DAWA, Kununurra

Department of Agriculture, Conservation and Land Management, Environment and Fisheries, 2003, *Preliminary Agency Statement of Natural Resource Management Priorities in Western Australia* 

Department of Agriculture, 2004, *Spectacular Recovery in the Ord River Catchment, Miscellaneous Publication 17/2004, DAWA, Perth* 

Department of Agriculture, *Sustainable Rural Development Program – Strategic Plan,* Kimberley Regional Partnership Group, Kununurra

Department of Conservation and Land Management, 1992, *Flora of the Kimberley Region*, CALM, Western Australia.

Department of Conservation and Land Management, 1995, *Purnululu National Park, Management Plan 1995-2005, Management Plan No.33*, CALM, Perth

Department of Conservation and Land Management, 1997, Notes on Ramsar Sites, Ord Floodplain, Lakes Argyle and Kununurra, 80 Mile Beach/Roebuck Bay, CALM, Perth

Department of Conservation and Land Management, 2004, *A biodiversity Audit of Western Australia's* 53 *Biogeographical Subregions in 2002*, CALM, Perth.

Department of the Environment and Heritage, 2004, Steps to Sustainable Tourism, a framework to integrate tourism, environment and heritage issues in regions, places and tourism products, DEH, Canberra.

Department of Fisheries, 2003. Fisheries Management Paper 168. *Aboriginal Fishing Strategy: Recognising the past, fishing for the future.* Draft Report to the Minister for Fisheries by the Hon E.M. Franklyn QC, Chairman of the Aboriginal Fishing Strategy Working Group. Government of Western Australia".

Department of Fisheries, 2004, Integrated Fisheries Management (IFM), DoF, Western Australia

Doupe, R.G., and Pettit, N.E., 2002, Ecological *Perspectives on Regulation and Water Allocation for the Ord River, Western Australia.* River Research and Applications 18: 3007-320

Durack, M. 1997, Kings in Grass Castles, Bantam Books, Sydney

Government of Western Australia, 2003, *Hope for the future: The Western Australian State Sustainability Strategy*, Department of the Premier and Cabinet, Perth.

Greiner, R. and Larson, S., 2004, *Landholders and Tourism: An Investigation with specific focus on tours to the Gibb River Road in the North Kimberley*, CSIRO Sustainable Ecosystems: Townsville and Tropical Savannas CRC, Darwin.

Greiner, R., Stokes, C., Cowell, S., Tapsall, S., Kinloch, J., Kininmonth, S., Murray, A., 2001, *A socioeconomic profile of the natural resource-based industries in the (east) Kimberley,* CSIRO Sustainable Ecosystems: Townsville

Gueho, R., 2003, Icons of the Kimberley – An A to Z for Guides and Travellers, Northern Habitat, Broome

Gueho, R., 2004, A tourism Nightmare – Potential Social, Cultural and Environmental impacts caused by the introduced feral predator the Cane Toad (Bufo marinus) on the Kimberley Region of Western Australia, Northern Habitat Discussion Paper March, 2004.

Howells Hudson, 2004, Growing East Kimberley Project Stage One Draft Report, Kununurra

Kewagama Research, Ord River Fishing Survey,

Kenneally, K., Thomson, C., Done, C., and Wheller, J., *Common Plants of the Kimberley*, CALM, Western Australia

Kimberley Development Commission, 1997, *Economic Development Strategy – Kimberley Region*, KDC, Kununurra

Kimberley Development Commission, 2003, *Kimberley Economic Perspective – An update on the economy of Western Australia's Kimberley Region,* KDC, Department of Local Government and Regional Development, Perth

Kimberley Land Council, 1998, The Kimberley – Our Place Our Country, Conference Report, KLC, Broome

Kimberley Land Council, 2001, Draft Regional Strategy for Land and Water Management in the Kimberley – Healthy Country, 2001, Healthy Country Committee, Broome

Kimberley Land Council, 2004, *Looking After Country – workshop report, Bungarun 14-15 September 2004,* Bessen Consulting Services, Perth

Kimberley Land Council, 2004, Ord Stage 1, Fix the past, Move to the future – An Aboriginal Social and Economic Impact Assessment of the Ord River Irrigation Project Stage 1, KLC, Kununurra

Kimberley Population Distribution, 2004, Retrieved: October 2004 from http://www.kdc.wa.gov.au/index

*Kimberley Region, Department of Indigenous Affairs,* 2004, Retrieved: September 2004 from <u>http://www.dia.wa.gov.au/DIA/Regions/Kimberley</u>.

Kohen, J.L. (ed), 2001, *Proceedings of the 2<sup>nd</sup> Biannual Kimberley Fire Forum*, Kimberley Specialists, Kununurra.

Landcare Council of the Northern Territory, 2004, *Community Information Paper*, Landcare Council of the Northern Territory, Darwin

Len Z., 2003, A guide to the Kimberley Coast Wilderness – north western Western Australia, Wild Discovery- <u>www.wilddiscovery.com.au</u>

Lund, M.A., and McCrea, A., 2001, Assessment of the Ecological Risk Associated with Irrigation in the Ord River Catchment. Phase One Report: Identification of Risks and Development of Conceptual Models. Report prepared for WRC, Western Australia.

Ministry for Planning, Kimberley Development Commission, 2000, *Kununurra-Wyndham Area Development Strategy*, Western Australian Planning Commission, Perth.

National Oceans Office, 2004, Living on Saltwater Country. Review of Literature about Aboriginal rights, use, management and interests in northern Australian marine environments, National Oceans Office, Hobart.

Ngapa Kunangkul: living water, *Report on the Aboriginal Cultural values of groundwater in the La Grange Sub-basin*. May 2000, Prepared by the Centre for Anthropological Research, University of Western Australia, for the Water and Rivers Commission, WA. Sarah Yu.

Ord Bonaparte Program – http://www.lga.gov.au/downloads

Palmer, C., Raisbeck-Brown, N., Start, A. & Russell-Smith. J. (2002) *Wildfires, fire patchiness and plants and animals of the Kimberley.* KRFMP web site: <u>www.kimberley-fire-project.com</u>

Parks and Wildlife Commission, 2001, *A biodiversity data assessment of the Ord-Bonaparte region*, , *Pastoralism for Sustainability*, 2003, Report to the Minister for Planning and Infrastructure from the Pastoralism for Sustainability Pastoral Industry Working Group, the Gascoyne Muster ii

Pedretti, .M., Plaing, E.L., 2001, WA Mangrove Assessment Project, Murdoch University

Petheram, R.J., and Kok, B., 2003, Plants of the Kimberley Region of Western Australia, DAWA, Perth.

Pilbara/Kimberley Recreational Fishing Working Group, 2004, *Proposals for community discussion. A Quality Future for Recreational Fishing in the Pilbara/Kimberley*, Department of Fisheries, Perth.

Rodegrs, S.J., Ruprecht, J.K., and Chester, B., 2000, *Hydrological Impacts of River Regulation on the Ord River*. Surface Water Hydrology Resource Investigations Division, WRC, Western Australia

Rogers, D.I., Peirsma, T., Lavaleye, M., Pearson, G.B., Goeij, P. 2003, *Life along land's edge – Wildlife on the Shores of Roebuck Bay, Broome,* CALM, Perth

Salma, R., Bekele, E., Pollock, D., Bates, L., Byrne, J. Hicks, W., Watson, G and Bartle, G., 2002, *Hydrological response units of the Ord Stage 1 Irrigation area and the dynamic filling of the aquifers of the Ivanhoe and Packsaddle Plains,* CSIRO, Wembley

Shaw, B. 1981, My Country of the Pelican Dreaming – The Life of an Australian Aborigine of the Gadjerong, Grant Ngabidj, 1904-1977, Australian Institute of Aboriginal Studies, Canberra

Shire of Broome, 2004, The Shire of Broome 2004 Directory

Shire of Halls Creek, 2004, Halls Creek Shire Directory 2004/2005

Start, A.N. and Handasyde, T., 2002, Using photographs to document environmental change: the effects of dams on the riparian environment of the Lower Ord River. Australian Journal of Botany 50: 465-480

Storey, A.W., Davies, P.M., and Froend, R.H., 2001, *Fitzroy River System: Environmental Values.* Report prepared for Waters and Rivers Commission.

Taylor, J. 2003, *Aboriginal Population Profiles for Development Planning in the Northern East Kimberley*, Research Monograph No. 23, Centre for Aboriginal Economic Policy Research, Canberra

The Shire of Broome, 2004, *The Shire of Broome Strategic Action Plan 2004-2009, Community/ Council Draft*, The Shire of Broome, Broome.

Thomson-Dans, C, 1996, Mammals of North-Western Australia, CALM, Western Australia

Thomson-Dans, C., and Wardell-Johnson, G., 2002, Frogs of Western Australia, CALM, Western Australia

Trayler, K., Loh, I., Rodgers, S., and Worley, S., 2002, *Environmental Flow Determination for the Ord River, Western Australia. In. Proceedings of the International Conference on Environmental Flows for River Systems.* Cape Town, South Africa 3-8, March 2002.

Tyler, I., 2000, Geology and Landforms of the Kimberley, CALM, Western Australia

URS Sustainable Development, 2004, *Review of Incentive and Assistance Packages for Native Vegetation*, Department of Environment, Perth

Volkman, J., and Watson, R., 2002, *Scoping study to establish a baseline for physical and biological values of the estuarine, coastal and marine resources in the Ord-Bonaparte region.* Final report to Land and Water Australia.

Waters and Rivers Commission, 1997, *The State of the Northern Rivers*, Water Resource Allocation and Planning Series, WRAP 10, May 1999. WRC, Perth.

Waters and Rivers Commission, 1998, Hydrology of the Ord River, WRC Report WRT 21.

Waters and Rivers Commission, 1999, *Kimberley Water Allocation Plan*, Waters and Rivers Commission, Kununurra

Waters and Rivers Commission, March 2002, Caring for Derby Groundwater, Water Advice No. 10

Waters and Rivers Commission, March 2002, Caring for Kimberley Groundwater, Water Advice No. 15

Waters and Rivers Commission, March 2002, Caring for Broome Groundwater, Water Advice No. 11

Waters and Rivers Commission, 2003, Productivity and Water Flow Regulation in the Ord River of Mroth West Australia: Environmental Flows Initiative Project, WRC, Western Australia

Watkins, D., Brennan, K. Lange, C., Jaensch, R., and Finlayson, M., 1997, *Management Planning for Ramsar Sites in the Kimberley Region of Western Australia*. Report to the Department of Conservation and Land Management

Wetland Research and Development, 2004, Ord River Values Study: Ecological, Social and Cultural Values of the Ord River System. DRAFT Report prepared for WWF Australia by WRM. Principle author is Andrew Storey.

Wolanski, E., Moore, K., Spagnol, S., D'Adamo, N., and Pattiaratchi, C., 2001, *Rapid human-induced siltation of the macro-tidal Ord River Estuary, Western Australia*. Estuarine, Coastal and Shelf Science 53: 717-732

### 7. APPENDICES




Figure 48 – Landscape of the Kimberley

### 7.1 ROLES AND RESPONSIBILITIES

### **ROLES AND RESPONSIBILITES**

Agency	Role and Responsibility
Broome Bird Observatory	The observatory was established by Birds Australia in 1988 as a research and education facility. The principle aim of the observatory is the conservation of the migratory shorebirds that use Roebuck Bay along with the many birds of Broome.
Department of Agriculture (DAWA)	Assists the State's Agriculture, Food and Fibre sector to be sustainable and profitable, focusing on export-led growth.
	To enhance the international competitiveness of the State's agribusiness by working together to meet the increasingly demanding standards for safety and quality of food and fibre products produced in an environmentally sustainable way.
Department of Conservation and Land Management (CALM)	Has the lead role for conserving the State's diversity of native plants, animals, natural ecosystems and many of its unique landscapes, and Wildlife management Also has prime management responsibility for whales, dolphins, dugong, turtle and crocodiles.
Department of Environment (DoE)	<ul> <li>Co ordination of water resource management, environmental protection and catchment information activities. Management of groundwater and surface water resources through licences issued under the Rights in Water and Irrigation Act</li> <li>Planning for future water use and management under the Rights in Water and Irrigation Act</li> </ul>
	<ul> <li># Advice on waterways and catchment management</li> <li># Protection of water sources under the Country Area Water Supplies Act and through planning instruments</li> <li># Advice on development proposals</li> </ul>
	<ul> <li>Advice on development proposals</li> <li># Protection of native vegetation through clearing permits issued under the Environmental Protection Act</li> </ul>
	# Management of prescribed activities with the potential to cause pollution or environmental harm through licensing and registration issued under the Environmental Protection Act
	# Response and investigation of pollution issues contravening the Environmental Protection Act
	# Surface water flow measurement for flood warning and floodplain management information
Department of Fisheries	# Water quality monitoring in target areas. Undertake management of the State's fish resources and pearling industry.
(DoF)	Provision of marine compliance and sea safety inspections Provide marine research
	Management of Fish and Fish Habitat Protection areas
Department of Indigenous Affairs (DIA)	Works in partnership with Government agencies and community to promote social and economic equity for indigenous people, respect for the land and an appreciation of the State's unique heritage.
Department for Planning and Infrastructure (DPI)	This agency undertakes a number of roles, however the areas relevant to the Kimberley region include: Regional Planning, Crown Land, Licensing Services, Marine Information and Pastoral Leases.
East Kimberley Weed Working Group	Weed control and community education concentrating around Kununurra and Lake Kununurra
Environs Kimberley (EK)	Independent community organisation dedicated to protecting the nature and culture of the Kimberley region.
	Provision of support for development that is locally based and compatible with the qualities and values of the Kimberley region.
Kimberley Aboriginal Law and Cultural Centre	A Centre developed to represent different facets of Aboriginal peoples well-being and survival.

(KALACC)	
Kimberley Aboriginal	
Pastoralist Association	
(KAPA)	
Kimberley Development Commission (KDC)	To promote the economic and social development of the Kimberley region.
Kimberley Interim NRM	To review and endorse strategy development and processes
Group	Assess and prioritise NRM projects against recommended sub-regional priorities
	including provision of technical feedback to proponents
	Make recommendations to the Rangelands Co-ordinating Group (RCG) regarding
	funding proposals for the Kimberley Subregion, in line with priority projects and other NRM funding (both prior to and post strategy development);
	Provide a direct link between sub-region and region through the Chair of the Kimberley
	Natural Resource Management (KNRM) Group who is also a community member of the
	RCG;
Kimberly Land Council (KLC)	Representation of the interests of Traditional Owners in the Kimberley region.
Kimberley Language	The Language Centre is an independent community based organisation with members
Resource Centre (KLRC)	from across the Kimberley. It produces an extensive range of Language Resources.
Kimberley Primary Industries	Provision of a wide variety of information and resources regarding industry in the
Association (KPIA)	Kimberley Region including climatic information, crops grown, agronomy and potential for new industries or value adding opportunities to be developed.
Kimberley Regional Fire	A Fire management project which seeks strategies to pro-actively manage fire in ways
Management Project Land Conservation Districts	that maintain productivity and biodiversity.
Committees (LCDCs)	Make recommendations to Commissioner of Soils for the management and improvement of catchment areas
Committees (LCDCs)	Develop greater partnerships between land managers
Local Government	Local Government have wider ranging regulatory control and responsibilities. They
	continue to have a major role in tradition aspects such as the provision and maintenance
	of streets, footpaths, drainage and rubbish removal. They look after street lighting,
	sweeping and signposting, the numbering of houses and other buildings. But their
	responsibilities have increased to include intricate town plans, major recreation centres,
	libraries, crèches, pre-school centres, food inspection services, immunization clinics and
	nursing services. They are responsible for the control of bushfires, dogs, parking, cemeteries and aerodromes. They may subsidise a doctor, dentist or veterinary surgeon
	or - with the consent of their electors - guarantee an income for these people. They may
	establish public transport services, quarries, school hostels, abattoirs, saleyards, aquatic
	centres and markets. They may also provide civic centres, cultural and educational
	centres, sports facilities, youth clubs, children's playgrounds and engage in tourist
	promotion.
National Prickle Bush	Coordination of prickly acacia management at a national level. The NPBMG is also
Management Group	responsible for national coordination of mesquite and parkinsonia given the similarities
	between the species. The NPBMG action plan coordinates implementation of national
Ord Irrigation Co operative	strategic plans. To manage and distribute water for irrigation purposes to member growers in the Ord
(OIC)	River Irrigation Area.
Ord Land and Water (OLW)	To ensure the wise use of land and water of the Ord River Catchment.
Ord River Waterways	Provision of a forum for all parties with interests in the Ord River waterway to come
Management Group	together and add value to its overall management.
Pastoralists and Graziers	To ensure the prosperity and long term viability of members, the agricultural and
Association of Western Australia (PGA)	associated industries, by providing a voice statewide and federally.
Pearl Producers Association (PPA)	Preparation of Environmental Codes of Practice.
·····	Independent NGO representing the commercial pearling industry licenced in WA
	dedicated to maintaining a sustainable, responsible and profitable round pearl culture
	industry.

Rangelands Coordinating Group <b>(RCG)</b>	Accountable for Community/Government partnership group, representative of Western Australia's Rangeland sub-regions NRM stakeholders Co-ordinate and guide the development of a sub-regional framework for involvement and
	representation of Natural Resources Management stakeholders in WA's Rangelands Develop a strategy and associated investment plans for Natural Resources Management in WA's Rangelands. The strategy will be founded on sub-regional structure and is required to meet joint State & Commonwealth Government accreditation criteria
	Determine and recommend priorities for Community, Government and industry investment in Natural Resources Management in WA's Rangelands Encourage community participation and involvement in NRM processes
Save Endangered East Kimberley Species (SEEKS)	Promotion of 'Hands on' community involvement in the conservation of native plants and animals in the East Kimberley. Community awareness.
	Provision of avenue to lobby government on relevant issues. Conjugate organisation for funding applications
Tourism Western Australia	To accelerate the sustainable growth of tourism Encourage the development of new sustainable tourism product, infrastructure and facilities which meet market demands Provide planning and strategy advice on identified tourism issues
	Ensure regional WA is consulted and involved in the development of Government strategic tourism planning and infrastructure development
Water Corporation (WC)	The provision of water and wastewater services to the city of Perth and hundreds of towns and communities in Western Australia. Additionally, provision of drainage and irrigation services to thousands of households, businesses and farms across the State.
Western Australia Local Government Association (WALGA)	The Association represents 144 Local Governments in the state of Western Australia, providing policy, advocacy and lobbying support as well as a range of services to its members.
Western Australia Fishing Industry Council (WAFIC)	The peak industry body providing representation for the commercial fishing industry, pearling and aquaculture. The Industry Council works under strict government regulation and in partnership with the Department of Fisheries and the Australian Fisheries Management Authority to ensure sustainability of commercial fisheries.
World Wildlife Fund Australia (WWF)	Protection and conservation of biologically outstanding land, freshwater and marine habitats.
Zone Control Authorities (ZCA)	Manage the funding that is raised by the Agricultural Protection Board for the management of declared plants and animals on stations Advise the APB on issues in local areas

### 7.2 NATIONAL AND STATE STRATEGIES, POLICIES AND LEGISLATION

### 7.2.1 Australian Government list of policies and programs

### Generic

- # National Framework for NRM Standards and Targets
- # National NRM Monitoring and Evaluation Framework
- # National NRM Accreditation Criteria (and guidelines)
- # National Capacity Building Framework
- # 7 matters of national environmental significance
  - World Heritage Properties
  - o RAMSAR wetlands of international significance
  - Nationally listed threatened species and ecological communities
  - o Listed migratory species
  - o Commonwealth marine areas
  - Nuclear actions
- ∉# National Weeds Strategy

### **Biodiversity**

- # Nationally listed threatening processes
- # Weeds/pests/ferals of national significance
- ∉# National biodiversity hotspots
- # National Objectives and Targets for the Conservation of Australia's Biodiversity 2001-2005
- ∉# National Vegetation Framework
- # National Approach to Firewood Collection and Use
- # Environment Protection and Biodiversity Conservation Act (1999)

### Water

- # National Water Quality Management Strategy (in particular volume 4 and 7)
- # National Water Initiative and "The Living Murray"
- # Wetlands Policy of the Commonwealth Government of Australia (1997)
- ∉# COAG Water Reforms
- ∉# MDB Salinity Management Strategy
- # MDB Native Fish Management Strategy
- ∉ MDB ICM Policy
- # National Recreational Fishing Policy and Recreational Fishing Codes of Conduct
- # National Water Quality Management Strategy
- ∉ + COAG Water Reform Framework 1994 and National Water Initiative 2003
- # Wetlands Policy of the Commonwealth Government of Australia
- ∉# National Strategy for Ecologically Sustainable Development 1992
- #National Action Plan for Shorebird Conservation in Australia
- ∉# National Framework for Management and Monitoring of Australia's Native Vegetation
- ∉# National Greenhouse Strategy
- ∉# National Objectives and Targets for Biodiversity Conservation 2001-2005
- # National Strategy for the Conservation of Australia's Biological Diversity
- *∉*# National Weeds Strategy
- ∉# Threat Abatement Plans for Weeds of National Significance and listed key Threatening Processes
- # National Recreational Fishing Policy and Recreational Fishing Codes of Conduct

∉ + ● Draft National Cooperative Approach to Integrated Coastal Zone Management

### Coasts

- # National Cooperative Approach to Integrated Coastal Zone Management (under development)
- ∉# Reef Water Quality Protection Plan
- ∉# Great Barrier Reef Wetlands Program
- # National System for Prevention and Management of Introduced Marine Pests
- ∉# Australia's Oceans Policy
- ∉# Fisheries Management Act 1991

### Sustainable Land Management

- ∉ # National Dryland Salinity Program
- # Managing Climate and Variability Program
- # Agriculture Advancing Australia (in particular FarmBis)
- # Plantations for Australia: the 2020 Vision
- # Forestry National Action Statement (under development)
- # Australia's National Framework for EMS in Agriculture
- ∉# EMS National Implementation Plan

### Indigenous Engagement (not yet complete)

∉# COAG Reconciliation agenda

Local Government Engagement (not yet complete)

### 7.2.2 State Government list of policies and programs

### Generic

- ∉# State Planning Strategy (1997)
- # Statement of Planning Policy No. 2 Environment and Natural Resource Policy
- ∉# State Sustainability Strategy (2003)
- # Draft Western Australian Greenhouse Strategy
- ∉# Local Government Act (1995).
- # Town Planning and Development Act (1928).
- ∉# Aboriginal Heritage Act (1972).
- # Preliminary EPA Position Statement No. 8 Environmental Protection in NRM (2004)

### **Fisheries and Coastal**

- # Policy for the Implementation of Ecologically Sustainable Development for Fisheries and Aquaculture in Western Australia
- ∉# Fish Resource Management Act (1994)
- # State Coastal Planning Policy (Statement of Planning Policy 2.6)
- # Commonwealth's Oceans Policy Initiative
- # State Coastal Strategy (in development)
- # State Marine Planning Strategy (in development)
- # Coasts WA: Better integration (Government response to report of the Coastal Ministerial Taskforce)
- ∉# Aboriginal Fishing Strategy (2003)
- # Integrated Fisheries Management (IFM)
- # Department of Fisheries 2003. Fisheries Management Paper 168. Aborogonal

### Water

- *∉* State Water Strategy (2003) (incorporating State Water Conservation Strategy)
- # Waterways WA: Policy for the management of Waterways in WA (strategy in development)
- # Statement of Planning Policy No. 2.7: Public Drinking Water Source (2003)
- # State Water Quality Management Strategy for Western Australia (2001)
- # Wetlands Conservation Policy for Western Australia (1997)
- ∉# State Algal Management Strategy (2003)
- ∉ Rights in Water and Irrigation Act (1914)
- ∉# Country Areas Water Supply Act (1947)
- ∉# State Rural Water Plan
- # Statewide Waterways Management Policy and Strategy (in development)
- # State Floodplain Management Strategy (in development)
- # Environmental Water Provisions Policy for Western Australia Statewide Policy No. 5 (2000)
- # Statement of Planning Policy No. 2 Environment and Natural Resources Policy (2003)
- # Draft Statement of Planning Policy No. 2.x Water Resources Policy
- # Metropolitan Water Supply, Sewerage, and Drainage Act (1909).
- ∉# Country Areas Water Supply Act (1947

### Biodiversity

- # State Biodiversity Conservation Strategy (in development)
- # Biodiversity Conservation Act (in development)

- ∉ # Wildlife Conservation Act
- # Conservation and Land Management Act (1984)
- # Convention on Wetlands of International Importance, especially as Waterfowl Habitat (Ramsar, Iran, the Ramsar Convention)
- # Asia-Pacific Migratory Waterbird Conservation Strategy: 2001-2005
- # Montreal Protocol on Substances that Deplete the Ozone Layer
- # Convention on Biological Diversity (Biodiversity Convention)
- # Convention for the Protection of the World Cultural and Natural Heritage (World Heritage Convention)
- ∉# Environmental Protection Act (1986).

### Sustainable use of resources

- ∉# Soil and Land Conservation Act (1945)
- ∉# State Sustainability Strategy (2003)
- ∉# State Salinity Strategy (2000)
- # Government's response to the Salinity Taskforce Report (2002)
- # Land Administration Act 1997 (rangelands)
- ∉# State Rangelands Policy
- ∉# Forest Products Act
- ∉# State Weed Strategy (2001)
- ∉# State Planning Strategy (1997)
- ∉# Action Plan for Tree Farming in WA
- ∉# Tree Plantations Agreement Bill (2002)
- # Western Australian Greenhouse Strategy (in development)
- ∉# Carbon Rights Bill (2002)

### 7.2.3 List of information, data, tools resources

### Generic

- # Land and Water Resources Audit
- # Australian Natural Resources Atlas and Data Library (including Regional Information toolkit)
- # Australian Ramsar Management Principles of the EPBC Act regulations
- ∉ # Weeds of National Significance
- ∉# Tax Incentives for Conservation
- ∉# Capacity Building Planning Logic

### **Biodiversity**

- ∉# Biodiversity Toolkit
- # National Vegetation Information System (NVIS)
- # Greening Australia's Regional Vegetation Management Summaries/Native Vegetation Needs Analysis
- # National Approach to Firewood Collection and Use
- # National Principles and Guidelines for Rangeland Management
- ∉ Florabank Initiative
- # Factors Promoting Successful Biodiversity Conservation and Case Study Examples (DEH website)
- Climate Change impacts on Biodiversity in Australia : October 2002 Workshop outcomes <u>http://www.deh.gov.au/biodiversity/science/bdac/greenhouse/pubs/climate-change.pdf</u>
- # Developing a National Biodiversity and Climate Change Action Plan http://www.deh.gov.au/nrm/publications/biodiversity/possible-2.html

### Water

- # Australian Wetlands Database (Directory of Nationally Important Wetlands)
- ∉ River health / condition assessment (Aus Rivas)
- # Wetlands Information package: "Integrating Wetlands into NRM regional planning and implementation processes.
- ∉# Wetlands Resource CD
- ∉# Water Quality Targets Online
- # Waterwatch Australia Data Monitoring and Management
- ∉# Water Saving Ideas Project

### Coasts

# State of the Marine Environment reports

### Sustainable Land Mangement

- # National Program for Sustainable Irrigation
- ∉# FarmBis Training programs
- ∉# Pathways to Industry EMS Program
- ∉# EMS Navigator

### Indigenous Engagement (not yet complete)

# Land Tenure Database (in production through national NHT project)

### Local Government Engagement (not yet complete)

# Local Government Biodiversity Toolbox

DRAFT Kimberley NRM Plan, December 2004

### 7.2.4 List of funded initiatives / projects

### Generic

### **Biodiversity**

# Greening Australia Knowledge Brokers Project

### Water

- ∉# Waterwatch
- # River Health Assessment and Environmental Flows
- # Tropical Rivers and River Protection
- # River, Estuary, and Wetland Monitoring and Evaluation
- # Murray Darling Basin Initiatives, including
- ∉# FRDC Released Fish Project

### Coasts

∉# Coastal Catchment Initiative

### Sustainable Land Mangement

- *∉*# National EMS pilots project
- ∉# EMS Incentives Program
- ∉ # MBI Pilot Program

### Indigenous Engagement

- # Indigenous Protected Area Programme
- # National Indigenous Engagement Project (case studies)

### Local Government Engagement (not yet complete)

### List of Networks and Committees

- # National Landcare Program Facilitators
- ∉# Waterwatch
- *∉*# Farm Forestry Facilitators
- ∉# Threatened species network
- # Australian Wetlands Information Network
- ∉ # Wetlands and Waterbird Taskforce
- # Great Artesian Basin Network/facilitators
- # MDBMC Community Advisory Committee (where relevant)
- # Former Fisheries Action Program facilitators and existing Fishcare programs/networks
- # Marine and Coast Community Network
- ∉# Sea Net
- ∉# Threatened Bird Network
- ∉# Weeds of National Significance Network
- # Private Forestry Development Committees

### 7.3 Threatened Flora in the Kimberley

### **CONSERVATION CODES**

R: Declared Rare Flora - Extant Taxa

Taxa which have been adequately searched for and are deemed to be in the wild either rare, in danger of extinction, or otherwise in need of special protection, and have been gazetted as such.

### P1: Priority One - Poorly known Taxa

Taxa which are known from one or a few (generally <5) populations which are under threat, either due to small population size, or being on lands under immediate threat, e.g. road verges, urban areas, farmland, active mineral leases, etc., or the plants are under threat, e.g. from disease, grazing by feral animals, etc. May include taxa with threatened populations on protected lands. Such taxa are under consideration for declaration as 'rare flora', but are in urgent need of further survey.

### P2: Priority Two - Poorly Known Taxa

Taxa which are known from one or a few (generally <5) populations, at least some of which are not believed to be under immediate threat (i.e. not currently endangered). Such taxa are under consideration for declaration as 'rare flora', but are in urgent need of further survey.

### P3: Priority Three - Poorly Known Taxa

Taxa which are known from several populations, and the taxa are not believed to be under immediate threat (i.e. not currently endangered), either due to the number of known populations (generally >5), or known populations being large, and either widespread or protected. Such taxa are under consideration for declaration as 'rare flora' but are in need of further survey.

### P4: Priority Four - Rare Taxa

Taxa which are considered to have been adequately surveyed and which, whilst being rare (in Australia), are not currently threatened by any identifiable factors. These taxa require monitoring every 5-10 yea

Species Name	Conservation Code
Eucalyptus ceracea	R
Eucalyptus mooreana	R
Keraudrenia exastia	R
Pandanus spiralis var. flammeus	R
Acacia paula	P1
Acacia gloeotricha	P1
Acacia vincentii	P1
Acacia manipularis	P1
Acacia setulifera	P1
Ailanthus triphysa	P1
Aphyllodium parvifolium	P1
Boronia jucunda	P1
Colubrina asiatica var. asiatica	P1
Corchorus capsularis	P1
Cullen candidum	P1
Desmodium flagellare	P1

	1
Didymoplexis pallens	P1
Echinochloa kimberleyensis	P1
Fimbristylis pilifera	P1
Fuirena nudiflora	P1
Glycine pindanica	P1
Goodenia lunata	P1
Goodenia byrnesii	P1
Goodenia suffrutescens	P1
Goodenia durackiana	P1
Goodenia brachypoda	P1
Goodenia strangfordii	P1
Gossypium marchantii	P1
Gossypium enthyle	P1
Hydrocotyle grammatocarpa	P1
Nicotiana heterantha	P1
Ondinea purpurea subsp. petaloidea	P1
Phyllanthus indigoferoides	P1
Ptilotus crispus	P1
Schizachyrium mitchelliana	P1
Stylidium diceratum	P1
Tadehagi robustum	P1
Thysanotus banksii	P1
Trachymene oleracea subsp. sedimenta	P1
Trachymene villosa	P1
Trianthema kimberleyi	P1
Triumfetta hapala	P1
Triumfetta saccata	P1
Triumfetta trisecta	P1
Typhonium peltandroides	P1
Typhonium sp.Kununurra(A.N.Start ANS 1467)	P1
Acacia deltoidea subsp. ampla	P2
Alysicarpus suffruticosus	P2
Blumea pungens	P2
Boronia minutipinna	P2
Boronia filicifolia	P2
Cleome kenneallyi	P2
Dendrolobium cheelii	
	P2 P2
Drepanocladus fluitans	P2 P2
Erpodium australiense	
Eucalyptus ordiana	P2
Eucalyptus fitzgeraldii	P2
Fimbristylis laxiglumis	P2
Glycine albicans	P2
Gomphrena cucullata	P2
Gomphrena pusilla	P2
Goodenia gloeophylla	P2
Goodenia inundata	P2
Goodenia psammophila subsp. hiddinsiana	P2
Gossypium pilosum	P2
Gossypium pulchellum	P2
Grevillea psilantha	P2
Grevillea latifolia	P2
Grevillea donaldiana	P2
Jacksonia remota	P2

	1
Kohautia australiensis	P2
Lindernia macrosiphonia	P2
Minuria macrorhiza	P2
Myriophyllum costatum	P2
Myriophyllum callitrichoides subsp. striatum	P2
Nymphoides beaglensis	P2
Olax spartea	P2
Paspalidium retiglume	P2
Pertusaria trachyspora	P2
Platysace saxatilis	P2
Ptilotus marduguru	P2
Ricinocarpos marginatus	P2
Sauropus torridus	P2
Stylidium rubriscapum	P2
Stylidium fimbriatum	P2
Triodia bunglensis	P2
Triumfetta rubiginosa	P2
Triumfetta aspera	P2
Utricularia aurea	P2
Acacia richardsii	P3
Acacia kenneallyi	P3
Alysicarpus major	P3
Aphyllodium glossocarpum	P3
Boronia kalumburuensis	P3
Boronia pauciflora	P3
Borya subulata	P3
Brachychiton tridentatus	P3
Brachychiton incanus	P3
Brachychiton tuberculatus	P3
Comesperma pallidum	P3
Decaschistia byrnesii subsp. lavandulacea	P3
Eragrostis crateriformis	P3
Fimbristylis sieberiana	P3
Fuirena incrassata	P3
Gardenia sericea	P3
Gardenia gardneri	P3
Glycine lactovirens	P3
Glycine falcata	P3
	P3
Goodenia sepalosa var. glandulosa	
Goodenia purpurascens	P3
Goodenia psammophila subsp. psammophila	P3
Goodenia crenata	P3
Goodenia modesta	P3
Gymnanthera cunninghamii	P3
Hibiscus brachysiphonius	P3
Keraudrenia katatona	P3
Maireana prosthecochaeta	P3
Phyllanthus aridus	P3
Pityrodia obliqua	P3
Pityrodia chorisepala	P3
Rhynchosia sp.Bungaroo Creek(M.E.Trudgen 12402)	P3
Solanum leopoldense	P3
Solanum oedipus	P3
Solanum oligandrum	P3

Stylidium costulatum	P3
Stylidium perizostera	P3
Stylidium prophyllum	P3
Trachymene dusenii	P3
Triodia acutispicula	P3
Xanthosia eichleri	P3
Brachychiton xanthophyllus	P4
Ficus lilliputiana forma lilliputiana	P4
Ficus lilliputiana forma pilosa	P4
Grevillea miniata	P4
Grevillea adenotricha	P4
Pittosporum moluccanum	P4

### 7.4 Threatened Fauna in the Kimberley

COMMON NAME	SCIENTIFIC NAME
Boodie (mainland)	Bettongia lesueur graii
Desert Bandicoot (Walilya)	Perameles eremiana
Australasian Bittern	Botaurus poiciloptilus
Night Parrot	Pezoporus occidentalis
Loggerhead Turtle	Caretta caretta
Bilby	Macrotis lagotis
Crested Shrike-tit (northern subsp)	Falcunculus frontatus whitei
Orange Leaf-nosed Bat	Rhinonicteris aurantius
Red Goshawk	Erythrotriorchus radiatus
Golden Bandicoot (Wintarru)	Isoodon auratus auratus
Gouldian Finch	Erythrura gouldiae
Buccaneer Burrowing Skink	Lerista praefrontalis
Black-footed Rock-wallaby (WK ssp)	Petrogale lateralis West Kimberley ssp
Red-tailed Phascogale	Phascogale calura
Southern Marsupial Mole (Itjaritjari)	Notoryctes typhlops
Partridge Pigeon (western ssp)	Geophaps smithii blaauwi
Australian Painted Snipe	Rostratula benghalensis australis
Giant Desert Skink	Egernia kintorei
Airlie Island Ctenotus	Ctenotus angusticeps
Mouldingia orientalis	Mouldingia orientalis
Olive Ridley Turtle	Lepidochelys olivacea
Flatback Turtle	Natator depressus
Northern Marsupial Mole (Kakarratul)	Notoryctes caurinus
Snail	Amplirhagada astuta
Snail	Carinotrachia carsoniana
Snail	Cristilabrum bubulum
Snail	Cristilabrum buryillum
Snail	Cristilabrum grossum
Snail	Cristilabrum isolatum
Snail	Cristilabrum monodon
Snail	Cristilabrum primum
Snail	Cristilabrum rectum
Snail	Cristilabrum simplex
Snail	Cristilabrum spectaculum
Snail	Cristilabrum solitudum
Snail	Mouldingia occidentalis
Snail	Mouldingia orientalis
Snail	Ningbingia australis australis
Snail	Ningbingia australis elongata
Snail	Ningbingia bulla
Snail	Ningbinga dentiens
Snail	Ningbingia laurina
Snail	Ningbingia octava
Snail	Ningbingia res
Snail	Ordtrachia elegans
Snail	Turgenitubulus christenseni

Creil	Turgenitubulus costus
Snail Snail	Turgenitubulus depressus
Snail	Turgenitubulus foramenus
Snail	Turgenitubulus opiranus
	Turgenitubulus pagodula
Snail	Turgenitubulus tanmurrana
Snail	Westraltrachia alterna
Snail	
Snail	Westraltrachia inopinata Westraltrachia turbinata
Snail	
Rough-scaled Python	Morelia carinata
Greenway's Grunter	Hannia greenwayi
Little North-western Mastiff Bat	Mormopterus Ioriae cobourgiana
Pilsbrycharopa tumida	Pilsbrycharopa tumida
Lerista robusta	Lerista robusta
Small Toadlet	Uperoleia minima
Cryptagama aurita	Cryptagama aurita
Ramphotyphlops troglodytes	Ramphotyphlops troglodytes
Ramphotyphlops micromma	Ramphotyphlops micromma
Westraltrachia recta	Westraltrachia recta
Kimboraga yammerana	Kimboraga yammerana
Amplirhagada montalivetensis	Amplirhagada montalivetensis
Butler's Dunnart	Sminthopsis butleri
Prince Regent Hardyhead	Craterocephalus lentiginosus
Drysdale Hardyhead	Craterocephalus helenae
Drysdale Grunter	Syncomistes rastellus
Lerista bunglebungle	Lerista bunglebungle
Black Bittern	Ixobrychus flavicollis australis
Lerista separanda	Lerista separanda
Ctenotus uber johnstonei	Ctenotus uber johnstonei
Lerista kalumburu	Lerista kalumburu
Yellow-lipped Cave Bat	Vespadelus douglasorum
Northern Leafnosed-bat	Hipposideros stenotis
Mitchell Gudgeon	Kimberleyeleotris hutchinsi
Long-nose Sooty Grunter	Hephaestus epirrhinos
Diporiphora convergens	Diporiphora convergens
Ctenotus yampiensis	Ctenotus yampiensis
Simoselaps minimus	Simoselaps minimus
Koolan Blind Snake	Ramphotyphlops yampiensis
Ramphotyphlops howi	Ramphotyphlops howi
Kimboraga micromphala	Kimboraga micromphala
Hadra wilsoni	Hadra wilsoni
Large-scale Grunter	Leiopotherapon macrolepis
Drysdale Gudgeon	Kimberleyeleotris notata
Pygmy Rainbowfish	Melanotaenia pygmaea
Spectacled Hare-wallaby (mainland)	Lagorchestes conspicillatus leichardti
Rock Ringtail Possum	Petropseudes dahli
Scaly-tailed Possum	Wyulda squamicaudata
Prymnbriareus nimberlinus	Prymnbriareus nimberlinus
Kimboraga exanimus	Kimboraga exanimus
Damochlora spina	Damochlora spina
Baudinella baudinensis	Baudinella baudinensis
Damochlora millepunctata	Damochlora millepunctata
Black-footed Tree-rat	Mesembriomys gouldii gouldii
	Geophaps smithii smithii
Partridge Pigeon (eastern ssp)	

Purple-crowned Fairy-wren (western	
ssp)	Malurus coronatus coronatus
Bush Stonecurlew	Burhinus grallarius
Monjon	Petrogale burbidgei
Golden-backed Tree-rat	Mesembriomys macrurus
Water-rat (Rakali)	Hydromys chrysogaster
Grey Falcon	Falco hypoleucos
Eastern Curlew	Numenius madagascariensis
Princess Parrot	Polytelis alexandrae
Ghost Bat	Macroderma gigas
Lakeland Downs Mouse (Kerakenga)	Leggadina lakedownensis
Chestnut-backed Button-quail	Turnix castanota magnifica
Star Finch (western)	Neochima ruficauda subclarescens
Little Bittern	Ixobrychus minutus
Australian Bustard	Ardeotis australis
Pictorella Mannikin	Heteromunia pectoralis
Flock Bronzewing	Phaps histrionica
Peregrine Falcon	Falco peregrinus
Freshwater Crocodile	Crocodylus johnstoni
Salt-water Crocodile	Crocodylus porosus
Major Mitchell's Cockatoo	Cacatua leadbeateri
Burdekin Duck	Tadorna radjah rufitergum