# A baseline plant, lichen and ecosystem survey of Lakelse Lake Wetlands Park



## **Executive Summary**

Lakelse Lake Wetlands Park harboured a diversity of habitats such as a large intact bog woodland, western redcedar swamp forests, productive old growth forests of Sitka spruce, riparian and lakeshore habitats, islands of floating vegetation, reed beds, fens, marshes, small ponds, slow-moving water channels, and groundwater-fed creeks.

The baseline plant survey documented new occurrences of Tacoma jellyskin lichen (*Leptogium tacomae*), and yellow specklebelly lichen (*Pseudocyphellaria citrina*). These rare lichens were found at two locations: the riparian forest at the northeastern corner and in the bog woodland at the centre of the park. No rare vascular plants were detected.

Four types of at-risk ecological communities were found in the park: red-listed Sitka sedge – Pacific water-parsley marshes and Sitka spruce – salmonberry alluvial forests and blue-listed sweet gale – Sitka sedge fens and western redcedar – western hemlock – Sitka spruce – skunk cabbage swamp forests. There was also a riparian forest that seemed analogous to the blue-listed black cottonwood – red-osier dogwood forests that develop on middle benches of fluvial systems. The park also harboured regionally-significant Pacific crab apple ecosystems, Lodgepole pine - *Sphagnum* bog woodlands and diverse foreshore vegetation communities. Bio-geoclimatic ecosystem classification and mapping of the ecosystems is suggested.

The large complex of wetlands, bog woodlands and lake shore habitats may support other significant and rare species and plant communities that were not detected during this baseline study. Access to parts of the park was a challenge – further search effort in the un-surveyed areas of the park is recommended, particularly in old forests and unusual wetlands (e.g. open peatland sites with low shrub cover). Further study of the groundwater-fed creeks and springs in the park that remain ice-free over winter is also recommended – these systems are understudied, globally rare and likely support unusual aquatic ecosystems.

## Acknowledgements

Many thanks to the Lakelse Watershed Stewardship Society (LWSS) and Westland Resources for their kind and generous support of this project. I am grateful for their collective local expertise, guidance and logistical support.

A special thanks to Cath McRae (LWSS) for spear-heading this project and for providing meals and a guest suite as well as maps, background reports and a ton of knowledge about Lakelse Lake. Many thanks to Eileen Lefrancois (LWSS) for lending me a kayak and kindly accompanying me in the field for an afternoon of lakeshore surveying by kayak.

Many thanks also to Cheryl Brown, Darren Fillier, Marten Geertsema, and Fred Heikkinen for generously providing invaluable information and reports about the Lakelse Lake area.

Thank you to BC Parks for funding this work and to Shane Kirwin for authorizing this survey.

## Introduction

Lakelse Lake Wetlands Park was established in 2004 to conserve an exceptional warm-water wetland complex. Groundwater springs feed the into Clearwater and Andalas Creeks, keeping them ice-free and open all winter. Lakelse Lake is believed to be the largest warm-water lake in northwestern B.C. Groundwater springs, geothermal activity, such as Mount Layton hot springs, and shallow depths (mean depth is 8 m, majority of the lake < 5m, and maximum depth is 34 m) likely contribute to its warm temperatures.

The park occurs at the southern end of Lakelse Lake, approximately 18 km south of Terrace, B.C. (Figure 1). It lies in the Kitimat - Kitsumkalum trough within the Kitimat Ranges of the Coast Mountains. Uplifted glaciomarine sediments (marine clay deposits) from an ancient sea floor and glacio-fluvial outwash deposits of sands and gravels underlie the site (Geertsema 1996). Organic layers have developed over time in low-lying wet areas. Several major creeks occur in the park including large portions of Clearwater, Andalas Creeks, and shorter portions of Ena and Schulbuckhand Creeks.

The park is located within the traditional territories of the Allied Tsimshian First Nations (Front Counter BC 2022). The park occupies approximately 1214 ha on level terrain. Elevation ranges from 72 to 95 m.

The park lies within the sub-montane variant of the wet, sub-maritime Coastal Western Hemlock Zone (CWHws1; Banner *et al.* 1993).

There have been no plant surveys previously done in the park. De Groot and Bartemucci (2003) ranked this park as medium to high priority for needing vegetation inventories owing to the lack of survey effort in the park and the potential influence of warm springs on the wetland species.

Williston (2020) established a research project to assess the effects of air pollution on epiphytic lichens in the Kitimat Valley airshed. Nearby lichen research sites included Williams Creek, Sockeye Creek, and Clearwater Lakes, Kitimat River, with the closest site being 1.5 km southeast of Lakelse Lake Wetlands Park. Numerous red- and blue-listed lichens were encountered: cryptic paw lichen (*Nephroma occultum*), oldgrowth lung lichen (*Lobaria silvae-veteris*), smoker's lung lichen (*Lobaria retigera*), pebbled paw lichen (*Nephroma isidiosum*), corrugated shingles lichen (*Fuscopannaria ahlneri*), and yellow specklebelly lichen (*Pseudocyphellaria citrina*).

Several inventories have occurred in Lakelse Lake Provincial Park to the northeast: red-listed Sitka spruce – Salmonberry (CWHws1/07) forests on alluvial fans were identified by Hans Roemer in 2002 (in de Groot and Bartemucci 2003); and white adder's mouth orchid (*Malaxis brachypoda*) was found in Lakelse Lake Provincial Park by Gisela Mendel in 1975 but has not been re-visited since 1979 (de Groot and Bartemucci 2003). This orchid is no longer blue-listed, or considered at risk in B.C. *Hammarbya paludosa* (bog adder's mouth orchid) also formerly blue-listed was found approximately 2 km south of the park in a bog (July 2016, iNaturalist 2023). Smoker's lung lichen (*Lobaria retigera*) was found in oldgrowth forest in 1970 near Furlong Bay in Lakelse Lake Park, and was re-located in 2015. It is blue-listed in B.C., ranked as vulnerable in Canada (COSEWIC 2018), and is listed as Special Concern on Schedule 1 of the *Species at Risk Act* (SARA).

Field surveys were concurrently completed at the Muller's Bay Nature Trust of BC property at the north end of the lake in August 2022. The surveys reported new occurrences of *Pseudocyphellaria citrina* and *Lobaria silvae-veteris* as well as three blue-listed ecological communities (Sweet gale – Sitka sedge fens [wf52], Sitka sedge – Pacific water-parsley marshes [wm50], and western redcedar – Sitka spruce – skunk cabbage swamp forests [CWHws1/11).

Field surveys were initiated by the Lakelse Watershed Stewardship Society and BC Parks to gain a better understanding of the diversity of plants, lichens, and ecosystems in the Lakelse Lake Wetlands Park. One of the objectives of the survey was to determine if there were unusual species or plant communities associated with the wetlands and warm-water springs. Species and ecosystems considered to be at-risk in BC (red or blue listed) were the primary target species during the field survey.

Baseline plant inventories were undertaken in August 2022 with the following objectives:

- to document occurrences of rare plant species and ecosystems when found;
- to describe the dominant habitats, species and ecosystems found within the Lakelse Lake Wetlands Park;
- to create a baseline list of plants and lichen species encountered;
- to discuss potentially occurring species not detected during the 2022 surveys; and
- to make recommendations about conservation priority and management.

## Methods

### **Fieldwork preparation**

Prior to starting fieldwork, a list of potentially-occurring at-risk plants, lichens and ecological communities was created using on-line information provided by the BC Conservation Data Centre (2022). Blue and red-listed species and communities previously reported within a relatively large region surrounding Lakelse Lake were included on the target list. This list included eleven ecological communities, nine lichens, one moss and two vascular plant species (23 elements; **Appendix 1;** BC Conservation Data Centre 2022). When the entire Coast Mountain Natural Resource District was queried for at-risk elements, approximately 118 were listed but many of these were restricted to alpine and outer coast habitats or other habitats that do not occur in the Lakelse Lake Wetlands Park. The habitats and life-history characteristics of all potentially-occurring at-risk species were researched prior to field surveys and their potential for occurrence in the park was assessed.

See **Appendix 1** for the list of target species, conservation status and a pre-field work assessment of their potential to occur in the park.

### **Field surveys**

Field surveys were completed by Paula Bartemucci on August 26 and 30, 2022. During this time, a total search effort of approximately 12.6 km of survey transects and over 17.5 hours of active surveying were completed (Figure 1).

Following the rare plant and lichen survey protocol (Resource Information Standards Committee 2018), targeted surveys sought out high-potential habitats and microsites, while also attempting to cover all habitat types located in the prescribed area. This approach is referred to as the "intuitive wander method" and is believed to capture more rare species than systematic linear transect methods (Resource Information Standards Committee 2018). Pockets of old-growth forest experiencing high humidity and stable microclimate conditions and pristine air quality are considered to be high potential areas for many of the epiphytic target lichen species.

The survey was primarily a targeted survey of at-risk plant and lichen species but was also a baseline ecosystem and floristic inventory of the park. Full biogeoclimatic ecosystem classification and mapping was not completed but detailed field notes were taken. Most vascular plants and macrolichens (and some of the microlichens, mosses and liverworts) encountered during the field survey were recorded and identified. The survey transect was recorded on a geo-referenced PDF map of the park using Avenza Maps on an iPad with a Garmin Glo Portable GPS and Glonass Receiver to provide a measure of search effort and to document where surveys occurred in the park.

For this relatively large area (~1200 ha) adequate search effort was achieved in several discrete areas, but further search effort will likely locate more populations and ecological communities at the site (see Figure 1 for survey coverage). Four separate locations were surveyed in the Lakelse Lake Wetlands Park (Figure 1):

- (1) Southeastern corner to Lakelse Lake foreshore north-south transect (Day 1)
- (2) Northeast corner site 1 riparian forest and foreshore wetlands (Day 2)
- (3) Northeast corner site 2 oldgrowth Sitka spruce forests (Day 2)
- (4) Southwestern corner Shoreline habitats, Andalas and Clearwater Creeks and lake (kayak transect) (Day 2)

Sections of the park were difficult to access owing to high water levels and inability to cross larger creeks. Dense thickets of shrubs often made it difficult to see any distances from the survey transect and species could have been overlooked. However, few at-risk species grow under dense shrub canopies.

When a potential rare species was detected, the following information was recorded: number of individuals (plants, colonies or thalli), habitat description, host tree species for epiphytic lichens, assessment of threats, GPS coordinates, and associated species. Photographs were taken of species and habitats of interest. Specimens or fragments of species were collected to confirm identification when necessary. Reference specimens of listed or unusual lichen species were also collected. No

specimens were collected if there were fewer than 20 individuals in a population. In the event that there were fewer than 20 individuals, photographs were taken as records of occurrence.

### Lab work

Bryophyte and lichen specimens were dried in paper collecting bags, vascular plant specimens were dried in plant presses. Important specimens were curated and prepared for future deposit at the UBC herbarium (Beaty Biodiversity Museum, UBC). Specimen identification was confirmed by microscope examination and chemical reagent spot tests (lichens). Occurrence data will be submitted to the BC Conservation Data Centre. Nomenclature follows the BC Conservation Data Centre (2022).

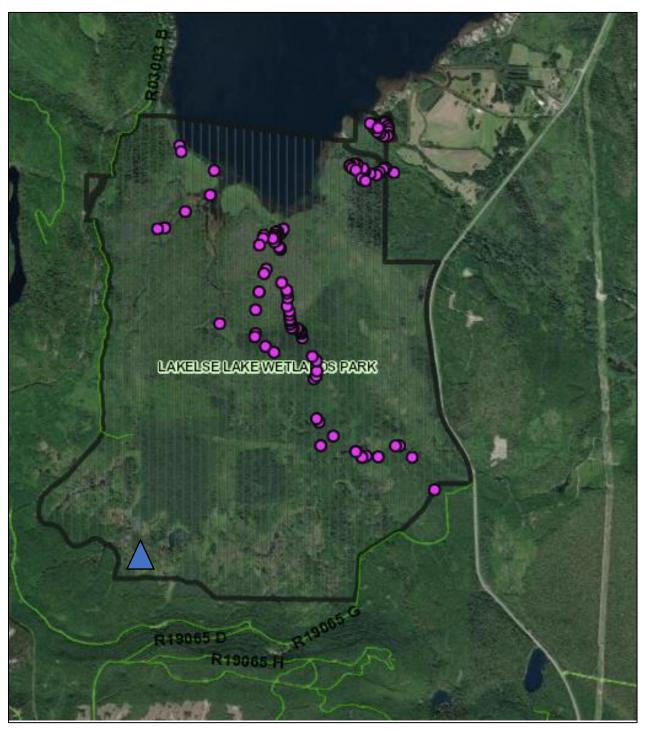


Figure 1. Recent satellite imagery of Lakelse Lake Wetlands (iMap BC 2023). Pink dots represent survey plot locations of August 2022 survey. Blue triangle shows where the location of the groundwater spring. Sentinel real-time satellite imagery shows this area open in winter

## **Results and Discussion**

#### **Background and Disturbance history**

By the early 1990s, Lakelse Lake Wetlands Park had already been classified as a Goal 2 protected area through the Regional Protected Areas Strategy (1996). At the time, the area was originally protected as a wildlife management area with two other adjoining parcels of land to protect critical fish and wildlife habitats. The park was formally established in 2004 as part of the Kalum Land Resource Management Plan to conserve pockets of old forests, as well as the large wetland complex and lakeshore habitats at the southern end of Lakelse Lake (Figure 1).

Prior to the park's establishment, over one-half of the park was logged. By 1985, most of the productive old growth forests were clearcut (see Figures 2 and 3). Only a few pockets of this type of old forest remain in the park, with the largest one being at the northeast corner of the park (Figures 1-3). The extensive logging and associated resource roads may have altered hydrology of the wetland complex.



Figure 2. Air photo of Lakelse Lake Wetlands Park in 1947, prior to development in the area (from Kerby et al. 2010).




Figure 3. Air photo of Lakelse Lake Wetlands Park in 1985, showing extensive clearcutting in the southern, northwestern and western parts of the park (Digital Air Photos of BC 2023. Blue triangle points to big-treed oldgrowth forests.

A large part of the park is underlain by glaciomarine clay sediments – sea floor from an inland sea that formed (sea level ~ 200 m asl) in the Kitimat - Kitsumkalum trough during deglaciation (Geertsema et al. 2017a,b). As the glaciers retreated fully, the sea floor was uplifted. Marine clays have a different structure than freshwater clays. They generally contain more pores and hold more water than freshwater clays because they form aggregates of clay and silt particles that settle randomly. High salt content from sea water creates strong bonds between the particles. Sensitive marine clays develop when salts are leached from the clays, bonds weaken, and particles begin to repulse each other. These glaciomarine clays are common near Lakelse Lake where numerous historic and pre-historic earthflows have occurred (e.g. Geertsema et al. 2017a, Geertsema et al. 2017b, Geertsema and Schwab 1997). When Geertsema et al. (2017b) mapped landslide depressions (scarps) between Kitimat and Terrace, several prehistoric slides were found in or near Lakelse Lake Wetlands Park (Figure 4). Three small landslide scarps were marked in the southern part of the park (near Clearwater Creek) and one near Schulbuckhand Creek to the east of Highway 37 and the park boundary. More earthflows may have occurred but have been covered (and masked) by alluvium and organic deposits over time, especially in low-lying areas that are prone to flooding (Geertsema et al. 2017b). The biological legacy of these landslides on the landscape is increased biophysical diversity (site, soil, vegetation and habitats; Geertsema and Pojar 2007) including soil mixing, soil movement, formation of scarps and scallops, development of wetlands, and the creation of landslide-dammed lakes.

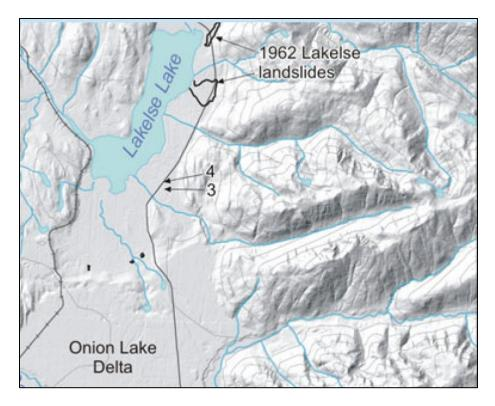


Figure 4. Image excerpted from Geertsema *et al.* 2017b, showing historic landslide scarps (black polygons). Three historic slides occurred in the wetlands park and two occur slightly to the northeast (3, 4).

Lakelse Lake Wetlands Park lies in a fault-bounded valley within the Stikine volcanic belt, part of the Pacific "Ring of Fire". Mount Layton hot springs are believed to be the warmest (89°C), and second largest, in Canada. The hot temperatures are caused by deep faults (as deep as 6 km) that heat groundwater that has percolated deep into the faults (GeoScience BC 2015). A series of hot and warm springs have been identified near the established resort and east of Highway 37 (GeoScience BC 2015).

Borealis Geopower has been studying the deep faults in the vicinity of the park (e.g. immediately adjacent to the southern boundary, and near sections of eastern perimeter and near the northeast corner of the park) for future geothermal energy development (electricity). There are graben faults mapped below the park but their locations are not certain, and only estimated (See Figure 5, excerpted from GeoScience BC 2015). These faults join a fault line that crosses Mount Layton hot springs but it is not known that any warm or hot springs emerge in the park. Further searching in hard-to-access locations may find evidence of hot springs, but the likelihood is low. No unusual plant species were recorded.

Because Andalas and Clearwater Creeks remain free of snow and ice during winter, warm-water springs were believed to feed into them. A shallow groundwater spring was found near the headwaters of Andalus and Clearwater Creeks by Fred Heikkinen (*pers. comm*). The spring was open in the heart of the winter with a water temperature of 6°C, close to the average annual air temperature. Water temperature, chemistry and other properties from the spring did not suggest deep-fault origins (Heikkinen 2023, *pers. comm*.). This groundwater spring was not visited during the survey but Sentinel satellite imagery showed this area ice-free and the creeks open in early March 2023 (Sentinel Hub 2023). The location of the source is marked on Figure 1.

This spring is not believed to be part of the Mount Layton deep-seated fault system but rather it emerges from the base of the 100 to 200-m deep escarpments of glaciofluvial sediments that form the Onion Lake delta to the south. It is therefore likely that high levels of groundwater flow from the base of this delta (from 1-2 km south) may keep the creeks ice-free in winter. Groundwater-fed systems like this one are under-studied, globally rare and their ecological importance not well understood.

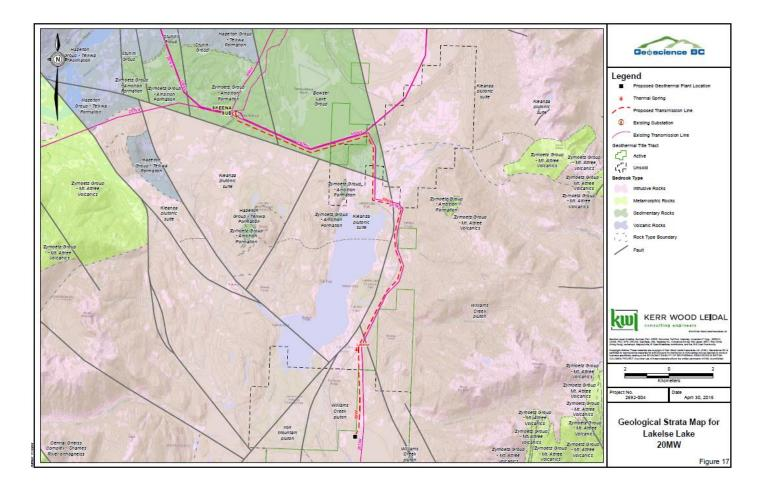


Figure 5. Image excerpted from GeoScience BC (2015) showing grey fault lines, rock types and proposed geothermal development.

#### **Field survey results**

Two red-listed and two blue-listed ecological communities were found in Lakelse Lake Wetlands Park. The site association descriptions that follow are drawn from field notes and from *Land Management Handbook 52: Wetlands of British Columbia* (MacKenzie and Moran 2004) and *Land Management Handbook 26* (Banner *et al.* 1993).

#### Day 1 – long transect from logging road at southeastern corner to lake foreshore

As mentioned earlier, a large portion of the park is comprised of second growth forests (~ 40 years old) which have poor understory development, high density and closed canopies (Figure 6). They have low potential for supporting rare vascular plants or lichens. Large stumps were observed suggesting that productive, oldgrowth forests once occurred in some locations.



Figure 6. Dense regeneration cut blocks (above) were frequent in the southern part of Lakelse Lake Wetlands Park. Note: Forestry research tags.

Large stumps (right) found during the survey suggest that big-treed oldgrowth forests once occupied some of the park.



Beaver flooding has created ponds, some quite large, and wet swamps throughout the regenerating forests in this part of the park.

The frequent beaver ponds were often fringed with **cattail marshes** (Figures 7 and 8; CWHws1/wm05) and swamps of skunk cabbage, small-flowered bulrush, mountain alder, horsetails, and pink spiraea (Figure 9, CWHws1/ws01 and ws02) (Placemarks 87-89, 93; Appendix 1). None of the site associations are considered rare.

Both mountain alder swamp ecosystems are productive and have very high value for wildlife. Transitional sites having characteristics of both swamps were also present.



Figure 7. Cattail marshes and large ponds were located within the complex of regenerating cut-blocks in the southern half of the park.



Figure 8. Large beaver pond with Sitka sedge fringing the shore (left) and a tributary of the Clearwater Creek with lush riparian vegetation were observed in the middle of the park (Placemark 94)



**Mountain alder – skunk cabbage – lady fern** (CWHws1/ws01) sites occurs where there is continuous seepage near the surface and poor drainage (MacKenzie and Moran 2004). *Alnus incana* often dominates these sites, which have a lush understory of skunk cabbage, lady fern, horsetails, and Sitka sedge.

**Mountain alder – Pink spirea – Sitka sedge** (CWHws1/ws02) swamps are common in wet climates in the Coast and Mountains (MacKenzie and Moran 2004). This site association occurs on beaver-flooded flats of small drainages, near wetlands and lakeshores, where there is poor drainage, continuous seepage near the surface and early season flooding (MacKenzie and Moran 2004).



Figure 9. Mountain alder, pink spiraea and Sitka sedge swamps border beaver ponds and cattail marshes.

There were small patches of remnant (unlogged) older western redcedar, Sitka spruce and skunk cabbage swamp forests among the regenerating stands (Figure 10, Placemark 106). Crab apples, false azalea, and *Vaccinium* species were also present. These **Western redcedar – Sitka spruce – skunk cabbage** (CWHws1/11 or /ws10) swamp forests were found on level sites, in slightly elevated areas in the wetland basin. High water tables cause low productivity, and open canopies of sparse, mostly short statured-trees (Banner *et al.* 1993). This site association is analogous to the blue-listed, **Western redcedar – western hemlock – skunk cabbage** (CWHws1/Ws54) swamp forests described in MacKenzie and Moran (2004). These forests were part of an intricate mosaic of wetlands, open water and bog woodlands.



Figure 10. Here is an example of a small pocket of old forest found within regenerating cut-blocks. Red alder and younger trees surround western redcedar – Sitka spruce – skunk cabbage forest.

Intermixed within the young dense forests and the swamp forests were small stands of Pacific crab apple. Pacific crab apple – skunk cabbage ecosystems were relatively frequent in the park (Figure 11, Appendix 2).




Figure 11. Pacific crab apple – skunk cabbage ecosystems were found within the bog woodland and the regenerating cut-blocks.

Pacific crab apple is found primarily near the coast, where it is found frequently along estuaries (EFlora BC 2022). Banner *et al.* (1993) did not describe Pacific crab apple ecosystems for the CWHws1 or other interior subzones, but they described three site series in the outer coast. The three site series are shoreline Sitka spruce forests in the very wet, hyper-maritime subzone of the CWH (CWHvh2/16, 18 and 19).

However, it does grow further inland along the Skeena River valley in moist to wet habitats. Large stands of Pacific crab apple, growing along with other culturally-important plant species, are generally believed to represent indigenous forest gardens (Armstrong 2017). Because there are historic forest gardens in the vicinity of Lakelse Lake and elsewhere in the Kitimat – Kitsumkalum trough (Armstrong 2017, Armstrong *et al.* 2021), the presence of large stems of Pacific crab apple was diligently noted and mapped in the Lakelse Lake Wetlands Park. Pacific crab apple trees also support rare epiphytic lichens due to nutrient enrichment (*e.g.* calcium). No large stands were observed but clusters of large-stemmed crab apple were frequently found along with other garden species (**Appendix 2**).

Some of the stems had been cut down by beavers and many of the stems were dying back in the dense canopies of regenerating cutblock. It was not evident if some of the trees were dying back from hydrological changes or from a defoliator. Crab apple leaves were observed to be heavily grazed by an insect defoliator. There is a web worm (*Hyphantria cunea*) that attacks cultivated apples in the Kitimat and Terrace areas which may be attacking the native, Pacific crab apples. The regional forest entomologist is looking into this.

Lodgepole pine – Sphagnum bog woodlands (CWHws1/10) were comprised of open canopies of scrubby western hemlock, western redcedar, lodgepole pine and rarely mountain hemlock (Figures 12, 13). Many of the trees were dead-topped or standing dead. These bog woodlands are uncommon in the CWHws1, where they are restricted to peat-filled depressions at the base of slopes or in valley floors (Banner *et al.* 1993). Sitka spruce was found in wetter, richer areas within the large bog woodland complex.

The understory was characterized by Labrador tea, *Vaccinium* species, bracken fern (in parts), false azalea, sweet gale, pink spiraea, skunk cabbage, sedges and *Sphagnum*.

Only a few small pockets of 'true' peat bog were encountered and they occurred as small raised peatlands within the matrix of the bog woodland ecosystem – a system that generally had high shrub cover or bracken fern over the majority of the area surveyed. The small areas of true bog harboured the only occurrences of round-leaved sundew, *Kalmia microphylla*, bog cranberry, and cloudberry found during this survey. However, there could be additional peat bogs in un-surveyed areas in the park.

The bog woodlands in Lakelse Lake Wetlands Park are extensive (estimated 200 ha) and formed a mosaic with other wetland types. Lodgepole pine – Sphagnum woodlands are currently yellow listed in B.C. but is regionally rare and may be listed in the future.



Figure 12. Bog woodlands were extensive in the park. Woodlands characterized by scrubby western lodgepole pine and western



Figure 13. The understory of the bog woodlands varied across the site with some dominated by skunk cabbage (above), while others were thick with bracken fern (right).



The **Sweet gale – Sitka sedge fen (CWHws1/wf 52)** is an uncommon fen ecosystem at low elevations in a variety of landscape positions in the Georgia Depression and Coast and Mountains (MacKenzie and Moran). This ecosystem is currently blue-listed by the BC Conservation Data Centre. *"This wetland ecological community has a small Area of Occupancy that is impacted by widespread development of forestry roads and increasingly drier and warmer summers"* (BC Conservation Data Centre 2022).

Lakelse Lake Wetlands Park supports a relatively large amount of this blue-listed wetland where it is interwoven throughout the bog woodland in wetter, low-lying areas (Figures 14 and 15). Further ground truthing would be necessary to map this site accurately. The site occurs intermingled with small deep, slow-moving drainage channels as well as other wetland site series.

This ecosystem is characterized by relatively dense shrub thickets (1 to 1.5 m tall) dominated by *Myrica gale*, with lesser amounts of *Spiraea douglasii* and *Lonicera involucrata*. Sitka sedge (*Carex sitchensis*) is the dominant sedge. The water level tends to be just below the surface during the growing season but this ecosystem often experiences shallow flooding in the early season (MacKenzie and Moran 2004).



Figure 14. Sweet gale - Sitka sedge fens that were frequent in Lakelse Lake Wetlands Park.



Figure 15. Sweet gale and Sitka sedge fen were found within bog woodland complex. Note the open forest and high proportion of standing dead and dead-topped trees.

Even in the bog woodlands, frequent wet, organic sloughs were deep and impassable. Nodding beggarticks and *Cicuta bulbifera* were found in the organic muck near these sloughs.

The deep-water channels that weave through the bog woodland supported bladderwort (*Utricularia*) species, yellow pondlily and marsh cinquefoil, buckbean, and other aquatic and semi-aquatic species (Figure 16, Appendix 2).

These shallow-water systems are important habitat for aquatic macroinvertebrates and amphibians.



Figure 16. Sloughs and slow-moving drainage channels meandered through the bog woodlands and wetlands.

#### Day 2 – Northeastern corner of the park

This part of the park is closest to Mount Layton Hotsprings and is bisected by private and public roads accessing lakeshore properties. Schulbackhand Creek flows through this area.

Rich riparian forests of Sitka spruce, red alder, and western hemlock occur in the area near Cabin Road (Placemark 196). Understories were well-developed with lady fern, highbush cranberry, skunk cabbage, red osier dogwood, Pacific crab apple, horsetails and salmonberry. This forest was reminiscent of the **blue-listed black cottonwood – red-osier dogwood mid-bench floodplain forests** (CWHws1/08, Figure 17). It also seemed transitional to the red-listed Sitka spruce – salmonberry forest ecological community (CWHws1/07) that occurs on alluvial fans because black cottonwood was rare or absent at this site. Futher work is needed to determine the best site series classification for this site.

Openings filled with tall red-osier dogwood, pink spiraea, alder, *Scirpus microcarpus, Viola* species and crab apples occurred throughout the site.

Western hemlock – western redcedar – Sitka spruce forests with feathermoss carpets and sparser understory occurred on a gentle ridge at this are (e.g. Placemarks 207 and 213).



Figure 17. Rich riparian forests bordered creeks at Lakelse Lake Wetlands Park.

An impressive stand of open and productive **Sitka spruce – salmonberry forest** (CWHws1/07) (e.g. Placemark 220) occurrs south of Schulbankhand Road (south of the the gated, private road). These redlisted forests develop on alluvial fans and differ slightly from the high fluvial bench ecosystems described in Banner *et al.* (1993). Immense old Sitka spruce were scattered throughout this forest as were large western redcedar and western hemlock (Figures 18-20). Salmonberry, devil's club, lady fern, oak fern, spiny woodfern, foamflower, enchanter's nightshade, skunk cabbage, red-osier dogwood and Pacific crab apples.

Where historic partial cutting occurred near the road, red alder was more abundant. An old wooden trap was found on one of the large spruce.



Figure 18. Oldgrowth forests of large Sitka spruce forests were found in the northeastern corner of Lakelse Lake Wetlands Park.



Figure 19. Lush open forests with Sitka spruce, western redcedar and western hemlock (left and below).



Figure 20. Above and right: Last remaining productive oldgrowth forests in Lakelse Lake Wetlands Park.



### Foreshore surveys

It was very difficult to access the lake shore and to survey the foreshore vegetation. The long shore line at the southern end of Lakelse Lake was sampled at a few locations (Figure 21). The submerged vegetation communities at the creek outlet appeared to cover a similar area in the 1947 aerial photograph, which suggests they are long-lived. The water was very deep in the wetlands that bordered the lake and access was often prevented because of impassable meandering deep-water channels. In most cases, the homogenous bright green vegetation in the satellite image was too deep to access or sample.



Figure 21. Foreshore vegetation sampling (Day 2) on foot and kayak.

The foreshore wetland communities included the already-mentioned blue-listed Sweet gale – Sitka sedge fen (CWHws1/wf 52) as well as the **Sitka sedge – Pacific water-parsley marshes** (wm50)(Figures 22-23). The latter ecological community is red-listed or analogous to red-listed in BC.

Further out into the lake and near the creek outlet, semi-aquatic plants grew in deep water. Species included great bulrush, mare's tail (*Hippurus vulgaris*), cattails (*Typha latifolia*), water milfoil (*Myriophyllum* species), *Callitriche heterophylla*, *Equisetum fluviatile*, and numerous species of pondweed (*Potamogeton*) (Appendix 2)(Figure 24).

Floating rafts (islands) of vegetation were diverse in species, comprising a mix of wetland and aquatic plant species and sometimes even woody species (e.g. red-osier dogwood, highbush cranberry)(Figures 25 and 26). Some of the floating island plants did not occur elsewhere in the park. Most islands are similar to fen ecosystems but occur on buoyant mats of plant roots and detritus. These islands represent a unique habitat – differing from the shoreline vegetation and from the aquatic plant

communities. Studies have found that floating islands trap nutrients and sediment in the surface vegetation matter. The islands are rich in nutrients compared to surrounding water and sediments at the bottom of the lake or creek (Trivedy et al. 1977). Some of the floating islands functioned more as peninsula since they appeared to be attached to the shoreline.

*Elodea canadensis* was found up both Clearwater and Andalas Creek as far as travelled (Appendix 2)(Figures 1 and 21).



Figure 22. Sweet gale - Sitka sedge fens were found where upland sites meet lake margins and marshes.

Figure 23. Sitka sedge fens and marshes bordered Lakelse Lake in the park (right and below).







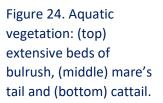




Figure 25. Floating islands of vegetation at Clearwater Creek outlet. Floating fens are unique, nutrient-rich ecosystems.



Figure 26. Close-up of floating rafts of vegetation at Clearwater Creek outlet. Floating fens are unusual, nutrient-rich ecosystems.

### **Species**

Approximately 100 species of vascular plants, and approximately 40 species of mosses, liverworts, and lichens were identified and recorded during the two-day field survey at Lakelse Lake Wetlands Park (**Appendix 2**). This was not an exhaustive floristic survey as the focus was searching for rare species and ecosystems. No listed vascular plants were found but two at-risk lichen species were reported. More search effort in the park in un-surveyed older forests could lead to further occurrences of the lichen species already recorded as well as potentially new, additional species.

Further search effort however is not likely to result in finding the vascular plants currently listed by the BC Conservation Data Centre for the Coast Mountain Natural Resource District. The potential for these

species to occur in the park is relatively low because their habitats do not occur in the park. Early or ephemeral flowering plants may have been overlooked because of the timing of the surveys in 2022. For example, formerly blue-listed adder's mouth orchids (*Hammarbya paludosa* and *Malaxis brachypoda*) have the potential to occur in bog areas in the site but are very small and flower early.

Furthermore, surveys by a specialist in bryophytes (mosses and lichens) and crust lichens may locate additional species in these groups.

Interesting species found within Lakelse Lake park were goblin's gold (*Schistostega pennata*). This species was found on a tip-up of Sitka spruce. This iridescent moss grows in low-light conditions. It has been collected only 40 times in BC (UBC Herbarium Database 2023) but only one time in the Skeena region and a handful of times in Haida Gwaii.

The insectivorous species, *Drosera rotundifolia* and *Utricularia vulgaris*, were found in the bog woodlands on peat mounds and deep-water channels, respectively (Figure 27, Appendix 2). Two other *Utricularia* species (*Utricularia minor* and *U. intermedia* were growing in association with the floating island vegetation.






Figure 27. *Utricularia vulgaris* – common bladderwort (above)

and *Drosera rotundifolia* – round-leaved sundew (below)

#### **At-risk species**

Two blue-listed lichen species were found in the Lakelse Lake Wetlands Park (Table 1). None of the lichens listed by COSEWIC listed in Appendix 1 were detected despite considerable search effort and years of experience with most of the species.

Species	Common name	Listing*	No. of placemarks	No. of individuals (estimated)
Leptogium tacomae <sup>1</sup>	Tacoma jellyskin lichen	SNR, GNR. Not ranked, and not yet included in the BC flora. It will likely be red-listed as it was previously known as <i>Leptogium cyanescens</i> (red-listed).	1	20
Pseudocyphellaria citrina <sup>2</sup>	Yellow specklebelly lichen	SNR, GNR. Not reviewed. Previously known as P. crocata (blue-listed) which has been separated into several species in BC	2	6

#### Table 1. Rare lichen species recorded in the Lakelse Lake Wetlands Park.

\*BC Conservation Data Centre (2023).

<sup>1</sup> In the past, *Leptogium tacomae* has been misidentified as *Leptogium* cyanescens, a red-listed species. The BC Conservation Data Centre has not reviewed the BC material nor added *L. tacomae* to the BC flora.

<sup>2</sup> *Pseudocyphellaria citrina* is not currently blue listed but it is newly described for BC and North America. Historically, this species was called *Pseudocyphellaria crocata* (Lücking et al. 2017).



#### Pseudocyphellaria citrina. Yellow specklebelly. GNR SNR

Figure 28. Yellow specklebelly lichen is not currently listed in B.C. because of new taxonomic information but will likely be blue-listed in the future.

Approximately 6 thalli of *Pseudocyphellaria citrina* were found at two locations in the park (Figure 28). Three thalli were found near the centre of the park (Placemark 118) in a bog forest of western hemlock, redcedar, Sitka spruce and lodgepole pine with skunk cabbage, *Myrica gale, Spiraea douglasii, Sphagnum*, and Sitka sedge. An additional three thalli were found at the northeastern corner the park (Placemark 206) in a riparian forest of Sitka spruce, western hemlock, paper birch and red alder with lady fern, *Viburnum edule*, red osier dogwood, skunk cabbage, and horsetails (Appendix 2). In both cases, yellow specklebelly lichen was found on Pacific crabapple trees. Yellow specklebelly was found at Muller's Bay during the August 2022 field surveys, and Patrick Williston and Curtis Bjork have both found this species near Lakelse Lake in the past (P. Williston pers. comm. 2021; UBC Herbarium Database 2022).

Yellow specklebelly belongs to a complex of species once grouped under the name *Pseudocyphellaria crocata* in North America. Recent genetic evidence has shown that *P. crocata* does not actually exist in BC and North America (Lücking *et al.* 2017). Further taxonomic work is required in B.C. to understand

the distribution and conservation status of the three BC species in this 'crocata' group (*P. citrina*, *P. hawaiiensis*, and P. *holarctica*). *P. citrina* is not currently ranked by the BC Conservation Data Centre (2022) or NatureServe (2022). Because we are uncertain of this species' conservation status it may be prudent to treat it as at-risk until we know more.

*Pseudocyphellaria "crocata"* was previously blue listed in B.C. before this new work was completed. There are 50 collections of *P. crocata* (which could be any of the three species) and three *P. citrina* in the UBC Herbarium (UBC Herbarium Database 2022). This species group is found more frequently along the Coast: the only occurrences found further inland than Lakelse Lake are from the Kispiox region and from Wells Gray Park (UBC Herbarium Database 2022).



### Leptogium tacomae SNR GNR

Figure 29. Close-up photograph of *Leptogium tacomae* taken through the dissecting microscope (left, dry) and field photograph (right, wet, see blue arrow). Specimens look very different when dry or wet.

*Leptogium tacomae* was first described by P. M. Jørgensen and T. Tønsberg in 1999 from a single collection in Mt. Rainier National Park, Washington State. Currently, there are approximately 30 to 40 occurrences in Washington, Oregon and California (Stone and Ruchty 2022, *in press*).

It is not formally known from B.C. The B.C. Conservation Data Centre has not yet added this species to B.C. flora or ranked its conservation status. However, it is unofficially known from a few collections in B.C. UBC Herbarium (2023) houses only one specimen collected by Trevor Goward from Port Alice, BC (2006), and there are several specimens back-logged at the herbarium collected by Curtis Bjork at four sites in two of the large fjord systems (Bute and Toba Inlets) from the south coast. Therefore, there could be a total of six or seven known occurrences of *Leptogium tacomae* for B.C.

This species was often mistaken for the red-listed, blue vinyl lichen, *Leptogium cyanescens*. Blue vinyl lichen has been rarely collected in B.C. (three collections) or Alaska (four collections) but has a wide distribution globally (Consortium of Lichen Herbaria 2023).

About 20 to 30 very small thalli were found on an old crab apple tree in an open riparian forest of Sitka spruce, western hemlock, paper birch and red alder near Schulbuckhand Creek (Placemark 206, Appendix 2). The understory with lush and diverse with crab apples, lady fern, *Viburnum edule*, red osier dogwood, skunk cabbage, and horsetails. It was growing with yellow specklebelly.

This occurrence at Lakelse Lake is the most northerly and inland occurrence of *Leptogium tacomae* in B.C. It is also currently known from two sites in Alaska (near Juneau and Kodiak Island) and occurs in analogous inland, coastal-transitional areas in the Pacific Northwest region of the U.S. With further search effort, we may find that it occurs rarely but more-or-less continuously from California to Alaska. Stone and Ruchty (2023, in press) concluded that "*L. tacomae* has a wide ecological amplitude. This species is likely under-collected and under-reported, and has often been misidentified as *L. cyanescens*".



Figure 30. The old, gnarled Pacific crabapple was cloaked in many mosses and lichens as well as *Leptogium tacomae*.

#### Other noteworthy occurrences and observations

In addition to plants, lichens and ecosystems, numerous observations of wildlife or wildlife sign were made (**Appendix 2**). During the field survey, one Columbia spotted frog was found under red osier dogwood, lady fern and *Scirpus microcarpus* in an open wet riparian forest (Figure 30, Placemark 204).



Figure 31. Columbia spotted frog.

There was evidence that bears foraged in the park frequently. There were bear trails, bear scat, and numerous skunk cabbages harvested (excavated) (Figure 31, **Appendix 2**).



Figure 32. Skunk cabbage were frequently dug up by bears. Moose prints and dung were also noted (Appendix 2).

Currently, the presence of beavers are significantly altering the hydrology of the wetlands in the park. Beaver flooding was also encountered in the previously-logged areas. Numerous large beaver homes, beaver-felled trees and ponds were observed throughout the park (**Appendix 2**).



Figure 33. Beaver lodge in Clearwater Creek.

### Human disturbances

There was a large amount of garbage dumped in the southern part of the park near old logging roads (Placemark 88).

A forestry research plot with plastic blue number tags was observed also at the southern end of the park (Placemark 147).

An old wooden trap was found on Sitka spruce from a former trapline (Placemark 226).

## **Conclusions and recommendations**

This large park was found to support two rare lichen species (*Pseudocyphellaria citrina* and *Leptogium tacomae*), two red-listed and two blue-listed ecological communities as well as regionally-significant ecosystems such as Pacific crab apple woodlands, lodgepole pine – *Sphagnum* bog forests, oldgrowth forests, and lake shore habitats. One additional blue-listed ecological community may occur but further work is needed to confirm. Over 30 thalli of at-risk lichens were found at two placemarks in the Lakelse Lake Wetlands Park on Pacific crabapple in bog woodland and riparian forest.

These epiphytic lichen species are sensitive to edge effects, such as reduced humidity and increased light levels. Implementing buffers around the conservation area will aid in preserving sensitive species near boundaries, especially linear-shaped sites (Bezzola and Coxson 2020). We currently do not know how wide buffers need to be to ensure that lichens and other sensitive species within them will survive and reproduce. Gauslaa *et al.* (2019) found that lichens in the Kispiox interior rainforests were experiencing negative physiological impacts (i.e. permanent loss of the photosynthetic cells) as far as 100 to 120 m from the forest edge into an intact forest though this relationship tended to level off near 80-90 m from recently-harvested edges. However, because provincial parks play such a crucial role in protecting representative ecosystems in the province, even larger buffers (> 120 m) may be required to protect species and ecosystems from edge effects.

Forests are vulnerable to wind damage from prevailing winds during the fall and winter months that funnel up the trough from Kitimat. Windthrow may result in the direct loss of old trees and rare lichens, and may also degrade the favourable forest interior conditions suitable for lichens. The oldgrowth forest adjoins a regenerating cutblock at its eastern boundary. It is recommended that if this adjacent forest stand is logged in the future, a buffer is designated around the park.

The dying crab apple trees observed throughout this area is a threat for this unusual ecological community and for the epiphytic lichens that grow on them.

Groundwater flow and accumulation as well as small drainage systems are critical for the functioning of the wetlands and bog woodlands in the park. Preserving these wetlands will also preserve amphibians, such as the Columbia spotted frog, and other species associated with them. For example, signs of moose and bear using the wetlands were frequently encountered. Accumulation of nutrient-

rich groundwater is also important for the persistence of lichens and other forest species in oldgrowth, humid forests. Sensitive lichen species have been shown to be associated with close proximity to perennial water bodies (Ellis 2012) and to wet, receiving areas (e.g. toe slopes) in general. Therefore, the preservation of these unique wetland ecosystems, and rare lichen survival, critically depends on ensuring that the functioning of the hydrological systems is not disrupted.

Climate change is a major threat to the wetlands and rare lichens found in the park. Species most at risk from climate change are those that have slow dispersal rates, particular microclimate requirements, small populations, restrictive elevations, and whose habitat is limited or occurs in patches (Gayton 2008). Lichens with these life history characteristics may not be able to move to new habitats if ecosystems and plant assemblages shift quickly in response to climate change.

Climate change may reduce summer soil moisture, reduce stream flows from snow-dominated watersheds, reduce snow pack, and cause other changes in hydrology, which may contribute to the loss of some wetland ecosystems and species in the park (Gayton 2008).

Fires in these maritime wetland and forest habitats, while historically rare, may become more common because of a combination of drought events and more frequent storm events causing ignition.

More frequent storm events may also increase the incidence of windthrow of trees and erosion of lakeshore habitat. Fortunately, the southern end of Lakelse Lake is protected from wind and wave action compared to Muller's Bay at the northern end. The extensive beds of aquatic vegetation and the floating islands at the creek outlets are important aquatic habitats.

## **Literature Cited**

- Armstrong, C. G. 2017. Historical ecology of cultural landscapes in the Pacific Northwest of North America. Doctoral Dissertation, Department of Archaeology, Simon Fraser University, Burnaby, BC.
- Armstrong, C., J. Miller, A. C. McAlvay, P. M. Ritchie, and D. Lepofsky. 2021. Historical Indigenous Land-Use Explains Plant Functional Trait Diversity. *Ecology and Society* 26(2):6. <u>https://doi.org/10.5751/ES-12322-260206</u>
- Banner, A., MacKenzie, W., Haeussler, S., Thomson, S., Pojar, J., and R. Trowbridge. 1993. A field guide to site identification and interpretation for the Prince Rupert Forest Region. Land Management Handbook No. 26. Ministry of Forests Research Branch, Victoria, British Columbia, Canada.
- Bezzola, A., Coxson, D., 2020. Lifeboat or sinking ship: will the size and shape of Old-Growth Management Areas provide viable future habitat for temperate rainforest lichens? Can. J. For. Res, 50, 774–787. <u>https://doi.org/10.1139/cjfr-2019-0381</u>
- B.C. Conservation Data Centre. Ministry of Environment. Available: multiple times <u>https://a100.gov.bc.ca/pub//</u> (accessed frequently between August 2022 to March 2023).
- Brodo, I.M., S.D. Sharnoff and S. Sharnoff. 2001. Lichens of North America. Yale University Press, New Haven, New Hampshire, USA. 795 p.
- COSEWIC. 2018. COSEWIC assessment and status report on the Smoker's Lung Lichen, *Lobaria retigera*, in Canada. Committee on the Status of Endangered Wildlife in Canada. Ottawa. xi + 61 pp.(<u>http://www.registrelep-sararegistry.gc.ca/default.asp?lang=en&n=24F7211B-1</u>).

Consortium of Lichen Herbaria. 2023. Accessed frequently Jan to March 2023. http://:lichenportal.org/portal/

- De Groot, A., and P. Bartemucci. 2003. Vegetation inventory analysis for protected areas in the Skeena Region. Unpublished report for Skeena Region, Ministry of Water, Land and Air Protection. 137 pp.
- Digital Air Photos of BC. 2023. https://www2.gov.bc.ca/gov/content/data/geographic-data-services/digitalimagery/air-photos
- E-Flora BC: Electronic Atlas of the Plants of British Columbia [eflora.bc.ca]. 2022. Lab for Advanced Spatial Analysis, Department of Geography, University of British Columbia, Vancouver. [Accessed: multiple times November 30 to December 22, 2022 ]
- Ellis, C.J. 2012. Lichen epiphyte diversity: A species, community and trait-based review. Perspectives in Plant Ecology, Evolution and Systematics 14 (2012) 131–152.
- FrontCounter BC BC. 2022. Natural Resource Online Services. <u>https://portal.nrs.gov.bc.ca/web/client/home.</u> <u>Accessed April 2022</u>.
- Gauslaa, Y., Bartemucci, P., and Solhaug, K. A. 2019. Forest edge-induced damage of cephalo- and cyanolichens in northern temperate rainforests of British Columbia, 439(1432), 434–439.

- Gayton, D., 2008. Impacts of Climate Change on British Columbia's Biodiversity: A review of literature. Forrex series 23. Forrex Forest Research Extension services, Kamloops, B.C. 29 pp.
- Geertsema, M. 1996. Earthflow generated wetlands. Extension Note 20. Forest Sciences, Prince Rupert Forest Region. 5 pp.
- Geertsema, M., Schwab, J.W., 1997. Retrogressive flowslides in the Terrace–Kitimat, British Columbia area: from early post-deglaciation to present—and implications for future slides. Forestry and Geotechnique and Resource Engineering. Proceedings 11th Vancouver Geotechical Society Symposium. BiTech, Vancouver, pp. 115–133.
- Geertsema, M. and J. Pojar. 2007. Influence of landslides on biophysical diversity a perspective from British Columbia. Geomorphology, 89: 55-69.
- Geertsema, M, Blais-Stevens, A., Kwoll, E., Menounos, B., Venditti, J. G., Grenier, A. and K. Weibe. 2017a. Sensitive clay landslide detection and characterization in and around Lakelse Lake, British Columbia, Canada. Sedimentary Geology, December 2017 DOI: 10.1016/j.sedgeo.2017.12.025. <u>https://www.researchgate.net/publication/322037922</u>
- Geertsema, M., Cruden, D.M., and J.C. Clague. 2017b. The landslide-modified glacimarine landscape of the Terrace-Kitimat area, BC. In O. Slaymaker (ed.), Landscapes and Landforms of Western Canada, World Geomorphological Landscapes, DOI: 10.1007/978-3-319-44595-3\_25
- GeoScience BC. 2015. An Assessment of the Economic Viability of Selected Geothermal Resources in British Columbia. Final Report. GeoScience BC Report 2015-11. 338 pp. <u>https://cdn.geosciencebc.com/project\_data/GBCReport2015-11/GBC2015-</u> <u>11 KWL Geothermal%20Economics\_Project\_AppendixB.pdf</u>
- Goward, T., McCune, B. and D. Meidinger. 1994. The lichens of British Columbia: illustrated keys. Part 1. Foliose and Squamulose species. British Columbia Ministry of Forests Special Report Series 8. 81 pp.
- Goward, T. 1999. The lichens of British Columbia: illustrated keys. Part 2. Fruticose species. British Columbia Ministry of Forests Special Report Series 9. 319 pp.
- Heikkinen, Fred. 2023. Personal Communication. Feb-March 2023. Geothermal scientist.
- iMap. BC. 2023. Web-based mapping. https://www2.gov.bc.ca/gov/content/data/geographic-dataservices/web-based-mapping/imapbc
- Kerby, N. *editor.* 2010. Lakelse Lake 2060. A 50 year vision for the Lakelse Watershed. Northwest Community College. 172 pp.
- Lücking, R., B. Moncada, B. McCune, E. Farkas, B. Goffinet, D. Parker, J.L. Chaves, L. Lőkös, P. R. Nelson, T. Spribille, S. Stenroos, T. Wheeler, A. Yanez-Ayabaca, K. Dillman, O.T. Gockman, T. Goward, J. Hollinger, E. A. Tripp, J. Villella, W. R. Álvaro-Alba, C. J. Arango, M. E. S. Cáceres, L. Fernando Coca, C.Printzen, C. Rodríguez, K. Scharnagl, R. Rozzi, E.Soto-Medina, L. S. Yakovchenko. 2017. "*Pseudocyphellaria crocata* (Ascomycota: Lobariaceae) in the Americas is revealed to be thirteen species, and none of them is *P*.

crocata," The Bryologist, 120(4), 441-500.

- MacKenzie, W.H. and J.R. Moran. 2004. Wetlands of British Columbia: a guide to identification. B.C. Min. For., Res. Br., Victoria, B.C. Land Manage. Handb. No. 52.
- McCune, B and L. Geiser. 1997. Macrolichens of the Pacific Northwest. Oregon State University Press and USDA Forest Service, Corvallis, Oregon, U.S.A. xiv + 386 pp.
- NatureServe 2022. NatureSeve Explorer: NatureServe Network Biodiversity Location Data accessed through NatureServe Explorer [web application]. [web application] Arlington, VA. U.S.A. <u>http://services.natureserve.org</u>. (Accessed: October and November 2022).
- Resource Information Standards Committee. 2018. Inventory and survey methods for rare plants and lichens. Standards for components of British Columbia's Biodiversity. No. 43. Prepared by the Ministry of Environment and Climate Change Strategy Ecosystems Branch 37 pp. <u>https://www2.gov.bc.ca/assets/gov/environment/natural-resource-stewardship/nr-laws-policy/risc/inventory and survey methods for rare plants and lichens.pdf</u>
- RPAT. 1996. Prince Rupert Regional Protected Areas Strategy. A protected areas strategy for BC. The Prince Rupert region PAS report. BC Government.
- Sentinel Hub. 2023. https://www.sentinel-hub.com/explore/sentinelplayground/
- Trivedy, R. K., K. P. Sharma, P. K. Goel, and B. Gopal. 1978. Some ecological observations on floating islands. Hydrobiologia 60: 187-190.
- UBC Herbarium Database. 2022. University of British Columbia Herbarium Beatty Biodiversity Museum, Vancouver, BC. Available at: <u>https://www.zoology.ubc.ca/~biodiv/museum/herbarium/database.html</u>

Williston, P. 2020. Kitimat airshed lichen project. Unpublished data.

**Appendix 1.** List of blue and red-listed ecosystems and species that may occur in the Lakelse Lake Wetlands Park, compiled from BC Conservation Data Centre (2022). Their potential for occurring in the park is assessed. Note: Habitat characteristics derived from Goward (1999), Goward *et al.* 1994, Brodo *et al.* 2001, McCune and Geiser 1997, Eflora BC (2022), UBC Herbarium database (2022), BC Conservation Data Centre (2022).

	Scientific Name	English Name	Group	Biogeoclimatic Units	Provincial	BC List	Global	Probability of occurring	Notes
Abies amabilis - Thuja plicata / Gymnocarpium dryopteris       amabilis fir - western redcedar / oak fern       Ecological community       CWHms1/04; CWHms2/04; CWHws2/04; CWHms2/04;       S3 (2004)       Blue       GNR       moderate       be present in basin wetland upland forest type - may no be present in be present in type - may no be present in be present in basin wetland community         Curk ws2/Wb13; trifoliata / Sphagnum spp.       shore sedge - buckbean / preat-mosses       Ecological community       CWHws2/Wb13; CDFmm/Wm04; CDFmm/Wm04; CDFmm/Wm04; CDFmm/Wm04; CDFmm/Wm04; CDFmm/Wm04; CUFWHws1/Wf06; IDFkR/Wf									upland forest
/ Gymnacarplum dryopteris       redcedar / oak fern       community       CWHws1/04; CWHws2/04       S3 (2004)       Blue       GNR       moderate       basin wetland         Abies amabilis - Thuja plicata / Opiopanax horridus Moist       amabilis fir - western redcedar / devil's club       Ecological community       CWHms1/06; CWHms2/06;       S3 (2004)       Blue       G3G4       moderate       basin wetland upland forest type - may not be present in be present in community         Carex limosa - Menyanthes trifoliata / Sphagnum spp.       shore sedge - buckbean / peat-mosses       Ecological community       CWHws1/06; CWHws2/Wb13; ICHmc1/Wb13; ICHvc/Wb13; ICHwc2/Wb13; S3Smk1/Wb13       S3 (2014)       Blue       G3       moderate       bog ecosyster         BGxw2/Wm04; Eleocharis palustris       common spike-rush Herbaceous Vegetation       Ecological COFmm/Wm04; ESSFdv1/; EsSFdv2/Wm04;       S3 (2004)       Blue       GNR       moderate       bog ecosyster         Menyanthes trifoliata - Carex lasiocarpa       buckbean - slender sedge       community       IDFam/Wm04; SBSk2/Wm04       S3 (2004)       Blue       GNR       moderate       bog ecosyster         Menyanthes trifoliata - Carex lasiocarpa       buckbean - slender sedge       community       IDFam/Wm04; SBSk2/Wm06;       S3 (2004)       Blue       G3       moderate       ecosyster         Picea sitchensis / Rubus       Sitka spruce /									type - may not
Abies amabilis - Thuja plicata / Oplopanax horridus Moistamabilis fir - western redcedar / devil's clubEcological communityCWHms1/06; CWHms2/06; CWHms2/06;S3 (2004)BlueG3G4moderateupland forest type - may no be present in basin wetlandCarex limosa - Menyanthes trifoliata / Sphagnum spp.shore sedge - buckbean / peat-mossesEcological communityCWHms1/Wb13; CHWk2/Wb13; ICHvc/Wb13; ICHmc1/Wb13; ICHvc/Wb13; S3 (2014)BlueG3moderatebog ecosysterEcological trifoliata / Sphagnum spp.common spike-rush Herbaceous VegetationEcological communityEcological communityBlueG3moderatebog ecosysterEcological trifoliata - Carex lasiocarpacommon spike-rush Herbaceous VegetationEcological communityEcological communityCDFmm/Wm04; ESFdv1/; EEcological tDFxm/Wm04; ESFdv1/; ESFdv2/Wm04;S3 (2004)BlueGNRmoderatebog ecosysterMenyanthes trifoliata - Carex lasiocarpabuckbean - slender sedge communityEcological communityCDFmm/Wf06; ICHwk1/Wf06; IDFdc/Wf06; IDFdc/Wf06; IDFdc/Wf06; S3 (2004)BlueG3moderatewetland ecosysterPicea sitchensis / RubusSitka spruce /Sitka spruce /Sitka spruce /Lakelse Lk pal Lakelse Lk palLakelse Lk pal Lakelse Lk palLakelse Lk pal Lakelse Lk palILakelse Lk pal Lakelse Lk pal			-						
Abies amabilis - Thuja plicata / Oplopanax harridus Moist       amabilis fir - western redcedar / devil's club Moist Submaritime       Ecological community       CWHms1/06; CWHms2/06; CWHms1/06       S3 (2004)       Blue       G3G4       moderate       be present in basin wetland         Carex limosa - Menyanthes trifoliata / Sphagnum spp.       shore sedge - buckbean / peat-mosses       Ecological community       CWHms1/06; CWHms2/06; CWHms2/Wb13; CWHms2/Wb13; Blue       S3 (2004)       Blue       G3       moderate       bog ecosyster <i>Lifyoliata / Sphagnum spp.</i> peat-mosses       community       Ecological ICHws2/Wb13; SBSmk1/Wb13       S3 (2014)       Blue       G3       moderate       bog ecosyster <i>Lifyoliata / Sphagnum spp.</i> peat-mosses       community       Ecological ICHws2/Wm04; ESSFdv/Wm04;       S3 (2014)       Blue       G3       moderate       bog ecosyster <i>Lifyoliata / Sphagnum spp.</i> common spike-rush       Ecological       IDFxm/Wm04; ESSFdv1/; ESSFdv2/Wm04;       S3 (2004)       Blue       G3R       moderate       bodies, slow         Herbaceous Vegetation       Herbaceous Vegetation       Ecological COFmm/Wm06;       IDFxm/Vm06; IDFdc/Wf06;       S3 (2004)       Blue       G3       moderate       ecosystem <i>Menyanthes trifoliata - Carex</i> <i>lasiocarpa</i> buckbean - slender sedge       community       IDFdk2/W	/ Gymnocarpium dryopteris	redcedar / oak fern	community	CWHws1/04; CWHws2/04	S3 (2004)	Blue	GNR	moderate	
/ Oplopanax horridus Moistredcedar / devil's club Moist SubmaritimeEcological communityCWHms1/06; CWHms2/06; CWHws1/06S3 (2004)BlueG3G4moderatebe present in basin wetlandSubmaritimeMoist SubmaritimeCWHms1/06; CWHms2/06; CWHws2/Wb13; Crex limosa - Menyanthes trifoliata / Sphagnum spp.shore sedge - buckbean / peat-mossesEcological CCMHws2/Wb13; ICHwk2/Wb13; SBSmk1/Wb13S3 (2014)BlueG3moderatebog ecosysterCarex limosa - Menyanthes trifoliata / Sphagnum spp.shore sedge - buckbean / peat-mossesEcological communityICHmc1/Wb13; ICHvc/Wb13; ICHwk2/Wb13; SBSmk1/Wb13S3 (2014)BlueG3moderatebog ecosysterCDFmm/Wm04; Eleocharis palustris Herbaceous Vegetationcommon spike-rush Herbaceous VegetationEcological communityIDFkm/Wm04; SBSrk2/Wm04S3 (2004)BlueGNRmoderatemoderateMenyanthes trifoliata - Carex lasiocarpabuckbean - slender sedgecommunityIDFkm/Wn06; CWHws1/Wf06; ICHwk1/Wf06; IDFdc/Wf06; IDFdc/Wf06; S3 (2004)BlueG3moderateecosystem moing oxbor analogous ecosystemPicea sitchensis / RubusSitka spruce /Sitka spruce /communityIDFkl2/Wf06; SBSdk/Wf06S3 (2004)BlueG3moderatesimilar, analogous ecosystem mapped									
SubmaritimeMoist SubmaritimecommunityCWHws1/06S3 (2004)BlueG3G4moderatebasin wetlandCarex limosa - Menyanthes trifoliata / Sphagnum spp.shore sedge - buckbean / peat-mossesshore sedge - buckbean / peat-mossesCWHws1/Wb13; CMHws2/Wb13; ICHvc/Wb13; ICHwk2/Wb13; SBSmk1/Wb13S3 (2014)BlueG3moderatebog ecosysterCarex limosa - Menyanthes trifoliata / Sphagnum spp.peat-mossescommunityICHwk2/Wb13; SBSmk1/Wb13S3 (2014)BlueG3moderatebog ecosysterEcological Eleocharis palustris Herbaceous Vegetationcommon spike-rush Herbaceous VegetationEcological communityIDFxm/Wm04; SBSdk/Wm04; SBSmk2/Wm04S3 (2004)BlueGNRmoderatebodies, slow moving oxbouMenyanthes trifoliata - Carex lasiocarpabuckbean - slender sedgeEcological communityIDFkk2/Wf06; SBSdk/Wf06; IDFdk2/Wf06; SBSdk/Wf06S3 (2004)BlueG3moderatewetland ecosystem mapaed in analogous ecosystemPicea sitchensis / RubusSitka spruce /Sitka spruce /Sitka spruce /IDFID									
Carex limosa - Menyanthes trifoliata / Sphagnum spp.       shore sedge - buckbean / peat-mosses       Ecological community       CWHws1/Wb13; CWHws2/Wb13; ICHmc1/Wb13; ICHvc/Wb13; ICHwc2/Wb13; SBSmk1/Wb13       S3 (2014)       Blue       G3       moderate       bog ecosyster         BGxw2/Wm04; CDFmm/Wm04; CDFmm/Wm04; CDFmm/Wm04; ESSFdv2/Wm04; Herbaceous Vegetation       community       Ecological community       CDFmm/Wm04; CDFmm/Wm04; SBSdk/Wm04; SBSmk2/Wm04       S3 (2004)       Blue       GNR       moderate       bog ecosyster         Herbaceous Vegetation       Herbaceous Vegetation       Ecological community       Ecological community       CDFmm/Wm04; SBSdk/Wm04; SBSmk2/Wm04       S3 (2004)       Blue       GNR       moderate       bog ecosyster         Menyanthes trifoliata - Carex lasiocarpa       buckbean - slender sedge       Ecological community       CDFmm/Wf06; CWHws1/Wf06; IDFdc/Wf06; ICHwk1/Wf06; SBSdk/Wf06       S3 (2004)       Blue       G3       moderate       ecosystem mapped in ualalogous         Picea sitchensis / Rubus       Sitka spruce /       Sitka spruce /       Sitka spruce /       Idex       Idex       Sitka spruce /       Lakelse Lk pai			-						
Carex limosa - Menyanthes       shore sedge - buckbean / peat-mosses       Ecological community       CWHws2/Wb13; ICHvc/Wb13; ICHvc/Wb13; ICHvc/Wb13; S3 (2014)       Blue       G3       moderate       bog ecosystem         trifoliata / Sphagnum spp.       Fac-mosses       BGxw2/Wm04;       S3 (2014)       Blue       G3       moderate       bog ecosystem         Eleocharis palustris       common spike-rush       Ecological       IDFxm/Wm04; CWH/Wm04;       Fac-mosses       Found along         Herbaceous Vegetation       Herbaceous Vegetation       Ecological       IDFxm/Wm04; SBSdk/Wm04;       S3 (2004)       Blue       GNR       moderate       bodies, slow         Menyanthes trifoliata - Carex       Lecological       ICHwk1/Wf06;       IDFxm/Wm04; SBSdk/Wf06;       S3 (2004)       Blue       G3       moderate       wetland         Menyanthes trifoliata - Carex       Ecological       ICHwk1/Wf06; IDFdc/Wf06;       S3 (2004)       Blue       G3       moderate       ecosystem         Iasiocarpa       buckbean - slender sedge       community       IDFkk2/Wf06; SBSdk/Wf06       S3 (2004)       Blue       G3       moderate       ecosystem         Picea sitchensis / Rubus       Sitka spruce /       Sitka spruce /       IDFkk2/Wf06; SBSdk/Wf06       S3 (2004)       Blue       G3       G3       mod	Submaritime	Moist Submaritime	community	•	S3 (2004)	Blue	G3G4	moderate	basin wetland
Carex limosa - Menyanthes trifoliata / Sphagnum spp.       shore sedge - buckbean / peat-mosses       Ecological community       ICHmc1/Wb13; ICHvc/Wb13; ICHwk2/Wb13; SBSmk1/Wb13       S3 (2014)       Blue       G3       moderate       bog ecosystem         BGxw2/Wm04; CDFmm/Wm04; ESSFdv1/; Eleocharis palustris       common spike-rush Herbaceous Vegetation       Ecological Ecological       IDFxm/Vm04; CSSFdv1/; Ecological       iDFxm/Vm04; SSSdk/Vm04; SSSfdv2/Wm04;       interval interval       moderate       bog ecosystem         Menyanthes trifoliata - Carex Iasiocarpa       community       Ecological interval       IDFxm/Vm04; SSSdk/Wf06; interval       S3 (2004)       Blue       GNR       moderate       moving oxbon         Menyanthes trifoliata - Carex Iasiocarpa       buckbean - slender sedge       community       IDFk2/Wf06; IDFdc/Wf06; interval       S3 (2004)       Blue       G3       moderate       ecosystem         Picea sitchensis / Rubus       Sitka spruce /       Sitka spruce /       interval       interval interval       interval interval       interval interval       interval interval interval interval       Blue       G3       moderate       bog ecosystem         Menyanthes trifoliata - Carex Iasiocarpa       buckbean - slender sedge       interval interval       interval interval interval interval interval interval inter									
trifoliata / Sphagnum spp.peat-mossescommunityICHwk2/Wb13; SBSmk1/Wb13S3 (2014)BlueG3moderatebog ecosysterBGxw2/Wm04;BGxw2/Wm04;CDFmm/Wm04; CWH/Wm04;LLLLLLFound alongEleocharis palustriscommon spike-rushEcologicalIDFxm/Wm04; SBSdk/Wm04;LLL <td< td=""><td></td><td></td><td></td><td></td><td></td><td></td><td></td><td></td><td></td></td<>									
Eleocharis palustris       common spike-rush       Ecological       IDFxm/Vm04; CWH/Wm04;       s3 (2004)       Blue       GNR       moderate       found along         Eleocharis palustris       common spike-rush       Ecological       IDFxm/Vm04; SBSdk/Wm04;       S3 (2004)       Blue       GNR       moderate       bodies, slow         Herbaceous Vegetation       Herbaceous Vegetation       CDFmm/Wf06;       CDFmm/Wf06;       S3 (2004)       Blue       GNR       moderate       wetland         Menyanthes trifoliata - Carex       buckbean - slender sedge       Ecological       IDFdk2/Wf06; IDFdc/Wf06;       S3 (2004)       Blue       G3       moderate       ecosystem         Picea sitchensis / Rubus       Sitka spruce /       Sitka spruce /       Sitka spruce /       IDFace       IDFdk2/Wf06; SBSdk/Wf06       S3 (2004)       Blue       G3       moderate       ecosystem		•	•						
Eleocharis palustris       common spike-rush       Ecological       CDFmm/Wm04; CWH/Wm04;       ssicharis       found along         Eleocharis palustris       common spike-rush       Ecological       IDFxm/Wm04; SBSdk/Wm04;       ssicharis       gsicharis       gsicharisgsicharis       gsicharis       g	trifoliata / Sphagnum spp.	peat-mosses	community		\$3 (2014)	Blue	G3	moderate	bog ecosystem
Eleocharis palustris       common spike-rush       Ecological       ESSFdv/Wm04; ESSFdv1/; ESSFdv2/Wm04;       s <t< td=""><td></td><td></td><td></td><td></td><td></td><td></td><td></td><td></td><td></td></t<>									
Eleocharis palustris       common spike-rush       Ecological       ESSFdv2/Wm04;       sa 2004)       Blue       GNR       Iarger water bodies, slow moderate         Herbaceous Vegetation       Herbaceous Vegetation       CDFmm/Wf06;       S3 (2004)       Blue       GNR       moderate       moving oxbow         Menyanthes trifoliata - Carex       Ecological       CDFmm/Wf06;       CWHws1/Wf06;       S3 (2004)       Blue       G3       moderate       wetland         Iasiocarpa       buckbean - slender sedge       community       IDFdk2/Wf06; SBSdk/Wf06       S3 (2004)       Blue       G3       moderate       similar, analogous         Picea sitchensis / Rubus       Sitka spruce /       Intervent       Int									U
Eleocharis palustris       common spike-rush       Ecological       IDFxm/Wm04; SBSdk/Wm04;       Saster 2000       Blue       GNR       moderate       bodies, slow         Herbaceous Vegetation       Herbaceous Vegetation       community       SBSmk2/Wm04       S3 (2004)       Blue       GNR       moderate       moving oxbor         Menyanthes trifoliata - Carex       Ecological       ICDFmm/Wf06;       CWHws1/Wf06; IDFdc/Wf06;       Herbaceous Vegetation       wetland         Iasiocarpa       buckbean - slender sedge       community       IDFdk2/Wf06; SBSdk/Wf06       S3 (2004)       Blue       G3       moderate       ecosystem         Picea sitchensis / Rubus       Sitka spruce /       Intervent									
Herbaceous Vegetation       Herbaceous Vegetation       community       SBSmk2/Wm04       S3 (2004)       Blue       GNR       moderate       moving oxbor         Menyanthes trifoliata - Carex       Ecological       CDFmm/Wf06; UCHws1/Wf06; IDFdc/Wf06;       Feed	Electronic a structure		Factor deal						-
Menyanthes trifoliata - Carex       Ecological       CDFmm/Wf06; CWHws1/Wf06;       wetland         Iasiocarpa       buckbean - slender sedge       community       IDFdk2/Wf06; SBSdk/Wf06       S3 (2004)       Blue       G3       moderate       ecosystem         Picea sitchensis / Rubus       Sitka spruce /       S			•		ca (2004)	Dhua	CNID		
Menyanthes trifoliata - Carex       buckbean - slender sedge       Ecological       CWHws1/Wf06; ICHwk1/Wf06; IDFdc/Wf06;       S3 (2004)       Blue       G3       moderate       ecosystem         Jasiocarpa       buckbean - slender sedge       community       IDFdk2/Wf06; SBSdk/Wf06       S3 (2004)       Blue       G3       moderate       ecosystem         Picea sitchensis / Rubus       Sitka spruce /       Sitka spruce /       Intervalue       Interva	Herbaceous vegetation	Herbaceous Vegetation	community		53 (2004)	Blue	GNR	moderate	moving oxbows
Menyanthes trifoliata - Carex       Ecological       ICHwk1/Wf06; IDFdc/Wf06;       S3 (2004)       Blue       G3       wetland       ecosystem         Iasiocarpa       buckbean - slender sedge       community       IDFdk2/Wf06; SBSdk/Wf06       S3 (2004)       Blue       G3       moderate       ecosystem         In pricea sitchensis / Rubus       Sitka spruce /       In pricea									
Iasiocarpa       buckbean - slender sedge       community       IDFdk2/Wf06; SBSdk/Wf06       S3 (2004)       Blue       G3       moderate       ecosystem         Image: site start in the	Manusathas trifalists Carey		Faclasian						
Picea sitchensis / Rubus     Sitka spruce /			-		c2 (2004)	Dhua	62	un a da vata	
Picea sitchensis / Rubus     Sitka spruce /	lasiocarpa	buckbean - siender sedge	community	IDF0K2/W106; SBS0K/W106	53 (2004)	Blue	G3	moderate	
Picea sitchensis / Rubus     Sitka spruce /     ecosystem									,
Picea sitchensis / Rubus     Sitka spruce /     mapped in									-
Picea sitchensis / Rubus     Sitka spruce /     Lakelse Lk part									
	Ricog sitchonsis / Pubus	Sitka spruce /							
		• •	Ecological						
1 Submaritime 1 community CWHws1/07 S2 (2010) Red G3 high 2002.			-	CW/Hws1/07	\$2 (2010)	Red	63	high	

Scientific Name	English Name	Group	Biogeoclimatic Units	Provincial	BC List	Global	Probability of occurring	Notes
Pinus contorta / Arctostaphylos uva-ursi	lodgepole pine / kinnikinnick	Ecological community	CWHws1/02; CWHws2/02	S2 (2004)	Red	GNR	low	Xeric site series. Usually on steep ridges or on very well- drained coarse parent materials.
Populus trichocarpa - Alnus rubra / Rubus spectabilis	black cottonwood - red alder / salmonberry	Ecological community	CDFmm/08; CWHdm/09; CWHds1/09; CWHds2/09; CWHmm1/09; CWHms1/08; CWHms2/08; CWHvm1/10; CWHwm/06; CWHws1/08; CWHws2/08; CWHxm1/09; CWHxm2/09	S3 (2010)	Blue	GNR	low	No middle fluvial bench habitat present but may be analogous ecosystem
Salix sitchensis - Salix Iasiandra var. Iasiandra / Lysichiton americanus	Sitka willow - Pacific willow / skunk cabbage	Ecological community	CDFmm/Ws51; CWH/Ws51; ICH/Ws51	S3 (2022)	Blue	G2	moderate	Likely to occur
Thuja plicata - Picea sitchensis / I vsichiton	western redcedar - Sitka	Ecological	CDFmm/Ws54; CWHdm/12; CWHdm/Ws54; CWHds1/12; CWHds1/Ws54; CWHds2/12; CWHds2/Ws54; CWHmm1/12; CWHmm1/Us54; CWHms1/11; CWHms1/Ws54; CWHms2/11; CWHms2/Ws54; CWHvh1/13; CWHvh1/Ws54; CWHvh1/13; CWHvh2/Ws54; CWHvm1/14; CWHvm1/Ws54; CWHwh1/12; CWHvm1/Ws54; CWHwh1/12; CWHwh1/Ws54; CWHwh2/06; CWHwh2/Ws54; CWHws1/11; CWHws1/Ws54;					
sitchensis / Lysichiton americanus	western redcedar - Sitka spruce / skunk cabbage	Ecological community	CWHws1/Ws54; CWHws2/Ws54;	S3? (2004)	Blue	G3?	high	Likely to occur

Scientific Name	English Name	Group	Biogeoclimatic Units	Provincial	BC List	Global	Probability of occurring	Notes
			CWHxm1/Ws54;					
			CWHxm2/Ws54					
								Occurs on dry
Tsuga heterophylla - Pinus	western hemlock -			6363				ridge crests
contorta / Pleurozium schreberi	lodgepole pine / red- stemmed feathermoss	Ecological Community	CWHws1/03; CWHws2/03	S2S3 (2007)	Blue	G2G3	low	and upper slopes
Schreben		Community		(2007)	Blue	0205	10 00	occurs on
								snags of
								mountain
								hemlock and
								yellow cedar in
								patterned fens, generally at
Acroscyphus								higher
sphaerophoroides	mountain crab-eye	Lichen	CWHws	S2 (2019)	Red	GNR	low	elevations.
			CWHvm; ESSFwv; ESSFwvp;			G4G5		
Fuscopannaria ahlneri	corrugated crackers	Lichen	ICHmc	S3 (2019)	Blue	(2002)	moderate	Found nearby
			CWHvm; CWHws; ESSFvc;					Found reaction
			ESSFwcp; ESSFwk; ESSFwvp; ICHmc; ICHvc; ICHvk; ICHwk;					Found nearby in Lakelse Lake
Lobaria retigera	smoker's lung	Lichen	MHmm; SBSvk	S3 (2019)	Blue	GNR	high	park.

Scientific Name	English Name	Name Group Biogeoclimatic Units I		Provincial	BC List	Global	Probability of occurring	Notes
			BAFAun; BGxh; CWHwm;					
			ESSFwc; ESSFwcp; ESSFwv;					
			ESSFwvp; ICHmc; ICHmw;					
			ICHvk; ICHwk; IDFdk; MHmm;			G3G5		
Nephroma isidiosum	pebbled paw	Lichen	MSdm; SBSdh; SBSdw; SBSwk	S3 (2010)	Blue	(2006)	high	Found nearby
			BAFAun; CWHds; CWHvm;					
			CWHxm; ESSFwcp; ESSFwvp;					
			ICHmc; ICHvk; ICHwk; MHmm;					
Nephroma occultum	cryptic paw	Lichen	SBSvk	S3 (2019)	Blue	G4 (2007)	high	Found nearby
								known only
						G3G4		from subalpine
Peltigera gowardii	northwest waterfan	Lichen		S2 (2019)	Red	(2013)	low	streams
								Found at
								Robinson Lk,
Pseudocyphellaria				S2S3		/ >		south of
rainierensis	oldgrowth specklebelly	Lichen	CWHvh; CWHvm; CWHwh	(2019)	Blue	G4 (2017)	high	Lakelse Lk.
								Found on large
								cottonwoods
						G3G4		near
Sclerophora peronella	frosted glass-whiskers	Lichen	CWHws	S1 (2002)	Red	(2013)	low	Kitsumkalum L.
								Habitat is not
								well
								understood,
			CDFmm; CWHdm; CWHds;	6262				new taxonomic
			CWHms; CWHvh; CWHwh;	S2S3		CND		work on this
Scytinium californicum	midlife vinyl	Lichen	CWHws; CWHxm; IDFun	(2010)	Blue	GNR	moderate	group.
								Found only
								once in Canada
<b>Finidana</b> waxaanada		<b>N</b> 4	01/11	C1 (2015)	Deal	(2012)	1	in Douglas fir
Fissidens pauperculus	poor pocket moss	Moss	СѠН	S1 (2015)	Red	G3? (2012)	low	forests.

Scientific Name	English Name	Group	Biogeoclimatic Units	Provincial	BC List	Global	Probability of occurring	Notes
			BAFAun; BAFAunp; CMAunp;					
			CWHdm; CWHds; CWHms;					
			CWHun; CWHvm; CWHws;					
			ESSFdc; ESSFdcp; ESSFdcw;					
			ESSFdk; ESSFdkp; ESSFdku;					
			ESSFdkw; ESSFdm; ESSFdmp;					
			ESSFdmw; ESSFdv; ESSFdvp;					
			ESSFdvw; ESSFmc; ESSFmcp;					
			ESSFmk; ESSFmkp; ESSFmm;					
			ESSFmmp; ESSFmv; ESSFmvp;					
			ESSFmw; ESSFmwp;					
			ESSFmww; ESSFvc; ESSFvcp;					
			ESSFvcw; ESSFwc; ESSFwcp;					
			ESSFwcw; ESSFwk; ESSFwm;					
			ESSFwmp; ESSFwmw; ESSFwv;					
			ESSFwvp; ESSFxc; ESSFxcp;					
			ESSFxcw; ESSFxv; ESSFxvp;					
			ESSFxvw; ICHdm; ICHdw;					
			ICHmc; ICHmk; ICHmm;					
			ICHmw; ICHvk; ICHwk; IDFdc;					
			IDFdk; IDFdm; IDFdw; IDFww;					
			IDFxc; IDFxh; IMAun; IMAunp;					
			MHmm; MHmmp; MSdc;					Found at
			MSdk; MSdm; MSdv; MSmw;					higher
			MSxk; MSxv; SBPSxc; SBSdh;	S2S3		G3G4		elevations than
Pinus albicaulis	whitebark pine	Vascular plant	SBSmc; SBSvk; SBSwk	(2019)	Blue	(2020)	low	occur in sites.
								Found at
								higher
			BAFA; BWBSdk; BWBSvk;					elevations than
Polemonium boreale	northern Jacob's-ladder	Vascular plant	CMA; ESSFmv; IMA	S3 (2019)	Blue	G5 (2016)	low	occur in sites.

Plot/Placemark	Date Created	Latitude	Longitude	Species	Number of individuals	Description (Note: Cw=western redcedar, Hw=western hemlock, Ss=Sitka spruce, Ep=paper birch, Hm=mountain hemlock, Yc=yellow cedar, Pl=lodgepole pine)
						Furlong Bay boat lunch to look at
						Elodea canadensis in shallow area.
						Photos. It is abundant in the 'bay'
						between boat launch, float and
						shore. Alnus incana - Carex sitchensis - Cornus stolonifera
						habitat at shoreline. Estimate > 40
						m2 of water surface. It looks like it
						has patchy distribution from the
						surface but could be thick below
						surface. It is the dominant aquatic
						plant here. It does not appear to be
						as abundant on other side of the
						boat launch. There is some washed
Placemark 84	2022-08-26T08:06:28	54.39046632	-128.5336102			up in the 'tide line' on the beach.
						At south end of park on quad road.
						Boundary sign. Using old logging
						road to access deeper into park
						from this end. 2nd growth forest -
		F 4 99 6 49 45	100			Dense young canopy, no understory
Placemark 86	2022-08-26T09:48:48	54.3264245	-128.558574			development
Placemark 87	2022-08-26T10:00:29	54.32906787	-128.5617076			Beaver-flooded pond.
						Still 2nd growth with swamps.
						Photo of garbage bins, buckets, etc.
						Photo of bear scat just after this. Edge of Typha latifolia, skunk
						cabbage, Scirpus microcarpus,
						Spiraea douglasii wetland. Ws01
Placemark 88	2022-08-26T10:17:53	54.330007	-128.5634612			site? Saw Steller's jay

# Appendix 2. Geographic locations of species and field observations at the Lakelse Lake Wetlands Park. Listed lichens are highlighted.

Plot/Placemark	Date Created	Latitude	Longitude	Species	Number of individuals	Description (Note: Cw=western redcedar, Hw=western hemlock, Ss=Sitka spruce, Ep=paper birch, Hm=mountain hemlock, Yc=yellow cedar, Pl=lodgepole pine)
	2022 00 26740 24 42	54 22000262	120 5640264			Photo of wet area and good
Placemark 89	2022-08-26T10:24:12	54.33000363	-128.5640364			crossing spot. Pink flagging at start of the
						wetland. Spiraea douglasii, Alnus
						incana, skunk cabbage, Equisetum
						fluviatile, Scirpus microcarpus, lady
Placemark 90	2022-08-26T10:35:57	54.32910843	-128.5664447			fern, Calamagrostis canadensis.
						Squirrel nest? In 2nd growth forest
Placemark 91	2022-08-26T10:47:19	54.32917493	-128.5681059			here
Placemark 92	2022-08-26T10:50:20	54.32907297	-128.5686983			Road again
						Large beaver pond near road - deep
						water, Typha latifolia, tall and wide
Placemark 93	2022-08-26T10:53:07	54.32952717	-128.5695875			beaver dam.
						Tributary of Clearwater Creek -
Placemark 94	2022-08-26T11:06:29	54.33001897	-128.5744759			photo
Placemark 95	2022-08-26T11:12:20	54.33193385	-128.5747238			Trail
						Dead Malus fusca. Moose prints
						(photo 11:15 to 11:20). Large Cw Sx
						skunk cabbage site before logged.
Placemark 96	2022-08-26T11:14:07	54.33220895	-128.5750578			Large stumps - see photo
						small stand of crabapple-skunk
						cabbage-lady fern. Most have died
						back, few still living. Dying back because of canopy closure and
						decreased light or from insect
Placemark 97	2022-08-26T11:29:54	54.33544763	-128.5754263			attack?

Plot/Placemark	Date Created	Latitude	Longitude	Species	Number of individuals	Description (Note: Cw=western redcedar, Hw=western hemlock, Ss=Sitka spruce, Ep=paper birch, Hm=mountain hemlock, Yc=yellow cedar, Pl=lodgepole pine)
Placemark 98	2022-08-26T11:35:27	54.33569625	-128.5751046			Larger Cw, few tip ups. Seems to be a patch of unlogged older forest. Skunk cabbage, lady fern and devil's club. Collected mosses from tip up soils. Lepidozia reptans, Plagiothecium sp, and Plagiochila porelloides
Flacemark 50	2022-08-20111.55.27	54.55509025	-128.3731040			back into logging. Smaller stumps
Placemark 99	2022-08-26T11:46:28	54.33610312	-128.5750097			here.
Placemark 100	2022-08-26T11:51:12	54.33692452	-128.5750716			Dead crabapple
Placemark 101	2022-08-26T11:54:45	54.33728202	-128.5756606			crabapple in 2nd growth plantation. Dense rgenerating stand for most part. Old road? Note: the very dark forest on Google Earth is young dense plantation (I had thought it was old at first).
Placemark 102	2022-08-26T12:03:11	54.33879532	-128.577067			small clump of 3 crabapple. All died. Web worm or stem exclusion (reduced light)? Still 2nd growth forest with large stumps. Burned.
Placemark 103	2022-08-26T12:05:56	54.33914885	-128.5772041			nice stand of crabapple and skunk cabbage. Some pressed over (snow?) but most living;. Hookeria lucens and Sphagnum girgensohnii (collected), Jamesoniella autumnalis, Rhizomnium magnifolium.
Placemark 104	2022-08-26T12:10:11	54.33923272	-128.5771973			More Malus fusca (living)
Placemark 105	2022-08-26T12:11:58	54.3393648	-128.5773122			Crabapple is common in this stretch of 2nd growth forest

Plot/Placemark	Date Created	Latitude	Longitude	Species	Number of individuals	Description (Note: Cw=western redcedar, Hw=western hemlock, Ss=Sitka spruce, Ep=paper birch, Hm=mountain hemlock, Yc=yellow cedar, Pl=lodgepole pine)
Placemark 106	2022-08-26T12:13:24	54.33949265	-128.5775854			old forest of Ss, Cw, false azalea and crabapple (some leaning, some thin crowns - defoliated?). Vaccinium ovalifolium, Scirpus microcarpus. Fallen old Cw Hw (rarely Hm). Old large Malus fusca. Very open forest, snags, dead tops, Lobaria oregana, Lobaria linita on crabapple (see photos). Collected Vahliella saubinetii with apothecia from crabapple. Peltigera collina, Frullania nisquallensis Linnaea borealis, Spiraea douglasii, Rhytidiadelphus triquestris, Rhytidiadelphus loreus, Equisetum arvense, Hylcomium splendens, Vaccinium alaskense, skunk cabbage. Huperzia selago
Placemark 107	2022-08-26T12:31:41	54.33956618	-128.5777856			Same ecosystem - Fuscopannaria/Vahliella saubinetii Collected small piece to compare. > 30 patches of it - abundant on crabapple
Placemark 108	2022-08-26T12:38:04	54.33955122	-128.5783051			Extensive crabapple and skunk cabbage. Many crabapple have died, or if living, then not all all branches living.

Plot/Placemark	Date Created	Latitude	Longitude	Species	Number of individuals	Description (Note: Cw=western redcedar, Hw=western hemlock, Ss=Sitka spruce, Ep=paper birch, Hm=mountain hemlock, Yc=yellow cedar, Pl=lodgepole pine)
						Same forest. Ss, Cw, Hw, Hm,
						feathermosses, false azalea, skunk cabbage, Vaccinium
						ovalifolium/alaskense. Collected
						mosses and liverwort on organic
						turf at edge of depression. Nearby
						photo of Platismatia herrei,
Placemark 109	2022-08-26T12:45:32	54.33961212	-128.5785386			Platismatia glauca
						More dead crabapple - photo. Also
						Ledum groenlandicum, Cornus
Placemark 110	2022-08-26T12:51:43	54.33992713	-128.5786815			canadensis, Vaccinium parvifolium
						Photo of Alnus incana attacked by
Placemark 111	2022-08-26T12:55:25	54.34016432	-128.5787341			leaf roller. Photo is better location.
						More dead crabapple with skunk
						cabbage and Sphagnum
Placemark 112	2022-08-26T12:57:32	54.34030443	-128.5787803			girgensohnii
						Open forest Hw Cw (few Ss, Hm,
						maybe a few Yc mixed in?). Bog
						forest. Many of the Hw are
						snags/standing dead. Skunk
						cabbage, Cinna latifolia, Ledum groenlandicum, small crabapple,
						false azalea, Carex disperma,
						Lycopus uniflorus, Vaccinium
						alaskense, Oenanthe sarmentosa,
						Myrica gale, Carex sitchensis,
Placemark 113	2022-08-26T13:01:00	54.34065618	-128.5788334			Sphagnum sp.
						Collected Sphagnum sp, Gyrothyria
Placemark 114	2022-08-26T13:08:01	54.34095883	-128.5788676			sp.

Plot/Placemark	Date Created	Latitude	Longitude	Species	Number of individuals	Description (Note: Cw=western redcedar, Hw=western hemlock, Ss=Sitka spruce, Ep=paper birch, Hm=mountain hemlock, Yc=yellow cedar, Pl=lodgepole pine)
						Carex sitchensis - Spiraea douglasii
						ecosystem with Hw-Ss-Cw trees on mounds, many standing dead.
						Widely spaced trees. Deep muck in
						depressions (sunk to both knees).
						Skunk cabbage has been excavated
Placemark 115	2022-08-26T13:18:42	54.34137258	-128.5791935			here too.
						Pine is part of the canopy now.
						Forest is still very open with widely-
						spaced trees. Trees on elevated
						mounds. Lots of shrubs such as
						Myrica gale, Spiraea douglasii.
						Carex sitchensis , skunk cabbage,
						Sphagnum, some Malus fusca
						(rare), Ochrelechia oregonensis
Placemark 116	2022-08-26T13:27:49	54.3420488	-128.5790673			seems same as collected Aug 25.
						Tall Myrica gale (1.5 m), skunk
		<b>F</b> 4 9 49 4 4999				cabbage, Spiraea douglasii, Carex
Placemark 117	2022-08-26T13:34:21	54.34244008	-128.579175			sitchensis
						Same ecosystem -
						Pseudocyphellaria citrina on
				Pseudocyphellaria		crabapple Seems to be same one as yesterday. At least 3 thalli.
Placemark 118	2022-08-26T13:39:41	54.34267443	-128.5792291	citrina		Calliergon sp.
	2022-00-20113.33.41	54.54207445	120.3732231	citillu		More pine, lower shrubs and more
						Sphagnum. Stopped tracking after
						this, no Pl 120. Notes for Placemark
						120 = Bracken fern, Coptis trifoliata,
Placemark 119	2022-08-26T13:51:17	54.34329608	-128.5799417			Epilobium ciliolatum,

Plot/Placemark	Date Created	Latitude	Longitude	Species	Number of individuals	Description (Note: Cw=western redcedar, Hw=western hemlock, Ss=Sitka spruce, Ep=paper birch, Hm=mountain hemlock, Yc=yellow cedar, Pl=lodgepole pine)
						Lower shrub cover. Skunk cabbage, Sphagnum, lady fern, small-statured crabapple, Lycopus uniflorus, Carex disperma, Ledum groenlandicum, Epilobium ciliolatum, Vaccinium parvifolium, Vaccinium alaskense.
Placemark 121	2022-08-26T14:11:35	54.34600605	-128.5801013			Skunk cabbage dug up
Placemark 122	2022-08-26T14:14:03	54.34612865	-128.5801515			Bidens cernua Collected. > 20 plants
Placemark 123	2022-08-26T14:20:28	54.34611943	-128.580247			Sphagnum squarrosum, buckbean, more Bidens cernua, 100 plants
Placemark 124	2022-08-26T14:22:41	54.34619975	-128.5803034			Channels, slough areas, Sparganium angustifolium collected. Photo. Blechnum spicant.
Placemark 125	2022-08-26T14:29:04	54.34729673	-128.5800453			A lot of the skunk cabbage hearts have been excavated here - photo.
Placemark 126	2022-08-26T14:31:28	54.3475411	-128.5797868			Photo of Rubus chaemomorus. Into Carex sitchensis, Myrica gale, Spiraea douglasii, skunk cabbage, Calamagrostis canadensis.
Placemark 127	2022-08-26T14:35:22	54.34765403	-128.5796935			Nuphar polysepalum pond. Too deep to cross. Galium trifidum
Placemark 128	2022-08-26T14:52:55	54.34745158	-128.5804956			Cicuta bulbifera 2 plants, did not collect because not enough. Myrica gale, Spiraea douglasii, skunk cabbage, buckbean, Carex sitchensis, Nuphar in ponds.

Plot/Placemark	Date Created	Latitude	Longitude	Species	Number of individuals	Description (Note: Cw=western redcedar, Hw=western hemlock, Ss=Sitka spruce, Ep=paper birch, Hm=mountain hemlock, Yc=yellow cedar, Pl=lodgepole pine)
						Drosera rotundifolia abundant here
						> 50 indiv, photo. Rubus
						chamaemorus, Trientalis arcticus,
						Bidens cernua, bear scat, Oxycoccus oxycoccus, Kalmia microphylla,
						Ledum groenlandicum on
Placemark 129	2022-08-26T14:57:22	54.3473737	-128.580545			Sphagnum mounds
						wet deep channel bordered by
						Myrica gale, Spiraea douglasii,
						Sphagnum. In pool, large Utricularia
Placemark 130	2022-08-26T15:06:49	54.34740665	-128.5807537			vulgaris
						Same Cicuta bulbifera . 2 plants.
						Comarum palustre, Bidens cernua,
Placemark 131	2022-08-26T15:13:22	54.34716888	-128.5808117			Nuphar polysepalum,
						Bidens cernua, false azalea,
						Sphagnum, Linnaea borealis,
						Vaccinium alaskense, Menyanthes trifoliata, Oxycoccus oxycoccus.
Placemark 132	2022-08-26T15:15:57	54.34698665	-128.5807869			More large Utricularia vulgaris
	2022-00-20115.15.57	54.54058005	-128.3807803			Big bear scat. Edge of slough
Placemark 133	2022-08-26T15:19:34	54.34667775	-128.5807301			channel here.
						More bear scat. Now across slough.
						Open forest with abundant snags
						Hw-Cw (Yc and Hm present, too?)
						Skunk cabbage, Carex sitchensis,
						Vaccinium species, Menziesia
Placemark 134	2022-08-26T15:24:02	54.34661598	-128.5809523			ferruginea.
						Dryopteris expansa. Hw-Cw (Ss)
Placemark 135	2022-08-26T15:28:35	54.34689443	-128.5811651			with skunk cabbage, Sphagnum.
						Slough, channel with Nuphar
Placemark 136	2022-08-26T15:43:12	54.3471643	-128.5824165			polysepalum

Plot/Placemark	Date Created	Latitude	Longitude	Species	Number of individuals	Description (Note: Cw=western redcedar, Hw=western hemlock, Ss=Sitka spruce, Ep=paper birch, Hm=mountain hemlock, Yc=yellow cedar, Pl=lodgepole pine)
Placemark 137	2022-08-26T15:46:15	54.34689753	-128.5825301			Crabapple. Open forest with lots of standing dead trees. Ss, Hw, Cw (rare Yc and Hm, too?) Spiraea douglasii, skunk cabbage, Calamagrostis canadensis, Sphagnum,
Placemark 137	2022-08-26T15:50:55	54.34689753	-128.5825301			Malus fusca, more skunk cabbage digging.
Placemark 139	2022-08-26T16:07:27	54.34438812	-128.5820777			same forest as northern transect. Open Ss, Hw, Cw Pl Sphagnum, Skunk cabbage, Vaccinium alaskense, Ledum groenlandicum bog woodland type. Collected Juncus articulatis and Agrostis aequivalvis
Placemark 140	2022-08-26T16:13:32	54.3440317	-128.5824006			Same ecosystem, more Bidens cernua
Placemark 141	2022-08-26T16:28:45	54.34253882	-128.5830904			Interesting bracken understory. Ss- Hw-Pl-Cw-Hm with tall dominant bracken fern - Pteridium aquilinum - but also Carex sitchensis, Ledum groenlandicum, Rubus chamaemorus, Vaccinium alaskense, Vaccinium parvifolium, Vaccinium vitis-idaea
Placemark 142	2022-08-26T16:38:36	54.3410789	-128.5835819			Bracken understory continues, sometimes 1.5 m tall. Sphagnum, feathermosses under bracken. Ledum groenlandicum, Kalmia microphylla, Rubus chamaemorus,

Plot/Placemark	Date Created	Latitude	Longitude	Species	Number of individuals	Description (Note: Cw=western redcedar, Hw=western hemlock, Ss=Sitka spruce, Ep=paper birch, Hm=mountain hemlock, Yc=yellow cedar, Pl=lodgepole pine)
						Cornus canadensis. Hw-Pl-Cw and few Ss.
Placemark 143	2022-08-26T16:50:20	54.33914943	-128.5835776			Bracken understory continued
Placemark 144	2022-08-26T16:51:46	54.33888788	-128.5836806			Back to dense plantation.
Placemark 145	2022-08-26T16:57:35	54.33810263	-128.5822046			Crabapple in plantation with Tiarella trifoliata.
Placemark 146	2022-08-26T17:01:04	54.33761535	-128.5809929			Crabapple clump, fallen over, mostly dead.
Placemark 147	2022-08-26T17:33:35	54.3307963	-128.5727259			Forest growth and yield plot or research? See photos of blue number tags.
Discomeric 106	2022.08.20708-28-04	54 25 625 8	100 565 2977			Day 2 at Lakelse wetlands park. Parked at Cabin road, Snowy owl bay trail sign. Following ATV trail into forest. Near Schulbackhand Creek. Collected Sphaerophorus tuckermanii and Nephroma parile on Ss in rich forest. Ss - Ep - Hw - red alder open forest with lady fern, Viburnum edule, Cornus stolonifera, and some skunk
Placemark 196	2022-08-30T08:38:04	54.356358	-128.5653877			cabbage. Porella navicularis. Collected Polytrichum commune.
Placemark 197	2022-08-30T08:47:49	54.35633288	-128.5654583			Same ecosystem on disturbed soil near the ATV trail.

Plot/Placemark	Date Created	Latitude	Longitude	Species	Number of individuals	Description (Note: Cw=western redcedar, Hw=western hemlock, Ss=Sitka spruce, Ep=paper birch, Hm=mountain hemlock, Yc=yellow cedar, Pl=lodgepole pine)
Placemark 198	2022-08-30T08:50:48	54.35635633	-128.5657164			Wetter, open area. Crabapple with thin crowns, some widely spaced Ep, Ss, Viola sp, tall Cornus stolonifera/sericea, Equisetum arvense
Placemark 199	2022-08-30T08:54:06	54.35628317	-128.5655464			Open Ep and Ss forest. Dead crabapple, lots of Cornus sericea. Peltigera collina, Lobaria scrobiculata, Antitrichia curtipendula, Fuscopannaria leucostictoides.
Placemark 200	2022-08-30T08:59:29	54.35604985	-128.5651206			Same ecosystem. Big opening of Cornus stolonifera - Spiraea douglasii. Goodyera oblongifolia on edge of opening. Same ecosystem.
Placemark 201	2022-08-30T09:07:21	54.35581938	-128.5649636			Big open area with Spiraea douglasii, Cornus stolonifera, Alnus incana, Scirpus microcarpus
Placemark 202	2022-08-30T09:11:21	54.35556608	-128.5650332			Into Ep-Ss rich forest again, same ecosystem as earlier. Forest is open with Cornus sericea, Spiraea douglasii-skunk cabbage-
Placemark 203	2022-08-30T09:16:48	54.35526553	-128.5651127			lady fern openings. Frequent crabapple but they appear to have died.
Placemark 204	2022-08-30T09:20:15	54.3552406	-128.5651442			Photo of frog - Columbia spotted frog. Under Cornus sericea, lady fern and Scirpus microcarpus.

Plot/Placemark	Date Created	Latitude	Longitude	Species	Number of individuals	Description (Note: Cw=western redcedar, Hw=western hemlock, Ss=Sitka spruce, Ep=paper birch, Hm=mountain hemlock, Yc=yellow cedar, Pl=lodgepole pine)
						More very large crabapple, died back and some re-sprouting. Thick
						with Cornus sericea, Spiraea
						douglasii, tall Athyrium filix-femina,
						leseor cover skunk cabbage and
						Equisetum arvense. Salmonberry
Placemark 205	2022-08-30T09:26:33	54.3552199	-128.5656876			present. Back to forest - Ss Hw-Ep Cw-red
				Pseudocyphellaria		alder. three thalli of
Placemark 206	2022-08-30T09:30:33	54.3554368	-128.5662036	citrina	3	Pseudocyphellaria citrina. Collected.
						Back to forest - Ss Hw-Ep Cw.
						Interesting Leptogium tacomae on
		F 4 9 F F 49 69				crabapple. Collected. 30-40 small
Placemark 206	2022-08-30T09:30:33	54.3554368	-128.5662036	Leptogium tacomae	30	thalli.
						On upland forest site, gentle ridge Hw-Cw-Ss feathermosses,
						Vaccinium species, bunchberry,
						Vaccinium caespitosum,
						Commandra lividum. Crabapple are
						frequent here, all seem dying or
Placemark 207	2022-08-30T09:47:17	54.35557137	-128.5665835			dead.
						Wall of Spiraea douglasii at water's edge. Channels of deeper water and
						Carex sitchensis. Very difficult to
						get to where creek enters lake.
Placemark 208	2022-08-30T09:54:11	54.35590787	-128.5670744			Photos
						Cw in upland, gentle ridge forest
						may have old bark stripping scars?
Placemark 209	2022-08-30T10:00:54	54.35604517	-128.5667293			Photo
Placemark 210	2022-08-30T10:06:21	54.35616672	-128.566897			Crabapple in Spiraea douglasii thicket
Placemark 210	2022-08-30110:00:21	54.35010672	-128.300897			UNICKEL

Plot/Placemark	Date Created	Latitude	Longitude	Species	Number of individuals	Description (Note: Cw=western redcedar, Hw=western hemlock, Ss=Sitka spruce, Ep=paper birch, Hm=mountain hemlock, Yc=yellow cedar, Pl=lodgepole pine)
						Spiraea douglasii- Carex sitchensis -
						Myrica gale. Water is under shrubs. Hard to see what is at creek and
						lake shore. Water is deep. Gulls,
Placemark 211	2022-08-30T10:10:36	54.35620443	-128.5672023			eagles nearby.
						End of Myrica gale, Spiraea
						douglasii, Carex sitchensis
						fen/marsh area. Fairly deep water.
						Cicuta douglasii, Comarum palustre,
Placemark 212	2022-08-30T10:17:14	54.3562513	-128.5675767			Equisetum fluviatile
						Mesic to sub hygric forest Cw-Hw-
						Ss-Ep interspersed with wet openings. Photo of old scar on Cw
						but likely caused by tree falling
Placemark 213	2022-08-30T10:27:33	54.3558903	-128.5664475			beside it.
						At next road to the south in the
Placemark 214 Car	2022-08-30T10:59:05	54.3522482	-128.5642356			park, at private road with gate.
						Photo of Cw with big scar. Cw-Ss-
						Alnus rubra-Ep-lady fern and skunk
						cabbage. Also parts with devil's
						club, false azalea and oak fern.
						Seems to have been partially logged
Discourse rile 21C	2022 00 20711-00-10	F4 2526275	120 505 4002			in parts. Note there were sockeye in
Placemark 216	2022-08-30T11:08:19	54.3526375	-128.5654063			creek where I parked. Large Cw and Ss with red alder.
						Scirpus microcarpus, lady fern,
						skunk cabbage et areas. Lots of
						Lobaria oregana. Very open with
Placemark 217	2022-08-30T11:15:58	54.35254422	-128.5657406			gaps of salmonberry and red osier

Plot/Placemark	Date Created	Latitude	Longitude	Species	Number of individuals	Description (Note: Cw=western redcedar, Hw=western hemlock, Ss=Sitka spruce, Ep=paper birch, Hm=mountain hemlock, Yc=yellow cedar, Pl=lodgepole pine)
						Schistostega pennata - Goblin's gold on big Ss tip up. Lady fern, Scirpus
						microcarpus, Tiarella trifoliata,
						salmonberry, Circaea alpina some
Placemark 218	2022-08-30T11:32:27	54.35228518	-128.5662984			standing water, too.
						Large tall Cw Hw Ss devil's club, oak
						fern, lady fern, Streptopus roseus, Tiarella trifoliata, Dryopteris
						expansa, Vaccinium alaskense,
						Coptis trifoliata, Lady fern openings
Placemark 219	2022-08-30T11:41:47	54.35205443	-128.5666781			- photo
						Rich oldgrowth beautiful forest.
						CwHwSs. Dryopteris expansa, Menziesia ferruginea, oak fern
						where closed and lady fern
Placemark 220	2022-08-30T11:52:11	54.352166	-128.5675786			dominated gaps.
						few crabapples in lady fern,
						Dryopteris expansa, false azalea
Placemark 221	2022-08-30T11:58:44	54.35232495	-128.5683259			openings.
Placemark 222	2022-08-30T12:03:50	54.35236242	-128.5685153			Very large crabapple in lady fern, salmonberry open area.
	2022-00-30112.03.30	54.55250242	120.3003133			very big Ss. Photo. Beautiful forest
						but no rare lichens in understory.
Placemark 223	2022-08-30T12:10:50	54.35257825	-128.5685555			Are they in mid and upper canopy?
Placemark 224	2022-08-30T12:19:14	54.3529283	-128.5694173			Very big Ss.
						two very large Ss with salmonberry
Placemark 225	2022-08-30T12:21:04	54.35296743	-128.5698344			and ferns.
						2m+ diameter Ss and old trapline. See photo. Also skunk cabbage
Placemark 226	2022-08-30T12:23:27	54.35284007	-128.5703264			digging.

Plot/Placemark	Date Created	Latitude	Longitude	Species	Number of individuals	Description (Note: Cw=western redcedar, Hw=western hemlock, Ss=Sitka spruce, Ep=paper birch, Hm=mountain hemlock, Yc=yellow cedar, Pl=lodgepole pine)
						Edge of trees/Scirpus microcarpus, crabapple, abundant Spiraea
Placemark 227	2022-08-30T12:25:04	54.35278735	-128.5704079			douglasii, and Rosa nutkana
Placemark 228	2022-08-30T12:27:34	54.35261355	-128.5700863			Even larger Ss. Beautiful riparian forest. Cornus canadensis, Spiraea douglasii.
Placemark 229	2022-08-30T12:29:45	54.35244622	-128.5695504			Another large Ss and other large ones nearby. Likely this is red-listed ecosystem - Ss - salmonberry
Placemark 230	2022-08-30T12:35:38	54.35176812	-128.5687964			More large Ss with understory of lady fern, devil's club, salmonberry, crabapple, Cornus canadensis, Cornus sericea.
Placemark 231	2022-08-30T12:38:46	54.35157612	-128.5682282			First Sticta fuliginosa. Nephroma helveticum. Both on crabapple
						Lakelse Lk kayak survey with Eileen. Schoenoplectus lacustris in deep water. Equisetum fluviatile. Potamogeton natans, Potamogeton richardsonii Also Lemna minor, Typha latifolia, Floating vegetation mats. Utricularia vulgaris, Utricularia minor, U. intermedia? Bidens cernua, Rorippa palustris, Myosotis alpestris , Rorippa palustris, Persicaria hydropiperoides, Menyanthes trifoliata, Epilobium ciliolatum,
Placemark 233	2022-08-30T15:10:49	54.35442895	-128.5941796			Lycopus uniflorus.

Plot/Placemark	Date Created	Latitude	Longitude	Species	Number of individuals	Description (Note: Cw=western redcedar, Hw=western hemlock, Ss=Sitka spruce, Ep=paper birch, Hm=mountain hemlock, Yc=yellow cedar, Pl=lodgepole pine)
Placemark 234	2022-08-30T15:25:15	E4 25205008	128 5020666			More floating island vegetation. Bidens cernua, Cicuta bulbifera, Comarum palustre, Menyanthes trifoliata, Equisetum fluviatile. Horsetail - buckbean ecosystem
Placemark 234	2022-08-30115:25:15 2022-08-30T15:48:46	54.35395008	-128.5939666 -128.5893585			around floating mats. Floating mat vegetation is extensive. Like a penninsula from lake margin. Myrica gale, Calamagrostis canadensis, Typha latifolia, Mentha arvensis, Carex sitchensis, Comarum palustre, Lycopus uniflorus. Buckbean and Equisetum fluviatile ecosystem at water's edge.
Placemark 235	2022-08-30T15:48:46	54.35241692	-128.5893585			Elodea canadensis floating almost everywhere that we have paddled. Callitriche heterophylla, Myriophyllum verticillatum
Placemark 237	2022-08-30T16:28:56	54.34908105	-128.593393			Crabapple on lake shore, thin crowns but others have died back. Another floating vegetation patch of Myrica gale, Carex sitchensis, Spiraea douglasii, Viburnum edule, and Cornus stolonifera. Andalus creek is bordered with Sitka sedge, then Myrica gale - Spiraea douglasii.
Placemark 238	2022-08-30T16:38:14	54.34774678	-128.5962611			Dead Malus fusca in centre of island. Myrica gale, Carex sitchensis, Cornus stolonifera, Viburnum edule. Rumex crispa

Plot/Placemark	Date Created	Latitude	Longitude	Species	Number of individuals	Description (Note: Cw=western redcedar, Hw=western hemlock, Ss=Sitka spruce, Ep=paper birch, Hm=mountain hemlock, Yc=yellow cedar, Pl=lodgepole pine)
						Beaver lodge on land and under water. Very big. Hippuris vulgaris.
Placemark 239	2022-08-30T16:43:06	54.34766758	-128.59727			Extensive colonies, see photos. Sparganium angustifolium
						Alder, Myrica gale, Carex sitchensis.
Placemark 240	2022-08-30T17:36:58	54.33996105	-128.5885889			Beaver flooding? Elodea canadensis present to farthest spot reached.