#### **Guide to the Magrath Land Holdings**

Βv Michael F. McGraw. Ph.D. Revised: May 9, 2020

#### Introduction

The Civil Survey provides a detailed look at land ownership in Ireland, right down to the townland level which is the smallest administrative unit in Ireland. Although the survey was conducted in 1654-56 it was concerned with land ownership in 1641, the year of the start of the Rebellion of 1641. Many of these townland names have persisted down to the present day. It was possible to decipher most of the spellings found in the survey and it was possible to discover where they individuals had been living. The survey and accompanying map information was used to identify where Miler Magrath's descendants were living in the mid-1600s. The Civil Survey was the first step in the process whereby the land would be taken from the Irish Catholic owners who had participated in or supported the rebellion. A few of those removed from their land were given a smaller amount of land in Connaught province which includes Co. Clare and Galway. The land taken from the Irish was given to those who had fought with Cromwell to put down the rebellion and also to those who had helped finance the effort.

Even though a few had been given land in Connaught that land had been taken from the original owners and so the new arrivals did not receive a warm welcome from the neighbors. It was only the Catholic landowners who were removed not those working on the farms. Those leasing land or working for the former Catholic owners could become lessees to the new owners. By knowing the pre-rebellion clusters of McGraths it might give some hints as to what present day McGraths might be their descendants.

Three levels of Down Survey maps

- (1) All Co. Tipperary barony maps
- (2) Individual barony maps
- (3) Individual parish maps within a barony

Sometimes the individual parish maps are accompanied by a terrier (written description) which contains a list of the land holders of each townland and a description of the size of the townland and the quality of the land. The numbers in parenthesis found on the individual barony maps corresponds to the numbers on the terriers. These maps and terriers don't exist (haven't survived) for all of the parishes. However, the same information was published in the Civil Survey.

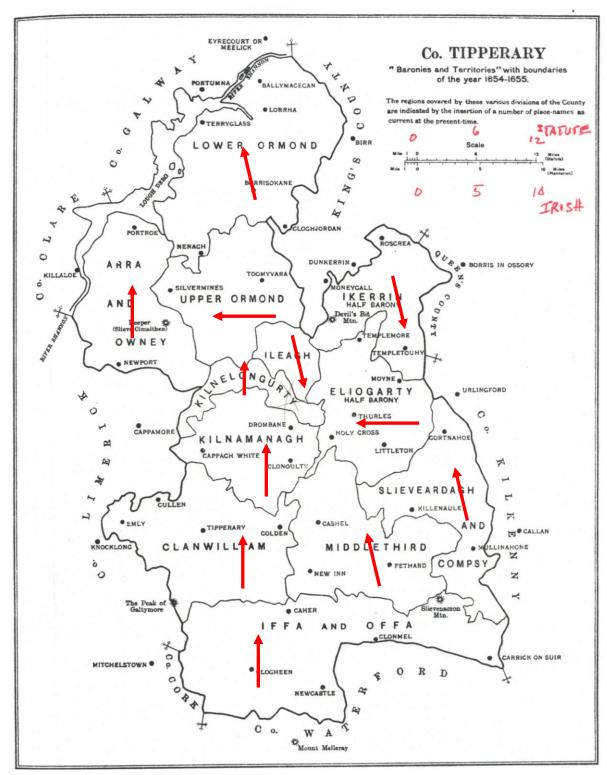
Depending on the size and shape of the baronies the individual barony maps are reoriented to fit better on the page.

North or approximately North orientation	Lower Ormond, Arra & Owney (no individual barony map), Kilnelongurty, Kilnamanagh, Clanwilliam, Middlethird, Slieveardagh & Compsy, Iffa & Offa
West orientation	Upper Ormond and Eliogarty
South orientation	Ileagh and Ikerrin

It is sometimes possible to find geographical concentrations of surnames in the Civil Survey of 1654. There are two "McGrath" concentrations in Co. Tipperary that can be related to earlier McGrath migrations. One of these groups is located in the barony of Owney and Arra on the west side of the Silvermine Mountains. The other group is in Tubrid parish in the barony of Iffey and Offay. Both groups are thought to have descended from the Thomond Macraights of present day Co. Clare. The Tubrid group descended from the part of the Thomond clan that had established and ran a Bardic school in Cahir, Co. Tipperary. Although not forming a tight geographic cluster the remaining group represents the descendants of Miler Magrath. These descendants are easily identified in the Civil Survey of 1654 from the knowledge of the names of Miler's children and their descendants found in other sources.

The Owney and Arra McGraths and the Iffa and Offa McGraths were each very localized in a couple parishes with the groups in separate baronies. Miler Magrath's descendants were more numerous and their family members were better documented. In addition the families had spread out into multiple parishes in seven baronies, most of which are closer to the Moyaliff-Holycross area of interest.

#### **Barony Map Orientation**



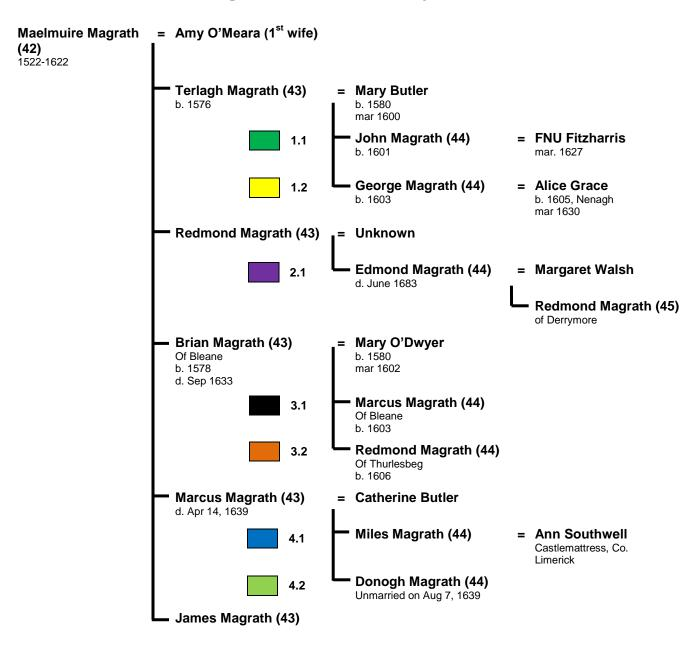
The red arrows indicate the orientation of the direction of north on the individual barony maps. Note: This map is only for showing map orientations. There is at least one error - Upper Ormond should share a short length of eastern border with Ikerrin.

# **Table of Contents**

Suide to the Magrath Land Holdings	1
Introduction	1
Barony Map Orientation	3
Table of Contents	
Descendants of Miler Magrath in the Civil Survey of 1654	6
Sir John Magrath of Ardavullane	
Barony of Clanwilliam	
Clonbeg, Bruis, Sronill and Lattin parishes	
Bruis, Sronill and Lattin parishes	8
Barony of Upper Ormond	
Aghnameadle parish	
Ballygibbon parish	
Ballymacky parish	
Lisbunny parish	
Barony of Lower OrmondKnigh parish	
George Magrath of Clonekenenane, Co. Tipperary	
Barony of Upper Ormond	
Part of Aghnameadle parish	
Part of Aghnameadle parish in Ikerrin barony	
Edmond Magrath of Ballymore, Co. Tipperary	18
Barony of Kilnamanagh	18
Clonoulty parish	
Barony of Kilnalonghurty	
Tampleoughteragh (Upperchurch) parish	
Marcus Magrath of Bleane	20
Barony of Upper Ormond	
Aghnameadle parish	
Ballymacky parish	22
Latherath parish	
Dolla and Ballynaclogh parishes	
Killmore parishLisbunny parish	∠5
Barony of Lower Ormond	
Killodieman parish	
Kilbarran parish	
Knigh parish	
Cloghprior parish	
Barony of Clanwilliam	
Emly parish	
Redmond Magrath of Thurlesbeg, Co. Tipperary	32

Barony of Middlethird	32
St. Patrick's Rock parish	32
Erry parish and Gale parish	33
Barony of Kilnamanagh	34
Clonoulty parish	
A Southern Portion of Clonoulty parish	35
Miles Magrath of Clogh Iready, Co. Tipperary	36
Barony of Clanwilliam	
Templebredon parish and Emly parish	
Donnogh Macraigh of Lissivunny	
Barony of Clanwilliam	
Templeneiry parish	
Donnogh Magrath of Kilbeheny, Co. Limerick	
Barony of Clanwilliam	
Cordangan parish	38
John Magrath of Monokyll, Co. Tipperary	39
Barony of Upper Ormond	39
Kilnaneave parish and Ballynaclogh parish	39
Distribution Map of McGrath Land Holdings	40
Appendix	41
The McCragh Lands of Owney and Arra	
The Civil Survey of 1654	
The Down Survey of Ireland	
End Notes	16

#### Descendants of Miler Magrath in the Civil Survey of 1654



The numbering in parentheses of the individuals above is according to that found in the family tree of Miler Magrath found in the Twigge A&I MS 39270 FF Microfilms in the Local Studies Center, Ennis, Co. Clare.

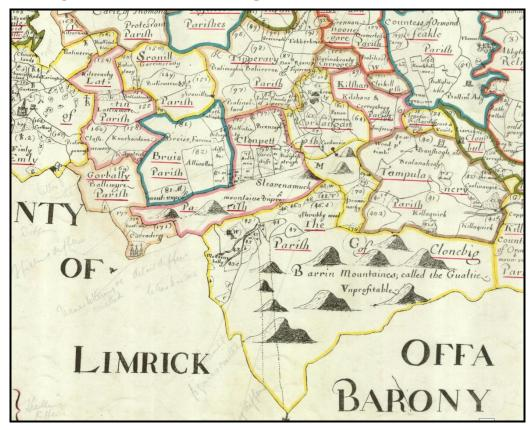
A more detailed description of Miler's entire family tree can be found in *The Origins of the McGrath Family*, "The Genealogy of Miler Magrath," pp. 97-117.

A detailed list of the land holdings of several of these individuals in Co. Clare after their transplantation is found in "The Magrath Land Holdings" in the same *Origins* document, pp. 118-122. The Co. Clare information is from the *Book of Survey and Distribution*, Vol IV, County Clare, p. xiv.

# Sir John Magrath of Ardavullane Barony of Clanwilliam

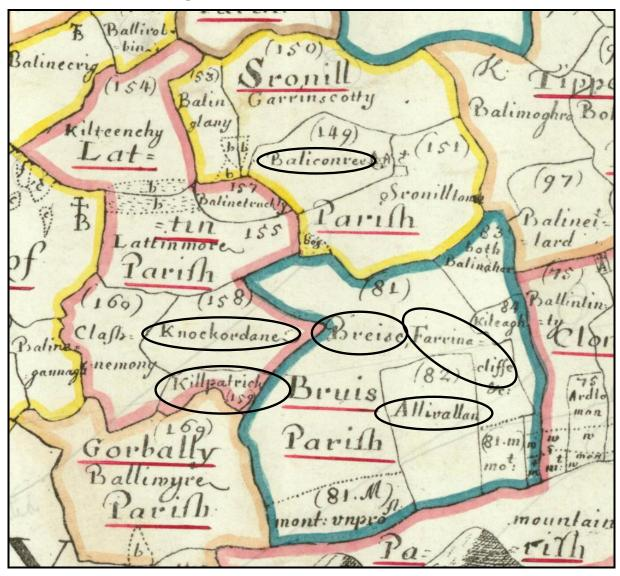
	1.1 Sir John Magrath of Ardavullane	
Parish	Civil Survey of 1654 Townland	Griffiths Valuation Townland
Clonbeg	Clonebigg	
	Ballynacourty	Ballynacourty
Bruis	Bruise	Bruis
	<b>Ballynagleragh</b>	Ballynagleragh
	Rathmohill	
	<b>Ballynamrossagh</b>	Ballynamrossagh
	Srughnagowna	Shrough
	Farrinnaglise	Farranacliff
	Ardanvollane	Ardavullane
	Ballynahow	Ballynahow
Sronill (Shronell)	Ballyconry	Ballyconry
Lattin	Knockordane	Knockordan
	Killpatrick	Kilpatrick
	Kilerosse	Kilross

#### Clonbeg, Bruis, Sronill and Lattin parishes



Clanwilliam barony showing the parishes of Clonbeg, Bruis, Sronill and Lattin. Townland names highlighted yellow in the tables were not found on the maps.

Bruis, Sronill and Lattin parishes



Clanwilliam barony showing the parishes of

<u>Bruis</u> (Bruise, Farrinnaglise, Ardanvollane. Not found Ballynagleragh, Rathmohill, Ballynamrossagh, Srughnagowna),

**Sronill** (Ballyconry)

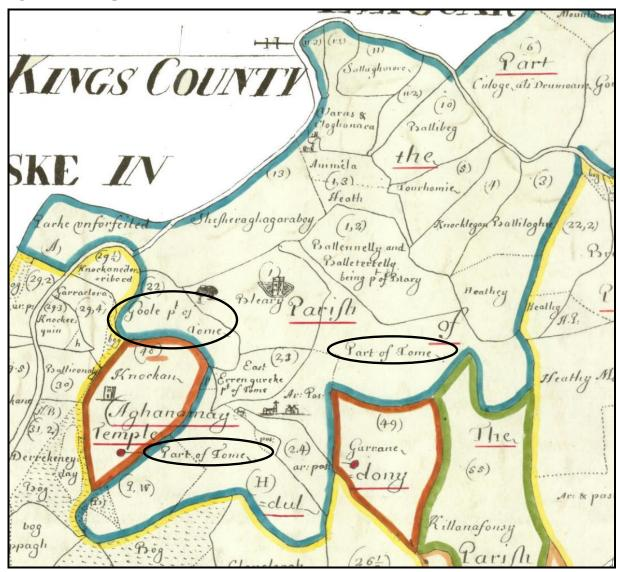
and Lattin (Knockordane and Killpatrick. Not found Kilerosse)

# **Barony of Upper Ormond**

# 1.1 Sir John Magrath of Ardavullane

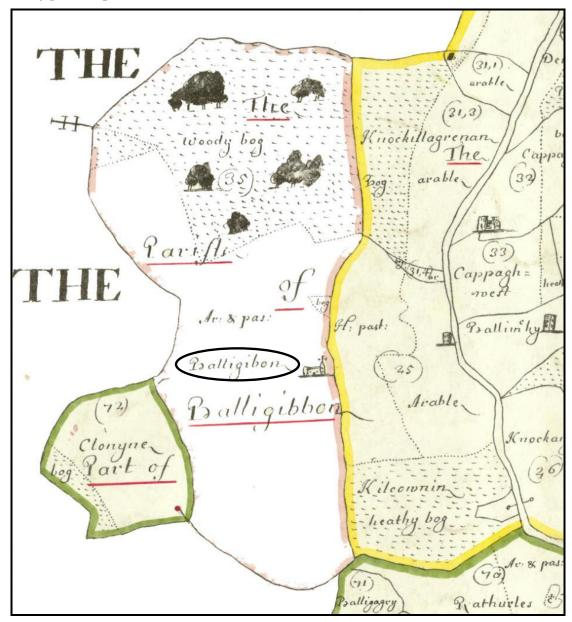
Parish	Civil Survey of 1654 Townland	Griffiths Valuation Townland
Aghnameadle	Manor of Tome	Toomyvara
Ballygibbon	Ballygibbon	Ballygibbon
Ballymackey	Kyllownyne (Kilcownin)	Killowney
	Clonelieagh	Clonalea
	Farrinodiernan	
	Ballyconnally	
	Cosmona	
	Cappagh	Cappagh (Cappa)
	Ballinrie	Ballinree
	Ballymacky	Ballymackey
Kilmore	Carrow	Carrow
	Gurteenadoyhy	Gorteenadiha
	Gortshanroe	Gortshanroe
	Garrymore	Garrymore
	Garryard	Garryard (E and W)
Lisbunny	Ballinlicky	Ballynalick?

#### Aghnameadle parish



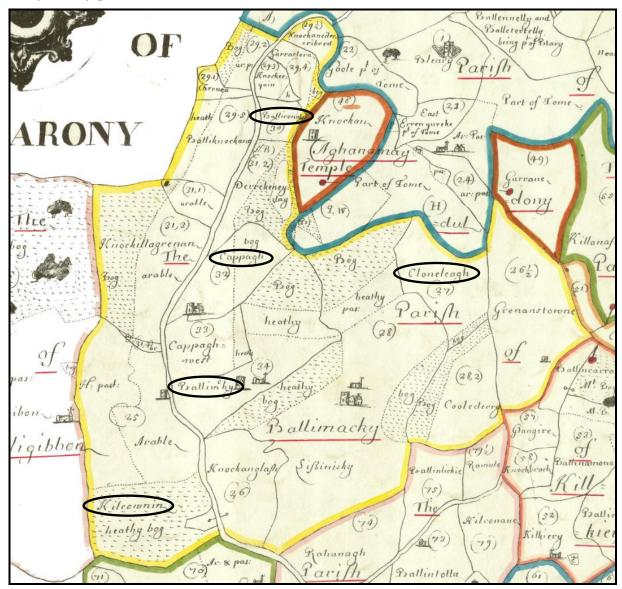
Aghnameadle parish, Upper Ormond barony showing the various parts of the Manor of Tome. There are at least three separate parts labeled "Part of Tome."

### Ballygibbon parish



Ballygibbon parish, Upper Ormond barony showing Balligibon

#### **Ballymacky parish**



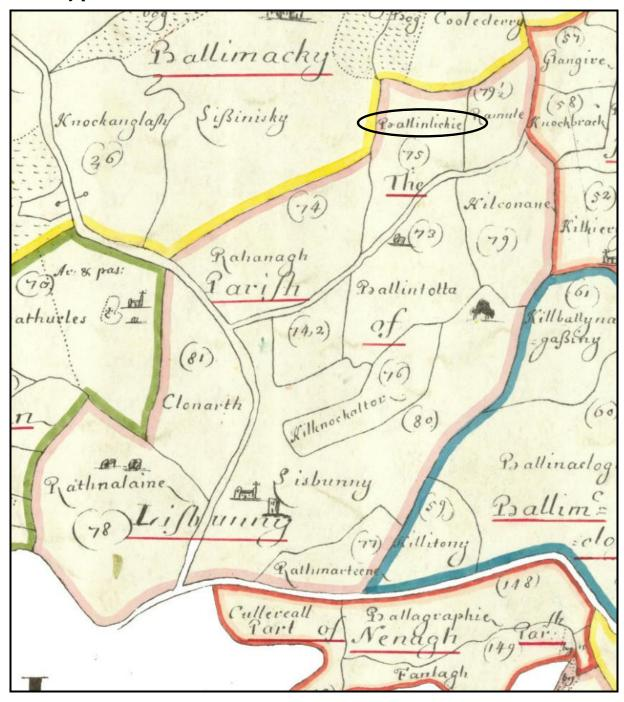
Ballymackey parish, Upper Ormond barony showing Kyllownyne (Kilcownin), Clonelieagh, Ballyconnally, Cappagh, and Ballymacky. Not found Farrinodiernan, Cosmona, and Ballinrie

Killmore parish



Killmore parish, Upper Ormond barony showing Carrow, Gurteenadoyhy, Gortshanroe, Garrymore, and Garryard.

#### Lisbunny parish

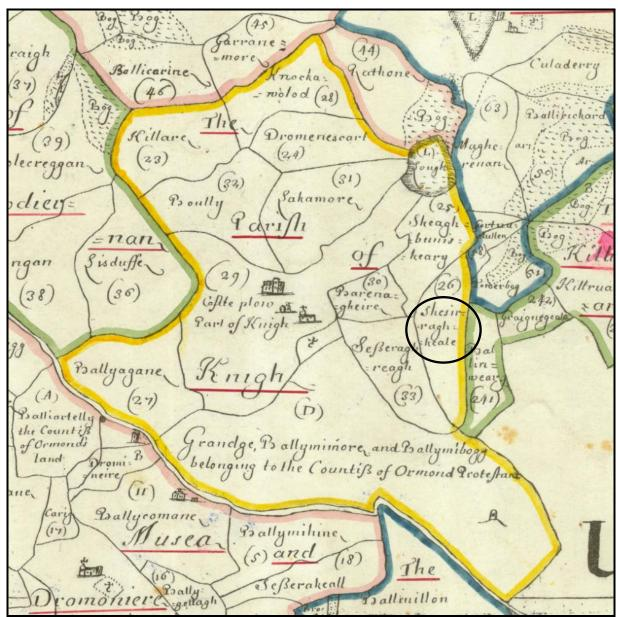


Lisbunny parish, Upper Ormond barony showing Ballinlickie

#### **Barony of Lower Ormond**

	1	I 3 ■ I	ohn Magrath davullane
Parish		Civil Survey of 1654 Townland	Griffiths Valuation Townland
Knigh		Shesheraghkeale	Shesheraghkeale (Disc.) R855 783 Suburb Southeast of Nenagh

#### **Knigh parish**

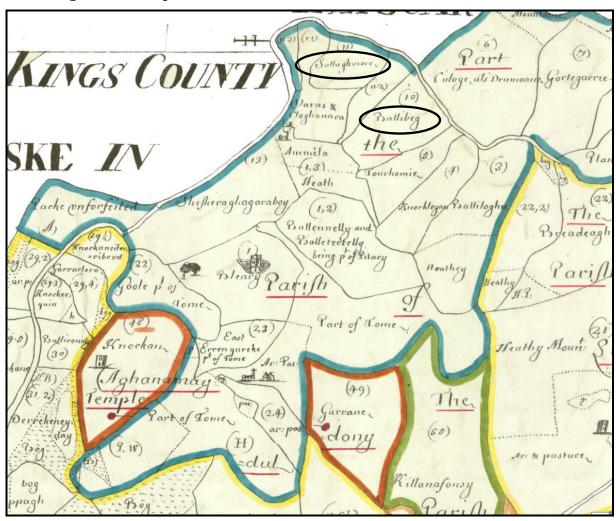


Knigh parish, Lower Ormond barony showing Shesheraghkeale

# George Magrath of Clonekenenane, Co. Tipperary Barony of Upper Ormond


	1	1.2 George Magrath of Clonekenenane, Co. Tipperary	
Parish		Civil Survey of 1654 Townland	Griffiths Valuation Townland
Aghname	eadle	Ballybegg	Ballybeg
		Sallaghmoe	
Barony	of Ikerrin		<u> </u>
Aghname	eadle	Clonekenenane	Cloncannon (Borrisnafarney)

#### Part of Aghnameadle parish



Part of Aghnameadle parish, Upper Ormond barony showing Ballybegg and Sallaghmoe.

### Part of Aghnameadle parish in Ikerrin barony

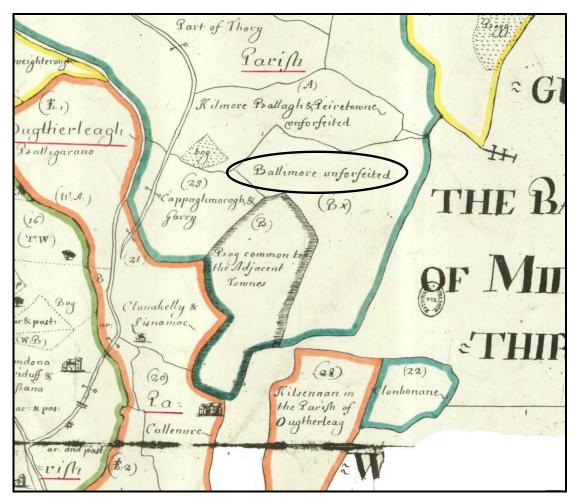


Part of Aghnameadle parish, Ikerrin barony showing Clonekenan.

# **Edmond Magrath of Ballymore, Co. Tipperary** Barony of Kilnamanagh

		ond Magrath llymore, Co. Tipperary
Parish	Civil Survey of 1654	Griffiths Valuation
	Townland	Townland
Clonoult	y Ballymore & Keilnecree	Ballymore

#### **Clonoulty parish**



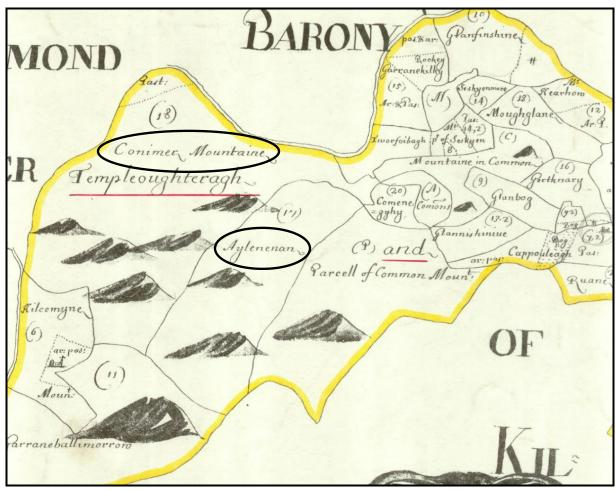
Clonoulty parish, Kilnamanagh barony showing Ballymore. Keilnecree appears to have been a part of Ballymore but it doesn't appear on the map.

#### **Barony of Kilnalonghurty**

ond Magrath Illymore, Co. Tipperary

Parish	Civil Survey of 1654 Townland	Griffiths Valuation Townland
Tampleoughteragh (Upperchurch)	Cumur	Cummer (Mulloghney, Quinlan, Beg, or More)
	Aylinman Ayl is sometimes found as Foil	Foilnaman?? (Fail na mBan - "Cliff of the women"

#### Tampleoughteragh (Upperchurch) parish



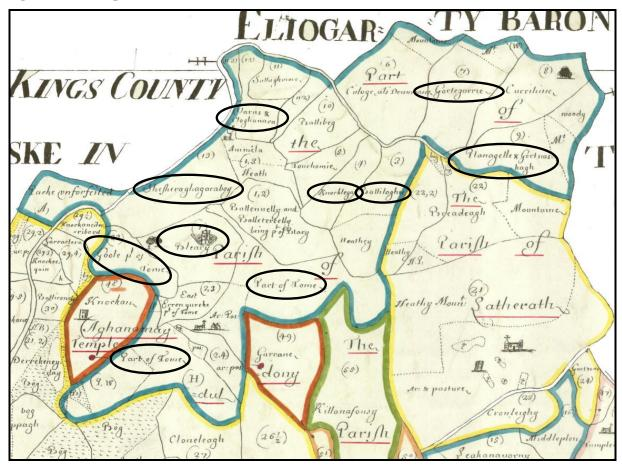
Tampleoughteragh (Upperchurch) parish, Kilnalonghurty barony showing Cumur (Conimer Mountain) and Aylenenan.

# Marcus Magrath of Bleane Barony of Upper Ormond

# 3.1 Marcus Magrath of Bleane

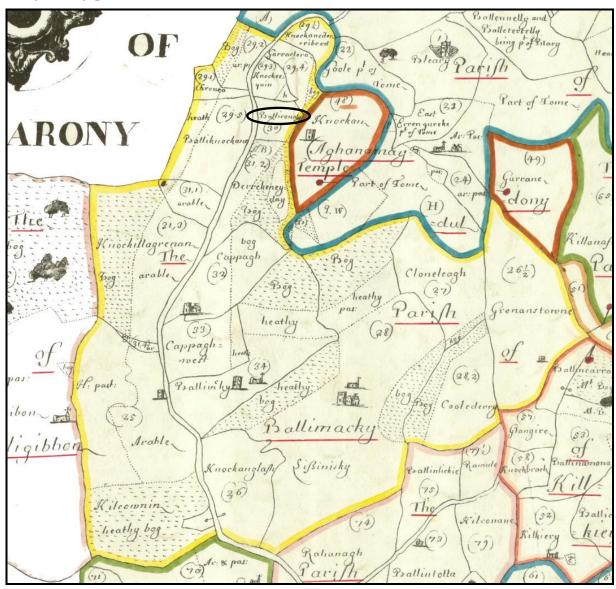
	or Bleane	
Parish	Civil Survey of 1654 Townland	Griffiths Valuation Townland
Aghnameadle	Bleane	Blean
	Tome	Toomyvara
	Ballyloghy or Balliloghie	Ballinlough
	Knocklegane or Knocklogan	On Petty Par map
	Gort Igarry or Gortegarrie	Gortagarry
	Glangelle	Glenaguile
	Cloghanara & Varas	On Petty Par map
	Shesharaghagarraboy	no
Ballymacky	Farrinodiernan Parrinodiernan	no
	Ballyconnally	no
Latheragh	Bredagh	Bredagh
Dolla	Traverstowne	Traverston
Kylemore (Kilmore)	Coulminage (Couleinnage)	no
	Kylboy (Kilboy)	Kilboy
	Lehed	Lahid
	Ballincharra	Ballincur (?)
	Lisnagowly	Lisnageenly (?)
	Moore	no
	Currehineowrine (Curreheenowrine)	Curragharneen(?)
Lisbony	Rathnaline	Rathnaleen

#### Aghnameadle parish



Aghnameadle parish, Upper Ormond barony showing Bleane, Tome, Ballyloghy, Knocklegane, Gort Igarry, Glangelle, Cloghanara & Varas, and Shesharaghagarraboy.

#### **Ballymacky parish**



Ballymackey parish, Upper Ormond barony showing Ballyconnally.

### Latherath parish



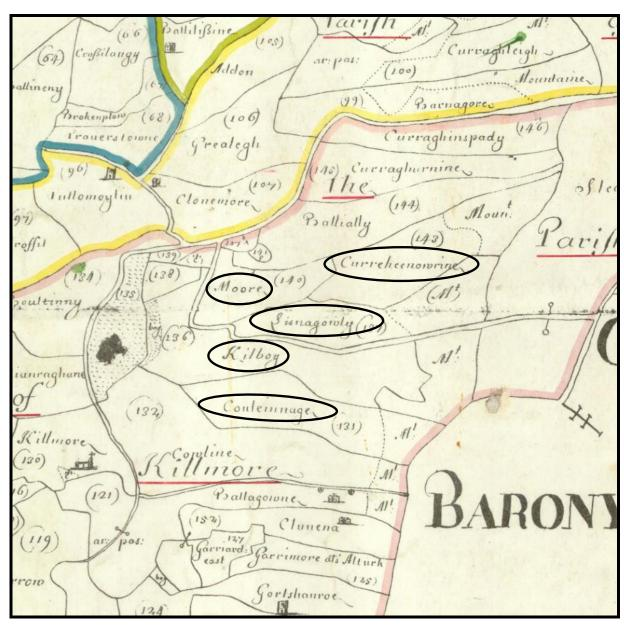
Latherath parish, Upper Ormond barony showing Breadeagh.

#### Dolla and Ballynaclogh parishes



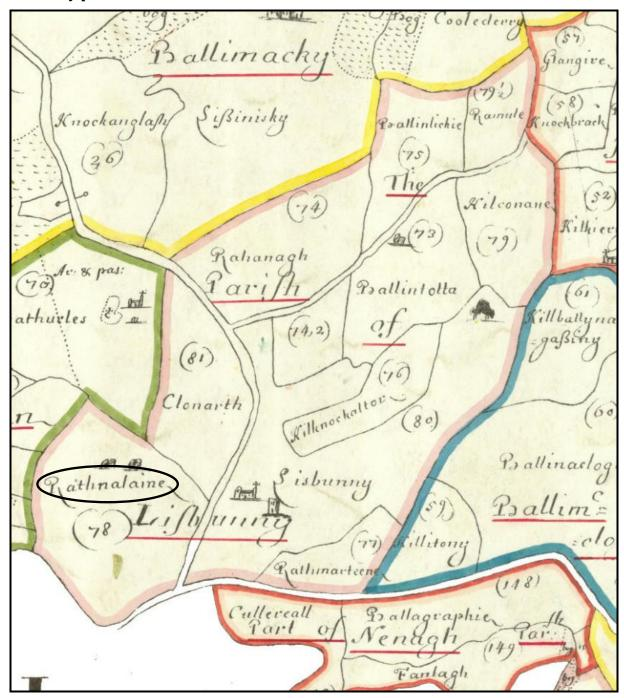
Dolla parish (on right) and Ballynaclogh parish (on left), Upper Ormond barony. The orientation of the map places north generally to the left. Traverstown (Traverston today) was described in the Civil Survey as being in Dolla parish as is Traverston townland today. However, the Down Survey map shows Traverstown in the adjacent parish of Ballynaclogh.

#### Killmore parish



Killmore parish, Upper Ormond barony showing Coulminage, Kylboy, Lisnagowly, Moore, Currehineowrine. Missing were: Lehed and Ballincharra.

#### Lisbunny parish

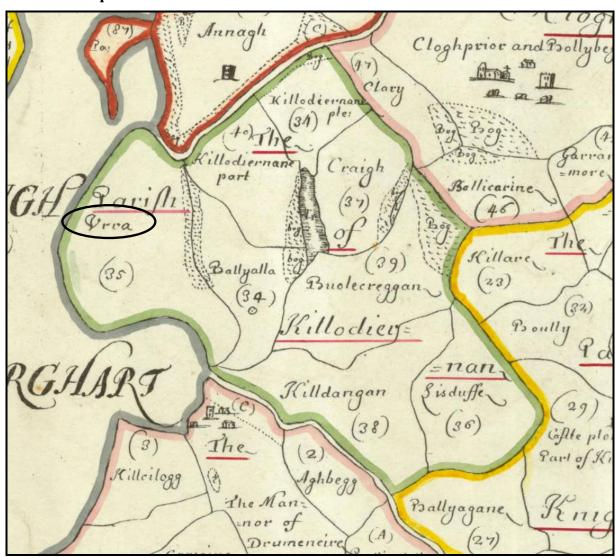


Lisbunny parish, Upper Ormond barony showing Rathnaline

#### **Barony of Lower Ormond**

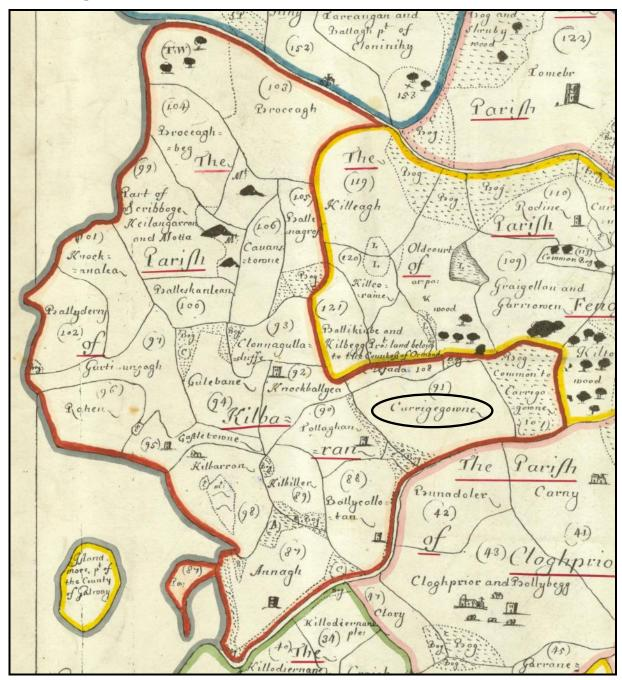
	5 1	Marcus Magrath of Bleane
Parish	Civil Survey of 1654 Townland	Griffiths Valuation Townland
Killodiernan	Urra	Urragh
Kilbirran	Carrigegowen	Carrigagown (N & S)
Knigh	Ballyogane	Ballyhogan?
Cloghprior	Clary	no

#### Killodieman parish



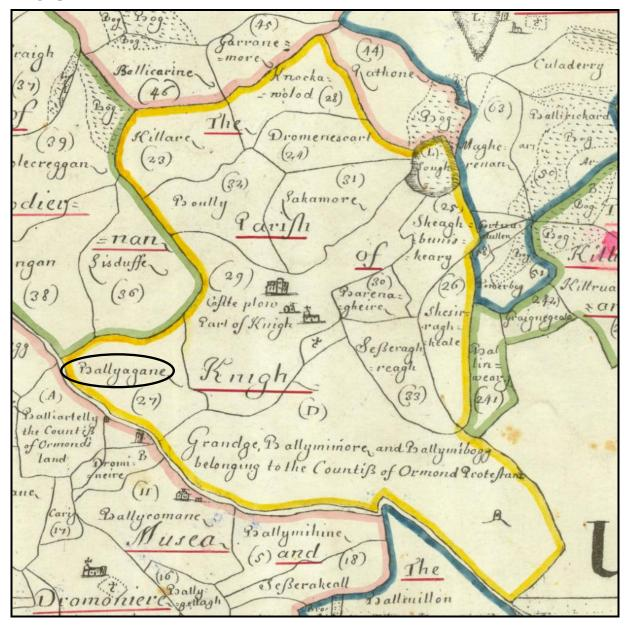
Killodieman parish, Lower Ormond barony showing Urra.

#### Kilbarran parish



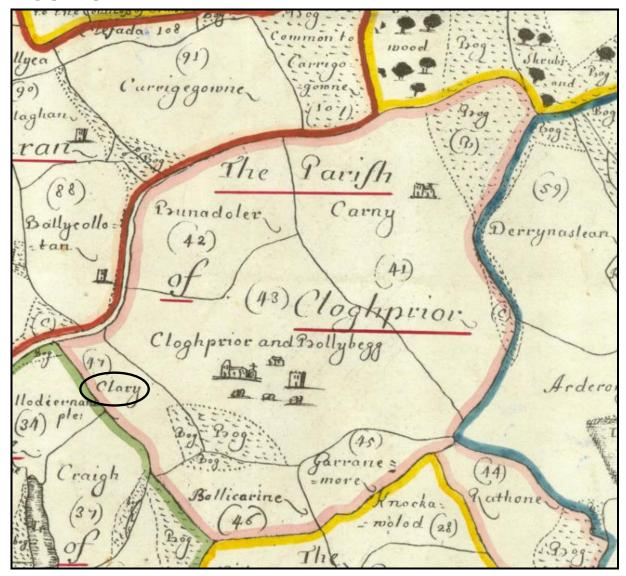
Kilbarran parish, Lower Ormond barony showing Carrigegowen

#### **Knigh** parish



Knigh parish, Lower Ormond barony showing Ballyagane

#### **Cloghprior parish**

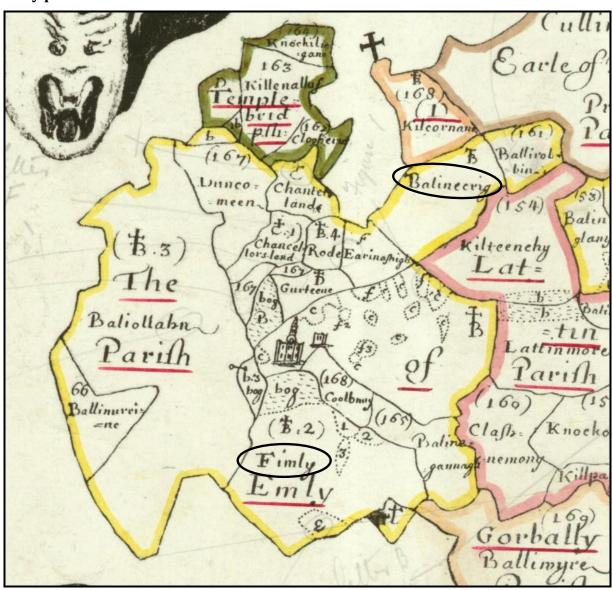


Cloghprior parish, Lower Ormond barony showing Clary

#### **Barony of Clanwilliam**

	3.1	3.1 Marcus Magrath of Bleane	
Parish	Civil Survey of 1 Townland	654 Griffiths Valuation Townland	
Emly	Emly towne	Emly	
	Ballynacree	Ballynacree	
	<b>Lissoeboehane</b>	Lissobihane	
	<b>Knocker</b>	Nickeres??	
	Monemore	Moanmore	

#### **Emly parish**



Emly parish, Clanwilliam barony showing Emly towne, Ballynacree. Missing were: Lissoeboehane, Knocker, and Monemore.

- 31 -

# Redmond Magrath of Thurlesbeg, Co. Tipperary Barony of Middlethird

			nd Magrath esbeg, Co. Tipperary	
Parish		Civil Survey of 1654 Townland	Griffiths Valuation Townland	
St. Patrick's	Rock	Thurlesbeg	Thurlesbeg	
		Ballyknock	Ballyknock	
Erry		Grangmore	Grange More	
Geale (Gaile	e)	Geale	Gaile	

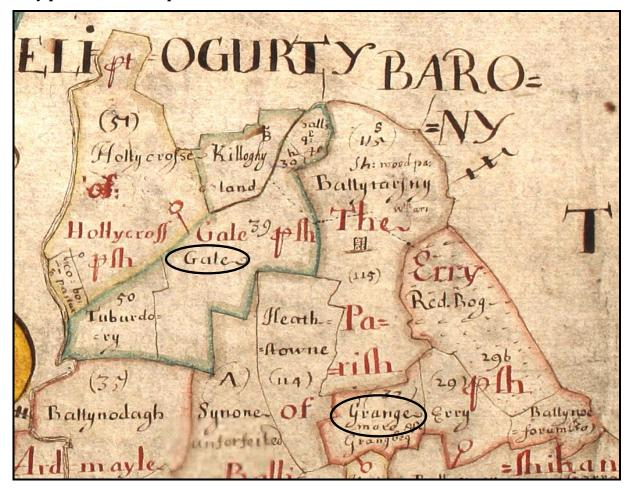
The "Civil Survey" townland names are found in the Civil Survey document itself and on the Petty Down Survey maps in both the County and Barony versions. Among these three sources a consistency of spelling might be expected but is not always found.

#### St. Patrick's Rock parish



St. Patrick's Rock parish, Middlethird barony showing Thurlesbeg and Ballyknock.

#### Erry parish and Gale parish



Erry parish and Gale parish in Middlethird barony showing respectively Grangemore and Gale.

#### **Barony of Kilnamanagh**

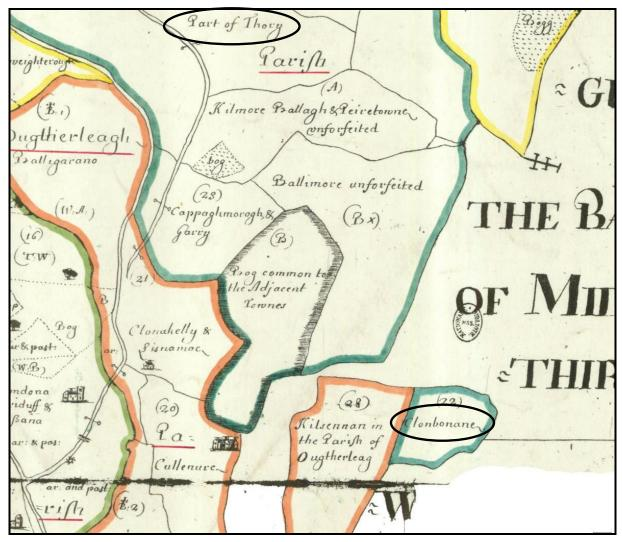
	3	3.2 Redmond Magrath of Thurlesbeg, Co. Tipperary	
Parish		Civil Survey of 1654 Townland	Griffiths Valuation Townland
Clonoult	у	Clonbonane	Clonbonnane
		Cloone	Clone
		Thory	Toragh??

#### **Clonoulty parish**



Clonoulty parish, Kilnamanagh barony showing Clone and Thory (in many parts)

#### A Southern Portion of Clonoulty parish



Clonoulty parish, Kilnamanagh barony showing Clonbonane in a detached part of Clonoulty parish.

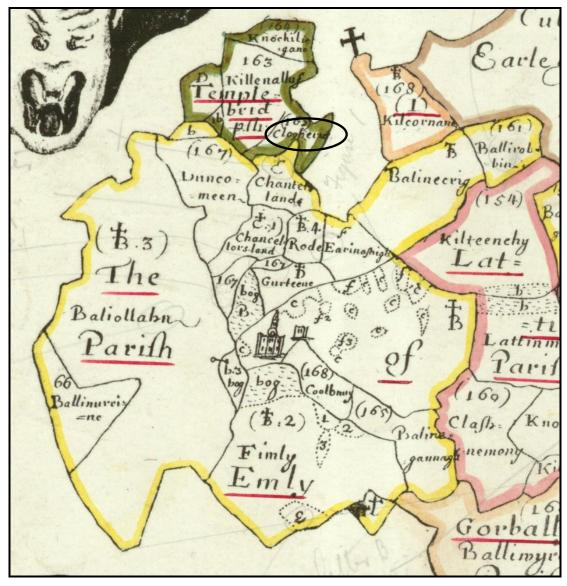
# Miles Magrath of Clogh Iready, Co. Tipperary Barony of Clanwilliam

4.1	Miles Magrath of Clogh Iready, Co. Tipperary

Civil Survey of 1654 Griffiths Valuatio Townland Townland	
Clogh Iready	Cloghaready
Castlemore	
	Townland Clogh Iready

Note: Miles Magrath was the eldest son of Marcus Magrath. Marcus died April 14, 1639.

#### Templebredon parish and Emly parish



Templebredon parish and Emly parish, Clanwilliam barony showing Clogh Iready. Not found: Castlemore.

## Donnogh Macraigh of Lissivunny Barony of Clanwilliam

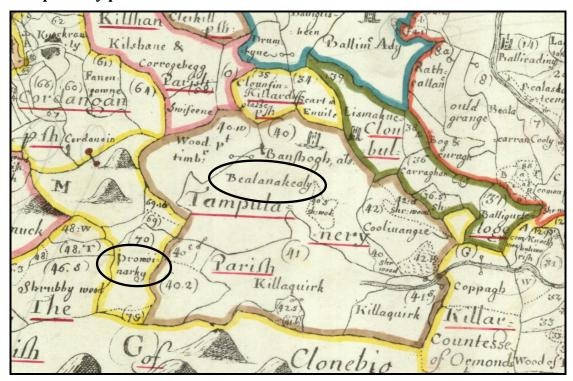
# 4.2 Donnogh Macraigh of Lissivunny

Parish	Civil Survey of 1654 Townland	Griffiths Valuation Townland
Tampleineyry	Beallanchela also	Not found
(Templeneiry also contains Bansha)	Bealanakealy	

**NOTE:** Lissivunny is a 1/12 colpe of land within Beallanchela which is owned by Donnoagh Macraigh (also spelled McGrath). On the Down Survey map it is spelled Bealanakealy. It doesn't appear on modern maps but it was located one or two km southwest of Banshogh (Bansha).

A case can be made for Donoagh Macraith of Lissivunny and Donnagh Magrath of Kilbeheny, Co. Limerick being the same person. The two parcels of land owned by these Donnaghs are very close together in two adjacent parishes. The Donnagh of Kilbeheny held a portion of a townland measuring ¼ of one colpe and that parcel was not his residence, instead he was described as being of Kilbeheny. The other Donnagh's parcel was 1/3 the size of the Kilbeheny Donnagh's parcel and it was a sub-townland which had been given the name of "Lissivunny" by the locals. For some reason this tiny piece of land, maybe only because it had a name, was used to label this Donnagh. A more likely scenario is that Donnagh of Kilbeheny owned both parcels of land.

#### Templeneiry parish



Templeneiry parish, Clanwilliam barony showing Bealanakealy and Dromeomarky in the adjacent parish of Cordangan.

# Donnogh Magrath of Kilbeheny, Co. Limerick Barony of Clanwilliam

		4.2 Donnogn Magrat of Kilbeheny, Co. I	
Parish		Civil Survey of 1654	Griffiths Valuation
		Townland	Townland
Cordang	an	Dromeomarky	Dromomarka

#### Cordangan parish



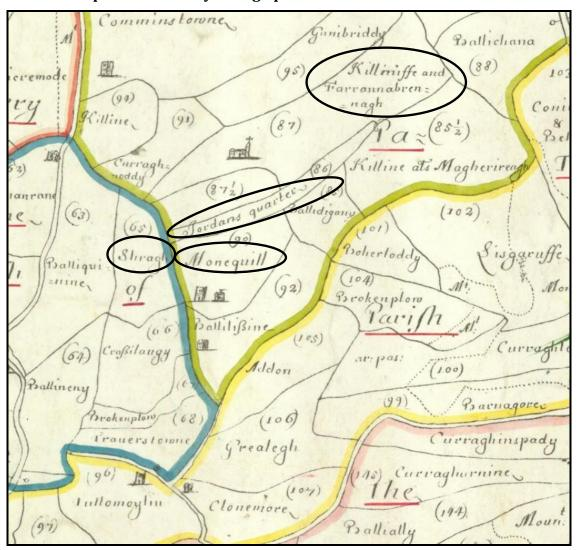
Cordangan parish, Clanwilliam barony showing Dromeomarky

# John Magrath of Monokyll, Co. Tipperary Barony of Upper Ormond

	John Magrath of Monokyll, Co. Tipperary		
Parish	Civil Survey of 1654 Townland	Griffiths Valuation Townland	
Killnaneaffe (Kilnaneave)	Jordans	Jordansquarter	
	Farrinnabrenagh		
	Monoquill	Monaquill	
Ballynaclohy (Ballynaclogh)	Sragh	Sragh	

John Magrath of Monokyll is not a descendant of Miler Magrath but he is related. John is a 2nd cousin, once removed from Miler.

#### Kilnaneave parish and Ballynaclogh parish



Kilnaneave parish and Ballynaclogh parish, Upper Ormond barony showing respectively Jordans Quarter, Farrinabrenagh and Monoquil and Sragh. All four of these townlands are contiguous making a concentrated group of holdings.

## **Distribution Map of McGrath Land Holdings**



Owney and Arra: Red ovals. Iffey and Offay: Brown rectangle. Miler's folks: All others, with the exception of John Magrath of Monokill (dark pink oval). Blue rectangle shows the area of Moyaliff and Holycross.

### **Appendix**

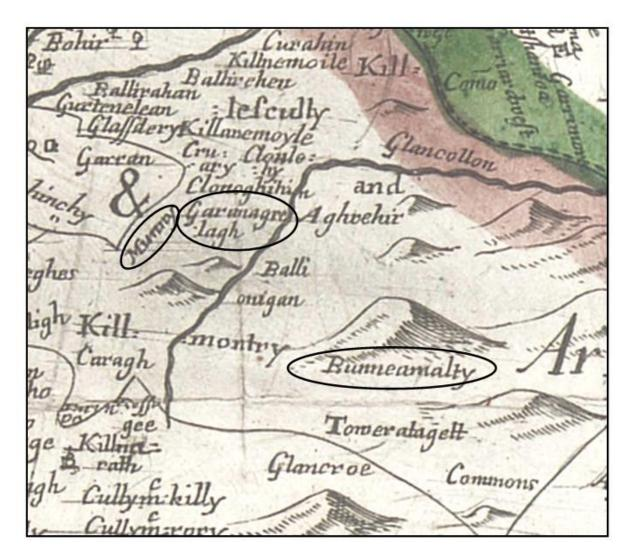
### The McCragh Lands of Owney and Arra

Pari	sh	Townland	Number
Youghill (Youghalarra)		Ballymoyline (Ballymoylin)	1
"The sd pld of <b>Ballymoyline</b> is bounded on the East wth. the lands of <b>Moneroe</b> and <b>Palice</b> in this parish, on the North wth. the lands of <b>Kilpartine</b> and <b>Ballycaradoge</b> in the <u>Parish of Castletowne</u> , on the West wth the lands of <b>Ballyglass</b> , and on the South wth. the lands of <b>Carrigmadden</b> both in this Parish."			
	Moneroe (Mo	nroe) and Palice (Pallas - Beg or More)	East
		parteen) & Ballycaradoge ge), Castletownarra par	North
	Ballyglass (B	oolaglass)	West
	Carrigmadde	n (same)	South
Killoscully & F (Killoscully &		Buncamalty (Bunkimalta)	2
	Glancallow		East
	Downane (Do	oonane)	North
	Rossygeile (F	- :	West
	Curraghduffe	(Curraghduff)	South
		Downane (Not on Down map)	3
	Curraghduffe	(Curraghduff)	East
	Curraghduffe (Curraghduff)		North
	Ballyvoyne		West
Buncamalty (Bunkimalta)		South	
Curraghduffe (Not on Down map)		4	
	Gurranenagr	elagh	East
	Gurranenagr	elagh	North
	Comonlyne, I	Killvellane par	West
	Downane (Do	oonane)	South
		Gurraneenagrelagh (Garanagrelagh)	5
	Clonigihine (0	Clonygahine)	East
	Munny (Munr	nia)	North
Curraghduffe (Curraghduff)		West	
Curraghduffe (Curraghduff)		South	
	Killnaragh & Killmillane (Kilnarath & Kilvellane)  Ballyvoune (Not on Down map)		6
	Guarranenagrelagh, Killoscully par Rossygeile (Rossaguile) - Probably Killoscully par. Cully		East
			North
			West
	Clonecumer		

Source: The Civil Survey, A.D. 1654-1656, County of Tipperary, Vol II, by Robert C. Simington, Published by the Stationery Office, Dublin, 1934. These McCraghs are not related to Miler Magrath. This is included here as an example of how to locate a townland on a Down survey map using the description for the townland found in the Civil Survey.



This map shows parishes of Castletowne (Castletownarra) and Youghill (Youghalarra) in the northern part of the Owney and Arra barony. The townland of interest is Ballymoyline which is shown inside the red oval. In the Civil Survey the location of the townland being described is given in terms of the other townlands surrounding it. The townlands described as surrounding Ballymoyline in the Civil Survey are contained in black ovals. These townlands are shown in the table on the following page that contains the lands held by the McCraghs in Owney and Arra barony. The first entry is for Ballymoyline and as an example the exact description from the Civil Survey is shown and then the pertinent names and directions follow in an easier to read table. The direction of the listing of the surrounding townlands begins with East and proceeds counter clockwise. At first this can be a bit disorienting since the maps are not always presented with the direction of North facing up.



The townlands of Curraghduff, Downane and Ballyvoune are not shown on this map. Curraghduff is located in the valley area between the north-south lines of hill tops. It is about where Ballionigan is located. Downane was southeast of Curraghduff and left of Buncamalty.

THE

# CIVIL SURVEY

A.D. 1654-1656

# COUNTY OF TIPPERARY VOL. II

WESTERN AND NORTHERN BARONIES

WITH THE

RETURN OF CROWN AND CHURCH LANDS FOR THE WHOLE COUNTY

Prepared for Publication with Introductory Notes

ROBERT C. SIMINGTON

Of the Quit Rent Office, Dublin



http://www.askaboutireland.ie/reading-room/digital-book-collection/digital-books-bycounty/tipperary/simington-the-civil-surve/

Simington: The Civil Survey 1654-1656, County of Tipperary

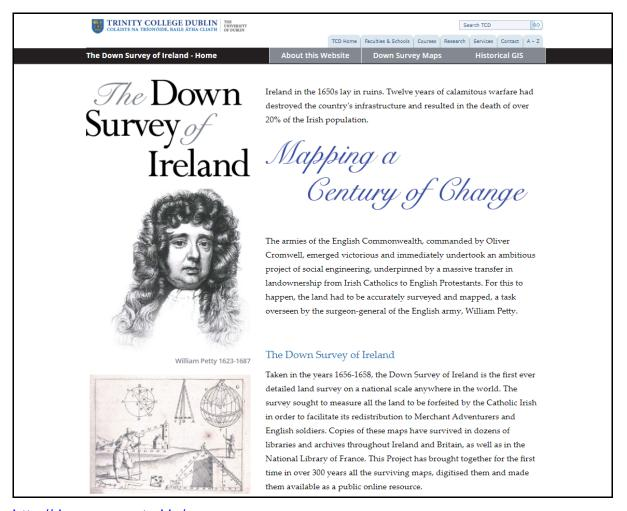
Simington, Robert C. The civil survey A.D. 1654-1656: County of Tipperary. Volume 1. Dublin: Stationery Office, 1931

**Size:** 47.3M bytes**Modified:** 10 October 2011, 14:36

Simington, Robert C. The civil survey A.D. 1654-1656: County of Tipperary. Volume 2. Dublin: Stationery Office, 1934.

Size: 50.8M bytesModified: 10 October 2011, 14:36

#### The Down Survey of Ireland



http://downsurvey.tcd.ie/

User's Guide: http://downsurvey.tcd.ie/user-guide.html

# **End Notes**