

Article



# Analysis of Rare Plant Occurrence Data for Monitoring Prioritization

## Hailey Laskey <sup>1</sup>,\*, Elizabeth D. Crook <sup>2</sup> and Sarah Kimball <sup>3</sup>

- <sup>1</sup> Department of Ecology and Evolutionary Biology, University of California, Irvine, Steinhaus Hall, Irvine, CA 92697, USA
- <sup>2</sup> Department of Earth System Science, University of California, Irvine, Croul Hall, Irvine, CA 92697, USA; e.crook@uci.edu
- <sup>3</sup> Center for Environmental Biology, University of California, Irvine, Steinhaus Hall, Irvine, CA 92697, USA; skimball@uci.edu
- \* Correspondence: hlaskey@uci.edu

Received: 1 October 2020; Accepted: 6 November 2020; Published: 12 November 2020



Abstract: Efforts to conserve rare plant species can be limited by a lack of time and funding for monitoring. Understanding species occurrence and distribution patterns within existing protected habitat and throughout the entire species range can help stewards prioritize rare plant monitoring. We created a database of rare plant occurrences from public, private, and research sources to analyze the distribution of rare plant species throughout the existing protected area within the Nature Reserve of Orange County in California, USA. We analyzed species occurrence relative to the urban edge, roads, trails, and mean high tide line. We also determined the vegetation community with the highest number of rare plant species to help prioritize habitats for conservation and restoration. We found that some parts of protected areas have more rare plant species and we also found sampling biases on the location of occurrence data. We found that rare species occur close to roads and trails and the mean high tide line. Rare species were in all vegetation communities within the reserve, including degraded areas. Using patterns of distribution and considering the immediate threats to a rare species population can help land managers and stewards prioritize monitoring toward the most threatened species.

Keywords: rare plants; reserve management; species prioritization; sampling bias; California

## 1. Introduction

Rare plant species have ecological, political, and intrinsic value, leading land managers and conservationists to advocate for their protection. Reserves are established in areas with a high concentration of rare and sensitive listed species [1,2] to help protect the biodiversity contributions of rare species [3]. However, managing reserves with multiple rare species can prove challenging. Evaluating the types of rarity can help identify appropriate actions to protect populations. Rare species can be locally rare but have large geographic ranges, locally abundant with small ranges, or locally rare with large ranges, and can thus have wide or narrow habitat specificity [4]. Rare species may also be rare because of their life history characteristics, such as their dependency on a disturbance regime or a specific pollinator [5–7]. With diverse life histories, species ranges may be at the periphery of protected land, with only one population or maybe even one individual [8]. These species are subject to inbreeding or extinction just from their small population sizes alone [9,10]. It's important that conservation efforts cover the diversity of rare species characteristics when establishing reserves.

Protected areas are increasingly fragmented by urban or agricultural development, which is a barrier for rare species movement and leads to anthropogenic threats. These threats at the edge of a reserve include activities around unauthorized trail usage, a high density of invasive species, and a higher susceptibility to human-caused fires [11]. Roads and trails can spread invasive species into rare species habitat and have negatively impacted the recruitment and persistence of rare plants [12,13]. Unfortunately, there are some reserves with high species richness near high-density human populations [14]. These areas are also more vulnerable to increased fire return intervals [15], which negatively impacts some rare species which are sensitive to increased fire regimes [5,6].

Considering the threats and challenges of managing rare plants, it is important that land managers curate and reflect on existing data to make management decisions [16]. Scientists and botanical groups motivated to conserve rare species have curated lists of species that help to rank species based on the type of rarity and the threats to those species within specific geographic areas. Species have been ranked at many spatial scales: globally, through the International Union for Conservation of Nature and Natural Resources [17]; regionally, like the California Native Plant Societies Inventory of Rare Plants [18]; and locally, like a curated list developed by scientists for locally rare species in Napa County [19]. These lists can then be used to develop databases with the occurrence of rare species to inform conservation planning [20].

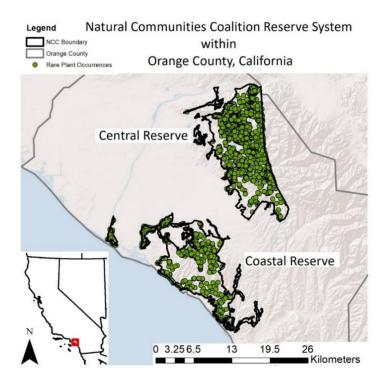
Incident data within databases can be used to further understand species characteristics or predict the potential presence of new populations [21–23]. However, sampling bias in spatial data can negatively impact rare plant conservation by failing to accurately predict rare species distributions [24]. Spatial sampling biases along roads negatively impact distribution models and reserve planning [25,26]. To account for sampling bias, sampling for rare species should be methodical, covering suitable and unsuitable habitat to create reliable presence-absence data [27], and adequately capture annual variability [28]. Instead, sampling for rare plants is opportunistic considering funding and disturbances like fire or a good rain year following many years of drought. These disturbances only capture part of the environmental variability and leave us questioning whether these rare species are present only after disturbance. While it would be nice to sample more frequently, it is not always feasible for reserve managers to systematically sample an entire reserve annually.

Here, we examine the occurrence and distribution of rare plant species within a natural reserve system in the western United States of America, specifically the Natural Communities Coalition (NCC) Reserve System in Orange County, California. The NCC Reserve System was established under California's Natural Communities Conservation Plan/Habitat Conservation Plan (NCCP/HCP) to broadly protect sensitive species and their habitats adjacent to urban areas in a Mediterranean ecosystem. Within the NCC Reserve System, there are multiple stakeholders and land managers all collecting rare plant data on their individual management units. We seek to understand the distribution of rare plants within the NCC Reserve System, the survey efforts for rare species, their locations in relation to potential threats to their populations, and the vegetation communities these species occur in. Potential threats to rare plant species populations within our study area include disturbances associated with the urban–wildland interface (e.g., increased fire return interval, habitat edge, and habitat patchiness) and changes to habitat type from sea level rise. We expected that rare plant observations would focus on more charismatic species and be near roads and trails due to observer biases and access restrictions for surveyors. We also expected that rare species would be present within all vegetation communities. Still, some vegetation communities such as coastal sage scrub could have higher occurrence records of rare species due to the relative percent coverage of this community type within the protected area. Identifying other vegetation communities that are home to rare plant species will help clarify vegetation types that should be priorities for conservation and restoration efforts. This research aims to further the considerations for rare plant species prioritization and monitoring efforts.

## 2. Materials and Methods

#### 2.1. Location Description

The rare plant species within this study occur in Orange County, California, USA and many are protected within the 38,000-acre (15,384 hectares). The NCC Reserve System is dominated by coastal sage scrub habitat and is composed of a Coastal Reserve and a Central Reserve, which are separated by urbanized areas. The land is owned and managed by many different organizations, including County, State, and non-profit entities (Figure 1).



**Figure 1.** Rare plants occur throughout most of the Natural Communities Coalition Reserve System located in Orange County, California. Each point on this map indicates a unique rare plant occurrence record (N = 4490).

#### 2.2. Species Selection

Ninety-two (92) rare species were selected based on the California Native Plant Society (CNPS) Inventory of Rare Plants database search for Orange County, California and species considered locally rare within Orange County, California. The CNPS Inventory of Rare Plants provides species with a California Rare Plant Rank (CRPR) from one to four, with A or B providing a designation for likely extirpated in California (A), or not extirpated within California (B; CNPS 2019). The last number, 1 through 3, is the threatened status, one indicating the highest threat level. For example, *Brodiaea filifolia* (thread-leaved brodiaea), CRPR 1B.1, is rare, threatened, and endangered in California, currently has an established extent, and is seriously threatened in California with more than 80% of occurrences at a high threat to extirpation. 1B species are already listed or pending state and federal listing under the California Endangered Species Act (CESA) or the Federal Endangered Species Act (ESA). Species with a CRPR of 2 are rare, threatened, or endangered in California but are more common elsewhere, like *Pseudognaphalium leucocephyllum* (white cudweed), which also has occurrences in New Mexico and Arizona. CRPR 3 species are species that CNPS is unsure of sorting into a group due to lack of information about their distribution, threats, ecology, and taxonomy. Lastly, CRPR 4 species are infrequent species with limited distribution, whose populations should be monitored regularly.

e password-protocted datab

This study includes occurrence data from open source websites, password-protected databases, researchers, and consultants. Data for all 92 species were organized into a single geodatabase using ArcGIS 10.5 software by Esri [29]. Data without geographic coordinate information was excluded, as well as all data from before 1900, because those observations were either extirpated or confirmed in a more recent survey. Data were projected using the NAD 1983 UTM Zone 11 coordinate system. The occurrence data was then clipped based on the NCC Reserve System boundary, and only 64 of the 92 species had occurrences within the NCC Reserve System. One of the 65 species is extirpated from the area and was not included in the analyses. Occurrence data were quality controlled by local botanical experts (see Acknowledgements).

#### 2.3. Data Analysis

To answer our first question of spatial occurrence for rare plants within the NCC Reserve, we used ArcGIS to map rare plant species occurrence, rare plant species richness, and distance of rare plants from the coastal edge, the urban edge, and the trail edge.

A kernel density tool was used to understand the distribution and density of occurrences throughout the NCC Reserve. Kernel density estimation (KDE) is a non-parametric statistical method for estimating the probability of points per unit area—we chose 100 square meters as the unit area. The KDE calculates a normal distribution for each data point first, and then all the y-values along this distribution are added up. Bumps are created from the added y-values, and the size of the bumps indicates the density of points in that area (larger bumps = higher density) along with the distribution. Probable density distribution is then visualized using a 250-bin color ramp.

To understand the pattern of rare plant species richness across the NCC, we created a grid with an area of 1 square kilometer over the NCC Reserve and joined it to the rare plant occurrence layer by area to obtain a count of the total number of species for each grid polygon. Using the delete identical tool, we removed the species with multiple occurrences per grid cell to bring the value to the number of unique, rare plants per square kilometer. We completed the same steps as richness to obtain samples per square kilometer and occurrence density per square kilometer. To test if rare plant species richness was associated with either the number of samples or the number of occurrences, we used Spearman's rank correlation. We then performed two linear regression analyses to understand if richness could be predicted by the number of samples or number of occurrences.

We used Chi-Square goodness-of-fit and Bonferroni testing to analyze the likelihood of rare plant occurrences within a certain distance from a trail [30], urban edge [31], and or coastal mean high tide line [32]. To answer whether a species was more likely to be found within a specified distance to an edge than not, we created a 50 square meter grid over the NCC Reserve System polygon. We used the total number of squares as the expected value and the number of squares with a rare plant occurrence as the observed value. The distance in meters from an edge (trail, coastline, urban edge) was merged to each 50 square meter polygon. The distance data for each type of edge was then sorted into 11 distance categories. To see the significance between each group and to adjust for Type I error, we calculated the adjusted residuals and compared those values to a new critical level, the z criteria. The z criteria are the inverse of the standard normal cumulative distribution function. If the adjusted residual is greater than or less than the positive and negative z criteria, respectively, we can say that the observed or expected was more or less likely than normal. The Bonferroni test was then verified using a chi-square test to compare one distance category to the compilation of all categories.

We analyzed rare plant species richness by vegetation community for the NCC Reserve System by first intersecting the occurrence data with the vegetation data for the NCC Reserve [31]. To show the density of occurrences, we generated a table that included the count of species occurrences by vegetation community, which was used to obtain species richness. To analyze the association between the acres of each vegetation community and species richness within each vegetation community, we summed the count of species by each vegetation community and performed a Spearman's rank correlation analysis. We ran this test for the entire reserve, and separately for both the coastal the central reserve. We also used Chi-Square goodness-of-fit and Bonferroni testing to calculate whether the probability that rare species were found in any vegetation type was greater than if the species were randomly distributed across the reserve. We used the polygon count of each vegetation community within the vegetation map to generate the expected values.

To analyze the geographic distribution of the 92 species, we compiled a table with the number of occurrences and the descriptive distribution of the species ranges (Appendix A). We sorted the occurrence data by the total number of occurrences throughout the species' entire range, within Orange County, and within the NCC Reserve. The kernel density maps were used to describe the species range and density of occurrences by area. Rare species ranges were described by the extent of a geographic region like the San Francisco Bay Area, Point Conception, and Baja California. Species ranges were also described with regards to the position of Orange County within the broader range.

#### 3. Results

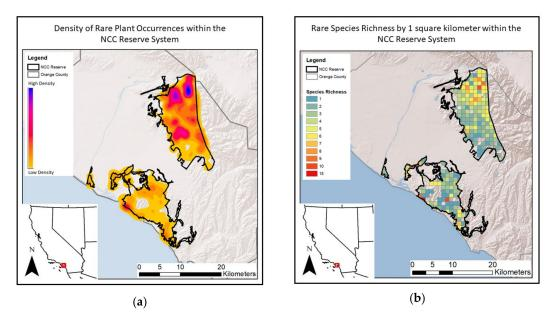
#### 3.1. Rare Plant Species Occurrence and Richness

Out of the 92 rare plants in Orange County, 65 of those species occur within the NCC Reserve System (Appendix B, Table A5). *Helianthus nuttallii* ssp. *parishii* (Parish's sunflower), is included in the 65 species, but because it is extirpated from Orange County and likely extinct within its range, it was not included in other analyses. Of the 64 species, there are 4490 rare plant occurrences within the NCC. The distribution of rare plant occurrences is uneven between the Central and Coastal Reserve, with the highest density of rare plant occurrences within the Central Reserve (Figure 2a). Using the occurrence data, we calculated rare plant species richness to range from 0–15 unique species per square kilometer grid throughout the NCC Reserve System (Figure 2b). Rare plant species richness per square kilometer did not differ between the Central and Coastal subregions (r = 0.90, p < 0.05). However, the Coastal Reserve also has a higher rare plant species richness of 53 compared to 39 in the Central Reserve. Twenty-two (22) rare plant species occur in both Reserves, 16 only occur in the Central Reserve and 24 only occur in the Coastal Reserve.

Rare plant species richness per square kilometer grid, number of occurrences per square kilometer grid, and number of samples per one square kilometer were all positively correlated (Table 1). The number of occurrences could significantly predict rare plant species richness, but occurrences only explained 29% of the variation in rare plant species richness by area ( $R^2 = 0.29$ , p < 0.001; Figure 3a). Sampling effort explained more of the variation in species richness by area, but only by 37% ( $R^2 = 0.37$ , p < 0.001; Figure 3b).

**Table 1.** Spearman rank correlation analysis of the rare plant species richness, number of rare plant occurrences, and number of samples all within 1 square kilometer across the Natural Communities Coalition (NCC) Reserve System. All variables were significantly positively correlated. This indicates that species richness increases with sampling effort.

Correlation	Rho	<i>p</i> -Value
Rare plant species richness per 1 km <sup>2</sup> by Number of rare plant occurrences per 1 km <sup>2</sup>	0.79	< 0.001
Rare plant species richness per 1 km <sup>2</sup> by Number of samples per 1 km <sup>2</sup>	0.71	< 0.001
Number of samples per 1 km <sup>2</sup> by Number of rare plants occurrences per 1 km <sup>2</sup>	0.77	<0.001



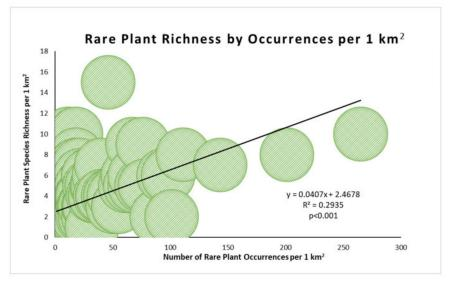
**Figure 2.** (a) The density of rare plant occurrences within the Natural Communities Coalition Reserve System. Blue indicates a higher density of rare plant occurrences, orange, and yellow indicates a lower density of occurrences. The NE corner of the Central reserve, in the top right corner of the map, has the highest density of occurrences within the Central reserve. (b) Rare plant species richness per 1 square kilometer within the Natural Communities Coalition (NCC) Reserve System. The warmer the color, the higher rare plant species richness. White squares indicate that there are no rare plant occurrences within that square km of the NCC black boundary. The coastal reserve contained areas that reached the maximum of 15 rare plants within 1 square kilometer.

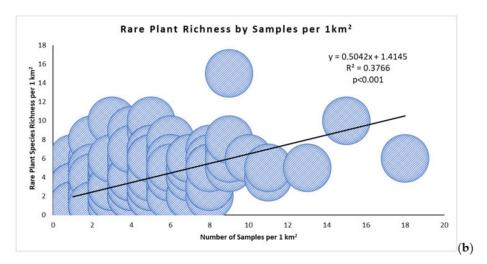
## Edge Analysis

For all analyses, the likelihood of encountering a rare plant within a specified distance from the urban edge, the coastline, and the edge of a trail was significantly greater than if plants were randomly spread across the NCC Reserve (Appendix B, Table A6).

For the entire NCC Reserve, rare plants were less likely to occur 0–100 m from an urban edge and were more likely to occur 500 m to 5000 m from an urban edge. When analyzed separately, occurrence data within the Central Reserve followed the same pattern of decreased likelihood close to urban edges ( $\chi^2 = 460.28$ , p < 0.001). This pattern was the opposite within the Coastal Reserve, where the likelihood of encountering a rare plant increased even closer to the urban edge (0–50 m;  $\chi^2 = 53.11$ , p < 0.001).

The likelihood of finding a rare plant occurrence within a certain distance from the edge of a trail was significantly different than expected for the entire NCC Reserve ( $\chi^2 = 316$ , p < 0.001). Rare plants were more likely to be observed 0–50 m from the edge of a trail than expected, and less likely to occur farther than 50 m from the edge of a trail. This pattern was similar in the Central reserve, except the likelihood of finding a rare plant more than expected increased up to 400 m. However, after 400 m, rare plant occurrences were less likely to be observed than expected. Like the Central Reserve, rare plants were more likely to be observed within 0–50 m from the edge of a trail than expected ( $\chi^2 = 319.48$ , p < 0.001). There was no significant relationship between Coastal Reserve rare plants and distances of more than one kilometer from a trail because less than 8% of the Coastal Reserve is more than one kilometer from a trail. Of the total Coastal Reserve, 23% of the area is 0 to 50 m from a trail and 36 of the 53 rare species can be found along the edge of a trail.





**Figure 3.** (a) Linear regression results of rare plant species richness by rare plant occurrences per one square kilometer in the NCC Reserve System. Each point represents the value of rare plant occurrences and rare plant species richness within a one square kilometer fishnet (N = 274). Although significant, occurrences only explained twenty-nine percent of the variation in richness by area. This suggests that other factors, such as environmental heterogeneity, biotic factors, or soil characteristics, may be driving some areas to be diverse hotspots of rarity. (b) Linear regression results of rare plant species richness by number of samples per one square kilometer in the NCC Reserve System (N = 274). Sampling effort explained 37% of the variation in richness by area.

Coastal Reserve rare plants were more likely to occur within 0 to 200 m from the coastal edge and less likely to occur two to 5 km from the coastline ( $\chi^2 = 319.48$ , p < 0.001). For the entire NCC Reserve, rare plants were more likely to be found either within 500 m of the coast or at least 20 km from the coast, but less likely to be found in the middle ( $\chi^2 = 7105$ , p < 0.001; Table 2).

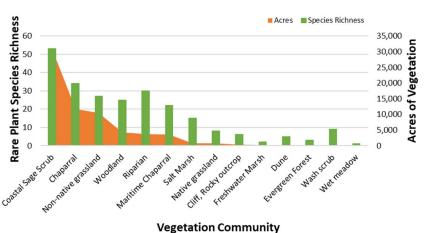
**Table 2.** Results of chi-square analyses for rare plants per area meters from the coastal edge <sup>1</sup>. Bonferroni post hoc significance values are listed for each category. p values with one asterisk (\*) indicate that the number of rare species observations was significantly higher than expected (assuming random distribution across the reserve) and p values with two asterisks (\*\*) indicate that the number of rare plant occurrences was significantly lower than expected. NS indicates insignificant results.

Distance from Coastal Edge in Kilometers Bonferroni Post Hoc Significance	
0–0.5	p < 0.004 *
0.5–1	NS
1–2	NS
2–3	<i>p</i> < 0.004 **
3–4	p < 0.004 **
4–5	p < 0.004 **
5–10	<i>p</i> < 0.004 **
10–15	<i>p</i> < 0.004 **
15–20	NS
20–30	<i>p</i> < 0.004 **

<sup>1</sup> Results of the chi-square analyses for rare plants per area meters from the coastal edge (n = 4491, Degrees of freedom = 10,  $\chi 2$  = 7105.33, *p* value = < 0.0001).

#### 3.2. Rare Plant Species within Vegetation Communities

Coastal sage scrub is the dominant vegetation community, covering over 50% of the NCC Reserve System, followed by chaparral, and then non-native annual grassland (Figure 4). We found that of all the rare plant occurrences, 40% were within coastal sage scrub. Rare plant occurrences within each vegetation community and the total acreage of each vegetation community were positively correlated (r = 0.89, p < 0.01; Table 3). Within the Central Reserve, coastal sage scrub had the highest rare plant occurrences, followed closely by chaparral. No other vegetation communities had rare plant occurrences over 300 (Table 4). Rare plant occurrences within each Central Reserve vegetation community was positively correlated with the total number of acres (r = 0.95, p < 0.01). This was also a similar trend in the Coastal Reserve, even with 1490 rare plant occurrences (r = 0.94, p < 0.01). Forty-eight (48) percent of the Coastal Reserve rare plant occurrences are within coastal sage scrub, which makes up 50% of the total vegetation community within the Coastal reserve.



Rare Plant Species Richness by Vegetation Community within the NCC Reserve System

**Figure 4.** Rare plant species richness within each vegetation community with acres of each vegetation type within the Natural Communities Coalition Reserve System. Coastal sage scrub has the highest acreage and the highest rare plant species richness of 53.

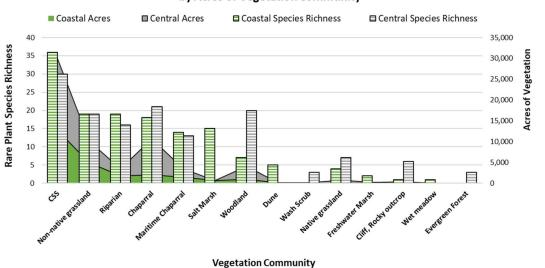
Table 3. Spearman rank correlation analysis of the acreage of vegetation community by the occurrences			
of rare plants within each vegetation community and the rare plant species richness within each			
vegetation community. All analyses were significantly positively correlated. This indicates that			
occurrences and richness increase with the increasing size of each vegetation community.			

Correlation	Rho	<i>p</i> -Value
Total rare plant occurrences per Vegetation Community, Acres of Vegetation Community	0.89	<0.01
Total rare plant species richness per Vegetation Community, Total Acres of Vegetation Community	0.90	<0.01
Coastal rare plant occurrences per Vegetation Community, Coastal Acres of Vegetation Community	0.94	<0.01
Coastal rare plant species richness per Vegetation Community, Coastal Acres of Vegetation Community	0.95	<0.01
Central rare plant occurrences per Vegetation Community, Central Acres of Vegetation Community	0.95	< 0.01
Central rare plant species richness per Vegetation Community, Central Acres of Vegetation Community	0.98	<0.01

**Table 4.** Rare plant occurrences and rare plant species richness by acres of each vegetation community within the Natural Communities Coalition Reserve System.

Vegetation Community	Acres	Rare Plant Occurrences	Species Richness
vegetation Community	Actes	Kale Flaint Occultences	Species Kichness
Coastal sage scrub	30,825	1783	53
Chaparral	11,719	1445	34
Non-native grassland	10,429	365	27
Woodland	4272	116	25
Riparian	3680	147	30
Maritime chaparral	3584	255	22
Saltmarsh	781	49	16
Native grassland	745	158	8
Cliff, rocky outcrop	350	25	6
Freshwater marsh	182	4	2
Dune	122	12	5
Evergreen forest	39	5	3
Wash scrub	31	36	9
Wet meadow	30	1	1

We found that coastal sage scrub has the highest rare plant species richness with 53 unique, rare plants out of the total 34 rare species within the NCC Reserve (Figure 5). The second-highest rare plant species-rich community was in chaparral followed by riparian for all 14 vegetation communities. Non-native annual grassland had the fourth-highest species richness with 27 rare species. NCC rare plant species richness was positively correlated by the acreage of each vegetation community ( $\mathbf{r} = 0.90$ , p < 0.01). We also found this to be similar when separating rare plant species richness within each vegetation community by the Coastal ( $\mathbf{r} = 0.95$ , p < 0.01), and Central Reserve ( $\mathbf{r} = 0.98$ , p < 0.01). The coastal sage scrub vegetation community had higher rare plant species richness in the Coastal Reserve compared to that of Central Reserve, 36 to 30, respectively (Figure 5; Appendix B, Table A7). For the Coastal and Central Reserve, non-native annual grassland had a species richness of 19—the second most rare species-rich vegetation community for the Coastal Reserve. Saltmarsh vegetation community only occurs within the Coastal Reserve and has a rare plant species richness of 14. Rare plant species richness for woodlands was higher in the Central Reserve than in the Coastal Reserve, but the Central Reserve has



#### Central and Coastal Reserve Rare Plant Species Richness by Acres of Vegetation Community

**Figure 5.** Central and Coastal reserve rare plant species richness by acres of vegetation community within each reserve subregion.

The likelihood of finding a rare plant within all vegetation communities was significantly different than expected based on acreage alone ( $\chi^2 = 2057$ , p < 0.001). However, Bonferroni testing showed that the direction of the results (more or less rare plants than expected) were different between the vegetation communities, and not all results were significant (Appendix B, Table A8). Based on the count of each vegetation community polygon, rare plants were less likely to be observed in evergreen forests, freshwater marshes, wet meadows, and on rocky outcrops.

#### 3.2.1. Rare Plant Species Distributions

The rare plants within the NCC Reserve system have diverse ranges. Thirteen species have their northern range within the NCC Reserve and Orange County (Appendix A, Table A1). Two of those species, *Lepechinia cardiophylla* (Santa Ana pitchersage) and *Microseris douglasii* ssp. *platycarpha* (Douglas' silverpuffs), have a high density of occurrences within Orange County (Appendix B, Table A5). Orange County captures almost 50% of *Lepechinia cardiophylla* occurrences, with 13% of the total occurrences within the NCC Reserve. *Microseris douglasii* ssp. *platycarpha* has less than 50% of its total occurrences in Orange County, with 16% of the total occurrences within the NCC (Appendix C, Figure A1). Both species have ranges that extend from Orange County to Northern Baja.

There are 19 rare species that have their Southern ranges within the NCC Reserve and Orange County. These species vary in the distribution of their ranges, from North and South of Point Conception to Orange County or North to the Oregon border (Appendix A, Table A2). Five of those species have their highest density of occurrences within Orange County. These species include *Atriplex davidsonii* (Davidson's saltscale), *Calandrinia breweri* (Brewer's red maids), *Calochortus catalinae* (Catalina Mariposa Lily), *Dudleya cymosa* ssp. *ovatifolia* (Santa Monica mountains dudleya) and *Phacelia hubbyi* (Hubby's phacelia). The NCC Reserve captures more than half of the total recorded occurrences for *Calochortus catalinae* and *Dudleya cymosa* ssp. *ovatifolia* (Appendix C, Figure A1).

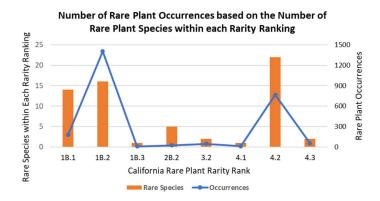
A majority of Orange County's rare plant species have the center of their range within Orange County and the NCC Reserve. Of the 29 species, 17 have their highest density of occurrences within Orange County (Appendix A, Table A3). Orange County has one endemic species and one endemic subspecies, *Dudleya stolonifera* (Laguna Beach dudleya) and *Pentachaeta aurea* ssp. *allenii* (Allen's daisy), respectively. Unlike *Dudleya stolonifera*, which has all its occurrences within the NCC Reserve, *Pentachaeta aurea* ssp. *allenii* has occurrences outside of the NCC reserve. A majority of all the

occurrences for *Calochortus weedii var. intermedius* (intermediate mariposa lily), *Dudleya multicaulis* (many-stemmed dudleya), *Nolina cismontane* (peninsular beargrass), and *Verbesina dissita* (crownbeard) are within the NCC Reserve. *Verbesina dissita* is found in Orange County and Baja, skipping San Diego County, making the NCC Reserve System a significant area for the conservation of this species.

With restricted ranges from north to south, there are three species within Orange County that are more longitudinally distributed, with their western extant reaching Orange County (Appendix A, Table A4). *Hordeum intercedens* (Vernal barley) occurs from Orange County to Riverside, while *Lycium californicum* (California boxthorn) has a broader east to west range from South Point Conception to New Mexico. *Penstemon californicus* (California beardtongue) has the northwestern boundary of its range reaching into Orange County. *Hordeum intercedens* and *Lycium californicum* have their highest density of occurrences within Orange County, and most of those occurrences are in the NCC reserve. However, many *Lycium californicum* occurrences are not within Orange County but spread throughout its range.

#### 3.2.2. Species Occurrences and Rarity

The number of occurrences per rare plant species rank was extremely variable (Figure 6). *Dudleya cymosa* ssp. *ovatifolia* had the minimum number of rare plant occurrences, with ten occurrences throughout its range (Appendix C, Figure A2). On the other hand, *Quercus dumosa* (scrub oak) had 1127 plant occurrences, the most of any of the rare species. Within the NCC Reserve, the lowest number of occurrences was one occurrence for *Atriplex parishii* (Parish's brittlescale), *Lilium humboldtii* ssp. *ocellatum* (Humboldt lily), *Navarretia prostratea* (prostrate navarretia), *Penstemon californicus*, and *Symphyotrichum defoliatum* (San Bernardino Aster). *Dudleya multicaulis* had the most occurrences per species within the NCC Reserve was 39, but most species have less than 39 occurrences. However, the number of rare plant species occurrences per rarity rank compared to the number of rare species within each rarity rank was positively correlated, indicating that the type of rarity did not contribute to oversampling (r = 0.89, p < 0.05; Figure 6).



**Figure 6.** Number of rare plant occurrences within each CRPR ranking, compared to the total number of rare plant species that fall into the CRPR category. Out of the 64 rare species within the NCC reserve, 30 rare species are in rank one with 14 species being extremely threatened. Twenty-two species are in rank 4.

#### 4. Discussion

## 4.1. Rare Plant Species Occurrence and Richness

Management and monitoring of rare species within protected areas requires comprehensive and continuous sampling to reach current biodiversity goals and inform future management decisions [16].

To assist management priorities, we created a collective database of rare plant occurrence data to analyze rare plant species distributions and spatial patterns with other variables of reserve management concern. Sampling effort did not strongly predict rare plant species richness and explained only some of the variation. This may be due to the type of sampling data within the database which was a mixture of targeted sampling efforts from contracted botanists and community science data from opportunistic botanists. A targeted survey effort would only indicate one sample over a larger area, while the occurrences recorded from opportunistic botanists could be frequent or infrequent across a landscape, depending on access to the land. However, repeated surveys from contractors or land managers may not be feasible based on time and financial capacity. Land managers can supplement contractor surveys with opportunistic sampling to collect more information on species presence, which can influence species richness within an area. On the other hand, contractor surveys can be used to fill key data gaps created within opportunistic sampling efforts from individual community botanists [33]. Similar studies estimating species richness using databases have shown that even one extensive in-situ survey could not accurately predict species richness as well as database records did for the area [34]. Additionally, opportunistic observations paired with focused sampling effort can increase the capacity to estimate species richness [35]. Our results continue to support that paired contractor and community science observations can influence species detection efforts. Rare plant species richness could also be explained from the extent of the sampling grid. Increasing grain size increases the possibility of more area captured and thus increases species richness [36,37]. However, regardless of size, some areas could have high rare species richness because they are an ecotone of unique habitats [38].

#### **Edge Analysis**

Our mapping efforts show that many rare species were more likely to be observed near a coastal, urban, or a road edge. This is troubling for rare coastal plants because these species are particularly vulnerable to sea-level rise due to climate change [39]. Sea level rise (SLR) is currently increasing by 3.3 mm per year and is projected to rise 65 cm by 2100 [40]. Even under low SLR scenarios, high marsh habitats will be submerged by the end of the century [41]. Habitat that currently supports Chloropyron maritimum ssp. maritimum (salt marsh bird's beak) and Juncus acutus ssp. leopoldii (wiregrass) is projected to become mudflats and a coastal occurrence of *Phacelia hubbyi* could become extirpated due to rising waters. Species along the coastal bluffs that occur within 0–50 m from mean high tide lines are also threatened from increased rates of erosion. These species include Atriplex davidsonii, Dudleya multicaulis, Centromadia parryi ssp. australis (southern tarplant), Bahiopsis laciniata (San Diego viguiera), Aphanisma blitoides (Aphanisma), Atriplex pacifica (south coast saltscale), Atriplex coulteri (Coulter's saltbush), Lycium californicum, Suaeda esteroa (Estuary seablite), and Suaeda taxifolia (seablite). Furthermore Atriplex pacifica only occurs on the bluff within 0–50 m of the mean high tide line, and Abronia maritima (sticky sand verbena) only occurs in sandy areas 0–50 m from the mean high tide line. Based on models of impacts from sea level rise, many coastal rare plants are threatened by inundation, flooding, and dune and cliff erosion [39,42].

Rare plants were less likely to occur near the urban edge within the Central Reserve, which could be due to the impacts of edge effects [11,43]. The increase in anthropogenic influenced wildfires is an increasing threat at the urban edge within our study area. The Central Reserve has had four significant fires which have burned at least half of the entire Central Reserve in the last 40 years, while the Coastal Reserve has had one significant and a few small fires in the last 40 years [44]. Wildfires present opportunities to survey for disturbance dependent species and species that require fire for germination [45]. However, increases in the fire return interval due to proximity to high urban population densities also have negative impacts to rare species and their vegetation communities [46,47]. Modeling for an increased fire return interval of more than 40 years has shown to negatively affect one of the rare species within our database, *Hesperocyparis forbesii* (Tecate Cypress ) [48], and there have already been 4 fires within that time span. While some rare species may be able to exist within small patchy habitats [8,49] the disturbance regime and the species tolerance for disturbance within the surrounding area will influence the long-term success of those rare species [50]. Monitoring rare plant species near the urban edge could help explain the impacts to the habitat and how species respond to an increased disturbance regime.

The patterns of rare plant species richness, occurrence, and sampling in relation to other variables support our first hypothesis that rare plants within the NCC Reserve are more likely to occur along roads and trails. Although the current sampling was able to capture high rare species richness within the NCC Reserve System, some areas have never been sampled. Within the Coastal Reserve, road and trail sampling was apparent, however, the Coastal Reserve has less area overall and even less area away from a trail. On the other hand, the Central Reserve is much larger, but had more rare plant occurrences sampled near a road or trail than the farthest distances from a road or trail. Road sampling bias is not uncommon within the botanical sampling literature [51]. Sampling bias along roads has serious implications on the type of rare species captured as roads and trails have higher rates of disturbance. Rare species sensitive to disturbance and further away from roads could be underrepresented within the database. These species could also just be unfortunate to occur next to a road and should be prioritized for monitoring to evaluate the impacts of high disturbance [52].

The habitat for rare species within our study site is fragmented not only by urban areas but also by roads and trails within the protected habitat. Nature reserves established to protect the threatened species within are finding that fragmentation is leading to decreases in rare plant populations [53], which highlights a further need to closely monitor rare plant populations within nature reserves. Habitat fragmentation caused by physical barriers like an urban edge or a coastline create closed systems that prevent species from moving along geographical gradients, which can drive species to local extinction [54]. Land managers may be challenged to manage habitat designated for rare plant species that may no longer be suitable for the species under a changing climate. Conservation strategies could shift to ex-situ conservation for future out-planting [55–57] and even assisted migration throughout patches of protected habitat in other latitudes [58]. However, this may not be successful for all species based on their habitat specificity [59].

#### 4.2. Rare Plant Species within Vegetation Communities

Our second research question asked what vegetation communities rare plants occur in and which communities support the greatest number of rare plant species. Our findings confirm our predictions that the coastal sage scrub vegetation community hosts 82% of the rare species within the NCC Reserve because that habitat type is the most common, taking up the majority of the area of the Reserve. Coastal sage scrub also provides habitat for many other sensitive species [60]. This diverse habitat type is threatened by an increased disturbance regime and proximity to urban development [46]. Manipulations of water and nitrogen following wildfire within the NCC Reserve demonstrated that drought and nitrogen deposition post-fire caused coastal sage scrub to convert to non-native dominated annual grassland [61]. However, vegetation monitoring within the Reserve indicated that coastal sage scrub was resilient to one recent wildfire when followed by years with high rainfall and to a separate extended drought event, and can be resistant to vegetation type conversion [62].

The most surprising result was the high number of rare species within non-native vegetation communities. These communities can alternate annually between high non-native grass cover and invasive forbs like *Brassica nigra* (black mustard) [63]. Non-native annual grasslands also host many native forbs, some of which only occur in wet years or post-fire [62]. Overall, invasive plant species negatively impact rare plant species populations [13,64,65], and therefore rare plant species benefit from the removal of non-native and invasive species [60,66,67]. Restoration of non-native vegetation communities to either native coastal sage scrub or native grasslands should include pre-assessment of the rare species on-site to prevent extirpation from restoration related impacts.

#### **Rare Plant Species Distributions**

Orange County and the NCC Reserve System host species with diverse ranges and occurrences. The Reserve System captures species on the periphery of their ranges and species whose ranges are centered within the study area, highlighting the importance of the placement of the Reserve. Although we did not find any correlation between the number of rare species per rare plant rank and the count of occurrences per rare plant rank, three species make up 60% of all occurrences within the database. Dudleya multicaulis and Calochortus weedii var. intermedius are both the rarest ranked species, with small ranges and the center of their ranges are within Orange County. On the other hand, Calochortus catalinae is not as rare compared to Dudleya multicaulis and Calochortus weedii var. *intermedius* but has a lot more occurrences than any other species within the same rank category. With occurrence data, it is unclear if each incidence represents a single plant or an entire population; however, occurrence data cannot be used as abundance data. These species are abundant throughout their range, both *Calochortus* species are common after a fire, but all three are also particularly charismatic. Charismatic species are often oversampled, which can negatively impact species that may be rarer that are less charasmatic [68]. Sampling bias has also been found to negatively impact the knowledge of extinct flora [69]. Sampling towards more charismatic species is not uncommon outside of plant conservation [33,70] and has also been found to influence teaching of conversation biology [71].

#### 5. Conclusions

Comprehensive analysis of the rare plant occurrences within our study region revealed geographic locations (e.g., coastal bluffs and farther away from trails) and vegetation types (e.g., invaded grasslands, coastal sage scrub, and salt marsh) with high numbers of rare plants, as well as, species that are endemic (e.g., *Dudleya stolonifera* and *Pentachaeta aurea* ssp. *allenii*) or whose ranges fall mostly within the Reserve (e.g., *Dudleya multicaulis* and *Calochortus weedii var. intermedius*). The data also revealed undocumented bias by species and uneven sampling throughout our study region. Although the species within our project area are protected, they are still vulnerable to threats, such as sea-level rise, increased disturbance regime, and habitat fragmentation. Land managers can use rare plant occurrence data to assess species distributions across multiple scales to prioritize species monitoring based on priority threats. However, occurrence data can include sampling bias and focused survey efforts may be necessary to address data gaps. We recommend that rare plant occurrence data be continually updated, and that long-term monitoring plots be established for the rarest species.

Author Contributions: Conceptualization, H.L. and S.K.; methodology, H.L.; validation, H.L., S.K. and E.D.C.; formal analysis, H.L.; investigation, H.L.; resources, E.D.C. and S.K.; data curation, H.L.; writing—original draft preparation, H.L.; writing—review and editing, H.L.; visualization, H.L., S.K. and E.D.C.; supervision, S.K. and E.D.C.; project administration, E.D.C. and S.K.; funding acquisition, H.L. All authors have read and agreed to the published version of the manuscript.

**Funding:** This research was funded by the Center for Environmental Biology at the University of California, Irvine (UCI), which receives funding from the Natural Communities Coalition and The Nature Conservancy. Additional support was provided by UCI's Masters in Conservation and Restoration Science program, which receives funding from the Voth Foundation.

**Acknowledgments:** We thank Fred Roberts, Ron Vanderhoff, and Bob Allen for their contributions to data and data quality. We thank the undergraduate students who helped with data organization: Melissa Stellar, Emilie Chien, Yueqi Gu, Bryan Lam, Victor Paitimusa, Jocelyne De La Torre Agustin, and Noel Leanos-Mejia. We would also like to thank the staff at the Natural Communities Coalition, Travis Huxman, and the NCC land managers within the NCC Reserve System for providing data and input. The Nature Reserve of Orange County is located on the ancestral homeland of the Acjachemen and Tongva Peoples.

**Conflicts of Interest:** The design of this study was informed by workshops and conversations with local botanists and with members of the Natural Communities Coalition (NCC), which provided much of the funding for this research.

# Appendix A

**Table A1.** Rare Species that occur within the Natural Communities Coalition (NCC) Reserve System and have their northern ranges extend into Orange County.

Species	Highest Density of Occurrences	Range	
Artemisia palmeri	San Diego County	Orange County to North Baja	
Bahiopsis laciniata	San Diego County	South Point Conception to Baja	
Chorizanthe polygonoides var. longispina	Riverside County	Orange County to San Diego	
Comarostaphylis diversifolia ssp. diversifolia	San Diego County	South Point Conception to North Baja	
Euphorbia misera	San Diego County	Orange County to South Baja	
Harpagonella palmeri	Riverside County	Los Angeles County to South Baja	
Iva hayesiana	San Diego County	Orange County to San Diego	
Lepechinia cardiophylla	Orange County	Orange County to North Baja	
Microseris douglasii ssp. platycarpha	Orange County	Orange County to North Baja	
Pentachaeta aurea	Riverside County	San Bernardino County	
Selaginella cinerascens	San Diego County	Orange County to North Baja	
Suaeda esteroa	San Diego County	South Point Conception to Baja	
Symphyotrichum defoliatum	San Diego County	North Point Conception to South San Dieg	

**Table A2.** Rare Species that occur within the NCC Reserve System and have their Southern ranges extend into Orange County.

Species	Highest Density of Occurrences	Range	
Astragalus brauntonii	Ventura County	Ventura County to Orange County	
Atriplex davidsonii	Orange County	North Point Conception to Orange County	
Atriplex parishii	Riverside County	Bay Area to Riverside County	
Baccharis malibuensis	Los Angeles County	Los Angeles County to Orange County	
Calandrinia breweri	Orange County	California	
Calochortus catalinae	Orange County	North Point Conception to Orange County	
Calochortus plummerae	Los Angeles County	Peninsular Ranges	
Chorizanthe parryi var. fernandina	Los Angeles County	Los Angeles to Orange County	
Convolvulus simulans	Fresno County	Bay Area to North Baja	
Dudleya cymosa ssp. ovatifolia	Orange County	Los Angeles County to Orange County	
Horkelia cuneata var. puberula	Santa Barbara County	North Point Conception to San Diego Coun	
Juglans californica	Los Angeles County	California	
Malacothrix saxatilis var. saxatilis	Santa Barbara County	South Point Conception to Orange County	
Navarretia prostrata	Fresno County	Bay Area to San Diego County	
Phacelia hubbyi	Orange County	South Point Conception to Orange	
Phacelia ramosissima var. austrolitoralis	Santa Barbara County	Monterey Bay to North Baja	
Quercus dumosa	San Diego County	California	
Quercus engelmannii	Los Angeles County	Los Angeles County to North Baja	
Senecio aphanactis	Fresno County	California	

Table A3. Species with ranges that have the NCC Reserve and Orange County as their center.

Species	Highest Density of Occurrences	Range
Abronia maritima	Santa Barbara County	Bay area to north Baja
Aphanisma blitoides	San Clemente island	North Point Conception to San Diego County
Atriplex coulteri	Orange County	North Point Conception to San Diego County
Atriplex pacifica	San Clemente island	South Point Conception to San Diego County
Brodiaea filifolia	Orange County	Orange County to San Diego County
Calochortus weedii var. intermedius	Orange County	Santa Ana mountains
Centromadia parryi ssp. australis	Orange County	South Point Conception to norther Baja
Chloropyron maritimum ssp. maritimum	San Luis obispo County	North Point Conception to San Diego County
Deinandra paniculata	Riverside County	North Point Conception to north Baja
Dichondra occidentalis	San Diego County	North Point Conception to north Baja
Dudleya multicaulis	Orange County	Los Angeles County to San Diego
Dudleya stolonifera	Orange County	Orange County

Species	Highest Density of Occurrences	Range	
Hesperocyparis forbesii	Orange County	Los Angeles County to San Diego County	
Juncus acutus ssp. leopoldii	San Diego County	North Point Conception to San Diego County	
Lasthenia glabrata ssp. coulteri	Riverside County	North Point Conception to San Diego Count	
Lepidium virginicum var. robinsonii	Orange County	South Point Conception to San Diego Count	
Lilium humboldtii ssp. cellatum	Riverside County	South Point Conception to San Diego Count	
Monardella hypoleuca ssp. intermedia	Orange County	Orange County to San Diego County	
Nama stenocarpum	Orange County	Orange County to south Baja and Texas	
Nemacaulis denudata var. denudata	San Diego County	North Point Conception to north Baja	
Nolina cismontana	Orange County	South Point Conception to San Diego County	
Ophioglossum californicum	San Diego County	Central valley to south Baja	
Pentachaeta aurea ssp. allenii	Orange County	Orange County	
Piperia cooperi	Catalina island	North Point Conception to north Baja	
Polygala cornuta var. fishiae	Riverside, San Diego, and Orange County border	South Point Conception to south Baja	
Pseudognaphalium leucocephalum	San Diego County/Orange County border	Bay area to Texas	
Romneya coulteri	Orange County	South Point Conception to north Baja	
Suaeda taxifolia	Orange County	North Point Conception to north Baja	
Verbesina dissita	Orange County	Orange County to Baja	

Table A3. Cont.

**Table A4.** Rare species located in the NCC Reserve that are more longitudinally distributed having a limited North to South range.

Species	Highest Density of Occurrences	Range
Hordeum intercedens	Orange County	Orange County and Riverside County
Lycium californicum	Orange County	South Point Conception to New Mexico
Penstemon californicus	Riverside County	Riverside County to North Baja

## Appendix **B**

**Table A5.** Rare plant species ordered alphabetically within the Natural Communities Coalition (NCC) Reserve System and their presence or absence between the two subregions—Coastal and Central—and their California native plant society California rare plant rank (CRPR). Out of the 64 species, 22 species occur in both subregions, 27 species occur only in the coastal reserve, 16 only occur in the central reserve. *Helianthus nuttallii* ssp. *parishii* (Parish's sunflower), which is underlined in the table, is the only species extirpated within the NCC Reserve and is presumed extinct throughout its range.

Rare Plant Species	Coastal	Central	CRPR
Abronia maritima	Yes	No	4.2
Aphanisma blitoides	Yes	No	1B.2
Artemisia palmeri	Yes	No	4.2
Astragalus brauntonii	No	Yes	1B.1
Atriplex coulteri	Yes	No	1B.2
Atriplex pacifica	Yes	No	1B.2
Atriplex parishii	Yes	No	1B.1
Atriplex davidsonii	Yes	No	1B.2
Baccharis malibuensis	No	Yes	1B.1
Bahiopsis laciniata	Yes	Yes	4.2
Brodiaea filifolia	Yes	Yes	1B.1
Calandrinia breweri	No	Yes	4.2
Calochortus catalinae	Yes	Yes	4.2

Table A5. Cont.

<b>Rare Plant Species</b>	Coastal	Central	CRPI
Calochortus plummerae	No	Yes	4.2
Calochortus weedii var. intermedius	Yes	Yes	1B.2
Centromadia parryi ssp. australis	Yes	No	1B.1
Chloropyron maritimum ssp. maritimum	Yes	No	1B.2
Chorizanthe parryi var. fernandina	No	Yes	1B.1
Chorizanthe polygonoides var. longispina	No	Yes	1B.2
Comarostaphylis diversifolia ssp. diversifolia	Yes	No	1B.2
Convolvulus simulans	Yes	Yes	4.2
Deinandra paniculata	Yes	Yes	4.2
Dichondra occidentalis	Yes	No	4.2
Dudleya cymosa ssp. ovatifolia	No	Yes	1B.2
Dudleya multicaulis	Yes	Yes	1B.2
Dudleya stolonifera	Yes	No	1B.1
Euphorbia misera	Yes	No	2B.2
Harpagonella palmeri	Yes	Yes	4.2
Helianthus nuttallii ssp. parishii	Yes	No	1A
Hesperocyparis forbesii	No	Yes	1B.1
Hordeum intercedens	Yes	Yes	3.2
Horkelia cuneata var. puberula	Yes	Yes	1B.1
Iva hayesiana	Yes	No	2B.2
Juglans californica	Yes	Yes	4.2
Juncus acutus ssp. leopoldii	Yes	No	4.2
Lasthenia glabrata ssp. coulteri	Yes	Yes	-1.2 1B.1
Lepechinia cardiophylla	No	Yes	1B.1
Lepidium virginicum var. robinsonii	Yes	Yes	4.3
Lilium humboldtii ssp. ocellatum	No	Yes	4.2
-	Yes	No	4.2
Lycium californicum Malacothrix saxatilis var. saxatilis	Yes	Yes	4.2
	Yes	Yes	4.2
Microseris douglasii ssp. platycarpha Mouardalla humalawa san jintarmadia			
Monardella hypoleuca ssp. intermedia	No	Yes	1B.3
Nama stenocarpum	Yes	No	2B.2
Navarretia prostrata	Yes	No	1B.1
Nemacaulis denudata var. denudata	Yes	No	1B.2
Nolina cismontane	No	Yes	1B.2
Ophioglossum californicum	Yes	Yes	4.2
Penstemon californicus	No	Yes	1B.2
Pentachaeta aurea	Yes	Yes	N/A
Pentachaeta aurea ssp. allenii	Yes	Yes	1B.1
Phacelia hubbyi	No	No	4.2
Phacelia ramosissima var. austrolitoralis	Yes	No	3.2
Piperia cooperi	No	Yes	4.2
Polygala cornuta var. fishiae	Yes	Yes	4.3
Pseudognaphalium leucocephalum	No	Yes	2B.2
Quercus dumosa	Yes	Yes	1B.1
Quercus engelmannii	Yes	Yes	4.2
Romneya coulteri	No	Yes	4.2
Selaginella cinerascens	Yes	No	4.1
Senecio aphanactis	Yes	Yes	2B.2
Suaeda esteroa	Yes	No	1B.2
Suaeda taxifolia	Yes	No	4.2
Symphyotrichum defoliatum	Yes	No	1B.2
Verbesina dissita	Yes	No	1B.1

**Table A6.** Results of multiple chi-square analyses for rare plants per area meters from an edge. Bonferroni post hoc significance values are listed for each category. *p* values with one asterisk (\*) indicate that the number of rare species observations were significantly higher than expected (assuming random distribution across the reserve) and *p* values with two asterisks (\*\*) that the number of rare plant occurrences were significantly lower than expected. NS indicates insignificant results; NA means there was not data that fell into that category, so the test was not run.

	NCC to Urban Edge	Central Reserve to Urban Edge	Coastal Reserve to Urban Edge	NCC: Trail Edge	Central Reserve: Trail Edge	Coastal Reserve: Trail Edge	Coastal Reserve Coastline
п	2915	2401	514	2915	2401	514	514
Degrees of freedom	10	10	8	11	10	11	11
$\chi^2$	723.34	460.28	53.11	316	1476	110.97	1476
<i>p</i> value	p < 0.001	p < 0.001	p < 0.001	p < 0.001	p < 0.001	p < 0.001	p < 0.001
Distance categories (meters)	Bonferroni post-hoc significance value						
0–50	<i>p</i> < 0.004 **	<i>p</i> < 0.004 **	NS	p < 0.004 *	<i>p</i> < 0.004 *	p < 0.004 *	p < 0.004 *
50-100	p < 0.004 **	p < 0.004 **	p < 0.005 *	p < 0.004 **	p < 0.004 *	p < 0.004 **	p < 0.004 *
100-200	NS	NS	p < 0.005 *	p < 0.004 **	p < 0.004 *	NS	p < 0.004 *
200-300	NS	NS	p < 0.005 *	NS	p < 0.004 *	p < 0.004 **	NS
300-400	NS	NS	NS	NS	p < 0.004 *	NS	NS
400-500	NS	NS	NS	NS	NS	NS	NS
500-1000	p < 0.004	p < 0.004 *	NS	NS	p < 0.004 **	p < 0.004 **	NS
1000-2000	p < 0.004	p < 0.004 *	p < 0.005 **	p < 0.004 **	<i>p</i> < 0.004 **	NS	NS
2000-3000	p < 0.004	<i>p</i> < 0.004 *	NS	<i>p</i> < 0.004 **	p < 0.004 **	NS	p < 0.004 **
3000-4000	p < 0.004	NS	NA	p < 0.004 **	p < 0.004 **	NS	p < 0.004 **
4000-5000	p < 0.004	p < 0.004 *	NA	<i>p</i> < 0.004 **	<i>p</i> < 0.004 **	NS	<i>p</i> < 0.004 **
5000+	NA	NA	NA	NS	NA	NS	NS

Vegetation Community	Coastal Vegetation	Coastal Rare Plant	Central Rare Plant	Central Vegetation
vegetation Community	Acres	Species Richness	Species Richness	Acres
Coastal sage scrub	12,789.52	36	30	17,167.85
Non-native grassland	4883.17	19	19	5305.378
Riparian	1786.568	19	16	1708.155
Chaparral	1970.494	18	21	8715.643
Maritime chaparral	1437.923	14	13	2052.204
Saltmarsh	688.9108	15	0	0
Woodland	997.0518	7	20	3055.707
Dune	95.78647	5	0	0
Wash scrub	0	0	3	126.1679
Native grassland	59.28799	4	7	686.0134
Freshwater marsh	161.2096	2	0	22.68983
Cliff, rocky outcrop	28.25677	1	6	289.0837
Wet meadow	3.35519	1	0	0.524679
Evergreen forest	0	0	3	33.83678

Table A7. Coastal and central reserve rare species richness by vegetation community.

**Table A8.** Results of chi-square analysis for likelihood of rare plant occurrences within each vegetation community with bonferroni post hoc significance values listed for each category. *p* values with one asterisk (\*) indicate that the number of rare species observations were significantly higher than expected (assuming random distribution across the reserve) two asterisks (\*\*) indicate that the number of rare plant occurrences were significantly lower than expected. NS indicates insignificant results.

Vegetation Community	Bonferroni Post Hoc Significance Value
Chaparral	NS
Cliff, Rocky outcrop	p < 0.003 **
CSS	NS
Dune	p < 0.003 *
Evergreen Forest	p < 0.003 **
Freshwater Marsh	p < 0.003 **
Maritime Chaparral	NS
Native grassland	NS
Non-native grassland	NS
Riparian	NS
Salt Marsh	NS
Wet meadow	p < 0.003 **
Woodland	NS

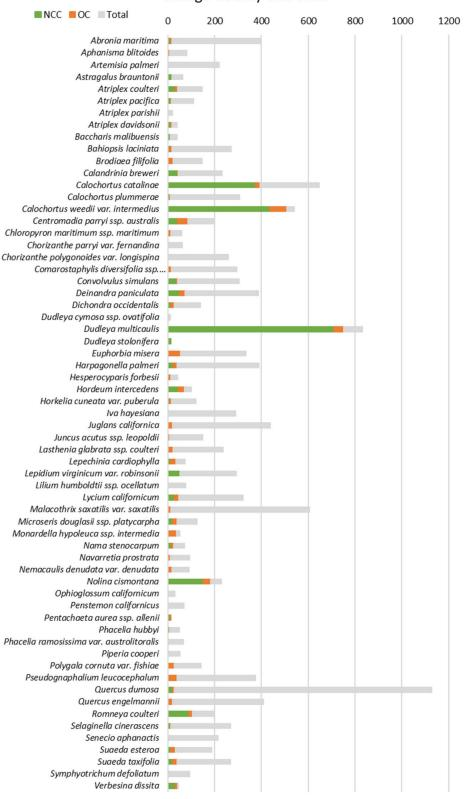
n = 4425, Degrees of Freedom = 13,  $\chi^2 = 2057.56$ , p Value < 0.0001.

# Appendix C

NCC OC Total	0%	25%	50%	75%	100
Abronia maritima	-		1	1	
Aphanisma blitoides					
Artemisia palmeri					
Astragalus brauntonii					
Atriplex coulteri		_			
Atriplex pacifica	_				
Atriplex parishii					
Atriplex davidsonii					
Baccharis malibuensis					
Bahiopsis laciniata					
Brodiaea filifolia					
Calandrinia breweri					
Calochortus catalinae					
Calochortus plummerae					
Calochortus weedii var. intermedius					
Centromadia parryi ssp. australis					
Chloropyron maritimum ssp. maritimum					
Chorizanthe parryi var. fernandina					
Chorizanthe polygonoides var. longispina					
Comarostaphylis diversifolia ssp. diversifolia					
Comarostapnyiis aiversijoila ssp. aiversijoila Convolvulus simulans					
Deinandra paniculata Dichondra occidentalis					
Dudleya cymosa ssp. ovatifolia					
Dudleya multicaulis					
Dudleya stolonifera					
Euphorbia misera					
Harpagonella palmeri					
Hesperocyparis forbesii					
Hordeum intercedens					
Horkelia cuneata var. puberula					
Iva hayesiana					
Juglans californica					
Juncus acutus ssp. leopoldii					
Lasthenia glabrata ssp. coulteri					
Lepechinia cardiophylla					
Lepidium virginicum var. robinsonii					
Lilium humboldtii ssp. ocellatum					
Lycium californicum					
Malacothrix saxatilis var. saxatilis					
Microseris douglasii ssp. platycarpha					
Monardella hypoleuca ssp. intermedia					_
Nama stenocarpum		_			
Navarretia prostrata		1			
Nemacaulis denudata var. denudata		-			
Nolina cismontana					
Ophioglossum californicum					_
Penstemon californicus	-	1			_
Pentachaeta aurea	-				_
Pentachaeta aurea ssp. allenii					_
Phacelia hubbyi				1	
Phacelia ramosissima var. austrolitoralis	-				
Piperia cooperi					_
Polygala cornuta var. fishiae		-			_
Pseudognaphalium leucocephalum					
Quercus dumosa					
Quercus engelmannii	-				_
Romneya coulteri					_
Selaginella cinerascens	-				_
Senecio aphanactis					_
Suaeda esteroa		-			
Suaeda taxifolia					
Symphyotrichum defoliatum					
Verbesina dissita					

# Percent of Occurrences per Area relative to the Total Number of Occurrences

**Figure A1.** Percent of rare plant occurrences within the Natural Communities Coalition (NCC) Reserve System and Orange County relative to the total number of occurrences throughout a species' range. All species in the NCC (green) are within Orange County (orange), with gray indicating species occurrences outside of NCC and Orange County.



# Rare Plant Occurences within the NCC Reserve, Orange County and Total

**Figure A2.** Occurrence numbers of the rare plant species of the NCC reserve within the NCC reserve (green), Orange County (orange), and each species total occurrences (gray).

## References

- 1. Myers, N.; Mittermeier, R.A.; Mittermeier, C.G.; da Fonseca, G.A.B.; Kent, J. Biodiversity hotspots for conservation priorities. *Nature* **2000**, *403*, 853–858. [CrossRef]
- 2. Pimm, S.L.; Ayres, M.; Balmford, A.; Branch, G.; Brandon, K.; Brooks, T.; Bustamante, R.; Costanza, R.; Cowling, R.; Curran, L.M.; et al. Environment—Can we defy nature's end? *Science* **2001**, *293*, 2207–2208. [CrossRef]
- 3. Leitao, R.P.; Zuanon, J.; Villeger, S.; Williams, S.E.; Baraloto, C.; Fortunel, C.; Mendonca, F.P.; Mouillot, D. Rare species contribute disproportionately to the functional structure of species assemblages. *Proc. R. Soc. B Biol. Sci.* **2016**, *283*, 20160084. [CrossRef] [PubMed]
- 4. Rabinowitz, D. Seven forms of rarity. In *The Biological Aspects of Rare Plants Conservation*; Synge, H., Ed.; John Wiley & Sons: Hoboken, NJ, USA, 1981; pp. 205–217.
- 5. Kaye, T.N.; Pendergrass, K.L.; Finley, K.; Kauffman, J.B. The effect of fire on the population viability of an endangered prairie plant. *Ecol. Appl.* **2001**, *11*, 1366–1380. [CrossRef]
- Lawson, D.M.; Regan, H.M.; Zedler, P.H.; Franklin, J. Cumulative effects of land use, altered fire regime and climate change on persistence of Ceanothus verrucosus, a rare, fire-dependent plant species (vol 16, pg 25187, 2010). *Glob. Chang. Biol.* 2012, *18*, 2980. [CrossRef]
- Bissessur, P.; Bunsy, Y.; Baider, C.; Florens, F.B.V. Non-intrusive systematic study reveals mutualistic interactions between threatened island endemic species and points to more impactful conservation. *J. Nat. Conserv.* 2019, 49, 108–117. [CrossRef]
- 8. U.S. Fish and Wildlife Service. *Draft Recovery Plan for Clarkia imbricata (Vine Hill Clarkia);* U.S. Fish and Wildlife Service: Sacramento, CA, USA, 2015; p. 34.
- 9. Rodrigues, D.M.; Turchetto, C.; Lima, J.S.; Freitas, L.B. Diverse yet endangered: Pollen dispersal and mating system reveal inbreeding in a narrow endemic plant. *Plant Ecol. Divers.* **2019**, *12*, 169–180. [CrossRef]
- 10. Powell, K.I.; Chase, J.M.; Knight, T.M. A Synthesis of Plant Invasion Effects on Biodiversity Across Spatial Scales. *Am. J. Bot.* **2011**, *98*, 539–548. [CrossRef]
- 11. Radeloff, V.C.; Hammer, R.B.; Stewart, S.I.; Fried, J.S.; Holcomb, S.S.; McKeefry, J.F. The wildland-urban interface in the United States. *Ecol. Appl.* **2005**, *15*, 799–805. [CrossRef]
- 12. Carlsen, T.M.; Menke, J.W.; Pavlik, B.M. Reducing competitive suppression of a rare annual forb by restoring native California perennial grasslands. *Restor. Ecol.* **2000**, *8*, 18–29. [CrossRef]
- 13. Thomson, D. Measuring the effects of invasive species on the demography of a rare endemic plant. *Biol. Invasions* **2005**, *7*, 615–624. [CrossRef]
- 14. Seabloom, E.W.; Williams, J.W.; Slayback, D.; Stoms, D.M.; Viers, J.H.; Dobson, A.P. Human impacts, plant invasion, and imperiled, plant species in California. *Ecol. Appl.* **2006**, *16*, 1338–1350. [CrossRef]
- Syphard, A.D.; Keeley, J.E.; Pfaff, A.H.; Ferschweiler, K. Human presence diminishes the importance of climate in driving fire activity across the United States. *Proc. Natl. Acad. Sci. USA* 2017, *114*, 13750–13755. [CrossRef] [PubMed]
- 16. Margules, C.R.; Pressey, R.L. Systematic conservation planning. Nature 2000, 405, 243–253. [CrossRef] [PubMed]
- 17. The IUCN Red List of Threatened Species. Available online: http://www.iucnredlist.org (accessed on 15 January 2019).
- 18. Inventory of Rare and Endangered Plants of California. Available online: http://www.rareplants.cnps.org (accessed on 17 October 2018).
- 19. Crain, B.J.; White, J.W. Categorizing locally rare plant taxa for conservation status. *Biodivers. Conserv.* **2011**, 20, 451–463. [CrossRef]
- 20. Viciani, D.; Geri, F.; Agostini, N.; Gonnelli, V.; Lastrucci, L. Role of a geodatabase to assess the distribution of plants of conservation interest in a large protected area: A case study for a major national park in Italy. *Plant Biosyst.* **2018**, *152*, 631–641. [CrossRef]
- 21. Levine, J.M.; McEachern, A.K.; Cowan, C. Rainfall effects on rare annual plants. J. Ecol. 2008, 96, 795–806. [CrossRef]
- 22. Costa, G.C.; Nogueira, C.; Machado, R.B.; Colli, G.R. Sampling bias and the use of ecological niche modeling in conservation planning: A field evaluation in a biodiversity hotspot. *Biodivers. Conserv.* 2010, *19*, 883–899. [CrossRef]
- 23. Hernandez, P.A.; Graham, C.H.; Master, L.L.; Albert, D.L. The effect of sample size and species characteristics on performance of different species distribution modeling methods. *Ecography* **2006**, *29*, 773–785. [CrossRef]

- 24. McCune, J.L. A new record of *Stylophorum diphyllum* (Michx.) Nutt. in Canada: A case study of the value and limitations of building species distribution models for very rare plants. *J. Torrey Bot. Soc.* **2019**, 146, 119–127. [CrossRef]
- 25. Kadmon, R.; Farber, O.; Danin, A. Effect of roadside bias on the accuracy of predictive maps produced by bioclimatic models. *Ecol. Appl.* **2004**, *14*, 401–413. [CrossRef]
- 26. Grand, J.; Cummings, M.P.; Rebelo, T.G.; Ricketts, T.H.; Neel, M.C. Biased data reduce efficiency and effectiveness of conservation reserve networks. *Ecol. Lett.* **2007**, *10*, 364–374. [CrossRef] [PubMed]
- Guisan, A.; Broennimann, O.; Engler, R.; Vust, M.; Yoccoz, N.G.; Lehmann, A.; Zimmermann, N.E. Using niche-based models to improve the sampling of rare species. *Conserv. Biol.* 2006, 20, 501–511. [CrossRef] [PubMed]
- 28. Magurran, A.E.; McGill, B.J. *Biological Diversity: Frontiers in Measurement and Assessment*, 1st ed.; Oxford University Press: Oxford, NY, USA, 2011; p. 368.
- 29. Esri Inc. ArcGIS Desktop (Version 10.5). 2017. Available online: https://desktop.arcgis.com/en/arcmap/ (accessed on 20 October 2017).
- 30. Irvine Ranch Conservancy. Roads and Trails Shapefile; Irvine Ranch Conservancy: Irvine, CA, USA, 2018.
- 31. Aerial Information Systems, Inc. Available online: https://nrm.dfg.ca.gov/documents/ (accessed on 20 October 2017).
- 32. NOAA Composite Shoreline. Available online: https://shoreline.noaa.gov/data/datasheets/composite.html (accessed on 15 January 2019).
- Tulloch, A.I.T.; Mustin, K.; Possingham, H.P.; Szabo, J.K.; Wilson, K.A. To boldly go where no volunteer has gone before: Predicting volunteer activity to prioritize surveys at the landscape scale. *Divers. Distrib.* 2013, 19, 465–480. [CrossRef]
- 34. Lobo, J.M. Database records as a surrogate for sampling effort provide higher species richness estimations. *Biodivers. Conserv.* **2008**, *17*, 873–881. [CrossRef]
- Soroye, P.; Ahmed, N.; Kerr, J.T. Opportunistic citizen science data transform understanding of species distributions, phenology, and diversity gradients for global change research. *Glob. Chang. Biol.* 2018, 24, 5281–5291. [CrossRef] [PubMed]
- 36. MacArthur, R.H.; Wilson, E.O. *The Theory of Island Biogeography*; Princeton University Press: Princeton, NJ, USA, 1967.
- 37. Palmer, M.W.; White, P.S. Scale Dependence and the Species-Area Relationship. *Am. Natl.* **1994**, 144, 717–740. [CrossRef]
- Simberloff, D.; Gotelli, N. Effects of Insularization on Plant-Species Richness in the Prairie-Forest Ecotone. *Biol. Conserv.* 1984, 29, 27–46. [CrossRef]
- 39. Garner, K.L.; Chang, M.Y.; Fulda, M.T.; Berlin, J.A.; Freed, R.E.; Soo-Hoo, M.M.; Revell, D.L.; Ikegami, M.; Flint, L.E.; Flint, A.L.; et al. Impacts of sea level rise and climate change on coastal plant species in the central California coast. *PeerJ* **2015**, *3*. [CrossRef]
- 40. Weeman, K.; Lynch, P. New Study Finds Sea Level Rise Accelerating. 2018. Available online: https://climate.nasa.gov/news/2680/new-study-finds-sea-level-rise-accelerating (accessed on 18 October 2018).
- 41. Thorne, K.; MacDonald, G.; Guntenspergen, G.; Ambrose, R.; Buffington, K.; Dugger, B.; Freeman, C.; Janousek, C.; Brown, L.; Rosencranz, J.; et al. Pacific coastal wetland resilience and vulnerability to sea-level rise. *Sci. Adv.* **2018**, *4*. [CrossRef]
- 42. Maschinski, J.; Ross, M.S.; Liu, H.; O'Brien, J.; von Wettberg, E.J.; Haskins, K.E. Sinking ships: Conservation options for endemic taxa threatened by sea-level rise. *Clim. Chang.* **2011**, *107*, 147–167. [CrossRef]
- 43. Laurance, W.F.; Nascimento, H.E.M.; Laurance, S.G.; Andrade, A.; Ewers, R.M.; Harms, K.E.; Luizao, R.C.C.; Ribeiro, J.E. Habitat Fragmentation, Variable Edge Effects, and the Landscape-Divergence Hypothesis. *PLoS ONE* **2007**, 2. [CrossRef] [PubMed]
- 44. Fire and Resource Assessment Program. Fire Perimeters. Available online: https://frap.fire.ca.gov/mapping/gis-data/ (accessed on 19 October 2018).
- 45. Keeley, J.E. Fire severity and plant age in postfire resprouting of woody plants in sage scrub and chaparral. *Madroño* **2006**, *53*, 373–379. [CrossRef]
- 46. Syphard, A.D.; Radeloff, V.C.; Keeley, J.E.; Hawbaker, T.J.; Clayton, M.K.; Stewart, S.I.; Hammer, R.B. Human influence on California fire regimes. *Ecol. Appl.* **2007**, *17*, 1388–1402. [CrossRef]

- 47. Zedler, P.H.; Gautier, C.R.; Mcmaster, G.S. Vegetation Change in Response to Extreme Events—The Effect of a Short Interval Between Fires in California Chaparral and Coastal Scrub. *Ecology* **1983**, *64*, 809–818. [CrossRef]
- Regan, H.M.; Syphard, A.D.; Franklin, J.; Swab, R.M.; Markovchick, L.; Flint, A.L.; Flint, L.E.; Zedler, P.H. Evaluation of assisted colonization strategies under global change for a rare, fire-dependent plant. *Glob. Chang. Biol.* 2012, 18, 936–947. [CrossRef]
- Parker, S. Small Reserves Can Successfully Preserve Rare Plants Despite Management Challenges. *Natl. Areas J.* 2012, 32, 403–411. [CrossRef]
- 50. Rotholz, E.; Mandelik, Y. Roadside habitats: Effects on diversity and composition of plant, arthropod, and small mammal communities. *Biodivers. Conserv.* **2013**, 22, 1017–1031. [CrossRef]
- Daru, B.H.; Park, D.S.; Primack, R.B.; Willis, C.G.; Barrington, D.S.; Whitfeld, T.J.S.; Seidler, T.G.; Sweeney, P.W.; Foster, D.R.; Ellison, A.M.; et al. Widespread sampling biases in herbaria revealed from large-scale digitization. *New Phytol.* 2018, 217, 939–955. [CrossRef]
- 52. Hansen, M.J.; Clevenger, A.P. The influence of disturbance and habitat on the presence of non-native plant species along transport corridors. *Biol. Conserv.* **2005**, 125, 249–259. [CrossRef]
- 53. Maya-García, R.; Arizaga, S.; Cuevas-Reyes, P.; Peñaloza-Ramírez, J.M.; Ramírez, V.R.; Oyama, K. Landscape genetics reveals inbreeding and genetic bottlenecks in the extremely rare short-globose cacti *Mammillaria pectinifera* (Cactaceae) as a result of habitat fragmentation. *Plant Divers.* 2016, 39, 13–19. [CrossRef] [PubMed]
- 54. Gilman, S.E.; Urban, M.C.; Tewksbury, J.; Gilchrist, G.W.; Holt, R.D. A framework for community interactions under climate change. *Trends Ecol. Evol.* **2010**, *25*, 325–331. [CrossRef] [PubMed]
- 55. Haidet, M.; Olwell, P. Seeds of Success: A National Seed Banking Program Working to Achieve Long-Term Conservation Goals. *Natl. Areas J.* **2015**, *35*, 165–173. [CrossRef]
- 56. Grigoriadou, K.; Krigas, N.; Maloupa, E. GIS-facilitated in vitro propagation and ex situ conservation of Achillea occulta. *Plant Cell Tissue Organ Cult.* **2011**, *107*, 531–540. [CrossRef]
- 57. Abeli, T.; Dalrymple, S.; Godefroid, S.; Mondoni, A.; Müller, J.V.; Rossi, G.; Orsenigo, S. Ex situ collections and their potential for the restoration of extinct plants. *Conserv. Biol.* **2020**, *34*, 303–313. [CrossRef] [PubMed]
- 58. Gray, L.K.; Gylander, T.; Mbogga, M.S.; Chen, P.; Hamann, A. Assisted migration to address climate change: Recommendations for aspen reforestation in western Canada. *Ecol. Appl.* **2011**, *21*, 1591–1603. [CrossRef]
- Costanza, J.K.; Watling, J.I.; Sutherland, R.; Belyea, C.; Dilkina, B.; Cayton, H.; Bucklin, D.N.; Romanach, S.; Haddad, N.M. Preserving connectivity under climate and land-use change: No one-size-fits-all approach for focal species in similar habitats. *Biol. Conserv.* 2020, 248. [CrossRef]
- 60. Bowler, P.A. Ecological restoration of coastal sage scrub and its potential role in habitat conservation plans. *Environ. Manag.* **2000**, *26*, S85–S96. [CrossRef]
- 61. Kimball, S.; Goulden, M.L.; Suding, K.N.; Parker, S. Altered water and nitrogen input shifts succession in a southern California coastal sage community. *Ecol. Appl.* **2014**, *24*, 1390–1404. [CrossRef]
- Kimball, S.; Principe, Z.; Deutschman, D.; Strahm, S.; Huxman, T.E.; Lulow, M.; Balazs, K. Resistance and resilience: Ten years of monitoring shrub and prairie communities in Orange County, CA, USA. *Ecosphere* 2018, 9. [CrossRef]
- 63. Cox, R.D.; Allen, E.B. The roles of exotic grasses and forbs when restoring native species to highly invaded southern California annual grassland. *Plant Ecol.* **2011**, *212*, 1699. [CrossRef]
- Allen, E.B.; Cox, R.D.; Tennant, T.; Kee, S.N.; Deutschman, D.H. Landscape restoration in southern California forblands: Response of abandoned farmland to invasive annual grass control. *Israel J. Plant Sci.* 2005, 53, 237–245. [CrossRef]
- Lyons, K.G.; Brigham, C.A.; Traut, B.H.; Schwartz, M.W. Rare species and ecosystem functioning. *Conserv. Biol.* 2005, 19, 1019–1024. [CrossRef]
- 66. Jager, H.; Kowarik, I. Resilience of Native Plant Community Following Manual Control of Invasive Cinchona pubescens in Galapagos. *Restor. Ecol.* **2010**, *18*, 103–112. [CrossRef]
- 67. Gillespie, I.G.; Allen, E.B. Fire and competition in a southern California grassland: Impacts on the rare forb Erodium macrophyllum. *J. Appl. Ecol.* **2004**, *41*, 643–652. [CrossRef]
- 68. Troudet, J.; Grandcolas, P.; Blin, A.; Vignes-Lebbe, R.; Legendre, F. Taxonomic bias in biodiversity data and societal preferences. *Sci. Rep.* **2017**, *7*. [CrossRef]

- 69. Knapp, W.M.; Frances, A.; Noss, R.; Naczi, R.F.C.; Weakley, A.; Gann, G.D.; Baldwin, B.G.; Miller, J.; McIntyre, P.; Mishler, B.D.; et al. Vascular plant extinction in the continental United States and Canada. *Conserv. Biol.* **2020**. [CrossRef]
- 70. Monsarrat, S.; Kerley, G.I.H. Charismatic species of the past: Biases in reporting of large mammals in historical written sources. *Biol. Conserv.* **2018**, *223*, 68–75. [CrossRef]
- 71. Stahl, K.; Lepczyk, C.A.; Christoffel, R.A. Evaluating conservation biology texts for bias in biodiversity representation. *PLoS ONE* **2020**, *15*, e0234877. [CrossRef]

**Publisher's Note:** MDPI stays neutral with regard to jurisdictional claims in published maps and institutional affiliations.



© 2020 by the authors. Licensee MDPI, Basel, Switzerland. This article is an open access article distributed under the terms and conditions of the Creative Commons Attribution (CC BY) license (http://creativecommons.org/licenses/by/4.0/).