



Fragmented Forest Patches in the Indian Himalayas Preserve Unique Components of Biodiversity: Investigation of the Floristic Composition and Phytoclimate of the Unexplored Bani Valley

Sumit Singh ^{1,2,†}^(D), Bikarma Singh ^{1,3,*,†}^(D), Opender Surmal ^{1,2}^(D), Mudasir Nazir Bhat ^{1,2}, Bishander Singh ⁴^(D) and Carmelo Maria Musarella ⁵^(D)

- ¹ Academyof Scientific and Innovative Research (AcSIR), Ghaziabad 201002, Uttar Pradesh, India; ssumitthakur14@gmail.com (S.S.); rajputop225@gmail.com (O.S.); mudii644@gmail.com (M.N.B.)
- ² Plant Sciences (Biodiversity and Applied Botany Division), CSIR-Indian Institute of Integrative Medicine, Canal Road, Jammu 180001, Jammu and Kashmir, India
- ³ Botanic Garden Division, CSIR-National Botanical Research Institute, Rana Pratap Marg, Lucknow 226001, Uttar Pradesh, India
- ⁴ Department of Botany, Veer Kunwar Singh University, Arrah 802301, Bihar, India; bishander85@gmail.com
 - Department of Agraria, Mediterranea University of Reggio Calabria, Feo di Vito snc,
- 89122 Reggio Calabria, Italy; carmelo.musarella@unirc.it
- * Correspondence: drbikarma.singh@nbri.res.in
- † First authors.

Abstract: Subtropical and temperate forests are amongst the most threatened habitats of Asia, due to large-scale habitat loss and the fragmentation of landscapes. Inspite of these, the Asiatic regions preserve their endemic biodiversity, and provide a favorable environment for the abundant growth of vegetation. In the Himalayas, many interior regions are still unexplored from a biodiversity perspective, due to remote locations and high snow-clad mountains. In this study, we investigated the unexplored Bani Valley in order to reduce the gap of uninventorized areas of rich biodiversity in the Himalayas and formulate plant conservation and management strategies. Thirteen field expedition tours were undertaken during 2017 and 2020 for data collection in different growing seasons in the study area. All plant species were collected as voucher samples, identified, and deposited in the internationally recognized Janaki Ammal Herbarium (acronym RRLH). GPS points were recorded in order to study the forest types and vegetation components of the study area. A total of 196 plant species belonging to 166 genera and 68 families were identified in Bani Valley, covering a total area of 2651 km². Approximately 70.62% of the species were native and 29.38% were non-native. In total, 46% of species were Indo-Malayan, followed by 22% Palearctic species. In angiosperms, dicotyledon species (68.37%) dominated. Poales were the most dominant order, with 38 species (19.38%). The most abundant families were Poaceae with 29 species (14.79%), Fabaceae (17, 8.67%), Rosaceae, Cyperaceae, and Asteraceae (9, 4.59% each). The life form analysis showed 50% of species as phanerophytes, followed by therophytes (25.77%). The leaf size spectra show mesophyllous species (34.69%) as the dominant group. The IUCN Red List of Threatened Plants categorized Ailanthus altissima as endangered (EN), Aegle marmelos and Quercus oblongata as near threatened (NT), Ulmus wallichiana and Plantago lanceolata as vulnerable (VU), Taxus baccata and 75 other species as least concern (LC), and 2 species as data deficient (DD). The remaining 113 species of plants had not been evaluated according to the IUCN Red List of Threatened Species. This study will help to shape conservation and management plans for threatened species for future implementation, and will help in biodiversity conservation. This study will serve as a database for future reference materials in terms of biodiversity management.

Keywords: biodiversity conservation; biological spectrum; phenology; leaf spectra; IUCN; native plants; Himalayas



Article

Citation: Singh, S.; Singh, B.; Surmal, O.; Bhat, M.N.; Singh, B.; Musarella, C.M. Fragmented Forest Patches in the Indian Himalayas Preserve Unique Components of Biodiversity: Investigation of the Floristic Composition and Phytoclimate of the Unexplored Bani Valley. *Sustainability* **2021**, *13*, 6063. https://doi.org/ 10.3390/su13116063

Academic Editors: Kevin Cianfaglione, Angela Curtean-Bănăduc and Doru Bănăduc

Received: 22 March 2021 Accepted: 20 May 2021 Published: 27 May 2021

Publisher's Note: MDPI stays neutral with regard to jurisdictional claims in published maps and institutional affiliations.



Copyright: © 2021 by the authors. Licensee MDPI, Basel, Switzerland. This article is an open access article distributed under the terms and conditions of the Creative Commons Attribution (CC BY) license (https:// creativecommons.org/licenses/by/ 4.0/).

1. Introduction

The origin of life on earth is a fascinating subject that can be studied through observations made today, and these observations, coupled with climate change over time, can provide answers as to how biodiversity has changed over time [1]. High-altitude mountainous belts safeguard important biodiversity and the scenic, aesthetic value of landscapes [2–5], provide ecosystem services to benefit human well-being, and are essential for a sustainable world [6–8]. Plant adaptation adjusts a life form to certain ecological conditions; thus, it has been widely used in the analysis of flora and vegetation [9]. The forms and structures of plant communities can be explored by classifying the species involved into categories reflecting their environmental relationships [10-13], and thus, plant communities can also be categorized in terms of leaf size and leaf form [14,15]. It has been shown that studying the biological spectrum is useful in comparing geographically separated plant communities, and is regarded as an indicator of changing environments [16]. Large-scale patterns of plant distribution are very well known, but regional- or local-scale study of plant assemblage is important for local action in biodiversity conservation [17]. Raunkiaer's classification, interlinked to climatic conditions and developed for the climate, is usually the temperate season, as the winter frost ends the plants' growing season [17–19]. Under this system, the life-forms were classified into five main groups, i.e., phanerophytes, chamaephytes, hemicryptophytes, cryptophytes, and therophytes [20]. This is supported by the observation that grassland vegetation in high-altitude regions is usually dominated by hemicryptophytes [21]. Raunkiaer's normal spectrum indicates a phanerophyte community, and the deviation determines the phytoclimatic nature of the vegetation composition of any particular given region [22]. Determining the difference between Raunkiaer's normal spectrum and the biological spectrum of life-forms allows us to discover the dominant lifeform that characterizes the phytoclimate of the study area in question [23]. Therefore, the life form study is an important factor in ecological studies and vegetation description, ranking next to floristic composition and biodiversity surveys [24,25].

High mountain areas occupy 3% of the world's surface, wherein there are about 10,000 plant species, which represents approximately 4% of the total species diversity of the planet [26]. However, as one ascends a mountain, a reduction in the number species is observed, due to the harsh environmental conditions [27]. On the other hand, the mountainous regions (including the valleys and the lowlands that surround the reliefs) show a great species richness, despite the species poverty of their peaks. This can be explained by considering that the maximum slope of an area can be understood as a proxy of its environmental heterogeneity [28]. In addition, mountains have great conservation value, harboring numerous endemic, rare, and/or threatened taxa and ecosystems [29]. However, this natural heritage is threatened by changes in landuse and by climate change [21]. The climatic changes are related to changes in the distribution of species [30]. Thus, their altitudinal changes are reliably reflected in changes in temperature [31], responding more quickly to climate warming than other regions [32,33]. For this reason, research in mountainous areas—including the botanization of species, carefully registering the collection altitudes—is of great interest [34]. It is on the southern slopes of the Himalayas that the greatest unevenness is recorded globally. In addition, this was the pioneer mountain range in the series of tectonic movements that wiped out the Paleo-Tethys Ocean. This movement is still ongoing, and will culminate in the closure of the Strait of Gibraltar. A comparison of the general patterns obtained in the Himalayas (Bani Valley) and other places in this group of "circum-Tethys" ranges would enrich future research. At the other extreme, around the Strait of Gibraltar, are located the Betic ranges (Spain) and the Rif and Atlas Mountains (Morocco), whose endemic flora were studied by Pérez-García et al. [35]. Compared to the flora of the Himalayas (Bani Valley), it is observed that the Betic and Rif Mountains' flora have a lower weight than the *Poaceae*, in exchange for a large increase in Asteraceae, Caryophyllaceae, Fabaceae, and Lamiaceae. In addition, they show a greater presence of hemicryptophytes and chamaephytes, in exchange for a lower proportion of therophytes and phanerophytes.

In India, there are four major biodiversity hotspots: the Himalayas, the Western Ghats, Indo-Burma, and Sundaland. Of the reported 18,532 species of angiosperms from the country (ENVIS, 2021), about 50% of species are recorded in the Himalayas [36]. A lot of floristic and ecological research works have been carried out in geographic regions of Jammu and Kashmir (J&K) at different times [37-39]; however, there are still lots of unexplored pockets in the Himalayas, which may be unexplored due to their extreme climate, unapproachable terrain, and the fear of cross-border terrorism issues [40–43]. Plant collection and the dissemination of data on the floristic composition and phytoclimatic variables can impart a lot of knowledge to mankind, and fill the gap of unexplored regions. The Kathua district of J&K is recognized as "the Gateway to the Union Territory (UT)" and is bestowed with varied topography and mountainous climatic conditions [44]. It covers a total area of 2651 km², whose altitude varies from 350 to 6000 m above mean sea level (AMSL). The region is surrounded by the Jammu district to the northwest, the Doda and Udhampur districts to the north, the state of Himachal Pradesh to the east, and the state of Punjab to the south. The terrain is very diverse, consisting of rich agricultural areas along the Punjab border, plains sweeping eastward to the foothills of the Himalayas, and the mountainous alpine region in the northeast [44]. The Indian Census of 2011 recorded the total population as 191,988 (available at https://censusindia.gov.in, accessed on 10 February 2021). The climatic conditions vary depending on the geographical location and altitude; plains areas experience a subtropical climate, and the mountainous region to the north experiences a temperate climate. Bani Valley is a mountainous part of this district that lies towards the extreme north of India, is a part of the Northwestern Himalayan Region, and is categorized as a region of the Shivalik range. The region is under-explored from a floristic point of view, and there is no literature available to date on its plant diversity or phytoclimatic conditions. Therefore, our aim was to undertake a detailed floristic investigation of the Bani Valley. The Bani Valley presents a unique climate, bestowed with natural beauty, vegetation, and topography for studying the biodiversity (especially for medicinal plants) of the Northwestern Himalayan Region. The present study of the vegetation composition of the Bani Valley could be used as an example in India for other similar vegetation types, and for phytoclimatic study in particular.

2. Materials and Methods

2.1. Study Area

Bani Valley (Figure 1) is situated in the interior region of the Kathua district (J&K). It lies between latitude 32°52′33.15″ N and longitude 75°48′14.53″ E, and the elevation ranges from 1200 to 2001 m AMSL, covering a total area of 468 km². The region is part of Western Himalaya, and the valley is situated at the bank of the SewaRiver, representing one of the northernmost parts of the Kathua district. This area is 85 km from the Basohli tehsil, and approximately 152 km from the town of Kathua and about 236 km from the UT capital, Jammu. The only way to reach the Bani Valley is by road.

The climate of the study region ranges from subtropical to temperate climates. The high mountainous hills of the Bani Valley are covered with snow and ice for 2–3 months per year. The different seasons prevailing in Bani Valley can be divided into four distinct intervals: summer, spring, rainy, and winter. The summer temperature varies from 18–45 °C, and the winter temperature from 0–15 °C. The annual rainfall varies from 1200–1530 mm. About 85% of rainfall is received in the monsoon season, i.e., from July to September. The sudden cloud burst and heavy rainfall can cause landslides, and these sometimes block the route to the Bani Valley. The heavy rainfall and landslides combined with stream waters cause havoc for the people.

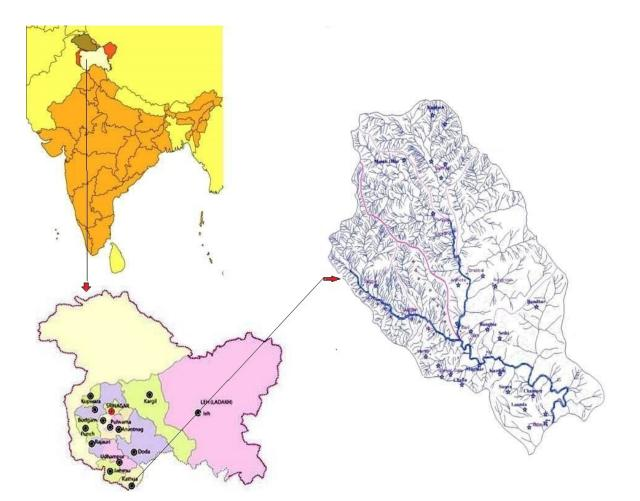


Figure 1. Location map of the Bani Valley (Jammu and Kashmir), Western Himalaya, India.

Using Champion and Seth's classification of forest types in India [45] as a reference, along with our own field observations, the forest types of Bani Valley can be divided into two categories, i.e., subtropical and temperate forests (Figure 2). The subtropical forests were sub-divided into two types—subtropical dry deciduous forests, and subtropical evergreen chir-pine forests. At lower altitudes, the trees were dominated by subtropical dry deciduous scrubs. The major dominant tree species of subtropical dry deciduous vegetation were *Mallotus philipensis* (Lam.) Müll.Arg., *Terminalia bellirica* (Gaertn.) Roxb., *Ficus hispida* L.f., *Trema orientale* (L.) Blume, *Melia azedarach* L., *Toona sinensis* (Juss.) M.Roem., *Butea monosperma* (Lam.) Kuntze, *Syringa emodi* Wall. ex Royle, and *Lyonia ovalifolia* (Wall.) Drude. The major shrub species of subtropical dry deciduous vegetation were *Debregeasia saeneb* (Forssk.) Hepper and J.R.I. Wood, *Colebrookea oppositifolia* Sm., *Ototropis multiflora* (DC.) H.Ohashi and K.Ohashi, *Strobilanthes wallichii* Nees, *Cissampelos pariera* Vell., and *Rubus idaeus* L. The dominant herbaceous species of subtropical dry deciduous vegetation were *Trifolium pratense* L., *Lespedeza juncea* (L.f.) Pers., *Pilea scripta* (Buch.-Ham. ex D.Don) Wedd., and *Urtica dioica* L. The above make up the vegetation in the foothills of the Himalayas.

The forests at elevations upto 1600 m are subtropical evergreen chirpine vegetation. *Pinus roxburghii* Sarg. is the most dominant tree species in chir-pine vegetation. The shrub species in evergreen chir-pine vegetation are *Rubus ellipticus* Sm., *Cotinus coggygria* Scop., and *Desmodium elegans* DC. The herb species found in evergreen chir-pine vegetation are *Oreoseris gossypina* (Royle) X.D.Xu and V.A.Funk, *Barleria cristata* L., *Rungia pectinata* (L.) Nees, *Persicaria capitata* (Buch.-Ham. ex D.Don) H.Gross, *Achyranthes aspera* L., and *Euphorbia hirta* L. The vegetation components above 1600 m are mostly temperate, and are dominated by *Cedrus deodara* (Roxb. ex D.Don) G.Don forests. Oak forests are also the dominant vegetation at these altitudes. The dominant tree species of these forests are

C. deodara, Rhododendron arboreum Sm., *Alnus nitida* (Spach) Endl., *Quercus oblongata* D.Don, *Acer caesium* Wall. ex Brandis, and *Celtis australis* L. The dominant shrubby vegetation of temperate climates is characterized by *Zanthoxylum armatum* DC., *Prinsepia utilis* Royle, *Rubus niveus* Thunb., *Isodon rugosus* (Wall. ex Benth.) Codd, and *Berberis lycium* Royle. The herb species of temperate vegetation are *Valeriana jatamansi* Jones ex Roxb., *Viola canescens* Wall., *Geranium wallichianum* D.Don ex Sweet, *Galium aparine* L., and some fern species, such as *Pteris vittata* L., *Pteris cretica* L., *Polystichum polyblepharum* (Roem. ex Kunze) C.Presl, and *Asplenium dalhousieae* Hook.

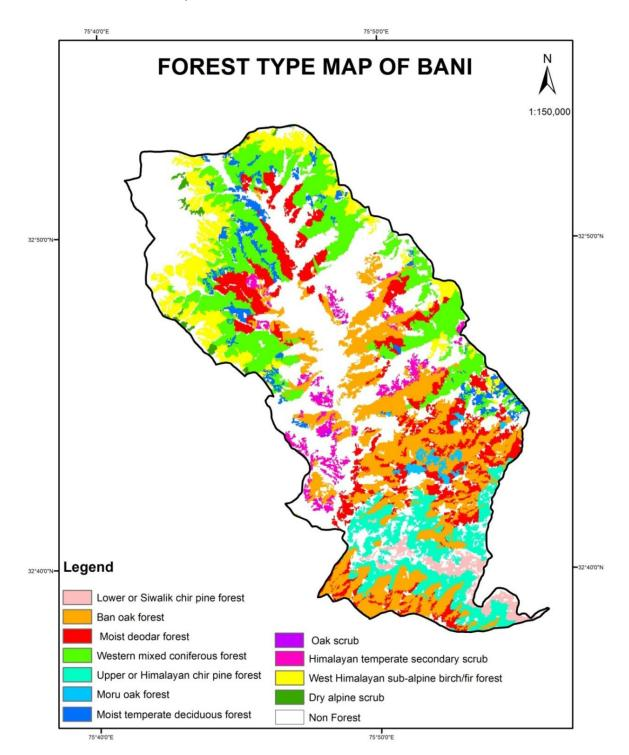


Figure 2. Forest types of the Bani Valley (Jammu and Kashmir), Western Himalaya, India.

A total of 33 villages and 8096 households fall in the jurisdiction of Bani Valley, representing 45,996 people, of whom 23,889 are male and 22,107 are female; the recorded population density is 250 km⁻² (https://www.censusindia.co.in, accessed on 10 February 2021). The literacy rate is 44.27% (male: 57.16%; female: 42.84%). Bani tehsil is home to some Nomadic groups, such as Gujjars and Bakarwals. These are semi-pastoral ethnic communities of J&K. They always move seasonally here and there as they have no permanent settlements. On the arrival of summer, these communities start their journey towards high altitude areas along with their livestock. With the onset of unfavorable conditions, they come down and settle in the plains areas of the Bani Valley.

2.2. Data Collection

2.2.1. Field Surveys

Thirteen field surveys and exploration tours were undertaken in the Bani Valley from March 2017 to July 2020 in different seasons, in order to study the botanical and ecological aspects of the vegetation composition. Floristic surveys were carried out in order to collect plant samples (angiosperms, gymnosperms, and lycophytes and ferns) from different altitudes of the study area. Lower plants (e.g., bryophytes, algae, fungi, lichens, and mosses) were excluded from this study. A total of 24 plots were laid out by first measuring randomly selected, 50 m-long straight transects, with the help of a measuring tape, at different locations in the study area. Two altitude gradients (1201–1600 m a.m.s.l. for subtropical forest and 1601-2000 m a.m.s.l. for temperate forest) were selected. Flagtype points were marked and placed at 10 m intervals along the transect line, and also at distances of 10 m on both sides of the line, measured at right angles from the transect angle, thus marking off five 10 m \times 10 m quadrats on each side. Small transect lines were selected because the area had fragmented forest patches due to the occurrence of high hills and valleys, steep slopes, and deep gorges in the study area. Within each quadrat, all stems (trees, shrubs, and herbs) were counted and recorded. A total of 240 quadrats (120 on each side of the 50-m line) for trees (10 m \times 10 m), shrubs (5 m \times 5 m), and herbs (1 m \times 1 m) were used for the study. The diameters of the trees were measured using a diameter tape at 1 m height or above the buttress roots, and the trees' heights were recorded using clinometers. For multi-stem herbs (Poaceae), we divided the total stem number of the herbs by the mean number of stems per plant falling inside a $1 \text{ m} \times 1 \text{ m}$ quadrat, and rounded up the value for the purpose of analysis. Our focus was to collect the maximum number of plant samples bearing flowers and fruits in different seasons. A number of the quantitative measures typically employed in biodiversity plot studies were calculated for the two types of studied forest plots—subtropical and temperate forests. These included stem density, frequency, basal area, relative density, relative dominance, relative frequency, and importance value index (IVI) [46–51]. Data on plot heterogeneity (diversity and evenness of species)—such as the Dominance, Shannon, and Evenness indices—were computed using PAST software Version 3.21 and presented. The specimens collected from the field tours were dried and processed as per the standard operating procedure of Jain and Rao's modern herbarium techniques [52]. GPS coordinates, along with the digital photographs of all plant species available in the study, were taken. Plant samples were collected in triplicate and herbarium-prepared as per standard protocols, and the specimens of the collected plants were pasted on herbarium sheets (42 cm \times 28 cm \pm 2 cm). Each plant was given an accession number. Finally, the plant specimens were deposited in the Janaki Ammal Herbarium (acronym RRLH) of the CSIR–Indian Institute of Integrative Medicine Jammu (India). The herbarium acronyms are in accordance with Thiers [53].

2.2.2. Presentation of Data

The vegetation composition of the study area is identified based on morphological characteristics. The species, along with their habitat and habit, life-span, phenological period, Raunkiaer's life-form system classification, leaf spectra, and the distribution of the flowering periods of the study area, were provided. Families were arranged according to

Angiosperm Phylogeny Group IV classifications [54]. Gymnosperms, and lycophytes and ferns, were placed after the flowering plants. The total number of orders, families, genera, and species under dicots and monocots identified from the study area was also prepared. IUCN Red List statuses were provided by consulting their website: www.iucnredlist.org.

2.2.3. Literature Sources

The identities of plants were confirmed from scientific studies published in journals, books, revisionary works, and monographs available in the libraries of CSIR–Indian Institute of Integrative Medicine (IIIM) and Jammu University. Plant species were botanically compared with the help of Flora of Udhampur [55], Flora of Jammu and Plants of Neighbourhood [56], Flora of Trikuta Hills [57], Handbook of Medicinal Herbs [58], and Illustration of Jammu Plants [59]. Angiosperm Phylogeny Group IV was used to classify the plant species, and the species list of the plants was checked using POWO (available at http://www.powo.org), the International Plant Names Index (available at http://www.ipni.org), and Tropicos (available at https://www.tropicos.org).

For each plant species, we attributed a life-form following Raunkiaer's classification, and a leaf size, as categorical variables: (1) leptophyllous (<25 mm²); (2) nanophyllous (25–225 mm²); (3) microphyllous (225–2025 mm²); (4) mesophyllous (2025–4500 mm²); and (5) megaphyllous (4500–1225 mm²). A biological spectrum was prepared for the study area, which was subsequently compared with Raunkiaer's normal spectrum in order to determine the phytoclimate and vegetation composition of the study area.

For studying the phenological periods of different species, we categorized different months of the year as different seasons: summer (April–June); spring (January–March); rainy (July–September); and winter (October–December). Flowering periods were recorded from our field observations, and plant sample collection was performed over four continuous years of data collection from the study area.

3. Results and Discussion

3.1. Diversity of Taxa and Families

In the present study, a total of 547 sampled vouchers were collected, representing 196 species of 166 genera distributed in 68 families under 27 orders (Table 1). Sixty-eight percent of the species were dicotyledons, followed by monocotyledons (23.97%), lycophytes and ferns (5.10%), and gymnosperms (2.55%). The dominant orders of the angiosperms were *Poales* with 38 taxa (19.38%), *Rosales* (25, 12.75%), *Fabales* (16, 8.16%), *Sapindales* (15, 7.65%), *Lamiales* (13, 6.63%), *Asterales* (9, 4.59%), *Caryophyllales* (8, 4.04%), *Malpighiales* (7, 3.57%), *Ranunculales* (6, 3.06%), and *Cucurbitales* (5, 2.55%) (Table 1). All of the angiosperm species are arranged according to the APG IV system of classification [54], followed by gymnosperms, and lycophytes and ferns.

Group	Orders	Families	Genera		Tax	a	
				Herbs	Shrubs	Trees	Total
Dicots	20	52	117	48	34	52	134
Monocots	5	10	37	46	1	0	47
Lycophytes and ferns	1	4	8	10	0	0	10
Gymnosperms	1	2	4	0	0	5	5
Total	27	68	166	104	35	57	196

Table 1. Total diversity of plant taxa in the Bani Valley (Jammu and Kashmir), Western Himalaya, India.

The top 10 dominant families reported in the study area in terms of species richness were *Poaceae* (29, 14.79%), followed by *Fabaceae* (17, 8.67%), *Rosaceae*, *Cyperaceae*, and *Asteraceae* (9, 4.59% each). A total of 11 families comprising 2 species (1.02%), 4 families comprising 3 species (1.53%), and 4 families comprising 4 species (2.04%) were also reported. Another 37 monotypic families comprising single species were also identified in the study area. In terms of the highest number of genera, the 10 most dominant plant families were

Poaceae (23, 13.93%), *Fabaceae* (17, 10.30%), *Asteraceae* (9, 5.45%), *Acanthaceae* (6, 3.63%), *Cyperaceae*, *Lamiaceae*, *Rosaceae* and *Urticaceae* (5, 3.03% each), *Pteridaceae* (4, 2.42%), and *Polygonaceae* (2, 1.21%).

Floristic studies carried out by Dhar and Kachroo [60] in the Kashmir Himalayas have shown a somewhat similar pattern of diversity of plant taxa. According to their work, *Asteraceae, Lamiaceae, Poaceae, Rosaceae,* and *Polygonaceae* were dominant plant families, similar to our own research findings. Similarly, Sharma et al. [61] carried out similar studies in the Sangla Valley of the Northwestern Himalayan Region, and reported *Asteraceae, Rosaceae, Apiaceae,* and *Ranunculaceae* as the dominant families. Our findings were also supported by the dominance of *Poaceae* and *Asteraceae* reported in the flora of the Lahaul–Spiti and Bhaba Valleys of Western Himalaya and Himachal Pradesh [62,63]. Species richness was similar at the same altitude and climatic conditions. Zent and Zent [64] studied the floristic composition, structure, and diversity of forest plots in the Sierra Maigualida, Venezuelan Guayana, and reported 533 species, of which *Fabaceae* represents the most dominant family. There are other, similar studies that support our findings, including the studies carried out by Agrawal [65], Shaheen et al. [66], and Haq et al. [67].

The genus *Cyperus* L. comprises five species, and was the most dominant monocot, whereas the genera comprising three species were *Ficus* Tourn. ex L., *Persicaria* Mill., *Rubus* L., and *Setaria* P.Beauv. The 19 well-represented genera containing 2 species were *Asplenium* L., *Carex* L., *Chrysopogon* Trin., *Clematis* L., *Commelina* Plum. ex L., *Cymbopogon* Spreng., *Euphorbia* L., *Galium* L., *Isodon* (Schard. ex Benth.) Spach, *Pilea* Lindl., *Pinus* L., *Prunus* L., *Pteris* L., *Pyrus* L., *Rumex* L., *Saccharum* L., *Solanum* L., *Thalictrum* Tourn. ex L., and *Terminalia* L. The remaining 139 taxa, belonging to monotypic genera, were also recorded. In a similar environment, a study on floristic diversity and the distribution patterns of plant communities along altitudinal gradients was carried out by Sharma et al. [61] in the Sangla Valley of the Northwestern Himalayan Region, and reported *Artemisia* L., *Polygonum* Juss., *Saussurea* DC., *Berberis* L., *Thalictrum* Tourn. ex L., *Geranium* Tourn. ex L., *Juniperus* L., *Nepeta* L., *Potentilla* L., *Poa* L., *Rosa* L., and *Salix* L. as the dominant genera. There are other similar studies which support our findings, including the studies carried out by Chawla et al. [62], Chowdhery and Wadhwa [63], Agrawal [65], Shaheen et al. [66], Dhaliwal and Sharma [68], and Haq et al. [69].

3.2. Species Diversity in Different Growth Form

The present floristic and vegetative composition analysis of the study area shows a total of 134 dicots (68.37%), 47 monocots (24.23%), 10 lycophytes and ferns (5.15%), and 5 gymnosperms (2.57%). Among these, 104 of the identified taxa were herbs (53.06%), followed by shrubs (17.85%) and trees (29.08%). Amongst the total dicot taxa, herbs, shrubs, and tree habits were represented by 48, 34, and 52 taxa, respectively, whereas the total monocot group of plants, herbs and shrubs, comprised of 46 and 1 species, respectively. No tree species of monocots were recorded in the study area. The epiphytes recorded were not included while studying the quadrat data for analysis of different diversity indices.

The results of 240 quadrats indicated that the subtropical forests of the Bani Valley were characterized by 415 trees, 480 shrubs, and 96,000 herbs, representing 45, 23, and 42 species of trees, shrubs, and herbs, respectively. The temperate forest plots indicated 400 trees (19 species), 355 shrubs (20 species), and 162,800 herbs (59 species) (Table 2). The Dominance, Shannon, and Evenness indices analyzed for these two types of forests (subtropical and temperate forests) of the Bani Valley are also presented in Table 2.

Table 2. Qualitative analysis of p	plant diversity o	of the Bani Valley (J	ammu and Kashmi	r), Western Himal	aya, India.
	Number	Number of	Dominanco	Shannon	Evenness

Habit		Number of Taxa	Number of Individuals	Dominance Index	Shannon Index	Evenness Index
A. Subtropical	Trees	45	415	0.41	3.51	0.74
forests	Shrubs	23	480	0.08	2.75	0.68
(1201–1600 m)	Herbs	42	96,000	0.06	3.01	0.76
B. Temperate	Trees	19	400	0.11	2.53	0.66
forests	Shrubs	20	355	0.12	2.31	0.76
(1601–2000 m)	Herbs	59	162,800	0.03	3.77	0.77

At low altitudes in the subtropical forests of the study area in the Bani Valley, angiosperm taxa were dominant. The gymnosperms were mostly confined to high-altitude regions of the study area. Monocots, especially *Poaceae*, were mostly confined to the higher elevations. Trees and shrubs were mostly confined to lower elevations. The earlier research carried out on the species diversity in Western Himalaya shows a somewhat similar pattern. Comparing these research findings with earlier works, such as that of Mir et al. [70] in the Kashmir Himalayas, shows similarity in findings mostly regarding the dominant coniferous forests. Similarly, Dogra et al. [71] studied plant diversity in the western Himalayas of Himachal Pradesh in similar climatic conditions and elevations, and our research shows similarities in terms of family composition and dominant species. Gaston et al. [72] also carried out similar studies in the western Himalayas, which showed a similar type of species diversity in similar types of vegetation. Other researchers, such as Gairola et al. [73], have performed floristic analysis in the western Himalayas of the Garhwal division of Uttarakhand, and the species richness and different growth forms were similar to the present findings.

3.3. Life Span

In the study area, 50 taxa of annual plants, representing 25.51%, were therophytes. Some of the common annual plants growing in the study area were *Juncus bufonius* L., *Poa annua* L., *Solanum virginianum* L., *Cyperus rotundus* L., *Euphorbia thymifolia* L., etc. A total of 146 were perennial plants, comprising 74.49% of the total flora of the study area, which could survive in the most unusual and unfavorable conditions. These perennial plants were mostly trees and shrubs, which were more dominant at low altitudes in warm, moist, subtropical forests. Some of the common perennial plants growing in the study area were *Commelina benghalensis* L., *Rubus paniculatus* Sm., *Clematis graveolens* Lindl., *Carex brunnea* Thunb., *A. nitida, C. deodara*, etc. At higher altitudes most of the plant life forms were therophytes, hemicryptophytes, and chamaephytes, and this could be the result of climatic factors and dry conditions favoring the growth of such species. Similar conditions are not inclusive for other groups, such as megaphanerophytes and nanophanerophytes.

The data on life-span findings from the Bani Valley were observed to be similar to those of Subramani et al. [74], who have carried out life-span studies in the Northwestern Himalayan Region. Another botanist, Saha [75] came across similar dominant life-forms in the Darjeeling regions of the northeastern Himalayas. In J&K, Rawat and Adhikari [76] studied the Changthang plateau of the Ladakh region based on altitudinal gradients, and recorded similar observations. Other studies, such as those of Namgyal et al. [77], Klimes [78], and Pharswan et al. [79], also attained similar research findings in Western Himalaya. Nautiyal et al. [80] conducted similar studies at similar altitudes and climatic conditions in the Tungnath area of the Kumaon Himalayas.

3.4. Life Form and Biological Spectrum

The biological spectrum of the Bani Valley shows that phanerophytes, with 96 taxa (48.97%), were the dominant group, followed by therophytes (50, 25.51%), hemicryptophytes (30, 15.31%), chamaephytes (16, 8.16%), and geophytes (4, 2.04%) (Figure 3). Among phanerophytes, megaphanerophytes (61, 31.12%) were more dominant than nano-

phanerophytes (35, 17.86%). This research reveals that phanerophytes, chamaephytes, and therophytes constituted higher percentages of 48.97, 8.16, and 25.51%, respectively, than in Raunkiear's normal spectra, exhibiting a "phanero-phamae- therophytic phytoclimate" (Figure 4). Furthermore, the plant life forms, i.e., hemicryptophytes (15.31%) and geophytes (2.04%), were comparatively smaller in percentage than in Raunkiaer's normal spectra (Table 3). The dominant three groups (phanerophytes, therophytes, and hemicryptophytes) constituted 89.79% of the total plant's life.

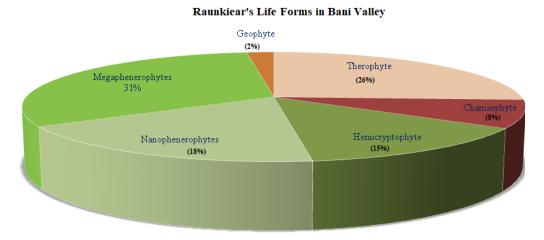


Figure 3. Biological spectra of the taxa recorded in the Bani Valley (Jammu and Kashmir), Western Himalaya, India, based on Raunkiaer's system of classification.

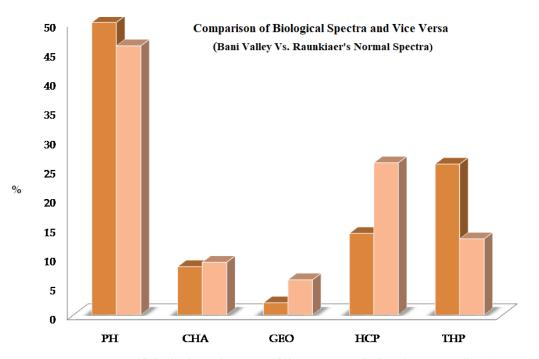


Figure 4. Comparison of the biological spectra of the taxa recorded in the Bani Valley (Jammu and Kashmir), Western Himalaya, India, with Raunkiaer's Normal Spectra (PH: Phanerophytes; CHA: Chamaephytes; GEO: Geophytes; HCP: Hemicryptophytes; THP: Therophytes).

Raunkiaer 's Life Forms	Total No. of Species	Biological Spectra (%) of the Bani Valley	Raunkiaer'sNormal Spectra (%)	Deviation = (Raunkiaer's Normal Spectra-Biological Spectra)
PH	96	48.98	46.00	2.98
CHA	16	8.16	9.00	-0.84
GEO	4	2.04	6.00	-3.96
HCP	30	15.31	26.00	-10.69
THP	50	25.51	13.00	12.51
Total	196	100.00	100.00	0.00

Table 3. Biological spectra (% of all life forms) of the study area and its comparison with Raunkiaer's normal spectra.

(Note:PH: Phanerophytes; CHA: Chamaephytes; GEO: Geophytes; HCP: Hemicryptophytes; THP: Therophytes).

Therophytes growing in the Bani Valley showed the maximum divergence from Raunkiaer's normal spectra. The dominance of phanerophytes indicates that the study area was under mild biotic pressure. Many plant species were decreasing in the area at an alarming rate [81,82]. Therefore, we feel that it is the responsibility of the local people and forest departments to protect the plant species and unique vegetation composition of the Bani Valley.

Studies reveal that megaphanerophytes and nanophanerophytes were dominant in warmer, moist subtropical forests, whereas therophytes and hemicryptophytes are mostly present in the high-altitude regions of the Bani Valley. Similar studies were also carried out in Western Himalaya earlier by many botanists. Saxena et al. [83] performed studies on life forms at high altitudes in the Kumaon Himalayas. The results of our study were similar to their research findings. Other botanists, such as Singh and Bedi [84], and Das et al. [85], have also carried out similar research in different pockets of Western Himalaya, and when comparing the present research with earlier research findings, we find similar results.

3.5. Leaf Size Spectrum

The overall leaf size spectra of the Bani Valley were: 10 leptophyllous (5.10%), 63 nanophyllous (32.14%), 41 microphyllous (20.92%), 68 mesophyllous (34.69%), and 14 megaphyllous (7.14%). Among the leaf size spectra, mesophyllous was found to be highest among plant species, followed by nanophyllous, microphyllous, megaphyllous, and leptophyllous. The results analysis of the leaf spectra of the Bani Valley concerning the Raunkiaer's life forms system is shown in Table 4. We observed that the taxa with large leaves occur in warmer, moist climatic conditions, while the plants with smaller leaves are characteristic of cold and dry climatic conditions. Wright et al. [86] studied leaf data for 7670 plant species, along with climate data from 682 sites across the world, and concluded that large-leaved species predominate in wet, hot, and sunny environments, whereas small-leaved plant species were found in high-altitude areas [63]. In the present study, the plant species with microphyllous and nanophyllous leaves were confined to higher altitude regions, and this finding is consistent with the work carried out by Haq et al. [67]. The plant species with mesophyllous and megaphyllous leaves represent the characteristic vegetation in the low-altitude regions. A study carried out in the Keran Valley of the Kashmir Himalayas generated similar results [67]. The herbaceous flora were dominant at the upper reaches in both studies. This is because of similar altitudes and climatic conditions. Similarly, studies carried out by Shaheen et al. [87] in the Western Himalayan alpine regions of Kashmir show similar patterns of life forms.

Raunkiaer's Life Forms	Leptophyllous	Megaphyllous	Mesophyllous	Microphyllous	Nanophyllous	Total
CHA	0	0	6	3	7	16
GEO	0	1	2	0	1	4
HCP	1	0	10	7	12	30
PH	5	12	37	20	22	96
THP	4	1	13	11	21	50
Total	10	14	68	41	63	196

Table 4. Analysis by leaf size of life forms in the study area.

(Note: PH: Phanerophytes; CHA: Chamaephytes' GEO: Geophytes; HCP: Hemicryptophytes; THP: Therophytes).

3.6. Phenological Periods

The taxa showed flowering and fruiting in different seasons. The phenological periods of the plants of the Bani Valley were divided into four different groups of the year. From January to March, 17 taxa were recorded as being in the flowering stage (8.67%), followed by 106 taxa flowering in April–June (54.08%), 63 taxa from July to September (32.14%), and 10 (5.10%) from October to December (Figure 5). Most taxa from the study area were found to be in the flowering stage from April to June. The majority of the taxa bloomed from May to June. The Bani Valley falls under the temperate zone of the Northwestern Himalayan Region, and experiences vivid snowfall in most parts of the region. The perennating buds of the plants growing in such a climate remain dormant in order to overcome these adverse climatic conditions. This is the reason that leads to plants blooming in the spring and summer seasons. Even from July to September, many plant species were found to be in the flowering stage, and during this period the region experiences maximum rainfall. High rainfall allows the plants to grow and bloom. The findings of the present study correlate with similar studies undertaken by earlier researchers [88–93], which reached similar research findings.

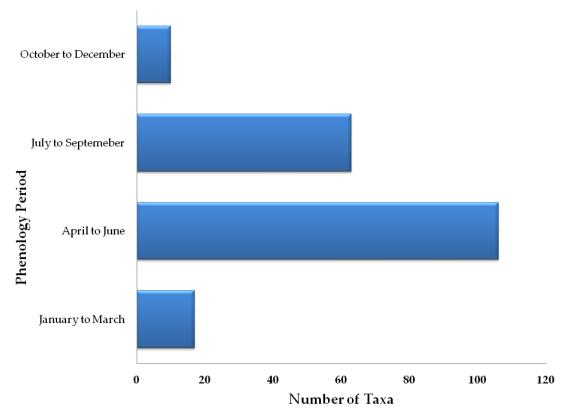


Figure 5. Analysis of the total number of taxa in different phenological periods of the year.

3.7. Invasive Species

Out of a total of 196 species inventorized from the Bani Valley, 30% (59 species) are alien/invasive species, while 70% are native to the Asian or Himalayan regions. These invasive species also show affinities of European, Eurasian, African, and American origin. Most of these alien species are cultivated or introduced as garden plants by the local people in the study area. The most common invasive plant species found to be growing in the region include species such as Ageratum conyzoides L., Argemone mexicana L., Arthraxon lancifolius (Trin.) Hochst., C. brunnea, Cynodon dactylon (L.) Pers., Euphorbia thymifolia L., Galinsoga parviflora Cav., J. bufonius, Malvastrum coromandelianum (L.) Garcke, Panicum virgatum L., Parthenium hysterophorus L., Prunus domestica L., R. idaeus, Setaria flavida (Retz.) Veldkamp, Setaria italica (L.) P.Beauv., and Solanum americanum Mill. (Table 5). These invasive plants also are reported as potential invaders in other parts of the Himalayas [69]. Alien plant species tend to have more phenotypic plasticity than native plants, and are usually superior to native plants in numerous fitness components; for this reason, they can colonize disturbed areas and natural habitats more resourcefully than native species [94–96]. Asteraceae, Poaceae, Brassicaceae, Fabaceae, and Lamiaceae are the families with the most invasive plant species found in India [97], and these families of invasive species are consistent with the findings of Wu et al. [98] for China, Lambdon et al. [99] for Europe, Khuroo et al. [100] for India, Randall [101] for Australia, and Diez et al. [102] for New Zealand. Out of all of the species recorded in the Bani Valley, 30.41% are alien, most of which thrive in anthropogenically disturbed habitats. These values are comparable with those reported by Kohli et al. [103] from the Himachal Pradesh region of the Indian Himalayas. Khuroo et al. [104] reported that 8.5% of Indian flora (1599 species belonging to 842 genera and 161 families) were alien plant species, most of which belonged to the Asteraceae (134 spp.), Papilionaceae (114 spp.) and Poaceae (106 spp.) families. Another study carried out by Haq et al. [69] reported Anthemis cotula L., Convolvulus arvensis L., Carduus onopordioides Fisch. ex M.Bieb., Datura stramonium L., Erigeron canadensis L., and Sisymbrium loeselii L. as the most invasive plant species growing in the Jammu and Kashmir Himalayas, and reported that climate change and biological invasions in the form of alien species are major drivers affecting biodiversity and ecosystem services.

3.8. Conservation Status and IUCN Categories

Among these 196 taxa of plants (Table 5), 113 had not been evaluated according to the IUCN Red List of Threatened Species [105]. There were 76 plant taxa mentioned under least concern (LC), 1 as endangered (EN), 2 as near-threatened (NT), 2 as vulnerable (VU), and 2 as data deficient (DD). Ailanthus altissima (Mill.) Swingle was the endangered species identified from the study area, whereas Ulmus wallichiana Planch. and Plantago lanceolata L. were the vulnerable species. Aegle marmelos (L.) Corrêa and Q. oblongata—categorized as NT—were also found to be growing in the Bani Valley. Taxus baccata L. and 75 other species are LC species recorded in the study area. Earlier works, such as that of Bijlwan et al. [106], studied the natural regeneration status of endangered plants i.e., T. baccata in the Northwestern Himalayan Region. Similarly, Lanker et al. [107] and Paul et al. [108] studied the genus Taxus L. in the northeast Himalayas, where this species was mentioned as a highly threatened plant due to anthropogenic factors and its use in medicine. The phytosociological analysis with ecological information reveals a study area that is floristically rich and, at the same time, under pressure from human activity. This research highlights the status and ecological distribution of the species in the study area, the ecological characteristics necessary for their survival, and the threats faced by some of the taxa designated by following the criteria devised by the IUCN. Various factors caused the depletion of the native flora from the study area. Anthropogenic activities were the major cause. Deforestation and overgrazing by livestock were other factors leading to the destruction of plant species.

Plant Groups (APG IV)	Voucher Number	Habit	Life Span	Phenology Period	Habitat	Raunkiaer's Life Forms	Sub-type of Raunkiaer's Life Forms	Leaf Spectrum	Leaf Shape	Conservation Status (IUCN)	Specific Distribution	Native (N)/ Exotic (E)
I. MONOCOTS Acorales Martinov Acoraceae Martinov Acorus calamus L. Alismatales R.Br. ex Bercht. & J. Presl Potamogetonaceae Bercht. & J.Presl	RRLH54665	Н	Р	May–June	Streamside	GEO		MES	Ensiform	LC	Native to Asia	N
Potamogeton nodosus Poir.	RRLH55286	Н	Р	Jul–Aug	Aquatic	CHA		NP	Lanceolate	LC	Native to North America	Е
Araceae Juss. Arisaema flavum (Forssk.) Schott Juncaceae Juss.	RRLH55268	Н	Р	July-Aug	Forest slopes	GEO		MES	Oblong to lanceolate	NA	Native to Asia	Ν
Juncus bufonius L.	RRLH55278	Н	А	May–Jun	Streamside	THP		MES	Elliptic	LC	Native to North America	Е
Smilacaceae Vent.				-					-		America	
Smilax vaginata Decne.	RRLH54673	S	Р	May–Aug	Forest thickets	PH	NPH	LEP	Ovate	NA	Native to Asia and Afghanistan	Ν
Asparagales Asparagaceae Juss.											0	
Asparagus adscendens Roxb.	RRLH55270	Н	Р	Nov-Dec	Forest thickets	PH	NPH	MIC	Spiny	NA	Native to India	Ν
Orchidaceae Juss. Rhynchostylis retusa (L.) Blume Commelinales Mirb. ex Bercht. & J. Presl	RRLH55205	Н	А	May–Jun	Epiphytic	THP		LEP	Lorate	NA	Native to Asia	Ν
Commelinaceae Mirb. Commelina benghalensis L. Commelina communis L. Poales Small Cyperaceae Juss.	RRLH54667 RRLH54941	H H	P A	Apr-May Apr-May	Wet places Moist places	CHA THP		MES MES	Ovate Lanceolate	LC NA	Native to Asia Native to Asia	N N
<i>Cyperus alulatus</i> J. Kern	RRLH54630	Н	А	Jun–Jul	Forest slopes	THP		NP	Elliptic	LC	Native to the Indian subcontinent	Ν
Carex brunnea Thunb.	RRLH55270	Н	Р	Jun–Jul	Mountain slopes	НСР		NP	Lanceolate	NA	Native to Africa	Е
Carex muricata L.	RRLH55271	Н	Р	May–Jun	Hill slopes	НСР		MIC	Lanceolate	NA	Native to North America	Е
Cyperus niveus Retz.	RRLH54667	Н	А	Sep-Oct	Stream margins	THP		MIC	Elliptic	NA	Native to Asia	Ν

Table 5. List of plant taxa in the Bani Valley of Kathua district, Jammu and Kashmir, Western Himalaya, India.

Plant Groups (APG IV)	Voucher Number	Habit	Life Span	Phenology Period	Habitat	Raunkiaer's Life Forms	Sub-type of Raunkiaer's Life Forms	Leaf Spectrum	Leaf Shape	Conservation Status (IUCN)	Specific Distribution	Native (N)/ Exotic (E)
<i>Cyperus paniceus</i> (Rottb.) Boeckeler	RRLH55274	Н	Р	Apr–May	Grasslands	НСР		NP	Oblong	LC	Native to Africa	Е
Cyperus rotundus L.	RRLH52669	Н	А	May–Jun	Grasslands	THP		MIC	Elliptic	LC	Native to Africa and Eurasia	Е
Eleocharis palustris (L.) Roem. & Schult.	RRLH55276	Н	Р	Jun–Jul	Stream margins	НСР		MIC	Linear	LC	Native to North America	Е
Eriophorum comosum (Wall.) Nees	RRLH54904	Н	Р	May–Jun	Rock crevices	THP		NP	Linear	LC	Native to Asia	Ν
Schoenoplectus lacustris (L.) Roem. & Schult. Poaceae Barnhart	RRLH55288	Н	Р	Jun–Jul	Swampy areas	НСР		NP	Linear	LC	Native to Europe	Е
Alopecurus arundinaceus Poir.	RRLH54668	Н	Р	Jul–Aug	Grasslands	CHA		NP	Linear	LC	Native to Eurasia	Е
Arthraxon lancifolius (Trin.) Hochst.	RRLH52617	Н	А	Sep-Oct	Rocky surfaces	THP		NP	Elliptic	LC	Native to Eurasia	Е
Arundinella pumila (Hochst.) Steud.	RRLH55269	Н	Р	Aug–Sep	Grasslands	НСР		MES	Linear to lanceolate	NA	Native to Asia	Ν
Brachiaria ramosa (L.) Stapf	RRLH52615	Н	А	May–Jun	Grasslands	THP		MIC	Lanceolate	LC	Native to tropical Africa	Е
Cenchrus ciliaris L.	RRLH54626	Н	А	May–Jun	Wastelands	НСР		MES	Linear	LC	Native to tropical Africa	Е
Chrysopogon fulvus (Spreng.) Choiv.	RRLH54960	Н	А	Jun–Jul	Moist places	THP		MES	Linear	NA	Native to Asia	Ν
Chrysopogon gryllus (L.) Trin.	RRLH55273	Н	Р	Aug–Sep	Moist places	НСР		NP	Linear	NA	Native to Eurasia	Е
<i>Cymbopogon distans</i> (Nees ex Steud.) W.Watson	RRLH54669	Н	Р	Jun–Jul	Open, grassy places	НСР		MES	Linear to filiform	NA	Native to India and China	Ν
<i>Cymbopogon jwarancusa</i> (Jones) Schult.	RRLH54670	Н	Р	Mar–May	Mountain slopes	HCP		MIC	Linear	NA	Native of Africa	Е
Cynodon dactylon (L.) Pers.	RRLH54671	Н	Р	Jan–Dec	Roadsides	HCP		NP	Linear	NA	Native to Africa	Е
Echinochloa stagnina (Retz.) P.Beauv.	RRLH55275	Н	Р	May–Jun	Moist places	НСР		NP	Linear	LC	Native to Africa	Е
Isachne himalaica Hook.f.	RRLH54971	Н	Р	May–Jun	Swampy places	НСР		NP	Linear	NA	Native to the Himalayas	Ν
Leersia hexandra Sw.	RRLH55279	Н	Р	May–June	Streamside	HCP		NP	Linear	LC	Native to America	Е
Melinis minutiflora P.Beauv.	RRLH54627	Н	Р	Jul–Aug	Field margins	HCP		MES	Linear	NA	Native to Africa	Е
Microstegium nudum (Trin.) A.Camus	RRLH55280	Н	А	Aug–Sep	Field margins	THP		NP	Linear	NA	Native to Africa	Е

Table 5. Cont.

Plant Groups (APG IV)	Voucher Number	Habit	Life Span	Phenology Period	Habitat	Raunkiaer's Life Forms	Sub-type of Raunkiaer's Life Forms	Leaf Spectrum	Leaf Shape	Conservation Status (IUCN)	Specific Distribution	Native (N)/ Exotic (E)
<i>Miscanthus nepalensis</i> (Trin.) Hack.	RRLH55281	Н	Р	Aug–Sep	Mountain slopes	НСР		MES	Linear	NA	Native to the Himalayas	Ν
<i>Oplismenus burmanii</i> (Retz.) P.Beauv	RRLH55282	Н	Р	Sep-Oct	Moist places	HCP		NP	Lanceolate	NA	Native to Africa	Е
Panicum virgatum L.	RRLH54628	Н	Р	Jul–Aug	Cultivated	THP		NP	Linear	LC	Native to North America	Е
Paspalum vaginatum Sw.	RRLH54986	Н	Р	Jun–Jul	Swampy areas	НСР		MIC	Linear	LC	Native to North America	Е
Pennisetum flaccidum Griseb.	RRLH55283	Н	Р	Jul–Aug	Grasslands	HCP		MIC	Linear	LC	Native to the Himalayas	Ν
Poa annua L.	RRLH55284	Н	А	Apr–May	Moist places	THP		MES	Linear	LC	Native to America	Е
<i>Polypogon fugax</i> Nees ex Steud.	RRLH55285	Н	А	Jun–Aug	Moist places	THP		NP	Linear	NA	Native to South America	Е
Saccharum filifolium Steud.	RRLH55287	Н	Р	Apr–May	Grasslands	НСР		MIC	Linear	NA	Native to the Himalayas	Ν
Saccharum spontaneum L.	RRLH54953	Н	Р	Jul–Aug	Mountain slopes	НСР		NP	Linear	LC	Native to the Indian subcontinent	Ν
<i>Setaria flavida</i> (Retz.) Veldkamp	RRLH55290	Н	Р	Jul–Aug	Roadsides	НСР		MES	Linear to lanceolate	NA	Native to Africa	Е
Setaria italica (L.) P.Beauv	RRLH55291	Н	А	May–Jul	Cultivated	THP		NP	Linear	NA	Native to Eurasia	Е
Setaria viridis (L.) P.Beauv	RRLH55292	Н	А	May–Jun	Roadsides	THP		LEP	Linear	NA	Native to Asia	Ν
<i>Thysanolaena latifolia</i> (Roxb. ex Hornem) Honda	RRLH54952	Н	Р	May-Dec	Hillsides	НСР		NP	Lanceolate	NA	Native to Asia	Ν
Tragus racemosus (L.) All.	RRLH55294	Н	Р	May–Jun	Roadsides	THP		NP	Linear	NA	Native to Eurasia and Africa	Е
II. EUDICOTS Ranunculales Juss. ex Bercht. & J.Presl Ranunculaceae Juss.												
Clematis grata Wall.	RRLH55388	S	Р	Jul–Aug	Forest margins	PH	NPH	NP	Ovate	NA	Native to the Himalayas Native to	Ν
Clematis graveolens Lindl.	RRLH55336	S	Р	Apr–May	Forest thickets	PH	NPH	NP	Ovate	NA	Afghanistan and India	Ν
Thalictrum foliolosum DC.	RRLH55367	S	Р	May–Jun	Montane forests	PH	NPH	MIC	Elliptic to ovate	NA	Native to the Indian subcontinent	Ν
Thalictrum virgatum Hook.f. & Thomson Berberidaceae Juss.	RRLH55245	S	Р	Jun–Jul	Forest margins	РН	NPH	MIC	Rhombic	NA	Native to the Himalayas	Ν

Table 5. Cont.

Plant Groups (APG IV)	Voucher Number	Habit	Life Span	Phenology Period	Habitat	Raunkiaer's Life Forms	Sub-type of Raunkiaer's Life Forms	Leaf Spectrum	Leaf Shape	Conservation Status (IUCN)	Specific Distribution	Native (N)/ Exotic (E)
<i>Berberis lycium</i> Royle	RRLH55359	S	Р	Apr-May	Forest margins	РН	NPH	NP	Oblanceolate	NA	Native to the Himalayas	Ν
Platanaceae T.Lestib. Platanus orientalis L.	RRLH55215	Т	Р	Mar–May	Cultivated	РН	MPH	NP	Ovate	DD	Native to Europe	E
Buxales Takht. ex Reveal Buxaceae Dumort. Sarcococca saligna (D.Don) Müll.Arg. Papaveraceae Juss.	RRLH55268	S	Р	May–Jun	Evergreen forests	РН	NPH	MES	Lanceolate	NA	Native to India and Pakistan	Ν
Argemone mexicana L.	RRLH54671	Н	А	Mar–Apr	Streamside	THP		MIC	Oblanceolate	NA	Native to North America	Е
Menispermaceae Juss.											America	
Cissampelos pareira L.	RRLH54662	S	Р	Mar–Apr	Forest margins	PH	NPH	NP	Ovate	NA	Native to Asia	Ν
<i>Tinospora cordifolia</i> (Willd.) Hook.f. & Thomson	RRLH54670	S	Р	May–Jun	Forest thickets	РН	NPH	MES	Cordate	NA	Native to Asia	Ν
Piperales Bercht. & J.Presl Piperaceae Giseke Peperomia tetraphylla (G.Forst.) Hook. & Arn. Laurales Juss. Lauraceae Juss.	RRLH55254	Н	Р	Feb–Mar	Epiphytes	GEO		NP	Elliptic	NA	Native to Asia	Ν
Neolitsea umbrosa (Nees) Gamble III. CORE EUDICOTS SUPERROSIDS Saxifragales Bercht. & J.	RRLH54992	Т	Р	Mar–May	Forest margins	РН	MPH	MES	Oblong	NA	Native to the Himalayas	Ν
Presl Crassulaceae J.StHil. Rosularia adenotricha (Wall. ex Edgew.) CA.Jansson Fabales Bromhead Fabaceae Lindl.	RRLH54904	Н	А	May–Jun	Rock crevices	THP		MIC	Obovate	NA	Native to the Himalayas	Ν
Acacia concinna (Willd.) DC.	RRLH54925	S	Р	April–Jun	Forest thickets	PH	NPH	MIC	Ovate	NA	Native to Asia	Ν
Albizia chinensis (Osbeck) Merr.	RRLH54675	Т	Р	Mar–May	Open areas	PH	MPH	MIC	Oblong	NA	Native to Southeast Asia	Ν

Table 5. Cont.

Plant Groups (APG IV)	Voucher Number	Habit	Life Span	Phenology Period	Habitat	Raunkiaer's Life Forms	Sub-type of Raunkiaer's Life Forms	Leaf Spectrum	Leaf Shape	Conservation Status (IUCN)	Specific Distribution	Native (N) Exotic (E)
Argyrolobium roseum (Cambess.) Jaub. & Spach	RRLH55372	Н	А	May–Jun	Forest margins	THP		MIC	Obovate	NA	Native to India and Pakistan	Ν
Bauhinia purpurea L.	RRLH55373	Т	Р	May–Jun	Cultivated	PH	MPH	MIC	Suborbicular	LC	Native to the Indian subcontinent	Ν
<i>Biancaea decapetela</i> (Roth.) O.Deg.	RRLH55374	S	Р	Apr–May	Roadsides	PH	NPH	MIC	Ovate	NA	Native to Asia	Ν
Butea monosperma (Lam.) Kuntze	RRLH54676	Т	Р	Mar–Apr	Forest margins	PH	MPH	NP	Obovate	LC	Native to Asia	Ν
Cassia fistula L.	RRLH55375	Т	Р	Aug–Sep	Roadsides	PH	MGP	MES	Ovate	LC	Native to the Indian subcontinent	Ν
<i>Chamaecrista mimosoides</i> (L.) Greene	RRLH55611	S	Р	Apr–May	Wastelands	PH	NPH	MEG	Linear	LC	Native to Africa	Е
Dalbergia sissoo Roxb. ex DC.	RRLH54931	Т	Р	Mar–Apr	Cultivated	PH	MPH	MEG	Ovate	LC	Native to India	Ν
<i>Delonix regia</i> (Bojer ex Hook.) Raf.	RRLH55375	Т	Р	Jun–Jul	Cultivated	PH	MPH	NP	Oblong	LC	Native to Madagascar	Е
Erythrina indica Lam.	RRLH55376	Т	Р	Apr–May	Field margins	PH	MPH	MES	Lanceolate	LC	Native to Africa and Asia	Ν
Grona triflora (L.) H.Ohashi & K.Ohashi	RRLH54905	S	Р	May–Jun	Forest thickets	PH	NPH	MIC	Obovate	NA	Native to America	Е
Lespedeza juncea (L.f.) Pers.	RRLH54636	Н	Р	Jul–Aug	Forest thickets	HCP		NP	Oblanceolate	LC	Native to Asia	Ν
Ototropis multiflora (DC.) H. Ohashi & K. Ohashi	RRLH55363	S	Р	Jul–Aug	Mountain slopes	PH	NPH	MIC	Elliptic	NA	Native to the Indian subcontinent	Ν
<i>Phyllodium elegans</i> (Lour.) Desv.	RRLH54987	S	Р	May–Jun	Forest thickets	PH	NPH	NP	Ovate	LC	Native to the Himalayas	Ν
Robinia pseudoacacia L.	RRLH54602	Т	Р	May–Jun	Cultivated	PH	MPH	MES	Oblong	LC	Native to North America	Е
Senegalia modesta (Wall.) P.J.H.Hurter Rosales Bercht. & J.Presl	RRLH54674	Т	Р	Mar–May	Cultivated	РН	MPH	MES	Ovate	NA	Native to the Indian subcontinent	Ν
Cannabaceae Martinov Cannabis sativa L.	RRLH54915	Н	А	May–Jun	Wastelands	THP		NP	Lanceolate	NA	Native to Asia Native to the	Ν
Celtis australis L.	RRLH55360	Т	Р	Mar–May	Field margins	РН	MPH	NP	Ovate	LC	Mediterranean region and West Asia	Е
Elaeagnaceae Juss.	DDI	-	Ŧ		Forest	n			~	* -		
Elaeagnus umbellata Thunb. Rosaceae Juss.	RRLH55354	Т	Р	Apr–May	thickets	PH	MPH	MIC	Obovate	LC	Native to Asia	Ν

Table 5. Cont.

Plant Groups (APG IV)	Voucher Number	Habit	Life Span	Phenology Period	Habitat	Raunkiaer's Life Forms	Sub-type of Raunkiaer's Life Forms	Leaf Spectrum	Leaf Shape	Conservation Status (IUCN)	Specific Distribution	Native (N)/ Exotic (E)
Prinsepia utilis Royle	RRLH55224	S	Р	Apr–May	Wastelands	РН	NPH	MIC	Ovate to lanceolate	NA	Native to the Western Himalayas	Ν
Prunus domestica L.	RRLH55390	Т	Р	May–Jun	Cultivated	PH	MPH	NP	Elliptic	DD	Native to North America	Е
Prunus persica (L.) Batsch.	RRLH55391	Т	Р	Apr–May	Cultivated	PH	MPH	MIC	Elliptic	LC	Native to Asia	Ν
<i>Pyrus pashia</i> BuchHam. ex D.Don	RRLH54901	Т	Р	Mar–May	Forest thickets	PH	MPH	MES	Ovate	LC	Native to the Himalayas	Ν
<i>Pyrus pyrifolia</i> (Burm.f.) Nakai	RRLH55392	Т	Р	May–Jun	Field margins	PH	MPH	MES	Ovate toelliptic	NA	Native to Southeast Asia	Ν
Rosa moschata Herrm.	RRLH55393	S	Р	Jun–Jul	Forest thickets	PH	NPH	MES	Oblong to lanceolate	NA	Native to Iran and Afghanistan	Е
Rubus ellipticus Sm.	RRLH54951	S	Р	Mar–Apr	Mountain slopes	PH	NPH	MES	Ovate	LC	Native to Asia	Ν
Rubus idaeus L.	RRLH55210	S	Р	May–Jun	Forest thickets	PH	NPH	NP	Ovate to lanceolate	NA	Native to Eurasia	Е
<i>Rubus paniculatus</i> Sm.	RRLH55292	S	Р	Jun–Jul	Forest thickets	PH	NPH	NP	Ovate to lanceolate	NA	Native to the Himalayas	Ν
Rhamnaceae Juss.					Forest							
Ziziphus mauritiana Lam. Ulmaceae Mirb.	RRLH55389	Т	Р	Aug–Sep	thickets	PH	MPH	MES	Ovate	LC	Native to India	Ν
Trema orientalis (L.) Blume	RRLH55370	Т	Р	Mar–Apr	Mountain slopes	PH	MPH	NP	Lanceolate to ovate	LC	Native to Asia and Africa	Ν
Ulmus wallichiana Planch.	RRLH55400	Т	Р	Apr–May	Field margins	PH	MPH	MES	Ovate	VU	Native to the Himalayas	Ν
<i>Moraceae</i> Gaudich. <i>Ficus auriculata</i> Lour.	RRLH55383	Т	Р	Aug–Sep	Forest margins	PH	MPH	MES	Ovate to cordate	LC	Native to Asia	Ν
Ficus hispida L.f.	RRLH55383	Т	Р	Jun–Jul	Forest margins	PH	MPH	MES	Ovate to oblong	LC	Native to Asia	Ν
Ficus palmata Forssk.	RRLH55224	Т	Р	May–Jun	Roadsides	PH	MPH	MES	Ovate	NA	Native to the Indian subcontinent	Ν
Morus alba L.	RRLH55385	Т	Р	Apr–May	Cultivated	PH	MPH	MES	Ovate	LC	Native to North America	Е
Urticaceae Juss. Debregeasia saeneb (Forssk.) Hepper & J.R.I.Wood	RRLH54948	S	Р	Mar–Apr	Shady places	РН		MES	Lanceolate	NA	Native to the Himalayas	N
Elatostema sessile J.R.Forst. & G.Forst.	RRLH54662	Н	Р	May–Jun	Forest margins	CHA		NP	Linear	NA	Native to the Indian subcontinent	Ν

Table 5. Cont.

Plant Groups (APG IV)	Voucher Number	Habit	Life Span	Phenology Period	Habitat	Raunkiaer's Life Forms	Sub-type of Raunkiaer's Life Forms	Leaf Spectrum	Leaf Shape	Conservation Status (IUCN)	Specific Distribution	Native (N)/ Exotic (E)
Fleurya interrupta (L.) Gaudich	RRLH54663	Н	А	Jul–Aug	Moist places	THP		MES	Ovate	NA	Native to Asia and Australia	Ν
Pilea scripta (Buch Ham. ex D.Don) Wedd.	RRLH54664	Н	Р	Jun–Jul	Shady places	PH		MIC	Elliptic	NA	Native to the Himalayas	Ν
Pilea umbrosa Wedd. ex Blume	RRLH55664	Н	Р	Jul-Aug	Shady places	CHA		MES	Ovate	NA	Native to the Himalayas	Ν
Urtica dioica L.	RRLH54991	Н	Р	Jun–Jul	Forest thickets	НСР		MES	Ovate	LC	Native to Eurasia	Е
Fagales Engl. <i>Fagaceae</i> Dumort.												
Castanea sativa Mill.	RRLH55272	Т	Р	Apr–May	Forest margins	PH	MPH	MES	Elliptic	LC	Native to Europe	Е
<i>Lithocarpus henryi</i> (Seemen) Rehder & E.H.Wilson	RRLH55377	Т	Р	Aug–Sep	Mixed forests	PH	MPH	MES	Oblong	LC	Native to the Himalayas	Ν
Quercus oblongata D.Don Betulaceae Gray	RRLH54684	Т	Р	May–Jun	Mixed forests	PH	MPH	MES	Oblong	NT	Native to Asia	Ν
Alnus nitida (Spach) Endl.	RRLH55302	Т	Р	Mar–Apr	Forest margins	PH	MPH	MIC	Elliptic	LC	Native to the Himalayas	Ν
Juglandaceae DC. ex Perleb					8						,	
Juglans regia L.	RRLH54857	Т	Р	Apr–May	Cultivated	PH	MPH	MES	Elliptic	LC	Native to Eurasia	Е
Cucurbitales Juss. ex Bercht. & J.Presl Cucurbitaceae Juss. Solena amplexicaulis (Lam.) Gandhi Combretaceae R.Br.	RRLH54604	S	Р	Apr-May	Forest thickets	РН	NPH	MIC	Ovate	NA	Native to Asia	N
Terminalia bellirica (Gaertn.) Roxb.	RRLH55361	Т	Р	Mar–Apr	Field margins	PH	MPH	MEG	Obovate	NA	Native to Asia	Ν
Terminalia chebula Retz.	RRLH54361	Т	Р	May–Jun	Forest margins	PH	MPH	MEG	Elliptic	LC	Native to Asia	Ν
Lythraceae J.StHil.					0							
Punica granatum L.	RRLH55379	S	Р	May–Jun	Cultivated	PH	NPH	MEG	Elliptic to oblanceo- late	LC	Native to Iran and India	Ν
Woodfordia fruticosa (L.) Kurz Malpighales Juss. ex Bercht. & J.Presl Hypericaceae Juss.	RRLH54914	Т	Р	Jan–Feb	Forest slopes	РН	MPH	NP	Lanceolate	LC	Native to Asia	Ν

Table 5. Cont.

Plant Groups (APG IV)	Voucher Number	Habit	Life Span	Phenology Period	Habitat	Raunkiaer's Life Forms	Sub-type of Raunkiaer's Life Forms	Leaf Spectrum	Leaf Shape	Conservation Status (IUCN)	Specific Distribution	Native (N)/ Exotic (E)
Hypericum perforatum L.	RRLH54665	Н	Р	Jun–Jul	Grassland slopes	PH		NP	Oblong	NA	Native to Eurasia	Е
Violaceae Batsch. Viola odorata L. Euphorbiaceae Juss.	RRLH55218	Н	Р	Apr–May	Forest Slopes	THP		NP	Ovate	NA	Native to Asia	Ν
Euphorbia hirsuta L.	RRLH54944	Н	А	Jun–Jul	Roadsides	HCP		MIC	Lanceolate to ovate	NA	Native to India	Ν
Euphorbia thymifolia L. Phyllanthus emblica L.	RRLH54920 RRLH52672	H T	A P	Jun–Jul Apr–May	Roadsides Open areas	THP PH	MPH	NP NP	Lanceolate Oblong	NA LC	Native to America Native to India	E N
<i>Triadica sebifera</i> (L.) Small	RRLH55371	Т	Р	May–Jun	Forest slopes	PH	MPH	NP	Rhomboid to ovate	LC	Native to China and Taiwan	Е
<i>Salicaceae</i> Mirb. <i>Flacourtia indica</i> (Burm.f.) Merr.	RRLH55395	S	Р	Jan–Feb	Mixed forests	РН	NPH	MEG	Oblong	LC	Native to Africa and Asia	Ν
Populus ciliata Wall. ex Royle	RRLH55396	Т	Р	May–Jun	Roadsides	PH	MPH	MES	Ovate	LC	Native to the Himalayas	Ν
Xylosma longifolia Clos	RRLH55397	Т	Р	Apr–May	Mountain forests	PH	MPH	MES	Elliptic	LC	Native to the Indian subcontinent	Ν
Sapindales Juss. Sapindaceae Juss. Aesculus indica (Wall. ex Cambess.) Hook.	RRLH55368	Т	Р	Apr–May	Field margins Forest	РН	MPH	MEG	Oblong	LC	Native to the Himalayas Native to the	N
Acer caesium Wall. ex Brandis	RRLH42643	Т	Р	May–Jun	margins	PH	MPH	MEG	Obovate	LC	Himalayas	Ν
Rutaceae Juss. Murraya koenigii (L.) Spreng.	RRLH52649	S	Р	Mar–Apr	Mixed forests	PH	NPH	MES	Ovate	NA	Native to India and Sri Lanka	Ν
Aegle marmelos (L.) Corrêa	RRLH52641	Т	Р	Jul–Aug	Mixed forests	PH	MPH	MES	Ovate	NT	Native to the Indian subcontinent	Ν
Zanthoxylum armatum DC. Anacardiaceae R.Br.	RRLH55226	Т	Р	Apr-May	Forest margins	РН	MPH	MIC	Lanceolate	LC	Native to the Himalayas	Ν
Cotinus coggygria Scop.	RRLH54912	Т	Р	Feb–mar	Forest thickets	PH	MPH	MIC	Elliptic	LC	Native to Eurasia	Е
Simaroubaceae DC. Ailanthus altissima (Mill.) Swingle Meliaceae Juss.	RRLH55398	Т	Р	Apr–May	Mixed forests	PH	MPH	MEG	Ovate	EN	Native to Asia	Ν
Melia azedarach L.	RRLH55382	Т	Р	Mar–Apr	Field margins	PH	MPH	MIC	Ovate	LC	Native to Asia	Ν

Table 5. Cont.

Plant Groups (APG IV)	Voucher Number	Habit	Life Span	Phenology Period	Habitat	Raunkiaer's Life Forms	Sub-type of Raunkiaer's Life Forms	Leaf Spectrum	Leaf Shape	Conservation Status (IUCN)	Specific Distribution	Native (N)/ Exotic (E)
Toona sinensis (Juss.) M.Roem.	RRLH55381	Т	Р	May–Jun	Forest margins	РН	MPH	MES	Lanceolate	LC	Native to the Indian subcontinent	Ν
<i>Malvaceae</i> Juss. <i>Abutilon indicum</i> (L.) Sweet.	RRLH54666	Н	Р	July-Oct	Wastelands	CHA		MIC	Ovate	NA	Native to Asia	Ν
Bombax ceiba L.	RRLH55364	Т	Р	Mar–Apr	Field margins	PH	MPH	MES	Oblong	LC	Native to Asia	Ν
<i>Grewia optiva</i> J.R.Drumm. ex Burret	RRLH55380	Т	Р	Jun–Jul	Field margins	РН	MPH	MES	Elliptic	NA	Native to the Indian subcontinent	Ν
Malvastrum coromandelianum (L.) Garcke.	RRLH54667	Н	Р	May–Jun	Wastelands	GEO		MEG	Ovate	NA	Native to North America	Е
<i>Thymelaeaceae</i> Juss. <i>Daphne papyracea</i> Wall. ex G.Don	RRLH55215	S	Р	Nov-Dec	Forest thickets	РН	NPH	MES	Ovate	NA	Native to Asia	Ν
Brassicales Bromhead Capparaceae Juss. Crateva adansonii DC. Caryophyllales Juss. ex Bercht. & J. Presl Amaranthaceae Juss.	RRLH54671	Т	Р	Jun–Jul	Roadsides	РН	MPH	NP	Elliptic	LC	Native to Asia	Ν
Achyranthes aspera L.	RRLH52653	Н	Р	Jun–Aug	Wastelands	CHA		NP	Obovate	NA	Native to South America	Е
Aerva sanguinolenta (L.) Blume	RRLH52658	Н	Р	April–Jun	Forest margin	CHA		NP	Ovate toelliptic	NA	Native to Asia	Ν
Dysphania ambrosioides (L.) Mosyakin & Clemants Polygonaceae Juss.	RRLH54988	Н	А	Mar–Apr	Field margins	THP		MIC	Oblong	NA	Native to South America	Е
Persicaria capitata (BuchHam ex D.Don) H.Gross	RRLH54910	Н	Р	May–Jun	Forest slopes	CHA		NP	Ovate	NA	Native to Asia	Ν
Persicaria maculosa Gray	RRLH54928	Н	А	Jun–Jul	Streamside	THP		MES	Lanceolate	LC	Native Asia	Ν
Rumex dentatus L.	RRLH54700	Н	А	May–Jun	Mountain slopes	THP		MES	Oblong	NA	Native to Asia	Ν
Rumex hastatus D.Don	RRLH54975	Н	Р	Apr–May	Rocky crevices	CHA		MIC	Hastate	NA	Native to the Himalayas	Ν
IV. ASTERIDS Santalales Santalaceae R.Br.											2	
Viscum album L.	RRLH55295	S	Р	Nov-Dec	Parasitic	PH	NPH	MIC	Obovate	NA	Native to Eurasia	Е
Ericales											Luruotu	

Table 5. Cont.

						Table 5. Com	•					
Plant Groups (APG IV)	Voucher Number	Habit	Life Span	Phenology Period	Habitat	Raunkiaer's Life Forms	Sub-type of Raunkiaer's Life Forms	Leaf Spectrum	Leaf Shape	Conservation Status (IUCN)	Specific Distribution	Native (N)/ Exotic (E)
Ericaceae Durande												
Lyonia ovalifolia (Wall.) Drude.	RRLH55355	Т	Р	May–Jun	Forest thickets	PH	MPH	MES	Ovate	LC	Native to the Himalayas	Ν
<i>Rhododendron arboreum</i> Sm. <i>Primulaceae</i> Batsch ex Borkh.	RRLH55204	Т	Р	May–Jun	Forest slopes	РН	MPH	MES	Oblong	LC	Native to Asia	Ν
Lysimachia arvensis (L.) U.Manns & Anderb. Gentianales Juss. ex Bercht. & J.Presl Rubiaceae Juss.	RRLH55387	Н	А	May–Jun	Wastelands	THP		MEG	Ovate	NA	Native to Asia	Ν
Galium asperuloides Edgew.	RRLH55213	Н	Р	Apr-May	Mountain slopes	CHA		MIC	Elliptic	NA	Native to the Indian subcontinent	Ν
Galium aparine L.	RRLH55394	Н	А	Mar–Apr	Forest thickets	THP		MIC	Linear	NA	Native to South America and Eurasia	Е
Rubia cordifolia L.	RRLH54625	Н	А	Aug–Sep	Forest margins	THP		NP	Lanceolate	NA	Native to India	Ν
Apocynaceae Juss. Holarrhena antidysenterica Wall. Boraginaceae Juss.	RRLH52631	Т	Р	Apr–Jul	Mixed forests	РН	MPH	MEG	Ovate	LC	Native to India	Ν
Cordia dichotoma G. Forst.	RRLH52610	Т	Р	Feb–Mar	Field margins	PH	MPH	MEG	Ovate	LC	Native to India	Ν
Solanales Juss. ex Bercht. & J.Presl Convolvulaceae Juss. Argyreia nervosa (Burm.f.) Bojer Solanaceae Juss.	RRLH55363	S	Р	Mar–Apr	Mixed forests	РН	NPH	MES	Cordate	NA	Native to the Indian subcontinent	Ν
Solanum americanum Mill.	RRLH54619	Н	А	Nov-Dec	Wastelands	THP		MES	Ovate	NA	Native to North America	Е
Solanum virginianum L.	RRLH54927	Н	А	Oct-Dec	Moist places	THP		MES	Ovate to oblong	NA	Native to the Indian subcontinent	Ν
Solanum xanthocarpum Schrad.	RRLH52367	Н	Р	Nov-Dec	Moist places	THP		MES	Ovate	LC	Native to the Indian subcontinent	Ν
Lamiales Bromhead <i>Oleaceae</i> Hoffmanns. & Link												
Syringa emodi Wall. ex Royle	RRLH55386	Т	Р	May–Jun	Mixed forests	PH	MPH	MES	Ovate	NA	Native to the Himalayas	Ν
Plantaginaceae Juss.											,	
Plantago lanceolata L.	RRLH55365	Н	Р	May–Jun	Wastelands	HCP		MES	Lanceolate	VU	Native to Eurasia to Asia	Ν

Table 5. Cont.

Plant Groups (APG IV)	Voucher Number	Habit	Life Span	Phenology Period	Habitat	Raunkiaer's Life Forms	Sub-type of Raunkiaer's Life Forms	Leaf Spectrum	Leaf Shape	Conservation Status (IUCN)	Specific Distribution	Native (N) Exotic (E)
Acanthaceae Juss. Barleria cristata L.	RRLH52605	Н	Р	May–Jun	Forest slopes	СНА		MES	Elliptic	NA	Native to Asia	N
Dicliptera bupleuroides Nees	RRLH52605	H	A	Jun–Jul	Roadsides	THP		NP	Ovate	NA	Native to Asia	N
Justicia adhatoda L.	RRLH52653	Н	Р	Jan–Feb	Roadsides	PH		MES	Ovate toelliptic	NA	Native to the Indian subcontinent	Ν
Lepidagathis cuspidata Nees	RRLH52619	Н	Р	Mar–May	Forest thickets	CHA		MES	Elliptic	NA	Native to India	Ν
Rungia pectinata (L.) Nees	RRLH54924	Н	Р	Nov-Dec	Wastelands	THP		MES	Oblong	NA	Native to Asia	Ν
Strobilanthes wallichii Nees	RRLH54997	S	Р	Jun–Jul	Open forests	PH	NPH	NP	Elliptic	NA	Native to the Himalayas	Ν
Lamiaceae Martinov											,	
Colebrookea oppositifolia Sm.	RRLH54908	S	Р	Jan–Mar	Forest thickets	PH	NPH	NP	Oblong	NA	Native to the Indian subcontinent	Ν
<i>Isodon japonicus</i> (Burm.f.) H.Hara	RRLH55224	S	Р	Jul–Aug	Forest thickets	PH	NPH	NP	Ovate	NA	Native to Asia	Ν
<i>Isodon rugosus</i> (Wall. ex Benth.) Codd	RRLH55225	S	Р	Jul-Aug	Forest thickets	PH	NPH	MEG	Ovate	NA	Native to Asia	Ν
Leucas ciliata Benth.	RRLH54903	Н	Р	Jul-Oct	Roadsides	THP		NP	Lanceolate	NA	Native to Asia	Ν
<i>Scutellaria discolor</i> Wall. ex Benth.	RRLH55289	Н	Р	Jun–Jul	Forest margins	CHA		MES	Elliptic to ovate	NA	Native to the Himalayas	Ν
Vitex negundo L.	RRLH55378	S	Р	Apr–May	Forest thickets	PH	NPH	NP	Lanceolate	LC	Native to Asia and Africa	Ν
Scrophulariaceae Juss.												
Buddleja paniculata Wall.	RRLH55369	S	Р	Mar–Apr	Forest thickets	PH	NPH	MES	Elliptic	NA	Native to Asia	Ν
Asterales Link Asteraceae Bercht. & J.Presl												
Ageratum conyzoides L.	RRLH55357	Н	А	Jan–Dec	Field margins	THP		NP	Ovate	NA	Native to South America Native to the	Е
<i>Bidens biternata</i> (Lour.) Merr. & Sherff	RRLH54650	Н	А	Sep-Oct	Roadsides	THP		NP	Ovate	NA	tropical and subtropical Old World	Е
Elephantopus scaber L.	RRLH55258	Н	А	Jul–Aug	Forest margins	THP		MES	Oblanceolate	NA	Native to the Indian subcontinent	Ν
Galinsoga parviflora Cav.	RRLH54630	Н	А	Jul–Aug	Field margins	THP		MIC	Elliptic	NA	Native to South America	Е
Gynura angulosa (Wall.) DC.	RRLH54609	Н	Р	Sep-Oct	Forest slopes	CHA		NP	Obovate	NA	Native to Asia	Ν

Table 5. Cont.

Plant Groups (APG IV)	Voucher Number	Habit	Life Span	Phenology Period	Habitat	Raunkiaer's Life Forms	Sub-type of Raunkiaer's Life Forms	Leaf Spectrum	Leaf Shape	Conservation Status (IUCN)	Specific Distribution	Native (N)/ Exotic (E)
<i>Jacobaea nudicaulis</i> (BuchHam. ex D.Don) B.Nord.	RRLH55277	Н	А	Mar–Apr	Grassy slopes	THP		NP	Oblong	NA	Native to Asia	Ν
<i>Oreoseris gossypina</i> (Royle) X.D.Xu & V.A.Funk	RRLH55385	Н	Р	May–Jun	Rocky slopes	СНА		MES	Oblanceolate	NA	Native to the foothills of the Himalayas	Ν
Parthenium hysterophorus L.	RRLH54947	Н	А	Apr–May	Wastelands	THP		NP	Ovate toelliptic	NA	Native to South America	E
Blainvillea acmella (L.) Philipson Apiales Nakai	RRLH52646	Н	А	Mar–May	Moist places	THP		MES	Elliptic	NA	Native to Brazil	Е
Araliaceae Juss. Hedera nepalensis K.Koch GYMNOSPERMS Pinales Gorozh. Pinaceae Spreng. ex F.Rudolphi	RRLH55356	S	Р	Oct-Nov	Mixed forests	РН	NPH	MIC	Lanceolate	NA	Native to Asia	Ν
<i>Cedrus deodara</i> (Roxb. ex D.Don) G.Don	RRLH55222	Т	Р	May–Jun	Coniferous forests	PH	MPH	MES	Linear	LC	Native to the Himalayas	Ν
<i>Juniperus recurva</i> BuchHam. ex D.Don	RRLH55225	Т	Р	Apr–May	Coniferous forests	PH	MPH	LEP	Linear	LC	Native to the Himalayas	Ν
Pinus roxburghii Sarg.	RRLH55223	Т	Р	Sep-Oct	Coniferous forests	PH	MPH	LEP	Linear	LC	Native to the Himalayas	Ν
Pinus wallichiana A.B.Jacks. Taxaceae Gray	RRLH55224	Т	Р	May–Jun	Coniferous forests	PH	MPH	LEP	Linear	LC	Native to the Himalayas	Ν
Taxus baccata L.	RRLH55293	Т	Р	Aug-Dec	Coniferous forests	PH	NPH	LEP	Linear	LC	Native to the Himalayas	Ν
LYCOPHYTES AND FERNS Polypodiales Dennstaedtiaceae Pic.Serm. Microlepia nepalensis (Spreng.) Fraser-Jenk., Kandel & Pariyar Pteridaceae E.D.M. Kirchn.	RRLH54681	Н	А	May–Jun	Forest slopes	THP		MIC	Ovate	NA	Native to Asia	N
Adiantum capillus-veneris L.	RRLH54676	Н	А	May–Jun	Shady places	THP		NP	Elliptic	LC	Native to the Indian subcontinent	Ν
Cheilanthes subvillosa Hook.	RRLH54679	Н	А	Mar–Apr	Moist places	THP		NP	Lanceolate	NA	Native to the Indian subcontinent	Ν

Table 5. Cont.

						Table 5. Cont.						
Plant Groups (APG IV)	Voucher Number	Habit	Life Span	Phenology Period	Habitat	Raunkiaer's Life Forms	Sub-type of Raunkiaer's Life Forms	Leaf Spectrum	Leaf Shape	Conservation Status (IUCN)	Specific Distribution	Native (N)/ Exotic (E)
Onychium japonicum (Thunb.) Kunze	RRLH54682	Н	А	May–Jun	Moist places	THP		MIC	Ovate	NA	Native to Asia	N
Polystichum polyblepharum (Roem. ex Kunze) C.Presl	RRLH54683	Н	Р	Mar–Apr	Shady places	НСР		LEP	Lanceolate	NA	Native to North and South America	Е
Pteris cretica L.	RRLH54684	Н	Р	Mar–Apr	Forest margins	НСР		MES	Obovate	NA	Native to Africa and Eurasia	Е
Pteris vittata L.	RRLH54685	Н	Р	Mar–Apr	Forest margins	НСР		MES	Elliptic	LC	Native to Asia	Ν
Aspleniaceae Newman												
Asplenium adiantum–nigrum L.	RRLH54677	Н	А	May–Jun	Rocky crevices	THP		LEP	Ovate	NA	Native to Eurasia	Е
Asplenium dalhousiae Hook.	RRLH54678	Н	А	May–Jun	Rocky surfaces	THP		NP	Ovate	NA	Native to India	Ν
Selaginellaceae Willk.												
Selaginella eurynota A.Br.	RRLH54686	Н	А	Mar–Apr	Shady places	THP		LEP	Elliptic to ovate	NA	Native to Asia	Ν

Table E Cout

(Abbreviations—Habit: H = herb; S = shrub; T = tree. Life span: A = annual; P = perennial. Raunkiaer's Life Forms: CHA = chamaephyte; GEO = geophyte; HCP = hemicryptophyte; HDP = hydrophyte; MPH = megaphaneropyte; NPH = nanophanerophyte; PH = phanerophyte; THP = therophyte. Leaf spectra: LEP = leptophyllous; MEG = megaphyllous; MES = mesophyllous; MIC = microphyllous; NP = nanophyllous. Conservation status: LC = least concern; EN = endangered; VU = vulnerable; DD = data deficient; NT = near-threatened; NA = not available on the IUCN Red List of Threatened Species'website/not assessed. Nativeness: E = exotic; N = native/indigenous).

4. Conclusions

Scientific findings have proven that floristic analysis is a good indicator of the ecological wealth of the ecosystem within the given setup of the prevailing microhabitat conditions of a particular geographical region. The inventory of the floristic composition of India and elsewhere in the world would help in bridging the geographical knowledge gaps in invasion biology research. The inventory can serve as a scientific baseline for investigating the patterns, pathways, extent, impacts, and effective management of plant invasions in India. Studying floristic composition and associated ecological parameters in the Himalayas is a necessity for biodiversity conservation, because it provides scientific data pertaining to he environment for wildlife, and simultaneously contributes to the sustainable management of unique regional natural resources. The Bani Valley in the Northwestern Himalayan Region is floristically abundant with natural resources, which is evident from the occurrence of 196 different species of plants. The surprising levels of diversity recorded in the subtropical and temperate forest plots, as well as the low levels of similarity between these forests, suggest that the Bani Valley may harbor forests richer in plant species than previously imagined. More extensive explorations and inventories throughout the Himalayan regions are needed in order to get a better idea of just how diverse these forests may be. Analysis of life forms gives a clear picture of the biological spectrum of the Bani Valley, which in times to come will serve as baseline information for ecologists and environmentalists. In the present study, phanerophytes, therophytes, and hemicryptophytes share importance in depicting the "phanero-thero-hemicrypto phytic" phytoclimate. This study can provide baseline data for use by policymakers and wildlife departments to develop conservation plans for the sustainable use of plant resources in the Himalayas, particularly for the subtropical and temperate species. It also suggests that biotic factors play an important role in shaping the vegetation of a landscape; therefore, anthropogenic stress can be minimized. Accordingly, we suggest that rich-diversity forests such as those found in the Bani Valley should be given higher priority in conservation planning than is presently the case. Finally, it is worthwhile to point out that the Bani Valley is rather close to several indigenous communities, which therefore means that these areas are inhabited, exploited, and intervened in by humans, although such impacts are very low. In times to come, conservation programs could be started in order to protect economically valuable flora by educating the native communities residing there.

Author Contributions: Conceptualization, B.S. (Bikarma Singh) and C.M.M.; data curation, S.S., O.S., M.N.B., B.S. (Bishander Singh) and C.M.M.; formal analysis, S.S. and B.S. (Bikarma Singh); investigation, S.S.; methodology, S.S. and B.S. (Bikarma Singh); supervision, B.S. (Bikarma Singh); validation, O.S., M.N.B., B.S. (Bishander Singh) and C.M.M.; visualization, B.S. (Bikarma Singh) and C.M.M.; writing—original draft, S.S.; writing—review and editing, S.S., B.S. (Bikarma Singh) and C.M.M. All authors have read and agreed to the published version of the manuscript.

Funding: This research received no external funding.

Institutional Review Board Statement: Not applicable.

Informed Consent Statement: Not applicable.

Data Availability Statement: First time generated during the study and presented in this article.

Acknowledgments: The authors are thankful to the Head of the Department of Botany at Veer Kunwar Singh University, Ara, Bihar, and to the Directors of CSIR–IIIM Jammu and CSIR–NBRI Lucknow for providing herbarium facilities and moral support. The authors acknowledge the local people for revealing their traditional knowledge, and the J&K Forest Department for support in survey and exploration. Authors are thankful to AcSIR, Ghaziabad for affiliation and registration in the PhD program.

Conflicts of Interest: The authors declare no conflict of interest.

References

- 1. Odum, E.P. Ecology and Our Endangered Life-Support Systems; Sinaur Associates, Inc.: Sunderland, MA, USA, 1993.
- 2. Tang, Z.Y.; Fang, J.Y. A Review on the Elevational Patterns of Plant Species Diversity. Biodivers. J. 2004, 12, 20–28.
- 3. Rahbek, C. The Role of Spatial Scale and the Perception of Large-scale Species-richness Patterns. *Ecol. Lett.* **2004**, *8*, 224–239. [CrossRef]
- 4. Xu, W.; Xiao, Y.; Zhang, J.; Yang, W.; Zhang, L.; Hull, V.; Wang, Z.; Zheng, H.; Liu, J.; Polasky, S.; et al. Strengthening Protected Areas for Biodiversity and Ecosystem Services in China. *Proc. Natl. Acad. Sci. USA* **2017**, *114*, 1601–1606. [CrossRef]
- Fuentes, J.C.P.; Cano-Ortiz, A.; Musarella, C.M.; Canas, R.Q.; Gomes, C.J.P.; Spampinato, G.; Del Río, S.; Cano, E. Bioclimatology, Structure, and Conservation Perspectives of *Quercus pyrenaica*, *Acer opalus* subsp. *granatensis, and Corylus avellana Deciduous Forests* on Mediterranean Bioclimate in the South-Central Part of the Iberian Peninsula. Sustainability 2019, 11, 6500. [CrossRef]
- 6. Fang, J.Y. Exploring Altitudinal Patterns of Plant Diversity of China's Mountains. *Biodivers. J.* 2004, 12, 1–4.
- Sen, U.K.; Bhakat, R.K. Floristic and Phytoclimatic Study of a Sacred Grove Vegetation of West Midnapore District, West Bengal, India. J. Trop. Life Sci. 2019, 9, 119–138. [CrossRef]
- Adhikari, D.; Tiwari, R.; Singh, P.P.; Upadhay, K.; Singh, B.; Haridasan, K.E.; Bhatt, B.B.; Chetri, A.; Barik, S.K. Ecological Niche Modeling as a Cumulative Environmental Impact Assessment Tool for Biodiversity Assessment and Conservation Planning a Case Study of Critically Endangered Plant *Lagerstroemia minuticarpa* in Indian Eastern Himalaya. *J. Environ. Manag.* 2019, 243, 299–307.
- 9. Muller, D.; Ellenberg, H. *Aims and Methods of Vegetation Ecology;* The Blackburn Press: Caldwell, NJ, USA, 1974.
- Singh, B.; Singh, B.; Borthakur, S.K.; Phukan, S.J. Contribution to Himalayan Hotspot: Assessment of Forest Types, Floristic Composition and Economic Wealth of Nokrek Biosphere Reserve in Northeast India. *Indian Forest.* 2018, 144, 734–741.
- 11. Warming, E.; Balfour, I.B.; Groom, P.; Vahl, M. Oecology of Plants: An Introduction to the Study of Plant-Communities; Smithsonian Institution: Washington, DC, USA, 1909.
- 12. Dansereau, P.; Guinochet, M.; Tomaselli, R. Two New European Commentaries on Phytosociology. *Ecology* **1957**, *38*, 364. [CrossRef]
- Singh, B.; Singh, S.; Singh, S.; Bhanwaria, R.; Chandra, S. Biological Spectrum and Floral Diversity of Western Himalaya—A Case Study of Nandini Wildlife Sanctuary in J&K State. In *Angiopserm Systematics: Recent Trends and Emerging Issues*; Agnihotri, P., Khuraijam, J.S., Eds.; Bishen Singh Mahendra Pal Singh Press: Dehradun, India, 2018; pp. 589–605.
- 14. Raunkiaer, C. The Life Forms of Plants and Statistical Plant Geography; Clarendon Press: Oxford, UK, 1934.
- 15. Da Costa, R.C.; de Araujo, F.S.; Lima-Verde, L.W. Flora and Life-Form Spectrum in an Area of Deciduous Thorn Woodland (Caatinga) in Northeastern, Brazil. *J. Arid. Environ.* **2007**, *68*, 237–247. [CrossRef]
- 16. Al-Yemeni, M.; Sher, S. Biological Spectrum with More Other Ecological Attributes of the Flora and Vegetation of the Asir Mountain of South West, Saudi Arabia. *Afr. J. Biotech.* **2010**, *9*, 5550–5559.
- 17. Batalha, M.A.; Martins, F.R. Floristic, Frequency, and Vegetation Life-Form Spectra of a Cerrado Site. *Braz. J. Biol.* 2004, 64, 201–209. [CrossRef]
- 18. Badshah, L.; Hussain, F.; Sher, Z. Floristic Inventory, Ecological Characteristics and Biological Spectrum of Plants of Parachinar, Kurram Agency, Pakistan. *Pak. J. Bot.* 2016, *48*, 1547–1558.
- 19. Box, E.O. *Macroclimate and Plant Forms: An Introduction to Predictive Modeling in Phytogeography;* Dr. W. Junk: The Hague, The Netherlands, 1981.
- 20. Gillison, A.N. Latitudinal Variation in Plant Functional Types. In *Geographical Changes in Vegetation and Functional Types*; Greller, A.M., Fujiwara, K., Pedrotti, F., Eds.; Springer: Cham, Switzerland, 2018; pp. 21–57.
- 21. Cain, S.A.; Castro, G.D.O. Manual of Vegetation Analysis; Harper and Brothers: New York, NY, USA, 1959.
- 22. Meher-Homji, V.M. Life Forms and Biological Spectra as Epharmonic Criteria of Aridity and Humidity in Tropics. *J. Indian Bot. Soc.* **1964**, *43*, 424–430.
- 23. Rana, T.S.; Datt, B.; Rao, R.R. Life Forms and Biological Spectrum of the Flora of Tons Valley, Garhwal Himalaya (Uttaranchal), India. *Taiwania* **2002**, 47, 164–169.
- 24. El-Ghani, M.M.; Amer, W.M. Soil–Vegetation Relationships in a Coastal Desert Plain of Southern Sinai, Egypt. J. Arid. Environ. 2003, 55, 607–628. [CrossRef]
- 25. Austin, M.P. The Potential Contribution of Vegetation Ecology to Biodiversity Research. Ecography 1999, 22, 465–484. [CrossRef]
- 26. Körner, C. Mountain Biodiversity, Its Causes and Function. Ambio 2004, 13, 11–17. [CrossRef]
- 27. Ricklefs, R.E.; Lovette, I.J. The Roles of Island Area per se and Habitat Diversity in the Species-Area Relationships of Four Lesser Antillean Faunal Groups. *J. Anim. Ecol.* **1999**, *68*, 1142–1160. [CrossRef]
- 28. Kalmar, A.; Currie, D.J. A Global Model of Island Biogeography. Glob. Ecol. Biogeogr. 2006, 15, 72-81. [CrossRef]
- 29. Musarella, C.M.; Brullo, S.; Del Galdo, G.G. Contribution to the Orophilous Cushion-Like Vegetation of Central-Southern and Insular Greece. *Plants* **2020**, *9*, 1678. [CrossRef] [PubMed]
- 30. Grabherr, G.; Gottfried, M.; Pauli, H. Climate Effects on Mountain Plants. Nat. Cell Biol. 1994, 369, 448. [CrossRef] [PubMed]
- 31. Grabherr, G.; Gottfried, M.; Pauli, H. Long-term Monitoring of Mountain Peaks in the Alps. In *Biomonitoring: General and Applied* Aspects on Regional and Global Scales; Burga, C.A., Kratochwil, A., Eds.; Kluwer: Amsterdam, The Netherlands, 2001; pp. 153–177.
- 32. Beniston, M. Climatic Change in Mountain Regions: A Review of Possible Impacts. Clim. Chang. 2003, 59, 5–31. [CrossRef]
- 33. Boom, B.M. A Forest Inventory in Amazonian Bolivia. *Biotropica* 1986, 18, 287. [CrossRef]

- Rosati, L.; Romano, V.A.; Bartolucci, F.; Bernardo, L.; Bouvet, D.; Cancellieri, L.; Caruso, G.; Conti, F.; Faraoni, F.; Banfi, E.; et al. Contribution to the Floristic Knowledge of the Maddalena Mountains (Basilicata and Campania, Southern Italy). *Ital. Bot.* 2017, *3*, 73–82. [CrossRef]
- Pérez-García, F.J.; Medina-Cazorla, J.M.; Martínez-Hernández, F.; Garrido-Becerra, J.A.; Mendoza-Fernández, A.J.; Salmerón Sánchez, E.; Mota, J.F. The Baetic Endemic Flora: Taxonomic Structure, Ecological and Rarity Patterns. Implications for a Conservation Policy. Ann. Bot. Fenn. 2012, 49, 43–54. [CrossRef]
- Resource Partner on Biodiversity. ENVIS Center on Biological Diversity. Available online: http://www.bsienvis.nic.in (accessed on 20 August 2020).
- Ashutosh, S.; Pandey, S.; Kaur, T.; Bajpai, R.K. Knowledge Based Remote Sensing and GIS Approach for Forest Type Mapping in Kathua District, Jammu and Kashmir. Trop. Ecol. 2010, 51, 21–29.
- Kumari, S.; Batish, D.R.; Singh, H.P.; Negi, K.; Kohli, R.K. An Ethnobotanical Survey of Medicinal Plants Used by Gujjar Community of Trikutta Hills in Jammu and Kashmir, India. J. Med. Plant Res. 2013, 7, 2111–2121.
- Thakur, S.; Dutt, H.C.; Singh, B.; Sharma, Y.P.; Tashi, N.; Charak, R.S.; Sharma, G.; Vidyarathi, O.P.; Iqbal, T.; Singh, B.; et al. Plant and Fungi Diversity of Devi Pindiyan Valley in Trikuta Hills of Northwestern Himalaya, India. *J. Threat. Taxa* 2019, 11, 14827–14844. [CrossRef]
- 40. Singh, B. *Swertia patnitopiansis*, a New Species of Gentianaceae from North-Western Himalaya, India. *Phytotaxa* **2021**, *498*, 273–280. [CrossRef]
- Singh, B.; Sultan, P.; Bedi, Y.S. Juniperus chinensis L. (Cupressaceae): A New Taxa Record for Himalaya and Extension of Geographic Distribution in South Asia. Natl. Acad. Sci. Lett. 2018, 41, 69–73. [CrossRef]
- 42. Singh, B.; Singh, S.; Singh, B. New Distribution Records of the Leopard Plants *Ligularia amplexicaulis* DC. and *Ligularia sibirica* (L.) Cass. (*Asteraceae*) in the Indian Himalaya. *J. Threat. Taxa* **2018**, *10*, 12854–12858. [CrossRef]
- 43. Malik, A.H.; Khuroo, A.A.; Dar, G.H.; Khan, Z.S. An Annotated Inventory of Arboreal Flora in Jammu and Kashmir State. *Bioprospecting* **2020**, *18*, 565–606. [CrossRef]
- Singh, B.; Singh, B.; Kishor, A.; Singh, S.; Bhat, M.N.; Surmal, O.; Musarella, C.M. Exploring Plant-Based Ethnomedicine and Quantitative Ethnopharmacology: Medicinal Plants Utilized by the Population of Jasrota Hill in Western Himalaya. *Sustainability* 2020, 12, 7526. [CrossRef]
- 45. Champion, H.G.; Seth, S.K. A Revised Survey of Forest Types of India; The Manager Publication of India: New Delhi, India, 1968.
- 46. Whittaker, R.H. Dominance and Diversity in Land Plant Communities: Numerical Relations of Species Express the Importance of Competition in Community Function and Evolution. *Science* **1965**, *147*, 250–260. [CrossRef] [PubMed]
- 47. Mori, S.A.; Boom, B.M.; De Carvalho, A.M.; Dos Santos, T.S. Southern Bahian Moist Forests. Bot. Rev. 1983, 49, 155–232. [CrossRef]
- 48. Greig-Smith, P. Quantitative Plant Ecology, 3rd ed.; University of California Press: Berkeley, CA, USA, 1983.
- 49. Magurran, A.E. Ecological Diversity and Its Measurement; Princeton University Press: Princeton, NJ, USA, 1988.
- 50. Gentry, A.H. Tree Species Richness of Upper Amazonian Forests. *Proc. Natl. Acad. Sci. USA* **1988**, *85*, 156–159. [CrossRef] [PubMed]
- 51. Milliken, W. Structure and Composition of One Hectare of Central Amazonian Terra Firme Forest. *Biotropica* **1998**, *30*, 530–537. [CrossRef]
- 52. Jain, S.K.; Rao, R.R. A Handbook of Field and Herbarium Methods; Today and Tomorrow's Printer Publisher: New Delhi, India, 1977.
- 53. Thiers, B. Index Herbariorum: A Global Directory of Public Herbaria and Associated Staff. New York Botanical Garden's Virtual Herbarium 2020. Available online: http://sweetgum.nybg.org/science/ih (accessed on 12 August 2020).
- 54. The Angiosperm Phylogeny Group. An Update of the Angiosperm Phylogeny Group Classification for the Orders and Families of Flowering Plants: APG IV. *Bot. J. Linn. Soc.* **2016**, *181*, 1–20. [CrossRef]
- 55. Swami, A.; Gupta, R.K. Flora of Udhampur; Bishen Singh Mahendra Pal Singh: Dehradun, India, 1998; pp. 306–312.
- 56. Sharma, B.M.; Kachroo, P. Flora of Jammu and Plants of Neighbourhood; Bishen Singh Mahendra Pal Singh: Dehradun, India, 1981.
- 57. Kapur, S.K.; Sarin, Y.K. Flora of Trikuta Hills; Bishen Singh Mahendra Pal Singh: Dehradun, India, 1990.
- 58. Duke, J.A. Handbook of Medicinal Herbs; CRC Press: London, UK, 2002.
- 59. Sharma, B.M. Illustration of Jammu Plants; Bishen Singh Mahendra Pal Singh: Dehradun, India, 2010.
- 60. Dar, G.H.; Khuroo, A.A. Floristic Diversity in the Kashmir Himalaya: Progress, Problem and Prospects. *Sains Malaysiana* **2013**, *42*, 1377–1386.
- 61. Sharma, P.; Rana, J.C.; Devi, U.; Randhawa, S.S.; Kumar, R. Floristic Diversity and Distribution Pattern of Plant Communities along Altitudinal Gradient in Sangla Valley, Northwest Himalaya. *Sci. World J.* **2014**, 1–11. [CrossRef]
- 62. Chawla, A.; Rajkumar, S.; Singh, K.N.; Lal, B.; Singh, R.D.; Thukral, A.K. Plant Species Diversity along an Altitudinal Gradient of Bhabha Valley in Western Himalaya. *J. Mt. Sci.* 2008, *5*, 157–177. [CrossRef]
- 63. Chowdhery, H.J.; Wadhwa, B.M. Flora of Himachal Pradesh; Botanical Survey of India: Calcutta, India, 1984; pp. 1–3.
- 64. Zent, E.L.; Zent, S. Floristic Composition, Structure, and Diversity of Four Forest Plots in the Sierra Maigualida, Venezuelan Guayana. *Biodivers. Conserv.* 2004, *13*, 2453–2483. [CrossRef]
- 65. Agrawal, A.K. Floristic Composition and Phenology of Temperate Grasslands of Western Himalaya as Affected by Scraping, Fire and Heavy Grazing. *Vegetatio* **1990**, *88*, 177–187. [CrossRef]
- Shaheen, H.; Ullah, Z.; Khan, S.M.; Harper, D.M. Species Composition and Community Structure of Western Himalayan Moist Temperate Forests in Kashmir. *Forest. Ecol. Manag.* 2012, 278, 138–145. [CrossRef]

- 67. Haq, S.M.; Malik, A.H.; Khuroo, A.A.; Rashid, I. Floristic Composition and Biological Spectrum of Keran—A Remote Valley of Northwestern Himalaya. *Acta Ecol. Sin.* **2019**, *39*, 372–379. [CrossRef]
- 68. Dhaliwal, D.S.; Sharma, M. Flora of Kullu District (Himachal Pradesh); Bishen Singh Mahendra Pal Singh Publisher: Dehradun, India, 1999.
- 69. Haq, S.M.; Hamid, M.; Lone, F.A.; Singh, B. Himalayan Hotspot with Alien Weeds: A Case Study of Biological Spectrum, Phenology, and Diversity of Weedy Plants of High Altitude Mountains in District Kupwara of J&K Himalaya, India. *Proc. Natl. Acad. Sci. India Sect. B Boil. Sci.* 2021, 91, 139–152. [CrossRef]
- Mir, N.A.; Masood, T.H.; Sofi, P.A.; Husain, M.; Rather, T.A. Life form Spectrum of Vegetation in *Betula* Dominant Tree Stands along the Available Altitudinal Gradient in North-western Himalayas of Kashmir. *Res. Rev. J. Pharmacogn. Phytochem.* 2017, 6, 267–272.
- 71. Dogra, K.S.; Sood, S.K.; Sharma, R. Distribution, Biology and Ecology of *Parthenium hysterophorus* L. (Congress Grass) an Invasive Species in the North-western Indian Himalaya (Himachal Pradesh). *Acad. J.* **2011**, *5*, 682–687.
- 72. Gaston, A.; Garson, P.; Hunter, M. The Status and Conservation of Forest Wildlife in Himachal Pradesh, Western Himalayas. *Biol. Conserv.* **1983**, 27, 291–314. [CrossRef]
- 73. Gairola, S.; Sharma, C.M.; Suyal, S.; Ghildiyal, S.K. Composition and Diversity of Five Major Forest Types in Moist Temperate Climate of the Western Himalayas. *For. Stud. China* **2011**, *13*, 139–153. [CrossRef]
- Subramani, S.P.; Jishtu, V.; Verma, R.K.; Kapoor, K.S. Floristic Composition, Life-Forms and Biological Spectrum of Renuka Wildlife Sanctuary. *Indian Forest.* 2007, 133, 79–92.
- 75. Saha, S. Determination of Life Form Patterns in the Singalila Range of Darjeeling. Environ. Ecol. 2008, 26, 588–590.
- 76. Rawat, G.S.; Adhikari, B.S. Floristics and Distribution of Plant Communities across Moisture and Topographic Gradients in Tso Kar Basin, Changthang Plateau, Eastern Ladakh. *Arctic Antarct. Alp. Res.* **2005**, *37*, 539–544. [CrossRef]
- 77. Namgail Gopal, T.; Rawat, G.S.; Mishra, C.; Van Wieren, S.E.; Prins, H.H.T. Biomass and Diversity of Dry Alpine Plant Communities Along Altitudinal Gradients in the Himalayas. *J. Plant Res.* **2011**, *125*, 93–101. [CrossRef]
- Klimes, L. Life-Forms and Clonality of Vascular Plants Along an Altitudinal Gradient in Eastern Ladakh (NW Himalayas). Basic Appl. Ecol. 2013, 4, 317–318. [CrossRef]
- 79. Pharswan, K.; Mehta, J.P.; Subodh. Floristic Composition and Biological Spectrum of Vegetation in Alpine Meadows of Kedarnath: Garhwal Himalaya. *Nat. Sci.* 2010, *7*, 109–115.
- 80. Nautiyal, M.C.; Nautiyal, B.P.; Prakash, V. Phenology and Growth Form Distribution in an Alpine Pasture at Tungnath, Garhwal, Himalaya. *Mt. Res. Dev.* **2001**, *21*, 168–174. [CrossRef]
- Johnston, M.; Gilman, M. Tree Population Studies in Low Diversity Forests, Guyana. I. Floristic Composition and Stand Structure. *Biodivers. Conserv.* 1995, 4, 339–362. [CrossRef]
- 82. Clark, D.B.; Clark, D.A. Abundance, Growth and Mortality of Very Large Trees in Neotropical Lowland Rain Forest. *Forest Ecol. Manag.* **1996**, *80*, 235–244. [CrossRef]
- 83. Saxena, A.K.; Pandey, P.; Singh, J.S. Biological Spectrum and Other Structural Functional Attributes of the Vegetation of Kumaun Himalaya. *Vegetatio* **1982**, *49*, 111–119. [CrossRef]
- 84. Singh, B.; Bedi, Y.S. Eating from Raw Wild Plants in Himalaya: Traditional Knowledge Documentary on Sheena Tribe along LOC Border in Kashmir. *Indian J. Nat. Prod. Resour.* 2017, *8*, 269–275.
- 85. Das, D.S.; Rawat, D.S.; Maity, D.; Dash, S.S.; Sinha, B.K. Species Richness Patterns of Different Life-Forms along Altitudinal Gradients in the Great Himalayan National Park, Western Himalaya, India. *Taiwania* **2020**, *65*, 154–162.
- 86. Wright, I.J.; Dong, N.; Maire, V.; Prentice, I.C.; Westoby, M.; Diaz, S.; Gallagher, R.V.; Jacobs, B.F.; Kooyman, R.; Law, E.A.; et al. Global Climatic Drivers of Leaf Size. *Science* 2017, 357, 917–921. [CrossRef]
- 87. Shaheen, H.; Khan, S.M.; Harper, D.M.; Ullah, Z.; Qureshi, R.A. Species Diversity, Community Structure, and Distribution Patterns in Western Himalayan Alpine Pastures of Kashmir, Pakistan. *Mt. Res. Dev.* **2011**, *31*, 153. [CrossRef]
- 88. Prance, G.T. Discovering the Plant World. Taxon 2001, 50, 345–359. [CrossRef]
- Kala, C.P. Phenology of Alpine Plants in the Valley of Flowers National Park and Hemkund, Western Himalaya. *Indian Forest*. 1999, 125, 581–590.
- Pangtey, Y.P.S.; Rawal, R.S.; Bankoti, N.S.; Samant, S.S. Phenology of High-altitude Plants of Kumaun in Central Himalaya, India. *Int. J. Biometeorol.* 1990, 34, 122–127. [CrossRef]
- 91. Bisht, V.K.; Kuniyal, C.P.; Bhandari, A.K.; Nautiyal, B.P.; Prasad, P. Phenology of Plants in Relation to Ambient Environment in a Subalpine Forest of Uttarakhand, Western Himalaya. *Physiol. Mol. Biol. Plants* **2014**, *20*, 399–403. [CrossRef]
- 92. Singh, B.; Borthakur, S.K. Phenology and Geographic Extension of Lycophyta and Fern Flora of Nokrek Biosphere Reserve of Eastern Himalaya. *Proc. Natl. Acad. Sci. India Sect. B. Biol. Sci.* 2015, *85*, 291–301. [CrossRef]
- 93. Vashistha, R.K.; Rawat, N.; Chaturvedi, A.K.; Nautiyal, B.P.; Prasad, P.; Nautiyal, M.C. An Exploration on the Phenology of Different Growth Forms of an Alpine Expanse of North-West Himalaya, India. *N. Y. Sci. J.* **2009**, *2*, 29–40.
- Liu, J.; Liang, S.C.; Liu, F.H.; Wang, R.Q.; Dong, M. Invasive Alien Plant Species in China: Regional Distribution Patterns. *Divers. Distrib.* 2005, 11, 341–347. [CrossRef]
- 95. Walther, G.-R.; Roques, A.; Hulme, P.E.; Sykes, M.T.; Pyšek, P.; Kühn, I.; Zobel, M.; Bacher, S.; Botta-Dukát, Z.; Bugmann, H.; et al. Alien Species in a Warmer World: Risks and Opportunities. *Trends Ecol. Evol.* **2009**, *24*, 686–693. [CrossRef] [PubMed]

- 96. LaFace, V.L.A.; Musarella, C.M.; Ortiz, A.C.; Canas, R.Q.; Cannavò, S.; Spampinato, G. Three New Alien Taxa for Europe and a Chorological Update on the Alien Vascular Flora of Calabria (Southern Italy). *Plants* **2020**, *9*, 1181. [CrossRef]
- 97. Reddy, C.S. Catalogue of Invasive Alien Flora of India. Life Sci. J. 2008, 5, 84-89.
- 98. Wu, S.H.; Sun, H.T.; Teng, Y.C.; Rejmánek, M.; Chaw, S.M.; Yang, T.Y.A.; Hsieh, C.F. Patterns of Plant Invasions in China: Taxonomic, Biogeographic, Climatic Approaches and Anthropogenic Effects. *Biol. Invasions* **2010**, *12*, 2179–2206. [CrossRef]
- 99. Lambdon, P.W.; Pyšek, P.; Basnou, C.; Hejda, M.; Arianoutsou, M.; Essl, F.; Jarošík, V.; Pergl, J.; Winter, M.; Anastasiu, P.; et al. Alien Flora of Europe: Species Diversity, Temporal Trends, Geographical Patterns and Research Needs. *Preslia* 2008, *80*, 101–149.
- 100. Khuroo, A.A.; Weber, E.; Malik, A.H.; Dar, G.H.; Reshi, Z.A. Taxonomic and Biogeographic Patterns in the Native and Alien Woody Flora of Kashmir Himalaya, India. *Nord. J. Bot.* **2010**, *28*, 685–696. [CrossRef]
- 101. Randall, R.P. The Introduced Flora of Australia and Its Weed Status; CRC Press: Adelaide, Australia, 2007.
- 102. Diez, J.M.; D'Antonio, C.M.; Dukes, J.S.; Grosholz, E.D.; Olden, J.D.; Sorte, C.J.; Blumenthal, D.M.; Bradley, B.A.; Early, R.; Ibáñez, I.; et al. Will Extreme Climatic Events Facilitate Biological Invasions? *Front. Ecol. Environ.* 2012, 10, 249–257. [CrossRef]
- Kohli, R.K.; Dogra, K.S.; Batish, D.R.; Singh, H.P. Impact of Invasive Plants on the Structure and Composition of Natural Vegetation of Northwestern Indian Himalayas1. Weed Technol. 2004, 18, 1296–1300. [CrossRef]
- 104. Khuroo, A.A.; Reshi, Z.A.; Malik, A.H.; Weber, E.; Rashid, I.; Dar, G.H. Alien Flora of India: Taxonomic Composition, Invasion Status and Biogeographic Affiliations. *Biol. Invasions* **2011**, *14*, 99–113. [CrossRef]
- The IUCN Red List of Threatened Species, Version 2019-1. Available online: https://www.iucnredlist.org (accessed on 12 August 2020).
- 106. Bijalwan, R.; Vats, M.; Joshi, S.P. Plant Phenological Response to Microclimatic Variations in an Alpine Zone of Garhwal Himalaya. J. Appl. Nat. Sci. 2013, 5, 47–52. [CrossRef]
- 107. Lanker, U.; Malik, A.R.; Gupta, N.K.; Butola, J.S. Natural Regeneration Status of the Endangered Medicinal Plant, *Taxus baccata* Hook.f. syn. *T. wallichiana, in Northwest Himalaya. Int. J. Biodivers. Sci. Ecosyst. Serv. Manag.* **2010**, *6*, 20–27. [CrossRef]
- 108. Paul, A.; Bharali, S.; Khan, M.L.; Tripathi, O.P. Anthropogenic Disturbances Lead to Risk of Extinction of *Taxus wallichiana* Zuccarini, an Endangered Medicinal Tree in Arunachal Himalaya. *Nat. Areas J.* **2013**, *33*, 447–454. [CrossRef]