

Article



Aquatic Insects (Ephemeroptera, Plecoptera and Trichoptera) Metric as an Important Tool in Water Quality Assessment in Hilly and Mountain Streams

Bojana Tubić *[®], Stefan Andjus *[®], Katarina Zorić [®], Božica Vasiljević [®], Katarina Jovičić, Jelena Čanak Atlagić and Momir Paunović [®]

> Department for Hydroecology and Water Protection, Institute for Biological Research "Siniša Stanković", National Institute of the Republic of Serbia, University of Belgrade, Bulevar despota Stefana 142, 11108 Belgrade, Serbia; katarinas@ibiss.bg.ac.rs (K.Z.); bozica@ibiss.bg.ac.rs (B.V.); katarina.jovicic@ibiss.bg.ac.rs (K.J.); jelena.canak@ibiss.bg.ac.rs (J.Č.A.); mpaunovi@ibiss.bg.ac.rs (M.P.) * Correspondence: bojana@ibiss.bg.ac.rs (B.T.); stefan.andjus@ibiss.bg.ac.rs (S.A.)

Abstract: The aim of the study was to test the significance of the EPT index in the water quality assessment of three types of water bodies in hilly and mountainous region of Serbia. The aquatic macroinvertebrate community was dominated by the group of insects, of which 95 taxa represent the EPT group. We compared the obtained values of biological indices used for the assessment of water quality according to the national legislation with the overall status assessment represented by the ecological quality classes (EQC). The results of the Spearman correlation test showed a negative correlation of EQC with the EPT index, BMWP score, H', total number of taxa and number of sensitive taxa, while a positive correlation was observed for the values of SI and Tubificinae %. The values of EQC and biological indices were subjected to principal component analysis (PCA). The results showed that the parameters that contributed most to the differences were the EPT index, the BMWP score and the number of sensitive taxa. The results indicate that the EPT index is an excellent indicator of changes in water quality and an important tool for the ecological categorization of water bodies in mountain regions.

Keywords: aquatic insects; EPT group; diversity; biological indices; water quality assessmant; hilly and mountain streams; Serbia

1. Introduction

The benthic macroinvertebrate fauna is an effective tool for documenting changes in overall ecological status, and also one of the most prominent biological quality elements (BQEs) used for the ecological assessment of rivers under the European Water Framework Directive (WFD) [1]. Aims of WFD are to prevent further deterioration and to protect and improve the status of aquatic ecosystems, with the explicit goal of achieving at least "good ecological status" for all surface waters by 2027 [2].

Macroinvertebrate offer numerous advantages for biomonitoring. Sampling is relatively simple and has minimal adverse effects on the resident biota [3–5]. Macroinvertebrate taxa generally occur in characteristic and limited habitats within their geographic range and are usually most abundant near their respective ecological optimum [6,7]. The benthic macroinvertebrates are good indicators of local conditions and are particularly suitable for assessing site-specific impacts, as many of them have restricted migration patterns or a sessile lifestyle [8]. Larval stages will respond quickly to stress. Many of these groups are relatively easy to identify to the lower taxonomic levels such as genus and species [9,10].

Many aquatic insects are intolerant to various types of pressures, therefore along with increased pollution, lower diversity can be expected. Many authors compared a large



Citation: Tubić, B.; Andjus, S.; Zorić, K.; Vasiljević, B.; Jovičić, K.; Čanak Atlagić, J.; Paunović, M. Aquatic Insects (Ephemeroptera, Plecoptera and Trichoptera) Metric as an Important Tool in Water Quality Assessment in Hilly and Mountain Streams. *Water* 2024, *16*, 849. https://doi.org/10.3390/w16060849

Academic Editor: Didier Orange

Received: 20 February 2024 Revised: 11 March 2024 Accepted: 12 March 2024 Published: 15 March 2024



Copyright: © 2024 by the authors. Licensee MDPI, Basel, Switzerland. This article is an open access article distributed under the terms and conditions of the Creative Commons Attribution (CC BY) license (https:// creativecommons.org/licenses/by/ 4.0/). number of macroinvertebrate indices and found that simple species counts, especially sensitive taxa, were most effective in determining water body impairment [10–12].

Some of the macroinvertebrate-based indices of river health have been proven to be particularly useful and effective, such as the EPT (Ephemeroptera + Plecoptera + Trichoptera) index. This index was named after three orders of aquatic insects common in the benthic macroinvertebrate community: Ephemeroptera (mayflies), Plecoptera (stoneflies) and Trichoptera (caddisflies). It represents the sum of the taxa richness of these three orders [13].

Publications from the 1950s stated that the species of these three orders are generally intolerant of pollution [14]. The EPT larvae are easy to sort and identify and are often used as an indicator of water quality. The EPT index has been recommended as possibly the most efficient of the macroinvertebrate indices, especially in lotic ecosystems where they are the dominant component of the representative community [15,16].

A complex river network covers most of the territory of Serbia and belongs to the catchment area of the Black, Adriatic and Aegean Seas. The Serbian territory belongs to South-East Europe, covering the central part of the Balkan Peninsula and the southern part of the Pannonian Plain. It can be clearly divided into two regions—the Pannonian plain and the hilly and mountainous region south of the Danube and Sava rivers [17]. The distribution of aquatic organisms in this area is therefore a complex issue. The diversity of benthic macroinvertebrates in this area is significant and it is considered the main diversity hotspot of aquatic insects in Europe, especially the EPT groups [18]. Paunović et al. [19] used the distribution of macroinvertebrates to delineate the boundaries of ecoregions on the territory of Serbia with regard to the original concept of Illies [17], which was accepted by the WFD. According to these authors [19], the hilly and mountainous region of the country belongs to the ecoregion 5 (Dinaric Western Balkan) and ecoregion 7 (Eastern Balkan).

The aims of the study were: to assess the significance of the EPT index in the evaluation of the water quality assessment of three types of water bodies in the mountainous regions of Serbia; to test the relationship between the obtained values of biological indices used for the assessment of water quality of these types of water bodies, according to the national legislation and the overall ecological status assessment represented by the ecological quality classes (EQC); and to test whether the EPT index is sufficiently meaningful and self-sufficient for the assessment of water quality of hilly and mountainous streams.

2. Materials and Methods

2.1. Study Area

The collection of benthic macroinvertebrate samples in the spring and fall 2019 was conducted to supplement the data for the revision of the Water Management Plan for the territory of the Republic of Serbia. It included 119 watercourses that have not previously been part of the routine water quality monitoring led by the Environmental Protection Agency of the Republic of Serbia. Large lowland rivers and rivers with a predominance of fine and medium sediment (akal, psammal/psammopelal, argyllal) [20], and artificial water bodies, canals and reservoirs, were excluded from this study. According to the national legislation, the EPT index is not used as a biological metric to assess water quality in these types of water bodies [21].

The analyzed dataset in this paper included the group of hilly and mountainous smallto medium-sized streams with a predominantly hard bottom substrate, classified according to the Serbian typology of watercourses [21]. The focus was on 44 sites located on three selected stream types (Figure 1). The selected types of watercourses were: type 3—small and medium streams, altitude up to 500 m a.s.l., dominance of larger substrate (mesolithal, macrolithal, megalithal) (24 sites); type 4—small and medium streams, altitude above 500 m a.s.l. and dominance of larger substrate (mesolithal, macrolithal, megalithal) (6 sites) and type 6—small watercourses outside the area of the Pannonian Plain that do not fall under types 3 and 4 and are not covered by the regulation on the establishment of surface and groundwater bodies (combination of different types of substrate) (14 sites) [22] (Table 1). Most of the investigated sites have microhabitat substrate characterized by boulders and cobbles and fast velocity of flow. The size of the microhabitat substrates were defined according to Hering et al. [20].

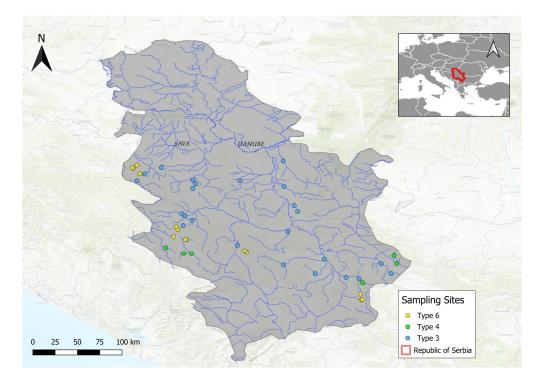


Figure 1. Map of sampling localities.

 Table 1. Sampling localities by watercourse type with GPS coordinates.

No.	Type of Watercourse	Localities	Ν	Ε	Altitude (m)
1	Туре 3	Kamenica	44.27879	20.69594	203
2	,	Grza	43.86491	21.47602	210
3		Ravanica	43.94375	21.42883	176
4		Likodra	44.37108	19.41078	390
5		Krupinska reka	44.27692	19.30736	313
6		Veliki Rzav 1	43.67234	19.93187	498
7		Veliki Rzav 2	43.74391	20.05248	480
8		Nišava 1	43.01863	22.73374	413
9		Nišava 2	43.15188	22.59950	381
10		Pusta reka	43.01950	21.71199	246
11		Toplica 1	43.21316	21.83449	272
12		Toplica 2	43.13895	21.28398	425
13		Vlasina 1	42.96810	22.12787	329
14		Vlasina 2	42.94951	22.30421	410
15		Rasina	43.58722	21.34405	152
16		Mlava	44.54519	21.27974	93
17		Jošanica	43.40491	20.66400	463
18		Resava	44.19887	21.28998	148
19		Ribnica 1	44.28707	20.06403	163
20		Ribnica 2	44.23879	20.09669	260
21		Ribnica 3	44.17276	20.06269	375
22		Tamnava 2	44.45617	19.63632	236
23		Đetinja 1	43.83131	19.91463	642
24		Đetinja 2	43.80448	19.95518	458
25	Type 4	Mileševka	43.37128	19.69763	726
26	<i></i>	Uvac	43.29290	19.93810	1134
27		Vapa	43.29000	20.04355	1023
28		Dojkinačka reka 1	43.26172	22.77364	1223
29		Dojkinačka reka 2	43.15595	22.81343	1009
30		Gradska reka	42.89735	22.35245	846

4	of	17

No.	Type of Watercourse	Localities	Ν	Ε	Altitude (m)
31	Type 6	Tisovica	43.48065	19.97928	1167
32	5 I	Trudovačka reka	43.48476	19.96600	1167
33		Čađavica	44.37178	19.34831	491
34		Korenita	44.48985	19.30783	261
35		Štira 1	44.44366	19.25502	526
36		Štira 2	44.45272	19.24496	391
37		Pritoka Uvca	43.52039	19.80133	948
38		Ljubišnica	43.61730	19.86022	1018
39		Katušnica	43.65501	19.83772	896
40		Cvetkova reka	42.74631	22.32128	1380
41		Jarčev potok	42.66968	22.33745	1258
42		Simonova reka	42.67491	22.34782	1258
43		Samokovska reka 1	43.30976	20.78675	1506
44		Samokovska reka 2	43.32760	20.76281	1506

Table 1. Cont.

2.2. Macroinvertebrate Sampling and Processing

Samples were collected using the kick and sweep sampling method from all microhabitat types according to European standards [23] with an FBA hand net (25×25 cm, mesh size 500 μ m). According to Tubić et al. [24] the kick and sweep sampling method is more effective compared to quantitative Surber net sampling in terms of general taxa richness and taxa richness within the main components of the benthic communities in the water body type of small- to medium-sized streams with a predominantly coarse bottom substrate.

The biological material was pooled and transferred to sample containers (250 mL) and preserved with 70% ethanol. The benthic macroinvertebrates were identified based on their morphological characteristics using stereomicroscope Zeiss Stemi 2000C (\times 50) (Carl Zeiss Microscopy, LLC, White Plains, NY, USA) and Nikon SMZ 800N (\times 75) (Nikon Instruments Inc., Melville, NY, USA), Zeiss Axio Lab. A1 (\times 630) (Carl Zeiss Microscopy, LLC, White Plains, NY, USA) at the lowest possible taxonomic level using appropriate identification keys [25–28].

2.3. Biological Metrics

The following biological metrics were used for the analysis and comparison: EPT index, total number of taxa per sample (No. of taxa), Saprobic Index (SI) [29], Biological Monitoring Working Party (BMWP score) [30], Diversity Index/Shannon-Wiener Index (H') [31], number of sensitive taxa (No. of sensitive taxa), percentage participation of subfamily Tubificinae (Oligochaeta) (Tubificinae %). Average Score Per Taxon (ASPT) is a slightly modified version of BMWP score. It is calculated by dividing the BMWP values by the sum of the relative abundances of the present families. As it is based on the values of the BMWP score, it was not taken into account.

In accordance with the national legislation and the established class boundaries for the metrics, the relevant parameters were used to assess the ecological status of each river type based on macroinvertebrate metrics [22]. This is represented with the ecological quality classes (EQC). The ecological status assessed as high corresponds to class I, good corresponds to class II, moderate corresponds to class III, poor corresponds to class IV and bad corresponds to class V. The EQC obtained for selected types of watercourses were taken into account in order to compare them with the values of the biological indices used for the assessment of water quality according to the national legislation.

2.4. Data Analyses

All metrics calculations, based on macroinvertebrate taxa lists, were performed using the ASTERICS 4.04 software package [32]. This software is commonly used in similar studies [24,33] as a tool for assessing ecological quality in European streams with benthic macroinvertebrates.

5 of 17

The obtained metric values were tested for normality by the Kolmogorov–Smirnov test. Since the variables lacked normality of distribution, nonparametric tests were applied. Spearman's nonparametric correlation test (p < 0.05) was used to assess the relationship between the EQC and EPT index, No. of taxa, SI, BMWP score, H' and No. of sensitive taxa and Tubificinae % for three types of watercourses. The relationship between EQC and biological indices was analyzed using principal component analysis (PCA). PCA was performed for all ecological indices with respect to EQC, aiming to understand the ordination. IBM SPSS Statistics for Windows Software (Version 22.0; IBM Corp, Armonk, NY, USA) was used for the data processing.

3. Results

The ecological characteristics of the community recorded at the 44 studied sites correspond to the communities typical of hilly and mountainous watercourses. Insects were the most dominant group in the community. Mayflies, stoneflies and caddisflies were recorded at all sampling sites as an important component of the community. Together they represented 28 families and 95 taxa (8/30 mayflies, 6/18 stoneflies, 14/47 caddisflies families/taxa). Species *Taeniopteryx nebulosa* (Linnaeus, 1758), *Baetis* (*Baetis*) pavidus Grandi, 1949 and *Epeorus* (*Ironopsis*) yougoslavicus (Samal, 1935) classified as strictly protected according the national legislation were recorded) [34]. The number of recorded representatives of the EPT group and their presence or absence in the three types of analyzed water bodies are shown in Table 2 below.

No.	Order	Family	Taxon	Type 3	Type 4	Туре б
1	Ephemeroptera	Baetidae	<i>Baetis (Acentrella)</i> sp.	х		х
2			Baetis (Baetis) alpinus (Pictet, 1843)	х	х	х
3			Baetis (Baetis) fuscatus (Linnaeus, 1761)	х	х	х
4			Baetis (Nigrobaetis) muticus (Linnaeus, 1758)	х	х	х
5			Baetis (Baetis) lutheri Müller-Liebenau, 1967	x		х
6			Baetis (Baetis) meridionalis Ikonomov, 1954	x		
7			Baetis (Rhodobaetis) rhodani (Pictet, 1843)	x	х	х
8			Baetis (Baetis) pavidus Grandi, 1949 *		х	х
9			Baetis (Baetis) scambus Eaton, 1870			х
10			Baetis (Baetis) vernus Curtis, 1834	х		
11			Baetis sp.	х	х	х
12			Cloeon (Cloeon) dipterum (Linnaeus, 1761)	х	х	
13		Ephemeridae	Ephemera (Ephemera) danica Müller, 1764	х	х	х
14		Heptageniidae	Ecdyonurus (Helvetoraeticus) subalpinus Klapalek, 1907		х	
15		1 0	Ecdyonurus (Ecdyonurus) aurantiacus (Burmeister, 1839)		х	
16			Ecdyonurus (Helvetoraeticus) helveticus Eaton, 1883.		х	
17			Epeorus (Epeorus) sylvicola (A.E Pictet, 1865)	х	х	х
18			Epeorus (Ironopsis) yougoslavicus (Samal, 1935) *	х	х	х
19			Ecdyonurus (Ecdyonurus) venosus (Fabricius, 1775)	х	х	х
20			Ecdyonurus sp.			
21			Heptagenia (Ĥeptagenia) sulphurea (Müller, 1776)	х	х	х
22			Rhithrogena gr. semicolorata (Curtis, 1834)	х	х	x
23		Caenidae	Caenis macrura Stephens, 1835	х		
24			Caenis luctuosa (Burmeister, 1839)	х	х	х
25		Potamanthidae	Potamanthus luteus (Linnaeus, 1767)	х		
26		Oligoneuriidae	Oligoneuriella rhenana (Imhoff, 1852)	х	х	х
27		Leptophlebiidae	Habrophlebia fusca (Curtis, 1834)		х	х
28			Paraleptophlebia submarginata (Stephens, 1835)	х	х	x
29		Ephemerellidae	Ephemerella ignita (Poda, 1761)	х	х	x
30		-	Torleya major (Klapalek, 1905)	х	х	х
31	Plecoptera	Chloroperlidae	Chloroperla sp.			x
32	-	-	Siphonoperla torrentium (Pictet, 1841)			х

Table 2. List of recorded EPT taxa in three types of watercourses [21].

No.	Order	Family	Taxon	Type 3	Type 4	Type 6
33 34		Leuctridae	Leuctra gr. hippopus Kempny, 1899 Leuctra fusca (Linnaeus, 1758)	х	x x	х
35 36 37 38 39		Nemouridae	Amphinemura sulcicollis (Stephens, 1836) Nemoura sp. Protonemura montana Kimmins, 1941 Protonemura praecox (Morton, 1894) Protonemura sp.	x	x x x x	x x x x
40 41 42		Perlidae	Perla marginata (Panzer, 1799) Dinocras megacephala (Klapálek, 1907) Dinocras sp.	x x	x x x	x x
43 44 45 46		Perlodidae	Isoperla gramatica (Poda, 1761) Isoperla obcura (Zetterstedt, 1840 Isogenus nubecula Newman, 1833 Perlodes microcephalus (Pictet, 1833)	x	x	x x x x x
47 48		Taeniopterygidae	Taeniopteryx nebulosa (Linnaeus, 1758) * Rhabdiopteryx acuminata Klapálek, 1905.	х	x x	x x
49 50 51 52 53 54 55	Trichoptera	Rhyacophilidae	Rhyacophila pubescens Pictet 1834 Rhyacophila fasciata Hagen, 1859 Rhyacophila dorsalis (Curtis, 1834) Rhyacophila tristis Pictet, 1834 Rhyacophila torrentium Pictet, 1834 Rhyacophila obliterata McLachlan, 1863 Rhyacophila vulgaris Pictet, 1834.	X X X	x	x x x x x x x
56			<i>Rhyacophila</i> sp.	x		x
57		Glossosomatidae	Glossosoma sp.		х	x
58		Hydroptilidae	Hydroptila occulta (Eaton, 1873)	Х		
59 60 61 62 63 64 65 66		Philopotamidae Hydropsychidae	Philopotamus montanus (Donovan, 1813) Hydropsyche incognita Pitsch, 1993 Hydropsyche instabilis (Curtis, 1834) Hydropsyche fulvipes (Curtis, 1834) Hydropsyche pellucidula (Curtis, 1834) Hydropsyche tabacarui Botosaneanu, 1960 Hydropsyche sp. Cheumatopsyche lepida (Pictet, 1834)	X X X X X X X X	x x x x x	x x x
67 68 69		Polycentropodidae	Plectrocnemia conspersa (Curtis, 1834) Polycentropus flavomaculatus (Pictet, 1834) Cyrnus trimaculatus (Curtis, 1834)	х	x x	x x
70 71		Psychomydae	<i>Psychomyia pusilla</i> (Fabricius, 1781) <i>Tinodes</i> sp.	х	х	x
72 73 74 75		Brachycentridae	Brachycentrus montanus Klapalek, 1892. Brachycentrus subnubilis Curtis, 1834 Micrasema morosum (McLachlan, 1868) Micrasema setiferum (Pictet, 1834)	x x	x x	x x
76 77 78 79		Limnephilidae	Ecclisopteryx madida (McLachlan, 1867) Halesus digitatus (Schrank, 1781) Micropterna lateralis (Stephens, 1837) Potamophylax cingulatus (Stephens, 1837)	x	x x	x x x x
80 81 82 83 84 85 86			Limnephilus auricula Curtis, 1834 Limnephilus sarsus Curtis, 1834 Melampophylax melampus (McLachlan, 1876) Anabolia furcata Brauer, 1857. Allogamus uncatus (Brauer, 1857) Chaetopteryx villosa (Fabricius, 1798) Glyphotaelius pellucidus (Retzius, 1783)	x X X	x x x x	x x x x x
87 88 89		Goeridae	Goera pilosa (Fabricius, 1775) Silo pallipes (Fabricius, 1781) Silo nigricornis (Pictet, 1834)		x x x	х

Table 2. Cont.

No. 90	Order	Family Lepidostomatidae	Taxon <i>Lepidostoma hirtum</i> (Fabricius, 1775)	Type 3 x	Type 4	Type 6
91		Leptoceridae	Athripsodes aterrimus Stephens, 1836	х		
92		-	Athripsodes cinereus (Curtis, 1834)	х		
93			Adicella sp.		х	
94		Sericostomatidae	Sericostoma personatum (Kirby and Spence, 1826)	x	х	х
95		Odontoceridae	Odontocerum albicorne (Scopoli, 1763)		х	х

Table 2. Cont.

Notes: x—taxa recorded at certain types of watercourses; *—strictly protected species according to Official Gazette [34].

In type 3 watercourses, 194 taxa of benthic macroinvertebrates were identified. Insects were the principal components of the macroinvertebrate communities with 142 taxa. The EPT groups (53 taxa) were one of the main components of macroinvertebrate communities. A significant number of recorded taxa belongs to the orders Ephemeroptera (23.8% of the total community, 23 taxa), Plecoptera (1.03%, 6 taxa) and Trichoptera (7.21%, 24 taxa) (Figure 2).

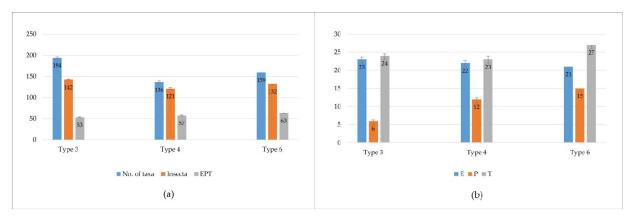


Figure 2. (a) Total number of taxa, number of Insecta taxa, and number of EPT taxa at three types of watercourses; (b) Number of taxa of EPT orders, Ephemeroptera (E), Plecoptera (P), Trichoptera (T) at three types of watercourses.

In type 4 watercourses, a total of 136 taxa were identified in the macroinvertebrate community at the analyzed sites. In terms of taxa richness and number of individuals, insects were the dominant group in the community (78.16%, 121 taxa). Of the identified insects, almost half of the community (57 identified taxa) belonged to the target group (EPT) organisms in terms of taxa richness and number of individuals with 89.64%/22 taxa, 7.21%/12 taxa and 3.14%/19 taxa (Figure 2).

Of the 14 sites analyzed that belonged to a type 6 watercourse, 159 benthic macroinvertebrate taxa were identified. In terms of the number of taxa, the most diverse group was the Insecta (132 taxa). The EPT groups represented an important component of the community at the sites surveyed and were represented by a total of 63 taxa. Regarding the percentage of these three taxonomic groups, Ephemeroptera were the most represented with 22.12% of the total macroinvertebrate community recorded, while Plecoptera and Trichoptera were represented with 7.61% and 5.4% of the total number of taxa recorded, respectively. Ephemeroptera with 21 taxa and Plecoptera with 15 taxa recorded, had a high diversity in the total community. Trichoptera (27 taxa) had the highest number of taxa in the total community (Figure 2).

Differences in the distribution of target groups of insects in analyzed types of watercourses were evident. The structure of the Ephemeroptera community in respect to three different types of watercourses is shown in Figure 3. The family Baetidae was present with the largest number of species (12) and the species *Baetis rhodani* (Pictet, 1843) was the representative of the Ephemeroptera group with a significant abundance in all three types of studied water bodies. The species *Ecdyonurus (Helvetoraeticus) subalpinus* Klapalek, 1907 was only found in type 4, but it was the most abundant species of the Ephemeroptera group, along with *Baetis (Baetis) alpinus* (Pictet, 1843).

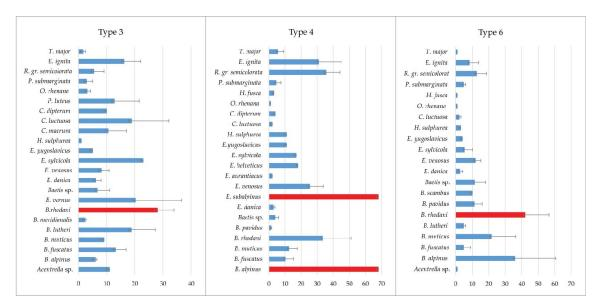


Figure 3. Average abundance of Ephemeroptera taxa at three types of watercourses (individuals/m²). The most abundant species are indicated by red bars.

The species *Leuctra gr. hippopus* Kempny, 1899, was the representative of the Plecoptera group, and was recorded with a significant abundance in all three types of studied water bodies, with type 3 showing the highest values. In water types 4 and 6, species *Protonemura montana* Kimmins, 1941, and *Siphonoperla torrentium* (Pictet, 1841), which favor watercourses at higher altitudes, with a domination of larger substrates, were the most numerous among the Plecoptera. (Figure 4).

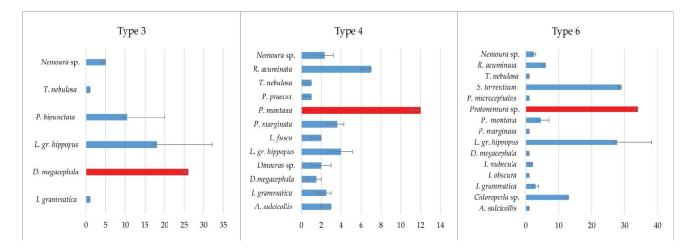


Figure 4. Average abundance of Plecoptera taxa at three types of watercourses (individuals/m²). The most abundant species are indicated by red bars.

With regard to the participation of the Trichoptera group at the investigated localities, the dominant family was the Limnephilidae with 11 species recorded. Depending on the type of water body, different species were found. *Psychomyia pusilla* (Fabricius, 1781) in type 3, *Micrasema setiferum* (Pictet, 1834) in type 4 and *Chaetopteryx villosa* (Fabricius, 1798) in type 6 were the most abundant species (Figure 5).

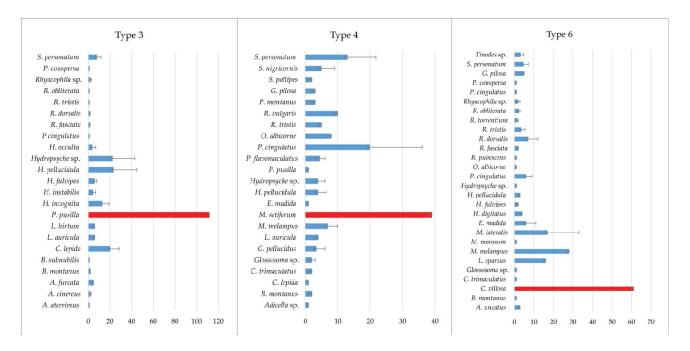


Figure 5. Average abundance of Trichoptera taxa at three types of watercourses (individuals/m²). The most abundant species are indicated by red bars.

Indicative status assessment was carried out according to the procedure based on the class boundaries and in accordance with current legislation [22]. Analyzed localities were classified in the ecological quality classes from I (high ecological status) to V (bad ecological status).

In the type 3 watercourses, most sites have a poor or bad ecological status, mainly due to the low values of EPT index. Good ecological status was achieved on five sites, while moderate ecological status was recorded on six sites (Table 3).

Table 3. Values of biological indices and assessed ecological quality class for each type 3 locality according to the national legislative of the Republic of Serbia [22].

Metrics/Localities	1	2	3	4	5	6	7	8	9	10	11	12
No. of taxa	28	35	26	12	17	19	40	16	29	17	11	6
	I	I	I	III	II	II	I	II	I	II	III	IV
SI	2.389	1.769	1.99	2.196	2.589	1.919	1.759	2.433	1.818	2.256	1.947	2.179
	III	II	II	II	III	II	II	III	II	III	II	II
BMWP Score	93	88	76	49	30	75	136	41	113	42	50	20
	I	II	II	IV	IV	II	I	IV	I	IV	III	V
ASPT	5.812	5.867	6.333	6.125	4.286	6.25	6.182	4.1	6.278	5.25	5.556	5
	II	II	II	II	III	II	II	III	II	II	II	II
Η′	2.211	1.819	1.791	1.441	2.369	1.829	2.002	1.046	1.059	2.428	2.159	0.703
	I	II	II	III	I	II	II	IV	IV	I	II	IV
EPT index	10	11	10	3	2	9	17	1	12	4	5	2
	III	III	III	V	V	III	I	V	II	IV	IV	V
No. of Families	19	20	15	11	11	13	32	13	21	9	9	4
	I	I	I	II	II	I	I	I	I	III	III	IV
Tubificinae %	2.78	0.00	0.34	2.13	0.00	0.00	0.14	1.65	0.00	4.27	0.00	0.00
	*	*	*	*	*	*	*	*	*	*	*	*
EQC	III	III	III	IV	V	III	II	V	IV	IV	IV	V
Metrics/Localities	13	14	15	16	17	18	19	20	21	22	23	24

Metrics/Localities	1	2	3	4	5	6	7	8	9	10	11	12
No. of taxa	15	16	51	19	32	30	28	19	26	5	9	20
	II	II	Ι	II	Ι	Ι	Ι	Π	Ι	IV	IV	Ι
SI	1.949	1.97	2.198	2.078	1.096	1.939	1.98	2.213	1.956	2.98	2.705	2.493
	II	II	II	II	Ι	II	II	III	Π	IV	III	III
BMWP Score	32	36	128	33	121	138	87	82	122	21	11	31
	IV	IV	Ι	IV	Ι	Ι	II	Π	Ι	V	V	IV
ASPT	4	6	5.333	4.714	6.722	6.9	6.214	6.308	7.625	5.25	2.75	3.875
	III	II	II	III	Π	II	II	Π	Ι	II	V	IV
Η′	2.46	2.473	3.103	2.328	2.627	2.943	2.506	1.74	2.42	1.427	1.665	2.634
	Ι	Ι	Ι	Ι	Ι	Ι	Ι	Π	Ι	III	Π	Ι
EPT index	3	3	11	6	20	13	14	8	15	2	1	3
	V	V	III	IV	Ι	II	II	III	II	V	V	V
No. of Families	9	7	29	13	22	22	19	17	21	5	6	11
	III	III	Ι	Ι	Ι	Ι	Ι	Ι	Ι	III	III	Π
Tubificinae %	2.13	0.00	1.47	5.11	0.00	0.00	3.35	0.41	0.00	44.44	23.91	5.88
	*	*	*	/	*	*	*	*	*	/	/	/
EQC	V	V	III	IV	II	II	II	III	II	V	V	V

Table 3. Cont.

Notes: * Good status; / Good was achieved.

In type 4 watercourses, good ecological status was achieved at three analyzed sites. One site was characterized by poor ecological status, while moderate ecological status was recorded at the other two sites (Table 4).

Table 4. Values of biological indices and assessed ecological quality class for each type 4 locality according to the national legislative of the Republic of Serbia [22].

Metrics/Localities	1	2	3	4	5	6
No. of Taxa	39	22	45	44	26	26
	Ι	Ι	Ι	Ι	Ι	Ι
SI	1.409	1.701	2.177	1.413	1.396	2.019
	Ι	II	III	Ι	Ι	II
BMWP Score	151	106	130	184	118	70
	Ι	Ι	Ι	Ι	Ι	II
ASPT	7.55	7.067	6.842	6.815	6.556	7.778
	Ι	Ι	II	II	Π	Ι
Η′	2.127	1.402	2.715	2.697	1.861	2.585
	II	III	Ι	Ι	Π	Ι
No. of sensitive taxa	13	8	13	13	6	3
	Ι	Ι	Ι	Ι	Ι	III
EPT index	23	17	19	27	15	9
	Ι	II	Ι	Ι	Π	IV
Tubificinae %	0.00	0.00	2.59	0.00	0.00	0.00
	*	*	*	*	*	*
EQC	II	III	III	II	II	IV

Note: * Good status.

Based on the values obtained, it can be concluded that, overall, good ecological status was achieved in the studied type 6 watercourses, based on most of the parameters analyzed. A moderate ecological status was found at four localities (Table 5).

Results of the Spearman correlation test (p < 0.05) showed a correlation of EQC with all biological indices (Table 6). It showed negative correlation with BMWP score, H', No. of taxa, EPT index and No. of sensitive taxa, while positive correlation was observed for the values of SI and Tubificinae %. Results showed a strong negative correlation of EQC with

EPT index, BMWP score and No. of sensitive taxa, while other obtained correlations are of medium strength.

Table 5. Values of biological indices and assessed ecological quality class for each type 6 locality according to the national legislative of the Republic of Serbia [22].

Metrics/Localities	1	2	3	4	5	6	7	8	9	10	11	12	13	14
No. of Taxa	34	26	19	28	27	23	26	38	48	20	7	4	16	32
	I	I	I	I	I	I	I	I	I	I	I	II	I	I
SI	1.391	1.784	2.084	1.898	1.717	2.05	1.686	1.444	1.657	1.257	1.967	1.686	2.116	1.828
	I	II	III	II	II	III	II	I	II	I	II	II	III	II
EPT index	16	13	8	12	12	7	11	23	21	9	5	2	4	13
	*	*	*	*	*	*	*	*	*	*	*	*	*	*
No. of sensitive taxa	11	5	3	7	9	2	8	8	10	6	3	1	2	4
	*	*	*	*	*	*	*	*	*	*	*	/	*	*
Tubificidnae %	0.00	0.00	0.00	0.00	0.00	0.17	2.27	0.00	0.00	0.00	0.00	0.00	4.57	0.00
	*	*	*	*	*	*	*	*	*	*	*	*	*	*
EQC	II	II	III	II	II	III	II	II	Π	II	II	III	III	II

Notes: * Good status; / Good status was achieved.

Table 6. Statistically significant values of Spearman correlation coefficient among values of EQC and SI, BMWP score, H', No. of taxa, Tubificinae %, EPT index, and No. of sensitive taxa in analyzed watercourses.

Metrics	EQC
SI	0.6818
BMWP score	-0.7356
H′	-0.5239
No. of taxa Tubificinae %	-0.6879 0.4379
EPT Index	-0.8165
No. sensitive taxa	-0.7625

Two principal components were extracted from the biplot and accounted for 77.14% of the total variation in the dataset (Figure 6). The first principle component (PC1) accounted for 60.51% of the variability, with EPT index, BMWP score and No. of sensitive taxa as the parameters that contributed most to the separation (Figure 6, Table 7). The second PC (PC2) explained 16.63% of the total variance, with SI, No. of taxa and Tubificinae % as the parameters that contributed most to the separation (Figure 6, Table 7).

Table 7. Loadings of the variables on the principal components (PC). The parameters that contributed most to the separation are marked in bold.

Metrics	PC 1	PC 2	PC 3	PC 4	PC 5	PC 6	PC 7
SI	0.12873	0.22732	0.00423	0.11183	0.49766	0.01228	0.01795
BMWP score	0.21024	0.00821	0.00007	0.06461	0.12799	0.14680	0.44208
Η′	0.09873	0.07702	0.53114	0.19859	0.09095	0.00101	0.00257
No. of taxa	0.09158	0.13495	0.46399	0.23881	0.06641	0.00108	0.00317
Tubificinae %	0.05256	0.52954	0.00047	0.29940	0.10380	0.00847	0.00575
EPT Index	0.21460	0.01177	0.00003	0.07411	0.00810	0.16843	0.52297
No. of sensitive taxa	0.20356	0.01118	0.00008	0.01264	0.10510	0.66194	0.00551

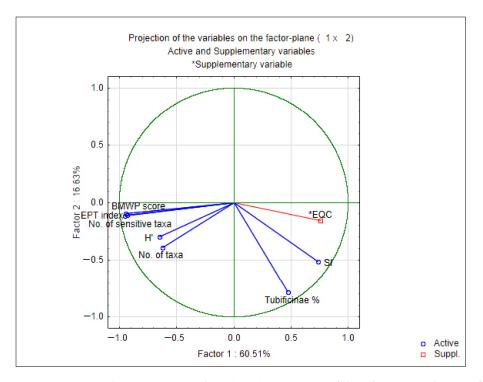


Figure 6. Principal Component Analysis (PCA)—projection of the relative contribution of the biological indices used in the assessment of ecological status and obtained EQC.

4. Discussion

The ecological characteristics of the recorded community at the analyzed sites correspond to the communities usually found in the hilly and mountainous rivers [21,22,35]. The EPT larvae are generally prevalent in the upper reaches of rivers and the assessment of water quality based on these three insect orders is sufficiently accurate [36,37]. According to Pastuchova [38], the composition and distribution of the three orders is determined by their physiological tolerance to a wide range of environmental variables.

The largest number of taxa was found in the Trichoptera group in all three types of analyzed water bodies. Individual taxa within the Trichoptera group, which are numerous, are typical representatives of a particular water body type, in which they occur in large numbers. Trichoptera are a very important component of aquatic ecosystems. Many Trichoptera species are sensitive to pollution, so their presence and relative abundance are used for biological assessment and monitoring of water quality [39].

They are followed by the Ephemeroptera group, which has slightly fewer taxa at the analyzed sites, but more abundant occurrence. A similar structure of the Ephemeroptera community can be observed in the 4 and 6 watercourse types. It is one of the most abundant groups of aquatic macroinvertebrates in all types of freshwater habitats, but its higher species diversity is characteristic of lotic habitats, especially the upper reaches of fast-flowing streams and rivers [40,41].

It can be seen that the Plecoptera community is more diverse and abundant in sites with a higher altitude; it is a significant component of running water ecosystems. Most members from this order are known to be intolerant to variation in their environmental conditions [42,43]. The stonefly sensitivity to variation in abiotic factors may lead to the extinction of taxa. In this regard, the Plecoptera is one of the most endangered groups of aquatic insects [44].

Species *Taeniopteryx nebulosa* (Linnaeus, 1758), *Baetis (Baetis) pavidus* Grandi, 1949 and *Epeorus (Ironopsis) yougoslavicus* (Samal, 1935), classified as strictly protected according to the national legislation, were important from a conservational point of view [34]. These stenovalent species are considered endangered in the lotic habitats of Serbia due to the

small number of populations and the relatively distant and isolated biotopes, especially regarding the parameters of temperature, oxygen and water velocity.

The biological metrics analyzed in our research (No. of taxa, SI, BMWP score, H' index, No. of sensitive taxa, Tubificinae %) are known to be some of the most important indicators of water quality [33,45,46]. All these indices are a measure of the occurrence of taxa that are considered bioindicators of water quality. They vary considerably with the specific type of stressor, which means that they describe changing environmental conditions very well [47].

Shannon–Wiener H' index, measuring the diversity of species in a community, which takes into account both abundance and evenness, is used to characterize species diversity. Values may vary directly with water quality, and low diversity may indicate an unstable community [31]. Results showed a medium strength correlation for H' index with EQC (Table 6).

On the other hand, results showed a strong negative correlation of EQC with BMWP score and EPT index. The BMWP is the sum of individual values of all families present in the sample, multiplied by their relative abundance, which are actually indicators of the sensitivity of the taxa to organic pollution. This study confirms the importance of taking into account the family level in ecological assessments and biomonitoring programs development. Indices based on the genus and species taxonomic levels, such as the EPT index among others, are needed to improve the understanding of responses on the family level and the detection of specific pollution [48]. As the EPT group is included in the calculation of the BMWP score, since they have a low tolerance to pollution, many families from these three insect groups are assigned high scores. Therefore, it was expected that the values of the BMWP score would not deviate much from the values of the EPT index [49].

Furthermore, the results showed a strong negative correlation of EQC with the number of sensitive taxa. The number of sensitive taxa is based on the concept of the presence or absence of indicator taxa at the sampling site. Most indicator taxa belong to the EPT group, as they tend to be very sensitive to different forms of pollution [8]. The list was included as part of the Fauna Aquatica Austriaca in 2004 [50]. Taxa that are considered sensitive have a narrow range of environmental requirements (e.g., stenotopic, stenoeceous) and react intolerantly to environmental disturbances. The inventory contains taxa with a wide range of sensitivity to physical, chemical and hydromorphological degradation.

The PCA also confirms previous results, given that biological indices that contributed the most to the separation on the PC1 axis were the EPT index, BMWP score and No. of sensitive taxa (Figure 6, Table 7).

On the other hand, the values of the metrics SI and the percentage participation of the subfamily Tubificinae (Oligochaeta) in the macroinvertebrate community, whose higher values reflect a higher degree of pollution, were accompanied by a decrease in the values of the EPT index at most sampling sites. The values of the SI and Tubificinae indices showed a statistically positive correlation with the values of the EQC (Table 6). The results of PCA analysis are in accordance with those previously mentioned, given that the parameters that contributed the most to the separation on the PC2 axis were No. of taxa and Tubificinae % (Figure 6, Table 7).

The Saprobic Index (SI) is one of the most traditional biological metrics commonly used to assess water quality. It focuses on the tolerance of species to organic pollution and is measured by a combination of the biological oxidation demand of a water sample and the presence of certain indicator organisms in the habitat. High values in the SI indicate a high level of organic pollution and a moderate to poor ecological status [29].

The oligochaete group comprises a large number of species that cover a broad spectrum of pollution sensitivity. Oligochaetes are usually the most dominant taxa in fine/sandy freshwater sediments. Analyzing the percentage of Tubificinae gives an indication of sediment contamination. The presence of the subfamily Tubificinae (Oligochaeta) indicates poor water quality of these sites, but also the presence of a habitat suitable for these organisms (silt, clay mud and sand) [45].

Pollution by organic matter and nutrients, as well as hydromorphological degradation, as the main factors affecting aquatic ecosystems in Serbia are most pronounced in the lowland regions. Population density, agricultural activities and industry in the country are mainly located in the lowlands [51,52]. As the benthic community changes under the various pressure, the abundance of populations of sensitive taxa decreases and the abundance of tolerant species increases [53]. Percentage participation of subfamily Tubificinae and values of SI describe a change in environmental conditions in this type of watercourses very well [45,54].

However, sites where higher values of BMWP score and parameters based on the number of taxa (EPT index and H') were expected, indicated poor to bad conditions as well, especially at altitudes under 500 m (Tables 3 and 5). Therefore, the overall status of these sites was categorized as poor or bad, taking into account the poorer value of the individual metrics used to assess the overall water quality class [2]. On most investigated sampling sites, the value of the EPT index determined the overall EQC. Results confirmed a strong negative correlation of EQC with the EPT index.

The macroinvertebrate fauna of aquatic ecosystems has changed as a result of various pressures such as organic and chemical pollution, land use and hydromorphological alterations, as well as biological invasions. There is a growing need for cost and time efficient methods that can provide rapid results and assess a wide range of water quality statuses [55,56]. This has led to the use of rapid bioassay protocols [9] and the selection of appropriate biological indices that effectively and adequately reflect the state of the aquatic ecosystem.

The EPT metrics are also included in multimeric indices that have a broader applications for assessing the condition of streams, such as the Benthic Macroinvertebrate Index of Biotic Integrity (B-IBI) [57] and the Invertebrate Community Index (ICI) [58]. Richness metrics, including that of EPT have a direct connection to biodiversity studies conducted in a wide variety of flowing waters, which is why this index is suitable for water assessment outside the country of Serbia as well.

This study has shown that water quality assessments based on the EPT index are more reliable in less polluted watercourses, especially in pristine environments. The EPT index is a relatively accurate and effective tool compared to other indices we have used to detect water disturbance and classify water quality.

5. Conclusions

The representatives of the orders Ephemeroptera, Plecoptera and Trichoptera were recorded at all sampling sites, making more than half of the macroinvertebrate community at investigated hilly and mountainous ecosystems in Serbian waters. The results confirmed the sensitivity of the EPT index, represented by the sum of the taxa richness of these three orders, to changes in the macroinvertebrate communities in these types of water ecosystems. Higher values of the EPT index are found in water bodies with no or low pollution, while lower values of this index indicate an increase in pollution. In addition, these aquatic insects respond to a wide range of potential pollutants and respond to both short-term and long-term conditions that affect water quality.

This study showed a strong negative correlation between the EQC and EPT index, BMWP score and a number of sensitive taxa. Also, results of the PCA analysis are in accordance with the obtained results. As the EPT group is included in the calculation of these two metrics, results showed that the values of the BMWP score and number of sensitive taxa would not deviate much from the values of the EPT index. It can be concluded that the EPT index values effectively and adequately confirm changes in water quality in hilly and mountainous small- to medium-sized streams with predominantly hard bottom substrates. This index reflects the state of the aquatic ecosystem and provides an accurate overall picture of water quality. It proved to be self-sufficient and reliable for water quality assessment in these types of water bodies. In addition, it proved to be an important tool for the prioritization of measures and the revision of the Water Management Plan for the territory of the Republic of Serbia. Furthermore, this index can also serve as a useful tool for early detection of pollution.

The EPT index should not be used to assess watercourses known to have low EPT taxa richness, such as lowland rivers at altitudes under 500 m, especially large rivers with fine substrate (silt, clay mud and sand) or slow flowing/stagnant water bodies (artificial channels and reservoirs—heavily modified water bodies) where the pollution-tolerant groups are more significant. Moreover, this index is not suitable for the assessment of urban watercourses which are under higher anthropogenic pressure.

Having the above in mind, the overall status assessment is a complex matter. There is still a need for more intensive studies and further testing of the effectiveness of various indices used to assess water quality of different types of watercourses.

Author Contributions: Conceptualization, B.T. and M.P.; methodology, B.T. and M.P.; validation, M.P.; formal analysis, B.T., S.A., K.J., K.Z., J.Č.A. and B.V.; investigation, B.T., K.J., K.Z., B.V., J.Č.A. and S.A.; data curation, B.T. and M.P.; writing—original draft preparation, B.T., M.P. and S.A.; writing—review and editing, B.T. and M.P.; supervision, M.P. All authors have read and agreed to the published version of the manuscript.

Funding: This research was funded by the Ministry of Science, Technological Development and Innovation of the Republic of Serbia; contract No. 451-03-66/2024-03/200007.

Data Availability Statement: Data are contained within the article.

Conflicts of Interest: The authors declare no conflicts of interest.

References

- 1. Vitecek, S.; Johnson, R.K.; Poikane, S. Assessing the Ecological Status of European Rivers and Lakes Using Benthic Invertebrate Communities: A Practical Catalogue of Metrics and Methods. *Water* **2021**, *13*, 346. [CrossRef]
- Directive 2000/60/EC of the European Parliament and Council of 23 October 2000 Establishing a Framework for Community Action in the Field of Water Policy. Off. J. Eur. Commun. 2000, L327/1, 1–72.
- 3. Allan, J.D.; Castillo, M.M.; Capps, K.A. *Stream Ecology*; Springer International Publishing: Cham, Switzerland, 2021; ISBN 978-3-030-61285-6.
- 4. Birk, S.; van Kouwen, L.; Willby, N. Harmonising the Bioassessment of Large Rivers in the Absence of Near-Natural Reference Conditions—A Case Study of the Danube River. *Freshw. Biol.* **2012**, *57*, 1716–1732. [CrossRef]
- Birk, S.; Bonne, W.; Borja, A.; Brucet, S.; Courrat, A.; Poikane, S.; Solimini, A.; Van De Bund, W.; Zampoukas, N.; Hering, D. Three Hundred Ways to Assess Europe's Surface Waters: An Almost Complete Overview of Biological Methods to Implement the Water Framework Directive. *Ecol. Indic.* 2012, 18, 31–41. [CrossRef]
- 6. Ter Braak, C.J.F.; Prentice, I.C. A Theory of Gradient Analysis. In *Advances in Ecological Research*; Begon, M., Fitter, A.H., Macfadyen, A., Eds.; Academic Press: Cambridge, MA, USA, 1988; Volume 18, pp. 271–317. ISBN 0065-2504.
- Dahl, J.; Johnson, R.K.; Sandin, L. Detection of Organic Pollution of Streams in Southern Sweden Using Benthic Macroinvertebrates. In *Integrated Assessment of Running Waters in Europe*; Springer: Berlin/Heidelberg, Germany, 2004; pp. 161–172.
- Rosenberg, D.M.; Resh, V.H. Freshwater Biomonitoring and Benthic Macroinvertebrates; Rosenberg, D.M., Resh, V.H., Eds.; Chapman & Hall: New York, NY, USA, 1993; ISBN 0412022516.
- 9. Barbour, M.T.; Gerritsen, J.; Snyder, B.D.; Stribling, J.B. *Rapid Bioassessment Protocols for Use in Streams and Wadeable Rivers: Periphyton, Benthic Macroinvertebrates and Fish*; California State Water Resources Control Board: Sacramento, CA, USA, 1999.
- Barbour, M.T.; Graves, C.G.; Plafkin, J.L.; Wisseman, R.W.; Bradley, B.P. Evaluation of EPA's Rapid Bioassessment Benthic Metrics: Metric Redundancy and Variability among Reference Stream Sites. *Environ. Toxicol. Chem.* **1992**, *11*, 437–449. [CrossRef]
- 11. Couceiro, S.R.M.; Hamada, N.; Forsberg, B.R.; Pimentel, T.P.; Luz, S.L.B. A Macroinvertebrate Multimetric Index to Evaluate the Biological Condition of Streams in the Central Amazon Region of Brazil. *Ecol. Indic.* **2012**, *18*, 118–125. [CrossRef]
- 12. Edegbene, A.O.; Elakhame, L.A.; Arimoro, F.O.; Osimen, E.C.; Odume, O.N. Development of Macroinvertebrate Multimetric Index for Ecological Evaluation of a River in North Central Nigeria. *Environ. Monit. Assess.* **2019**, *191*, 1–18. [CrossRef] [PubMed]
- 13. Lenat, D.R. Water Quality Assessment of Streams Using a Qualitative Collection Method for Benthic Macroinvertebrates. J. N. *Am. Benthol. Soc.* **1988**, *7*, 222–233. [CrossRef]
- 14. Gaufin, A.R.; Tarzwell, C.M. Aquatic Invertebrates as Indicators of Stream Pollution. Public Health Rep. 1952, 67, 57–64. [CrossRef]
- 15. Wallace, J.B.; Grubaugh, J.W.; Whiles, M.R. Biotic Indices and Stream Ecosystem Processes: Results from an Experimental Study. *Ecol. Appl.* **1996**, *6*, 140–151. [CrossRef]
- Herman, M.R.; Nejadhashemi, A.P. A Review of Macroinvertebrate-and Fish-Based Stream Health Indices. *Ecohydrol. Hydrobiol.* 2015, 15, 53–67. [CrossRef]

- Illies, J.; Andrassy, I.; Berzins, B.V.A.; Botosaneanu, L.; Brinck, P.; Brinkhurst, R.O.; Buchholz, K.F.; Dahl, R.; Dahm, A.G.; Fittkau, E.-J. Limnofauna Europea. Eine Zusammenstellung Aller Die Europäischen Binnengewässer Bewohnenden Mehrzelligen Tierarten Mit Angaben Über Ihre Verbreitung Und Ökologie; G. Fischer: Stuttgart, Germany, 1967.
- Petrović, A.; Milošević, D.; Paunović, M.; Simić, S.; Đorđević, N.; Stojković, M.; Simić, V. New Data on the Distribution and Ecology of the Mayfly Larvae (Insecta: Ephemeroptera) of Serbia (Central Part of the Balkan Peninsula). *Turk. J. Zool.* 2015, 39, 195–209. [CrossRef]
- Paunović, M.; Tubić, B.; Kračun, M.; Marković, V.; Simić, V.; Zorić, K.; Atanacković, A. Ecoregions Delineation for the Territory of Serbia. Water Res. Manag. 2012, 2, 65–74.
- Hering, D.; Moog, O.; Sandin, L.; Verdonschot, P.F.M. Overview and Application of the AQEM Assessment System. *Hydrobiologia* 2004, 516, 1–20. [CrossRef]
- Regulation on Establishment of Surface and Groundwater Bodies. Official Gazette of the Republic of Serbia. No. 96/2010. 2010. Available online: https://www.pravno-informacioni-sistem.rs/SlGlasnikPortal/eli/rep/sgrs/ministarstva/pravilnik/2010/9 6/2 (accessed on 11 March 2024).
- Regulative on Parameters of Ecological and Chemical Status of Surface Waters and Parameters of Chemical and Quantitative Status of Ground Waters. Official Gazette of the Republic of Serbia. No. 67/2011. 2011. Available online: https://www.pravnoinformacioni-sistem.rs/SlGlasnikPortal/eli/rep/sgrs/ministarstva/pravilnik/2011/74/4/reg (accessed on 11 March 2023).
- 23. EN 27828:1994; Water Quality—Methods of Biological Sampling—Guidance on Handnet Sampling of Aquatic Benthic Macro-Invertebrates (ISO 7828:1985). European Committee for Standardisation: Brussels, Belgium, 1994.
- Tubić, B.P.; Popović, N.Z.; Raković, M.J.; Petrović, A.S.; Simić, V.M.; Paunović, M.M. Comparison of the Effectiveness of Kick and Sweep Hand Net and Surber Net Sampling Techniques Used for Collecting Aquatic Macroinvertebrate Samples. *Arch. Biol. Sci.* 2017, 69, 233–238. [CrossRef]
- 25. Lechthaler, W.; Stockinger, W. Trichoptera: Key to Larvae from Central Europe; Eutaxa: Vienna, Austria, 2005; ISBN 3950183914.
- 26. Zwick, P. Key to the West Palaearctic Genera of Stoneflies (Plecoptera) in the Larval Stage. *Limnologica* **2004**, *34*, 315–348. [CrossRef]
- 27. Bauernfeind, E.; Lechthaler, W. Ephemeroptera-Key to Larvae from Central Europe; Eutaxa: Vienna, Austria, 2014; Volume 1.
- 28. Sivec, I.; Stark, B.P. The Species OfPerla (Plecoptera: Perlidae): Evidence from Egg Morphology. Scopolia 2002, 49, 1–33.
- Zelinka, M. Zur Prazisierung Der Biologischen Klassifikation Der Reinheid Fliessender Gewasser. Arch. Hydrobiol. 1961, 57, 389–407.
- Armitage, P.D.; Moss, D.; Wright, J.F.; Furse, M.T. The Performance of a New Biological Water Quality Score System Based on Macroinvertebrates over a Wide Range of Unpolluted Running-Water Sites. *Water Res.* 1983, 17, 333–347. [CrossRef]
- 31. Shannon, C.E. A Mathematical Theory of Communication. Bell Syst. Tech. J. 1948, 27, 379-423. [CrossRef]
- 32. AQEM. Manual for the Application of the AQEM System. A Comprehensive Method to Assess European Streams Using Benthic Macroinvertebrates, Developed for the Purpose of the Water Framework Directive, Version 1; The AQEM Consortium: Duisburg-Essen, Germany, 2002.
- Čanak Atlagić, J.; Anđus, S.; Đuknić, J.; Milivojević, A.; Kulić, K.; Pokrajac, J.; Tubić, B.; Paunović, M. Assessment of the Impact of Copper Mining and Related Industrial Activities on Aquatic Macroinvertebrate Communities of the Pek River (Serbia). Arch. Biol. Sci. 2021, 73, 291–301. [CrossRef]
- The Regulation on Proclamation of Strictly Protected and Protected Wild Species of Plants, Animals and Fungi; Official Gazette of the Republic of Serbia. No. 98/2016. 2016. Available online: https://www.pravno-informacioni-sistem.rs/SlGlasnikPortal/eli/ rep/sgrs/ministarstva/pravilnik/2010/5/3/reg (accessed on 11 March 2023).
- 35. Bylak, A.; Kukuła, K. Impact of Fine-Grained Sediment on Mountain Stream Macroinvertebrate Communities: Forestry Activities and Beaver-Induced Sediment Management. *Sci. Total Environ.* **2022**, *832*, 155079. [CrossRef] [PubMed]
- 36. Abdul Hamid, S.; Md Rawi, C.S. Influence of Substrate Embeddedness and Canopy Cover on the Distribution of Ephemeroptera, Plecoptera and Trichoptera (EPT) in Tropical Rivers. *Aquat. Insects* **2011**, *33*, 281–292. [CrossRef]
- Ab Hamid, S.; Fakhrullah Salafusalam Mohd Affendi, M.; Aida Hashim, N.; Author, C. Role of Ephemeroptera, Plecoptera and Trichoptera (Insecta) Functional Feeding Groups in Leaf Decomposition in Tropical River. J. Biodivers. Environ. Sci. 2016, 9, 204–213.
- Pastuchová, Z. Macroinvertebrate Assemblages in Conditions of Low-Discharge Streams of the Cerová Vrchovina Highland in Slovakia. *Limnologica* 2006, 36, 241–250. [CrossRef]
- Holzenthal, R.W.; Blahnik, R.J.; Prather, A.L.; Kjer, K.M. Order Trichoptera Kirby, 1813 (Insecta), Caddisflies. Zootaxa 2007, 1668, 639–698. [CrossRef]
- Salles, F.F.; Da-Silva, E.R.; Hubbard, M.D.; Serrão, J.E. As Espécies de Ephemeroptera (Insecta) Registradas Para o Brasil. Biota Neotrop. 2004, 4, 1–34. [CrossRef]
- Williams, D.D. Applied Aspects of Mayfly Biology. In Advances in Ephemeroptera Biology; Flannagan, J.F., Marshall, K.E., Eds.; Springer: Boston, MA, USA; Plenum Press: New York, NY, USA, 1980; pp. 1–17.
- 42. Elliott, J.M.; Hellawell, J.M. Biological Indicators of Freshwater Pollution and Environmental Management. J. Anim. Ecol. **1987**, 56, 1084. [CrossRef]
- 43. Lazaridou-Dimitriadou, M. Seasonal Variation of the Water Quality of Rivers and Streams of Eastern Mediterranean. *Web Ecol.* **2002**, *3*, 20–32. [CrossRef]

- 44. Fochetti, R.; De Figueroa, J.M.T. Notes on Diversity and Conservation of the European Fauna of Plecoptera (Insecta). *J. Nat. Hist.* **2006**, *40*, 2361–2369. [CrossRef]
- Atanacković, A.D.; Zorić, K.S.; Tomović, J.M.; Vasiljević, B.; Žica, M.; Paunović, M.M. Distributional Patterns of Aquatic Oligochaeta Communities (Annelida: Clitellata) in Running Waters in Serbia. Arch. Biol. Sci. 2020, 72, 359–372. [CrossRef]
- Ofenböck, T.; Moog, O.; Gerritsen, J.; Barbour, M. A Stressor Specific Multimetric Approach for Monitoring Running Waters in Austria Using Benthic Macro-Invertebrates. In *Integrated Assessment of Running Waters in Europe*; Springer: Berlin, Germany, 2004; pp. 251–268.
- 47. Spyra, A.; Kubicka, J.; Strzelec, M. The Use of Biological Indices for the Assessment of the River Quality (Ruda River, Poland). *Ecol. Chem. Eng. S* 2017, 24, 285–298. [CrossRef]
- Tampo, L.; Kaboré, I.; Alhassan, E.H.; Ouéda, A.; Bawa, L.M.; Djaneye-Boundjou, G. Benthic Macroinvertebrates as Ecological Indicators: Their Sensitivity to the Water Quality and Human Disturbances in a Tropical River. *Front. Water* 2021, *3*, 662765. [CrossRef]
- Bylak, A.; Kukuła, K.; Ortyl, B.; Hałoń, E.; Demczyk, A.; Janora-Hołyszko, K.; Maternia, J.; Szczurowski, Ł.; Ziobro, J. Small Stream Catchments in a Developing City Context: The Importance of Land Cover Changes on the Ecological Status of Streams and the Possibilities for Providing Ecosystem Services. *Sci. Total Environ.* 2022, *815*, 151974. [CrossRef] [PubMed]
- Moog, O.; Graf, W.; Janecek, B.F.U.; Ofenböck, T. Inventory of Sensitive Taxa of Austrian Rivers and Streams. In *Fauna Aquatica Austriaca, Katalog zur Autökologischen Einstufung Aquatischer Organismen Österreichs*; Teil, V., Moog, O., Eds.; Wasserwirtschaftskataster, Bundesministerium für Land- und Forstwirtschaft, Umwelt & Wasserwirtschaft: Wien, Germany, 2003; pp. 1–15.
- 51. Liška, I.; Wagner, F.; Sengl, M.; Deutsch, K.; Slobodník, J. *Joint Danube Survey 3: A Comprehensive Analysis of Danube Water Quality;* Final Scientific Report; International Commission for the Protection of the Danube River: Vienna, Austria, 2015; Volume 223.
- 52. Liška, I.; Wagner, F.; Sengl, M.; Deutsch, K.; Slobodník, J.; Paunovic, M. *Joint Danube Survey 4 Scientific Report: A Shared Analysis of the Danube River*; International Commission for the Protection of the Danube River: Vienna, Austria, 2021.
- 53. Kupilas, B.; Friberg, N.; McKie, B.G.; Jochmann, M.A.; Lorenz, A.W.; Hering, D. River Restoration and the Trophic Structure of Benthic Invertebrate Communities across 16 European Restoration Projects. *Hydrobiologia* **2016**, *769*, 105–120. [CrossRef]
- 54. Atanacković, A.; Popović, N.; Marinković, N.; Tomović, J.; Đuknić, J.; Stanković, J.; Paunović, M. Effects of Environmental Factors on the Distribution and Diversity of Aquatic Oligochaetes. *Water* **2023**, *15*, 3873. [CrossRef]
- 55. Tockner, K.; Uehlinger, U.; Robinson, C.T. Rivers of Europe; Academic Press: Cambridge, MA, USA, 2009; ISBN 0080919081.
- 56. Rahmani, H.; Shokri, M.; Janikhalili, K.; Abdoli, A.; Cozzoli, F.; Basset, A. Relationships among Biotic, Abiotic Parameters and Ecological Status in Shahid Rajaee Reservoir (Iran). *Biologia* **2022**, *77*, 3159–3172. [CrossRef]
- 57. Kerans, B.L.; Karr, J.R. A Benthic Index of Biotic Integrity (B-IBI) for Rivers of the Tennessee Valley. *Ecol. Appl.* **1994**, *4*, 768–785. [CrossRef]
- DeShon, J.E. Development and Application of the Invertebrate Community Index (ICI). In *Biological Assessment and Criteria*—Tools for Water Resource Planning and Decision Making; Davis, W.S., Simon, T.P., Eds.; Lewis Publication: Boca Raton, FL, USA, 1995; pp. 217–243.

Disclaimer/Publisher's Note: The statements, opinions and data contained in all publications are solely those of the individual author(s) and contributor(s) and not of MDPI and/or the editor(s). MDPI and/or the editor(s) disclaim responsibility for any injury to people or property resulting from any ideas, methods, instructions or products referred to in the content.