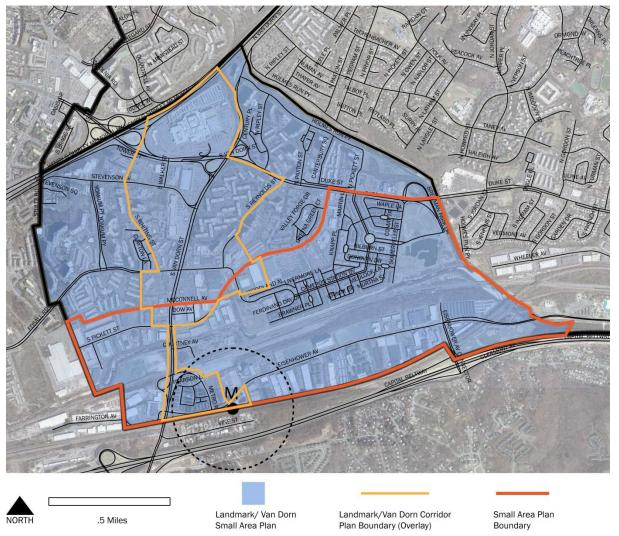
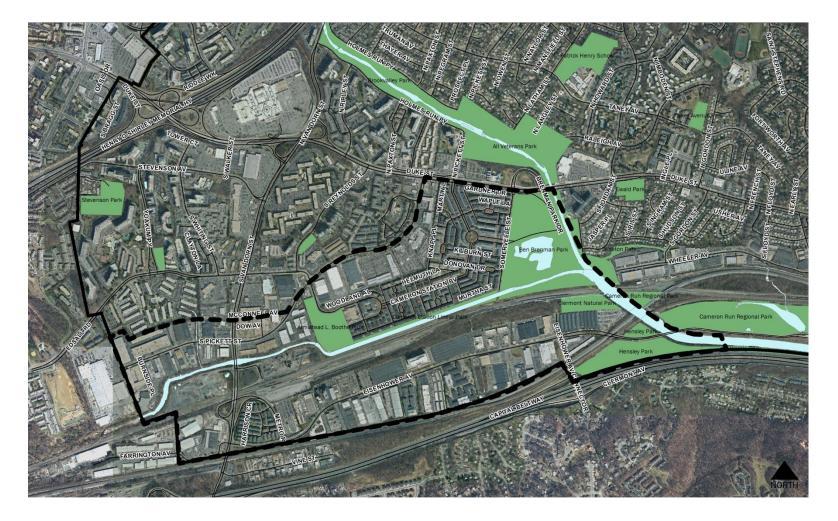
## Small Area Plan Boundary



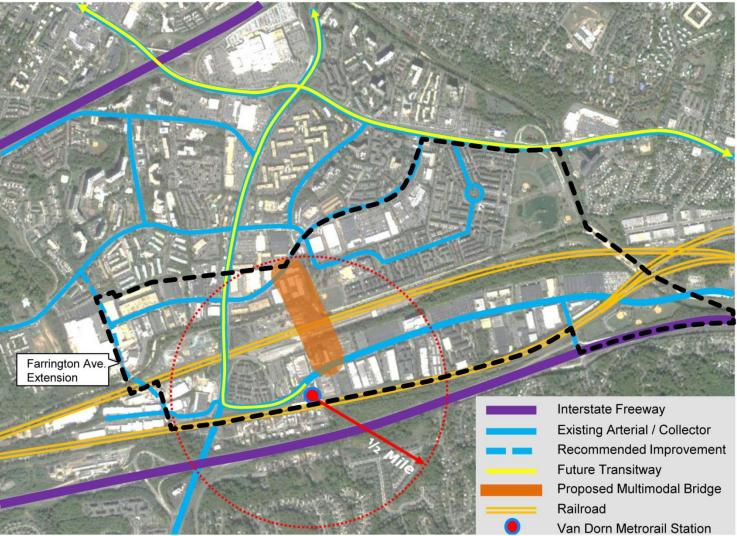


# Parks and Hydrology





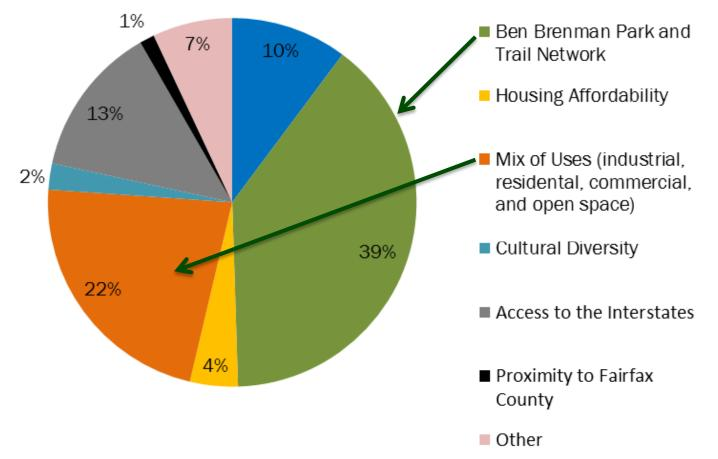
#### Transportation: Existing and Planned Facilities





#### What do you like best about the Eisenhower West Area?

Van Dorn Metro Station

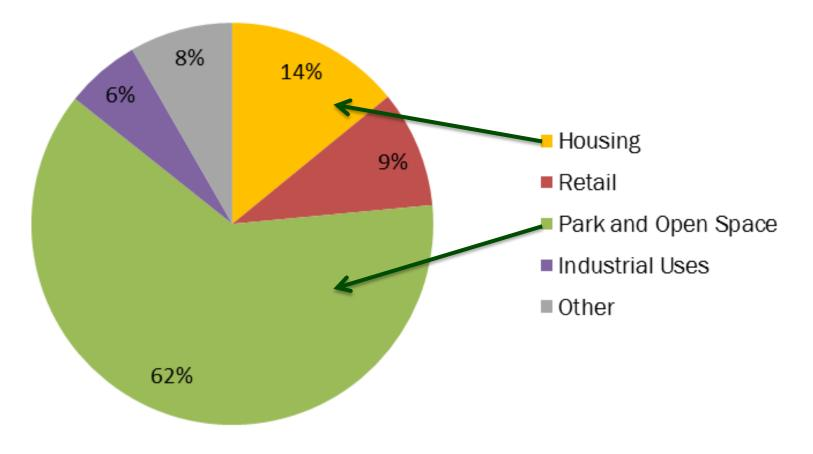




Ш

**ISENHOWER WES** 

Is there a place, use, or function you would like to preserve in Eisenhower West area?





### What is the Eisenhower West SAP?

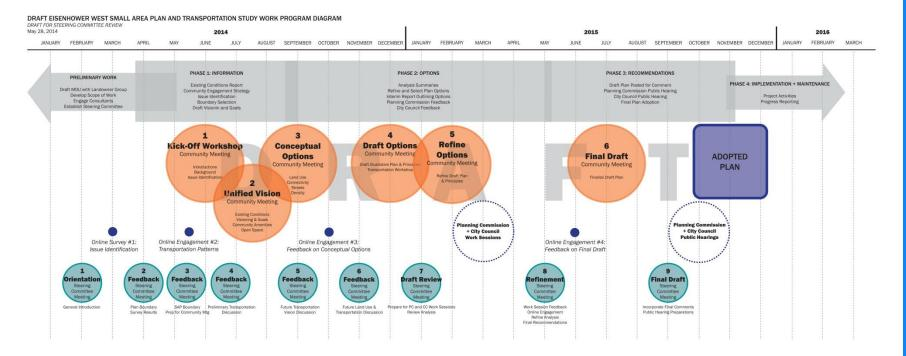
Major Elements/Features:

- Land Use and Density
- Transportation
- Street Connectivity
- Infrastructure
- Environment
- Economics and Market Forces
- Community Benefits

### What is the Eisenhower West SAP?

- Will be carved out of the Landmark/Van Dorn Small Area Plan (1992)
- Not an overlay plan like the Landmark/Van Dorn Corridor Plan
- Not a detailed urban design plan like the Beauregard Small Area Plan
- Will include general road networks/framework and design standards
- Will include illustrative site plans

### Work Program: Phasing, Key Meetings, & Online Engagement



## **Transportation Study Boundary**

