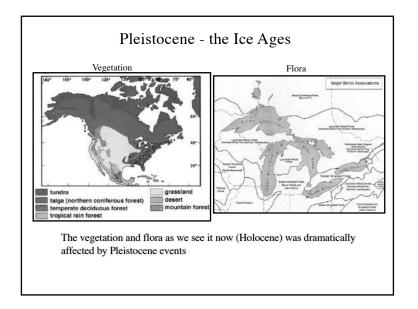
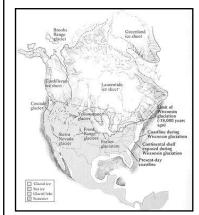


Sleeping Bear Dunes National Lakeshore




#### Pleistocene - the Ice Ages RECENT 0.01 ← ICE AGE ENDS PLEISTOCENE ICE AGE BEGINS EARLIEST HUMANS PLIOCENE • Stage is now set to understand the nature of MIOCENE flora and vegetation of OLIGOCENE North America and Great EOCENE FORMATION OF Lakes PALEOCENE DINOSAUR EXTINCTION ROCKY MTS. FORMED FIRST MAMMALS PANGEA BREAK UP FIRST DINOSAURS CRETACEOUS JURASSIC • Pliocene (end of Tertiary) TRIASSIC - most genera had already PERMIAN 286 PENNSYLVANIAN 320 MISSISSIPPIAN 360 DEVONIAN 408 SILURIAN 408 ORDOVICIAN 505 CAMBRIAN 570 originated (in palynofloras) FIRST REPTILES FIRST ANPHIBIANS FIRST LAND PLANTS FIRST FISH • Flora was in place EARLIEST SHELLED ANIMALS • Vegetation units (biomes) already derived EARLIEST FOSSIL RECORDED OF

## Pleistocene - the Ice Ages



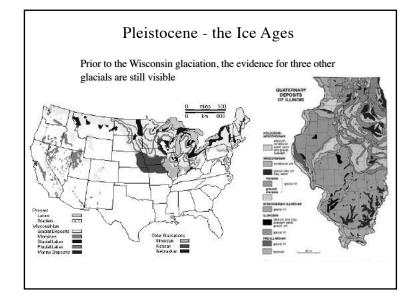
- In the Pleistocene, earth experienced intensification towards climatic cooling
- Culminated with a series of glacialinterglacial cycles
- North American flora and vegetation profoundly influenced by these "ice-age" events

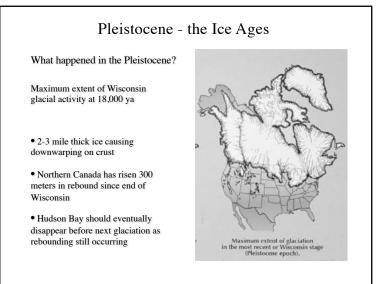




- In the Pleistocene, earth experienced intensification towards climatic cooling
- Culminated with a series of glacialinterglacial cycles
- North American flora and vegetation profoundly influenced by these "ice-age" events
- Wisconsin glaciation (last epoch) most important
- Assembly of flora and vegetation of most Great Lakes was during the late Pleistocene and Holocene - (18,000 years ago to present)

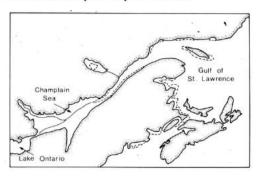
#### Pleistocene - the Ice Ages What happened in the Pleistocene? 18K ya • Holocene (Recent) - the present interglacial started ~10,000 ya Glacial GLOBAL • Wisconsin - the last glacial TEMPERATURE (Würm in Europe) occurred between 115,000 ya - 10,000 ya High HYPOTHETICAL Pulse RATES OF EXTINCTION & SPECIATION • Height of Wisconsin glacial activity (most intense) was 18,000 ya - most intense towards 80 the end of the glacial period Thousands yr B.P. Time -





#### What happened in the Pleistocene?


- slower earth rebound than ice melt
- St. Lawrence Seaway had major invasion of salt water almost into Great Lakes
- allow for coastal maritime species entry into Great Lakes?



## Pleistocene - the Ice Ages

#### What happened in the Pleistocene?


- up to 100 meter drop in sea level worldwide
- coastal plains become extensive
- continental islands disappeared and land bridges exposed



#### Pleistocene - the Ice Ages

#### What happened in the Pleistocene?

- up to 100 meter drop in sea level worldwide
- coastal plains become extensive




## Pleistocene - the Ice Ages

#### What happened in the Pleistocene?

- up to 100 meter drop in sea level worldwide
- coastal plains become extensive
- continental islands disappeared and land bridges exposed

Malaysia to Asia & New Guinea and New Caledonia to Australia



Present Level

100 m Level

#### What happened in the Pleistocene?

- up to 100 meter drop in sea level worldwide
- coastal plains become extensive
- continental islands disappeared and land bridges exposed

#### **Great Britain to Europe**





**Pre-Pleistocene connection** 

Late Pleistocene English Channel formation

#### Pleistocene - the Ice Ages

What happened in the Pleistocene?

#### Ice-free Areas in North America

- North America south of glaciers
- Beringia, much of Alaska, Siberia
- Coastal plains, steep coastlines of Pacific northwest
- Wisconsin Driftless Area never completely surrounded by ice



## Pleistocene - the Ice Ages

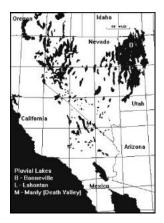
What happened in the Pleistocene?

Maximum extent of Wisconsin glacial activity at 18,000 ya

What was happening south of the glacial maxima?



## Pleistocene - the Ice Ages



- Jet stream (and moisture) deflected south of glaciers
- Large Pluvial Lakes formed later disappeared and formed salt flats or deserts
  - Lake Bonneville (300 m deep)
  - Lake Lahontan
  - Lake Manly




Lake Bonneville is now the Great Salt Lake in part

- Jet stream (and moisture) deflected south of glaciers
- Large Pluvial Lakes formed later disappeared and formed salt flats or deserts
  - Lake Bonneville (300 m deep)
  - Lake Lahontan
  - Lake Manly



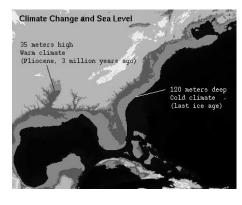
#### Pleistocene - the Ice Ages



- Jet stream (and moisture) deflected south of glaciers
- Large Pluvial Lakes formed later disappeared and formed salt flats or deserts
  - Lake Bonneville (300 m deep)
  - Lake Lahontan
  - Lake Manly

Lake Manly is now Death Valley - are the **generic** endemics to Death Valley of recent origin?

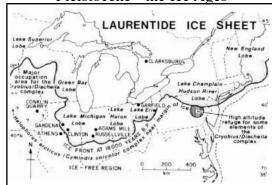
## Pleistocene - the Ice Ages



# What was happening south of the glacial maxima?

• Coastal plain (extensive) emerges on continental shelf with sea water drop

## Pleistocene - the Ice Ages



Wisconsin glaciation reached a climax at 18,000 years ago

**Tundra** conditions existed at the margins of ice lobes. *Dryas* (Rosaceae), *Helophorus arcticus* (water scavenger beetle), *Cymindis unicolor* (alpine ground beetle)

