APPENDIX D BIOPHYSICAL ASSESSMENT REPORT (Envirosphere Consultants Limited, 2020)

Environmental Assessment Registration Document:
Welshtown Quarry Expansion
Shelburne, Municipality of the District of Shelburne
Nova Scotia



Biophysical Assessment: Welshtown Quarry Expansion 10740 Upper Clyde Road, Welshtown, Shelburne County, Nova Scotia – PIDs 80106826, 80106875, 80106867 & 80106925

September 2020

Prepared for:

Dexter Construction Company Limited Bedford, Nova Scotia

Prepared by:

Envirosphere Consultants Limited P.O. 2906, Unit 5 – 120 Morison Drive Windsor, Nova Scotia BON 2TO Tel: (902) 798-4022 | Fax: (902) 798-2614 www.envirosphere.ca



P.O. 2906, Unit 5 – 120 Morison Drive Windsor, Nova Scotia B0N 2T0


Tel: (902) 798-4022 Fax: (902) 798-2614

Email: enviroco@ns.sympatico.ns.ca

www.envirosphere.ca

TABLE OF CONTENTS

Ta	ible of Conte	entsents	i			
1	Introduct	tion	1			
2	Informat	Information Sources				
3	Site Loca	Site Location and Study Area				
4	•					
	4.1 Phys	sical Environment	5			
	4.1.1	Climate and Winds	5			
	4.1.2	Topography and Geology	6			
	4.1.3	Air Quality, Noise & Light	9			
	4.1.4	Hydrology	10			
	4.1.5	Hydrogeology	15			
	4.1.6	Soils	15			
	4.2 Biol	ogical Resources and Habitat	16			
	4.2.1	Terrestrial Environment	16			
	4.2.2	Aquatic Environment	23			
	4.2.3	Water Quality	25			
	4.2.4	Wetlands	27			
	4.2.5	Fish & Fish Habitat	30			
	4.2.6	Birds	31			
	4.2.7	Mammals				
	4.2.8	Reptiles and Amphibians	35			
	4.2.9	Species at Risk	36			
	4.2.10	Natural Areas & Wilderness	43			
	4.3 Hun	nan Uses of the Environment				
	4.3.1	Mi'kmaq	44			
	4.3.2	Population and Economy				
	4.3.3	Water Supply and Residential Wells	46			
	4.3.4	Land Use	47			
	4.3.5	Hunting and Trapping	47			
	4.3.6	Forestry & Agriculture	48			
	4.3.7	Recreational, Commercial, and Mi'kmaq Fishing				
	4.3.8	Historical, Archaeological and Palaeontological Resources	49			
	4.3.9	Parks and Protected Areas	50			
	4.3.10	Recreational/Cultural Features	52			
	4.3.11	Residential Use	53			
	4.3.12	Commercial/Industrial Development	54			
	4.3.13	Tourism and Viewscape				
	4.3.14	Transportation	55			
5		nental Impacts, Significance, and Mitigation				
	5.1 Asse	essment Approach and Methods	56			
	5.2 Valu	ued Environmental Components	56			



5.	3 Soci	oeconomic Impacts	. 57
	5.3.1	Mi'kmaq	. 57
	5.3.2	Recreational Activities	. 57
	5.3.3	Tourism and Viewscape	. 58
	5.3.4	Recreational, Commercial & Mi'kmaq Fishing	. 58
	5.3.5	Archaeological/Cultural/Historical	. 58
	5.3.6	Economy, Land Use and Value	. 59
	5.3.7	Transportation	. 59
	5.3.8	Residential Use	. 59
	5.3.9	Commercial/Industrial Use	. 60
	5.3.10	Water Supplies and Residential Wells	. 60
	5.3.11	Parks and Protected Areas	. 60
	5.3.12	Resource Use—Forestry, Hunting & Trapping	. 60
5.	4 Biop	hysical Impacts—Impacts of the Project on the Environment	. 61
	5.4.1	Air Quality, Noise, and Light	. 61
	5.4.2	Groundwater	. 61
	5.4.3	Hydrology	. 62
	5.4.4	Water Quality	. 62
	5.4.5	Freshwater Aquatic Environments and Wetlands	. 63
	5.4.6	Terrestrial Environments	. 63
	5.4.7	Fish and Fish Habitat	. 63
	5.4.8	Flora and Fauna and Habitat	. 63
	5.4.9	Species at Risk	. 64
	5.4.10	Natural Areas & Wilderness	. 64
õ	Impacts of	of the Environment on the Project	. 64
7	Cumulati	ve Effects	. 72
3	Monitori	ng	. 72
9	Public Co	nsultation	. 72
10	Person	al Communications	. 73
11	Refere	nces	. 73
12	Limitin	g Conditions	. 75
_ist (of Figures	<u>:</u>	
igu	re 1. Proje	ect location shown on NTS 1:50,000 mapping (20P14)	2
		t-facing aerial view of Welshtown Quarry, spring 2020	
igu	re 3. View	of Welshtown Quarry, facing southeast, July 9, 2020.	3
_		of northwest corner of Welshtown Quarry, Spring, 2020	
_		xpile area on southeast end, July 9, 2020	
igu		ual precipitation and temperature cycle, Liverpool, Big Falls (1981-2010) (Canadian Clim	
		2019)	
_		st landscape at Welshtown Quarry, October 2019.	
		sted swamp in a topographic basin at Welshtown Quarry, June 2020ock formations in the vicinity of the Welshtown Quarry (Keppie 2000)	
−ıgu	ie 3. Bear	ock formations in the vicinity of the weishlown Quarry (kepple 2000)	٠ ک




Figure 10. Surficial geology of the study area. From Stea et al. (1992) and digital version (2016)..................9 Figure 11. Welshtown Quarry property is divided by two sub-watersheds: Birchtown Brook and Roseway Figure 12. Fern dominated ravine (left) that drains into sphagnum wetland with intermittent pools (center) and drains through a culvert under the main access road (right) located in the center of study area, Welshtown Quarry, June 24-26, 2020 & July 8, 2020......11 Figure 13. Red maple Swamp (left) and intermittent stream (center) that eventually drains into a hummocky wetland (right) at west end of study area, Welshtown Quarry, June 24-26, 2020 & July 8, Figure 14. Modeled surface water flow direction analysis for Welshtown Quarry. Arrows show modeled Figure 15. Intermittent and subterranean flows of the unnamed tributary located south of the study area where the stream comes the closest to the Welshtown Quarry, July 8, 2020.......14 Figure 16. Unnamed tributary that becomes well defined before flowing through a concrete culvert under Upper Clyde Road and entering the Roseway River, July 8, 2020.14 Figure 17. Annual pattern of surface water runoff in the vicinity of Welshtown. Roseway River flows Figure 18. Coniferous woodland with mosses dominating the forest floor (R. Newell, October 2019 botany Figure 19. Red Maple swamp (W4 in Figure 36). Cinnamon Fern (Osmundastrum cinnamomeum) occurs in foreground (R. Newell, October 2019 botany survey)......17 Figure 20. Mesic mixed woodland occurring at higher elevations (R. Newell, October 2019 botany survey). Figure 21. Mesic mixed forest located south of the existing quarry. Dense shrub layer (left) with sizeable boulders are thinly scattered throughout this area (and elsewhere on the property) are often moss and lichen-covered with occasional ferns and flowering plants (right) (R. Newell, October 2019 Figure 22. Rock outcrop and associated plant communities (R. Newell, October 2019 botany survey). .. 19 Figure 23. Extensive beds of reindeer lichens (Cladonia spp.) (whitish ground cover) occurring on rock outcrops (R. Newell, October 2019 botany survey).......20 Figure 24. Marshy part of a sphagnum basin swamp disturbed by a woods road (W8 in Figure 33) located near the east boundary of the study site and a boggy marsh habitat (W6 in Figure 33) (R. Newell, Figure 25. Golden-heather (Hudsonia ericoides) was observed primarily on rock outcrops during the fall Figure 26. Southern Twayblade (Neottia bifolia) in Red Maple swamp at west end of the survey area (R. Figure 27. Eastern Blue-eyed Grass (Sisyrinchium atlanticum) occurring along a damp, grown-in logging road in the upper east corner of the survey area (R. Newell, October 2019 botany survey). 23 Figure 29. Flow in ditch along access road at WS2, July 8, 2020. For location see Figure 32.24 Figure 30. Unnamed permanent stream 100 m south of the EA study area(left) and at Upper Clyde Road (right), July 8, 2020.......24 Figure 32. Locations for breeding bird and owl surveys (June 2020) and water sampling (July 8 to 9, 2020).





Figure 33. Wetlands at Welshtown Quarry
Figure 34. Spring pool located in the northeast part of the study site, July 9, 202028
Figure 35. Spring pool north of current quarry footprint, July 9 2020
Figure 36. Sphagnum swamp modified to a marsh / fen (W8 in Figure 33) by blocked downstream flow
Figure 37. Roseway River at Upper Clyde Road near outlet of the unnamed watercourse, looking downstream, July 8, 2020.
Figure 38. Important plant and lichen species found at the site during botany and lichen surveys 2020
Figure 39. Lichen species at risk critical habitat and iNaturalist observations in Shelburne County 39
Figure 40. Southwest Nova Biosphere Reserve (SNBR)
Figure 41. Parks and protected areas in the general vicinity of the Welshtown Quarry
Figure 42. The Islands Provincial Park located in Shelburne offers wooded campsites, an unsupervised beach and a boat launch (located approximately 2.5 km southeast of the Welshtown Quarry) 53
Figure 43. Local recreational beaches
List of Tables:
Table 1. Water quality measurements from surface waters located at the Welshtown quarry and within
the vicinity of Welshtown quarry. Site locations shown in Figure 32
Table 2. Wetlands, Welshtown Quarry Expansion. Locations shown in Figure 33. Approximate boundaries
and area within (and outside) the study area
Table 3. Bird species heard or observed during dawn point-count bird survey conducted June 9, 2020 between 0510 and 0825 hrs at the Welshtown Quarry study site. Survey locations shown in Figure 32)
Table 4. Birds potentially breeding in the Welshtown/Shelburne area of the Lower South Sore (Maritime
Breeding Bird Atlas-Online 2020)34
Table 5. Records of species of concern within a 5 km radius of Welshtown Quarry, Shelburne County Atlantic Canada Conservation Data Centre (ACCDC) Database, April 2020
Table 6. Provincially listed species of concern with potential to occur in the vicinity of the project site (~10 km). Nova Scotia Museum records (A. Cross, NS Museum, personal communications, 2020) 42
Table 7. Five-year summary of wildlife harvested in Shelburne County and Nova Scotia (NSDLF 2020) 47
Table 8. Valued Environmental Components (VECs) for Welshtown Quarry Expansion
Table 9. Potential interactions between project activities and operations and Valued Environmenta
Components (VECs) for Welshtown Quarry expansion
Table 10. Summary of impacts and mitigation on Valued Environmental Components, Welshtown Quarry
Expansion



1 Introduction

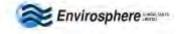
Dexter Construction Company Limited, Bedford, Nova Scotia (Dexter Construction), is proposing to expand an existing quarry in the vicinity of Welshtown, Shelburne County, Nova Scotia. The quarry is presently operating under an industrial approval for quarries less than four hectares in size; an approval to expand the quarry beyond the current size is required under the Environmental Assessment Regulations of the Nova Scotia Environment Act. Dexter Construction contracted Envirosphere Consultants Limited of Windsor, Nova Scotia, to prepare a biophysical and socio-economic overview and assessment of the expansion in support of the approval application. This report contains the results of the overview and assessment. It presents a description of the methodology and scope, existing environment, environmental effects, cumulative effects, discussion, and conclusions. The assessment provides a sufficient level of detail to ensure that all information necessary to allow adequate review of the project is provided; to demonstrate how the assessment was conducted; and to document the information on which the conclusions were based.

2 Information Sources

Information for the biophysical and socio-economic overview and assessment was collected from various sources, including interviews with representatives of the Nova Scotia Department of Lands and Forestry (NSDLF), Nova Scotia Department of Aquaculture and Fisheries (NS DAF), and Fisheries and Oceans Canada (DFO); contacts with organizations, businesses and individuals in Welshtown and the Town of Shelburne area; review of published information including soil surveys, reports on geology, archaeology (CRM 2020), and natural history (e.g. Natural History of Nova Scotia); use of relevant websites and databases (e.g. Nova Scotia Open Data Portal; DNR Significant Habitat and Wetland Databases, Atlantic Canada Conservation Data Centre, and Nova Scotia Museum of Natural History); and use of maps, digital data on land use and property ownership, aerial photos, and 1:50,000 topographic maps. Site visits and walkovers by project personnel were carried out on October 7, 2019 and June 24 – 26, 2020 (fall and late spring/early summer botany surveys); June 9, 2020 (owls and breeding birds); July 8 – 9, 2020 (site reconnaissance); September 11-12, 2020 (supplementary wetland survey); and September 13, 2020 (lichen survey). Key project personnel included Patrick Stewart (M.Sc.), Hayley Doyle (B.Sc. Environmental Science), and Heather Levy (B.Sc. Hons. Environmental Science) (background review, site reconnaissance, wetlands, water quality & fish habitat assessment); Ruth Newell, M.Sc. (botany survey); Nick Hill, Ph.D. (supplementary wetland survey); Tom Neily (lichens); and Mr. Fulton Lavender and Mr. Richard Hatch (bird surveys).

3 SITE LOCATION AND STUDY AREA

The Welshtown Quarry in Shelburne County is located on Upper Clyde Road, approximately 2 km northwest of the Town of Shelburne, at approximately UTM Zone 20, NAD83, Easting 310276 and Northing 4849985. The site is shown in Google Earth satellite imagery from May 10, 2020. The study area for the assessment is shown on Figure 1 and Map A-1, Appendix A. The quarry is shown in Figures 2 to 5. The proposed quarry expansion area (35.3 ha) will be located entirely within the EA study area.



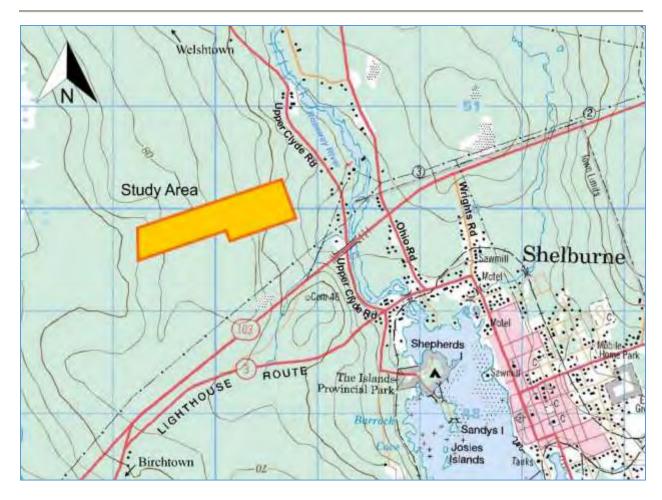


Figure 1. Project location shown on NTS 1:50,000 mapping (20P14).






Figure 2. West-facing aerial view of Welshtown Quarry, spring 2020.



Figure 3. View of Welshtown Quarry, facing southeast, July 9, 2020.







Figure 4. View of northwest corner of Welshtown Quarry, Spring, 2020.



Figure 5. Stockpile area on southeast end, July 9, 2020.



4 EXISTING ENVIRONMENT

4.1 PHYSICAL ENVIRONMENT

4.1.1 CLIMATE AND WINDS

The Welshtown Quarry study site is moderately exposed to winds originating from the ocean (located approximately 6 km from the Atlantic Coast) and has a low elevation 35 to 85 m. Proximity to the ocean leads to the occurrence of short cool summers and relatively mild, wet winters (Webb and Marshall 1999) while the climate also has inland influences leading to mild, early springs, cool summers and mild winters (Webb and Marshall 1999). Average daily temperatures are moderate^{1,} ranging from a low of -4.6 °C in January to 19.4°C in July and an annual average of 7.7°C (Canadian Climate Normals 2019 (Figure 6)). The area has a high annual average precipitation of 1486 mm (measured at Liverpool), about 12% coming as snow, mainly in January (Canadian Climate Normals 2019). Rain falls predominantly in March-April and secondarily in October-November. Extreme daily precipitation events can be expected, as in most parts of Nova Scotia, in particular due to a tendency for more extreme weather events to occur as a result of global climate change. Fog is common along the Atlantic Coast, associated with southerly winds, and is a major problem in coastal areas of Southwest Nova Scotia, particularly in summer (Environment Canada 2016). Wind patterns are similar to other locations on the south shore of Nova Scotia—generally strongest in winter, predominantly from the west to northwest (November-February), shifting to southwest in March and to south in April. Predominantly southwest winds in May to August-September shift back to the west to northwest for October to December (TDC Atlas 1991). In particular the site is potentially exposed to winds in strong north easterly gales which move along the Nova Scotia coast predominantly in winter.

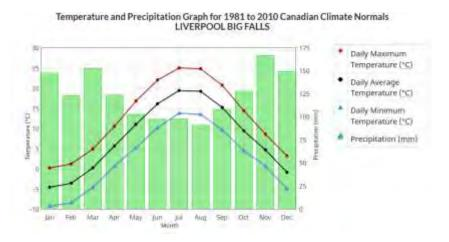
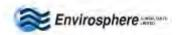


Figure 6. Annual precipitation and temperature cycle, Liverpool, Big Falls (1981-2010) (Canadian Climate Normals 2019).

¹ Climate conditions are measured at Liverpool, Big Falls, and summarized for 1981 to 2010 (Canadian Climate Normals 2019).



4.1.2 TOPOGRAPHY AND GEOLOGY

Landscape

The Welshtown Quarry and associated study area is located at the south edge of a bedrock plateau, with resulting steep slopes around it descending southeast, south and west. To the east from the existing quarry, the land slopes gradually to the Roseway River (see Figure 45). To the south, land slopes steeply to a table-like plateau with irregular drainage that supports peatlands, and with a moderate slope to the west. Uplands at the site are characteristically regenerated mixed forest stands with some characteristic older and taller and iconic species such as White Pine, and swales and basins occupied by forested swamps (Figures 7 and 8). Topography at the site mainly follows the bedrock surface, which is characterized by bedrock prominences, the highest reaching an elevation of approximately 85 m in the north central part, and contains swales and several basins 20 m or more in depth. The study area lacks drumlins which are characteristic of areas both east and west (NSDLF 2019).




Figure 7. Forest landscape at Welshtown Quarry, October 2019.

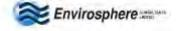





Figure 8. Forested swamp in a topographic basin at Welshtown Quarry, June 2020.

Bedrock Geology

The Welshtown Quarry is located over a geological contact between igneous granites of the Shelburne Pluton and the metamorphic Goldenville Formation (Figure 9). The eastern half of the study site is Goldenville Formation, one of two bedrock groups that makes up the Cambrian-Ordovician-aged Meguma Supergroup. The lower Goldenville Formation, which occurs under the eastern section of the site, is composed of grey, laminated or cross-laminated metasandstone (greywacke, quartzite), locally imbedded with metasiltstone and slate, containing coarse-grained metasandstone and conglomerate (White et al.



2001; Mallinson 1988; White 2012) (Figure 9). The western half of the site is underlain by the Shelburne Pluton, a granite intrusion through the Meguma Supergroup that occurred in Southwest Nova Scotia. At the site, these consist of Middle-Late Devonian monzogranite, one of the two main groups that make up the Shelburne Pluton (Rogers and Barr 1988).

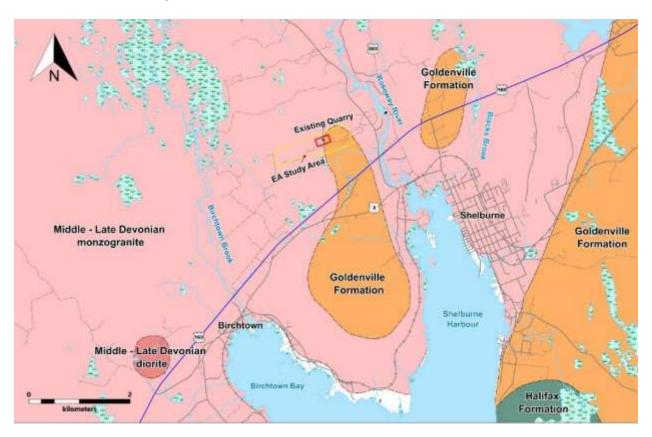


Figure 9. Bedrock formations in the vicinity of the Welshtown Quarry (Keppie 2000).

Surficial Geology

The Welshtown Quarry site is on a shallow till plain overlying a level to gradually sloping bedrock surface near the eastern end of the Shelburne Granite Plain (Davis and Browne 1997). Till is predominantly stony, sandy, and shallow, derived from local bedrock (Stea et al. 1992) (Figure 10). Bedrock exposures and boulders occur throughout the study area. Basins in bedrock with surface water accumulations have developed shallow peat deposits. The Shelburne Plain is characterized by poor drainage, shallow depth to bedrock, and hard pan development which leads to accumulation of surface water and development of peat (Davis and Browne 1997).

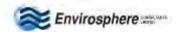





Figure 10. Surficial geology of the study area. From Stea et al. (1992) and digital version (2016).

4.1.3 AIR QUALITY, NOISE & LIGHT

The Shelburne area experiences moderate levels of artificial light, ambient noise, and moderate to high air quality. The Town of Shelburne is a major source of artificial light and would be seen as sky reflections from the quarry; ambient noise levels at the quarry reflect traffic along Highway 103, as well a lesser source from traffic and operations of the quarry; and air quality is expected to be good due to the rural location and predominantly forested setting.

Apart from light from the Town, house and yard lights as well as vehicle lights are the main sources of artificial light at the site. Residences along Upper Clyde Road near the site will contribute to light occurring at the site, though traffic traveling on Upper Clyde Road, are expected to be minor sources. Lights at the quarry, as well as 'skyshine' from operations when low cloud occurs, can probably be seen from Shelburne and offshore areas; however nearby residents of Upper Clyde Road interviewed noted that light from the quarry was not noticeable while it was in operation.

The Shelburne area is expected to have relatively high natural baseline air quality typical of areas with high percentage occurrence of natural landscape such as neighbouring forested wilderness areas, and also to open water such as the Atlantic Ocean on the south. Low levels of human activity, including vehicle traffic along Highway 103 and Upper Clyde Road, as well as that associated with quarry activities, have little impact on overall air quality at the site. Periodic dust and vehicle exhaust emissions from quarry



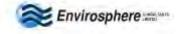
activities as well as regular residential vehicle traffic are the main contributors to particulates and exhaust emissions, which are expected to be at low levels.

The quarry and associated movement of trucks and equipment would continue to provide a minor and periodic source of noise in the area. Operations at the quarry are periodic in response to demand for product and are likely one of the main noise sources in the area. Blasting occurs typically one to two times per year; operation of a portable crusher and heavy equipment may take place periodically and temporarily add to noise levels when the quarry is in operation; a portable asphalt plant may operate at the site periodically; and trucks are used to transport product and move the portable equipment as required. Typical noise includes blasting and sounds from the crusher and other heavy equipment operations (e.g. motors, generators, back-up signals etc.). The scope of operations, including annual usage, for the quarry are not expected to change and ambient noise levels in general are expected to be localized. Due to the presence of other sources of noise and light, activities at the quarry are likely to be less noticeable than otherwise. All trucks leaving the site are required to follow Company best operational practices, as well as those established by Truckers Association of Nova Scotia (TANS) and the Nova Scotia Road Builders Association (NSRBA), to minimize emissions. Noise levels arising from the quarry in the future will continue to meet the limits established in the Pit and Quarry Guidelines and are expected to be consistent with those produced by the existing quarry operations at the site.

4.1.4 HYDROLOGY

The Welshtown Quarry is located on the divide between the 1EC-3 and 1EC-4 secondary watersheds that drain into the Roseway River on the east and Birchtown Brook to the west, respectively, and then into the Atlantic Ocean (Figure 11). Uplands have shallow to non-existent overburden and occasional bedrock exposures leading to rapid runoff after precipitation events down slopes or into intermittent watercourse channels or ravines, which are often dry. The lower portions of ravines support small, low-flowing watercourses. Basins and swales, however, accumulate water with overflow through some intermittent channels, and leading to development of pools and sphagnum moss and peat deposits. The west side of the Welshtown Quarry property drains into Birchtown Brook watershed while the eastern side drains into Roseway River watershed. Drainage down the south slope from the quarry enters a level plateau and disorganized drainage which supports an unnamed permanent watercourse that is a tributary to the Roseway River. This watercourse, although visible on Provincial mapping, is mainly subterranean and only occasionally visible at the surface.

Among the intermittent streams and flowages, as well as artificial drainage structures (i.e. ditches) found at the site, an intermittent stream in a small ravine crosses an access road in the center of the quarry property; and an intermittent stream flows west was found at the west end of the study site (Map A-4). The ravine for the first watercourse is formed by bedrock outcrops and drains into a small wetland (0.12 ha) (centre photo, Figure 12; Map A-4). The head of the ravine contained a wetland dominated by New York fern and occasional sphagnum moss, and was dry during the July survey. The wetland drains via a



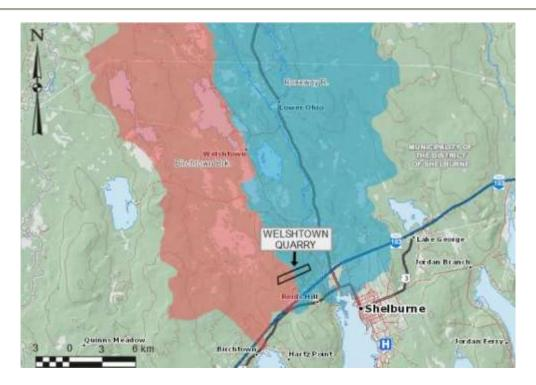
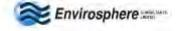


Figure 11. Welshtown Quarry property is divided by two sub-watersheds: Birchtown Brook and Roseway River.



Figure 12. Fern dominated ravine (left) that drains into sphagnum wetland with intermittent pools (center) and drains through a culvert under the main access road (right) located in the center of study area, Welshtown Quarry, June 24-26, 2020 & July 8, 2020.



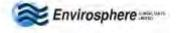
culvert under the access road (Figure 12) into a wetland on the south side of the road. At this point the watercourse does not have a defined channel and no flow through the culvert was observed at the time of the July survey. All the runoff is directed into the wetland and presumably leaves the site in groundwater or shallow, near-surface flow.

Another intermittent stream was identified at the west end of the study site, where it originated in a red maple basin swamp just north of the access road (Figure 13, Map A-4) and led northwest to a second swamp at the west property boundary (Figure 13) from which it drains towards Birchtown Brook.



Figure 13. Red maple Swamp (left) and intermittent stream (center) that eventually drains into a hummocky wetland (right) at west end of study area, Welshtown Quarry, June 24-26, 2020 & July 8, 2020.

An analysis of surface water drainage patterns conducted using a digital elevation model (DEM) developed from local contours² showed disorganized drainage, supporting the flow pattern observed in the field (Figure 14). The active quarry site drains predominantly east along the prevailing downgradient. Surface runoff from the quarry floor first drains east and then transitions toward the south, exiting at the southeast corner via ditches, eventually flowing into the woods off the property and disappearing subsurface. A first order watercourse shown on Provincial mapping at the site was subterranean, with flow visible sporadically at the base of rocky depressions (Figure 15). Due to the prevailing slope, the source of this watercourse is predominantly from the west, and would only be influenced by drainage from the extreme western end of the quarry expansion area. This off-site stream becomes well defined, however, and emerges as a surface feature southeast of the quarry before it meets the Roseway River (Figure 16). Surface water drainage from the southwest end of the active quarry site drains toward the



² The Multiple Flow Direction (MFD) method in ArcGIS's Raster Analysis tool box, was used to determine flow direction.

south and southwest where it enters a broad, low-lying peatland basin off the quarry property, which may drain to the unnamed tributary to the east. Some runoff also originates from precipitation reaching the outer slopes of berms and grubbings piles which surround the quarry and accumulates at the toe of slope, and also surface flow accumulates in ditches. In addition to surface water flow, some precipitation is expected to enter the water table by percolation through the quarry floor where it will continue to groundwater. Precipitation and associated surface and groundwater flows are expected to peak in the spring and winter periods with maximum flows estimated in May and December and minimum between July to September corresponding to the peaks in the regional runoff cycle (Figure 17).

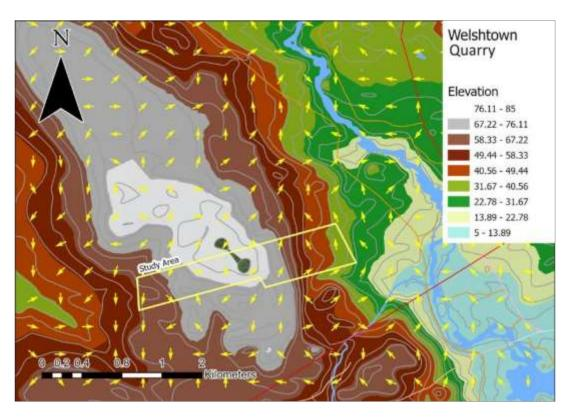


Figure 14. Modeled surface water flow direction analysis for Welshtown Quarry. Arrows show modeled flow direction.

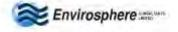




Figure 15. Intermittent and subterranean flows of the unnamed tributary located south of the study area where the stream comes the closest to the Welshtown Quarry, July 8, 2020.



Figure 16. Unnamed tributary that becomes well defined before flowing through a concrete culvert under Upper Clyde Road and entering the Roseway River, July 8, 2020.

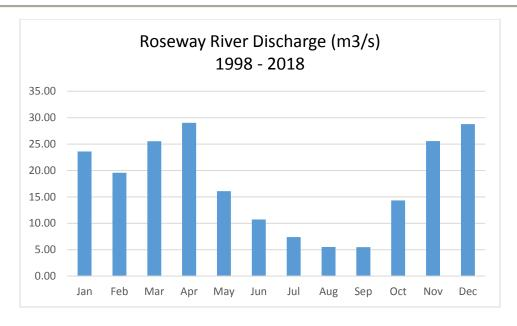


Figure 17. Annual pattern of surface water runoff in the vicinity of Welshtown. Roseway River flows measured at South Ohio, 1998 to 2018. Roseway River watershed area is 495 km².

4.1.5 HYDROGEOLOGY

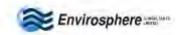
The site is underlain predominantly by igneous and metamorphic bedrock, and groundwater develops predominantly subsurface in cracks and fractures, on horizontal surfaces between strata in bedrock, and in till which is shallow at the site. The water table at the site is below the floor of the quarry based on current drainage characteristics at the site. The actual depth of the bedrock water table at the quarry site is not known, but it has not been encountered during previous quarry operations, and it is not anticipated that the quarry expansion will reach the bedrock water table.

Surficial and shallow groundwater flow is anticipated to mirror the topographic slope, which although disorganized, flows west at the west end of the study area, south to southeast in central areas of the study area, and east to southeast at the east end.

Precipitation reaching the quarry floor infiltrates the floor or leaves via ditches and outflows into the surrounding forest; while some is expected to enter groundwater as seepage through cracks and fractures. Some areas of the site have small surface accumulations of water retained above bedrock in local depressions, however this is retained surface water and not an expression of the groundwater table.

4.1.6 **S**OILS

The site is located on Gibraltar soils – yellowish brown to brown sandy loams that are prone to drying and are developed from till derived from granite. Topography is undulating with low hills and ridges, and soils are well drained to dry on the high areas (Cann et al. 1961). These soils prominently feature excessive amounts of granite stones and boulders littering the surface. The stoniness and imperfectly drained soils are limiting factors in land use and such soils are not suited for agriculture. Small areas are used for mixed farming and small pastures, but much of the area is forested and consists of pine, spruce, hemlock, birch



and maple. Areas that have been swept by fires and remain forest barren consist of blueberry, crowberry, sweet fern, lambkill and wire birch (Cann et al. 1961).

4.2 BIOLOGICAL RESOURCES AND HABITAT


4.2.1 TERRESTRIAL ENVIRONMENT

The site is forested with predominantly medium aged White Pine, Red Spruce, Red Oak and Large-tooth Aspen at the highest elevations, mainly in the north central parts of the site. White Pine, Red and Balsam Fir, and Red Maple occupy slopes which extend to the west, south and southeast. Bases of several northeast- to southwest-trending swales are located centrally in the site; a basin occupying part of the west end; and the lower slope southeast of the site, are dominated by Balsam Fir, Black Spruce and Red Maple, associated with sphagnum slope or sphagnum basin swamps (Figures 18 to 24). This type of landscape is classified as Pine Oak Hills and Hummocks (NSDLF 2019). Forests at the higher elevations are drier and prone to fire disturbance. Higher elevations are characterized by exposed bedrock and bedrock prominences.

The study site is located in southwestern Nova Scotia near the Atlantic Coast where the damp and cool environment leads to the development of mixed and coniferous forests dominated by Balsam Fir, with a mix of understory plants including Cinnamon Fern (*Osmundastrum cinnamomeum*), Bunchberry (*Cornus canadensis*), Inkberry (*Ilex glabra*) and Red Maple seedlings (*Acer rubrum*), which are common throughout much of coastal Nova Scotia. Low relief and gradual slopes over poorly-drained soil lead to a patchwork of forest communities the characteristics of which are related to elevation and drainage, favouring development of wetlands in many areas (Davis and Browne 1997) (Map A-4). The terrain is gently rolling with subdued ridges separating poorly drained swamps and bogs in small, poorly-drained depressions (CEAA 2014). Forests in the vicinity of the quarry have largely been harvested at one time or another, and consist of regenerated stands of various ages.



Figure 18. Coniferous woodland with mosses dominating the forest floor (R. Newell, October 2019 botany survey).




Red Maple swamps occur in several areas on the study site and are dominated by Red Maple (*Acer rubrum*), Balsam Fir (*Abies balsamea*) and Sphagnum moss. Common herbaceous species and shrubs in the wetter portions of wooded swamps include New York Fern (*Thelypteris noveboracensis*), Cinnamon Fern (*Osmundastrum cinnamomeum*), Black Huckleberry (*Gaylussacia baccata*), Sheep Laurel (*Kalmia angustifolia*), Goldthread (*Coptis trifolia*), and Starflower (*Lysimachia borealis*), with Sphagnum (*Sphagnum* spp.) forming the dominant ground cover.



Figure 19. Red Maple swamp (W4 in Figure 36). Cinnamon Fern (*Osmundastrum cinnamomeum*) occurs in foreground (R. Newell, October 2019 botany survey).

Higher elevations on the property generally support patches of dry (mesic) woodland (Figure 18), with a mix of harvested stands – consisting of regenerated stands of various ages— and some apparently undisturbed. Dominant tree species include Balsam Fir (Abies balsamea), Red Maple (Acer rubrum), Red Oak (Quercus rubra), Red Spruce (Picea rubens), and White Pine (Pinus strobus) with Large-toothed Aspen (Populus grandidentata) and White Birch (Betula papyrifera) less common. Interspersed between the higher elevations are occasional small, low, damp, sphagnous areas often with dense patches of Cinnamon Fern (Osmundastrum cinnamomeum) (Figure 19). Other common species within the shrub layer include Black Huckleberry (Gaylussacia baccata), Witch-hazel (Hamemelis virginiana), Bayberry (Morella pensylvanica), Inkberry (Ilex glabra), Chokeberry (Photinia sp.) and Sheep Laurel (Kalmia angustfolia). Ground vegetation includes Starflower (Lysimachia borealis), Wintergreen (Gaultheria procumbens), Indian Cucumber-root (Medeola virginiana), Bracken (Pteridium aquilinum) and Wild Sarsaparilla (Aralia




nudicaulis). Some areas have dense shrub cover with sizeable boulders scattered throughout (Figures 20 and 21).



Figure 20. Mesic mixed woodland occurring at higher elevations (R. Newell, October 2019 botany survey).



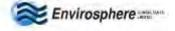
Figure 21. Mesic mixed forest located south of the existing quarry. Dense shrub layer (left) with sizeable boulders are thinly scattered throughout this area (and elsewhere on the property) are often moss and lichen-covered with occasional ferns and flowering plants (right) (R. Newell, October 2019 botany survey).



Small exposed rock outcroppings occur locally (Figures 22 and 23), with commonly-occurring shrub species including Black Huckleberry (*Gaylussacia baccata*), Lowbush Blueberry (*Vaccinium angustifolium*), Sheep Laurel (*Kalmia angustifolia*) and Bayberry (*Morella pensylvanica*). These areas also supported various low shrubs ("subshrubs") including several that were not observed elsewhere on the property including Golden-heather (*Hudsonia ericoides*) and Broom Crowberry (*Corema conradii*). Tree species on rock outcrops include Wire Birch (*Betula populifolia*), Red Oak (*Quercus rubra*), Red Spruce (*Picea rubens*) and White Pine (*Pinus strobus*), all of which are stunted, likely the result of limited soil and moisture. Various reindeer lichens (*Cladonia* spp.) are abundant on these outcrops (Figures 22 and 23).



Figure 22. Rock outcrop and associated plant communities (R. Newell, October 2019 botany survey).







Figure 23. Extensive beds of reindeer lichens (*Cladonia spp.*) (whitish ground cover) occurring on rock outcrops (R. Newell, October 2019 botany survey).

Small marshes and occasional damp sphagnous areas occasionally occurred across from or directly beside woods trails through the property (Figure 24). Disturbance and alteration of drainage associated with the construction of the trails may have led to the formation of these habitats, which are dominated by Cinnamon Fern (Osmundastrum cinnamomeum) and Black Huckleberry (Gaylussacia baccata), with occasional Steeplebush (Spiraea tomentosa), Atlantic Sedge (Carex atlantica), Canada Manna Grass (Glyceria canadensis), Common Woolly Bulrush (Scirpus cyperinus), Red Maple (Acer rubrum), Black Spruce (Picea mariana), Soft Rush (Juncus effusus), and Woodland Rush (Juncus subcaudatus) in the



various wetlands. A mix of native and exotic vascular plant species occurs in other dryer areas along the edges of woods trails as well as directly on the trails themselves. Commonly-occurring species in these areas observed during botany surveys include: Green Alder (*Alnus alnobetula ssp. crispa*), Sweetfern (*Comptonia peregrina*), Wire Birch (*Betula populifolia*), Pinweed (*Lechea intermedia*), Pearly Everlasting (*Anaphalis margaritacea*), Calico Aster (*Symphyotrichum lateriflorum*), Downy Goldenrod (*Solidago puberula*), Rough Bentgrass (*Agrostis scabra*), Canada St. John's-wort (*Hypericum canadense*), Poverty Grass (*Danthonia spicata*) and Fall Dandelion (*Leontodon autumnalis*).



Figure 24. Marshy part of a sphagnum basin swamp disturbed by a woods road (W8 in Figure 33) located near the east boundary of the study site and a boggy marsh habitat (W6 in Figure 33) (R. Newell, October 2019 botany survey).

The study area supports a comparatively diverse plant community, with 88 species recorded during botany surveys conducted in October 2019 and June 2020 (Appendix B). Four plant species of conservation concern were found during the surveys ³, but most did not occur in the proposed expansion area. These included Golden-heather, which was primarily restricted to rock outcroppings on the property and was relatively common in this particular habitat (listed as imperiled, S2) (Figure 25); Woodland Rush (listed as vulnerable, S3) was observed at one site; Southern Twayblade (Figure 26) (listed as a Vulnerable, S3) was found only in a Red Maple Swamp located at the west end of the property. Eastern Blue-eyed Grass (Figure 27) was observed along an overgrown logging road in the northeast corner of the survey and expansion area (listed as vulnerable to apparently secure, S3S4). The lichen *Fucscopannaria leucosticta* (S2/S3 status) was found near the south edge of the study area, but its location is not within the proposed expansion area of the quarry (Figure 38). Several other lichens with S3 status were also found at the site (Figure 38).

³ No species at risk (i.e. listed under federal or provincial legislation) were encountered in the study area.






Figure 25. Golden-heather (*Hudsonia ericoides*) was observed primarily on rock outcrops during the fall survey (R. Newell, October 2019 botany survey).



Figure 26. Southern Twayblade (*Neottia bifolia*) in Red Maple swamp at west end of the survey area (R. Newell, June 2020 botany survey).






Figure 27. Eastern Blue-eyed Grass (*Sisyrinchium atlanticum*) occurring along a damp, grown-in logging road in the upper east corner of the survey area (R. Newell, October 2019 botany survey).

4.2.2 AQUATIC ENVIRONMENT

The study site is located on a well-drained to dry headwater upland plateau where limited surface water can accumulate. The only surface water drainage features on site are flowages and intermittent streams originating around the margin of the plateau with no permanent, first-order streams on site. Flowages occur in the form of small ponds and channels and between rocks and outcrops along artificial structures such as roads. These flowages onsite are typically intermittent with occasional subterranean flows that move downslope (Figure 28). Several spring pools were identified in the northeast part of the study area (Figure 36, Map A-4). These deep pools were sporadic in the area and have formed in depressions where runoff accumulates on level surfaces during high runoff events.



Figure 28. Unnamed intermittent stream at WS1, July 8, 2020. For location see Figure 32.







Figure 29. Flow in ditch along access road at WS2, July 8, 2020. For location see Figure 32.

An unnamed, first order stream identified on Provincial NTS mapping is located in the vicinity of the study area about 100 m to the south (Figure 32, Map A-4). It sharply turns away from the quarry property toward the southeast and eventually drains into the Roseway River. The stream is small, typically less than 0.50 m in width and 10 cm deep near the quarry property (Figure 30) and widens as it nears the Roseway River



Figure 30. Unnamed permanent stream 100 m south of the EA study area(left) and at Upper Clyde Road (right), July 8, 2020.



(Figure 30). In the upper reaches near the quarry, bottom types range from sand to boulder and peat, with a high proportion of woody debris. The stream passes through a culvert at the Upper Clyde Road before it joins the Roseway River. Water quality of surface water that was sampled during the July site visit was high, showing high oxygen, low TSS and moderate pH (Table 1).

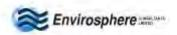
4.2.3 WATER QUALITY

Water quality measurements were made during the July 8 and 9, 2020 field survey at several locations, including: an intermittent stream at the west end of the study area (WS1); a ditch on the east end (WS2), Figure 32); in surface water in an artificial depression (WS3) (Figure 31; Map A-4); and in an unnamed tributary to the Roseway River south of the study area (WS4; Map A-4). A fifth site (WS5) represented water quality down gradient from the site, but with potential impact from the adjacent Upper Clyde Road. Overall, surface water quality at the Welshtown Quarry site is good. Surface waters sampled at WS1 and WS4 were typical of relatively undisturbed natural environments in upper watershed areas of southwestern Nova Scotia. WS2, WS3 represented water quality in disturbed parts of the site. Sites WS2 and WS5 were both collected near culverts under the main access road on the quarry site and the Upper Clyde Road, respectively, and showed high dissolved oxygen levels. Site WS3, an artificial surface water accumulation with no inlets or outlets also had high water quality. Conditions were typical of standing, shallow water bodies, and tadpoles were present, indicating use by local frog species.

Table 1. Water quality measurements from surface waters located at the Welshtown quarry and within the vicinity of Welshtown quarry. Site locations shown in Figure 32.

	July 8, 2020					
Site Location & Date	Welshtown Quarry			Welshtown Quarry Vicinity		
	WS1	WS2	WS3	WS4	WS5	
Site Description	Unnamed stream on west end of study site.	Drainage Ditch	Surface Water Accumulation	Unnamed tributary to Roseway River South of study site	Unnamed tributary to Roseway River, Upper Clyde Road	
Temperature °C	12.7	17.4	21.8	13.3	15.2	
Dissolved Oxygen (mg/L) Dissolved Oxygen (% saturation)	5.7	8.0	3.3	4.8	10.2	
	52.9	85.5	35.1	46.5	99.3	
Conductivity (μs/cm)	0	35.8	24.8	28.9	83.0	
Specific Conductivity (25°) (μs/cm)	0	42.2	26.4	37.4	101.1	
рН	4.5	6.0	6.3	6.5	6.2	
TSS (mg/L)	4.0	1	16.0	9.0	<0.5	
Colour	Clear, pale yellow-brown	Clear, pale yellow-brown	Clear, very pale yellow	Clear, pale yellow	Clear, pale yellow-brown	
Sample Time	11:08 AM	6:44 PM	6:50 PM	6:15 PM	6:58 PM	

1. Heavy growth of filamentous algae precluded TSS measurement. Note: TSS = Total Suspended Solids.




These surface waters showed moderate to high oxygen levels, slightly acidic conditions characteristic of headwaters, low conductivities, and generally low suspended sediment levels. Surface waters at the unnamed tributary to Roseway River showed high dissolved oxygen, and higher conductivity than the other streams, as expected due to its position lower in the watershed. pH levels were within guideline ranges for the protection of freshwater aquatic life at site WS4 while dissolved oxygen levels were acceptable at site WS1 (CCME 1999)(Table 1).



Figure 31. Surface water accumulation (WS3), July 8, 2020



Figure 32. Locations for breeding bird and owl surveys (June 2020) and water sampling (July 8 to 9, 2020).



4.2.4 WETLANDS

Wetlands are areas of land that are periodically or permanently flooded and support particular types of vegetation which are adapted to life in such environments. Types of wetlands occurring at the site are predominantly sphagnum slope swamps, small and large sphagnum basin swamps, and spring pools or ponds⁴. In places, modified forms of these types occur, where forest overstorey has been removed, drainage has been blocked by roads and altered by use of logging equipment, prior to current quarry operations.

In the higher elevation plateau and on higher slopes predominantly in the northeast section of the site, several small sphagnum swamps have developed in shallow swales and small basins (Figure 33; Map A-4). Some have been disturbed by logging equipment and road construction. Spring ponds (small openings between bedrock and boulders with standing water) also occur here. These develop various vegetation types ranging from shrubs to sphagnum around the margins. Treed slope swamps occur at lower elevations near the base of slopes in the south central part of the study area where drainage is

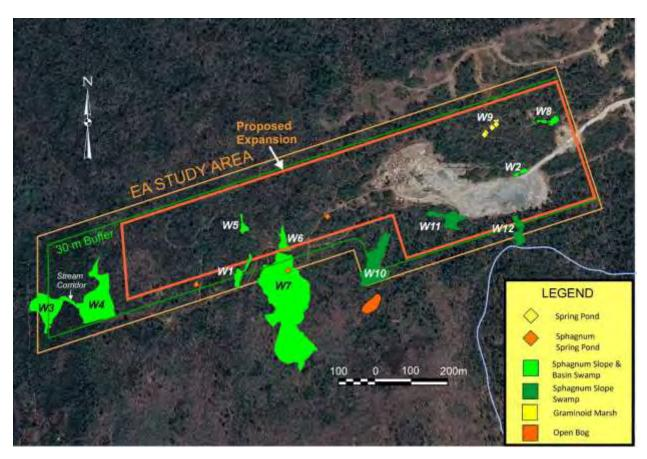



Figure 33. Wetlands at Welshtown Quarry.

⁴ National Wetland Working Group. 1997. The Canadian Wetland Classification System.



predominantly south and southeast; and along the southwest slope at the west end of the study area. Slope swamps grade into treed sphagnum basin swamps. This complex occurs in two deep swales on the west central part of the site; and at the west end of the site; and a large basin swamp complex is found at the extreme west end of the proposed expansion area. Wetlands in the study area are shown in Figures 34 to 36 and on Map A-4 and summarized in Table 2.



Figure 34. Spring pool located in the northeast part of the study site, July 9, 2020.



Figure 35. Spring pool north of current quarry footprint, July 9 2020.

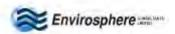





Figure 36. Sphagnum swamp modified to a marsh / fen (W8 in Figure 33) by blocked downstream flow.

Table 2. Wetlands, Welshtown Quarry Expansion. Locations shown in Figure 33. Approximate boundaries and area within (and outside) the study area.								
Identification	Area (ha)	Wetland Type and Comments						
W1	0.12	Slope swamp basin swamp						
W2	0.04	Disturbed basin swamp						
W3	0.43 (0.07)	Sphagnum basin swamp and slope swamp						
W4	0.91	Sphagnum slope swamp / maple basin swamp						
W5	0.06	Basin swamp slope swamp marsh fen						
W6	0.12	Disturbed basin swamp marsh						
W7	0.40 (2.42)	Treed basin swamp						
W8	0.01	Graminoid Marsh						
W9	0.03	Disturbed Sphagnum Graminoid Swamp / Marsh						
W10	0.57	Sphagnum slope swamp						
W11	0.23	Sphagnum basin & slope swamp						
W12	0.09 (0.06)	Sphagnum slope swamp						



4.2.5 FISH & FISH HABITAT

No fish habitat occurs at the site—there are no streams or water bodies which could support fish. Watercourses at the site are all shallow, intermittent and occasionally subterranean and unconnected with fish-bearing waters. No direct runoff from the working area of the quarry enters ditches or ravines, which could impact directly on local fish habitat (e.g. Roseway River) (Figure 37). The unnamed tributary to the Roseway River nearest to the quarry (approximately 100 m from the south boundary of the study area) was intermittent and subterranean and therefore was not accessible or suitable for fish (Figure 38). This tributary eventually becomes more defined as it nears the Roseway River, although there, it is not accessible by fish due to a hanging culvert under Upper Clyde Road. The Roseway River system supports Brook Trout, and possibly Atlantic salmon in addition to other freshwater fish typical of the area, including Yellow Perch, and the introduced Chain Pickerel and Smallmouth Bass (NSDFA 2020).



Figure 37. Roseway River at Upper Clyde Road near outlet of the unnamed watercourse, looking downstream, July 8, 2020.







Figure 30.Outlet of culvert of unnamed tributary at Upper Clyde Road and Roseway River, July 8, 2020.

4.2.6 BIRDS

Birds are important in the ecosystem in the vicinity of the Welshtown Quarry. Breeding birds observed during the site survey are summarized in Table 3. One hundred species of birds have been recorded as potentially breeding in the study area (Maritimes Breeding Bird Atlas 2019, Lower South Shore Region 18, Table 4), but additional species may breed at the site from time to time. There were no rare species in Nova Scotia (listed federally or provincially) observed or heard at any of the sites during bird surveys, although a Red-Breasted Nuthatch, a species with vulnerable status in the province of Nova Scotia, was present at one site during bird surveys. Two Important Bird and Biodiversity (IBA) Areas (NS017 South Shore (Roseway to Baccaro) and NS004 South Shore (Port Joli sector)) occur approximately 15 km southeast and northeast respectively⁵.

Habitat types in and around the study site include a mixture of forest types consisting of Red Maple, Black Spruce, Red Spruce, and White Pine as leading forest species. Surveys at the site included: a site walkover, a night owl survey and ten-minute dawn point-count surveys at seven sites on June 9, 2020 (Figure 32). A night survey for owls (0300 hrs to 0500 hrs) (observation sites shown in Figure 32) identified four Barred Owls in the approximate study area; one Saw Whet Owl in the distance; and four Barred Owls north of



⁵ The *Important Birdlife and Biodiversity Areas Program Canada* (IBA) is a joint project of Bird Studies Canada and Nature Canada coordinated by BirdLife International.

the site. Thirty-two (32) species of birds were heard in the dawn survey, through 10-minute point counts from 0510 to 0825 hrs (Table 3).

The most common and abundant species at the study site observed in the point-count survey were Magnolia Warbler and Hermit Thrush, which occurred in all habitat types and were moderately abundant (5.3 and 5.8 per site per 10-min, respectively); however American Robin, Palm Warbler, Common Yellowthroat and Ovenbird also occurred at all sites, though in lower numbers (Table 3).

Relatively high abundances of several species, and highest number of species overall were observed at the softwood dominant Site 7 (19 species) (Table 3, Figure 32), where important species included Swainson's Thrush, Hermit Thrush, Magnolia Warbler, American Robin, Common Yellow Throat, Blackand-white Warbler and Ovenbird (Table 3). All birds were expected based on the Maritimes Breeding Bird Atlas (2019) records for the area.

Table 3. Bird species heard or observed during dawn point-count bird survey conducted June 9, 2020 between 0510 and 0825 hrs at the Welshtown Quarry study site. Survey locations shown in Figure 32).

Bird Species	Pine, Red Bir	White d Spruce, rch 1 & 3)	Mixed Red Spruce, Black Spruce, Red Maple, Trembling Aspen (Sites 4, 5 & 8)		Spruce Spruc Maple, T Asp	d Red e, Black e, Red rembling pen e 7)	and Wh	ed Maple lite Pine e 9)	Mixed Red Spruce, Red Maple, Trembling Aspen (Site 6)	
	Number of sites	Average /10 mins	Number of sites	Average /10 mins	Number of sites	Average /10 mins	Number of sites	Average /10 mins	Number of sites	Average / 10 mins
Passeriformes (Song	birds)		_	_	_	_				
Alder Flycatcher	2	2.0	0	0.0	0	0.0	0	0.0	0	0.0
American Crow	0	0.0	2	0.7	1	1.0	1	1.0	1	1.0
American Robin	2	1.5	3	4.0	1	2.0	1	2.0	1	2.0
Black-and-white Warbler	1	1.5	1	1.7	1	4.0	1	2.0	1	2.0
Black-capped Chickadee	1	0.5	1	1.0	1	2.0	0	0.0	1	2.0
Black-throated Blue Warbler	0	0.0	2	0.7	0	0.0	0	0.0	0	0.0
Black-throated Green Warbler	0	0.0	0	0.0	1	1.0	0	0.0	0	0.0
Blue-headed Vireo	1	0.5	3	1.3	1	1.0	0	0.0	1	3.0
Blue Jay	1	0.5	0	0.0	0	0.0	1	2.0	0	0.0
Cedar Waxwing	0	0.0	0	0.0	0	0.0	1	2.0	0	0.0
Common Yellowthroat	2	1.5	3	1.7	1	5.0	1	2.0	1	2.0
Dark-eyed Junco	2	1.5	0	0.0	1	1.0	1	2.0	0	0.0
Golden-crowned Kinglet	0	0.0	2	1.0	1	3.0	0	0.0	1	2.0
Hermit Thrush	2	2.0	3	3.3	1	19.0	1	3.0	1	10.0

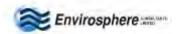


Table 3. Bird species heard or observed during dawn point-count bird survey conducted June 9, 2020 between 0510 and 0825 hrs at the Welshtown Quarry study site. Survey locations shown in Figure 32).

			Mixe	d Red	Mixe	d Red					
	Mixed	White		, Black	_	e, Black			Mixed Red Spruce, Red Maple, Trembling		
	Pine, Red	d Spruce,		e, Red		e, Red		ed Maple			
		rch		rembling		rembling		ite Pine			
Bird Species		1 & 3)	1	oen		oen	(Sit	e 9)	Aspen		
·	(0.000	_ ~ ~ ,	(Sites 4, 5 & 8)		(Sit				(Site 6)		
	Niahan	Average	Number	Average		Average	Niahan	Average	Ni	Average	
	Number of sites	/10	of sites	/10	Number of sites	/10	Number of sites	/10	Number of sites	/ 10	
	mins		OI SILES	mins	OI SILES	mins	OI SILES	mins	OI SILES	mins	
Magnolia Warbler	2	7.0	3	3.3	1	6.0	1	8.0	1	4.0	
Mourning Warbler	0	0.0	0	0.0	1	2.0	0	0.0	1	2.0	
Northern Parula Warbler	0	0.0	1	0.3	0	0.0	1	1.0	1	1.0	
Ovenbird	2	3.0	3	4.0	1	4.0	1	3.0	1	2.0	
Palm Warbler	2	4.0	2	4.0	0	0.0	1	3.0	1	3.0	
Purple Finch	1	0.5	0	0.0	1	1.0	0	0.0	0	0.0	
Red-breasted											
Nuthatch	0	0.0	0	0.0	1	2.0	0	0.0	0	0.0	
Red-eyed Vireo	2	2.5	3	1.0	0	0.0	1	1.0	1	2.0	
Scarlet Tananger	0	0.0	1	0.3	0	0.0	0	0.0	0	0.0	
Swainson's Thrush	1	0.5	3	2.3	1	20.0	1 1.0		1	5.0	
Tree Swallow	1	1.0	0	0.0	0	0.0	0	0.0	0	0.0	
White-throated Sparrow	2	4.0	0	0.0	0	0.0	0	0.0	0	0.0	
Yellow-rumped Warbler	1	0.5	2	0.7	0	0.0	0	0.0	0	0.0	
Gaviiformes (Loons)											
Common Loon	0	0.0	1	0.3	1	1.0	0	0.0	1	1.0	
Strigiformes (Owls)											
Barred Owl	0	0.0	0	0.0	1	1.0	0	0.0	0	0.0	
Piciformes (Woodpe	eckers)	1		1		1	1				
Hairy Woodpecker	0	0	1	0.3	0	0.0	1	2.0	0	0.0	
Northern Flicker	0	0	2	0.7	0	0.0	0	0.0	0	0.0	
Yellow-bellied	0	0	1	0.3	1	1.0	0	0.0	0	0.0	
Sapsucker	0	0	1	0.3	1	1.0	0	0.0	0	0.0	
SUMMARY											
AVERAGE		_									
ABUNDANCE PER	34	1.5	33	3.0	77	7.0	35	5.0	44	1.0	
SITE TOTAL SPECIES IN											
TOTAL SPECIES IN HABITAT	1	7	1	6	1	9	1	.5	1	.6	
AVERAGE											
NUMBER OF SPECIES PER SITE	14	1.0	14	14.3 19.0			15	5.0	16.0		




Table 4. Birds potentially breeding in the Welshtown/Shelburne area of the Lower South Sore (Maritime Breeding Bird Atlas-Online 2020).

Swans, Geese & Ducks (Anseriformes: Anatidae)

Wood Duck ‡ Mallard
American Black Duck Common Eider §

Pheasants, Grouse and Turkeys (Galliformes, Phasianidae)

Ruffed Grouse Ring-necked Pheasant

Loons and Grebes (Gaviidae and Podicipedidae)

Common Loon

Storm-Petrels, Cormorants, Wading Birds (Hydrobatidae, Phalacrocoracidae, Ardeidae)

Double-crest Cormorant §

Hawks & Falcons (Falconiformes: Accipitridae, Falconidae)

Osprey Red-tailed Hawk
Northern Harrier American Kestrel
Sharp-shinned Hawk Merlin ‡

Broad-winged Hawk

Shorebirds

Sandpipers & Snipes (Charadriiformes, Scolopacidae)

Spotted Sandpiper Wilson's Snipe
Willet American Woodcock

Gulls, Terns, Kittiwake (Charadriiformes, Laridae)

Herring Gull § Great Black-backed Gull §

Pigeons & Doves (Columbiformes: Columbidae)

Rock Pigeon Mourning Dove

Owls (Strigiformes)

Barred Owl North Saw-whet Owl

Long-eared Owl †

Swifts (Apodiformes, Apodidae) and Hummingbirds (Apodiformes, Trochilidae)

Common Nighthawk † Ruby-throated Hummingbird

Chimney Swift †

Kingfishers (Coraciiformes, Alcedinidae)

Belted Kingfisher

Woodpeckers (Order Piciformes, Picidae)

Yellow-bellied Sapsucker

Downy Woodpecker

Hairy Woodpecker

Pileated Woodpecker

Songbirds (Passeriformes)

Olive-sided Flycatcher † American Redstart Eastern Wood-Pewee Cape May Warbler ‡ Alder Flycatcher Northern Parula Least Flycatcher Magnolia Warbler **Great Crested Flycatcher Bay-breasted Warbler** Eastern Kingbird Blackburnian Warbler Blue-headed Vireo Yellow Warbler Red-eyed Vireo Chestnut-sided Warbler Black-throated Blue Warbler **Gray Jay** Blue Jay Palm Warbler

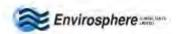


Table 4. Birds potentially breeding in the Welshtown/Shelburne area of the Lower South Sore (Maritime Breeding Bird Atlas-Online 2020).

American Crow Common Raven Tree Swallow Cliff Swallow § **Barn Swallow** Black-capped Chickadee **Boreal Chickadee Red-breast Nuthatch** White-breast Nuthatch ‡ **Brown Creeper** Winter Wren Golden-crown Kinglet Ruby-crown Kinglet Veery Swainson's Thrush Hermit Thrush American Robin **Gray Catbird European Starling** Cedar Waxwing Ovenbird

Nashville Warbler

Common Yellowthroat

Yellow-rumped Warbler Black-throated Green Warbler Wilson's Warbler **Chipping Sparrow** Savannah Sparrow Nelson's Sh.-tail Sparrow Fox Sparrow Song Sparrow Swamp Sparrow White-throat Sparrow Dark-eyed Junco Northern Cardinal ‡ Indigo Bunting ‡ Red-wing Blackbird Common Grackle Purple Finch House Finch † Red Crossbill † Pine Siskin American Goldfinch **Evening Grosbeak** White-winged Crossbill

This list includes all species found during the Maritimes Breeding Bird Atlas (1st atlas: 1986-1990, 2nd atlas: 2006-2010) in the region #18 (Lower South Shore).

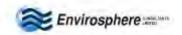
Rare/Colonial Species Report Forms should be completed for species marked: § (Colonial), ‡ (regionally rare), † (rare in the Maritimes) or x (rare in the Maritimes, documentation only required for confirmed records). Current as of 2/07/2019. 20 QR17 & 20QR18

4.2.7 MAMMALS

Various large and small mammal species, including game and furbearing species, are found in Shelburne County and may occur at the quarry site. Mammals expected to occur regularly or occasionally reflect the communities typical of the dominant terrestrial habitat in the surrounding area, which includes coniferous and mixed forest. White-tailed Deer, Snowshoe Hare, and Eastern Coyote occur in the general vicinity of the quarry, and occasional scat and sign were observed at the site on July 8 – 9, 2020. Moose and Canada Lynx (both provincially listed as Endangered) are known to occur in the general area of the study site. Other species likely to occur in the general area include carnivores such as American Fisher; as well as rodents and small mammals including foxes (Red Fox) and bats (Little Brown Myotis – federally and provincially listed as Endangered) (iNaturalist 2020; ACCDC 2020). Bat populations are diminished at present due to the White Nose Syndrome in North America. Some of the rocky outcrops at the study site may provide roosting areas for mammals although overwintering is unlikely.

4.2.8 REPTILES AND AMPHIBIANS

Some of the common Nova Scotian amphibians and reptiles are expected to occur at the site although there is little open water habitat present. The small ponds and intermittent streams and adjacent riparian areas likely support amphibian species such as Leopard Frog, Wood Frog, Green Frog, Pickerel Frog,




American Toad, Spring Peeper and salamanders (e.g. Red-spotted newt, Eastern Redback Salamander). An uncommon species, Four-toed Salamander has been observed within 11 km of the study site (ACCDC 2020; Nova Scotia Museum 2020). The species breeds in sphagnum mosses associated with pools; however such habitats at the site are likely too small, fragmented and isolated for the species to occur here. Tadpoles of unidentified amphibians were observed a surface water accumulation at the east end of the quarry (WS3, Figure 32). Lands around the quarry will support snakes, including the Eastern Garter Snake and Eastern Smooth Green Snake. Habitat is not present at the site for species of conservation concern such as Wood Turtle or Snapping Turtle, although have both been observed recently within 7 km of the study site. (ACCDC 2020; iNaturalist 2020). Small pits where rock and peat have been removed in previous times have formed both temporary and permanent ponds and would be suitable habitat for amphibians.

4.2.9 SPECIES AT RISK

Background: Species at Risk are plants or animals whose existence is threatened, or which are in danger of being threatened, by human activities or natural events. The Canadian Committee on the Status of Endangered Wildlife in Canada (COSEWIC) presently recommends species to be listed for legal federal protection under the federal *Species at Risk Act* (SARA). At the provincial level, the Nova Scotia Species at Risk Working Group completes assessments and recommendations for a species' status. Nova Scotia maintains a list of legally protected species under the *Nova Scotia Endangered Species Act*. A third status list is the *Nova Scotia General Status of Wild Species*, which is a provincial system used as a "first-alert tool" for identifying and prioritizing species potentially at-risk and does not provide legal protection. General status rankings are assigned by a provincial General Status Species Assessment process based on expert scientific evaluation of a set of criteria. Species listed as "Red" (any species known to be, or believed to be, at risk), and "Yellow" (any species known to be, or believed to be, particularly sensitive to human activities or natural events) are considered priority species. Species that may be at risk of extirpation or extinction are candidates for a detailed risk assessment by COSEWIC, or provincial or territorial equivalents.


Survey Results: Several plant species of conservation concern having an S2 or S3 ranking (imperiled or vulnerable status) were encountered during the various field studies for this project; however, with the exception of Eastern Blue-eyed Grass (Sisyrinchium atlanticum) (S2 rank), none are in the proposed expansion area. As per ACCDC records, species of conservation concern listed under federal or provincial legislation as well as with general status that occur within five kilometres of the Welshtown Quarry site include both animals and plants (Table 5). There are no animals per se of particular conservation concern in the study area, however, Canada Lynx, American Marten and Eastern Moose mainland population, which are all currently listed as "Endangered" under the NS Endangered Species Act, are of concern due to low numbers and may occasionally occur. Bird species of particular conservation concern occurring within 5 km of the study site include the Chimney Swift (listed federally as Threatened and listed provincially as Endangered) and the Common Nighthawk (listed as Threatened under the Federal Species at Risk Act and provincial Endangered Species Act and is listed as Special Concern by COSEWIC) (ACCDC 2020). Plant species of concern reported within 5 km of the study area includes, Graceful Felt Lichen also known as Vole Ears Lichen (Erioderma mollissimum), Boreal Felt Lichen (Erioderma pedicellatum [Atlantic population]) (both listed federally and provincially as Endangered), Black foam Lichen (Anzia colpodes)



(listed federally and provincially as Threatened), and Eastern Lilaeopsis (Lilaeopsis chinensis) (listed federally as Special Concern and provincially as Vulnerable) (ACCDC 2020; Nova Scotia Museum 2020). Boreal Felt Lichen (Erioderma pedicellatum), an endangered species with an S1 status in Nova Scotia has a high potential for occurring in the area, but was not observed during a dedicated survey for the species. A lichen species which commonly co-occurs with Boreal Felt Lichen—Coccocarpia palmicola—was observed at two locations, on mature balsam fir on which both lichens typically occur, but the habitat was not suitable for Boreal Felt Lichen. Several rare lichen species were observed on the site (Figure 38). They include Blue Felt Lichen (Pectenia plumbea), Peppered Moon Lichen (Sticta fuliginosa), Corrugated Shingles Lichen (Fuscopannaria ahlneri), Rimmed Shingles Lichen (Fuscopannaria leucosticte) and Blistered Jellyskin (Leptogium corticola). Other cyanolichen lichen species found at the site include: Fringed Kidney Lichen (Nephroma heleticum), Lungwort (Lobaria pulmonaria), Smooth Lungwort (Lobaria quercizans), Textured Lungwort (Lobaria scrobiculata), Yellow Specklebelly Lichen (Pseudocyphelaria perpetua), Mealy-rimmed Shingle Lichen (Pannaria conoplea), Brown-eyed Shingle Lichen (Pannaria rubiginosa), Tree Jelly Lichen (Collema subflaccidum), Blue Jellyskin Lichen (Leptogium cyanescens), and Black-bordered Shingle Lichen (Parmeliella triptophylla).



Figure 38. Important plant and lichen species found at the site during botany and lichen surveys, 2020.




Suitable habitat for both Chimney Swift and Common Nighthawk typically are found on the site. Chimney Swifts prefer wetland habitats, including areas with giant hollow trees for nesting sites; and Common Nighthawk are found in open areas with little ground vegetation including logged or burned over areas, forest clearings, rocky outcrops and peat bogs. Although no federally or provincially listed bird species were observed during the June 9, 2020 bird survey, a Red-Breasted Nuthatch, (conservation status of Vulnerable in the province of Nova Scotia), was present during the survey visit.

Other animals of conservation concern potentially occurring at the site include the Little Brown Myotis (*Myotis lucifugus*), Long-eared Myotis (*Myotis septentrionialis*), and the Eastern Pipistrelle or Tri-Coloured Bat (*Perimyotis subflavus*) (all are federally and provincially listed as Endangered). The Little Brown Myotis has been observed within 2.1 km of the study site along as well as other bat species (Vespertilionidae sp.) documented 3.3 km from the study site (ACCDC 2020). The Long-eared Myotis and Eastern Pipstrelle have not been documented within a 5 km radius of the study site, but the Eastern Pipstrelle has been observed within 100 km and all at risk bat species may intersect with the study site because it supports good bat feeding habitat as well as the possibility of the large outcrops being used as a hibernacula for hibernating bats. (ACCDC 2020).

Botany surveys of the site conducted in the spring and fall of 2019 (Appendix B) did not detect any of the federally or provincially listed rare species within 5 km of the study area, however four species of conservation concern within Nova Scotia were observed (Figure 38). Approximately 20 plants of Southern Twayblade (Neottia bifolia) were observed during the spring botany surveys and is currently listed by the Atlantic Canada Conservation Data Centre as an S3 species (i.e., Vulnerable) although the Nova Scotia General Status Rank is S4 (Apparently Secure/light green). Eastern Blue-eyed Grass (Sisyrinchium atlanticum) was also observed during the spring survey and in Nova Scotia is ranked as an S3S4 species (Vulnerable to Apparently Secure/yellow to light green). This species is considered Vulnerable in some areas of the province due to a restricted range, relatively few populations (often 80 or fewer), recent and widespread declines, or other factors making it vulnerable to extirpation. Eastern Blue-eyed Grass may be considered Apparently Secure in other areas of the province due to an extensive range and/or many populations or occurrences, but with possible cause for some concern as a result of local recent declines, threats, or other factors. Golden-heather (Hudsonia ericoides) was observed during the fall 2019 botany survey on rock outcrops within the study area. Both the Nova Scotia General Status Rank and the Atlantic Canada Conservation Data Centre subnational status designation for this species is S2 (Imperilled/orange). It is considered to be at high risk of extirpation in the province due to restricted range, few populations or occurrences, steep declines, severe threats, or other factors. Woodland Rush (Juncus subcaudatus) was also observed during the fall survey in a small marsh within the study area. This species is ranked as S3 (Vulnerable/yellow) species, due to a fairly restricted range, relatively few populations or occurrences, recent and widespread declines, threats, or other factors (Newell 2019).

Vole Ears Lichen (also known as Graceful Felt Lichen) and Boreal Felt Lichen are both rare and endangered species of lichen in Nova Scotia and may occur in forested habitats in the Welshtown Quarry area (Figure 39). Both species of lichen are federally and provincially listed as Endangered and have been observed within 10 km of the quarry site, but were not observed on the study site during botany or dedicated lichen surveys (Table 5) (Figure 38 and 39). These provincially listed species have been observed within 10 km of the site (Figure 43). Vole Ears Lichen and Boreal Felt Lichen prefer cool, moist habitats, typically on north-



facing slopes dominated by Balsam Fir stands with sphagnum moss wetlands. Boreal felt lichen also was not expected to occur in the type of habitat at the site, based on modeled distributions (Mr. Brad Toms, Mersey Tobeatic Research Institute, personal communications, 2019). A list of plants and animals of concern within a 100 km radius of the study site is included in Appendix C.

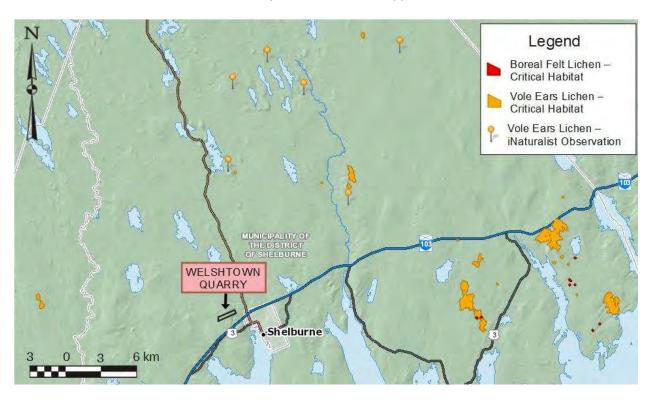
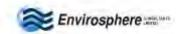


Figure 39. Lichen species at risk critical habitat and iNaturalist observations in Shelburne County.

Table 5. Records of species of concern within a 5 km radius of Welshtown Quarry, Shelburne County. Atlantic
Canada Conservation Data Centre (ACCDC) Database, April 2020.

			Status/Rank									
Family/Scientific Name		Common Name	SARA	COSEWIC (NPROT¹)	NS ESA (SPROT²)	General Status of Wild Species Rankings ³	AC CDC ⁴ Rankings (GRANK, SRANK ⁵)					
FLORA			1			'						
Apiaceae	Lilaeopsis chinensis	Eastern Lilaeopsis	Special Concern	Special Concern	Vulnerable	3 Sensitive	G5, S2					
	Sagina nodosa	Knotted Pearlwort	-	-	-	4 Secure	G5, S2S3					
Caryophyllaceae	Stellaria longifolia	Long-leaved Starwort	-	-	-	3 Sensitive	G5, S2					
Coccocarpiaceae	Coccocarpia palmicola	Salted Shell Lichen	-	-	-	4 Secure	G5, S3S4					
Cyperaceae	Carex swanii	Swan's Sedge	-	-	-	3 Sensitive	G5, S3					
Lamiaceae	Teucrium canadense	Canada Germander	-	-	-	3 Sensitive	G5, S3					



S1

1 At Risk

Table 5. Records of species of concern within a 5 km radius of Welshtown Quarry, Shelburne County. Atlantic Canada Conservation Data Centre (ACCDC) Database, April 2020. Peppered Moon Lobariaceae Sticta fuliginosa 3 Sensitive G3G5, S3 Lichen Nephromataceae Nephroma bellum Naked Kidney Lichen 3 Sensitive G5, S3 Moelleropsis Blue-gray Moss 4 Secure GNR, S3 nebulosi Shingle Lichen Pannariaceae Erioderma 2 May Be At G4G5, S1S2 Graceful Felt Lichen Endangered Endangered Endangered mollissimum Risk Anzia colpodes Black-foam Lichen Threatened Threatened Threatened 3 Sensitive G3G5, S3 Heterodermia Physciaceae Fringe Lichen 4 Secure **GNR, S3S4** neglecta Piptatheropsis Poaceae Slender Ricegrass 3 Sensitive G5, S2 pungens 3 Sensitive Primulaceae Samolus parviflorus | Seaside Brookweed G5T5, S3 Potentilla Rosaceae Canada Cinquefoil 3 Sensitive G5, S2S3 canadensis Schizaeaceae Schizaea pusilla Little Curlygrass Fern 4 Secure G3G4, S3S4 --Round-leaved Smilacaceae Smilax rotundifolia Not At Risk 4 Secure S3 Greenbrier ANIMALS-BIRDS Aeshnidae 3 Sensitive Boyeria grafiana Ocellated Darner G5, S3 G4G5, Threatened Threatened Endangered **Apodidae** Chaetura pelagica Chimney Swift 1 At Risk S2B,S1M Special Common Nighthawk | Threatened Caprimulgidae Chordeiles minor Threatened 1 At Risk G5, S2B Concern Cardinalidae Passerina cyanea Indigo Bunting G5, S1?B Undetermined Somatochlora Clamp-Tipped Corduliidae 4 Secure G5, S3 tenebrosa **Emerald** Fringillidae Loxia curvirostra Red Crossbill 4 Secure G5, S3S4 _ Nannothemis bella Elfin Skimmer 4 Secure G4G5, S3 Libellulidae Pantala hymenaea Spot-Winged Glider 3 Sensitive G5, S2?B Polygonia Nymphalidae **Question Mark** 4 Secure G5, S3B interrogationis Red-breasted Sittidae 4 Secure G5, S3 Sitta canadensis

Vespertilionidae | Myotis lucifugus

Extirpated (XT) - A wildlife species that no longer exists in the wild in Canada but exists elsewhere.

Nuthatch

Endangered (E) - A wildlife species facing imminent extirpation or extinction.

Threatened (T) - A wildlife species that is likely to become endangered if nothing is done to reverse the factors leading to its extirpation or extinction.

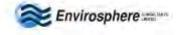
Little Brown Myotis | Endangered | Endangered | Endangered |

Special Concern (SC) - A wildlife species that may become threatened or endangered because of a combination of biological characteristics and identified threats.

Data Deficient (DD)- A category that applies when the available information is insufficient (a) to resolve a wildlife species' eligibility for assessment or (b) to permit an assessment of the wildlife species' risk of extinction.

Not at Risk (NAR) - A wildlife species that has been evaluated and found to be not at risk of extinction given the current circumstances.

2. SPROT=Provincial Rank/Status of Taxon.



^{1.} NPROT, National conservation status of species, as designated by COSEWIC.

Extinct (X) – A wildlife species that no longer exists.

Table 5. Records of species of concern within a 5 km radius of Welshtown Quarry, Shelburne County. Atlantic Canada Conservation Data Centre (ACCDC) Database, April 2020.

- 3. General Status of Wild Species Rank listed for Nova Scotia: 0.2=Extinct (Blue); 0.1=Extirpated (Purple); 1=At Risk (Red); 2=May be at Risk (Orange); 3=Sensitive (Yellow); 4=Secure (Green); 5=Undetermined (light grey); 6=Not Assessed (dark grey); 7=Exotic (Black); 8=Accidental (Aqua).
- 4. Atlantic Canada Conservation Data Centre (ACCDC).
- 5. GRANK, Global rarity rank of species, using CDC/NatureServe methods
- G1 **Critically Imperiled**—At very high risk of extinction or elimination due to very restricted range, very few populations or occurrences, very steep declines, very severe threats, or other factors.
- G2 **Imperiled**—At high risk of extinction or elimination due to restricted range, few populations or occurrences, steep declines, severe threats, or other factors.
- **Vulnerable**—At moderate risk of extinction or elimination due to a fairly restricted range, relatively few populations or occurrences, recent and widespread declines, threats, or other factors.
- G4 Apparently Secure—At fairly low risk of extinction or elimination due to an extensive range and/or many populations or occurrences, but with possible cause for some concern as a result of local recent declines, threats, or other factors.
- G5 Secure—At very low risk or extinction or elimination due to a very extensive range, abundant populations or occurrences, and little to no concern from declines or threats.
- GU **Unrankable**—Currently unrankable due to lack of information or due to substantially conflicting information about status or trends. NOTE: Whenever possible (when the range of uncertainty is three consecutive ranks or less), a range rank (e.g., G2G3) should be used to delineate the limits (range) of uncertainty.
- GNR Unranked—Global rank not yet assessed.
- G#G# Range Rank—A numeric range rank (e.g., G2G3, G1G3) is used to indicate the range of uncertainty about the exact status of a taxon or ecosystem type. Ranges cannot skip more than two ranks (e.g., GU should be used rather than G1G4).
- Q Questionable taxonomy that may reduce conservation priority—Distinctiveness of this entity as a taxon or ecosystem type at the current level is questionable; resolution of this uncertainty may result in change from a species to a subspecies or hybrid, or inclusion of this taxon or type in another taxon or type, with the resulting taxon having a lower-priority (numerically higher) conservation status rank. The "Q" modifier is only used at a global level and not at a national or subnational level.
- C Captive or Cultivated Only—Taxon or ecosystem at present is presumed or possibly extinct or eliminated in the wild across their entire native range but is extant in cultivation, in captivity, as a naturalized population (or populations) outside their native range, or as a reintroduced population or ecosystem restoration, not yet established. The "C" modifier is only used at a global level and not at a national or subnational level. Possible ranks are GXC or GHC. This is equivalent to "Extinct" in the Wild (EW) in IUCN's Red List terminology (IUCN 2001).
- Infraspecific Taxon (trinomial)—The status of infraspecific taxa (subspecies or varieties) are indicated by a "T-rank" following the species' global rank. Rules for assigning T-ranks follow the same principles outlined above. For example, the global rank of a critically imperiled subspecies of an otherwise widespread and common species would be G5T1. A T subrank cannot imply the subspecies or variety is more abundant than the species. For example, a G1T2 subrank should not occur. A vertebrate animal population, (e.g., listed under the U.S. Endangered Species Act or assigned candidate status) may be tracked as an infraspecific taxon and given a Trank; in such cases a Q is used after the T-rank to denote the taxon's informal taxonomic status.

SRANK, Sub-National (Provincial) Rarity Ranks

- S1 Extremely rare throughout its range in the province (typically 5 or fewer occurrences or very few remaining individuals). May be especially vulnerable to extirpation.
- S2 Rare throughout its range in the province (6 to 20 occurrences or few remaining individuals). May be vulnerable to extirpation due to rarity or other factors.
- S3 Uncommon throughout its range in the province, or found only in a restricted range, even if abundant in at some locations (21 to 100 occurrences).
- Usually widespread, fairly common throughout its range in the province, and apparently secure with many occurrences, but the Element is of long-term concern (e.g. watch list). (100+ occurrences).
- S5 Demonstrably widespread, abundant, and secure throughout its range in the province, and essentially ineradicable under present conditions.
- S#S# Numeric range rank: A range between two consecutive numeric ranks. Denotes range of uncertainty about the exact rarity of the Element (e.g., S1S2).
- SH Historical: Element occurred historically throughout its range in the province (with expectation that it may be rediscovered), perhaps having not been verified in the past 20 70 years (depending on the species) and suspected to be still extant.
- SU Unrankable: Possibly in peril throughout its range in the province, but status uncertain; need more information.
- SX Extinct/Extirpated: Element is believed to be extirpated within the province.
- S? Unranked: Element is not yet ranked.

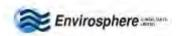


Table 5. Records of species of concern within a 5 km radius of Welshtown Quarry, Shelburne County. Atlantic Canada Conservation Data Centre (ACCDC) Database, April 2020.

- SA Accidental: Accidental or casual in the province (i.e., infrequent and far outside usual range). Includes species (usually birds or butterflies) recorded once or twice or only at very great intervals, hundreds or even thousands of miles outside their usual range; a few of these species may even have bred on the one or two occasions they were recorded.
- SE Exotic: An exotic established in the province (e.g., Purple Loosestrife or Coltsfoot); may be native in nearby regions.
- SE# Exotic numeric: An exotic established in the province that has been assigned a numeric rank.
- SP Potential: Potential that Element occurs in the province, but no occurrences reported.
- SR Reported: Element reported in the province but without persuasive documentation, which would provide a basis for either accepting or rejecting (e.g., misidentified specimen) the report.
- SRF Reported falsely: Element erroneously reported in the province and the error has persisted in the literature.
- SZ Zero occurrences: Not of practical conservation concern in the province, because there are no definable occurrences, although the species is native and appears regularly. An NZ rank will generally be used for long distance migrants whose occurrences during their migrations are too irregular (in terms of repeated visitation to the same locations) or transitory. In other words, the migrant regularly passes through the province, but enduring, mappable Element Occurrences cannot be defined.

Table 6. Provincially listed species of concern with potential to occur in the vicinity of the project site (~10 km). Nova Scotia Museum records (A. Cross, NS Museum, personal communications, 2020).

Scientific Name	Common Name	SARA	COSEWIC (NPROT¹)	NS ESA (SPROT²)	General Status of Wild Species Rankings ³	AC CDC ⁴ Rankings (GRANK, SRANK ⁵)
Other						
Euthamia graminifolia	Flat-top goldenrod	-	-	-	5 Undetermined	G5, S5
Erioderma mollissimum	Vole ears lichen (Graceful felt lichen)	Endangered	Endangered	Endangered	2 May Be At Risk	G4G5, S1S2
Erioderma pedicellatum	Boreal felt lichen	Endangered	Endangered	Endangered	1 At Risk	G2G3, S1
Fuscopannaria sp.	Fungi	-	Threatened	-	2 May Be At Risk	S2S3
Lechea intermedia	Largepod pinweed	-	-	-	4 Secure	G5, S4
Rubus idaeus	Common red raspberry	-	-	-	4 Secure	G5, S5

^{1.} NPROT, National conservation status of species, as designated by COSEWIC.

Extinct (X) – A wildlife species that no longer exists.

Extirpated (XT) - A wildlife species that no longer exists in the wild in Canada, but exists elsewhere.

Endangered (E) - A wildlife species facing imminent extirpation or extinction.

Threatened (T) - A wildlife species that is likely to become endangered if nothing is done to reverse the factors leading to its extirpation or extinction.

Special Concern (SC) - A wildlife species that may become threatened or endangered because of a combination of biological characteristics and identified threats.

Data Deficient (DD)- A category that applies when the available information is insufficient (a) to resolve a wildlife species' eligibility for assessment or (b) to permit an assessment of the wildlife species' risk of extinction.

Not At Risk (NAR) - A wildlife species that has been evaluated and found to be not at risk of extinction given the current circumstances.

- 2. SPROT=Provincial Rank/status of taxon & Provincial GS Rank.
- 3. National General Status of Wild Species Rank listed for Nova Scotia: 0.2=Extinct (Blue); 0.1=Extirpated (Purple); 1=At Risk (Red); 2=May be at Risk (Orange); 3=Sensitive (Yellow); 4=Secure (Green); 5=Undetermined (light grey); 6=Not Assessed (dark grey); 7=Exotic (Black); 8=Accidental (Aqua).
- 4. Atlantic Canada Conservation Data Centre (ACCDC).





Table 6. Provincially listed species of concern with potential to occur in the vicinity of the project site (~10
km). Nova Scotia Museum records (A. Cross, NS Museum, personal communications, 2020).

Scientific Name	Common Name	SARA	COSEWIC (NPROT¹)	NS ESA (SPROT²)	General Status of Wild Species Rankings ³	AC CDC ⁴ Rankings (GRANK, SRANK ⁵)					
5. GRANK, Global ra	5. GRANK, Global rarity rank of species, using CDC/Nature Serve methods; SRANK, Sub-National (Provincial) Rarity Rank.										

4.2.10 NATURAL AREAS & WILDERNESS

The Shelburne area where the quarry is located is a relatively remote and undeveloped location in Nova Scotia. Situated in Southwest Nova Scotia along the South Shore, the area has a relatively high proportion of wilderness and natural areas both inland and along its coast. Although settlement and consequent expansion and logging in the past changed the character of the landscape, much of the land has returned to forest in most areas, although logging activity is currently taking place in a recent stage of forest harvesting. A high proportion of Crown Land in the area has been devoted to protected and managed wildlife areas, leaving many natural and untouched areas, including the Roseway River Wilderness Area, Bowers Meadows Wilderness Area and Tidney River Wilderness area, as well as a number of nature reserves (Figure 41). Wild land allows preservation for wildlife, hunting and outdoor recreation which are important to locals and visitors to the area. People living in these areas are exposed to the natural environment day-to-day and appreciate the presence of, and access to, undeveloped land and nature, while accepting the usual activities needed to use the resources (e.g. aggregate quarries, forestry operations) on which many of them depend for their livelihood.

Shelburne County is also one of five counties that make up the Southwest Nova Biosphere Reserve (SNBR) (Figure 40). The SNBR is a UNESCO designated and internationally recognized unique region of natural and cultural heritage. It encompasses terrestrial and coastal ecosystems and promotes the conservation of



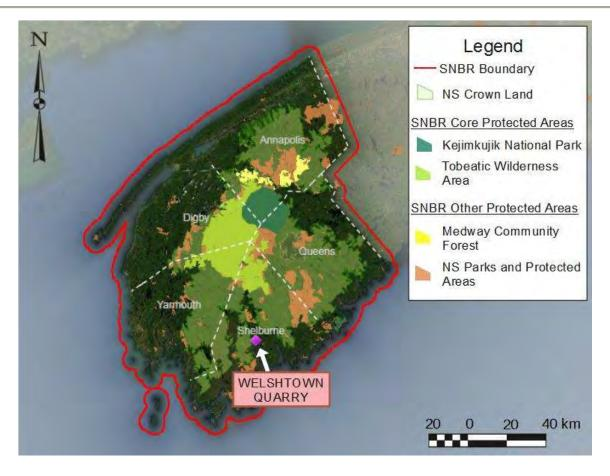



Figure 40. Southwest Nova Biosphere Reserve (SNBR).

biological diversity and contributes to the maintenance of healthy ecosystems. The bioreserve also provides an opportunity to learn about natural systems and how they are changing as well as traditional forms of land use through knowledge sharing and collaborative management (SNBR 2020). The Welshtown Quarry is located within the SNBR, however, is not on any specific protected areas within Biosphere.

4.3 HUMAN USES OF THE ENVIRONMENT

4.3.1 MI'KMAQ

The Mi'kmaq maintain aboriginal claim to all of the landmass of Nova Scotia, and the Province of Nova Scotia maintains a policy that proponents of industrial development projects engage with the Mi'kmaq concerning their activities. The nearest Mi'kmaq communities to the study site are Acadia First Nation and Bear River First Nation. Acadia First Nation's geographical composition spreads through the Southwestern regions of Nova Scotia spanning five counties from Yarmouth to Halifax and lands are accessed throughout the region for various uses such as hunting and fishing, as well as traditional ceremonial activities. The nearest Acadia communities to the study area are in Yarmouth and Queens Counties. The Yarmouth Reserve situated in Yarmouth County is approximately 100 km west of the study site. The Medway Reserve and Wildcat reserve are both in Queens County at a similar distance of approximately 100 km northeast

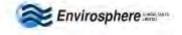


of the study site. In addition to the five separate reserves, Acadia First Nation has two separate land holdings, including one in the Town of Shelburne, where many Band members live off reserve. The sub-office located in Shelburne serves off-reserve members in the Lockeport, Shelburne, Barrington and surrounding areas. The Bear River First Nation is located in both Annapolis and Digby Counties and is situated approximately 100 km northwest of the study site.

The study area for Welshtown Quarry is in what was once was the Mi'kmaw territory known as Kespukwitk, meaning 'land eel territory' (CRM 2020). Lakes and watercourses in this area would have provided important transportation corridors and provided a resource base for the Mi'kmaq, their ancestors and predecessors prior to the arrival of European settlers. In particular, the Roseway River is part of an intricate system of waterways which facilitated travel and access to resources between the Bay of Fundy and Annapolis Basin to the Atlantic Ocean (Robertson 1983 from CRM 2020). Roseway River and Shelburne Harbour share the Mi'kmaq name *So'qmkiknuk*, meaning 'At the place where the pole us used to push (instead of paddling)' (Ta'n Weji-sqalia'tiek 2015 from CRM 2020). There are no registered Mi'kmaq archaeological sites within the study area perimeter, however the Roseway River Quartz Scatter Site, traditionally used for scattering quartz flakes, is within a one-kilometer radius. Three additional precontact sites within a five-kilometer radius are also associated with access to water: The Carlyle Bower Site, The Eel Weir Site, and a third unnamed site. These sites were traditionally used for general community activities, for fishing, and as a site of possible burial or historic field clearing activities, respectively (CRM 2020). Presently, no significant Mi'kmaq cultural activities occur in or around the study area although traditional fishing continues in the general area of Shelburne.

Two tribal councils exist in Nova Scotia: The Confederacy of Mainland Mi'kmaq (CMM) and Union of Nova Scotia Indians (UNSI). CMM is a not-for-profit organization incorporated in 1986, whose mission is to promote and assist Mi'kmaq communities. The UNSI, created in 1969, was formed *to provide a cohesive political voice for Mi'kmaq people*. The Native Council of Nova Scotia (NCNS) represents Mi'kmaq living off reserve. The NCNS is a self-governing agency located in Truro. The Office of Aboriginal Affairs in Nova Scotia estimates that approximately 35% of Mi'kmaq live off reserve. The goal of NCNS is "to operate and administer a strong and effective Aboriginal Peoples Representative Organization that serves, advocates and represents our community."

The Mi'kmaq Rights Initiative (Kwilmu'kw Maw-klusuaqn; KMK) also represent a number of the First Nations in Nova Scotia. The mission of KMK—whose name means, "we are seeking consensus"— is "to address the historic and current imbalances in the relationship between Mi'kmaq and non-Mi'kmaq people in Nova Scotia and secure the basis for an improved quality of Mi'kmaq life." KMK's objective is to negotiate between the Mi'kmaq of Nova Scotia whom it represents, the province and the Government of Canada, and operates from its main office in Millbrook. The Atlantic First Nations Environmental Network (AFNEN) is an environmental organization of Mi'kmaq communities and organizations. The CMM and UNSI are members of the AFNEN, with the Mi'kmaq Confederacy of PEI in Charlottetown currently the acting coordinator. The AFNEN includes a representative from each Mi'kmaq organization and community interested in environmental issues. The Network meets regularly during the year through meetings, conferences, and the Internet to discuss environmental matters or concerns. Two First Nations—Millbrook First Nation, and Sipekne'katik (Indian Brook) operate independently of these organizations. Millbrook is situated outside Truro and includes activities in Cole Harbour, Sheet Harbour, and Beaver



Dam. Sipekne'katik First Nation is one of 13 First Nations and is the second largest Mi'kmaq band in Nova Scotia. Sipekne'katik First Nation includes the communities of Indian Brook, New Ross, Pennal, Dodd's Lot, Wallace Hills and Grand Lake.

4.3.2 POPULATION AND ECONOMY


The Welshtown Quarry is located in the Municipality and District of Shelburne, the municipal unit occupying the eastern section of Shelburne County. Shelburne Municipality has a population of approximately 4,290, making it one of the smallest municipalities in Nova Scotia, and population has been declining slowly over the past several decades, dropping 2.7% between 2011 and 2016 (Statistics Canada 2017). The main population centers in the Municipality and District of Shelburne are in the Town of Shelburne (population 1,743 (2016)) and Lockeport (population 531 (2016)), supporting almost half of the municipality's total population (Statistics Canada 2017). The Town of Shelburne is the largest population center nearest to the study site.

Local economies in Shelburne County are tied primarily to fishing and forestry, and their communities face some of the similar challenges as elsewhere in Nova Scotia, including lack of economic growth and an aging population (NSDMA 2019). Lobster fishing dominates the marine fishing industry in Shelburne County, providing employment opportunities through year-round harvesting, processing and exporting of the species. Manufacturing, and shipbuilding and repair facilities also support the fishing industry in the area. As of 2018, Shelburne County accounted for almost half of all aquaculture production in the province with approximately 101 full- and part-time employees. Licensed seafood buyers in Shelburne County recorded the highest value of seafood purchases in 2017 with \$230,315,328 for a total of 24,248,322 kgs of seafood of all species (Johnson 2018). Forestry is a common occupation inland, and has been for generations. Health care and social assistance is also a significant sector in Shelburne County providing important sources of income. The annual median family income of the Municipality and District of Shelburne is \$28,535 – lower than the median of Nova Scotia (\$31,813) (Statistics Canada 2017).

4.3.3 WATER SUPPLY AND RESIDENTIAL WELLS

Drinking water for the County of Shelburne is provided by both public and private water systems. The public water supplies are surface water sources originally developed to supply fish plants in the area and include the Town of Shelburne and the Town of Lockeport. The Town of Shelburne public water system is supplied by Rodney Lake and provides water to various commercial, industrial and institutional operations and approximately 10% (approximately 170 people) of the town residences (CBCL Limited 2015). Similarly the Town of Lockeport water supply is from Hayden Lake and provides water to three residential homes and twelve commercial, industrial and institutional facilities (Drage et al. 2016).

The majority of Shelburne County residents (approximately 99%) rely on private wells (Drage et al. 2016). Both drilled and dug wells are used as drinking water sources in the Welshtown and Shelburne area. Two homes on groundwater wells, are located within 1 km of the study area; however neither are within 800 m of the quarry. Of homes outside 1km, dug wells are used at 10761, 10721 and 10712 Upper Clyde Road, and a drilled well at 44 Powerdam Road.




4.3.4 LAND USE

Land in the vicinity of the quarry is predominantly wilderness and undeveloped forest land, with rural residential use concentrated along the Upper Clyde Road and in the coastal community of Shelburne (Map A-2). Two residences are located along Powerdam Road, a side street 150 m southeast of the entrance to the quarry site. There is limited forestry and commercial use (e.g. quarries) in the area and there are a few residences, small woodlots, and home-operated businesses found nearby. Travel routes are used by tourists and outdoor recreational enthusiasts. Hunting, trapping and commercial fishing based in Shelburne are important local activities. Land ownership in the vicinity is a mix of privately-owned land and Crown land (Map A-3).

4.3.5 HUNTING AND TRAPPING

Lands in the vicinity of the Welshtown quarry site support many of the common game and fur-bearing species characteristic of Nova Scotia in general, including some less common fur-bearing species, such as Canada Lynx and American Marten. Some hunting or trapping activity may take place in the general vicinity of the site, although trapping statistics indicate that the Shelburne County has a small harvest of most species. White-tail Deer are common; the County typically ranks among the highest for deer harvest in the province. The main furbearers trapped in the five-year period (2014 to 2018) were beaver, muskrat and mink. No lynx were reported trapped, however four American Marten were trapped incidentally. Snowshoe Hare and Ruffed Grouse are the most commonly hunted upland game (Table 7). Moose are not important for hunting in the area as the western region of Nova Scotia, including Shelburne County, is not zoned for moose hunting (NSDLF 2020).

Table 7. Five-year summary of wildlife harvested in Shelburne County and Nova Scotia (NSDLF 2020).										
Animal	Shelburne County Reported Harvest	Provincial Reported Harvest	Percent (%) of total for province							
LARGE MAMMALS										
Deer (Zone 101)	6,799	45,294	15.0%							
Bear	35	1,780	2.0%							
UPLAND GAME										
Snowshoe Hare	9,790	347,328	2.8%							
Ruffed Grouse	1,356	206,282	0.7%							
Ring-necked Pheasant	11	20,762	0.1%							
FUR HARVEST										
Beaver	599	12,422	4.8%							
Muskrat	1,770	43,133	4.1%							
Otter	43	1,486	2.9%							
Mink	420	4,167	10.1%							
Bobcat	183	3,911	4.7%							
Fox	20	1,962	1.0%							
Racoon	167	5,147	3.2%							
Skunk	0	160	0.0%							



Total Furbearers	3,659	87,283	4.2%
Fisher	24	565	4.2%
American Marten*	4	21	19.0%
Canadian Lynx*	0	14	0.0%
Coyote	334	10,675	3.1%
Weasel	53	1,315	4.0%
Squirrel	42	2,305	1.8%

^{*}Trapped incidentally. Trappers Association of Nova Scotia prepares incidental pelts for auction and all proceeds go to the NS Species at Risk Conservation Fund.

4.3.6 FORESTRY & AGRICULTURE


Forestry and agriculture contribute to the mix of industries in the County of Shelburne, but the impact is relatively small compared with the rest of Nova Scotia. Small private woodlots comprise of nearly half (approximately 49.2%) of the total productive forest area of Western Nova Scotia including Kings, Annapolis, Yarmouth, Shelburne, Queens and Lunenburg Counties; public land accounts for 37%, private industrial lands, 6.3% and 7.7% is non-forested (WWSC 2020). A review of harvest volumes by county shows a consistent volume of non-industrial, private harvesting has occurred in Shelburne County, with no dramatic losses or increases between the years 2006 to 2016 (Williams 2018). In the vicinity of the Welshtown Quarry, there is an operating private woodlot located north of the quarry property.

Farming is not a large economic sector in Shelburne County, including in the immediate study area. Shelburne County farms reported a total of over \$3 million in gross farm receipts in 2010, accounting for 0.56% of all receipts in Nova Scotia. Main agricultural activities include greenhouse, nursery and floriculture production, fruit and tree nut, and other animal production (NS Federation of Agriculture, online, 2017). Little agricultural activity in Shelburne County is largely due to the terrain and lack of agricultural land, although in the early days of settlement, local agriculture was more important.

4.3.7 RECREATIONAL, COMMERCIAL, AND MI'KMAQ FISHING

Commercial fishing takes place from the community of Shelburne. Continental Seafoods, a division of Clearwater Seafoods, employs approximately 90 people and operates two vessels out of the Town of Shelburne, primarily fishing sea scallops, and also operates a preparation and packaging plant that produces cured, salted, dried, and pickled fish as well as fresh or frozen shellfish and lobster and fish roe. Sandy Point Lobster Ltd and True World Foods Inc. of Canada are two wholesale seafood distributers in Shelburne County that mainly export live lobster and other fish, to Asia and the United States.

Recreational fishing provides an important resource and pastime for residents and visitors to Shelburne County and marine fisheries are the mainstay of coastal communities. The study area itself is not particularly important for freshwater recreational fishing but rivers and lakes in the area including Roseway River, Dexter's Lake, North and South Churchover Lakes, Round Bay, Lake George, Clam and Horseshoe lakes and Clyde River are fished recreationally for Chain Pickerel, Brook Trout, Smallmouth Bass, and Atlantic salmon, and Beaver Dam Lake supports ice fishing for Brook Trout and Rainbow Trout (NSDFA 2020). Locals and visitors to Shelburne also partake in recreational ocean fishing for Atlantic



Mackerel in Birchtown Bay or off the Gunning Cove government wharf in the Town of Shelburne. Mi'kmaq residing in the area likely use the recreational fishing resource as well. Other streams in the area are either too small, are not accessible, or have too steep a gradient to promote fishing.

4.3.8 HISTORICAL, ARCHAEOLOGICAL AND PALAEONTOLOGICAL RESOURCES


The study area is part of the greater Mi'kmaw territory known as *Kespukwitk* (CRM 2020). Mi'kmaq originally occupied the area, with Europeans settling around Shelburne Harbour in the late seventeenth century, despite earlier known European fishing operations. Between 1693 and 1722, the large, natural harbour was utilized by the Acadians and then by the New England privateers, whose attempt at a permanent fishing station was raided by the Mi'kmaq, and the area was then raided again by pirate Ned Low who commonly raided fishing fleets at harbours and fishing stations in Nova Scotia (CRM 2020).

The Town of Shelburne, approximately 2 km southeast of the study area, was settled by thousands of Empire Loyalists after the American Revolutionary War in 1783. The Empire Loyalists cleared lines for streets and town blocks and were granted a series of thirteen 50 acre lots located north of the town plot. Early census data shows approximately 16, 000 inhabitants of Shelburne at its peak in 1786, but then rapidly declined as a result of taxes and duties imposed by the government. Shipbuilding and boat building were Shelburne's primary industry in the 1820s. In 1818, a small group of settlers from Wales formed the community of New Cambria, later called Welshtown, situated approximately 6 km north of the study site.

The Black Loyalist community of Birchtown, approximately 3.5 km southwest of the study area, is associated with 27 archaeological sites. The Southerland Enclosure Site is the nearest registered archaeological site located approximately one kilometer southeast of the study site and consists of a five-sided rock wall enclosure (CRM 2020). There are four other sites that make up the Birchtown Complex of domestic and/or agricultural sites located between three and 5 km from the study site (CRM 2020).

Prior to the arrival of European settlers, Mi'kmaq would have used the streams, lakes and wetlands surrounding the study area as a means of transportation and resource base. The Welshtown Quarry site likely lacks the environmental features that would have been suitable for encampments and there are no registered Mi'kmaq archaeological sites within the study area. Several nearby areas, however, are registered archeological sites including the Roseway River Quartz Scatter site located approximately 740 meters to the east of the study site as well as Carlyle Bower Site (2 km), Eel Weir Site (5 km) and an unnamed burial or historic field clearing site (2 km). These areas are located along the Roseway River, which would have also been a historically important area as a resource base and transportation route (CRM 2020).

Archaeology database searches show no records of archaeological sites within the study area (CRM 2020). Based on the lack of evidence of historic land use in the vicinity of the Welshtown Quarry site; site reconnaissance and the absence of signs of settlement; and other limiting physical factors such as the numerous surface boulders and steep slopes, the study area is considered to have low potential for encountering precontact and/or early historic Mi'kmaq and/or Euro-Canadian archaeological resources (CRM 2020).



4.3.9 PARKS AND PROTECTED AREAS

The Province of Nova Scotia actively protects natural landscapes and promotes and supports nature-based recreation and conservation through its Provincial Parks and Wilderness Areas system, and through other management and protection means. Several wilderness and protected areas, and provincial parks, have been designated in the general area of the study site including five wilderness areas, four conservation lands, six nature reserves, four Provincial park and one bird sanctuary. There are also two managed areas with some level of protection for wildlife in the vicinity of the study site: the Granite Village/East Pubnico Rail Corridor and the Battery Point Spur Rail Corridor (ACCDC 2019) (Table 8, Figure 41). Types of parks and protected areas shown in Table 8 include:

<u>Wilderness Areas</u> are provincially-significant areas that protect representative examples of natural landscapes, native biological diversity, and outstanding natural features of Nova Scotia. They are used for scientific research, education and a variety of recreation and nature-tourism related activities such as hiking, canoeing, sea-kayaking, sport-fishing and hunting. These areas are designated under Nova Scotia's *Wilderness Areas Protection Act*.

<u>Nova Scotia Nature Trust's Conservation Lands</u> are protected areas that are safeguarded and stewarded for the purposes of nature conservation. The properties have come under the care of the Nature Trust through donation, part-donation, purchase, or conservation easement and protects Nova Scotia's rare, outstanding and unique natural areas while fulfilling landowner wishes to permanently protect the natural legacy that so many of them have proudly stewarded for generations.

<u>Nova Scotia Nature Reserves</u> are established to preserve and protect areas representative of natural ecosystems and associated plant and animal species. Scientific research and education are the primary uses of nature reserves and recreation is generally restricted. These areas are protected under the *Special Places Protection Act*.

<u>Provincial Parks</u> protect provincially or regionally significant natural heritage values such as coastlines and beaches, scenic views, diverse landscapes, forests, and lakes and rivers, for recreational use and general enjoyment by residents and tourists. Provincial Parks are important in conserving biodiversity as well as contributing to a high quality nature experience for users of the parks and economic development for nearby communities. Provincial Parks are established under the *Provincial Parks Act*.

<u>National Wildlife Areas</u> are created to conserve nationally significant habitat for wildlife, and to provide opportunities for research and interpretation. Environment and Climate Change Canada uses an ecosystem approach to manage and plan national wildlife areas and controls human activity in them to minimize impact. National Wildlife Areas are established under the *Canada Wildlife Act*.

<u>Managed Areas</u> are classified by the Atlantic Canada Conservation Data Center (ACCDC) as a variety of official sites which have some level of legal protection for wildlife within their boundaries.




Table 8. Parks and protected areas within a 20 km radius of Welshtown Quarry, Shelburne County. Province of Nova Scotia, Nova Scotia Environment Database, 2020.

	-	T		
Name of Site	Primary Type of Protection	Protection Status	Area (ha)	
Battery Point Spur Rail Corridor	Managed Area	-	1 km in length	
Bowers Meadows Conservation Lands	Land Trust Property	Considered Protected	241	
Bowers Meadows Wilderness Area	Wilderness Area	Designated (1998)	4,120	
Bowers Meadows Wilderness Area Addition	Wilderness Area	Pending Designation	30	
Ghost Antler Nature Reserve	Nature Reserve	Designated (2015)	1,007	
Granvite Village/Lower East Pubnico Rail Corridor	Managed Area	-	130 km in length	
Harpers Lake Nature Reserve	Nature Reserve	Pending Designation	401	
Hemeon's Head Conservation Lands	Land Trust Property and Conservation Easement	Considered Protected (2013)	130	
The Islands Provincial Park	Provincial Park	Designated	54	
Louis Head Provincial Park	Provincial Park	Pending Designation	7	
Northwest Brook Nature Reserve	Nature Reserve	Designated (2016)	270	
Northwest Brook Nature Reserve (subject to mineral interests)	Nature Reserve	Designated (subject to mineral interests)	130	
Port L'Hebert Nature Reserve	Nature Reserve	Designated (2015)	691	
Quinns Meadows Conservation Lands	Land Trust Property	Considered Protected (2009)	359	
Quinns Meadows Nature Reserve	Nature Reserve	Designated (2004)	392	
Roseway Beach Provincial Park	Provincial Park	Pending Designation	18	
Roseway River Wilderness Area	Wilderness Area	Designated (2016)	1,691	
Round Bay Conservation Lands	Land Trust Property	Considered Protected	102	
Sable River Bird Sanctuary	Migratory Bird Sanctuary	Designated (1941)	260	
Sable River Provincial Park	Provincial Park	Designated	54	
Tidney River Wilderness Area	Wilderness Area	Designated (1998)	22,700	
Tidney River Wilderness Area (subject to mineral interests)	Wilderness Area	Designated (subject to mineral interest)	113	






Figure 41. Parks and protected areas in the general vicinity of the Welshtown Quarry.

4.3.10 RECREATIONAL/CULTURAL FEATURES

Residents and visitors to Shelburne County access natural areas for a wide range of outdoor recreation activities. In the Shelburne area, the predominant outdoor recreational activities are sightseeing, walking/hiking, birding, beachcombing, camping, boating (i.e., kayaking and canoeing), hunting and angling. There are frequently used hiking trails along the abandoned CN railway that has been converted into multi-use trails through the Rails to Trails Program including the Shelburne Rail Trail, Tom Tigney Trail, Footbridge Trail, Jordan River Trail, Roseway River Trail, and Woodland Multi-Use Trail. The Islands Provincial Park overlooks Shelburne Harbour and is frequented by locals and visitors for its wooded camp sites and beach access providing paddling and boating opportunities (Figure 42). Carleton River Beach's white sands are frequented by locals for dog walking, swimming, and exploring while the Roseway Beach offers ocean swimming from a breakwater, freshwater swimming, bird watching and surfing. The inland Welkum Municipal Park offers freshwater lake swimming and day-use picnic areas along Welshtown Lake (Figure 43). Shelburne Harbour Yacht Club and Marina offers guided boating excursions and rentals. Roseway River is a popular paddling route for sightseeing, angling and birding. (Boulder Cover Cottages, personal communication, July 2020).






Figure 42. The Islands Provincial Park located in Shelburne offers wooded campsites, an unsupervised beach and a boat launch (located approximately 2.5 km southeast of the Welshtown Quarry).

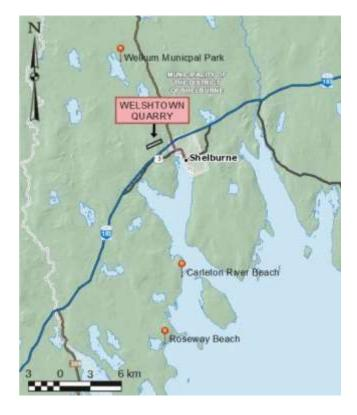



Figure 43. Local recreational beaches.

4.3.11 RESIDENTIAL USE

There are few residences in the vicinity of the Welshtown Quarry, located mainly along the Upper Clyde Road (Map A-3). Lot sizes are large and may include surrounding tracts of forested land. Lifestyles of the residents of the general area tend towards younger individuals engaged in economic activities such as fishing in the area (Boulder Cover Cottages, personal communications, July 2020), retirees maintaining



their homes and properties, and residents working locally. Residents use the area and backcountry for recreation such as walking or hiking, canoeing or kayaking, and use of ATVs and snowmobiles, as well as for access to natural resources (e.g. firewood). The quarry is approximately 2 km from the town of Shelburne, where residents can access various local services as well as recreational amenities such as coastal walking trails and ecotourism businesses (Candlebox Kayaking, Shelburne Sailing School Association, Geo Trail Adventure Geocaching).

4.3.12 COMMERCIAL/INDUSTRIAL DEVELOPMENT

No active commercial establishments are in the immediate vicinity of the study area, but logging occurs on private properties within the vicinity of the study site on Upper Clyde Road. Most commercial activity occurs in the towns of Shelburne and Birchtown and centres on tourism and fishing, including rental cottages (e.g. Roseway River Cottages located on the other side of the Roseway River, 47 Riverview Drive), a large garden centre (Spencer's Garden Center, 5 Ohio Road) and a fishing supply store (Vernon D'Eon Fishing Supplies Ltd, 42 Falls Lane).

The Roseway Hydro system, a hydroelectric dam on the Roseway River, is located at the end of Powerdam Road approximately 1 km east of the study site. The dam has not generated electricity since 2009. The system encompasses 524 km² of the Roseway watershed and features four dams with one powerhouse and a fishway for fish passage (NSPI 2018).

4.3.13 TOURISM AND VIEWSCAPE

Tourism is an important element in the economy in the vicinity of Welshtown and the Town of Shelburne, centred on nature and outdoor recreational activities, including angling and hunting, hiking, paddling, and beachcombing. The area was historically the home of the United Empire Black Loyalist, the largest free black settlement outside of Africa, and attracts tourists to the area. The Black Loyalist Heritage Centre in Birchtown showcases the site of the largest free Black settlement which occupied the area in the 1780's. The Centre includes historic buildings as well as presentations on the Black Loyalist journey from Africa to the American colonies then to Nova Scotia and back to Africa. Shelburne County Archives and Genealogical Society in the Town of Shelburne also offers resources for tracing family history or for conducting research on Nova Scotia's rich history. Many of the recreational attractions for locals (see Section 4.3.10) are also appealing to tourists. The area offers significant coastal views including from The Islands Provincial Park, on the shores of Shelburne's large, natural harbour and from several sand beaches along Water Street through the town of Shelburne and the coastal Sandy Point and Shore Roads.

Highways in the area pass through scenic forested landscapes or along the coast with ocean views. The quarry is not visible from the Upper Clyde Road (Figure 44) but may be visible in the distance from Highway 103 east of the site.







Figure 44. Welshtown Quarry entrance along Upper Clyde Road, facing west, June 9, 2020.

4.3.14 Transportation

Comparatively low levels of truck and equipment traffic are expected to originate from the Welshtown Quarry, due mainly to the generally low level of industrial and economic activity and consequent need for aggregate in the area. Upper Clyde Road, which runs past the quarry site, is a local paved road that connects the communities along the west side of Roseway River (Welshtown and Upper Clyde) with Highway 3, the main coastal route in the area. Upper Clyde Road supports mainly traffic arising from the quarry and local traffic of residents in the area for local activities and to access the more populous areas including the Town of Shelburne. The intersection of Upper Clyde Road and Highway 3 is important as the highway is a busy local thoroughfare and most of the truck and equipment traffic from the Quarry passes through it. Local use of Highway 3 includes shipping fish products, pulp logs, and gravel operations in addition to the traffic associated with the quarry, which is typically seasonal. Roads in the area support moderate traffic in comparison to the Highway 103, the main, east-west highway from the city of Halifax to the south shore and Yarmouth. Traffic volumes for Highway 3 (Reids Hill to Birchtown) have ranged from 193 to 487 vehicles per day (annual average of 160 to 440 vehicles per day) in the 2006 to 2018 period. In contrast, traffic on Highway 103, the main provincial highway connecting Halifax to Yarmouth on the south shore, shows a much larger traffic volume. Average daily traffic ranges from 3,072 to 3,726 vehicles per day (annual average of 2,540 to 3,340 vehicles per day) travelling between the town of Shelburne and Birchtown (Exits 26 and 27) and 2,513 to 3,059 vehicles per day (annual average of 2,100 to 2,740 vehicles per day) travelling between the Town of Shelburne and the end of the Shelburne bypass (Exits 26 and Exits 25 respectively) over a comparable period (Nova Scotia Open Data Portal 2020). When operating, the Welshtown Quarry contributes truck traffic and some heavy equipment traffic (e.g.,



trucks, crushers, asphalt trucks, etc.) in the vicinity of the site, typically in the summer and fall construction seasons. Most of the equipment leaving the quarry, and production equipment moved to the Welshtown Quarry, takes place along the Highway 3 to Ohio Road and on to Highway 103. Access to the quarry from Upper Clyde Road is unobstructed with good sight lines, and similarly the nearby intersection with Highway 3 is clear. Neither are expected to be hazardous (Figure 45).

5 ENVIRONMENTAL IMPACTS, SIGNIFICANCE, AND MITIGATION

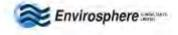
5.1 ASSESSMENT APPROACH AND METHODS

Information for the assessment was obtained from consultants' personal knowledge, from reviews of available information, and knowledge of the purpose and proposed design of the project. The environmental assessment follows *Guide to Preparing an EA Registration Document for Pit and Quarry Developments in Nova Scotia* (NSE September 2009) and uses assessment methodology typical for environmental assessment screenings of this kind. For this assessment a list of valued environmental components (VECs)⁶ (also known as VCs)⁷, and project activities and outcomes for the expansion of the existing quarry were developed, and the potential for interactions of these activities with VECs was identified. Where interactions were identified, and there was potential for significant impacts if mitigation was not undertaken, mitigating actions or activities have been suggested that will avoid the impact or reduce it to acceptable levels before the project proceeds. The process ensures that all potentially significant impacts on VECs are identified and all potential impacts on them have been considered, and sufficient mitigation planned.

5.2 VALUED ENVIRONMENTAL COMPONENTS

The list of Valued Environmental Components considered for the assessment, and interactions with project components, are presented in Table 7. The environmental effects and potential impacts of the project along with their significance and suggested mitigations are outlined in the following and are summarized in Tables 8 and 9.

⁷ Valued Environmental Components (VECs) and Valued Components (VCs) are equivalent. Use of the acronym VC was used in environmental assessments carried out under the federal environmental assessment process under the Canadian Environmental Assessment Act (2012) and is recommended to be used in assessments carried out under its replacement, the federal Impact Assessment Act (IAA) (2019).



⁶ Valued Environmental Components (VECs) are features or things in the environment, which are particularly important either ecologically, socially, economically or culturally. The environmental assessment addresses potential interactions of the project with each VEC identified and assesses potential impacts. The process followed involves identifying all the activities or outcomes of the project, which interact with each VEC, and then determining and rating the magnitude of the impact in a standard way, in this case in a manner guided by standard approaches that have been developed for environmental assessments.

Table 8. Valued Environmental Componer	Table 8. Valued Environmental Components (VECs) for Welshtown Quarry Expansion.								
BIOPHYSICAL	SOCIO-ECONOMIC								
Air Quality, Noise and Light	Mi'kmaq								
Groundwater	Recreation, Tourism & Viewscape								
Hydrology	Recreational, Commercial & Mi'kmaq Fishing								
Water Quality	Archaeological, Cultural and Historical								
Freshwater Aquatic Environments and Wetlands	Economy, Land Use and Value								
Terrestrial Environments	Transportation								
Fish & Fish Habitat	Residential Use								
Flora & Fauna & Habitat	Commercial /Industrial Use								
Species at Risk	Water Supplies & Residential Wells								
Natural Areas & Wilderness	Parks & Protected Areas								
	Forestry, Hunting & Trapping								

5.3 SOCIOECONOMIC IMPACTS


5.3.1 MI'KMAQ

The Mi'kmaq maintain a general interest in all lands in Nova Scotia and claim they have never surrendered, ceded, or sold the Aboriginal title, and that they claim all of Nova Scotia. As co-owners of the land and its resources, they expect that any potential impacts to rights and title be addressed. Mi'kmaq occupied much of Nova Scotia prior to European contact, and lands were used to varying degrees for habitation, hunting and fishing, as noted in Sections 4.3.1 and 4.3.8. In more recent times, treaties made with the British and continued through Canadian law have maintained their rights. Coastal areas in the vicinity of Shelburne, and freshwater bodies such Welshtown and Courtenay Lakes and the Roseway River system may have been used by Mi'kmaq, including as a transportation route as Mi'kmaq moved throughout the Province; however, there is low potential for occurrence of Mi'kmaq archaeological resources at the quarry site (CRM 2020).

Operation of the Welshtown Quarry will use land that would otherwise be occupied by terrestrial ecosystems and would not likely be used for Mi'kmaq activities or by other residents for activities such as nature walks and hunting or fishing (either recreationally or for subsistence). Best management practices used at the site will reduce any potential impacts quarry activities may have on water quality and quantity. The land area affected is small in relation to the available wildlife habitat in the area, and would not likely affect wildlife or fish populations, potentially used by Mi'kmaq, and there are unlikely to be cumulative effects of other activities in the area; consequently none of these effects are considered significant.

5.3.2 RECREATIONAL ACTIVITIES

Recreational use and nature appreciation of the environment in the vicinity of the site consists principally of water-based recreation along the Roseway River, tourist cottages, walking/hiking, camping, hunting, fishing, and home-based recreation (e.g. gardening) concentrated around Shelburne and along Upper



Clyde Road. Only activities associated with Upper Clyde Road are likely to be affected by quarry activities—principally by truck traffic—and then principally when the quarry is operating. Operations at the quarry would be cyclic, likely occupying several weeks during the construction season during the years in which the site is active, and the facilities are well maintained. Although quarry operations could likely be heard and residents would experience truck traffic and other effects of quarry operations, the frequency and scope of the quarry is not expected to increase from past use, and any impact on normal activities of residents as a result of the proposed quarry expansion are expected to be negligible.

5.3.3 TOURISM AND VIEWSCAPE

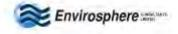
Welshtown Quarry is not expected to impact tourism and viewscape. The property is located approximately 700 m from Upper Clyde Road and is not currently visible from there, although it may be visible in the distance from Highway 103 east of the site. Truck and equipment traffic accessing and exiting the site onto the Upper Clyde Road and at the intersection with Highway 3 is expected to be the main interaction with tourists. This traffic is expected be occasional, will be similar now as in the future, and would likely be only a minor impediment to tourist vehicle traffic in the area. Both intersections have good sightlines, are well maintained, and do not present a particular safety concern; however, use of signage (e.g. "Trucks Turning") during periods of onsite activity, would improve safety by alerting travelers. Lights, if present, at the site can be seen from immediate residents, but would be controlled by proper environmental management practices at the site. Overall the impacts on viewscape and tourism are expected to be negligible.

5.3.4 RECREATIONAL, COMMERCIAL & MI'KMAQ FISHING

Although the Roseway River in the immediate vicinity of the Welshtown Quarry supports fish in recreational and Mi'Kmaq fisheries, the Quarry does not influence any surface waters which will result in significant changes in flow regime or water quality in waterways downstream of the site. A minimum 30 m buffer will be maintained between the quarry site and the property line, and the nearest surface watercourse is more than 100 m from the quarry. There is no direct runoff from the quarry into adjacent streams and surface waters at the site have high quality, including low turbidity and neutral pH, which would lead to good quality of waters downstream for fish. Overall a negligible impact of the quarry on recreational, commercial, and Mi'Kmaq fishing is expected.

5.3.5 ARCHAEOLOGICAL/CULTURAL/HISTORICAL

The land proposed for the quarry expansion has low potential for pre-contact and/or early historic native or European archaeological resources (CRM 2020). Despite early use of the Shelburne area by European fishers, the area was not settled by Europeans until late in the seventeenth century and was not intensely settled until more recently, and then generally along travel routes. The quarry is set back from the Upper Clyde Road, and the adjacent land has not been used for agriculture and likely was used only for resource removal such as logging, trapping and hunting. If an archaeological feature of significance is encountered during quarry activities, particularly evidence of Mi'kmaq occupation, the effects will be reduced by halting operations and consulting with experts in the field to ensure the artifact or feature is not disturbed and is adequately documented and preserved.



5.3.6 ECONOMY, LAND USE AND VALUE


The fishing industry based in Shelburne and activities which support it, as well as forestry, hunting and trapping, and tourism, as well as rural-residential activities, are the major economic activities in the vicinity of the site and the study area as a whole. The land on the site is not suitable for agriculture, and aggregate production is among the only potential commercial uses of the area. Land in the general vicinity of the site is also designated for conservation and wildlife management and contains habitat for game species such as White-tailed Deer, which support hunting—an important activity for locals, visitors and Mi'kmaq alike. The expanded quarry will remove only a small fraction of available land for these purposes in the area, and therefore won't have a significant impact on these uses. Areas not required for the quarry will be preserved if possible, to assist in maintaining forest ecosystems and wetlands for wildlife, and to buffer adjacent areas from quarry activities. Quarry activities are also not expected to impact existing residential, industrial or conservation and scientific use of nearby areas. As the scope and frequency of activities are not expected to change from past use, residential property values in the area are not expected to change significantly. The existing quarry has been operating at the site with little to no impact, while providing economic development and a source of aggregate for local construction projects.

5.3.7 TRANSPORTATION

Welshtown Quarry will generate a comparatively low level of truck traffic on highways in the area, but activity levels are not expected to increase significantly, and consequently the quarry is not expected to change the existing traffic volumes significantly. During periods of site operation, signage for truck and equipment operators, as well as the surrounding communities will be placed to help avoid dangerous situations at the quarry entrance. Safe use of the road and avoidance of accidents is essential, both for human impacts and the potential impacts of vehicle accidents and spills on the local watercourses and environments. Warning signs and speed limits can be placed in areas leading to the quarry, in particular when the quarry is operating, to improve safety. Equipment and truck operators for the quarry will be given instruction on safe and environmentally acceptable procedures. With suitable foresight and care, overall the impact of the project on transportation and safety is expected to be minimal, will little / no charge from previous operations at the quarry.

5.3.8 RESIDENTIAL USE

Quarry activities can potentially interfere with normal use and enjoyment of nearby residential properties by creating background noise, and through truck and equipment traffic and dust, which some residents may find objectionable. The property is located approximately 2 km from Shelburne and is not visible, and there are few residents in the vicinity, located along Upper Clyde Road. Noise and dust from routine operations in the quarry will be within regulated limits and will not normally disturb residents living nearby; truck movements along Upper Clyde Road may result in periodic elevated noise levels. Mitigation measures such as maintaining appropriate operational buffers, controlling vehicle speed and engine braking, securing equipment to prevent banging (e.g. doors and chains), covering loads, wetting working areas, etc. will be practiced to ensure that quarry operations comply with noise and dust limits according to the Pit and Quarry Guidelines. Normal traffic noise on Upper Clyde Road would likely exceed any noise coming from the quarry for homes located nearby. Traffic volumes from the site would be moderate when the Quarry is in use, and a high frequency of truck traffic would be an irregular occurrence, depending on



the supply requirements for particular projects. Dust from operations may reach residential areas, and attention is expected to be given to dust management.

Quarry activities such as blasting, are not expected to impact residential water supplies, as homes are located at a significant distance from the site. All blasting events are expected to continue to be monitored for concussion and ground vibration to ensure blasting limits are achieved. A groundwater monitoring program for water supplies will be implemented to establish baseline groundwater quality and provide on-going monitoring to ensure that any possible effects of the quarry are identified.

Most operations at the site occur during daylight hours. On rare circumstances when they are undertaken at night, activities will involve minimal additional lighting and noise, and are unlikely to be a significant disturbance to residents. The quarry will include signage with phone numbers and contact persons should any members of the community wish to register complaints or concerns. A complaint resolution procedure will be put in place by Dexter Construction to address complaints and concerns.

5.3.9 COMMERCIAL/INDUSTRIAL USE

There are no businesses near the quarry which could be affected. The quarry contributes to net economic benefit in the community through supporting local trucking operations and providing access to aggregate and other quarry products.

5.3.10 WATER SUPPLIES AND RESIDENTIAL WELLS

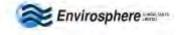
Nearby residents use drilled wells and dug surface wells for potable water supply; however there are no wells within 800m of the quarry study area. Groundwater recharge generated by the quarry is likely to be of high quality (low conductivity and dissolved solids and neutral in pH). Best management practices surrounding blasting will be followed, established operational procedures for fueling will be followed, and a contingency plan will be maintained to mitigate reasonable impacts on aquifers at the site.

5.3.11 Parks and Protected Areas

Welshtown Quarry site is not expected to be visible by tourists traveling by road, and road traffic activity due to the quarry is not expected to be high enough in volume to disrupt tourist traffic. Occasional blasting may be heard locally along Upper Clyde Road and in Shelburne (e.g. at the Island Provincial Park) but occurrences are likely to be brief, and distant, and not likely to be a significant concern to visitors/users of those areas. The quarry will be restored at the end of its useful life. Expansion of the quarry will not affect the integrity of any nearby protected areas.

5.3.12 RESOURCE USE—FORESTRY, HUNTING & TRAPPING

Use of the land for a quarry will remove the potential for logging the site, at least until after the quarry is closed and rehabilitated in future; however the area occupied by the quarry is relatively small in relation to the available forest resources in the area, and the overall impact on economic return is expected to be small. The quarry will occupy a relatively small area of habitat for furbearing and game species and will not have a significant impact on hunting and trapping.



5.4 BIOPHYSICAL IMPACTS—IMPACTS OF THE PROJECT ON THE ENVIRONMENT

5.4.1 AIR QUALITY, NOISE, AND LIGHT

Quarry activities are not expected to change from the previous scope of operations, however various project activities have the potential to generate dust, combustion emissions, noise, and light. In particular, operation of heavy equipment (e.g. earth movers, crushers), rock drilling and blasting, as well as onsite routine operations contribute to increased dust and particulate levels. Dust may also impact adjacent wetlands, which are typically nutrient-poor ecological systems where sphagnum moss predominates; however the relative contribution of the quarry is expected to be small relative to other sources such as atmospheric deposition. Noise levels can impact human use and enjoyment of the environment. Dust emissions are expected to be localized and short term and are expected to be minimal from routine operations. Dust management will be undertaken, including use of water spray and covering working and laydown areas with blasted rock, dust suppression systems on crusher equipment, and reducing equipment and vehicles speeds. Monitoring of airborne particulate emissions will be conducted at the request of NSE and in accordance with the Pit and Quarry Guidelines and the Nova Scotia Air Quality Regulations. Industry standards and best practices will be followed during all phases of operations.

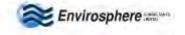
Exhaust emissions will occasionally be generated by the operation of vehicles and equipment and may be detected at a distance from the site and along Upper Clyde Road during transport of product. Vehicles and heavy equipment are expected to follow efficient operating procedures such as not idling unnecessarily when not in use. Given the relatively small size of the quarry and the scope of the planned operations, these emissions will be minimal (i.e. restricted to several pieces of heavy equipment, earth movers, trucks etc. as well as operation of crushers and asphalt plant) and will be localized and similar in type and amount to those produced during previous operations. Ambient air quality monitoring will be conducted at the request of NSE.

Noise levels from the expanded quarry are expected to be similar to those already produced at the site, since the operations are expected to be similar in size at a given time. Noise mitigation will include maintaining appropriate operational buffers, maintaining vehicles and heavy equipment in proper working order, and giving attention to traffic patterns around the site to reduce the need for heavy equipment to back up (thus reducing the frequency of backup beepers). The operator should ensure that heavy equipment does not exceed the noise limits specified in the Nova Scotia Pit and Quarry Guidelines. Blasting is expected to occur infrequently (1-2 times per year). All blasting events will be monitored for concussion and ground vibrations. Noise monitoring will be conducted at the request of NSE.

Occasional nighttime operations may be required. Light during nighttime operations— particularly during times of low-hanging cloud and fog—can attract migrating birds traveling over water towards the rest of the mainland of Nova Scotia. Measures can be taken to ensure use of directional lighting, which minimizes emanation of light upward and laterally over the horizon.

5.4.2 GROUNDWATER

Activities associated with the project including forest clearing, grubbing and removal of overburden, and blasting, influence groundwater flow locally in the vicinity of the quarry, but are not expected to influence groundwater aquifers over a broader area. The amount of recharge area involved in project activities is



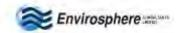
moderate in relation to the overall size of the aquifers in the general vicinity; however the quarry floor will continue to add recharge in approximately the same amount as at present. A contingency plan is expected to be established to manage any spill or release occurrences potentially impacting groundwater in the area. A groundwater monitoring program will be established to determine baseline groundwater quality and provide on-going monitoring to ensure that any possible effects of the quarry are identified. Overall, the effect on overall groundwater flow patterns are expected to be negligible.

5.4.3 HYDROLOGY

Expansion of the quarry will modify the existing hydrology at the site, resulting in an artificial though managed regime of surface water movement and runoff at the site. The proposed expansion area is split between the watersheds of the Roseway River on the east; and Birchtown Brook on the west. Due to the topography, with the height of land in the approximate centre of the property, precipitation and groundwater intercepted by the quarry, however, has the potential to be channelled by quarry drainage systems to either watershed, and to the south, and consequently supply to surface waters in the vicinity is not expected to be disrupted significantly. Surface water runoff from the quarry is inherently intermittent however this will buffered by the drainage system and associated wetlands and is not expected to affect overall flow characteristics in downstream areas significantly. Runoff from the outside areas of the quarry such as the surrounding berms will be managed to ensure that it meets acceptable environmental standards. Dexter Construction will maintain the drainage management system which is currently in place and continue to manage the flow in a natural way and minimize damage to the local landscape.

5.4.4 WATER QUALITY

Water quality leaving the quarry is expected to be high, and is not expected to impact downslope areas, in particular the Roseway River. There are no watercourses within 100 m of the study area. Quality of water leaving the site and entering groundwater is high, due both to the onsite management and the lowcontaminant characteristics of the bedrock. Quarry rock is within acceptable limits for sulphur and acidgenerating potential. Blasting is not expected to result in groundwater quality changes, and, as is current practice, potential releases of chemicals such as nitrates used in blasting will be monitored. Forest clearing and grubbing activities can lead to releases of fines from the soil, resulting locally in elevated suspended sediment levels but little surface water flow from grubbed areas is expected off the site and sediments will be removed during flow through the adjacent landscapes. Possible release of other contaminants such as oils and lubricants from operating equipment is expected to be mitigated by normal precautions on equipment operations and fuelling locations. Contaminants arising from operations of the quarry are expected to be exceedingly low. All activities will conform to the Nova Scotia Erosion and Sedimentation Control Handbook (NSE 1988) and the Nova Scotia Pit & Quarry Guidelines (NSE 1999). Runoff from road surfaces potentially can lead to temporarily elevated suspended sediment levels in flows in ditches adjacent to them, although effects would be short term. Impact of the quarry on water quality in adjacent streams and other waters is expected to be negligible.



5.4.5 Freshwater Aquatic Environments and Wetlands

There are no permanent streams within 100 m of the study area. Wetlands around the fringes of the study area have been intentionally avoided in determining the proposed expansion area. Any wetland removal will be negotiated with Nova Scotia Environment following the normal wetland alteration approval process and all wetlands which are removed or altered will be compensated for as development proceeds. Because surface water leaving the quarry is expected to parallel the present regime, wetlands in adjacent areas downslope of the quarry are not expected to experience a significant change in the source or supply of water and therefore are unlikely to be affected. Quantities of runoff arising from the site in future from the outer slopes of berms and grubbings piles will be approximately the same as at present and will remain in the same watershed. The quarry is unlikely to generate significant quantities of contaminants or suspended sediments that could impact any freshwater habitat.

5.4.6 Terrestrial Environments


Proposed expansion will utilize areas which are mainly medium-aged softwood and mixed forest—types which are common in the general vicinity, and in particular locally at the site—and the quarry will not remove a large proportion of either type. Some of the features of the site and those associated with bedrock uplands in general, including exposed bedrock and its plant communities including Reindeer Lichen and Golden-heather have been avoided in determining the expansion area.

5.4.7 FISH AND FISH HABITAT

None of the proposed project activities will physically impact potentially fish bearing streams. Surface runoff from the site is distributed into the two watersheds headwaters spanned by the proposed expansion area, and the quarry will occupy a relatively small area in relation to both watersheds as a whole. Fish passage at the main outflow of a stream near the quarry into the Roseway River is blocked by a hanging culvert and there is not suitable upstream fish habitat. Water quality typically found in runoff from the quarry will be monitored and is expected to meet guidelines for maintenance of Freshwater Aquatic Life. All guidelines for activities and timing of blasting in the quarry will be followed. Overall the effects of the quarry construction and operations are expected to be negligible.

5.4.8 FLORA AND FAUNA AND HABITAT

Expanding the Welshtown Quarry will remove existing terrestrial ecosystem (plants and animals) in the footprint of the quarry. With time, areas no longer suitable for quarry operations will be remediated, through a site reclamation plan which will be established as a condition of quarry approval. Plant and animal communities that arise in remediated areas will likely differ to some degree from those at present; however, a goal of remediation will be to ensure that conditions (e.g. soil types and topography) are reasonably restored to pre-existing conditions, to allow natural communities to regenerate. During recovery and revegetation of abandoned areas, the forest succession will provide habitat for a moderate diversity of species. Removal of forest cover is a feature that quarry development shares with logging activities, which affects local ecosystems to a moderate degree, and is allowed in Nova Scotia. Normal management practices regarding forest clearing, such as avoidance of cutting or major clearing activities during critical breeding periods of songbirds from mid-April to mid-September, will reduce loss of nesting birds in forest areas. Expansion of the Welshtown Quarry will result in only a comparatively small change



in the coverage of natural and mature forest stands in the area and is expected to have comparatively small impact on interior forest birds and wildlife. During operations, modified areas of the quarry offer potential nesting sites for certain species of birds and other wildlife, including hunting spaces for species such as owls and nesting for ground nesting birds such as nighthawks. Quarry employees should be educated on the need to check areas for activity and nests including both ground- and tree-nesting birds, before undertaking activities which would disturb established surfaces. Night operations and use of lights have various effects, including attracting insects which otherwise would need darkness to mate and reproduce; light pollution is considered to be an important factor globally in decline of songbird populations, through declines in populations of some insects. Night operation lighting during migration periods (August – September) would attract migrating birds. Lighting used at the site should focus downward and below the normal horizon, to limit visibility by birds and insects from a distance.

5.4.9 SPECIES AT RISK

No federally or provincially-listed species at risk, or species more sensitive than S3 ranking (vulnerable), were found in the proposed expansion area. Moose and Canada Lynx (both provincially listed as Endangered) are known to occur in the general area of the study site. Red-breasted Nuthatch (status vulnerable) occurred during the site surveys. Common Nighthawk, a ground-nesting species, potentially could nest in grubbed and marginal but open areas of the quarry; employees should be made aware of the need to check areas for activity and nests before undertaking activities which would disturb established surfaces. Activities such as logging and site clearing should be scheduled outside the April to August nesting period for breeding birds such as Red-breasted Nuthatch. Lights during night operations during migration periods (April – June, August – September) would attract various bird species and insects, which could include species at risk. Lighting used at the site should focus downward and below the normal horizon, to limit visibility from a distance.

5.4.10 NATURAL AREAS & WILDERNESS

Natural areas in the vicinity of the site such as the Roseway River are appreciated by locals and tourists alike, and the Shelburne area is dominated by natural areas, including some of the most remote and wild areas of Nova Scotia. Residential use along the Upper Clyde Road, and in Shelburne, contrast with the undeveloped forested areas over much of the landscape in the vicinity of the quarry, and Welshtown Quarry affects a small proportion of the natural landscape at the site and has a limited effect on visitors to the area who are looking for nature experiences. Dexter Construction is committed to minimizing potential effects of the quarry, in particular to reduce traffic, noise, dust and light from operations. Restoration should also consider values important in conservation of biological communities and ecosystems, as well as changes in physical conditions that could affect those communities. Normal procedures such as dust control and light management will help to minimize impacts on natural and wilderness values at the site.

6 IMPACTS OF THE ENVIRONMENT ON THE PROJECT

The operating quarry will not be impacted in general by weather, including high rainfall and precipitation. Quarry design, which includes site water management, is required to account for extreme rainfall events. Aggregate and other rock products stored at the site are stable under varying conditions of rainfall and




Table 9. Potential interactions between project activities and operations and Valued Environmental Components (VECs) for Welshtown Quarry expansion.

General Category of VEC				Bio	ophysi	cal								Soci	oecon	omic				
		I	1			1	1	1	1		I	1	I				1	1	l	I
Project Component (potential interactions shown by ✓)	Air Quality, Noise and Light	Groundwater & Hydrology	Water Quality	Freshwater Aquatic Environments and Wetlands	Terrestrial Environments	Natural Areas & Wilderness	Fish and Fish Habitat	Flora & Fauna Species & Habitat	Species at Risk	Mi'kmaq	Cultural/Historical	Recreation, Tourism & Viewscape	Residential Use	Recreational, Commercial & Mi'kmaq Fishing	Water Supplies/ Residential Wells	Economy, Land Use, and Value	Transportation	Commercial /Industrial Use	Parks & Protected Areas	Forestry Hunting /Trapping
Construction																				
Site Acquisition, Use/Removal of Resources	✓	✓	~	✓	✓	✓	✓	✓	✓	✓	✓	✓		✓	✓	✓	✓	✓		✓
Site Clearing/Grubbing	✓	✓	✓	✓	✓	✓	✓	✓			✓	✓	✓		✓				✓	✓
Drilling	✓	✓				✓			✓			✓	✓		✓				✓	
Blasting	✓	✓	✓	✓		✓	✓	✓	✓			✓	✓		✓				✓	
Lights & Noise	✓					✓		✓	✓			✓	✓						✓	
Operation																				
Moving/Transporting Rock and Product	✓					✓		✓				✓	✓			✓	✓	✓	~	
Crushing	✓					✓						✓	✓						✓	
Washing		✓	✓	✓			✓													
Lights & Noise	✓					✓		✓	✓			✓	✓						✓	
Site Runoff Management		✓	✓	✓			✓							✓	✓					
Portable Asphalt Plant	✓					✓		✓				✓	✓						✓	
Onsite Materials Storage			✓	✓											✓					
Accidents (Fires/Oil & Fuel Spills)	✓	✓	~	✓		✓	✓	✓				✓	✓		✓				✓	✓




Table 10. Summary of impacts and mitigation on Valued Environmental Components, Welshtown Quarry Expansion.

Expansion.								
VEC	Project Component	Nature of Effect	Significance	Nature of Impact	Mitigation	Significance after Mitigation		
		віорн	YSICAL COMPON	IENTS				
		Noise and dust from heavy equipment during site clearing and grubbing.	Significant	Negative	Take steps to reduce noise sources such as engine braking. Maintain vehicles and equipment to reduce noise and emissions generated from worn parts.	Not significant.		
	Construction	Drilling and blasting.	Significant	Negative	Monitor noise levels and undertake to avoid exceedances of regulatory levels.	Not significant.		
		Light from the quarry can be seen in neighbouring areas.	Significant	Negative	Use directional lighting with downward and lateral focus to minimize light leaving the quarry during night operations.	Not significant.		
Air Quality, Noise & Light	Operation	Noise from drilling and blasting; crusher; heavy equipment operation; dust.	Significant	Negative	Monitor noise levels and undertake to avoid exceedances of regulatory levels. Institute measures for dust control.	Not significant.		
		Noise from engine breaking of trucks on Upper Clyde Road and at Hwy 3 intersection, Shelburne	Significant	Negative	Instruct truck operators to avoid use engine breaking leaving the quarry and in populated areas.	Not significant.		
		Light from the quarry can be seen in neighbouring areas.	Significant	Negative	Use directional lighting with downward and lateral focus to minimize light leaving the quarry at night.	Not significant.		
		Dust from crushing operations and site activities.	Significant	Negative	Water spray systems on crushing spreads to reduce dust. Water spray or other approved dust suppressant on quarry access road and working areas to reduce the resuspension of dust.	Not significant		
Groundwater/	Construction	Forest and soil removal changes surface and ground water flow levels and patterns.	Negligible	Negative	Use site runoff management to minimize impacts. Likely changes in groundwater and runoff patterns will be small.	Not significant.		
Hydrology	Operation	Blasting fractures bedrock, disturbs till, and changes groundwater flow patterns. Drilled wells	Significant	Negative	Monitor groundwater quality and movement to determine changes.	Not significant.		




Table 10. Summary of impacts and mitigation on Valued Environmental Components, Welshtown Quarry Expansion.

VEC	Project Component	Nature of Effect	Significance	Nature of Impact	Mitigation	Significance afte Mitigation
		in bedrock and surface wells can be disturbed				
	Operation	Quarry and work areas change surface water flows. Increased peak stormwater flows. Washing product creates silt- laden surface flows.	Significant	Negative	Onsite water management to moderate extreme surface water runoff and suspended sediment levels; measures to maintain normal flow regime. Aggregate washing arranged in closed loop system to retain all wash water onsite.	Not significant
	Operation	Accidental hydrocarbon spills and blasting residues contaminate groundwater.	Significant	Negative	Measures to minimize danger of spills; monitor and control nitrates from blasting; proper fuel handling strategies, onsite emergency numbers, spill kits etc.; Avoid refueling near watercourses.	Not significant
Water Quality	Construction	Altered surface water flows and turbidity in watershed flowages from site runoff.	Negligible	Negative	Erosion and sedimentation controls in work areas. Onsite water management to moderate surface water runoff and suspended sediment levels.	Not significan
	Operation	Dust & suspended sediment from operations potentially enters local watershed. Chemicals (e.g. nitrates) from explosives entering runoff.	Significant	Negative	Onsite dust control and water management to moderate surface water runoff and suspended sediment levels. Erosion & sedimentation controls. Closely monitor chemical residues after blasting.	Not significan
	Operation	Water chemistry changes in runoff from stockpiles stored on site.	Negligible	Negative	Best management practice allows leaving piles exposed to the environment. Monitor settling ponds; stormwater management.	Not significant
Natural Areas & Wilderness	Construction & Operation	Presence of quarry, emissions, dust etc., detracts from public perception of wild quality of area. Site is not near popular wilderness areas.	Negligible	Negative	Area affected is small in relation to remaining natural areas, and previous development and logging has occurred in the area, diminishing value of natural areas and wilderness. Attempt to minimize footprint and avoid damage to areas that contribute most to	Not significant

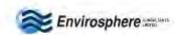


Table 10. Summary of impacts and mitigation on Valued Environmental Components, Welshtown Quarry Expansion.

VEC	Project Component	Nature of Effect	Significance	Nature of Impact	Mitigation	Significance after Mitigation
					supporting the natural ecosystem and enhancing values. Manage releases of dust and light, and control noise.	
Freshwater Aquatic Environments	Construction	Potential for local high suspended sediments and nutrient levels from grubbings, road construction, and locally-diverted flows.	Negligible	Negative	Preserve wooded buffer areas for quarry. Onsite water management and sedimentation controls to moderate surface water runoff and suspended sediment levels.	Not significant.
	Operation	Surface runoff with dust, nutrients and contaminants. Residues from aggregate washing. Reduced water availability from evaporation from pit floor and exposed surfaces.	Negligible	Negative	Maintain forested buffers. Onsite water management. Sedimentation ponds and storage wash water during off peak season. Minimize unvegetated areas.	Not significant.
	Operation	Higher peak flows and suspended sediment during activities.	Significant	Negative	Onsite water management to store wash water. Preserve woodland in buffer areas of quarry.	Not significant.
	Operation	Releases of chemicals from blasting and runoff from materials stored on site.	Negligible	Negative	Isolate and treat runoff from work areas and stored materials piles.	Not significant.
	Construction & Operation	Accidental spills of hydrocarbons on site.	Significant	Negative	Provide pollution prevention and emergency measures.	Not significant.
Terrestrial Environments	Construction	Grubbing, road construction, pit preparation. Damage to natural forest ecosystem, and associated species.	Significant	Negative	Maintain property boundary buffers. Conduct species specific breeding bird surveys prior to development stages. Monitor speciesat-risk birds. Conduct forest removal in small stages corresponding to site development and not in breeding period for birds.	Not significant.
	Operation	Dust, nutrient inputs from runoff, changes to environment and	Negligible	Negative	Maintain property boundary buffers. Conduct species specific breeding bird surveys	Not significant.




Table 10. Summary of impacts and mitigation on Valued Environmental Components, Welshtown Quarry Expansion.

VEC	Project Component	Nature of Effect	Significance	Nature of Impact	Mitigation	Significance afte Mitigation
		functioning of forest communities.			prior to excavation. Be aware of critical times for rare species which might occur.	
	Construction	Change runoff patterns at site in local and adjacent watersheds.	Negligible	Negative	Runoff management to maintain flow to natural watersheds and to avoid sudden runoff events.	Not significant
	Operation	Site runoff management and water use affects hydrological and groundwater regime.	Negligible	Negative	Ensure the runoff from the site is managed to avoid sudden runoff events.	Not significant
Fish & Fish Habitat	Construction & Operation	Small releases of oils, hydraulic fluids etc. from operating equipment. Accidental spills of hydrocarbons on site.	Negligible	Negative	Maintain equipment to minimize loss of lubricants and fuels. Provide pollution prevention and emergency measures.	Not significant
	Operation	Accidental spills into watercourses due to vehicle accidents on roads in area.	Negligible	Negative	Recommend safe driving practices for truckers and staff and reduce speed in vicinity of quarry key intersections. Provide pollution prevention and emergency measures.	Not significant
Terrestrial Flora & Fauna & Habitat	Construction	Removal of Existing Forest Communities	Negligible	Negative	Restore damaged and unused parts of the site (e.g. grubbings and waste rock piles) as soon as possible. Long-term site rehabilitation plan developed with NSE. Cut forest short term only as needed to expand quarry. Conduct species specific breeding bird survey in northeast part the property prior to excavation.	Not significant
	Construction & Operation	Accidental contaminant releases, contamination of habitat.	Significant	Negative	Provide pollution prevention and emergency measures & response capability. Remediate areas affected by spills.	Not significant
		Artificial light from operations influences movements of birds and insects.	Significant	Negative	Use directional lighting with downward focus to minimize light leaving the quarry.	Not significant
		Removal of potential forest and wildlife	Negligible	Negative	Small area affected relative to total available. Minimize footprint of	Not significant




Table 10. Summary of impacts and mitigation on Valued Environmental Components, Welshtown Quarry Expansion.

			Expansion.			
VEC	Project Component	Nature of Effect	Significance	Nature of Impact	Mitigation	Significance afte Mitigation
		resource (i.e. wildlife habitat)			quarry. Restore and rehabilitate areas not used. Leave mature standing trees where	
		Quarry affects wildlife movement patterns and connectivity of habitats.	Significant	Negative.	possible as nest cavities. Restoration should include consideration for wildlife movement through the restored site.	Not significant
	Construction	Red-breasted Nuthatch occurs in forest at the site.	Significant	Negative	Survey for additional occurrences of species. Develop management plan. Minimize footprint and maintain as much natural (uncut) natural vegetation as possible.	Not significant
		Removal of potential habitat for Moose and Canada Lynx	Negligible	Negative	Small area affected relative to total available. Minimize footprint of quarry.	Not significant
Species at Risk	Operation	Sound from blasting can harm bats and birds.	Negligible	Negative	Minimize blasting activity and concentrate in spring and fall (outside breeding and migratory periods) when species are absent.	Not significant
		Light influences movements of species at risk birds migrating overland.	Significant	Negative	Use directional lighting with downward and lateral focus to minimize light leaving the quarry.	Not significant
		Open and revegetated areas and grubbings piles may be occupied by nesting species such as nighthawks.	Significant	Negative	Educate personnel to look for bird life prior to activities; periodically conduct nesting bird survey at site to identify bird issues.	Not significant
		SOCIOE	CONOMIC COMP	ONENTS		
		Any land use conflicts with Mi'kmaq Right to Use land	Significant	Neutral	Consult with Mi'kmaq in developing quarry.	Not significant
Mi'kmaq	Construction and Operation	Contamination of surface waters may affect fish populations in Roseway River potentially used by Mi'kmaq.	Negligible	Negative	Employ surface water monitoring program. Use Best Management Practices for quarries. Avoid accidental releases of contaminants. Avoid vehicle accidents on Upper Clyde Road.	Not significant
Archaeological, Cultural and Historical Significance	Construction	Expansion may affect undiscovered artifacts.	Not significant	Negligible	Unlikely that artifacts occur at site. Stop work and report discoveries.	Not significant




Table 10. Summary of impacts and mitigation on Valued Environmental Components, Welshtown Quarry Expansion.

VEC	Project Component	Nature of Effect	Significance	Nature of Impact	Mitigation	Significance afte Mitigation
					Minimize project footprint.	
Recreation	Construction & Operation	Quarry traffic & activities affects local low impact recreation (e.g. walking and ATVs along Upper Clyde Road; canoeing on Roseway River).	Not significant	Negative	Users will be aware of activity at quarry but will not be otherwise impacted by it. Signage of truck use, dangers, and quarry activity.	Not significant
Tourism and Viewscape	Construction & Operation	Presence of quarry affects public perception of wilderness values.	Negligible	Negative	Quarry cannot be seen from a distance. Dust & noise control. Maintain a clean operation. Rehabilitate areas no longer needed for activity and future development.	Not significant
Residential Use	Construction & Operation	Noise; light pollution; dust; odours; operation of trucks and transportation of heavy equipment.	Significant	Negative	Use best management practices to reduce disturbance to nearby residents. Inform residents about quarry operations. Provide community with safety information for truck traffic and quarry operations.	Not significant
Recreational and Mi'kmaq Hunting	Construction & Operation	Accidental hydrocarbon spills and blasting residues contaminate surface waters.	Negligible	Negative	Not an important local activity. Provide pollution prevention, emergency measures & response capability. Identify and control contaminant releases.	Not significant
and Fishing	Construction	Loss of forested area under quarry footprint.	Not significant	Negative	Rehabilitate areas no longer needed for activity and future development. Minimize cutting outside quarry footprint.	Not significant
Water Supplies & Residential Wells	Construction and Operation	Blasting potentially impacts local aquifers.	Significant	Negative	Develop groundwater- monitoring plan in consultation with NSE. Monitor local wells.	Not significant
Economy, Land Use and Value	Construction & Operation	Removal of potential forest and wildlife resource (e.g. forestry & trapping).	Not significant	Negative	Small area affected relative to total land available. Minimize footprint of quarry. Restore and rehabilitate areas not used.	Not significant
Transportation	Operation	Wear on highway	Negligible	Negative	Current levels low and will not increase.	Not significant




Table 10. Summary of impacts and mitigation on Valued Environmental Components, Welshtown Quarry Expansion.							
VEC	Project Component	Nature of Effect	Significance	Nature of Impact	Mitigation	Significance after Mitigation	
	Operation	Collisions with trucks and equipment on Upper Clyde Road and Highway 3.	Not significant	No Change	Use good signage, have speed policy in vicinity of quarry. Safety training for truck drivers.	Not significant	
Industrial & Commercial Use	Operation	No businesses nearby.	Negligible	Neutral	Quarry helps to maintain access roads to site for future development.	Not significant.	
Resource Use Forestry, Hunting & Trapping	Construction & Operation	Removes woodland; game habitat.	Not significant	Negative	Relatively small area is used. Minimize footprint.	Not significant.	
Parks and Protected areas Construction & Shell Operation pai		Noise and blasting can be heard from Shelburne and other parks and nature areas in the general viicnity.	Not significant	Neutral	Employ best management practices for all aspects of quarry operation, in particular control of noise, light, & dust.	Not significant.	

wind. Integrity of any runoff management structures at the site must be maintained and appropriately designed to remove the possibility of catastrophic failure. Changing climate may increase the operating season for transportation projects, and the need for aggregates produced by the quarry.

7 CUMULATIVE EFFECTS


Because of the remoteness of the location, all the potential impacts of the quarry operation (dust, noise, lights, blasting, traffic volume, etc.) are unlikely to be compounded by other development or human activity. Since site operations are not expected to increase in frequency or scope from past use, the cumulative effect of other local human activity is not expected to increase from past levels.

8 MONITORING

In accordance with the Pit and Quarry Guidelines under the NS Environment Act and the Industrial Approval for the quarry site, Dexter Construction is required to implement surface and groundwater monitoring programs to monitor hydrological conditions and water quality. All blasting events will be monitored for concussion and ground vibration. Routine monitoring of noise levels and particulate levels will be conducted at the request of NSE. Additional monitoring for select species and/or environmental features will be conducted when necessary.

9 Public Consultation

Informing the public and Mi'kmaq about proposed industrial activities which potentially affect them is an important part of environmental and project management. Potential benefits include exposure to local knowledge, which may improve environmental performance, and overall operations of the project; and



public involvement and support in subsequent operations. In addition to contacts already made in developing this assessment and in conducting operations in the Shelburne and Welshtown areas, Dexter Construction will be undertaking consultations with the local community through public notices, contacts with municipal and provincial government officials, and engagement with the Mi'kmaq about the project and its implications; as well as the plans for using the resources at the site in an environmentally acceptable manner.

10 Personal Communications

Boulder Cove Cottages, July 2020

Mr. Robert Davis, Resident of Welshtown, July 2020.

Mr. Gordon Williams, Resident of Welshtown, September 2020

Mrs. Waterine Faye, Resident of Welshtown, September 2020

Mr. Lee Hartley, Resident of Welshtown, September 2020

11 REFERENCES

Atlantic Conservation Data center (ACCDC) 2020. Report on the database search of species of conservation status for Welshtown, NS. Report to Envirosphere Consulting Ltd., March 2020.

Canadian Council of Ministers of the Environment (CCME). 1999. Water Quality Guidelines for the Protection of Aquatic Life. http://st-ts.ccme.ca/en/index.html?chems=all&chapters=1&pdf=1

Canadian Environmental Assessment Agency (CEAA). 2014. Town of Shelburne Long-Term Well Project: Comprehensive Study Report. January 2014. https://iaac-aeic.gc.ca/050/documents/p63955/97832E.pdf

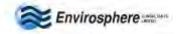
Cann, D. B. et al. 1961. Soil Survey of Shelburne County Nova Scotia. Report No. 10, Nova Scotia Soil Survey. Truro, Nova Scotia 1961.

CBCL Limited. 2015. Draft report – Shelburne infrastructure study; Prepared for the Town of Shelburne and the Municipality of the District of Shelburne. September 2015.

https://www.municipalityofshelburne.ca/municipal-documents/337-draft-shelburne-infrastructure-study-29092015/file.html

Cross, A. 2020. Environmental Screening 2020-03-09, Welshtown Quarry Expansion. Communities, Culture and Heritage, Nova Scotia Government. April 14, 2020.

Cultural Resource Management Group (CRM) Ltd. 2020. Welshtown Quarry Expansion, Archaeological Resource Impact Assessment 2020. Welshtown, Nova Scotia. Final Report to Municipal Enterprises Limited and the Special Places Program of NS Department of Communities, Culture and Heritage, May 2020.



Drage, N., Drage, J., Tipton, E., and Hartley, E. 2016. Results of a well water quality survey in Eastern Shelburne County. *Geoscience and Mines Branch*. Nova Scotia Department of Natural Resources, p. 29-37. https://novascotia.ca/natr/meb/data/pubs/16re01/16re01-05drage.pdf

Environment Canada. 2014. Recovery Strategy for the Vole Ears Lichen (Erioderma mollissimum) in Canada [Proposed]. Species at Risk Act Recovery Strategy Series. Environment Canada, Ottawa. v + 27 pp. https://www.sararegistry.gc.ca/virtual_sara/files/plans/rs_erioderme-mouvole_ears_lichen_prop_0614_e.pdf

Gilhen, J. 1984. Amphibians and Reptiles of Nova Scotia. Nova Scotia Museum, Halifax, N.S. 162 p.

Johnson, K. 2018. Shelburne County is King of N.S. Seafood Purchase Values. Atlantic Fisherman. December 12, 2018. https://atlanticfisherman.com/shelburne-county-is-king-of-n-s-seafood-purchase-values/

Mallinson, T. 1988. Report on Geology and Till Geochemistry on Exploration Licenses # 12546 Naugler's Settlement, Nova Scotia. *Mines and Energy*.

https://www.novascotia.ca/natr/meb/data/ar/1988/AR ME 1988-383.pdf

Maritime Breeding Bird Atlas. 2020. Second Atlas of Breeding Birds of the Maritime Provinces. Bird Studies Canada & Partners.

Newell, R. E. 2019. Botanical Survey for a Proposed Quarry Expansion at Welshtown, Shelburne County, Nova Scotia. Fall 2019 botanical survey.

¹Nova Scotia Department of Fisheries and Aquaculture [NSDFA]. 2020. Nova Scotia Anglers' Handbook and 2020 Summary of Regulations. https://beta.novascotia.ca/sites/default/files/documents/1-2412/anglers-handbook-en.pdf


²Nova Scotia Department of Fisheries and Aquaculture [NSDFA]. 2020. Nova Scotia Freshwater Fish Species Distribution Records. Open Data Nova Scotia.

Nova Scotia Department of Lands and Forestry (NSDLF). 2020. Hunter and Trapper Harvest Statistics. Large Mammals. Furbearer Harvest Statistics. Upland Game. https://novascotia.ca/natr/hunt/stats-index.asp

Nova Scotia Department of Municipal Affairs (NSDMA). 2019. Municipal Statistics Annual Report 2017-18. https://beta.novascotia.ca/sites/default/files/documents/1-1759/municipal-statistics-annual-report-2018-en.pdf

Nova Scotia Federation of Agriculture. 2017. Statistical Profile of Shelburne County. http://nsfa-fane.ca/wp-content/uploads/2017/07/Statistical-Profile-of-Shelburne-County.pdf

Nova Scotia Museum. 2020. Reptiles and Amphibians Collection. https://novascotia.ca/museum/amphibians/defaulten.asp



Nova Scotia Open Data Portal. 2020. Traffic Volumes – Provincial Highway System. https://data.novascotia.ca/Roads-Driving-and-Transport/Traffic-Volumes-Provincial-Highway-System/8524-ec3n. Accessed August 2020.

Nova Scotia Power Incorporated (NSPI). 2018. Hydro Asset Study. Redacted – Confidential Information Removed. December 18, 2018. https://irp.nspower.ca/files/key-documents/background-materials/20181221-NS-Power-Hydro-Asset-Study-REDACTED.pdf

Rogers, H. D. and Barr, S. M. 1988. Petrology of the Shelburne and Barrington Passage Plutons in Southern Nova Scotia. *Maritime Sediments and Atlantic Geology*. 24, p. 21-31.

Southwest Nova Biosphere Reserve (SNBR). 2020. Your Biosphere. Frequently Asked Questions. http://swnovabiosphere.ca/your-biosphere/

Species at Risk in Nova Scotia: Identification and Information Guide. 2015. http://speciesatrisk.ca/SARguide/

Statistics Canada. 2017. Shelburne, MD [Census subdivision], Nova Scotia and Nova Scotia [Province] (table). Census Profile. 2016 Census. Statistics Canada Catalogue no. 98-316-X2016001. Ottawa. Released November 29, 2017. https://www12.statcan.gc.ca/census-recensement/2016/dp-pd/prof/index.cfm?Lang=E (accessed August 19, 2020).

White, C. E., Horne, R. J., Teniere, P. J., Jodrey, M. J. and King, M. S. 2001: Geology of the Meteghan River-Yarmouth area: a progress report on the Southwest Nova Scotia Mapping Project; in Minerals and Energy Branch, Report of Activities 2000, ed. D. R. MacDonald; Nova Scotia Department of Natural Resources, Report ME 2001-1, p. 95-111.


White, C. E.; Palacios, T.; Jensen, S.; Barr, S. M. (2012). "Cambrian-Ordovician acritarchs in the Meguma terrane, Nova Scotia, Canada: Resolution of early Paleozoic stratigraphy and implications for paleogeography". Geological Society of America Bulletin. 124 (11–12): 1773.

Williams, J. 2018. Independent Review of Forest Practices in Nova Scotia – Addendum. Section 21: Market Access. https://novascotia.ca/natr/forestry/Forest Review/FP Addendum.pdf

Western Woodlot Service Cooperative Ltd (WWSC). Accessed September 2020. https://www.westernwoodlotcoop.com/whywest


12 LIMITING CONDITIONS

The American Society for Testing and Materials Standards of Practice and the Canadian Standards Association state that no environmental assessment can wholly eliminate uncertainty regarding the recognition of potential environmental liabilities. The intent of the assessment is to reduce, but not eliminate, uncertainty regarding projects, giving reasonable limits of time and costs.

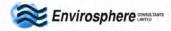


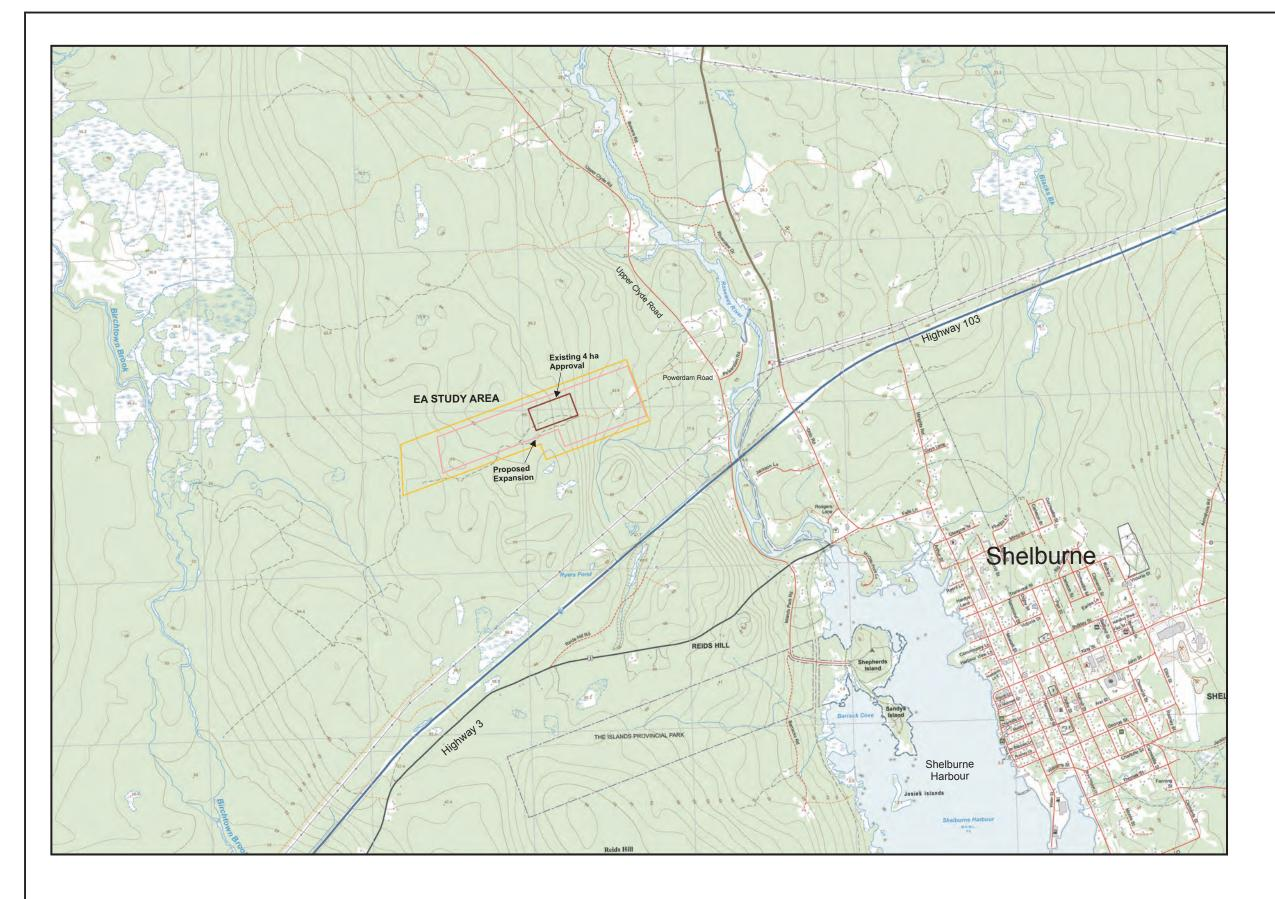
The conclusions of this report are based in part on the information provided by others, which is assumed to be correct. The potential exists that unexpected environmental conditions may be encountered at the site and with the project, not specifically investigated. Should this occur, the proponent and regulatory authorities must be notified so that we may decide if modifications to our conclusions are necessary.

The findings of this investigation are based on research and investigations carried out in October 2019 – September 2020 and the generally accepted assessment practices of our industry. No other warranty is made.



APPENDIX A MAPS





THE MUNICIPAL GROUP OF COMPANIES

DEXTER CONSTRUCTION COMPANY LTD.

WELSHTOWN QUARRY EXPANSION

Welshtown, Nova Scotia

Site Location and Features

EA Study Area

Proposed Expansion

Mapping by: Envirosphere Consultants Ltd. Windsor, Nova Scotia September 2020

Base Map: NTS 1:50,000, 20P14 Nova Scotia Geomatics Centre, 2013



Map A-1



Map A-2

THE MUNICIPAL GROUP OF COMPANIES

DEXTER CONSTRUCTION COMPANY LTD.

WELSHTOWN QUARRY EXPANSION

Welshtown, Shelburne County Nova Scotia

Aerial Imagery

EA Study AreaProposed Expansion

Mapping by: Envirosphere Consultants Ltd. Windsor, Nova Scotia May 2020

Google Earth: June 9, 2017



Existing 4 ha 82572397 80107014 25 **EA STUDY AREA** 50 ivi 867 roposed Expansion Shelburne Harbour

THE MUNICIPAL GROUP **OF COMPANIES**

DEXTER CONSTRUCTION COMPANY LTD.

WELSHTOWN QUARRY EXPANSION

Welshtown, Shelburne County, **Nova Scotia**

Property Ownership



Windsor, Nova Scotia May 2020



Map A-3



THE MUNICIPAL GROUP OF COMPANIES

DEXTER CONSTRUCTION COMPANY LTD.

WELSHTOWN QUARRY EXPANSION SHELBURNE COUNTY NOVA SCOTIA

Site Features

— 100 — Elevations (m)

Surface Waters

EA Study Area

30 m Buffer

Spring Pools

Sphagnum Spring Pools

Map by: Envirosphere Consultants Limited. Windsor, Nova Scotia, August 2020 Aerial Image: Google Earth, May 10, 2020.






THE MUNICIPAL GROUP OF COMPANIES

DEXTER CONSTRUCTION COMPANY LTD.

WELSHTOWN QUARRY
EXPANSION
SHELBURNE COUNTY
NOVA SCOTIA

Land Classification




Map by: Envirosphere Consultants Limited. Windsor, Nova Scotia, May 2020 Current Forest Data, Cycles 2 & 3 Nova Scotia Forest Inventory



Map A-5

APPENDIX B BOTANICAL SURVEYS

Fall 2019 & Spring/Early Summer 2020



Botanical Survey for a Proposed Quarry Expansion at Welshtown, Shelburne County, Nova Scotia

Botanical Survey for a Proposed Quarry Expansion at Welshtown, Shelburne County, Nova Scotia

Introduction

A fall survey of vascular plants was conducted at the site of a proposed quarry expansion at 10740 Upper Clyde Road, Welshtown, Shelburne County, Nova Scotia, on October 7th, 2019. The survey was conducted by botanist Ruth E. Newell, B.Sc. (Hons.), M.Sc. Observations from this survey are presented in this report.

The survey area, indicated by a yellow boundary in Fig. 1, is approximately 46.7 ha in size.

Primary habitats present within the survey area include: red maple swamps, a number of small wetlands including several marshes plus occasional, small, damp areas, coniferous woodland, mixed woodland, off highway vehicle trails and rock outcroppings. Much of the woodland has been cutover at various times in the past. Scattered large boulders occur throughout the property.

All vascular plants observed during this fall survey as well as the habitats in which they occur and their provincial general status ranks and Atlantic Canada Conservation Data Centre (ACCDC) subnational status ranks are provided in APPENDIX 1 at the end of this document. Information on these status ranks including status rank definitions can be found on the Atlantic Canada Conservation Data Centre (ACCDC) website (http://www.accdc.com) and Wild Species 2015, The General Status of Species in Canada website (at https://www.wildspecies.ca/).

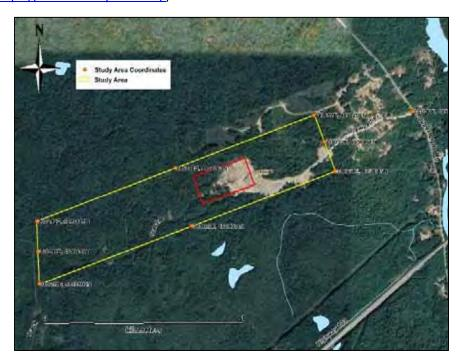


Figure 1. The Welshtown Quarry with the survey area delineated by the yellow border.

Results

Habitat Descriptions

1) Coniferous Forest (C)



Figure 2. Primarily coniferous woodland (20T 0309665E, 4849789N) with mosses dominating the forest floor.

Primarily coniferous woodland within the survey area is somewhat limited. Figure 2 shows part of a coniferous woodland located west of the existing quarry (about halfway between the existing quarry and the western boundary of the property). Balsam Fir (*Abies balsamea*) is the dominant tree species in this habitat.

Herbaceous and shrub species are generally sparsely distributed in this particular habitat and include Cinnamon Fern (*Osmundastrum cinnamomeum*), Bunchberry (*Cornus canadensis*), Inkberry (*Ilex glabra*) and Red Maple seedlings (*Acer rubrum*). Various mosses dominate the forest floor. A large moss-covered boulder is present in the background of Fig. 2.

Species of conservation concern:

There were no species of conservation concern observed in this habitat during this survey.

2) Red Maple Swamps (R)



Figure 3. A large Red Maple swamp located near the west end of survey area (20T 0309434E 4849596N). The dominant plant in the foreground is Cinnamon Fern (*Osmundastrum cinnamomeum*).

Several Red Maple swamps were observed during this survey (Figs. 3 & 4). It is considered quite likely that additional field work will lead to the discovery of more of these within the quarry property. Red Maple (*Acer rubrum*) and Balsam Fir (*Abies balsamea*) are the dominant tree species in this habitat. Commonly occurring herbaceous species and shrubs include New York Fern (*Thelypteris noveboracensis*), Cinnamon Fern (*Osmundastrum cinnamomeum*), Black Huckleberry (*Gaylussacia baccata*), Sheep Laurel (*Kalmia angustifolia*), Goldthread (*Coptis trifolia*), and Star Flower (*Lysimachia borealis*). Poison Ivy (*Toxicodendron radicans*) was observed in one of the swamps. Sphagnum mosses (*Sphagnum* spp.) form the dominant ground cover in these wetlands.

Species of conservation concern:

There were no species of conservation concern observed in this habitat during this survey.



Figure 4. Red Maple swamp at OHV trail culvert (20T 0309903E 4849763N).

3) Mixed Forest (M)



Figure. 5. Mesic mixed woodland occurring within the survey area.

The higher elevations on the property generally consist of large areas of mesic mixed woodland (Figs. 5 & 6). Much of this habitat has been cutover at various times in the past.

Tree species present include Balsam Fir (Abies balsamea), Red Maple (Acer rubrum), Red Oak (Quercus rubra), Red Spruce (Picea rubens) and White Pine (Pinus strobus). To a lesser extent, Large-toothed Aspen (Populus grandidentata) and White Birch (Betula papyrifera) are also present. In addition to the trees, there is often a dense high shrub layer (Fig. 6) present. Species within the shrub layer include Black Huckleberry (Gaylussacia baccata), Bayberry (Morella pensylvanica), Inkberry (Ilex glabra), Chokeberry (Photinia sp.) and Sheep Laurel (Kalmia angustfolia). Ground vegetation includes Starflower (Lysimachia borealis), Wintergreen (Gaultheria procumbens), Indian Cucumber-root (Medeola virginiana), Bracken (Pteridium aquilinum) and Wild Sarsaparilla (Aralia nudicaulis).

Species of conservation concern:

There were no species of conservation concern observed in this habitat during this survey.



Figure 6. Mesic mixed woodland with a dense shrub layer.



Figure 7. One section of an area of outcroppings located within the survey area (20T 0309572E 4849652N).

4) Outcrops (O)

A small area of rock outcroppings is located on the property at map coordinates 20T 0309572E 4849652N (Figs. 7 & 8). Commonly occurring shrub species in this exposed habitat include Black Huckleberry (*Gaylussacia baccata*), Lowbush Blueberry (*Vaccinium angustifolium*), Sheep Laurel (*Kalmia angustifolia*) and Bayberry (*Morella pensylvanica*). A variety of low shrubs (subshrubs) were also present including several that were not observed elsewhere on the property. These include Golden-heather (*Hudsonia ericoides*) and Broom Crowberry (*Corema conradii*).

Tree species that establish in this habitat type are often stunted, likely as a result of limited soil and moisture. Tree species observed here include Wire Birch (*Betula populifolia*), Red Oak (*Quercus rubra*), Red Spruce (*Picea rubens*) and White Pine (*Pinus strobus*).

Very few herbaceous species were observed in this habitat.

Various reindeer lichens (Cladonia spp.) are abundant on these outcrops (Fig. 7 & 8)



Figure 8. Extensive beds of reindeer lichens (*Cladonia* spp.) (whitish ground cover) occurring on rock outcrops within the survey area.

Species of conservation concern:

Golden-heather (*Hudsonia ericoides*) was observed on the rock outcrops described above (20T 0309572E 4849652N), during this survey (Fig. 9). Both the Nova Scotia General Status Rank and the Atlantic Canada Conservation Data Centre subnational status designation for this species is S2/imperilled (ORANGE). It is considered to be at high risk of extirpation in the province due to restricted range, few populations or occurrences, steep declines, severe threats, or other factors.



Figure 9. Golden-heather (*Hudsonia ericoides*) was observed on rock outcrops during this survey. This species is considered to be an **imperilled species** in Nova Scotia by the Atlantic Canada Conservation Data Centre (ACCDC) and the 2015 Wild Species of Canada Report.

5) Small wetlands (marshes and occasional small, damp, sphagnous areas)

Two small marshes were surveyed (20T 0309920E 4849790N; 20T 0310666E 4850153N).

One marsh (Fig. 10) may have been impacted by the construction of an OHV trail along its south edge. There are snags (standing dead trees) present in the open marsh suggesting that the construction of the trail may have resulted in more frequent or possibly permanent flooding, leading to the death of some of the existing trees and creating more open wetland habitat. A Red Maple swamp habitat occurs immediately to the south of the marsh and trail.

Common species in this marsh include Steeplebush (*Spiraea tomentosa*), Canada Manna Grass (*Glyceria canadensis*), Common Woolly Bulrush (*Scirpus cyperinus*), Black Huckleberry (*Gaylussacia baccata*), Red Maple (*Acer rubrum*), Cinnamon Fern (*Osmundastrum cinnamomeum*) and Black Spruce (*Picea mariana*).

A second marsh also has had a road built across it, but this does not appear to have negatively impacted the marsh (Fig. 11). The dominant species in this wetland is Button Sedge (*Carex bullata*). Other species present include Common Woolly Bulrush (*Scirpus cyperinus*), Soft Rush (*Juncus effusus*), Black Huckleberry (*Gaylussacia baccata*), Woodland Rush (*Juncus subcaudatus*) and Cinnamon Fern (*Osmundastrum cinnamomeum*).

Species of conservation concern observed in marsh habitat:

Woodland Rush (*Juncus subcaudatus*) occurs in the second wetland described above. This species is ranked as an S3/vulnerable (YELLOW) species, i.e., a species at moderate risk of extirpation in the jurisdiction due to a fairly restricted range, relatively few populations or occurrences, recent and widespread declines, threats, or other factors.



Figure. 10. Marsh habitat located along the main OHV trail southwest of the open quarry pit (20T 0309920E 4849790N).



Figure 11. Small marsh located near the east boundary of the survey area (20T 0310666E 4850153N).

In addition to marshes, various small low damp areas occur throughout the property (Fig. 12), some in woodland, others along old logging access routes. These generally have a sphagnous substrate and vascular plant species present include Common Woolly Bulrush (*Scirprus cyperinus*), Cinnamon Fern (*Osmundastrum cinnamomeum*), Inkberry (*Ilex glabra*), Sheep Laurel (*Kalmia angustifolia*), Bunchberry (*Cornus canadensis*), Snowberry (*Gaultheria hispidula*), etc.



Figure 12. A small, low, wet area along an old logging roadway (20T 0309693E 4849710N).

Species of conservation concern in small, damp, sphagnous areas:

There were no species of conservation concern observed in these areas during this survey.

6) OHV (off-highway vehicle) trails

A mix of native and exotic vascular plant species occur along the edges of OHV trails as well as directly on the trails themselves. Commonly occurring species observed during this survey in this habitat include: Green Alder (*Alnus alnobetula* ssp. *crispa*), Sweetfern (*Comptonia peregrina*), Wire Birch (*Betula populifolia*), Pinweed (*Lechea intermedia*), Pearly Everlasting (*Anaphalis margaritacea*), Calico Aster (*Symphyotrichum lateriflorum*), Downy Goldenrod (*Solidago puberula*), Rough Bentgrass (*Agrostis scabra*), Canada St. John's-wort (*Hypericum canadense*), Poverty Grass (*Danthonia spicata*) and Fall Dandelion (*Leontodon autumnalis*).

Species of conservation concern:

There were no species of conservation concern in this habitat.

Discussion

No species listed under either federal species-at-risk legislation or provincial species-at-risk- legislation were observed on the quarry property during this survey.

The majority of the vascular plant species observed and recorded during this current survey fall into the Nova Scotia general status rank categories of **GREEN, LIGHT GREEN** or **EXOTIC** with GREEN indicating a plant with a secure conservation status within the province, LIGHT GREEN indicating a species at a fairly low risk of extirpation and EXOTIC meaning a species that is considered to be non-native to Nova Scotia. The Atlantic Canada Conservation Data Centre subnational status ranks fall primarily into the categories of S5, S4 and SNA, also indicating that most species on site are not of conservation concern (S5 = **Secure** - Common, widespread, and abundant in the province; S4 = **Apparently Secure** - Uncommon but not rare; some cause for long-term concern due to declines or other factors; SNA = **Not Applicable** - A conservation status rank is not applicable because the species is not a suitable target for conservation activities a for example, non-native (exotic) species).

Two species were documented during this survey that have some degree of conservation concern. These are Golden-heather (*Hudsonia ericoides*) and Woodland Rush (*Juncus subcaudatus*).

Golden-heather was restricted to rock outcroppings and was relatively common in this particular habitat (Fig. 9). This species is listed as imperilled (S2) (ORANGE).

Woodland Rush was observed in one of the two marshes that were surveyed. It was not observed elsewhere on the property. This species is listed as vulnerable (S3) (YELLOW).

As this survey was conducted in the fall season, it is highly recommended that a late spring/early summer survey be conducted as a follow up to the current study to ensure early flowering or fruiting plants are documented.

APPENDIX

List of all vascular plants observed on the Welshtown quarry property during the October 7, 2019 survey, the habitats in which they occur and their current status ranks (both the Nova Scotia General Status Rank*and the Atlantic Canada Conservation Data Centre Subnational s-rank** are provided for each species). (Habitats: coniferous forest (C), mixed forest (M), Red Maple swamp (R), outcrops (O), small wet areas e.g., small marshes and damp, wooded and open areas (W), OHV (off-highway vehicle) trails (T).

Latin Name	Common Name	Nova Scotia General Status Rank*	ACCDC Subnational Status Rank**	Habitat(s)
Abies balsamea	Balsam Fir	S5/secure (green)	S5/secure	C, M, O, R, W
Acer rubrum	Red Maple	S5/secure (green)	S5/secure	C, M, O, R, T, W
Agrostis scabra	Rough Bent Grass	S5/secure (green)	S5/secure	T
Alnus alnobetula ssp. crispa	Green Alder	S5/secure (green)	S5/secure	Т
Anaphalis margaritacea	Pearly Everlasting	S5/secure (green)	S5/secure	Т
Aralia nudicaulis	Wild Sarsparilla	S5/secure (green)	S5/secure	M
Betula papyrifera	White Birch	S5/secure (green)	S5/secure	O, M, T
Betula populifolia	Wire Birch	S5/secure (green)	S5/secure	O, M, T
Carex bullata	Button Sedge	S4/apparently secure (light green)	S4/apparently secure	W
Comptonia peregrina	Sweetfern	S5/secure (green)	S5/secure	M, T
Coptis trifolia	Goldthread	S5/secure (green)	S5/secure	R
Corema conradii	Broom Crowberry	S4/apparently secure (light green)	S4/apparently secure	0
Cornus canadensis	Bunchberry	S5/secure (green)	S5/secure	C, M, R, W
Danthonia spicata	Poverty Grass	S5/secure (green)	S5/secure	Т
Dennstaedtia punctilobua	Hay-scented Fern	S5/secure (green)	S5/secure	M, W
Dichanthelium sp.	a panic grass	-	-	T
Doellingeria umbellata	Tall White Aster	S5/secure (green)	S5/secure	М
Drosera rotundifolia	Round-leaved Sundew	S5/secure (green)	S5/secure	Т
Dryopteris marginalis	Marginal Wood Fern	S5/secure (green)	S5/secure	0
Epigaea repens	Mayflower	S5/secure (green)	S5/secure	M, O, T
Eriophorum virginicum	Tawny Cottongrass	S5/secure (green)	S5/secure	W
Fragaria virginiana	Wild Strawberry	S5/secure (green)	S5/secure	W

Latin Name	Common Name	Nova Scotia General Status Rank*	ACCDC Subnational Status Rank**	Habitat(s)
Gaultheria	Creeping	S5/secure (green)	S5/secure	R, W
hispidula	Snowberry			
Gaultheria	Wintergreen	S5/secure (green)	S5/secure	M, O, W
procumbens				
Gaylussacia baccata	Black Huckleberry	S5/secure (green)	S5/secure	M, O, R, W
Glyceria canadensis	Canada Manna Grass	S5/secure (green)	S5/secure	W
Hamamelis	American Witch-	S5/secure (green)	S5/secure	M, O
virginiana	hazel	35/secure (green)	35/secure	IVI, U
Hudsonia	Golden-heather	S2/imperilled	S2/imperiled	0
ericoides		(orange)		
Hypericum canadense	Canada St. John's-wort	S5/secure (green)	S5/secure	Т
Hypericum gentianoides	False St. John's- wort	NA/exotic	SNA	Т
Ilex glabra	Inkberry	S5/secure (green)	S5/secure	C, M, O, T, W
Ilex mucronata	Mountain Holly	S5/secure (green)	S5/secure	W
Ilex verticillata	Common Winterberry	S5/secure (green)	S5/secure	M, W
Juncus effusus	Soft Rush	S5/secure (green)	S5/secure	W
Juncus	Woodland Rush	S3/vulnerable	S3/vulnerable	W
subcaudatus		(yellow)		
Kalmia angustifolia	Sheep Laurel	S5/secure (green)	S5/secure	M, O, R, T, W
Larix laricina	Larch	S5/secure (green)	S5/secure	W
Lechea	Pinweed	S4/apparently secure	S4/apparently	T
intermedia Leontodon	Fall Dandelion	(light green) NA/exotic	secure SNA	T
autumnalis				
Linnaea borealis	Twinflower	S5/secure (green)	S5/secure	W
Lycopodiella inundata	Northern Bog Clubmoss	S5/secure	S5/secure	Т
Lysimachia borealis	Starflower	S5/secure (green)	S5/secure	C, M, R, W
Maianthemum	Wild-Lily-of-the-	S5/secure (green)	S5/secure	O, W
canadense	Valley	CE (000000 (57000)	SE /socure	NA O
Medeola virginiana	Indian Cucumber- root	S5/secure (green)	S5/secure	M, O
Mitchella repens	Partridgeberry	S5/secure (green)	S5/secure	М
Morella pensylvanica	Bayberry	S5/secure (green)	S5/secure	M, O
Muhlenbergia uniflora	Bog Muhly	S5/secure (green)	S5/secure	T, W

Latin Name	Common Name	Nova Scotia General Status Rank*	ACCDC Subnational Status Rank**	Habitat(s)
Oclemena acuminata	Wood Aster	S5/secure (green)	S5/secure	М
Osmundastrum cinnamomeum	Cinnamon Fern	S5/secure (green)	S5/secure	C, R, W
Photinia sp.	a chokeberry	-	-	M
Picea mariana	Black Spruce	S5/secure (green)	S5/secure	R, W
Picea rubens	Red Spruce	S5/secure (green)	S5/secure	C, M, O
Pinus strobus	White Pine	S5/secure (green)	S5/secure	C, M, O
Polypodium vulgare	Rock Polypody	S5/secure (green)	S5/secure	0
Populus grandidentata	Large-toothed Aspen	S5/secure (green)	S5/secure	M, O
Potentilla sp.	a cinquefoil	-	-	Т
Pteridium aquilinum	Bracken	S5/secure (green)	S5/secure	M, O
Quercus rubra	Northern Red Oak	S5/secure (green)	S5/secure	M, O
Rhododendron groenlandicum	Labrador-tea	S5/secure (green)	S5/secure	R
Rhynchospora capitellata	Small-headed Beakrush	S4/secure (light green)	S4/apparently secure	Т
Rubus hispidus	Bristly Dewberry	S5/secure (green)	S5/secure	R, W
Scirpus cyperinus	Common Woolly Bulrush	S5/secure (green)	S5/secure	W
Solidago canadensis	Canada Goldenrod	S5/secure (green)	S5/secure	Т
Solidago puberula	Downy Goldenrod	S5/secure (green)	S5/secure	О, Т
Spiraea tomentosa	Steeplebush	S5/secure (green)	S5/secure	W
Symphyotrichum lateriflorum	Calico Aster	S5/secure (green)	S5/secure	Т
Thelypteris noveboracensis	New York Fern	S5/secure (green)	S5/secure	R
Thelypteris simulata	Bog Fern	S4/apparently secure (green)	S4/apparently secure	R, W
Toxicodendron radicans	Poison Ivy	S5/secure (green)	S4/apparently secure	R
Vaccinium angustifolium	Lowbush Blueberry	S5/secure (green)	S5/secure	M, O, R
Viburnum nudum var. cassinoides	Witherod	S5/secure (green)	S5/secure	М
Viola xsublanceolata	Primrose-leaved Violet	-	S4/apparently secure	Т

*The Nova Scotia general status ranks used in this report are based on the ranks used in the 2015 Wild Species of Canada Report (available at https://www.wildspecies.ca/); S5 = Secure/green (at very low or no risk of extirpation in the jurisdiction due to a very extensive range, abundant populations or occurrences, with little to no concern from declines or threats; S4 = Apparently secure/light green (at a fairly low risk of extirpation in the jurisdiction due to an extensive range and/or many populations or occurrences, but with possible cause for some concern as a result of local recent declines, threats, or other factors; S3 = Vulnerable/yellow (at moderate risk of extirpation in the jurisdiction due to a fairly restricted range, relatively few populations or occurrences, recent and widespread declines, threats, or other factors; S2 = Imperilled/orange (at high risk of extirpation in the jurisdiction due to restricted range, few populations or occurrences, steep declines, severe threats, or other factors); NA = not applicable (non-native/exotic).

**ACCDC: Atlantic Canada Conservation Data Centre explanation of status ranks used in this report (http://accdc.com/en/rank-definitions.html): S5 = Secure (common, widespread, and abundant in the province); S4 = Apparently Secure (uncommon but not rare; some cause for long-term concern due to declines or other factors); S3 = Vulnerable (Vulnerable in the province due to a restricted range, relatively few populations (often 80 or fewer), recent and widespread declines, or other factors making it vulnerable to extirpation.); S2 = Imperiled (imperiled in the province because of rarity due to very restricted range, very few populations (often 20 or fewer), steep declines, or other factors making it very vulnerable to extirpation from the nation or state/province. SNA = Not Applicable - a conservation status rank is not applicable because the species is not a suitable target for conservation activities, e.g. a non-native species.

Fall and Spring Botanical Surveys for a Proposed Quarry Expansion at Welshtown, Shelburne County, Nova Scotia

Fall and Spring Botanical Surveys for a Proposed Quarry Expansion at Welshtown, Shelburne County, Nova Scotia

Introduction

A fall survey of vascular plants was conducted at the site of a proposed quarry expansion at 10740 Upper Clyde Road, Welshtown, Shelburne County, Nova Scotia, on October 7th, 2019. A subsequent spring survey was conducted June 24-26, 2020. Both surveys were carried out by botanist Ruth E. Newell, B.Sc. (Hons.), M.Sc., and observations from both surveys are presented in this report.

The survey area for the October 7th, 2019 survey, is indicated by the yellow boundary in Figure 1, and is approximately 46.7 ha in size. For the follow-up spring survey, the survey area boundary was extended slightly along the southeast corner of the property (south of existing quarry pit) (Figure 2).

Primary habitats present within the survey area include: several red maple swamps, coniferous woodland, mixed woodland, a number of small wetlands including several marshes plus occasional, small, damp, often sphagnous areas, off highway vehicle trails and rock outcroppings. Much of the existing woodland has been cut-over or partially cut-over at various times in the past. Scattered large boulders occur throughout the property (Figure 9).



Figure 1. The Welshtown Quarry showing the original survey area (fall survey) as delineated by the yellow border.



Figure 2. The Welshtown Quarry showing a slightly expanded survey area south of the existing pit area. This map version was used for the spring survey.

All vascular plants observed during these surveys as well as the habitats in which they occur and their provincial general status ranks and Atlantic Canada Conservation Data Centre (ACCDC) subnational status ranks are provided in the APPENDIX at the end of this document. Information on these status ranks including status rank definitions are provided in this document but can also be found on the Atlantic Canada Conservation Data Centre (ACCDC) website (http://www.accdc.com) and Wild Species 2015, The General Status of Species in Canada website (https://www.wildspecies.ca/).

Results

Habitat Descriptions

1) Coniferous Woodland (C)



Figure 3. Primarily coniferous woodland (20T 0309665E, 4849789N) with mosses dominating the forest floor. Photo taken during the fall survey.

Primarily coniferous woodland within the survey area is somewhat limited. Figure 3 shows part of a coniferous woodland located west of the existing quarry (about halfway between the existing quarry and the western boundary of the property). Balsam Fir (*Abies balsamea*) is the dominant tree species in this habitat.

Herbaceous and shrub species are generally sparsely distributed within this particular habitat and include Cinnamon Fern (*Osmundastrum cinnamomeum*), Bunchberry (*Cornus canadensis*), Inkberry (*Ilex glabra*) and Red Maple seedlings (*Acer rubrum*). Various mosses dominant the forest floor. A large moss-covered boulder is present in the background of Figure 3.

Species of conservation concern:

There were no species of conservation concern observed in this habitat during these surveys.

2) Red Maple Swamps (R)

Several Red Maple swamps were observed on the quarry property during this survey (Figs. 4, 5, 6 & 7) (20T 0309434E 4849596N; 20T 0309903E 4849763N). Red Maple (*Acer rubrum*) and Balsam Fir (*Abies balsamea*) are the dominant tree species in this habitat. Commonly occurring herbaceous species and shrubs include New York Fern (*Thelypteris noveboracensis*), Cinnamon Fern (*Osmundastrum cinnamomeum*), Black Huckleberry (*Gaylussacia baccata*), Sheep Laurel (*Kalmia angustifolia*), Goldthread (*Coptis trifolia*), and Star Flower (*Lysimachia borealis*). Poison Ivy (*Toxicodendron radicans*) was observed in one of the swamps. Sphagnum mosses (*Sphagnum* spp.) form the dominant ground cover in these wetlands.

A full species list is found in the Appendix.



Figure 4. A large Red Maple swamp located near the west end of the survey area (20T 0309434E 4849596N). The dominant plant in the foreground is Cinnamon Fern (*Osmundastrum cinnamomeum*). Photo taken during the fall survey.



Figure 5. Same Red Maple swamp as depicted in Figure 4 (at a different location within the swamp) in late spring.



Figure 6. A small Red Maple swamp at OHV trail culvert (20T 0309903E 4849763N). Photo taken during the fall survey.

Species of conservation concern in Red Maple swamp habitat:

Although no species of conservation concern were observed in Red Maple swamp habitat during the fall survey, one species was documented in the Red Maple swamp (20T 0309434E 4849596N) shown in Figs. 4 and 5, during the spring survey. This is Southern Twayblade (*Neottia bifolia*) (formerly *Listera australis*) (Fig. 7). Southern Twayblade dies back by mid-summer and would not have been apparent during the fall survey. Approximately 20 plants were observed within the swamp. Southern Twayblade is listed by the Atlantic Canada Conservation Data Centre as an S3 species (i.e., vulnerable) although the Nova Scotia General Status Rank is S4 (apparently secure/light green).



Figure 7. Southern Twayblade (*Neottia bifolia*) in Red Maple swamp at west end of property/survey area (Figures 4 & 5).

3) Mixed Woodland (M)

The higher elevations on the property generally consist of large areas of mesic mixed woodland (Figs. 8, 9, 10). Some of this habitat has been cutover or partially cutover at various times in the past. Other areas appear relatively undisturbed. Some areas have high dense shrub cover as shown in Fig. 10. Sizeable boulders are thinly scattered throughout (Fig. 9). Interspersed between the higher elevations are occasional small, low, damp, sphagnous areas often with dense patches of Cinnamon Fern (Osmundastrum cinnamomeum) (Fig. 11).

Tree species present include Balsam Fir (Abies balsamea), Red Maple (Acer rubrum), Red Oak (Quercus rubra), Red Spruce (Picea rubens) and White Pine (Pinus strobus). To a lesser extent, Large-toothed Aspen (Populus grandidentata) and White Birch (Betula papyrifera) are also present. In addition to the trees, there is often a dense high shrub layer present (Fig. 10). Common species within the shrub layer include Black Huckleberry (Gaylussacia baccata), Witch-hazel (Hamemelis virginiana), Bayberry (Morella pensylvanica), Inkberry (Ilex glabra), Chokeberry (Photinia sp.) and Sheep Laurel (Kalmia angustfolia). Ground vegetation includes Starflower (Lysimachia borealis), Wintergreen (Gaultheria procumbens), Indian Cucumber-root (Medeola virginiana), Bracken (Pteridium aquilinum) and Wild Sarsaparilla (Aralia nudicaulis).

A full species list is found in the Appendix.



Figure. 8. Mesic mixed woodland occurring within the survey area (fall survey).



Figure 9. Mesic mixed forest located south of the existing quarry (spring survey). Sizeable boulders are thinly scattered throughout this area (and elsewhere on the property) and are often moss and lichencovered with occasional ferns and flowering plants.




Figure 10. Mesic mixed woodland with a dense shrub layer. Photo taken in the fall.



Figure 11. Occasional low damp sphagnous areas can be found within mixed forest habitat. In this area, Cinnamon Fern (*Osmundastrum cinnamomeum*) is dominant.

Species of conservation concern:

No species of conservation concern were observed in mixed woodland habitat during either the fall or spring surveys.

4) Outcrops (O)

A small area of rock outcroppings is located on the property at map coordinates 20T 0309572E 4849652N (Figs. 12 & 13) and 20T 0309601E 4849580N. Commonly occurring shrub species in this exposed habitat include Black Huckleberry (*Gaylussacia baccata*), Lowbush Blueberry (*Vaccinium angustifolium*), Sheep Laurel (*Kalmia angustifolia*) and Bayberry (*Morella pensylvanica*). A variety of low shrubs (subshrubs) were also present including several that were not observed elsewhere on the property. These include Golden-heather (*Hudsonia ericoides*) and Broom Crowberry (*Corema conradii*).

Tree species that establish in this habitat type are often stunted, likely as a result of limited soil and moisture. Tree species observed here include Wire Birch (*Betula populifolia*), Red Oak (*Quercus rubra*), Red Spruce (*Picea rubens*) and White Pine (*Pinus strobus*).

Very few herbaceous species were observed in this habitat.

Various reindeer lichens (Cladonia spp.) are abundant on these outcrops (Fig. 12 &13).



Figure 12. One section of an area of outcroppings located within the survey area (20T 0309572E 4849652N).




Figure 13. Extensive beds of reindeer lichens (*Cladonia* spp.) (whitish ground cover) occurring on rock outcrops within the survey area.

Species of conservation concern:

Golden-heather (*Hudsonia ericoides*) (Fig. 14) was observed on several rock outcrops described above (20T 0309572E 4849652N, 20T 0309601E 4849580N), during this survey. Both the Nova Scotia General Status Rank and the Atlantic Canada Conservation Data Centre subnational status designation for this species is S2/imperilled (ORANGE). It is considered to be at high risk of extirpation in the province due to restricted range, few populations or occurrences, steep declines, severe threats, or other factors.



Figure 14. Golden-heather (*Hudsonia ericoides*) was observed primarily on rock outcrops during this survey. This species is considered to be an **imperilled species** in Nova Scotia by the Atlantic Canada Conservation Data Centre (ACCDC) and the 2015 Wild Species of Canada Report.

5) Small marshes and occasional damp sphagnous areas (W)

Two small marshes were surveyed.

A more-or-less open, boggy marsh (Figs. 15 & 16) occurs on the north side of an off highway vehicle trail at the following coordinates on the property: 20T 0309920E 4849790N. The construction of the OHV trail may have led to the formation of this particular habitat. There are snags (standing dead trees) present in this wetland suggesting that the trail construction may have resulted in more frequent or possibly more-or-less permanent flooding, leading to the death of some of the existing trees and creating open wetland habitat. A Red Maple swamp (Fig. 6) occurs immediately to the south of the

marsh and trail and it is suspected that the open marsh area, prior to the creation of the OHV trail, was Red Maple swamp habitat similar to that which occurs south of the trail.

Common species in this marsh include Steeplebush (*Spiraea tomentosa*), Atlantic Sedge (*Carex atlantica*), Canada Manna Grass (*Glyceria canadensis*), Common Woolly Bulrush (*Scirpus cyperinus*), Black Huckleberry (*Gaylussacia baccata*), Red Maple (*Acer rubrum*), Cinnamon Fern (*Osmundastrum cinnamomeum*) and Black Spruce (*Picea mariana*).



Figure. 15. Boggy marsh habitat located along the main OHV trail southwest of the open quarry pit. Photo taken in the fall.




Figure 16. Same wetland as shown in Fig. 15 but photo taken in late spring.

A second marsh on the quarry property (20T 0310666E 4850153N) also has had a road built across it, but this does not appear to have significantly impacted the marsh (Fig. 17). The dominant species in this wetland is Button Sedge (*Carex bullata*). Other species present include Common Woolly Bulrush (*Scirpus cyperinus*), Soft Rush (*Juncus effusus*), Black Huckleberry (*Gaylussacia baccata*), Woodland Rush (*Juncus subcaudatus*) and Cinnamon Fern (*Osmundastrum cinnamomeum*).

Species of conservation concern:

Woodland Rush (*Juncus subcaudatus*) occurs in the second wetland described above (Fig. 17). This species is ranked in Nova Scotia as an S3/vulnerable (YELLOW) species, i.e., a species at moderate risk of extirpation in the jurisdiction due to a fairly restricted range, relatively few populations or occurrences, recent and widespread declines, threats, or other factors.



Figure 17. Small marsh located near the east boundary of the survey area.

In addition to marshes described above, various low damp areas occur throughout the property (Fig. 18 & 19), some in woodland, and others along old logging access routes. These generally have a sphagnous substrate and vascular plant species present include Common Woolly Bulrush (*Scirprus cyperinus*), Cinnamon Fern (*Osmundastrum cinnamomeum*), Black Huckleberry (*Gaylussacia baccata*), Inkberry (*Ilex glabra*), Sheep Laurel (*Kalmia angustifolia*), Bunchberry (*Cornus canadensis*), Snowberry (*Gaultheria hispidula*), Sallow Sedge (*Carex lurida*), etc.



Figure 18. A small, low, wet area along an old logging roadway (20T 0309693E 4849710N).



Figure 19. Eastern Blue-eyed Grass (*Sisyrinchium atlanticum*) occurring along a damp, grown in logging road in the upper east corner of the survey area (20T 0310602 4850169). This species is listed as an S3S4 species (vulnerable to apparently secure (yellow to light green)).

Species of conservation concern:

There was one species of some conservation concern observed in one of these areas, i.e. overgrown logging roads, during this survey (20T 0310602 4850169). Eastern Blue-eyed Grass (*Sisyrinchium atlanticum*) (Fig. 19) in Nova Scotia is ranked as an S3S4 species (vulnerable to apparently secure -yellow to light green), meaning it ranges from potentially being vulnerable in the province due to a restricted range, relatively few populations (often 80 or fewer), recent and widespread declines, or other factors making it vulnerable to extirpation) to being at a fairly low risk of extirpation in the jurisdiction due to an extensive range and/or many populations or occurrences, but with possible cause for some concern as a result of local recent declines, threats, or other factors.

6) OHV (off-highway vehicle) trails (T)

A mix of native and exotic vascular plant species occur along the edges of OHV trails as well as directly on the trails themselves. Commonly occurring species observed during this survey in this habitat include: Green Alder (*Alnus alnobetula* ssp. *crispa*), Sweetfern (*Comptonia peregrina*), Wire Birch (*Betula populifolia*), Pinweed (*Lechea intermedia*), Pearly Everlasting (*Anaphalis margaritacea*), Calico Aster (*Symphyotrichum lateriflorum*), Downy Goldenrod (*Solidago puberula*), Rough Bentgrass (*Agrostis scabra*), Canada St. John's-wort (*Hypericum canadense*), Poverty Grass (*Danthonia spicata*) and Fall Dandelion (*Leontodon autumnalis*).

Species of conservation concern:

There were no species of conservation concern in this habitat.

Discussion

No species listed under either federal species-at-risk legislation or provincial species-at-risk- legislation were observed on the quarry property during these surveys.

The majority of the vascular plant species observed and recorded during these current surveys fall into the Nova Scotia general status rank categories of **GREEN, LIGHT GREEN** or **EXOTIC** with GREEN indicating a plant with a secure conservation status within the province, LIGHT GREEN indicating a species at a fairly low risk of extirpation and EXOTIC meaning a species that is considered to be non-native to Nova Scotia. The Atlantic Canada Conservation Data Centre sub-national status ranks fall primarily into the categories of S5, S4 and SNA, also indicating that most species on site are not of conservation concern (S5 = **Secure** - Common, widespread, and abundant in the province; S4 = **Apparently Secure** - Uncommon but not rare; some cause for long-term concern due to declines or other factors; SNA = **Not Applicable** - a conservation status rank is not applicable because the species is not a suitable target for conservation activities, for example, non-native (exotic) species).

Two species were documented during the fall survey that have some degree of conservation concern. These are Golden-heather (*Hudsonia ericoides*) and Woodland Rush (*Juncus subcaudatus*).

Golden-heather (Fig. 14) was primarily restricted to rock outcroppings at 20T 0309572E 4849652N (Figs. 12 & 13) and 20T 0309601E 4849580N on the property and was relatively common in this particular habitat (Fig. 14). This species is listed as imperilled (S2) (ORANGE)

Woodland Rush was observed in one of the two marshes that were surveyed (20T 0310666E 4850153N). It was not observed elsewhere on the property. This species is listed as vulnerable (S3) (YELLOW).

An additional two species of conservation concern were documented during the late spring survey. These are Southern Twayblade (*Neottia bifolia*) and Eastern Blue-eyed Grass (*Sisyrinchim atlanticum*).

Southern Twayblade was restricted to a Red Maple Swamp located at the west end of the property (20T 0309434E 4849596N). This species is listed as a vulnerable (S3/YELLOW) species.

Eastern Blue-eyed Grass (Fig. 19) was observed along an overgrown logging road (20T 0310602 4850169) in the northeast corner of the survey area. This species is listed as vulnerable to apparently secure (S3S4/YELLOW to LIGHT GREEN).

APPENDIX

List of all vascular plants observed on the Welshtown quarry property during surveys conducted on October 7, 2019 and June 24th - 26th, 2020, the habitats in which they occur and their current status ranks (both the Nova Scotia General Status Rank*and the Atlantic Canada Conservation Data Centre Subnational s-rank** are provided for each species). (Habitats: coniferous forest (C), mixed forest (M), Red Maple swamp (R), outcrops (O), small wet areas e.g., small marshes, damp, wooded and open areas and old logging roads (W), OHV (off-highway vehicle) trails (T).

Additional species documented during the spring survey are marked with the following symbol: †.

Species with a rarity ranking (and accompanying information) are in bold font.

Latin Name	Common Name	Nova Scotia General	ACCDC	Habitat(s)
		Status Rank*	Subnational	
			Status Rank**	
Abies balsamea	Balsam Fir	S5/secure (green)	S5/secure	C, M, R, O, W
Acer rubrum	Red Maple	S5/secure (green)	S5/secure	C, M, R, O, W, T
Agrostis scabra	Rough Bent Grass	S5/secure (green)	S5/secure	Т
Alnus alnobetula	Green Alder	S5/secure (green)	S5/secure	Т
ssp. crispa				
Anaphalis	Pearly Everlasting	S5/secure (green)	S5/secure	Т
margaritacea				
Aralia nudicaulis	Wild Sarsparilla	S5/secure (green)	S5/secure	M
Betula papyrifera	White Birch	S5/secure (green)	S5/secure	M, O, T

Latin Name	ame Common Name Nova Scotia General Status Rank*		ACCDC Subnational Status Rank**	Habitat(s)
Betula populifolia	Wire Birch	S5/secure (green)	S5/secure	M, O, T
Carex atlantica†	Atlantic Sedge			W
Carex bullata	Button Sedge	S4/apparently secure (light green)	S4/apparently secure	W
Carex lurida†	Sallow Sedge	S5/secure (green)	S5/secure	W, T
Carex trisperma †	Three-seeded Sedge	S5/secure (green)	S5/secure	R, W
Clintonia borealis†	Bluebead Lily	S5/secure (green)	S5/secure	M
Comptonia peregrina	Sweetfern	S5/secure (green)	S5/secure	M, O, T
Coptis trifolia	Goldthread	S5/secure (green)	S5/secure	M, R, W
Corema conradii	Broom Crowberry	S4/apparently secure (light green)	S4/apparently secure	0
Cornus canadensis	Bunchberry	S5/secure (green)	S5/secure	C, M, R, W
Cypripedium acaule†	Pink Lady's- slipper	S5/secure (green)	S5/secure	Т
Danthonia spicata	Poverty Grass	S5/secure (green)	S5/secure	Т
Dennstaedtia punctilobua	Hay-scented Fern	S5/secure (green)	S5/secure	M, W, T
Dichanthelium depauperatum†	Starved Panic Grass	S4S5/apparently secure to secure (light green)	S4S5/apparently secure to secure	0
Dichanthelium implicatum†	Slender-stemmed Panic Grass	-	S5/secure	W, T
Dichanthelium Ianuginosum†	Wooly Panic Grass	-	S5/secure	W, T
Doellingeria umbellata	Tall White Aster	S5/secure (green)	S5/secure	M
Drosera rotundifolia	Round-leaved Sundew	S5/secure (green)	S5/secure	Т
Dryopteris marginalis	Marginal Wood Fern	S5/secure (green)	S5/secure	0
Eleocharis tenuis†	Slender Spikerush	S5/secure (green)	S5/secure	W, T
Epigaea repens	Mayflower	S5/secure (green)	S5/secure	M, O, T
Eriophorum virginicum	Tawny Cottongrass	S5/secure (green)	S5/secure	W
Fragaria virginiana	Wild Strawberry	S5/secure (green)	S5/secure	W

Latin Name	Common Name	Nova Scotia General	ACCDC	Habitat(s)
		Status Rank*	Subnational	
			Status Rank**	
Gaultheria	Creeping	S5/secure (green)	S5/secure	M, R, W
hispidula	Snowberry			
Gaultheria	Wintergreen	S5/secure (green)	S5/secure	M, O, W, T
procumbens				
Gaylussacia	Black Huckleberry	S5/secure (green)	S5/secure	M, R, O, W, T
baccata				
Glyceria	Canada Manna	S5/secure (green)	S5/secure	W
canadensis	Grass			
Hamamelis	American Witch-	S5/secure (green)	S5/secure	M, R, O
virginiana	hazel			
Hudsonia	Golden-heather	S2/imperilled	S2/imperiled	О, Т
ericoides	0 1 6:	(orange)	0= /	
Hypericum	Canada St.	S5/secure (green)	S5/secure	Т
canadense	John's-wort			<u> </u>
Hypericum	False St. John's-	NA/exotic	SNA	Т
gentianoides	wort		,	
Ilex glabra	Inkberry	S5/secure (green)	S5/secure	C, M, R, O, W, T
Ilex mucronata	Mountain Holly	S5/secure (green)	S5/secure	R, W
Ilex verticillata	Common Winterberry	S5/secure (green)	S5/secure	M, R, W
Juncus effusus sl	Soft Rush	S5/secure (green)	S5/secure	W
Juncus	Woodland Rush	S3/vulnerable	S3/vulnerable	W
subcaudatus		(yellow)		
Kalmia	Sheep Laurel	S5/secure (green)	S5/secure	M, R, O, W, T
angustifolia				
Larix laricina	Larch	S5/secure (green)	S5/secure	W
Lechea	Pinweed	S4/apparently secure	S4/apparently	Т
intermedia		(light green)	secure	
Leontodon	Fall Dandelion	NA/exotic	SNA	Т
autumnalis				
Linnaea borealis	Twinflower	S5/secure (green)	S5/secure	M, R, W, T
Lycopodiella	Northern Bog	S5/secure	S5/secure	Т
inundata	Clubmoss			
Lysimachia	Starflower	S5/secure (green)	S5/secure	C, M, R, W, T
borealis				
Maianthemum	Wild-Lily-of-the-	S5/secure (green)	S5/secure	M, O, W
canadense	Valley			
Medeola	Indian Cucumber-	S5/secure (green)	S5/secure	M, R, O
virginiana	root			
Melampyrum	Cow Wheat	S4/apparently secure	S5/secure	Т
lineare †		(light green)		
Mitchella repens	Partridgeberry	S5/secure (green)	S5/secure	M, R, W, T

Latin Name	Common Name	Nova Scotia General Status Rank*	ACCDC Subnational Status Rank**	Habitat(s)
Monotropa uniflora†	Ghostflower	S5/secure (green)	S5/secure	M, R
Morella pensylvanica	Bayberry	S5/secure (green)	S5/secure	M, R, O
Muhlenbergia uniflora	Bog Muhly	S5/secure (green)	S5/secure	T, W
Myrica gale†	Sweet Gale	S5/secure (green)	S5/secure	W
Neottia bifolia†	Southern Twayblade	S3/vulnerable (yellow)	S3/vulnerable	R
Oclemena acuminata	Wood Aster	S5/secure (green)	S5/secure	M, R
Osmundastrum cinnamomeum	Cinnamon Fern	S5/secure (green)	S5/secure	C, M, R, W
Photinia sp.	a chokeberry	-	-	М
Picea mariana	Black Spruce	S5/secure (green)	S5/secure	R, W
Picea rubens	Red Spruce	S5/secure (green)	S5/secure	C, M, O
Pinus strobus	White Pine	S5/secure (green)	S5/secure	C, M, O
Platanthera sp.	an orchid	-	-	R
Polypodium vulgare	Rock Polypody	S5/secure (green)	S5/secure	0
Populus grandidentata	Large-toothed Aspen	S5/secure (green)	S5/secure	M, O
Pteridium aquilinum	Bracken	S5/secure (green)	S5/secure	М, О
Quercus rubra	Northern Red Oak	S5/secure (green)	S5/secure	M, O
Rhododendron groenlandicum	Labrador-tea	S5/secure (green)	S5/secure	M, R
Rhynchospora capitellata	Small-headed Beakrush	S4/secure (light green)	S4/apparently secure	Т
Rubus hispidus	Bristly Dewberry	S5/secure (green)	S5/secure	R, W
Scirpus cyperinus	Common Woolly Bulrush	S5/secure (green)	S5/secure	W
Sisyrinchium atlanticum	Eastern Blue- eyed Grass	S3S4/vulnerable to apparently secure (yellow to light green))	S3S4 vulnerable to apparently secure	W, T
Solidago canadensis	Canada Goldenrod	S5/secure (green)	S5/secure	Т
Solidago puberula	Downy Goldenrod	S5/secure (green)	S5/secure	О, Т
Solidago rugosa†	Rough Goldenrod	S5/secure (green)	S5/secure	W, T
Spiraea tomentosa	Steeplebush	S5/secure (green)	S5/secure	W

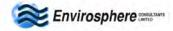
Latin Name	Common Name	Nova Scotia General Status Rank*	ACCDC Subnational Status Rank**	Habitat(s)
Symphyotrichum lateriflorum	Calico Aster	S5/secure (green)	S5/secure	Т
Thelypteris noveboracensis	New York Fern	S5/secure (green)	S5/secure	M, R, W, T
Thelypteris simulata	Bog Fern	S4/apparently secure (green)	S4/apparently secure	R, W
Toxicodendron radicans	Poison Ivy	S5/secure (green)	S4/apparently secure	R
Trillium undulatum†	Painted Trillium	S5/secure (green)	S5/secure	M
Vaccinium angustifolium	Lowbush Blueberry	S5/secure (green)	S5/secure	M, R, O, W, T
Vaccinium macrocarpon†	Large Cranberry	S5/secure (green)	S5/secure	0
Viburnum nudum var. cassinoides	Witherod	S5/secure (green)	S5/secure	M
Viola xsublanceolata	Primrose-leaved Violet	-	S4/apparently secure	Т

*The Nova Scotia general status ranks used in this report are based on the ranks used in the 2015 Wild Species of Canada Report (available at https://www.wildspecies.ca/); S5 = Secure/green (at very low or no risk of extirpation in the jurisdiction due to a very extensive range, abundant populations or occurrences, with little to no concern from declines or threats; S4 = Apparently secure/light green (at a fairly low risk of extirpation in the jurisdiction due to an extensive range and/or many populations or occurrences, but with possible cause for some concern as a result of local recent declines, threats, or other factors; S3 = Vulnerable/yellow (at moderate risk of extirpation in the jurisdiction due to a fairly restricted range, relatively few populations or occurrences, recent and widespread declines, threats, or other factors; S2 = Imperilled/orange (at high risk of extirpation in the jurisdiction due to restricted range, few populations or occurrences, steep declines, severe threats, or other factors); NA = not applicable (non-native/exotic).

**ACCDC: Atlantic Canada Conservation Data Centre explanation of status ranks used in this report (http://accdc.com/en/rank-definitions.html): S5 = Secure (common, widespread, and abundant in the province); S4 = Apparently Secure (uncommon but not rare; some cause for long-term concern due to declines or other factors); S3 = Vulnerable (Vulnerable in the province due to a restricted range, relatively few populations (often 80 or fewer), recent and widespread declines, or other factors making it vulnerable to extirpation.); S2 = Imperiled (imperiled in the province because of rarity due to very restricted range, very few populations (often 20 or fewer), steep declines, or other factors making it very vulnerable to extirpation from the nation or state/province. SNA = Not Applicable - a conservation status rank is not applicable because the species is not a suitable target for conservation activities, e.g. a non-native species.

APPENDIX C

ATLANTIC CANADA CONSERVATION DATA CENTRE REPORT





DATA REPORT 6576: Welshtown, NS

Prepared 20 March 2020 by J. Churchill, Data Manager

CONTENTS OF REPORT

1.0 Preface

- 1.1 Data List
- 1.2 Restrictions
- 1.3 Additional Information

Map 1: Buffered Study Area

2.0 Rare and Endangered Species

- 2.1 Flora
- 2.2 Fauna

Map 2: Flora and Fauna

3.0 Special Areas

- 3.1 Managed Areas
- 3.2 Significant Areas
- Map 3: Special Areas

4.0 Rare Species Lists

- 4.1 Fauna
- 4.2 Flora
- 4.3 Location Sensitive Species
- 4.4 Source Bibliography

5.0 Rare Species within 100 km

5.1 Source Bibliography



Map 1. A 100 km buffer around the study area

1.0 PREFACE

The Atlantic Canada Conservation Data Centre (AC CDC; www.accdc.com) is part of a network of NatureServe data centres and heritage programs serving 50 states in the U.S.A, 10 provinces and 1 territory in Canada, plus several Central and South American countries. The NatureServe network is more than 30 years old and shares a common conservation data methodology. The AC CDC was founded in 1997, and maintains data for the jurisdictions of New Brunswick, Nova Scotia, Prince Edward Island, and Newfoundland and Labrador. Although a non-governmental agency, the AC CDC is supported by 6 federal agencies and 4 provincial governments, as well as through outside grants and data processing fees.

Upon request and for a fee, the AC CDC queries its database and produces customized reports of the rare and endangered flora and fauna known to occur in or near a specified study area. As a supplement to that data, the AC CDC includes locations of managed areas with some level of protection, and known sites of ecological interest or sensitivity.

1.1 DATA LIST

Included datasets:

<u>Filename</u>	Contents		
WalchtownNS	65760h vlc	Dara and	

WelshtownNS_6576ob100km.xls

Rare and legally protected Flora and Fauna in your study area

A list of Rare and legally protected Flora and Fauna within 100 km of your study area

WelshtownNS 6576ma.xls Managed Areas in your study area

1.2 RESTRICTIONS

The AC CDC makes a strong effort to verify the accuracy of all the data that it manages, but it shall not be held responsible for any inaccuracies in data that it provides. By accepting AC CDC data, recipients assent to the following limits of use:

- a) Data is restricted to use by trained personnel who are sensitive to landowner interests and to potential threats to rare and/or endangered flora and fauna posed by the information provided.
- b) Data is restricted to use by the specified Data User; any third party requiring data must make its own data request.
- c) The AC CDC requires Data Users to cease using and delete data 12 months after receipt, and to make a new request for updated data if necessary at that time.
- d) AC CDC data responses are restricted to the data in our Data System at the time of the data request.
- e) Each record has an estimate of locational uncertainty, which must be referenced in order to understand the record's relevance to a particular location. Please see attached Data Dictionary for details.
- f) AC CDC data responses are not to be construed as exhaustive inventories of taxa in an area.
- g) The absence of a taxon cannot be inferred by its absence in an AC CDC data response.

1.3 ADDITIONAL INFORMATION

The accompanying Data Dictionary provides metadata for the data provided.

Please direct any additional questions about AC CDC data to the following individuals:

Plants, Lichens, Ranking Methods, All other Inquiries

Sean Blaney, Senior Scientist, Executive Director Tel: (506) 364-2658

sean.blanev@accdc.ca

Animals (Fauna)

John Klymko, Zoologist Tel: (506) 364-2660 john.klymko@accdc.ca

Data Management, GIS

James Churchill, Data Manager Tel: (902) 679-6146

james.churchill@accdc.ca

Plant Communities

Sarah Robinson, Community Ecologist

Tel: (506) 364-2664 sarah.robinson@accdc.ca

Billing

Jean Breau

Tel: (506) 364-2657 jean.breau@accdc.ca

Questions on the biology of Federal Species at Risk can be directed to AC CDC: (506) 364-2658, with questions on Species at Risk regulations to: Samara Eaton, Canadian Wildlife Service (NB and PE): (506) 364-5060 or Julie McKnight, Canadian Wildlife Service (NS): (902) 426-4196.

For provincial information about rare taxa and protected areas, or information about game animals, deer yards, old growth forests, archeological sites, fish habitat etc., in New Brunswick, please contact Hubert Askanas, Energy and Resource Development: (506) 453-5873.

For provincial information about rare taxa and protected areas, or information about game animals, deer yards, old growth forests, archeological sites, fish habitat etc., in Nova Scotia, please contact Donna Hurlburt, NS DLF: (902) 679-6886. To determine if location-sensitive species (section 4.3) occur near your study site please contact a NS DLF Regional Biologist:

Western: Emma Vost (902) 670-8187

Emma.Vost@novascotia.ca

Western: Sarah Spencer (902) 634-7555

Sarah.Spencer@novascotia.ca

Central: Shavonne Meyer (902) 893-6350

Shavonne.Meyer@novascotia.ca

Central: Kimberly George

(902) 890-1046

Kimberly.George@novascotia.ca

Eastern: Harrison Moore (902) 497-4119 Harrison.Moore@novascotia.ca

For provincial information about rare taxa and protected areas, or information about game animals, fish habitat etc., in Prince Edward Island, please contact Garry Gregory, PEI Dept. of Communities, Land and Environment: (902) 569-7595.

2.0 within 100s of meters
1.7 within 10s of meters

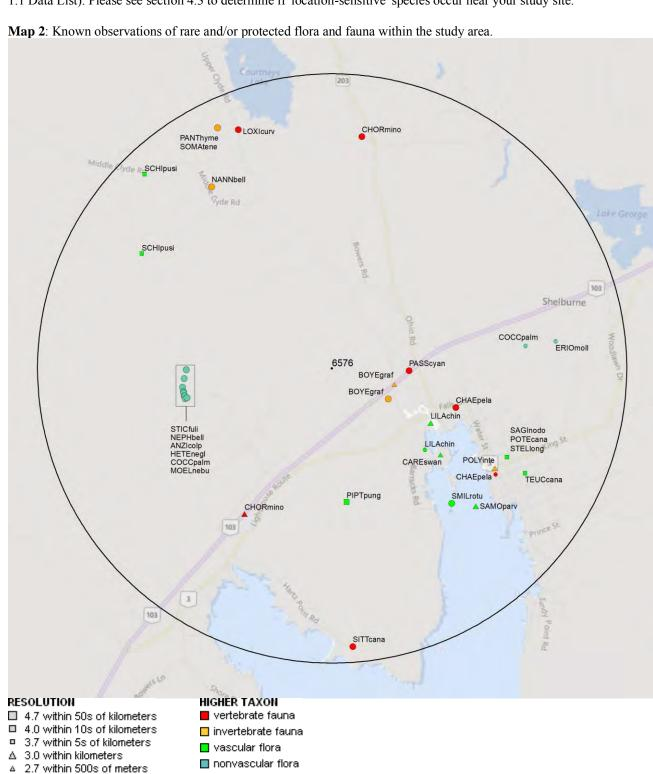
2.0 RARE AND ENDANGERED SPECIES

2.1 FLORA

The study area contains 12 records of 10 vascular, 14 records of 7 nonvascular flora (Map 2 and attached: *ob.xls).

2.2 FAUNA

The study area contains 7 records of 5 vertebrate, 6 records of 5 invertebrate fauna (Map 2 and attached data files - see 1.1 Data List). Please see section 4.3 to determine if 'location-sensitive' species occur near your study site.



3.0 SPECIAL AREAS

3.1 MANAGED AREAS

The GIS scan identified 3 managed areas in the vicinity of the study area (Map 3 and attached file: *ma*.xls).

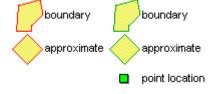
3.2 SIGNIFICANT AREAS

The GIS scan identified no biologically significant sites in the vicinity of the study area (Map 3).

Map 3: Boundaries and/or locations of known Managed and Significant Areas within the study area.



MANAGED AREAS SIGNIFIGANT AREAS



Data Report 6576: Welshtown, NS
Page 5 of 21

4.0 RARE SPECIES LISTS

Rare and/or endangered taxa (excluding "location-sensitive" species, section 4.3) within the study area listed in order of concern, beginning with legally listed taxa, with the number of observations per taxon and the distance in kilometers from study area centroid to the closest observation (\pm the precision, in km, of the record). [P] = vascular plant, [N] = nonvascular plant, [A] = vertebrate animal, [I] = invertebrate animal, [C] = community. Note: records are from attached files *ob.xls/*ob.shp only.

4.1 FLORA

	Scientific Name	Common Name	COSEWIC	SARA	Prov Legal Prot	Prov Rarity Rank	Prov GS Rank	# recs	Distance (km)
Ν	Erioderma mollissimum	Graceful Felt Lichen	Endangered	Endangered	Endangered	S1S2	2 May Be At Risk	1	3.8 ± 0.0
Ν	Anzia colpodes	Black-foam Lichen	Threatened	Threatened	Threatened	S3	3 Sensitive	3	2.5 ± 0.0
Ν	Sticta fuliginosa	Peppered Moon Lichen				S3	3 Sensitive	1	2.5 ± 0.0
Ν	Nephroma bellum	Naked Kidney Lichen				S3	3 Sensitive	1	2.6 ± 0.0
Ν	Moelleropsis nebulosa	Blue-gray Moss Shingle Lichen				S3	4 Secure	1	2.5 ± 0.0
Ν	Coccocarpia palmicola	Salted Shell Lichen				S3S4	4 Secure	6	2.5 ± 0.0
Ν	Heterodermia neglecta	Fringe Lichen				S3S4	4 Secure	1	2.6 ± 0.0
Ρ	Lilaeopsis chinensis	Eastern Lilaeopsis	Special Concern	Special Concern	Vulnerable	S2	3 Sensitive	2	1.9 ± 1.0
Ρ	Smilax rotundifolia	Round-leaved Greenbrier	Not At Risk			S3	4 Secure	1	3.1 ± 0.0
Ρ	Stellaria longifolia	Long-leaved Starwort				S2	3 Sensitive	1	3.3 ± 5.0
Ρ	Piptatheropsis pungens	Slender Ricegrass				S2	3 Sensitive	1	2.3 ± 10.0
Ρ	Sagina nodosa	Knotted Pearlwort				S2S3	4 Secure	1	3.3 ± 5.0
Ρ	Potentilla canadensis	Canada Cinquefoil				S2S3	3 Sensitive	1	3.3 ± 5.0
Ρ	Teucrium canadense	Canada Germander				S3	3 Sensitive	1	3.7 ± 5.0
Ρ	Samolus parviflorus	Seaside Brookweed				S3	3 Sensitive	1	3.4 ± 2.0
Р	Carex swanii	Swan's Sedge				S3	3 Sensitive	1	2.4 ± 0.0
Р	Schizaea pusilla	Little Curlygrass Fern				S3S4	4 Secure	2	3.8 ± 4.0

4.2 FAUNA

	Scientific Name	Common Name	COSEWIC	SARA	Prov Legal Prot	Prov Rarity Rank	Prov GS Rank	# recs	Distance (km)
Α	Chaetura pelagica	Chimney Swift	Threatened	Threatened	Endangered	S2B,S1M	1 At Risk	2	2.2 ± 0.0
Α	Chordeiles minor	Common Nighthawk	Special Concern	Threatened	Threatened	S2B	1 At Risk	2	2.9 ± 1.0
Α	Passerina cyanea	Indigo Bunting				S1?B	5 Undetermined	1	1.3 ± 0.0
Α	Sitta canadensis	Red-breasted Nuthatch				S3	4 Secure	1	4.7 ± 0.0
Α	Loxia curvirostra	Red Crossbill				S3S4	4 Secure	1	4.4 ± 0.0
- 1	Pantala hymenaea	Spot-Winged Glider				S2?B	3 Sensitive	1	4.5 ± 0.0
1	Boyeria grafiana	Ocellated Darner				S3	3 Sensitive	2	1.1 ± 0.0
- 1	Somatochlora tenebrosa	Clamp-Tipped Emerald				S3	4 Secure	1	4.5 ± 0.0
1	Nannothemis bella	Elfin Skimmer				S3	4 Secure	1	3.7 ± 0.0
- 1	Polygonia interrogationis	Question Mark				S3B	4 Secure	1	3.2 ± 2.0

Data Report 6576: Welshtown, NS Page 6 of 21

4.3 LOCATION SENSITIVE SPECIES

The Department of Natural Resources in each Maritimes province considers a number of species "location sensitive". Concern about exploitation of location-sensitive species precludes inclusion of precise coordinates in this report. Those intersecting your study area are indicated below with "YES".

Nova Scotia

Scientific Name	Common Name	SARA	Prov Legal Prot	Known within the Study Site?
Fraxinus nigra	Black Ash		Threatened	No
Emydoidea blandingii	Blanding's Turtle - Nova Scotia pop.	Endangered	Vulnerable	No
Glyptemys insculpta	Wood Turtle	Threatened	Threatened	No
Falco peregrinus pop. 1	Peregrine Falcon - anatum/tundrius pop.	Special Concern	Vulnerable	No
Bat Hibernaculum		[Endangered] ¹	[Endangered] ¹	YES

¹ Myotis lucifugus (Little Brown Myotis), Myotis septentrionalis (Long-eared Myotis), and Perimyotis subflavus (Tri-colored Bat or Eastern Pipistrelle) are all Endangered under the Federal Species at Risk Act and the NS Endangered Species Act.

4.4 SOURCE BIBLIOGRAPHY

The recipient of these data shall acknowledge the AC CDC and the data sources listed below in any documents, reports, publications or presentations, in which this dataset makes a significant contribution.

recs CITATION

- 12 Cameron, R.P. 2009. Cyanolichen database. Nova Scotia Environment & Labour, 1724 recs.
- 5 Lepage, D. 2014. Maritime Breeding Bird Atlas Database. Bird Studies Canada, Sackville NB, 407,838 recs.
- Munro, Marian K. Nova Scotia Provincial Museum of Natural History Herbarium Database. Nova Scotia Provincial Museum of Natural History, Halifax, Nova Scotia. 2013.
- 4 Brunelle, P.-M. (compiler). 2009. ADIP/MDDS Odonata Database: data to 2006 inclusive. Atlantic Dragonfly Inventory Program (ADIP), 24200 recs.
- Staff, DNR 2007. Restricted & Limited Use Land Database (RLUL).
- 2 Neily, T.H. 2017. Nova Scotia lichen records. Mersey Tobeatic Research Institute.
- Roland, A.E. & Smith, E.C. 1969. The Flora of Nova Scotia, 1st Ed. Nova Scotia Museum, Halifax, 743pp.
- Austin-Smith, P. 2014. 2014 Common Nighthawk personal communication report, NS. NS Department of Natural Resources.
- Belliveau, A.G. 2018. E.C. Smith Herbarium and Atlantic Canada Conservation Data Centre Fieldwork 2018. E.C. Smith Herbarium, 6226 recs.
- 1 Benjamin, L.K. (compiler). 2007. Significant Habitat & Species Database. Nova Scotia Dept Natural Resources, 8439 recs.
- Brunelle, P.-M. (compiler). 2010. ADIP/MDDS Odonata Database: NB, NS Update 1900-09. Atlantic Dragonfly Inventory Program (ADIP), 935 recs.
- 1 Crowell, M.J. 2009. Lilaeopsis chinensis on Roseway River. Jacques Whitford Limited. Pers. comm. to D.M. Mazerolle, 1 rec.
- e-Butterfly. 2018. Selected Maritimes butterfly records from 2016 and 2017. Maxim Larrivee, Sambo Zhang (ed.) e-butterfly.org.
- 1 Newell, R.E. 2000. E.C. Smith Herbarium Database. Acadia University, Wolfville NS, 7139 recs.
- Newell, R.E. 2005. E.C. Smith Digital Herbarium. E.C. Smith Herbarium, Irving Biodiversity Collection, Acadia University, Web site: http://luxor.acadiau.ca/library/Herbarium/project/. 582 recs.
- 1 Oldham, M.J. 2000. Oldham database records from Maritime provinces. Oldham, M.J; ONHIC, 487 recs.

5.0 RARE SPECIES WITHIN 100 KM

A 100 km buffer around the study area contains 45331 records of 132 vertebrate and 466 records of 48 invertebrate fauna; 24988 records of 217 vascular, 2940 records of 130 nonvascular flora (attached: *ob100km.xls).

Taxa within 100 km of the study site that are rare and/or endangered in the province in which the study site occurs (including "location-sensitive" species). All ranks correspond to the province in which the study site falls, even for out-of-province records. Taxa are listed in order of concern, beginning with legally listed taxa, with the number of observations per taxon and the distance in kilometers from study area centroid to the closest observation (± the precision, in km, of the record).

Taxonom	

Group	Scientific Name	Common Name	COSEWIC	SARA	Prov Legal Prot	Prov Rarity Rank	Prov GS Rank	# recs	Distance (km)	Prov
Α	Coregonus huntsmani	Atlantic Whitefish	Endangered	Endangered	Endangered	S1	7 Exotic	35	50.5 ± 1.0	NS
Α	Myotis lucifugus	Little Brown Myotis	Endangered	Endangered	Endangered	S1	1 At Risk	21	2.1 ± 0.0	NS
Α	Perimyotis subflavus	Eastern Pipistrelle	Endangered	Endangered	Endangered	S1	1 At Risk	24	62.9 ± 0.0	NS

Taxono	mic

Group	Scientific Name	Common Name	COSEWIC	SARA	Prov Legal Prot	Prov Rarity Rank	Prov GS Rank	# recs	Distance (km)	Prov
Α	Emydoidea blandingii	Blanding's Turtle - Nova Scotia pop.	Endangered	Endangered	Endangered	S1	1 At Risk	9714	51.1 ± 24.0	NS
Α	Salmo salar pop. 1	Atlantic Salmon - Inner Bay of Fundy pop.	Endangered	Endangered		S1	2 May Be At Risk	4	88.8 ± 1.0	NS
Α	Charadrius melodus melodus	Piping Plover melodus ssp	Endangered	Endangered	Endangered	S1B	1 At Risk	2461	15.6 ± 7.0	NS
Α	Sterna dougallii	Roseate Tern	Endangered	Endangered	Endangered	S1B	1 At Risk	102	13.5 ± 0.0	NS
Α	Morone saxatilis pop. 2	Striped Bass - Bay of Fundy pop.	Endangered			S1B	2 May Be At Risk	2	77.0 ± 1.0	NS
A A A	Calidris canutus rufa Caretta caretta Colinus virginianus	Red Knot rufa ssp Loggerhead Sea Turtle Northern Bobwhite	Endangered Endangered Endangered	Endangered Endangered Endangered	Endangered	S2M SNA	1 At Risk	802 1 7	19.6 ± 0.0 88.0 ± 0.0 35.6 ± 7.0	NS NS NS
A A	Antrostomus vociferus Limosa haemastica	Eastern Whip-Poor-Will Hudsonian Godwit	Threatened Threatened	Threatened	Threatened	S1?B S1S2M	1 At Risk 3 Sensitive	7 239	16.0 ± 7.0 23.0 ± 0.0	NS NS
A A	Glyptemys insculpta Anguilla rostrata	Wood Turtle American Eel	Threatened Threatened	Threatened	Threatened	S2 S2	3 Sensitive 4 Secure	9 253	6.2 ± 5.0 26.3 ± 0.0	NS NS
A	Chaetura pelagica	Chimney Swift	Threatened	Threatened	Endangered	S2B,S1M	1 At Risk	222	2.2 ± 0.0	NS
Α	Thamnophis sauritus pop. 3	Eastern Ribbonsnake - Atlantic pop.	Threatened	Threatened	Threatened	S2S3	1 At Risk	2079	37.9 ± 0.0	NS
A A	Riparia riparia Hirundo rustica Cardellina canadensis	Bank Swallow Barn Swallow Canada Warbler	Threatened Threatened Threatened	Threatened Threatened Threatened	Endangered Endangered Endangered	S2S3B S2S3B S3B	2 May Be At Risk 1 At Risk 1 At Risk	86 411 268	7.0 ± 7.0 6.8 ± 7.0 12.0 ± 0.0	NS NS NS
A A A	Dolichonyx oryzivorus Sturnella magna Hylocichla mustelina	Bobolink Eastern Meadowlark Wood Thrush	Threatened Threatened Threatened	Threatened Threatened Threatened	Vulnerable	S3S4B SHB SUB	3 Sensitive 3 Sensitive 5 Undetermined	75 1 17	15.8 ± 7.0 96.3 ± 7.0 16.1 ± 7.0	NS NS NS
A A	Asio flammeus Euphagus carolinus	Short-eared Owl Rusty Blackbird	Special Concern Special Concern	Special Concern Special Concern	Endangered	S1S2B S2B	2 May Be At Risk 2 May Be At Risk	5 104	35.6 ± 7.0 6.8 ± 7.0	NS NS
A A	Chordeiles minor Contopus cooperi	Common Nighthawk Olive-sided Flycatcher	Special Concern Special Concern	Threatened Threatened	Threatened Threatened	S2B S2B	1 At Risk 1 At Risk	284 420	2.9 ± 1.0 5.2 ± 0.0	NS NS
A	Histrionicus histrionicus pop.	Harlequin Duck - Eastern pop.	Special Concern	Special Concern	Endangered	S2N	1 At Risk	20	32.8 ± 0.0	NS
A A A	Phalaropus lobatus Chelydra serpentina Contopus virens	Red-necked Phalarope Snapping Turtle Eastern Wood-Pewee	Special Concern Special Concern Special Concern	Special Concern Special Concern Special Concern	Vulnerable Vulnerable	S2S3M S3 S3S4B	3 Sensitive 3 Sensitive 3 Sensitive	7 162 372	23.0 ± 0.0 7.0 ± 10.0 6.8 ± 7.0	NS NS NS
Α	Coccothraustes vespertinus	Evening Grosbeak Harbour Porpoise -	Special Concern	Special Concern	Vulnerable	S3S4B,S3N	4 Secure	228	6.8 ± 7.0	NS NS
A A	Phocoena phocoena pop. 1 Podiceps auritus	Northwest Atlantic pop. Horned Grebe	Special Concern Special Concern	Special Concern		S4 S4N	4 Secure	10 6	92.5 ± 10.0 28.4 ± 7.0	NS
A A	Chrysemys picta picta Calidris subruficollis	Eastern Painted Turtle Buff-breasted Sandpiper	Special Concern Special Concern	Special Concern		S4S5 SNA	4 Secure 8 Accidental	250 103	6.3 ± 0.0 19.6 ± 0.0	NS NS
A	Lynx canadensis	Canadian Lynx Peregrine Falcon -	Not At Risk	oposiai concom	Endangered	S1	1 At Risk	3	45.3 ± 1.0	NS NS
A	Falco peregrinus pop. 1	anatum/tundrius	Not At Risk	Special Concern	Vulnerable	S1B,SNAM	3 Sensitive	2	24.5 ± 0.0	
A A A	Glaucomys volans Hemidactylium scutatum Sterna hirundo	Southern Flying Squirrel Four-toed Salamander Common Tern	Not At Risk Not At Risk Not At Risk			S2S3 S3 S3B	3 Sensitive 4 Secure 3 Sensitive	9 15 278	58.2 ± 5.0 11.6 ± 0.0 9.4 ± 0.0	NS NS NS
A A	Sialia sialis Accipiter gentilis	Eastern Bluebird Northern Goshawk	Not At Risk Not At Risk			S3B S3S4	3 Sensitive 4 Secure	18 27	15.2 ± 0.0 16.0 ± 7.0	NS NS
A A A	Circus hudsonius Ammospiza nelsoni Morone saxatilis	Northern Harrier Nelson's Sparrow Striped Bass	Not At Risk Not At Risk E,SC			S3S4B S3S4B S2S3	4 Secure 4 Secure 2 May Be At Risk	94 88 7	6.8 ± 7.0 6.8 ± 7.0 7.8 ± 1.0	NS NS NS
A A	Salmo salar Martes americana	Atlantic Salmon American Marten	E,T,SC		Endangered	S2S3 S1 S1	2 May Be At Risk 2 May Be At Risk 1 At Risk	14 22	12.5 ± 1.0 12.5 ± 1.0 54.0 ± 0.0	NS NS
A A	Alces americanus Passerina cyanea	Moose Indigo Bunting			Endangered	S1 S1?B	1 At Risk 5 Undetermined	109 20	9.1 ± 5.0 1.3 ± 0.0	NS NS
A A	Uria aalge Nycticorax nycticorax	Common Murre Black-crowned Night-heron				S1?B,S5N S1B	4 Secure 2 May Be At Risk	1 18	64.1 ± 0.0 38.1 ± 7.0	NS NS
Α	Anas acuta	Northern Pintail				S1B	2 May Be At Risk	3	39.4 ± 8.0	NS

Data Report 6576: Welshtown, NS
Page 8 of 21

Taxonomic Group Scientific Name **Common Name** COSEWIC SARA **Prov Legal Prot** Prov Rarity Rank Prov GS Rank Distance (km) Prov # recs Α Haematopus palliatus American Oystercatcher S1B 5 Undetermined 117 27.2 ± 0.0 NS 2 May Be At Risk Α Myiarchus crinitus Great Crested Flycatcher S1B 24 6.8 ± 7.0 NS Α Mimus polyglottos Northern Mockingbird S1B 4 Secure 13 35.1 ± 7.0 NS Α Toxostoma rufum Brown Thrasher S1B 5 Undetermined 3 43.1 ± 7.0 NS 36.3 ± 0.0 Α Vireo gilvus Warbling Vireo S1B 5 Undetermined 7 NS Α Setophaga pinus Pine Warbler S1B 5 Undetermined 5 15.9 ± 0.0 NS Calidris minutilla Least Sandpiper S1B,S3M 1537 NS Α 4 Secure 19.6 ± 0.0 Α Charadrius semipalmatus Semipalmated Plover S1B.S3S4M 4 Secure 2203 19.6 ± 0.0 NS Α Vespertilionidae sp. bat species S1S2 75 3.3 ± 0.0 NS Α Lasiurus cinereus Hoary Bat S1S2B,S1M 2 May Be At Risk 2 57.9 ± 0.0 NS Pluvialis dominica American Golden-Plover 3 Sensitive Α S1S2M 301 19.6 ± 0.0 NS Α Vireo philadelphicus Philadelphia Vireo S2?B 5 Undetermined 6 35.4 ± 0.0 NS Spatula clypeata Northern Shoveler S2B 2 May Be At Risk 3 66.7 ± 7.0 NS Α Α Mareca strepera Gadwall S2B 2 May Be At Risk 5 47.5 ± 7.0 NS S2B Empidonax traillii Willow Flycatcher Α 3 Sensitive 10 16.1 ± 7.0 NS S2B Cape May Warbler NS Α Setophaga tigrina 3 Sensitive 21 6.4 ± 0.0 Scarlet Tanager S2B Α Piranga olivacea 5 Undetermined 26 16.0 ± 7.0 NS S2B Α Pooecetes gramineus Vesper Sparrow 2 May Be At Risk 1 77.7 ± 7.0 NS Α Molothrus ater **Brown-headed Cowbird** S2B 4 Secure 66 15.6 ± 7.0 NS Α Alca torda Razorbill S2B,S4N 3 Sensitive 16 16.9 ± 0.0 NS Α Bucephala clangula Common Goldeneve S2B,S5N 4 Secure 90 5.4 ± 1.0 NS S2M 10 NS Α Branta bernicla **Brant** 3 Sensitive 25.9 ± 12.0 S2S3 NS Α Phalacrocorax carbo **Great Cormorant** 3 Sensitive 38 16.9 ± 0.0 Long-eared Owl 2 May Be At Risk Α S2S3 7 7.3 ± 7.0 NS Asio otus Pine Siskin S2S3 NS Α Spinus pinus 3 Sensitive 91 7.0 ± 7.0 Α Cathartes aura Turkey Vulture S2S3B 3 Sensitive 8 21.3 ± 7.0 NS Α Rallus limicola Virginia Rail S2S3B 5 Undetermined 96.3 ± 7.0 NS 1 S2S3B Α Tringa semipalmata Willet 2 May Be At Risk 2038 6.8 ± 7.0 NS Petrochelidon pyrrhonota Cliff Swallow S2S3B 2 May Be At Risk NS Α 109 6.8 ± 7.0 Α Pheucticus Iudovicianus Rose-breasted Grosbeak S2S3B 3 Sensitive 57 15.6 ± 7.0 NS Α Icterus galbula Baltimore Oriole S2S3B 2 May Be At Risk 38 6.8 ± 7.0 NS Α Pinicola enucleator Pine Grosbeak S2S3B,S5N 2 May Be At Risk 41 15.6 ± 7.0 NS Numenius phaeopus NS Α Hudsonian Whimbrel S2S3M 3 Sensitive 572 15.8 ± 0.0 hudsonicus S2S3M 420 NS Α 4 Secure 19.6 ± 0.0 Calidris melanotos Pectoral Sandpiper Α Phalaropus fulicarius Red Phalarope S2S3M 3 Sensitive 9 27.2 ± 0.0 NS Α Perisoreus canadensis Canada Jay S3 3 Sensitive 190 6.8 ± 7.0 NS Boreal Chickadee Α Poecile hudsonicus S3 3 Sensitive 181 6.8 ± 7.0 NS S3 Α Sitta canadensis Red-breasted Nuthatch 4 Secure 511 4.7 ± 0.0 NS Α Alosa pseudoharengus Alewife S3 20 12.5 ± 1.0 NS 3 Sensitive Α S3 8 NS Salvelinus fontinalis **Brook Trout** 3 Sensitive 56.6 ± 1.0 Pekania pennanti S3 3 Sensitive 2 NS Α Fisher 60.4 ± 5.0 Α Calidris maritima Purple Sandpiper S3?N 3 Sensitive 192 11.3 ± 10.0 NS Α Falco sparverius American Kestrel S3B 4 Secure 55 7.3 ± 7.0 NS Charadrius vociferus S3B 3 Sensitive 478 6.8 ± 7.0 NS Α Killdeer Α Gallinago delicata Wilson's Snipe S3B 3 Sensitive 200 7.3 ± 7.0 NS Α Sterna paradisaea Arctic Tern S3B 2 May Be At Risk 115 13.5 ± 0.0 NS Black-billed Cuckoo S3B 2 May Be At Risk 29 NS Α Coccyzus erythropthalmus 15.6 ± 7.0 S3B 3 Sensitive 87 NS Α Tyrannus tyrannus Eastern Kingbird 6.8 ± 7.0 2 May Be At Risk Α Dumetella carolinensis Grav Catbird S3B 249 6.8 ± 7.0 NS Cardellina pusilla Wilson's Warbler S3B 3 Sensitive 19 5.2 ± 0.0 NS Α S3B,S3S4M Α Tringa melanoleuca Greater Yellowlegs 3 Sensitive 1985 19.6 ± 0.0 NS Α Oceanodroma leucorhoa Leach's Storm-Petrel S3B,S5M 4 Secure 56 26.4 ± 0.0 NS

Α

Α

Α

Α

Α

Fratercula arctica

Tringa flavipes

Calidris pusilla

Pluvialis squatarola

Arenaria interpres

Atlantic Puffin

Black-bellied Plover

Semipalmated Sandpiper

Lesser Yellowlegs

Ruddy Turnstone

S3B.S5N

S3M

S₃M

S₃M

S₃M

40

2255

758

1032

2099

 28.5 ± 0.0

 19.6 ± 0.0

 19.6 ± 0.0

 19.6 ± 0.0

 19.6 ± 0.0

NS

NS

NS

NS

NS

3 Sensitive

4 Secure

4 Secure

4 Secure

3 Sensitive

Taxonomic

Separating Age	Taxonomic										_
A	Group	Scientific Name	Common Name	COSEWIC	SARA	Prov Legal Prot	Prov Rarity Rank	Prov GS Rank	# recs	Distance (km)	Prov
A Source and Processing of the Control of the Contr											
A Sonateria modilisaria de l'accident d'accident d'acci											
Potenties arctinates Black-backed Woodpecker S354 3 Sensitive 30 70 ± 7.0 mS											
A Botairus Inerdipriorus American Biltern S354 4 Secure 112 4.1 ± 0.0 NS A Botairus Inerdipriorus American Biltern S354B 2 May Bul Risk 12 ± 12 ± 7.0 NS A Botairus Inerdipriorus S354B 2 May Bul Risk 12 ± 12 ± 7.0 NS A Emplotoxa flovivorins Velovivorins	Α	Somateria mollissima	Common Eider					4 Secure		7.2 ± 7.0	
A Spatial discover Blew implement of the property of the prope		Picoides arcticus									
A Acide manufaction Spotted Sandpriper SSA-8 2May Be Aff Risk 19 25.2 ± 7.0 NS A Acide manufaction Spotted Sandpriper SSA-8 SSA-8 3 Sensitive 719 63.2 ± 0.0 NS A Carlaman funcionation Very Very Very Neblect Plotable	Α	Loxia curvirostra	Red Crossbill				S3S4	4 Secure	112	4.4 ± 0.0	NS
A centre macularius	Α	Botaurus lentiginosus	American Bittern				S3S4B	3 Sensitive	61	21.3 ± 7.0	NS
A Regulax callerdular Ruby-crowned Kinglet \$3548 3 Sensitive 451 68 ±70 NS A Regulax callerdular Ruby-crowned Kinglet \$3548 4 Secure 170 6.8 ±70 NS A Catheriax flacescent Warblet \$3548 4 Secure 170 6.8 ±70 NS A Catheriax flacescent Warblet \$3548 4 Secure 170 6.8 ±70 NS A Catheriax flacescent Secure 170 6.8 ±70 NS A Selephage strates Blackpoll Warblet \$3548 3 Sensitive 45 156 ±70 NS A Selephage strates Blackpoll Warblet \$3548 3 Sensitive 45 156 ±70 NS A Regular Secure 170 Sec	Α	Spatula discors	Blue-winged Teal				S3S4B	2 May Be At Risk	19	25.2 ± 7.0	NS
A Carbans Incessens Very Commend Kinglet	Α	Actitis macularius	Spotted Sandpiper				S3S4B	3 Sensitive	719	6.8 ± 7.0	NS
A Carbans Incessens Very Commend Kinglet	Α	Empidonax flaviventris	Yellow-bellied Flycatcher				S3S4B	3 Sensitive	178	13.2 ± 0.0	NS
A Carbarus subsidius	Α	Regulus calendula					S3S4B	3 Sensitive	451	6.8 ± 7.0	NS
A Carbarus subsidius	Α	Catharus fuscescens	Veery				S3S4B	4 Secure	170	6.8 ± 7.0	NS
A Setophaga castration	Α							4 Secure	522	6.8 ± 7.0	NS
A Setophaga cisationa											
A Perservella iface Fox Sparrow SSS4B 3 Sensitive 43 15.6 ± 7.0 NS A Perservella iface Fox Sparrow SSS4B 4 Secure 33 16.0 ± 7.0 NS A Margus serrator Red-treested Merganser SSS4B 4 Secure 34 15.6 ± 7.0 NS A Margus serrator Red-treested Merganser SSS4B 4 Secure 33 16.0 ± 7.0 NS A Margus serrator Red-treested Merganser SSS4B 4 Secure 34 15.6 ± 7.0 NS A More than State SSS4B 4 Secure 34 15.6 ± 7.0 NS A More than State SSS4B 4 Secure 34 15.6 ± 7.0 NS A More than State SSS4B 4 Secure 34 15.6 ± 7.0 NS A More than More than State SSS4B 4 Secure 34 15.6 ± 7.0 NS A More than State SSS4B 4 Secure 34 15.6 ± 7.0 NS A More than State SSS4B 4 Secure 34 15.6 ± 7.0 NS A More than More than State SSS4B 4 Secure 35.5 ± 7.0 NS A More than More than State SSS4B 4 Secure 4 16.0 ± 7.0 NS A More than More than State SSS4B 4 Secure 4 16.0 ± 7.0 NS A More than More than State SSS4B 4 Secure 4 16.0 ± 7.0 NS A More than More than State SSS4B 4 Secure 4 16.0 ± 7.0 NS A More than State SSS4B 4 Secure 5 SSS4B 4 Secure 4 16.0 ± 7.0 NS A More than State SSS4B 4 Secure 5 SSS4B 4 Secure 5 SSS4B 4 Secure 4 4 Secure 4 4 SSS4B A Secure SSS4B 4 Secure 5 SSS4B 4 Secure 5 SSS4B 4 Secure 4 SSS4B											
A Mergus serator Red-reasted Wegnus errator Red-reasted Red-reasted Wegnus errator Red-reasted Red-rea									43		
A Morgus searator Red-breasted Merganser SSS44N 4 Secure 34 15 6 ± 7.0 NS A Buscephala alboola Lifflehead SSS4N 4 Secure 16 28 ± 4 7.0 NS A Progres subs Pupile Martin SSS4N 4 Secure 17 78 5 ± 5.0 NS A Morse Sasanus Northern Gannet Special Concern SHB 4 Secure 1 78 5 ± 5.0 NS I Darieus piekspup seikspup Morrach Erdangered Special Concern Endangered SSB 3 Sensitive 90 24 ± 0.0 NS I Darieus piekspup seikspup Morrach Erdangered Special Concern Endangered SSB 3 Sensitive 90 24 ± 0.0 NS I Darieus piekspup seikspup Morrach Erdangered Special Concern Endangered SSB 3 Sensitive 10 24 ± 0.0 NS I Darieus piekspup seikspup Sensitive 10 24 ± 0.0 NS 11 11											
Bucophale albeole Bufflehead Lauphing Gull Lauphing Gu			•								
A											
A Progne subis Purple Martin SHB 2 May Be At Risk 1 93.3 ± 7.0 NS											
A											
Danaus plexippus Danaus plexippus Poxippus Poxi											
Danaus plexippus plexippus Adamichants varieosa Adamichants varieosa Brook Floater Special Concern Special C	1			Endongorod	Special Concern	Endongorod			-		
Alasmidonta varicosa Brook Floater Special Concern Special Concern Special Concern Special Concern Special Concern Vulnerable Si	1					Endangered					
Bombus terricola Ophiogomphus anomalus Extra-Stricog Sanketali Explipt/craps hernic Enaliging a very senior Extra-Stricog Sanketali Explipt/craps hernic Enaliging a very senior Explipt/craps hernic Enaliging a very senior Explipt/craps hernic Enaliging a very senior Enaliging a	!					Thurstoned			-		
Ophiogomphus anomalus	!										
Léptodea ochracea	!			Special Concern	Special Concern	vuinerable					
Chiosyne nycteis	!								8		
Polygónaia comma	!								1		
Polygonia salyrus Satyr Comma S17 3 Sensitive 2 98.9±2.0 NS Strymon melinus Grey Hairsteak S152 4 Secure 7 31.8±0.0 NS Nymphalis Laibum Compton Tortoiseshell S182 4 Secure 7 31.8±0.0 NS Sanatochlora kennedyi Senatochlora kennedyi Senatochlora kennedyi Senatochlora kennedyi Senatochlora kennedyi Senatochlora kennedyi Sanatochlora ken	!								•		
Strymon melfinus Grey Hairstreak S152 4 Secure 7 31.8 ± 0.0 NS Nymphalis Laibum Compton Tortoiseshell S152 4 Secure 9 47.2 ± 0.0 NS Somatochlora kennedyi Kennedy's Emerald S152 2 May Be At Risk 4 56.7 ± 0.0 NS Satyrium calanus Banded Hairstreak S2 5 Undetermined 2 7.1 ± 2.0 NS Epitheca princeps Prince Baskettail S2 3 Sensitive 5 54.0 ± 1.0 NS Williamsonia fletcheri Ebony Boghaunter S2 2 May Be At Risk 3 56.7 ± 0.0 NS Randed Hairstreak S2 2 May Be At Risk 3 56.7 ± 0.0 NS Williamsonia fletcheri Ebony Boghaunter S2 2 May Be At Risk 3 56.7 ± 0.0 NS Randed Hairstreak S2 2 May Be At Risk 2 44.7 ± 0.0 NS Randed Hairstreak S2 2 May Be At Risk 2 44.7 ± 0.0 NS Randed Hairstreak S2 2 May Be At Risk 2 44.7 ± 0.0 NS Randed Hairstreak S2 3 Sensitive 4 89.0 ± 0.0 NS Randed Hairstreak S2 3 Sensitive 4 89.0 ± 0.0 NS Randed Hairstreak S2 3 Sensitive 4 89.0 ± 0.0 NS Randed Hairstreak S2 3 Sensitive 4 4.5 ± 0.0 NS Randed Hairstreak S2 3 Sensitive 4 4.5 ± 0.0 NS Randed Hairstreak S2 3 Sensitive 4 4.5 ± 0.0 NS Randed Hairstreak S2 3 Sensitive 4 4.5 ± 0.0 NS Randed Hairstreak S2 3 Sensitive 4 4.5 ± 0.0 NS Randed Hairstreak S2 3 Sensitive 4 8.90 ± 0.0 NS Randed Hairstreak S2 3 Sensitive 1 4.5 ± 0.0 NS Randed Hairstreak S2 3 Sensitive 1 4.5 ± 0.0 NS Randed Hairstreak S2 3 Sensitive 1 4.5 ± 0.0 NS Randed Hairstreak S2 3 Sensitive 1 4.5 ± 0.0 NS Randed Hairstreak S2 3 Sensitive 1 4.5 ± 0.0 NS Randed Hairstreak S2 3 Sensitive 1 4.5 ± 0.0 NS Randed Hairstreak S2 3 Sensitive 1 4.5 ± 0.0 NS Randed Hairstreak S2 3 Sensitive 1 4.5 ± 0.0 NS Randed Hairstreak S2 3 Sensitive 1 4.5 ± 0.0 NS Randed Hairstreak S2 3 Sensitive 1 6.7 ± 0.0 NS Randed Hairstreak S2 3 Sensitive 1	!										
Nýmphalis I-album Compton Tortoiseshell S152 4 Secure 9 47.2±2.0 NS Somatochlora kennedy's Emerald S152 2 May Be At Risk 56.7±0.0 NS Satyrium calanus Banded Hairstreak S2 5 Undetermined 2 7.1±2.0 NS Stripe ca princeps Prince Baskettail S2 3 Sensitive 5 54.0±1.0 NS Stripe ca princeps S2 2 May Be At Risk 3 56.7±0.0 NS Stripe ca princeps S2 2 May Be At Risk 3 56.7±0.0 NS Stripe ca princeps S2 2 May Be At Risk 3 56.7±0.0 NS Stripe ca princeps S2 2 May Be At Risk 3 56.7±0.0 NS Stripe ca princeps S2 2 May Be At Risk 3 56.7±0.0 NS Stripe ca princeps S2 3 Sensitive 4 89.0±0.0 NS Stripe ca princeps S2 3 Sensitive 4 89.0±0.0 NS Stripe ca princeps S2 3 Sensitive 4 89.0±0.0 NS Stripe ca princeps S2 3 Sensitive 4 89.0±0.0 NS Stripe ca princeps S2 3 Sensitive 4 89.0±0.0 NS Stripe ca princeps S2 3 Sensitive 4 89.0±0.0 NS Stripe ca princeps S2 3 Sensitive 4 89.0±0.0 NS Stripe ca princeps S2 3 Sensitive 4 89.0±0.0 NS Stripe ca princeps S2 3 Sensitive 4 89.0±0.0 NS Stripe ca princeps Stripe ca princeps Stripe ca princeps S2 3 Sensitive 4 89.0±0.0 NS Stripe ca princeps Stri	!								2		
Somatochlora kennedyi	1								7		
Sayrium calanus	Ţ								Ū		
Epitheca princeps	I								-		
Williamsonia fleicheri Ebony Boghaunter S2 2 May Be At Risk 3 56.7 ± 0.0 NS	I								_		
Enallagma signatum	I								-		
Margaritifera margaritifera Eastern Pearlshell S2 3 Sensitive 4 89.0 ± 0.0 NS Pantala hymenaea Spot-Winged Glider S2?B 3 Sensitive 1 4.5 ± 0.0 NS Amblyscirtes hegon Pepper and Salt Skipper S283 4 Secure 1 40.0 ± 2.0 NS Satyrium liparops Striped Hairstreak S283 5 Undetermined 1 88.7 ± 2.0 NS Euphydryas phaeton Baltimore Checkerspot S283 4 Secure 1 74.6 ± 0.0 NS Ophiogomphus aspersus Brook Snaketail S283 2 May Be At Risk 2 48.0 ± 1.0 NS Ophiogomphus mainensis Maine Snaketail S283 2 May Be At Risk 9 67.0 ± 0.0 NS Ophiogomphus rupinsulensis S283 2 May Be At Risk 9 67.0 ± 0.0 NS Ophiogomphus rupinsulensis S283 2 May Be At Risk 11 67.5 ± 0.0 NS Somatochlora forcipata S283 2 May Be At Risk 11 67.5 ± 0.0 NS Somatochlora franklini Delicate Emerald S283 3 Sensitive 1 89.2 ± 1.0 NS Erythrodiplax berenice Seaside Dragonlet S283 3 Sensitive 30 19.9 ± 0.0 NS Enallagma vesperum Vesper Bluet S283 3 Sensitive 3 48.7 ± 0.0 NS Hippodamia parenthesis Parenthesis Lady Beetle S3 5 Undetermined 42.2 ± 0.0 NS Naemia seriata Alaybird beetle S3 5 Undetermined 42.2 ± 0.0 NS Myzia pullata Streaked Lady Beetle S3 4 Secure 1 52.8 ± 0.0 NS Callophrys henrici Henry's Elfin S3 4 Secure 1 52.8 ± 0.0 NS Speyeria aphrodite Aphrodite Fritillary S3 4 Secure 4 75.7 ± 2.0 NS Speyeria aphrodite Aphrodite Fritillary S3 4 Secure 4 75.7 ± 2.0 NS Speyeria aphrodite Aphrodite Fritillary S3 4 Secure 4 75.7 ± 2.0 NS Speyeria aphrodite Aphrodite Fritillary S3 4 Secure 4 75.7 ± 2.0 NS Speyeria aphrodite Aphrodite Fritillary S3 4 Secure 4 75.7 ± 2.0 NS Speyeria aphrodite S4 Secure 4 75.7 ± 2.0 NS Speyeria aphrodite S4 Secure 4 75.7 ± 2.0 NS Speyeria aphrodite S4 Secure 4 75.7 ± 2.0 NS	I	Williamsonia fletcheri	Ebony Boghaunter					2 May Be At Risk	3	56.7 ± 0.0	
Panitala hymenaea	I	Enallagma signatum	Orange Bluet					2 May Be At Risk	12	44.7 ± 0.0	NS
Amblyscirtes hegon	I	Margaritifera margaritifera	Eastern Pearlshell					3 Sensitive	4	89.0 ± 0.0	NS
Satyrium liparops Striped Hairstreak S283 5 Undetermined 1 88.7 ± 2.0 NS	1	Pantala hymenaea	Spot-Winged Glider				S2?B	3 Sensitive	1	4.5 ± 0.0	NS
Euphydrya's phaeton	1	Amblyscirtes hegon	Pepper and Salt Skipper				S2S3	4 Secure	1	40.0 ± 2.0	NS
Euphydryas phaeton Baltimore Checkerspot S2S3 4 Secure 1 74.6 ± 0.0 NS	1	Satyrium liparops	Striped Hairstreak				S2S3	5 Undetermined	1	88.7 ± 2.0	NS
Description of the provided Heaville Substitute Subst	1		Baltimore Checkerspot				S2S3	4 Secure	1	74.6 ± 0.0	NS
Description of the stress of	1		Brook Snaketail				S2S3	2 May Be At Risk	2	48.0 ± 1.0	NS
Composition	1		Maine Snaketail				S2S3		9	67.0 ± 0.0	NS
I Somatochlora forcipata Forcipate Emerald \$283 2 May Be At Risk 2 56.7 ± 0.0 NS I Somatochlora franklini Delicate Emerald \$283 3 Sensitive 1 89.2 ± 1.0 NS I Erythrodiplax berenice Seaside Dragonlet \$283 3 Sensitive 30 19.9 ± 0.0 NS I Enallagma vesperum Vesper Bluet \$283 3 Sensitive 16 48.7 ± 0.0 NS I Hippodamia parenthesis Parenthesis Lady Beetle \$3 5 Undetermined 1 42.2 ± 0.0 NS I Naemia seriata a Ladybird beetle \$3 3 Sensitive 4 39.7 ± 1.0 NS I Chilocorus stigma Twice-stabbed Lady Beetle \$3 4 Secure 1 69.3 ± 0.0 NS I Myzia pullata Streaked Lady Beetle \$3 4 Secure 1 52.8 ± 0.0 NS I Callophrys henrici Henry's Elfin \$3 4 Secure 12 9.6 ± 0.0 NS <td>i</td> <td></td>	i										
I Somatochlora franklini Delicate Emerald \$2\$3 3 Sensitive 1 89.2 ± 1.0 NS I Erythrodiplax berenice Seaside Dragonlet \$2\$3 3 Sensitive 30 19.9 ± 0.0 NS I Enallagma vesperum Vesper Bluet \$2\$3 3 Sensitive 16 48.7 ± 0.0 NS I Hippodamia parenthesis Parenthesis Lady Beetle \$3 5 Undetermined 1 42.2 ± 0.0 NS I Naemia seriata a Ladybird beetle \$3 3 Sensitive 4 39.7 ± 1.0 NS I Chilocorus stigma Twice-stabbed Lady Beetle \$3 4 Secure 1 69.3 ± 0.0 NS I Myzia pullata Streaked Lady Beetle \$3 4 Secure 1 52.8 ± 0.0 NS I Callophrys hanoraieensis Bog Effin \$3 2 May Be At Risk 1 95.2 ± 2.0 NS I Speyeria aphrodite Aphrodite Fritillary \$3 4 Secure 4 75.7 ± 2.0 NS <td>i</td> <td></td>	i										
I Erythrodiplax berenice Seaside Dragonlet S2S3 3 Sensitive 30 19.9 ± 0.0 NS I Enallagma vesperum Vesper Bluet S2S3 3 Sensitive 16 48.7 ± 0.0 NS I Hippodamia parenthesis Parenthesis Lady Beetle S3 5 Undetermined 1 42.2 ± 0.0 NS I Naemia seriata a Ladybird beetle S3 3 Sensitive 4 39.7 ± 1.0 NS I Chilocorus stigma Twice-stabbed Lady Beetle S3 4 Secure 1 69.3 ± 0.0 NS I Myzia pullata Streaked Lady Beetle S3 4 Secure 1 52.8 ± 0.0 NS I Callophrys henrici Henry's Elfin S3 4 Secure 1 52.8 ± 0.0 NS I Callophrys lanoraieensis Bog Elfin S3 2 May Be At Risk 1 95.2 ± 2.0 NS I Speyeria aphrodite Aphrodite Fritillary S3 4 Secure 4 75.7 ± 2.0 NS	i		•								
I Enallagma vesperum Vesper Bluet S2S3 3 Sensitive 16 48.7 ± 0.0 NS I Hippodamia parenthesis Parenthesis Lady Beetle S3 5 Undetermined 1 42.2 ± 0.0 NS I Naemia seriata a Ladybird beetle S3 3 Sensitive 4 39.7 ± 1.0 NS I Chilocorus stigma Twice-stabbed Lady Beetle S3 4 Secure 1 69.3 ± 0.0 NS I Myzia pullata Streaked Lady Beetle S3 4 Secure 1 52.8 ± 0.0 NS I Callophrys henrici Henry's Elfin S3 4 Secure 12 9.6 ± 0.0 NS I Callophrys lanoraieensis Bog Elfin S3 2 May Be At Risk 1 95.2 ± 2.0 NS I Speyeria aphrodite Aphrodite Fritillary S3 4 Secure 4 75.7 ± 2.0 NS	i										
I Hippodamia parenthesis Parenthesis Lady Beetle S3 5 Undetermined 1 42.2 ± 0.0 NS I Naemia seriata a Ladybird beetle S3 3 Sensitive 4 39.7 ± 1.0 NS I Chilocorus stigma Twice-stabbed Lady Beetle S3 4 Secure 1 69.3 ± 0.0 NS I Myzia pullata Streaked Lady Beetle S3 4 Secure 1 52.8 ± 0.0 NS I Callophrys henrici Henry's Elfin S3 4 Secure 12 9.6 ± 0.0 NS I Callophrys lanoraieensis Bog Elfin S3 2 May Be At Risk 1 95.2 ± 2.0 NS I Speyeria aphrodite Aphrodite Fritillary S3 4 Secure 4 75.7 ± 2.0 NS	i										
I Naemia seriata a Ladybird beetle S3 3 Sensitive 4 39.7 ± 1.0 NS I Chilocorus stigma Twice-stabbed Lady Beetle S3 4 Secure 1 69.3 ± 0.0 NS I Myzia pullata Streaked Lady Beetle S3 4 Secure 1 52.8 ± 0.0 NS I Callophrys henrici Henry's Elfin S3 4 Secure 12 9.6 ± 0.0 NS I Callophrys lanoraieensis Bog Elfin S3 2 May Be At Risk 1 95.2 ± 2.0 NS I Speyeria aphrodite Aphrodite Fritillary S3 4 Secure 4 75.7 ± 2.0 NS	i										
I Chilocorus stigma Twice-stabbed Lady Beetle S3 4 Secure 1 69.3 ± 0.0 NS I Myzia pullata Streaked Lady Beetle S3 4 Secure 1 52.8 ± 0.0 NS I Callophrys henrici Henry's Elfin S3 4 Secure 12 9.6 ± 0.0 NS I Callophrys lanoraieensis Bog Elfin S3 2 May Be At Risk 1 95.2 ± 2.0 NS I Speyeria aphrodite Aphrodite Fritillary S3 4 Secure 4 75.7 ± 2.0 NS	;								-		
I Myzia pullata Streaked Lady Beetle S3 4 Secure 1 52.8 ± 0.0 NS I Callophrys henrici Henry's Elfin S3 4 Secure 12 9.6 ± 0.0 NS I Callophrys lanoraieensis Bog Elfin S3 2 May Be At Risk 1 95.2 ± 2.0 NS I Speyeria aphrodite Aphrodite Fritillary S3 4 Secure 4 75.7 ± 2.0 NS	1								•		
I Callophrys henrici Henry's Elfin S3 4 Secure 12 9.6 ± 0.0 NS I Callophrys lanoraieensis Bog Elfin S3 2 May Be At Risk 1 95.2 ± 2.0 NS I Speyeria aphrodite Aphrodite Fritillary S3 4 Secure 4 75.7 ± 2.0 NS	1										
ICallophrys lanoraieensisBog ÉlfinS32 May Be At Risk195.2 ± 2.0NSISpeyeria aphroditeAphrodite FritillaryS34 Secure475.7 ± 2.0NS	!										
I Speyeria aphrodite Aphrodite Fritillary S3 4 Secure 4 75.7 ± 2.0 NS	1										
	!										
1 Polygonia raunus Green Comma S3 4 Secure 5 79.3 ± 20.0 NS	!										
	I	Polygonia taunus	Green Comma				53	4 Secure	5	79.3 ± 20.0	NS

	10	

I Aeshna clepsydra Mottled Darner		Scientific Name	Common Name	COSEWIC	SARA	Prov Legal Prot	Prov Rarity Rank	Prov GS Rank	# recs	Distance (km)	Prov
Aeshrae confaricina				COSEVIC	JANA	1 10v Legai P10t				24.6 ± 0.0	NS
Boyoria grafiana										88.1 ± 0.0	NS
Marticolnical candination										1.1 ± 0.0	NS
Somainchine Inerboxs										32.7 ± 0.0	NS
Namorthemis belia		•	•							4.5 ± 0.0	NS
Amphiliagrion saucium Eastern Red Damsel S37 Cupido comyrists Eastern Teiled Blue S37 1										3.7 ± 0.0	NS NS
Cupido comyntas											NS NS
Polygonia inferrogationis Suestion Mark Siss 4 Secure 55								4 Secure		29.2 ± 1.0	
Erynnis junealis Juvenalis								4.0		60.7 ± 1.0	NS
Amblyscirtes valats										3.2 ± 2.0	NS
Polygonia progne Grey Comma Sas4 A Secure 3										7.8 ± 0.0	NS
Froderina pedicellatum Boréal Felt Lichen - Allantic Endangered Endangered Endangered Endangered S1 1 Al Risk 45		•								9.7 ± 0.0	NS
Atlantic pop.) Circoderma mollissimum pop. Endangered Endangered Endangere							S3S4	4 Secure	3	79.3 ± 20.0	NS
Calentic pop.				Endangered	Endangered	Endangered	S1	1 At Risk	45	8.5 ± 0.0	NS
N Pamaria lurida Winkled Shingle Lichen Threatened Threatened Threatened S152 2 May Be At Risk 55 N Fuscopannaria leucostica Rimmed Shingles Lichen Threatened Threatened Threatened Threatened S253 3 May Be At Risk 250 Scleraphora peronella (Atlantic popul) Black-foam Lichen Frosted Glass-whiskers (Atlantic population) Black-foam Lichen Special Concern Special Conc				· ·	· ·	•					
Fuscopannaria leucostical Rimmed Shingles Lichen Threatened Threatened Threatened Threatened Threatened Threatened Threatened S3 3 Sensitive 126 Sclerophora peronella (Altantic popu.) (Altantic population) (Alt								,		3.8 ± 0.0	NS
N Anzia colpodes Black-foam Lichen Threatend T					Threatened	Threatened				12.0 ± 1.0	NS
N Sclerophora peronella (Attentic pop.) N Pectenia plumbea Blue Felt Lichen Special Concern Special Concern Vulnerable S3 4 Secure 404 Pectenia plumbea Blue Felt Lichen Special Concern Special Concern Vulnerable S3 4 Secure 404 Pectenia plumbea Ghost Antler Lichen Not At Risk S253 3 Sensitive 12 Per Special Parpalejourne moller is sp. integra aliveryor a	ı	Fuscopannaria leucosticta	Rimmed Shingles Lichen					2 May Be At Risk		6.2 ± 0.0	NS
Allanic pop. (Atlantic pop.) (Atlantic pop.				Threatened	Threatened	Threatened	S3	3 Sensitive	126	2.5 ± 0.0	NS
N Pecteinia plumbea Blue Feit Lichen Special Concern Vulnerable S3 4 Secure 404 Pseudevernia cladonia Ghost Antler Lichen Not At Risk S253 3 Sensitive 12 Anaptalejauena molleri sp. integra a liverwort integra molleri sp. integra a liverwort singer a liverwort vellea Carolina Peat Moss S1 2 May Be At Risk S1 Shappum carolinalnum Carolina Peat Moss S1 2 May Be At Risk S1 SI		Sclerophora peronella	Frosted Glass-whiskers	Special Concern	Special Concern		S12		66	8.3 ± 0.0	NS
Name	((Atlantic pop.)	(Atlantic population)	•	Special Concern				00		
N Harpalejeunea moller issp. integra integra integra integra	ĺ	Pectenia plumbea	Blue Felt Lichen	Special Concern	Special Concern	Vulnerable	S3	4 Secure	404	5.6 ± 0.0	NS
N integra a liverword of the production of the p		Pseudevernia cladonia	Ghost Antler Lichen	Not At Risk	·		S2S3	3 Sensitive	12	14.7 ± 0.0	NS
N		Harpaleieunea molleri ssp.	P. C. C. C.				04		•	05.0.00	NS
N Orthorichum pallens Pale Bristle Moss \$1 2 May Be At Risk 1 N Sphagnum carolinianum caro			a liverwort				51		3	65.3 ± 0.0	
N Sphagnum carolinianum Garolinianum Garolin			Pale Bristle Moss				S1		1	68.3 ± 0.0	NS
N Ümbilicaria vellea Grizzled Rocktripe Lichen \$1 5 Undetermined 3 N Heterodermia leucomela Elegant Fringe Lichen \$1 5 Undetermined 1 N Filavoparmelia baltimorensis Rock Greenshield Lichen \$1 5 Undetermined 1 N Perbebe hispidula Dryside Rockshag Lichen \$1 5 Undetermined 2 N Parmotrema perforatum Perforated Ruffle Lichen \$1 5 Undetermined 2 N Pasudevernia consocians Common Anter Lichen \$1 2 May Be At Risk 1 N Leptogium hibernicum Hibernia Jellyskin Lichen \$1 2 May Be At Risk 8 N Leptogium hibernicum Hibernia Jellyskin Lichen \$1 2 May Be At Risk 8 N Leptogium hibernicum Hibernia Jellyskin Lichen \$1 2 May Be At Risk 8 N Fullania selwyniana Selwyn's Scalewort \$1? 2 May Be At Risk 8 N Fullania selwyniana Selwyn's Scalewort \$1? 3 Sensitive </td <td></td> <td></td> <td></td> <td></td> <td></td> <td></td> <td></td> <td>2 May Be At Risk</td> <td></td> <td>95.9 ± 0.0</td> <td>NS</td>								2 May Be At Risk		95.9 ± 0.0	NS
Heterodermia leucometa Elegant Fringe Lichen S1 S Undetermined 1										35.8 ± 0.0	NS
Rock Greenshield Lichen S1 5 Undetermined 1								0 011001011111100		48.5 ± 0.0	NS
N Ephéb hispidula Dryside Rockshag Lichen S1 5 Undetermined 1 Parmotrema perforatum Perforated Ruffle Lichen S1 5 Undetermined 2 N Parmotrema perforatum Perforated Ruffle Lichen S1 2 May Be At Risk 8 N Esptoglum hibernicum Hibernia Jellyskin Lichen S1 2 May Be At Risk 8 N Hypotrachyna horrescens Hairy-spined Shield Lichen S1 2 May Be At Risk 8 N Frullania selwyniana Selwyn's Scalewort S1? 5 Undetermined 8 N Campylostelium saxicola a Moss S1? 5 Undetermined 8 N Campylostelium saxicola a Moss S1? 3 Sensitive 1 N Grimmia anodon Toothless Grimmia Moss S1? 3 Sensitive 1 N Sphagnum cyclophyllum Adnate Hairy-gray Moss S1? 3 Sensitive 2 N Sphagnum molle Blushing Peat Moss S1? 3 Sensitive 2 N Sphagnum molle Blushing Peat Moss S1? 2 May Be At Risk 22 N Parmeliella parvula Poor-man's Shingles Lichen S1? 2 May Be At Risk 22 N Sphagnum molle Blushing Peat Moss S1? 3 Sensitive 2 N Didymodon rigidulus Rigid Screw Moss S1? 3 Sensitive 2 N Sphagnum trinitense a peatmoss S152 3 Sensitive 1 N Didymodon rigidulus Rigid Screw Moss S152 3 Sensitive 1 N Tortula mucronifolia Mucronate Screw Moss S152 3 Sensitive 1 N Full amouronifolia Mucronate Screw Moss S152 3 Sensitive 1 N Replaymum intermedium Forty-five Jellyskin Lichen S152 3 Sensitive 1 N Relational Mucronate Screw Moss S152 3 Sensitive 1 N Relational Mucronate Screw Moss S152 3 Sensitive 1 N Relational Mucronate Screw Moss S152 3 Sensitive 1 N Relational Mucronate Screw Moss S152 3 Sensitive 1 N Relational Mucronate Screw Moss S152 3 Sensitive 1 N Relational Mucronate Screw Moss S152 3 Sensitive 1 N Relational Mucronate Screw Moss S152 3 Sensitive 1 N Relational Mucronate Screw Moss S152 3 Sensitive 1 N Relationary Powdered Moon Lichen S153 5 Undetermined 1 N Peltigera neckeri Black-saddle Pelt Lichen S153 5 Undetermined 1 N Relationary Beard Lichen S153 5 Undetermined 2 N Sterocaulon grande Grand Foam Lichen S153 5 Undetermined 2 N Sterocaulon grande Grand Foam Lichen S153 5 Undetermined 2 N Sterocaulon grande Grand Foam Lichen S153 5 Undetermined 2 N Sterocaulon grande S153								5 Undetermined	•	42.4 ± 1.0	NS
N Parmotrem'a perforatum Perforated Ruffle Lichen S1 5 Undetermined 2 1 N Pseudeverniae consocians Common Antler Lichen S1 2 May Be At Risk 1 1 Leptogium hibernicum Hibernia Jellyskin Lichen S1 2 May Be At Risk 8 N Hypotrachyna horrescens Hairy-spined Shield Lichen S1 2 May Be At Risk 8 N Frullania selwyniana Selwyn's Scalewort S1? 5 Undetermined 8 S1? 5 Undetermined 9 S1 S2 S1									•	46.8 ± 1.0	NS
N Pseudevernia consocians Common Antler Lichen \$1 2 May Be At Risk 1 N Leptogium hibernicum Hibernia Jellyskin Lichen \$1 2 May Be At Risk 8 N Hypotrachyna horrescens Häiry-spined Shield Lichen \$1 2 May Be At Risk 8 N Frullania selwyniana Selwyn's Scalewort \$17 5 Undetermined 8 N Grimmia anodon Toothless Grimmia Moss \$17 3 Sensitive 1 N Grimmia anodon Toothless Grimmia Moss \$17 3 Sensitive 1 N Grimmia anodon Toothless Grimmia Moss \$17 3 Sensitive 1 N Grimmia anodon Adnate Hairy-gray Moss \$17 3 Sensitive 2 N Sphagnum cyclophyllum Adnate Hairy-gray Moss \$17 3 Sensitive 2 N Sphagnum molle Blushing Peat Moss \$17 5 Undetermined 11 N Aulacomium heterostichum Blushing Peat Moss \$182 3 Sensitive 2										65.7 ± 0.0	NS
N Leptogium hibernicum Hibernia Jellyskin Lichen S1 2 May Be At Risk 8 Hypotrachyna horrescens Hairy-spined Shield Lichen S1 2 May Be At Risk 3 N Frullania selwyniana Selwyn'is Scalewort S1 5 Undetermined S1 5										97.4 ± 0.0	NS
N Hypotrachyna horrescens Hairy-spined Shield Lichen S1 2 May Be At Risk 3 N Frullania selwyniana Selwyn's Scalewort S1? 5 Undetermined 8 S1? 5 Undetermined 8 S1? 3 Sensitive 1 N Grimmia anodon Toothless Grimmia Moss S1? 3 Sensitive 2 N Homomallium adnatum Sphagnum cyclophyllum Adnatum										11.7 ± 0.0	NS
N Frullania selwyniana Selwyn's Scalewort S1? 5 Undetermined 8 Campylostelium saxicola a Moss S1? 3 Sensitive 1 S1? 3 Sensitive 1 S1? 3 Sensitive 1 S1? 3 Sensitive 2 S1? 3 Sensitive 3 S1? 3 Sensitive 3 S1? 3 Sensitive 3 S1? 3 Sensitive 4 S1? 3 Sensitive 4 S1? 3 Sensitive 5 S1? 3 Sensitive 5 S1? 3 Sensitive 5 S1? 3 Sensitive 5 S1. 3 Se										15.9 ± 0.0	NS
N Campylostellium saxicola a Moss 51? 3 Sensitive 1 1 N Grimmia anodon Toothless Grimmia Moss 51? 3 Sensitive 2 2 N Friedrick Moss 51? 3 Sensitive 2 2 N Sphagnum cyclophyllum a Moss 51? 5 Undetermined 11 N Sphagnum molle Blushing Peat Moss 51? 5 Undetermined 11 N Sphagnum molle Blushing Peat Moss 51? 5 Undetermined 11 N Aulacomnium heterostichum N Aulacomnium heterostichum N Aulacomnium heterostichum N Didymodon rigidulus Rigid Screw Moss 5152 3 Sensitive 2 N Sphagnum platyphyllum Flat-leaved Peat Moss 5152 3 Sensitive 1 N Sphagnum trinitense a peatmoss 5152 3 Sensitive 1 N Sphagnum trinitense a peatmoss 5152 5 Sensitive 1 N Cyrto-hypnum minutulum 7 Iny Cedar Moss 5152 3 Sensitive 1 N Cyrto-hypnum minutulum 7 Iny Cedar Moss 5152 3 Sensitive 1 N Leptogium intermedium Forty-five Jellyskin Lichen 5152 5 Undetermined 1 N Sticta limbata Powdered Moon Lichen 5153 5 Undetermined 1 N Umbilicaria polyrhiza Ballpoint Rocktripe Lichen 5153 5 Undetermined 1 N Peltigera neckeri Black-saddle Pelt Lichen 5153 5 Undetermined 1 N Peltigera neckeri Black-saddle Pelt Lichen 5153 5 Undetermined 1 N Stereocaulon grande 6 Grand Foam Lichen 5153 5 Undetermined 1 N Stereocaulon grande 6 Grand Foam Lichen 5153 5 Undetermined 1 N Stereocaulon grande 6 Grand Foam Lichen 5153 5 Undetermined 1 N Stereocaulon grande 6 Grand Foam Lichen 5153 5 Undetermined 1 N Stereocaulon grande 6 Grand Foam Lichen 5153 5 Undetermined 1 N Stereocaulon grande 6 Grand Foam Lichen 5153 5 Undetermined 1 N Stereocaulon grande 5 Grand Foam Lichen 5153 5 Undetermined 1 N Stereocaulon grande 5 Grand Foam Lichen 5153 5 Undetermined 1 N Stereocaulon grande 5 Grand Foam Lichen 5153 5 Undetermined 1 N Stereocaulon grande 5 Grand Foam Lichen 5153 5 Undetermined 5 Stereocaulon grande 5 Grand Foam Lichen 5153 5 Undetermined 5 Stereocaulon grande 5 Stereoca										65.1 ± 0.0	NS
NGrimmia anodonToothless Grimmia Moss\$1?3 Sensitive2NHomomallium adnatumAdnate Hairy-gray Moss\$1?3 Sensitive2NSphagnum cyclophylluma Moss\$1?5 Undetermined11NSphagnum molleBlushing Peat Moss\$1?2 May Be At Risk22NParmeliella parvulaPoor-man's Shingles Lichen\$1?2 May Be At Risk22NAulacomnium heterostichumOne-sided Groove Moss\$1523 Sensitive1NDidymodon rigidulusRigid Screw Moss\$1523 Sensitive1NSphagnum platyphyllumFlat-leaved Peat Moss\$1523 Sensitive1NSphagnum trinitensea peatmoss\$1525 Sensitive1NTortula mucronifoliaMucronate Screw Moss\$1523 Sensitive1NCyrto-hypnum minutulumTiny Cedar Moss\$1523 Sensitive1NLeptogium intermediumForty-five Jellyskin Lichen\$1523 Sensitive1NLeptogium intermediumForty-five Jellyskin Lichen\$1525 Undetermined1NMetzgeria crassipilisHairy Veilwort\$1535 Undetermined1NPorella pinnataPinnate Scalewort\$1535 Undetermined1NPorella pinnataPinnate Scalewort\$1535 Undetermined1NPorella pinnataPinnate Scalewort\$1535 Undetermined1N<									-	45.9 ± 1.0	NS NS
N Homomallium adnatum Adnate Hairy-gray Moss Sphagnum cyclophyllum a Moss Sphagnum cyclophyllum a Moss Sphagnum cyclophyllum a Moss Sphagnum molle Blushing Peat Moss S1? 5 Undetermined 11 Sphagnum molle Sphagnum platyphyllum Sphagnum platyphyllum Flat-leaved Peat Moss S152 3 Sensitive 1 N Didymodon rigidulus Rigid Screw Moss S152 152 3 Sensitive 2 N Sphagnum platyphyllum Flat-leaved Peat Moss S152 152 1 Sphagnum platyphyllum Flat-leaved Peat Moss S152 152 1 Sphagnum platyphyllum Flat-leaved Peat Moss S152 152 3 Sensitive 1 N Sphagnum trinitense a peatmoss S152 3 Sensitive 1 N Cyrto-hypnum minutulum Tiny Cedar Moss S152 3 Sensitive 1 N Leptogium intermedium Forty-five Jellyskin Lichen S152 3 Sensitive 1 N Leptogium intermedium Forty-five Jellyskin Lichen S152 5 Undetermined 1 N Sticta limbata Powdered Moon Lichen S152 2 May Be At Risk 2 N Metzgeria crassipilis Hairy Veilwort S153 5 Undetermined 1 N Umbilicaria polyrhiza Ballpoint Rocktripe Lichen S153 5 Undetermined 1 N Peltigera neckeri Black-saddle Pelt Lichen S153 5 Undetermined 1 N Peltigera neckeri Black-saddle Pelt Lichen S153 5 Undetermined 1 N Usnea fragilescens Inflationary Beard Lichen S153 5 Undetermined 2 N Stereocaulon grande Grand Foam Lichen S153 5 Undetermined 1											
N Sphagnum royclophyllum a Moss S1? 5 Undetermined 11 N Sphagnum molle Blushing Peat Moss S1? 2 May Be At Risk 22 N Parmeliella parvula Poor-man's Shingles Lichen S1? 2 May Be At Risk 22 N Aulacomnium heterostichum One-sided Groove Moss S152 3 Sensitive 1 N Didymodon rigidulus Rigid Screw Moss S152 3 Sensitive 2 N Sphagnum platyphyllum Flat-leaved Peat Moss S152 3 Sensitive 2 N Sphagnum trinitense a peatmoss S152 6 N Sphagnum trinitense a peatmoss S152 6 N Cyrto-hypnum minutulum Tiny Cedar Moss S152 3 Sensitive 1 N Cyrto-hypnum minutulum Tiny Cedar Moss S152 3 Sensitive 1 N Leptogium intermedium Forty-five Jellyskin Lichen S152 3 Sensitive 1 N Sticta limbata Powdered Moon Lichen S152 5 Undetermined 1 N Sticta limbata Powdered Moon Lichen S152 2 May Be At Risk 2 N Metzgeria crassipilis Hairy Veilwort S153 5 Undetermined 1 N Portlap pinnata Pinnate Scalewort S153 5 Undetermined 1 N Umbilicaria polyrhiza Ballpoint Rocktripe Lichen S153 5 Undetermined 1 N Peltigera neckeri Black-saddle Pelt Lichen S153 5 Undetermined 1 N Peltigera neckeri Black-saddle Pelt Lichen S153 5 Undetermined 1 N Stereocaulon grande Grand Foam Lichen S153 5 Undetermined 2 N Stereocaulon grande Grand Foam Lichen S153 5 Undetermined 1										69.6 ± 3.0	NS
N Sphagnum molle Blushing Peat Moss S1? 2 May Be At Risk 22 N Aulacomnium heterostichum One-sided Groove Moss S1S2 3 Sensitive 1 N Didymodon rigidulus Rigid Screw Moss S1S2 3 Sensitive 1 N Sphagnum platyphyllum Flat-leaved Peat Moss S1S2 3 Sensitive 2 N Sphagnum trinitense a peatmoss S1S2 3 Sensitive 1 N Cyrto-hypnum minutulum Tiny Cedar Moss S1S2 3 Sensitive 1 N Cyrto-hypnum minutulum Tiny Cedar Moss S1S2 3 Sensitive 1 N Leptogium intermedium Forty-five Jellyskin Lichen S1S2 3 Sensitive 1 N Sticta limbata Powdered Moon Lichen S1S2 5 Undetermined 1 N Metzgeria crassipilis Hairy Veilwort S1S3 5 Undetermined 1 N Porella pinnata Pinnate Scalewort S1S3 5 Undetermined 1 N Umbilicaria polyrhiza Ballpoint Rocktripe Lichen S1S3 5 Undetermined 1 N Peltigera neckeri Black-saddle Pelt Lichen S1S3 5 Undetermined 1 N Usnea fragilescens Inflationary Beard Lichen S1S3 5 Undetermined 2 N Stereocaulon grande Grand Foam Lichen S1S3 5 Undetermined 1										45.3 ± 1.0	NS
N Parmeliella parvula Poor-man's Shingles Lichen S1? 2 May Be At Risk 22 N Aulacomnium heterostichum One-sided Groove Moss S1S2 3 Sensitive 1 Didymodon rigidulus Rigid Screw Moss S1S2 3 Sensitive 1 N Didymodon rigidulus Rigid Screw Moss S1S2 3 Sensitive 2 N Sphagnum platyphyllum Flat-leaved Peat Moss S1S2 5 Sphagnum trinitense a peatmoss S1S2 6 SSphagnum trinitense a peatmoss S1S2 6 SSphagnum trinitense a peatmoss S1S2 3 Sensitive 1 N Cyrto-hypnum minutulum Tiny Cedar Moss S1S2 3 Sensitive 1 N Cyrto-hypnum minutulum Tiny Cedar Moss S1S2 3 Sensitive 1 N Leptogium intermedium Forty-five Jellyskin Lichen S1S2 5 Undetermined 1 N Sticta limbata Powdered Moon Lichen S1S2 2 May Be At Risk 2 Metzgeria crassipilis Hairy Veilwort S1S3 5 Undetermined 1 N Porella pinnata Pinnate Scalewort S1S3 5 Undetermined 1 N Umbilicaria polyrhiza Ballpoint Rocktripe Lichen S1S3 5 Undetermined 1 N Peltigera neckeri Black-saddle Pelt Lichen S1S3 5 Undetermined 1 N Peltigera neckeri Black-saddle Pelt Lichen S1S3 5 Undetermined 1 S1s0 S1s0 S1								5 Undetermined		14.6 ± 1.0	NS
N Aulacomnium heterostichum One-sided Groove Moss S1S2 3 Sensitive 1 N Didymodon rigidulus Rigid Screw Moss S1S2 3 Sensitive 2 N Sphagnum platyphyllum Flat-leaved Peat Moss S1S2 3 Sensitive 2 N Sphagnum trinitense a peatmoss S1S2 6 N Tortula mucronifolia Mucronate Screw Moss S1S2 3 Sensitive 1 N Cyrto-hypnum minutulum Tiny Cedar Moss S1S2 3 Sensitive 1 N Leptogium intermedium Forty-five Jellyskin Lichen S1S2 5 Undetermined 1 N Sticta limbata Powdered Moon Lichen S1S2 5 Undetermined 1 N Metzgeria crassipilis Hairy Veilwort S1S3 5 Undetermined 1 N Porella pinnata Pinnate Scalewort S1S3 5 Undetermined 1 N Umbilicaria polyrhiza Ballpoint Rocktripe Lichen S1S3 5 Undetermined 1 N Peltigera neckeri Black-saddle Pelt Lichen S1S3 5 Undetermined 1 N Usnea fragilescens Inflationary Beard Lichen S1S3 5 Undetermined 2 N Stereocaulon grande Grand Foam Lichen S1S3 5 Undetermined 1								0.14 D 4/ D)		45.8 ± 0.0	NS
N Didymodon rigidulus Rigid Screw Moss S1S2 3 Sensitive 2 N Sphagnum platyphyllum Flat-leaved Peat Moss S1S2 1 N Sphagnum rinitense a peatmoss S1S2 6 N Tortula mucronifolia Mucronate Screw Moss S1S2 3 Sensitive 1 N Cyrto-hypnum minutulum Tiny Cedar Moss S1S2 3 Sensitive 1 N Leptogium intermedium Forty-five Jellyskin Lichen S1S2 5 Undetermined 1 N Sticta limbata Powdered Moon Lichen S1S2 2 May Be At Risk 2 N Metzgeria crassipilis Hairy Veilwort S1S3 5 Undetermined 1 N Porella pinnata Pinnate Scalewort S1S3 5 Undetermined 1 N Umbilicaria polyrhiza Ballpoint Rocktripe Lichen S1S3 5 Undetermined 1 N Peltigera neckeri Black-saddle Pelt Lichen S1S3 5 Undetermined 1 N Usnea fragilescens Inflationary Beard Lichen S1S3 5 Undetermined 1 N Stereocaulon grande Grand Foam Lichen S1S3 5 Undetermined 1										29.0 ± 0.0	NS
N Sphagnum platyphyllum Flat-leaved Peat Moss S1S2 1 N Sphagnum trinitense a peatmoss S1S2 6 N Tortula mucronifolia Mucronate Screw Moss S1S2 3 Sensitive 1 N Cyrto-hypnum minutulum Tiny Cedar Moss S1S2 3 Sensitive 1 N Leptogium intermedium Forty-five Jellyskin Lichen S1S2 5 Undetermined 1 N Sticta limbata Powdered Moon Lichen S1S2 2 May Be At Risk 2 N Metzgeria crassipilis Hairy Veilwort S1S3 2 May Be At Risk 2 N Porella pinnata Pinnate Scalewort S1S3 5 Undetermined 1 N Umbilicaria polyrhiza Ballpoint Rocktripe Lichen S1S3 5 Undetermined 1 N Peltigera neckeri Black-saddle Pelt Lichen S1S3 5 Undetermined 1 N Usnea fragilescens Inflationary Beard Lichen S1S3 5 Undetermined 2 N Stereocaulon grande Grand Foam Lichen S1S3 5 Undetermined 1										94.8 ± 5.0	NS
N Sphagnum trinitense a peatmoss S1S2 6 N Tortula mucronifolia Mucronate Screw Moss S1S2 3 Sensitive 1 N Cyrto-hypnum minutulum Tiny Cedar Moss S1S2 3 Sensitive 1 N Leptogium intermedium Forty-five Jellyskin Lichen S1S2 5 Undetermined 1 N Sticta limbata Powdered Moon Lichen S1S2 2 May Be At Risk 2 N Metzgeria crassipilis Hairy Veilwort S1S3 2 May Be At Risk 2 N Porella pinnata Pinnate Scalewort S1S3 5 Undetermined 1 N Umbilicaria polyrhiza Ballpoint Rocktripe Lichen S1S3 5 Undetermined 1 N Peltigera neckeri Black-saddle Pelt Lichen S1S3 5 Undetermined 1 N Usnea fragilescens Inflationary Beard Lichen S1S3 5 Undetermined 2 N Stereocaulon grande Grand Foam Lichen S1S3 5 Undetermined 1								3 Sensitive		74.3 ± 0.0	NS
N Tortula mucronifolia Mucronate Screw Moss S1S2 3 Sensitive 1 N Cyrto-hypnum minutulum Tiny Cedar Moss S1S2 3 Sensitive 1 N Leptogium intermedium Forty-five Jellyskin Lichen S1S2 5 Undetermined 1 N Sticta limbata Powdered Moon Lichen S1S2 2 May Be At Risk 2 N Metzgeria crassipilis Hairy Veilwort S1S3 2 Undetermined 1 N Porella pinnata Pinnate Scalewort S1S3 5 Undetermined 1 N Umbilicaria polyrhiza Ballpoint Rocktripe Lichen S1S3 5 Undetermined 1 N Peltigera neckeri Black-saddle Pelt Lichen S1S3 5 Undetermined 1 N Usnea fragilescens Inflationary Beard Lichen S1S3 5 Undetermined 2 N Stereocaulon grande Grand Foam Lichen S1S3 5 Undetermined 1									•	45.9 ± 0.0	NS
N Cyrto-hypnum minutulum Tiny Cedar Moss S1S2 3 Sensitive 1 N Leptogium intermedium Forty-five Jellyskin Lichen S1S2 5 Undetermined 1 N Sticta limbata Powdered Moon Lichen S1S2 2 May Be At Risk 2 N Metzgeria crassipilis Hairy Veilwort S1S3 2 N Porella pinnata Pinnata Pinnate Scalewort S1S3 5 Undetermined 1 N Umbilicaria polyrhiza Ballpoint Rocktripe Lichen S1S3 5 Undetermined 1 N Peltigera neckeri Black-saddle Pelt Lichen S1S3 5 Undetermined 1 N Usnea fragilescens Inflationary Beard Lichen S1S3 5 Undetermined 2 N Stereocaulon grande Grand Foam Lichen S1S3 5 Undetermined 1									-	26.2 ± 0.0	NS
N Leptogium intermedium Forty-five Jellyskin Lichen S1S2 5 Undetermined 1 N Sticta limbata Powdered Moon Lichen S1S2 2 May Be At Risk 2 N Metzgeria crassipilis Hairy Veilwort S1S3 2 N Porella pinnata Pinnate Scalewort S1S3 5 Undetermined 1 N Umbilicaria polyrhiza Ballpoint Rocktripe Lichen S1S3 5 Undetermined 1 N Peltigera neckeri Black-saddle Pelt Lichen S1S3 5 Undetermined 1 N Usnea fragilescens Inflationary Beard Lichen S1S3 5 Undetermined 2 N Stereocaulon grande Grand Foam Lichen S1S3 5 Undetermined 2									•	69.6 ± 3.0	NS
N Sticta limbata Powdered Moon Lichen S1S2 2 May Be At Risk 2 N Metzgeria crassipilis Hairy Veilwort S1S3 2 N Porella pinnata Pinnate Scalewort S1S3 5 Undetermined 1 N Umbilicaria polyrhiza Ballpoint Rocktripe Lichen S1S3 5 Undetermined 1 N Peltigera neckeri Black-saddle Pelt Lichen S1S3 5 Undetermined 1 N Usnea fragilescens Inflationary Beard Lichen S1S3 5 Undetermined 1 N Stereocaulon grande Grand Foam Lichen S1S3 5 Undetermined 1 S1S3 5 Undetermined 1 S1S3 5 Undetermined 2 N Stereocaulon grande Grand Foam Lichen S1S3 5 Undetermined 1			,							69.3 ± 0.0	NS
N Metzgeria crassipilis Hairy Veilwort S1S3 2 N Porella pinnata Pinnate Scalewort S1S3 5 Undetermined 1 N Umbilicaria polyrhiza Ballpoint Rocktripe Lichen S1S3 5 Undetermined 1 N Peltigera neckeri Black-saddle Pelt Lichen S1S3 5 Undetermined 1 N Usnea fragilescens Inflationary Beard Lichen S1S3 5 Undetermined 2 N Stereocaulon grande Grand Foam Lichen S1S3 5 Undetermined 1	1	Leptogium intermedium	Forty-five Jellyskin Lichen					5 Undetermined		45.2 ± 1.0	NS
NMetzgeria crassipilis NHairy VeilwortS1S32NPorella pinnataPinnate ScalewortS1S35 Undetermined1NUmbilicaria polyrhizaBallpoint Rocktripe LichenS1S35 Undetermined1NPeltigera neckeriBlack-saddle Pelt LichenS1S35 Undetermined1NUsnea fragilescensInflationary Beard LichenS1S35 Undetermined2NStereocaulon grandeGrand Foam LichenS1S35 Undetermined1		Sticta limbata	Powdered Moon Lichen				S1S2	2 May Be At Risk	2	16.8 ± 0.0	NS
NPorella pinnataPinnate ScalewortS1S35 Undetermined1NUmbilicaria polyrhizaBallpoint Rocktripe LichenS1S35 Undetermined1NPeltigera neckeriBlack-saddle Pelt LichenS1S35 Undetermined1NUsnea fragilescensInflationary Beard LichenS1S35 Undetermined2NStereocaulon grandeGrand Foam LichenS1S35 Undetermined1	1	Metzgeria crassipilis	Hairy Veilwort				S1S3	-	2	21.8 ± 0.0	NS
NUmbilicaria polyrhizaBallpoint Rocktripe LichenS1S35 Undetermined1NPeltigera neckeriBlack-saddle Pelt LichenS1S35 Undetermined1NUsnea fragilescensInflationary Beard LichenS1S35 Undetermined2NStereocaulon grandeGrand Foam LichenS1S35 Undetermined1							S1S3	5 Undetermined	1	71.5 ± 0.0	NS
NPeltigera neckeriBlack-saddle Pelt LichenS1S35 Undetermined1NUsnea fragilescensInflationary Beard LichenS1S35 Undetermined2NStereocaulon grandeGrand Foam LichenS1S35 Undetermined1										42.3 ± 1.0	NS
NUsnea fragilescensInflationary Beard LichenS1S35 Undetermined2NStereocaulon grandeGrand Foam LichenS1S35 Undetermined1										65.6 ± 0.0	NS
N Stereocaulon grande Grand Foam Lichen S1S3 5 Undetermined 1										38.2 ± 40.0	NS
										20.2 ± 0.0	NS
N Otoroodation intermediant i adiil Diani Dani Dani Dani Collici Signi S								o ondetermined		79.8 ± 0.0	NS
N Cladonia subtenuis Dixie Reindeer Lichen S1S3 6 Not Assessed 1								6 Not Assessed		14.6 ± 0.0	NS NS
										14.6 ± 0.0 21.6 ± 0.0	NS NS
N Nephroma resupinatum a lichen S2 2 May Be At Risk 2	,	пертона гезирнацин	a IICHEH				SZ	2 IVIAY DE AL RISK	2	21.0 I U.U	INO

Group	Scientific Name	Common Name	COSEWIC	SARA	Prov Legal Prot	Prov Rarity Rank	Prov GS Rank	# recs	Distance (km)	Prov
N	Parmotrema reticulatum	Netted Ruffle Lichen				S2	3 Sensitive	5	45.3 ± 1.0	NS
N	Anacamptodon splachnoides	a Moss				S2?	3 Sensitive	1	67.7 ± 0.0	NS
N	Atrichum angustatum	Lesser Smoothcap Moss				S2?	3 Sensitive	7	66.9 ± 0.0	NS
N	Bryum algovicum	a Moss				S2?	3 Sensitive	3	12.4 ± 1.0	NS
N	Campylium polygamum	a Moss				S2?	5 Undetermined	1	69.5 ± 0.0	NS
N	Campylium radicale	Long-stalked Fine Wet Moss				S2?	5 Undetermined	2	68.2 ± 0.0	NS
N	Climacium americanum	American Tree Moss				S2?	3 Sensitive	9	67.1 ± 0.0	NS
N	Dicranum condensatum	Condensed Broom Moss				S2?	5 Undetermined	3	16.4 ± 0.0	NS
N	Ditrichum rhynchostegium	a Moss				S2?	3 Sensitive	5	67.4 ± 5.0	NS
N	Fissidens bushii	Bush's Pocket Moss				S2?	3 Sensitive	2	69.3 ± 0.0	NS
N	Fontinalis hypnoides	a moss				S2?	5 Undetermined	1	69.1 ± 0.0	NS
N	Fontinalis sullivantii	a Moss				S2?	3 Sensitive	4	27.8 ± 4.0	NS
N	Grimmia olneyi	a Moss				S2?	3 Sensitive	10	64.9 ± 15.0	NS
N	Orthotrichum anomalum	Anomalous Bristle Moss				S2?	3 Sensitive	1	68.3 ± 0.0	NS
N	Philonotis marchica	a Moss				S2?	5 Undetermined	1	74.3 ± 0.0	NS
N	Physcomitrium collenchymatum	a Moss				S2?	3 Sensitive	6	95.0 ± 2.0	NS
N	Racomitrium affine	a Moss				S2?	5 Undetermined	1	79.5 ± 0.0	NS
N	Sematophyllum marylandicum	a Moss				S2?	3 Sensitive	1	74.1 ± 0.0	NS
N	Sphagnum subnitens	Lustrous Peat Moss				S2?	3 Sensitive	4	62.0 ± 0.0	NS
N	Tetraplodon angustatus	Toothed-leaved Nitrogen Moss				S2?	3 Sensitive	3	68.6 ± 0.0	NS
N	Plagiomnium rostratum	Long-beaked Leafy Moss				S2?	5 Undetermined	3	67.1 ± 0.0	NS
N	Pseudotaxiphyllum distichaceum	a Moss				S2?	3 Sensitive	4	43.7 ± 0.0	NS
N	Rauiella scita	Smaller Fern Moss				S2?	3 Sensitive	16	62.9 ± 0.0	NS
N	Platylomella lescurii	a Moss				S2?	3 Sensitive	4	68.2 ± 0.0	NS
N	Phylliscum demangeonii	Black Rock-wafer Lichen				S2?	5 Undetermined	2	95.3 ± 0.0	NS
N	Usnea flavocardia	Blood-splattered Beard				S2?	3 Sensitive	1	37.5 ± 1.0	NS
N	Leptogium teretiusculum	Lichen Beaded Jellyskin Lichen				S2?	3 Sensitive	1	42.0 ± 0.0	NS
N	Collema occultatum	Crusted Tarpaper Lichen				S2?	5 Undetermined	1	75.3 ± 2.0	NS
		Powdered Rock-shield								NS
N	Xanthoparmelia mougeotii	Lichen				S2?	2 May Be At Risk	4	20.2 ± 0.0	
N	Peltigera collina	Tree Pelt Lichen				S2?	3 Sensitive	3	42.0 ± 0.0	NS
N	Eurhynchium hians	Light Beaked Moss				S2S3	3 Sensitive	1	67.4 ± 5.0	NS
N	Platydictya subtilis	Bark Willow Moss				S2S3	3 Sensitive	1	74.5 ± 0.0	NS
N	Collema leptaleum	Crumpled Bat's Wing Lichen				S2S3	3 Sensitive	6	26.4 ± 4.0	NS
N	Ahtiana aurescens	Eastern Candlewax Lichen				S2S3	5 Undetermined	3	92.7 ± 0.0	NS
N	Cladonia incrassata	Powder-foot British Soldiers Lichen				S2S3	5 Undetermined	3	42.2 ± 2.0	NS
N	Cladonia mateocyatha	Mixed-up Pixie-cup				S2S3		1	17.6 ± 0.0	NS
N	Cladonia parasitica	Fence-rail Lichen				S2S3	5 Undetermined	1	36.4 ± 1.0	NS
N	Hypotrachyna catawbiensis	Powder-tipped Antler Lichen				S2S3	2 May Be At Risk	1	78.6 ± 0.0	NS
N	Leptogium milligranum	Stretched Jellyskin Lichen				S2S3	3 Sensitive	22	20.4 ± 0.0	NS
N	Leptogium tenuissimum	Birdnest Jellyskin Lichen				S2S3	6 Not Assessed	3	29.2 ± 0.0	NS
N	Hypotrachyna minarum	Hairless-spined Shield				S2S3	3 Sensitive	3	45.2 ± 1.0	NS
	• • •	Lichen						-		
N	Usnea cavernosa	Pitted Beard Lichen				S2S3	3 Sensitive	1	40.7 ± 0.0	NS
N	Usnea ceratina	Warty Beard Lichen				S2S3	3 Sensitive	3	18.7 ± 3.0	NS
N	Usnea rubicunda	Red Beard Lichen				S2S3	3 Sensitive	4	20.2 ± 0.0	NS
N	Physcia tenella var. tenella	Fringed Rosette Lichen				S2S3		1	42.3 ± 0.0	NS
N	Hypotrachyna revoluta	Granulating Loop Lichen				S2S3	5 Undetermined	2	96.2 ± 0.0	NS
N	Cetraria arenaria	Sand-loving Icelandmoss Lichen				S2S3	5 Undetermined	1	31.5 ± 1.0	NS
N	Cladonia coccifera	Eastern Boreal Pixie-cup				S2S3	3 Sensitive	1	93.8 ± 0.0	NS

Taxonomic Group	Scientific Name	Common Name	COSEWIC	SARA	Prov Legal Prot	Prov Rarity Rank	Prov GS Rank	# recs	Distance (km)	Prov
N	Usnea flammea	Coastal Bushy Beard Lichen				S2S3	3 Sensitive	1	41.7 ± 0.0	NS
N	Ramalina thrausta	Angelhair Ramalina Lichen				S3	3 Sensitive	1	42.2 ± 2.0	NS
N	Collema nigrescens	Blistered Tarpaper Lichen				S3	3 Sensitive	37	13.1 ± 0.0	NS
N	Sticta fuliginosa	Peppered Moon Lichen				S3	3 Sensitive	153	2.5 ± 0.0	NS
N	Leptogium subtile	Appressed Jellyskin Lichen				S3	3 Sensitive	13	12.5 ± 0.0	NS
N	Fuscopannaria ahlneri	Corrugated Shingles Lichen				S3	4 Secure	57	8.0 ± 0.0	NS
N	Heterodermia speciosa	Powdered Fringe Lichen				S3	4 Secure	15	8.4 ± 0.0	NS
N	Heterodermia squamulosa	Scaly Fringe Lichen				S3	3 Sensitive	5	42.2 ± 2.0	NS
N	Leptogium corticola	Blistered Jellyskin Lichen				S3	3 Sensitive	179	6.2 ± 0.0	NS
N	Nephroma bellum	Naked Kidney Lichen				S3	3 Sensitive	10	2.6 ± 0.0	NS
N	Placynthium nigrum	Common Ink Lichen				S3	5 Undetermined	1	59.5 ± 3.0	NS
N	Punctelia appalachensis	Appalachian Speckleback Lichen				S3	3 Sensitive	4	45.3 ± 1.0	NS
N	Moelleropsis nebulosa ssp. frullaniae	Blue-gray Moss Shingle Lichen				S3	4 Secure	5	20.8 ± 0.0	NS
N	Moelleropsis nebulosa	Blue-gray Moss Shingle Lichen				S3	4 Secure	118	2.5 ± 0.0	NS
N	Fuscopannaria sorediata	a Lichen				S3		2	20.2 ± 0.0	NS
N	Ephebe lanata	Waterside Rockshag Lichen				S3	3 Sensitive	1	79.4 ± 0.0	NS
N	Drummondia prorepens	a Moss				S3?	3 Sensitive	4	58.2 ± 5.0	NS
N	Anomodon tristis	a Moss				S3?	3 Sensitive	6	24.6 ± 3.0	NS
N	Cladina stygia	Black-footed Reindeer Lichen				S3?	3 Sensitive	2	20.2 ± 0.0	NS
N	Anomodon rugelii	Rugel's Anomodon Moss				S3S4	3 Sensitive	6	45.2 ± 1.0	NS
N		Hairlike Dichelyma Moss				S3S4 S3S4	4 Secure	6	45.2 ± 1.0 67.0 ± 0.0	NS NS
N N	Dichelyma capillaceum Dicranum leioneuron	a Dicranum Moss				S3S4 S3S4	4 Secure 4 Secure	2	41.7 ± 0.0	NS NS
N N						S3S4 S3S4		1		NS NS
N	Splachnum ampullaceum	Cruet Dung Moss				S3S4 S3S4	4 Secure	1	99.1 ± 0.0	NS NS
	Thamnobryum alleghaniense	a Moss					3 Sensitive	1	94.4 ± 1.0	
N	Hylocomiastrum pyrenaicum	a Feather Moss				S3S4	3 Sensitive		67.7 ± 0.0	NS
N	Arctoparmelia incurva	Finger Ring Lichen				S3S4	4 Secure	2	20.2 ± 0.0	NS
N	Hypogymnia vittata	Slender Monk's Hood Lichen				S3S4	4 Secure	8	21.3 ± 0.0	NS
N	Leptogium acadiense	Acadian Jellyskin Lichen				S3S4		19	10.8 ± 0.0	NS
N	Melanohalea olivacea	Spotted Camouflage Lichen				S3S4	5 Undetermined	1	44.1 ± 7.0	NS
N	Parmotrema chinense	Powdered Ruffle Lichen				S3S4	4 Secure	15	15.9 ± 0.0	NS
N	Peltigera hymenina	Cloudy Pelt Lichen				S3S4	4 Secure	1	66.9 ± 2.0	NS
N	Physconia detersa	Bottlebrush Frost Lichen				S3S4	3 Sensitive	3	30.4 ± 0.0	NS
N	Coccocarpia palmicola	Salted Shell Lichen				S3S4	4 Secure	636	2.5 ± 0.0	NS
N	Physcia caesia	Blue-gray Rosette Lichen				S3S4	5 Undetermined	1	58.5 ± 20.0	NS
N	Physcia tenella	Fringed Rosette Lichen				S3S4	6 Not Assessed	1	42.4 ± 1.0	NS
N	Anaptychia palmulata	Shaggy Fringed Lichen				S3S4	4 Secure	25	30.4 ± 0.0	NS
N N	Bryoria pikei	Pike's Horsehair Lichen Brookside Stippleback				S3S4 S3S4	5 Undetermined 4 Secure	3 3	36.4 ± 1.0 45.3 ± 1.0	NS NS
N	Dermatocarpon luridum Heterodermia neglecta	Lichen Fringe Lichen				S3S4 S3S4	4 Secure 4 Secure	ა 125	45.5 ± 1.0 2.6 ± 0.0	NS
P	Coreopsis rosea	Pink Coreopsis	Endangered	Endangered	Endangered	S1	1 At Risk	465	39.6 ± 0.0	NS
Р	Drosera filiformis	Thread-leaved Sundew	Endangered	Endangered	Endangered	S1	1 At Risk	911	14.7 ± 0.0	NS
Р	Sabatia kennedyana	Plymouth Gentian	Endangered	Endangered	Endangered	S1	1 At Risk	1211	37.7 ± 1.0	NS
P	Geum peckii	Eastern Mountain Avens	Endangered	Endangered	Endangered	S1	1 At Risk	3193	95.1 ± 0.0	NS NS
P _	Rhynchospora macrostachya	Tall Beakrush	Endangered	Endangered	Endangered	S1	2 May Be At Risk	57	60.1 ± 0.0	
P	Clethra alnifolia	Coast Pepper-Bush	Endangered	Threatened	Vulnerable	S1	1 At Risk	293	35.5 ± 0.0	NS
P	Baccharis halimifolia	Eastern Baccharis	Threatened	Threatened	Threatened	S1	1 At Risk	169	37.1 ± 0.0	NS
P	Fraxinus nigra	Black Ash	Threatened		Threatened	S1S2	1 At Risk	61	56.8 ± 0.0	NS
P	Hydrocotyle umbellata	Water Pennywort	Special Concern	Special Concern	Endangered	S1	1 At Risk	195	43.9 ± 0.0	NS
P	Lilaeopsis chinensis	Eastern Lilaeopsis	Special Concern	Special Concern	Vulnerable	S2	3 Sensitive	182	1.9 ± 1.0	NS
P	Eleocharis tuberculosa	Tubercled Spike-rush	Special Concern	Special Concern	Vulnerable	S2	1 At Risk	517	7.8 ± 0.0	NS
Р	Lachnanthes caroliniana	Redroot	Special Concern	Special Concern	Vulnerable	S2	1 At Risk	1460	67.7 ± 0.0	NS
P	Lophiola aurea	Goldencrest	Special Concern	Special Concern	Vulnerable	S2	1 At Risk	832	37.3 ± 3.0	NS

			m	

Group	Scientific Name	Common Name	COSEWIC	SARA	Prov Legal Prot	Prov Rarity Rank	Prov GS Rank	# recs	Distance (km)	Prov
P	Isoetes prototypus	Prototype Quillwort	Special Concern	Special Concern	Vulnerable	S2	3 Sensitive	2	85.5 ± 0.0	NS
P	Scirpus Iongii	Long's Bulrush	Special Concern	opecial Concern	Vulnerable	S3	3 Sensitive	726	14.2 ± 1.0	NS
P	Smilax rotundifolia	•	Not At Risk		vuirierable	S3	4 Secure	991	3.1 ± 0.0	NS
P	Crocanthemum canadense	Round-leaved Greenbrier Long-branched Frostweed	NOT ALKISK		Endangered	S1	1 At Risk	17	66.7 ± 0.0	NS NS
P		•				S1				
	Thuja occidentalis	Eastern White Cedar			Vulnerable		1 At Risk	112	44.9 ± 0.0	NS
P	Toxicodendron vernix	Poison Sumac				S1	2 May Be At Risk	40	61.9 ± 0.0	NS
Р	Antennaria parlinii	a Pussytoes				S1	2 May Be At Risk	6	71.4 ± 0.0	NS
P	Nabalus racemosus	Glaucous Rattlesnakeroot				S1	2 May Be At Risk	9	97.5 ± 0.0	NS
P	Lobelia spicata	Pale-Spiked Lobelia				S1	2 May Be At Risk	1	45.7 ± 50.0	NS
P	Stellaria crassifolia	Fleshy Stitchwort				S1	2 May Be At Risk	1	58.6 ± 2.0	NS
P	Lyonia ligustrina	Maleberry				S1	2 May Be At Risk	10	44.6 ± 0.0	NS
Р	Desmodium canadense	Canada Tick-trefoil				S1	2 May Be At Risk	7	45.4 ± 7.0	NS
Р	Hylodesmum glutinosum	Large Tick-trefoil				S1	2 May Be At Risk	4	68.4 ± 0.0	NS
Р	Trichostema dichotomum	Forked Bluecurls				S1	2 May Be At Risk	5	83.8 ± 0.0	NS
Р	Polygala polygama	Racemed Milkwort				S1	5 Undetermined	10	69.7 ± 0.0	NS
Р	Podostemum ceratophyllum	Horn-leaved Riverweed				S1	2 May Be At Risk	1	98.3 ± 0.0	NS
Р	Montia fontana	Water Blinks				S1	2 May Be At Risk	3	97.1 ± 0.0	NS
Р	Lysimachia minima	Chaffweed				S1	2 May Be At Risk	1	70.9 ± 0.0	NS
Р	Amelanchier nantucketensis	Nantucket Serviceberry				S1	2 May Be At Risk	1	13.4 ± 0.0	NS
Р	Veronica catenata	Pink Water-Speedwell				S1		1	97.4 ± 0.0	NS
Р	Boehmeria cylindrica	Small-spike False-nettle				S1	2 May Be At Risk	45	95.0 ± 0.0	NS
Р	Carex digitalis	Slender Wood Sedge				S1	2 May Be At Risk	4	69.9 ± 0.0	NS
Р	Carex haydenii	Hayden's Sedge				S1	2 May Be At Risk	2	86.3 ± 0.0	NS
P	Carex laxiflora	Loose-Flowered Sedge				S1	2 May Be At Risk	2	66.2 ± 10.0	NS
P	Carex ormostachya	Necklace Spike Sedge				S1	2 May Be At Risk	1	91.6 ± 0.0	NS
	Carex viridula var.	. •					•			NS
Р	saxilittoralis	Greenish Sedge				S1	2 May Be At Risk	2	93.3 ± 5.0	
Р	Cyperus diandrus	Low Flatsedge				S1	2 May Be At Risk	7	44.0 ± 0.0	NS
P	Fimbristylis autumnalis	Slender Fimbry				S1	2 May Be At Risk	3	61.8 ± 0.0	NS
P	Blysmopsis rufa	Red Bulrush				S1	2 May Be At Risk	1	62.4 ± 1.0	NS
Р	Schoenoplectus torreyi	Torrey's Bulrush				S1	2 May Be At Risk	8	67.5 ± 0.0	NS
	ochoenopiecius torreyr	Coastal Plain Blue-eyed-					2 May De At Nisk			NS
Р	Sisyrinchium fuscatum	grass				S1	2 May Be At Risk	7	55.8 ± 0.0	140
Р	Juncus brachycephalus	Small-Head Rush				S1	2 May Be At Risk	2	66.8 ± 2.0	NS
P		Secund Rush				S1	•	2	72.5 ± 1.0	NS NS
P	Juncus secundus						2 May Be At Risk			
P	Allium tricoccum	Wild Leek				S1	2 May Be At Risk	1	98.4 ± 7.0	NS
Р	Spiranthes casei var. casei	Case's Ladies'-Tresses				S1	2 May Be At Risk	2	67.1 ± 0.0	NS
Р	Dichanthelium	Slender Panic Grass				S1	2 May Be At Risk	9	95.1 ± 1.0	NS
_	xanthophysum					0.4		_		
Р	Adiantum pedatum	Northern Maidenhair Fern				S1	2 May Be At Risk	2	53.2 ± 0.0	NS
P	Selaginella rupestris	Rock Spikemoss				S1	2 May Be At Risk	5	98.7 ± 0.0	NS
P	Solidago hispida	Hairy Goldenrod				S1?	2 May Be At Risk	3	55.4 ± 7.0	NS
P	Carex pensylvanica	Pennsylvania Sedge				S1?	2 May Be At Risk	1	94.1 ± 10.0	NS
Р	Bolboschoenus robustus	Sturdy Bulrush				S1?	5 Undetermined	1	57.3 ± 7.0	NS
Р	Dichanthelium lindheimeri	Lindheimer's Panicgrass				S1?	5 Undetermined	4	57.1 ± 1.0	NS
Р	Panicum dichotomiflorum	Spreading Panicgrass				S1?	2 May Be At Risk	17	7.6 ± 0.0	NS
	ssp. puritanorum	Opicading Familicgrass					2 May De At Nisk		7.0 ± 0.0	
Р	Huperzia selago	Northern Firmoss				S1?	2 May Be At Risk	3	93.3 ± 5.0	NS
Р	Cornus suecica	Swedish Bunchberry				S1S2	3 Sensitive	2	43.8 ± 0.0	NS
Р	Proserpinaca intermedia	Intermediate Mermaidweed				S1S2	2 May Be At Risk	5	48.4 ± 1.0	NS
Р	Conopholis americana	American Cancer-root				S1S2	2 May Be At Risk	39	62.6 ± 0.0	NS
Р	Hepatica americana	Round-lobed Hepatica				S1S2	2 May Be At Risk	2	95.2 ± 1.0	NS
P	Ranunculus sceleratus	Cursed Buttercup				S1S2	2 May Be At Risk	3	27.9 ± 0.0	NS
P	Juncus greenei	Greene's Rush				S1S2	2 May Be At Risk	6	31.8 ± 0.0	NS
	Calamagrostis stricta ssp.						· ·			NS
Р	stricta	Slim-stemmed Reed Grass				S1S2	3 Sensitive	1	67.7 ± 0.0	
Р	Cinna arundinacea	Sweet Wood Reed Grass				S1S2	2 May Be At Risk	34	95.0 ± 0.0	NS
P	Selaginella selaginoides	Low Spikemoss				S1S2	2 May Be At Risk	2	96.8 ± 1.0	NS
•	colagiliona colagiliolaco	Low Opinomodo				3.02	= 1110, Do / (1110)	_	JU.U = 1.U	

ax		

Taxonomic										_
Group	Scientific Name	Common Name	COSEWIC	SARA	Prov Legal Prot	Prov Rarity Rank	Prov GS Rank	# recs	Distance (km)	Prov
Р	Conioselinum chinense	Chinese Hemlock-parsley				S2	3 Sensitive	9	47.0 ± 0.0	NS
P	Erigeron philadelphicus	Philadelphia Fleabane				S2	3 Sensitive	1	64.2 ± 1.0	NS
P	Eutrochium dubium	Coastal Plain Joe Pye Weed				S2	2 May Be At Risk	184	15.8 ± 7.0	NS
Р	Lactuca hirsuta	Hairy Lettuce				S2	3 Sensitive	6	16.1 ± 7.0	NS
Р	Symphyotrichum undulatum	Wavy-leaved Aster				S2	3 Sensitive	122	35.5 ± 7.0	NS
Р	Cardamine parviflora	Small-flowered Bittercress				S2	3 Sensitive	1	96.7 ± 5.0	NS
Р	Stellaria longifolia	Long-leaved Starwort				S2	3 Sensitive	1	3.3 ± 5.0	NS
P	Oxybasis rubra	Red Goosefoot				S2	2 May Be At Risk	3	27.9 ± 0.0	NS
P	Hudsonia ericoides	Pinebarren Golden Heather				S2	3 Sensitive	17	6.8 ± 7.0	NS
Р	Hypericum majus	Large St John's-wort				S2	3 Sensitive	2	51.2 ± 1.0	NS
D	Crassula aquatica	Water Pygmyweed				S2	3 Sensitive	2	22.6 ± 0.0	NS
ı D	Myriophyllum farwellii	Farwell's Water Milfoil				S2	3 Sensitive	9	25.6 ± 7.0	NS
ı D	Utricularia resupinata	Inverted Bladderwort				S2	3 Sensitive	41	20.6 ± 0.0	NS
Г	Oenothera fruticosa ssp.	Narrow-leaved Evening					3 Selisitive	41	20.0 ± 0.0	NS
Р		Primrose				S2	5 Undetermined	11	43.7 ± 1.0	NO
D	tetragona					00	0.0	7	540.00	NO
P	Persicaria arifolia	Halberd-leaved Tearthumb				S2	3 Sensitive	7	54.2 ± 0.0	NS
	Rumex triangulivalvis	Triangular-valve Dock				S2	3 Sensitive	1	94.6 ± 1.0	NS
P	Anemonastrum canadense	Canada Anemone				S2	2 May Be At Risk	4	70.5 ± 1.0	NS
	Galium boreale	Northern Bedstraw				S2	2 May Be At Risk	3	89.4 ± 0.0	NS
P	Salix pedicellaris	Bog Willow				S2	3 Sensitive	91	61.2 ± 1.0	NS
Р	Salix sericea	Silky Willow				S2	2 May Be At Risk	168	50.6 ± 0.0	NS
Р	Agalinis maritima	Saltmarsh Agalinis				S2	3 Sensitive	48	40.0 ± 0.0	NS
Р	Viola nephrophylla	Northern Bog Violet				S2	3 Sensitive	1	20.2 ± 1.0	NS
Р	Carex hystericina	Porcupine Sedge				S2	2 May Be At Risk	1	53.9 ± 1.0	NS
Р	Carex longii	Long's Sedge				S2	3 Sensitive	16	6.8 ± 7.0	NS
Р	Carex tenera	Tender Sedge				S2	3 Sensitive	3	8.5 ± 0.0	NS
Р	Eleocharis quinqueflora	Few-flowered Spikerush				S2	3 Sensitive	2	97.0 ± 3.0	NS
Р	Vallisneria americana	Wild Celery				S2	2 May Be At Risk	10	60.2 ± 0.0	NS
P	Allium schoenoprasum	Wild Chives				S2	2 May Be At Risk	1	97.1 ± 1.0	NS
	Allium schoenoprasum var.						•			NS
Р	sibiricum	Wild Chives				S2	2 May Be At Risk	2	96.7 ± 0.0	
P	Najas gracillima	Thread-Like Naiad				S2	3 Sensitive	20	56.9 ± 7.0	NS
D	Goodyera pubescens	Downy Rattlesnake-Plantain				S2	3 Sensitive	62	40.7 ± 0.0	NS
D D	Platanthera flava	Southern Rein-Orchid				S2	3 Sensitive	41	24.6 ± 5.0	NS
P	Platanthera flava var. flava	Southern Rein Orchid				S2	3 Sensitive	416	27.6 ± 0.0	NS
Г		Southern Rein Ordina					3 Sensitive	410	27.0 ± 0.0	
Р	Platanthera flava var. herbiola	Pale Green Orchid				S2	5 Undetermined	7	46.6 ± 0.0	NS
Р	Platanthera macrophylla	Large Round-Leaved Orchid				S2	3 Sensitive	3	65.1 ± 1.0	NS
Р	Spiranthes casei	Case's Ladies'-Tresses				S2	3 Sensitive	4	18.7 ± 0.0	NS
Р	Spiranthes casei var.	Case's Ladies'-Tresses				S2	3 Sensitive	19	8.5 ± 1.0	NS
P	novaescotiae	Olivira I a Parl Tarana				00	0.M. D. M.D. I		000.70	NO
	Spiranthes lucida	Shining Ladies'-Tresses				S2	2 May Be At Risk	4	29.2 ± 7.0	NS
P	Dichanthelium linearifolium	Narrow-leaved Panic Grass				S2	3 Sensitive	3	31.8 ± 0.0	NS
P	Piptatheropsis canadensis	Canada Ricegrass				S2	3 Sensitive	24	9.8 ± 0.0	NS
P	Piptatheropsis pungens	Slender Ricegrass				S2	3 Sensitive	9	2.3 ± 10.0	NS
Р	Symphyotrichum boreale	Boreal Aster				S2?	3 Sensitive	15	48.4 ± 1.0	NS
Р	Cuscuta cephalanthi	Buttonbush Dodder				S2?	5 Undetermined	5	27.9 ± 0.0	NS
P	Epilobium coloratum	Purple-veined Willowherb				S2?	3 Sensitive	4	71.2 ± 100.0	NS
Р	Rumex persicarioides	Peach-leaved Dock				S2?	2 May Be At Risk	5	27.9 ± 0.0	NS
Р	Eleocharis ovata	Ovate Spikerush				S2?	3 Sensitive	5	40.5 ± 0.0	NS
P	Scirpus pedicellatus	Stalked Bulrush				S2?	3 Sensitive	1	84.9 ± 5.0	NS
Р	Potamogeton pulcher	Spotted Pondweed			Vulnerable	S2S3	3 Sensitive	49	44.4 ± 0.0	NS
P	Hieracium robinsonii	Robinson's Hawkweed				S2S3	3 Sensitive	4	54.6 ± 1.0	NS
Р	Iva frutescens	Big-leaved Marsh-elder				S2S3	3 Sensitive	- 59	36.5 ± 0.0	NS
Р	Senecio pseudoarnica	Seabeach Ragwort				S2S3	3 Sensitive	4	61.5 ± 1.0	NS
Р	Betula michauxii	Michaux's Dwarf Birch				S2S3	3 Sensitive	52	49.4 ± 0.0	NS
ı D	Sagina nodosa	Knotted Pearlwort				S2S3	4 Secure	31	49.4 ± 0.0 3.3 ± 5.0	NS NS
P		Knotted Pearlwort				S2S3	4 Secure 4 Secure	2	32.2 ± 1.0	NS NS
Г	Sagina nodosa ssp. borealis	Middled Fedilwort				3233	4 Secure	2	J2.Z I 1.U	NO

- 1	αх	UI.	١or	ш	

Group	Scientific Name	Common Name	COSEWIC	SARA	Prov Legal Prot	Prov Rarity Rank	Prov GS Rank	# recs	Distance (km)	Prov
P	Ceratophyllum echinatum	Prickly Hornwort	COSEVVIC	SARA	FIOV Legal FIOL	S2S3	3 Sensitive	4	64.4 ± 0.0	NS
P	Hypericum x dissimulatum	Disguised St. John's-wort				S2S3	3 Sensitive	10	15.7 ± 0.0	NS
P	Shepherdia canadensis	Soapberry				S2S3	3 Sensitive	10	21.4 ± 0.0	NS
P		Seaside Spurge				S2S3	3 Sensitive	11	31.6 ± 0.0	NS NS
P	Euphorbia polygonifolia									
Р	Hedeoma pulegioides	American False Pennyroyal				S2S3	3 Sensitive	6	57.1 ± 5.0	NS
Р	Polygonum aviculare ssp. buxiforme	Box Knotweed				S2S3	5 Undetermined	1	93.3 ± 7.0	NS
Р	Polygonum oxyspermum ssp. raii	Ray's Knotweed				S2S3	5 Undetermined	16	16.4 ± 5.0	NS
Р	Amelanchier fernaldii	Fernald's Serviceberry				S2S3	5 Undetermined	2	11.1 ± 1.0	NS
Р	Potentilla canadensis	Canada Cinquefoil				S2S3	3 Sensitive	11	3.3 ± 5.0	NS
Р	Galium aparine	Common Bedstraw				S2S3	3 Sensitive	3	15.2 ± 0.0	NS
Р	Galium obtusum	Blunt-leaved Bedstraw				S2S3	3 Sensitive	21	44.5 ± 0.0	NS
Р	Carex adusta	Lesser Brown Sedge				S2S3	3 Sensitive	1	55.3 ± 7.0	NS
P	Carex houghtoniana	Houghton's Sedge				S2S3	3 Sensitive	7	30.6 ± 0.0	NS
-	Eleocharis flavescens var.	•								NS
P	olivacea	Bright-green Spikerush				S2S3	3 Sensitive	20	40.6 ± 0.0	
Р	Stuckenia filiformis	Thread-leaved Pondweed				S2S3	3 Sensitive	1	95.2 ± 7.0	NS
P	Botrychium lanceolatum ssp. angustisegmentum	Narrow Triangle Moonwort				S2S3	3 Sensitive	3	51.7 ± 1.0	NS
Р	Botrychium simplex	Least Moonwort				S2S3	3 Sensitive	4	66.2 ± 1.0	NS
Р	Ophioglossum pusillum	Northern Adder's-tongue				S2S3	3 Sensitive	9	43.1 ± 7.0	NS
Р	Hieracium paniculatum	Panicled Hawkweed				S3	4 Secure	21	40.9 ± 0.0	NS
P	Bidens beckii	Water Beggarticks				S3	4 Secure	28	44.8 ± 0.0	NS
P		Smooth Alder				S3		807		NS
	Alnus serrulata						3 Sensitive		32.1 ± 2.0	
P	Mononeuria groenlandica	Greenland Stitchwort				S3	3 Sensitive	63	79.9 ± 0.0	NS
P	Vaccinium cespitosum	dwarf bilberry				S3	4 Secure	26	97.3 ± 0.0	NS
P	Vaccinium uliginosum	Alpine Bilberry				S3	3 Sensitive	3	95.1 ± 0.0	NS
P	Bartonia virginica	Yellow Bartonia				S3	4 Secure	87	7.0 ± 50.0	NS
Р	Geranium bicknellii	Bicknell's Crane's-bill				S3	4 Secure	8	8.0 ± 5.0	NS
Р	Proserpinaca palustris	Marsh Mermaidweed				S3	4 Secure	31	48.2 ± 1.0	NS
Р	Proserpinaca pectinata	Comb-leaved Mermaidweed				S3	4 Secure	99	15.1 ± 0.0	NS
P	Teucrium canadense	Canada Germander				S3	3 Sensitive	69	3.7 ± 5.0	NS
Р	Decodon verticillatus	Swamp Loosestrife				S3	4 Secure	334	8.0 ± 0.0	NS
Р	Epilobium strictum	Downy Willowherb				S3	3 Sensitive	2	68.2 ± 0.0	NS
Р	Persicaria pensylvanica	Pennsylvania Smartweed				S3	4 Secure	1	34.6 ± 5.0	NS
Р	Fallopia scandens	Climbing False Buckwheat				S3	3 Sensitive	6	28.3 ± 0.0	NS
P	Plantago rugelii	Rugel's Plantain				S3	4 Secure	1	89.8 ± 0.0	NS
Р	Primula laurentiana	Laurentian Primrose				S3	4 Secure	13	55.5 ± 7.0	NS
Р	Samolus parviflorus	Seaside Brookweed				S3	3 Sensitive	82	3.4 ± 2.0	NS
P	Pyrola asarifolia	Pink Pyrola				S3	4 Secure	1	88.7 ± 7.0	NS
P	,	Hooked Agrimony				S3	4 Secure	15	33.3 ± 5.0	NS
P	Agrimonia gryposepala					S3	4 Secure 4 Secure	38		NS NS
P	Amelanchier spicata	Running Serviceberry				S3			32.3 ± 5.0	
•	Cephalanthus occidentalis	Common Buttonbush					3 Sensitive	1945	12.2 ± 0.0	NS
Р	Limosella australis	Southern Mudwort				S3	4 Secure	21	7.8 ± 0.0	NS
P	Lindernia dubia	Yellow-seeded False Pimperel				S3	4 Secure	6	22.6 ± 0.0	NS
Р	Verbena hastata	Blue Vervain				S3	4 Secure	33	70.5 ± 1.0	NS
Р	Carex cryptolepis	Hidden-scaled Sedge				S3	4 Secure	5	41.8 ± 2.0	NS
Р	Carex lupulina	Hop Sedge				S3	4 Secure	28	36.9 ± 1.0	NS
Р	Carex swanii	Swan's Sedge				S3	3 Sensitive	26	2.4 ± 0.0	NS
P	Carex tribuloides	Blunt Broom Sedge				S3	4 Secure	1	66.6 ± 0.0	NS
P		Wiegand's Sedge				S3	3 Sensitive	1	32.4 ± 1.0	NS
P	Carex viegandii									
	Carex foenea	Fernald's Hay Sedge				S3	4 Secure	3	15.2 ± 2.0	NS
P	Eleocharis nitida	Quill Spikerush				S3	4 Secure	2	79.2 ± 7.0	NS
P	Eleocharis rostellata	Beaked Spikerush				S3	3 Sensitive	73	19.8 ± 0.0	NS
Р	Schoenoplectus americanus	()Inovio Bulguoh								
P	Elodea canadensis	Olney's Bulrush Canada Waterweed				S3 S3	3 Sensitive 4 Secure	96 1	32.2 ± 0.0 43.9 ± 0.0	NS NS

	าด	

Group	Scientific Name	Common Name	COSEWIC	SARA	Prov Legal Prot	Prov Rarity Rank	Prov GS Rank	# recs	Distance (km)	Prov
P	Juncus marginatus	Grassleaf Rush				S3	3 Sensitive	46	6.2 ± 0.0	NS
Р	Juncus subcaudatus	Woods-Rush				S3	3 Sensitive	24	8.1 ± 0.0	NS
Р	Juncus dudleyi	Dudley's Rush				S3	4 Secure	5	45.4 ± 0.0	NS
Р	Goodyera repens	Lesser Rattlesnake-plantain				S3	3 Sensitive	13	6.8 ± 7.0	NS
Р	Neottia bifolia	Southern Twayblade				S3	4 Secure	95	17.8 ± 0.0	NS
P	Platanthera grandiflora	Large Purple Fringed Orchid				S3	4 Secure	4	47.4 ± 5.0	NS
P	Platanthera hookeri	Hooker's Orchid				S3	4 Secure	10	44.3 ± 0.0	NS
P	Platanthera orbiculata	Small Round-leaved Orchid				S3	4 Secure	43	15.8 ± 7.0	NS
P	Spiranthes ochroleuca	Yellow Ladies'-tresses				S3	4 Secure	38	9.3 ± 0.0	NS
Р	Dichanthelium clandestinum	Deer-tongue Panic Grass				S3	4 Secure	248	16.0 ± 0.0	NS
Р	Coleataenia longifolia	Long-leaved Panicgrass				S3	4 Secure	2326	25.4 ± 0.0	NS
Р	Sparganium natans	Small Burreed				S3	4 Secure	2	96.9 ± 3.0	NS
Р	Asplenium trichomanes	Maidenhair Spleenwort				S3	4 Secure	2	89.9 ± 1.0	NS
Р	Lorinseria areolata	netted chain fern				S3	4 Secure	324	16.0 ± 7.0	NS
Р	Equisetum variegatum	Variegated Horsetail				S3	4 Secure	3	95.4 ± 2.0	NS
	Isoetes tuckermanii ssp.	<u> </u>								NS
Р	acadiensis	Acadian Quillwort				S3	3 Sensitive	25	24.8 ± 0.0	110
P	Sceptridium dissectum	Dissected Moonwort				S3	4 Secure	8	43.5 ± 0.0	NS
Р	Polypodium appalachianum	Appalachian Polypody				S3	5 Undetermined	3	74.3 ± 0.0	NS
Б.	Persicaria amphibia var.									NS
Р	emersa	Long-root Smartweed				S3?	5 Undetermined	27	45.8 ± 0.0	
Р	Diphasiastrum x sabinifolium	Savin-leaved Ground-cedar				S3?	4 Secure	1	69.8 ± 0.0	NS
Р	Solidago latissimifolia	Elliott's Goldenrod				S3S4	4 Secure	251	8.0 ± 0.0	NS
Р	Suaeda calceoliformis	Horned Sea-blite				S3S4	4 Secure	12	37.1 ± 0.0	NS
P	Vaccinium corymbosum	Highbush Blueberry				S3S4	4 Secure	692	5.1 ± 2.0	NS
Р	Rhexia virginica	Virginia Meadow Beauty				S3S4	4 Secure	1936	6.6 ± 0.0	NS
P	Nuphar microphylla	Small Yellow Pond-lily				S3S4	4 Secure	4	25.9 ± 4.0	NS
Р	Polygonum fowleri ssp. fowleri	Fowler's Knotweed				S3S4	4 Secure	1	46.7 ± 0.0	NS
Р	Polygonum fowleri	Fowler's Knotweed				S3S4	4 Secure	1	43.7 ± 0.0	NS
P	Rumex fueginus	Tierra del Fuego Dock				S3S4	4 Secure	2	39.4 ± 5.0	NS
Р	Salix petiolaris	Meadow Willow				S3S4	4 Secure	4	61.4 ± 5.0	NS
Р	Agalinis neoscotica	Nova Scotia Agalinis				S3S4	4 Secure	248	6.2 ± 0.0	NS
P	Viola sagittata var. ovata	Arrow-Leaved Violet				S3S4	4 Secure	23	40.0 ± 0.0	NS
Р	Symplocarpus foetidus	Eastern Skunk Cabbage				S3S4	4 Secure	365	38.6 ± 0.0	NS
Р	Carex argyrantha	Silvery-flowered Sedge				S3S4	4 Secure	21	47.6 ± 0.0	NS
P	Eriophorum russeolum	Russet Cottongrass				S3S4	4 Secure	4	20.0 ± 0.0	NS
Р	Sisyrinchium atlanticum	Eastern Blue-Eyed-Grass				S3S4	4 Secure	357	5.6 ± 1.0	NS
Р	Triglochin gaspensis	Gasp - Arrowgrass				S3S4	5 Undetermined	18	19.7 ± 0.0	NS
Р	Juncus acuminatus	Sharp-Fruit Rush				S3S4	4 Secure	14	45.3 ± 0.0	NS
Р	Liparis loeselii	Loesel's Twayblade				S3S4	4 Secure	10	27.9 ± 0.0	NS
Р	Panicum philadelphicum	Philadelphia Panicgrass				S3S4	4 Secure	29	25.6 ± 0.0	NS
Р	Equisetum hyemale ssp.	Common Scouring-rush				S3S4	4 Secure	4	86.4 ± 1.0	NS
Р	Diphasiastrum complanatum	Northern Ground-cedar				S3S4	4 Secure	2	38.0 ± 0.0	NS
P	Schizaea pusilla	Little Curlygrass Fern				S3S4	4 Secure	295	3.8 ± 4.0	NS
D	Bidens discoidea	Swamp Beggarticks				SH	0.1 Extirpated	1	74.5 ± 0.0	NS

5.1 SOURCE BIBLIOGRAPHY (100 km)

186

The recipient of these data shall acknowledge the AC CDC and the data sources listed below in any documents, reports, publications or presentations, in which this dataset makes a significant contribution.

CITATION # recs 19004 Morrison, Guy. 2011. Maritime Shorebird Survey (MSS) database. Canadian Wildlife Service, Ottawa, 15939 surveys. 86171 recs. 7624 McNeil, J.A. 2010. Blandings Turtle (Emydoidea blandingii) sightings, 1946-2009. Parks Canada, 12,871 recs of 597+ individuals. Lepage, D. 2014. Maritime Breeding Bird Atlas Database. Bird Studies Canada, Sackville NB, 407,838 recs. 5713 3071 Paquet, Julie. 2018. Atlantic Canada Shorebird Survey (ACSS) database 2012-2018. Environment Canada, Canadian Wildlife Service. 2118 Blaney, C.S.; Mazerolle, D.M. 2010. Fieldwork 2010. Atlantic Canada Conservation Data Centre. Sackville NB, 15508 recs. 1864 Erskine, A.J. 1992. Maritime Breeding Bird Atlas Database. NS Museum & Nimbus Publ., Halifax, 82,125 recs. 1822 Blaney, C.S.; Mazerolle, D.M. 2012. Fieldwork 2012. Atlantic Canada Conservation Data Centre, 13,278 recs. McNeil, J.A. 2010. Ribbonsnake (Thamophis sauritus) sightings, 1900-2009. Parks Canada, 2521 recs of 716+ individuals. 1520 Toms, B. 2018. A census of Eastern Mountain Avens (Geum peckii) in Big Meadow Bog, Brier Island Nova Scotia 2018. Mersey Tobeatic Research Institute, 326 Records. 1468 Belliveau, A. 2012. 2012 Atlantic Coastal Plain Flora observations. Mersey Tobeatic Research Institute, 1543. 1310 Blaney, C.S.; Mazerolle, D.M.; Belliveau, A.B. 2013. Atlantic Canada Conservation Data Centre Fieldwork 2013. Atlantic Canada Conservation Data Centre, 9000+ recs. 1225 Blaney, C.S.; Mazerolle, D.M.; Belliveau, A.B. 2014, Atlantic Canada Conservation Data Centre Fieldwork 2014, Atlantic Canada Conservation Data Centre, # recs. Toms, Brad, 2012, Atlantic Coastal Plain Flora records, 2011, Mersey-Tobiatic Research Institute, 1109 recs. 1010 Blaney, C.S. & Mazerolle, D.M. 2011. Atlantic Coastal Plain flora species at risk surveys for Mersey Tobeatic Research Institute. Atlantic Canada Conservation Data Centre, 1724 recs. 848 Toms, Brad. 2011. Atlantic Coastal Plain Flora records 2010. Mersey-Tobiatic Research Institute, 1074 recs. 803 Blaney, C.S.; Mazerolle, D.M.; Hill, N.M. 2011. Nova Scotia Crown Share Land Legacy Trust Fieldwork. Atlantic Canada Conservation Data Centre, 5022 recs. 783 Toms, B. & Belliveau, A.; LaRue, D.; EMA Recovery Team. 2014. 2013-14 Geum peckii observations. Mersey Tobeatic Research Institute, 783 records. Blaney, C.S.; Mazerolle, D.M.; Belliveau, A.B. 2015. Atlantic Canada Conservation Data Centre Fieldwork 2015. Atlantic Canada Conservation Data Centre, # recs. 777 766 Benjamin, L.K. (compiler). 2007. Significant Habitat & Species Database. Nova Scotia Dept Natural Resources, 8439 recs. 726 Blaney, C.S.; Spicer, C.D.; Popma, T.M.; Hanel, C. 2002. Fieldwork 2002. Atlantic Canada Conservation Data Centre. Sackville NB, 2252 recs. McNeil, J.A. 2016. Blandings Turtle (Emydoidea blandingii), Eastern Ribbonsnake (Thamnophis sauritus), Wood Turtle (Glyptemys insculpta), and Snapping Turtle (Chelydra serpentina) sightings, 2016. Mersey 689 Tobeatic Research Institute, 774 records. 594 Toms, B. & Belliveau, A.; LaRue, D.; EMA Recovery Team. 2012. 2012 Geum peckii observations. Mersey Tobeatic Research Institute, 594 records. 571 Neily, T.H. 2017. Nova Scotia lichen records. Mersey Tobeatic Research Institute. 557 Cameron, R.P. 2009. Cyanolichen database. Nova Scotia Environment & Labour, 1724 recs. 541 Hill, N.M. 1994. Status report on the Long's bulrush Scirpus longii in Canada. Committee on the Status of Endangered Wildlife in Canada, 7 recs. Amirault, D.L. & Stewart, J. 2007. Piping Plover Database 1894-2006. Canadian Wildlife Service, Sackville, 3344 recs, 1228 new. 474 Belliveau, A.G. 2016, Atlantic Canada Conservation Data Centre Fieldwork 2016, Atlantic Canada Conservation Data Centre, 10695 recs. 443 Newell, R.E. 2005, E.C. Smith Digital Herbarium, E.C. Smith Herbarium, Irving Biodiversity Collection, Acadia University, Web site: http://uxor.acadiau.ca/library/Herbarium/project/, 582 recs. 442 McNeil, J.A. 2019. Blanding's Turtle records, 2017. Mersey Tobeatic Research Institute, 372 recs. 422 Toms, B. & Hill, N.M.: Neily, T. 2014. Atlantic Coastal Plain Flora records, 2011. Mersey Tobeatic Research Institute, 430 recs. 400 Hicks, Andrew, 2009. Coastal Waterfowl Surveys Database, 2000-08, Canadian Wildlife Service, Sackville, 46488 recs (11149 non-zero). 382 Blaney, C.S.; Mazerolle, D.M. 2008. Fieldwork 2008. Atlantic Canada Conservation Data Centre. Sackville NB, 13343 recs. 372 McNeil, J.A. 2018. Blanding's Turtle records, 2018. Mersey Tobeatic Research Institute, 372 recs. 370 Newell, R.E. 2000. E.C. Smith Herbarium Database. Acadia University, Wolfville NS, 7139 recs. 350 MacDonald, E.C. 2018. Piping Plover nest records from 2010-2017. Canadian Wildlife Service. 339 Benjamin, L.K. (compiler). 2012. Significant Habitat & Species Database. Nova Scotia Dept Natural Resources, 4965 recs. 339 Blaney, C.S.; Mazerolle, D.M. 2009. Fieldwork 2009. Atlantic Canada Conservation Data Centre. Sackville NB, 13395 recs. 332 Blaney, C.S.; Mazerolle, D.M.; Oberndorfer, E. 2007. Fieldwork 2007. Atlantic Canada Conservation Data Centre. Sackville NB, 13770 recs. 320 Mazerolle, D.M. 2016. Atlantic Canada Conservation Data Centre Fieldwork 2017. Atlantic Canada Conservation Data Centre. 312 Neily, T.H. & Pepper, C.; Toms, B. 2013. Nova Scotia lichen location database. Mersey Tobeatic Research Institute, 1301 records. 311 Blaney, C.S. & Mazerolle, D.M. 2011. 2011 botanical surveys in Kejimkujik National Park. Atlantic Canada Conservation Data Centre, 820 recs. 306 McNeil, J.A. 2015. Blandings Turtle (Emydoidea blandingii), Eastern Ribbonsnake (Thamnophis sauritus), and Snapping Turtle (Chelydra serpentina) sightings, 2015. Mersey Tobeatic Research Institute. 260 Belliveau, A.G. 2014. Plant Records from Southern and Central Nova Scotia. Atlantic Canada Conservation Data Centre, 919 recs. 258 Scott, F.W. 2002. Nova Scotia Herpetofauna Atlas Database. Acadia University, Wolfville NS, 8856 recs. 249 Smith, D. 2013. Personal communication concerning Anguilla rostrata trapping results in Kejimkujik NP, NS. Winter 2013. Pers. comm. 237 Pronych, G. & Wilson, A. 1993. Atlas of Rare Vascular Plants in Nova Scotia, Nova Scotia Museum, Halifax NS, I:1-168. II:169-331, 1446 recs. 217 Belliveau, A.G. 2018. E.C. Smith Herbarium and Atlantic Canada Conservation Data Centre Fieldwork 2018. E.C. Smith Herbarium, 6226 recs. Amirault, D.L. & McKnight, J. 2003. Piping Plover Database 1991-2003. Canadian Wildlife Service, Sackville, unpublished data. 7 recs. 209 MacKinnon, D.S. & O'Brien, M.K.H.: Cameron, R.P. 2002. Fieldwork 2000. Dept of Environment & Labour, Protected Areas Branch, 252 recs. 199 Neily, T.H. & Pepper, C.; Toms, B. 2015. Nova Scotia lichen location database [as of 2015-02-15]. Mersey Tobeatic Research Institute, 1691 records. Toms, B. & Neily, T.; Belliveau, A.G.; Newell, R.; Mills, A.; Clapp, H.; Staicer, C.; Anderson, F.; Gray, C.; Beals, L. 2010. Inventory of Nature Conservancy of Canada Lands in Yarmouth and Shelburne Counties. Mersey 195 Tobeatic Research Institute, approx. 1500 recs.

Blaney, C.S. 2018. Atlantic Canada Conservation Data Centre Fieldwork 2018. Atlantic Canada Conservation Data Centre.

recs CITATION

- 181 Belliveau, A.G. 2018. Atlantic Canada Conservation Data Centre Fieldwork 2017. Atlantic Canada Conservation Data Centre.
- 163 MacDonald, E.C. 2018. CWS Piping Plover Census, 2010-2017. Canadian Wildlife Service.
- McNeil, J.A. 2011. Ribbonsnake (Thamophis sauritus) sightings, 2010. Parks Canada, 148 recs of 70+ individuals.
- 145 McNeil, J.A. 2014. Blandings Turtle (Emydoidea blandingii) and Snapping Turtle (Chelydra serpentina) sightings, 2014. Mersey Tobeatic Research Institute.
- 145 Wilhelm, S.I. et al. 2011. Colonial Waterbird Database. Canadian Wildlife Service, Sackville, 2698 sites, 9718 recs (8192 obs).
- 137 Munro, Marian K. Nova Scotia Provincial Museum of Natural History Herbarium Database. Nova Scotia Provincial Museum of Natural History, Halifax, Nova Scotia. 2013.
- 130 Keddy, C.J. 1989. Habitat securement for redroot, golden crest and Long's bulrush in Ponhook Lake, NS. World Wildlife Fund (Canada), 131 recs.
- 129 Blaney, C.S.; Mazerolle, D.M. 2011. Fieldwork 2011. Atlantic Canada Conservation Data Centre. Sackville NB.
- Brunelle, P.-M. (compiler). 2009. ADIP/MDDS Odonata Database: data to 2006 inclusive. Atlantic Dragonfly Inventory Program (ADIP), 24200 recs.
- 125 Klymko, J. 2018. Maritimes Butterfly Atlas database. Atlantic Canada Conservation Data Centre.
- 123 Cameron, R.P. 2011. Lichen observations, 2011. Nova Scotia Environment & Labour, 731 recs.
- 121 Neily, T.H. & Pepper, C.; Toms, B. 2018. Nova Scotia lichen database [as of 2018-03]. Mersey Tobeatic Research Institute.
- 120 Belliveau, A. 2013. Rare species records from Nova Scotia. Mersey Tobeatic Research Institute, 296 records. 296 recs.
- 114 Belland, R.J. Maritimes moss records from various herbarium databases, 2014.
- Haughian, S.R. 2018. Description of Fuscopannaria leucosticta field work in 2017. New Brunswick Museum, 314 recs.
- 109 Bayne, D.Z. 2013. 2013 Plant observations from southwest Nova Scotia. Nova Scotia Department of Natural Resources, 122 recs.
- 109 MacKinnon, D.S. 2005. Coastal Plains Flora GIS theme, 1999-2000. Dept of Environment & Labour, Protected Areas Branch, 109 shp files. 109 recs.
- 100 Wilhelm, S.I. et al. 2019. Colonial Waterbird Database. Canadian Wildlife Service.
- 99 Roland, A.E. 1976. The Coastal Plain Flora of Kejimkujik National Park. Parks Canada Report, 238 pp.
- 98 Newell, R. & Neily, T.; Toms, B.; Proulx, G. et al. 2011. NCC Properties Fieldwork in NS: August-September 2010. Nature Conservancy Canada, 106 recs.
- 97 Toms, B. 2018. Bat Species data from www.batconservation.ca for Nova Scotia. Mersey Tobeatic Research Institute, 547 Records.
- 95 iNaturalist. 2018. iNaturalist Data Export 2018. iNaturalist.org and iNaturalist.ca, Web site: 11706 recs.
- 95 McNeil, J.A. 2019. Eastern Painted Turtle trapping records, 2017. Mersey Tobeatic Research Institute.
- 95 Robinson, S.L. 2014. 2013 Field Data. Atlantic Canada Conservation Data Centre.
- 94 Benjamin, L.K. 2012. NSDNR fieldwork & consultant reports 2008-2012. Nova Scotia Dept Natural Resources, 196 recs.
- 88 Blaney, C.S.; Mazerolle, D.M.; Klymko, J; Spicer, C.D. 2006. Fieldwork 2006. Atlantic Canada Conservation Data Centre. Sackville NB, 8399 recs.
- 88 Staicer, C. & Bliss, S.; Achenbach, L. 2017. Occurrences of tracked breeding birds in forested wetlands., 303 records.
- 87 Chapman, C.J. 2018. Atlantic Canada Conservation Data Centre botanical fieldwork 2018. Atlantic Canada Conservation Data Centre, 11171 recs.
- 83 Benjamin, L.K. (compiler). 2001. Significant Habitat & Species Database. Nova Scotia Dept of Natural Resources, 15 spp, 224 recs.
- 82 Munro, Marian K. Tracked lichen specimens, Nova Scotia Provincial Museum of Natural History Herbarium. Atlantic Canada Conservation Data Centre. 2019.
- 79 Canadian Wildlife Service, Dartmouth. 2010. Piping Plover censuses 2007-09, 304 recs.
- Herman, T.B. & Power, T.D., Eaton, B. 1995. Population status of Blanding's Turtle (Emydoidea blandingii) in Nova Scotia, Can, Field-Nat., 109: 182-191, 79 recs.
- 73 Blaney, C.S.; Spicer, C.D. 2001. Fieldwork 2001. Atlantic Canada Conservation Data Centre. Sackville NB, 981 recs.
- 73 Roland, A.E. & Smith, E.C. 1969. The Flora of Nova Scotia, 1st Ed. Nova Scotia Museum, Halifax, 743pp.
- 72 Blaney, C.S.; Spicer, C.D.; Mazerolle, D.M. 2005. Fieldwork 2005. Atlantic Canada Conservation Data Centre. Sackville NB, 2333 recs.
- 71 Benjamin, L.K. 2009. Boreal Felt Lichen, Mountain Avens, Orchid and other recent records. Nova Scotia Dept Natural Resources, 105 recs.
- 68 McNeil, J.A. 2017. Updates to Blanding's Turtle database, 1984-2014. Mersey Tobeatic Research Institute.
- Blaney, C.S.; Spicer, C.D.; Rothfels, C. 2004. Fieldwork 2004. Atlantic Canada Conservation Data Centre. Sackville NB, 1343 recs.
- 64 Richardson, D., Anderson, F., Cameron, R, McMullin, T., Clayden, S. 2014. Field Work Report on Black Foam Lichen (Anzia colpodes). COSEWIC.
- 63 McNeil, J.A. 2013. Ribbonsnake (Thamnophis sauritus) sightings, 2012. Parks Canada, 63 records of 26+ individuals.
- 59 Klymko, J.J.D.; Robinson, S.L. 2014. 2013 field data. Atlantic Canada Conservation Data Centre.
- 58 Mazerolle, D.M. 2018. Atlantic Canada Conservation Data Centre botanical fieldwork 2018. Atlantic Canada Conservation Data Centre, 13515 recs.
- 53 Bayne, D.M. 2007. Atlantic Coastal Plain Flora record, 2004-06. Nova Scotia Nature Trust. Pers. comm. to C.S. Blaney, 57 recs.
- Patrick, A.; Horne, D.; Noseworthy, J. et. al. 2017. Field data for Nova Scotia and New Brunswick, 2015 and 2017. Nature Conservancy of Canada.
- 50 Burnie, B. 2013. 2013 Scirpus longii field data. Mount Saint Vincent University, 51 recs.
- 48 Riley, J. 2019. Digby County lichen observations. Pers. comm. to J.L. Churchill, 50 recs.
- 46 MacKinnon, D.S. 1999. Fieldwork 1999. Dept of Environment and Labour, Protected Areas Branch, 48 recs.
- 46 Nussey, Pat & NCC staff. 2019. AEI tracked species records, 2016-2019. Chapman, C.J. (ed.) Atlantic Canada Conservation Data Centre, 333.
- 45 MacKinnon, D.S. & Maass, O.C. 1995. Fieldwork 1995. Dept Natural Resources, Parks Division, 45 recs.
- 44 Blaney, C.S.; Mazerolle, D.M.; Hill, N.M. 2011. Fieldwork for Sabatia kennedyana & Coreopsis rosea COSEWIC status reports.
- 42 Layberry, R.A. & Hall, P.W., LaFontaine, J.D. 1998. The Butterflies of Canada, University of Toronto Press, 280 pp+plates.
- 42 MacKinnon, D.S. 2001. Fieldwork 2001. Dept of Environment & Labour, Protected Areas Branch, 43 recs.
- 38 Blaney, C.S. 2017. Atlantic Canada Conservation Data Centre Fieldwork 2017. Atlantic Canada Conservation Data Centre.
- Roland, A.E. 1980. Checklist of Vascular Plants of Kejimkujik National Park in Lichens, Liverworts, Mosses and Flowering Plants of Kejimkujik National Park. Roland, A.E. (ed.) Parks Canada Report, pp. 52-140, 160
- 36 LaPaix, R.W.; Crowell, M.J.; MacDonald, M. 2011. Stantec rare plant records, 2010-11. Stantec Consulting, 334 recs.
- 36 McNeil, J.A. 2017. Eastern Ribbonsnake (Thamnophis sauritus) sightings, 2017. Mersey Tobeatic Research Institute, 36 recs.
- Bayne, D.Z. 2014. 2014 rare species observations from southwest Nova Scotia. Nova Scotia Department of Natural Resources, 46 recs.
- Zinck, M. & Roland, A.E. 1998. Roland's Flora of Nova Scotia. Nova Scotia Museum, 3rd ed., rev. M. Zinck; 2 Vol., 1297 pp.

recs CITATION

- 33 Taylor, P.D. 2006. Long-term monitoring of Listera australis in southwestern Nova Scotia; summary report for 2006, year 3. Acadia University, 33.
- 32 Newell, R.E. 2000. Eleocharis tuberculosa records in NS, 1994-99. Acadia University, Wolfville NS, Pers. comm. to S.H. Gerriets, Feb. 11. 32 recs.
- 30 Frittaion, C. 2012. NSNT 2012 Field Observations. Nova Scotia Nature Trust, Pers comm. to S. Blaney Feb. 7, 34 recs.
- 30 Klymko, J.J.D. 2018. 2017 field data. Atlantic Canada Conservation Data Centre.
- 29 Manthorne, A. 2014. MaritimesSwiftwatch Project database 2013-2014. Bird Studies Canada, Sackville NB, 326 recs.
- 29 Nature Conservancy Canada, 2008. Geum peckii on Brier Island. Nature Conservancy Canada, 29 recs.
- 27 Munro, Marian K. Nova Scotia Provincial Museum of Natural History, Herbarium Database. Nova Scotia Provincial Museum of Natural History, Halifax, Nova Scotia. 2014.
- 25 McNeil, J.A. 2019. Snapping Turtle records, 2017. Mersey Tobeatic Research Institute.
- 24 Bayne, D.M., Cameron, R.C. 2014. 2014 Lichen records near Little Bon Mature Lake, Queens NS. NS Department of Natural Resources.
- 24 Broders, H.G. 2006. Unpublished data., 24 recs.
- 24 Clayden, S. Digitization of Wolfgang Maass Nova Scotia forest lichen collections, 1964-2004. New Brunswick Museum. 2018.
- Breen, A. 2018. 2018 Atlantic Whitefish observations. Coastal Action.
- 21 Benjamin, L.K. (compiler). 2010. Baccharis halimifolia observation records. NS Dept of Natural Resources, 40.
- 20 O'Grady, Sally. 2010. Water Pennywort in Kejimkujik National Park, 2010. Parks Canada, 20 shapefiles.
- 20 Richardson, D., Anderson, F., Cameron, R. Pepper, C., Clayden, S. 2015. Field Work Report on the Wrinkled Shingle lichen (Pannaria Iurida). COSEWIC.
- 19 Benjamin, L.K. 2011. NSDNR fieldwork & consultant reports 1997, 2009-10. Nova Scotia Dept Natural Resources, 85 recs.
- 19 Nova Scotia Nature Trust. 2013. Nova Scotia Nature Trust 2013 Species records. Nova Scotia Nature Trust, 95 recs.
- 18 Cameron, R.P. 2017. 2017 rare species field data. Nova Scotia Environment, 64 recs.
- 18 Catling, P.M. 1981. Taxonomy of autumn-flowering Spiranthes species of southern Nova Scotia in Can. J. Bot., 59:1250-1273. 30 recs.
- 18 Plissner, J.H. & Haig, S.M. 1997. 1996 International piping plover census. US Geological Survey, Corvallis OR, 231 pp.
- 17 Klymko, J.J.D. 2012. Odonata specimens & observations, 2010. Atlantic Canada Conservation Data Centre, 425 recs.
- 17 MacKinnon, D.S. 2000. Fieldwork 2000. Dept of Environment and Labour, Protected Areas Branch, 17 recs.
- 17 McKendry, Karen. 2016. Rare species observations, 2016. Nova Scotia Nature Trust, 19 recs.
- 17 Oldham, M.J. 2000. Oldham database records from Maritime provinces. Oldham, M.J. ONHIC, 487 recs.
- 16 e-Butterfly. 2016. Export of Maritimes records and photos. Maxim Larrivee, Sambo Zhang (ed.) e-butterfly.org.
- 16 Ferguson, D.C. 1954. The Lepidoptera of Nova Scotia. Part I, macrolepidoptera. Proceedings of the Nova Scotian Institute of Science, 23(3), 161-375.
- Holder, M. 2003. Assessment and update status report on the Eastern Lilaeopsis (Lilaeopsis chinensis) in Canada. Committee on the Status of Endangered Wildlife in Canada, 16 recs.
- 16 LaPaix, R.W.; Crowell, M.J.; MacDonald, M.; Neily, T.D.; Quinn, G. 2017. Stantec Nova Scotia rare plant records, 2012-2016. Stantec Consulting.
- 15 Benjamin, L.K. 2009. NSDNR Fieldwork & Consultants Reports. Nova Scotia Dept Natural Resources, 143 recs.
- 15 Klymko, J. 2019. Atlantic Canada Conservation Data Centre zoological fieldwork 2018. Atlantic Canada Conservation Data Centre.
- 15 Neily, T.H. Tom Neily NS Sphagnum records (2009-2014). T.H. Neily, Atlantic Canada Conservation Data Centre. 2019.
- 15 Porter, C.J.M. 2014. Field work data 2007-2014. Nova Scotia Nature Trust, 96 recs.
- 15 Toms, Brad. 2011. Species at Risk data from 2011 field surveys. Mersey Tobeatic Research Institute, 17 recs.
- 14 McNeil, J.A. 2018. Snapping Turtle records, 2018. Mersey Tobeatic Research Institute.
- 13 Cameron, R.P. 2018. Degelia plumbea records. Nova Scotia Environment.
- 13 MacKinnon, D.S. 1998. Ponhook Lake survey map & notes. Dept of Environment and Labour, Protected Areas Branch, 13 recs.
- 13 Parks Canada. 2010. Specimens in or near National Parks in Atlantic Canada. Canadian National Museum, 3925 recs.
- 12 Basquill, S.P. 2003. Fieldwork 2003. Atlantic Canada Conservation Data Centre, Sackville NB, 69 recs.
- 12 Blaney, C.S. 2000. Fieldwork 2000. Atlantic Canada Conservation Data Centre. Sackville NB, 1265 recs.
- Brunelle, P.-M. (compiler). 2010. ADIP/MDDS Odonata Database: NB, NS Update 1900-09. Atlantic Dragonfly Inventory Program (ADIP), 935 recs.
- 12 Whittam, R.M. 1999. Status Report on the Roseate Tern (update) in Canada. Committee on the Status of Endangered Wildlife in Canada, 36 recs.
- 11 Cameron, R.P. 2013. 2013 rare species field data. Nova Scotia Department of Environment, 71 recs.
- 11 Neily, T.H. Hectanooga, Nova Scotia Liverwort records. T.H. Neily. 2017.
- 11 Sollows, M.C., 2008. NBM Science Collections databases: mammals. New Brunswick Museum, Saint John NB, download Jan. 2008, 4983 recs.
- 10 Boyne, A.W. & Grecian, V.D. 1999. Tern Surveys. Canadian Wildlife Service, Sackville, unpublished data. 23 recs.
- 10 Newell, R.E. 2002. A Botanical Survey of the Sand Pond National Wildlife Area., 12 recs.
- 10 Smith, T.W. 2009. Eleocharis tuberculosa records in Yarmouth, Shelburne Count. COSEWIC. Pers. comm. to D.M. Mazerolle, 10 recs.
- 9 Basquill, S.P., Porter, C. 2019. Bryophyte and lichen specimens submitted to the E.C. Smith Herbarium. NS Department of Lands and Forestry.
- 9 deGooyer, K. 2019. Snapping Turtle and Eastern White Cedar observations. Nova Scotia Environment.
- 9 MacKinnon, D.S. & Maass, O.C. 1996. Fieldwork 1996. Dept Natural Resources, Parks Division, 9 recs.
- 9 Neily, T.H. 2019. Tom Neily NS Bryophyte records (2009-2013). T.H. Neily, Atlantic Canada Conservation Data Centre, 1029 specimen records.
- 9 O'Grady, Sally. 2010. Piping Plover Nesting in Kejimkujik Seaside Annex, 2008-10. Parks Canada, 9 recs.
- 8 Adams, J. & Herman, T.B. 1998. Thesis, Unpublished map of C. insculpta sightings. Acadia University, Wolfville NS, 88 recs.
- 8 Kennedy, B.; Cron, C. 2019. observations of Poison Sumac and Buttonbush, Nova Scotia. pers. commun to AC CDC.
- 8 Neily, T.H. & Pepper, C.; Toms, B. 2018. Nova Scotia lichen database Update. Mersey Tobeatic Research Institute, 14 recs.
- 8 Neily, T.H. 2010. Erioderma Pedicellatum records 2005-09. Mersey Tobiatic Research Institute, 67 recs.
- Wood, E.W. 2011. Sabatia kennedyana locations in Nova Scotia. Pers. comm. to C.S. Blaney. Gray Herbarium, Harvard University, 8 recs.
- 7 Belliveau, A. 2013. email to Sean Blaney regarding Listera australis observations in SW Nova Scotia. Mersey Tobeatic Research Institute, 8.
- 7 Klymko, J.J.D. 2011. Insect fieldwork & submissions, 2010. Atlantic Canada Conservation Data Centre. Sackville NB, 742 recs.

Data Report 6576: Welshtown, NS Page 20 of 21

recs CITATION 7 Misc. rare spe

6

5

3

7 Misc. rare species records gathered by NSDNR staff or communicated to NSDNR and forwared to ACCDC

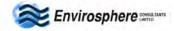
- NS DNR. 2017. Black Ash records from NS DNR Permanent Sample Plots (PSPs), 1965-2016. NS Dept of Natural Resources.
- 7 Pepper, C. 2013. 2013 rare bird and plant observations in Nova Scotia., 181 records.
- 7 Robinson, S.L. 2011. 2011 ND dune survey field data. Atlantic Canada Conservation Data Centre, 2715 recs.
- 7 WIlliams, M. Cape Breton University Digital Herbarium. Cape Breton University Digital Herbarium. 2013.
- 6 Benedict, B. Connell Herbarium Specimens (Data) . University New Brunswick, Fredericton. 2003.
 - Blaney, C.S. 1999. Fieldwork 1999. Atlantic Canada Conservation Data Centre. Sackville NB, 292 recs.
- 6 Bredin, K.A. 2002. NS Freshwater Mussel Fieldwork. Atlantic Canada Conservation Data Centere, 30 recs.
- 6 Christie, D.S. 2000. Christmas Bird Count Data, 1997-2000. Nature NB, 54 recs.
- 6 Ogden, K. Nova Scotia Museum butterfly specimen database. Nova Scotia Museum. 2017.
- 5 Goltz, J.P. & Bishop, G. 2005. Confidential supplement to Status Report on Prototype Quillwort (Isoetes prototypus). Committee on the Status of Endangered Wildlife in Canada, 111 recs.
- Keddy, C. 1986. Status report on the eastern mountain avens, Geum peckii, in Canada Ottawa, Ontario, Canada: Committee on the Status of Endangered Wildlife in Canada (COSEWIC).
- Layberry, R.A. 2012. Lepidopteran records for the Maritimes, 1974-2008. Layberry Collection, 1060 recs.
- 5 Rothrock, P. 2002. Carex longii in NS. Taylor University, Pers. com. to L. Benjamin, forwarded to S. Blaney. 5 recs.
- 4 Belliveau, A.G. 2019. Maleberry (Lyonia ligustrina) count at Long Lake, Yarmouth Co., NS. E.C Smith Herbarium, Acadia University, Wolfville NS, 4 records.
- 4 Benedict, B. Connell Herbarium Specimens, Digital photos. University New Brunswick, Fredericton. 2005.
- Bradford, R. 2004. Coregonus huntsmani locations. Dept of Fisheries & Oceans, Atlantic Region, Pers. comm. to K. Bredin. 4 recs.
- Brunelle, P.-M. 2009. NS Power odonata records for Mersey, Tusket & Sissiboo systems. Nova Scotia Power, 218 recs.
- 4 Cameron, R.P. 2009. Nova Scotia nonvascular plant observations, 1995-2007. Nova Scotia Dept Natural Resources, 27 recs.
 - Clayden, S.R. 1998. NBM Science Collections databases: vascular plants. New Brunswick Museum, Saint John NB, 19759 recs.
- 4 Newell, R.E. 2006. Rare plant observations in Digby Neck. Pers. comm. to S. Blaney, 6 recs.
- 4 Newell, R.E. 2019. Crocanthemum canadense records compiled for provincial status report, pers. comm. from Ruth Newell to AC CDC.
- 4 Toms, B. 2015. Lophiola aurea (Goldencrest) records from Molega Lake. Mersey Tobeatic Research Institute, 4 records.
- Toms, B. 2016. Email list of four GPS locations of Golden Crest (Lophiola aurea) from the previously documented site on Molega Lake, NS. Mersey Tobeatic Research Institute, 4 records.
- Anon. Dataset of butterfly records for the Maritime provinces. Museum of Comparative Zoology, Harvard University. 2017.
- 3 Austin-Smith, P. 2014. 2014 Common Nighthawk personal communication report, NS. NS Department of Natural Resources.
- 3 Basquill, S.P. 2009. 2009 field observations. Nova Scotia Dept of Natural Resources.
- 3 Bayne, D.M. 2014, 2014 insect field observations.
- Benjamin, L.K. 2002. Rare plant observations by P. MacDonald, P. Mills, S. Eaton, H. MacKinnon, B. Colpitts at Sloans Lake, NS. Pers. comm. to L.K. Benjamin, NSDNR, with P. MacDonald, 3 recs.
- 3 Cameron, R.P. 2009. Erioderma pedicellatum database, 1979-2008. Dept Environment & Labour, 103 recs.
- 3 Canadian Wildlife Service, Atlantic Region. 2010. Piping Plover censuses 2006-09., 35 recs.
- 3 e-Butterfly, 2018, Selected Maritimes butterfly records from 2016 and 2017, Maxim Larrivee, Sambo Zhang (ed.) e-butterfly.org.
- 3 Hill, N. 1995. Rare & Uncommon Plants of the Kejimkujic Seaside Adjunct. Biology Dept., Mount Saint Vincent University, 15 recs.
- 3 Holder, M.L.; Kingsley, A.L. 2000. Kinglsey and Holder observations from 2000 field work.
- Hope, P. 2002. Field survey of Goodyera pubescens population at Kejimkujik National Park. Kejimkujik National Park, 3 recs.
- 3 Klymko, J.J.D. 2016. 2015 field data. Atlantic Canada Conservation Data Centre.
- 3 Klymko, J.J.D.; Robinson, S.L. 2012. 2012 field data. Atlantic Canada Conservation Data Centre, 447 recs.
- 3 Lock, A.R., Brown, R.G.B. & Gerriets, S.H. 1994. Gazetteer of Marine Birds in Atlantic Canada. Canadian Wildlife Service, Atlantic Region, 137 pp.
- 3 Mills, Pamela. 2008. Clethra alnifolia at Mudflat Lake. Nova Scotia Dept of Natural Resources, Wildlife Div. Pers. comm. to D.M. Mazerolle, 4 recs.
 - NatureServe Canada. 2018. iNaturalist Butterfly Data Export . iNaturalist.org and iNaturalist.ca.
- 3 Ogden, J. NS DNR Butterfly Collection Dataset. Nova Scotia Department of Natural Resources. 2014.
- 3 Olsen, Ervin. 2018. Nova Scotia Atlantic Coastal Plain Flora observations. Halifax Field Naturalists Nova Scotia Nature Archive Facebook Page.
- 3 Smith, T.W. 2009. Assessment and update status report on the Tubercled Spike-rush (Eleocharis tuberculosa) in Canada. Committee on the Status of Endangered Wildlife in Canada, 3 recs.
- 3 Sollows, M.C. 2008. NBM Science Collections databases: herpetiles. New Brunswick Museum, Saint John NB, download Jan. 2008, 8636 recs.
- Staicer, C. 2013. Personal communication concerning Hirundo rustica nesting in and around Kejimkujik NP, NS. Pers. comm.
- 2 Anon. 2017. Export of Maritimes Butterfly records. Global Biodiversity Information Facility (GBIF).
- 2 Basquill, S.P. 2011. Field observations & specimen collections, 2010. Nova Scotia Department of Natural Resources, Pers. comm., 8 Recs.
- Basquill, S.P. 2012. 2012 rare vascular plant field data. Nova Scotia Department of Natural Resources, 37 recs.
- 2 Belliveau, A. & Toms, B. 2012. Email regarding Lophiola aurea (Goldencrest) location on Molega Lake, NS. Mersey Tobeatic Research Institute, 3 records.
- 2 Cameron, R.P. 2014. 2013-14 rare species field data. Nova Scotia Department of Environment, 35 recs.
- 2 Clayden, S.R. 2005. Confidential supplement to Status Report on Ghost Antier Lichen (Pseudevernia cladonia). Committee on the Status of Endangered Wildlife in Canada, 27 recs.
- Gilhen, J., Jones, A., McNeil, J., Tanner, A.W. 2012. A Significant Range Extension for the Eastern Ribbonsnake, Thamnophis sauritus, in Nova Scotia, Canada. The Canadian Field-Naturalist, 126(3): 231-233.
- Klymko, J. Univeriste de Moncton insect collection butterfly record dataset. Atlantic Canada Conservation Data Centre. 2017.
- 2 Majka, C.G. & McCorquodale, D.B. 2006. The Coccinellidae (Coleoptera) of the Maritime Provinces of Canada: new records, biogeographic notes, and conservation concerns. Zootaxa. Zootaxa, 1154: 49–68. 7 recs.
- 2 Mills, P. 2016. Email communication to S. Blaney, re: Scirpus longii at Upper Great Brook, Queens Co. NS. NS DNR, 2 recs.
- Olsen, R. Herbarium Specimens. Nova Scotia Agricultural College, Truro. 2003.
- 2 Phinney, Lori; Toms, Brad; et. al. 2016. Bank Swallows (Riparia riparia) in Nova Scotia: inventory and assessment of colonies. Merset Tobeiatc Research Institute, 25 recs.
- 1 Arsenault, R. 2009. Goodyera pubescens record in Kejimkujik National Park. Pers. comm. to C.S. Blaney, 1 rec.
- 1 Basquill, S.P.; Neily, T. 2015. Database of Sphagnum records for Nova Scotia. NS Department of Natural Resources, 4 recs.

Data Report 6576: Welshtown, NS Page 21 of 21

CITATION # recs Benedict, B. Connell Herbarium Specimens. University New Brunswick, Fredericton. 2003. Bernard, Laurel. 2013. Email to Sean Blaney regarding Listera australis at Lake Rossignol. Nature Conservancy of Canada, 1. Breen, A. 2017. 2017 Atlantic Whitefish observation. Coastal Action. Bryson, I. 2013. Nova Scotia rare plant records. CBCL Ltd., 180 records. Cameron, R.P. 2008. Erioderma pedicellatum N of Jones Harbour. Nova Scotia Environment & Labour. Pers. comm. to D.M. Mazerolle, 1 rec. Churchill, J.L. 2018, Atlantic Canada Conservation Data Centre Fieldwork 2017, Atlantic Canada Conservation Data Centre, 2318 recs. Churchill, J.L. 2018. Atlantic Canada Conservation Data Centre Fieldwork 2018. Atlantic Canada Conservation Data Centre, 907 recs. Crowell, M.J. 2009. Lilaeopsis chinensis on Roseway River. Jacques Whitford Limited. Pers. comm. to D.M. Mazerolle, 1 rec. deGooyer, K. 2018. Chelydra serpentina observation record. Nova Scotia Environment. Dibble, A. 1992, Rare plant field form for Amelanchier nantucketensis on McLean Is., Shelburne Co., NS in 1992, University of Maine, Orono, 2 pp. Downes, C. 1998-2000, Breeding Bird Survey Data, Canadian Wildlife Service, Ottawa, 111 recs. Edsall, J. 2007. Personal Butterfly Collection: specimens collected in the Canadian Maritimes, 1961-2007. J. Edsall, unpubl. report, 137 recs. Elderkin M.F. 2007. Selaginella rupestris, Iris prismatica & Lophiola aurea records in NS. NS Dept of Natural Resources, Wildlife Div. Pers. comm. to C.S. Blaney, 3 recs. Fernald, M.L. 1921, Expedition to Nova Scotia, Rhodora 13: 136-273. Hall, Duane. 2018. Martes americana record by Duane Sabine, emailed to J. Klymko on 13 12 2018. pers. comm. Hill, N.M. 2013. email communications to Sean Blaney and David Mazerolle regarding the discovery of Listera australis populations at Black River Lake and Middlewood., 2. Hill, N.M. 2016. Email communications to Sean Blaney and Alain Belliveau regarding the discovery of Fimbristylis autumnalis on the shores of Loon Lake, Kejimkujik National Park. Pers. comm., 1 rec. Hope, P. 2007. Water-pennywort (Hydrocotyle umbellata) on Ell Island. Parks Canada, Kejimkujik NP, 1 record. Johnstone, D.; Churchill J. 2014. 2014 Chimney Swift observation, Kejimkujik NP, NS. Atlantic Canada Conservation Data Centre. Jotcham, J. 2013. email to Sean Blaney regarding the discovery of a Listera australis population at Port Mouton. , 1. Kennedy, B. 2019. observations of Crocanthemum canadense at Bangs Falls, Nova Scotia. iNaturalist.ca. Klymko, J. Acadia Univeristy Collection rare butterfly records. Atlantic Canada Conservation Data Centre. 2013. Klymko, J.J.D. 2012. Insect fieldwork & submissions, 2011. Atlantic Canada Conservation Data Centre. Sackville NB, 760 recs. Klymko, J.J.D. 2016. 2014 field data. Atlantic Canada Conservation Data Centre. MacKinnon, D.S. 2002. Fieldwork 2002. Dept of Environment & Labour, Protected Areas Branch, 1 rec. MacKinnon, D.S. 2012. Goodyera pubescens observation, photo. Pers. comm. to S. Blaney, Sep 18, 1 rec. McAlpine, D.F. 1998. NBM Science Collections databases to 1998. New Brunswick Museum, Saint John NB, 241 recs. McMahon, R. 2019, Mainland Moose observation, Pers. comm. to A. Belliveau. McNeil, J.A. 2018, Wood Turtle records, 2018, Mersey Tobeatic Research Institute, 68 recs. Neily, P.D. Plant Specimens. Nova Scotia Dept Natural Resources, Truro. 2006. Newell, R.E. 2000. Assessment and update status report on the Eastern Mountain Avens (Geum peckii) in Canada. Committee on the Status of Endangered Wildlife in Canada. 1 rec. Parker, G.R., Maxwell, J.W., Morton, L.D. & Smith, G.E.J. 1983. The ecology of Lynx, Lynx canadensis, on Cape Breton Island. Canadian Journal of Zoology, 61:770-786. 51 recs. Porter, K. 2013. 2013 rare and non-rare vascular plant field data. St. Mary's University, 57 recs. Proulx, V. 2008. Geum peckii observation. Pers. comm. to D. Mazerolle, 1 rec. Scott, F.W. 1988. Status Report on the Southern Flying Squirrel (Glaucomys volans) in Canada. Committee on the Status of Endangered Wildlife in Canada, 2 recs. Smith, M. 2016. Email regarding additional location of Fimbristylis autumnalis on shores of Loon Lake, Kejimkujik National Park. pers. comm., 1 record. Toms, Brad. 2009. New Scirpus longii record on Lake Rossignol. Mersey Tobeatic Research Institute. Tummer, Kevin. 2016. Email communication (April 30, 2016) to John Klymko regarding Snapping Turtle observation in Nova Scotia. Pers. Comm. Weatherby, C.A. 1942. Two weeks in southwestern Nova Scotia. Rhodora, 44: 229-236.

- Webster, R.P. Atlantic Forestry Centre Insect Collection, Maritimes butterfly records, Natural Resources Canada, 2014.
- White, S. 2019. Notable species sightings, 2018. East Coast Aquatics.
- Zinck, M. 2008. Nova Scotia Museum. Pers. comm. to D.M. Mazerolle, 1 rec.

APPENDIX D NOVA SCOTIA MUSEUM REPORT HERITAGE AND BIOLOGICAL RESOURCES





Communities, Culture & Heritage

1741 Brunswick Street 3rd Floor P.O. Box 456 Halifax, NS B3J 2R5

Tel: (902) 424-6475 *Fax:* (902) 424-0560

April 14, 2020

Heather Levy Envirosphere Consultants Ltd PO Box 2906 Unit 5 -120 Morrison Dr. Windsor, NS BON 2T0

Dear Heather Levy:

RE: Environmental Screening 2020-03-09
Welshtown Quarry Expansion

Further to your request of March 3, 2020 staff at Communities, Culture and Heritage has reviewed their files for reference to the presence of natural and heritage resources in the study area. Please be aware that the information is not comprehensive and may include varying degrees of accuracy with respect to the precise location and condition of natural and heritage resources.

It should be noted that the amount and degree of disturbance from previous developments could have a significant role in establishing the presence, absence or condition of natural and heritage resources in this area.

Archaeology

The appears to border a small watercourse. There are 3 archaeology sites in the vicinity, including a pre-contact site. Finally, historic mapping indicates some settlement. An Archaeological Resource Impact Assessment is recommended.

Botany

The Nova Scotia Museum has records of the following plants species in the vicinity of the Welshtown Quarry:

- Lechea intermedia
- Rubus idaeus
- Fuscopannaria sp.
- Euthamia gramnifolia

H. Levy April 14, 2020 page 2

The only record of concern among these species is the *Fuscopannaria* sp.; one species in this genus (*F. leucosticta*) is designated as "threatened" by COSEWIC. However, this record was from approximately 8 km north of the study area.

Other databases indicate the presence of both boreal felt lichen and vole ears lichen within 10 km of the study area, but these were not directly within or immediately adjacent to (i.e., <500 m) the study area.

The boreal felt lichen model used by the Department of Lands and Forestry, and more recent models for vole ears lichen (SARA Endangered) and boreal felt lichen (SARA Endangered) that are under development were also reviewed. According to the Dept. of Lands and Forestry BFL model, suitable habitat for boreal felt lichen exists within 500 m of the study area. Habitat with a probability of presence of 0.67-0.70 for vole ears lichen exists in several locations within and immediately adjacent to the study area, centered around areas with a high water table and red maple as a co-dominant canopy species. Note that this does not mean the lichen occurs in the study area, but that patches of high-quality habitat may exist for it.

Finally, iNaturalist observations for the area were reviewed. Observations included several indicator species (e.g., *Pannaria conoplea, Sticta fuliginosa*) within a 10 km radius, confirming that the general area is of high-quality for the coastal-swamp epiphyte communities that include rare and at-risk species.

Paleontology

The Study Area contains bedrock geology including Goldenville Formation (Cambrian to Ordovician turbidite slates) in the middle of the parcel (red box) of Site Map, surrounded by Middle to Late Ordovician monzogranites. Rare fossils are possible within the Goldenville, but significant specimens are not likely, therefore the concerns in terms of palaeontology are low.

If you have any questions, please contact me at anna.cross@novascotia.ca.

Sincerely,

Anna Cross


Acting Coordinator, Special Places

Anna Cross

Nova Scotia Government Web Site

http://www.gov.ns.ca

APPENDIX E LABORATORY RESULTS TSS & pH



Envirosphere Consultants Limited

Unit 5-120 Morison Drive, Box 2906, Windsor, Nova Scotia, BON 2TO

ph: (902) 798-4022, fax: (902) 798-2614, e-mail: enviroco@ns.sympatico.ca, website: www.envirosphere.ca

Envirosphere PO Box 2906 120 Morison Drive Windsor, Nova Scotia

Environmental Sample Analysis Report

Report Date: 28-Jul-20

Report Number: A0796

Lab#	Sample ID	Sample Details	Sample Material	Date Received	Date Analyzed	рН	Type of Sample	Detection Limit	Sample Comments
L2020-30	CRM	Welshtown Quarry	CRM	2020-07-09	2020-07-09	7.0	STD	0.1	CRM (pH = 7.0)
L2020-30	Culvert - Upper Clyde River Road	Welshtown Quarry	stream	2020-07-09	2020-07-09	6.2	REG	0.1	Upper Clyde River Road culvert
L2020-30	Site 1	Welshtown Quarry	stream	2020-07-09	2020-07-09	6.5	REG	0.1	Headwater stream adjacent to quarry property up from Clyde River Rd.
L2020-30	Site 1 (dup)	Welshtown Quarry	stream		2020-07-09	6.4	DUP	0.1	Headwater stream adjacent to quarry property up from Clyde River Rd.
L2020-30	Site 2	Welshtown Quarry	stream	2020-07-09	2020-07-09	6.0	REG	0.1	Outflow from culvert under main quarry access road
L2020-30	Site 3	Welshtown Quarry	pond	2020-07-09	2020-07-09	6.3	REG	0.1	Quarry pond
L2020-30	West Headwater Stream	Welshtown Quarry	stream	2020-07-09	2020-07-09	4.5	REG	0.1	Headwater stream on western portion of quarr property

Name of Analyst:

Analyses reviewed by: Director (Lab Manager) circle one)

This laboratory applies standard practice in conformance with ISO/IEC 17025:2017, "General Requirements for the Competence of Testing and Calibration Laboratories".

Validation Range: 3-10 units The results in this report relate only to the items tested.

More information is available upon request.

The quality of the results is dependent on the quality of sample provided.

Comment: Samples for pH should be kept cool until delivery to the lab unless the samples are analyzed immediately. Preferably samples should be analyzed within 24 hours. Hach manual recommends filling bottle completely and capping tightly; cooling to 4°C for storage and analyzing within 6 hours. If this can't be done, Hach manual recommends reporting the holding time with results.

Method: Standard Methods for the Examination of Water and Wastewater 23rd Edition. 2017 and online version., 4500-HB. Electrometric measurement of pH. ECL Method 8, pH.

Type of Sample: REG = regular; STD = standard; DUP = duplicate; CRM = certified reference material.

Sample Comments: BDL = Below Detection limit; QR = Qualified result; NR = No result, damaged or insufficient sample; MAC = Maximum Allowable Concentration.

Envirosphere Consultants Limited

Unit 5—120 Morison Drive, Box 2906, Windsor, Nova Scotia, BON 2TO

ph: (902) 798-4022, fax: (902) 798-2614, e-mail: enviroco@ns.sympatico.ca, website: www.envirosphere.ca

Environmental Sample Analysis Report

Report Date: 28-Jul-20

Report Number: A0795

Envirosphere Consultants PO Box 2906 Unit 5, 120 Morison Drive Windsor, NS BON 2TO

Lab#	Sample ID	Sample Details	Sample Material	Date Received	Date Analyzed	TSS (mg/L)	Type of Sample	Detection Limit	Sample Comments
L2020-30) BLANK	Welshtown Quarry	dH2O	2020-07-09	2020-07-15	<0.5	BLANK	0.5 mg/L	
L2020-30) CRM	Welshtown Quarry	СКМ	2020-07-09	2020-07-15	212.0	STD	0.5 mg/L	CRM=211 mg/L
L2020-30) Culvert - Upper Clyde River Road		stream	2020-07-09	2020-07-15	<0.5	REG	0.5 mg/L	Upper Clyde River Road culvert
L2020-30) Site 1	Welshtown Quarry	stream	2020-07-09	2020-07-15	9.0	REG	0.5 mg/L	Headwater stream adjacent to quarry property up from Clyde River Rd.
L2020-30) Site 2	Welshtown Quarry	stream	2020-07-09	2020-07-15	34.5	REG	0.5 mg/L	Outflow from culvert under main quarry access road
L2020-30) Site 3	Welshtown Quarry	pond	2020-07-09	2020-07-15	16.0	REG	0.5 mg/L	Quarry pond
L2020-3	0 Site 3 (dup) Welshtown Quarry	pond	2020-07-09	2020-07-15	14.0	DUP	0.5 mg/L	Quarry pond
L2020-3	0 West Headwater Stream	Welshtown Quarry	stream	2020-07-09	2020-07-15	4.0	REG	0.5 mg/L	Headwater stream on western portion of quarry property
		A						_	

Name of Analyst:

jajBale/

Analyses reviewed by:

THE

Director / Lab Manager circle one

This laboratory applies standard practice in conformance with ISO/IEC 17025:2017, "General Requirements for the Competence of Testing and Calibration Laboratories".

Validation Range: 1-1000 mg/L The results in this report relate only to the items tested. More information is available upon request. The quality of the results is dependent on the quality of sample provided.

Samples for TSS analysis should be kept cool until delivery to the lab unless they are analyzed immediately. A minimum sample volume of 500 ml is preferred. Place sample in a clean plastic container free of cracks or contamination. Fill the bottle to the top and then cap. Samples should reach the lab within 24 hours of sampling, but will be accepted up to 7 days.

Methods: Modified from Standard Methods for the Examination of Water and Wastewater 23rd Edition. 2017 and online version. 2540D. Total Suspended Solids. ECL method 3, Total Suspended Solids.

Type of Sample: REG = regular; STD = standard; DUP = duplicate; CRM = certified reference material.

Sample Comments: BDL = Below Detection limit; QR = Qualified result; NR = No result, damaged or insufficient sample; MAC = Maximum Allowable Concentration.