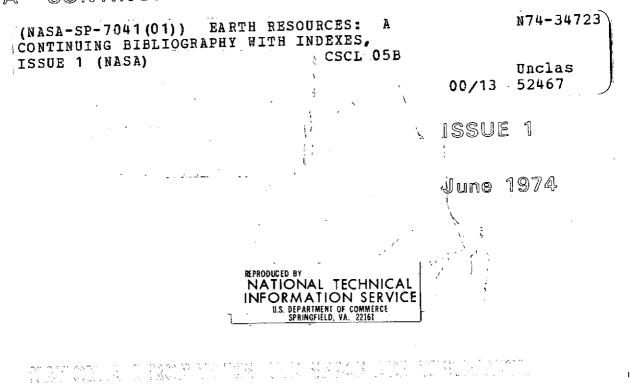
HILLS AND SPACE

EARTH

RESOURCES

A CONTINUING BIBLIOGRAPHY WITH INDEXES



٢

PREVIOUS EARTH RESOURCE BIBLIOGRAPHIES

Remote Sensing of Earth Resources (NASA SP-7036)

This bibliography was prepared by the NASA Scientific and Technical Information Facility operated for the National Aeronautics and Space Administration by Informatics Tisco, Inc.

ı,

1. Report No.	2. Government Accession No.	3. Recipient's Catalog No,		
NASA SP-7041(01)		N/4-34/22		
4. Title and Subtitle		5. Report Date		
EARTH RESOURCES: A Cor	itinuing Bibliography	June 1974		
With Indexes (Issue (6. Performing Organization Code		
7. Author(s)		8. Performing Organization Report No.		
		· · · · · · · · · · · · · · · · · · ·		
9. Performing Organization Name and Address		10. Work Unit No.		
National Aeronautics ar		On 11. Contract or Grant No.		
Washington, D. C. 2054	ю			
		13. Type of Report and Period Covered		
12. Sponsoring Agency Name and Address	· · · · · · · · · · · · · · · · · · ·	To, Type of Report and Period Covered		
		14. Sponsoring Agency Code		
15. Supplementary Notes	•••••••			
16. Abstract	-			
This hibliograph	y lists 616 reports,	articles and other		
documents introd	ly rises one reports,	cientific and technical		
Information syst	em between January 19	974 and March 1974.		
Emphasis is plac	ed on the use of rem	ote sensing and geo-		
physical instrum	entation in spacecra	ft and aircraft to		
survey and inven	tory, natural resource	es and urban areas.		
Subject matter i	s grouped according	to agriculture and		
	nmental changes and d			
geodesy and cartography, geology and mineral resources,				
oceanography and marine resources, hydrology and water				
management, data processing and distribution systems,				
inanagement, uata	processing and disti	ribution systems,		
instrumentation	and sensors, and eco	nomic analysis.		
	ł			
	3	↓		
	·	,		
17. Key Words (Suggested by Author(s))	10 Directo	ution Statement		
		WAAT STOLEHEIL		
Piblicaraphica				
Bibliographies				
Earth Resources Program	m Uncla	assified - Unlimited		
Remote Sensors				
	·········			
19, Security Classif, (of this report)	20. Security Classif, (of this page)			
Unclassified	Unclassified			

For sale by the f	National Technical Information Servi	ice, Springfield, Virginia 22151		
🕸 U.S. GOVERNMENT PRINTING O	FFICE: 1974-635-043/22	,		
		j (1		

,

÷

EARTH RESOURCES

A Continuing Bibliography With Indexes

Issue 1

A selection of annotated references to unclassified reports and journal articles that were introduced into the NASA scientific and technical information system and announced between January 1974 and March 1974 in

- Scientific and Technical Aerospace Reports (STAR)
- International Aerospace Abstracts (IAA).



Scientific and Technical Information Office OFFICE OF TECHNOLOGY UTILIZATION NATIONAL AERONAUTICS AND SPACE ADMINISTRATION Washington, D.C.

-ij



This Supplement is available from the National Technical Information Service (NTIS), Springfield, Virginia 22151, for \$4.00. For copies mailed to addresses outside the United States, add \$2.50 per copy for handling and postage.

INTRODUCTION

The technical literature described in this continuing bibliography may be helpful to researchers in numerous disciplines such as agriculture and forestry, geography and cartography, geology and mining, oceanography and fishing, environmental control, and many others. Until recently it was impossible for anyone to examine more than a minute fraction of the earth's surface continuously. Now vast areas can be observed synoptically, and changes noted in both the earth's lands and waters, by sensing instrumentation on orbiting spacecraft or on aircraft.

This literature survey lists 616 reports, articles, and other documents announced between January and March 1974 in Scientific and Technical Aerospace Reports (STAR), and International Aerospace Abstracts (IAA).

The coverage includes documents related to the identification and evaluation by means of sensors in spacecraft and aircraft of vegetation, minerals, and other natural resources, and the techniques and potentialities of surveying and keeping up-to-date inventories of such riches. It encompasses studies of such natural phenomena as earthquakes, volcanoes, ocean currents, and magnetic fields; and such cultural phenomena as cities, transportation networks, and irrigation systems. Descriptions of the components and use of remote sensing and geophysical instrumentation, their subsystems, observational procedures, signature and analyses and interpretive techniques for gathering data are also included. All reports generated under NASA's Earth Resources Survey Program for the time period covered in this bibliography will also be included. The bibliography does not contain citations to documents dealing mainly with satellites or satellite equipment used in navigation or communication_systems, nor with instrumentation not used aboard aerospace vehicles.

The selected items are grouped in nine categories. These are listed in the Table of Contents with notes regarding the scope of each category. These categories were especially chosen for this publication, and differ from those found in *STAR* and *IAA*.

Each entry consists of a standard bibliographic citation accompanied by an abstract. The citations and abstracts are reproduced exactly as they appeared originally in STAR, or IAA, including the original accession numbers from the respective announcement journals. This procedure, which saves time and money, accounts for the variation in citation appearance.

Under each of the nine categories, the entries are presented in one of two groups that appear in the following order:

IAA entries identified by accession number series A 74-10,000 in ascending accession number order.

STAR entries identified by accession number series N74-10,000 in ascending accession number order:

After the abstract section, there are five indexes:

subject, personal author, corporate source, contract number and report/accession number.

AVAILABILITY OF CITED PUBLICATIONS

IAA ENTRIES (A74-10000 Series)

All publications abstracted in this Section are available from the Technical Information Service. American Institute of Aeronautics and Astronautics, Inc., (AIAA), as follows Paper copies are available at \$5.00 per document up to a maximum of 20 pages. The charge for each additional page is 25 cents. Microfiche ⁽¹⁾ are available at the rate of \$1.00 per microfiche for documents identified by the # symbol following the accession number. A number of publications, because of their special characteristics, are available only for reference in the AIAA Technical Information Service Library. Minimum airmail postage to foreign countries is \$1.00. Please refer to the accession number, e.g., A74-11072, when requesting publications.

STAR ENTRIES (N74-10000 Series)

A source from which a publication abstracted in this Section is available to the public is ordinarily given on the last line of the citation, e.g., Avail. NTIS. The following are the most commonly indicated sources (full addresses of these organizations are listed at the end of this introduction).

Avail: NTIS. Sold by the National Technical Information Service at the price shown in the citation. If no price is shown in a current STAR citation, it may be ascertained by referring to Government Reports Announcements or to NTIS. Beginning with documents announced in Issue 21, 1973, "stocked" reports, such as printed NASA reports are priced on a step schedule ranging irregularly from \$2.75 for a 1-to-25 page report to \$10.75 for 576 to 600 pages, plus \$2.00 for each additional 100-page increment. Demand print reports (those for which a facsimile reproduction will be made to fill orders) are priced at \$3.00 for the first 20 pages plus 25 cents for each five pages or portions thereof. These prices are not applied retroactively; i.e., reports previously announced at a certain price continue to be sold at that price. If "Avail: NTIS" without a price appeared in the citation of a NASA report (asterisked) it is sold at \$3.00 whether printed copy or facsimile is supplied. Because of price changes and possible surcharges, it is recommended that for any document announced in STAR before July 1970, NTIS be queried as to the price. Document prices are subject to change without notice. See "Avail: SOD" below for documents available from both the Superintendent of Documents and NTIS. Microfiche. Microfiche is available from NTIS at a standard price of \$1.45

(regardless of age) for those documents identified by the # sign following the accession number (e.g., N74-10036#) and having an NTIS availability shown in the citation. Standing orders for microfiche of (1) the full collection of NTIS-available documents announced in *STAR* with the # symbol, (2) NASA reports only (identified by an asterisk (*)), (3) NASA-accessioned non-NASA reports only (for those who wish to maintain an integrated microfiche file of aerospace documents by the "N" accession number), or (4) any of these classes within one or more *STAR* categories, also may be placed with NTIS at greatly reduced prices per title (e.g., 45 cents) over individual requests. Inquiries concerning NTIS Selective Categories

⁽¹⁾ A microfiche is a transparent sheet of film, 105 x 148 mm in size, containing as many as 60 to 98 pages of information reduced to micro images (not to exceed 24:1 reduction).

in Microfiche should be addressed to the Subscription Unit, National Technical Information Service.

Deposit Accounts and Customers Outside U.S. NTIS encourages its customers to open deposit accounts to facilitate the purchase of its documents now that prices vary so greatly.

NTIS customers outside the United States are reminded that they should add the following handling and postage charges to the standard or announced prices: hard (paper) copy, \$2.50 each document; microfiche, \$1.50 each document. For subscribers outside the United States who receive microfiche through the Selective Categories in Microfiche program, NTIS will add 15 cents for each title shipped.

- Avail: SOD (or GPO). Sold by the Superintendent of Documents, U.S. Government Printing Office, in hard copy. The price is given following the availability line. (An order received by NTIS for one of these documents will be filled at the SOD price if hard copy is requested. NTIS will also fill microfiche requests, at the standard \$1.45 price, for those documents identified by a #symbol.)
- Avail: NASA Public Document Rooms. Documents so indicated may be examined at or purchased from the National Aeronautics and Space Administration, Public Documents Room (Room 126), 600 Independence Ave., S.W., Washington, D.C. 20546, or public document rooms located at each of the NASA research centers, the Mississippi Test Facility, and the NASA Pasadena Office at the Jet Propulsion Laboratory.
- Avail: NASA Scientific and Technical Information Office. Documents with this availability are usually news releases or informational brochures available without charge in paper copy.
- Avail: AEC Depository Libraries. Organizations in U.S. cities and abroad that maintain collections of U.S. Atomic Energy Commission reports, usually in microfiche form, are listed in *Nuclear Science Abstracts*. Services available from the USAEC and its depositories are described in a booklet, *Science Information Available from the Atomic Energy Commission* (TID-4550), which may be obtained without charge from the USAEC Technical Information Center.
- Avail: Univ. Microfilms. Documents so indicated are dissertations selected from *Dissertation Abstracts*, and are sold by University Microfilms as xerographic copy (HC) at \$10.00 each and microfilm at \$4.00 each, regardless of the length of the manuscript. Handling and shipping charges are additional. All requests should cite the author and the Order Number as they appear in the citation.
- Avail: HMSO. Publications of Her Majesty's Stationery Office are sold in the U.S. by Pendragon House, Inc., (PHI), Redwood City, California. The U.S. price (including a service charge) is given, or a conversion table may be obtained from PHI.
- Avail: BLL (formerly NLL): British Library Lending Division, Boston Spa, Wetherby, Yorkshire, England. Photocopies available from this organization at the price shown (If none is given, inquiry should be addressed to BLL).
- Avail: ZLDI. Sold by the Zentralstelle für Luftfahrtdokumentation und -Information, Munich, Federal Republic of Germany, at the price shown in deutschmarks (DM).
- Avail: Issuing Activity, or Corporate Author, or no indication of availability: Inquiries as to the availability of these documents should be addressed to the organization shown in the citation as the corporate author of the document.
- Avail: U.S. Patent Office. Sold by Commissioner of Patents, U.S. Patent Office, at the standard price of \$.50 each, postage free.
- Other availabilities: If the publication is available from a source other than the above, the publisher and his address will be displayed entirely on the availability line or in combination with the corporate author line.

GENERAL AVAILABILITY

All publications abstracted in this bibliography are available to the public through the sources as indicated in the *STAR Entries* and *IAA Entries* sections. It is suggested that the bibliography user contact his own library or other local libraries prior to ordering any publication inasmuch as many of the documents have been widely distributed by the issuing agencies, especially NASA. A listing of public collections of NASA documents is included on the inside back cover.

ADDRESSES OF ORGANIZATIONS

American Institute of Aeronautics and Astronautics Technical Information Service 750 Third Ave, New York, N.Y. 10017

British Library Lending Division, Boston Spa, Wetherby, Yorkshire, England

Commissioner of Patents U.S. Patent Office Washington, D.C. 20231

Engineering Sciences Data Unit Ltd. 251–259 Regent Street London W1R 7AD, England

ESRO/ELDO Space Documentation Service European Space Research Organization 114, av. Charles de Gaulle 92-Neuilly-sur-Seine, France

Her Majesty's Stationery Office P.O. Box 569, S.E. † London, England

NASA Scientific and Technical Information Facility P.O. Box 33 College Park, Maryland 20740

National Aeronautics and Space Administration Scientific and Technical Information Office (KSI) Washington, D.C. 20546 National Technical Information Service Springfield, Virginia 22151

Pendragon House, Inc. 899 Broadway Avenue Redwood City, California 94063

Superintendent of Documents U.S. Government Printing Office Washington, D.C. 20402

University Microfilms, Inc. A Xerox Company 300 North Zeeb Road Ann Arbor, Michigan 48106

University Microfilms, Inc. Tylers Green London, England

U.S. Atomic Energy Commission Technical Information Center P.O. Box 62 Oak Ridge, Tennessee 37830

Zentralstelle für Luftfahrtdokumentation und-Information 8 München 86 Postfach 880 Federal Republic of Germany

TABLE OF CONTENTS

.


Subject Categories

Abstracts in this Bibliography are grouped under the following categories:		<i>page∶</i>
01	AGRICULTURE AND FORESTRY Includes crop forecasts, crop signature analysis, soil identification, disease detection, harvest estimates, range resources, timber inventory, forest fire detection, and wildlife migration patterns.	1
02	ENVIRONMENTAL CHANGES AND CULTURAL RESOURCES Includes land use analysis, urban and metropolitan studies, environmental impact, air and water pollution, geographic information systems, and geo-	
	graphic analysis.	11
03	GEODESY AND CARTOGRAPHY Includes mapping and topography.	21
04	GEOLOGY AND MINERAL RESOURCES Includes mineral deposits, petroleum deposits, spectral properties of rocks, geological exploration, and lithology.	27
05	OCEANOGRAPHY AND MARINE RESOURCES Includes sea-surface temperature, ocean bottom surveying imagery, drift rates, sea ice and icebergs, sea state, fish location.	37
06	HYDROLOGY AND WATER MANAGEMENT	
	Includes snow cover and water runoff in rivers and glaciers, saline intru- sion, drainage analysis, geomorphology of river basins, land uses, and estuarine studies.	47
07	DATA PROCESSING AND DISTRIBUTION SYSTEMS	
	Includes film processing, computer technology, satellite and aircraft hard- ware, and imagery.	57
08	INSTRUMENTATION AND SENSORS Includes data acquisition and camera systems and remote sensors.	67
09	GENERAL Includes economic analysis.	79

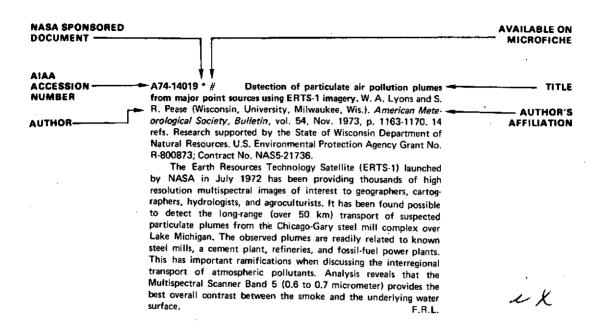
.

SUBJECT INDEX	A-1
PERSONAL AUTHOR INDEX	B-1
CORPORATE SOURCE INDEX	C-1
CONTRACT NUMBER INDEX.	D-1
REPORT/ACCESSION NUMBER INDEX	E-1

TYPICAL CITATION AND ABSTRACT FROM STAR



TYPICAL CITATION AND ABSTRACT FROM /AA



, .



EARTH RESOURCES

A Continuing Bibliography (Issue 1)

JUNE 1974

01 AGRICULTURE AND FORESTRY

Includes crop forecasts, crop signature analysis, soil identification, disease detection, harvest estimates, range resources, timber inventory, forest fire detection, and wildlife migration patterns.

A74-12784 Hot spot determination. G. R. Heath (Lockheed Electronics Co., Inc., Houston, Tex.). *Photogrammetric Engineering*, vol. 39, Nov. 1973, p. 1205-1214. 7 refs.

A procedure is proposed for determining hot spots in photographic surveys of forested areas. The procedure is applied to 30 deg latitude areas but can be modified easily for application at other fatitudes. A table and graphs for hot-spot-free times are given to facilitate photographic mission planning. Directions are given for computing permissible amounts of hot spotting on photographs. V.Z.

A74-12957 Traditional research and teledetection at the National Institute of Agronomic Research (Recherches traditionnelles et télédétection à l'Institut National de la Recherche Agronomique). C. Goillot (Ministère de l'Agriculture et du Développement Rural, Paris, France). La Recherche Spatiale, vol. 12, Sept.-Oct. 1973 p. 21-24. In French.

The basic objective of INRA (Institut National de la Recherche Agronomique) is to ensure the promotion of productivity within agricultural exploitations. The subject is divided into three perspectives: inventory, surveillance, and management. It is known that electromagnetic radiations, to which teledetection makes the greatest appeal, interact universally with matter as a function of its nature, texture, and structure. It is shown that traditional research and teledetection complement each other, but are not interchangeable. Conjointly, they should supply the overall information necessary to the good management of the environment up to the planetary scale, thanks to terrestrial resources satellites. F.R.L.

A74-14481 Plant size, leaf structure, spectra, and chlorophyll content of normal and chlorotic sorghum plants and correlations with density readings from aerial, infrared color, positive film transparencies. H. W. Gausman, R. Cardenas, and A. H. Gerbermann (U.S. Department of Agriculture, Agricultural Research Service, Weslaco, Tex.). In: American Society of Photogrammetry, Annual Meeting, 39th, Washington, D.C., March 11-16, 1973, Proceedings. Falls Church, Va., American Society of Photogrammetry, 1973, p. 313-320. 14 refs. A74-14482 Color and color variation of a hardwood forest as imaged on color infrared film. J. H. Hansen (Missouri, University, Columbia, Mo.). In: American Society of Photogrammetry, Annual Meeting, 39th, Washington, D.C., March 11-16, 1973, Proceedings.

Falls Church, Va., American Society of Photogrammetry, 1973, p. 321-334. 18 refs. Research supported by the U.S. Department of Agriculture. USDA Project 1670; USDA Project 1650.

Techniques for measuring and methods of describing color and color differences of imaged objects on color transparencies are explained. The measurement of the transmittance of imaged objects is done on a Leitz MPV microscope photometer equipped with an in-line monochromator. From these measurements the internal transmittance of the three dye layers is calculated at 10 nanometer intervals from 380 to 720 nanometers. CIE (Commission Internationale de l'Eclairage) approved methods are used to define the imaged object's color by three approved systems and the paired color differences between all objects are calculated. A multiple comparison test yielded predictions that are correct for 119 out of 120 pairs of comparisons possible for the 16 objects studied on the 1/3,000 scale infrared transparencies. (Author)

A74-14483 A regional approach to wildland resource distributional analysis utilizing high altitude and earth orbital imagery. P. F. Krumpe (California, University, Berkeley, Calif.). In: American Society of Photogrammetry, Annual Meeting, 39th, Washington, D.C., March 11-16, 1973, Proceedings.

Falls Church, Va., American Society of Photogrammetry, 1973, p. 336-371, 17 refs.

A regional description is given of the research area, taking into account location, physiography, geology, hydrology, and precipitation. The vegetation in the area is discussed together with the research objectives, questions of ground data and imagery acquisition, a preliminary imagery interpretation, an initial ERTS-1 regional imagery analysis, a quantitative analysis of ERTS-1 imagery, and a quantitative interpretation test of an ERTS-1 imager. G.R.

A74-14876 ERTS-1 analysis of wildland resources using manual and automatic techniques. P. F. Krumpe, J. D. Nichols, and D. T. Lauer (California, University, Berkeley, Calif.). In: Management and utilization of remote sensing data; Proceedings of the Symposium, Sioux Falls, S. Dak., October 29-November 1, 1973. Falls Church, Va., American Society of Photogrammetry, 1973, p. 50-66.

Review of research results pertaining to analyses of timber, forage, and water resources within the Feather Watershed region using ERTS-1 imagery data. Accuracies, timeliness and costs assoriclated with extracting useful resource data from various types of color composite ERTS-1 imagery are reported. Present utility and limitations of ERTS-1 data are outlined. M.V.E.

Smark

A74-14888 * Automatic information extraction for land use and agricultural applications. A. D. Bond (Computer Sciences Corp., Huntsville, Ala.) and D. T. Thomas (NASA, Marshall Space Flight Center, Computation Laboratory, Huntsville, Ala.). In: Management and utilization of remote sensing data; Proceedings of the Symposium, Sioux Falls, S. Dak., October 29-November 1, 1973. Falls Church, Va., American Society of Photo-

grammetry, 1973, p. 257-267. 9 refs. Description of some current work in interpretation technique development for automatic computer-aided image information extraction related to various application areas, including land use mapping and agricultural survey and monitoring. In particular, the application of a fast template matching algorithm, employing the sequential similarity detection principle, to image registration, linear feature detection, and the extraction and enumeration of scene objects is discussed and illustrated. M.V.E.

A74-14901 The development and implementation of orthophotography as a management tool by the Oregon State Forestry Department. L. W. Aggers (Oregon State, Forestry Dept., Salem, Ore.). In: Management and utilization of remote sensing data; Proceedings of the Symposium, Sioux Falls, S. Dak., October 29.November 1, 1973. Falls Church, Va., American Society of Photogrammetry, 1973, p. 491-500. 8 refs.

A74-14905 Operational uses of satellite data in agriculture. W. C. Draeger and A. S. Benson (California, University, Berkeley, Calif.). In: Management and utilization of remote sensing data; Proceedings of the Symposium, Sioux Falls, S. Dak., October 29-November 1, 1973. Falls Church, Va., American Society of Photogrammetry, 1973. p. 564-572.

If agricultural resource surveys utilizing satellite data are to become operational, increased consideration must be given to the development of data acquisition, analysis, and handling procedures which are specifically suited to large-scale, regional operations. In particular procedures must be developed with the information requirements of prospective user agencies in mind, and investigations must be designed such that a quantitative basis is provided for objective cost-accuracy comparisons of alternative informationgathering and processing systems. (Author)

A74-14906 * Critical land resources inventory using ERTS data. R. W. Kiefer, B. J. Niemann, Jr., D. L. Keyes, E. L. Kuhlmey (Wisconsin, University, Madison, Wis.), and A. H. Miller (Wisconsin State, Planning Office, Wis.). In: Management and utilization of remote sensing data; Proceedings of the Symposium, Sioux Falls, S. Dak., October 29-November 1, 1973. Falls Church, Va., American Society of Photogrammetry, 1973, p. 573-592. 5 refs. Research supported by the Upper Great Lakes Regional Commission and Department of Administration of Wisconsin; Contract No, NAS5-21754.

The State of Wisconsin has embarked on a Critical Resources Information Program aimed at defining, establishing the units of measurement, inventorying, and monitoring natural and cultural spatial resource elements which are of statewide or regional significance. This paper presents the results of using ERTS data to inventory certain significant natural resources, such as agricultural land, forests, surface water and wetlands. Computer-generated spatial and statistical comparisons of resource data derived from conventional sources, RB-57 photographs, and ERTS images of Wisconsin suggest that certain resources can be inventoried and monitored on a statewide basis using ERTS images. Preliminary results of data extraction using ERTS digital tapes are also presented. The interpretation of certain natural and cultural resource information from ERTS images is anticipated to be an operational part of Wisconsin's Critical Resources Information Program. (Author)

A74-14908 * Identification of soil associations in South Dakota on ERTS 1 imagery, F. C. Westin (South Dakota State University, Brookings, S. Dak.). In: Management and utilization of remote sensing data; Proceedings of the Symposium, Sioux Falls, S. Dak., October 29-November 1, 1973. Falls Church, Va., American Society of Photogrammetry, 1973, p. 610-629. 6 refs. Contract No. NAS5-21774.

Soil association maps show the spatial relationships of land units developed in unique climatic, geologic, and topographic environments, and having characteristic slopes, soil depths, textures, available water capacities, permeabilities, and the like. From these characteristics of the soil, broad interpretations can be made such as how the soil is suited for various agronomic and engineering uses. ERTS-1 imagery was found to be a useful tool in the identification of soil associations since it provides a synoptic view of an 8 million acre scene, which is large enough so that the effect can be seen on soils of climate, topography, and geology. A regional view also allows soil associations to be observed over most, if not all, of their extent. This aids in selecting typical sampling sites and provides a check on the homogeneity of the associations. (Author)

A74-16988 Survey of radio frequency techniques for teledetection of soil moisture. M. A. K. Hamid (Manitoba, University, Winnipeg, Manitoba, Canada). *Journal of Microwave Power*, vol. 8, Nov. 1973, p. 217-225. 35 refs. National Research Council of Canada Grant No. A-3326; Defence Research Board of Canada Grant No. 3801-42.

The paper outlines the principles of operation of contact and noncontact methods as well as recent development in radio frequency techniques for detection of soild moisture content. In the case of noncontact techniques, emphasis is placed on the interaction between measurement quantities which introduces ambiguities and limits the skin depth and overall progress in this area. Attention is also focussed on the effectiveness of contact methods employing immersion type sensors operating in the time or frequency domain, as well as the potential of hybrid techniques employing beacons interrogated by remote sensors during data reconnaissance missions. (Author)

A74-17488 Moisture dependency of radar backscatter from irrigated and non-irrigated fields at 400 MHz and 13.3 GHz. F. M. Dickey, C. King, J. C. Holtzman, and R. K. Moore (Center for Research, Inc., Lawrence, Kan.). *IEEE Transactions on Geoscience Electronics*, vol. GE-12, Jan. 1974, p. 19-22.

Scattered 2.25 cm radar signals from an agricultural area have been found to increase 5-7 dB at angles within 45 deg of vertical as the radar flies from dry to irrigated parts of the same field. Indications at 75 cm are that similar effects occur, but the results are less clear because of instrumental geometry. This result was the fortuitous consequence of an overflight by the NASA/MSC earth resources aircraft at a time when a group of fields was in the process of receiving irrigation water, so that the same field contained both dry and wet soil areas. Implications for use of radar as a sensor of agricultural areas are that determining soil moisture requires incidence under 45 deg and avoiding soil moisture effects requires incidence beyond 45 deg, at least for the low vegetation in the sample fields. (Author)

A74-17560 Mapping soil associations using ERTS MSS data. J. E. Cipre (Purdue University, West Lafayette, Ind.). In: Machine processing of remotely sensed data; Proceedings of the Conference, West Lafayette, Ind., October 16-18, 1973.

New York, Institute of Electrical and Electronics Engineers, Inc., 1973, p. 3A-1 to 3A-10. 10 refs.

Multispectral imagery from ERTS was compared to a soil association map of Tippecanoe County, Indiana, based on a conventional field survey. Three methods of processing single and multiple wavelength bands were applied to imagery collected on three dates. Correction of geometric distortions in computerprocessed imagery was investigated. Four to six groupings of soil associations could be delineated on ERTS imagery. Some associations were more readily delineated using visible wavelengths, some more readily delineated using infrared wavelengths. In general, MSS band 7 was found to give more soils information than MSS band 5. Imagery of single wavelength bands displayed on a television type display system gave greater contrast than photographically processed imagery. Computer processing and display of information from multiple bands is believed to be superior to using single ERTS bands. The present study failed to confirm this hypothesis, primarily because of the combinations of overpass dates, processing methods, and display methods. Computer compatible multispectral data which had geometric distortions removed was superior to distorted data.

(Author)

A74-17561 * Analysis of remotely sensed data for detecting soil limitations, L. A. Benson, C. J. Frazee, and F. A. Waltz (South Dakota State University, Brookings, S.D.). In: Machine processing of remotely sensed data; Proceedings of the Conference, West Lafayette, Ind., October 16-18, 1973. New York, Institute of Electrical and Electronics Engineers, Inc., 1973, p. 3A-11 to 3A-19. 5 refs. Grant No. NGL-42-003-007.

During 1971 and 1972 a detailed study was conducted on a fallow field in the proposed Oahe Irrigation Project to determine the relationship between the tonal variation observed on aerial photographs and the properties of eroded soil. Correlation and regression analysis of digitized, multiemulsion, color infrared film (2443) data and detailed field data revealed a highly significant correlation between film transmittance and several soil properties indicative of the erosion limitation. Computer classification of the multiemulsion film data resulted in maps portraying the eroded soil and the normal soil. Both correlation and computer classification results were best using the reflectance data from the red spectral band. The results showed film transmittance was actually measuring the reflectivity of the soil surface which was increased by the incorporation of the light colored, calcareous parent material exposed by erosion or tillage on (Author) soils with thin surface horizons.

A74-17563 Computerized interpretation of ERTS data for forest management. L. Kirvida (Honeywell, Inc., Systems and Research Div., Minneapolis, Minn.). In: Machine processing of remotely sensed data; Proceedings of the Conference, West Lafayette, Ind., October 16-18, 1973. New York, Institute of Electrical and Electronics Engineers, Inc., 1973, p. 3A-35 to 3A-41.

Multispectral and spatial features are evaluated for automatic delineation of forest and associated land types. The principal components algorithm was used for determining the efficacy of multispectral bands in making class separations. Four spatial algorithms were evaluated for texture measurements. A thematic map was generated using four multispectral bands as features. Clusters were also used for generating a thematic map. (Author)

A74-17578 * Mechine boundary finding and sample classification of remotely sensed agricultural data. J. N. Gupta, R. L. Kettig, D. A. Landgrebe, and P. A. Wintz (Purdue University, West Lafayette, Ind.). In: Machine processing of remotely sensed data; Proceedings of the Conference, West Lafayette, Ind., October 16-18, 1973. New York, Institute of Electrical and Electronics Engineers, Inc., 1973, p. 48-25 to 48-35. 15 refs. Grants No. NGL-15-005-112; No. NGR-15-005-152.

A method based on the use of spectral variations in combination with spatial variations is developed for automatic boundary finding and sample classification of remotely sensed multispectral data. Preliminary applications of the method to agricultural data show significant improvements in accuracy as compared to the use of spectral data alone. V.P.

A74-18577 * Plant size, etc., and aerial films. H. Gausman, R. Cardenas, and A. H. Gerbermann (U.S. Department of Agriculture, Weslaco, Tex.). Photogrammetric Engineering, vol. 40, Jan. --- 1974, p. 61-65, 67, 14 refs. NASA-supported research. NASA Order R-09-038-002.

Chlorophyll concentration of chlorotic leaves, expressed as milligrams of chlorophyll per cubic centimeter of leaf volume, was positively correlated to film density readings. Images on the film became darker as chlorophyll concentration increased. Plant size was not related to density readings. M.V.E.

A74-18578 Are reforestation surveys with aerial photographs practical. D. A. Bernstein (U.S. Forest Service, Portland, Ore.). Photogrammetric Engineering, vol. 40, Jan. 1974, p. 69-73.

The possibilities of making tree counts in young forest plantations on large-scale aerial photos were tested. Interpretation was made on both color and black-and-white prints produced by the Aeronegative system. Photographs were taken with a 12-inch focal-length camera at scales of 1:1000 and 1:500. Results indicated, as far as the techniques and equipment of this test are concerned, that tree counts on aerial photos were not sufficiently accurate to be useful. Results did not improve with increased scale or the use of color instead of black-and-white. (Author)

A74-18581 Interpretation of soils. K. R. Piech and J. E. Walker (Calspan Corp., Buffalo, N.Y.). (American Society of Photogrammetry, Annual Convention, Washington, D.C., Mar. 12-17, 1972.) Photogrammetric Engineering, vol. 40, Jan. 1974, p. 87-94. 10 refs. Research supported by the Calspan Corp. and U.S. Navy.

It is shown that conventional photointerpretation techniques, such as land-form analyses, can be usefully supplemented by photometric information extracted from color imagery through photometric ratio analyses. The aerial camera can be used as a photometer, and the resulting photometric data can be related to terrain physical properties. M.V.E.

A74-18660 # Remote sensing and agricultural productivity. R. A. Phelps (Anderson Clayton and Co., Houston, Tex.). American Institute of Aeronautics and Astronautics, Annual Meeting and Technical Display, 10th, Washington, D.C., Jan. 28-30, 1974, Paper 74-252. 3 p. Members, \$1.50; nonmembers, \$2.00.

Review of a 1971 remote sensing project designed to cope with a severe insect and fungus infestation of cotton in the Western United States, whose encouraging results led to application of remote sensing to the improvement of the productivity of several types of large-acreage crops. Successes and failures of these ventures are summarized, and the practical application of aircraft, spacecraft, and setellite color infrared imagery to both unusual and routine agricultural operations is described. Encountered problems and future needs are pointed out. M.V.E.

A74-19022 * Remote sensing of soil moisture with microwave radiometers. T. Schmugge, P. Gloersen, T. Wilheit, and F. Geiger (NASA, Goddard Space Flight Center, Greenbelt, Md.). Journal of Geophysical Research, vol. 79, Jan. 10, 1974, p. 317-323. 13 refs.

Microwave radiometry has been used for the remote sensing of soil moisture in a series of aircraft flights over an agricultural test area in the vicinity of Phoenix, Arizona. The radiometers covered the wavelength range 0.8-21 cm, Ground truth in the form of gravimetric measurements of the soil moisture in the top 15 cm were obtained for 200 fields at this site. The results indicate that it is possible to monitor moisture variations with airborne radiometers. The emission is a function of the radiometer wavelength and the distribution of the moisture in the soil. At a wavelength of 1.55 cm there is little or no variation in the emission for soil moisture values below 10 or 15% moisture content by weight. Above this value, there is a linear decrease in the emission with a slope of approximately 3 K for each percentage point increase in soil moisture. (Author) N74-10347*# Alaska Univ., Fairbanks, Cooperative Wildlife Research Unit.

APPLICATION OF ERTS-1 IMAGERY TO THE STUDY OF CARIBOU MOVEMENTS AND WINTER DISPERSAL IN BELATION TO PREVAILING SNOWCOVER Bimonthly **Progress Report**

Peter C. Lent, Principal Investigator 30 Sep. 1973 3 n FRTS

(Contract NAS5-21833)

(E73-11087: NASA-CR-135555) Avail: NTIS HC \$3.00 CSCL nec

N74-10349*# Pacific Southwest Forest and Range Experiment

Station, Berkeley, Calif. INVENTORY OF FOREST AND RANGELAND RESOURCES. INCLUDING FOREST STRESS Monthly Progress Report, 16 Sen. - 15 Oct. 1973

Robert C. Heller, Robert C. Aldrich, Frederick P. Weber, and Richard S. Driscoll, Principal Investigators 16 Oct. 1973 9 p EREP

(NASA Order T-4106-B)

(E73-11166; NASA-CR-135767; MPR-6) Avail: NTIS HC \$3.00 CSCL 02F

N74-10361*# Agricultural Research Service, Weslaco, Tex. SPECTRAL SURVEY OF IRRIGATED REGION CORPS AND SOILS Annual Report, 1 Oct. 1970 - 30 Sep. 1971

3D Sep. 1971 262 p refs Original contains color illustrations (NASA Order R-09-038-002)

(NASA-CR-125195) Avail: NTIS HC \$15.25 CSCL OBG

The applications of remote sensing techniques to spectral surveys of irrigation, crops, and soils are reported. Topics discussed include: (1) canopy temperature as an indication of plant water stress, (2) temperature of soils and of crop canopies differing in water conditions, (3) ERTS project, (4) spectrum matching and pattern recognitation. (5) photographic procedures and interpretation, (6) interaction of light with plants, and (7) plant physiological and histological factors. FOS

N74-11135 Pennsylvania State Univ., University Park. APPLICATION OF MULTISPECTRAL REMOTE SENSING AND SPECTRAL REFLECTANCE PATTERNS TO SOIL SURVEY RESEARCH Ph.D. Thesis Harold Lynn Mathews 1972 119 p

Avail: Univ. Microfilms Order No. 73-14022

Spectral reflectance curves of selected soil characterization samples and standard clay minerals were studied over the wavelength interval 0.5 to 2.6 microns. Results reported include reflectance data from three Hagerstown profiles and the Ap horizons of a Barks, Penn, and Ellery profile. Hagerstown soils are developed from limestone: while the Berks, Penn, and Ellery are developed from shale, sandstone, and glacial till respectively. Spectral curves for standard clay mineral samples of nontronite. kaolinite, and illite were also studied. Spectral reflectance data indicate that clay type and the amount of organic matter, Fe2O3, and silt influence the intensity of energy reflected by soils in the 0.5 to 2.6 micron range. High contents of organic matter and Fe2O3 reduced reflectance intensity in the 0.5 to 1.2 micron range, while clay type influenced curve shape and intensity over the entire range studied. For the Hagerstown profiles, silt is highly correlated with percent reflectance in the 0.8 to 2.5 micron range. Dissert Abstr.

N74-11164*# Idaho Univ., Moscow. Coll. of Forestry, Wildlife and Range Sciences.

APPLICATION OF REMOTE SENSING IN THE STUDY OF VEGETATION AND SOILS IN IDAHO

E. W. Tisdala, Principal Investigator 5 Nov. 1973 1 p ref ERTS

(Contract NAS5-21850)

(E74-10016; NASA-CR-135857) Avail: NTIS HC \$3.00 CSCL 08M

N74-11155*# Iowa State Univ. of Science and Technology Ames, Iowa Agriculture Experimental Station.

REMOTE SENSING IN IOWA AGRICULTURE Progress Report, period ending 31 Oct. 1973

John-P. Mahlstede, Principal Investigator and R. E. Carlson, 9, Nov. 1973 3 p ERTS (Contract NAS5-21839)

(E74-10020: NASA-CR-135861) Avail: NTIS HC \$3.00 CSCL 02B

The author has identified the following significant results. Results include the estimation of forested and crop vegetation acreages using the ERTS-1 imagery. The methods used to achieve these estimates still require refinement, but the results appear promising. Practical applications would be directed toward achieving current land use inventories of these natural resources. This data is presently collected by sampling type surveys, if ERTS-1 can observe this and area estimates can be determined accurately, then a step forward has been achieved. Cost benefit relationship will have to be favorable. Problems still exist in these estimation techniques due to the diversity of the scene observed in the ERTS-1 imagery covering other part of lows. This is due to influence of topography and soils upon the adaptability of the vegetation to specific areas of the state. The state mosaic produced from ERTS-1 imagery shows these patterns very well. Research directed to acreage estimates is continuing.

N74-11164*# Naval Research Lab., Washington, D.C. TERRAIN PROPERTIES AND TOPOGRAPHY FROM SKYLAB ALTIMETRY Monthly Progress Report, Sep. 1973

Allan Shapiro, Principal Investigator 26 Oct. 1973 1 p EREP (NASA Order T-4716-B)

(F74-10043: NASA-CR-135884) Avail: NTIS HC \$3.00 CSCL 08E

N74-11165*# Agricultural Research Service, Weslaco, Tex. REFLECTANCE OF VEGETATION, SOIL, AND WATER Progress Report, 19 Aug. - 19 Oct. 1973 Craig L. Wiegand, Principal Investigator 5 Nov. 1973 7 p

ERTS

(NASA Order S-70251-AG)

(E74-10044: NASA-CR-135885: PR-5) Avail: NTIS HC \$3.00 CSCL 20F

The author has identified the following significant results. A study was conducted in a 340-acre (139 hectares) field of grain sorghum (Sorghum bicolor (L.) Moench) to determine if multispectral date from ERTS-1 could be used to detect differences in chlorophyll concentration between iron-deficient (chlorotic) and apparently normal (green) grain sorghum. Chlorotic sorghum areas 2.8 acres (1.1 hectares) or larger in size were identified on a computer printout of band 5 data which contains the chlorophyll absorption band at the 0.65 micron wavelength, ERTS resolution is sufficient for practical applications in detecting iron-deficient sorghum in otherwise uniform fields. The first classification map of the study county has been produced. Vegetation (crops), rangeland, bare soil, water, and an undefined (all other) category occupied 15.2, 45.0, 19.1, 0.02, and 20.6% of the land area. respectively.

N74-11173*# Agricultural Research Service, Weslaco, Tex. IRRIGATION SCHEDULING, FREEZE WARNING AND SOIL SALINITY DETECTING Monthly Progress Report, Sep. - Oct. 1973

Craig L. Wiegand, Principal Investigator 5 Nov. 1973 2 p EREP

(NASA Order T-4105-B)

(E74-10052; NASA-CR-135893; MPR-4) Avail: NTIS HC \$3.00 CSCL 08M

N74-11181*# Michigan State Univ., East Lansing. INVESTIGATION OF SKYLAB DATA Monthly Plans and Progress Report, Oct. 1973

Lester V. Manderscheid, Principal Investigator Oct. 1973 2 p. EREP

(Contract NAS9-13332)

(E74-10060; NASA-CR-135960) Avail: NTIS HC \$3.00 CSCL 058

N74-11191*# Kanses Univ. Center for Research, Inc., Lawrence. Atmospheric Science Lab.

DETECTION OF MOISTURE AND MOISTURE RELATED PHENOMENA FROM SKYLAB Monthly Progress Report, Oct. 1973

Joe R. Eagleman, Ernest C. Pogge, Richard K. Moore, Principal Investigators, Norman Hardy, Wen Lin, and Larry League Oct, 1973 44 p. Original contains imagery. Original photography may be purchased from the EROS Data Center, 10th and Dakota Avenue, Sioux Falls; St. D., 57198 EREP

(Contract NAS9-13273)

(E74-10077: NASA-CR-135812) Avail: NTIS HC \$4.25 CSCL 08H

The author has identified the following significant results. This is a preliminary report on the ability to detect soil moisture variation from the two different sensors on board Skylab. Initial investigations of \$190A and \$194 Skylab data and ground truth has indicated the following significant results. (1) There was a decrease in SI94 antenna temperature from NW to SE across the Texas test site. (2) Soil moisture increases were measured from NW to SE across the test site. (3) There was a general increase in precipitation distribution and radar echoes from NW to SE across the site for the few days prior to measurements. This was consistent with the soil moisture measurements and aives more complete coverage of the site. (4) There are distinct variations in soil textures over the test site. This affects the moisture holding capacity of soils and must be considered. (5) Strong correlation coefficients were obtained between \$194 antenna temperature and soil moisutre content. As the antenna temperature decreases soil moisture increases. (6) The SI94 antenna temperature correlated best with soil mositure content in the upper two inches of the soil. A correlation coefficient of .988 was obtained. (7) SI90A photographs in the red-infrared region were shown to be useful for identification of Abilane clay loam and for determining the distribution of this soil type.

N74-11200*# Arizona Univ., Tucson, Dept. of Biologicel Sciences. DETERMINATION OF SPECIES Progress Report

C. H. Lowe, Principal Investigator and D. Slaymaker 7 Nov. 1973 1 p ERTS (Contract NAS5-21819)

(E74-10089; NASA-CR-136001; PR-5) Avail: NTIS HC \$3.00 CSCL 08F

N74-12112*# Bureau of Sport Fisheries and Wildlife, Jamestown, N.D. Northern Prairie Wildlife Research Center.

UTILIZATION OF SKYLAB (EREP) SYSTEM FOR APPRAIS-ING CHANGES IN CONTINENTAL MIGRATORY BIRD HABITAT Monthly_Progress_Report, Nov. 1973

Harvey K. Nelson and Edgar A. Work, Jr., Principal Investigators (Environ, Res. Inst. of Mich.) 30 Nov. 1973 2 p EREP (NASA Order T-4114-B)

(E74-10009; NASA-CR-135850) Avail: NTIS HC \$3.00 CSCL 08C

N74-12117*# California Univ., Riverside. Citrus Research Center/Agricultural Experiment Station.

EVALUATION OF REMOTE SENSING IN CONTROL OF PINK BOLLWORM IN COTTON Final Draft Report, Jul. 1972 -Oct. 1973

Lowell N. Lewis, Principal Investigator and Virginia B. Coleman 30 Nov. 1973 25 p ERTS (Contract NAS5-21771)

(E74-10026; NASA-CR-135867) Avail: NTIS HC \$3.25 CSCL 06C

The author has identified the following significant results. The main objective is to evaluate the use of a satellite in monitoring the cotton production regulation program of the State of California as an aid in controlling pink bollworm infestation in the southern deserts of California. Color combined images of ERTS-1 multispectral images simulating color infrared are being used for crop identification. The status of each field (i.e., crop, bare, harvested, wet, plowed) is mapped from the imagery and is then compared to ground survey information taken at the time of ERTS-1 overflights. A computer analysis has been performed to compare field and satellite data to a crop calendar. Correlation to data has been 97% for field condition. Actual crop identification varies; cotton identification is only 63% due to lack of full season coverage.

N74-12121*# Pennsylvania State Univ., University Park. Office for Remote Sensing of Earth Resources (ORSER).

AGRICULTURAL LAND USE MAPPING Interim Report

George J. McMurtry, Gary W. Petersen, Principal Investigators, and A. D. Wilson May 1973 26 p ERTS (Contract NAS5-23133)

(E74-10032; NASA-CR-135873; ORSER-SSEL-TR-25-73) Avail: NTIS HC \$3.50 CSCL 08B

The author has identified the following significant results. Agricultural areas were selected or analysis in southeastern Pennsylvania, north central Montana, and southern Texas, These three sites represent a broad range of soils, soil parent materials, climate, modes of agricultural operation, crops, and field sizes. In each of these three sites, ERTS-1 digital data were processed to determine the feasibility of automatically mapping agricultural land use. In Pennsylvania, forest land, cultivated land, and water were separable within a 25,000 acre area. Four classes of water were also classified and identified, using ground truth. A less complex land use pattern was analyzed in Hill County, Montana. A land use map was prepared shown alternating patterns. of summer fallow and stubble fields. The location of farmsteads could be inferred, along with that of a railroad line. A river and a creek flowing into the river were discernible. Six categories of water, related to sediment content and depth, were defined in the reservoir held by the Fresno dam. These classifications were completed on a 150 square mile area. Analysis of the data from Texas is in its formative stages. A test site has been selected and a brightness map has been produced.

N74-12122*# South Dekote State Univ., Brookings. Remote Sensing Inst.

[USE OF MULTISPECTRAL SYSTEMS TO IDENTIFY FROM REMOTELY SENSED DATA THE PHYSICAL AND THERMAL CHARACTERISTICS OF PLANTS AND SOIL] Monthly Report, period ending 1 Oct. 1973

Victor I. Myers, Principal Investigator 1 Oct, 1973 2 p EREP (Contract NAS9-13337)

(E74-10034; NASA-CR-135875) Avail: NTIS HC \$3.00 CSCL 08M

N74-12127*# Bureau of Sport Fisheries and Wildlife, Jamestown, N.D., Northern Prairie Wildlife Research Center.

APPRAISING CHANGES IN CONTINENTAL MIGRATORY BIRD HABITAT Progress Report, 1 Sep. - 31 Oct. 1973 Harvey K. Nelson, Principal Investigator 1 Nov. 1973 4 p ERTS (NASA Order S-70243-AG-4)

(E74-10039; NASA-CR-135880) Avail: NTIS HC \$3.00 CSCL . 06C

N74-12130*# Bureau of Sport Fisheries and Wildlife, Jamestown, N.D. Northern Prairie Wildlife Research Center. UTILIZATION OF SKYLAB (EREP) SYSTEM FOR APPRAIS-ING CHANGES IN CONTINENTAL MIGRATORY BIRD HABITAT Monthly Progress Report, Oct. 1973 Harvey K. Nelson and Edgar A. Work, Jr., Principal Investigators (Environ. Res. Inst. of Mich.) 19 Oct. 1973 2 p EREP

01 AGRICULTURE AND FORESTRY

(NASA Order T-4114-B) (E74-10063; NASA-CR-135963) Avail: NTIS HC \$3.00 CSCL 06C

N74-12134*# Department of Agriculture, Washington, D.C. Statistical Reporting Service.

CROP IDENTIFICATION AND ACREAGE MEASUREMENT UTILIZING ERTS IMAGERY Progress Report, 20 Aug. -19 Oct. 1973

Donald H VonSteen Principal Investigator 19 Oct. 1973 19 p FRTS

(NASA Order S-70251-AG-3)

(E74-10070; NASA-CR-135819) Avail: NTIS HC \$3.00 CSCL 020

N74-12143* Kansas Univ. Center for Research, Inc., Lawrence. Evapotranspiration Lab.

WHEAT: ITS WATER USE. PRODUCTION AND DISEASE DETECTION AND PREDICTION

Edward T. Kanemasu, Principal Investigator In its Kansas Environ. and Resource Study: A Great Plains Model Oct. 1973 5 p. COTC

(Rept-2263-7) CSCL 02C

The author has identified the following significant results. Ground truth measurements indicate that reflectance ratios of the 545 and 655 mm wavebands provide an index of plant development and possibly physiological stress.

N74-12144* Kansas Univ. Center for Research, Inc., Lawrence. Remote Sensing Lab.

EXTRACTION OF AGRICULTURAL STATISTICS FROM ERTS-A DATA OF KANSAS

Stanley A. Morain, Principal Investigator and Donald L. Williams In its Kansas Environ, and Resource Study: A Great Plains Model Oct. 1973 7 p ERTS

(Rept-2264-7) CSCL 02C

The author has identified the following significant results. Agricultural consultants have expressed substantial interest in work being conducted on center pivot irrigation and have inquired as to how ERTS-1 imagery can be used to aid those in the irrigation field. Results of the land use mapping experiment indicate that ERTS-1 imagery has major potential in regionalization. The ways in which land is utilized within these regions may then be studied more effectively than if no adequate regionalization is avaitable.

N74-12149*# Earth Satellite Corp. Berkeley, Calif. PLAN FOR THE UNIFORM MAPPING OF EARTH RE-SOURCES AND ENVIRONMENTAL COMPLEXES FROM SKYLAB IMAGERY Monthly Plans and Progress Report. 1-31 Oct. 1973

Charles E. Poulton, Principal Investigator 31 Oct. 1973 7 p Original contains color imagery. Original photography may be purchased from the EROS Data Center, 10th and Dakota Avenue, Sioux Falls, S. D. 57198 EREP

(Contract NAS9-13286)

(E74-10095; NASA-CR-136086) Avail: NTIS HC \$3.00 CSCL 088

N74-13026*# Arizona Univ., Tucson.

A STUDY TO EXPLORE THE USE OF REMOTE SENSING TO DETERMINE NATIVE ARID PLANT DISTRIBUTION Progress Report, period ending 15 Oct. 1973

William G. McGinnies, Principal Investigator 15 Oct. 1973 2 p FRTS

(Contract NAS5-21812)

(E74-10099; NASA-CR-136090) Avail: NTIS HC \$3.00 CSCL 08F

N74-13032^{*}# Geological Survey, Tucson, Ariz. DYNAMICS OF DISTRIBUTION AND DENSITY OF PHRE-ATOPHYTES AND OTHER ARID-LAND PLANT COMMUNI-TIES Progress Report, 1 Jan. - 30 Jun. 1973

Raymond M. Turner, Principal Investigator 1 Jul. 1973 22 p refs Original contains imagery. Original photography may be purchased from the EROS Data Center, 10th and Dakota Avenue, Sioux Falls, S. D. 57198 ERTS

(NASA Order S-70243-AG-2)

(E74-10105: NASA-CR-136096) Avail: NTIS, HC \$3.00 CSCL ÓRE

The author has identified the following significant results. Six ERTS-1 images of the Tucson area. Arizona were analyzed to detect seasonal flushes of plant growth. Paired MSS-8 and MSS-5 bulk images were analyzed, using a ratioing technique, on the Electronic Satellite Image Analysis Console at Stanford Research Institute. Because of unique phenology, desert areas, covared only briefly by dense growths of ephemeral plants, are readily discerned. Grassland, evergreen forest, and riparian communities are also uniquely defined by their phenologies. Relatively sterile areas with little or no plant growth are easily discerned as are areas with varying degrees of plant productivity. The ratioing procedure detects plant coverage in excess of a threshold lying between 25% and 50%. The method is flexible and other coverage thresholds can be used.

N74-13038*# Arizona Univ., Tucson, Office of Arid Lands Studies

A STUDY TO EXPLORE THE USE OF ORBITAL REMOTE SENSING TO DETERMINE NATIVE ARID PLANT DISTRIBU-TION Progress Report, period ending 15 Aug. 1973

William G. McGinnies. Edward F. Hease. Principal Investigators. and H. Brad Musick, comp. 15 Aug. 1973 30 p ERTS (Contract NAS5-21812)

(E74-10111: NASA-CR-136102) Avail: NTIS HC \$3.50 CSCL 08F

The author has identified the following significant results. Ground truth spectral signature data for various types of scenes, including ground with and without annuals, and various shrubs, were collected. When these signature data are plotted with infrared (MSS band 6 or 7) reflectivity on one axis and red (MSS band 5) reflectivity on the other axis, clusters of data from the various types of scenes are distinct. This method of expressing spectral signature data appears to be more useful for distinguishing types of scenes than a simple infrared to red reflectivity ration. Large areas of varnished desert pavement are visible and mappable on ERTS-1 and high sititude aircraft imagery. A large scale vegetation pattern was found to be correlated with the presence of the desert pavement. The large scale correlation was used in mapping the vegetation of the area. It was found that a distinctive soil type was associated with the presence of the varnished desert pavement. The high salinity and exchangeable sodium percentage of this soil type provide a basis for the explanation of both the large scale and small scale vegetation pattern.

N74-13039*# Mississippi State Univ., State College, Inst. for Environmental Studies.

APPLICATION OF ERTS-A DATA TO AGRICULTURAL PRACTICES IN THE MISSISSIPPI DELTA REGION Progress Report, period ending 30 Nov. 1973

C. W. Bouchillon, Principal Investigator 5 Dec. 1973 10 p FRIS

(Contract NAS5-21881)

(E74-10112; NASA-CR-136108; PR-5) Avail: NTIS HC \$3.00 CSCL 02C

There are no author-identified significant results in this report.

N74-13040*# Texas A&M Univ., College Station. Remote Sensing Center.

MONITORING THE VERNAL ADVANCEMENT AND **RETROGRADATION (GREEN WAVE EFFECT) OF NATURAL** VEGETATION Progress Report, Apr. - Sep. 1973

John W. Rouse, Jr., Principal Investigator, R. H. Haas, D. W. Deering, and J. A. Schell Oct. 1973 86 p ERTS (Contract NAS5-21857)

(E74-10113: NASA-CR-136103: RSC-1978-2) Avail: NTIS HC \$6:50 CSCL 08F

The author has identified the following significant results. The Great Plains Corridor rangeland project utilizes natural vegetation systems as phenological indicators of seasonal development and climatic effects upon regional growth conditions. A method has been developed for quantitative measurement of vegetation conditions over broad regions using ERTS-1 MSS data. Radiance values recorded in ERTS-1 spectral bands 5 and 7: corrected for sun angle, are used to compute a band ratio parameter which is shown to be correlated with green biomass and vegetation moisture content. This report details the progress being made toward determining factors associated with the transformed vegetation index (TVI) and limitations on the method. During the first year of ERTS-1 operation (cycles 1-20), an average of 50% usable ERTS-1 data was obtained for the ten Great Plains Corridor test sites.

N74-13047*# Alaska Univ., Fairbanks.

APPLICATION OF ERTS-1 IMAGERY TO THE STUDY OF CARIBOU MOVEMENTS AND WINTER DISPERSAL IN RELATION TO PREVAILING SNOWCOVER Bimonthly **Progress Report**

Peter C. Lent, Principal Investigator 30 Nov. 1973 5 p ERTS

(Contract NAS5-21833)

ţ

(E74-10120; NASA-CR-136165; BMPR-8) Avail: NTIS HC \$3.00 CSCL 06C

N74-13060*# Pacific Southwest Forest and Range Experiment Station, Berkeley, Calif.

INVENTORY OF FOREST AND RANGELAND RESOURCES. INCLUDING FOREST STRESS Monthly Progress Report, 16 Nov. - 15 Dec. 1973 Robert C. Heller, Robert C. Aldrich, Frederick P. Weber, and

Richard S. Driscoll, Principal Investigators 22 Dec. 1973 5 p EREP

(NASA Order T-4106-B)

(E74-10123: NASA-CR-136168; MPR-8) Avail[,] NTIS HC \$3.00 CSCL 02F

N74-13052*∦ Purdue Univ., Lafayette, Ind. A STUDY OF THE UTILIZATION OF ERTS-1 DATA FROM THE WABASH RIVER BASIN Bimonthly Progress Report, 1 Sep. - 31 Oct. 1973

David A. Landgrebe, Principal Investigator 31 Oct. 1973 6 p refs FRTS

(Contract NAS5-21773)

(E74-10125; NASA-CR-136170) Avail: NTIS HC \$3.00 CSCL 08B

The author has identified the following significant results. In soil association mapping, computerized analysis of ERTS-1 MSS data has yielded images which will prove useful in the ongoing Cooperative Soil Survey program, involving the Soil Conservation Service of USDA and other state and local agencies. In the present mode of operation, a soil survey for a county may take up to 5 years to be completed. Results indicate that a great deal of soils information can be extracted from ERTS-1 data by computer analysis. This information is expected to be very valuable in the premapping conference phase of a soil survey, resulting in more efficient field operations during the actual mapping. In the earth surface features mapping effort it was found that temporal data improved the classification accuracy of forest classification in Tippecanoe County, Indiana. In water resources study a severe scanner look angle effect was observed in the aircraft scanner data of a test lake which was not present in ERTS-1 data of the same site. This effect was greatly accentuated by surface roughness caused by strong winds. Quantitative evaluation of urban features classification in ERTS-1 data was obtained. An 87.1% test accuracy was obtained for eight categories in Marion County, Indiana.

N74-13054*# Pacific Southwest Forest and Range Experiment Station, Berkeley, Calif.

INVENTORY OF FOREST AND RANGELAND AND DETEC-TION OF FOREST STRESS Progress Report, 1 Sep. - 31 Oct. 1072

Robert C. Heller, Robert C. Aldrich, Frederick P. Weber, and Richard S. Driscoll, Principal Investigators 20 Nov. 1973 15 p FRTS

(NASA Order S-70251-AG)

(E74-10127: NASA-CR-136172: FS-I-6: PR-6) Avail: NTIS HC \$3.00 CSCI 02E

The author has identified the following significant, results. Eucalyptus tree stands killed by low temperatures in December 1972 were outlined by image enhancement of two separate dates of ERTS-1 images (January 22, 1973-I.D. 1183-18175 and April 22, 1973-I.D. 1273-18183). Three stands larger than 500 meters in size were detected very accurately. In Colorado, range and grassland communities were analyzed by visual interpretation of color composite scene I.D. 1028-17135. It was found that mixtures of plant litter, amount and kind of bare soil. and plant foliage cover made classification of grasslands very difficult. Changes in forest land use were detected on areas as small as 5 acres when ERTS-1 color composite scene 1264-15445 (April 13, 1973) was compared with 1966 ASCS index mosaics (scale 1:60.000). Verification of the changes were made from RB-57 underflight CIR transparencies (scale 1:120,000).

N74-13069*# Texas A&M Univ., College Station. Remote Sensing Center

MONITORING THE VERNAL ADVANCEMENT AND RETROGRADATION (GREEN WAVE EFFECT) OF NATURAL VEGETATION Progress Report, 28 Sep. - 27 Nov. 1973 John W. Rouse, Jr., Principal Investigator 27 Nov. 1973 12 p

ERTS

(Contract NAS5-21857)

(E74-10143: NASA-CR-136188: PR-5) Avail NTIS HC \$3.00 CSCL 08F

The author has identified the following significant results. Emphasis has been given to an inventory of land resource types and land use at the ten Great Plains Corridor test sites. A resource and land use classification system was developed which uses available soil survey information and interpretations from NASA obtained high flight aerial photography to locate discrete areas of similar rangeland vegetation. Existing classification systems, even those developed for use with remote sensor data. were found to be inadequate for this project. This system is expected to be of general use for remote sensing related to land use and management. It has specific applicability to any effort aimed at regional use of ERTS-1 MSS digital data products. A preliminary assessment of the relative importance of rangelands in the Great Plains Corridor states indicates that the value of the livestock industry supported by this resource exceeds 23 billion dollars. The development of a Rangeland Feed Conditions index for this region could be used by more than 400.000 farm and ranch operators involved in the production of more than 40% of the nation's beef and much of the country's orain.

N74-13071*# Wyoming Univ., Laramie. Remote Sensing Lab. VEGETATION ANALYSIS IN THE LARAMIE BASIN, WYOMING FROM ERTS-1 IMAGERY Special Report

Michael A. Evans and F. R. Redfern Nov. 1973 54 p. Original contains imagery. Original photography may be purchased from the EROS Data Center, 10th and Dakota Avenue, Sigur Fails, S. D. 57198 ERTS

(Contract NAS5-21799)

(E74-10145: NASA-CR-136190: ERTS-1-573-5) Avail: NTIS HC \$4.75 CSCL 08F

The author has identified the following significant results. The application of ERTS-1 imagery to vegetation mapping and identification was tested and confirmed by field checking. ERTS-1. imagery interpretation and density contour mapping allows definition of minute vegetation features and estimation of

01 AGRICULTURE AND FORESTRY

vegetative biomass and species composition. Large- and small-scale vegetation maps were constructed for test areas in the Leramie Basin and Laramie mountains of Wyoming. Vegetative features reflecting grazing intensity, moisture availability, changes within the growing season, cutting of hay crops, and plant community constituents in forest and grassland are discussed and illustrated. Theoretical considerations of scattering, sun angle, slope, and instrument aperture upon image and map resolution were investigated. Future suggestions for applications of ERTS-1 data to vegetative analysis are included.

N74-14020*# Bureau of Sport Fisheries and Wildlife, Jamestown, N.D. Northern Prairie Wildlife Research Center.

UTILIZATION OF SKYLAB (EREP) SYSTEM FOR APPRAIS-ING CHANGES IN CONTINENTAL MIGRATORY BIRD HABITAT Progress Report, Dec. 1973

Harvey K. Nelson Principal Investigator Dec 1973 2 n FREP

(NASA Order T-4114-B) (E74-10152; NASA-CR-136211) Avail: NTIS HC \$3.00 CSCL 080

N74-14029*# Pacific Southwest Forest and Range Experiment Station, Berkeley, Calif.

INVENTORY OF FOREST AND RANGELAND RESOURCES. INCLUDING FOREST STRESS Monthly Progress Report. 16 Oct. - 15 Nov. 1973

Robert C. Heller, Robert C. Aldrich, Frederick P. Weber, and Richard S. Driscoll, Principal Investigators 27 Nov. 1973 4 p EREP

(NASA Order T-4106-B)

(E74-10161; NASA-CR-136288; MPR-7) Avail: NTIS HC \$3.00 CSCL 02F

N74-14035*# Iowa State Univ. of Science and Technology, Ames, Iowa Agriculture Experiment Station. REMOTE SENSING IN IOWA AGRICULTURE Progress

Report, period ending 31 Dec. 1973 John P. Mahlstede, Principal Investigator, R. E. Carlson, and

Tom E. Fenton 4 Jan. 1974 3 p ERTS

(Contract NAS5-21839)

(E74-10167; NASA-CR-136294) Avail: NTIS HC\$3.00 CSCL 02C

The author has identified the following significant results. Analysis of 1972 single-date coverage indicated that a complete crop classification was not attainable at the test sites. Good multi-date coverage during 1973 indicates that many of the problems encountered in 1972 will be minimized. In addition, the compilation of springtime imagery covering the entire state of lowa has added a new dimension to interpretation of lowa's natural resources. ERTS-1 has provided data necessary to achieve the broad synoptic view not attainable through other means. This should provide soils and crop researchers and land use planners a base map of lowa, Granted and due to the resolution of ERTS-1, not all details are observable for many land use planning needs, but this gives a general and current view of lowa.

N74-14037*# Honeywell, Inc., Minneapolis, Minn. Systems and Research Div.

AUTOMATIC PHOTOINTERPRETATION FOR LAND USE MANAGEMENT IN MINNESOTA Progress Report

George D. Swanlund, Principal Investigator, L. Kirvida, and M. Cheung Dec. 1973 2 p ERTS

(Contract NAS5-21742)

(E74-10169; NASA-CR-136296) Avail: NTIS HC \$3.00 CSCL 088

N74-14039*# Agricultural Research Service, Weslaco, Tex. Citrus Insects Research. A STUDY OF THE EARLY DETECTION OF INSECT INFESTA-

TIONS AND DENSITY/DISTRIBUTION OF HOST PLANTS Progress Report, 1-30 Sep. 1973 William G. Hart, Sammy J. Ingle, and M. R. Davis, Principal Investigators 30 Sec. 1973 2 p EREP (NASA Order T-4109-B) (E74-10171: NASA-CR-136298: PR-8) NTIS ∆vail: HC \$3.00 CSCL 02C

N74-14041*# California Univ., Berkeley. Space Sciences Lab. AN INTEGRATED STUDY OF EARTH RESOURCES IN THE STATE OF CALIFORNIA BASED ON ERTS-1 AND SUPPORT-ING AIRCRAFT DATA Progress Report Robert N. Colwell, Donald T. Lauer, Robert H. Burgy, Gerald Schubert, John E. Estes, Leonard W. Bowden, Vidal Algazi, William

E. Wildman, and Gordon L. Huntington, Principal Investigators 31 Dec. 1973 3 p refs ERTS (Contract NAS5-21827) NTIC (E74-10173: NASA-CR-136300; PR-6) Ausil

HC \$3.00 CSCL 08B

N74-14042*# Agricultural Research Service, Weslaco, Tex. Citrus Insects Research. A STUDY OF THE FARLY DETECTION OF INSECT INFESTA-TIONS AND DENSITY/DISTRIBUTION OF HOST PLANTS Progress Report, 1-31 Oct. 1973 William G. Hart, Sammy J. Ingle, and M. R. Davis, Principal Investigators 31 Oct. 1973 2 p EREP (NASA Order T-4109-B) (E74-10174; NASA-CR-136303; PR-9) NTIS ∆vail: HC \$3.00 CSCL 02C

N74-14047*# Bureau of Indian Affairs, Washington, D.C. TIMBER RESOURCE INFORMATION SYSTEM Progress Report, 1 Jul. - 31 Oct. 1973 Arthur M, Woll, Principal Investigator 21 Nov. 1973 5 p FRTS (NASA Order S-70243-AG-3) (E74-10181; NASA-CR-136320) Avail: NTIS HC \$3.00 CSCL D2F

N74-14052*# Kansas Univ. Center for Research, Inc., Lawrence. Atmospheric Science Lab

DETECTION OF MOISTURE AND MOISTURE RELATED PHENOMENA FROM SKYLAB Monthly Progress Report, Dec. 1973

Joe R. Espleman, Ernest C. Pogge, Richard K. Moore, Principal Investigators, Norman Hardy, Wen Lin, and Larry League Dec. 1973 19 p EREP

(Contract NAS9-13273) (E74-10188; NASA-CR-136327) Avail: NTIS HC \$3.00 CSCL 08M

The author has identified the following significant results. Correlations between the S-194 antenna temperature and soil moisture have been obtained for three sets of data; one for Skylab 2 and two for Skylab 3. The best correlations were obtained for the surface to one inch depth in two cases and for the surface to two inches for the third case. Correlation coefficients for the surface to one inch depth were -0.98, -0.95, and -0.82. The lowest correlation coefficient was obtained with total soil moisture variations less than 4% across the test site.

N74-14075* California Univ., Berkeley. Forestry Remote Sensing Lab.

APPLICATION OF REMOTE SENSING IN FORESTRY Donald T. Lauer In Mich. State Univ. Proc. of the Conf. on Pract. Appl. of Remote Sensing May 1973 p 40-41

CSCL 02F

The use of remote sensing techniques in forestry studies is investigated. In particular, inventory, monitoring, detection, and management are discussed. Data show that infrared imagery

8

4

appears to be the best technique for forestry studies. Data also show that color photographs are more easily interpreted than black and white ones. E.H.W.

N74-14076^{*} California Univ., Berkeley. Forest Remote Sensing Lab.

APPLICATIONS OF REMOTE SENSING TO AGRICULTURE Claire M. Hay In Mich. State Univ. Proc. of the Conf. of Pract. Appl of Remote Sensing May 1973 p 42-43

CSCL 02C

Remote sensing applications to agriculture in the areas of: (1) general land use mapping and stratification, (2) identification, and inventory of distinct crops, and (3) detection of stress conditions and other factors affecting crop yields are discussed.

N74-14906# Minnesota Univ., St. Paul. Dept. of Ecology and Behavioral Biology.

RAPTOR CONSERVATION AND MANAGEMENT APPLICA-TIONS OF BIO-TELEMETRY STUDIES FROM CEDAR CREEK NATURAL HISTORY AREA

M. R. Fuller, T. H. Nicholls, and J. R. Tester [1973] 16 p. refs Presented at Conf. on Raptor Conserv. Tech., Ft. Collins, Colo., 22-25 Mar. 1973 Sponsored by AEC and NIH (COO-132-87: Conf-730340-1) Avail: NTIS HC \$3.00

The habitat preference and intensity of use were determined for the Barred Owl to aid the conservationists in his decision making for managing wildlife habitats. It is shown that the manager must strive for conditions that allow for the development of spatial-temporal relationship among species. F.O.S.

N74-14997*# Centre for Overseas Pest Research, London (England).

TESTING FEASIBILITY OF DETECTING POTENTIAL LOCUST BREEDING SITES BY SATELLITE Final Report, Jul. 1972 -Aug. 1973

D. E. Pedgley, Principal Investigator Sep. 1973 27 p refs Sponsored by NASA Original contains color imagery. Original photography may be purchased from the EROS Data Center, 10th and Dakota Avenue, Sieux Falls, S. D. 57198 ERTS (E74-10193; NASA-CR-136364) Avail: NTIS HC \$3.50 CSCL 08C

N74-14999*# Purdue Univ., Lafayette, Ind. Lab. for Applications of Remote Sensing.

AN INTERDISCIPLINARY ANALYSIS OF MULTISPECTRAL SATELLITE DATA FOR SELECTED COVER TYPES IN THE COLORADO MOUNTAINS, USING AUTOMATIC DATA PROCESSING TECHNIQUES Monthly Progress Report, Oct. 1973

Roger M. Hoffer, Principal Investigator Oct. 1973 6 p Original contains imagery. Original photography may be purchased from the EROS Data Center. 10th and Dakota Avenue, Sioux Falls, S. D. 57198 EREP

(Contract NAS9-13380)

(E74-10195; NASA-CR-136368) Avail: NTIS HC \$3.00 CSCL 05B

N74-15009*# Earth Satellite Corp., Berkeley, Calif. PLAN FOR THE UNIFORM MAPPING OF EARTH RE-SOURCES AND ENVIRONMENTAL COMPLEXES FROM SKYLAB IMAGERY Monthly Plans and Progress Report, 1-31 Dec. 1973

Charles E. Poulton, Principal Investigator 31 Dec. 1973 11 p EREP

(Contract NAS9-13286)

(E74-10201; NASA-CR-136383; PR-11) Avail: NTIS HC \$3.00 CSCL 08B

01 AGRICULTURE AND FORESTRY

The author has identified the following significant results. Below approximately 25% cover visual photointerpretation of vegetation analogs of Skylab 2 SI9OA color infrared imagery is poor. Correct identifications of vegetation analogs in this category range from 28 to 57%. Good photointerpretation results (64 to 96%) were obtained on vegetation analogs with higher cover values. The four semidesert vegetation analogs (greasewood, saltbush, big sagebrush, and pinyon-juniper) are consistently distinguishable as a group. Photointerpretation accuracy equals 90.1%. When these same types are broken into two sub-groups (salt desert vegetation and shrub steppe/sparse ninvon-juniper vegetation) interpretation success drops to 76% and 85%, respectively. Band ratioing and transmittance differences between two forested analogs as imaged on Skylab 2 S190A film shows significant differences. In the infrared wavelength both analogs have very similar transmittance characteristics while the visible wavelength shows separation between the two Relative transmittance values for stands of ponderosa pine forestland and pinyon-juniper woodland are 719.3 + or - 65.9 and 223.6 + or - 48.1, respectively on negative transparencies. In image interpretation along the low-elevation fringe of forested regions these are the two forest analogs most frequently requiring sensistion

N74-15019*# Department of Agriculture, Washington, D.C. Statistical Reporting Service.

CROP IDENTIFICATION AND ACREAGE MEASUREMENT UTILIZING ERTS IMAGERY Progress Report, 20 Jun. 19 Dec. 1973

Donald H. VonSteen, Principal Investigator 19 Dec. 1973 46 p. ERTS

(NASA Order S-70251-AG-3)

(E74-10211: NASA-CR-136393) Avail: NTIS HC \$4.50

The author has identified the following significant results. Results of temporal overlays, equal and unequal prior probabilities, and independent test data are discussed. The amount of improvement that each technique contributed are summarized: (1) Results in Missouri where temporal overlays were made, show that temporal information improved the overall classification by 10%. (2) The dates were not optimum that were overlaid. (3) Data analysis in both Missouri and Idaho indicates that the use of prior probabilities improves the overall classification rates by at least 10% overusing the assumption that the crops are all equally likely. (4) Using both procedures together indicates that overall performance can be improved by 20% over one data and equal prior probabilities. (5) Idaho data has banding problems that may have caused serious problems in the crop classification. (6) The twelve crop types in Idaho seem to be quite similar spectrally, and hence, classification is quite difficult. (7) ERTS may not contain enough information to have perfect classification, but the data may still be useful for making crop acreage estimates. (8) Remotely sensed data could be used with a regression estimator if there is a correlation between ground data and classification results. (9) Remotely sensed data could be used with a double sample model.

N74-15027*# Earth Satellite Corp., Berkeley, Calif. PLAN FOR THE UNIFORM MAPPING OF EARTH RE-SOURCES AND ENVIRONMENTAL COMPLEXES FROM SKYLAB IMAGERY Monthly Progress Report, 1-30 Nov. 1973 Charles E. Poulton, Principal Investigator 30 Nov. 1973 9 p EREP (Contract NAS9-13286) (E74-10222; NASA-CR-136485; MPR-10) Avail: NTIS HC \$3.00 CSCL 08B

N74-15032*# Purdue Univ., Lafayette, Ind. Lab. for Applications of Remote Sensing.

AN INTERDISCIPLINARY ANALYSIS OF MULTISPECTRAL SATELLITE DATA FOR SELECTED COVER TYPES IN THE COLORADO MOUNTAINS, USING AUTOMATIC DATA

. •

PROCESSING TECHNIQUES Monthly Progress Report, Nov. 1973

Roger M. Hoffer, Principal Investigator Nov. 1973 6 p EREP (Contract NAS9-13380)

(E74-10227; NASA-CR-136490) Avail: NTIS HC \$3.00 CSCL 058

N74-15034*# Kansas Univ. Center for Research, Inc., Lawr-

KANSAS ENVIRONMENTAL AND RESOURCE STUDY: A GREAT PLAINS MODEL Progress Report, Oct. - Nov. 1973

R. M. Haralick, E. T. Kanemasu, S. A. Morain, H. L. Yarger, Fawwaz T. Ulaby, John C. Davis, Principal Investigators, Robert J. Bosley, Donald L. Williams, James R. McCauley, and James L. McNaughton Dec. 1973 62 p. refs. ERTS

(Contract NAS5-21822)

(E74-10229: NASA-CR-136492) Avail: NTIS HC \$5.25 CSCL 08F

The author has identified the following significant results. Improvement in the land use classification accuracy of ERTS-1 MSS multi-images over Kansas can be made using two distances between neighboring grey tone N-tuples instead of one distance. Much more information is contained texturally than spectrally on the Kansas image. Ground truth measurements indicate that reflectance ratios of the 545 and 655 nm wavebands provide an index of plant development and possibly physiological stress. Preliminary analysis of MSS 4 and 5 channels substantiate the ground truth interpretation. Results of the land use mapping experiment indicate that ERTS-1 imagery has major potential in regionalization. The ways in which land is utilized within these regions may then be studied more effectively than if no adequate regionalization is available. A model for estimating wheat yield per acre has been applied to acreage estimates derived from ERTS-1 imagery to project the 1973 wheat yields for a ten county area in southwest Kansas. The results are within 3% of the preharvest estimates for the same area prepared by the USDA. Visual identification of winter wheat is readily achieved by using a temporal sequence of images. Identification can be improve by stratifying the project area into subregions having more or less homogeneous agricultural practices and crop mixes.

N74-15049*# Nebraska Univ., Lincoln. Dept. of Agronomy. EVALUATION OF ERTS-1 IMAGERY IN MAPPING AND MANAGING SOIL AND RANGE RESOURCES IN THE SAND HILLS REGION OF NEBRASKA Progress Report, 1 Jul. -31 Dec. 1973

James V. Drew, Principal Investigator and Paul M. Seevers. 18 Jan. 1974 16 p. ERTS

(Contract NAS5-21756)

(E74-10245; NASA-CR-136543) Avail: NTIS HC \$3.00 CSCL 088

The author has identified the following significant results. Interpretations of imagery from the Earth Resources Technology Satellite (ERTS-1) indicate that solt associations and attendant range sites can be identified on the basis of vegetation and topography using multitemporal imagery. Optical density measurements of imagery from the visible rad band of the multispectral scanner(MSS band 5) obtained during the growing season were related to field measurements of vegetative biomass, a factor that closely parallels range condition class on specific range sites. ERTS-1 imagery also permitted inventory and assessment of center-pivot irrigation systems in the Sand Hills region in relation to soil and topographic conditions and energy requirements. Four resource maps of the Upper Loup Natural Resource District located entirely within the Sand Hills region were prepared from ERTS-1 imagery.

N74-15071*# East Tennessee State Univ., Johnson City. Dept. of Geography.

SOME FOREST INTERPRETATION POTENTIALS OF HYPER-ALTITUDE PHOTOGRAPHY AND ERTS-A IMAGERY

APPLICATIONS AND PROGNOSTICATIONS, TENNESSEE VALLEY TEST SITE Final Report

Richard E. Witmer Apr. 1972 23 p refs Sponsored by NASA and Geol. Survey

(NASA-CR-136591; PB-226216/AS; USGS-248;

USGS-IR-NASA-248) Avail: NTIS HC \$3.25 CSCL 06F

To test the potential of high altitude, color infrared photography and multispectral satellite imagery to provide forestry information to meet TVA needs, forest cover of an area in northern Alabama was mapped using 1:120,000-scale photography. Maps drawn from a mosaic and one drawn from the original transparency proved the increased accuracy of the map prepared from the transparency. Seven basic forest patterns were created by relating characteristic slopes, topographic positions, and drainage networks to the forest cover. The ability to produce a valid catalog of repeatable patterns that could be applied to specific case situations over a larger area was demonstrated. Author

ENVIRONMENTAL CHANGES AND CULTURAL RESOURCES

Includes land use analysis, urban and metropolitan studies, environmental impact, air and water pollution, geographic information systems, and geographic analysis.

A74-10579 Radar imagery of oil slicks. R. O. Pilon and C. G. Purves (U.S. Navy, Naval Research Laboratory, Washington, D.C.). *IEEE Transactions on Aerospace and Electronic Systems*, vol. AES-9, Sept. 1973, p. 630-636, 9 refs.

Radar imagery is shown to represent an effective tool in the detection and monitoring of oil sticks. Positive imagery of oils slicks has been obtained on four (428, 1228, 4455, and 8910 MHz) frequencies. The results and conclusions arrived at are applicable to relatively low sea state and wind conditions. M.V.E.

A74-12764 * A multisensor system for airborne surveillance of oil pollution. A. T. Edgerton (Aerojet Electrosystems Co., Azusa, Calif.), R. Ketchal (U.S. Coast Guard, Washington, D.C.), and C. Catoe (U.S. Coast Guard; NASA, Advanced Technology Program Office, Washington, D.C.). In: Optical instrumentation engineering in science, technology and society; Proceedings of the Sixteenth Annual Technical Meeting, San Mateo, Calif., October 16-18, 1972.

Redondo Beach, Calif., Society of Photo-optical Instrumentation Engineers, 1973, p. 139-147. 6 refs.

The U.S. Coast Guard is developing a prototype airborne oil surveillance system for use in its Marine Environmental Protection Program. The prototype system utilizes an X-band side-looking radar, a 37-GHz imaging microwave radiometer, a multichannel line scanner, and a multispectral low light level system. The system is geared to detecting and mapping oil spills and potential pollution violators anywhere within a 25 nmi range of the aircraft flight track under all but extreme weather conditions. The system provides for false target discrimination and maximum identification of spilled materials. The system also provides an automated detection alarm, as well as a color display to achieve maximum coupling between the sensor data and the equipment operator. (Author)

A74-12788 Man and environment - Remote sensing from space. K. Ia. Kondrat'ev, G. T. Beregovoi, A. A. Buznikov, O. B. Vasil'ev, A. A. Grigor'ev, A. G. Nikolaev, V. I. Sevast'ianov, O. I. Smoktii, E. V. Khrunov, and V. A. Shatalov. International Astronautical Federation, International Astronautical Congress, 24th, Baku, Azerbaidzhan SSR, Oct. 7-13, 1973, Paper. 11 p. 5 refs.

Premonitions voiced by some scientists that an unchequed progress of technology would lead to a general deterioration of the environment are disputed as speculations unsupported by factual data. Remote space sensing is suggested as an effective approach to collecting such date on a global scale. The various space sensing techniques applicable in different space-borne environmental survey essignments are discussed. V.Z.

A74-12902 # Space sensing of harm to the marine environment - Damages in international law. C. Q. Christol (Southern California, University, Los Angeles, Calif.). International Astronautical Federation, International Astronautical Congress, 24th, Baku, Azerbeidzhan SSR, Oct. 7-13, 1973, Paper. 25 p. 53 refs.

It is shown that the convergence of the international law of space, the International law of the human environment, and the international law of the sea is producing a new set of legal norms.

The discussion touches, in particular, upon the general issue of the legality and capabilities of earth sensing satellites used to identify ocean pollution and polluters, and on the issue of damages. M.V.E.

A74-14019 * # Detection of particulate air pollution plumes from major point sources using ERTS-1 imagery, W. A. Lyons and S. R. Pease (Wisconsin, University, Milwaukee, Wis.). American Meteorological Society, Bulletin, vol. 54, Nov. 1973, p. 1163-1170, 14 refs. Research supported by the State of Wisconsin Department of Natural Resources. U.S. Environmental Protection Agency Grant No. R-800873; Contract No. NAS5-21736.

The Earth Resources Technology Satellite (ERTS-1) launched by NASA in July 1972 has been providing thousands of high resolution multispectral images of interest to geographers, cartographers, hydrologists, and agroculturists. It has been found possible to detect the long-range (over 50 km) transport of suspected particulate plumes from the Chicago-Gary steel mill complex over Lake Michigan. The observed plumes are readily related to known steel mills, a cement plant, refineries, and fossil-fuel power plants. This has important ramifications when discussing the interregional transport of atmospheric pollutants. Analysis reveals that the Multispectral Scanner Band 5 (0.6 to 0.7 micrometer) provides the best overall contrast between the smoke and the underlying water surface. F.R.L.

A74-14479 Experimental application of remote sensing to solid waste planning and management. D. Garofalo and F. J. Wobber (Earth Satellite Corp., Washington, D.C.). In: American Society of Photogrammetry, Annual Meeting, 39th, Washington, D.C., March 11-16, 1973, Proceedings. Falls Church, Va., American Society of Photogrammetry, 1973, p. 210-232, 7 refs.

The acquisition of statistical data for solid waste management is considered, giving attention to solid waste estimation techniques. Aerial photographs can be used to compute the quantities of waste generated in a given area. Wastes are traditionally grouped into household, commercial, industrial, and agricultural refuse categories. Detailed information within these categories can be obtained. Estimates of waste quantities in Tampa, Florida are discussed. G.R.

A74-14488 Population estimation from ERTS imagery -Methodology and evaluation, S.-Y. Hsu (New York, State University, Binghamton, N.Y.). In: American Society of Photogrammetry, Annual Meeting, 39th, Washington, D.C., March 11-16, 1973, Proceedings. Falls Church, Va., American Society of Photogrammetry, 1973, p. 583-591, 10 refs.

By the use of large scale conventional aerial photos population can be estimated by housing counts. This method, however, is not applicable to ERTS data because of resolution limitation. An alternative approach is to use ERTS radiation data obtained from microcontrol cells in the sample area. The approach is based on the phenomenon that the roof of houses usually has a higher reflectance than the surrounding area. G.R.

A74-14877 Analyses and applications of multiple cycles of ERTS-1 imagery over County of Los Angeles - Assessment of data utility for urban development and regional planning. S. Raje, R. Economy (General Electric Co., Space Div., Philadelphia, Pa.), J. McKnight (Los Angeles County Regional Planning Commission, Los Angeles, Calif.), G. Willoughby (OVAAC8, International, Inc., Columbia, Md.), and D. Goehring. In: Management and utilization of remote sensing data; Proceedings of the Symposium, Sioux Falls, S. Dak., October 29-November 1, 1973. Falls Church, Va., American Society of Photogrammetry, 1973, p. 67-82.

A74-14878 Applications of remote sensing in urban and regional planning. A. L. Grey, F. V. Westerlund, and G. J. Hartimueller (Washington, University, Seattle, Wash.). In: Manage-

ment and utilization of remote sensing data; Proceedings of the Symposium, Sioux Falls, S. Dak., October 29-November 1, 1973. Falls Church, Va., American Society of Photo-

grammetry, 1973, p. 94-116. 14 refs. U.S. Geological Survey Contract No. 14-08-001-12864.

Six examined potential uses of remote sensing for urban and regional planning include (1) acquisition of an overview, {2} development of base maps, (3) area-coextensive surface accounting, {4} identification of discrete phenomena, (5) administration and monitoring, and (6) public communication. The term area-coextensive surface accounting is used to denote the functions of land-use planning and mapping, and four different tasks falling within this category are analyzed in greater detail. These tasks include detection at various scales, historical interpretation of an airport area, interpretation and projection in an environmentally sensitive natural area, and machine-aided data extraction. T.M.

A74-14907 Applications of ERTS-I data to landscape change in eastern Tennessee. J. B. Rehder (Tennessee, University, Knoxville, Tenn.). In: Management and utilization of remote sensing data; Proceedings of the Symposium, Sioux Falls, S. Dak., October 29-November 1, 1973. Falls Church, Va., American Society of Photogrammetry, 1973, p. 598-609. 6 refs.

The analysis of landscape change in eastern Tennessee from ERTS-I data is being derived from three avenues of experimentation and analysis: (1) a multi-stage sampling procedure utilizing ground and aircraft imagery for ground truth and control, (2) a densitometric and computer analytical experiment for the analysis of gray tone signatures and comparisons for landscape change detection and monitoring, and (3) an ERTS image enhancement procedure for the detection and analysis of photomorphic regions. Significant results include: maps of strip mining changes and forest inventory, watershed identification and delimitation, and agricultural regions derived from spring plowing patterns appearing on the ERTS-I imagery. (Author)

A74-16127 Remote sensing as an environmental tool. A. R. Marshall (Miami, University, Coral Gables, Fla.). In: Technology today and tomorrow; Proceedings of the Tenth Space Congress, Cocoa Beach, Fla., April 11-13, 1973. Cape Canaveral, Fla., Canaveral Council of Technical Societies, 1973, p. 8-21 to 8-24.

From even limited exposure to the techniques of remote sensing, the value of the application of this tool to the preservation and restoration of environmental quality is obvious. In a report to the Cabinet of Florida a panel of scientists used photographs furnished by Kennedy Space Center to demonstrate some of the effects of the incursion of Canal-38 into the Kissimmee River basin and to depict an infestation of the aquatic weed (hydrilla) in an area of Lake Okeechobee: (1) color shot taken from a Gemini 12 Satellite; (2) infrared imagery; (3) low-altitude infrared color. The synoptic overview provided by high altitude monitoring will afford basic information so necessary in the application of the vital interdisciplinary approach to ecosystem management. (Author)

A74-16241 # Development and field tests of a laser fluorosensor for environmental monitoring. R. M. Measures, W. Houston (Toronto, University, Toronto, Canada), and M. Bristow (Canada Centre for Remote Sensing, Ottawa, Canada). (Canadian Aeronautics and Space Institute, Aerospace Electronics Symposium, Saskatoon, Saskatchewan, Canada, Feb. 5-7, 1973.) Canadian Aeronautics and Space Journal, vol. 19, Dec. 1973, p. 501-506.

Laser induced fluorescence of the environment offers exciting possibilities as a means of both detecting and identifying certain ground truth features from a remote airborne platform, such as a helicopter or an aircraft. A prototype version of an instrument based on this approach and called a 'laser fluorosensor' has been developed. Fields tests of this system from a site overlooking Lake Ontario have demonstrated that the laser fluorosensor, when airborne, should, in principle, have no problems in detecting small oil patches at night. Furthermore, in a parallel laboratory program a tunable laser fluorosensor has been developed and has shown that two-wavelength excitation of oils represents a significant advance toward the remote identification of the type of oil detected. (Author)

A74-17343 Study on the conditions of application of thermal measurements to archeological prospecting (Essai sur les conditions d'application des mesures thermiques à la prospection archéologique). A. Tabbagh (CNRS, Centre de Recherches Géophysiques, Garchy, Nièvre, France). Annales de Géophysique, vol. 29, Apr.-June 1973, p. 179-188. 7 refs. In French.

A74-17524 [#] A review of remote sensing research. W. G. Collins (University of Aston, Birmingham, England). (British Interplanetary Society, Earth Observation Satellites Symposium, University College, London, England, Apr. 10-12, 1973.) British Interplanetary Society, Journal, vol. 27, Jan. 1974, p. 29-37.

A program is described in which multiscale, sequential, and multispectral aerial photography and quantitative photogrammetric/ digitization methods will be used to obtain information for mapping soils, for reclamation of spoiled land, evaluation of the environmental quality of landscapes, etc. The development of a computerized interactive digitizing display system which will permit a greater degree of automation in data handling operations is noted. Some applications to the management of resources and environment are examined. V.P.

A74-17551 A land use classification system for use with remote-sensor data. E. E. Hardy (Cornell University, Ithaca, N.Y.) and J. R. Anderson (U.S. Geological Survey, Washington, D.C.). In: Machine processing of remotely sensed data; Proceedings of the Conference, West Lafayette, Ind., October 16-18, 1973.

New York, Institute of Electrical and Electronics Engineers, Inc., 1973, p. 2A-1 to 2A-6.

A land use classification system based on the capabilities of various remote sensors and manageable within the format constraints of automatic or semiautomatic data processing is required for better land management practices. This paper presents information on the background, origin, and performance of a land use classification system that allows remotely sensed data to be managed in a manner suitable to the needs of machine processing. This is the proposed land use classification system for use with remote sensor data, published in Geological Survey Circular 671 in 1972 and submitted for general review by users as a necessary catalyst between data acquisition from remote sensors and data processing by machine methods. T.M.

A74-17552 * Urban land-use mapping by machine processing of ERTS-1 multispectral data - A San Francisco Bay Area example. R. Ellefsen (California State University, San Jose, Calif.), P. Swain (Purdue University, West Lafayette, Ind.), and J. Wray (U.S. Geological Survey, Washington, D.C.). In: Machine processing of remotely sensed data; Proceedings of the Conference, West Lafayette, Ind., October 16-18, 1973. New York, Institute of Electrical and Electronics Engineers, Inc., 1973, p. 2A-7 to 2A-22. 9 refs. Research supported by the U.S. Department of the Interior; Grants No. NGL-14-005-202; No. NGL-15-005-112.

A74-17553 * Land use classification of Marion County, Indiana by spectral analysis of digitized satellite data. W. J. Todd (Purdue University, West Lafayette, Ind.) and M. F. Baumgardner (Indiana State University, Terre Haute, Ind.). In: Machine processing of remotely sensed data; Proceedings of the Conference, West Lafayette, Ind., October 16-18, 1973. New York, Institute of Electrical and Electronics Engineers, Inc., 1973, p. 2A-23 to 2A-32. 6 refs. Contract No. NAS5-21773.

02 ENVIRONMENTAL CHANGES AND CULTURAL RESOURCES

A74-17554 ERTS-1 aircraft support, 24-channel MSS CCT experiences and land use classification results. A. J. Richardson, M. R. Gautreaux, and C. L. Wiegand (U.S. Department of Agriculture, Weslaco, Tex.). In: Machine processing of remotely sensed data; Proceedings of the Conference, West Lafayette, Ind., October 16-18, 1973. New York, Institute of Electrical and

Electronics Engineers, Inc., 1973, p. 2A-33 to 2A-53, 7 refs.

Data collected from an airborne 24-channel multispectral scanner over portions of the lower Rio Grande valley of Texas were studied to determine what crop, soil, and water categories could be discriminated in an area where detailed ground truth was available. Specific objectives were: (1) to determine the optimal MSS channels for land use inventories, (2) to study factors indicating the general quality of the 24-channel multispectral scanner data, (3) to determine the spectral signature of various crop, soil, and water scenes, and (4) to measure the recognition performance of various dataprocessing procedures for crop, soil, and water discrimination. The recognition performance with the MSS data in distinguishing among agricultural land use scenes was not as high as hoped for (overall recognition of 78.1%). Sugarcane, cotton, water and highway, were fairly well recognized but citrus trees and grass were poorly recognized. TM

A74-17555 A computer recognition of bridges, islands, rivers and lakes from satellite pictures. R. Bajcsy and M. Tavakoli (Pennsylvania, University, Philadelphia, Pa.). In: Machine processing of remotely sensed data; Proceedings of the Conference, West Lafayette, Ind., October 16-18, 1973. New York, Institute of Electrical and Electronics Engineers, Inc., 1973, p. 2A-54 to 2A-68. 8 refs.

This paper describes a computer program which recognizes bridges, rivers, islands and lakes from satellite pictures. The program is structured into three basic parts: the world model, the low level operators, and the higher level program. The recognition process is conceived as a process of continuously refined verification of the hypothesized descriptions of objects. We use conceptual identification of objects during the recognition process as soon as we can; we equip these concepts with meanings in the three-dimensional world. We present several concrete examples as a demonstration of the capabilities of our program. (Author)

A74-17556 * Comparative evaluation of spatial features in automatic land use classification from photographic imagery. J. H. Herzog and R. C. Rathja (Oregon State University, Corvallis, Ore.). In: Machine processing of remotely sensed data; Proceedings of the Conference, West Lafayette, Ind., October 16-18, 1973.

New York, Institute of Electrical and Electronics Engineers, Inc., 1973, p. 2A-69 to 2A-77. 5 refs. Contract No. NAS5-21831.

Five spatial features have been evaluated for their applicability in automatic land use classification of photographic imagery. Data arrays of approximately 10,000 square maters were classified on the basis of an 8 by 8 point data array. Statistical features, information features, sequency features and texture features were evaluated using a distance to prototype classifier and an adaptive classifier. The results indicate approximately 70% accuracy in the classification.

(Author)

A74-17565 Pattern analysis and recognition techniques applied to the identification of ecological anomalies. R. J. Hoffmann and J. D. Turinetti (USAF, Rome Air Development Center, Griffiss AFB, N.Y.). In: Machine processing of remotely sensed data; Proceedings of the Conference, West Lafayette, Ind., October 16-18, 1973. New York, Institute of Electrical and Electronics Engineers, Inc., 1973, p. 3A-60 to 3A-68. 10 refs.

The purpose of this paper is to introduce the remote sensing community to an interactive analysis system which was designed and implemented at the Rome Air Development Center (RADC), and to report on some preliminary investigations utilizing the capabilities of the system to provide meaningful features for automated classification of multispectral inputs. (Author)

A74-18576 Solid waste and remote sensing. D. Garofalo and F. J. Wobber (Earth satellite Corp., Washington, D.C.). (American Society of Photogrammetry, Annual Convention, Washington, D.C., Mar. 11-16, 1973.) Photogrammetric Engineering, vol. 40, Jan. 1974, p. 45-59. 5 refs.

Interpretation of high-altitude aircraft remote-sensing records is shown to provide essential data for solid-waste planning, including the location of waste disposal sites and facilities. It may also contribute valuable suggestions toward selecting the most suitable disposal method or methods for a given region. M.V.F.

A74-18580 Industrial site study with remote sensing. D. J. Barr (Missouri, University, Rolla, Mo.) and M. D. Hensey (Proctor and Gamble Co., Cincinnati, Ohio). *Photogrammetric Engineering*, vol. 40, Jan. 1974, p. 79-85. 8 refs.

A74-18904 # Remote sensing system for the oil and ice watch in the Baltic. R. Sturm. *Dornier-Post* (English Edition), no. 4, 1973, p. 16-19.

Sensing equipment carried aboard aircraft is to be used for the early detection of oil spills and for routine surveillance of winter ice in the Gulf of Bothnia. The information to be provided by the sensing system includes the geographical location of the oil spill, the drift direction of the spill, and the area, thickness, and nature of the oil. Details of the sensor equipment are discussed along with the proposed operational system for oil control. G.R.

N74-10235* General Electric Co., Philadelphia, Pa. Missile and Space Div.

GENERAL ELECTRIC COMPANY UNDERWATER ENVIRON-MENTAL LABORATORY'S ZERO G TECHNIQUES APPLIED TO THE ENVIRONMENT

Ruth H. Fry In NASA. Goddard Space Flight Center Space Simulation, 7th 1973 p 19-30

CSCL 14B

The conversion is considered of zero G simulation techniques applicable to water environmental pollution areas such as oil spill clean-up techniques, thermal pollution, solid waste materials, industrial wastes, storm water discharge and radioactive or nuclear waste evaluation, also discussed are aircraft emergency ejection studies, automotive water impact and submarsion studies, buoy/small submarsible development, ocean wave/glitter patterm research and similar areas of water related research and development.

N74-10357*# South Dakota State Univ., Brookings. Remote Sensing Inst.

LAND CLASSIFICATION OF THE LAKE DAKOTA PLAIN IN SOUTH DAKOTA WITH REMOTE SENSING METHODS Lawrence A. Benson Aug. 1973 23 p refs (Grant NGL-42-003-007)

(NASA-CR-135841; SDSU-RSI-73-13) Avail: NTIS \$3.25 CSCL 08B

Research has been conducted to investigate the use of remote sensing data for making land use decisions in the Lake Dakota Plain of South Dakota. These studies have verified the feasibility of detecting and mapping the principal soil limitations in the area from asrial photography. A method is presented, which integrates the detection of soil limitations into a land classification system based on photointerpretation. The technique requires photointerpretation at progressively larger scales and field checking

02 ENVIRONMENTAL CHANGES AND CULTURAL RESOURCES

of the photo-derived units. The photointerpretation begins with an analysis of ERTS-1 imagery at 1:1.000.000 scale to determine large physiographic and land use categories. High altitude imagery at 1:120,000 scale is used to subdivide the ERTS derived units based on physiographic aspects and pattern elements. Soils containing specific soil limitations are delineated from either low altitude photography or enlarged high altitude photography at 1:20,000 scale. Application of this technique to a detailed study area located in Spink County, South Dakota, resulted in a classification that should be of value to farmers, resource Author managers, and land planners alike.

N74-10359*# National Aeronautics and Space Administration. Lewis Research Center, Cleveland, Ohio.

ATMOSPHERIC CONSTITUENT MEASUREMENTS USING COMMERCIAL 747 AIRLINERS

Porter J. Perkins and Gregory M. Reck 1973 15 p refs Presented at 2d Joint Conf. on the Sensing of Environ, Pollutants, Washington, D. C., 10-12 Dec. 1973; sponsored by Instr. Soc. of Am

(NASA-TM-X-71469; E-7770) Avail: NTIS HC \$3.00 CSCL **04**A

NASA is implementing a Global Atmospheric Monitoring Program to measure the temporal and spatial distribution of particulate and gaseous constituents related to aircraft engine emissions in the upper troposphere and lower stratosphere (6 to 12 Km). Several 747 aircraft operated by different airlines flying routes selected for maximum world coverage will be instrumented. An instrumentation system is being assembled and tested and is scheduled for operation in airline service in late 1974. Specialized instrumentation and an electronic control unit are required for automatic unattended operation on commercial airliners. An ambient air sampling system was developed to provide undisturbed outside air to the instruments in the pressurized aircraft cabin Author

N74-11142*# Environmental Research Inst. of Michigan, Ann Arbor

STUDY OF RECREATIONAL LAND AND OPEN SPACE USING SKYLAB IMAGERY Monthly Progress Report, Oct. 1973

Irvin J. Sattinger, Principal Investigator 2 Nov. 1973 2 p FREP

(Contract NAS9-13283)

(E74-10001; NASA-CR-135842; ERIM-103300-12-L) Avail: NTIS HC \$3.00 CSCL 088

N74-11149*# Earth Setellite Corp., Weshington, D.C. **APPLICATION OF ERTS-1 DATA TO THE PROTECTION AND** MANAGEMENT OF NEW JERSEY'S COASTAL ENVIRON-MENT Progress Report, period ending 31 Oct. 1973

Roland S. Yunghans, Edward B. Feinberg, Frank J. Wobber, Robert L Mairs, Principal Investigators, Robert T. Macomber, and Dennis Stanczuk 9 Nov. 1973 14 p Prepared for N. J. Dept. of Environ. Protection ERTS

(Contract NAS5-21765)

(E74-10010; NASA-CR-135851) Avail: NTIS HC \$3.00 CSCL 08J

The author has identified the following significant results. A Coastal Zone Surveillance Program has been developed in which systematic comparisons of early ERTS-1 images and recently acquired images are regularly made to identify areas where changes have occurred. A methodology for assessing and documenting benefits has been established. Quantification of benefits has been directed toward four candidate areas: shore protection, ocean outfalls, coastal lend resources, and offshore waste disposal. A refinement in the change detection analysis procedure has led to greater accuracy in spotting developmental changes in the Coastal Zone. Preliminary conclusions drawn from the Shore Erosion case study indicate that in the northern test area (developed beach) erosion has occurred more often, is cenerally more severe, and the beach is slower to recover than in the southern test area (natural beach). From these data it appears that it may be possible to define areas most likely to experience further erosion. The assumption of continued erosion in areas that have at one time experienced severe erosion is supported by the simple fact that as a beach narrows wave energy is concentrated on a narrower beach surface. The higher energy condition subsequently results in accelerated erosion.

N74-11168*# Geological Survey, Washington, D.C. Geographic Applications Program.

URBAN AND REGIONAL LAND USE ANALYSIS: CARETS AND CENSUS CITIES EXPERIMENT PACKAGE Monthly Progress Report, Sep. 1973

Robert H. Alexander, Principal Investigator, John, Lewis, and James R. Wray 20 Oct. 1973 4 p EREP (NASA Order T-5290-B)

(E74-10047; NASA-CR-135888) Avail: NTIS HC \$3.00 CSCL 088

N74-11169*# Geological Survey, Washington, D.C. Geographic Applications Program.

URBAN AND REGIONAL LAND USE ANALYSIS: CARETS AND CENSUS CITIES EXPERIMENT PACKAGE Monthly Progress Report

Robert H. Alexander, Principal Investigator and James R. Wray 16 Jul. 1973 4 p EREP

(NASA Order T-5290-B)

(E74-10048; NASA-CR-135889) Avail: NTIS HC \$3.00 CSCL 080

N74-11170*# Geological Survey, Washington, D.C. Geographic Applications Program. URBAN AND REGIONAL LAND USE ANALYSIS: CARETS

AND CENSUS CITIES EXPERIMENT PACKAGE Monthly Progress Report.

Rebert H. Alexander, Principal Investigator and John Lewis 23 Aug. 1973 8 p EREP (NASA Order T-5290-B)

(E74-10049; NASA-CR-135890) Avail: NTIS HC \$3.00 CSCL 088

N74-11174*# Minnesota State Planning Agency, St. Paul. LAND USE MANAGEMENT IN MINNESOTA Progress Report, 1 Sep. - 31 Oct. 1973 Joseph E. Sizer, Principal Investigator 31 Oct. 1973 5 p ERTS (Contract NAS5-21801) (E74-10053; NASA-CR-135894) Avail: NTIS HC \$3.00 CSCL OSB.

N74-11183*# Vermont Univ., Burlington. Remote Sensing Lab.

APPLICATION OF ERTS-1 IMAGERY IN THE VERMONT-NEW YORK DISPUTE OVER POLLUTION OF LAKE CHAMP-LAIN

A. O. Lind, Principal Investigator Oct. 1973 5 p refs ERTS (Contract NAS5-21753)

(E74-10062; NASA-CR-135962) Avail: NTIS HC \$3.00 CSCL 08H

The author has identified the following significant results. ERTS-1 imagery and a composite map derived from ERTS-1 imagery were presented as evidence in a U.S. Supreme Court case involving the pollution of an interstate water body (Lake Champlain). A pollution problem generated by a large paper mill forms the basis of the suit (Vermont vs. International Paper Co. and State of New York) and ERTS-1 imagary shows the effluent pattern on the lake surface as extending into Vermont during three different times.

N74-11187*# Cornell Univ., Ithaca, N.Y. New York State Coll. of Agriculture and Life Sciences.

APPLICATIONS OF ERTS IMAGERY TO INVESTIGATING LAND-USE AND NATURAL RESOURCES Progress Report, 14 Aug. - 13 Oct. 1973

Ernest E. Hardy, Principal Investigator 13 Oct. 1973 11 p ERTS

(Contract NAS5-21886)

(E74-10072; NASA-CR-135817) Avail: NTIS HC \$3.00 CSCL 08F

N74-11194⁴# Cornell Univ., Ithaca, N.Y. New York State Coll. of Agriculture and Life Sciences.

EVALUATION OF SATELLITE IMÅGERY AS AN INFORMA-TION SERVICE FOR INVESTIGATING LAND USE AND NATURAL RESOURCES (SKYLAB) Progress Report

Emest E. Hardy, Principal Investigator 31 Oct. 1973 2 p EREP

(Contract NAS9-13364)

(E74-10082; NASA-CR-135971) Avail: NTIS HC \$3.00 CSCL 05B

N74-11212*# East Tennessee State Univ., Johnson City. Commission of Geographic Applications of Remote Sensing. THE APPLICABILITY OF REMOTE SENSING TO THE DETECTION, IDENTIFICATION, AND MONITORING OF POWER TRANSMISSION RIGHT-OF-WAYS WITHIN SELECTED AREAS OF THE TVA REGION Final Report

John B. Rehder (Tenn. Univ.) May 1972 14 p Sponsored in part by NASA and TVA

(NASA-CR-135868; USGS-IR-247) Avail: NTIS HC \$3.00 CSCL 088

The feasibility of using high altitude imagery is discussed for the analysis of power transmission phenomena in the TVA region. The procedure and methodology are given for identifying small, low resolution phenomena: transmission lines and towers, large scale, high resolution phenomena; right-of-ways, and power production sites, and steam plant transmission lines. T.M.R

N74-11213*# Dartmouth Coll., Hanover, N.H. Dept. of Geography.

URBAN-FIELD LAND USE FROM RB-57 PHOTOGRAPHY: THE BOSTON AND NEW HAVEN AREAS Final Report

Robert B. Simpson, Robert S. Yuill, and David T. Lindgren 30 Jun. 1972 87 p. refs

(NASA Order W-13318; Contract USGS-14-08-0001-12958) (NASA-CR-136078; USGS-IR-252) Avail: NTIS HC\$6.50 CSCL 088

Comparison of information from aerial photography with concurrently derived U.S. Census information for the New Haven area is a follow-on to a prototype effort in the Boston area. Using computer techniques developed in the earlier study, a land use map was created supplemented by tabular printouts of statistical data per land use category. The combined experience suggests that interpretation of photography directly into machine readable form would be desirable and comparison of repetitive coverage would permit meaningful change detection of urban land use.

N74-12129*# Geological Survey, Washington, D.C. LAND USE MAPPING AND MODELLING FOR THE PHOENIX QUADRANGLE Progress Report, 1 Sep. - 31 Oct. 1973 John L. Place, Principal Investigator 1 Nov. 1973 4 p ERTS

(NASA Order S-70243-AG) (E74-10041; NASA-CR-135882) Avail: NTIS HC \$3.00 CSCL

The author has identified the following significant results. In comparing the land use changes from the overlay as detected from ERTS-1 and the high altitude change overlay, total areas of change were of the same magnitude. The greatest variations were a result of differences in dates and areas of coverage between ERTS-1 images and serial photographs. Separation of citrus from other agricultural land has been moderately successful in the ERTS-1 1: 100,000 scale Level 2 land use mapping around Phoenix, although accuracy estimates are not yet available. No feeding operations have been detected from ERTS-1 so far. Preliminary indications are that commercial and services, industrial, and institutional land are not separable from each other using present image interpretation techniques. Urban open areas such as parks and golf courses are readily detectable, particularly when local maps are consulted even though out-of-date. Strip and clustered settlements may be detected depending upon their size and contrast with the surrounding area on the ERTS-1 image.

N74-12132*# California Univ., Berkeley. Space Sciences Lab. AN INTEGRATED STUDY OF EARTH RESOURCES IN THE STATE OF CALIFORNIA BASED ON ERTS-1 AND SUPPORT-ING AIRCRAFT DATA, VOLUME 1 Progress Report

Robert N. Colwell, Gene A. Thorley, and Robert Burgy, Principal Investigators 31 Jul. 1973 217 p refs Original contains color imagery. Original photography may be purchased from the EROS Data Center, 10th and Dakota Avenue, Sioux Falls, S. D. 57198 ERTS

(Contract NAS5-21827)

(E74-10065; NASA-CR-135823; PR-2) Avail: NTIS HC \$13.00 CSCL 08F

N74-12133*# California Univ., Berkeley. Space Sciences Lab. AN INTEGRATED STUDY OF EARTH RESOURCES IN THE STATE OF CALIFORNIA BASED ON ERTS-1 AND SUPPORT-ING AIRCRAFT DATA, VOLUME 2 Progress Report

Robert N. Colwell, Gerald Schubert, John E. Estes, Leonard W. Bowden, Vidal Algazi, William E. Wildman, and Gordon L. Huntington, Principal Investigators 31 Jul. 1973 236 p refs Original contains color imagery. Original photography may be purchased from the EROS Data Center, 10th and Dakota Avenue, Sioux Falls, S. D. 57198 ERTS (Contract NASS-21827)

(E74-10066; NASA-CR-135965) Avail: NTIS HC\$14.00 CSCL

(674-10066) NASA-CH-135965) AV811: NTIS HC\$14.00 CSCL 08F

N74-12136*# Maine State Highway Dept., Bangor. DETECTION AND MONITORING OF VEGETATION DAM-AGE ASSOCIATED WITH HIGHWAY FACILITIES Progress Report, period ending 1 Sep. 1973

Ernest G. Stoeckeler, Principal Investigator Sep. 1973 2 p ERTS

(Contract NAS5-21724)

(E74-10076: NASA-CR-135813; PR-8) Avail: NTIS HC \$3.00 CSCL 08F

N74-12140*# Kansas Univ. Center for Research, Inc., Lawrence.

KANSAS ENVIRONMENTAL AND RESOURCE STUDY: A GREAT PLAINS MODEL Progress Report, Aug. - Sep. 1973

R. M. Haralick, Edward T. Kanemasu, Stanley A. Morain, Harold L. Yarger, and Fawwaz T. Ulaby, Principal Investigators Oct. 1973 38 p. ERTS

(Contract NAS5-21822)

(E74-10091; NASA-CR-136003) Avail: NTIS HC \$4.00 CSCL 08F

The land use category of subimage regions over Kansas within an MSS image can be identified with an accuracy of about 70% using the textural-spectral features of the multi-images from the four MSS bands. Ground truth measurements indicate that reflectance ratios of the 545 and 655 nm wavebands provide an index of plant development and possibly physiological stress. Agricultural consultants have expressed substantial interest in work conducted on center pivot irrigation and have inquired as to how they may use ERTS-1 imagery to aid those in the irrigation.

field. Results of the land use mapping experiment indicate that ERTS-1 imagery has major potential in regionalization. The ways in which land is utilized within these regions may then be studied more effectively than if no adequate regionalization is available.

N74-12141* Kansas Univ. Center for Research, Inc., Lawrence. Remote Sensing Lab.

TENTIOR Sensing Lab. USE OF FEATURE EXTRACTION TECHNIQUES FOR THE TEXTURE AND CONTEXT INFORMATION IN ERTS IMAGE-RY

R. M. Haralick, G. L. Kelly, Principal Investigators, and Robert J. Bosley In its Kansas Environ, and Resource Study: A Great Plains Model Oct. 1973 5 p. ERTS

(Rept-2261-7) CSCL 05B

The author has identified the following significant results. The land use category of subimage regions over Kansas within, an MSS image can be identified with an accuracy of about 70% using the textural-spectral features of the multi-images from the four MSS bands.

N74-12188[•]# East Tennessee State Univ., Johnson City. POTENTIAL OF LAND USE MAPPING IN THE TVA WITH HYPER-ALTITUDE AND SPACE PHOTOGRAPHY

William O. Lockmen and Floyd M. Henderson May 1972 41 p refs. Soonscred by NASA

(NASA-CR-136195: USGS-IR-NASA-245) Avail: NTIS HC \$4.25 CSCL 088

Color and color infrared photography obtained at three different scales over northern Alabama in November 1971 and supplemented by earlier photography from May 1971 are analyzed to evaluate the potential of hyper-altitude and space photography to satisfy the Tennessee Valley Authority's information needs regarding land use. Based primarily on imagery of seven test sites selected because of their topography, land use, and vegetation, analyses are made to determine the amount of detailed data obtainable at each scale and at two different times of year, and its possible application in monitoring land use. In most cases a 40 acre cell is the basis for land use evaluation. Author

N74-13028*# Honeywell, Inc., Minneapolis, Minn. Systems and Research Div.

AUTOMATIC PHOTOINTERPRETATION FOR LAND USE MANAGEMENT IN MINNESOTA Progress Report

George D. Swanlund, Principal Investigator and L. Kirvida Oct. 1973 2 p ERTS (Contract NAS6-21742)

(E74-10101: NASA-CR-136092; PR-9) Avail: NTIS HC \$3.00 CSCL 088

N74-13036*# Geological Survey, Washington, D.C. Geographic Applications Program.

CENTRAL ATLANTIC REGIONAL ECOLOGICAL TEST SITE (CARETS): A PROTOTYPE REGIONAL ENVIRONMENTAL INFORMATION SYSTEM Progress Report, 1 Jul. - 31 Aug. 1973 Robert H. Alexender, Principal Investigator 1 Sep. 1973 12 p

ERTS

(NASA Order S-70243-AG-3)

(E74-10109; NASA-CR-136100) Aveil: NTIS HC \$3.00 CSCL 058

N74-13042*# Mississippi State Univ., State College. Dept. of Electrical Engineering.

STUDY OF THE APPLICATION OF REMOTE SENSING DATA TO LAND USE PLANNING ON THE MISSISSIPPI GULF COAST Progress Report, period ending 30 Nov. 1973 Frank Ingels, Principal Investigator 5 Dec. 1973 10 p ERTS

(Contract NAS5-21817) (C24-10115: NASA-CR-136127: PR-6) Avail: NTI

(E74-10115; NASA-CR-136127; PR-B) Avail: NTIS HC \$3.00 CSCL 088 N74-13048*# Environmental Research Inst. of Michigan, Ann Arbor.

STUDY OF RECREATIONAL LAND AND OPEN SPACE USING SKYLAB IMAGERY Monthly Progress Report, Nov. 1973

Irvin J. Sattinger, Principal Investigator 7 Dec. 1973 2 p. EREP

(Contract NAS9-13283) (E74-10121; NASA-CR-136166; ERIM-103300-14-L) Avail: NTIS HC \$3.00 CSCL 088

N74-13056*# Geological Survey, Denver, Colo.

A STUDY OF MORPHOLOGY, PROVENANCE, AND MOVEMENT OF DESERT SAND SEAS IN AFRICA, ASIA, AND AUSTRALIA Progress Report, 1 Sep. - 31 Oct. 1973 Edwin D. McKee and Carol S. Breed, Principal Investigators 1 Nov. 1973 25 p ERTS

(NASA Order S-70243-AG-4)

(E74-10129; NASA-CR-136174) Avail: NTIS HC \$3.25 CSCL 08M

The author has identified the following significant results. The regional studies of sand seas made possible by analysis of ERTS-1 imagery have established that widespread patterns of eolian sand deposition exist in many places and that similarities and differences in these patterns can be measured and compared, on a worldwide scale. Analysis of the relationships of depositional patterns to controlling factors will require completion of the color moseics of the test sites, and acquisition of edequate supporting ground truth data, especially wind data. Once analyses are complete, the results will be applicable to the regional study of ancient eolian sandstones. Such sandstones were formed many militons of years ago under conditions believed to be indentical to those under which the sand seas that are observed being formed today. The understanding of the deposition of eolian sands provided by analysis of ERTS-1 imagery will be applicable to an understanding of the structure and distribution of ancient solian sandstones and their potential as reservoirs of oil and water

N74-13057*# Alaska Univ., Palmar. IDENTIFICATION OF PHENOLOGICAL STAGES AND VEGETATIVE TYPES FOR LAND USE CLASSIFICATION Bimonthly Progress Report

Jay D. McKendrick, Principal Investigator 30 Nov. 1973 32 p.

(Contract NAS5-21833)

(E74-10130; NASA-CR-136175; BMPR-8) Avail: NTIS HC \$3.75 CSCL 08F

The author has identified the following significant results. Classification of digital data for mapping Alaskan vegetation has been compared to ground truth data and found to have accuracies as high as 90%. These classifications are broad scale types as are currently being used on the Major Ecosystems of Alaska map prepared by the Joint Federal-State Land Use Planning Commission for Alaska. Cost estimates for several options using the ERTS-1 digital data to map the Alaskan land mass at the 1:250,000 scale ranged between \$2.17 to \$1.49 per square mile.

N74-13059*# Delaware Univ., Newark. Coll. of Marine Studies.

MAPPING COASTAL VEGETATION, LAND USE AND ENVIRONMENTAL IMPACT FROM ERTS-1 Report on Significant Results

V. Klemes, Principal Investigator 13 Dec. 1973 2 p ERTS (Contract NAS5-21837)

(E74-10132; NASA-CR-136177) Aveil: NTIS HC \$3.00 CSCL 088

The author has identified the following significant results. Digital analysis of ERTS-1 imagery was used in an attempt to map and inventory the significant ecological communities of Delaware's coastal zone. Eight vegetation and land use discrimina-

tion classes were selected: (1) Phragmites communis (giant reed grass); (2) Spartina alterniflora (salt marsh cord grass); (3) Spartina patens (salt marsh hav): (4) shallow water and exposed mud: (5) deep water (greater than 2 m); (6) forest: (7) agriculture; and (8) exposed sand and concrete. Canonical analysis showed the following classification accuracies: Spartina alterniflora. exposed sand, concrete, and forested land - 94% to 100% shallow water - mud and deep water - 88% and 93% respectively; Phragmites communis 83%; Spartina patens - 52%. Classification accuracy for agriculture was very poor (51%). Limitations of time and available class-memory space resulted in limiting the enalysis of agriculture to very gross identification of a class which actually consists of many varied signature classes. Abundant ground truth was available in the form of vegetation maps compiled from color and color infrared photographs. It is believed that with further refinement of training set selection, sufficiently accurate results can be obtained for all categories.

.

N74-13066*# National Aaronautics and Space Administration. John F. Kennedy Space Center, Cocoa Beach, Fla.

PLANNING APPLICATIONS IN EAST CENTRAL FLORIDA Progress Report, 1 Oct. - 30 Nov. 1973 John W. Hannah, Garland L. Thomas, and Ferd Esparza, Principal

Investigators 30 Nov. 1973 10 p Prepared in cooperation with Brevard County Planning Dept., Titusville, Fla. ERTS (Contract NAS5-21847)

(E74-10140; NASA-TM-X-69302) Avail: NTIS HC \$3.00 CSCL 08B

N74-13147*∦ Michigan State Univ., East Lansing. IMAGE INTERPRETATION FOR A MULTILEVEL LAND USE CLASSIFICATION SYSTEM Oct. 1973 37 p refs (Grant NGL-23-004-083)

(NASA-CR-136264) Avail: NTIS HC \$4.00 CSCL 08B

The potential use is discussed of three remote sensors for developing a four level land use classification system. Three types of imagery for photointerpretation are presented: ERTS-1 satellite imagery, high altitude photography, and medium altitude photography. Suggestions are given as to which remote sensors and imagery scales may be most effectively employed to provide data on specific types of land use. KMM

N74-13159# Research Inst. of National Defence. Stockholm (Sweden).

PHOTOGRAPHIC SPECTROPHOTOMETRY AND COLLEC-TION OF DATA FROM A DISCHARGE OF OIL ON WATER FOTOGRAFISK SPEKTROFOTOMETRI OCH DATAINSAML-ING OM OLJEUTSLAEPP PA VATTEN] Anders Boberg Dec. 1971 46 p refs in SWEDISH (ROA-2-C-2508-E1) Avail: NTIS HC \$4.50

The spectral reflections of oil and water are studied by means of photographic spectrophotometry and conclusions are presented about the possibilities of the photographic collection of data from oil streaks on water, together with practical points of view on how to carry it out. Photographic spectrophometry implies multispectral photography of the object and a calibrated grey scale from which the objects spectral reflection is obtained by comparison with the grey scale, via the blackening density curve. Reflected light from the water consists of surface reflection and backward diffusion from the water volume. The experiments show that the former is the highest in UV, whilst the latter has a peak in green. Oil has a very low reflection. The possibilities of separating oil from water photographically are good within the green part of the spectrum. Different types of fuel oil can hardly be inter-distinguished at all and as regards layer thickness, only the molecular layers which result in interference can be distinguished from other thicknesses, Author

N74-13291# Royal Inst. of Tech., Stockholm (Sweden). Mathematics Dept.

THE SYSTEMS STRUCTURE AND THE EVALUATION OF

EUTURE TRENDS IN A STUDY OF SULFUR AS AN ENVIRONMENTAL POLLUTANT

Lars Incelstam 1972 44 p refs

(PT-1972:1) Avail: NTIS HC \$4.25

The environmental impact of sulfur and sulfur precipitation in the atmosphere is investigated. Data cover damage to vegetation, biological effects, corrosion, and technological costs of reducing sulfur concentrations. EHW

N74-14011* California Univ., Santa Barbara. Geography Remote Sensing Unit.

ASSESSMENT OF RESOURCES IN THE CENTRAL RE-GIONAL TEST SITE

Robert N. Colwell, John E. Estes, Principal Investigators, Leslie W. Senger, Randolph R. Thaman, Steven Kraus, Kris Biorklund, Dal Cottrell, Don Brunelle, Betsy Palmer, and Rick Hoffman In its An Integrated Study of Earth Resources in the State of California Using Remote Sensing Technolues 30 Jun. 1973 64 p refs ERTS

CSCL 08G

N74-14012* California Univ., Riverside, Dept. of Geography. ENVIRONMENTAL MONITORING AND ASSESSMENT IN SOUTHERN CALIFORNIA USING REMOTE SENSING **TECHNIQUES**

Robert N. Colwell, Leonard W. Bowden, Principal Investigators, J. B. Bale, C. W. Johnson, J. Viellenave, D. Goehring, P. Wilke, V. Coleman, J. Huning, C. Hutchinson et al. In its An Integrated Study of Earth Resources in the State of California Using Remote Sensing Techniques 30 Jun. 1973 139 p refs Original contains color imagery. Original photography may be purchased from the EROS Data Center, 10th and Dakota Avenue, Sioux Falls, S. D. 57198 ERTS CSCL 08B

N74-14036*# Army Construction Engineering Research Lab., Champaign, III.

EFFECTS OF CONSTRUCTION AND STAGED FILLING OF RESERVOIRS ON THE ENVIRONMENT AND ECOLOGY Progress Report, 9 Jun. - 8 Dec. 1973

Ravinder K. Jain, Principal Investigator 8 Dec. 1973 21 n Original contains color imagery. Original photography may be purchased from the EROS Data Center, 10th and Dakota Avenue, Sioux Falls, S. D. 57198 ERTS

(NASA Order S-70255-AG)

(E74-10168; NASA-CR-136295) Avail: NTIS HC \$3.25 CSCL 08H

N74-14051*# Geological Survey, Denver, Colo.

A STUDY OF MORPHOLOGY, PROVENANCE, AND MOVEMENT OF DESERT SAND SEAS IN AFRICA, ASIA, AND AUSTRALIA Progress Report, 1 Nov. - 31 Dec. 1973 Edwin D. McKee, Principal Investigator and Carol S. Breed 1 Jan. 1974 12 p refs ERTS (NASA Order S-70243-AG-4)

(E74-10187; NASA-CR-136326) Avail: NTIS HC \$3.00 CSCL 08M

The author has identified the following significant results. Recent acquisition of generally high quality color prints for most of the test sites has enabled this project to make significant advances in preparing mosaics of sand desert areas under study. Computer enhancement of imagery, where details of complex dune forms need to be determined, has been achieved with arrival of computer-compatible ERTS-1 tapes. Further, a comparator, recently received, gives precise visual measurements of width, length, and spacing of sand bodies and so improves comparison of patterns in various test sites. Considerable additional meteorological data recently received on sand-moving winds in China, Pakistan, Libya, and other study areas enabled much progress to be made in developing overlays for the dune mosaics. These data show direction, speed, and frequency of winds. Other new data for use in preparing overlays used with ERTS-1 image mosaics include ground truth on moisture control, geologic

settings, and plant distribution. With the addition of visual observation data and prints from hand-held photography now being obtained by the Skylab 4 mission, much progress in interpreting the patterns of sand seas for 17 desert sites is anticipated.

N74-14071* Denver Univ., Colo. REMOTE SENSING AND THE URBAN ENVIRONMENT: AN ASSESSMENT OF USEFULNESS

William B. Howard and Linda B. Driscoll In Mich. State Univ. Proc. of the Conf. on Pract. Appl. of Remote Sensing May 1973 p 9-18 refs CSCL 08B

The usefulness of remote sensing in urban planning and development relative to social and economic factors as well as physical factors is examined. Particular attention was given to environmental quality assessment and land use problems.

FHW

N74-14072* National Aeronautics and Space Administration. Marshall Space Flight Center, Huntsville, Ala.

THE GREATER NEW ORLEANS STAR PROJECT

Joseph William Smollen, III In Mich. State Univ. Proc. of the Conf. on Pract. Appl. of Remote Sensing May 1973 p 19-20

CSCL 088

A description is given of STAR, a computer project designed to provide urban planners with needed information rapidly and accurately. Particular attention was given to planning for the New Orleans area. Attempts were also made to analyze interactive effects of urban problems and predict their effects on each E.H.W., other

N74-14073* Geological Survey, Washington, D.C. A LAND USE AND ENVIRONMENTAL IMPACT ANALYSIS OF THE NORFOLK PORTSMOUTH SMSA

William B. Mitchel and G. Lennis Berlin (Northern Ariz, Univ., Flagstaff) In Mich. State Univ. Proc. of the Conf. on Pract. Appl. of Remote Sensing May 1973 p 21-35 refs

CSCL 088

The feasibility of using remote sensing techniques for land use and environmental assessment in the Norfolk-Portsmouth area is discussed. Data cover the use of high altitude aircraft and satellite remote sensing data for: (1) identifying various heirarchial levels of land use. (2) monitoring land use changes for repetitive basis, (3) assessing the impact of competing land uses, and (4) identifying areas of potential environmental deterioration. High altitude aircraft photographs (scale 1:120.000) acquired in 1959, 1970, and 1972, plus Earth Resources Technology Satellite (ERTS-1) color composite images acquired in 1972 were used for the land use and environmental assessments. The high altitude aircraft photography, as expected, was successfully used to map Level 1, Level 2, as well as some urban Level 3 land use categories. However, the detail of land use analysis obtainable from the ERTS imagery exceeded the expectations for the U.S. Geological Survey's land use classification scheme. Study results are consistent with the initial investigation which determined Level 3 land use change to be 16.7 square km Author ner vear

N74-14266# Hitachi, Ltd., Tokyo (Japan). MEASUREMENT OF ENVIRONMENTAL POLLUTION AND **ITS SYSTEMIZATION**

Kaoru Saka, Junya Sasama, Nobuharu Matsui, Kazuomi Kashiwazako, and Takeshi Arai Jun. 1972–30 p. refs. Transl. into ENGLISH from Hitachi Hyoron (Japan), v. 54, no. 6, Jun. 1972 p 80-85

(APTIC-42405; TR-294-73) Avail: NTIS HC \$3.50

Various instruments which were developed to comply with

regulations for measuring air and water pollution are described Examples of their application in computer systems for pollution surveys are included. Author

N74-14993*# Ohio Dept. of Economic and Community Development, Columbus,

REGIONAL AND LOCAL LAND USE PLANNING AND MAPPING IN OHIO FROM SKYLAB EREP DATA] Quarterly Progress Report, Oct. - Dec. 1973

David C. Sweet, Principal Investigator 8 Jan, 1974 1 n (NASA Order C-21372-C)

NTIS (F74-10176 NASA-CR-136305: QPR-3) Avail HC \$3.00 CSCL 08B

N74-14994*# Wisconsin Univ Madison. Environmental Monitoring and Data Acquisition Group.

EVALUATION OF THE APPLICATION OF ERTS-1 DATA TO THE REGIONAL LAND USE PLANNING PROCESS Progress Report, 1 Jun. - 1 Dec. 1973

James L. Clapp, Principal Investigator 20 Dec. 1973 129 p refs Original contains imagery. Original photography may be purchased from the EROS Data Center, 10th and Dakota Avenue, Sioux Falls, S. D. 57198 ERTS

(Contract NAS5-21754)

(E74-10178; NASA-CR-136309) Avail: NTIS HC \$8.50 CSCL 088

N74-15000*# Oregon State Univ., Corvallis. THE COMPARATIVE EVALUATION OF ERTS-1 IMAGERY FOR RESOURCE INVENTORY IN LAND USE PLANNING Interim Report, Mar. - Aug. 1973

G. H. Simonson, Principal Investigator, D. P. Paine, R. D. Lawrence, W. T. Pyott, J. H. Herzog, R. J. Murray, J. A. Norgren, J. A. Cornwell, and R. A. Rogers Nov. 1973 110 p refs Original contains color imagery. Original photography may be purchased from the EROS Data Center, 10th and Dakota Ave., Sioux Falls. S. D. 57198 ERTS

(Contract NAS5-21831)

(E74-10196; NASA-CR-136369) Avail: NTIS HC \$7.50 CSCL 088

The author has identified the following significant results. Multidiscipline team interpretation and mapping of resources for Crook County is nearly complete on 1:250,000 scale enlargements of ERTS-1 imagery. Maps of geology, landforms, soils and vegetation-land use are being interpreted to show limitations, suitabilities and geologic hazards for land use planning. Mapping of lineaments and structures from ERTS-1 imagery has shown a number of features not previously mapped in Oregon. A timber inventory of Ochoco National Forest has been made. Inventory of forest clear-cutting practices has been successfully demonstrated with ERTS-1 color composites. Soil tonal differences in fallow fields shown on ERTS-1 correspond with major soil boundaries in loess-mantled terrain. A digital classification system used for discriminating natural vegetation and geologic materials classes has been successful in separation of most major classes around Newberry Cauldera, Mt. Washington and Big Summit Prairie. Computer routines are available for correction of scanner data variations: and for matching scales and coordinates between digital and photographic imagery. Methods of Diazo film color printing of computer classifications and elevation-slope perspective plots with computer are being developed.

N74-15001*# Grumman Ecosystems Corp., Bethpage, N.Y. ERTS-1 VIRGIN ISLANDS EXPERIMENT 589: DETERMINE BOUNDARIES OF ERTS AND AIRCRAFT DATA WITHIN WHICH USEFUL WATER QUALITY INFORMATION CAN BE OBTAINED Final Report, Jul. 1972 - Oct. 1973

W. C. Coulbourn, W. G. Egan (Grumman Aerospace Corp.), D. A. Olsen, Principal Investigators (Marine Resources Develop. Found.), and G. B. Heaslip (Grumman Data Systems Corp.) Oct. 255 p refs Original contains imagery. Öriginal 1973

photography may be purchased from the EROS Data Center, 10th and Dakota Avenue, Sioux Falls, S. D. 57198 ERTS (Contract NAS5-21811)

(E74-10197; NASA-CR-136362) Avail: NTIS HC\$14.75 CSCL 08H

The author has identified the following significant results. The boundaries of application of ERTS-1 and aircraft data are established for St. Thomas harbor within which useful water quality information can be obtained. In situ physical, chemical, and biological water quality and benthic data were collected. Moored current meters were employed. Optical measurements of solar irradiance, color test panel radiance and water absorption were taken. Procedures for correlating in situ optical, biological, and chemical data with underflight aircraft I2S data and ERTS-1 MSS scanner data are presented. Comparison of bulk and precision CCT computer printout data for this application is made and a simple method for geometrically locating bulk data individual pixels based on land-water interface is described. ERTS spacecraft data and I2S aircraft imagery are correlated with optical in situ measurements of the harbor water, with the aircraft green photographic and ERTS-1 MSS-4 bands being the most useful. The biological pigments correlate inversely with the optical data for inshore areas and directly further seaward. Automated computer data processing facilitated analysis.

N74-15002* Grumman Ecosystems Corp., Bethpage, N.Y. SUMMARY OF ERTS-1 VIRGIN ISLANDS EXPERIMENT 589

W. C. Coulbourn, Principal Investigator In its ERTS-1 Virgin Islands Expt. 589. Determine Boundaries of ERTS and Aircraft Data Within Which Useful Water Quality Information Can Be Obtained Oct. 1973 42 p Original contains imagery. Original photography may be purchased from the EROS Data Center, 10th and Dakota Avenue, Sioux Falls, S. D. 57198 ERTS

CSCL 08H

N74-15003* Grumman Aerospace Corp., Bethpage, N.Y. Research Dept.

CORRELATION OF ERTS-1 AND AIRCRAFT OPTICAL DATA WITH WATER QUALITY PARAMETERS OF CHARLOTTE AMALIE HARBOR, ST. THOMAS, VIRGIN ISLANDS

W. C. Coulbourn (Grumman Ecosystems Corp.) and W. G. Egan, Principal Investigators *In* Grumman Ecosystems Corp. ERTS-1 Virgin Islands Expt. 589. Determine Boundaries of ERTS and Aircraft Data Within Which Useful Water Quality Information Can Be Obtained Oct. 1973 65 prefs ERTS

CSCL 08H

The author has identified the following significant results. Attempts to correlate optical aircraft remote sensing of water quality with the optical data from the ERTS-1 satellite using calibrated imagery of Charlotte Amalie harbor, St. Thomas, Virgin Islands are reported. The harbor at Charlotte Amalie has a concentration of a number of factors affecting water quality: untreated sewage, land runoff, and sediment from navigation and dredging operations. Calibration procedures have been originated and applied to ERTS-1 and I2S camera imagery. The results indicate that the ERTS-1 and I2S imagery are correlated with optical in situ measurements of the harbor water. The aircraft green photographic and ERTS-1 MSS-4 bands have been found most suitable for monitoring the scattered light levels under the conditions of the investigation. The chemical parameters of the harbor water were found to be correlated to the optical properties for two stations investigated in detail. The biological properties of the harbor water (chlorophyll and carotenoids), correlate inversely with the optical data near the pollution sources compared to further away. Calibration procedures developed in this investigation were essential to the interpretation of the photographic and ERTS-1 photometric responses.

N74-15004^{*} Marine Resources Development Foundation, San German (Puerto Rico). WATER QUALITY PARAMETERS OF HARBORS OF CHARLOTTE AMALIE, ST. THOMAS, VIRGIN ISLANDS: ACQUISITION OF IN SITU WATER DATA, INTERCORRELA-TION OF SELECTED WATER PARAMETERS, AND INITIAL CORRELATION OF THESE IN SITU BIOLOGICAL, CHEMI-CAL AND PHYSICAL DATA WITH ERTS-1 BULK CCT MSS BAND 5 DATA

W. C. Coulbourn (Grumman Ecosystems Corp.) and David A. Olsen, Principal Investigators *In* Grumman Ecosystems Corp. ERTS-1 Virgin Islands Expt. 589. Determine Boundaries of ERTS and Aircraft Data Within Which Useful Water Quality Information Can Be Obtained Oct. 1973 54 o refs ERTS

The author has identified the following significant results. Remote sensing by the ERTS-1 satellite was compared with selected water quality parameters including pH, salinity, conductivity, dissolved oxygen, water depth, water temperature, turbidity, plankton concentration, current variables, chlorophylla, total carotenoids, and species diversity of the benthic community, Strong correlation between turbidity and MSS-sensed radiance was recorded and less strong correlations between the two plankton pigments and radiance. Turbidity and benthic species diversity were highly correlated furnishing an inferential tie between an easily sensed water quality variable and a sensitive indicator of average water quality conditions.

N74-15018*# Environmental Research Inst. of Michigan, Ann Arbor.

STUDY OF RECREATIONAL LAND AND OPEN SPACE USING SKYLAB IMAGERY Monthly Progress Report, Dec 1973

Irvin J. Sattinger, Principal Investigator 8 Jan. 1974 2 p EREP (Contract NAS9-13283)

(Contract NAS9-13283)

(E74-10210; NASA-CR-136392; ERIM-103300-17-L) Avail: NTIS HC \$3.00 CSCL 08B

N74-15042*# Cornell Univ., Ithaca, N.Y. Dept. of Natural Resources.

EVALUATION OF SATELLITE IMAGERY AS AN INFORMA-TION SERVICE FOR INVESTIGATING LAND USE AND NATURAL RESOURCES (SKYLAB) Progress Report, 1-31 Dec. 1973

Ernest E. Hardy. Principal Investigator [1974] 1 p EREP (Contract NAS9-13364) (E74-10237: NASA-CR-136535) Avail: NTIS HC \$3.00 CSCL 088

N74-15045*# Environmental Research Inst. of Michigan, Ann Arbor. Infrared and Optics Div.

OIL POLLUTION DETECTION, MONITORING AND LAW ENFORCEMENT Quarterly Progress Report

Robert Horvath, Principal Investigator 22 Jan. 1974 3 p EREP

(Contract NAS9-13281)

(E74-10241; NASA-CR-136539; ERIM-101800-8-L; QPR-3) Avaii: NTIS HC \$3.00 CSCL 08J

N74-15347*# General Dynamics/Convair, San Diego, Calif.

AIR POLLUTION MEASUREMENTS FROM SATELLITES C. B. Ludwig, M. Griggs, W. Malkmus, and E. R. Bartle Washington NASA Nov. 1973 224 p refs (Contract NASI-10466) (NASA-CR-2324; GDCA-HAB-73-011) Avail: NTIS HC \$5.50 CSCL 048

A study is presented on the remote sensing of gaseous and particulate air pollutants which is an extension of a previous report. Pollutants can be observed by either active or passive remote sensing systems. Calculations discussed herein indicate that tropospheric CO. CO2, SO2, NO2, NH3, HCHO, and CH4 can be measured by means of nadir looking passive systems. Additional species such as NO, HNO3, O3, and H2O may be measured in the stratosphere through a horizon experiment. A brief theoretical overview of resonance Raman scattering and resonance fluorescence is given. It is found that radiance measurements are most promising for general global applications, and that stratospheric aerosols may be measured using a sun occultation technique. The instrumentation requirements for both active and passive systems are examined and various instruments now under development are described. Author

03 GEODESY AND CARTOGRAPHY

Includes mapping and topography.

A74-10338 # Mapping from ERTS 1 imagery, P. G. Mott (Hunting Surveys, Ltd., Boreham Wood, Herts., England). (British Interplanetary Society, Symposium on Earth Observation Satellites, University College, London, England, Apr. 10-12, 1973.) British Interplanetary Society, Journal, vol. 26, Nov. 1973, p. 662-666.

In 1972 NASA launched an Earth Resources Technology Satellite equipped with imaging systems capable of covering most of the world at 18 day intervals. This is the first in a series of satellites designed for Earth applications. ERTS 1 produces small scale imagery in a number of separate spectral bands showing different interpretational detail. In cooperation with NASA, Huntings are working on two projects utilising ERTS imagery for mapping purposes. One is a study of the mapping potential based on U.K. coverage, the other a geological mapping study of Ethiopia. (Author)

A74-10340 # Combined restitution of aerial and satslifte photographs for topographic mapping. O. Kölbi (Swiss Forest Research Institute, Birmensdorf, Switzerland). (British Interplanetary Society, Symposium on Earth Observation Satsliftes, University College, London, England, Apr. 10-12, 1973.) British Interplanetary Society, Journal, vol. 26, Nov. 1973, p. 677-687, 17 refs.

It is shown how topographic mapping especially for the needs of developing countries could be rationalized by the incorporation of satellite photographs. These considerations are mainly concerned with map scales between 1:50,000 and 1:100,000. The satellite photographs are used both for bridging and for supplying the mecmetric information for topographic mapping. For topographic photointerpretation aerial photographs are used with picture scales between 1:50,000 and 1:100,000. For the combined restitution of the two kinds of pictures a new procedure has been developed. For this purpose satellite photographs and aerial photographs are coordinated in a rectifier. Thereby the previously rectified and greatly enlarged satellite photographs serve as base for the following rectification of the individual aerial photographs and for their compilation into a mosaic. This controlled mosaic of aerial photographs can serve as a base for further cartographic amendments or for the derivation of a line map. (Author)

A74-11728 Application of laser techniques to geodesy and geophysics, J. Berger (California, University, La Jolia, Calif.). In: Advances in geophysics. Volume 16. New York, Academic Press, Inc., 1973, p. 1-56. 57 refs. NSF Grant No. GA-25700; Grant No. NOAA-N-22-17-72(G).

Terrestrial laser ranging devices are discussed, giving attention to fundamental considerations, electrooptic light modulators, LRD instrumental description, LRD accuracy, two color techniques, and a two-color LRD instrumental description. Extraterrestrial laser ranging devices are considered together with the results of strain and range measurements and miscellaneous laser applications. Laser strain meters are also examined, taking into account linear extensometers, lasers applied to linear extensometers, the laser's wavelength, methods of laser stabilization, a Michelson interferometer, and a Fabry-Pérot interferometer. G.R.

A74-12579 # Brightness maps of the earth, plotted from Zond interplanetary probe photographic data (larkostnye karty zemił, sostaviennye po fotograficheskim dannym AMS 'Zond'). N. P. Lavrova and A. B. Sandomirskii (Moskovskii Institut Inzhenerov Geodezii, Aerofotos'emki i Kartografii, Moscow, USSR). *Geodeziia i* Aerofotos'emka, no. 3, 1973, p. 75-85, 14 refs. In Russian.

Results of a photometric analysis of pictures of the earth obtained from outer space with the aid of the Zond 5, 6, and 8 interplanetary probes. The procedure employed in the photometric treatment of the negatives obtained is reviewed, including a method of converting transmissivity values into brightnesses, leading up to the construction of brightness maps of the earth which are characterized by six brightness gradations. In setting up the cartographic grids, allowance was made for the distance from the space station to the object photographed, the location of the station in orbit, and the exposure time. With the aid of the maps thus plotted the sidereal value of the earth is determined, and an analysis is made of the earth's phase function. A.B.K.

A74-12787 Satellite radar altimetry Application to geodesy (Altimétrie radar par satellite - Application à la géodesie). G. Tarel and G. Balmino (Centre National d'Etudes Spatiales, Paris, France). International Astronautical Federation, International Astronautical Congress, 24th, Baku, Azerbaidzhan SSR, Oct. 7-13, 1973, Paper, 13 p. In French,

The principles of satellite radar altimetry measurements almed at precise determination of the geoide are outlined, and the principal characteristics of a radar having a nominal precision on the order of 1 m are discussed. The application of such a radar to precision measurements of the earth's potential is examined, together with the possibility of automatic orbit determination on the basis of a chart of the fine structure of the geoide. Possible applications of the radar proposed in the fields of oceanography, navigation, and planetary topography are studied. V.P.

A74-12827 * # Analyses of precision reduced optical observations from the International Satellite Geodesy Experiment /ISAGEX/. J. G. Marsh (NASA, Goddard Space Flight Center, Geodynamics Program Div., Greenbelt, Md.), B. C. Douglas, and S. M. Klosko (Wolf Research and Development Corp., Riverdale, Md.), International Astronautical Federation, International Astronautical Congress, 24th, Baku, Azerbaidzhan SSR, Oct. 7-13, 1973, Paper. 23 p. 5 refs.

A74-14476 American Society of Photogrammetry, Annual Meeting, 39th, Washington, D.C., March 11-16, 1973, Proceedings. Falls Church, Va., American Society of Photogrammetry, 1973, 659 p. Members, \$2.50; nonmembers, \$5.00.

Variations of symmetrical lens distortion with object distance inclose range photogrammetry are discussed together with the determination of geodetic control points from Doppler satellite observations and the practical significance of environmental terrain parameters in the planning of recreational areas. Other topics investigated include geometric aspects in the digital analysis of a multispectral scanner, the characteristics of holographic stereo models, and the use of coordinates by the private surveyor. Topographic mapping of Mars is also discussed along with the use of orthogonal transformations in the adjustment of aerial triangulation and recent developments in photogrammetric instrumentation in North America.

G.R.

A74-14489 Certographic accuracy of E.R.T.S. images. V. Kratky (National Research Council, Ottawa, Canada). In: American Society of Photogrammetry, Annual Meeting, 39th, Washington, D.C., March 11-16, 1973, Proceedings. Falls Church, Va., American Society of Photogrammetry, 1973, p. 592-607. 9 refs.

The size of a ground scene covered by images taken from the Earth Resources Technology Satellite (ERTS) is too large to

03 GEODESY AND CARTOGRAPHY

disregard inherent limitations of a cartographic projection used for the precision processing of images. In the case of the standard U.T.M. projection, adopted for the ERTS project, some of the scenes are extended beyond the zone boundaries and the distortion then exceeds the cartographic specifications usually expected within single zones. An analysis of these cartographic aspects is presented, showing the type and magnitude of resulting geometric changes for both types of imageries produced by the ERTS. (Author)

A74-14897 Automated thematic mapping and change detection of ERTS-1 images. N. Gramenopoulos (Itek Corp., Optical Systems Div., Lexington, Mass.). In: Management and utilization of remote sensing data; Proceedings of the Symposium, Sioux Falls, S. Dak., October 29-November 1, 1973. Falls Church, Va., American Society of Photogrammetry, 1973, p. 432-446. 6 refs.

A resources satellite-data based, resource inventoring and updating system is described that combines multispectral and spatial pattern recognition techniques to produce thematic maps. This system has been applied to ERTS-1 MSS images, and the results obtained are discussed. M.V.E.

A74-16265 EROS cartographic progress. A. P. Colvocoresses and R. B. McEwen (U.S. Geological Survey, McLean, Va.). Photogrammetric Engineering, vol. 39, Dec. 1973, p. 1303-1309.

Preliminary results are given for the EROS cartographic program whose purpose is the development of a series of maps by using satellite and imagery techniques. The informative contents of maps, the geometric accuracy of images, and the first and second phases of the mapping process are discussed. The experiments of the Geological Survey associated with the program are reviewed. V.Z.

A74-17523 # Synoptic observations at a global scale. K. Clayton (East Anglia, University, Norwich, England). (British Interplanetary Society, Earth Observation Satellites Symposium, University College, London, England, Apr. 10-12, 1973.) British Interplanetary Society, Journal, vol. 27, Jan. 1974, p. 23-28.

Earth observation satellites are known to provide a basis for mapping both permanent and more ephemeral features of the earth's surface. While emphasis so far has been on their potential for detecting hazards such as floods, forest fires, etc., it is here suggested that their role in providing a uniform data base for mapping global distributions has been underestimated. (Author)

A74-17558 Experience with the program system Karin for the mapping of remote sensing information. E. R. Bosman, E. Clerici, K. Kubik (Rijkswaterstaat, The Hague, Netherlands), and D. Eckhart (International Institute for Aerial Survey and Earth Sciences, Delft, Netherlands). In: Machine processing of remotely sensed data; Proceedings of the Conference, West Lafayette, Ind., October 16-18, 1973. New York, Institute of Electrical and Electronics Engineers, Inc., 1973, p. 2B-14 to 2B-24. 6 refs.

A program system was jointly developed by NIWARS and Rijkswaterstaat, the Netherlands, for the mapping of geographic detail from single or overlapping remote sensing images (Sidelooking Radar, Infrared, a.o.). The system consists, similar to the conventional systems for aerial triangulation, of programs for strip formation, strip and block adjustment and for the plotting of the information. Examples of infrared and sidelooking radar projects are included to demonstrate the application of the system. (Author)

A74-17792 # Technology of large-scale aerial topographic surveys (Tekhnologiia krupnomasshtabnykh aerotopograficheskikh s'emok). N. A. Sokolova. Moscow, Izdatel'stvo Nedra, 1973. 184 p. 103 refs. In Russian. Specific requirements to be met by equipment and techniques in large-scale aerial mapping surveys are discussed. Attention is given to the improvement of photogrammetric precision by the elimination of errors due to the distortion and deformation of film in the determination of the altitudes of points on terrains, and due to instrumental error and erroneous point identifications in the determination of the planar positions of contours and objects. Distortion of aerial objective is also considered as the source of error. Recommendations are given concerning the adequate density of the geodetic network for a large-scale aerial topographic survey. V.Z.

A74-18928 Tests for the determination of the geometric accuracy of ERTS multispectral pictures (Versuche zur Ermittlung der geometrischen Genauigkeit von ERTS-Multispektral-Bildern). H.-P. Bähr and W. Schuhr, *Bildmessung und Luftbildwesen*, vol. 42, Jan. 1, 1974, p. 22-24. In German.

The questions investigated are concerned with the level of accuracy with which topographic points can be obtained from an ERTS picture and with the degree of absolute positional accuracy available to the user. The degree of accuracy improvement possible in the case of an employment of simple compensation methods is also explored as a basis for more extended cartographical applications and the analysis of dynamic processes. G.R.

A74-19097 # Experiments in the office decoding of aerial photographs in combination with stereoscopic relief drawing for the production of maps in a scale of 1:25,000 (Opyt kameral'nogo deshifrirovaniia aerosnimkov v komplekse so stereoskopicheskoi risovkoi rel'efa pri sozdanii kart masshtaba 1:25,000). N. P. Astakhova, A. V. Bazheeva, and V. G. Kotorskaia. *Geodeziia i Kartografiia*, Nov. 1973, p. 37-40. In Russian.

N74-10345 Wisconsin Univ., Madison. GEOPHYSICAL INVESTIGATIONS IN MARIE BYRD LAND, ANTARCTICA Ph.D. Thesis

John Edward Beitzel 1972 123 p Avail: Univ. Microfilms Order No. 73-7178

Avail: Univ. Witchings Criteria to 1997 100 During the 1966-67 Antarctic field season 4000 nautical miles of aeromagnetic data were collected in Marie Byrd Land, between 110 deg and 160 deg west longitude and within a 300 km belt along the Amundsen Sea coast. Concurrently, 190 gravity stations were established in the vicinity of the Ford Ranges, principally between 142 deg and 154 deg west longitude and between 76 deg and 78 deg south latitude. Total intensity profiles display narrow, high amplitude anomalies, probably largely associated with Cenozoic volcanics, in a zone stretching from approximately 142 W to 134 W. The residual total intensity map trends suggest a possible geologic province boundary near 142 W, separating the Mesozoic intrusive terrane of the Ford Ranges on the west from the Cenozoic volcanic province to the east.

N74-10354*# Bendix Corp., Southfield, Mich.

EOS MAPPING ACCURACY STUDY Final Report, Apr. -Aug. 1972

Robert B. Forrest, Thomas A. Eppes, and Robert J. Ouellette Mar. 1973 138 p refs

(Contract NAS5-21727; BRL Proj. 2516)

(NASA-CR-132820; BRL-6562) Avail: NTIS HC \$9.00 CSCL 088

Studies were performed to evaluate various image positioning methods for possible use in the earth observatory satellite (EOS) program and other earth resource imaging satellite programs. The primary goal is the generation of geometrically corrected and registered images, positioned with respect to the earth's surface. The EOS sensors which were considered were the thematic mapper, the return beam vidicon carnera, and the high resolution pointable imager. The image positioning methods evaluated consisted of various combinations of satellite data and ground control points, it was concluded that EOS attitude control system design must be considered as a part of the image positioning problem for EOS, along with image sensor design and ground image processing system design. Study results show that, with suitable efficiency for ground control point selection and matching activities during data processing, extensive reliance should be placed on use of ground control points for positioning the images obtained from EQS and similar programs. Author

N74-10371*# National Aeronautics and Space Administration. Goddard Space Flight Center, Greenbelt, Md.

DETAILED GEOID COMPUTATIONS FOR GEOS-C ALTIME-TER EXPERIMENT AREAS

James G. Marsh and Samir Vincent Oct, 1973 29 p refs Submitted for publication

(NASA-TM-X-70503: X-592-73-303) Avail: NTIS HC \$3.50 CSCL 08E

The GEOS-C spacecraft is scheduled to carry onboard a radar altimeter for the purpose of measuring the geoid undulations in oceanic areas. An independently derived goold map will provide a valuable complement to these experiments. A detailed gravimetric geoid is presented for the Atlantic and northeast Pacific Ocean areas based upon a combination of the Goddard Space Flight Center GEM-6 earth model and surface 1 deg x 1 deg gravity data. As part of this work a number of satellite derived gravity models were evaluated to establish the model which best represented the long wave length features of the geoid in the above mentioned area. Comparisons of the detailed geoid with the astrogeodetic data provided by the National Ocean Survey and dynamically derived tracking station heights indicate that the accuracy of this combined geoid is on the order of 2 meters or better where data was dense and 5 to 7 meters where data was less dense. Author

N74-10374*# National Aeronautics and Space Administration. Goddard Space Flight Center, Greenbelt, Md.

GLOBAL DETAILED GRAVIMETRIC GEOID

Samir Vincent (Computer Sciences Corp., Falls Church, Va.) and James G. Marsh Sep. 1973 44 p refs Submitted for publication

(NASA-TM-X-70492; X-592-73-266) Avail: NTIS HC \$4.25 CSCL 08E

A global detailed gravimetric geoid has been computed by combining the Goddard Space Flight Center GEM-4 gravity model derived from satellite and surface gravity data and surface 1 deg-by-1 deg mean free air gravity anomaly data. The accuracy of the geoid is + or - 2 meters on continents. 5 to 7 meters in areas where surface gravity data are sparse, and 10 to 15 meters in areas where no surface gravity data are available. Comparisons have been made with the astrogeodetic data provided by Rice (United States), Bomford (Europe), and Mather (Australia). Comparisons have also been carried out with geoid heights derived from satellite solutions for geocentric station coordinates in North America, the Caribbean, Europe, and Australia. Author

N74-10398# Army Foreign Science and Technology Center, Charlottesville, Va.

CHARACTERISITCS OF FOREIGN PHOTO MAPS

L. M. Goldman 3 Jan. 1973 11 p refs Transl. into ENGLISH from Geodez. Kartograf. (Moscow), no. 12, 1969 p 32-36 (AD-765899; FSTC-HT-23-970-72) Avail: NTIS CSCL 08/2

A literature review was conducted of articles published outside of the U.S.S.R. dealing with photomaps. The basic variations of photomaps are listed along with their advantages and shortcomings. The status of photomap technology in various countries is DIG summarized.

N74-10405# Army Foreign Science and Technology Center, Charlottesville, Vs.

INVESTIGATION OF ACCURACY OF INDIVIDUAL PHOTO-TRIANGULATION PROCESS BY METHODS OF MATHE-

MATICAL STATISTICS

V. A. Polyakova 1 Nov. 1972 9 p refs Transl. into ENGLISH from Geodez, i Kartograf. (Moscow), no. 6, 1971 p 52-56 (AD-765967); FSTC-HT-23-917-72) Avail: NTIS CSCL 08/2

Statistics developed from large samples of photographs of varying quality are used to determine the distribution of measurement errors and errors in coordinating adjacent photographs. Tables are given for the case of aerial photographs at Author (GRA) a scale of 1:25.000.

N74-11151*# Battelle Columbus Labs., Ohio. CALIBRATION AND EVALUATION OF SKYLAB ALTIMETRY FOR GEODETIC DETERMINATION OF THE GEOID Progress Report. 1-31 Oct. 1973

A. G. Mourad and D. M. J. Fubara, Principal Investigators 16 Nov. 1973 25 p refs - EREP

(Contract NAS9-13276)

(574-10013; NASA-CR-135854; PR-8) Avail: NTIS HC \$3.25 CSCL 08E

N74-11197*# Battelle Columbus Labs., Ohio. GEODETIC ANALYSIS OF SKYLAB ALTIMETRY PRE-LIMINARY DATA - SL/2 EREP PASS 9

A. G. Mourad, Principal Investigator and D. M. J. Fubara 21 Nov. 1973 28 p refs Presented at the Fall Ann. Meeting of the Am. Geophys. Union, San Francisco, 11 Dec. 1973 EREP (Contract NAS9-13276)

(E74-10086: NASA-CR-135975) Avail: NTIS HC \$3.50 CSCL 08E

The author has identified the following significant results. The analysis was based on a time series intrinsic relationship between the satellite ephemeris, altimeter measured ranges, and the corresponding a priori values of subsatellite geoidal heights. Using sequential least squares processing with parameter weighting, the objective was to recover (1) the absolute geoidal heights of the subsetellite points, and (2) the associated altimeter calibration constant(s). Preliminary results from Skylab altimetry are given, using various combinations of orbit ephemeris and altimeter ranges as computed differently by NASA/JSC and NASA/Wallops. The influences of orbit accuracy, weighting functions, and a priori ground truth are described, based on the various combination solutions. It is shown that to deduce geoidal height by merely subtracting the height of the satellite from the altimeter range is inadmissible. The results of such direct subtraction can be very misleading if the orbit used is computed from data that included altimeter data used as height constraints. In view of the current state of knowledge, the use of geodetic ground truth samples as control benchmarks appears indispensable for the recovery of absolute geoidal heights with correct scale.

N74-12107 Ohio State Univ., Columbus.

APPLICATION OF KINEMATICAL GEODESY FOR DETER-MINING THE SHORT WAVE LENGTH COMPONENTS OF THE GRAVITY FIELD BY SATELLITE GRADIOMETRY Ph.D. Thesis

George Bruce Reed 1973 173 p

Avail: Univ. Microfilms Order No. 73-18944

A geodesy oriented investigation was carried out to develop a possible procedure for the use of satellite gradient measurements in obtaining gravity boundary values and to determine if gradiometry can provide, with sufficient accuracy, discrete geopotential information equivalent to harmonic degree 90. Since real data was not available, the investigation relied heavily on computer simulation experiments in the form of simulated squares solutions. Further, because of various proposals for gradiometer instrumentation which are under development, simulations were limited to two possible instrument configurations: (1) A hardmounted system capable of sensing five independent components of the gravity gradient tensor mounted in satellite utilizing active attitude control and gradient torque stabilization; (2) A rotating system which produces a harmonic oscillating signal which can be analyzed in terms of signal amplitude as a function of three components of the gravity gradient tensor, and which is attitude controlled by spin stabilization. Dissert, Abstr.

03 GEODESY AND CARTOGRAPHY

N74-12118*# Naval Research Lab., Washington, D.C. TERRAIN PROPERTIES AND TOPOGRAPHY FROM SKYLAB ALTIMETRY Monthly Progress Report, Oct. 1973 Altan Shapiro, Principal Investigator 27 Nov. 1973 2 n EREP (NASA Order T-4716-B) (F74-10028: NASA-CR-135869) Avail: NTIS HC \$3.00 CSCL ORE N74-13033*# Geological Survey, Washington, D.C. OVERALL EVALUATION OF ERTS IMAGERY FOR CARTO-

GRAPHIC APPLICATION Progress Report, 1 Jul. - 1 Sep. 1973 Alden P. Colvocoresses, Principal Investigator 24 Sep. 1973 16 p ref ERTS (NASA Order S-70243-AG-2) (E74-10106; NASA-CR-136097) Avail: NTIS HC \$3.00 CSCL ORR

N74-13034*# Geological Survey, Washington, D.C. Topographic ni.

INVESTIGATION OF ERTS/RBV IMAGERY FOR PHOTO-MAPPING OF THE UNITED STATES Progress Report, 1 Jul. - 31 Aug. 1973

Joseph T. Pilonero, Principal Investigator 1 Sep. 1973 2 p ERTS

(NASA Order S-70243-AG)

(E74-10107: NASA-CR-136098) Avail: NTIS HC \$3.00 CSCL ne a

N74-13035*# Geological Survey, Washington, D.C. THE CARTOGRAPHIC APPLICATION OF ERTS/RBV IMAGERY IN POLAR REGIONS Progress Report, 1 Jul. -31 Aug. 1973

William R. MacDonald, Principal Investigator 1 Sep. 1973 3 p ERTS

(NASA Order S-70243-AG-2)

(E74-10108; NASA-CR-136099) Avail: NTIS HC \$3.00 CSCL ÓRB

N74-13063*∦ Alaska Univ., Fairbanka. Identification, definition and mapping of TERRESTRIAL ECOSYSTEMS IN INTERIOR ALASKA **Bimonthly Progress Report**

James H. Anderson, Principal Investigator 30 Nov. 1973 18 p refs ERTS

(Contract NAS5-21833)

(E74-10137; NASA-CR-136182; BMPR-8) Avail: NTIS HC \$3.00 CSCL 088

The author has identified the following significant results. The vegetation map in preparation at the time of the last report was refined and labeled. This map is presented as an indication of the spatial and classificatory detail possible from interpretations of enlarged ERTS-1 color photographs. Using this map, areas covered by the several vegetation types characterized by white spruce were determined by planimetry. A 1:63,360 scale land use map of the Juneau area was drawn. This map incorporates the land use classification system now under development by the U.S. Geological Survey. The ERTS-1 images used in making the Juneau map were used to determine changes in surface area of the terminal zones of advancing and receding glaciers, the Taku, Norris, and Mendenhali. A new 1:63,360 scale land use map of the Bonanza Creek Experimental Forest and vicinity was drawn. Several excellent new sciences of test areas were received from NASA in color-infrared transparency format. These are being used for making photographic prints for analysis and mapping according to procedures outlined in this report.

N74-13064*# Battelle Columbus Labs., Ohio. CALIBRATION AND EVALUATION OF SKYLAB ALTIMETRY FOR GEODETIC DETERMINATION OF THE GEOID Progress Report, 1-30 Nov. 1973

A. G. Mourad and D. M. J. Fubara, Principal Investigators 30, Nov. 1973 13 p refs EREP (Contract NAS9-13276) (E74-10138: NASA-CR-136183: PR-9) Avail: NTIC HC \$3.00 CSCL 08E

N74-13148*# Michigan State Univ., East Lansing. Project for the Use of Remote Sensing in Land Use Policy Formulation. USERS GUIDE TO HIGH ALTITUDE IMAGERY OF MICH-IGAN Apr. 1973 40 p (Grant NGL-23-004-083) (NASA-CR-136222) Avail: NTIS HC \$4.00 CSCL 088 A guide to the high altitude imagery of Michigan outlines

the areas of the state covered by selected recent high altitude aircraft and Earth Resources Technology Satellite flights. The types of remote sensing used are described. Maps of the flight coverage areas are included along with price lists of available KMM imagery.

N74-14024*# Geological Survey, Washington, D.C. INVESTIGATION OF SKYLAB IMAGERY FOR APPLICATION TO THEMATIC MAPPING Quarterly Progress Report. 1 Aug. - 31 Oct. 1973 Doyle G. Smith, Principal Investigator 26 Nov. 1973 2 p COCO (NASA Order T-4649-B) (E74-10156: NASA-CR-136283) Avail: NTIS HC \$3.00 CSCL OBB

N74-14025*# Geological Survey, Reston, Va. National Center

CARTOGRAPHIC EVALUATION OF SKYLAB-A 8-192 SCANNER IMAGES Quarterly Progress Report, 1 Aug. -31 Oct. 1973 John D. McLeurin, Principal Investigator 31 Oct. 1973 5 p. EREP (NASA Order T-4111-8)

(E74-10157: NASA-CR-136284) Avail: NTIS HC \$3.00 CSCL OBB

N74-14038*# Naval Research Lab., Weshington, D.C. TERRAIN PROPERTIES AND TOPOGRAPHY FROM SKYLAB ALTIMETRY Monthly Progress Report, Nov. 1973 Allen Shepiro, Principal Investigator 7 Jan. 1974 1 p EREP (NASA Order T-4718-B) (E74-10170; NASA-CR-136297) Avail: NTIS HC \$3.00 CSCL ORE

N74-14046*# Earth Satellite Corp., Washington, D.C. FACILITATING THE EXPLOITATION OF ERTS IMAGERY USING SNOW ENHANCEMENT TECHNIQUES Bimonthly Progress Report, 1 Nov. - 31 Dec. 1973

Frank J. Wobber, Kenneth R. Martin, Principal Investigators, Roger V Amato, and Thomas Leshendok, 4 Jan. 1974, 10 p. ERTS (Contract NAS5-21744)

(E74-10180; NASA-CR-136311) Avail: NTIS HC \$3.00 CSCL 058

The author has identified the following significant results. The procedure for conducting a regional geological mapping program utilizing snow-enhanced ERTS-1 imagery has been summarized. While it is recognized that mapping procedures in geological programs will vary from area to area and from geologist to geologist, it is believed that the procedure tested in this project is applicable over a wide range of mapping programs. The procedure is designed to maximize the utility and value of ERTS-1 imagery and aerial photography within the initial phase of geological mapping programs. Sample products which represent interim steps in the mapping formula (e.g. the ERTS Fracture-Lineament Map) have been prepared. A full account of these procedures and products will be included within the Snow Enhancement Users Manual.

N74 14048⁴# Geological Survey, Reston, Va. THE CARTOGRAPHIC APPLICATION OF ERTS RBV IMAGERY IN POLAR REGIONS Progress Report, 1 Sep. -31 Oct 1973

William R. MacDonald, Principal Investigator, 1, Nov. 1973, 4, p. ERTS

(NASA Order S-70243-AG-2)

(E74-10182: NASA-CR-136321) Avail: NTIS HC \$3.00 CSCL **ARR**

N74-14049*# Geological Survey, Washington, D.C. OVERALL EVALUATION OF ERTS IMAGERY FOR CARTO-GRAPHIC APPLICATION Progress Report, 1 Sep. - 1 Nov. 1973

Alden P. Colvocoresses, Principal Investigator 13 Nov. 1973 2 p ERTS

(NASA Order S-70243-AG-2)

(E74-10183; NASA-CR-136322) Avail: NTIS HC \$3.00 CSCL 088

N74-14055*# National Ocean Survey Rockville Md. Photogrammetric Research Branch

SKYLAB A PROPOSAL AEROTRIANGULATION WITH VERY SMALL SCALE PHOTOGRAPHY Quarterly Report, 15 Oct. 1973 - 15 Jan. 1974 Morton Keller, Principal Investigator 15 Jan, 1974 1 p

EREP (NASA Order T-4110-8)

(E74-10191; NASA-CR-136332) Avail: NTIS HC \$3.00

N74-15007*# Battelle Columbus Labs., Ohio.

CALIBRATION AND EVALUATION OF SKYLAB ALTIMETRY FOR GEODETIC DETERMINATION OF THE GEOID Progress Report, 1-31 Dec. 1973

A. G. Mourad and D. M. J. Fubara, Principal Investigators 17 Jan. 1974 9 p ref EREP

(Contract NAS9-13276)

(E74-10199; NASA-CR-136381; PR-10) Avail NTIS HC \$3.00 CSCL 08E

N74-15023*# Servicio Geologico de Bolivia. La Paz.

SPACE PHOTOMAP OF THE SUBRE - BOLIVIA REGION C. E. Brockmann, Principal Investigator and F. Ocampo Villa [1973] 10 p Sponsored by NASA Original contains color imagery. Original photography may be purchased from the EROS Data, Center, 10th and Dakota Avenue, Sioux Falls, S. D. 57198 ERTS

(E74-10216; NASA-CR-136479) Avail: NTIS HC \$3.00 CSCL 08B

N74-15026*# Geological Survey, Reston, Va. OVERALL EVALUATION OF SKYLAB (EREP) IMAGES FOR

CARTOGRAPHIC APPLICATION Progress Report, 1 Aug. -31 Dec. 1973

Alden P. Colvocoresses, Principal Investigator, 1 Jan. 1974, 2 p. FREP

(NASA Order T-5395-B)

(E74-10220; NASA-CR-136483) Avail: NTIS HC \$3.00 CSCL **ORB**

N74-15041*# Itek Corp., Lexington, Mass. Optical Systems Div.

AUTOMATED THEMATIC MAPPING AND CHANGE DETECTION OF ERTS-A IMAGES Interim Report, Feb. Jul. 1973

Nicholas Gramenopoulos, Principal Investigator Aug. 1973 73 p refs Original contains imagery. Original photography may be purchased from the EROS Data Center, 10th and Dakota Avenue, Sioux Falls, S. D. 57198 ERTS

(Contract NAS5-21766)

(E74-10236: NASA-CR-136556) Avail: NTIS HC \$5.75 CSCL ORR

The author has identified the following significant results. For the recognition of terrain types, spatial signatures are developed from the diffraction patterns of small areas of ERTS-1 images. This knowledge is exploited for the measurements of a small number of meaningful spatial features from the digital Fourier transforms of ERTS-1 image cells containing 32 x 32 picture elements. Using these spatial features and a heuristic algorithm, the terrain types in the vicinity of Phoenix, Arizona were recognized by the computer with a high accuracy. Then, the spatial features were combined with spectral features and using the maximum likelihood criterion the recognition accuracy of terrain types increased substantially. It was determined that the recognition accuracy with the maximum likelihood criterion depends on the statistics of the feature vectors. Nonlinear transformations of the feature vectors are required so that the terrain class statistics become approximately Gaussian. It was also determined that for a given geographic area the statistics of the classes remain invariable for a period of a month but vary substantially between seasons.

N74-15054# Institut fuer Angewandte Geodaesie, Frankfurt am Main (West Germany).

CARTOGRAPHIC AND SURVEYING REPORTS. SERIES 1: ORIGINAL STUDIES [NACHRICHTEN AUS DEM KARTEN-UND VERMESSUNGSWESEN. REIHE 1: ORIGINALBEI-TRAFGE

1973 42 p refs in GERMAN: ENGLISH summary (Bull-63) Avail: NTIS HC \$4,25

In the past ten years the technological progress in the construction of light aircraft has been extremely great. Its influence on the geosciences, especially on aerial surveying, is studied. Numerous data on modern aircraft are given in table form.

Author

N74-15055# Institut fuer Angewandte Geodaesie, Frankfurt am Main (West Germany).

CARTOGRAPHIC AND SURVEYING REPORTS. SERIES 1: ORIGINAL STUDIES [NACHRICHTEN AUS DEM KARTEN-UND VERMESSUNGSWESEN. REIHE 1: ORIGINALBEI-TRAEGE

1973 89 p refs in GERMAN; ENGLISH summary (Bull-60) Avail: NTIS HC \$6.50

The Fertsch effect in photogrammetry is considered by using a usable measure of altimetric error sources in drawing contour lines. 30 topographic geomorphological map samples 1:25,000 are utilized as a basis of computing mean and average values of inclination of banks and terrain slopes: these data are then used for estimating orthophotographic errors. Examples of photographic processing of orthophotographs are included.

Author

04 GEOLOGY AND MINERAL RESOURCES

GEOLOGY AND MINERAL RESOURCES

Includes mineral deposits, petroleum deposits, spectral properties of rocks, geological exploration, and lithology.

A74-12803 # Recent advances in geologic applications of remote sensing from space. A. F. Gregory and H. D. Moore (Gregory Geoscience, Ltd., Ottawa, Canada). International Astronautical Federation, International Astronautical Congress, 24th, Baku, Azerbaidzhan SSR, Oct. 7-13, 1973, Paper. 34 p. 35 refs.

Remote sensing of geology from space is shown to be now in transition from space research to applied geological research and practical application. The use of ERTS images for direct interpretation of geology, as a guide in planning and managing field operations, and as a basis for preliminary recording of regional traverses is examined. It is shown how rock and soil classes can be extrapolated on the image by correlating with available field data and verifying with selected traverses. V.P.

A74-12955 Aerial electromagnetic teledetection in eruptive terrains (La télédétection électromagnétique sérienne en terrains éruptifs). S. Paul (Laboratoire de Volcanologie-Pétrographie, Orsay, Essonne, France). *La Recherche Spatiale*, vol. 12, Sept.-Oct. 1973, p. 14-16. In French.

Tests were carried out in the Chaine des Puys, the Massifs of the Mont-Dore and the Cantal, as well as in the region of Agde. In the day photographs were taken with panchromatic, infrared, and black and white emulsions at an altitude of 4500 m. At night radiometer observations were made at 1700 m altitude during the period two hours after twilight and two hours before dawn. Results are given of analyses of surface geothermal data revealed in the electromagnetic windows of 3 to 5 micron and 10.5 to 12.5 micron. Contributions of multiband analysis (between 0.4 and 0.9 micron) to the morphostructural knowledge of the volcanic structures of the Chaine des Puys are discussed.

A74-14891 Spectral geological content of ERTS-1 imagery over a variety of geological terranes in New York State. Y. W. Isachsen (New York State Museum and Science Service, Albany; Rensselaer Polytechnic Institute, Troy, N.Y.). In: Management and utilization of remote sensing data; Proceedings of the Symposium, Sioux Falls, S. Dak., October 29-November 1, 1973.

Falls Church, Va., American Society of Photogrammetry, 1973, p. 342-363, 13 refs.

A74-14893 * Spectral ratio imaging methods for geological remote sensing from aircraft and satellites. R. K. Vincent (Michigan, Environmental Research Institute, Ann Arbor, Mich.). In: Management and utilization of remote sensing data; Proceedings of the Symposium, Sioux Falls, S. Dak., October 29-November 1, 1973. Falls Church, Va., American Society of Photo-

grammetry, 1973, p. 377-397. 9 refs. ARPA Contract No. HO-210041; Contracts No. NAS9-9784; No. NAS5-2183.

An improved photogrammetric technique (scannergrammetry) for the production of ratio images from multispectral scanner data is described. The multispectral technique is less affected by variations in atmospheric and solar illumination levels than single-channel scanner imagery of aerial photographs. Another advantage of the multispectral technique is the proportionality between ratios of a target deduced from ratio images, on the one hand, and ratios of reflectances calculated from laboratory spectra of samples from the target area, on the other hand. Several representative ratio images from aircraft and satellite data in the visible, reflective IR, and thermal IR regions are included. The geological applications suggested for ratio scannergrammetry include exploration of construction materials, soils, stratigraphy, volcanic ash flows, beaches, and sand dunes. V.Z.

A74-14932 Equipment for carrying out quantitative geoelectromagnetic model experiments. O. P. Verma and V. K. Gaur (Roorkee, University, Roorkee, India). *Pure and Applied Geophysics*, vol. 110, no. 9, 1973, p. 2085-2098. 9 refs. Research supported by the Council of Scientific and Industrial Research.

The paper describes equipment designed to study the effect of a conducting host-rock overburden on the electromagnetic anomaly of sulphide ore bodies embedded therein. The model was constructed strictly according to the theory of electromagnetic similitude so as to constitute a direct reading reproduction of the field vectors. The experiments were conducted at a fixed, crystal-controlled frequency of 100 kHz using mainly a graphite sheet immersed in a dilute hydrochloric acid solution of predetermined conductivity to simulate vein and manto type of ore deposits surrounded by a partially conducting zone. Both the inphase and quadrature components of the anomaly were measured in terms of the primary field after elimination of the regional anomaly by means of a measuring bridge and a compensator. (Author)

A74-17805 # The Nicaragua earthquake - Aerial photography for disaster assessment and damage. D. Garofalo and F. J. Wobber. *Photographic Applications in Science, Technology and Medicine*, vol. 9, Jan. 1974, p. 18, 19, 36-38.

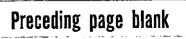
Analysis of NASA aerial photography of the Managua earthquake to evaluate its use for earthquake disaster assessment, support of relief efforts, reconstruction planning, and geological analysis. It is shown that both pre- and post-earthquake photoanalysis provide data which can help to ensure the safety of persons living within earthquake-prone areas. Analysis of pre-earthquake photography is useful for emergency contingency, damage avoidance, and reconstruction planning. Post-earthquake remote sensing records provide data useful for facilitating the relief of disaster victims. Used in combination, comparative pre- and post-earthquake aerial photographs can aid in damage assessment, including economic analysis of destroyed or damaged facilities. A.B.K.

A74-17870 * Application of real-time mass spectrometric techniques to environmental organic geochemistry. II - Organic matter in San Francisco Bay area water, B. R. Simoneit, A. L. Burlingame (California, University, Berkeley, Calif.), D. H. Smith, and G. Eglinton (Bristol, University, Bristol, England). Archives of Environmental Contamination and Toxicology, vol. 1, no. 3, 1973, p. 193-208. 24 refs. Grant No. NGL-05-003-003.

A74-17988 Mapping of subsurface natural resources using pseudo-noise electromagnetic signals. E. A. Quincy, J. E. Lindsay, Jr., W. Davenport, and G. L. Pope (Wyoming, University, Laramie, Wyo.). In: National Telecommunications Conference, Atlanta, Ga., November 26-28, 1973, Conference Record. Volume 1.

New York, Institute of Electrical and Electronics Engineers, Inc., 1973, p. 9E-1 to 9E-8. 16 refs. Research supported by the State of Wyoming Department of Economic Planning and Development, and University of Wyoming.

An experimental system is described which utilizes pseudo-noise (PN), cross-correlation techniques to characterize subsurface conducting bodies such as those pertaining to natural resources. The



04 GEOLOGY AND MINERAL RESOURCES

system is essentially an extension of the loop-loop, transientelectromagnetic, induction systems used in ore prospecting. In lieu of a low duty-cycle pulse, this system transmits a wide-bandwidth PN digital waveform. The mapping signature is obtained by crosscorrelation of the received signal with a replica of the sounding PN waveform. The receiver also averages several signatures to improve the SNR. (Author)

A74-18659 # Application of ERTS-1 imagery in geology and hydrology to selected test sites in Iran. K. Ebtehadj (Plan and Budget Organization, Remote Sensing and Data Collection Div., Teheran, Iran). American Institute of Aeronautics and Astronautics, Annual Meeting and Technical Display, 10th, Washington, D.C., Jan. 28-30, 1974, Paper 74-251. 9 p. 5 refs. Members, \$1.50; nonmembers, \$2.00.

ERTS-1 imagery of selected test sites in Iran was studied in detail, with emphasis on geological and hydrological phenomena. As a result, a previously unknown fault about 800 kilometers long was identified, and another fault approximately 1880 kilometers in length was traced with notable differences in pattern and direction when compared to available maps. Detailed analysis of satellite photography of southern Iran revealed numerous faults of varying length. Furthermore, several new lakes were observed in the southwestern region of the country, and the water fluctuation of the Daryae-Namak (Salt Lake) was studied using ERTS-1 repetitive imagery coverage. (Author)

N74-11145*# Maryland Geological Survey, Baltimore. [GEOLOGICAL SURVEY OF MARYLAND USING EREP FLIGHT DATA] Quarterly Report

Kenneth N. Weaver, Principal Investigator 12 Nov. 1973 2 p

(Contract NAS9-13294)

(E74-10004; NASA-CR-135845) Avail: NTIS HC \$3.00 CSCL 08G

The author has identified the following significant results. Underflight photography has been used in the Baltimore County mined land inventory to determine areas of disturbed land where surface mining of sand and ground clay, or stone has taken place. Both active and abandoned pits and quarries were located. Aircraft data has been used to update cultural features of Calvert, Caroline, St. Mary's, Somerset, Talbot, and Wicomico Counties. Islands have been located and catalogued for comparison with older film and map data for erosion data. Strip mined areas are being mapped to obtain total area disturbed to aid in future mining and reclamation problems. Coastal estuarine and Atlantic Coast features are being studied to determine nearshore bedforms, sedimentary, and erosional patterns, and manmade influence on natural systems.

N74-11148*# Texas Instruments, Inc., Dallas. Services Group.

ERTS-1 IMAGERY USE IN RECONNAISSANCE PROSPECT-ING: EVALUATION OF THE COMMERCIAL UTILITY OF ERTS-1 IMAGERY IN STRUCTURAL RECONNAISSANCE FOR MINERALS AND PETROLEUM Interim Report, 1 Mar. - 31 Aug. 1973

D. F. Saunders, Principal Investigator, G. Thomas, and F. E. Kinsman Sep. 1973 37 p refs Original contains imagery. Original photography may be purchased from the EROS Data Center, 10th and Dakota Avenue, Sioux Falls, S. D. 57198 ERTS

(Contract NAS5-21796)

(E74-10007; NASA-CR-135848; U1-702700-2) Avail: NTIS HC \$4.00 CSCL 08G

The author has identified the following significant results. Five areas of North America (North Slope, Alaska; Superior Province, Canada; Williston Basin, Montana; Colorado; and New Mexico-West Texas) are being studied for discernibility of geological evidence on ERTS-1 imagery. Evidence mapped is compared with known mineral/hydrocarbon accumulations to determine the value of the imagery in commercial exploration programs. The conclusion is that there is a great advantage in photogeologic interpretation from the satellite viewpoint to provide a truly synoptic examination of regional geologic features. In addition to detecting lineaments which may be continental in scale, many large circular or curvilinear tonal or dissection patterns not generally detected on conventional aerial photos have been discovered. Preliminary analysis of these lineaments and curvilinear anomalies has established close empirical relationships between these features and both mineral deposits and the structure of sedimentary basins. Details are presented of the Colorado

N74-11150⁴# Nevada Univ., Reno. Mackay School of Mines. THE GREAT BASIN INVESTIGATION Monthly Progress Report, Oct. 1973

Jack G. Quade, Principal Investigator Oct. 1973 2 p EREP (Contract NAS9-13274)

(E74-10012; NASA-CR-135853) Avail: NTIS HC \$3.00 CSCL 08E

N74-11152*# Colorado School of Mines, Golden. Dept. of Geology.

GEOLOGIC AND MINERAL AND WATER RESOURCES INVESTIGATIONS IN WESTERN COLORADO, USING SKYLAB EREP DATA Monthly Progress Report, Oct. 1973 Keenan Lee, Principal Investigator 14 Nov. 1973 5 p EREP (Contract NAS9-13394)

(E74-10014: NASA-CR-135855) Avail: NTIS HC \$3.00 CSCL 08F

N74-11153*# Smithsonian Astrophysical Observatory, Cambridge, Mass.

MAPPING OF THE MAJOR STRUCTURES OF THE AFRICAN RIFT SYSTEM Progress Report, 1 Jul. - 31 Aug. 1973 Paul Mohr, Principal-Investigator 31 Aug. 1973 2 p ERTS (Contract NAS5-21748)

(E74-10015; NASA-CR-135856) Avail: NTIS HC \$3.00 CSCL 088

The author has identified the following significant results. The new fault map of the main Ethiopian rift, based on aerial photo compilations, generally agrees well with the maps produced from ERTS-1 imagery. Characteristically, the ERTS-1 imagery shows some of the major faults to be more extensive than realized from ground studies, though due to the angle of sun illumination some east-facing fault scarps are not easily discernible on the imagery. The Corbetti caldera, shows up surprisingly poor on the imagery, and is shown to be an adjunct to an older, larger caldera now occupied by Lakes Awassa and Shallo. The lithological boundaries mapped by De Paola in the rift are difficult to discern on the ERTS-1 imagery. On the Somalian plateau, east of the rift, a denuded caldera has been identified as the source of much of the lavas of the Batu Mountains. Further south, ERTS-1 imagery amplifies the structural and lithological mapping of the Precambrian rocks of the Shakisso-Arero area, and of the Kenya-Ethiopia border region. For the first time with some certainty, it is now possible to say that on the evidence of the ERTS-1 imagery, the Western Rift does not continue northeast beyond the Sudan-Uganda border, and is thus not to be sought in western Ethiopia.

N74-11159*# State of Ohio Dept. of Development, Columbus. RELEVANCE OF ERTS TO THE STATE OF OHIO Progress Report, Sep. - Oct. 1973

David C. Sweet, Principal Investigator Oct. 1973 8 p Original contains imagery. Original photography may be purchased from the EROS Data Center, 10th and Dakota Avenue, Sioux Falls. S. D. 57198 ERTS

(Contract NAS5-21782)

(E74-10024; NASA-CR-135865) Avail: NTIS HC \$3.00 CSCL 08B

N74-11163*# California Earth Science Corp., Santa Monica. FAULT TECTONICS AND EARTHQUAKE HAZARDS IN THE PENINSULAR RANGES. SOUTHERN CALIFORNIA Monthly Progress Report, Oct. 1973

Paul M. Merifield, Principal Investigator 5 Nov. 1973 2 p EREP

(Contract NAS2-7698) (E74-10042; NASA-CR-135883; MPR-5) Avail: NTIS HC \$3.00 CSCL 086

N74-11166*# Alaska Univ., Fairbanks. EVALUATION OF FEASIBILITY OF MAPPING SEISMICALLY ACTIVE FAULTS IN ALASKA Bimonthly Progress Report Larry Gedney, Principal Investigator 8 Oct. 1973 2 p refs ERTS (Contract NAS5-21833) (E74-10045: NASA-CR-135886; BMPR-7) Avail: NTIS HC

N74-11167*# Delaware Univ., Newark. Coll. of Marine Studies

DYNAMICS OF PLANKTON POPULATIONS IN UPWELLING AREAS

Karl-Heinz Szekielde, Principal Investigator Aug. 1973 12 p EREP

(Contract -NAS9-13344)

\$3.00 CSCL 08C

(E74-10046; NASA-CR-135887) Avail: NTIS HC \$3.00 CSCL ORA

N74-11177*# Kennecott Exploration, Inc., Salt Lake City, Utah. Exploration Services Dept.

RECOGNITION OF THE GEOLOGIC FRAMEWORK OF PORPHYRY COPPER DEPOSITS ON ERTS-1 IMAGERY Progress Report, Sep. Oct. 1873 John C. Wilson, Principal Investigator 6 Nov. 1973 2 p

ERTS

(Contract NAS5-21769)

(E74-10056; NASA-CR-135897) Avail: NTIS HC \$3.00 CSCL OBG

N74-11178*# Geological Survey, Denver, Colo. REMOTE SENSING GEOPHYSICS FROM SKYLAB Status Report. Oct. 1973

Kenneth Watson, Principal Investigator 26 Oct. 1973 2 p FREP

(NASA Order T-8555-B)

(E74-10057: NASA-CR-135957) Avail: NTIS HC \$3.00 CSCL OBE

N74-11185*# Dartmouth Coll., Hanover, N.H. Dept. of Earth Sciences.

VOLCANIC ACTIVITY AND BATELLITE-DETECTED THER-MAL ANOMALIES AT CENTRAL AMERICAN VOLCANOES Progress Report, Aug. - Oct. 1973

Richard E. Stoiber, Principal Investigator and William I. Rose, Jr. (Michigan Technological Univ.) Oct. 1973 5 p EREP (Contract NAS9-13311)

(E74-10068; NASA-CR-135821) Avail: NTIS HC \$3.00 CSCL 08F

The author has identified the following significant results. A large nuce ardente eruption occurred at Santiaguito volcano, within the test area on 18 September 1973. Through a system of local observers, the eruption has been described, reported to the international scientific community, extent of affected area mapped, and the new ash sampled. A more extensive report on this event will be prepared. The eruption is an excellent example of the kind of volcanic situation in which satellite thermal imagery might be useful. The Santiaguito dome is a complex mass with a whole series of historically active vents. It's location makes access difficult, yet its activity is of great concern to large agricultrual copulations who live downslope. Santiaguito has produced a number of large eruptions with little apparent warning. In the earlier ground survey large thermal anomalies were identified at Santiaguito. There is no way of knowing whether satellite monitoring could have detected changes in thermal anomaly patterns related to this recent event, but the position of thermal anomalies on Santiaguito and any changes in their character would be relevant information.

N74-11188⁴∰ Geological Survay, Washington, D.C. SATELLITE GEOLOGICAL AND GEOPHYSICAL REMOTE SENSING OF ICELAND Progress Report, 15 Jan. - 31 Aug. 1973

Richard S. Williams, Jr., Principal Investigator 1 Sep. 1973 28 p refs ERTS

(NASA Order S-70243-AG)

(E74-10073; NASA-CR-135816) Avail: NTIS HC \$3.50 CSCL OBG

The author has identified the following significant results. Under a binational, multidisciplinany experiment ERTS-1 imagery is being used to measure and map dynamic natural phenomena in Iceland. A few of the initial results from the project are: (1) a large variety of geological and volcanic features can be studied. particularly on imagery acquired at low sun angle (< 10 deg), which have not been previously recognized; (2) under optimum snow cover conditions, geothermal areas can be discerned by their snowmelt pattern or by warm spring discharge into frozen takes; (3) a variety of map types at scale of 1:1,000,000 and 1:500,000, can be complied, made more acourate, or updated (changes in coattline, glaciers, lakes, etc.); (4) the persistence of snow in the highland areas, during the summer months, has important ramifications to rangeland management; (5) false color composites (MSS) permitted the mapping of four types of vegetation; forested, reclaimed, cultivated areas and presslands, and the mapping of the seasonal change of the vegetation, all of high value to rangeland management when complete, repetitive coverage of Iceland becomes a reality with an operational astellite; and (6) the volcanic eruption on Heimaey was recorded.

N74-11189*# Geological Survey, Denver, Colo. APPLICATION OF ERTS-1 IMAGERY TO DETECTING AND MAPPING MODERN EROSION FEATURES, AND TO MONITORING EROSIONAL CHANGES, IN SOUTHERN ARIZONA Progress Report, 1 Feb. - 31 Jul. 1973 Roger B. Morrison, Principal Investigator and Maurice E. Cooley

1 Aug. 1973 11 p refs ERTS

(NASA Order S-70243-AG-4)

(E74-10074; NASA-CR-135815) Avail: NTIS HC \$3.00 CSCL 088

The author has identified the following significant results. ERTS-1 multispectral images have been used, without additional data, to prepare three maps at 1:1 million scale of the 18,000 sq. mi. project area: (1) modern (post-1890 A. D.) erroyos and channels: (2) types of stream channels; and (3) potential erodibility of soils; surficial deposits, and bedrock. Also completed was the collection and compilation of ground truth geologic, soil, and hydrologic data. Field studies to obtain ground control for the photointerpretive mapping include: (1) measurements, at many sites, of the depth, width, and channel characteristics of arroyos and gullies, and cross profiles of stream channels, flood plains, and Holocene terraces; and (2) stratigraphic measurements of the Holocene alluvial deposits. Significant conclusions from these extensive stratigraphic studies are: Slow deposition of sediment was the dominant process on stream lowlands throughout the project area for at least 2000 years prior to 1890 A.D. The deposition was broken by only two relatively brief and minor erosional episodes of regional importance, when channels no more than a third of the depth of modern channels were cut. The modern erosion has produced within about 80 years substantially more and larger arroyos than any erosion episode during the last 2000 years, and the end is not in sight.

N74-11190*# Geological Survey, Washington, D.C. EVALUATION OF ERTS-1 DATA APPLICATIONS TO GEOLOGIC MAPPING, STRUCTURAL ANALYSIS AND MINERAL RESOURCE INVENTORY OF SOUTH AMERICA WITH SPECIAL EMPHASIS ON THE ANDES MOUNTAIN REGION Progress Report, 15 Jan. - 31 Aug. 1973

William D. Carter, Principal Investigator 1 Sep. 1973 28 p refs ERTS

(NASA Order S-70243-AG)

(E74-10075; NASA-CR-135814) Avail: NTIS HC \$3.50 CSCL 068

. The author has identified the following significant results. ERTS-1 data is ideally suited for small-scale geologic mapping and structural analysis of remote, inaccessible areas such as the Andes of South America. The synoptic view of large areas, low sun-angle and multispectral nature of the images provide the right ingredients for improving existing geologic and other maps of the regions. In most areas it has been possible to compile geologic, drainage, and cultural interpretive overlays to individual scenes mainly using MSS bands 4, 5, and 7. A test image mosaic using MSS band 6 is being compiled for Test Area 7 (La Paz, Bolivia). It will be at a scale of 1:1.000.000 and cover 4 x 6 degrees of latitude and longitude and will serve as a compilation base on which to join the overlays. Repetitive data shows changes in river channels and sedimentation plumes, changes in lake shorelines, and surface moisture distribution. Vegetation and snow line changes in the Andes have been recognized. A year of seasonal data, however, has not yet been acquired due to tape recorder failure.

N74-11192*# Earth Satellite Corp., Washington, D.C. Geosciences and Environmental Applications Div.

FACILITATING THE EXPLOITATION OF ERTS-1 IMAGERY USING SNOW ENHANCEMENT TECHNIQUES Progress Report, 1 May - 1 Oct. 1973

Frank J. Wobber, Principal Investigator, Kenneth R. Martin, Roger V. Amato, and Thomas Leshendok Nov. 1973 63 p refs Original contains imagery. Original photography may be purchased from the EROS Data Center, 10th and Dakota Avenue, Sioux Falls, S. D. 57198 -ERTS

(Contract NAS5-21744)

(E74-10080; NASA-CR-135969; ESC-141) Avail: NTIS HC \$5.25 CSCL 14E

The author has identified the following significant results. The applications of ERTS-1 imagery for geological fracture mapping regardless of season has been repeatedly confirmed. The enhancement provided by a differential cover of snow increases the number and length of fracture-lineaments which can be detected with ERTS-1 data and accelerates the fracture mapping process for a variety of practical applications. The geological mapping benefits of the program will be realized in geographic areas where data are most needed - complex glaciated terrain and areas of deep residual soils. ERTS-1 derived fracture-lineament maps which provide detail well in excess of existing geological maps are not available in the Massachusetts-Connecticut area. The large quantity of new data provided by ERTS-1 may accelerate and improve field mapping now in progress in the area, Numerous other user groups have requested data on the techniques. This represents a major change in operating philosophy for groups who to data judged that snow obscured geological datail.

N74-11195*# Indiana Geological Survey, Bloomington.

STUDY OF APPLICATION OF ERTS-A IMAGERY TO FRACTURE-RELATED MINE SAFETY HAZARDS IN THE COAL MINING INDUSTRY Progress Report, 1 Sep. - 1 Nov. 1973

Charles E. Wier, Frank J. Wobber, Principal Investigators, Orville R. Russell, Roger V. Amato, and Thomas Leshendok 9 Nov. 1973 9 p Prepared in cooperation with Earth Satellite Corp., Washington, D. C. ERTS

(Contract NAS5-21795)

(E74-10083; NASA-CR-135972) Avail: NTIS HC \$3.00 CSCL 081

The author has identified the following significant results. The Mined Land Inventory map of Pike, Gibson, and Warrick Counties, Indiana, prepared from ERTS-1 imagery, was included in the 1973 Annual Report of the President's Council on Environmental Quality as an example of ERTS applications to mined lands. Increasing numbers of inquiries have been received from coal producing states and coal companies interested in the Indiana Program.

N74-11201*# Bureau de Recherches Geologiques et Minieres, Orleans (France). Dept. Carte Geologique et Geologie Generale. GEOLOGICAL STUDY IN THE SOUTHERN PART OF MADAGASCAR Progress Report, Jun. - Dct. 1973 G. Weecksteen, Principal Investigator and B. Koch Oct. 1973

17 p refs Sponsored by NASA ERTS (E74-10090; NASA-CR-136002) Avail: NTIS HC \$3.00 CSCL

08G

N74-12111*# New Mexico State Bureau of Mines and Mineral Resources, Socorro.

GEOLOGIC ANALYSIS AND EVALUATION OF ERTS-A IMAGERY FOR THE STATE OF NEW MEXICO Progress Report, 14 Mar. - 29 Oct. 1973

Frank E. Kottlowski, Principal Investigator 29 Oct. 1973 12 p refs ERTS

(Contract NAS5-21861)

(E74-10008; NASA-CR-135849) Avail: NTIS HC \$3.00 CSCL 0BG

N74-12115*# Argus Exploration Co., Los Angeles, Calif. A RECONNAISSANCE SPACE SENSING INVESTIGATION OF CRUSTAL STRUCTURE FOR A STRIP FROM THE EASTERN SIERRA NEVADA TO THE COLORADO PLATEAU Progress Report, 1 Sep. - 31 Oct. 1973

Mark Liggett, Principal Investigator 9 Nov. 1973 19 p refs Original contains imagery. Original photography may be purchased from the EROS Data Center, 10th and Dakota Avenue, Sioux Falls, S. D. 57198 ERTS

(Contract NAS5-21809)

(E74-10018; NASA-CR-135859) Avail: NTIS HC \$3.00 CSCL 08E

The author has identified the following significant results. An operational technique for producing high resolution false color composites of ERTS-1 MSS imagery has been developed. The technique uses standard NASA (NDPF) or EROS black/white data products, and permits a broad range of control on composite color balance and contrast range. The use of an additive color viewer has proven valuable for determining the optimum color balance of composites for effective interpretation. The compositing technique is adaptable for effective interpretation. The technique is adaptable to data from a variety of multispectral imaging systems, including multi-seasonal and multipolarization data. A 50 mile north-trending linear anomaly recongized in ERTS-1 MSS imagery west of Goldfield, Nevada has been confirmed as a steeply west-dipping normal fault, here termed the Paymaster Fault. This structure trends southward from the General Thomas Hills along Paymaster Valley and the east side of Clayton Valley into the Palmetto Mountains. There, it terminates against a less pronounced east-trending transverse anomaly which is also believed to be fault controlled. The Paymaster Fault is the most prominent of several large normal faults which terminate southward against this transverse anomaly,

N74-12119*# Eason Oil Co., Oklahoma City, Okla. AN EVALUATION OF THE SUITABILITY OF ERTS DATA FOR THE PURPOSES OF PETROLEUM EXPLORATION Progress Report, Aug. - Sep. 1973 Robert J. Collins, Principal Investigator 28 Nov. 1973 6 p

ERTS

(Contract NAS5-21735)

(E74-10029: NASA-CR-135870) Avail: NTIS HC \$3.00 CSCL 08G

N74-12128*# Bureau of Reclamation, Denver, Colo. APPLICATION OF REMOTE SENSING TO SELECTED BUREAU OF RECLAMATION PROJECTS Progress Report, 1 Sep. - 31 Oct. 1973

Larry D. Cast, Principal Investigator 1 Nov. 1973 2 p ERTS (NASA Order S-70243-AG)

(E74-10040; NASA-CR-135881) Avail: NTIS HC \$3.00 CSCL 138

N74-12137*# Alaska Univ., Fairbanks.

GLACIOLOGICAL AND VOLCANOLOGICAL STUDIES IN THE WRANGELL MOUNTAINS, ALASKA Bimonthly Progress Report

Carl S. Benson, Principal Investigator 30 Sep. 1973 3 p ref ERTS

(Contract NAS5-21833)

(E74-10078; NASA-CR-135747; BMPR-7) Avail: NTIS HC \$3.00 CSCL 08F

The author has identified the following significant results. A field trip was made to the summit of Mt. Wrangell to verify conclusions reached by' study of ERTS-1 imagery and aerial photographs. Twelve points were surveyed on the snow surface of the north crater from two primary control points established in 1961-1965 on the rim. The snow surface has dropped by about 20m in the western half of the crater since 1965. In the eastern half the settling is much greater. The total amount of ice which has melted by volcanic heat appears close to 18 x 10 to the 9th power Kg. The heat flux calculated from this estimate over the 500,000 sq m area of the crater is slightly more than 1000 microcal/sq cm/sec. It is now clear that the increase in rock area observed on ERTS-1 images is due entirely to volcanic heat.

ℵ74-12146^{*} Kansas Univ. Center for Research, Inc., Lawrence, Remote Sensing Lab.

GROUND PATTERN ANALYSIS IN THE GREAT PLAINS Fawwaz T. Ulaby and John C. Davis, Principal Investigators In its Kansas Environ. and Resource Study: A Great Plains Model Oct. 1973 7 p ERTS (Rept-2266-7) CSCL 08B

N74-12148⁺# Geological Survey, Washington, D.C. ANALYSIS STUDY OF MULTISPECTRAL DATA, ERTS-A, FROM AN AREA IN WEST PAKISTAN Progress Report, 1 Seo. - 31 Oct. 1973

Robert G. Schmidt, Principal Investigator 15 Nov. 1973 2 p. ERTS

(NASA Order S-70243-AG)

(E74-10094; NASA-CR-136085) Avail: NTIS HC \$3.00 CSCL 08F

N74-12157*# National Aeronautics and Space Administration. Goddard Space Flight Center, Greenbelt, Md.

EARTH OBSERVATIONS FROM SPACE: OUTLOOK FOR THE GEOLOGICAL SCIENCES

Nicholas M. Short and Paul D. Lowman, Jr. Oct. 1973 119 p refs

(NASA-TM-X-70519; X-650-73-316) Avail: NTIS HC \$8.00 CSCL 08G

Remote sensing from space platforms is discussed as another tool available to geologists. The results of Nimbus observations, the ERTS program, and Skylab EREP are reviewed, and a multidisciplinary approach is recommended for meeting the challenges of remote sensing. F.O.S.

N74-12159∯ Bureau of Mines, Morgantown, W.Va. E⊓ergy Research Center.

DIRECTIONAL PROPERTIES OF COAL AND THEIR UTILIZATION IN UNDERGROUND GASIFICATION EXPERI-MENTS Technical Progress Report

C. A. Komar, W. K. Overbey, Jr., and J. Pasini, III Nov. 1973

14 p refs

(BM-TPR-73) Avail: NTIS HC \$3.00

Renewed interest in the underground gasification of coal evolves from comprehensive studies of earth fracture systems that indicate that the movement of fluids can be controlled in the coalbed. In particular, directional property studies of natural microfissure occurrence, permeability, ultrasonic velocity, tensile strength, and orientation of intervals of inherent rock weakness. together with geologic structure setting and fracture trace analysis. can predict the gaseous flow paths in the coalbed. Having this information, the dominant direction in which gases generated and/or liberated by heat can be determined so that appropriate well patterns can be developed. Together with advances made in drilling technology that permit long horizontal holes to be drilled through the coal seams, tests can be conducted to determine whether directional control will permit devolatilization of the coalbed low-Btu gas suited for the generation of Author electricity.

N74-12162# Geological Survey, Washington, D.C. AN INTEGRATED SYSTEM OF GEOLOGIC MAPPING AND GEOCHEMICAL SAMPLING BY LIGHT AIRCRAFT C. L. Sainsbury, K. J. Curry, and J. C. Hamilton 1973 32 p

refs (USGS-Bull-1361; LC-72-600230) Avail: SOD HC \$0.90

Domestic Postpaid or \$0.75 GPO Bookstore

Reconnaissance geologic mapping and sampling for geochemical analyses from a light aircraft were proved feasible. On the Seward Peninsula, Alaska, in areas of fair to good exposures, reconnaissance geologic maps suitable for publication at 1:250.000 scale were prepared at a rate of one 15-by 30-minute quadrangle per day, at a cost, excluding salary, of approximately \$100.00 per quadrangle. Several of these maps were checked by an impartial observer from a helicopter and were found to be sufficiently accurate for reconnaissance maps. From the air, mineralized structural features, gossans, and potentially mineralized areas are easily seen, plotted, and sampled. Devices were developed by which samples of soils, sands, stream sediments, rock fragments, and humus can be collected from light aircraft. Sampling devices were developed also for use with helicopters. Use of these devices enables collection of geologic and geochemical samples from tree-covered areas, steep slopes, and tree-lined streams, which heretofore could only be sampled by long foot traverses; collection of all types of samples by helicopter is materially speeded up. Author

N74-13023*# Geological Survey, Washington, D.C. IRON-ABSORPTION BAND ANALYSIS FOR THE DISCRIM-INATION OF IRON-RICH ZONES Progress Report, 1 Sep. -31 Oct. 1973 Lawrence C. Rowan, Principal Investigator 6 Oct. 1973 7 p

Lawrence C. Rowan, Principal Investigator 6 Oct. 1973 7 p. ref ERTS

{NASA Order S-70243-AG-4} (E74-10096; NASA-CR-136087} Avail: NTIS HC \$3.00 CSCL 08G

N74-13027*# Geological Survey, Denver, Colo. REMOTE SENSING GEOPHYSICS FROM SKYLAB Monthly Report, Nov. 1973 Kenneth Watson, Principal Investigator Nov. 1973 3 p EREP (NASA Order T-6555-B)

(E74-10100; NASA-CR-136091) Avail: NTIS HC \$3.00 CSCL 08E

N74-13030*# Geological Survey, Denver, Colo. THERMAL SURVEILLANCE OF VOLCANOES OF THE CASCADE RANGE UTILIZING ERTS DCP SYSTEMS AND IMAGERY Progress Report, 1 Jan. - 1 Jul. 1973 Jules D. Friedman, Principal Investigator 1 Jul. 1973 7 p ERTS

(NASA Order S-70243-AG)

(E74-10103; NASA-CR-136094) Avail: NTIS HC \$3.00 CSCL 08F

04 GEOLOGY AND MINERAL RESOURCES

The author has identified the following significant results Successful installation of DCP sets at Mt. Baker volcano and at Mt. St. Helens volcano, Washington, completed the installation phase of experiment SR 251. Aerial IR scanner missions over the Cascade volcanoes were completed with a mission April 29th which provided thermographic IR images of Glacier Peak. Mt. Baker, Mt. St. Helens, Mt. Rainiar, and Mt. Adams, Earlier repetitive coverage had obtained IR images depicting thermal anomalies of Lassen Volcanic National Park, Shasta, Crater Lake, and the northern Cascades. The April 29th mission and subsequent ground reconnaissance yielded new information on 48 heretofore unreported pinpoint radiation anomalies, of possible fumarolic origin, on the flanks of Mt. Rainier and several new thermal points on Mt. Baker. Cartographic plots of these anomalies, in conjunction with surface temperature and other data obtained as a result of experiment SR 251 will permit estimation of radiation heat loss during the repose periods of the host volcanoes

N74-13041*# California Earth Science Corp., Santa Monica. THE APPLICATION OF SKYLAB IMAGERY TO ANALYSIS OF FAULT TECTONICS AND EARTHQUAKE HAZARDS IN THE PENINSULAR RANGES, SOUTHERN CALIFORNIA Monthly Progress Report, Nov. 1973

Paul M. Merifield, Principal Investigator 5 Dec. 1973 3 p EREP

(Contract NAS2-7698)

(E74-10114; NASA-CR-136126; MPR-6) Avail: NTIS HC \$3.00 CSCL 08E

The author has identified the following significant results. Frame 114 of the Salton Sea area was studied in all bands to analyze the appearance of important faults. These faults were also studied in the field as well as from aircraft and in aerial photography. The San Andreas/Banning and the Mission Creek faults can be traced across Coachella Valley even though they are buried by alluvium. The faults form ground water barriers and the near surface ground water on the northeast sides of the faults supports patches of vegetation (mesquite and paims) in an otherwise barren desert. These cases are best seen in band 3 (color IR). Otherwise, faults are best seen in band 4 (aerial color). Of the B and W bands, 5 (red) is best for delineating faulta. Bands 1 and 2 are excessively grainy end the resolution is considerably inferior to the other bands.

N74-13043*# Alaska Univ., Fairbanks. EVALUATION OF FEASIBILITY OF MAPPING SEISMICALLY ACTIVE FAULTS IN ALASKA Bimonthly Progress Report

Larry D. Gedney, Principal Investigator 30 Nov. 1973 2 p refs ERTS (Contract NAS5-21833)

(E74-10118; NASA-CR-136128; BMPR-8) Avail: NTIS HC \$3.00 CSCL 08B

N74-13049*# Iowa Univ., Iowa City. UTILIZING ERTS-1 IMAGERY FOR TECTONIC ANALYSIS THROUGH STUDY OF THE BIGHORN' MOUNTAINS REGION Progress Report, 16 Sep. - 15 Nov. 1973

Richard A. Hoppin, Principal Investigator 15 Nov. 1973 1 p ERTS

(Contract NAS5-21852)

(E74-10122; NASA-CR-136167) Avail: NTIS HC \$3.00 CSCL 08E

N74-13061*# Ministry of Natural Resources, Nairobi (Kenya). [THE APPLICABILITY OF ERTS-1 DATA COVERING THE MAJOR LANDFORMS OF KENYA] Final Report

J. H. O. Omino, Principal Investigator 7 Dec. 1973 10 p Sponsored by NASA ERTS

(E74-10134; NASA-CR-136179) Avail: NTIS HC \$3.00 CSCL 08F

The author has identified the following significant results, Five investigators report on the applicability of ERTS-1 data covering the major landforms of Kenva Deficiencies due to lack of equipment, repetitive coverage and interpretation know-how are also reported on. Revision of lake shorelines is an immediate benefit. Basement system metasediments are rapidly differentiated. but dune areas are not readily distinguishable from sandy soils. Forest, moorland, high altitude grass, tea, and conifer plantations are readily distinguished, with podocarpus forest especially distinguishable from podocarpus/juniperus forest. In the arid areas physiographic features, indicating the major soil types, are readily identified and mapped. Preliminary vegetation type analysis in the Mara Game Reserve indicates that in a typical sevannah area about 36% of the vegetation types are distinguishable at a scale of 1:1 million as well as drainage patterns and terrain features.

N74-13062*# Bureau de Recherches Geologiques et Minieres, Orleans (France).

STRUCTURAL INVESTIGATIONS IN THE MASSIF. CENTRAL FRANCE

Guy Weecksteen, Principal Investigator and J.-Y. Scanvic [1973] 20 p refs Sponsored by NASA ERTS (E74-10135; NASA-CR-136180) Avail: NTIS HC \$3.00 CSCL

08E

N74-13067^{*}# Nevada Univ., Reno, Mackay School of Mines. THE GREAT BASIN INVESTIGATION Monthly Progress Report, Nov. 1973

Jack G. Quade, Principal Investigator Nov. 1973 3 p EREP (Contract NAS9-13274) (E74-10141: NASA-CR-136188) Avail: NTIS HC \$3.00 CSCL

08G

N74-14016*# Smithsonian Astrophysical Observatory, Cambridge, Mass.

SKYLAB SHORT-LIVED EVENT ALERT PROGRAM Quarterly Progress Report, 1 Aug. - 31 Oct. 1973 Robert A. Citron, Principal Investigator Nov. 1973 4 p EREP (Contract NAS9-13474) (E74-10147; NASA-CR-136185; QPR-2) Avail: NTIS HC \$3.00 CSCL 22C

N74-14027*# New Mexico State Bureau of Mines and Mineral Resources. Socorro. GEOLOGIC ANALYSIS AND EVALUATION OF ERTS-A IMAGERY FOR THE STATE OF NEW MEXICO Progress Report, 29 Oct. 29 Nov. 1973 Frank E. Kottlowski, Principal Investigator 29 Nov. 1973 5 p refs Original contains imagery. Original photography may be purchased from the EROS Data Center. 10th and Dakota Avenue, Sioux Falls, S. D. 57198 ERTS (Contract NAS5-21861) (E74-10159: NASA-CR-136286) Avail: NTIS HC \$3.00 CSCL. 086

N74-14028*# Wolf Research and Development Corp., Pocomoka City, Md. APPLICABILITY OF SKYLAB REMOTE SENSING FOR

.....

DETECTION AND MONITORING OF SURFACE MINING ACTIVITIES Quarterly Progress Report, 8 Sep. - 31 Dec. 1973

R. L. Brooks, Principal Investigator and J. D. Pennewell 28 Dec. 1973 6 p. EREP (Contract NAS9-13310)

(£74-10160; NASA-CR-136287; QPR-3) Avait: NTIS HC \$3.00 CSCL 08I

N74-14045*# California Earth Science Corp., Santa Monica. FAULT TECTONICS AND EARTHQUAKE HAZARDS IN THE PENINSULAR RANGES, SOUTHERN CALIFORNIA Monthly Progress Report, Jan. 1974

Progress Report, Jan. 1974 2 p. Paul M. Merifield, Principal Investigator 5 Jan. 1974 2 p. EREP (Contract NAS2-7698)

(E014) (E74-10179: NASA-CR-136310; MPR-7) Avail: NTIS HC \$3.00 CSCL 08G

N74-14056*# Smithsonian Astrophysical Observatory, Cambridge Mass.

STUDIES OF IMAGES OF SHORT-LIVED EVENTS USING ERTS DATA Progress Report, 1 Nov. - 31 Dec. 1973 William A. Deutschman, Principal Investigator 31 Dec. 1973 1 p. ERTS

(Contract NAS5-21858)

(E74-10192; NASA-CR-136333) Avail: NTIS HC \$3.00 CSCL 058

The author has identified the following significant results. Detection of short-lived events has continued. Forest fires, oil spills, vegetation damage, volcances, storm ridges, earthquakes, and floods have been detected and analyzed.

N74-14995*# Geological Survey. Reston, Va. SATELLITE GEOLOGICAL AND GEOPHYSICAL REMOTE SENSING OF ICELAND. VATNAJOEKULL AREA, ICELAND: NEW VOLCANIC AND STRUCTURAL FEATURES ON ERTS-1 IMAGERY Special Report No. 3

Richard S. Williams, J., Principal Investigator, Sigurour Thorarinsson (Iceland Univ.), and Kristjan Saemundsson (Natl. Energy Authority, Reykjavik, Iceland) 15 Dec. 1973 3 p. Repr. from Geol. Soc. of Am. Abstr. with Programs, 1973 Ann. Meetings, v. 5, no. 7, Oct. 1973 p. 864-865. Presented at 1973 Ann. Meeting of the Geol. Soc. of Am. Sponsored by NASA ERTS (E74-10184; NASA-CR-136323) Avail: NTIS HC \$3.00 CSCL 086

N74-14996*# Geological Survey, Reston, Va. SATELLITE GEOLOGICAL AND GEOPHYSICAL REMOTE SENSING OF ICELAND: PRELIMINARY RESULTS OF GEOLOGIC, HYDROLOGIC, OCEANOGRAPHIC, AND AGRICULTURAL STUDIES WITH ERTS-1 IMAGERY Special Report No. 2

Richard S. Williams, Jr., Principal Investigator, Agust Boeovarsson (Icelandic Surveying Dept.). Sturla Frioriksson (Agr. Res. Inst., Iceland), Guomundur Palmason (Natl. Energy Authority, Iceland), Sigurjon Rist (Natl. Energy Authority), Hlynur Sigtryggsson (Icelandic Meteorol. Serv.), Kristjan Saemundsson (Natl. Energy Authority), Sigurour Thorarinsson (Iceland Univ.), and Ingvi Thorsteinsson (Agr. Res. Inst.) 1 Dec. 1973 20 p refs Repr. from Proc. of Symp. on Management and Utilization of Remote Sensing Data, 29 Oct. - 1 Nov. 1973 p 17-35 Sponsored by NASA Original contains imagery. Original photography may be purchased from the EROS Data Center, 10th and Dakota Avenue, Sioux Falls, S. D. 57198 ERTS

(E74-10185; NASA-CR-136324) Avail: NTIS HC \$3.00 CSCL08G The author has identified the following significant results. The wide variety of geological and geophysical phenomena which can be observed in Iceland, and particularly their very direct relation to the management of the country's natural resources. has provided great impetus to the use of ERTS-1 imagery to measure and map the dynamic natural phenomena in Iceland. MSS imagery is being used to study a large variety of geological and geophysical eruptive products, geologic structure, volcanic geomorphology, hydrologic, oceanographic, and agricultural phenomena of Iceland. Some of the preliminary results from this research projects are: (1) a large number of geological and volcanic features can be studied from ERTS-1 imagery, particularly imagery acquired at low sun angle, which had not previously been recognized; (2) under optimum conditions the ERTS-1 satellite can discern geothermal areas by their snow melt pattern or warm spring discharge into frozen lakes; (3) various maps at scates of 1:1 million and 1:500,000 can be updated and made more accurate with ERTS-1 imagery; (4) the correlation of water reserves with snowcover can improve the basis for planning electrical production in the management of water resources: (5) false-color composites (MSS) permitted the mapping of four types of vegetation: forested; grasslands, reclaimed, and cultivated areas, and the seasonal change of the vegetation, all of high value to rangeland management.

N74-14998*# Alaska Univ., Fairbanks. Geophysical Inst. SEISMICALLY ACTIVE STRUCTURAL LINEAMENTS IN SOUTH-CENTRAL ALASKA AS SEEN ON ERTS-1 IMAGERY Interim Scientific Report

Larry Gedney, Principal Investigator and James VanWormer 30 Nov. 1973 8 p refs Original contains imagery. Original photography may be purchased from the EROS Data Center, 10th and Dakota Avenue, Sioux Falls, S. D. 57198 ERTS (Contract NASS-21833)

(E74-10194; NASA-CR-136367) Avail: NTIS HC \$3.00 CSCL 08E

The author has identified the following significant results. A mosaic of south-central Alaska composed of 19 ERTS-1 images, when compared with the seismicity pattern of the area, reveals that the larger earthquakes tend to fall on lineaments which are easily recognizable on the imagery. In most cases, these lineaments have not been mapped as faults. One particular lineament, which was the scene of three earthquakes of magnitude 4 or greater during 1972, passes very close to Anchorage.

N74-15010*# Colorado School of Mines, Golden. Dept of Geology.

GEOLOGIC AND MINERAL AND WATER RESOURCES INVESTIGATIONS IN WESTERN COLORADO, USING SKYLAB EREP DATA Monthly Progress Report, Dec. 1973 Keenan Lee, Principal Investigator 17 Jan. 1974 5 p EREP (Contract NAS9-13394)

(E74-10202; NASA-CR-136384) Avail: NTIS HC \$3.00 CSCL 08G

N74-15011*# Nevada Univ., Reno. Mackay School of Mines. THE GREAT BASIN INVESTIGATION Monthly Progress Report, Dec. 1973

Jack G. Quade, Principal Investigator Dec. 1973 2 p EREP (Contract NAS9-13274)

(E74-10203; NASA-CH-136385) Avail: NTIS HC \$3.00 CSCL 08G

N74-15013⁴# Argus Exploration Co., Los Angeles, Calif. FAULT PATTERN AT THE NORTHERN END OF THE DEATH VALLEY - FURNACE CREEK FAULT ZONE, CALIFORNIA AND NEVADA

Mark A. Liggett, Principal Investigator and John F. Childs Jan. 1974 10 p refs Original contains imagery. Original photography may be purchased from the EROS Data Center, 10th and Dakota Avenue, Sioux Falls, S. D. 57198 ERTS

(Contract NAS5-21809) (E74-10205; NASA-CR-136387) Avail: NTIS HC \$3.00 CSCL 08E

The author has identified the following significant results. The pattern of faulting associated with the termination of the Death Valley-Furnace Creek Fault Zone in northern Fish Lake Valley, Nevada was studied in ERTS-1 MSS color composite imagery and color IR U-2 photography. Imagery analysis was supported by field reconnaissance and low altitude aerial photography. The northwest-trending right-lateral Death Valley-Furnace Creek Fault Zone changes northward to a complex pattern of discontinuous dip slip and strike slip faults. This fault pattern terminates to the north against an east-northeast trending zone herein called the Montgomery Fault Zone. No evidence for continuation of the Death Valley-Furnace Creek Fault Zone is recognized north of the Montgomery Fault Zone. Penecontemporaneous displacement in the Death Valley-Furnace Creek Fault Zone, the complex transitional zone, and the Montgomery Fault Zone suggests that the systems are genetically related. Mercury mineralization appears to have been localized along faults recognizable in ERTS-1 imagery within the transitional zone and the Montgomery Fault Zone.

N74-15014^{*}# Argus Exploration Co., Los Angeles, Calif. PAHRANAGAT SHEAR SYSTEM, LINCOLN COUNTY, NEVADA

Mark A. Liggett, Principal Investigator and Helmut E. Ehrenspreck Jan. 1974 12 p refs Original contains imagery. Original photography may be purchased from the EROS Data Center, 10th and Dakota Avenue, Sioux Falls, S. D. 57198 ERTS (Contract NASS-21809)

(E74-10206) NASA-CR-136388) Avail: NTIS_HC \$3.00_CSCL_08E

The author has identified the following significant results. A structural model which relates strike-slip deformation to Basin Range extensional tectonics was formulated on the basis of analysis and interpreatation of ERTS-1 MSS imagery over southern Lincoln County. Nevada. Study of published geologic data and field reconnaissance of key areas has been conducted to support the ERTS-1 data interpretation. The structural model suggests that a left-lateral strike-slip fault zone, called the Pahranagat Shear System, formed as a transform fault separating two areas of east-west structural extension.

N74-15015*# Argus Exploration Co., Los Angeles, Calif.

A RECONNAISSANCE SPACE SENSING INVESTIGATION OF CRUSTAL STRUCTURE FOR A STRIP FROM THE EASTERN SIERRA NEVADA TO THE COLORADO PLATEAU Progress Report, 1 Jul. - 31 Dec. 1973

Mark A. Liggett, Principal Investigator et al Jan. 1974 26 p. refs ERTS

(Contract NAS5-21809)

(E74-10207: NASA-CR-136389) Avail: NTIS HC \$3.50 CSCL 08E

The author has identified the following significant results. Research progress in an investigation using ERTS-1 MSS imagery to study regional tectonics and related natural resources is summarized. Field reconnaissance guided by analysis of ERTS-1 imagery has resulted in development of a tectonic model relating strike-slip faulting to crustal extension in the southern Basin Range Province. The tectonics of the northern Death Valley-Furnace Creek Fault Zone and spacially associated volcanism and mercury mineralization were also investigated. Field work in the southern Sierra Nevada has confirmed the existence of faults and diabase dike swarms aligned along several major lineaments first recognized in ERTS-1 imagery. Various image enhancement and analysis techniques employed in the study of ERTS-1 data are summarized.

N74-15020*# Servicio Geologico de Bolivia, La Paz.

PETROLEUM EXPLORATION SUBPROGRAM: GEOLOGI-CAL INTERPRETATION OF PROPORTIONAL IMAGERY FROM ERTS-A SATELLITE (SUB PROGRAMA EXPLORA-CION PETROLERA: INTERPRETACION GEOLOGICA DE IMAGENES PROPORCIO NADAS POR EL SATELITE ERTS-A)

C. E. Brockmann, Principal Investigator and Carlos Vargas Flores 30 Nov. 1973 14 p In SPANISH Sponsored by NASA ERTS

(E74-10213; NASA-CR-136476) Avail: NTIS HC \$3.00 CSCL 08G

N74-15022*# Servicio Geologico de Bolivie, La Paz.

GEOMORPHOLOGY SUBPROGRAM: GEOMORPHOLOGI-CAL MAP OF OCCIDENTAL REGION OF BOLIVIA, UTILIZING ERTS IMAGERY (SUB-PROGRAMA GEOMOR-FOLOGIA: BOSQUEJO GEOMORFOLOGICO DE LA REGION OCCIDENTAL DE BOLIVIA UTILIZANDO IMAGENES ERTS)

C. E. Brockmann, Principal Investigator and M. Milton Suarez 6 Nov. 1973 14 p In SPANISH; ENGLISH summary Sponsored by NASA ERTS

(E74-10215; NASA-CR-136478) Aveil: NTIS HC \$3.00 CSCL 08E

The author has identified the following significant results. Due to the receipt of ERTS-1 imagery, Bolivia will have for the first time a geomorphological map at a scale of 1:100,000. Now the researcher and the student will be able to compare the distribution of the existing shapes of the country, which have been modelled by diverse processes, factors, and agents. This geomorphological information will be vary useful in its application to mining, especially alluvial beds, engineering work, and other geological studies. This map is divided into ten geomorphological units which coincide with the geostructural units of the western region of the country.

N74-15024*# Servicio Geologico de Bolivia, La Paz.

REGIONAL GEOLOGY SUBPROGRAM: GEOLOGICAL INTERPRETATION OF ERTS IMAGERY OF THE OCCIDEN-TAL REGION OF BOLIVIA (SUB-PROGRAMA GEOLOGIA REGIONAL INTERPRETACION GEOLOGICA DE IMAGENES ERTS REGION - OCCIDENTAL DE BOLIVIA)

C. E. Brockmann, Principal Investigator and Raul Ballon Ayllon 30 Oct. 1973 24 p In SPANISH; ENGLISH summary Sponsored by NASA ERTS

(E74-10217; NASA-CR-136480) Avail: NTIS HC \$3.25 CSCL 08G

The author has identified the following significant results. Using ERTS-1 imagery, it is possible to delimit great lithological units, folds, lineaments, faults, and in lesser degree unconformities. In the morphological aspect, the images show clearly the relief necessary for geological interpretation. The ERTS-1 images are important for the preparation of the geological and tectonic map of Bolivia, on a 1:1 million scale, if conventional mathods of work are used as a base.

N74-15025*# Servicio Geologico de Bolivia, La Paz.

VOLCANISM SUBPROGRAM: VOLCANDLOGICAL INTERPRETATION OF THE NORTHERN PART OF THE OCCIDENTAL CORDILLERA OF BOLIVIA, UTILIZING ERTS IMAGERY [SUB-PROGRAMA VULCANISMO: INTERPRE-TACION VULCANOLOGICA DE LA PARTE SEPTENTRIONAL DE LA CORDILLERA OCCIDENTAL DE BOLIVIA, UTILIZ-ANDO IMAGENES ERTS]

C. E. Brockmann, Principal Investigator and Siegfried Kussmaul 26 Oct. 1973 17 p refs In SPANISH; ENGLISH summary Sponsored by NASA ERTS

(E74-10218; NASA-CR-136481) Avail: NTIS HC \$3.00 CSCL 08F

The author has identified the following significant results. In the present study, 6 ERTS-1 images have been interpreted on a 1:1 million scale (black and white) with the respective field reconnaissance. The area studied is located in the region bordering with Chile and includes the wastern part of the Bolivian Altiplano. the volcano Cordillera (western cordillera) and the northern part of Chile to the Pacific Coast. The greater part of this region is formed by Pliocene/Pleistocene volcani rock, which is discordant with the Tertiary sediments with intercalations of calcareous tuff. The 'ERTS-1 imagery permits the tracing of regional boundaries of the great volcanic formations and the alinements of the volcanic bodies along the fault zones. They also permit a clear examination of the volcanic apparatus, including their secondary forms, such as lava flows, parasitic cones, and lava domes. Because of the great scale, it is not possible to identify either the small structures or those of low relief. On the basis of the interpretation of the images, it is possible to give an idea of the relative age of the volcanoes

N74-15029*# Colorado School of Mines, Golden. Dept. of Geology.

GEOLOGIC AND MINERAL AND WATER RESOURCES INVESTIGATIONS IN WESTERN COLORADO, USING SKYLAB EREP DATA Monthly Progress Report, Nov. 1973 Keenan Lee, Principel Investigator 14 Dec. 1973 5 p EREP (Contract NAS9-13394)

(E74-10224; NASA-CR-136487) Avail: NTIS HC \$3.00 CSCL 08F

N74-15031*# Geological Survey, Denver, Colo. REMOTE SENSING GEOPHYSICS FROM SKYLAB Monthly Report, Dec. 1973 Kenneth Watson, Principal Investigator Dec. 1973 3 p EREP (NASA Order T-6555-B)

(E74-10226; NASA-CR-136489) Avail: NTIS HC \$3.00 CSCL 08E

N74-15033*# Kennecott Exploration, Inc., Salt Lake City, Utah. Exploration Services Dept.

RECOGNITION OF THE GEOLOGIC FRAMEWORK OF PORPHYRY DEPOSITS ON ERTS-1 IMAGERY Progress Report. Jul. - Dec. 1973

John C. Wilson, Principal Investigator 18 Jan. 1974 5 p ERTS

(Contract NAS5-21769)

(E74-10228; NASA-CR-136491) Avail: NTIS_HC \$3.00_CSCL 08G

The author has identified the following significant results. Three major tectonic provinces have been mapped by geologic photointerpretation of ERTS-1 imagery over the Ok Tedi test site. These areas can be characterized as follows: (1) A broad area of low relief and mature topography suggesting a history of relative tectonic stability. (2) A narrow belt of moderate to high relief, broad open folds and prominent linear features. The Mount Fubilan-type porphyry copper deposits and recent volcanic effusive centers occur in this province. (3) A heterogeneous zone of high relief and high drainage density suggestive of relative structural complexity.

N74-15036*# North Carolina State Univ., Raleigh. Dept. of Geosciences.

UTILIZATION OF EREP DATA IN GEOLOGICAL EVALUA-TION REGIONAL PLANNING, FOREST MANAGEMENT, AND WATER MANAGEMENT IN NORTH CAROLINA Querterly Progress Report, Sep. - Nov. 1973

Charles W. Welby, Principal Investigator 11 Jan. 1974 2 p. EREP

(Contract NAS9-13321)

(E74-10231: NASA-CR-136494) Avail: NTIS HC \$3.00 CSCL 088

N74-15048^{*}# Wyoming Univ., Laramie. Dept. of Geology. APPLICATION OF ERTS IMAGERY TO GEOLOGIC MAP-PING IN THE VOLCANIC TERRANE OF NORTHWEST WYOMING Special Report

Roy M. Breckenridge 10 Dec. 1973 24 p refs Original contains imagery. Original photography may be purchased from the EROS Data Center, 10th and Dakota Avenue, Sioux Falls, S. D. 57198 ERTS

(Contract NAS5-21799)

(E74-10244; NASA-CR-136542; ERTS-1-5-73-5) Avail: NTIS HC \$3.25 CSCL 08B

The author has identified the following significant results. ERTS-1 image interpretations in the Yellowstone/Absaroka volcanic province indicate that the ERTS-1 imagery can be successfully employed in mapping large-scale structures and gross lithologic differences within the volcanic rocks. The volcanic rocks are readily separable from the sedimentary and crystalline rocks but the various volcanic units are seldom distinguishable unless they exhibit a characteristic morphology. Color anomalies were detected on the ERTS-1 imagery and found to be related to zones of alteration and mineralization. High altitude aircraft interpretations.

N74-15050*# Lund Univ. (Sweden). Dept. of Physical Geography.

EVALUATION OF DATA UTILITY FOR EARTH SCIENCES FROM METHODICAL POINT OF VIEW Progress Report, Aug. 1973 - Jan. 1974

Harald Svensson, Sven Behrens, Karl Erik Bergsten, Karna Lidmar-Bergstroem, Sven Lindqvist, Jan Mattsson, and Siw Nordstroem, Principal Investigators 15 Jan. 1974 B1 p refs Sponsored by NASA Original contains color imagery. Original photography may be purchased from the EROS Data Center. 10th and Dakota Avenue, Sioux Falls, S. D. 57198 ERTS (E74-10249; NASA-CR-136560) Avail: NTIS HC \$6.25 CSCL 058

N74-15057# Bureau of Mines. Denver. Colo. DETECTION AND DELINEATION OF FAULTS BY SURFACE RESISTIVITY MEASUREMENTS: GAS HILLS REGION, FREMONT AND NATRONA COUNTIES, WYO.

Robert Lee Stahl 1973 32 p refs (BM-RI-7824) Avail: NTIS HC \$3.75

Comprehensive field tests were made in the Gas Hills, Wyo., to determine whether surface geophysical techniques could be used to detect and delineate faults in marginal uranium deposits. The tests included seismic refraction self-potential, induced polarization, magnetometer, electrical resistivity, airborne infrared thermal scanning, and airborne photography. Of the several geophysical techniques tested in the field, horizontal resistivity profiling with electrode spacings in the range of 25 to 50 feet was most diagnostic of faults.

N74-15070*# Scientific Translation Service, Santa Barbara, Calif.

OIL EXPLORATION SUBPROGRAM GEOLOGICAL IN-TERPRETATION OF IMAGES PROVIDED BY THE ERTS-A SATELLITE

C. Vargas F. Washington NASA Jan. 1974 10 p Transl. into ENGLISH of "Sub Program a Exploracion Petrolera, Interpretacion Geologica de Imagenes Proporcio Nadas por el Satelite ERTS-A", Servicio Geol. de Bolivia, Programa del Satelite Technol. de Resursos Nat., La Paz, report. 1973 9 p (Contract NASw-2483)

(NASA-TT-F-15265) Avail: NTIS HC \$3.00 CSCL 08G

Geological interpretation of three black and white images provided by the ERTS-A satellite is discussed. The study was to determine to what extent these images may be used to compile geological survey maps, using conventional photointerpretation techniques in the process. Author

N74-15072*# Scientific Translation Service, Santa Barbara, Calif.

TECTONIC PHYSICS SUBPROGRAM STRUCTURAL GEOLOGY OF BOLIVIA'S NORTHERN HIGH PLATEAU (SOUTHERN PERU AND NORTHERN CHILE)

C. Martinez Washington NASA Jan. 1974 11 p. Transl. into ENGLISH of "Sub-Programa Tectonofisica Geologia Estructural del Altiplano Norte de Bolivia (Sur del Peru y norte de Chile)" La Paz, Servico Geologico di Bolivia, (973 4 p. (Contract NASw-2483)

(NASA-TT-F-15263) Avail: NTIS HC \$3.00 CSCL 08G

Data are based on two images from the ERTS-1 satellite. The purpose is to attempt a photogeological interpretation of these images.

05

Ę,

OCEANOGRAPHY AND MARINE RESOURCES

Includes sea-surface temperature, ocean bottom surveying imagery, drift rates, sea ice and icebergs, sea state, fish location

A74-10383 * # Transequatorial effects of sea-surface temperature anomalies in a clobal general circulation model, J. Spar (New York University, Bronx, N.Y.). Monthly Weather Review, vol. 101, July 1973, p. 554-563, 9 refs. Grant No. NGR-33-016-174.

An effort is made to describe the development of the model atmosphere's response to the sea-surface temperature (SST) anomalies in terms of their effect on the pole-to-pole meridional profile of the zonal mean 600-mb surface, which represents approximately the middle level of the model. The initial effect of a positive SST anomaly located in extratropical latitudes of the Pacific Ocean is found to be an inflation of the isobaric surfaces, relative to a control run, within the latitude band of the warm pool. In experiments with a North Pacific warm pool, the inflation continued for about 3 weeks in both winter and summer. G R

A74-10780 Cloud parameters measured from the Cosmos-384 satellite, A. B. Akvilonova, A. E. Basharinov, A. K. Gorodetskii, A. S. Gurvich, M. S. Krylova, B. G. Kutuza, D. T. Matveev, and A. P. Orlov (Akademila Nauk SSSR, Institut Radiotekhniki i Elektroniki and Institut Fiziki Atmosfery, Moscow, USSR). (Akademiia Nauk SSSR, Izvestila, Fizika Atmosfery i Okeana, vol. 9, Feb. 1973, p. 187-189.) Academy of Sciences, USSR, Izvestiya, Atmospheric and Oceanic Physics, vol. 9, Feb. 1973, p. 102, 103. 5 refs. Translation.

Eddies along a Gulf Stream boundary viewed A74.11400 # from a very high resolution radiometer. R. J. DeRycke and P. K. Rao (NOAA, National Environmental Satellite Service, Suitland, Md.). Journal of Physical Oceanography, vol. 3, Oct. 1973, p. 490-492.

Pronounced eddies along the western edge of the Gulf Stream were observed by the Very High Resolution Radiometer aboard the NOAA-2 satellite. Similar eddies were seen on one previous occasion. In each case, there was an apparent relationship between the occurrence of the eddies and strong westerly winds. These eddies can also be attributed to the bottom topography of the region and the baroclinic instability along the Gulf Stream boundary. (Author)

A74-12197 * Radar satellite altimetry and ocean wave height estimation. R. P. Dooley and L. W. Brooks (Technology Service Corp., Silver Spring, Md.). In: EASCON '73; Electronics and Aerospace Systems Convention, Washington, D.C., September 17-19. New York, Institute of Electrical 1973, Record. and Electronics Engineers, Inc., 1973, p. 193-198. Contract No. NAS6-2241.

The design of a radar satellite altimeter having a plus or minus 10 cm topographic resolution at 20 meter (peak-to-trough) ocean wave heights is described. In addition to altimetry, the resulting design also provides a measurement of significant wave height over the range of 1.0 to 20 meters to within plus or minus 10%. A full deramp pulse compression technique followed by an analog filter bank to separate individual range returns is used in the radar transmitter/receiver design to reduce the A/D converter bandwidth from a rather impractical 330 MHz to less than 1 MHz. The altimeter design utilizes an onboard maximum likelihood estimate (MLE) processor to achieve the plus or minus 10 cm topographic resolution. It is shown that an MLE processor provides simultaneous optimum (minimum variance) estimates of satellite altitude, ocean wave height and electromagnetic ocean surface reflectivity. (Author)

A74-12958

The techniques of exploitation of ERTS-1 data used in the FRALIT program (Les techniques d'exploitation des données d'ERTS-1 utilisées dans le programme FRALIT). F. Verger (Ecole Normale Supérieure, Paris, France) and P. Demathieu (Institut Géographique National, Paris, France). La Recherche Spatiale, vol. 12. Sept.-Oct. 1973, p. 24-27. In French.

The FRALIT (French Atlantic Littoral) program concerns the study of swampy coasts of the ocean front of France and their maritime fringe. The program extends from Cap Gris-Nez to the south of the basin of Arcachon, The data of the FRALIT program were provided by NASA in the SYCI (System Corrected Image) system. Qualitative and quantitative techniques are described. They made use of separate and combined spectral bands. FRI

A74-13700 Ocean current monitoring employing a new satellite sensing technique, A. E. Strong and R. J. DeRvcke (NOAA). National Environmental Satellite Service, Hillcrest Heights, Md.). Science, vol. 182, Nov. 2, 1973, p. 482-484, 15 refs,

The very-high-resolution radiometer on the NOAA-2 (National Oceanic and Atmospheric Administration) satellite has recently obtained imagery in the visible channel containing sunglint over a major portion of the coastal waters off the eastern seaboard of the United States. An abrupt change in surface roughness has been observed at the shoreward edge of the Gulf Stream Current from Florida to Cape Hatteras that results from the opposition of waves propagating against the flow of the Gulf Stream. (Author)

A74-13866 Wind dependence of radar sea return, J. C. Daley (U.S. Navy, Naval Research Laboratory, Washington, D.C.). Journal of Geophysical Research, vol. 78, Nov. 20, 1973, p. 7823-7833, 16 refs. Navy-supported research.

Recently significant progress has been made in modeling sea return by means of a composite surface theory. All of the four-frequency radar sea return data obtained by the Naval Research Laboratory have been incorporated into this theory to provide a more accurate determination of the magnitude of sea return for vertical polarization. A value of the power law for the wave number spectrum of the sea close to that of -3.75 previously found by Kinsman (1965) was determined from the radar data. By means of this spectrum, equations have been developed that model vertically polarized sea return as a function of wind velocity and direction, radar wavelength, and depression angle. A power law dependence of sea return with wind velocity is introduced that is in agreement with the data in many cases. (Author)

ADP of airborne line scan imagery for near-A74-14484 # shore bathymetry, L. A. LeSchack and D. E. McIvor (Development and Resources Transportation Co., Silver Spring, Md.). In: American Society of Photogrammetry, Annual Meeting, 39th, Washington, Falls D.C., March 11-16, 1973, Proceedings. Church, Va., American Society of Photogrammetry, 1973, b. 478-496, Contracts No. N00014-71-C-0327; No. N00014-73-C-0188. NR Project 387-055; NR Project 387-068.

The relationships which enable oceanographers to use photointerpretation as a tool for the preliminary mapping of coastal areas are discussed, taking into account arguments determined from fine-scan imagery. Individual airborne line scans are considered as aerial photographs whose dimension approaches zero as a limit in the direction of flight. Questions concerning the implementation of theory are investigated, giving attention to sample data, sample data preprocessing, and a preliminary test concerning the feasibility of the G.R. described concepts.

A74-14486 * Application of automated multispectral analysis to Delaware's coastal vegetation mapping. V. Klemes, F. Daiber, D. Bartlett, O. Crichton, and A. Fornes (Delaware, University, Newark, Del.). In: American Society of Photogrammetry, Annual



ł

Meeting, 39th, Washington, D.C., March 11-16, 1973, Proceedings, Falls Church, Va., American Society of Photo-

grammetry, 1973, p. 512-527. 6 refs. NSF Grant No. G1-33369; Contracts No. NAS5-21837; No. N00014-69-A-0407,

A baseline mapping project was undertaken in Delaware's coastal wetlands as a prelude to an evaluation of the relative value of different parcels of marsh and the setting of priorities for use of these marshes. A description of Delaware's wetlands is given and a mapping approach is discussed together with details concerning an automated analysis. The precision and resolution of the analysis was limited primarily by the quality of the imagery used. G.R.

A74-16105 * Manned Earth Observatory - Possible contributions towards enhanced understanding of the marine environment. R. B. Gerding, G. F. Johnson (TRW Systems Group, Redondo Beach, Calif.), and D. K. Weidner (NASA, Marshall Space Flight Center, Huntsville, Ala.). In: Technology today and tomorrow; Proceedings of the Tenth Space Congress, Cocca Beach, Fla., April 11-13, 1973. (A74-16101 04-31) Cape Canaveral, Fla., Canaveral Council of Technical Societies, 1973, p. 2-3 to 2-12.

The Manned Earth Observatory (MEO) study being conducted by TRW under the management of NASA/MSFC will establish the conceptual design of and the mission requirements for an Earth Observation Laboratory that will be flown on Shuttle missions beginning in 1980. MEO offers a variety of unique inroads to improving our understanding of the marine environment. The Shuttle-MEO is a valuable addition to a multi-level multi-disciplinary remote sensing program. The unique attributes of MEO are its experimental flexibility due to man-instrument interaction, its complimentary orbit (intermediate between nonorbital and highorbital platforms), its high weight and volume capacity, and short duration missions. (Author)

A74-16242 # Remote sensing at the Marine Sciences Directorate /Pacific Region/. J. F. R. Gower. (Canadian Aeronautics and Space Institute, Aerospace Electronics Symposium, Saskatoon, Saskatchewan, Canada, Feb. 5-7, 1973.) Canadian Aeronautics and Space Journal, vol. 19, Dec. 1973, p. 507-510.

A program of remote sensing evaluation for oceanography and hydrography is reviewed, and some of the projects in this program that are now underway are discussed. The discussed projects are in some cases only tentative evaluations of ideas, but they show the range of possibilities available for remote sensing of the ocean.

M.V.E.

A74-17342 A new method for the study of magnetic anomalies of the 'sea shore' type (Nouvelle méthode d'étude des anomalies magnétiques de type 'bord de mer'). K. Babour and J. Mosnier (Ecole Normale Supérieure, Paris, France). Annales de Géophysique, vol. 29, Apr.-June 1973, p. 171-178. 24 refs. In French. Research supported by the Centre National de la Recherche Scientifique.

When simultaneous measurements of the transient variation of the horizontal components of the earth magnetic field, are made in several stations, not too far from each other, it is possible to bring to notice very weak anomalies produced by an irregularity in the distribution of the telluric currents. We have used this method for the study of the sea shore effect in Britany and noticed quite unexpected results. Electric currents flowing in salt water produce a supplementary field which can be calculated with a good approximation, but the theoretical distribution of this field is entirely different from the observed one. For a good analysis of the experimental results we must assume that the telluric currents responsible for the anomaly are flowing under the sea floor and that their distribution reflects the geological structure of the rock layers. (Author) A74-17564 Classification of turbidity levels in the Texas marine coastal zone. E. A. Weisblatt, C. A. Reeves (Lockheed Electronics Co., Inc., Houston, Tex.), and J. B. Zaitzeff (NOAA, Rockville, Md.). In: Machine processing of remotely sensed data; ; Proceedings of the Conference, West Lafayette, Ind., October 16-18, 1973. New York, Institute of Electrical and Electronics Engineers, Inc., 1973. p. 3A-42 to 3A-59.8 refs

The unsupervised Iterative Self-Organizing Clustering System (ISOCLS) and the supervised Earth Resources Interactive Processing System (ERIPS) were used to detect, delineate, and classify near-surface turbidity patterns in Texas coastal waters using ERTS-1 Multispectral Scanner (MSS) digital data in the visible spectral bands from 0.5 to 1.1 micrometers, and related in situ water measurements. ERTS-1 multispectral scanner data are capable of discriminating water turbidity levels covering the range of 20 to 120 ppm observed in this study. The unsupervised classification algorithms were determined to be a more accurate technique for water classification. Of the four ERTS-1 channels available for classification, channel 5 (600-700 nm) and 6 (700-800 nm) yielded the most accurate results T.M.

A74-17857 # Aerospace remote sensing oceanography. J. W. Sherman, III (NOAA, National Environmental Satellite Service, Washington, D.C.). Environmental Data Service, Sept. 1973, p. 3-12, 19 refs.

A status report is provided concerning the application of remote sensing techniques to oceanography. The basic ocean parameters which can be measured from space include surface wind and topography, surface temperature, sea ice, and ocean color. Considerations in remote sensing oceanography are discussed together with aspects of ocean dynamics, taking into account sea-surface temperature, ocean currents, sea-surface topography, and internal waves. Other subjects considered are biological activity, sea ice, and coastal processes. An abbreviated description of representative space sensors is given to indicate the range of space platforms that can be used to study and monitor the ocean environment. G.R.

A74-19032 * An iterative scheme for determining sea surface temperatures, temperature profiles, and humidity profiles from satellite-measured infrared data. M.-D. Chow (New York University; NASA, Goddard Institute for Space Studies, New York, N.Y.). Journal of Geophysical Research, vol. 79, Jan. 20, 1974, p. 430-434, 12 refs. Contract No. N00014-67-A-0467-0022.

N74-10352*# National Marine Fisheries Service, Bay Saint Louis, Miss.

OCEANIC GAMEFISH/SKYLAB PROJECT FIELD OPERA-TING PLAN FOR OPERATIONS 4, 5 AUGUST 27 Jul. 1973 159 p Sponsored by NASA

(NASA-CR-136032) Avail: NTIS HC \$10.00 CSCL 08A

The operation plans are presented for the oceanic Gamefish/ Skylab Experiment 240, which was conducted to obtain fish catch data for the northeast area of the Gulf of Mexico. The plans for surface measurements, aerial observations, and communications are included. F.O.S.

N74-10356*# Virginia Inst. of Marine Science, Gloucester Point.

APPLICATION OF REMOTE SENSING TO STUDY NEAR-SHORE CIRCULATION Annual Report

C, S. Welch and L. Haas Sep. 1973 85 p refs

(Grant NGL-47-022-005)

(NASA-CR-135827; AR-1) Avail: NTIS HC \$6.75 CSCL 08C Immediate use of drogued buoy tracking was made when the Virginia State Highway Department requested assistance in selecting the best route for a new bridge-tunnel complex across the James River at Newport News. The result was that the Highway Department acted and chose a preferred route from several alternatives. It was also observed that the drogues did not follow the channel as predicted by the James River hydraulicnodel. This permitted telling the Navy why it is that part of heir channel always silts up. The Hampton. Roads Sanitation Cistrict asked help locate the best route and position of an ocean sewer outfall. Biological activities are focused primarily on delineating biological interaction between the marsh and continental shelf waters on Virginia's Eastern Shore. Information delineating areas so that meaningful use and management decisions can be made concerning their eventual disposition.

Author

N74-10360*# National Aeronautics and Space Administration. Lewis Research Center, Cleveland, Ohio.

APPLICATION OF SLAR FOR MONITORING GREAT LAKES TOTAL ICE COVER

R. J. Jibberg, R. J. Schertler, R. T. Gedney, and H. Mark. 1973. 11 p. refs. Presented at the Interdisciplinary Symp. on Advan. Concepts and Tech. in the Study of Snow and Ice Resources, Monterey, Calif., 2-6 Dec. 1973.

(NASA-TM-X-71473; E-7786) Avail: NTIS HC \$3.00 CSCL 08L

A series of X-band SLAR images is presented showing the development and disintegration of the entire ice cover on Lake Erie during the winter of 1972-1973. Simultaneous ground truth observations and ERTS-1 photography establish accurate correlations of radar responses with ice conditions. The all-weather, broad areal mapping capability of SLAR is seen to be the means for obtaining the repeated coverage needed for winter navigation on the Great Lakes.

MICROWAVE MAPS OF THE POLAR ICE OF THE EARTH P. Gloersen, T. T. Wilheit, T. C. Chang, W. Nordberg, and W. J. Campbell (USGS) Aug. 1973 40 p. refs. Submitted for publication Original contains color illustrations

(NASA-TM-X-70493; X-652-73-269) Avail: NTIS HC \$4.00 CSCI 08L

Synoptic views of the entire polar regions of earth were obtained free of the usual persistent cloud cover using a scanning microwave radiometer operating at a wavelength of 1.55 cm on board the Nimbus-5 satellite. Three different views at each pole are presented utilizing data obtained at approximately one-month intervals during the winter of 1972-1973. The major discoveries resulting from an analysis of these data are as follows: (1) Large discrepancies exist between the climatic norm ice cover depicted in various atlases and the actual extent of the canopies. (2) The distribution of multivear ice in the north polar region is markedly different from that predicted by existing ice dynamics models. (3) Irregularities in the edge of the Antarctic sea ice pack occur that have neither been observed previously nor anticipated. (4) The brightness temperatures of the Greenland and Antarctica glaciers show interesting contours probably related to the ice and snow morphologic structure. Author

N74-10580*# Kansas Univ. Center for Research, Inc., Law-rence.

THE METEOROLOGICAL EFFECTS ON MICROWAVE APPARENT TEMPERATURES LOOKING DOWNWARD OVER A SMOOTH SEA

Steve Wu Washington NASA Nov. 1973 37 p refs (Contract NAS1-10048)

(NASA-CR-2325; TR-186-1) Avail: NTIS HC \$3.00 CSCL 04B

The effects of clouds and rain on microwave apparent temperatures for a flat sea surface are examined. The presence of clouds and rain can be expressed as a change of absorption coefficient and the total absorption is computed as the sum of individual effects. Various cloud and rain models proposed by

05 OCEANOGRAPHY AND MARINE RESOURCES

meteorologists are employed to compute the microwave apparent temperature when viewing downward through these model atmospheres. It is shown that stratus, cumutus, overcast, and rain all contribute significantly to the observed temperature. Larger sensitivities to clouds and rain are observed for horizontally polarized apparent temperature at large nadir angles than for vertically polarized apparent temperature. Author

N74-11160*# National Oceanic and Atmospheric Administration, Miami, Fla. Atlantic Oceanographic and Meteorological Labs. REMOTE SENSING OF OCEAN CURRENTS Interim Report, May - Nov. 1973

George A. Maul. Principal Investigator Nov. 1973 10 p ERTS

(NASA Order S-70246-AG)

(E74-10025; NASA-CR-135866) Avail: NTIS HC \$3.00 CSCL 08C

The author has identified the following significant results. Fourteen field experiments in support of the NOAA investigation of ocean color boundary determination using ERTS-1 data have been conducted since June 1972. The boundary between coastal waters and the Loop Current has been detected by ERTS-1 as a result of sea state changes as well as color differences. Computer enchancement of MSS data are revealing many features not shown in the NDPF product. Analysis of the 24 channel MSS data shows that a thermal IR channel is required on an ERTS MSS to distinguish between atmospheric and sea state effects. Cloud cover analysis suggests the need for daily coverage of this type sensor for routinely useful oceanographic applications.

N74-11167*# Delaware Univ., Newark. Coll. of Marine Studies.

DYNAMICS OF PLANKTON POPULATIONS IN UPWELLING AREAS

Karl-Heinz Szekielda, Principal Investigator Aug. 1973 12 p. EREP

(Contract NAS9-13344)

(E74-10046; NASA-CR-135887) Avail: NTIS HC \$3.00 CSCL 08A

N74-11180*# National Oceanic and Atmospheric Administration, Miami, Fla. Atlantic Oceanographic and Meteorological Lebs. REMOTE SENSING OF OCEAN CURRENT BOUNDARY LAYER Monthly Progress Report, Oct. 1973

George A. Mauk Principal Investigator Oct. 1973 2 p EREP (NASA Order T-4713-8) (E74-10059; NASA-CR-135959; MPR-4) Avail: NT/S HC \$3.00 CSCL 08C

N74-11202*# Research Triangle Inst., Research Triangle Park, N.C.

[RADAR BACKSCATTERING AS A MEANS FOR MEASUR-ING OCEAN SURFACE PARAMETERS USING 5193 ALTIMETRY AND 5190B PHOTOGRAPHY] Monthly Progress Report, 1-31 Oct. 1973 Charles L. Britt, Jr., Principal Investigator 26 Nov. 1973 1 p

EREP

(Contract NAS9-13304)

(E74-10092; NASA-CR-136004) Avail: NTIS HC \$3.00 CSCL 08J

N74-11221 New York Univ., N.Y. Dept. of Meteorology and Oceanography.

A PROOF OF CONCEPT TEST OF A METHOD FOR DETERMINING THE WIND AND PRESSURE FIELDS IN THE PLANETARY BOUNDARY LAYER AND MEASURING WAVE HEIGHT OVER THE OCEAN BY MEANS OF A COMBINA-TION RADAR-PASSIVE MICROWAVE-ALTIMETER ON SKYLAB

W. J. Pierson and R. K. Moore In WMO Means of Acquisition and Commun. of Ocean Data, Vol. 2 1973 p 9-46 refs

N74-10373*# National Aeronautics and Space Administration. Goddard Space Flight Center, Greenbelt, Md.

05-OCEAN OGRAPHY AND MARINE RESOURCES

(Contract NOAA-NG-31-72)

A combination scanning pencil beam radar-radiometer and altimeter, carried on Skylab, is described. The radar sea return and passive microwave measurements can be used to infer the winds and the wind stress over the oceans, and determine the vector wind and the atmospheric pressure field. The pulse shape in the altimeter mode contains information on wave height. This information can be used both to improve and verify numerical wave forecasting schemes. The aircraft program that developed these concepts is described. Theoretical work to develop the computer software to analyze the data from this instrument and integrate it into conventional data is described. This includes procedures for forecasting wave spectra, analyzing the wind fields in the planetary boundary layer, and simulations of procedures that integrate spacecraft data into the analysis of conventional Author (ESRO) data.

N74-11222 Environmental Protection Agency, Washington, D.C.

REMOTE SENSORS AND THEIR APPLICATION TO OCEANOGRAPHIC MONITORING

A. S. Lefohn and W. T. Sayers /n WMO Means of Acquisition and Commun. of Ocean Data, Vol. 2 1973 p 48-55 refs

Remote sensing techniques as monitoring tools are described along with several types of sensor. These include infrared thermal scanners, simple camera systems (infrared color film), multiband cameras, multichannel scanning radiometers and chlorophyll correlation radiometers. The advantages and the state-of-the-art usage of these sensors are briefly noted. ESRO

N74-11223 Puget Sound Univ., Tacoma, Wash. NASA REMOTE SENSING OF SEA ICE IN AIDJEX W. J. Campbell /n WMO Means of Acquisition and Commun. of Ocean Data, Vol. 2 1973 p 56-66 refs

AIDJEX (Arctic Ice Dynamics Joint Experiment) is described as an international and interdisciplinary study of the sea ice of the Arctic Ocean whose objective is to understand the dynamics and thermodynamic interaction between sea ice and its environment. A series of three AIDJEX pilot experiments using microwave radiometers aboard a CV-990 aircraft were made during the spring of 1970, 1971, and 1972, in the southern Beaufort Sea. The experiments and their results are described. ESRO

N74-11224 Hokkaido Univ., Sapporo (Japan). Inst. of Low Temperature Science.

SEA ICE RECONNAISSANCE WITH THE RADAR

T. Tabata In WMO Means of Acquisition and Commun. of Ocean Data, Vol. 2 1973 p 67-75 refs

A radar network enabling the observation of sea ice distribution, and movement, along the Okhotsk Sea coast of Hokkaido, at any desired moment is described. ESRO

N74-11245 Miami Univ., Corel Gables, Fla. National Hurricane Research Lab.

USE OF SATELLITE INFRARED IMAGERY, AIRBORNE EXPENDABLE BATHYTHERMOGRAPHS AND AIRBORNE PRECISION INFRARED THERMOMETERS TO INFER THE MUTUAL INTERACTION OF HURRICANES AND THE UPPER MIXED LAYER OF THE OCEAN

P. G. Black and W. D. Mallinger In WMO Means of Acquisition and Commun. of Ocean Data, Vol: 2 1973 p 290-314 refs

It is shown that use of remote sensing methods such as satellite-borne, medium resolution, infrared radiometers; aircraftborne, precision infrared thermometers; and expendable bathytharmographs can be used to improve detection of the sea surface and sub surface temperature patterns. These tools are described and shown to be helpful in determining changes in tropical storm and hurricane intensity due to changes in sea surface temperature. ESRO N74-11246 Japan Meteorological Agency, Tokyo. Meteorological Research Inst.

ON THE PLAN OF AMTEX OBSERVATIONAL PROBLEMS

M. Magata In WMO Means of Acquisition and Commun. of Ocean Data, Vol. 2 4973 p 315-325 refs

The aims of the air mass transformation experiment (AMTEX), a subprogram of GARP, are outlined. In order to solve the problems inherent in these aims, AMTEX is planned to carry out systematic meteorological observations which include boundary layer, cumulus convection and ocean studies, around the southwest islands of Japan. The problems and observations are discussed.

N74-11248 Scripps Institution of Oceanography, La Jolla, Calif.

1

THE NORTH PACIFIC EXPERIMENT: A STUDY OF LARGE SCALE OCEAN AND ATMOSPHERE FLUCTUATIONS IN THE PACIFIC

T. P. Barnett In WMO Means of Acquisition and Commun. of Ocean Data Vol. 2 1973 p 333-344 refs

(Contract N00014-69-A-0200-6006; Grant NSF GX-32481) The North Pacific Experiment (NORPAX) which will be directed towards describing and understanding the interactions of the ocean/atmosphere systems in the North Pacific Basin, is described. The study will necessifiate a data acquisition program capability of simultaneously monitoring selected geophysical fields in various areas of the Pacific Basin. The program will utilize data from moored and drifting buoys, ships, island stations, satellites and eircraft. The background, program, participation, and organization of the experiment are discussed. ESRO

N74-11255 Maritime Weather Office, Cape Town (South Africa).

SEA-SURFACE TEMPERATURE BY DIRECT SAMPLING

A. B. Crawford In WMO Means of Acquisition and Commun. of Ocean Data, Vol. 2 1973 p 410-424

Programs in the designing of special instruments to measure see surface temperature by direct sampling methods, are reviewed. Five instruments are described - three remote reading electronic thermometers and two see buckets. A comparison is made and results and costs are given. ESRO

N74-11257 National Environmental Satellite Service, Suitland, Md.

MARINE APPLICATIONS OF THE US ENVIRONMENTAL SATELLITE PROGRAM

H. W. Yates /n WMO Means of Acquisition and Commun. of Ocean Data, Vol. 2 1973 p 438-466 refs

The use of satellites as observation platforms for meteorological and oceanographic parameters is discussed. The types of orbit best suited to satellites - polar and geostationary - are described and the methods of collecting data while in these orbits are considered. The limitations of satellite observations for oceanologic studies are noted. The parameters to be observed and measured are detailed and the instruments and their operation are described. Experiments in the observation of sea ice, sea temperature, cloud temperature and wind field are discussed. ESRO

N74-11258 Laboratoire de Meteorologie Dynamique, Paris (France).

THE EOLE EXPERIMENT

P. Morel In WMO Means of Acquisition and Commun. of Ocean Data, Vol. 2 1973 p 471-491 refs

The preliminary results of the EOLE experiment are presented. The principle of the experiment is to collect meteorological data especially relating to atmospheric circulation from a large number of automatic instrument stations operating in the atmosphere either on the ocean surface or aloft (constant level balloons). The design of the system is described and the Southern Hernisphere mean circulation at 200 mb during the EOLE experiment discussed. The general circulation as a quasi two-dimensional turbulent flow is estimated and divergence of the horizontal flow at 200 mb is indicated. Marine applications of EOLE are considered.

1,

, **)**

N74-11263 National Center for Atmospheric Research, Boulder, Colo., \

ATMOSPHERIC MEASUREMENTS OVER THE TROPICAL OCEANS USING SUPERPRESSURE BALLOONS

The use of the superpressure balloon to determine the wind field in the tropical stratosphere and the atmospheric circulation in the Southern Hemisphere is discussed. The carrier balloon vehicle is described together with the communication system. The need for compatible data collection systems is discussed and the cost of carrier balloon soundings estimated. ESRO

N74-11264 Reading Univ. (England). Dept. of Geophysics. THE OPERATION OF RADIOSONDES IN THE BOUNDARY LAYER OVER THE SEA

G. P. Britton /n WMO Means of Acquisition and Commun. of Ocean Data, Vol:-2 1973 p 567-581

A method is described whereby remote sensing of the lowest layers of the atmosphere over the ocean is achieved by radiosondes. The method is an extension of the principle whereby after a time interval the sonde returns to the sea surface as a drop sonde permitting two or more transits of the boundary layer so that at least two, and usually four, sets of independent soundings can be obtained. The various components of the system - release mechanisms, float, pressure valve - are described as well as the radiosonde itself. The problems of windfinding are considered and some cases of variation in rates of ascent and descent are given. ESRO

N74-11265 National Oceanic and Atmospheric Administration, Boulder, Colo.

A NOTE ON THE FM-CW RADAR AS A REMOTE PROBE OF THE PACIFIC TRADE WIND INVERSION

B. R. Bean, R. E. McGavin, and B. D. Warnert *In* WMO Means of Acquisition and Commun. of Ocean Data, Vol. 2 1973 p 582-593 refs

A vertically pointed FM-CW radar was used to monitor the Pacific trade wind inversion in the Hawaiian Islands during the summer of 1971. An instrumented aircraft was used for in-situ measurements of radio refractivity and temperature. The correspondence between the position of the radar returns and the aircraft data was excellent. The strong returns seen by the radar were due chiefly to the strong lapse of humidity across the inversion. The radar indicated that over the island of Lanai the trade wind inversion was highly variable both in position and intensity. At times the layer would move from above 2 km to less than 1 km in the space of five minutes associated with strong mechanical turbulence. Its thickness would change rapidly from tens of meters to hundreds of meters. Wave-like structure induced by the mountains on the east side were observed by the radar. The analysis indicates the interpretation of in-situ aircraft measurements may be greatly aided by using the FM-CW rader as a guide. Author (ESRO)

N74-11282# Air Force Systems Command, Wright-Patterson AFB, Ohio. Foreign Technology Div.

EFFECT OF SEA STATE ON BRIGHTNESS TEMPERA-TURE

A. E. Basharinov and A. M. Shutko 31 Jul. 1973 27 p. refs

Transl. into ENGLISH Akad. Nauk SSSR, Inst. Radiotekhn. i Elektroniki, report, 1971 p 1-29

(AD.765996; FTD-HT-23-001-74) Avail: NTIS CSCL 08/3 The authors present the results of experimental studies and appropriate model calculations of the characteristics of the thermal radiation field of a water surface in the shf range - the average values of emittance, the degree of polarization, and the space-time variations of radiation intensity. Measurements made at a coastal point on the 0.8, 1.35, 1.6, 3.2, and 3.37-cm bands from on board an aircraft on the 3-cm band, and aboard the Kosmos-243 satellite on the 0.8, 1.35, 3.4, and 8.5-cm bands made it possible to obtain dependences of the radiation characteristics on the force of sea swells. Observations from the coastal region and aboard the aircraft were performed with wind speeds to 5-7.5 m/s, those from the Kosmos-243 - to 15-20 m/s. GRA

N74-12135*# Long Island Univ., Greenvale, N.Y. Science Engineering Research Group.

IN SITU SPECTRORADIOMETRIC CALIBRATION OF EREP IMAGERY AND OCEANOGRAPHY OF BLOCK ISLAND SOUND Monthly Progress Report, Oct. 1973

Edward Yost, Principal Investigator 19 Oct. 1973 3 p EREP (Contract NAS9-1330B)

(E74-10071; NASA-CR-135818) Avail: NTIS HC \$3.00 CSCL 08J

N74-12147*# National Environmental Satellite Service. Washington, D.C.

EVALUATION OF ERTS DATA FOR CERTAIN OCEANO-GRAPHIC USES Semiannual Report, May - Oct. 1973

Alan E. Strong, Principal Investigator Oct. 1973 8 p ERTS (NASA Order S-70246-AG)

(E74-10093: NASA-CR-136005: SAR-3) Avail: NTIS HC \$3.00 CSCL 08A

The author has identified the following significant results. (1) Sunglint effects over water can be expected in ERTS-1 images whenever solar elevations exceed 55 deg. (2) Upwellings were viewed coincidently by ERTS-1 and NOAA-2 in Lake Michigen on two occasions during August 1973. (3) A large oil slick was identified 100 km off the Maryland coast in the Atlantic Ocean. Volume of the oil was estimated to be least 200,000 liters (50,000 gallons). (4) ERTS-1 observations of turbidity patterns in Lake St. Clair provide circulation information that correlates well with physical model studies made 10 years ago. (5) Good correlation has been established between ERTS-1 water color densities and NOAA-2 thermal infrared surface temperature measurements. Initial comparisons have been made in Lake Erie during March 1973.

N74-12202# Army Coastal Engineering Research Center, Washington, D.C.

AN ANNOTATED BIBLIOGRAPHY OF AERIAL REMOTE SENSING IN COASTAL ENGINEERING

Donald B. Stafford, Richard O. Bruno, and Harris M. Goldstein May 1973 133 p

(AD-766720; CERC-Misc-Paper-2-73) Avail: NTIS CSCL 08/6

A bibliography is presented of representative literature covering the applications of aerial remote sensing techniques to coastal engineering. About 200 references published since 1934 are presented. Annotations accompany each bibliographic entry and are a concise and informative summary of the references describing the characteristics of each remote sensor in coastal engineering investigations. Computer indexes of authors, titles and keywords are included. Author (GRA)

N74-13045*# Alaska Univ., Fairbanks.

SEA, ICE AND SURFACE WATER CIRCULATION, ALASKAN CONTINENTAL SHELF Bimonthly Progress Report G. D. Sharma, F. F. Wright, and J. J. Burns, Principal Investigators [1973] 5 p ERTS

(Contract NAS5-21833)

(E74-10118: NASA-CR-136131: BMPR-8) Avail: NTIS HC \$3.00 CSCL 08C

The author has identified the following significant results. ERTS-1 imagery has been extremely useful in understanding the tidal water movements in a large estuary such as Cook Inlet. As more imagery obtained during various tidal stages become available it appears that complex and fast changing microcirculation patterns develop in various regions of Cook Inlet during each advancing and receding tide. More ERTS-1 synoptic imagery is needed to fully understand the effect of the approach of tidal front on the water movements in the various regions through the estuary. The conventional onboard ship data gathered during various cruises although revealed the overall circulation pattern in Cook Inlet but failed to show micro-subgyres which develop in various regions during each tide which are discernible on ther ERTS-1 imagery. Suspended load distribution in the Bering Sea during summer varies significantly. In areas of phytoplankton bloom and at the river mouths the suspended load is higher than the 1 mg/1 which is found over most areas. The influence of major rivers on temperature, satinity, and suspended load in surface water as well as at shallow depth is apparent. On the Bering shelf a strong pychocline generally at depth 10-20 m is formed by surface fresh water flow which retains sediment in suspension over extended periods.

N74-13060*# Delaware Univ., Newark. Coll. of Marine Studies MONITORING COASTAL WATER PROPERTIES AND

CIRCULATION FROM ERTS-1 V. Klemas, Principal Investigator 13 Dec. 1973 2 p ERTS (Contract NAS5-21837)

(E74-10133; NASA-CR-136178) Avail: NTIS HC \$3.00 CSCL 080

The author has identified the following significant results. Imagery and digital tapes from nine successful ERTS-1 passes over Delaware Bay during different portions of the tidal cycle have been analyzed with special emphasis on turbidity, current circulation, waste disposal plumes, and convergent boundaries between different water masses. ERTS-1 image radiance correlated well with Secchi depth and suspended sediment concentration. MSS band 5 seemed to give the best representation of sediment load in the upper one meter of the water column. Circulation patterns observed by ERTS-1 during different parts of the tidal cycle, agreed well with predicted and measured currents throughout Delaware Bay, During flood tide the suspended sediment as visible from ERTS-1 also correlated well with the depth profile. Convergent shear boundaries between different water masses were observed from ERTS-1, with foam lines containing high concentrations of lead, mercury, and other toxic substances. Several fronts have been seen. Those near the mouth of the bay are associated with the tidal intrusion of shelf water Fronts in the interior of the bay on the Delaware side appear to be associated with velocity shears induced by differences in bottom topography. Waste disposal plumes have benn detected 36 miles offshore.

N74-13070*# Long Island Univ., Greenvale, N.Y. Science Engineering Research Group.

IN SITU SPECTRORADIOMETRIC CALIBRATION OF EREP IMAGERY AND OCEANOGRAPHY OF BLOCK ISLAND SOUND Monthly Progress Report, Nov. 1973

Edward Yost, Principal Investigator 20 Nov. 1973 2 p EREP (Contract NAS9-13308)

(E74-10144; NASA-CR-136189) Avail: NTIS HC \$3.00 CSCL 08J

N74-13090*# National Aeronautics and Space Administration. Goddard Space Flight Center, Greenbelt, Md. POLAR SEA ICE OBSERVATIONS BY MEANS OF MI-CROWAVE RADIOMETRY

P. Gloersen, T. C. Chang, T. T. Wilheit, and W. J. Campbell (Geol. Surv., Tacoma) Nov. 1973 12 p refs Presented at Interdisciplinary Symp. on Advanced Concepts and Techniques in the Study of Snow and Ice Resources

(NASA-TM-X-70529; X-652-73-341) Avail: NTIS HC \$3.00 CSCL OAL

Principles pertinent to the utilization of 1.55 cm wavelength radiation emanating from the surface of the earth for studying the changing characteristics of polar sea ice are briefly reviewed. Recent data obtained at that wavelength with an imaging radiometer on-board the Nimbus 5 satellite are used to illustrate how the seasonal changes in extent of sea ice in both colar regions may be monitored free of atmospheric interference. Within a season, changes in the compactness of the sea ice are also observed from the satellite. Some substantial areas of the Arctic sea ice canopy identified as first-year ice in the past winter were observed not to melt this summer. a graphic illustration of the eventual formation of multivear ice in the Arctic. Finally, the microwave emissivity of some of the multivear ice areas near the North Pole was found to increase significantly in the summer. probably due to liquid water content in the firm layer. Author

N74-13111# Wisconsin Univ., Milwaukee. Dept. of Geological Sciences

GRAVITY SURVEYS OF THE ARCTIC OCEAN BASIN Final Report

Richard J. Wold Jan. 1973 232 p refs

(Contract N00014-67-A-0128-0006; NR Proj. 307-316) (AD-766979) Avail: NTIS CSCL 08/5

Gravity observations were conducted from ice-island ARLIS-11 from 1 July 1961 to 8 May 1965. In addition, over 800 air-lifted gravity stations were occupied during the period from 1960 through 1969. This data is described, plotted in profiles, contour maps drawn and detailed listings of all the gravity data are included Author (GRA)

N74-13113# Scripps Institution of Oceanography, San Diego, Calif. Marine Physical Lab.

MARINE PHYSICAL LABORATORY DEEP TOW INSTRU-MENTATION SYSTEM

Fred N. Spiess and Robert C. Tyce 1 Mar. 1973 43 p refs (Contract N00014-69-A-0200-6002: Grants NSF GA-20014: NSF GA-31377X; NR Proj. 260-103)

(AD-766477; Sio-Ref-73-4; MPL-U-69/72) Avail: NTIS CSCL 08/10

A survey of the Marine Physical Laboratory deep tow instrumentation system is presented. Included are descriptions of the development and implementation of the hardware. instrumentation, and techniques involved in the use of this deep towed submersible instrument platform for oceanographic research. The system is equipped with up-, down-, forward-, and side-looking sonars, as well as low-frequency (rkHz) bottom penetrating sonar, proton precession magnetometer, precision temperature probe, stereo cameras and strobe light, and snapshot television. Control information and data are telemetered along the supporting coaxial cable bilaterally between the fish near the bottom and the laboratory aboard ship. Precision navigation of both fish and ship is accomplished by means of a network of acoustic transponders. Since its initial usage in late 1964. the system has been in operation for over 10,000 hours in depths down to and exceeding 7000 meters. Author (GRA)

N74-13116# Defense Mapping Agency Aerospace Center, St. Louis. Mo. Technical Translation Branch. ON COMPUTING THE CORRECTION FOR SEA-BOTTOM

TOPOGRAPHY IN GRAVITY PROFILING SURVEYS

V. P. Melikhov, A. G. Gaynonov, and V. L. Panteleev Jun. 1973 14 p refs Transl. into ENGLISH from Morsk. Gravimetricheskiye Issied. (Moscow), no. 6, 1972 p 67-71 (AD-766550; DMAAC-TC-1949) Avail: NTIS CSCL 08/5

In the development of methods for computation of the correction for the sea-bottom topography, great difficulties associated with the characteristics of the type of gravimetric survey, and with the extent of information of tonography are encountered. This paper discusses a priori information i.e. that which was obtained from surveys carried out earlier, and the data which are obtained from direct echo sounding of the ocean floor in the process of profile traversing. A priori information could be a solution to the correction problem. Author (GRA)

N74:14032*# Research Triangle Inst., Research Triangle Park, NC

RADAR BACKSCATTERING AS A MEANS FOR MEASUR ING OCEAN SURFACE PARAMETERS USING S193 ALTIMETRY AND S1908 PHOTOGRAPHY | Monthly Progress Report, Nov. 1973

Charles L. Britt, Jr., Principal Investigator 19 Dec. 1973 1 p EREP

(Contract NAS9-13304)

(E74-10164; NASA-CR-136291) Avail: NTIS HC \$3.00 CSCI 081

N74-14033*# Delaware Univ., Newark DYNAMICS OF PLANKTON POPULATIONS IN UPWELLING ADEAC

Karl-Heinz Szekielda, Principal Investigator Jul. 1973 24 p FREP

(Contract NAS9-13344)

(E74-10165; NASA-CR-136292) Avail: NTIS HC \$3.25 CSCL 084

N74-14050*# Geological Survey, Menlo Park, Calif.

PRINCIPAL SOURCES AND DISPERSAL PATTERNS OF SUSPENDED PARTICULATE MATTER IN NEARSHORE SURFACE WATERS OF THE NORTHEAST PACIFIC OCEAN Progress Report, 1 Apr. - 15 Nov. 1973

Paul R. Carlson, Principal Investigator and Richard J. Janda 15 Nov. 1973 12 p refs ERTS

(NASA Order S-70243-AG-7)

(E74-10186; NASA-CR-136325) Avail: NTIS HC \$3.00 CSCL ORI

The author has identified the following significant results. Release-recovery paths of drift cards released in conjunction with ERTS-1 overflight show that nearshore surface currents along the central and northern California coast flowed southward at an average rate in excess of 10 cm/sec (8.5 km/dav) during August and September 1973 (California Current). By the middle of October 1973, the nearshore surface currents had reversed and the dominant flow velocity was northward at an average rate in excess of 20 cm/sec (17 km/ day) (Davidson Current). The August-September data suggested the presence of counterclockwise gyres in Monterey Bay and the Gulf of the Farallones. but by the middle of October, the gyres were no longer evident. Imagery of April 1973 showed well developed plumes of suspended sediment in Monterey Bay from the Salinas River and in the Gulf of the Farallones from San Francisco Bay. ERTS-1 imagery provides an effective means of monitoring timber harvest in the redwood forest along the northern California coast. ERTS-1 imagery also clearly portrays contrasting topographic belts characterized by fluvial erosion and by mass movement. The most visually apparent and most persistent river mouth suspended sediment plumes are associated with those rivers that drain belts of topography that appear to have been eroded primarily by mass movement.

N74-14081*# Old Dominion Univ. Research Foundation. Norfolk, Va. Inst. of Oceanography.

EVALUATION OF SUBMARINE STRAIN-GAGE SYSTEMS FOR MONITORING COASTAL SEDIMENT MIGRATION Gerald L. Shideler and Dennis G. Mcgrath Aug. 1973 59 p refe

(Contract NAS1-9434)

(NASA-CR-132368; TR-11) Avail: NTIS HC \$5.00 CSCL 08C

Single and multiple strain-gage systems were respectively evaluated as in situ point and areal sensors for monitoring sand-height variations in coastal environments. Static loading tests indicate that gage response pressure is linear for sand heights up to 24 inches. Response pressures are a function of both sand height and aggregate density, with density being influenced by both sediment texture and degree of compaction. Poorer sediment sorting and greater compaction result in higher response pressures. Field tests in a beach foreshore environment indicate that the gage systems are effective qualitative instruments for monitoring long-period migration trends of beach sediments: whereas, short-period responses are not sufficiently reliable. The durability and compactness of the gage systems must be substantially increased for effective field operations. It is recommended that the systems' qualitative potentials be further developed, whereas their development as quantitative instruments be terminated. Further development should emphasize the construction of remote recording systems designed for semipermanent installation Author

N74-14106# Washington Univ., Seattle, Div. of Marine Resources

ARCTIC ICE DYNAMICS JOINT EXPERIMENT, AIDJEX BULLETIN

Jul. 1973 208 p refs (Grant NSF C-625)

(PB-223387/2GA: AIDJEX-Bull-21: AIDJEX-73-21) Avail: NTIS HC \$5.50 CSCI 048

Two-dimensional stress and strain-rate in a floating ice cover. the thickness distribution of sea ice, steady drift of an incompressible Arctic ice cover, mesoscale strain in sea ice, and a method for calculating boundary stress in an atmospheric boundary layer are examined. Futher work in remote-sensed data analysis is also discussed, in particular soriar mapping of the underside of sea ice and determining pressure ridge frequency distributions from laser data. GRA

N74-14108# National Oceanic and Atmospheric Administration. Silver Spring, Md. Environmental Data Service.

INTERNATIONAL DECADE OF OCEAN EXPLORATION. JANUARY 1970 TO JULY 1972 Progress Report Jan. 1973 39 p refs

(PB-223331: NSF/IDOE-73-19) Avail: NTIS HC \$4.00 CSCL 08J

The report provides the scientific community and other interested persons with information, data inventories, and lists of scientific reports pertinent to ocean exploration. The text is arranged according to the program areas established for IDOE. The appendix contains the National Marine Data Inventory (NAMDI), a computerized summary of reported observations made at sea during the period. The program areas are: Environmental quality environmental forecasting seabed assessment program, and living resources. GRA

N74-14269*# Kansas Univ. Center for Research, Inc., Lawrence

TOWARD RADSCAT MEASUREMENTS OVER THE SEA AND THEIR INTERPRETATION

J. P. Claassen, A. K. Fung, S. T. Wu, and H. L. Chan Washington NASA Nov. 1973 123 p refs (Contract NAS1-10048)

(NASA-CR-2328; TR-186-8) Avail: NTIS HC \$4.25 CSCL 04B

Investigations into several areas which are essential to the execution and interpretation of suborbital observations by composite radiometer - scatterometer sensor (RADSCAT) are reported. Experiments and theory were developed to demonstrate the remote anemometric capability of the sensor over the sea through various weather conditions. It is shown that weather situations found in extra tropical cyclones are useful for demonstrating the all weather capability of the composite sensor. The large scale fluctuations of the wind over the sea dictate

05-OCEANOGRAPHY AND MARINE RESOURCES

the observational coverage required to correlate measurements with the mean surface wind speed. Various theoretical investigations were performed to establish a premise for the joint interpretation of the experiment data. The effects of clouds and rains on downward radiometric observations over the sea were computed. A method of predicting atmospheric attenuation from joint observations is developed. In other theoretical efforts, the emission and scattering characteristics of the sea were derived. Composite surface theories with coherent and noncoherent assumptions were employed.

N74-14700# Naval Research Lab., Washington, D.C. NRL PROGRESS REPORT, MAY 1973

May 1973 62 p refs

(PB-223053/0) Avail: NTIS HC \$3.00; also available on subscription \$22.50/year domestic, \$28.25/year foreign CSCL 058

The research activities of the NRL are reported. Two articles are presented. These are space science research in 1973, and high energy astronomy. Areas in which progress is reported include: acoustics, communications, electronics, metallurgy, oceanology, and radar. F.O.S.

N74-15006*# RAND Corp., Santa Monica, Calif. APPLICABILITY OF ERTS TO ANTARCTIC ICEBERG RESOURCES

John L. Hult, Principal Investigator and Neill C. Ostrander Dec. 1973 26 p refs Presented at 3d ERTS-1 Symp., Washington, D. C., 10-13 Dec. 1973 Sponsored in part by NSF Original contains imagery. Original photography may be purchased from the EROS Data Center, 10th and Dakota Avenue, Sioux Falls, S. D. 57198 ERTS

(Contract NAS5-21905)

(E74-10198; NASA-CR-136363; P-5137) Avail: NTIS HC \$3.50 CSCL 08L

The author has identified the following significant results. This investigation explorers the applicability of ERTS to (1) determine the Antarctic sea ice and environmental behavior that may influence the harvesting of icebergs, and (2) monitor iceberg locations, characteristics, and evolution. Imagery has shown that the potential applicability of ERTS to the research, planning, and harvesting operations can contribute importantly to the alowing promise derived from broader scope studies for the use of Antarctic icebergs to relieve a growing global thirst for fresh water. Several years of comprehensive monitoring will be necessary to characterize sea ice and environmental behavior and iceberg evolution. Live ERTS services will assist harvesting control and claiming operations and offer a means of harmonizing entitlements of iceberg resources. The valuable ERTS services will be more cost effective than other means will be easily justified and borne by the iceberg harvesting operations.

N74-15008*# RAND Corp., Santa Monica, Calif. APPLICABILITY OF ERTS FOR SURVEYING ANTARCTIC ICEBERG RESOURCES Final Report, Feb. - Jul. 1973 John C. Hult, Principal Investigator and Neill C. Ostrander Nov.

1973 58 p. refs. Original contains imagery. Original photography may be purchased from the EROS Data Center, 10th and Dakota Avenue, Sioux Falls, S. D. 57198 ERTS

(Contract NAS5-21905; Grant NSF GI-34981)

(E74-10200: NASA-CR-136382: R-1354-NASA/NSF) Avail: NTIS HC \$5.00 CSCL 08L

The author has identified the following significant results. This investigation explores the applicability of ERTS to (1) determine the Antarctic sea ice and environmental behavior that may influence the harvesting of icebergs, and (2) monitor iceberg locations, characteristics, and evolution. From image sampling, it is found that the potential applicability of ERTS to the research, planning, and harvesting operations can contribute importantly to the promise derived from broader scope studies for the use of Antarctic icebergs to relieve a growing global thirst for fresh water. Thermal sensor bands will provide coverage in daylight and darkness. Several years of comprehensive monitoring will be necessary to characterize sea ice and environmental behavior and iceberg evolution. Live ERTS services will assist harvesting control and claiming operations and offer a means for harmonizing entitlements to iceberg resources. The valuable ERTS services will be more cost effective than other means and will be easily justified and borne by the iceberg harvesting operation.

N74-15017^{*}# Research Triangle Inst., Research Triangle Park, N.C.

[RADAR BACKSCATTERING AS A MEANS FOR MEASUR-ING OCEAN SURFACE PARAMETERS USING \$193 ALTIMETRY AND \$190B PHOTOGRAPHY] Monthly Progress Report, 1-31 Dec. 1973

Charles L. Britt, Jr., Principal Investigator 16 Jan. 1974 1 p. EREP

(Contract NAS9-13304)

(E74-10209: NASA-CR-136391) Avail: NTIS HC \$3.00 CSCL 08J

N74-15037*# National Marine Fisheries Service, Bay Saint Louis, Miss. APPLICATION OF REMOTE SENSING FOR FISHERY

RESOURCE ASSESSMENT AND MONITORING Monthly Progress Report, 10 Dec. 1973 - 10 Jan. 1974

William H. Stevenson, Principal Investigator 11 Jan. 1974 5 p. EREP

(NASA Order T-8217-B)

(E74-10232: NASA-CR-136495; MPR-8) Avail: NTIS HC \$3.00 CSCL 08A

N74-15039*# National Marine Fisheries Service, Bay Saint Louis, Miss. Fisheries Engineering Lab. APPLICATION OF REMOTE SENSING FOR FISHERY RESOURCE ASSESSMENT AND MONITORING. SKYLAB OCEANIC GAMEFISH PROJECT Monthly Progress Report, 10 Oct. - 10 Nov. 1973 William H. Stevenson, Principal Investigator and K. J. Savastano

14 Nov. 1973 331 p EREP (NASA Order T-8217-B) (E74-10234; NASA-CR-136501; MPR-6) Avail: NTIS HC \$18.75 CSCL 08A

N74-15044*# National Oceanic and Atmospheric Administration, Miami, Fla. Environmental Research Labs.

REMOTE DETECTION OF OCEAN FEATURES IN THE LESSER ANTILLES USING ERTS-1 DATA Progress Report Kirby J. Hanson, Principal Investigator 15 Jan. 1974 24 p refs Original contains imagery. Original photography may be purchased from the EROS Data Center, 10th and Dakota Ave.. Sioux Falls, S. D. 57198 ERTS

(NASA Order S-70246-AG-1)

(E74-10240; NASA-CR-136538) Avail: NTIS HC \$3.25 CSCL 08J

The author has identified the following significant results. Photographic data received from the ERTS-1 satellite over the Lesser Antilles Islands shows distinct ocean features on the leeward side of each island. Attempts to relate these features to ocean eddy formations with the aid of ground truth data proved unsuccessful. However, analysis of surface and upper air wind data correlate extremely well with the size, shape, and downwind extent of the ocean features. Studies to date indicate strongly that these features result from horizontal differences in sea surface roughness due to the wind shadow effect of the islands. The results suggest that horizontal variations in the reflectance of the sea surface will make remote sensing of the ocean mixed layer more difficult than previously anticipated. The surface reflection seems to be large enough to mask the smaller variations in backscattered energy from the mixed layer. Efforts to limit the effect of surface reflectance by photographic differencing of two MSS bands were unsuccessful. A supplementary study to enhance the energy reflected from the mixed layer through numerical differencing of ERTS-1 digital data is planned.

N74-15048^{*}# National Oceanic and Atmospheric Administration, Miami, Fla. Altantic Oceanographic and Meteorological Labs, REMOTE SENSING OF OCEAN CURRENT BOUNDARY LAYER Monthly Progress Report, Dec. 1973

George A. Maul. Principal Investigator Dec. 1973 32 p refs Original contains imagery. Original photography may be purchased from the EROS Data Center, 10th and Dakota Avenue, Sioux Fails, S. D. 57198 EREP

(NASA Order T-4713-B)

(E74-10242; NASA-CR-136540; MPR-6) Avail: NTIS HC \$3.75 CSCL 08C

The author has identified the following significant results. A time series of the Loop Current in the Gulf of Mexico, covering an annual cycle of growth, spreading, and decay, has been obtained in synchronization with ERTS-1. Computer enhanced images, which are necessary to extract useful oceanic information, show that the current can be observed either by color or sea state effects associated with the cyclonic boundary. The color effect relates to the spectral variations in the optical properties of the water and its suspended particles, and is studied by radiative transfer theory. Significant oceanic parameters identified are: the probability of forward scattering, and the ratio of scattering to total attenuation. Several spectra of upwelling diffuse light are computed as a function of the concentration of particles and vellow substance. These calculations compare favorably with experimental measurements and show that the ratio of channels method gives ambiguous interpretative results. These results are used to discuss features in images where surface measurements were obtained and are extended to tentative explanation in others

N74-15047*# National Oceanic and Atmospheric Administration, Miami, Fla. Altantic Oceanographic and Meteorological Labs. REMOTE SENSING OF OCEAN CURRENT BOUNDARY LAYER Monthly Report, Nov. 1973 George A. Maul, Principal Investigator Nov. 1973 2 p EREP

George A. Maul, Principal Investigator Nov. 1973 2 p EREP (NASA Order T-4713-B) (F74-10243: NASA-CR-136541: MR-5) Avail: NTIS

(E74-10243; NASA-CR-136541; MR-5) Avail: NTIS HC \$3.00 CSCL 08C

N74-15061*# National Aeronautics and Space Administration. Goddard Space Flight Center, Greenbelt, Md. DETECTION OF OCEAN COLOR CHANGES FROM HIGH

ALTITUDES

Warren A. Hovis, Michael L. Forman, and Lamdin R. Blaine Nov 1973 30 p refs Submitted for publication (NASA-TM-X-70559; X-652-73-371) Avail: NTIS HC \$3.50

CSCL 08A

The detection of ocean color changes, thought to be due to chlorophyll concentrations and gelbstoffe variations, is attempted from high altitude (11.3km) and low altitude (0.3km). The atmosoheric back scattering is shown to reduce contrast, but not sufficiently to obscure color change detection at high altitudes.

N74-15063*# National Aeronautics and Space Administration. Goddard Space Flight Center, Greenbelt, Md.

GRAVITY MODEL IMPROVEMENT INVESTIGATION

J. W. Siry, W. D. Kahn, J. W. Bryan, and F. F. Vonbun Jan. 1973 15 p. refs

(NASA-TM-X-70550; X-590-73-249) Avail: NTIS HC \$3.00 CSCL 08N

This investigation was undertaken to improve the gravity model and hence the ocean geoid. A specific objective is the determination of the gravity field and geoid with a space resolution of approximately 5 deg and a height resolution of the order of five meters. The concept of the investigation is to utilize both

05-OCEANOGRAPHY AND MARINE RESOURCES

GEOS-C altimeter and satellite-to-satellite tracking data to achieve the gravity model improvement. It is also planned to determine the geoid in selected regions with a space resolution of about a degree and a height resolution of the order of a meter or two. The short term objectives include the study of the gravity field in the GEOS-C calibration area outlined by Goddard, Bermuda, Antigua, and Cape Kennedy, and also in the eastern Pacific area which is viewed by ATS-F. A.L.

N74-15068*# New York Univ., N.Y. School of Engineering and Science.

THE ELEVATION, SLOPE, AND CURVATURE SPECTRA OF A WIND ROUGHENED SEA SURFACE Final Report

Willard J. Pierson, Jr. and Robert A. Stacy Washington NASA Dec. 1973 129 p refs (Contract NAS1-10090)

(NASA-CR-2247) Avail: NTIS HC \$4.50 CSCL OBC

The elevation, slope and curvature spectra are defined as a function of wave number and depend on the friction velocity. There are five wave number ranges of definition called the gravity wave-gravity equilibrium range, the isotropic turbulence range, the connecting range due to Leykin Rosenberg, the capillary range, and the viscous cutoff range. The higher wave number ranges are strongly wind speed dependent, and there is no equilibrium (or saturated) capillary range, at least for winds up to 30 meters/sec. Some properties of the angular variation of the spectra are also found. For high wave numbers, especially in the capillary range, the results are shown to be consistent with the Rayleigh-Rice backscattering theory (Bragg scattering), and certain properties of the angular variation are deduced from backscatter measurements.

N74-15074*# National Aeronautics and Space Administration, Goddard Space Flight Center, Greenbelt, Md.

OCEAN GEOID DETERMINATION INVESTIGATION

J. W. Siry, W. D. Kahn, J. W. Bryan, and F. O. Vonbun Jan. 1973 20 p. refs

(NASA-TM-X-70551; X-590-73-250) Avail: NTIS HC \$3.00 CSCL 08J

Proposals of investigation for the GEOS-C Ocean Geoid Determination mission are discussed for studying the mean sea level geopotential surface using the altimeter and the satellite-tosatellite tracking system. Factors affecting the interpretation of GEOS-C altimeter data for determining the MSL geometry are analyzed along with data processing. F.O.S.

N74-15082# Rockwell International Corp., Downey, Calif. Space Div.

COASTAL BATHYMETRIC PLOTTING Final Summary Report, 22 Feb. - 28 Sep. 1973

David T. Hodder 28 Sep. 1973 79 p refs (Contract N00014-72-C-0149)

(Contract N00014-72-C-0149) (AD-767721; SD-73-SA-0131) Avail: NTIS CSCL 08/10 The report summarizes the most recent research into the spatial temporal image merging technique for remote sensing of bathymetry in turbid coastal waters. Prior research had proved the method under everage to optimum turbid water seeing conditions. This report discusses the degradation of the method under more severe environmental conditions and evaluates auxiliary methods for its improvement under difficult conditions. Factors such as sea state bottom reflectance variation and differing sediment loads are considered. Auxiliary methods for remote calibration include thermal IR scanning for surface current mapping, electronic removal of solar glitter patterns and spectral brightness variations in the sea, together with multiple color dye releases at their characteristic optical extinction depths to infer vertical current and hence sediment distribution. A final task is the preliminary evaluation of this bathymetry plotting method from ERTS-1 space imagery in a number of non-California, turbid coastal water types. (Modified author abstract) GRA

N74-15525*# National Aeronautics and Space Administration Goddard Space Flight Center, Greenbelt, Md.

THE SPACE SHUTTLE PAYLOAD PLANNING WORKING GROUPS. VOLUME 8: EARTH AND OCEAN PHYSICS Final Report

Мау 1973 30 р (NASA-TM-X-69460) Avail: NTIS HC \$3.50 CSCL 228

The findings and recommendations of the Earth and Ocean Physics working group of the space shuttle payload planning activity are presented. The requirements for the space shuttle mission are defined as: (1) precision measurement for earth and ocean physics experiments, (2) development and demonstration of new and improved sensors and analytical techniques. (3) acquisition of surface truth data for evaluation of new measurement techniques, (4) conduct of critical experiments to validate geophysical phenomena and instrumental results, and (5) development and validation of analytical/experimental models for global ocean dynamics and solid earth dynamics/earthquake prediction. Tables of data are presented to show the flight schedule estimated costs, and the mission model. Author

06 HYDROLOGY AND WATER MANAGEMENT

06

HYDROLOGY AND WATER MANAGEMENT

includes snow cover and water runoff in rivers and glaciers, saline intrusion, drainage analysis, geomorphology of river basins, land uses, and estuarine studies.

A74-10339 # Satellites - What can they offer hydrology, B B. Painter (Institute of Hydrology, Wallingford, Berks., England). (British Interplanetary Society, Symposium on Earth Observation Satellites, University College, London, England, Apr. 10-12, 1973.) British Interplanetary Society, Journal, vol. 26, Nov. 1973, p. 667 676 20 refs

The tasks of the hydrologist are described with particular reference to the problems of measurement and data collection. Some user requirements in hydrology are defined, and their potential solution by the use of satellites, as a platform for remote sensors or as a relay station for real time transmission of data from ground based stations, is discussed. Finally attention is drawn to the need for clear definition of funding responsibility; it is considered that, without this, few of the potential benefits of satellites in hydrology can be realised. (Author)

A74-11335 # Statistical estimation of precipitable water with SIRS-B water vapor radiation measurements, W. C. Shen (Control Data Corp., Minneapolis, Minn.) and W. L. Smith (NOAA, National Environmental Satellite Service, Hillcrest Heights, Md.). Monthly Weather Review, vol. 101, Jan. 1973, p. 24-32, 13 refs.

A multiple-parameter model has been formulated to estimate precipitable water profiles above the standard pressure levels from the satellite infrared spectrometer B (SIRS-B) radiation observations taken from the Nimbus 4 satellite. The method was verified with coincident radiosonde data. The relative error of SIRS-derived precipitable water above the 1000-mb level was approximately 20 per cent. The 532/cm water vapor channel alone explained 72 per cent of the variance of the precipitable water. This method was used to specify the optimum SIRS-B spectral intervals for future water (Author) vapor sounding.

A74-12183 The applications of remote sensing to hydrology, A. Adelman, R. Ambaruch, and J. W. Simmons (IBM Corp., Federal Systems Div., Gaithersburg, Md.). In: EASCON '73; Electronics and Aerospace Systems Convention, Washington, D.C., September 17-19, 1973, Record. New York Institute of Electrical and Electronics Engineers, Inc., 1973, p. 43-51. 7 refs.

This report describes the concept, progress, and initial results of a program which forecasts streamflow through simulation models containing operating parameters determined by remote observation, Demonstration of the feasibility of this concept will lead to a means of predicting the hydrological behavior of ungaged watersheds without extensive instrumentation or the need to wait several years for accumulation of historical data. The area chosen for study is the Tennessee Valley Region, for which copious climatological streamflow and physiographic data have been acquired. A simulation program, based on the well known Stanford Watershed Model IV and a companion parameter-optimization program, has been operated to determine optimum model parameters for several watersheds in the region. An analysis of the sensitivity of the simulation model's accuracy to variations in parameters indicates a comfortable tolerance of error in individual parameter values. The utilization of

aircraft photography and ERTS multispectral scanner information is shown by deriving key input parameters related to basin topography. (Author)

A74-14875 *

An ERTS-1 study of the land use and geophysical character of the Great Salt Lake area. A. F. Smith (General Electric Co., Space Div., Beltsville, Md.), A. T. Anderson, V. V. Salomonson, and A. Rango (NASA, Goddard Space Flight Center, Greenbelt, Md.). In: Management and utilization of remote sensing data; Proceedings of the Symposium, Sioux Falls, S. Dak., October 29-November 1, 1973. Falls Church, Va., American Society of Photogrammetry, 1973, p. 36-49, 9 refs.

A74-14879 Seasonal, multispectral flood inundation mapping in Iowa, B. E. Hoyer, G. R. Hallberg, and J. V. Taranik (lowa Geological Survey, Remote Sensing Laboratory, Iowa City, lowa). In: Management and utilization of remote sensing data: Proceedings of the Symposium, Sioux, Falls, S. Dak., October 29 November 1, 1973. Falls Church, Va., American Society of Photogrammetry, 1973, p. 130-141. Research supported by the U.S. Geological Survey.

A74.14990 * Utilization of remotely-sensed data in the management of inland wetlands, V. Carter and D. G. Smith (U.S. Geological Survey, Washington, D.C.). In: Management and utilization of remote sensing data; Proceedings of the Symposium, Sigur, Falls, S. Dak., October 29 November 1, 1973.

Falls Church, Va., American Society of Photogrammetry, 1973, p. 144-158. 10 refs. Contract No. NASS-21752. NASA Order S-70243-AG.

ERTS data and aerial photography are shown to represent valuable tools for the inventory and management of inland wetlands. The two discussed examples of the application of remotely-sensed data to specific wetland management needs and requirements are the Great Dismal Swamp of Virginia-North Carolina and the Water Conservation District of southern Florida. MVE

A74-14881 Location of flowing artesian wells and natural springs using thermal infrared imagery. D. G. Moore and V. I. Myers (South Dakota State University, Brookings, S. Dak.). In: Management and utilization of remote sensing data: Proceedings of the Symposium, Sioux Falls, S. Dak., October 29-November 1, 1973, Falls Church, Va., American Society of Photogrammetry, 1973, p. 159-165. U.S. Geological Survey Contract No. 14-08-0001-12510.

A74-14882 Use of satellite data for mapping snow cover in the western United States. J. C. Barnes, C. J. Bowley, and D. A. Simmes (Environmental Research and Technology, Inc., Lexington, Mass.). In: Management and utilization of remote sensing data: Proceedings of the Symposium, Sioux Falls, S. Dak., October 29-November 1, 1973. Falls Church, Va., American Society of Photogrammetry, 1973, p. 166-176. 7 refs.

A74-14883 Remote sensing for the Lake Ontario Hydrology Test Site. A. Falconer (Guelph, University, Guelph, Ontario, Canada). In: Management and utilization of remote sensing data; Proceedings of the Symposium, Sioux Falls, S. Dak., October 29-November 1, 1973. Falls Church, Va., American Society of Photogrammetry, 1973, p. 177-190, 17 refs. Research supported by the National Research Council of Canada: U.S. Geological Survey Contract No. 14-08-0001-13169.

Evaluation of remote sensing data gathered over the Lake Ontario Test Site for hydrological purposes. High altitude imagery of the lake is shown to have proved a very powerful tool in recording the rate of change of features within the lake and is potentially a significant new source of data for major lake projects. M.V.F

Analysis of ERTS-relayed water-resources data A74-14884 in the Delaware River Basin. R. W. Paulson (U.S. Geological Survey. Harrisburg, Pa.). In: Management and utilization of remote sensing data; Proceedings of the Symposium, Sioux Falls, S. Dak., October Falls Church, Va., 29-November 1, 1973. American Society of Photogrammetry, 1973. p. 191-205.

Oceans, streams and water resources. J. W. A74-14909 Sherman, III (NOAA, Spacecraft Oceanography Group, Washington, D.C.). In: Management and utilization of remote sensing data: Proceedings of the Symposium, Sioux Falls, S. Dak., October 29-November 1, 1973. Falls Church, Va., American Society of Photogrammetry, 1973, p. 633-656. 19 refs.

The future applications of remote sensing to monitoring of the resources from water, streams and oceans, depend on the present state of knowledge and the data requirement. While the ocean applications are stressed, many of the results are extendable to stream and water applications. The former applications include ocean dynamics, biological activity, sea ice, and coastal processes. The remote sensing requirements for these applications require platforms ranging from in situ ships or buoys, to aircraft, to polar and geostationary satellites. Sensor requirements exist for microwave. infrared and visible region instruments on the aerospace platforms.

(Author)

Airborne spectroscopic measurement over A74-16245 # water. J. R. Miller, G. G. Shepherd, and R. A. Koehler (York University, Downsview, Ontario, Canada). Canadian Aeronautics and Space Journal, vol. 19, Dec. 1973, p. 521-524.

Review of airborne spectroscopic measurements made over several lakes in southern Ontario with the aid of a four-channel scanning photometer. The performed data analysis was aimed at investigating the relationship between the spectrum of the backscattered solar radiation and the concentration of algae and phytoplankton in the surface waters. The results indicate a reasonable egreement in the absolute reflectance and the shape of the spectrum as a function of chlorophyll concentration. MVF

Snow and ice depth measurements by high A74-16247 # range resolution radar. D. F. Page, G. O. Venier, and F. R. Cross (Department of Communications, Communications Research Centre, Ottawa, Canada). Canadian Aeronautics and Space Journal, vol. 19, Dec. 1973. p. 531-533.

Brief review of the equipment and techniques used and results obtained in applying high range resolution radar to snow and ice depth measurements. The described rader system is shown to be the most promising approach to achieving a simple, rugged and relatively inexpensive, remote sensor of fresh-water ice thickness and snow depth. The approach is based on the frequency-modulated radar technique commonly used for achieving high-range resolution.

M.V.E.

Numerical classification procedures in fluvial A74-17562 geomorphology. G. C. Gustafson (München, Universität, Munich, West Germany). In: Machine processing of remotely sensed data; Proceedings of the Conference, West Lafeyette, Ind., October 16-18, New York, Institute of Electrical and Electronics Engineers, Inc., 1973, p. 3A-20 to 3A-34. 42 refs. 1973. Deutsche Forschungsgemeinschaft Contract No. GI-9/17.

A number of up-to-date numerical classification techniques are described. These include the orthogonal and oblique factor analysis methods, and the unweighted pair-group cluster analysis procedure. The techniques are applied to morphometric data from 159 small drainage basins from two geographical regions. Transformation techniques to achieve the normal distribution with respect to (Author) symmetry are applied.

Application of SLAR for monitoring Great A74-17808 * # Lakes total ice cover, R. J. Jirberg, R. J. Schertler, R. T. Gedney, and H. Mark (NASA, Lewis Research Center, Cleveland, Ohio). Interdisciplinary Symposium on Advanced Concepts and Techniques in the Study of Snow and Ice Resources. Monterev. Calif. Dec. 2-6 1973 Paper 10 p.

A series of X-band SLAR images is presented showing the development and disintegration of the entire ice cover on Lake Erie during the winter of 1972-1973. Simultaneous around truth observations and ERTS-1 photography establish accurate correlations of radar responses with ice conditions. The all-weather, broad areal mapping capability of SLAR is seen to be the means for obtaining the repeated coverage needed for winter navigation on the Great (Author) Lekes.

Application of thermal imagery to the de-A74-17809 * # velopment of a Great Lakes ice information system, R. J. Schertler, C. A. Raquet, and R. A. Svehla (NASA, Lewis Research Center. Cleveland, Ohio), Interdisciplinary Symposium on Advanced Concepts and Techniques in the Study of Snow and Ice Resources. Monterey, Calif., Dec. 2-6, 1973. Paper. 10 p.

Recent measurements and analysis have shown that thermal infrared imagery can be employed to delineate the relative thicknesses of various regions of freshwater ice and to differentiate new ice from both open water areas and thicker (young) ice. Thermal imagery was observed to be generally superior to visual (0.4 - 0.7 micron) and SLAR (3.3 cm) imagery for estimating relative ice thicknesses and delineating open water from new ice growth. In a real-time Great Lakes ice information system, thermal imagery can not only provide supplementary imagery but can also aid in developing interpretative methods for all-weather SLAR imagery. (Author)

Airborne profiling of ice thickness using a A74-17810 * # short pulse radar. R. S. Vickers (Colorado State University, Fort Collins, Colo.), J. E. Heighway, and R. T. Gedney (NASA, Lewis Research Center, Cleveland, Ohio). Interdisciplinery Symposium on Advanced Concepts and Techniques in the Study of Snow and Ice Resources, Monterey, Calif., Dec. 2-6, 1973, Paper. 10 p. 6 refs.

This paper describes helicopter-borne measurements of ice thickness in Lake Superior, Lake St. Clair, and the St. Clair river as part of NASA's program to develop an ice Information system. The profiler described is a high resolution, nonimaging, short pulse rader, operating at a carrier frequency of 2.7 GHz. The system can resolve reflective surfaces separated by as little as 10 cm and parmits measurement of the distance between resolvable surfaces with an accuracy of about 1 cm. Data samples are given for measurements both in a static (helicopter hovering), and a traverse mode, Ground truth measurements taken by an ice auger team traveling with the helicopter are compared with the remotely sensed data and the accuracy of the profiler is discussed based on these measurements. (Author)

The JSC clustering program ISOCLS and its A74-17579 * applications. E. P. Kan, W. A. Holley, and H. D. Parker, Jr. (Lockheed Electronics Co., Inc., Houston, Tex.). In: Machine processing of remotely sensed data; Proceedings of the Conference, New West Lafayette, Ind., October 16-18, 1973. York, Institute of Electrical and Electronics Engineers, Inc., 1973, p. 4B-36 to 4B-50. 8 refs. Contract No. NAS9-12200.

The clustering program ISOCLS developed at the Johnson Space Center, Houston, Texas, has been extensively used in the pattern analysis and classification of remote sensor data collected by aircraft and by the Earth Resources Technology Satellite ERTS 1. This paper discusses the theory behind this clustering algorithm. Several new ideas that have been incorporated in ISOCLS are discussed. Among these are the novel philosophy of operation behind the procedure, which assumes that a population (i.e., a class or a cluster) can be treated as the union of an appropriate number of subpopulations, and the termination of the clustering program by a 'chaining algorithm.' Finally, this paper reports the results of the application of ISOCLS to an investigation on rangeland vegetation mapping using ERTS 1 data. (Author)

N74-10348*# Corps of Engineers, Waltham, Mass. ERTS-1 DATA USER INVESTIGATION OF THE USE OF ERTS IMAGERY IN RESERVOIR MANAGEMENT AND OPERA-TION Progress Report, 14 Jun. - 14 Aug. 1973

Saul Cooper and Paul Bock, Principal Investigators 15 Sep. 1973 5 p ERTS

(Contract NASA Order S-70256-AG)

(E73-11144; NASA-CR-135703) Avail: NTIS HC \$3.00 CSCL 08H

N74-10381*# National Aeronautics and Space Administration. Goddard Space Flight Center, Greenbelt, Md. MICROWAVE SIGNATURES OF SNOW AND FRESH WATER ICE

T. Schmugge, T. T. Wilheit, P. Gloersen, M. F. Meier (USGS, Tacoma; Wash.), D. Frank (USGS, Tacoma, Wash.), and I. Dirmhirn (Utah State Univ.) Nov. 1973 15 p. refs. Presented at the Interdisciplinary Symp. on Advanced Concepts and Tech. in the Study of Snow and Ice Resources. Original contains color illustrations.

(NASA-TM-X-70515; X-652-73-335) Avail: NTIS HC \$3.00 CSCL 08L

During March of 1971, the NASA Convair 990 Airborne Observatory carrying microwave radiometers in the wavelength range 0.8 to 21 cm was flown over dry snow with different substrata: Lake ice at Bear Lake in Utah; wet soil in the Yampa River Valley near Steamboat Springs. Colorado: and glacier ice, firm and wet snow on the South Cascade Glacier in Washington. The data presented indicate that the transparency of the snow cover is a function of wavelength. False-color imagesof microwave brightness temperatures obtained from a scanning radiometer operating at a wavelength of 1.55 cm demonstrate the capability of scanning radiometers for mapping snowfields. Author

N74-11143*# Geological Survey, Tacoma, Wash.

EVALUATE ERTS IMAGERY FOR MAPPING AND DETEC-TION OF CHANGES OF SNOWCOVER ON LAND AND ON GLACIERS Progress Report, 1 Jul. - 31-Aug. 1973 Mark F. Meier, Principal Investigator 31 Aug. 1973 4 p

(NASA Order S-70243-AG-2)

(NAGA UIUBI 3-70243-AG-2)

(E74-10002; NASA-CR-135843) Avail: NTIS HC \$3.00 CSCL 088

N74-11144*# American Univ., Washington, D.C. Dept. of Biology.

ERTS-1 DATA USER INVESTIGATION OF WETLANDS ECOLOGY Progress Report, Jul. - Sep. 1973 Richard R. Anderson, Principal Investigator 30 Sep. 1973

10 p ref ERTS (Contract NAS5-21752)

(E74-10003; NASA-CR-135844; PR-7) Avail: NTIS HC \$3.00 CSCL 08H

N74-11146*# Army Cold Regions Research and Engineering Lab., Hanover, N.H.

ARCTIC AND SUBARCTIC ENVIRONMENTAL ANALYSES UTILIZING ERTS-1 IMAGERY Bimonthly Progress Report, 23 Aug. - 23 Oct. 1973

Duwayne M. Anderson, H. L. McKim, R. K. Haugen, L. W. Gatto, C. W. Slaughter, and T. L. Marlar, Principal Investigators 23 Oct. 1973 3 p refs ERTS

(NASA Order S-70253-AG)

(E74-10005; NASA-CR-135846; BMPR-6) Avail NTIS HC \$3.00 CSCL 08L

N74-11156*# Old Dominion Univ. Research Foundation, Norfolk, Va.

TO RELATE CHLOROPHYLL AND SUSPENDED SEDIMENT

CONTENT IN THE LOWER CHESAPEAKE BAY TO ERTS-1 IMAGERY Semiannual Report, 1 Feb. --31 Jul. 1973 Peter Fleischer, Principal Investigator 14 Nov. 1973 11 p refs. ERTS

(Contract NAS5-21816)

(E74-10021; NASA-CR-135862) Avail: NTIS HC \$3.00 CSCL 08A

N74-11171*# Texas Univ. Austin. Dept. of Geological Sciences.

STREAM NETWORK ANALYSIS FROM ORBITAL AND SUBORBITAL IMAGERY, COLORADO RIVER BASIN, TEXAS Quarterly Progress Report, Aug. - Oct. 1973

Victor R. Baker, Principal Investigator 5 Nov. 1973 6 p EREP

(Contract NAS9-13312)

(E74-10050; NASA-CR-135891; QPR-2) Avail: NTIS HC \$3.00 CSCL 08H

The author has identified the following significant results. Orbital SL-2 imagery (earth terrain camera S-190B), received September 5, 1973, was subjected to quantitative network analysis and compared to 7.5 minute topographic mapping (scale; 1/24,000) and U.S.D.A. conventional black and white aerial photography (scale: 1/22.200). Results can only be considered successive because detail on the SL-2 imagery was badly obscured by heavy cloud cover. The upper Bee Creek basin was chosen for analysis because it appeared in a relatively cloud-free portion of the orbital imagery. Drainage maps were drawn from the three sources digitized into a computer-compatible format, and analyzed by the WATER system computer program. Even at its small scale (1/172,000) and with bad haze the orbital photo showed much drainage detail. The contour-like character of the Glen Rose Formation's resistant limestone units allowed channel definition. The errors in pattern recognition can be attributed to local areas of dense vegetation and to other areas of very high albedo caused by surficial exposure of caliche. The latter effect caused particular difficulty in the determination of drainage divides

N74-11175*# Corps of Engineers, Waltham, Mass. NEW ENGLAND RESERVOIR MANAGEMENT Quarterly Progress Report, 23 Jul. - 23 Oct. 1973

Saul Cooper and Duwayne Anderson, Principal Investigators (CRREL) 23 Oct. 1973 4 p EREP

(NASA Order T-4646-B)

(674-10054; NASA-CR-135895; OPR-2) Avail: NTIS HC. \$3.00 CSCL 08H

N74-11182*# Pennsylvania State Univ., University Park. Office for Remote Sensing of Earth Resources.

INTERDISCIPLINARY APPLICATIONS AND INTERPRETA-TIONS OF ERTS DATA WITHIN THE SUSQUEHANNA RIVER SASIN (RESOURCE INVENTORY, LAND USE, AND POLLUTION) Annual Report, 1 Jun. 1972 - 30 May 1973 George J.-McMurtry and Gary W. Petersen, Principal Investigators Oct. 1973 260 p refs Original contains imagery. Original photography may be purchased from the EROS Data Center, 10th and Dakote Avenue, Sioux Falls, S. D. 57198 ERTS (Contract NAS5-23133)

(E74-10061; NASA-CR-135961 ; ORSER-SSEL-TR-9-73) Avail: NTIS HC \$15.00 CSCL 08H

The author has identified the following significant results. An interdisciplinary group at Penn State University is analyzing ERTS-1 data. The geographical area of interest is that of the Susquehanna River Basin in Pennsylvania. The objectives of the work have been to ascertain the usefulness of ERTS-1 data in the areas of natural resources and land use inventory, geology and hydrology, and environmental quality. Specific results include a study of land use in the Harrisburg area, discrimination between types of forest resources and vegetation, detection of previously unknown geologic faults and correlation of these with known mineral deposits and ground water, mapping of mine spoils in the anthracite region of eastern Pennsylvania, and mapping of strip mines and acid mine drainage in central Pennsylvania. Both photointerpretive techniques and automatic computer processing methods have been developed and used, separately and in a combined approach. N74-11184*# Old Dominion Univ. Research Foundation, Norfolk, Va. Inst. of Oceanography.

INVESTIGATION TO RELATE THE CHLOROPHYLL AND SUSPENDED SEDIMENT CONTENT IN THE WATERS OF THE LOWER CHESAPEAKE BAY TO ERTS-1 IMAGERY Bimonthy Report, 1 Aug. - 31 Sep. 1973

Peter Fleischer, Principal Investigator, John C. Ludwick, Hanna, Thomas Gosink, and David Bowker 31 Sep. 1973 2 p refs FRTS

(Contract NAS5-21816)

(E74-10087; NASA-CR-135822) Avail: NTIS HC \$3.00 CSCL 084

N74-11199*# National Environmental Satellite Service. Washington, D.C.

EVALUATION OF ERTS DATA FOR CERTAIN HYDRO-LOGICAL USES Progress Report, Aug. - Sep. 1973

Donald R. Wiesnet and David F. McGinnis, Principal Investigators Seo, 1973 4 p ERTS

(NASA Order S-70246-AG)

(E74-10088; NASA-CR-136000) Avail: NTIS HC \$3.00 CSCL 08H

The author has identified the following significant results. A snow-extent map of the American River basin was prepared for 27 May 1973 from MSS band 4 imagery. The basin was 14% snow covered. NOAA-2 visible band imagery was used to determine date of disappearance of snow in the basin: 15 July 1973. A snow melt curve comparing ERTS-1 and NOAA-2 snow extent maps is provided. ERTS-1 data were superior in quality and outstanding in cartographic fidelity and were found to be an excellent control or calibration for the distorted and coarse (1 km) imagery from NOAA-2's VHRR which, however, is available on a daily basis.

N74-11204*# National Aeronautics and Space Administration. Lewis Research Center, Cleveland, Ohio.

AIRBORNE PROFILING OF ICE THICKNESS USING A SMORT PULSE RADAR

R. S. Vickers (Colo. State Univ.), J. Heighway, and R. Gedney 1973 7 p refs Presented at Advanced Concepts and Techniques in the Study of Snow and Ice Resources, Monterey, Calif., 2-6 Dec. 1973

(NASA-TM-X-71481) Avail: NTIS HC \$3.00 CSCL 08L

The acquisition and interpretation of ice thickness data from a mobile platform has for some time been a goal of the remote sensing community. Such date, once obtainable, is of value in monitoring the changes in ice thickness over large areas, and in mapping the potential hazards to traffic in shipping lanes. Measurements made from a helicopter-borne ice thickness profiler of ice in Lake Superior, Lake St. Clair and the St. Clair river as part of NASA's program to develop an ice information system are described. The profiler described is a high resolution, non-imaging, short pulse radar, operating at a carrier frequency of 2.7 GHz. The system can resolve reflective surfaces separated by as little as 10 cm. and permits measurement of the distance between resolvable surfaces with an accuracy of about 1 cm. Data samples are given for measurements both in a static (helicopter hovering), and a traverse mode. Ground truth measurements taken by an ice auger tearn traveling with the helicopter are compared with the remotely sensed data and the accuracy of the profiler is discussed based on these measurements. Author

N74-11205*# National Aeronautics and Space Administration. Lewis Research Center, Cleveland, Ohio.

APPLICATION OF THERMAL IMAGERY TO THE DEVELOP-MENT OF A GREAT LAKES ICE INFORMATION SYSTEM R. J. Schertler, C. A. Raquet, and R. A. Svehla 1973 11 p refs Presented at the Interdisciplinary Symp. on Advanced Concepts and Tech. in the Study of Snow and Ice Resources. Monterey, Calif., -2-6 Dec. 1973

(NASA-TM-X-71478) Avail: NTIS HC \$3.00 CSCL 08L

Recent measurements and analysis have shown that thermal infrared imagery (wavelength, 8-14 microns) can be employed to delineate the relative thicknesses of various regions of freshwater ice, as well as, differentiate new ice from both open water areas and thicker (young)ice. Thermal imagery was observed to be generally superior to visual (0.4 - 0.7 microns) and our SLAR (3.3 cm) imagery for estimating relative ice thicknesses and delineating open water from new ice growth. In a real-time Great Lakes Ice Information System, thermal imagery can not only provide supplementary imagery but also aid in developing interpretative methods for all-weather SLAR imagery, as well as, establishing the areal extent of spot thickness measurements.

N74-11218*# National Aeronautics and Space Administration, Washington, D.C.

TERMINAL MORAINES OBSERVED IN ERTS-1 PICTURES H. Svensson Nov. 1973 9 p refs Transl. into ENGLISH from Geol. Foren. Stockholm Forch. (Sweden), v. 95, 31 Mar. 1973 p 146-149-

(NASA-TT-F-15204) Avail: NTIS HC \$3.00 CSCL 08E

The ERTS-1 experiment is briefly presented. Based on ERTS images of the southwestern part of Sweden and the adjacent coast area of Norway the detection of terminal moraines from the deglaciation period of the last glaciation is discussed. The moraine line of the Ra-substage (Younger Dryas) is especially observable.

N74-12113*# Army Engineer District, San Francisco, Calif. CALIFORNIA COAST NEARSHORE PROCESSES STUDY Progress Report, 1 Sep. - 31 Oct. 1973

Douglas M. Pirie and David D. Steller, Principal Investigators (Geosource Intern., Inc., Seal Beach, Calif.) Nov. 1973 5 p ERTS

(NASA Order S-70257-AG)

(E74-10011; NASA-CR-135852; ERTS-1-1-5; PR-5) Avail: NTIS HC \$3.00 CSCL 08J

There are no author-identified significant results in this report.

N74-12114*# Army Cold Regions Research and Engineering Lab., Hanover, N.H.

ARCTIC AND SUBARCTIC ENVIRONMENTAL ANALYSES UTILIZING ERTS-1 IMAGERY Progress Report, Dec. 1972 - Jun. 1973

Duwayne M. Anderson, Hartan L. McKim, Richard K. Haugen, Lawrence W. Gatto, Charles W. Slaughter, and Thomas L. Martar, Prinicpal Investigators 23 Jun. 1973 75 p refs Original contains imagery. Original photography may be purchased from the EROS Data Center, 10th and Dakota Avenue, Sioux Falls, S. D. 57198 ERTS

(NASA Order S-70253-AG)

(E74-10017; NASA-CR-135858) Avail: NTIS HC \$5.75 CSCL 08L

The author has identified the following significant results. Physiognomic landscape features were used as geologic and vegetative indicators in preparation of a surficial geology. vegetation, and permafrost map at a scale of 1:1 million using ERTS-1 band 7 imagery. The detail from this map compared favorably with USGS maps at 1:250,000 scale. Physical boundaries mapped from ERTS-1 imagery in combination with ground truth obtained from existing small maps and other sources resulted in improved and more detailed maps of permafrost terrain and vegetation for the same area. ERTS-1 imagery provides for the first time, a means of monitoring the following regional estuarine processes: daily and periodic surface water circulation patterns; changes in the relative sediment load of rivers discharging into the inlet; and, several local patterns not recognized before, such as a clockwise back eddy offshore from Clam Gulch and a counterclockwise current north of the Forelands. Comparison of ERTS-1 and Mariner imagery has revealed that the thermokarst depressions found on the Alaskan North Slope and polygonal patterns on the Yukon River Delta are possible analogs to some Martian terrain features.

5

06 HYDBOLOGY AND WATER MANAGEMENT

N74-12120*# Texas Technological Univ., Lubbock. Remote Sensing Lab.

DYNAMICS OF PLAYA LAKES IN THE TEXAS HIGH PLAINS Progress Report, 1 Oct. - 30 Nov. 1973

C. C. Reeves, Jr., Principal Investigator 30 Nov 1973 3 p ERTS

(Contract_NAS5-21720)

(E74-10031: NASA-CR-135872) Avail: NTIS HC \$3.00 CSCL **N8H**

N74-12125⁴# Geological Survey, Tacoma, Wash. EVALUATE ERTS IMAGERY FOR MAPPING AND DETEC-TION OF CHANGES OF SNOWCOVER ON LAND AND ON GLACIERS Progress Report, 1 Sep. - 31 Oct. 1973 Mark F. Meier, Principal Investigator 31 Oct. 1973

4 n FRTS

(NASA Order S-70243-AG-2)

(E74-10037; NASA-CR-135878) Avail: NTIS HC \$3.00 CSCI 08L

The author has identified the following significant results. The standard error of measurement of snow-covered areas in major drainage basins in the Cascade Range, Washington, using single measurements of ERTS-1 images, was found to range from 11% to 7% during a typical melt season, but was as high as 32% in midwinter. Many dangerous glacier situations in Alaska, Yukon, and British Columbia were observed on ERTS-1 imagery. Glacier dammed lakes in Alaska are being monitored by ERTS-1. Embayments in tidal glaciers show changes detectable by ERTS-1. Surges of Russell and Tweedsmuir Glaciers, now in progress, are clearly visible. The Tweedsmuir surge is likely to dam the large Alsek River by mid-November, producing major floods down-river next summer. An ERTS-1 image of the Pamir Mountains, Tadjik S.S.R., shows the surging Medvezhii (Bear) Glacier just after its surge of early summer which dammed the Abdukagor Valley creating a huge lake and later a flood in the populous Vanch River Valley. A map was compiled from an ERTS-1 image of the Lowell Glacier after its recent surge, compared with an earlier map compiled from pain-stakingly compiled from a mosaic of many aerial photographs, in a total elapsed time of 1.5 hours. This demonstrates the value of ERTS-1 for rapid mapping of large features.

N74-12126*# Geologics| Survey, Reston, Va. DYNAMICS OF SUSPENDED SEDIMENT PLUMES IN LAKE ONTARIO Progress Report, 1 Sep. - 31 Oct. 1973 Edward J. Pluhowski, Principal Investigator 1 Nov. 1973 3 p

FRTS (NASA Order S-70243-AG-2)

(E74-10038; NASA-CR-135879) Avail: NTIS HC \$3.00 CSCL 08H

The author has identified the following significant results. An extensive clear-water plume emanating at the mouth of the Niagara River was detected on imagery obtained September 3. 1973 (frame no. 1407-15343). This plume (area over 500 sq. km.), which appears darker than the surrounding lake waters, extended 30 km offshore, or more than 60% across the width of the lake. The plume was 20 km across at its widest point. This plume is, by far, the largest generated by the Niagara River as viewed from the ERTS-1 satellite. A combination of high background lake turbidity relative to that of the Niagara River and gentle offshore (southerly) winds produced the well-defined turbidity feature.

N74-12131*# National Aeronautics and Space Administration. John F. Kennedy Space Center, Cocoa Beach, Fla. PLANNING APPLICATIONS IN EAST CENTRAL FLORIDA

Quarterly Progress Report, 1 Jul. - 31 Oct. 1973 John W. Hannah, Garland L. Thomas, and Fernando Esperze.

Principal Investigators 1 Nov. 1973 10 p ref Prepared in cooperation with Brevard County Planning Dept. EREP (NASA Order CC-30281-A)

(E74-10064; NASA-TM-X-69470) Avail: NTIS HC\$3.00 CSCL 08B

The author has identified the following significant results. Lake Apopka and three lakes downstream of it (Dora, Eustis, and Griffin) are in an advanced state of eutrophication with high algal concentrations. This feature has shown up consistently on ERTS-1 images in the form of a characteristic water color for those lakes. As expected, EREP photographs also show a characteristic color for those lakes. What was not expected is that Lake Griffin shows a clear pattern of this coloration. Personnel familiar with the lake believe that the photograph does, indeed, show an algal bloom. It is reported that the algal concentration is often significantly higher in the southern portion of the lake. What the photograph shows that was not otherwise known is the pattern of the algal bloom. A similar, but less pronounced, effect is seen in Lake Tohopekaliga. Personnel stationed at Kissimmee reported that there was an algal bloom on that lake at the time of the EREP pass and that its extent corresponded approximately to that shown on the photograph. Again, the EREP photograph gives information about the extent of the bloom that could not be obtained practically by sampling. ERTS-1 images give some indication of this algal distribution on Lake Griffin in some cases but are inconclusive

N74-12138°# Army Engineer District, San Francisco, Calif. CALIFORNIA COAST NEARSHORE PROCESSES STUDY Progress Report, 1 Mar. - 31 Aug. 1973

Douglas M. Pirie and David D. Steller, Principal Investigators (Rockwell International Corp., Downey, Calif.) Sep. 1973 114 p refs Original contains color imagery. Original photography may be purchased from the EROS Data Center, 10th and Dakota Avenue, Sioux Falls, S. D. 57198 ERTS

(NASA Order S-70257-AG)

(E74-10079; NASA-CR-135B24) Avail: NTIS HC \$7.75 CSCI 08.

The author has identified the following significant results. Large scale sediment plumes from intermittent streams and rivers form detectable seasonal patterns on ERTS-1 imagery. The ocean current systems, as plotted from three California coast ERTS mosaics, were identified. Offshore patterns of sediment in areas such as the Santa Barbara Channel are traceable. These patterns extend offshore to heretofore unanticipated ranges as shown on the ERTS-1 imagery. Flying spot scanner enhancements of NASA tapes resulted in details of subtle and often invisible (to the eye) nearshore features. The suspended sediments off San Francisco and in Monterey Bay are emphasized in detail. These are areas of extremely changeable offshore sediment transport patterns. Computer generated contouring of radiance levels resulted in maps that can be used in determining surface and nearsurface suspended sediment distribution. Tentative calibrations of ERTS-1 spectral brightness against sediment load have been made using shipboard measurements. Information from the combined enhancement and interpretation techniques is applicable to operational coastal engineering programs

N74-12145* Kansas Univ. Center for Research, Inc., Lawrence. Kansas Geological Survey.

MONITORING FRESH WATER RESOURCES

Harold L. Yarger, Principal Investigator In its Kansas Environ. and Resource Study: A Great Plains Model Oct. 1973 6 p FRTS

(Rept-2265-7) CSCL 08H

N74-12166*# Smithsonian Institution, Washington, D.C. Chesapeake Bay Center for Environmental Studies. COLLECTION AND ANALYSIS OF REMOTELY SENSED DATA FROM THE RHODE RIVER ESTUARY WATERSHED Dale W. Jenkins 1972 95 p refs Original contains color illustrations (Contract NAS6-1913)

(NASA-CR-62097) Avail: NTIS HC \$6.75 CSCL 08H

NASA chose the watershed of Rhode River, a small sub-estuary of the Bay, as a representative test area for intensive studies of remote sensing, the results of which could be extrapolated to other estuarine watersheds around the Bay. A broad program of ecological research was already underway within

the watershed, conducted by the Smithsonian Institution's Chesapeake Bay Center for Environmental Studies (CBCES) and cooperating universities. This research program offered a unique opportunity to explore potential applications for remote sensing techniques. This led to a joint NASA-CBCES project with two basic objectives: to evaluate remote sensing data for the interpretation of ecological parameters, and to provide essential data for ongoing research at the CBCES. A third objective, dependent upon realization of the first two, was to extrapolate photointerpretive expertise gained at the Rhode River watershed to other portions of the Chesapeake Bay. Author

N74-13029*# Stanford Research Inst., Menilo Park, Calif. STUDY OF TIME-LAPSE DATA PROCESSING FOR DY-NAMIC HYDROLOGIC CONDITIONS Progress Report. 7 Sep. - 6 Nov. 1973

Sidney M. Serebreny, Principal Investigator 7 Nov. 1973 6 p. ERTS

(Contract NAS5-21841)

(E74-10102; NASA-CR-136093) Avail: NTIS HC \$3.00 CSCL 08H

N74-13031*# Geological Survey, Phoenix, Ariz, Water Resources Div.

APPLICATIONS OF ERTS-1 DATA COLLECTION SYSTEM (DCS) IN THE ARIZONA REGIONAL ECOLOGICAL TEST SITE (ARETS) Progress Report, 15 Dec. 1972 - 15 Jun. 1973

Herbert H. Schumann, Principal Investigator 15 Jun. 1973 9 p. ref ERTS

(NASA Order S-70243-AG-7)

(E74-10104; NASA-CR-136095) Avail: NTIS HC \$3.00 CSCL 088

The author has identified the following significant results. The DCS water-stage data from the USGS streamflow gaging station on the Verde River near Camp Verde furnished information sufficient for the accurate computation of daily mean streamflow rates during the first 2 months of operation. Daily mean flow rates computed from the DCS data agreed with those computed from the digital recorder data within + or - 5% during periods of stable or slowly changing flow and within + or - 10% during periods of rapidly changing high flow. The SRP was furnished near-real time DCS information on snow moisture content and streamflow rates for use in the management and operation of the multiple-use reservoir system. The SRP, by prudent water management and the use of near-real time hydrologic data furnished by microwave and ERTS DCS telemetry, was successful in anticipating the amount of flow into the Salt and Verde Rivers and in the subsequent release of water at rates that did not create flooding in metropolitan Phoenix. Only minor flooding occurred along the Gila River west of Phoenix. According to the Maricopa County Civil Defense agency, wage and salary losses of about \$11,400,000 resulted from closing of roads across the Salt River in the winter and spring of 1972-73: however, the number and duration of the closing were minimized by use of DCS data

N74-13046*# Alaska Univ., Fairbanks. Inst. of Marine Science.

THE CIRCULATION OF PRINCE WILLIAM SOUND Bimonthly Progress Report

Robin D. Muench, Principal Investigator 30 Nov. 1973 2 p ERTS

(Contract NAS5-21833)

(E74-10119; NASA-CR-136132; BMPR-8) Avail: NTIS HC \$3.00 CSCL.08C

N74-13055*# Norwegian Water Resources and Electricity Board. Osio.

EVALUATION OF GLACIER MASS BALANCE BY OBSERV-ING VARIATIONS IN TRANSIENT SNOWLINE POSITIONS Progress Report, Apr. - Sep. 1973

Gunnar Oestrem, Principal Investigator Oct. 1973 10 p refs Sponsored by NASA ERTS

(E74-10128; NASA-CR-136173; Rept-2) Avail: NTIS HC \$3.00 CSCL 08L

The author has identified the following significant results. The transient snowline on five outlet glaciers from the Jostedalsbreen ice-cap in Southwestern Norway could be determined from ERTS-1 image 1336-10260, when bands MSS 5, 6, and 7 were combined in an additive color viewer. The snowline was situated at a very low altitude at the time of imagery (24 June 1973) indicating that glacier melt was behind normal schedule, a fact that has a hydrologic bearing: one could expect less melt water in the streams. The idea to use ERTS-1 imagery in snowline determinations proved realistic and relatively easy to apply in practice. The method will be useful to estimate the glaciers' mass balance for large areas, provided some ground truth observations are made. Images from the end of the melt season are of course vital in this work.

N74-13072*# Bureau of Reclamation, Denver, Colo. MONITOR WEATHER CONDITIONS FOR CLOUD SEEDING CONTROL Progress Report, 1 Sep. - 31 Oct. 1973

Archie M. Kahan, Principal Investigator 1 Nov. 1973 96 p refs ERTS

(NASA Order S-70243-AG-8)

(E74-10146; NASA-CR-136205) Avail: NTIS HC \$7.00 CSCL 048

The author has identified the following significant results. The near real-time DCS platform data transfer to the time-share compare is a working reality. Six stations are now being automatically monitored and displayed with a system delay of 3 to 8 hours from time of data transmission to time of data accessibility on the computer. The DCS platform system has proven itself a valuable tool for near real-time monitoring of mountain precipitation. Data from Wolf Creek Pass were an important input in making the decision when to suspend seeding operations to avoid exceeding suspension criteria in that area. The DCS platforms, as deployed in this investigation, have proven themselves to be reliable weather resistant systems for winter mountain environments in the southern Colorado mountains.

N74-13101*# Michigan State Univ., East Lansing. THE USE OF COLOR INFRARED PHOTOGRAPHY FOR WETLANDS MAPPING WITH SPECIAL REFERENCE TO SHORELINE AND WATERFOWL HABITAT ASSESSMENT Project for the Use of Remote Sensing in Land Use Policy Formulation

Oct. 1973 36 p refs (Grant NGL-23-004-083)

(NASA-CR-136271) Avail: NTIS HC \$4.00 CSCL 088

Evaluation of low attitude oblique photography obtained by hand-held cameras was useful in determining specifications of operational mission requirements for conventional smaller-scaled vertical photography. Remote sensing techniques were used to assess the rapid destruction of marsh areas at Pointe Mouillee. In an estuarian environment where shoreline features change yearly, there is a need for revision in existing area maps. A land cover inventory, mapped from aerial photography, provided essential data necessary for determining adjacent lands suitable for marshland development. To quantitatively assess the wetlands environment, a detailed inventory of vegetative communities (19 categories) was made using color infrared photography and intensive ground truth. A carefully selected and well laid-out transect was found to be a key asset to photointerpretation and to the analysis of vegetative conditions. Transect data provided the interpreter with locally representative areas of various vegetative types. This facilitated development of a photointerpretation key. Additional information on vegetative conditions in the area was also obtained by evaluating the transact data. Author N74-13102*# Wisconsin Univ., Madison. Inst. for Environmental Studies

ON MULTIDISCIPLINARY RESEARCH ON THE APPLICA-TION OF REMOTE SENSING TO WATER RESOURCES PROBLEMS Progress Report, 1972 - 1973 James L. Clapp 1973 77 p. Original contains color illustra-

tions (Grant NGL-50-002-127)

(NASA-CR-136280) Avail: NTIS HC \$6.00 CSCL 08H

Research objectives during 1972-73 were to: (1) Ascertain the extent to which special serial photography can be operationally used in monitoring water pollution parameters. (2) Ascertain the effectiveness of remote sensing in the investigation of nearshore mixing and coastal entrapment in large water bodies. (3) Develop an explicit relationship of the extent of the mixing zone in terms of the outfall, effluent and water body characteristics. (4) Develop and demonstrate the use of the remote sensing method as an effective legal implement through which administrative agencies and courts can not only investigate possible pollution sources but also legally prove the source of water pollution. (5) Evaluate the field potential of remote sensing techniques in monitoring algal blooms and aquatic macrophytes, and the use of these as indicators of lake eutrophication level. (6) Develop a remote sensing technique for the determination of the location and extent of hydrologically active source areas in a watershed. Author

N74-13330 Atmospheric Environment Service, Downsview (Ontario).

PRECIPITATION NETWORK DESIGN FOR LARGE MOUN-TAINOUS AREAS

Howard L. Ferguson In WMO Distribution of Precipitation in Mountainous Areas, Vol. 1 1973 p 85-110 refs

The problem of precipitation network design for mountainous areas larger than about 1000 sq km is examined. It is assumed that a principal objective of the network is to optimize the area precipitation distributions under the constraint of economic factors on the general network density and time-resolution. Network design is related to the problem of developing practical analytical models. The application of results from small intensivelyinstrumented research basins is discussed, along with the implications of rapidly expanding remote sensing technology. Principal recommendations concern integration of mateorological and hydrological network planning and analyses, increased emphasis on the use of physiographic models, consistent application of benefit-cost analyses and the development of a classification system for representative basins to facilitate transposition of research results. Author (ESRO)

N74-13339# World Meteorological Organization, Geneva (Switzerland)

DISTRIBUTION OF PRECIPITATION IN MOUNTAINOUS AREAS. VOLUME 2: TECHNICAL PAPERS

1972 593 p refs Partly in ENGLISH; partly in FRENCH Proc. of the Symp. et Geilo, Norway, 31 Jul. - 5 Aug. 1972 2 Vol.

(WMO-326-vol-2) Avail: NTIS HC \$31,75; WMO, Geneva

Instruments and measuring techniques, orographic influences on precipitation distribution, precipitation network design in mountainous areas, and methods of computation of areal precipitation are presented.

N74-13348 Hydrometeorological Scientific Research Center (USSR).

ANALYSIS OF SNOW COVER DISTRIBUTION FROM AEROPHOTOGRAPHY DATA OVER EXPERIMENTAL MOUNTAIN BASIN OF VARZOB RIVER

T. S. Abaljan In WMO Distribution of Precipitation in Mountainous Areas, Vol. 2 1972 p 103-110 refs

The main characteristics of the snow cover in the mountain basin of the Varzob river (Central Asia) in the height interval 1400-4000 m are reported. To obtain these characteristics, data were used of aerial snow surveys made several times during the year 1964-1967. Author (ESRO)

N74-13381 Stanford Research Inst., Menio Park, Calif. PRECIPITATION ESTIMATES FROM METEOROLOGICAL SATELLITE DATA

P. A. Davis and Sidney M. Sarebrany In WMO Distribution of Precipitation in Mountainous Areas, Vol. 2 1972 p 474-483

Existing series of cloud photographs from polar-orbiting satellites were utilized in a technique designed to estimate total pracinitation (rain and snow) over a mountainous drainage basin in northwestern Montana. Daily precipitation for the entire basin was defined from analyses of surface observations and climatological data within the basin. Satellite-viewed cloud cover was distinguished in terms of eight exclusive categories representative of differing probable contributions to basin precipitation. After a dominant categorization was assigned to each successive 12-hour period, estimates of the cumulative basin precipitation were obtained by summation of probable amounts assigned to Author (ESRO) each cloud categood

N74-13413# Texas A&M Univ., College Station, Dept. of Oceanography and Meteorology.

A STUDY OF THE APPLICABILITY OF WEATHER RADAR IN STREAMFLOW FORECASTING

Robert G. Curry Jul. 1973, 65 p. refs (Contract DAAB07-68-C-0073; DA Proj. 1T0-14501-B-81A; Proj. Themis)

(AD-767556; A/M-Ref-73-3-T; ECOM-0073-T-7-68; TR-7) Avail: NTIS CSCL 04/2

Streamflow routing techniques are applied for hydrograph synthesis to the 234 square mile East Yegus Creek basin in Central Texas. Digitized data for a grid size of 5 mi by 5 mi are obtained from a 10.3-cm radar and are used in the estimation of rainfail over the basin. These data are compared with rainfall measured by 27 recording and non-recording gages spaced uniformly over the basin. Hydrographs have been synthesized for four flood events based on radar-estimated and actuallyobserved rainfall. The results, when compared with the observed hydrographs, are encouraging. The routing coefficients, however, vary considerably with antecedent soil-moisture conditions, rainfall intensity, and time of the year. The primary difficulty in the use of radar estimated rainfall was that rainfall intensities were underestimated rather severely. The spatial variability of the rainfall was quite good and revealed the capability of radar to measure mesoscale variations of rainfall in a real-time sense.

Author (GRA)

N74-14006*# California Univ., Berkeley, Space Sciences Lab. AN INTEGRATED STUDY OF EARTH RESOURCES IN THE STATE OF CALIFORNIA USING REMOTE SENSING TECHNIQUES Annual Progress Report

Robert N. Colwell, C. West Churchman, Robert H. Burgy, Gerald Schubert, John E. Estes, Leonard W. Bowden, R. Algezi, and K. L. Coulson, Principal Investigators 30 Jun. 1973 402 p refs Original contains color imagery. Original photography may be purchased from the EROS Data Center, 10th and Dakota Avenue, Sioux Falls, S. D. 57198 ERTS

(Grant NGL-05-003-404)

(E74-10136: NASA-CR-136181) Avail: NTIS HC \$22.25 CSCL . 08F

The University of California has been conducting an investigation which seeks to determine the usefulness of modern remote sensing techniques for studying various components of California's earth resources complex. Most of the work has concentrated on California's water resources, but with some attention being given to other earth resources as well and to the interplay between them and California's water resources.

N74-14008* California Univ., Davis. Dept. of Water Science and Engineering.

USER REQUIREMENTS FOR THE APPLICATION OF REMOTE SENSING IN THE PLANNING AND MANAGE-MENT OF WATER RESOURCE SYSTEMS

Robert N. Colwell, Principal Investigators and Robert H. Burgy In its An Integrated Study of Earth Resources in the State of California Using Remote Sensing Techniques 30 Jun. 1973 9 p. Original contains imagery. Original photography may be purchased from the EROS Data Center, 10th and Dakota Avenue, Sioux Falls, S. D. 57198 ERTS

N74-14009* California Univ., Berkeley. Forestry Remote Sensing Lab.

REMOTE SENSING DATA AS AN AID TO RESOURCE MANAGEMENT IN NORTHERN CALIFORNIA

Robert N. Colwell, Principal Investigator, Gene A. Thorley, Andrew S. Benson, David M. Carneggie, William C. Draeger, Paul F. Krumpe, Donald T. Lauer, James D. Nichols, Howard O. Thrall, Randall W. Thomas et al *In its* An Integrated Study of Earth Resources in the State of California Using Remote Sensing Techniques 30 Jun. 1973 92 p. refs. Original contains color imagery. Original photography may be purchased from the EROS Data Center, 10th and Dakota Avenue, Sioux Falls, S. D. 57198 ERTS.

CSCL 08B

N74-14010° California Univ., Los Angeles. Inst. of Geophysics and Planetary Physics.

RIVER MEANDER STUDIES

Robert N. Colwell, Gerald Schubert, Principal Investigators, and Richard E. Lingenfelter In its An Integrated Study of Earth Resources in the State on California Using Remote Sensing Techniques 30 Jun. 1973 26 p. refs. ERTS

CSCL 08H

N74-14017*# Wolf Research and Development Corp., Riverdale, Md

THE INTERDEPENDENCE OF LAKE ICE AND CLIMATE IN CENTRAL NORTH AMERICA Interim Report, Jun. - Nov. 1973

Allan J. Jelacic, Principal Investigator Dec. 1973 34 p refs. ERTS

(Contract NAS5-21761)

(E74-10149; NASA-CR-136208; IR-3) Avail: NTIS HC \$3.75 CSCL 08L

The author has identified the following significant results. A comparison of lake freeze transition zone migration with the movement of large pressure centers reveals the following consistencies: (1) polar centinental cyclones originate within and/or travel along the trend of the transition zone; (2) polar continental anticyclones fail to cross the transition zone; (3) polar outbreak anticyclones pass through the transition zone, apparently unaffected. In addition, storm centers associated with the transition zone undergo significant intensification manifest by a deepening of the pressure through and increased precipitation outside the zone.

N74-14019*# Alaska Univ., Fairbanks. Inst. of Water Resources

BREAK-UP CHARACTERISTICS OF THE CHENA RIVER WATERSHED, CENTRAL ALASKA Interim Scientific Report, Nov. 1973

Robert F. Carlson. Principal Investigator, Gerd Wendler, and Doug Kane 1 Dec. 1973 12 p refs Original contains imagery. Original photography may be purchased from the EROS Data Center, 10th and Dakota Avenue, Sioux Falls, S. D. 57198 FRTS

(Contract NAS5-21833)

(E74-10151; NASA-CR-136210) Avail: NTIS HC \$3.00 CSCL 08H

The author has identified the following significant results. The snow melt for a small watershed (5130 sq km) in Central Alaska was successfully monitored with ERTS-1 imagery. Aerial photography was used as supporting data for periods without satellite coverage. Comparison both with actual measurements and with a computer model showed good agreement.

N74-14021*# Environmental Research and Technology, Inc., Lexington, Mass. STUDY TO DEVELOP IMPROVED SPACECRAFT SNOW SURVEY METHODS USING SKYLAB/EREP DATA Quarterly Progress Report, 15 Sep. - 15 Dec. 1973 James C. Barnes, Principal Investigator 15 Dec. 1973 5 p. EDED (Contract NAS9-13305) (E74-10153: NASA-CR-136223; P-412-5; QPR-3) Avail: NTIS HC \$3.00 CSCL 08L N74-14022*# Stanford Research Inst., Mento Park, Calif. STUDY OF TIME LAPSE DATA PROCESSING FOR DYNAMIC HYDROLOGIC CONDITIONS Progress Report. 7 Nov. 1973 - 6 Jan. 1974 Sidney M. Serebreny, Principal Investigator 7 Jan. 1974 5 p. EDTS (Contract NAS5-21841) (E74-10154; NASA-CR-136281) Avail: NTIS HC \$3.00 CSCL OSH N74-14026*# Ghent Univ. (Belgium). Geological Inst. RELATIONSHIP BETWEEN SNOW COVER AND DIS-

CHARGE AND WATER QUALITY OF WATERSHEDS. ARDENNES (BELGIUM) Rene Tavernier, Principal Investigator 15 Nov. 1973 5 p Sponsored by NASA Original contains imagery. Original

photography may be purchased from the EROS Data Center, 10th and Dakota Avenue, Sioux Falls, S. D. 57198 ERTS (E74-10158; NASA-CR-136285) Avail: NTIS HC \$3.00 CSCL 08H

N74-14030*# Kansas Univ., Lawrence. Space Technology Center.

SKYLAB STUDY OF WATER QUALITY Progress Report, Sep. - Nov. 1973

H. L. Yarger, Principal Investigator and James R. McCautey Nov. 1973 4 p. EREP

(Contract NAS9-13271) (E74-10162; NASA-CR-136289) Avail: NTIS HC \$3.00 CSCL 08H

N74-14034*# Army Cold Regions Research and Engineering Lab., Hanover, N.H. ARCTIC AND SUBARCTIC ENVIRONMENTAL ANALYSES UTILIZING ERTS-1 IMAGERY Bimonthly Progress Report.

23 Oct. - 23 Dec. 1973 Duwayne M. Anderson, H. L. McKim, R. K. Haugen, L. W. Gatto, C. W. Slaughter, and T. Martar, Principal Investigators 23 Dec. 1973 6 p refs ERTS (NASA Order S-70253-AG) (E74-10166; NASA-CR-136293; BMPR-7) Avail: NTIS HC \$3.00 CSCL 08E

N74-14040*# Geological Survey. Bay Saint Louis, Miss. THE HYDROLOGIC SIGNIFICANCE OF FAULTS IN THE GREAT SMOKY MOUNTAINS NATIONAL PARK Quarterly Progress Report, 1 Sep. - 30 Nov. 1973 Gerald K. Moore and Este F. Hollyday, Principal Investigators 11 Dec. 1973 4 p EREP (NASA Order H-2810-B-DOI) (E74-10172; NASA-CR-136299) Avail: NTIS HC \$3.00 CSCL 08H

06 HYDROLOGYAND WATER MANAGEMENT

N74-14043*# Prescott College, Ariz.

١,

ċ

THE HYDROLOGY OF PREHISTORIC FARMING SYSTEMS IN A CENTRAL ARIZONA ECOTONE Quarterly Report, period ending 31 Dec. 1973

George J. Gumerman, Principal Investigator 3 Jan. 1974 6 p FRED (Contract NAS9-13342)

(E74-10175; NASA-CR-136304) Avail: NTIS HC \$3.00 CSCL OBH

N74-14105# Tennessee Univ., Knoxville. Water Resources Research Center

STRIP-MINED WATERSHED HYDROLOGIC DATA ACQUI-SITION STUDY

Bruce A. Tschantz 27 Aug. 1973 24 p refs (Contract DI-14-31-0001-3843)

(PB-223558/8GA; OWRR-A-030-TENN(1): W73-14368; RR-35) Avail: NTIS HC \$2.75 CSCL 08H

Remotely sensed aerial photography of two small strip mined East Tennessee watersheds was used as a means for obtaining land use information essential to econometric and hydrologic studies and for reclamation practice surveillance. 1:12,000 scale maps were produced for both watersheds from three color IR photographic flights. Other available high altitude photography and thermal imagery data were used to help map strip mine disturbed areas. The study demonstrated the usefulness of using low altitude IR photography for identifying, mapping, and measuring strip mine disturbance areas. (Modified author abstract) GRA

N74-15021*# Servicio Geologico de Bolivia, La Paz. HYDROLOGY SUBPROGRAM: PRELIMINARY STUDY OF THE SALAR DE UYUNI AND COIPASA REGION (SUB-PROGRAMA HIDROLOGIA ESTUDIO PRELIMINAR DE LA REGION SALAR DE UYUNIY COIPASA

C. E. Brockmann, Principal Investigator and G. Mateo Ilijic [1973] 14 p In SPANISH Sponsored by NASA ERTS (E74-10214; NASA-CR-136477) Avail: NTIS HC \$3.00 CSCL 08H

N74-15028*# Corps of Engineers, Waltham, Mass. ERTS-1 DATA USER INVESTIGATION OF THE USE OF ERTS IMAGERY IN RESERVOIR MANAGEMENT AND OPERA-TION Progress Report, 14 Aug. 14 Oct. 1973

Saul Cooper and Paul Bock, Principal Investigators 15 Dec. 1973 7 p ERTS (NASA Order S-70256-AG)

(E74-10223; NASA-CR-136486; PR-8) Avail: NTIS HC \$3.00 CSCL 08H

N74-15040*# Calspan Corp., Buffalo, N.Y. S190 INTERPRETATION TECHNIQUES DEVELOPMENT AND APPLICATION TO NEW YORK STATE WATER RESOURCES Quarterly Report, 1 Sep. - 30 Nov. 1973 Kenneth R. Piech, Principal Investigator 30 Nov. 1973 5 p refs EREP (Contract NAS9-13336) (E74-10235; NASA-CR-136502; QR-3) Avail: NTIS HC \$3.00 CSCL 08H

N74-15078# World Meteorological Organization, Geneva (Switzerland)

SNOW SURVEY FROM EARTH SATELLITES. A TECHNICAL **REVIEW OF METHODS**

1973 56 p refs Presented at the WMO/IHD meeting, Geneva, Mar 1972

(WMO-353; Rept-19) Avail: NTIS HC \$5.00; WMO, Geneva Brief background information on satellite and sensor systems available for snow studies is provided, and methods used by various countries, as well as results obtained, are detailed. The

methods used include direct opto-mechanical, opto-electronic,

and automated electronic ones. Emphasis was placed on the use of satellite near-infrared and visual parts of the spectrum measurements for detection of thawing snow and ice surfaces. Recommendations for future action in the area of snow studies by satellites are made. Studies and techniques are proposed to fill existing gaps in knowledge and to take advantage of the data, data processing, or display equipment available. A simultaneous comparison of various methods over common test sites is proposed. ESRO

N74-15324 Freie Univ., Berlin (West Germany). Inst. fuer Meteorologia

METEOROLOGICAL DATA. VOLUME 139, NO. 1: THE EUROPEAN CLIMATOLOGY 1973. WEATHER SATELLITE DATA FROM THE BERLIN ZONE OF RECEPTION, PART 1 METEOROLOGISCHE ABHANDLUNGEN. BAND 139, HEFT I: DAS EUROPAEISCHE WETTERBILD 1973. WETTERSATELLITEN-DATEN AUS DEM BERLINER EM-PFANGSBEREICH. TEIL I, 1. VIERTELJAHR] 1973 204 p refs in GERMAN

Avail: Issuing Activity

ESSA 8 and NOAA 2 photographic maps of the European continent are interpreted for their cloud formations and snow field distributions during the first quarter in 1973.

Transl. by G.G.

. .

N74-15338# Joint Publications Research Service, Arlington, Va

METEOROLOGY AND HYDROLOGY NO. 9, 1973

14 Dec. 1973 129 p refs Transl, into ENGLISH from Meteorol. i Gidrol. (Moscow), no. 9, 1973 p 3-68, 80-110 (JPRS-60787) Avail: NTIS HC \$8.50

Articles are presented on microclimate, agriculture meteorology, weather forecasting and climate control, and hydrological forecasting

07 DATA PROCESSING AND DISTRIBUTION SYSTEMS

DATA PROCESSING AND DISTRIBUTION SYSTEMS

Includes film processing, computer technology, satellite and aircraft hardware, and imagery.

A74-11205 # Study of the problems of data management for earth resources missions. W. Gilg and E. Velten. *Dornier-Post* (English Edition), no. 3, 1973, p. 28-31.

A study of the problems relating to the acquisition, transmission, processing, and evaluation of data in connection with earth resources missions has been conducted as part of an applications program covering exploration of the earth's resources. This 'data management study' sets out to improve understanding of the systems that could be used for earth exploration missions and underlines the interdependence of the various systems parameters. It also broadly outlines general systems problems, as well as certain individual technical problems. (Author)

A74-12777 Getting it together - Multispectral imager data and the user community. K. R. Jenkin (TRW Systems Group, Redondo Beach, Calif.). In: Optical instrumentation engineering in science, technology and society; Proceedings of the Sixteenth Annual Technical Meeting, San Mateo, Calif., October 16-18, 1972.

Redondo Beach, Calif., Society of Photo-optical Instrumentation Engineers, 1973, p. 277-282.

Recently a class of airborne and spaceborne sensors, generally referred to as multispectral imagers, has generated considerable interest in various scientific communities. The spectra of earth radiation at many spatial points across the flight path are measured and examined for characteristics indicative of various resource phenomena such as crop disease, phytoplankton location, and water pollution. This paper examines an approach to the task of converting raw multispectral data into a convenient and meaningful display for utilization by a nonsensor oriented user community. Specific topics include calibration techniques, 'quick-look' output, algorithm derivation and application, contour plotting, and false color map construction. (Author)

A74-12778 Multichannel image analysis system. R. E. Holmes (Systems Research Laboratories, Inc., Dayton, Ohio) and D. G. Smith (U.S. Geological Survey, Washington, D.C.). In: Optical instrumentation engineering in science, technology and society; Proceedings of the Sixteenth Annual Technical Meeting, San Mateo, Calif., October 16-18, 1972. Redondo Beach, Calif., Society of Photo-optical Instrumentation Engineers, 1973, p. 283-287. Research supported by U.S. Geological Survey.

A multichannel image analysis system is described that is a video system designed to sequentially scan and display multiple combinations of photographic transparencies and other graphic portrayals of the earth's surface. The system is used for analyzing multispectral photographs obtained by means of spacecraft and aircraft. M.V.E.

A74-14487 Geometric aspects in digital analysis of multispectral scanner /MSS/ data. E. M. Mikhail and J. R. Baker (Purdue University, West Lafayette, Ind.). In: American Society of Photogrammetry, Annual Meeting, 39th, Washington, D.C., March 11-16, 1973, Proceedings. Falls Church, Va., American Society of Photogrammetry, 1973, p. 528-562. 17 refs.

The multispectral scanner (MSS) is a passive system, used on a moving platform, with potential image formation and records object data in a point by point mode. The term 'point' is used to mean a

small, though finite, area representing the system's resolution element. The MSS system is discussed together with the remote sensing transformation for MSS, aspects of an assumed ideal geometry, collinearity equations, and details of experimental research. G.R.

A74-14872 Management and utilization of remote sensing data; Proceedings of the Symposium, Sioux Falls, S. Dak., October 29-November 1, 1973. Symposium sponsored by the American Geological Institute, AIAA, ASP, and IEEE. Edited by A. Anson. Falls Church, Va., American Society of Photogrammetry, 1973. 687 p. Members, \$7.50; nonmembers, \$12.50.

Applications of remote sensing to the planning and management of specific earth resources are described along with developments in remote imagery hardware and in data processing software. Papers cover cost comparisons of aircraft and satellite systems for earth resource surveys, evaluations of data collected by the ERTS-1 satellite, applications to urban planning, water resource studies involving lakes and riverbeds, geological interpretations of multispectral imagery, identifications of soil quality and vegetation, digital and nondigital image processing techniques, personnel training requirements for analysis of remote sensing data, advanced solid-state sensor systems for use on spacecraft, and expected future developments in remote sensing of earth resources.

Т.М.

A74-14885 • Evaluation of digitally corrected ERTS imagery. S. S. Rifman (TRW Systems Group, Redondo Beach, Calif.). In: Management and utilization of remote sensing data; Proceedings of the Symposium, Sioux Falls, S. Dak., October 29 November 1, 1973. Falls Church, Va., American Society of Photogrammetry, 1973, p. 206-221. 5 refs. Contract No. NAS5-21814.

Utilizing all digital processing techniques, precision rectified ERTS multispectral imagery have been produced. Precision geometric correction is accomplished by: (1) utilizing a low order piecewise approximation to the image distortions; (2) incorporating spaceraft attitude refinement derived from ground control points utilized in a Kalman filter; (3) utilizing interpolation techniques which preserve value and slope continuity in the image data. Imagery produced is represented in a UTM projection, and has been evaluated for precision by statistical and analytical methods. Extrapolations to modest size computers indicate good throughput with no sacrifice in precision. (Author)

A74-14886 * A semi-automated system for plotting and computer cataloging of remote sensing imagery. G. E. Gnauck, D. J. Hurd, and R. M. Kroeck (ESL, Inc., Sunnyvale, Calif.). In: Management and utilization of remote sensing data; Proceedings of the Symposium, Sioux Falls, S. Dak., October 29-November 1, 1973. Falls Church, Va., American Society of Photo-

grammetry, 1973, p. 222-247. NASA-supported research. Description of a computer-assisted system for plotting and

descriptor-cataloging of aerial imagery - an ingredient of the aerial image data handling system of the NASA Earth Resources Aircraft Project (ERAP). The system under consideration uses two graphic tablets linked interactively with a digital computer as input devices for deriving frame coordinates by correlating image points to map points. The various software programs and operating modes facilitate a semiautomatic plotting of an image by selecting two or more points within the image for matching with map details. The computer performs the scaling and orientation transformations for the calculation of the center and corner coordinates of the frame. Twenty five other descriptors for each frame are fed into a computerized data base requiring a minimum operator's time for verification and correction.

Preceding page blank

A74-14887 * Unsupervised classification techniques as components of a data and information system. R. E. Cummings and R. R. Jayroe, Jr. (NASA, Marshall Space Flight Center, Huntsville, Ala.). In: Management and utilization of remote sensing data; Proceedings of the Symposium, Sioux Falls, S. Dak., October 29-November 1, 1973. Falls Church, Va., American Society of Photogrammetry, 1973, p. 248-256. 6 refs.

The phenomenal increase in the amount of data and information being generated by remote sensing systems is stressed. A total system design approach as a solution to this problem is discussed with specific reference to the data and information system needs for Sortie Lab - a multiple use payload for the Shuttle. The development of a multispectral data processing system as a needed component of such a system is reviewed with emphasis on unsupervised multispectral classification techniques developed and presently in use at Marshall Space Flight Center. (Author)

A73-14889 International Conference on Transportation and the Environment, Washington, D.C., May 31-June 2, 1972, Proceedings. Part 1. Conference sponsored by the Society of Automotive Engineers, U.S. Environmental Protection Agency, and U.S. Department of Transportation. New York, Society of Automotive Engineers, Inc., 1972. 435 p. Members, \$30.; nonmembers, \$40.

Planned development of transportation systems is examined with emphasis on the reduction of adverse effects on the environment. Topics examined include theories of transportation economics, transport demand forecasts and simulation, characteristic emissions of various surface and air transport vehicles, prospects for new powerplants, future automotive fuels, measurement of air pollution at airports, noise pollution from aircraft and trucks, and expected national regulations restricting emissions and noise.

T.M.

A74-14894 GRIDS and DNR. R. A. Harding (Washington State, Dept. of Natural Resources, Olympia, Wash.). In: Management and utilization of remote sensing data; Proceedings of the Symposium, Sioux Falls, S. Dak., October 29-November 1, 1973. Falls Church, Va., American Society of Photogrammetry, 1973, p. 398-412. 13 refs.

Description of the Gridded Resource Inventory Data System (GRIDS) that has been in full operation since the spring of 1972. The system consists of a one-acre sample for each ten acres of land managed by the Department of Natural Resources throughout the State of Washington. The large array of data collected on these sample points comes from aerial photographs, maps, field measurements, field activities or any valid source. Quick and easy datachange feasibility makes possible up-to-date accurate information. The data are coded and stored on electronic data processing files for quick retrieval. M.V.E.

A74-14895 A peripheral change detection process. H. A. Humiston and G. E. Tisdale (Westinghouse Defense and Electronic Systems Center, Baltimore, Md.). In: Management and utilization of remote sensing data; Proceedings of the Symposium, Sloux Falls, S. Dak., October 29-November 1, 1973. Falls Church, Va., American Society of Photogrammetry, 1973, p. 413-426. 6 refs.

Discussion of a 'Quick Look' change detection function - a technique incorporating an on-line image recording capability independent of relative orientation and scale, and not involving identifiable control points within images. The 'Quick Look' function is described as a peripheral processor which permits a combination of images for displays with automatic thresholding of temporal changes. Experimental results obtained by this technique on a pilot model system are included. V.Z.

A74-14898 Combining human and computer interpretation capabilities to analyze ERTS imagery. J. D. Nichols and W. M. Senkus (California, University, Berkeley, Calif.). In: Management and utilization of remote sensing data; Proceedings of the Symposium, Sioux Falls, S. Dak., October 29-November 1, 1973.

Falls Church, Va., American Society of Photogrammetry, 1973, p. 447-453.

A74-14899 Image processing and enhancement applied to ERTS photographs - A case study of the Bay of Carpentaria. J. W. White (Photo Science, Inc., Gaithersburg, Md.), P. G. Teleki (U.S. Army, Coastal Engineering Research Center, Fort Belvoir, Va.), and G. A. Rabchevsky (Terratek, Inc., Lanham, Md.). In: Management and utilization of remote sensing data; Proceedings of the Symposium, Sioux Falls, S. Dak., October 29-November 1, 1973.

Falls Church, Va., American Society of Photogrammetry, 1973, p. 454-471, 5 refs.

Comparison of a number of optical-mechanical and photographic processing techniques for investigating the circulation of water masses. The methods discussed fall into two general categories - namely, image enhancement techniques and electronic color densitometry. The image enhancement techniques are based on the use of a multispectral color viewer or an additive color viewer, in which false color composites are generated and enhanced. The other techniques involve the use of an electronic scanning microdensitometer which instantaneously displays photographic density contours in 32 colors on a color television screen. Also used in this connection was Anfacontour film, a high-contrast film designed to reproduce equal-density enhancements of original positive and negatives by a direct and simplified processing procedure. Using all these techniques, an attempt is made to obtain the most definitive delineation of water- and land-associated features in the Bay of Carpentaria, Australia, ARK

A74-14900 Throughput model of EROS Data Center. C. L. Hensel (General Electric Co., Space Div., Valley Forge, Pa.). In: Management and utilization of remote sensing data; Proceedings of the Symposium, Sioux Falls, S. Dak., October 29-November 1, 1973. Falls Church, Va., American Society of Photogrammetry, 1973, p. 472-490.

Description of the development and operation of a model of the functional elements of the EROS Data Center (EDC), which processes and disseminates remotely sensed imagery. A functional simulation model of the EDC was developed on the basis of a detailed analysis of the performance of the EDC system and of each of its functional elements. As a result of this analysis, system flow diagrams were established which served as the baseline of the simulation development and were continually updated to reflect changes in system design. The simulation was developed on two levels of detail. A high-level 'system model' was designed with each of the functional areas of the EDC represented independently and all interfaces between functional areas provided, while detailed modules were developed for each functional area within the EDC. The simulation was then developed with the aid of a symbolic language which provides for simulation of a logical flow of data or information through a system. The results of a set of runs of this model are presented which demonstrate system performance in terms of manpower utilization, equipment usage, and throughput. A.B.K.

A74-14902 The need for more information and less data. H. M. Gurk (RCA, Astro-Electronics Div., Princeton, N.J.). In: Management and utilization of remote sensing data; Proceedings of the Symposium, Sioux Falls, S. Dak., October 29-November 1, 1973. Falls Church, Va., American Society of Photogrammetry, 1973, p. 513-527. 10 refs.

Review of a number of methods of reducing data rates and volumes from remote sensors while still retaining the capability of extracting the information desired by the user. The techniques discussed are data compression, the limitation of data selection by statistical sampling of areas and spectral sampling, and reducedresolution methods involving the use of so-called 'mixed highs' or the statistical estimation of the proportions of objects included within a picture element. In certain cases applications of the methods are indicated, and estimates are made of their potential savings. A.B.K.

A74-14903 + Tse computers. J. P. Strong, III (NASA, Goddard Space Flight Center, Greenbelt, Md.). In: Management and utilization of remote sensing data; Proceedings of the Symposium, Sioux Falls, S. Dak., October 29-November 1, 1973.

Falls Church, Va., American Society of Photogrammetry, 1973, p. 539-542.

Tse computers have the potential of operating four or five orders of magnitude faster than present digital computers. The computers of the new design use binary images as their basic computational entity. The word 'tse' is the transliteration of the Chinese word for 'pictograph character.' Tse computers are large collections of devices that perform logical operations on binary images. The operations on binary images are to be performed over the entire image simultaneously. G R

A74.16266

Digital correction for high-resolution images. H. Markarian, R. Bernstein, D. G. Ferneyhough, L. E. Gregg, and F. S. Sharp (IBM Corp., Gaithersburg, Md.). Photogrammetric Engineering, vol. 39, Dec. 1973, p. 1311-1320. 13 refs.

Discussion of a high-speed digital computer algorithm for introducing geometric corrections to high-resolution images. The algorithm was applied to two images representative of those generated by the return beam vidicon used in the Earth Resources Technology Satellite Program. Processing of each image required only 80 seconds of CPU time and 450 kilobytes of memory on an IBM System/360 Model 65. A reseau detection technique is shown to be adequate for support of the algorithm in image correction applications. ν7

A74-16276 Perception of displayed information. Edited by L. M. Biberman (Institute for Defense Analyses, Arlington, Va.; Rhode Island, University, Kingston, R.I.). New York, Plenum Press, 1973, 358 n. \$25

The papers deal with image quality, observer performance, analysis of noise-required contrast and modulation in image-detecting and display systems, recent psychophysical experiments, and the display signal-to-noise ratio concept. Image reproduction by a line raster process and the aliasing problems in two dimensional sampled imagery are treated. The text presents a positive approach toward the design and specification of display parameters.

F.R.L.

Problems in data management for earth moni-A74-17205 # toring missions (Probleme beim Data Management für erdbeobachtende Missionen). E. Velten (Dornier-System GmbH, Friedrichshafen, West Germany). Österreichische Gesellschaft für Weltraumforschung und Flugkörpertechnik and Deutsche Gesellschaft für Luft- und Raumfahrt, Gemeinsame Jahrestagung, 6th. Innsbruck, Austria, Sept. 24-28, 1973, DGLR Paper 73-109. 37 p. 6 refs. In German. Bundesministerium für Forschung und Technologie Contract No, RVII1-V17/72-KA-15.

Consideration of the problems connected with the handling of large quantities of data (generally in the form of images) obtained by aircraft and spacecraft during earth-monitoring missions. A parametric study is made of the problems connected with data acquisition, onboard data processing, data transmission, ground station data processing, and data evaluation by the user. Considering various sensor platfoms such as buoy- and ground-based measure-

ment networks, aircraft, satellites, and unmanned spacecraft, the various measurement procedures which could theoretically be used for earth monitoring are discussed with reference to the possibilities. of onboard data processing and the preparation of the data for transmission to the ground station. In connection with data processing at the ground station, the basic problems of processing large quantities of data, especially image data, are indicated, and methods of solution are suggested. The possibilities of user-oriented data evaluation are indicated on the basis of characteristic examples such as texture analysis and change detection. ABK

A74-17206 # A design proposal for an experimental data acquisition and data processing system within the framework of earth resources technology programs (Konzeptyorschlag für eine experimentelle Datenerfassungs- und Datenaufbereitungsanlage im Rahmen von Erderkundungsprogrammen), W. Tiefenbach and A. Davidson (Gesellschaft für Weltraumforschung mbH, Porz-Wahn, West Germany), Österreichische Gesellschaft für Weltraumforschung und Flugkörpertechnik and Deutsche Gesellschaft für Luft- und Raumfahrt, Gemeinsame Jahrestagung, 6th. Innsbruck, Austria, Sent 24-28, 1973, DGLR Paper 73-110, 15 p. In German,

A74-17207 # Ground stations, especially user stations for meteorology and earth resources surveys . State of the art and developmental trends (Bodentationen, besonders Benutzerstationen für Meteorologie und Erderkundung Stand der Technik und Entwicklungstendenzen), B. F. Ernst (Rhode und Schwarz, Munich, West Germany), Österreichische Gesellschaft für Weltraumforschung und Flugkörpertechnik and Deutsche Gesellschaft für Luft- und Raumfahrt, Gemeinsame Jahrestagung, 6th, Innsbruck, Austria, Sept. 24-28, 1973, DGLR Paper 73-111. 11 p. In German,

Description of the equipment used at the ground stations for the European meteorological program METEOSAT and for current and future American meteorological programs, such as that involving the NOAA satellite. In this discussion emphasis is placed on the design and technology of typical user stations, as opposed to large central ground stations. The development of such a user station for the reception of high-resolution images transmitted in the 1.7-GHz frequency range of the NOAA 2 satellite is reported. Since the selection and technology of the image-reproduction device play an important role in the technical design of the receiver equipment, the technical parameters of this device, such as resolution, number of grav stages, and the choice of image carrier, are discussed, as well as the possibility of digital image processing. Finally, some possible designs of a ground station for earth resources survey satellites are presented. A.8.K.

A74-17226 # Classification of multispectral ERTS images (Klassifizierung multispektraler ERTS Bilder). E. E. Triendl (Deutsche Forschungs- und Versuchsanstalt für Luft- und Raumfahrt, Institut für Satellitenelektronik, Oberpfaffenhofen, West Germany), Österreichische Gesellschaft für Weltraumforschung und Flugkörpertechnik and Deutsche Gesellschaft für Luft- und Raumfahrt, Gemeinsame Jahrestagung, 6th, Innsbruck, Austria, Sept. 24-28, 1973, Paper. 18 p. In German,

Consideration of the problem of evaluating multispectral scanner images obtained in four spectral bands by the earth resources technology satellite ERTS-A. After a brief description of the ERTS satellite and the multispectral scanner employed, the various forms in which ERTS images can be obtained are cited, with special attention being paid to the computer-compatible magnetic tape format, which is the only one in which the images can be completely evaluated, since for each scanning point the radiation intensity in all four spectral ranges is given numerically. These four intensities span a four-dimensional object space in which the points belonging to specific surfaces form clusters, which either stand out clearly or merge into one another. A number of examples are presented in which the properties of images read from magnetic tape are evaluated. A classification of water surfaces according to the rule of minimum distance is also presented. A.B.K.

A74-17243 * Film/chemistry selection for the earth resources technology satellite /ERTS/ ground data handling system. R. M. Shaffer (General Electric Co., Space Div., Philadelphia, Pa.; NASA, Goddard Space Flight Center, Greenbelt, Md.). *Image Technology*, vol. 15, Apr.-July 1973, p. 12-17. Contract No. NAS5.11529

A detailed description is given of the methods of choose the duplication film and chemistry currently used in the NASA-ERTS Ground Data Handling System. The major ERTS photographic duplication goals are given as background information to justify the specifications for the desirable film/chemistry combination. Once these specifications were defined, a quantitative evaluation program was designed and implemented to determine if any recommended combinations could meet the ERTS laboratory specifications. The specifications include tone reproduction, granularity, MTF and cosmetic effects. A complete description of the techniques used to measure the test response variables is given. It is anticipated that similar quantitative techniques could be used on other programs to determine the optimum film/chemistry consistent with the engineering goals of the program. (Author)

A74-17486 * Moiré patterns and two-dimensional aliasing in line scanner data acquisition systems. C. D. McGillem and T. E. Riemer (Purdue University, West Lafayette, Ind.). *IEEE Transactions* on *Geoscience Electronics*, vol. GE-12, Jan. 1974, p. 1-8. 13 refs. Grant No. NGL-15-005-112.

The basic mechanism underlying the generation of Moiré patterns in line scanner data acquisition systems is examined. A general expression is developed in terms of typical system parameters for the reproduced image of such systems and the interaction of the image spectrum; the raster frequency and digital sampling frequency of the A/D conversion process are discussed and examples given. System design requirements for avoiding Moiré pattern generation and two-dimensional aliasing are discussed. (Author)

A74-17525 # Information from remote sensed data. Q. S. Earl (Plessey Co., Ltd., Slough, Bucks., England). (British Interplanetary Society, Earth Observation Satellites Symposium, University College, London, England, Apr. 10-12, 1973.) British Interplanetary Society, Journal, vol. 27, Jan. 1974, p. 38-44.

The author discusses what can be done to improve the methods and machinery for processing data from Earth Resource satellites and why the U.K. should do it. Existing methods are reviewed very briefly. The crucial step is to use the data to decide a hypothesis about a place using Bayes' formula (at least implicitly). (Author)

A74-17526 # A computerised system for identifying changes in the earth's surface cover. I. E. Hill and J. R. Tarrant (East Anglia, University, Norwich, England). (British Interplanetary Society, Earth Observation Satellites Symposium, University College, London, England, Apr. 10-12, 1973.) British Interplanetary Society, Journal, vol. 27, Jan. 1974, p. 45-47.

The need for and design requirements of a rapid data filtering system for selecting satellite imagery containing significant new information on the earth's surface cover are discussed. One possible method of performing this filtering by comparison of brightness signatures is described. T.M.

A74-17543 * Machine processing of remotely sensed data; Proceedings of the Conference, Purdue University, West Lafayette, Ind., October 16-18, 1973. Conference sponsored by the American Society of Agronomy, IEEE, Crop Science Society of America, NASA, Purdue University, and Soil Science Society of America. New York, Institute of Electrical and Electronics Engineers, Inc., 1973. 438 p. Members, \$18.75; nonmembers, \$25.

Topics discussed include the management and processing of earth resources information, special-purpose processors for the machine processing of remotely sensed data, digital image registration by a mathematical programming technique, the use of remotesensor data in land classification (in particular, the use of ERTS-1 multispectral scanning data), the use of remote-sensor data in geometrical transformations and mapping, earth resource measurement with the aid of ERTS-1 multispectral scanning data, the use of remote-sensor data in the classification of turbidity levels in coastal zones and in the identification of ecological anomalies, the problem of feature selection and the classification of objects in multispectral images, the estimation of proportions of certain categories of objects, and a number of special systems and techniques.

A.B.K.

A74-17544 * On the management and processing of earth resources information. C. W. Skinner (North Carolina State University, Raleigh, N.C.) and R. C. Gonzalez (Tennessee, University, Knoxville, Tenn.). In: Machine processing of remotely sensed data; Proceedings of the Conference, West Lafayette, Ind., October 16-18, 1973 New York, Institute of Electrical and Electronics Engineers, Inc., 1973, p. 1A-1 to 1A-11. 13 refs. Grant No. NGT-01-003-044.

The basic concepts of a recently completed large-scale earth resources information system plan are reported. Attention is focused throughout the paper on the information management and processing requirements. After the development of the principal system concepts, a model system for implementation at the state level is discussed. (Author)

A74-17545 * The role of computer networks in remote sensing data analysis. P. H. Swain, T. L. Phillips, and J. C. Lindenlaub (Purdue University, West Lafayette, Ind.). In: Machine processing of remotely sensed data; Proceedings of the Conference, West Lafayette, Ind., October 16-18, 1973. New York, Institute of Electrical and Electronics Engineers, Inc., 1973, p. 1A-12 to 1A-18, Grant No. NGL-15-005-112.

It has been hypothesized that computer networks can be used to make data processing facilities available to the remote sensing community both quickly and effectively. An experiment to test this hypothesis is being conducted by the Laboratory for Applications of Remote Sensing at Purdue University, with the participation of potential users at several remote sites. Initial indications have been highly favorable, although final evaluation awaits further experience and the accumulation of usage data. (Author)

A74-17546 Combining human and computer interpretation capabilities to analyze ERTS imagery. J. D. Nichols and W. M. Senkus (California, University, Berkeley, Calif.). In: Machine processing of remotely sensed data; Proceedings of the Conference, West Lafayette, Ind., October 16-18, 1973. New York, Institute of Electrical and Electronics Engineers, Inc., 1973, p. 1A-19 to 1A-24

When processing ERTS imagery, several factors affecting the cost and accuracy of land use classification become apparent. There are numerous, irregularly shaped areas in the imagery which can be rapidly delineated into classes by the photo interpreter accurately enough to meet user requirements. Some of these areas, because they are of little or no interest to the user, can be disregarded. In localized areas, detailed automatic spectral pattern classification of plant species and plant cummunities can be done with a high degree of accuracy. Computer classification costs increase rapidly with the number of classes being considered for each picture element. There is a one-to-one relationship between the number of points being classified and the cost of computer classification. With these factors in mind, a hardware-software system has been developed at the Center for Remote Sensing Research that integrates human and computer capabilities to increase classification accuracy and reduce processing costs. T.M.

A74-17547 The design and use of special purpose processors for the machine processing of remotely sensed data, G. R. Allen, L. O. Bonrud (Control Data Corp., Minneapolis, Minn.), J. J. Cosgrove, and R. M. Stone (Control Data Corp., Houston, Tex.). In: Machine processing of remotely sensed data; Proceedings of the Conference, West Lafavette, Ind., October 16-18, 1973,

.

New York Institute of Electrical and Electronics Engineers, Inc., 1973, p. 1A-25 to 1A-42. 7 refs.

The processing of the expected volumes of remotely sensed data will overburden the available computer resources. One solution to the problem is the use of special purpose processors. This paper describes two such processors which are suitable for processing remotely sensed data. Also, examples of the use of the processors on specific problems encountered in remotely sensed data are described. (Author)

A74.17549 Techniques for image registration, W. F. Webber (McDonnell Douglas Astronautics Co., Huntington Beach, Calif.). In: Machine processing of remotely sensed data; Proceedings of the Conference, West Lafavette, Ind., October 16-18, 1973, New York, Institute of Electrical and Electronics Engineers, Inc., 1973. p. 1B-1 to 1B-7. Contract No. F44620-71-C-0052

Techniques are developed for determining spatial or geometric distortions between two images of the same scene. The first procedure is iterative linearized least squares estimation (LLSE) for determining small geometric distortions between images. Error variances for these estimators are derived which are interpreted as noise-to-signal ratios for translational and rotational registration. The natural measure of the signal strength of an image for translational registration obtained from these variances is used to establish threshold settings in a new algorithm for fast translational registration. This algorithm belongs to the class of sequential similarity detection algorithms (SSDA's) recently developed for translational registration. Finally, an implementation of an image registration system incorporating all these techniques is described. (Author)

A74-17549 * A method for digital image registration using a mathematical programming technique. S. S. Yao (Lockheed Electronics Co., Inc., Plainfield, N.J.; NASA, Johnson Space Center, Houston, Tex.). In: Machine processing of remotely sensed data; Proceedings of the Conference, West Lafayette, Ind., October 16-18, 1973. New York, Institute of Electrical and Electronics Engineers, Inc., 1973, p. 18-8 to 18-23.

A new algorithm based on a nonlinear programming technique to correct the geometrical distortions of one digital image with respect to another is discussed. This algorithm promises to be superior to existing ones in that it is capable of treating localized differential scaling, translational and rotational errors over the whole image plane. A series of piece-wise 'rubber-sheet' approximations are used, constrained in such a manner that a smooth approximation over the entire image can be obtained. The theoretical derivation is included. The result of using the algorithm to register four channel S065 Apollo IX digitized photography over Imperial Valley, California, is discussed in detail. (Autnor)

A74-17550 Multitemporal geometric distortion correction utilizing the affine transformation, R. A. Emmert (California, University, Livermore, Calif.) and C. D. McGillem (Purdue University, West Lafayette, Ind.). In: Machine processing of remotely sensed data; Proceedings of the Conference, West Lafayette, Ind., October 16-18, 1973. New York, Institute of Electrical and Electronics Engineers, Inc., 1973, p. 18-24 to 18-32. In the analysis of multitemporal remotely sensed imagery, it is necessary to place these data into registration. To implement this operation the data are divided into subimages, and the misregistra-

tion between the data subsets is modeled by an affine transformation. The properties of the Fourier transform of a two-dimensional function under the affine transformation are given, and examples of these relations between the spatial and spatial frequency domains are shown. Techniques for the estimation of the coefficients of the distortion model using the spatial frequency information are developed, and an example of the use of this method for the correction (Author) of line scanner imagery is given.

A74-17557 * Correlation of ERTS MSS data and earth coordinate systems. W. A. Malila, R. H. Hieber, and A. P. McCleer (Environmental Research Institute of Michigan, Ann Arbor, Mich.). In: Machine processing of remotely sensed data; Proceedings of the Conference, West Lafavette, Ind., October 16-18, 1973.

New York, Institute of Electrical and Electronics Engineers, Inc., 1973, p. 2B-1 to 2B-13, 9 refs. Contracts No. NAS5-21783; No. NAS5-21834.

Experience has revealed a problem in the analysis and interpretation of ERTS multispectral scanner (MSS) data. The problem is one of accurately correlating ERTS MSS pixels (picture elements) with analysis areas specified on aerial photographs or topographic maps for training recognition computers and/or evaluating recognition results. A computer-aided procedure to correlate coordinates from topographic maps and/or aerial photographs with ERTS data coordinates has been developed. In the procedure, a map transformation from earth coordinates to ERTS scan line and point numbers is calculated using selected ground control points and the method of least squares. The map transformation is then applied to the earth coordinates of selected areas to obtain the corresponding ERTS point and line numbers. T.M.

Weighting function techniques for storage and A74-17559 analysis of mass remote sensing data. J. R. Jancaitis and J. L. Junkins (Virginia, University, Charlottesville, Va.). In: Machine processing of remotely sensed data; Proceedings of the Conference. West Lafavette, Ind., October 16-18, 1973. New York, Institute of Electrical and Electronics Engineers, Inc., 1973, p. 28-25 to 28-37. 9 refs. Grant No. DAAK02-72-C-0256.

A weighting function interpolation and approximation technique (WIT) for modeling discretely measurable functions of n independent variables with m-th order continuity has been developed. This technique utilizes piecewise locally valid functions formed from local functional approximations using polynomial weighting functions. The weighting functions have been formulated to insure that each piecewise locally valid function join with m-th order continuity with each of its adjacent piecewise functions. Analytic formulas for the coefficients of the weighting functions for n dimensions and m-th order continuity have been derived. This modeling technique is applicable to arbitrarily large data sets and allows complete freedom in the choice of the form of the local functional approximations. Utilization of this technique for representation of large geodetic data sets typically results in very significant reductions in physical storage requirements and greater ease and flexibility of analysis of the data. тм

A74-17566 * An iterative approach to the feature relection problem. H. P. Decell, Jr. (Houston, University, Houston, Tex.) and J. A. Quirein (TRW Systems Group, Houston, Tex.). In: Machine processing of remotely sensed data; Proceedings of the Conference, West Lafayette, Ind., October 16-18, 1973. New York, Institute of Electrical and Electronics Engineers, Inc., 1973, p. 3B-1 to 3B-12, 11 refs. Contract No. NAS9-12777.

The B-average divergence for m-distinct classes, resulting from the linear transformation y = Bx, is proposed as a feature selection criterion, where B is a k by n matrix of rank k not greater than n. It is shown that if the B-average divergence resulting from B is large enough, then the probability of misclassification, considered as a function of the class of all k by n matrices, is essentially minimized by B. A computer program, utilizing a gradient procedure, is developed to numerically maximize the B-average divergence and results are presented for the Cl flight line. For this example, corresponding to 9-distinct classes, most of the discriminatory information is found to lie in a 3-dimensional subspace, defined by an appropriately chosen 3 by 12 matrix B. (Author)

A74-17568 • Extraction and classification of objects in multispectral images. T. V. Robertson (Purdue University, West Lafayette, Ind.). In: Machine processing of remotely sensed data; Proceedings of the Conference, West Lafayette, Ind., October 16-18, 1973. New York, Institute of Electrical and Electronics Engineers, Inc., 1973, p. 3B-27 to 3B-34. Contract No. NAS5-21773.

Presented here is an algorithm that partitions a digitized multispectral image into parts that correspond to objects in the scene being sensed. The algorithm partitions an image into successively smaller rectangles and produces a partition that tends to minimize a criterion function. Supervised and unsupervised classification techniques can be applied to partitioned images. This partition-thenclassify approach is used to process images sensed from aircraft and the ERTS-1 satellite, and the method is shown to give relatively accurate results in classifying agricultural areas and extracting urban areas. (Author)

A74-17569 * The use of the modified Cholesky decomposition in divergence and classification calculations. D. L. Van Rooy, M. S. Lynn, and C. H. Snyder (Rice University, Houston, Tex.). In: Machine processing of remotely sensed data; Proceedings of the Conference, West Lafayette, Ind., October 16-18, 1973. New York, Institute of Electrical and Electronics

Engineers, Inc., 1973, p. 38-35 to 38-47. 8 refs. Contract No. NAS9-12776.

This report analyzes the use of the modified Cholesky decomposition technique as applied to the feature selection and classification algorithms used in the analysis of remote sensing data (e.g., as in LARSYS). This technique is approximately 30% faster in classification and a factor of 2.3 faster in divergence, as compared with LARSYS. Also numerical stability and accuracy are slightly improved. Other methods necessary to deal with numerical stability problems are briefly discussed. (Author)

Two methods for obtaining the required spectral signatures for a particular mixture model are considered. For the model considered, the spectral signatures become signature vectors. The first method is based upon determination of the signature vectors in such a way that a measure of the inconsistency between the mixture model and the observed data is minimized. The second method is based upon determination of the signature vectors in such a way that the estimated mean percentage coverage of individual species matches apriori or ground truth estimates. The two methods proposed are applied to actual multispectral data in order to verify the concepts presented. (Author)

A74-17572 Machine processing of ERTS and ground truth data. R. H. Rogers and K. Peacock (Bendix Corp., Aerospace Systems Div., Ann Arbor, Mich.). In: Machine processing of remotely sensed data; Proceedings of the Conference, West Lafayette, Ind., October 16-18, 1973. New York, Institute of Electrical and Electronics Engineers, Inc., 1973, p. 4A-14 to 4A-27. 5 refs. Results achieved by ERTS-Atmospheric Experiment PR303, whose objective is to establish a radiometric calibration technique, are reported. This technique, which determines and removes solar and atmospheric parameters that degrade the radiometric fidelity of ERTS data, transforms the ERTS sensor radiance measurements to absolute target reflectance signatures. A Radiant Power Measuring Instrument (RPMI) and its use in determining atmospheric parameters needed for ground truth are discussed. The procedures used and results achieved in machine processing ERTS computer-compatible tapes and atmospheric parameters to obtain target reflectance are reviewed. (Author)

A74-17573 * Information preserving coding for multispectral data. J. R. Duan and P. A. Wintz (Purdue University, West Lafayette, Ind.). In: Machine processing of remotely sensed data; Proceedings of the Conference, West Lafayette, Ind., October 16-18, 1973. New York, Institute of Electrical and Electronics Engineers, Inc., 1973, p. 4A-28 to 4A-35. 14 refs. Grants No. NGR-15-005-152; No. NGL-15-005-112.

A general formulation of the data compression system is presented. A method of instantaneous expansion of quantization levels by reserving two codewords in the codebook to perform a folding over in quantization is implemented for error free coding of data with incomplete knowledge of the probability density function. Results for simple DPCM with folding and an adaptive transform coding technique followed by a DPCM technique are compared using ERTS-1 data. (Author)

A74-17574 Fast automated analysis and classification of color pictures by signature and pattern recognition using a color scanner. H. S. Helbig (Deutsche Forschungs und Versuchsanstalt für Luft- und Raumfahrt, Institut für Satellitenelektronik, Oberpfaffenhofen, West Germany). In: Machine processing of remotely sensed data; Proceedings of the Conference, West Lafayette, Ind., October 16-18, 1973. New York, Institute of Electrical and Electronics Engineers, Inc., 1973, p. 4A-36 to 4A-41.

A commercial high-resolution color scanner is used with a color computer, a gradation processor, an operational amplifier, and a comparator in automatic analysis and classification of color picures. The procedures involved are classified here as global, local, and point operations. Global operations refer to the whole picture, involving rectification, enlargement, or density transformations. Local operations are mostly used for texture and pattern recognition and are related to the scanned picture element and its surrounding area. Point operations manipulate the information of a single picture element; these are handled in the color computer for color and signature recognition. Several operations may be carried out in the same scan. The processed picture is displayed on a b/w transparency or on a color film.

A74-17575 Deriving spectral and spatial features to establish a hierarchical classification system. J. E. Skaley (Cornell University, Ithaca, N.Y.) and R. J. Holfmann (USAF, Rome Air Development Center, Griffiss AFB, N.Y.). In: Machine processing of remotely sensed data; Proceedings of the Conference, West Lafayette, Ind., October 16-18, 1973. New York, Institute of Electrical and Electronics Engineers, Inc., 1973, p. 4B-1 to 4B-5. 7 refs.

Automatic processing of remotely sensed data has to date been constrained to using training sets to classify a small number of categories within the context of a limited geographical area. In order to promote a more flexible user-oriented data processing system, a hierarchical taxonomic structure is proposed. This structure incorporates data inputs from several different sensors together with a priori information on the characteristics of different materials of interest to facilitate efficient design of feature sets to classify those materials. A Boolean approach may be used to assign these feature sets including both spectral and spatial criteria to different hierarchical levels. (Author) A74-17576 * Feature extraction of multispectral data. R. B. Crane, T. Crimmins, and J. F. Reyer (Environmental Research Institute of Michigan, Ann Arbor, Mich.). In: Machine processing of remotely sensed data; Proceedings of the Conference, West Lafayette, Ind., October 16-18, 1973. New York, Institute of Electrical and Electronics Engineers, Inc., 1973, p. 4B-6 to 4B-15. 6 refs. Contract No. NAS9-9784.

A method is presented for feature extraction of multispectral scanner data. Non-training data is used to demonstrate the reduction in processing time that can be obtained by using feature extraction rather than feature selection. (Author)

A74-18579 Hydrographic verification of wetland delineation by remote sensing. D. F. Polis, M. Salter, and H. Lind (Delaware, University, Newark, Del.). *Photogrammetric Engineering*, vol. 40, Jan. 1974, p. 75-78, Contract No. NO0014-69-A-0407.

A74-19081 * Textural features for image classification, R. M. Haralick, I. Dinstein (Kansas, University; Center for Research, Inc., Lawrence, Kan.), and K. Shanmugam (Wichita State University, Wichita, Kan.). *IEEE Transactions on Systems, Man, and Cybernetics*, vol. SMC-3, Nov. 1973, p. 610-621, 25 refs. Contract No. NAS5-21822; Grant No. DAAK02-70-C-0388.

Description of some easily computable textural features based on gray tone spatial dependances, and illustration of their application in category-identification tasks of three different kinds of image data namely, photomicrographs of five kinds of sandstones, 1:20,000 panchromatic aerial photographs of eight land-use categories, and ERTS multispectral imagery containing several land-use categories. Two kinds of decision rules are used - one for which the decision regions are convex polyhedra (a piecewise-linear decision rule), and one for which the decision regions are rectangular parallelpipeds (a min-max decision rule). In each experiment the data set was divided into two parts, a training set and a test set. Test set identification accuracy is 89% for the photomicrographs, 82% for the aerial photographic imagery, and 83% for the satellite imagery. These results indicate that the easily computable textural features probably have a general applicability for a wide variety of image-classification (Author) applications.

N74-10180*# General Research Corp., Arlington, Va. IMAGE DATA PROCESSING SYSTEM REQUIREMENTS STUDY, VOLUME 2: APPENDIXES Final Report, May 1973 - Aug. 1973

T. Honikman, E. McMahon, E. Miller, L. Pietrzak, and W. Yorsz. Oct. 1973 362 p

(Contract NAS5-21920)

(NASA-CR-132853; WGRC-73-3274; CR-1-417) Avail: NTIS HC \$20.25 CSCL 09B

Supporting information for the ERS loading study contains computer simulation loading output including printout description, and similar output representing data that include night station contacts. Author

N74-10365*# General Research Corp., Arlington, Va. IMAGE DATA PROCESSING SYSTEM REQUIREMENTS STUDY, VOLUME 1: ANALYSIS Final Technical Report, May - Aug. 1973

T. Honikman, E. McMahon, E. Miller, L. Pietrzak, and W. Yorsz Oct. 1973 161 p. ref

(Contract NAS5-21920)

{NA SA-CR-132852; WGRC-73-3273-Vol-1; CR-1-417-Vol-1} Avail: NTIS HC \$10.25 CSCL 14B

Digital image processing, image recorders, high-density digital data recorders, and data system element processing for use in an Earth Resources Survey image data processing system are studied. Loading to various ERS systems is also estimated by simulation. Author N 74-10380*# Bendix Corp., Ann Arbor, Mich. Aerospace Systems Div.

INVESTIGATION OF TECHNIQUES FOR CORRECTION ERTS DATA FOR SOLAR AND ATMOSPHERIC EFFECTS Interim Report, Feb - Jul. 1973

Robert H. Rogers Aug. 1973 53 p refs

(Contract NAS5-21863)

(NASA-CR-132860) Avail: NTIS HC \$4,75 CSCL 058

Significant findings during this report period are: (1) The feasibility of using techniques for obtaining and using atmospheric parameter to transform ERTS data into absolute target reflectance was demonstrated. (2) Ground-truth instrumentation must have a dynamic range of 100.000 for obtaining the full set of atmospheric parameters encountered in the field. (3) Atmospheric transmittance for January through May 1973 varied from 13 to 18 nercent in the ERTS bands, (4) Energy scattered to the spacecraft from the atmosphere for the March overflight was equivalent to that produced by a target having a reflectance of 11% in band 4, 5% in band 5, 3% in band 6, and 1% in band 7. (5) This atmospheric radiance varies as a function of sun zenith angle (scatter angle) and is predicted to change by 30% for sun angles at the latitude of the Michigan test site. (6) If not removed from spacecraft measurements before computing reflectance of surface targets, this radiance is a major source of error. Author

N74-11157*# TRW Systems Group, Redondo Beach, Calif. EVALUATION OF DIGITAL CORRECTION TECHNIQUES FOR ERTS IMAGES Bimonthly Progress Report, Sep. - Oct. 1973

John- E. Taber, Principal Investigator and S. S. Rifman Oct. 1973 4 c ERTS

(Contract NAS5-21814)

(E74-10022; NASA-CR-135863) Avail: NTIS HC \$3.00 CSCL 058

N74-11158*# Oceanographic Services, Inc., Santa Barbara,

ACQUISITION AND ANALYSIS OF COASTAL GROUND-TRUTH DATA FOR CORRELATION WITH ERTS-1 IMAGERY Progress Report, 2 Aug. - 2 Nov. 1973

William A. Anikouchine, Principal Investigator 12 Nov. 1973 5 p ERTS

(Contract NAS5-21877)

(E74-10023; NASA-CR-135864; PR-5) Avail: NTIS HC \$3.00 CSCL 08J

The author has identified the following significant results. Radiance profiles drawn along cruise tracks have been examined for use in correlating digital radiance levels with ground truth data. Preliminary examination results are encouraging. Adding weighted levels from the 4 MSS bands appears to enhance specular surface reflections while rendering sensor noise white. Comparing each band signature to the added specular signature ought to enhance non-specular effects caused by ocean turbidity. Preliminary examination of radiance profiles and ground truth turbidity measurements revealed substantial correlation.

N74-11162*# Pennsylvania State Univ., University Park. Office for Remote Sensing of Earth Resources (ORSER).

ANALOG TO DIGITAL CONVERSION AND PROCESSING OF MSS DATA USING A HYBRID COMPUTER Interim Report

George J. McMurtry, Gary W. Petersen, Principal Investigators, and C. E. Rambert. May 1973 5 p. ERTS

(Contract NAS5-23133) (E74-10033; NASA-CR-135874; ORSER-SSEL-TR-24-73) Avail: NTIS HC \$3.00 CSCL 098

.

N74-11172*# Swiss Inst. of Meteorology, Zurich. METEOROLOGICAL INTERPRETATION OF CLOUDS OR CLOUD SYSTEMS APPEARING ON PICTURES OF THE ALPINE REGION RECEIVED FROM THE EARTH RE-

SOURCES TECHNOLOGY SATELLITE (ERTS-1) Preliminary Report No. 1

Alexandre Plaget Nov. 1973 35 p refs Sponsored by NASA Original contains imagery, Original photography may be purchased from the EROS Data Center, 10th and Dakota Avenue, Sioux Falls, S. D. 57198 ERTS

(674-10051: NASA-CR-135892: Rept-37) Avail: NTIS HC \$3.75 CSCI 04B

The author has identified the following significant results. Three examples of cloud-interpretation from ERTS-1 pictures are presented. When the wind speed is large enough, the cumuli are found arranged in lines that are in average two kilometers apart from each other. These lines are grouped in lines made of small cumuli and in lines made up of well developed ones. These last lines are fused on the APT nicture and annear as single lines. Fog-mapping for a given region is possible if the topography of the region is known. The stratified clouds lying over mountains or in valleys begin to dissolve above the middle of the valleys and not against the slopes. As water shows a weak albedo in the near infrared, wet surfaces will appear darker than their neighborhoods. This feature seems to be confirmed by the dark spot in the north of Bozen (Southern Tyrol) that can be seen on the ERTS-1 picture taken on 31 August 1972.

N74-11176°# Arizona Univ., Tucson. EVALUATION OF ERTS-1 IMAGE SENSOR SPATIAL RESOLUTION IN PHOTOGRAPHIC FORM Progress Report, 1 Mar. - 1 Sep. 1973

P. N. Slater, Principal Investigator, R. L. Antos, and R. A. Schowengerdt Oct. 1973 27 p refs ERTS (Contract NAS5-21849)

(E74-10055; NASA-CR-135896; PR-6) Avail: NTIS HC \$3.50 CSCL 14E

N74-11179*# Pennsylvania State Univ., University Park. Office for Remote Sensing of Earth ReSources (ORSER). ERTS AND AIRCRAFT MULTISPECTRAL SCANNER DIGITAL DATA USERS MANUAL

George J. McMurty, Gary W. Petersen, Principal Investigators, F. Y. Borden, D. N. Applegate, B. J. Turner, H. M. Lachowski, and J. R. Hoosty [1973] 1 p ERTS (Contract NAS5-23133)

(274-10068: NASA-CR-135956; ORSER-SSEL-TR-11-73) Avail: NTIS HC \$3.00 CSCL OSB

N74-11198*# Naval Research Lab., Washington, D.C. [ADAPTATION OF COMPUTER PROGRAMMING TO OUTPUT FORM OF ALTIMETER DATA] Monthly Progress Report, 1 Jul. - 1 Aug. 1973

A. Shepiro, Principal Investigator 24 Aug. 1973 1 p EREP (NA6A Order T-4718-B)

(574-10087; NASA-CR-135976; MR-1) Avail: NTIS HC \$3.00 CSCL 058

N74-11214*# IIT Research Inst., Chicago, III. CORRELATION SIGNATURES OF WET SOILS AND SNOWS Final Report, 22 Mar. 1971 - 22 Sep. 1972

M. R. Phillips Oct. 1972 180 p

(Contract NAS8-28787)

(NASA-CR-124004; IITRI-J6243-8) Avail: NTIS HC \$11.00 CSCL DBM

 Interpretation, analysis, and development of algorithms have provided the necessary computational programming tools for soil data processing, data handling and ensities. Algorithms that have been developed thus far, are adequate and have been proven successful for several preliminary and fundamental applications such as software interfacing capabilities, probability distributions, grey level print plotting, contour plotting, isometric data displays, joint probability distributions, boundary mapping, channel registration and ground acene classification. A description of an Earth Resources Flight Data Processor, (ERFDP), which handles and processes earth resources deta under a users control is provided. Author

N74-11216*# National Aeronautics and Space Administration. Washington D.C.

SKANE FROM AN ALTITUDE OF 900 KILOMETERS

H. Svensson Nov. 1973 6 p Transl. into ENGLISH from Sv. Geografisk Aersbok (Sweden), v. 48, 1972 p 137-140 (NASA-TT-F-15201) Avail: NTIS HC \$3.00 CSCL 058

ERTS-1, an unmanned observation satellite at an altitude of 900 km, takes pictures of the earth's surface in several frequency bands and relays them to ground by telemetry. Coastal formations are seen to be clearest in the visible spectral ranges, while around cover is differentiated best in the IR channels. Author

N74-11216*# National Aeronautics and Space Administration, Washington, D.C.

THE FIRST ERTS-PICTURES OVER SKANE

H. Svensson Nov. 1973 13 p. Transl. into ENGLISH from Geografiska Notiser (Sweden), v. 31, no.-1, 1973 p 19-23 (NASA-TT-F-15202) Avail: NTIS HC \$3.00 CSCL 05B

Scientists from many countries are cooperating in the American ERTS program, which uses unmanned satellites to collect data for evaluating and managing the earth's resources. ERTS-1 has equipment for collecting data at several different wavelength ranges, for storing the data, and for transmitting it to ground. Accuracy and resolution are found to be exceptionally good and present unique possibilities for studying the earth's surface under differing weather conditions and seasons. Author

N74-11217*# National Aeronautics and Space Administration, Washington, D.C.

MULTI-SPECTRAL REPRODUCTION FROM ERTS-1

H. Svensson Nov. 1973 9 p - Transl. into ENGLISH from Geografiska Notsier (Sweden), v. 31, no. 3, 1973 p.127-130 (NASA-TT-F-15203) Avail: NTIS HC \$3.00 CSCL 14E

Although ERTS-1 has been in operation for one year, parts of southern Sweden have not yet been photographed because of technical problems and unfavorable weather conditions. Recording in several spectral ranges is shown to be of value for different geographical areas. ERTS pictures can be useful both for analysis of well investigated and relatively poonly investigated areas Author

N74-11261 Meisei Electric Co. Ltd., Tokyo (Japan). COMPUTER-AIDED SHIPBOARD UPPER-AIR OBSERVA-TION SYSTEM

T. Kurashige In WMO Means of Acquisition and Commun. of Ocean Date, Vol:- 2 1973 p 548-558

A fully transistorized automatic tracking radar set for use onboard ships is described which has been developed to track echosondes, echorawins, rawinsondes or rawins. The equipment specifications are given in detail and the compensation for ship motion is discussed. The receiving and recording equipment is described and radiosonde and rawin observation modes are discussed. FSRO

N74-12139*# Environmental Research Inst. of Michigan, Ann Arbor.

DEVELOPING PROCESSING TECHNIQUES FOR SKYLAB DATA Monthly Progress Report, Oct. 1973

Richard F. Nalepka and William A. Malila, Principal Investigators 5 Nov. 1973 1 p EREP (Contract NAS9-13280)

(E74-10084; NASA-CR-135973; ERIM-101900-17-L; MPR-8) Avail: NTIS HC \$3.00 CSCL 05B

N74-12142* Kansas Univ. Center for Research, Inc., Lawrence. Remote Sensing Lab. INTERPRETATION AND AUTOMATIC IMAGE ENHANCE-MENT FACILITY

R. M. Haralick, G. L. Kelly, Principal Investigators, and Robert J. Bosley In its Kansas Environ, and Resource Study: A Great Plains Model Oct. 1973 5 p ERTS

(Rept-2262-7) CSCL 148

N74-12165*# National Aeronautics and Space Administration. Marshall Space Flight Center Huntsville Ala.

A BRIEF DESCRIPTION OF AN EARTH RESOURCES TECHNOLOGY SATELLITE (ERTS) COMPUTER DATA ANALYSIS AND MANAGEMENT PROGRAM Robert R. Jayroe, Jr. 6 Dec. 1973 17 p refs (NASA-TM-X-64793) Avail: NTIS HC \$3.00 CSCL 05A

A data analysis and management procedure currently being used at Marshall Space Flight Center to analyze ERTS digital data is described. The objective is to acquaint potential users with the various computer programs that are available for analysis of multispectral digital imagery and to show how these programs are used in the overall data management plan. The report contains a brief description of each computer routine, and references are provided for obtaining more detailed information. Author

N74-13025*# Tennessee Univ., Knoxville, Dept. of Electrical Engineering

ERTS-A IMAGERY INTERPRETATION TECHNIQUES IN THE TENNESSEE VALLEY Progress Report, 25 Sep. - 25 Nov. 1973

Robert E. Bodenheimer, Principal Investigator 4 Dec. 1973 2 D ERTS

(Contract NAS5-21875)

(E74-10098; NASA-CR-136089) Avail: NTIS HC \$3.00 CSCL 05B

N74-13037*# Environmental Research Inst. of Michigan, Ann Arbor

CORRELATION OF ERTS MSS DATA AND EARTH COOR-DINATE SYSTEMS

William A. Malila, Principal Investigator, Ross H. Hieber, and Arthur P. McCleer Aug. 1973 15 p refs Presented at Purdue Conf. on Machine Process of Remotely Sensed Data, 16-18 Oct. 1973 FRTS

(Contracts NAS5-21783; NAS5-21834)

(E74-10110; NASA-CR-136101; Rept-193300-18-SA/J) Avail: NTIS HC \$3.00 CSCL 05B

The author has identified the following significant results. Experience has revealed a problem in the analysis and interpretation of ERTS-1 multispectral scanner (MSS) data. The problem is one of accurately correlating ERTS-1 MSS pixels with analysis areas specified on aerial photographs or topographic maps for training recognition computers and/or evaluating recognition results. It is difficult for an analyst to accurately identify which ERTS-1 pixels on a digital image display belong to specific areas and test plots, especially when they are small. A computer-aided procedure to correlate coordinates from topographic maps and/or aerial photographs with ERTS-1 data coordinates has been developed. In the procedure, a map transformation from earth coordinates to ERTS-1 scan line and point numbers is calculated using selected ground control points had the method of least squares. The map transformation is then applied to the earth coordinates of selected areas to obtain the corresponding ERTS-1 point and line numbers. An optional provision allows moving the boundaries of the plots inward by variable distances so the selected pixels will not overlap adjacent features.

N74-13051*# Alabama Univ., University. Bureau of Engineering Research.

INVESTIGATIONS USING DATA IN ALABAMA FROM ERTS-A Bimonthly Progress Report, 7 Oct. - 6 Dec. 1973 Harold R. Henry and George P. Whittle, Principal Investigators 6 Dec. 1973 66 p ref ERTS

(Contract NASS-21876) (E74-10124: NASA-CR-136169; BMPR-7) Avail: NTIS HC \$5.50 CSCL 088

N74-13058*# Alaska Univ., Fairbanks.

COORDINATION AND ESTABLISHMENT OF CENTRALIZED FACILITIES AND SERVICES FOR THE UNIVERSITY OF ALASKA ERTS SURVEY OF THE ALASKAN ENVIRONMENT **Bimonthly Progress Report**

Albert E. Belon, Principal Investigator 30 Nov. 1973 8 p refs FRTS

(Contract NAS5-21833) (E74-10131; NASA-CR-136176; BMPR-8) Avail: NTIS

HC \$3.00 CSCL 148

N74-13086*# General Research Corp., Arlington, Va. TYA-ISUBBLE GENERAL RESEARCH COTP., Antington, Va. EOS IMAGE DATA PROCESSING SYSTEM DEFINITION STUDY Final Technical Report, May - Aug. 1973 J. Gilbert, T. Honikman, E. McMahon, E. Miller, L. Pietrzak, and

W. Yorsz Oct. 1973 118 p refs (Contract NAS5-21950)

(NASA-CR-132892; CR-1-457; WGRC-73-3297) Avail: NTIS HC \$8.00

The Image Processing System (IPS) requirements and configuration are defined for NASA-sponsored advanced technology Earth Observatory System (EOS). The scope included investigation and definition of IPS operational, functional, and product requirements considering overall system constraints and interfaces (sensor, etc.) The scope also included investigation of the technical feasibility and definition of a point design reflecting system requirements. The design phase required a survey of present and projected technology related to general and special-purpose processors, high-density digital tape recorders, Author and image recorders.

N74-14013* California Univ., Davis. Dept. of Electrical Engineering and Computer Sciences. DIGITAL HANDLING AND PROCESSING OF REMOTE

SENSING DATA

Robert N. Colwell, R. Algazi, Principal Investigators, D. J. Sakrison, J. Schriebman, W. Dere, B. Romberger, and A. Samulon In its An Integrated Study of Earth Resources in the State of California Using Remote Sensing Techniques 30 Jun. 1973 25 p Original form the EROS Data Center, 10th and Dakota Avenue, Sioux Falls, S. D. 57198 ERTS

CSCL 058

N74-14018*# Environmental Research Inst. of Michigan, Ann Arbor

DEVELOPING PROCESSING TECHNIQUES FOR SKYLAB DATA Monthly Progress Report, Nov. 1973

Richard F. Nalepka and William A. Malila, Principal Investigators 10 Dec. 1973 2 p EREP

(Contract NAS9-13280)

(E74-10150: NASA-CR-136209; ERIM-101900-19-L; MPR-9) Avail: NTIS HC \$3.00 CSCL 058

N74-14023*# National Environmental Satellite Service. Washington, D.C. A CLOUD PHYSICS INVESTIGATION UTILIZING SKYLAB

DATA Quarterly Progress Report, Oct. - Dec. 1973 John Alishouse, Herbert Jacobowitz, and David Wark, Principal Investigators Dec 1973 4 p ref EREP (NASA Order T-4715-B) (E74-10155: NASA-CR-136282: QPR-3) Avail: NTIS HC \$3.00 CSCL 048

N74-14109# Geological Survey, Denver, Colo. A FORTRAN 4 COMPUTER PROGRAM FOR DETERMINA-TION OF AIRBORNE CAMERA AND SCANNER VARIABLES IN GEOLOGIC REMOTE SENSING Final Report Stephen S. Hart 1973 16 p refs (PB-222862/5; USGS-GD-73-030) Avail: NTIS HC\$3.00 CSCL 08G

07 DATA PROCESSING AND DISTRIBUTION SYSTEMS

A FORTRAN 4 computer program for determination and comparison of optimum variables for conventional and multiband cameras, and thermal infrared and multispectral scanners, was utilized in geologic remote sensing research. The variables determined include flightline separation, photo scale, resolution, intervalometer setting, image motion compensation, and amount of film per flightline mile for cameras. CRA

N74-14131# Pacific Southwest Forest and Range Experiment Station, Berkeley, Calif.

PROJECTION-VIEWER FOR MICROSCALE AERIAL PHO-TOGRAPHY Final Report

Robert C. Aldrich, James VonMosch, and Wallace Greentree 1972. 5 o

(PB-223064/7: FSRN-PSW-277) Avail: NTIS HC \$3.00 CSCL 14F

A low cost projection viewer has been developed to enlarge portions of microscale aerial photography. These pictures can be used for interpretation or mapping, or for comparison with existing photographs, maps, and overlays to monitor environmental changes. The projection viewer can enlarge from 2.5 to 20 times, and can be calibrated so that maps may be drawn with a minimum of distortion. Author (GRA)

N74-15005* Grumman Data Systems Corp., Bethpage, N.Y. DATA PROCESSING FOR THE ERTS-1 VIRGIN ISLANDS EXPERIMENT 589

W. C. Coulbourn, Principal Investigator (Grumman Ecosystems Corp.) and George B. Heaslip In Grumman Ecosystems Corp. ERTS-1 Virgin Islands Expt. 589. Determine Boundaries of ERTS and Aircraft Data Within Which Useful Water Quality Information Can Be Obtained Gct. 1973 71 p Original contains imagery, Original photography may be purchased from the EROS Data Center, 10th and Dakota Avenue, Sioux Falls, S. D. 57198 FRIS CSCL 08H

N74-15016*# Purdue Univ., Lafayette, Ind. Lab. for Applications of Remote Sensing.

AN INTERDISCIPLINARY ANALYSIS OF MULTISPECTRAL SATELLITE DATA FOR SELECTED COVER TYPES IN THE COLORADO MOUNTAINS, USING AUTOMATIC DATA PROCESSING TECHNIQUES Monthly Progress Report, Dec. 1973

Roger M. Hoffer, Principal Investigator Dec. 1973 5 p EREP (Contract NAS9-13380)

(E74-10208: NASA-CR-136390) Avail: NTIS HC \$3.00 CSCL ORE

N74-15058*# National Aeronautics and Space Administration. Marshall Space Flight Center, Huntsville, Ala. NOTES FOR THE IMPROVEMENT OF THE SPATIAL AND

SPECTRAL DATA CLASSIFICATION METHOD Charles C. Dalton 23 Jan. 1974 33 p refs (NASA-TM-X-64801) Avail: NTIS HC \$3.75 CSCL 05B

This report examines the spatial and spectral clustering technique for the unsupervised automatic classification and mapping of earth resources satellite data, and makes theoretical analysis of the decision rules and tests in order to suggest how the method might best be applied to other flight data such as Skylab and Spacelab. Author

N74-15069# Joint Publications Research Service, Arlington, Va.

PROCESSING AND THEORETICAL ANALYSIS OF OCEAN-OGRAPHIC OBSERVATIONS

V. I. Belyayev 19 Dec. 1973 57 p Transl. into ENGLISH from the book "Obrabotka i Teoreticheskiy Anliz Okeanograficheskikh Nablyudeniy" Kiev, Naukova Dumka, 1973 45 p (JPRS-60808) Avail: NTIS HC \$5.00

Excerpts from a book are presented on processing and theoretical analysis of oceanographic and marine geologicgeophysical observation. A survey of oceanographic fields to compile charts for individual oceanic regions is planned. Author

08 INSTRUMENTATION AND SENSORS

80

INSTRUMENTATION AND SENSORS

Includes data acquisition and camera systems and remote sensors.

A74-10110 * # High resolution multispectral camera system for ERTS A & B. B. P. Miller, G. A. Beck, and J. M. Barletta (RCA, Astro-Electronics Div., Princeton, N.J.). Journal of Spacecraft and Rockets, vol. 10, Oct. 1973, p. 638-646. 17 refs. Contracts No. NAS5-11621; No. NAS5-21904.

A very high resolution multispectral television camera system has been developed for NASA for use on the Earth Resources Technology Satellite (ERTS) program. There are three cameras in the system, each viewing the same area but operating in the blue-green, red, and near-infrared spectral bands. In the laboratory the cameras' limiting resolution is 4500 TV lines over the 25 x 25 mm image format of the Return Beam Vidicon (RBV). Analysis of typical ERTS scenes shows that actual contrast ratios will be much lower than those of laboratory test targets. A model was developed to predict the resolving power performance of the RBV camera under realistic conditions. To verify the model, tests were conducted using the RBV camera, a laser-beam image reproducer and a series of AF tribar test patterns of known values of contrast. As a more graphic demonstration, simulated multispectral images were generated using color-IR photographs from Apollo 9. The measured signal-to-noise. resolution, and spectral characteristics of the ERTS Flight A and Flight B three-camera systems are presented in conclusion. (Author)

A74-10779 Radiation temperatures of ground cover in the microwave and infrared ranges measured from the Cosmos-384 satellite. A. E. Basharinov, A. K. Gorodetskii, A. S. Gurvich, S. T. Egorov, A. A. Kurskaia, D. T. Matveev, A. P. Orlov, and A. M. Shutko (Akademiia Nauk SSSR, Institut Radiotekhniki i Elektroniki and Institut Fiziki Atmosfery, Moscow, USSR). (*Akademiia Nauk* SSSR, Izvestiia, Fizika Atmosfery i Okeana, vol. 9, Feb. 1973, p. 183-186.) Academy of Sciences, USSR, Izvestiya, Atmospheric and Oceanic Physics, vol. 9, Feb. 1973, p. 99-101. Translation.

A74-11013 Small earth resource survey rockets. T. J. Douglass (Bristol Aerojet, Ltd., Banwell, Somerset, England) and P. E. G. Cope (Marconi Space and Defence Systems, Ltd., Rijswijk, Netherlands). Spaceflight, vol. 15, Nov. 1973, p. 418-426.

There is apparently a need for rockets that can be fired from mobile launchers in areas where no range facilities exist. To do this it is necessary that impact areas are predictable to a high degree of accuracy and confidence, and that the empty cases can be shown to impact in areas which have an extremely low population density. The standard Petrel and Skua rockets already have an excellent reputation for low dispersion, and both may be fired from the same mobile launchers. The Petrel rocket has sufficient payload capability to carry a simple stabilization system. This may be developed to meet most earth resources instrumentation requirements. The 5-in. Skua rocket does not have the payload capacity to carry an altitude control system, and the easiest way to point a camera toward a target on the ground is by adjusting the rocket trajectory so that it aligns itself with the target on the down leg soon after apogee. F.R.L.

A74-11338 * # Determination of stratospheric tamperature and height gradients from Nimbus 3 rediation data. G. W. Nicholas, D. N. Hovland, and A. D. Belmont (Control Data Corp., Minneapolis, Minn.). *Monthly Weather Review*, vol. 101, Feb. 1973, p. 141-149. 8 refs. Contract No. NAS8-25949.

To improve the specification of stratospheric, horizontal,

temperature and geopotential height fields needed for high-flying aircraft, we derived a technique to estimate data between satellite tracks using interpolated infrared interferometer spectrometer 15micron radiation data from Nimbus 3. The interpolation is based on the observed gradients of the medium resolution infrared 15-micron radiances between subsatellite tracks. The technique was verified with radiosonde data taken within 6 hr of the satellite data. Comparison indicates that the technique developed here produces analyses that are in general agreement with those from radiosonde data. In addition, this technique provides details over areas of sparse data not shown by conventional techniques. (Author)

A74-12750 * Optical instrumentation engineering in science, technology and society; Proceedings of the Sixteenth Annual Technical Meeting, San Mateo, Calif., October 16-18, 1972. Meeting sponsored by SPIE, NOAA, ARPA, NASA Ames Research Center, and Jet Propulsion Laboratory. Edited by Y. H. Katz. Redondo Beach, Calif., Society of Photo-optical Instrumentation Engineers (SPIE Proceedings. Volume 4), 1973. 282 p. Members, \$20.; nonmembers, \$27.

Visual tracking performance in instrumentation is discussed together with photographic pyrometry in an aeroballistic range, optical characteristics of spherical vapor bubbles in liquids, and the automatic detection and control of surface roughness by coherent diffraction patterns. Other subjects explored are related to instruments, sensors, systems, holography, and pattern recognition. Questions of data handling are also investigated, taking into account minicomputer image storage for holographic interferometry analysis, the design of a video amplifier for a 90 MHz bandwidth, and autostereoscopic screens.

G.R.

A74-12757 Multi-spectral imaging sensor. C. W. Stephens (Martin Marietta Aerospace, Orlando, Fla.). In: Optical instrumentation engineering in science, technology and society; Proceedings of the Sixteenth Annual Technical Meeting, San Mateo, Calif., October 16-18, 1972. Redondo Beach, Calif., Society of Photo-optical Instrumentation Engineers, 1973, p. 65-70.

By using combinations of several selected portions of the spectrum the contrast of certain objects in a scene can be enhanced. A system utilizing this approach can be called a spectral signature system. It is possible to use a three-channel imaging sensor to create the data and a specially developed computer to process the data in real time. Questions of sensor signal formulation are discussed together with a round detector, a rectangular detector, aspects of fundamental Vidicon operation, Vidicon transducer action, Vidicon interdependencies, and consistent model equations. G.R.

A74-12763 * Remote water quality measurements with a lider polarimeter. G. J. Wilhelmi, W. T. Mayo, Jr., and J. W. Rouse, Jr. (Texas A & M University, College Station, Tex.). In: Optical instrumentation engineering in science, technology and society; Proceedings of the Sixteenth Annual Technical Meeting, San Mateo, Calif., October 16-18, 1972. Redondo Beach, Calif., Society of Photo-optical Instrumentation Engineers, 1973, p. 131-137. 10 refs. Grant No. NsG-239-62.

A lidar polarimeter system utilizing a 5 mw He-Ne laser has been constructed and used for laboratory and day light backscatter measurements from suspensions of teflon particles and absorbing dye in water. The results of this study have shown that a lidar polarimeter system can measure 'volume reflectance' without interference of peripheral effects such as sky reflections. The polarization ratio appears to be less affected by surface waves than does the total intensity or individual polarizations. The cross polarized return is the most sensitive to changes in the single scatter albedo and absolute concentrations of absorbing and scattering materials. A criterion is indicated which states that finite beam effects must be considered when the total extinction length is greater than the incident beam width. (Author)

08 INSTRUMENTATION AND SENSORS

A74-12866 # The determination of bright and spacial characteristics of the earth and the planets from space photographs by the methods of the optical correlation. N. P. Lavrova and I. V. Almazov. International Astronautical Federation, International Astronautical Congress, 24th, Baku, Azerbaidzhan SSR, Oct. 7-13, 1973, Paper. 14 p.

A74-12952 From photointerpretation to the teledetection of natural resources (De la photo-interprétation à la télédétection des ressources naturelles). P. Rey (Toulouse III, Université, Toulouse; CNRS, Paris, France). La Recherche Spatiale, vol. 12, Sept.-Oct. 1973 p. 1-3, In French.

The satellite, an ideal teledetection vector, has prospects of exploitation that lead to a corresponding technological evolution, obliging all photointerpreters of the world to convert to teledetectors. With reference to data acquisition, the variety of teledetectors, and the characteristics of teledetection are discussed. Attention is given to image treatment and qualitative, quantitative, and experimental exploitations of data. F.R.L.

A74-12953 The activities of the BRGM - the National Geological Service - in the field of remote detection (Les activités du BRGM - Service Géologique National - dans le domaine de la télédétection). J. Y. Scanvic and G. Weecksteen (Bureau de Recherches Géologiques et Minières, Paris, France). La Recherche Spatiale, vol. 12, Sept.-Oct. 1973, p. 3-5. In French.

A74-12954 The activities of the French Petroleum Institute /IFP/ in the field of teledetaction (Les activités de l'Institut Français du Pétrole /IFP/ dans le domaine de la télédétection). P. Boissard, A. Fontanel, J. Guillermot, M. Guy, and C. Torres (Institut Français du Pétrole, des Carburants et Lubrifiants, Rueil-Malmaison, Hauts-de-Seine, France). La Recherche Spatiale, vol. 12, Sept.-Oct. 1973, p. 6-13, In French.

The purpose of the program was research of a methodology rather than study of a particular region. The program was oriented toward comparison of results obtained by various processes and on various dates. Some aspects of the study of thermographs are discussed. This method of teledetection is sensitive, and can be applied to study of fog, haze, or simply the water vapor contained in the air. An example of analysis of spatial frequencies is given, as well as some examples of numerical treatment. A number of photographs are presented, with analytical comment.

A74-12956 The activities of the CERGH in the field of teledetection of terrestrial resources (Les activités du CERGH dans le domaine de la télédétection des ressources terrestres). C. Armangau and J. Avias (Montpellier II, Université, Montpellier, France). La Recherche Spatiale, vol. 12, Sept.-Oct. 1973, p. 16-21, In French.

The Centre d'Etudes et the Recherches Géologique et Hydrologique (CERGH) is now in a position to bring its contribution to the development of teledetection on the one hand and in a general way, by the means which it can make available for research, and on the other hand, and more particularly, in the direction of studies which it has specially developed. These include study of the dynamics and the pollution of coastal marine waters, and the study of carbonated rocks and water-bearing strata in cracked or karstic rocks. The work consists of participation in national and international programs, and in local development of certain research programs. F.R.L.

A74-12974 # An earth resources aircraft facility. J. Plevin (ESRO, Space Applications Div., Neuilly-sur-Seine, Hauts-de-Seine, France). (British Interplanetary Society, Symposium on Earth Observation Satellites, University College, London, England, Apr. 10-12, 1973.) British Interplanetary Society, Journal, vol. 26, Dec. 1973, p. 728-741. 8 refs.

Description of an earth resources aircraft facility (ERAF) fitted with a wide range of advanced remote sensing instruments, which could provide the central component for a preparatory program centered around airborne remote sensing platforms. ERAF, as a European project, would complement existing national aircraft facilities available commercially or through government agencies, which are, at present, usually relatively small aircraft fitted with simple payloads such as multiband cameras and thermal IR line scanners. (Author)

A74-13138 Laser-Raman radar for the remote measurement of atmospheric molecular constituents. T. Kobayasi and H. Inaba (Tohoku University, Sendai, Japan). *Electronics and Communications in Japan*, vol. 56, Feb. 1973, p. 101-109, 31 refs. Translation.

Theoretical and experimental analysis of the performance of a laser radar which uses Raman backscattering by molecular constituents of the atmosphere. A brief description is given of the basic principle of operation of this radar, the laser-Raman radar equation is discussed, and the SNR for detecting weak light signals is calculated. The cross sections and the spectral distribution of the Raman scattering of various molecules are summarized from a practical standpoint to provide an absolute measurement of molecular density. The results of observations of Raman backscattering from various atmospheres with the aid of an ultraviolet nitrogen laser source are cited. It is shown that the laser-Raman radar technique makes it possible to measure the relative density of individual molecules in both ordinary and polluted atmospheres. Moreover, it is indicated that a well-designed system incorporating a high-power pulsed laser can have enough sensitivity to remotely monitor the spatial distribution of stack smoke and water vapor at ranges as great as 1 km. ARK

A74-13153 # Remote sensing of atmospheric turbidity variation by satellite. A. McLellan (Wisconsin, University, Madison, Wis.). Journal of Spacecraft and Rockets, vol. 10, Nov. 1973, p. 743-747. 18 refs.

It is shown that local vertically integrated turbidity variations can be detected and monitored by satellites. This makes it possible to monitor various molecular and particulate pollutants both on a local and global scale by means of geosynchronous space stations equipped with the proper remote sensing sounders. M.V.E.

A74-14119 * Research and applications modules /RAM/. J. M. Macdonald (General Dynamics Corp., Convair Aerospace Div., San Diego, Calif.). In: Space Shuttle payloads; Proceedings of the Symposium, Washington, D.C., December 27, 28, 1972.

Tarzana, Calif., American Astronautical Society, 1973, p. 353-376. Contract No. NAS8-27539.

RAM, a family of payload carriers that operate in conjunction with the Space Shuttle, is shown to provide flexible and economical laboratories and facilities for the conduct of manned and man-tended scientific and applications investigations in near-earth orbit. Two primary mission modes of RAM are discussed in terms of capability provided, and major advantages and constraints. The Sortie mission mode uses the Shuttle orbiter as the space platform and RAM as the scientific equipment carrier to provide a flexible and economical means for conducting short-duration manned investigations. The man-tended observatory mode uses Shuttle for delivery, periodic on-orbit update and service, and retrieval of the observatory, with RAM providing the interface with the Shuttle for servicing and the space platform functions for operation. (Author)

A74-14478 Characteristics of holographic stereomodels. E. M. Mikhail and D. L. Gifford (Purdue University, West Lafayette, Ind.). In: American Society of Photogrammetry, Annual Meeting,

.

39th, Washington, D.C., March 11-16, 1973, Proceedings. Falls Church, Va., American Society of Photo-

grammetry, 1973, p. 34-64, 13 refs, Grant No, DAAK02-72-C-0063. The term 'holographic stereomodel' was selected as an appro-

priate description of the hologram of terrain made via photography. A concise description of the construction of the holographic stereomodel is given, taking into account two different holographic techniques, including the Fresnel and the focused image. Questions of relative orientation or double rectification are discussed together with aspects of hologram positioning and model distortions and details of experimental design.

A74-14480 Evaluation of the helicopter as a camera platform. S. A. Veress (Washington, University, Seattle, Wash.). In: American Society of Photogrammetry, Annual Meeting, 39th, Washington, D.C., March 11-16, 1973, Proceedings.

Falls Church, Va., American Society of Photogrammetry, 1973, p. 252-278, 12 refs.

The helicopter belongs to the family of low vibrating camera platforms. The predominant frequency range involved is 8.5 to 24 cycles per second. Such a frequency theoretically permits a photographic exposure time of 1/50 of one second. Thus an 'all weather' photography is made possible. Aspects of the evaluation problem are discussed together with the vibration effect, questions of camera suspension, and the testing of the photographic parameters. G R

Aircraft multispectral data systems - Why use A74-14485 them, M. E. Lapides (Actron Industries, Inc., Monrovia, Calif.). in: American Society of Photogrammetry, Annual Meeting, 39th, Washington, D.C., March 11-16, 1973, Proceedings. Falls Church, Va., American Society of Photo-

grammetry, 1973, p. 497-511.

Aircraft multispectral scanners make it possible to acquire maximum quantities of data in a form best amenable to electronic data processing. Building block schematics of a representative multispectral data system are considered together with a representative multispectral point scanner optics, imagery records from a common magnetic tape used to emphasize different coastline detail areas, and developmental equipment for real-time multispectral data GR processing.

Some digital techniques for enhancing ERTS A74-14890 * imagery, F. C. Billingsley (California Institute of Technology, Jet Propulsion Laboratory, Space Sciences Div., Pasadena, Calif.). In: Management and utilization of remote sensing data; Proceedings of the Symposium, Sioux Falls, S. Dak., October 29-November 1, 1973. Falls Church, Va., American Society of Photo-

grammatry, 1973, p. 284-293. 22 refs. Contract No. NAS7-100. In addition to the use of simple contrast stretching to improve

visibility of detail, axis rotation and ratioing have been found useful for certain applications. These processes allow a considerably greater contrast stretch than is possible on normal images, with consequent increased separability of different materials. They have inherent advantages over classifier techniques for geologic studies, as they allow the interpreter to take into account other factors such as context and structure before interpreting boundaries between units. Color images reconstructed from these pictures display color variations among various materials unattainable by any combination (Author) of normal photography.

A74-14892 * Quantification of the luminescence Intensity of natural materials. R. D. Watson, T. D. Hessin (U.S. Geological Survey, Denver, Colo.), and W. R. Hemphill (U.S. Geological Survey, Washington, D.C.). In: Management and utilization of remote sensing data; Proceedings of the Symposium, Sioux Falls, S. Dak., October 29-November 1, 1973. Falls Church, Va.,

American Society of Photogrammetry, 1973, p. 364-376. 7 refs. NASA-supported research, NASA Order L-58514.

Review of some of the results of an evaluation of the use of an airborne Fraunhofer line discriminator (FLD) for the detection of sun-stimulated luminescence emitted by rhodamine WT dve and some other materials. Rhodamine dye is reported to have been detected by airborne FDL in sea water in concentrations of less than 2 ppb. Experiments with a fluorescence spectrometer in the laboratory indicate that luminescence of some samples of crude and refined petroleum exceeds the luminescence intensity of rhodamine dve in concentrations of 10 ppm. MANZE.

SADE - A remote sensing system. F. A. Waltz A74-14896 (South Dakota State University, Brookings, S. Dak.) and J. E. Grimaldi (Dicomed Corp., Minneapolis, Minn.). In: Management and utilization of remote sensing data; Proceedings of the Symposium, Sioux Falls, S. Dak., October 29-November 1, 1973.

Falls Church, Va., American Society of Photogrammetry, 1973, p. 427-431.

Description of the features and functions of the remote sensing signal analysis and dissemination equipment (SADE) system that was implemented and began operation at the Remote Sensing Institute of South Dakota University. The primary elements of SADE are an analog tape converter, film scanner, film recorder, color display MVE monitor, and teletype.

Advanced solid state sensor system for remote A74-14904 * sensing from satellite. L. L. Thompson (NASA, Goddard Space Flight Center, Greenbelt, Md.) and R. A. Tracy (Westinghouse Electric Co., Baltimore, Md.}. In: Management and utilization of remote sensing data; Proceedings of the Symposium, Sioux Falls, S. Dak., October 29-November 1, 1973. Fatis Church, Va., American Society of Photogrammetry, 1973, p. 543-552.

Discussion of approaches to providing the needed performance improvement in solid state sensor systems for remote sensing from future resources surveying satellites. An advanced breadboard line array imaging system using long detector arrays from a number of small chips has been built. Test results and typical imagery produced by the breadboard system demonstrate the capabilities of solid state MVF imager technology.

Remote sensors - Prospects and limitations. J. A74-14910 * Lehmann (NASA, Earth Observations Programs Office, Washington, D.C.). In: Management and utilization of remote sensing date; Proceedings of the Symposium, Sioux Falls, S. Dak., October Felis Church, Va., 29-November 1, 1973. American Society of Photogrammetry, 1973, p. 657-677.

Review of the history, present status, and future prospects and limitations of remote sensing systems for satellite-based earth resources surveys. The objectives and special areas of interest of ongoing sensor development experiments are summarized, and the measurement and performance goals of current potential sensor M.V.E. research is discussed.

A74-15785 * Microwave spectrometer on the Nimbus 5 satellite - Meteorological and geophysical data. D. H. Staelin, A. H. Barrett, J. W. Waters (MIT, Cambridge, Mass.), F. T. Bareth, E. J. Johnston, P. W. Rosenkranz (California Institute of Technology, Jet Propulsion Laboratory, Pasadana, Calif.), N. E. Gaut (Environmental Research and Technology, Inc., Lexington, Mass.), and W. B. Lenoir (NASA, Johnson Space Center, Houston, Tex.). Science, vol. 182, Dec. 28, 1973, p. 1339-1341. 7 refs. Contract No. NAS7-100.

The Nimbus 5 microwave spectrometer has been used to measure thermal radiation in five frequency bands between 22.235 and 58.8 gigahertz, and has yielded both the temperature profile and, over ocean, the vapor and liquid water content of the terrestrial atmosphere, even in overcast conditions. Information has also been obtained on geophysical parameters that affect the surface emissivity, such as ice type, sea roughness, and snow cover. The experiment demonstrates the considerable potential of passive microwave sensing of meteorological and geophysical parameters.

(Author)

A74-15800 * Skylab's photographic workhorse. R. Gerlach (NASA, Johnson Space Center, Houston, Tex.). Optical Spectra, vol. 7, Dec. 1973, p. 31, 32.

There are ten Data Acquisition Cameras (DAC) aboard the Skylab workshop, and one additional is aboard each of the three command modules that ferry astronauts to Skylab. These cameras will transport approximately 40,000 feet of 16-mm film at frame rates from time exposures to 24 frames per second (fps). The heart of the 16-mm DAC system is a unique sequence camera. Approximately 80% of the Skylab 16-mm film will be exposed at 2 fps to maximize data acquisition time and remain within spacecraft return weight limitations. Of the approximately 225 accessories, the most unique item is the 400-foot magazine system. F.R.L.

A74-16246 # A new system for recording aircraft attitude. U. Nielsen (Department of the Environment, Ottawa, Canada). *Canadian Aeronautics and Space Journal*, vol. 19, Dec. 1973, p. 525-527.

An airborne, gyro-stabilized system is described that continuously measures and records aircraft or aerial camera pitch and roll angles. The system consists of a gyroscope, sensing units, electronics, display and aerial camera. The longitudinal and lateral tilt angles measured at the gimbals of the gyroscope are binary coded and are recorded on each photographic frame through the secondary optics of the camera. The range of the system is 6.0 deg in any direction, and the resolution is 6 minutes of arc. The system is designed to reduce the need for ground control in calibrating aerial photographs with a scale of about 1:2,000, which are used for forest inventories. (Author)

A74-16249 ERTS Quicklook system at PASS. R. E. Barrington, W. Rolfe (Department of Communications, Communications Research Centre, Ottawa, Canada), J. S. MacDonald, and D. S. Sloan (McDonald, Dettwiler and Associates, Ltd., Canada). *Canadian Aeronautics and Space Journal*, vol. 19, Dec. 1973, p. M-7 to M-10.

The main design and performance features of the Quicklook system at the ERTS ground station at Prince Albert, Saskatchewan, are reviewed. This system uses a high-resolution CRT and photographic-film display and recording setup and is capable of producing immediate black and white images of the earth as seen from the ERTS satellite in two visible and two infrared wavebands. M.V.E.

A74-16281 The aliasing problems in two-dimensional sampled imagery. R. Legault (Michigan, Environmental Research Institute, Ann Arbor, Mich.). In: Perception of displayed information. New York, Plenum Press, 1973, p. 279-312.

A description of the image displayed by a sampled image electrooptical sensor is developed. The aliasing of frequencies at the display is analyzed. Some design considerations for electrooptical sampled image systems are considered which eliminate or minimize the effects of aliasing. One-dimensional sampling is briefly reviewed, and an analytic representation of two-dimensional image sampling is given. Best sampling lattices are discussed. F.R.L.

A74-17199 [#] Multispectral scanning studies in the fields of land and water use by a ground-aircraft-satellite measurement system (Multispektrale Scanner Untersuchungen auf den Gebieten Landwirtschaft und Wasserwirtschaft durch ein Boden-Flugzeug-Erdsatellitenmessystem). M. Sartori (SPACETEC GmbH, Vienna, Austria). Österreichische Gesellschaft für Weltraumforschung und Flugkörpertechnik and Deutsche Gesellschaft für Luft- und Raumfahrt, Gemeinsame Jahrestagung, 6th, Innsbruck, Austria, Sept. 24-28, 1973; DGLR Paper 73-098. 16 p. In German.

A74-17244 * The earth resources technology satellite -Photographic facility quality control program. R. M. Shaffer (General Electric Co., Space Div., Philadelphia, Pa.; NASA, Goddard Space Flight Center, Greenbelt, Md.). *Image Technology*, vof. 15, Apr.-July 1973, p. 18-23. Contract No. NAS5-11529.

A detailed description is given of the quality control program used in the photographic laboratory of the NASA-ERTS Ground Data Handling System. The product response variables measured include tone reproduction, resolution, and low spatial frequency noise. In addition to product response variables, certain performance parameters of the laboratory printers and processors are frequently measured in order to produce consistent duplications of archival photography. A description is given of the operation and use of a densitometer/computer interface which is used to calculate three tone reproduction response variables - film speed, average gradient, and base plus fog density. This procedure eliminates the need for any hand plotting of D log E curves to manually determine response variables. T.M.

A74-17520 The Skylark earth-observation platform. J. K. Abbott and R. J. Jude (Royal Aircraft Establishment, Space Dept., Farnborough, Hants., England). (British Interplanetary Society, Earth Observation Satellites Symposium, University College, London, England, Apr. 10-12, 1972.) British Interplanetary Society, Journal, vol. 27, Jan, 1974, p. 10-13,

Two types of payload have received particular consideration for use in Skylark namely arrays of cameras and linescan equipment. Both will be discussed briefly in this paper but only cameras have actually been used to date. The characteristics of an attitude control system for payloads to be used for earth observation and launched by the Skylark rocket are described. (Author)

A74-17521 # The earth resource Skylark - A progress report. B. S. E. Beattie (British Aircraft Corp., Bristol, England). (British Interplanetary Society, Earth Observation Satellites Symposium, University College, London, England, Apr. 10-12, 1973.) British Interplanetary Society, Journal, vol. 27, Jan, 1974, p. 14-17.

The current status and achievements of the Skylark rocket development program, initiated in early 1971, are reviewed. The trials program is summarized in tabular form, showing the first flight in 1972, followed by trials in Argentina a year later. The principal earth resource data obtained in these flights are examined. V.P.

A74-17522 # Digitised analysis of Skylark rocket imagery. E. S. O. Jones and N. D. E. Custance (Bedford College, London, England). (British Interplanetary Society, Earth Observation Satellites Symposium, University College, London, England, Apr. 10-12, 1973.) British Interplanetary Society, Journal, vol. 27, Jan. 1974, p. 18-22.

Cluster analysis techniques are applied to rocket imagery of a cultivated area in the Ceduna region of Australia. Considerable improvements in the classification are obtained by the implementation of a hybrid image space/measurement space clustering routine. The technique is seen as a means of creating discriminant criteria for bulk image analysis. (Author)

A74-17567 Feature selection via an upper bound /to any degree tightness/ on probability of misclassification. C. R. Hallum (Loyola University, New Orleans, La.). In: Machine processing of remotely sensed data; Proceedings of the Conference, West

08 INSTRUMENTATION AND SENSORS

Lafayette, Ind., October 16-18, 1973. New York, Institute of Electrical and Electronics Engineers, Inc., 1973, p. 38/13 to 38-26, 10 refs.

Currently, many techniques exist for feature selection purposes which are related (in an indeterminable way) to the probability of misclassification. In this paper, a procedure is presented which yields an upper bound (to any degree of tightness) on the probability of misclassification in sample Gaussian maximum likelihood classification between each pair of categories in p-dimensional space. The technique permits features to be selected so that the optimal q (q not greater, than p) features have the property that no other subset of q features yield a smaller value to the upper bound on the probability of misclassification. A computer-assessible transformation is utilized which permits a multiple integral over the misclassification region in p-dimensional space to be approximated, to any degree of accuracy, by the product of p iterated integrals, each over univariate space, and each of which may be obtained by a simple table-look-up procedure. T.M.

A74-17571 Remote wind profile measurement at optical frequencies using a spectral density approach. J. E. Nuwer, J. Smith, F. J. Taylor (Texas, University, El Paso, Tex.), and T. H. Pries (U.S. Army, Atmospheric Sciences Laboratory, White Sands Missile Range, N. Mex.). In: Machine processing of remotely sensed data; Proceedings of the Conference, West Lafayette, Ind., October 16-18, 1973. New York, Institute of Electrical and Electronics Engineers, Inc., 1973, p. 4A-1 to 4A-13. 11 refs.

The spectral properties of the intensity of a light beam, propagated in a turbulent atmosphere in the presence of wind shears, are studied. The theory of light propagation in a turbulent media is presented. Special attention is given to developing the theoretical characteristics of a spherical wave. These theoretical relations are numerically analyzed. The analysis indicate that the problem of remotely measuring winds can be automated. Several machine techniques are offered to accomplish this task. (Author)

A74-17577 * Estimation of proportions of objects and determination of training sample-size in a remote sensing application. R. S. Chhikara and P. L. Odell (Texas, University, Dallas, Tex.). In: Machine processing of remotely sensed data; Proceedings of the Conference, West Lafayette, Ind., October 16-18, 1973.

New York, Institute of Electrical and Electronics Engineers, Inc., 1973, p. 48-16 to 48-24. Contract No. NAS9-12775.

A multichannel scanning device may fail to observe objects because of obstructions blocking the view, or different categories of objects may make up a resolution element giving rise to a single observation. Ground truth will be required on any such categories of objects in order to estimate their expected proportions associated with various classes represented in the remote sensing data. Considering the classes to be distributed as multivariate normal with different mean vectors and common covariance, maximum likelihood estimates are given for the expected proportions of objects associated with different classes, using the Bayes procedure for classification of individuals obtained from these classes. An approximate solution for simultaneous confidence intervals on these proportions is given, and thereby- a sample-size needed to achieve a desired amount of accuracy for the estimates is determined. T.M.

A74-17580 * Multivariate interactive digital analysis system /MIDAS/ - A new fast multispectral recognition system. F. Kriegler, R. Marshall, S. Lampert, M. Gordon, C. Cornell, and R. Kistler (Environmental Research Institute of Michigan, Ann Arbor, Mich.). In: Machine processing of remotely sensed data; Proceedings of the Conference, West Lafayette, Ind., October 16-18, 1973.

New York, Institute of Electrical and Electronics Engineers, Inc., 1973, p. 4B-51 to 4B-64. Contract No. NAS1-11979.

۰.

The MIDAS system is a prototype, multiple-pipeline digital processor mechanizing the multivariate-Gaussian, maximumlikelihood decision algorithmoperating at 200,000 pixels/second. It incorporates displays and film printer equipment under control of a general purpose midi-computer and possesses sufficient flexibility that operational versions of the equipment may be subsequently specified as subsets of the system. T.M.

A74-17976 National Telecommunications Conference, Atlanta, Ga., November 26-28, 1973, Conference Record. Volumes 1 & 2. Conference sponsored by the Institute of Electrical and Electronics Engineers. New York, Institute of Electrical and Electronics Engineers, Inc., 1973. Vol. 1, 498 p.; vol. 2, 514 p. Price of two volumes, members, \$18.75; nonmembers, \$25.

Recent developments in communication systems theory and hardware are described in papers dealing with the general topics of data entry and display terminals, control of communications networks, industry standards, applications of digital filtering, remote sensing systems, switching technology, computer communications, electronic components for space technology, forward acting error control codes, semiconductor devices for microwave and millimeter wavelengths, timing and synchronization problems, space-based navigation systems, voice processing for narrow-band channels, high bit rate technology, domestic communications satellites, new developments in signal design, transmission technology, and new LS1 devices.

T.M.

A74-17986 Data acquisition for a remote sensing field measurement program. J. C. Harlan, C. A. Morgan, and R. W. Newton (Lockheed Electronics Co., Inc., Houston, Tex.). In: National Telecommunications Conference, Atlanta, Ga., November 26-28, 1973, Conference Record. Volume 1.

New York, Institute of Electrical and Electronics Engineers, Inc., 1973, p. 98-1 to 98-8.

Field-data acquisition equipment is discussed that represents a self-contained, ground-based mobile system designed and used for remote-sensing applications research. The system consists of: (1) two main sensors; (2) their electronics and computerized data systems; (3) a data van from which the sensors are operated; (4) a flat-bed truck with a 75 foot articulated arm serving as the sensor platform; and (5) a 25-kW electrical power generator. The sensors and their computerized data systems allow large amounts of data to be collected in short periods of field work. M.V.E.

A74-17987 # Applications of real-time processing to remote sensing. W. T. Mayo, Jr.; J. W. Rouse, Jr., and J. A. Schell (Texas A & M University, College Station, Tex.). In: National Telecommunications Conference, Atlanta, Ga., November 26-28, 1973, Conference Record. Volume 1. New York, Institute of Electrical and Electronics Engineers, Inc., 1973, p. 9D-1 to 9D-5. 8 refs. U.S. Department of Transportation Contract No. CG-34017-A; Contracts No. N60921-72-C-0076; No. F40600-73-C-0003.

This paper describes three remote sensing systems which use real-time data processing customized to the required user action. The applications to be discussed consist of real-time air turbulence parameter determination with laser Doppler velocimeter measurements; real-time Arctic ice classification from Doppler radar return; and real-time detection and monitoring of oil spills with a lidar polarimeter system. In each case, the significant features which allow the systems to be useful are the simplicity and speed of the special purpose data processing scheme which has been determined from specific data product requirements. (Author)

A74-18658 * # The role of man in conducting earth resources observations from space. P. J. Weitz (NASA, Johnson Space Center, Houston, Tex.). American Institute of Aeronautics and Astronautics, Annual Meeting and Technical Display, 10th, Washington, D.C., Jan. 28-30, 1974, Paper 74-250. 4 p. Members, S1.50; nonmembers, S2.00.

The experience gained from the Skylab Earth Resources Experiment Package indicates that future equipment should be designed to facilitate on-orbit maintenance. Man should also be used to achieve selective data gathering, thus reducing the total requirements for data handling and analysis. This should require onboard displays of selected sensor signals for real-time analysis. M.V.E.

A74-18903 = GEOS, ESRO's first geostationary satellite. F. Erbslöh. Dornier-Post (English Edition), no. 4, 1973, p. 14, 15.

In its fixed position in relation to the earth, GEOS will be an ideal measuring platform for the study of variable magnetic and electric fields in the low frequency range. Inductive effects between the magnetosphere and the ionosphere are to be studied. The main criteria for the satellite's mission are considered, giving attention to an inversion maneuver designed to minimize stray electromagnetic fields. The launch of the satellite is scheduled for August 1976. G.R.

N74-10385# Plessey Co., Ltd., Havant (England). Electronics.

MULTISPECTRAL SCANNING SYSTEMS AND THEIR POTENTIAL APPLICATION TO EARTH RESOURCE SUR-VEYS: VOLUME 6: SUMMARY Jun. 1973 215 p

(Contract ESTEC-1673/72-EL)

(ERL/R-248; ESRO-CR(P)-236) Avail: NTIS HC \$12.75

This volume summarizes the first four technical volumes of the series together with the applications recommendations. Various processes are considered affecting the interaction of radiation and matter that give rise to useful information about the surface of the earth, the methods of sensing this information, the properties of specific materials of interest, the processing of the data acquired by an MSS system, and the applications to which such a system may be applied. The report is structured so that, in the main, direct reference can be made back to the previous volumes of the series for more detailed information. For vol. 1, see N73-22403; vol. 2, N73-22404; vol 3, N73-30356; vol. 4, N73-28450; vol 5, N73-32301; and vol. n N73-32229

N74-10405# Goodyear Aerospace Corp., Litchfield Park, Ariz. BASE PLANT CORRELATOR Final Technical Report, 8 May 1971 - 21 Dec. 1972

Roy H. Ogburn 9 Feb. 1973 94 p refs

(Contract DAAK02-71-C-0113)

(AD-759512; GERA-1900; ETL-CR-73-3} Avail: NTIS CSCL 08/2

The Base Plant Correlator provides the capability of processing the phase histories of side-looking interferometric coherent redars. The coherent optical system of the Base Plant Correlator provides the capability of processing a single channel of radar data in the tilted plane mode, or simultaneously processing one high-resolution channel and the corresponding interferometric channel in the dual-channel mode. Correlator performance during the final acceptance tests are described. (Author Modified Abstract) GRA

N74-10418*# Fairchild Space and Defense Systems, Syosset, N.Y. Solid State Imaging Systems Section. SOLID STATE HIGH RESOLUTION MULTI-SPECTRAL IMAGER CCD TEST PHASE Final Report, 15 Dec. 1971 -30 Apr. 1973 1 May 1973 129 p (Contract NAS5-21597) (NASA-CR-132833; ED-AX-12) Avail: NTIS HC \$8.50 CSCL 148 The program consisted of measuring the performance characteristics of charge coupled linear imaging devices, and a study defining a multispectral imaging system employing advanced solid state photodetection techniques. Author

N74-10420*# National Aeronautics and Space Administration. Langley Research Center. Langley Station, Va. AUTOMATIC FOCUS CONTROL FOR FACSIMILE CAMERAS

Patent Application Archibald R. Sinclair, Ernest E. Burcher, and Stephen J. Kätzberg, inventors (to NASA) Filed 15 Oct. 1973 12 p

(NASA-Case-LAR-11213-1; US-Patent-Appl-SN-406715) Avail: NTIS HC \$3:00 CSCL 14E

A movable stage contains two photodetectors for focusing, as well as an imaging sensor. The imaging sensor produces the video data in the fashion standard to fassimile cameras. The two photodetectors are placed with one closer to the lens of the facsimile camera than the imaging sensor and with the other farther away. The movable stage is coupled to a linear motor which is driven from an error signal generated by the electronics. In order to insure that the electrical signals at the output of the two photodetectors and the imaging sensor are in phase, electrical delays are connected to the outputs of the two NASA

N74-10792*# National Aeronautics and Space Administration. Marshall Space Flight Center, Huntsville, Ala. ATM C AND D PANEL/EREP COOLING SYSTEM CONTAM-INATION PROBLEM

James G, Williamson Oct. 1973 43 p refs

(NASA-TM-X-64788) Avail: NTIS HC \$4.25 CSCL 228

This report presents the history of a preflight contamination problem that occurred in the ATM C and D panel/EREP cooling system on the Skylab, the studies that were made to determine the cause of the problem, and corrective actions that were made prior to lift-off. The results of all the observations, analyses and laboratory testing indicated that the contamination came from one or more of the EREP tape recorder coldplates and was caused by some abnormal electrolytic action, either during bench testing or in the spacecraft. Studies indicate that no such electrolytic action is likely to occur under normal operating conditions. Author

N74-10813# National Environmental Satellite Service, Washington, D.C.

OPERATIONAL PRODUCTS FROM ITOS SCANNING RADIOMETER DATA

Edward F. Contan. comp. Oct. 1973 61 p refs (NOAA-TM-NESS-52) Avail: NTIS HC \$5.25

A manual is presented for the potential user of processed data obtained from the ITOS scanning radiometers. The intent has been to convey primary information in the main text so as to provide an overview for the customer whether his mission be oriented toward operations or Tesearch. With this in mind, an attempt is made to minimize the use of specialized phraseology. It is to be expected that a potential user may thereby assess the potential value of the information for his mission even though his familiarity with specacraft operations or automatic data processing may be limited. Specifically, insight may be gained as to earth location accuracy, precision and stability of celibrated data, areal extent, and time wise availability of products. Author

N74-11147[#] Arizona Univ., Tucson. EVALUATION OF ERTS-1 IMAGE SENSOR SPATIAL REBOLUTION IN PHOTOGRAPHIC FORM Progress Report, 1 Sep. - 1 Nov. 1973 P. N. Slater, Principal Investigator, R. L. Antos, and R. A. Schowangerdt Nov. 1973 2 p ERTS (Contract NASS-21849) (E74-10006; NASA-CR-135847; PR-7) Avail: NTIS HC \$3.00 CSCL 14E N74-11219# World Meteorological Organization, Geneva (Switzerland).

MEANS OF ACQUISITION AND COMMUNICATION OF OCEAN DATA, VOLUME 2: SURFACE, SUB-SURFACE AND UPPER-AIR OBSERVATIONS

1973 619 p rafs Partly in ENGLISH, FRENCH, and SPANISH Proc. of the WMO Tech. Conf., Tokyo, 2-7 Oct. 1972

(WM0-350; MSA-7-Vol-2) Avail: NTIS HC \$33.00; WMO, Geneva

The contributions to the WMO conference are presented in two themes: surface and sub-surface observations, and upper-air observations. The first section includes papers on ocean data acquisition systems; status of buoy development; and see surface temperature measurement. The second section covers methods of making upper air observations, which are balloon and radiosonde techniques.

N74-11235 Meteorological Office (Gt. Brit.). OFFSHORE TELEMETERING BUOY FOR REAL-TIME MONITORING OF SENSOR PERFORMANCE

M. J. Blackwell and K. J. T. Sands /n WMO Means of Acquisition and Commun. of Ocean Data, Vol. 2 1973 p 199-201

The long-term program of development and evaluation leading ultimately to the emergence of an economic medium-capability buoy for operational service in the North Sea and North Atlantic is discussed. The measurements (temperature, humidity, wind, pressure) to be made by the sensors are outlined and the sea trails during 1972 are discussed. The telemetry link to provide real-time monitoring of the results is described. ESRO

N74-11238 Centre National pour l'Exploitation des Ocenas, Paris (France)...

FRENCH EXPERIMENTS WITH BUOYS [EXPERIENCES FRANCAISES DE BOUEES]

M. Vitureau In WMO Means of Acquisition and Commun. of Ocean Data, Vol. 2: 1973 p 202-207 In FRENCH

The French experience gained by theoretical and experimental results with buoys is discussed. The buoys themselves and the location are described. Cooperation with the Eole satellite program, in which the satellites that normally interrogate balloons will also interrogate the buoys, is discussed. Conclusions derived from the various experiments are drawn. ESRO

N74-11237 World Meteorological Organization, Geneva (Switzerland).

AN AUTOMATIC LIGHT BUOY [UNE BOUEE AUTOMA-TIQUE LEGERE]

M. Martineis and M. Turriere *4n its* Means of Acquisition and Commun. of Ocean Date, Vol. 2 1973 p 208-215 In FRENCH

The experiments and results obtained with light buoys in various locations are described. The general conception of the buoy is discussed, as well as the sensors, mooring, and radio telemetry links. The use of the buoy for acquisition of oceanographic and meteorological data is discussed. ESRO

N74-11239 Japan Meteorological Agency, Tokyo. Meteorological Research Inst.

MARINE METEOROLOGICAL BUOYS OF THE JAPAN METEOROLOGICAL AGENCY

Y. Kawano /n WMO Means of Acquisition and Commun. of Ocean Data, Vol.-2 1973 p 244-229

The experience gained by deployment and operation of meteorological buoys in the Japan Sea is discussed, together with the important engineering and environmental data obtained. The specifications and performance of the buoys are tabulated and the types of sensors outlined.

N74-11240* Washington Univ., Seattle. Lab. of Applied Physics,

THE ARCTIC DATA BUOY. A SYSTEM FOR ENVIRONMEN-TAL MONITORING IN THE ARCTIC

D. P. Haugen and E. G. Kerut (Nati. Data Buoy Center) In WMO Means of Acquisition and Commun. of Ocean Data, Vol. 2 1973 p 230-241 refs Sponsored jointly by Naval Oceanog. Office, NSF, and Naval Arctic Res. Lab.

(Contract NAS8-26886)

An automated data buoy system for environmental monitoring in the Arctic was developed. The buoy is designed to operate for a minimum of 1 year providing position and environmental data through polar-orbiting satellite telecommunications. It can be deployed by a two or three man crew using a small aircraft. It is capable of operating in both free-floating and frozen-in situations. An experimental unit successfully completed a 5-month test at Fletcher's Ice Island (T-3) during the winter of 1971-72 and six units were deployed in the Arctic during the spring of 1972. Results to data have demonstrated the utility of the basic design, the effectiveness of the satellite communications, and the feasibility of deploying and operating a large array of such buoy systems in the Arctic Ocean.

N74-11241 Washington Univ., Seattle. ARCTIC DATA BUOYS AND AIDJEX P. Martin In WMO Means of Acquisition and Commun. of Ocean Data, Vol. 2 ~1973 p 242-249 refs

The effect of the Arctic Ocean on the earth's weather system is discussed. In an attempt to learn more of the ice environment, the Arctic Ice Dynamics Joint Experiment (AIDJEX) was set up, and its present and future plans especially for Arctic date buoys are discussed. ESRO

N74-11251 Westinghouse Electric Corp., Annapolis, Md. Oceanic Div.

NATIONAL DATA BUOY SENSOR SYSTEM

G. A. Gilmour and R. H. Cassis /n WMO Means of Acquisition and Commun. of Ocean Data; Vel. 2 1973 p 365-377

The engineering experimental phase (EEP) buoy of the U.S. National Data Buoy program is described. The overall purposes of the buoy - measurement of oceanographic and meteorological parameters - are described and the parameters themselves noted. The buoy system description is given together with an analysis of features and new technology. Typical modes of operation are included.

N74-11259 Ministry of Posts and Telecommunications, Tokyo (Japan). Radio Research Labs,

AN ANALOG RECEPTION OF THE SSCC PICTURES

O. Ryuguji and H. Tanaka /r WMQ Means of Acquisition and Commun. of Ocean Date, Vol. 2 1973 p 492-498

A description of the ATS 1 spacecraft and the spin scancloud camera (SSCC) which can take high resolution pictures for synchronous altitude over the Pacific Ocean is given. The characteristics of the communication system are noted and the design of the SSCC signal processing system discussed together with analog to digital conversion of the SSCC signal.

ESRO

N74-11260 Equipment Development Lab., Silver Spring, Md. NEXAIR: DEVELOPMENT OF A NEW UPPER-AIR SOUND-ING SYSTEM

J. Lovkay, Jr. and R. H. Waters In WMO Means of Acquisition and Commun. of Ocean Data, Vol. 2 1973 p 499-547 refs

The background to the setting up of NEXAIR (next genera-

OR INSTRUMENTATION AND SENSORS

tion upper-air system) is reviewed and the system requirements and operating characteristics are given. The two basic parts, the flight and ground subsystems are discussed in detail and the various elements such as balloon, temperature and pressure sensors, telemetry and processing systems, described, While the design and development of NEXAIR are not yet complete, certain results are presented and cost estimates are given. ESRO

N74-11276# Lowell Technological Inst. Research Foundation, Masa

DATA ACQUISITION AND RETRIEVAL SYSTEM FOR A **GEODETIC RANGEFINDER Final Report, 1 Jun. 1972 -**31 May 1973

Sumner Ackerman Jun. 1973 51 p refs

(Contract F19628-72-C-0328; AF Proj. 7600)

(AD-766460; LTIRF-359/ACK; AFCRL-TR-73-0401) Avail: NTIS CSCL 08/5

An instrument has been developed to measure, digitalize and store the amplitudes of signal pulses from an optical rangefinder. The pulses may be as short as 5 x 10 to the minus 9th power seconds in duration, 12 x 10 to the minus 6th power seconds or more apart, and may have peak values from 20 to 2.400 millivolts. These pulse amplitude measurements, and the related range-time interval and fiducial time data, are retrieved on paper tape. Format characters are inserted so that the TTY printout is in a convenient form for study or editing. This equipment is expected to reduce the preprocessing of geodetic range information accumulated during the orbital pass of a geodetic satellite from one man-week to three or four man-hours. The use of a D17B (Minuteman) computer for data processing and retrieval tasks at the AFCRL geodetic rangefinder station was studied. It was determined that this computer is not well suited to these applications. Author (GRA)

N74-11287*# National Aeronautics and Space Administration. Goddard Space Flight Center, Greenbelt, Md. ADVANCED SCANNERS AND IMAGING SYSTEMS FOR

EARTH OBSERVATIONS

Washington 1973 620 p refs

(NASA-SP-335) Avail: NTIS MF \$1.45; SOD HC \$3.90 CSCL 14R

Assessments of present and future sensors and sensor related technology are reported along with a description of user needs and applications. Five areas are outlined: (1) electromechanical scanners, (2) self-scanned solid state sensors, (3) electron beam imagers, (4) sensor related technology, and (5) user applications. Recommendations, charts, system designs, technical approaches, and bibliographies are included for each area. KMM

N74-11290*# TRW Systems Group, Redondo Beach, Calif. DEVELOPMENT AND FLIGHT TEST OF THE MULTICHAN-**NEL OCEAN COLAR SENSOR (MOCS)** Final Report

P. G. White, K. R. Jenkin, R. C. Ramsey, and M. Sorkin Washington NASA Oct. 1973 174 p refs (Contract NAS1-10908)

(NASA-CR-2311) Avail: NTIS HC \$4.75 CSCL 148

As part of the Advanced Applications Flight Experiments (AAFE) Program, an imaging spectroradiometer known as MOCS (Multichannel Ocean Color Sensor) was designed, developed and flight tested. This unique instrument was flown on the NASA Conveir 990 over various water bodies. The development program, the flight tests, and data analysis are presented. Computer routines developed specifically for reducing MOCS data are also discussed. Author

N74-11524# Houston Univ., Tex. Dept. of Electrical Engineerina

RESEARCH PROGRAMS IN ELECTRO-OPTICS AND OPTICAL COMMUNICATIONS Annual Summary Report, Sep. 1972 - Sep. 1973

Richard C. Simpson 1 Sep.-1973 8 p

(Contract N00014-72-C-0085)

(AD-766957) Avail: NTIS CSCL 20/6

The report mentions research programs in the use of optical techniques in such diverse areas as biomedical science, health care digital communication, and remote sensing, GRA

N74-12903# Cambridge Consultants Ltd. (England). A STUDY ON PROCESSING EQUIPMENT FOR LARGE ARRAYS

Malcolm H. Ross and Bohdan M. Watrasiewicz 28 Jun. 1973 108 p refs

(Contract ESOC-464/72-AR)

(ESRO-CR(P)-306) Avail: NTIS HC \$7.50

Alternatives to earth image array processing by general purpose digital computers are presented and explained. The emphasis is on optical processing techniques, although the use of special purpose electronic hardware as auxiliary processors to general purpose computers is also included. In particular, materials for real time optical processing are described, and the principles of digital-optical processing are investigated. Author (ESBO)

(N74-13053*# Kansas Univ. Center for Research, Inc., Lawrence. DETECTION OF MOISTURE AND MOISTURE RELATED PHENOMENA FROM SKYLAB: INVESTIGATIONS IN PROGRESS SL2 AND SL3

Joe R. Eagleman, Ernest C. Pogge, and Richard K. Moore, Principal Investigators [1973] 3 p EREP (Contract NAS9-13273) (E74-10126: NASA-CR-136171) Avail: NTIS HC \$3.00 CSCL 08M

N74-13065*# Environmental Research and Technology, Inc., Lexington, Mass.

EXPERIMENTAL EVALUATION OF ATMOSPHERIC EF-FECTS ON RADIOMETRIC MEASUREMENT USING THE EREP OF SKYLAB Quarterly Progress Report, 7 Aug. - 7 Nov. 1073

David T. Chang, Principal Investigator 19 Dec. 1973 2 p (Contract NAS9-13343) (E74-10139; NASA-CR-136184; P-410-2; QPR-2) Avail: NTIS HC \$3.00 CSCL 05B

N74-13068*# City Coll. of the City of New York. Inst. of Oceanooraphy.

A JOINT METEOROLOGICAL OCEANOGRAPHIC AND SENSOR EVALUATION PROGRAM FOR EXPERIMENT \$193 ON SKYLAB Monthly Plans and Progress Report, 14 Nov. -15 Dec. 1973

Willard J. Pierson, R. K. Moore, and E. P. McClain, Principal Investigators 15 Dec. 1973 3 p EREP (Contract NAS9-13642)

(E74-10142; NASA-CR-136187) Avail: NTIS HC \$3.00 CSCL 14R

N74-13103# Research Inst. of National Defence, Stockholm (Sweden)

CONFERENCES ON REMOTE SENSING AND USA

F. Eklund and H. Ottersten Oct. 1971 56 p refs Symp. on Remote Sensing of the Atmosphere from Aircraft, held at Denver. 28-30 Apr. 1970; 7th Intern. Symp. on Remote Sensing of Environment, held at Ann Arbor, Mich., 17-21 May 1971; and Conf. on Propagation Limitations in Remote Sensing, held at Colorado Springs, 21-25 Jun. 1971

(FOA-3-C-3689-E1) Avail: NTIS HC'\$5.00

Comments are reported concerning three conferences on remote sensing. These conferences are (1) symposium on remote sensing of the atmosphere from aircraft, (2) seventh international symposium on remote sensing of the environment, and (3) propagation limitations in remote sensing. F.O.S. N74-13154# Communications Research Centre, Ottawa (Ontario)

RADIO-FREQUENCY RADIOMETRY AS A REMOTE SENSING TECHNIQUE IN MARITIME RECONNAISSANCE AND MARINE SCIENCES IN A NORTHERN ENVIRON-MENT

A. W. Adey and G. N. Reed. Sep. 1973 22 p. refs (CRC-TN-660) Avail: NTIS HC \$3.25

The application of the RF radiometry technique to the general maritime reconnaissance and marine sciences role in the Canadian North is discussed. Results of tests carried out with a helicopterborne, multichannel, UHF radiometer in August 1972 in the Hudson Strait and Labrador Coast areas are included. Radiation dete were obtained during flights over ships, ocean and fresh water, pack ice, icebergs, glaciers and land features. These initial results were encouraging in demonstrating the potential of the technique, not only in direct support of maritime operations through aiding in detection and identification of features of interest, but with possible application in areas such as hydrology and Author alaciology.

N74-13161# Research Inst. of National Defence. Stockholm (Sweden).

ABSTRACTS FROM A STUDY VISIT TO SWITZERLAND [BAMMANFATTNING AV STUDIERESA TILL SCHWEIZ] Torleiv Orhaug Mar. 1972 13 p In SWEDISH; partly in ENGLISH

(FOA-2-C-2530-M7) Avail: NTIS 'HC \$3.00

Impressions from a visit to Switzerland are reported. The visit comprised attendance at the group meeting within the (International Geophysical Union) for the preparation of a report on remote sensing, and also a visit to the University in Bern for studying observations made in microwave radiometry. Author

N74-13951*# Texes A&M Univ., College Station. REMOTE SENSING CENTER Technical Activity Summery, Sep. 1972 - Sep. 1973 Dec. 1973 108 p refs (Grant NGL-44-001-001) (NASA-CR-136529; RSC-06) Avait: NTIS HC \$7.50 CSCL 148

The applications are reported of new remote sensing techniques for earth resources surveys and environmental monitoring. Applications discussed include: vegetation systems, environmental monitoring, and plant protection. Data processing systems are described. FOS

N74-14014* California Univ., Davis. Dept. of Agricultural Engineering

INVESTIGATION OF ATMOSPHERIC EFFECTS IN IMAGE TRANSFER

Robert N. Colwell, K. L. Coulson, Principal Investigators, and R. L. Wairaven In its An Integrated Study of Earth Resources in the State of California Using Remote Sensing Techniques 30 Jun. 1973 26 p Original contains color illustration. ERTS

CSCL 04A

N74-14016"# TRW Systems Group, Redondo Beach, Calif. EVALUATION OF DIGITAL CORRECTION TECHNIQUES FOR ERTS IMAGES Bimonthly Progress Report, Nov. - Dec. 1973

J. E. Taber, Principal Investigator and S. S. Rifman 3 Jan. 1974 3 p ref ERTS (Contract NAS5-21814)

(E74-10148; NASA-CR-136207) Avail: NTIS HC \$3.00 CSCL 058

N74-14031*# Boeing Co., Kent, Wash, QUANTITATIVE DETERMINATION OF STRATOSPHERIC AEROSOL CHARACTERISTICS Monthly Report, Oct. 1973 David L. Tingey, Principal Investigator Oct. 1973 1 p EREP. (Contract NAS9-13303) (E74-10163; NASA-CR-136290) Avail: NTIS HC \$3.00 CSCL

04.8

N74-14044*# Long Island Univ., Greenvale, N.Y. Science Engineering Research Group.

IN SITU SPECTRORADIOMETRIC CALIBRATION OF EREP IMAGERY AND OCEANOGRAPHY OF BLOCK ISLAND SOUND Monthly Progress Report, Dec. 1973 Edward Yost, Principal Investigator 20 Dec. 1973 3 p EREP

(Contract NAS9-13308) (E74-10177: NASA-CR-136306) Avail: NTIS HC \$3.00 CSCI

08.1

N74-14053*# Stanford Univ., Calif. Remote Sensing Lab. MULTISPECTRAL SIGNATURES IN RELATION TO GROUND CONTROL SIGNATURE USING NESTED SAMPLING APPROACH Progress Report, 4 Nov. 1973 - 3 Jan. 1974 R. J. P. Lyon and F. R. Honey, Principal Investigators 3 Jan. 1974 24 p ref ERTS

(Contract NAS5-21884)

(E74-10189: NASA-CR-136328) Avail: NTIS HC \$3.25 CSCL 058

The author has identified the following significant results. Principal effort has been on the development of a PDP-10 software package to read the CCT tapes more cheaply and rapidly. This is 90% completed and debugged. A shade print example of Treasure Island is provided. Stanford area was overflown with the U-2 as an add-on photographic mission to help fill in record-geps in ERTS-1 overpess which was clouded out.

N74-14054*# Environmental Research Inst. of Michigan, Ann Arbor

DETERMINATION OF THE EARTH'S AEROSOL ALBEDO USING SKYLAB DATA Quarterly Report, 1 Sep. - 1 Dec. 1973

Robert E. Turner, Principal Investigator 3 Jan. 1974 2 p EREP

(Contract NAS9-13279)

(E74-10190; NASA-CR-136329; ERIM-102200-7-1 0R-3) Avail: NTIS HC \$3.00 CSCL 04A

N74-14089* Wisconsin Univ., Madison. Dept. of Civil and Environmental Engineering.

BASIC PRINCIPLES OF REMOTE SENSING

James L. Clapp In Mich. State Univ. Proc. of the Conf. on Pract. Appl. of Remote. Sensing May 1973 p 3-6 refs

CSCL 088

Forty-eight selected bibliographic references dealing with the remote sensing of the environment are given. Emphasis was placed on data that deal with fundamental aspects and principles of the technique. E H W

N74-14070* Wisconsin Univ., Madison. Dept. of Civil and Environmental Engineering.

CHARACTERISTICS OF REMOTE SENSING SYSTEMS

Ralph W. Kiefer In Mich. State Univ. Proc. of the Conf. on Pract. Appl. of Remote Sensing May 1973 p 7-8

CSCL 14E

The characteristics of photographic, thermal and multispectral scanners, radar, and ERTS satellite remote sensing systems are discussed. E.H.W.

N74-14074* Daedalus Enterprises, Inc., Ann Arbor, Mich. **REVIEW OF OPERATIONAL APPLICATIONS OF INFRARED** AND MULTISPECTRAL SCANNERS

Thomas R. Ory In Mich. State Univ. Proc. of the Conf. on Pract. Appl. of Remote Sensing May 1973 p 36-39

CSCL 14B

A review was made of infrared and multispectral scanners. Operating principles, sensitivity, and costs are discussed E.H.W.

N74-14270*# Kansas Univ. Center for Research, Inc., Law-

A THEORY OF MICROWAVE APPARENT TEMPERATURE OVER THE OCEAN

S. T. Wu and A. K. Fung Washington NASA Nov. 1973. 151 p. refs

(Contract NAS1-10048)

(NASA-CR-2329; TR-186-7) Avail: NTIS HC \$4.75 CSCL 048

In the microwave region combined active (scatterometer) and passive (radiometer) remote sensors over the ocean show promise of providing surface wind speeds and weather information to the oceanographer and meteorologist. This has aroused great interest in the investigation of the scattering of waves from the sea surface. A composite surface scattering theory is investigated. The two-scale scattering theory proposed by Semyonov was specifically extended to compute the emmision and scattering characteristics of ocean surfaces. The effects of clouds and rain on the radiometer and scatterometer observations are also investigated using horizontally stratified model atmospheres with rough sea surfaces underneath. Various cloud and rain models proposed by meteorologist were employed to determine the rise in the microwave temperature when viewing downward through these model atmospheres. For heavy rain-fall rates the effects of scattering on the radiative transfer process are included.

Author

N74-14386*# National Aeronautics and Space Administration. Lyndon B. Johnson Space Center, Houston, Tex.

PEFORMANCE EVALUATION OF A PASSIVE MICROWAVE IMAGING SYSTEM

William E. McAllum Nov. 1973 30 p refs

(NASA-TM-X-58109; JSC-08656) Avail: NTIS HC \$3.50 CSCL 148

A test program was conducted to evaluate the passive microwave imaging system for possible application in the NASA Earth Resources Program. In addition to test data analysis, the report gives a brief description of the radiometer, its software, and the ground support equipment. The microwave image quality is adequate for remote sensing applications studies. Instrument problems are described, and suggestions are given for possible improvements and potential applications. Author

N74-15035*# Science and Technology Agency, Tokyo (Japan). APPLICATION OF ERTS DATA TO THE DETECTION OF THIN CIRRUS AND CLEAN AIR TURBULENCE Progress Report, Jul. 1972 - Aug. 1973

Kiyoshi Tsuchiya, Principal Investigator Oct. 1973 4 p Presented at ERTS Symp., Greenbelt, Md., 5-9 Mar. 1973 Sponsored by NASA ERTS

(E74-10230; NASA-CR-136493) Avail: NTIS HC \$3.00 CSCL 04B

The author has identified the following significant results. The feasibility of detecting a thin cirrus and clear air turbulence from ERTS-1 MSS data is explored. The result of analyses indicates that a thin cirrus not shown in a conventional meteorological satellite picture can be revealed in ERTS-1 MSS pictures. Is also found that the core of jet stream can be located with high accuracy from ERTS-1 pictures and the possible area of clear air turbulence can be predicted if the data of the quality of ERTS-1 data are available in real time.

N74-15038*# City Coll. of the City of New York. Univ. Inst. of Oceanography.

A JOINT METEOROLOGICAL. OCEANOGRAPHIC AND SENSOR EVALUATION PROGRAM FOR EXPERIMENT S193 ON SKYLAB Monthly Plans and Progress Report, period ending 14 Jan. 1974 Willard J. Pierson, R. K. Moore, and E. P. McClain, Principal Investigators 14 Jan. 1974 3 p EREP (Contract NAS9-13642) (E74-10233; NASA-CR-136496) Avail: NTIS HC \$3.00 CSCL 148

N74-15043*# Environmental Research Inst. of Michigan, Ann Arbor. Infrared and Optics Div. STUDY OF ATMOSPHERIC EFFECTS IN SKYLAB DATA Quarterly Progress Report Sep. - Nov. 1973 Frederick J. Thomson, Principal Investigator 22 Jan. 1974 3 p EREP (Contract NAS9-13272)

(E74-10239: NASA-CR-236537; ERIM-101700-11-L: QPR-3) Avail: NTIS HC \$3.00 CSCL 04A

N74-15154# Sparcom, Inc., Alexandria, Va. PRELIMINARY DESIGN CRITERIA, PERFORMANCE AND LIMITATIONS OF AN AIRBORNE LASER BATHYMETRIC SYSTEM

G. D. Hickman and A. H. Ghovanlou Aug 1973 56 p refs (Contract N00014-71-C-0202)

(AD-767391; TR-3) Avail: NTIS CSCL 08/10

Many of the salient parameters have been determined which define the capability and system requirements for an airborne laser/receiver bathymetric system operating in turbid waters. Laboratory transmission/scattering measurements which had been made of a pulsed blue-green neon laser through waters of varying turbidity were used to develop an empirical model for predicting the performance of an airborne laser bathymetric system. The maximum depth measuring capability (alpha h) sub max) was determined to be approximately 15 attenuation lengths for a laser system operating at 30 kw/peak pulse from an altitude of 500 meters. The optimum scan angle of the laser transmitter was determined to be approximately 20 degrees while the scan rate for a laser pulsing at 100 pps was 0.8 seconds. Airborne and pier measurements are currently being conducted to test the validity of this empirical model. (Modified author abstract) GRA

N74-15343 Joint Publications Research Service, Arlington, Va. POSSIBILITY OF MAPPING THE ICE SITUATION ON LARGE LAKES BY PHOTOGRAPHS FROM ARTIFICIAL EARTH SATELLITES

V. G. Prokacheva In its Meteorology and Hydrology no. 9, 1973 (JPRS-60787) 14 Dec. 1973 p 54-62 refs Transl. into ENGLISH from Meteorol. i Gidrol (Moscow), no. 9, 1973 p 48-55 ³

A discussion is presented on the possibility of using televised information from the meteor meteorological arthrcial earth satellite to obtain information about the ice conditions of large lakes. A comparison of the synchronous cartograms of the air ice reconnaissance of Ladoga Lake and the ice situation according to the television image from the meteor satellite demonstrated their good compatibility and the possibility of obtaining the basic characteristics of the winter conditions of the lake by the television images. The basic decoding attributes of the lake ice objects for the television images from the meteor satellite having a resolution on the order of 1 to 2 km were established. A procedure was proposed for constructing the ice cartograms by the television image. By this procedure, 5 cartograms of the ice situation were compiled for Ladoga Lake in the winter-spring period of 1971.

Autho:

N74-15544*# National Aeronautics and Space Administration Goddard Space Flight Center, Greenbelt, Md. A GEOPAUSE SATELLITE SYSTEM CONCEPT

Joseph W. Siry Apr. 1971 53 p refs Presented at 3d Intern. Symp. on the use of Artificial Satellites for Geodesy. Washington, D. C., Apr. 1971; sponsored by the Am. Geophys Union Submitted for publication

, ⁴97

ŝ

77

(NASA-TM-X-70548; X-550-71-503) Avail: NTIS HC \$4.75 CSOL 22B

A typical Geopause satellite orbit has a 14 hour period, a mean height of about 4.6 earth radii, and is nearly circular, polar, and normal to the ecliptic. At this height only a relatively few gravity terms have uncertainties corresponding to orbital perturbations above the decimeter level. The orbit is at the geopotential boundary, the geopause. The few remaining environmental quantities which may be significant can be determined by means of orbit analysis and accelerometers. The Geopause satellite system also provides the tracking geometry and coverage needed for determining the orbit, the tracking system biases and the station locations. Five or more fundamental stations well distributed in longitude can view Geopause over the North Pole. Geopause also provides the basic capability for satellite-to-satellite tracking of drag-free satellites for mapping the gravity field and altimeter satellites for surveying the sea surface topography.

.....

GENERAL 09

Includes economic analysis.

A74-11204 # Remote sensing of the earth's resources Applications, benefits, methods. H.-J. Austen, P. Böse, J.-P. Genzel, and R. Ockert. *Dornier-Post* (English Edition), no. 3, 1973, p. 22-27. Studies are described which covered an investigation of the

benefits of a remote sensing of earth resources using space technology, as well as data acquisition, transmission, processing, and evaluation for earth observation missions. For applications the basis of the study is a systematic broad-based listing of the applications already practiced or possible in the future and of their information requirements, together with an allocation to geographical areas of interest on the results of a poll of users and an extensive examination of the relevant literature. The information offers the beneficiary the possibility that planning, decision-making, or production processes can be made more efficient. The methods relevant to the project and their limitations, insofar as sensors and platforms are concerned, are discussed. F.R.L.

A74-12795 # Teledetection of terrestrial resources and pedagogy - Balance sheet of a first experiment in over-all teaching (Télédétection des ressources terrestres et pedagogie - Bilan d'une première expérience d'enseignement global). A. W. Stoebner (Centre National d'Etudes Spatiales, Paris, France). International Astronautical Federation, International Astronautical Congress, 24th, Baku, Azerbaidzhan SSR, Oct. 7-13, 1973, Paper. 10 p. In French.

The work carried out at the summer school at Tarbes from Aug. 21 to Sept. 20, 1973 is reviewed in general terms. The purpose of the seminar was to provide an overall view of the problems posed by teledetection, at the same time making it possible to acquire indispensable basic knowledge prior to specialization in particular disciplines. The course content and the tasks of the various working groups are discussed. F.R.L.

A74-12807 # Possibility of technical control over resource surveying from space. I. M. Pikus. International Astronautical Federation, International Astronautical Congress, 24th, Baku, Azerbaidzhan SSR, Oct. 7-13, 1973, Paper. 9 p.

Basic legal problems associated with the use of space platforms for conducting surveys of earth's resources by remote sensing techniques are examined. An analysis of the technological aspects of ERS (earth resource surveying) and the main streams of ERS activity are reviewed. The possibility of implementing international controls by selecting the parameters which affect the transmitted data is examined. V.P.

A74-12850 # The teledetection of terrestrial resources by satellites - Juridical aspects (La télédétection des ressources terrestres par satellites - Aspects juridiques). A. Tchernonog (Centre National d'Etudes Spatiales, Paris, France). International Astronautical Federation, International Astronautical Congress, 24th, Baku, Azerbaidzhan SSR, Oct. 7-13, 1973, Paper. 16 p. 33 refs. In French.

The use of teledetection satellites can bring important advantages to the community of states, but it also imposes important economic, political, and even strategic problems which could constitute a brake on the development of this new technique. The use of teledetection satellites falls within an international framework, and the problems resulting will not be solved except on the double condition of ensuring the protection of the interests of subjacent states, and avoiding hampering the development of teledetection activities by too stringent regulation which disregards the general

÷

•

international interest of such activities. Various juridical aspects of the numerous problems are extensively discussed, and a number of agreements and proposals are cited.

A74-13202 * # Mission planning aspects of Skylab Earth Resources Experiment. D. DeAtkine (NASA, Johnson Space Center, Mission Planning and Analysis Div., Houston, Tex.). AIAA, ASME, and SAE, Joint Space Mission Planning and Execution Meeting, Denver, Colo., July 10-12, 1973, AIAA Paper 73-619. 6 p. Members, \$1.50; nonmembers, \$2.00.

Review of the mission planning techniques that have been developed to optimize the data return from the Earth Resources Experiments Package on Skylab. The techniques are designed to cope with a variety of missions, systems and weather constraints, and sensor development and science applications data requirements. The planning techniques developed for Skylab are applicable to similar later-generation orbital programs, both manned and unmanned.

M.V.E.

A74-14102 Space Shuttle payloads; Proceedings of the Symposium, Washington, D.C., December 27, 28, 1972. Symposium sponsored by the American Association for the Advancement of Science, Operations Research Society of America, and American Astronautical Society. Edited by G. W. Morgenthaler and W. J. Bursnall (Martin Marietta Aerospace, Washington, D.C.). Tarzana, Calif., American Astronautical Society (Science and Technology Series, Volume 30), 1973. 509 p. \$25.

The papers deal with the various characteristics of the Space Shuttle system, its payloads, and utilization. Specifically covered are the system capabilities; science and applications payloads; and the use of the Shuttle system for astronomy, plasma physics, earth resource, communications, navigation studies, for testing experimental hardware, and for manufacturing and material process experiments. Space Shuttle cost-effectiveness studies are included.

V.P.

A74-14110 Use of Space Shuttle for earth resource mapping, inventory and evaluation. W. D. Carter (U.S. Geological Survey EROS Program Office, Washington, D.C.). In: Space Shuttle payloads; Proceedings of the Symposium, Washington, D.C., December 27, 28, 1972. Tarzana, Calif., American Astronautical Society, 1973, p. 143-153. 6 refs

The pertinent characteristics of ERTS-1 are briefly reviewed, and some observations deduced from less than four months of data evaluation are discussed, showing that the data meet many of the posed requirements. The principal features of the Skylab experiment are examined, together with the unmanned satellites that will serve as a prelude to the Space Shuttle. The conceived design of the Space Shuttle and its missions are studied, and some suggestions aimed at enhancing the utility of the Shuttle in the earth resource area are presented. V.P.

A74-14463 The second fifteen years in space; Proceedings of the Eleventh Goddard Memorial Symposium, Washington, D.C., March 8, 9, 1973. Symposium sponsored by the American Astronautical Society. Edited by S. Ferdman (Grumman Aerospace Corp., Bethpage, N.Y.). Tarzana, Calif., American Astronautical Society (Science and Technology Series. Volume 31), 1973. 196 p. \$15.

The forthcoming fifteen years of U.S. efforts in space are examined in papers dealing with the impact of the space program on industrial, scientific, and social aspects of life in the U.S. Attention is given to anticipated developments in rocket engines, the possibility of harnessing solar energy as a source of electric power on earth by



means of satellites, the use of computer control systems in manned and automated space vehicles, and the growth of the data communications technology. Exploration of the terrestrial planets is considered in a description of the Viking mission to Mars, and aspects of international cooperation in space are examined together with European space projects after 1980.

тм

Future national space efforts. F. E. Moss (U.S. A74-14466 Senate, Committee on Aeronautical and Space Sciences, Washington, D.C.). In: The second fifteen years in space; Proceedings of the Eleventh Goddard Memorial Symposium, Washington, D.C., March 8, farzana, Calif., American Astronautical 9, 1973. Society, 1973, p. 57-68.

A brief review of our space effort over the past 15 years indicates that the Gemini and Apollo phase of this effort, characterized by a spirit of competition and adventure and by substantial expenditures, has now steadied down to a more settled program to take advantage of practical opportunities derived from the previous programs. The diverse and beneficiary opportunities offered by the Space Shuttle are noted, and the need to provide adequate means for the development of the Shuttle project is emphasized. V P

Review of European space projects after 1980. A74-14472 M. Levy (ESRO, Delft, Netherlands). In: The second fifteen years in space: Proceedings of the Eleventh Goddard Memorial Symposium, Washington, D.C., March 8, 9, 1973. Tarzana Calif., American Astronautical Society, 1973, p. 177-184.

The European space effort, in the years to come, will bear on certain global objectives and on the acquisition of the techniques needed in order to achieve them. The objectives include the practical follow-up of the application programmes now under way in the fields of aeronautics, meteorology and telecommunications, with particular reference to remote sensing and radio and television broadcasting. In the scientific field, Europe has great expectations as regards the use of the Space Shuttle, and has now undertaken the development of the Spacelab as a part of this system. Finally, the Europeans think that in the matter of space activities a certain degree of specialization on a worldwide basis would be of benefit to all, provided that all the individual developments achieved throughout the community are (Author) made available to everybody, without discrimination.

An international outlook of the second fifteen ▲74-14473 years in space. A. H. Abdel-Ghani (United Nations, Outer Space Affairs Div., New York, N.Y.), In: The second fifteen years in space; Proceedings of the Eleventh Goddard Memorial Symposium, Washington, D.C., March 8, 9, 1973. Tarzana. Calif., American Astronautical Society, 1973, p. 185-193.

It is seen that with the advent of the Space Shuttle and further improvements in ERTS technology, an increasing number of developing nations will follow the example set by India and Brazil in availing themselves of U.S. space science and technology for their economic and social development. The need to adjust economic and educational programs to the specific needs of a nation is pointed out, and the many ways in which a developing nation could benefit from V.P. space programs are outlined.

A74.14873 A performance and cost analysis of aircraft and satellites for operational earth resources systems, C. E. Cheeseman, Jr. (GE Valley Forge Space Center, Philadelphia, Pa.). In: Management and utilization of remote sensing data; Proceedings of the Symposium, Sioux Falls, S. Dak., October 29-November 1, 1973. Falls Church, Va., American Society of Photo-

grammetry, 1973, p. 1-16.

A model for system analysis is considered, giving attention to the target variable set, target/carrier spatial relationships, aircraft time-cost relationships, the number of aircraft required, the number of aircraft bases needed, satellite time/cost relationships, the number of low altitude satellites, the number of geostationary satellites, and satellite operation costs. Some test case results are discussed, taking into account the imaging of the U.S. every eighteen days at resolutions varying between 2 and 50 meters. Another case considered involves the imaging of varying numbers of small targets Ğ. В. evenly distributed over the U.S.

Iceland - Preliminary results of geologic, A74-14874 hydrologic, oceanographic, and agricultural studies with ERTS-1 imagery, R. S. Williams, Jr. (U.S. Geological Survey, Reston, Va.), A. Boovarsson (Icelandic Surveying Department, Iceland), S. Frioriksson, I. Thorsteinsson (Agricultural Research Institute, Reykjavik, Iceland), G. Palmason, S. Rist, K. Saemundsson (National Energy Authority Reykjavik, Iceland), H. Sigtryggsson (Icelandic Meteorological Office, Reykjavik, Iceland), and S. Thorarinsson (University of Iceland, Reykjavik, Iceland). In: Management and utilization of remote sensing data; Proceedings of the Symposium, Sioux Falls, S. Falls Dak., October 29 November 1 1973. Church, Va., American Society of Photogrammetry, 1973, p. 17-35. 16 refs.

NASA's International Satellite Projects /A A74-16124 technical overview/. G. W. Ousley. In: Technology today and tomorrow; Proceedings of the Tenth Space Congress, Cocoa Beach, Cape Canaveral, Fla., Fla., April 11-13, 1973. Canaveral Council of Technical Societies, 1973, p. 7-27 to 7-31.

Discussion of the project management responsibility assigned to the Goddard Space Flight Center for 17 international cooperative satellites previously launched, and five such satellites presently under development. The basic NASA ground rules, guidelines, and practices associated with the establishment and conduct of the NASA M.V.E. International Cooperative Project are reviewed.

Spacelab - Europe's participation in manned A74-17182 # space flight and its long-term aspects (Spacelab - Europas Teilnahme an der bemannten Raumfahrt und seine langfristigen Aspekte), K. D. Berge and A. Tegtmeier (ERNO Raumfahrttechnik GmbH, Bremen, West Germany). Österreichische Gesellschaft für Weltraumforschung und Flugkörpertechnik and Deutsche Gesellschaft für Luft- und Raumfahrt, Gemeinsame Jahrestagung, 6th, Innsbruck, Austria, Sept. 24-28, 1973, DGLR Paper 73-075, 26 p. In German.

A74-17200 # Analysis of German earth resources technology interests - Uses and problems (Analyse Deutscher Erderkundungsinteressen - Nutzen und Probleme). J. P. Genzel, R. Ockert, and G. Rausch (Dornier-Systems GmbH, Friedrichshafen, West Germany). Österreichische Gesellschaft für Weltraumforschung und Flugkörpertechnik and Deutsche Gesellschaft für Luft- und Raumfahrt, Gemeinsame Jahrestagung, 6th, Innsbruck, Austria, Sept. 24-28, 1973, DGLR Paper 73-100. 28 p. In German. Bundesministerium für Forschung und Technologie Contract No. RVII1V9/72KA-10-00-00.

Classification of earth resources technology applications, and determination of user requirements in various areas of interest. A concept of use determination is developed which is based on the construction of two models - namely, a sociological evaluation model and a technological efficiency model. This construction is based on purely pragmatic considerations. Owing to the normative character

. •

of the sociological evaluation model, heavy involvement on the part of the decision makers is necessary in the development of this model. On the other hand, the explorative character of the technological efficiency model requires an accurate analysis of the procedures used in the various stages of data acquisition and processing and must therefore be based on the opinions of experts in the various disciplines involved. A.B.K.

A74-17858 * " Climatology and the space program. N. B. Guttman (NOAA, National Climatic Center, Asheville, N.C.) and S. C. Brown (NASA, Marshall Space Flight Center, Huntsville, Ala.). Environmental Data Service, Nov. 1973, p. 3-6.

Detailed knowledge of atmospheric properties is essential to the design and development of space vehicles, satellites, and remote earth sensing systems. The thermal effects on a spacecraft involve expansion and contraction of the structure and of the fuel, Humidity, ice formation, precipitation, and lightning cause problems. National Climatic Center (NCC) special studies and projects have been closely coordinated with NASA engineers and scientists. There was a need for more information concerning critical atmospheric parameters affecting launches at Cape Kennedy. The three parameters most often of concern are surface wind speed (affecting liftoff), opaque cloud cover (critical for optical tracking or observation), and high wind speeds (affecting vehicle structure and control in the 10-to-15 km or maximum dynamic pressure layer). Knowledge of the thermodynamic state of the atmosphere is important for a variety of vehicle-related analyses FRI

A74-18266 Espionage by satellites and international order (L'espionnage par satellites et l'ordre international). M. A. Dauses (Würzburg, Universität, Würzburg, West Germany) and D. O. A. Wolf (München, Universität, Munich, West Germany). *Revue Générale de l'Air et de l'Espace*, vol. 36, no. 3, 1973, p. 283-296. 76 refs. In French.

The airplane and the spy satellite today constitute complementary espionage systems of high technical effectiveness. The techniques of observation employed by spy satellites are discussed, including photography <u>infrared</u> and multispectral scanner recording of thermal signals, radiometers measuring the <u>incident energy</u> at longer wavelengths, radar, spectrometic and spectrographic techniques, and laser techniques. The orbital altitudes used by most spy satellites range between 140 and 500 km, depending on whether they are 'close-look' satellites or 'area surveillance' satellites. The juridical position of the United States and Europe is that there is no difference between espionage by overflights, whether by aircraft or satellite, and espionage carried out on the ground. F.R.L

A74-18657 * # The United States earth resources survey program and ERTS experiments benefit highlights. L. Jaffe (NASA, Washington, D.C.). American Institute of Aeronautics and Astronautics, Annual Meeting and Technical Display, 10th, Washington, D.C., Jan. 28-30, 1974, Paper 74-249. 8 p. 5 refs. Members, \$1.50; nonmembers, \$2.00.

With the launch of the first Earth Resources Technology Satellite in July 1972 a major new tool has become available for decision making in the assessment, exploitation, and management of the earth's resources on a national and international basis. The current status of the earth resources survey program is discussed and the future potential is reviewed. The supportive roles of all stages of the system, including surface, aircraft, and satellite components are noted. Specific cases of application of ERTS data are presented together with a discussion of benefits that might accrue. Need for cooperative, coordinated efforts between participants is emphasized. (Author) N74-10232*# National Aeronautics and Space Administration. Goddard Space Flight Center, Greenbelt, Md. SPACE SIMULATION, 7TH

Washington 1973 935 p refs Conf. held at Los Angeles, 12-14 Nov. 1973; sponsored by AIAA, Am. Soc. for Testing and Mater. Inst. of Environ. Sci., and NASA

(NASA-SP-336) Avail: NTIS MF \$1.45; SOD HC \$6.85 CSCL 148

Space simulation facilities and techniques are outlined that encompass thermal scale modeling, computerized simulations, reentry materials, spacecraft contamination, solar simulation, vacuum tests, and heat transfer studies.

N74-10891# Stichting Nationaal Lucht- en Ruimtevaartlaboratorium, Delft (Netherlands).

STICHTING NATIONAL AEROSPACE LABORATORY, REVIEW FOR THE YEAR 1972 [STICHTING NATION AAL LUCHT- EN RUIMTEVAARTLABORATORIUM VERSLAG OVER HET JAAR 1972]

1972 119 p. refs. In DUTCH; ENGLISH summary Avail: NTIS_HC \$8.00

Aerospace research activities during 1972 included the following topics: The development of a method for calculating three-dimensional turbulent boundary layers; crack propagation in titanium alloys; various computations for aircraft development using wind tunnel results; fatigue and fracture toughness of aircraft construction materials; approach and landing control; and environmental and earth surface surveys. G.G.

N74-11161*# National Aeronautics and Space Administration. Goddard Space Flight Canter, Greenbelt, Md, THIRD ERTS SYMPOSIUM: ABSTRACTS

Stanley C. Freden, Chairman and John H. Boeckel, Symp. Coordinator 14 Dec. 1973 133-p refs Symp. held at Washington, D. C., 10-14 Dec. 1973 ERTS

(E74-10027; NASA-TM-X-69450) Avail: NTIS HC \$8.75 CSCL 058

Abstracts are provided for the 112 papers presented at the Earth-Resources Program Symposium held at Washington, D.C., 10-14 December, 1973. A.L.

N74-11186^{*}# Defaware Univ., Newark. Coll. of Merine Studies.

MAPPING COASTAL VEGETATION, LAND USE AND ENVIRONMENTAL IMPACT FROM ERTS-1 Report on Significant Results

V. Klemas, Principal Investigator 7 Nov. 1973 3 p refs ERTS

(Contract NAS5-21837)

- ----

(E74-10069; NASA-CR-135820) Avail: NTIS HC \$3.00 CSCL 088

The author has identified the following significant results. Vegetation map overlays at a scale of 1:24,000 compiled by multispectral analysis from NASA aircraft imagery for all of Delaware's wetlands are being used as ground truth for ERTS-1 mapping and by state agencies for wetlands management. Six major vegetation species were discriminated and mapped. including percentages of minor species. Analogue enhancements of watlands vegetation and dredge-fill operations have been produced using General Electric's GEMS data processing and ERTS-1 false color composites. Digital, thematic land use, and vegetation mapping of entire Delaware Bay area is in progress using Bendix Corporation's Earth Resources Data System and ERTS-1 digital tapes. Statistical evaluation of target-group selection reliability has been completed. Three papers have been published on ERTS-1 coastal vegetation and land use. Local and state officials are participating in the ERTS-1 program as co-investigators.

N74-11193*# Smithsonian Astrophysical Observatory, Cambridge Mass

STUDIES OF IMAGES OF SHORT-LIVED EVENTS USING ERTS DATA' Progress Report, 1 Sep. - 31 Oct: 1973 William A. Deutschman, Principal Investigator 31 Oct. 1973

1 D ERTS (Contract NAS5-21858)

(E74-10081; NASA-CR-135970) Avail: NTIS HC \$3.00 CSCL 05B

The author has identified the following significant results. Forest fires, oil spills, vegetation damage, volcanoes, storm ridges, earthquakes, and floods have been detected and analyzed.

N74-11196*# Servicio Geologico de Bolivia. La Paz. APPLICATION AND EVALUATION OF ERTS COLOR COMPOSITES FOR NATURAL RESOURCES INVENTORY APLICACIÓN Y EVALUACIÓN DE IMGENES ERTS DE COMPOSITION DE COLOR AL INVENTARIO DE RECURSOS NATURALES

Carlos-Brockmann, Principal Investigator and Alvaro C. Fernandez [1973] 55 p refs in SPANISH; ENGLISH summary Sponsored by NASA Original contains imagery. Original photography may be purchased from the EROS Data Center, 10th and Dakota Avenue, Sioux Falls, S. D. 57198 ERTS

(E74-10085; NASA-CR-135974) Avail: NTIS HC \$4.75 CSCL 058

The author has identified the following significant results. Bolivie is participating the Earth Resources Technology Satellite Program. Within this program many interesting sets of images ware received which were evaluated in the Bolivian ERTS Program. One of the images was obtained in color of the central part of the Bolivian Altiplano. The color composite and black and white images were compared in order to evaluate which class of ERTS-1 product furnishes more information about specific topics. It was found that the color composites give far more information, about 50% mora data, in hydrology, geomorphology, vulcanism, geology, soils, and vegetation than can be obtained from black and white images of the same scene. For this reason, the project is processing with preference color composites of the whole country.

N74-11280*# Army Cold Regions Research and Engineering Lab., Hanover, N.H.

AN ERTS VIEW OF ALASKA, A REGIONAL ANALYSIS OF EARTH AND WATER RESOURCES BASED ON SATELLITE IMAGERY

Duwsyne M. Anderson, William K. Crowder, Lawrence W. Gatto, Richard K. Haugen, Thomas L. Marlar, Harlan L. McKim, and Anthony Petrone Jun. 1973 84 p refs

(NASA Order S-70253-AG)

(NASA-CR-136073; AD-765442; CRREL-TR-241) Avail: NTIS HC \$6.25 CSCL 08/6

A preliminary study has been made of the value of satellite imagery in synoptic surveys of the distribution and environmental interrelationships of permafrost terrain and of coastal sedimentation and related processes in Cock Inlet, Alaska. Earth Resources Technology Satellite multispectral scanner (MSS) imagery was the primary data source for this investigation. Aerial underflight imagery and ground observations of selected sites were secondary data sources. Emphasis has been placed on evaluating the feasibility of mapping permafrost terrain from textural and tonal patterns related to surficial geology and vegetation. A mosaic of a 153,400-sq. km. area in north-central Alaska has been prepared at a scale of 1:1 million. Seven surficial geology, eight vegetative cover and four permafrost terrain units were defined and delineated. Many geomorphic features were also recognized: thew lakes, stream drainage patterns, glacial moraines, cirques, abandoned glacial valleys and volcanic cones. Preliminary analysis of the regional hydrologic and oceanographic processes in Cook Inlet has been accomplished. It is evident that the distribution of sediments and regional circulation patterns can be monitored Author (GRA) using satellite imagery.

N74-12116*# California Univ., Berkeley. Space Sciences Lab. AN INTEGRATED STUDY OF EARTH RESOURCES IN THE STATE OF CALIFORNIA BASED ON SKYLAB AND SUPPORTING AIRCRAFT DATA Quarterly Progress Report Robert N. Colwell, James D. Nichols, Leonard W. Bowden, and Wes Chambers, Principal Investigators (Bureau of Land Management, Riverside, Calif.) 31 Aug. 1973 17 p EREP (Contract NAS2-7562)

(E74-10019: NASA-CR-135860) Avail: NTIS HC \$3.00 CSCL OBE

N74-12123*# North Carolina State Univ., Raleigh, Dept. of Geosciences

UTILIZATION OF ERTS-A DATA IN GEOLOGICAL EVALUA-TION. REGIONAL PLANNING, FOREST MANAGEMENT, AND WATER MANAGEMENT IN NORTH CAROLINA Charles W. Welby, Principal Investigator 30 Nov. 1973 4 n ERTS (Contract NAS5-21732)

(E74-10035; NASA-CR-135876) Avail: NTIS HC \$3.00 CSCL 086

N74-12124*# California Univ., Berkeley. Space Sciences Lab. AN INTEGRATED STUDY OF EARTH RESOURCES IN THE STATE OF CALIFORNIA BASED ON ERTS-1 AND SUPPORT-ING AIRCRAFT DATA Progress Report Robert N. Colwell, Donald T. Lauer, Robert Burgy, Gerald Schubert,

John E. Estes, Leonard W. Bowden, Vidal Algazi, William E. Wildman, Gordon L. Huntington, Principal Investigators et al 31 Oct. 1973 3 p ERTS (Contract NAS5-21827)

(E74-10036; NASA-CR-135877; PR-5) Avail: NTIS HC \$3.00 CSCL 08F

N74-13024*# Environmental Research Inst. of Michigan, Ann Arbor. Infrared and Optics Div. [MULTIDISCIPLINARY RESEARCH FROM ERTS-1 DATA] Bimonthly Report, 1 Sep. - 31 Oct. 1973 Frederick J. Thomson, F. C. Polcyn, M. Leonard Bryan, I. J. Sattinger, W. A. Malila, R. F. Nalepka, C. T. Wezernak, R. Horvath, and R. K. Vincent, Principal Investigators 20 Nov. 1973 55 p Original contains color imagery. Original photography may be purchased form the EROS Data Center, 10th and Dakota Avenue, Sioux Falls, S. D. 57198 ERTS (Contract NAS5-21783) (E74-10097; NASA-CR-136088; Rept-193300-31-L; BMR-7)

Avail: NTIS HC \$4.75 CSCL 05B

N74-13044*# Alaska Univ., Fairbanks. ERTS-A DATA AS A TEACHING AND RESEARCH TOOL IN THE DEPARTMENT OF GEOLOGY Biomonthly Progress Report

Donald Grybeck, Principal Investigator 2 Dec. 1973 2 p ERTS

(Contract NAS5-21833)

(E74-10117; NASA-CR-136130; BMPR-8) Avail: NTIS HC \$3.00 CSCL 08G

N74-14007* California Univ., Berkeley, Social Sciences Group.

DEFINITION OF EARTH RESOURCE POLICY AND MAN-AGEMENT PROBLEMS IN CALIFORNIA

Robert N. Colwell, C. West Churchman, Principal Investigators, Ida Hoos, and William Gotcher In its An Intergrated Study of Earth Resources in the State of California Using Remote Sensing Techniques 30 Jun. 1973 12 p refs ERTS

۰.

CSCL 058

N74-14068*# Michigan State Univ., East Lansing. Kellogg Center for Continuing Education.

APPLICATIONS OF THE CONFERENCE ON PRACTICAL

May 1973 79 p refs Conf. held at East Lansing, Mich., 15-16 May 1973; sponsored by Mich. State Univ., NASA, and Environ. Res. Inst. of Mich.

(Grant NGL-23-004-083)

(NASA-CR-136316) Avail: NTIS HC \$6.00 CSCL 088

Conference papers dealing with the principles of remote sensing are summarized. Summaries cover problem solving capabilities within the realms of urbanism, agriculture, forestry, and environmental impact assessment.

N74-14090*# Purdue Univ., Lafayette, Ind. THE APPLICATION OF REMOTE SENSING TECHNOLOGY TO THE SOLUTION OF PROBLEMS IN THE MANAGEMENT OF RESOURCES IN INDIANA Semiannual Status Report, 1 Jun. - 30 Nov. 1973

D. A. Landgrebe 30 Nov. 1973 22 p ref (Grant NGL-15-005-186)

(NASA-CR-136470) Avail: NTIS HC \$3.25 CSCL 08F

In an effort to bridge the gap between the research community and the user agencies, this investigation was designed to take the remote sensing technology and products of that technology to the user agencies and to assist them in the use of this technology. The first semi-annual report summarizes the progress which has been made in the following specific projects: (1) pilot study for land use inventory of the Great Lakes Watershed; (2) resource inventory of Marion County (Indianapolis), Indiana; (3) resource inventory of Scentral Indiana counties for the Indiana Heartland Coordinating Commission; (4) applications within the Indiana Department of Natural Resources; (5) applications within the Indiana Department of Commerce: and (6) applications within

N74-14093*# Kanses Univ. Center for Research, Inc., Law-rence.

RESEARCH ON THE APPLICATION OF SATELLITE REMOTE SENSING TO LOCAL, STATE, REGIONAL, AND NATIONAL PROGRAMS INVOLVED WITH RESOURCE MANAGEMENT AND ENVIRONMENTAL QUALITY Semiannual Progress Report, Apr. - Sep. 1973

Robert L. Walters, Robert J. Eastmond, and B. G. Barr Sep. 1973 69 p. refs

(Grant NGL-17-004-024)

(NASA-CR-136472) Avail: NTIS HC \$5.50 CSCL 08F

Project summaries and project reports are presented in the area of satellite remote sensing as applied to local, regional, and national environmental programs. Projects reports include: (1) Douglas County applications program: (2) vegetation damage and heavy metal concentration in new lead belt; (3) evaluating reclamation of strip-mined land; (4) remote sensing applied to land use planning at Clinton Reservoir; and (5) detailed land use mapping in Kansas City, Kansas. KMM

N74-15012*# Delaware Univ., Newark. Coll. of Marine Studies.

SKYLAS/EREP APPLICATION TO ECOLOGICAL, GEOLOGI-CAL AND OCEANOGRAPHIC: INVESTIGATIONS OF DELAWARE BAY Bimonthly Technical Letter Progress Report, Dec. 1973 Jan. 1974

V. Klemas, Principal Invastigator 18 Jan. 1974 4 p. refs EREP

(Contract NAS1-12304)

(E74-10204; NASA-CR-136386) Avail: NTIS HC \$3.00 CSCL 08J

The author has identified the following significant results. A

program has been developed to correct geometric distortion of pictures reconstructed from MSS tapes. Coastal vegetation species, land use, water turbidity and current circulation were clearly discernible in Skylab pictures of September 12, 1973. Remarkably high spatial resolution was attained.

N74-15030⁴ # Michigan State Univ., East Lansing. INVESTIGATION OF SKYLAB DATA Monthly Plans and Progress Report, Nov. 1973 Lester V. Manderscheid, Principal Investigator Nov. 1973 4 p EREP

EREP (Contract NAS9-13332)

(E74-10225; NASA-CR-136488) Avail: NTIS HC \$3.00 CSCL 058

N74-15073*# General Electric Co., Philadelphia, Pa. Space Div.

ERTS-1 FLIGHT EVALUATION REPORT, 23 APRIL - 23 JULY 1973

10 Aug. 1973 205 p refs

(Contract NAS5-21808)

(NASA-CR-136617: Doc-73SD4260) Avail: NTIS HC \$12.25 CSCL 05B

The flight performance of the ERTS-1 satellite is analyzed for orbits 3810 to 5100. Systems analyzed include: orbital parameters, power subsystem, attitude control, telemetry, orbit adust, thermal control, and data collection. Documents and reports related to the evaluation are also included. F.O.S.

N74-15075# World Meteorological Organization, Geneva (Switzerland).

JOINT IOC/WMO PLANNING GROUP FOR IGOSS

Oct. 1973 71 p 2nd Conf. held at Geneva, 13-17 Aug. 1973 Prepared jointly with UNESCO

Avail: NTIS HC \$5.75; WMO, Geneva

Reports of progress on the Integrated Global Ocean Station System (IGOSS) are given together with a list of groups of experts and organizations interested in the program. Marine pollution monitoring aspects are discussed as well as specific operational programs such as collection, exchange, and evaluation of bathythermograph data: regionalization of IGOSS. and surface and near surface current observations. Further development and implementation of IGOSS, notably observational strategy including the use of coastal stations, and oceanographic services system are also discussed. Recommendations adopted at the session are included. ESRO

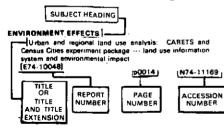


83

JUNE 1974

Earth Resources / A Continuing Bibliography (Issue 1)

Typical Subject Index Listing



The subject heading is a key to the subject 'content of the document. The title is used to provide, a description of the subject matter. When the title is insufficiently descriptive of the document content. the title extension is added, separated from the title by three hyphens. The NASA or AIAA accession number and the pape number are included in each entry to assist the user in locating the abstract in the abstract section of this supplement . If applicable, a report number is also included as an aid in identifying the document. Under any one subject heading, the accession numbers are arranged in sequence with the AIAA accession numbers appearing first.

Δ

ABSORPTION SPECTRA

- Iron-absorption bend analysis for the discrimination of iron-rich zones --- Nevada o0031 N74-13023 [E74.10098]
- ABSTRACTS Third ERTS Symposium: Abstracts --- held at Washing-ton, D.C., 10-14 Dec. 1973
- [574.10027] 00091 N74-11161
- AFRIAL PHOTOGRAPHY
- Combined restitution of seriel and satellite for topographic mapping p0021 A74-10340 The applications of remote sensing to hydrology ... Watershed simulation model for streamflow forecasting
- p0047 A74-12183 Multichannel image analysis system --- for spaceborne and serial photography of earth surface
- 0D057 A74-12778 Hot spot datermination solar reflection problem in
- aerial photographic survey of forests p0001 A74-12784 The activities of the French Patroleum Institute /IFP/ in the field of teledetection 00068 A74-12954
- American Society of Photogrammetry, Annual Meeting, 39th, Washington, D.C., March 11-16, 1973,Proceedp0021 A74-14476 inas
- Experimental application of remote sensing to solid waste olanning and management Evaluation of the belicopter as a camara platform
- n0069 A74-14480 Plant size, leaf structure, spectra, and chlorophyll content
- of normal and chlorotic sorghum plants and correlations with density readings from aerial, infrared color, positive film transparencies p0001 A74-14481 ADP of airborne line scan imagery for near-shore ADP of airborne line scan measure bathymatry --- Automatic Data Processing p0037 A74-14484
- Utilization of remotely-sensed data in the in the management p0047 A74-14880 of inland wetlands Location of flowing artesian wells and natural springs using thermal infrared imagery p0047 A74-14881
- Use of satellite data for mapping enow cover in the satellite data for mapping enow cover in the p0047 A74-14882 western United States A semi-automated system for plotting and computer
- A somi-automated system for plotting and computer cataloging of remote sensing imagery pD057 A74-14886 Spectral ratio imaging methods for geological remote sensing from aircraft and satellites pD027 A74-14893 GRIDS and DNR -- Gridded Resource Inventory Data System for Washington State Department of Natural 00058 A74-14894 Resources
- Remote sensing at the Marine Sciences Directorate actine Region/ p0038 A74-16242 'A new system for recording aircraft attitude --- airborne /Pacific Region/

gyrostabilized opto-electropic sensing, p0070 &74, 16746 Study on the conditions of application of thermal measurements to archeological prospecting

- DO12 024-17242 Moisture dependency of radar backscatter from irrigated and non-irrigated fields at 400 MHz and 13.3 GHz
- a0002 A74-17488 The earth resource Skylark - A progress report
- p0070 A74-17521 A review of cemate sensing research
- rch --- for resources p0012 A74-17524 and environment managements tool Analysis of remotely sensed data for detecting soil nitations of conditions limitations
- Technology of large-scale aerial topographic surveys -D0022 A74-17792 Bussian bool The Nicaragua earthquake - Aerial photography for saster assessment and damage p0027 A74-17805 disaster assessment and damage Solid waste and remote sensing waste disposa
- planning via high altitude photographic data interpretation p0013 A74-18576 Plant size, etc., and aerial films --- chlorophyli concentration correlation to film density
- n0003 A74 18577 Are reforestation surveys with aerial photographs motional p0003 A74-18578 **Dractical**
- Hydrographic verification of wetland delineation imote sensing p0048 A74-18579 Interpretation of soils --- aarial color imagery data remote sensing
- p0003 A74-18581 eduction Textural features for image classification
- p0063 A74-19081 Experiments in the office decoding of serial photographs lief drawing for the
- in combination with stereoscopic relief d production of maps in a scale of 1:25,000 Investigation of accuracy of individual phototriangulation
- process by methods of mathematical statistics [AD-765967] 00023 N74-10408
- The Great Basin investigation --- geology and geophysics from aerial and Skylab photography 74-100-12] p0028 N74-11150 Urban-field land use from RB-57 photography: The [E74-10012]
- Boston and New Haven areas
- [NASA-CR-138078] n0015 N74-11213 Potential of land use mapping in the TVA with hyperlititude and space photography
- SA-CR-138195 o0016 N74-12188 An annotated bibliography of serial remote sensing in
- coastal engineering p0041 N74-12202 Users guide to high altitude imagery [NASA-CR-136222] y of Michigan p0024 N74-13148
- Analysis of snow cover distribution from aerophotography data over experimental mountain basin of Verzob River p0053 N74-13348
- Strip-mined watershed hydrologic data acquisition study --- remote infrared serial photography [P8-223558/8GA]
- p0055 N74-14105 A FORTRAN 4 computer program for determination of sirborne camera and scanner variables in geologic remote
- [P8-222862/5] n0065 N74-14109
- Projection-viewer for microscale aerial photography ----totointerpretation and photomapping device p0068 N74-14131 [PB-223064/7]
- Cartographic and surveying reports, series 1: Original enudies light surveying aircraft development [BULL-63] p0025 N74-15054
- Same forest interpretation potentials of hyper-altitude photography and ERTS-A imagery applications and prognoscations, Tennessee Valley test site [NASA-CR-136591] p0010 N74-15071
- AERIAL RECONNAISSANCE Survey of radio frequency techniques for teledetection
- of soil moisture n0002 A74-16988 Iterative techniques to estimate signature vectors for mixture processing of multispectral data
- 00062 474-17570 AEROSOLS
- Quantitative determination of stratospheric aerosol characteristica [E74-10183] p0075 N74-14031
- Determination of the senth's serosol albedo using Skylab date --- White Sends. New Mexico and Lake Michigan [E74-10180] p0075 N74-14054
- AFROSPACE SYSTEMS Stichting National Aarospace Labo atory, review for the p0081 N74-10891 vear 1972
- AFRICA Mapping of the major structures of the African rift
- SYSter [F74-10015] p0028 N74-11153

Dynamics of plankton populations in upwelling areas --oastal water off northwest Africa -0039 N74-11167 1674-10046

- A study of morphology, provenance, and movement of desert sand seas in Africa, Asia, and Australia
- p0016 N74-13056 [E74-10129] Ovnamics of planktop populations in upwelling areas ···
- Atlantic waters of prankton populations in upwening areas Atlantic waters of Northwest Coast of Africa [274-10165] p0043 N74-14033 A study of morphology, provenance, and movement of
- nd seas in Africa, Asia, and Australia [E74-10187] p0017 N74-14051
- AFRICAN RIFT SYSTEM
 - Mapping of the major structures of the African rift 00028 N74-11153 1F74.10015
 - AGRICULTURE
 - Traditional research and teledetection at the National Institute of Agropomic Research o0001 A74-12957 Iceland Preliminary results of geologic, hydrologic, oceanographic, and agricultural studies with ERTS-1
 - 00080 A74-14874 imagery for land use and p0001 A74-14868 Automatic information extraction
 - agricultural applications Operational uses of satellite data in agriculture 00002 A74-14905
 - Multispectral scanning studies in the fields of land and water use by a ground-sircraft-satellite measurement
 - system DGLR PAPER 73-098 n0070 A74-17199 Machina boundary finding and sample classification of
 - motely sensed agricultural data n0003 A74-17578 Remote sensing and agricultural productivity [AIAA PAPER 74-252] p0003 A
 - p0003 A74-18660 Remote sensing in lowe agriculture cropland inventory.
 - e, forestiand, and crop diseases p0004 N74-11155 [E74.10020] Applications of ERTS imagery to investigating land use
 - and natural resources --- agriculture, forests, and residential w York E74-10072 p0015 N74-11187
 - Agricultural land use mapping ---- Pennsylvania, Montana, and Texas
 - [E74-10032] p0005 N74-12121 An integrated study of earth resources in the State of California based on ERTS-1 and supporting sircraft data
 - --- agricultural surveys, regional planning, water resources management, soil mapping, and environmental manage [F74-10038] D0082 N74-12124
 - Extraction of agricultural statistics from ERTS-A data of
 - [REPT-2264-7] 0006 N74.12144 Application of ERTS-A data to agricultural practices in
 - the Mississippi Delta region p0006 N74-13039 [E74-10112] Remote sensing in Iowa agriculture --- land use, crop
 - identification, and soil mapping [274-10167] p0008 N74-14035 An integrated study of earth resources in the state of California based on ERTS-1 and supporting aircraft data
 - --- agriculture survey, water resource management, river meanders, environmental changes, soli mapping [E74-10173] p0008 N74-14041
 - Applications of remote sensing to apriculture p0009 N74-14076
 - Satellite geological and geophysical remote sensing of Iceland: Preliminary results of geologic, hydrologic, oceanographic, and agricultural studies with EATS-1 heaen [E74-10185]
 - p0033 N74-14996 Kansas environmental and resource study: A Great Plains agriculture, water resources, and pattern recognition [E74-10229] p0010 N74-15034
- AIR MASSES
 - On the plan of AMTEX observational problems p0040 N74-11246 AIR POLLUTION
 - Remote sensing of atmospheric turbidity variation by satellite p0068 A74-13153
 - Detection of particulate air pollution plumes from major point sources using ERTS-1 imagery p0011 A74-14019 Atmospheric constituent measurements using com-mercial 747 alriners
 - [NASA-TM-X-71469] p0014 N74-10359 Measurement of environmental pollution and its systemi
 - APTIC-42405 p0018 N74-14266

A-1

Air pollution measurements from satellites n0019 N74-15347 INACA CD. 2324 ATR WATER INTERACTIONS p0073 N74-11241 Arctic data buoys and AIDJEX Use of satellite infrared imagery, airborne expendable bathythermographs and airborne precision infrared thermamptains to ofer the mutual interaction of hurricanes a the upper mixed layer of the ocean p0040 N7 On the plan of AMTEX observational problems 50040 N74-11245 D0040 N74-11246 The North Pacific Experiment: A study of large scale ocean and atmosphere fluctuations in the 00040 N74-11249 The operation of radiosondes in the boundary layer over e sea 00041 N74-11264 AIRBORNE EQUIPMENT A multisensor system for airborne surveillance of n0011 A74-12764 nollution Arrcraft multispectral data systems D0069 A74-14485 Airborne spectroscopic measurement p0048 A74-16245 A new system for recording aircraft attitude --- airborne gyrostabilized opto-electronic sensing p0070 A74-16246 Study on the conditions of application of thermal measurements to archeological prospects cting o0012 A74-17343 Application of thermal imagery to the development of a p0048 A74-17809 Great Lakes ice information system Airborna profiling of ice thickness using a short pulse dar p0048 A74-17810 radar

cal sampling by light aircraft [USGS-BULL-1351]

a c la a

Demartment of Geology

F74-10108

[F74-10116]

[E74-10117]

[F74.10118]

[E74-10119]

nuwrave

[F74-10120]

[\$74,10120]

[F74-10131]

glaciology [E74-10137]

[E74.10151]

[E74-10166]

[674.10192]

[F74-10194]

[E74-10064]

[574.10093]

[F74-10051]

[E74-10013]

ALTIMETERS

neiahts

ALGORITHMS

Alaska as seen on ERTS-1 imagery

turbidity of Great Lakes waters

ALPS MOUNTAINS (EUROPE)

determination of the geoid

development and computer programming [NASA-CR-124004] p0

Oregon, Utah, Texas, and Nevada

ALGAE

or and use classification

the Alaskan environment

chail

nolar regions ... Canada Alaska Antarctica

The circulation of Prince William Sour

Airborne profiling of ice thickness using a short pulse [NASA.TM.X.71481] n0050 N74-11204

Preliminary design criteria, performance and limitations of an airborne laser bathymetric system D076 N74-15154 [40.767391] AIRBORNE/SPACEBORNE COMPUTERS

Tse computers --- Chinese pictograph character binary

image processor design for high speed applications p0059 A74-14909 Problems in data management for earth monitoring

missions [DGLR PAPER 73-109] n0059 A74-17205 AIRCRAFT INSTRUMENTS

A new system for recording aircraft attitude --- airborn gyrostabilized opto-electronic sensing p0070 A74-16246 ALABAMA

The applications of remote sensing to hydrology ---Watershed simulation model for streamflow forecas p0047 A74-12183

The applicability of remote sensing to the detection. identification, and monitoring of power transmission right-of-ways within selected areas of the TVA region [NASA-CR-135868] p0015 N74-11212 Potential of land use mapping in the TVA with hyper-

altitude and space photography [NASA-CR-136195] DOD16 N74-12189 ERTS-A imagery interpretation techniques in the Ter

ee Valley [E74-10098] o0065 N74-13025 Investigations using data in Alabama from ERTS-A --tand use mineral exploration, geology, hydrology, water resources, data processing, data management, marine invironments

E74-10124 00065 N74-13051 Some forest interpretation potentials of hyper-altitude photography and ERTS-A imagery applications and prognos-tications. Tennessee Valley test site [NASA-CR-136591] p0010 N74-15071

ALASKA Application of ERTS-1 imagery to the study of caribou movements and winter dispersal in relation to prevailing snowcover --- in Aleska [E73-11087]

00004 N74-10347 Evaluate ERTS imagery for mapping ng and detection of changes of snowcover on land and on glaciers --- Washing-ton, Alaska, and British Columbia [E74-10002] oD049 N74-11143

Arctic and subarctic environmental analyses utilizing ERTS-1 imagery --- snow cover, permafrost, vegetation, and ice mapping in Alaska

p0049 N74-11146 [E74-10005] ERTS-1 imagery use in reconnaissance prospecting: Evaluation of the commercial utility of ERTS-1 imagery in

structural reconnaissance for minerals and petroleum interpretation of Colorado region p0028 N74-11148 [E74-10007]

Evaluation of feasibility of mapping seismically active Alaska [E74-10045] n0029 N74-11166

An ERTS view of Alaska, a regional analysis of earth and water resources based on satellite imag

[NASA-CR-136073] p0082 N74-11280 Arctic and subarctic environmental analyses utilizing ERTS-1 imagery --- permafrost sediment transport, snow cover, ice conditions, and water runoff in Alaska [E74-10017] D0050 N74-12114

Evaluate ERTS imagery for mapping and detection of changes of snowcover on land and on glaciers --- Washington, Alaska, British Columbia, and U.S.S.R [E74-10037] n0051 N74-12125

Glaciological and volcanological studies in the Wrengeli Mountains, Alaska

[E74-10078] p0031 N74-12137

SUR IFCT INDEX Ocean geoid determination investigation --- by GEOS-C [NASA-TM-X-70551] 00045 N74-15074 An integrated system of geologic mapping and geochemi-ANALOG DATA p0031 N74-12162 SADE - A remote sensing system ANALOG TO DIGITAL CONVERTERS p0069 A74 14896 The cartographic application of ERTS/RBV imagery in Moire patterns and two-dimensional aliasing in line -0024 N74.12035 scenner data accusition systems Evoluation of feasibility of mapping seismically active Analog to digital conversion and processing of MSS data using a hybrid computer [E74-10033] -0032 N74-13043 -0063 N74.111ep ERTS-A data as a teaching and research tool in the ANNUAL VARIATIONS Monitoring the vernal advancement and retrogradation green wave effect) of natural vegetation --- Great Plains +0082 N74-13044 Sea, ice and surface water circulation. Alaskan continental Corridor [674.10113] 0006 N74 12040 00041 N74.13045 Monitoring the vernal advancement and refrogradation green wave effect) of natural vegetation n0052 N74-13045 00007 N74 13060 [F74 10143] Application of ERTS 1 imagery to the study of caribou ANTARCTIC REGIONS movements and winter dispersal in relation to prevailing Radiation temperatures of ground cover in the microw and infrared ranges measured from the Cosmos-384 n0007 N74-13047 p0067 A74-10779 satellite Geophysical investigations in Marie Byrd Land, Antare identification of phenological stages and vegetative types 00022 N74 10345 tica n0016 N74-13057 Microwave maps of the polar ice of the earth ... from Coordination and establishment of centralized facilities Vimbus-5 satellite and services for the University of Alaska ERTS survey of [NASA-TM-X-70493] 0039 N74-10373 The cartographic application of ERTS/ RBV imagery in p0065 N74-13058 polar regions [E74-10182] Identification, definition and mapping of terrestrial ecosystems in interior Alaska --- vegetation, land use. 00025 N74-14048 Applicability of ERTS to Antarctic iceberg resources harvesting sea ice for fresh water Drath-up 0024 N74-13063 Brak-up characteristics of the Chena River watershed, entral Alaska pQ044_N74-15008 F74 10198 Applicability of ERTS for surveying Antarctic iceberg p0054 N74-14019 resources [F74-10200] 00044 N74-15009 Arctic and subarctic environmental analyses utilizing APOLLO TELESCOPE MOUNT ERTS-1 imagery --- sediment transport, ice mapping, water ATM C and D panel, EREP cooling system contamination inoff nermefrost areas in Arctic regions of Alask problem --- on Skylab (NASA-TM-X-64788) 00054 N74.14034 The cartographic application of ERTS/RBV imagery in n0072 N74-10792 ARCHAEOLOGY Study on the conditions of application of thermal n0025 N74-14048 measurements to archeological prospecting Seismically active structural lineaments in south-central n0012 A74-17343 p0033 N74-14998 The hydrology of prehistoric farming systems in a central Arizona ecoto [E74-10175] Planning applications in east central Florida --- resources o0055 N74-14043 management and planning, land use, and lake eigal blooms in Brevard County from Skylab imagery ARCTIC OCEAN The Arctic data buoy A system for environmental philoring in the Arctic p0073 N74-11240 pD051 N74-12131 monitoring in the Arctic Evaluation of ERTS data for certain oceanographic uses Arctic data burys and AIDJEX nD073 N74-11241 --- sunglint, algal bloom, water temperature, upwelling, and Gravity surveys of the Arctic Ocean Basin [AD 766979] u0042 N74-13111 00041 N74-12147 ARCTIC REGIONS Microwave maps of the polar ice of the earth --- from Digital correction for high-resolution images p0059 A74-16266 Nimbus 5 sateRite The JSC clustering program ISOCLS and its applica-[NASA-TM-X-70493] n0039 N74 10373 ons p0063 A74-17579 Correlation signatures of wet soils and snows --- algorithm Arctic and subarctic environmental analyses utilizing ERTS-1 imagery --- snow cover, permafrost, vageration. and ice mapping in Alaska p0049 N74-11146 p0064 N74-11214 [E74 10005] Arctic and subarctic environmental analyses utilizing Mateorological interpretation of clouds or cloud systems ERTS-1 imagery --- permatrost sediment transport, snow cover, ice conditions, and water runoff in Ataska appearing on pictures of the Alpine region received from Earth Resources Technology Satellite (ERTS-1) [E74-10017] o0050 N74-12114 n0063 N74-11172 Gravity surveys of the Arctic Ocean Basin p0042 N74-13111 [AD-766979] Calibration and evaluation of Skylab altimetry for geodetic Redio-frequency radiometry as a remote sensing _ technique in maritime reconnaissance and marine sciences in a 00023 N74-11151 arthern auvitorment Terrain properties and topography from Skylab altimetry p0075 N74-13154 [CRC-TN-660] Arctic and subarctic environmental analyses utilizing p0004 N74-11164 ERTS-1 imagery --- sediment transport, ice mapping, water unoff, permatrost areas in Arctic regions of Alaska p0054 N74 14034 [E74-10166] The cartographic application of ERTS/RBV imagery in niar rem p0025 N74-14048 [574.10192] Arctic ice dynamics joint experiment, AIDJEX bulletin [PB-223387/2GA] D0043 N74-14105 ARID LANDS A study to explore the use of remote sensing to determine native arid plant distribution --- spectral reflectance p0008 N74-13025 [E74-10099] Dynamics of distribution and density of phreatophytes p0024 N74-12118 and other and-land plant communities [E74-10105] p0006 N74-13032 A study to explore the use of orbital remote sensing to p0024 N74-13064 determine native arid plant distribution --- Anzona p0006 N74-13038 [E74-10111] ARIZONA p0024 N74-14038 Remote sensing of soil moisture with microway p0003 A74-19022 radiometers Application of ERTS-1 imagery to detecting and mapping n0025 N74-15007 modern erosion features, and to monitoring erosional changes, in southern Arizona [E74-10074] p0029 N74-11189 ng to output form of Adaptation of computer programm altimeter data --- Sierra Nevada and Grand Canyon regions [E74-10087] p0064 N74-11198

[E74-10043] Geodetic analysis of Skylab altimetry preliminary data SL/2 EREP pass 9 --- time saries analysis of geoidal [E74-10086] p0023 N74-11197

Adaptation of computer programming to output form of attimeter data --- Sierra Nevada and Grand Canyon [F74-10087] p0064 N74-11198

Radar backscattering as a means for measuring ocean surface parameters using \$193 altimetry and \$190B nhotocraphy [E74-10092] n0039 N74-11202

Terrain properties and topography from Skylab altim-

[E74-1002B] Calibration and evaluation of Skytab altimetry for geodetic determination of the geoid

[E74-10138] Terrain properties and topography from Skylab altim-

[E74-10170] Catibration and evaluation of Skylab altimetry for geodetic determination of the geoid

[E74-10199] Radar backscattering as a means for measuring oce surface parameters using S193 altimetry and S1908 n0044 N74-15017 F74-102091

A joint meteorological, oceanographic and sensor evalua-tion program for experiment \$193 on Skylab p0076 N74-15038 [674-10233]

Determination of species --- spectral signatures for dominant Arizona desert scrub plant species and soil surface backgrounds [E74-10089]

50005 N74-11200 Land use mapping and modelling for the Phoenix Quadrangle [E74-1004 1]

p0015 N74-12129 In situ spectroradiometric calibration of EREP imagery and oceanography of Block Island Sound --- surface rock structures of Arizona 1£74-10071)

p0041 N74-12135 Applications of ERTS-1 Data Collection System (DCS) in the Arizona Regional Ecological Test Site (ARETS) water management, streamflow rates, flood control [274-10104] https://www.nater.com/control

p0052 N74-13031 Dynamics of distribution and density of phrastophytes

and other erid-land plant communities [E74-10105] 00008 N74-12022 A study to explore the use of orbital remote sensing to determine native arid plant distribution --- Arizona

[F74-10111] p0006 N74-13038 The hydrology of prehistoric farming systems in a central yaru,

- E74-10175 p0055 N74-14043 A reconnaissance space sensing investigation of crustal structure for a strip from the eastern Sierra Nevaria to the Colorado Plateau [E74-10207]
- 00034 N74-16016 Automated thematic mapping and change detection of ERTS-A images --- digital interpretation of Arizona image-
- E74-10236 n0025 N74-15041 ARIZONA REGIONAL ECOLOGICAL TEST SITE
- Applications of ERTS-1 Data Collection System (DCS) in the Arizona Regional Ecological Test Site (ARETS) ---water management, streamflow rates, flood control [E74-10104] n0052 N74-

p0052 N74-13031 ARRAYS

A study on processing equipment for large arrays [ESR0-CR(P)-306] p0074 N74-12903 ARTIFICIAL SATELLITES

Possibility of mapping the ice situation on large lakes by photographs from artificial earth satellites p0076 N74-15343

ASIA A study of morphology, provenance, and movement of desert sand seas in Africa, Asia, and Australia [E74-10129] p0016 N74-13056

- Analysis of snow cover distribution from aerophotography data over experimental mountain basin of Varzob Ri p0053 N74-13348
- A study of morphology, provenance, and movement of desert sand seas in Africa, Asia, and Australia [£74-10187] p0017 N74-14053

ASTRONOMY NRL Progress Report, May 1973 --- including research

- in astronomy and oceanology [PB-223053/0] p0044 N74-14700 ATLANTIC OCEAN
- Detailed geoid computations for GEOS-C altimeter experiment areas --- gravimetric geoid for Atlantic and northeast Pacific Ocean areas
- [NASA-TM-X-70503] p0023 N74-10371 Dynamics of plankton populations in upwelling areas ··· coastal water off northwest Africa
- E74-10046 n0039 N74-11167 Offshore telemetering buoy for real-time monitoring of
- sensor performance p0073 N74-11235 Evaluation of ERTS data for certain oceanographic uses p0073 N74-11235
- --- sunglint, algal bloom, water temperature, upwelling, and turbidity of Great Lakes waters E74 10093 n0041 N74-12147
- Dynamics of plankton populations in upwell Atlantic waters off Northwest Coast of Africa upwelling areas F74-10165

p0043 N74-14033 A joint meteorological, oceanographic and si tion program for experiment \$193 on Skylab A joint meteorological, ocean ic and sensor evalua-

E74 10322 p0076 N74-15038 ATMOSPHERIC ATTENUATION

Machine processing of ERTS and ground truth data p0062 A74 17572 Investigation of techniques for correction ERTS data for

atmospheric affects [NASA-CR-132860] p0063 N74-10380 Study of atmospheric effects in Skylab data [E74-10239] D0076

p0076 N74-15043 ATMOSPHERIC BOUNDARY LAYER

- The operation of radiosondes in the boundary la p0041 N74-11264 the sea ATMOSPHERIC CIRCULATION
- A study of large scale The North Pacific Experiment ocean and atmosphere fluctuations in the Pacific D0040 N74-11248
- The Eole experiment --- balloon tracking to determine erime stmospheric circulation p0040 N74-11258 marine atmospheric circulation A note on the FM-CW radar as a remote probe of the p0041 N74-11265
- Pacific trade wind inversion ATMOSPHERIC COMPOSITION Laser-Reman radar for the remote measurement of
- atmospheric molecular constituents p0068 A74-13138 ATMOSPHERIC MODELS Transequatorial effects of sea-surface temperature
- Transequatorial effects of ace-softed to the anomalies in a global general circulation model p0037 A74-10383

Investigation of atmospheric effects in image transfer Investigation of atmospheric eneuts in mage transfer --- models of atmospheric effects on image transfer p0075 N74-14014

ATMOSPHERIC MOISTURE Statistical estimation of precipitable water with SIRS-B water vapor radiation measurements _p0047_A74-11335

- ATMOSPHERIC OBTICS Remote wind profile measurement at optical frequ
- 0D071 A74 17571 using a spectral density approach ATMOSPHERIC RADIATION
- Cloud narameters measured from the Cosmos-384 entallita n0037 A74-10780 MOSPHERIC SCATTERING
- Laser-Reman radar for the remote measurement of atmospheric molecular constituents p0068 Study of atmospheric effects in Skylab data p0068 A74-13138 [F74-10239] n0076 N74.15043
- ATMOSPHERIC TEMPERATURE Determination of stratospheric temperature and height
- gradients from Nimbus 3 radiation data D0067 A74-11338 ATMOSPHERIC TURRIUSAICS
- Applications of real-time processing to n0071 A74.17987 ATS 1
- An analog reception of the SSCC pictures --- description of ATS 1 spin scan cloud camera sy
- p0073 N74-11259 ATTITUDE CONTROL
- The Skylark earth-observation platform linescan equipment p0 ATTITUDE INDICATORS n0070 A74-17520
- A new system for recording aircraft attitude --- airborne gyrostabilized opto-electronic sensing p0070 A74-16246 AUSTRALIA
- Image processing and enhancement applied to ERTS photographs - A case study of the Bay of Carpentaria pOOSB A74-14899
- Dinitised analysis of Skylark rocket import Global detailed gravimetric geoid --- based on comit-odel detailed gravimetric geoid --- based on comit-
- model derived from satellite tracking and surface gravity deta INASA-TM-X-70492i D0023 N74-10374
- A study of morphology, provenance, and movement of desert sand seas in Africa, Asia, and Australia [E74-10129]
- p0016 N74-13056 A study of morphology, provenance, and movement of desert sand seas in Africa, Asia, and Australia [E74-10187] p0017 N74-14051
- AUSTRIA
- Meteorological interpretation of clouds or cloud systems appearing on pictures of the Alpine region received from the Earth Resources Technology Satellite (ERTS-1) E74-10051 p0063 N74-11172

AUTOMATIC CONTROL

- Automatic focus control for facsimile cameras [NASA-CASE-LAR-11213-1] p0072 N74-10420
- AUTOMATIC PICTURE TRANSMISSION
 - Ground stations, especially user stations for meteorology and earth resources surveys State of the art and develop-
 - mental trends [DGLR PAPER 73-111] D0059 A74-17207

в

BACKSCATTERING

RSCATTENING Remote water guality measurements with a lidar p0067 A74-12763 polarimeter Moisture dependency of radar backscatter from irrigated and non-irrigated fields at 400 MHz and 13.3 GHz

- p0002 A74-17498 Remote sensing geophysics from Skylab --- comparison of theoretical scattering model with Skylab Radscat data for Tonopah, Nevada test site
- E74-10057 p0029 N74-11178
- Radar backscattering as a means for measuring ocean surface parameters using \$193 altimetry and \$1908 notography [E74-10092] p0039 N74-11202
- Radar backscattering as a means for measuring ocean surface parameters using \$193 altimetry and \$1908 photography [FT4. 10209] p0044 N74-15017
- BALLOON SOUNDING
- Means of acquisition and communication of ocean data. Volume 2. Surface, sub-surface and upper-air observations WMO conterence, Tokyo, 1972
- [WMD-350] n0073 N74-11219 NEXAIR: Development of a new upper-air sounding p0073 N74-11260 system
- Atmospheric measurements over the tropical oceans using superpressure balloons n0041 N74-11263 BALTIC SEA
- Remote sensing system for the oil and ice watch in the altic p0013 A74-18904 Baltic BATHYMETERS
- ADP of airborne line scan imagery for near-shore bathymetry --- Automatic Data Proces
 - p0037 A74-14484 Coastal bathymetric plotting
- [AD-767721] n0045 N74-15082

Preliminary design criteria, performance and limitations of an airborne leser bathymetric system [AD-767391] p0076 N74-15154

- BATHYTHERMOGRAPHS Use of satellite infrared imagery, airborne expendable bathythermographs and airborne precision infrared thermometers to infer the mutual interaction of hurricenes and 60040 N74-11945 the upper mixed layer of the ocean BAYES THEOREM
- Estimation of proportions of objects and determination of training sample-size in a remote sensing application p0071 A74-17577
- BAYS ITOPOGRADUIC SEATIORS) Image processing and enhancement applied to ERTS photographs - A case study of the Bay of Carpentaria
- p0058 A74-14899 Skylab/EREP application to ecological, geological and
- oceanographic investigations of Delaware Ba [E74-10204] p0083 N74-15012 BEAUFORT SEA (NORTH AMERICA)
- Nasa remote sensing of sea ice in AIDJEX p0040 N74-11223
- REDROCK Equipment for carrying out quantitative
 - ive geoelectromag-p0027 A74-14932 netic model experiments BEIGIUM
 - Relationship between snow cover and discharge and water quality of watersheds, Ardennes (B [274-10158] n0 : (Belgium) n0054 N74-14026
 - BERING SEA Sea, ice and surface water circulation. Alaskan continental chatt
 - [E74-10118] p0041 N74-13045
 - BIBLIOGRAPHIES An annotated bibliography of aerial remote sensing in coastal engineering [AD-766720]
 - n0041 N74-12202 Basic principles of remote sensing --- bibliography
 - c0075 N74-14069 BIGHORN MOUNTAINS (MT-WY)
 - Utilizing EATS-1 imagery for tectonic analysis through study of the Bighorn Mountains Region [E74-10122] p0032 N74-13049 BINARY DATA
 - Information preserving coding for multispectral data p0062 A74-17573
- BIOTELEMETRY

[NASA-CR-136271]

[E74 10152]

IC00-1332-87L

forest stre

[E73-11166]

Georgia test sites [E74-10123]

Hills test sites [E74-10127]

sites [E74-10161]

[274-10071]

BLOCK ISLAND SOUND (RI)

structures of Arizona

BLACK HILLS (SD-WY)

Area.

- Raptor conservation and management applications of bio-telemetry studies from Cedar Creek Natural History Area p0009 N74-14906 [COO-1332-87]
- BIADS
 - Utilization of Skylab (EREP) system for appraising changes in continental migratory bird habitat [674-10009] p0005 N74-12112
- Appraising changes in continental migratory bird habit a t p0005 N74-12127 [E74-10039] Utilization of Skylab (EREP) system for appraising

The use of color infrared photography for wetlands

Utilization of Skylab (EREP) system for appraising

habitat assessment

Raptor conservation and management applications of bio-telemetry studies from Cedar Creek Natural History

LOCK AND WHITE PROTOGRAFTT Location of flowing artesian wells and natural springs using thermal infrared imagery p0047 A74-14881

Inventory of forest and rangeland resources, including

Inventory of forest and rangeland resources, including

forest stress --- Black Hills, Manitou, Colorado, and Atlanta.

Inventory of forest and rangeland and detection of forest stress --- Manitou, Colorado, Atlanta, Georgia, and Black

Inventory of forest and rangeland resources, including forest stress --- Georgia, Colorado, and Black Hills test

In situ spectroradiometric calibration of EREP imagery and oceanography of Block Island Sound --- surface rock

In situ spectroradiometric calibration of EREP imagery

In situ spectroradiometric calibration of EREP imagery

and oceanography of Block Island Sound [E74-10144] n0

and oceanography of Block Island Sound [E74-10177] n0

p0005 N74-12130

p0052 N74.13101

p0008 N74-14020

p0009 N74-14906

p0004 N74-10349

p0007 N74-13050

o0007 N74-13054

p0008 N74-14029

p0041 N74 12135

p0042 N74-13070

p0075 N74-14044 A-3

changes in continental migratory bird habitat [E74-10063] p0000

changes in continental migratory bird habitat

BLACK AND WHITE PHOTOGRAPHY

BOUNDA

lication and evaluation of ERTS color composites for Application and evaluation of ERTS color composites for natural resources inventory --- hydrology, geamorphology, volcanology, geotogy, soils, and vegetation of Bolivia [E74-10085] p0082 N74-11196

Petrolaum exploration subprogram; Geological interpretation of proportional imagery from ERTS-A satellite [F74-10213] p0034 N74-15020

P0034 N74-15020 Hydrology subprogram: Preliminary study of the Salar de Uyuni and Coipasa region [C74-10214]

[E74-10214] pourse into inter-Geomorphology subprogram: Geomorphological map of Occidental region of Bolivia, utilizing ERTS imagery [E74-10215] p0034 N74-15022

Space photomap of the Subre - Bolivia region 74-102 [6] p0025 N74-15023

[E74-10216 LC /4- 102 T0) p0025 NT4-15023 Regional geology subprogram: Geological interpretation of ERTS imagery of the occidental region of Bolivia [E74-10217] p0034 NT4-15024

Volcanism subprogram: Volcanological interpretation of the perihern part of the Occidental Conditians of Bolivia. utilizing ERTS imagery

p0034 N74-15025 [F74-1021B]
 [E /4-1021B]
 p0/034 rt/4-150/25

 Oil exploration subprogram geological interpretation of images provided by the ERTS-A satellite --- Bolivia

 [NASA-TT-F-15265]
 p0035 N74-15070

Tectonic physics subprogram structural geology of Bolivia's northern high plateau (southern Peru and northern

Chile n0035 N74-15072 [NASA-TT-F-15263] DOLLWORMS

Evaluation of remote sensing in control of pink bollworm in cotton --- Southern California deserts ь в0005 N74-12117 [574-10026]

BOUNDARY LAYERS CUNDARY LATENS Remote sensing of ocean current boundary layer ---Caribbean Sea and Pacific waters off Oregon

D0039 N74-11180 1E74-10059 Remota sensing of ocean current boundary layer --- Loop Current in Gulf of Mexico

D0045 N74-15046 [574.10242] Remote sensing of ocean current boundary layer [E74-10243] p0045 N74-15047

BOUNDARY VALUE PROBLEMS

Machine boundary finding and sample classification of mately sensed agricultural data p0003 A74-17578 BRAZIL

Skylab short-lived event alert program --- volcanic skylab short-lived avait after program --- volcance eruptions, forest fires, forest infestation, earthquakes, floods, and seaweed infestation [E74-10147] p0032 N74-14015

BRIGHTNESS

Brightness maps of the sarth, plotted from Zond interplan etary probe photographic data BRIGHTNESS TEMPERATURE D0021 A74-12579

Rediation temperatures of ground cover in the microwave and infrared ranges measured from the Cosmos-384 p0067 A74-10779 satellite

Cloud parameters measured from the Cosmos-384 pD037 A74-10780 satellite Effect of sea state on brightness temperature

[AD-785996] p0041 N74-11282 BUOYS

Means of acquisition and communication of ocean data. Volume 2: Surface, sub-surface and upper-air observations ... WMO conference, Tokyo, 1972 Dama 0. 2501 n0073 N74-11219

Offshore telemetering buoy for	real-time monitoring of
sensor performance	p0073 N74-11235
French experiments with buoys	··· application to Eole
satellite program	p0073 N74-11236
An automatic light buoy	p0073 N74-11237
Marine meteorological buoys of th	ne Japan Meteorological
Agency	p0073 N74-11239
The Arctic data buoy. A sys	stem for environmental
monitoring in the Arctic	p0073 N74-11240
Arctic data buoys and AIDJEX	p0073 N74-11241
National data buoy sensor syst	em for measuring

meteorological and oceanographic parameters p0073 N74-11251

С

CALIBRATING

Evaluation of ERTS-1 image sensor spatial resolution in photographic form --- microdensitometer and radiometer

[E74-10055] p0064 N74-11176 In situ spectroradiometric calibration of EREP imagery and oceanography of Block Island Sound [E74-10144] p0042 N74-13070

CALIFORNIA

Analyses and applications of multiple cycles of ERTS-1 imagery over County of Los Angeles - Assessment of data utility for urban development and ragional planning p0011 A74-14877

Use of satellite date for mapping snow cover in the estern United States p0047 A74-14882 western United States A method for digital image registration using a mat-hematical programming technique p0061 A74-17549 Urban land-use mapping by machine processing of ERTS-1 multispectral data - A San Francisco Bay Area example p0012 A74-17552

-

Application of real-time mass spectrometric techniques to environmental organic geochemistry. II - Organic matter in San Francisco Bay area water p0027 A74-17870

Acquisition and analysis of coastal ground-truth data for for Santa Monica Bay and Santa Barbara Channel [E74-10023] p0063 N74-11158

Adaptation of computer programming to output form of altimater data --- Sierra Nevada and Grand Canyon

regions [E74,10087] p0064 N74-11198 Evaluation of ERTS date for certain hydrological uses

Sierra Nevada Mountains and Lake Ontario D0050 N74-11199 [F74-10088] California coast nearshore processes study --- nearshore

currents, estuarine flushing, season river discharges, and earshore sediment dispersion p0050 N74-12113 [E74-10011]

An integrated study of earth resources in the State of Catifornia based on Skviab and supporting aircraft data Resource and environment management in northern and southern Californie and desert areas p0082 N74-12118 [F74-10019]

An integrated study of earth resources in the State of California based on ERTS-1 and supporting aircraft data -- agricultural surveys, regional planning, water resources management, soil mapping, and environmental manage-

D0082 N74-12124 1674-100361 An integrated study of earth resources in the State of California based on ERTS-1 and supporting aircraft data. volume 1 --- water resources, crop identification, computer programming, land use, and vegetation [F74-10065]

00015 N74-12132 An integrated study of earth resources in the State of California based on ERTS-1 and supporting aircraft data, volume 2 river meanders, environmental channes, digital processing, agriculture, education, and mapping salt effected

[E74-10066] n0015 N74-12133 Celifornia coast nearshore processes study --- nearshore currents, sediment transport, estuaries, and river discharge [£74-10079]

n0051 N74-12138 Plan for the uniform mapping of earth resources and environmental complexes from Skylab imagery natural environmental complexes from exylad imagery --- hatural vegetation of Colorado Plateau and rice crops in Northern Great Vallay, California

[E74-10095] o0006 N74-12149 Thermal surveillance of volcances of the Cascade Range utilizing ERTS DCP systems and imagery

a0031 N74-13030 [F74-10103] The application of Skylab imagery to analysis of fault toctonics and earlinguake hezards in the Peninsular Ranges. thern Celifornia

p0032 N74-13041 [E74-10114] An integrated study of earth resources in the state of California using remote sensing techniques --- planning and manegement of water resources

p0053 N74-14006 [E74-10136] 274-10136) p0053 N74-14006 Definition of earth resource policy and management roblems in California p0082 N74-14007 User requirements for the application of remote sensing

in the planning and management of water resource systems p0054 N74-14008 California

Remote sensing data as an aid to resource management ni northern Californta --- water resources, land use, and wildlands p0054 N74-14009

River meander studies --- correlation between discharge spectra and river meander power spectra p0054 N74-14010

Assessment of resources in the central regional test site -- population estimation, vegetation mapping, and fand use analysis p0017 N74-14011 use snalvere Cartographic evaluation of Skylab-A S-192 scenned

images --- Chesapeake Bay, San Francisco Bay, North and South Dakota (E74-10157) a0024 N74-14025

An integrated study of earth resources in the state of Celifornia based on ERTS-1 and supporting aircraft data

Principal sources and dispersal patterns of suspended particulate matter in nearshore surface waters of the northeast Pacific Ocean --- California coastal waters

74-10186] p0043 N74-14050 Multispactral signatures in relation to ground control [E74-10186] signature using nested sampling approach --- selected California sites

[E74-10189] n0075 N74-14053 Plan for the uniform mapping of earth resources and invironmental complexes from Skylab imagery --- vegeta-

tion of Colorado Plateau and rice crops in California [E74-10201] p0009 N74-1 p0009 N74-15009 Fault pattern at the northern end of the Death Valley -Furnace Creek fault zone, California and Nevada

p0033 N74-15013 [E74-10205] A reconnaissance space sensing investigation of crustel structure for a strip from the eastern Sierra Nevada to the Colorado Plateau [E74-10207] p0034 N74-15015

CANADA

Airborne spectroscopic measurement over wate D0048 A74-16245

ERTS Quicklook system at PASS ---- display and recording equipment at Prince Albert Satellite Station 00070 A74-16749

SUR IECT INDEX

Evaluate ERTS imagery for mapping and detection of changes of snowcover on land and on glaciers --- Washing-ton, Ataska, and British Columbia

[E74-10002] 00049 N74-11142 ERTS-1 imagery use in reconnaissance prospecting Evaluation of the commercial utility of ERTS-1 imagery in structural recognissance for minerals and petroleum ...

interpretation of Colorado region 00028 N74-11148 [F74-10007] Evaluate ERTS imagery for mapping and detection of

changes of snowcover on land and an glaciers --- Washing-ton, Alaska, British Columbia, and U.S.S.R. o0051 N74-12125 [F74-10037]

Evaluation of ERTS data for certain oceanographic uses

0041 N74-12142 1574-10093 The cartographic application of ERTS/RSV imagery in

polar regions --- Canada, Alaska, Antarchica [E74-10108] 0002 D0024 N74-13035 Radio-frequency radiometry as a remote sensing tech-

naux-merupency reconneissence and manne sciances in a northern environment [CRC-TN-660] 00075 N74 13154

CARBON DIOXIDE

A cloud physics investigation utilizing Skylab data ---oxygen and carbon dioxide transmittances, cloud models, and scattering calculations

n0065 N74-14023 [674.10155] CARIBBEAN SEA

Global detailed gravimetric geoid --- based on gravity model derived from satellite tracking and surface gravity

NASA-TM-X-70492 p0023 N74-10374

Remote sensing of ocean current boundary layer ---Caribbean Sea and Pacific waters off Oregon n0039 N74-11180 [F74-10069]

Remote detection of ocean features in the Lassar Antillas using ERTS-1 data [E74-10240] -0044 N74.15044

CARIBOUS

Application of ERTS-1 imagery to the study of caribou movements and winter dispersal in relation to prevailing snowcover ---- in Alaska n0004 N74-10247

[E73-11087] Application of ERTS-1 imagary to the study of caribou movements and winter dispersel in relation to prevailing -

00007 N74-13047 [E74-10120] CASCADE RANGE (CA-OR-WA)

Thermel surveillance of volcaones of the Cascade Range tilizing ERTS DCP systems and image p0031 N74-13030 [E74-10103]

CELESTIAL GEODERY

Satellite redar eltimetry - Application to geodesy p0021 A74-12787

CENSUS Population estimation from ERTS imagery - Methodology of evaluation p0011 A74-14488 and evaluation

Urban and regional land use analysis: CARETS and Census Cities experiment package [274-10047] p0014 N74-11188

Lisben and regional land use analysis: CARETS and Census Cities experiment package --- land use information system and environmental impact

p0014 N74-11169 [E74 10048] Urben and regional land use analysis: CARETS and Census Cities experiment package --- tand use classification

and information system [E74-10049] p0014 N74-11170

CENTRAL AMERICA

Volcanic activity and satellite-detected thermal anomalies at Central American volcanoes [E74-10068] n0029 N74-11185

CENTRAL ATLANTIC REGIONAL ECOL TEST SITE Urban and regional land use analysis: CARETS and

isus Cities experiment package p0014 N74-11168 [E74 10047]

Urban and regional land use analysis: CARETS and Census Cities experiment package --- land use information system and environmental impact

[E74 1004B] B0014 N74-11169 Urban and regional land use analysis: CARETS and

Census Cities experiment package --- land use classification nd information system p0014 N74-11170 E74-10049

Central Atlantic Regional Ecological Test Site (CARETS) A prototype regional environmental information systi [274-10109] DO015 N74-130 p0016 N74-1303B CENTRAL PROCESSING UNITS

The dasign and use of special purpose processors for the machine processing of ramotaly sensed data

Tse computers --- Chinese pictograph character binary

image processor design for high speed applications

CHARACTER RECOGNITION

o0081 A74-17547

p0059 A74-14903

SUBJECT INDEX

CHEMICAL PROPERTIES

HEMICAL PROPERTIES Water quality parameters of harbors of Charlotte Amalie, St. Thomas, Virgin Islands: Acquisition of in situ water date, intercorrelation of selected water parameters, and initial correlation of these in situ biological, chemical and physical date with ERTS-1 bulk CCT MSS band 5 data o0019 N74-15004

CHENA RIVER BASIN (AN)

Break-up characteristics of the Ohena River watershed. [F74.10151] p0054 N74-14019

CHESAPEAKE BAY (US) Geological survey of Maryland using EREP flight data • mining. mapping, Chesepeake Bay islands, coastal water

features [E74.10004] 00028 N74-11145

To relate chlorophyll and suspended sediment content in the lower Chesapeeke Bay to ERTS-1 imagery [E74-10021] p0049 N74-11156

p0049 N74-11158 Investigation to relate the chlorophyll and suspended sediment content in the waters of the lower Chesepeake Bay to ERTS-1 imagery

[F74-10067] p0050 N74-11184 Collection and analysis of remotely sensed data from the Rhode River estuary watershed --- ecological parameters

of Chesapeaka Bay [NASA-CR-62097] p0051 N74-12166 Overall evaluation of ERTS imagery for cartographic

apolioazioa --- Upper Chesapeake Bay [E74-10106] 00024 N74-13033

Cartographic evaluation of Skylab-A S-192 scanner images --- Chesapeake Bay, San Francisco Bay, North and South Dakota [E74-10157] n0024 N74-14025

CHILE Volcanism subprogram: Volcanological interpretation of

the northern part of the Occidental Cordillera of Bolivia, utilizing ERTS imagery [E74-10218]

n0034 N74-15025 Tectonic physics subprogram structural geology of Bolivia's northern high plateau (southern Peru and northern Chile

[NASA-TT-F-15263] 00035 N74-15072 CHINA

A study of morphology, provenance, and movement of desert sand seas in Africa, Asia, and Australia [E74-10187] p0017 N74-14051

CHLOROPHYLLS

Plant size, leaf structure, spectra, and chiorophyli content of normal and chiorotic sorghum plants and correlations with density readings from aerial, infrared color, positive film transparencies p0001 A74-14481 p0001 A74-14481

Plant size, etc., and aerial fitms --- chtorophyll concentra tion correlation to film density p0003 A74-18577

To relate chlorophyll and suspended sediment content in the lower Chesapeake Bay to ERTS-1 imagery [E74-10021] p0049 N74-11156

Dynamics of plankton populations in upwelling areas --coastal water off northwest Africa [F74-10046] p0039 N74-11167

investigation to relate the chlorophyli and suspended sediment content in the waters of the lower Chesepeake Bay to ERTS-1 imagery

[E74-10087] D0050 N74-11184 Oetection of ocean color changes from high altitudes [NASA-TM-X-70559] p0045 N74-15061

CHRORY (IM-A-2023) p0045 N74-15061 CHRONOPHOTOGRAPHY Study of time-legale data processing fon dynamicihydro-logic conditions -- Texas

[E74-10102] p0052 N74-13029 Study of time lapse data processing for dynamic hydrotopic conditions --- Mt. Rainier, Washi nato

10154 p0054 N74-14022 CIRRUS CLOUDS Application of ERTS data to the detection of thin cirrus

and clean air turbulence [E74-10230] p0076 N74-15035

CITIES

Urban and regional land use analysis: CARETS and Cansus Cities experiment package [E74-10047] p0014 N74-11188

Urban and regional land use analysis: CARETS and Census Cities experiment package --- land use information

system and environmental impact [E74-10048] p0014 N74-11169 Urban and regional land use analysis: CARETS and Census Cities experiment package --- land use classification and information system [E74-10049]

p0014 N74-11170 CLASSIFICATIONS

Feature selection via an upper bound /to any degree tightness/ on probability of misclassification p0070 A74-17567

Extraction and classification of objects in multispectral nages p0062 A74-17568 The use of the modified Cholesky decomposition in

divergence and classification calculations p0062 A74-17589

Deriving spectral and spatial features to establish a hierarchical classification system p0082 A74-17575 Notes for the improvement of the spatial and spectral

data classification method --- automatic classification and mapping of earth resources satellite data [NASA-TM-X-64801] p0066 N74-15058 CLEAR AIR TURBULENCE

Application of ERTS data to the detection of thin cirrus and clean air turbulance 1674-10230

00076 N74-15035 CUMATOLOGY

Climatology and the space program -- atmospheric parameters effects on space vehicles design and mission analysis p0081 A74-17858

Evaluation of data utility for earth sciences from methodi cal point of view --- geomorphology, climatology, structural geology, cloud formations, tectonics [E74-10249] p0035 N74-15050

CLOUD COVER

Cloud parameters measured from the Cosmos-384 tellite : p0037 A74-10780 satellite Precipitation estimates from meteorological satellite data Precipitation estimates from meteorological satellite data - polar orbiting satellite photographs of cloud cover to

estimate total precipitation over Flathead River Ba Ldontana p0053 N74-13381

Montana p0053 N74-13381 Meteorological data. Volume 139, no. 1: The European climatology 1973. Weather satellite data from the Berlin xorne of reception, part 1 p0055 N74-15324 CLOUD PHOTOGRAPHY Meteorological interpretation of clouds or cloud systems

appearing on pictures of the Alpine region received from the Earth Resources Technology Satellite (ERTS-1) E74-10051 p0063 N74-11172

An analog reception of the SSCC pictures --- description of ATS 1 spin scan cloud camera system

CLOUD PHYSICS

A cloud physics investigation utilizing Skytab data ----oxygen and carbon dioxide transmittances cloud models. and scattering-calculations [E74-10155] o0065 N74-14023

CLOUD SEEDING

Monitor weather conditions for cloud seeding control ---Colorado River Basin [574-1014A]

p0052 N74-13072 COACHELLA VALLEY (CA)

The application of Skylab imagery to analysis of fault tectonics and earthquake hazards in the Peninsular Banges, them California southern Calif [E74-10114] p0032_N74-13041

COAL

Study of application of ERTS-A imagery to fracture-related mine safety hazards in the coal mining industry -----0030 N74-11195

[E74-10083] Directional properties of coal and their utilization in

underground gasification experiments o0031 N74-12159 COASTAL CURRENTS

California coast nearshore processes study --- nearshore currents, estuarine flushing, season river discharges, and nearshore sediment dispersion [674-10011] p0050 N74-12113

COASTAL ECOLOGY

The activities of the CERGH in the field of teledetection of terrestrial resources p0068 A74-12956 COASTAL PLAINS

Application of ERTS-1 data to the protection and management of New Jersey's coastal environment [274-10010]

COASTAL WATER

The techniques of exploitation of ERTS-1 data used in the FRALIT program p0037 A74-12958 ADP of airborne line scan imagery for near-shore bathymetry --- Automatic Data Processi

Classification of turbidity levels in the Texas marine astel zone p0038 A74-17564 coastal zone Application of remote sensing to study nearshore

irculation --- in coastal waters of Virginia NASA-CR-1358271 p0038 N74-10356

Application of ERTS-1 data to the protection and management [E74-10D10] ent of New Jersey's coastal environment 00014 N74-11149

Acquisition and analysis of coastal ground-truth data for correlation with ERTS-1 imagery --- surface radiance data for Santa Monica Bay and Santa Barbara Channel [E74-10023] p0063 N74-11158

Dynamics of plankton populations in upwelling areas coastal water off northwest Africa

[E74-10046] p0039 N74-11167 Mapping coastal vegetation, land use and environmental spact from ERTS-1 --- Delaware Bay area

[E74-10069] p0081 N74-11186

California coast nearshore processes study --- nearshore currents, estuarine flushing, season river discharges, and nearshore sediment dispersion [E74-1001] p0050 N74-12113 p0050 N74-12113

California coast nearshore processes study --- nearshore currents, sediment transport, estuaries, and river discharge [E74-10079]

p0051 N74-12138 Study of the application of remote sensing data to land use planning on the Mississippi Gulf Coast [E74-10115] p00 p0016 N74-13042

Mapping coastal vegetation, land use and environmental m ERTS-1 --- Delaware coastal zone

[F74-10132] p0016 N74-13059

Monitoring coastal water properties and circulation from ERTS-1 --- Delaware Bay [F74.10133] n0042_N74-13060

Principal sources and dispersal patterns of suspended particulate matter in nearshore surface waters of the northeast Pacific Ocean California coastal waters

p0043 N74-14050 [E74.10186] Evaluation of submarine strain-gage systems for monitor

ing coastal sediment migration [NASA-CR-132366] 00043 N74-14081 Coastal bethymetric plotting

n0045 N74-15082 COASTS

An annotated bibliography of aerial remote sensing in coastal engineering [AD-766720] p0041 N74-12202

COMERENT RADAR

Base plant correlator --- with capability of processing phase histories of side-looking interferometric opherent ranars

[AD-759512] n0072 N74 10405 00.00

Detection of ocean color changes from high altitudes [NASA-TM-X-70559] p0045_N74.15061 COLOR PHOTOGRAPHY

Color and color variation of a hardwood forest a on color infrared film p0001 A74-14482

Some digital techniques for enhancing ERTS imagery n0069 A74 14890 Fast automated analysis and classification of color

pictures by signature and pattern recognition using a color scanner p006Z A74-17574

Interpretation of soils --- aerial color imagery data duction p00003 A74-18581 reduction

Application and evaluation of ERTS color composites for volcanology, geology, soils, and vegetation of Bolivia [E74-10085] p0082 N74-11196

The use of color infrared photography for wetlands mapping with special reference to shoreline and waterfowl habitat accesement

[NASA-CR-136271] p0052 N74, 13101

p0007 N74-13050

n0007 N74-13054

n0052 N74-13072

p0008 N74-14029

p0009 N74-14999

p0033 N74-15010

p0066 N74-15016

p0034 N74-15029

p0009 N74-15032

p0030 N74-12115

p0006 N74-12149

p0009 N74-15009

p0034 N74-15015 A-5

tel satellite data

Microwave signatures of snow and fresh water ice [NASA-TM-X-70515] p0049 N74-11 p0049 N74-10381

COLORADO

orgia test sites [E74.10112]

Hilk test sites

[E74-10127]

[F74-10146]

[E74-10161]

[F74-10195]

[E74-10202]

E74-10208

[F74-10224]

74-10227]

Colorado Plateau

Great Velley, California [E74-10095]

E74-10018

[E74-10201]

Colorado Plateau [E74-10207]

COLORADO PLATEAU (US)

[NASA-IM-A-(U315] proves IN/4-10361 ERTS-1 imagery use in reconnaissance prospecting: Evaluation of the commercial utility of ERTS-1 imagery in structural reconnaissance for minerals and petroleum --interpretation of Colorado region [E74-10007] n0028 N74-11148

Geologic and mineral and water resources investigations western Colorado, using Skylab EREP data In western Colorado, using Skylab EHEP data [E74-10014] p0028 N74-11152 Inventory of forest and rangeland resources, including forest stress --- Black Hills, Manitou, Colorado, and Atlanta.

Inventory of forest and rangeland and detection of forest

stress --- Manitou, Colorado, Atlanta, Georgia, and Black

Monitor weather conditions for cloud seeding control Colorado River Basin

Inventory of forest and rengeland resources, including forest stress --- Georgia, Colorado, and Black Hills test

for selected cover types in the Colorado Mountains, using automatic data processing techniques

Geologic and mineral and water resources invastigations

An interdisciplinary analysis of multispectral satellite data

Geologic and mineral and water resources investigations western Colorado, using Skylab EREP data

An interdisciplinary analysis of multispectral satellite data

for selected cover types in the Colorado Mountains, using

A reconnaissance space sensing investigation of crustal

structure for e strip from the eastern Sierra Nevada to the

Plan for the uniform mapping of earth resources and environmental complexes from Skylab imagery --- natural

vegetation of Colorado Plateau and rice crops in Northern

Plan for the uniform mapping of earth resources and environmental complexes from Skylab imagery --- vegeta-

A reconnaissance space sensing investigation of crustal

structure for a strip from the eastern Sierra Nevada to the

tion of Colorado Plateau and rice crops in California

for selected cover types in the Colorado Mountains, using automatic data processing techniques

An interdisciplinery analysis of multise

in western Colorado, using Skylab EREP data

automatic data processing techniques

COMMUNICATION EQUIPMENT

Plan for the uniform mapping of earth resources and winonmental complexes from Skylab imagory --- Colorado Platasu

p0009 N74-15027 [674 10333] COMMUNICATION EQUIPMENT

National Talanommunitations Conference Atlanta Ga November 26-28, 1973, Conference Record, Volume D0071 A74-17976 8.7 COMMUNICATION THEORY

National Telecommunications Conference, Atlanta. Ga November 26-28, 1973, Conference Record, Volumes p0071 A74-17976

COMPLITER DESIGN Tse computers --- Chinese pictograph character binary image processor design for high speed applicati 00059 A74 14903

COMPUTER GRAPHICS

A computer recognition of bridges islands rivers takes from satellite pictures p0013 A74-17555 Comparative evaluation of spatial features in automatic land use classification from photographic imagery n0013 A74-17556

Experience with the program system Karin for the mapping of remote sensing information

apping or remote sensing information p0022 A74-17558 Mapping soil associations using ERTS MSS data p0002 A74-17560 Analysis of remotely sensed data for detecting soil

limitations -0002 474-17561

Planning applications in East Central Florida --- computer mapping of Titusville, Florida [E74-10140] 00017 N74-13086

COMPUTER PROGRAMMING Stream network analysis from orbital and suborbital nagery, Colorado River Basin, Texas

00049 N74-11171 [574.10050] Adaptation of computer programming to output form of attimeter data --- Sierra Neveda and Grand Canyon

regions [E74-10087] p0084 N74-11198

Correlation signatures of wet soils and snows --- aboutthm development and computer programming [NASA-CR-124004] pf p0064 N74-11214

Interpretation and automatic image r . obsocement facility digital software for processing ERTS-1 MSS data for

p0064 N74-12142 [REPT-2262-7] A brief description of an Earth Resources Technology Satellite (ERTS) computer data analysis and management

program [NASA-TM-X-64793] n0065 N74-12165 ERTS-A imagery interpretation techniques in the Tennessee Valley

[F74-10098] n0065 N74-13025 Digital handling and processing of remote sensing data photointerpretation, electronic image enhancement, and automatic processing of ERTS data COMPUTER PROGRAMS p0065 N74-14013

A computer recognition of bridges, islands, rivers and lakes from satellite pictures p0013 A74-17555 An iterative approach to the feature selection prob

p0081 A74-17566 The Greater New Orleans STAR Project oCD18 N74-14072

A FORTRAN 4 computer program for determination of airborne camera and scanner variables in geologic remote nsing

22862/51 D0065 N74-14109 COMPUTER SYSTEMS DESIGN

The role of computer networks in remote sensing data allysis p0060 A74-17545 analysis The design and use of special purpose processors for the machine processing of remotety sensed data p0061 A74-17547

COMPUTER TECHNIQUES

ERTS-1 analysis of wildland resources using manual automatic techniques D0001 A74-14876 росот Ата-тало ГS імедегу рО057 А74-14885 Evaluation of digitally corrected ERTS A semi-automated system for plotting and computer cataloging of remote sensing imagery p0057 A74-14886 Automatic information extraction for land use and p0001 A74-14888 agricultural applications Combining human and computer interpretation capabili-ties to analyze ERTS imagery p0058 A74-14898 p0058 A74-14898 The earth resources technology satellite - Photographic p0070 A74-17244 facility quality control program A computerised system for identifying changes in the arth's surface cover p0060 A74-17528 earth's surface cover Machine processing of remotely sensed data: Proceedings of the Conference, Purdue University, West Lafayette, Ind., October 16-18, 1973 p0060 A74-17543 Combining human and computer interpretation capabilities to analyze ERTS imagery p0060 A74-17546 Computerized interpretation of ERTS data for forest management p0003 A74-17563 Machine processing of ERTS and ground truth data p0062 A74-17572

Fast automated analysis and classification of color pictures by signature and pattern recognition using a colo p0062 A74-17574 . scanner Data acquisition for a remote sensing field measureme D0071 A74-17986 program Computer-aided shipboard upper-air observation syste

p0064 N74-11261 digital tracking radar system A-6 ι

COMPUTERIZED SIMULATION

The applications of remote sensing to hydrology Watershed simulation model for stream flow forecast p0047 A74-12183

Throughput model of EROS Data Center 00058 A74-14900

Image data processing system requirements study Volume 2. Accendixes --- computer simulation of earth resources survey mission toads -0063 N74-10180

[NASA_CP.132853] CONFERENCES

Optical instrumentation engineering in science, technol-ogy and society; Proceedings of the Sixteenth Annual Technical Meeting, San Mateo, Calif., October 16-18. n0067 A74 12750 1972 Same Shumin naviorate: Proceedings of the Symposium

Washington, D.C., December 27, 28, 1972 p0079 A74-14102

The second lifteen years in space: Proceedings of the Eleventh Goddard Memorial Symposium, Washington, D.C. p0079 A74-14463 March 8 9 1973

American Society of Photogrammetry, Annual Meeting, 39th, Washington, D.C. March 11-16, 1973, Proceed-ings p0021 A74-14476 inas

Management and utilization of remote sensing data: Proceedings of the Symposium, Sioux Falls, S. Dak, October 29-November 1, 1973 p0057 A74-14872

Machine processing of remotely sen ed data; Proceedings of the Conference, Purdue University, West Lafavette, Ind. p0060 A74-17543 October 16-18, 1973 National Telecommunications Conference Atlante Ga

November 26-28. 1973, Conference Record, Volumes 1 8 2 p0071 A74-17976 8.7 Space Simulation, 7th --- facilities and testing tech-

niques [NASA-SP-336] n0081 N74-10232

Third ERTS Symposium: Abstracts --- held at Weshing-ton, D.C., 10-14 Dec. 1973 +0091 M74-11161

[E74 10027] Menor of acquisition and communication of ocean data 2. Surface, sub-surface and upper-air observations WMO conference Tokyo, 1972

o0073 N74-11219 WMD-350 Advanced scanners and imaging systems for earth observations --- conferences [NASA-SP-335]

p0074 N74-11287 Conferences on remote sonsing and USA n0074 N74-13103

[FOA-3-C-3689-E1] Distribution of precipitation in mountainous areas. Volume 2: Technical papers [WMO-326-VOL-2] p0053 N74-13339

n0053 N74-13339 Proceedings of the Conference on Practical Applications of Remote Sensing

[NASA-CR-136316] 00083 N74-14088 CONNECTICUT

Facilitating the exploitation of ERTS-1 imagery using snow enhancement techniques --- geological fault maps of Massachusetts and Connecticut

[F74-10080] o0030 N74-11192 CONTINENTAL SHELVES

Sea, ice and surface water circulation. Alaskan continental ahalf

(£74-10118) a0041 N74-13045 CONTINUOUS WAVE RADAR

A note on the FM-CW radar as a Pacific trade wind inversion mote probe of the ce. n0041 N74-11265 COOK INLET (AK)

An ERTS view of Alaska, a regional analysis of earth and water resources based on satellite imagery [NASA-CR-136073] p0082 N74-11280 [NASA-CR-136073]

Sea, ice and surface water circulation, Alaskan continental shelf E74-10118 p0041 N74-13045

COOLING SYSTEMS

ATM C and D panel/EREP cooling system contamination problem --- on Skylab p0072 N74-10792 [NASA-TM-X-84788]

COORDINATES Correlation of ERTS MSS data and earth coordinate stems p0061 A74-17557 Correlation of ERTS MSS date and earth coordinate

1E74-10110 p0065 N74-13037

COPPER Recognition of the geologic framework of porphyry copper deposits on ERTS-1 imagery

00029 N74-11177 [E74-10056] Analysis study of multispectral data, ERTS-A, from an area in West Pakistan --- exploration for porphyry copper [E74-10094] o0031 N74-12148

Recognition of the geologic framework of porphyry deposits on ERTS-1 imagery --- copper/molybdenum porphy/ys [E74-10228] p0035 N74-15033

CORRELATION COEFFICIENTS chlorophyll concentr

Plant size, etc., and serial films -tion correlation to film density p0003 A74-18577 CORRELATORS Base plant correlator --- with capability of processing

phase histories of side-looking interferometric coherent radars [AD-759512] p0072 N74-10405

COST ANALYSIS

A performance and cost analysis of aircraft and satallites for operational perty resources systems ~0080 A74-14973

SUBJECT INDEX

COTTON

Remote sensing and agricultural productivity [AIAA PAPER 74-252] p0003 / p0003 A74-18660 Evaluation of remote sensing in control of onk boltworm

cotton --- Southern California deserts 1674.10026 n00005 N74-12117 CROP CROWTH

Spectral survey of irrigated region crops and soils [NASA-CR-125195] D0004 N74-10361

Applications of remote sensing to agriculture p0009 N74-14075

CROP INSUTIEICATION Crop identification and acreage measurement utilizing EATS imagery ... Idaho. South Dakota. Kansas, and

1F74-100701 n0006 N74-12134 Extraction of agricultural statistics from ERTS-A data of

ansas [REPT-2264.7] -0006 N74-12144 A study of the utilization of ERTS-1 data from the Wat

River Basin --- soil mapping, crop identification, water [E74.10125] p0007 N74-13052

Remote sensing in Iowa agriculture --- land use, crop antification, and soil mapping identification, and soil mapping [E74-10167]

n0008 N74-14035 Crop identification and acreage measurement utilizing

ERTS imagery --- Idaho and Missouri [E74.10211] n0009 N74-15019 COOP VIGOR

Plant size leaf structure sportra, and chiptophyli content of normal and chlorotic sorghum plants and correlations with doosity readings from earlel, infrared color, positive

film transperencies p0001 / Remote sensing and egricultural productivity [AIAA PAPER 74-252] p0003 / 00001 474-14481 D0003 A74-18660

CROPS Investigation of Skylph data --- crop acreaps estimation

Skyleb data [F74-10060] p0004 N74-11181

A study of the early detection of insect infestations and ensity/distribution of host plants --- fruits, nuts, and crops in Rio Grande Valley. Texas D0008 N74-14039 [E74-10171]

Investigation of Skyleb data --- collection of ground truth data for economic assessment of crop and vegetation

acreage in Michigan [E74-10225] oDD33_N76-15030

CROSS CORRELATION DSS CORRELATION Mapping of subsurface natural resources using pseudo-tion classification p0027 A74-17888 noise electromognotic signals

D

DAMAGE

Detection and monitoring of vegstation damoga associ-ated with highway facilities --- Maine [E74-10076] p0015 N74-12138 p0015 N74-12138

DATA ACQUISITION

Remote sensing of the earth's rosourcos p0079 A74-11204 be Man and environment - Remote sonsing from speco p0011 A74-12788

Teledetection of tenestrial resources and pedagogy -Balance sheet of a first experiment in over-ell tocching p0079 A74-12795

From photointerpretation to the teleda toction of natural

n0088 A74-12952 -----

The activities of the French Petrok eum Institute /JFP/ p0068 A74-12954

in the field of reledetection Analysis of ERTS-relayed water-resources data in the

Camera system p00/0 A/4/1000-Analysis of German earth resources technology interests

A design proposal for an experimental data acquisition

Moire patterns and two-dimensional blasing in line anner data acquisition systems p0060 A74-17486

ERTS-1 aircraft support, 24-channel MSS CCT experi-

Data acquisition for a remote sensing field measurement ogram p0071 A74-17985

Data acquisition and retrieval system for a geodetic

Strip-mined watershed hydrologic data acquisition study

The earth resource Skylark - A progress report

and data processing system within the framework of earth

Operational uses of satellite data in agriculture p0002 A74-14905 Skylab's photographic workhorse --- Data Acquisition

Delaware River Basin

[DGLR PAPER 73-100]

DGLR PAPER 73-110

rangefinder [AD-766460]

resources technology programs

scenner data acquisition systems

ences and land use classification results

--- remote infrared aerial photography [PB-223558/8GA]

Joint IOC/WMO planning group for IGOSS

D0048 A74 14884

p0081 A74-17200

p0059 A74-17206

p0070 A74-17521

p0013 A74-17554

p0074 N74-11276

p0055 N74-14105

p0083 N74-15075

SUBJECT INDEX

DATA COLLECTION PLATFORMS

Satellites - What can they offer hydrology --- remote sensor platforms or real time data relay stations p0047 A74-10339

Means of acquisition and communication of ocean data. Volume 2: Surface, sub-surface and upper-air observations WMO conference, Tokyo, 1972

[WM0-350] o0073 N74-11219 National data buoy sensor system --- for measuring meteorological and oceanographic parameter

D0073 N74-11251 Thermal surveillance of votcand es of the Cascade Range itilizing ERTS DCP systems and imageny

F74-10103 p0031 N74-13030

p0052 N74-13031

DATA CORRELATION

A CORRELATION Correlation of ERTS MSS data and earth coordinate refers p0061 A74-17557 systems

Pystems pount art + 17007 Acquisition and analysis of coastal ground-truth date for correlation with ERTS-1 imagery --- surface radiance data for Santa Monice Bay and Santa Barbara Channel [E74-10023] p0063 N74-11158

Correlation of ERTS MSS data and earth coordinate [674.10110]

p0065 N74-13037 Correlation of ERTS-1 and aircraft optical data with water quality parameters of Charlotte Amalia Harb Virgin Islands or. St. Thomas n0019 N74, 15003

DATA MANAGEMENT

Study of the problems of data management for earth resources missions p0057 A74-11205 Management and utilization of remote sensing data;

Proceedings of the Symposium, Sioux Falls, S. Dak., October 29-November 1 1973 _____0057 A 74 14973 Spactral geological content of ERTS-1 imagery over a

variety of geological terranes in New York State p0027 A74-14891

Throughput model of EROS Data Canter p0058 A74-14900

Problems in data management for earth monitoring missions

DGLR PAPER 73-109 n0059 A74-17205 The earth resources technology satellite - Photographic cility quality control program p0070 A74-17244 facility quality control program p0070 A74-17244 A review of remote sensing research --- for resources

On the management and processing of earth resources p0060 A74-17544 and environment managements tool

DATA PROCESSING

A fasign proposat for an experimental data acquisition and data processing system within the framework of earth resources technology programs [DGLR PAPER 73-110]

00059 A74-17206 Machine processing of remotaly sensed data; Proceedings of the Conference, Purdue University, West Lafayette, Ind., October 16-18, 1973 p0060 A74-17543

On the management and processing of earth resources 00060 A74-17544 information

The design and use of special purpose processors for the machine processing of remotely sensed data D0061 A74-17547

A land use classification system for use with rem p0012 A74-17561 sensor data

Classification of turbidity levels in the Texas marine p0038 A74-17564 coastel zone Machine processing of ERTS and ground truth data

n0062 A74-17572 The JSC clustering program ISOCLS and its appl

tions n0063 A74-17579 Image data processing system requirements study. Volume 1: Analysis --- for Earth Resources Survey Prooram

[NASA-CR-132852] p0063 N74-10365 Operational products from ITOS scanning radiomater

[NOAA-TM-NESS-52] p0072_N74-10813 Analog to digital conversion and processing of MSS data

using a hybrid [E74-10033] ybrid computer p0063 N74-11162

An integrated study of earth resources in the State of California based on ERTS-1 and supporting aircraft data --- agricultural surveys, regional planning, water resol management, soil mapping, and environmental manage-

ment -0082 N74-12124 [E74-10036]

Developing processing techniques for Skylab data [E74.10084] p0054 N74-12139 Interpretation and automatic image (nhancar -- digital software for processing ERTS-1 MSS data for

[REPT-2262-7] p0064 N74-12142

ERTS-A imagery interpretation techniques in the Tennes-[F74-10098] p0065 N74-13025

Investigations using data in Alabama from ERTS-A ---land use, mineral exploration, geology, hydrology, water resources, data processing, data management, marine environments [E74-10124]

o0065 N74-13051 Digital handling and processing of remote sensing data --- photointerpretation, electronic image enhancement, and automatic processing of ERTS data p0065 N74-14013 Developing processing techniques for Skylab data [E74-10150] 00055 N74-1

Lt./4-10150] pO065 N74.14018 Study of time lapse data processing fondynamic hydro-logic conditions -- Mt. Rainer, Washington 1 [274-10154] Evaluation of the application of ERTS-1 data to the

nd use planning process --- Wiscons regional land ([E74-10178]

At-10178] pO018 N74-14994 Data processing for the ERTS-1 Virgin Islands Experiment 589 --- water quality measurements in St. Thomas p0066 N74-15005 harbor

An interdisciplinary analysis of multispectral satellite data for selected cover types in the Colorado Mountains, using automatic data processing techniques [E74-10208] 50066 N74-15018

An interdisciplinary analysis of multispectral satellite data for selected cover types in the Colorado Mountains, using automatic data processing techniques

[E74-10227] p0009 N74-15032 Automated thematic mapping and change detection of ERTS-A images -- digital interpretation of Arizona/image

[F74-10236] -0025 N74-16041

[E74-10236] DATA PROCESSING EQUIPMENT SADE - A remote sensing system DATA PROCESSING TERMINALS D0069 474-14996

The role of computer networks in remote sensing data D0060 A74-17545 analysis DATA RECORDERS

Image data processing system requirements study. clume 2: Appendixes --- computer simulation of earth Volume 2: Appendixes --- cor resources survey mission loads [NASA-CR-132853]

00062 N74 10190 DATA REDUCTION

Getting it together - Multispectral imager data and the p0057 A74-12777 UPDI COMMUNIC Analyses of precision reduced optical observations from

the International Satallite Geodesy Experiment /ISAGEX, p0021 A74-12827 The need for more information and less data --- from

remote sensors p0058 A74-14902

Weighting function techniques for storage and analysis mass remote sensing data p0051 A74-17559 of mass remote sensing data Information preserving coding for m p0062 A74-17573

Feature extraction of multispectral data p0063 A74-17576

Developing processing techniques for Skylab data [E74-10084] p0064 N74-12139 DATA SAMPLING

The need for more information and less data p0058 A74-14902 remote sensors

The aliasing problems in two-dimensional sampled imagery --- lattice optimization for elactro actro-optical sensor p0070 A74-162B1 Moire patterns and two-dimensional aliasing in line canner data acquisition systems pO060 A74-17486

scanner data acquisition systems p0060 A74-17486 Estimation of proportions of objects and determination of training sample-size in a remote s nsing application

Machine boundary finding and sanie classification of p0003 A74-17578 motely sensed agricultural data DATA STORAGE

Weighting function techniques for mass remote sensing data storage and analysis p0061 A74-17559 of mass re DATA SYSTEMS

A semi-automated system for plotting and c oging of remote sensing imagery p0057 A74-14886

Unsupervised classification techniques as components D0058 A74-14997 of a data and information system GRIDS and DNR --- Gridded R source Inventory Data

System for Washington State Department of Natura p0058 A74-14894 DATA TRANSMISSION

Analysis of ERTS-relayed water-resources data in the elaware River Basin p0048 A74-14884 Delaware River Basin DECODING

Experiments in the office decoding of aerial photographs in combination with stereoscopic relief drawing for the production of maps in a scale of 1:25,000

p0022 A74-19097 DELAWARE

Application of automated multispectral analysis to Delaware's coastal vegetation mapping

p0037 A74-14486 Urban and regional land use analysis: CARETS and Cansus Cities experiment package [E74-10047]

n0014 N74-11168 Urban and regional land use analysis: CARETS and Census Cities experiment package --- land use information system and environmental impact

[E74-10048] p0014 N74-11169 Urban and regional land use analysis: CARETS and is Cities experiment package --- land use classification and information system [F74-10049]

o0014 N74-11170 Mapping coastal vegetation, land use and environmental ERTS-1 --- Oelaware Bay area from

[F74-10069] D0081 N74-11186 Central Atlantic Regional Ecological Test Site (CARETS): A prototype regional environmental inf [E74-10109] n0 p0016 N74-13036

Mapping coastal vegetation, land use and environmental impact from ERTS-1 ··· Delaware coastal zone [E74-10132] p0016 N74-13059

Monitoring coastal watar properties and circulation from FRTS.1 Delmuses Hav p0042 N74-13060 [F74-10133]

DISEASES

Skylab/EREP application to ecological, geological and oceanographic investigations of Delaware Bay [E74-10204] g0083 N74-15012

DELAWARE RIVER BASIN (US)

Analysis of ERTS-relayed water-resources data in the Delaware River Basin 00048 A74-14884 00048 A74-14884 DENSITY MEASUREMENT

Plant size etc. and seriel films ... chlorophyll concentrap0003 A74-18577 tion correlation to film density DEPTH MEASUREMENT

Snow and ice depth measurements by high range solution radar ______0048 A74-16247 resolution radar

DESERTS

Datermination of species --- spectral signatures for ominant Arizona desert scrub plant species and soil surface backgrounds

F74-100891 p0005 N74-11200 An integrated study of earth resources in the State of California based on Skylab and supporting aircraft data ----Resource and environment management in northern and southern California and desart areas

p0082 N74-12116 E74-10019 Evaluation of remote sensing in control of pink bollworm b cotton --- Southern California deserts

E74-100261 p0005 N74-12117

A study of morphology, provenance, and movement of desert sand seas in Africa, Asia, and Australia [E74-10129] p0016 N74-13056

A study of morphology, provenance, and movement of desert sand seas in Africa, Asia, and Australia

p0017 N74-14051 [E74-10187]

Testing feasibility of detecting potential locust breeding sites by satellite ----Red Sea coast of Saudia Arabia [E74-10193] p0009 N74-14897 DETECTION

The applicability of remote sensing to the detection, identification, and monitoring of power transmission right-of-ways within selected areas of the TVA region [NASA-CR-135868] p0015 N74-11212 DIFFRACTION BATTERNS

Application of Fourier analysis to multispectral/spatial 00058 A74-14989 recognition DIGITAL COMPUTERS

Tse computers --- Chinese pictograph character binary image processor design for high speed applications p0059 A74-14903

Correlation of ERTS MSS data and earth coordinate ----n0061 A74-17557

DIGITAL DATA Evaluation of digital correction techniques for ERTS

[F74,10022] p0063 N74-11157

Acquisition and analysis of coastal ground-truth data for correlation with ERTS-1 imagery --- surface radiance data for Santa Monica Bay and Santa Barbara Channel surface radiance data

E74-100231 p0063 N74 11158 ERTS and aircraft multispectral scanner digital data users

manuat [E74-10058] p0064 N74-11179 Coordination and establishment of centralized facilities and services for the University of Alaska ERTS survey of

computerised system for identifying changes in the

Image data processing system requirements study. Volume 1: Analysis --- for Earth Resources Survey

Automated thematic mapping and change detection of

Evaluation of digitally corrected ERTS imagery p0057 A74-14885

Some digital techniques for enhancing ERTS imagery p0069 A74-14890

A peripheral change detection process --- digital process

A method for digital image registration using amath-

Land use classification of Marion County, Indiana by

Evaluation of digital correction techniques for ERTS

The Nicaragua earthquake - Aerial photography for disaster assassment and damage p0027 A74-17805

Wheat: Its water use, production and disease detection and prediction --- ERTS-1 MSS imagery of Kanses [REPT-2263-7] p0006 N74-12143

ERTS-A images -- digital interpretation of Arizona image-

Geometric aspects in digital analysis of multi-spe scanner /MSS/ data p0057 A74-1

ing for on-line registration p0058 p

atical programming technique

spectral analysis of digitized satellite data

p0065 N74-13059

p0060 A74-17526

p0063 N74-10365

00025 N74-15041

p0057 A74-14487

p0058 A74-14895

00059 474 16266

n0012 A74 17553

p0075 N74-14016

A-7

the Alaskan environment

[E74-10131]

DIGITAL FUTERS

DIGITAL SYSTEMS

rogram

(E74-10236)

images [E74-10148]

DISASTERS

DISEASES

earth's surface cover

[NASA-CR-132852]

DIGITAL TECHNIQUES

DISPLAY DEVICES

DISPLAY DEVICES

- ERTS Quicklook sustem at PASS are display and recording equipment at Prince Albert Satellite Station
- p0070 A74-16249 Perception of displayed information p0059 A74-16276 The aliasing problems in two-dimensional sampled imagery --- lattice optimization for electro-optical sense p0070 A74-182A1
- DISTRICT OF COLUMBIA Urban and regional land use analysis: CARETS and Census Cities experiment package
- -0014 N74-11168 [F74-10047] CARFTS and Urban and regional land use enalysis:
- vroan and regional land use analysis: CARETS and Census Cities experiment package --- land use information system and environmental impact [E74-10048] p0014 N74-11169
- Urban and regional land use analysis: CARETS and Cansus Cities experiment package --- land use classification and information system [E74-10049] -0014 N74-11170
- Central Atlantic Regional Ecological Test Site (CARETS): A prototype regional environmental information system [E74-10109] p0016 N74-13036
- DOBDIER BADAR Applications of real-time processing to remote sensiti D0071 A74-17987
- DRAINAGE PATTERNS
 - Remote sensing as an environmental tool D0012 A74-16127 Numerical classification procedures in fluvial geomy
 - p0048 A74-17582 Stream network analysis from orbital and suborbital Colorado River Basin, Texas
 - imagery, Colo [F74-10050] p0049 N74-11171 River meander studies --- correlation between discharge spectra and river meander nower spectre
- D0054 N74-14010 DYNAMIC CHARACTERISTICS
 - Characteristics of remote sensing systems p0075 N74-14070

F

FARTH ALSEDO

- Remote sensing of atmospheric turbidity variation by atellite p0068 A74-13153 satellite Determination of the earth's aerosol albedo using Skylab data --- White Sends, New Mexico and Lake Michigan [574-10190] 00075 N74-14054
- EARTH ATMOSPHERE ANTH AIMOSPHERE Multidisciplinary research from ERTS-1 data --- water depth measurament, Yellowstone Park, etmospheric effects, lake ice surveillance, recreational land use, IFYGL, image mhancement, water quality monitoring, ail pollution
- detection, mapping iron compounds [E74-10097] p0082 N74-13024 Experimental evaluation of atmospheric effects on radiometric measurement using the EREP of Skylab ---
- multispectral reflectance properties of earth surface 1E74-101391 p0074 N74-13065
- Investigation of atmospheric effects in image transfer --- models of atmospheric effects on image transfe p0075 N74-14014
- Study of atmospheric effects in Slovab data [E74-10239] p0076 N74-15043
- FARTH CRUST A reconnaissance space sensing investigation of crustal structure for a strip from the eastern Sierra Nevada to the
- Colorado Plateau [E74-10018] 00030 N74-12115
- A reconnaissance space sensing investigation of crustal structure for a strip from the eastern Sierra Navada to the Colorado Plateau [F74-10207] 00034 N74-15015
- EARTH PLANETARY STRUCTURE
- Geophysical investigations in Marie Byrd Land, Antarcp0022 N74-10345 EARTH RESOURCES
- Taledetection of terrestrial resources and pedagogy -Balance sheet of a first experiment in over-all teaching D0079 A74-12795
- Possibility of technical control over re r resource surveying p0079 A74-12807 from space
- The teledetection of terrestrial resou urces by satellites -p0079 A74-12850 Juridical aspects From photointerpretation to the teledetection of natural
- p0068 A74-12952 resources The activities of the BRGM - the National Geological
- Service in the field of remote detection p0068 A74-12953
- The activities of the French Petroleum Institute /IFP/ in the field of teledetection p0068 A74-12954 The activities of the CERGH in the field of teledetection
- of terrestrial resources p0068 A74-12956 Traditional research and teledetection at the National
- Institute of Agronomic Research p0001 A74-12957 A regional approach to wildland resource distributional enalysis utilizing high altitude and earth orbital imagery p0001 A74-14483
- Quantification of the luminescence intensity of natural p0069 A74-14892 materials
- GRIDS and DNR ... Gridded Resource Inventory Data System for Washington State Department of Natura p0058 A74-14894 Resources

Critical land resources inventory using ERTS data 00002 A74-14906

- Multispectral scanning studies in the fields of land and water use by a pround-aircraft-satellite measurement
- DGLR PAPER 73-098 00070 A74-17199 Analysis of German earth resources technology interests
- Lises and problems IDGLE PAPER 73.100 p0081 474-17200
- Machine processing of remotely sensed data; Proceedings of the Conference, Purdue University, West Lafayette, Ind., October 16-18, 1973 p0060 A74-17543 ERTS-1 aircraft support, 24-channel MSS CCT experi-
- erean and land use electification results p0013 A74-17654
- Estimation of proportions of objects and determination estimation of proportions of bojects and cetermination of training sample-size in a remote sensing application pD071 A74-17577
- Machine boundary finding and sample classification of remotely sensed agricultural data n0003 474-17578
- Mapping of subsurface natural resources using pseudo-nise electromagnetic signals p0027 A74-17988 noise electromagnetic signals Remote Sensing Center [NASA-CR-136529]
- p0076 N74-13951 Plan for the uniform manning of earth resources and environmental complexes from Skylab imagery --- vegeta-tion of Colorado Plateau and rice crops in California
- p0009 N74-15009 [E74 10201] Plan for the uniform mapping of earth resources and anvironmental complexes from Skylab imagery --- Colorado
- [F74.10772] n0009 N74-15027 ARTH RESOURCES INFORMATION SYSTEM
- A performance and cost analysis of aircraft and satellites for operational earth resources systems 00080 A74-14873
- On the management and processing of earth resources formation o0060 A74-17544
- FARTH RESOURCES PROGRAM Il earth resource su rockets o0067 A74-11013
- Study of the problems of data management for earth sources missions The techniques of exploitation of ERTS-1 data used in e FRALT program p0037 A74-12958 the FRALIT mooram Use of Space Shuttle for earth resource manning
- inventory and evaluation p0079 A74-14110 Management and utilization of remote sensing data: Proceedings of the Symposium. Sioux Falls, S. Dak, October 29-November 1, 1973 p0057 A74-14872
- Applications of remote sensing in urban and regit p0011 A74-14878 olanning Throughput model of EROS Data Center
- p0058 A74-14900 A design proposal for an experimental data acquisite
- and data processing system within the framework of earth resources technology progrems [DGLR PAPER 73-110] p0059 A74-17206
- GLH PAPER 73-110j posses report The earth resource Skylark A progress report p0070 A74-17521
- The role of man in conducting earth rasources observations from space [AIAA PAPER 74-250]
- p0071 A74-18658 Third ERTS Symposium: A ton. D.C., 10-14 Dec. 1973 Abstracts --- held at Washing-
- p0081 N74-11161 [E74-10027] A brief description of an Earth Resources Technology Satellite (ERTS) computer data analysis and management
- program [NASA-TM-X-64793] o0065 N74-12165 EARTH RESOURCES SURVEY AIRCRAFT
- TH RESOURCES SURVET and the sensing pools A74-12974 pools A74-12974 flying platform A performance and cost analysis of aircraft and satellites
- for operational earth resources systems p0080 A74-14873
- A semi-automated system for plotting and computer cataloging of remote sensing imagery p0057 A74-14886 ERTS-1 aircraft support, 24-channel MSS CCT experi-
- ences and land use classification results 0013 A74-17554 EARTH RESOURCES SURVEY PROGRAM
- Anolications emote sensing of the earth's resources p0079 A74-11204 benefits, methods Possibility of technical control over resource surveying om space p0079 A74-12807 from soace
- The United States earth resources survey program and ERTS experiments benefit highlights [AIAA PAPER 74-249] p00B1 A74-18657
- Image data processing system requirements study Volume 2. Appendixes --- computer simulation of early - computer simulation of earth resources survey mission loads [NASA-CR-132853]
- p0063 N74-10180 Image data processing system requirements study. Volume 1. Analysis --- for Earth Resources Survey
- merpor NASA-CR-132852 o0063 N74-10365 Multispectral scanning systems and their potential application to earth resource surveys: Volume 6. Sum-
- [ERL/R-248] p0072 N74-10385 Solid state high resolution multi-spectral imager CCD test phase
- [NASA-CR-132833] n0072 N74-10418 Stichting National Aerospace Laboratory, review for the ear 1972 p0081 N74-10891 year 1972

EOS image data processing system definition study [NASA-CR-132892] p0065 N74-13086 EARTH RESOURCES TECHNOLOGY SATELLITE F

- Detection of particulate air pollution planes from major point sources using ERTS-1 imagery _p0011 A74-14019 A regional econoch to wildland resource distributional analysis utilizing high altitude and earth orbital image
 - p0001 A74-14483 Iceland - Preliminary results of peologic, hydrologic
 - oceanographic, and agricultural studies with FA n0090 A74-14874 in nan An ERTS-1 study of the land use and geophysical character of the Great Salt Lake area pOO47 A74-14875
 - ERTS-1 anatysis of wildland resources using manual and tromatic techniques p0001 A74-14876 automatic techniques
 - Analyses and applications of multiple cycles of ERTS-1
 - imagery over County of Los Angeles Assessment of data utility for urban development and regional planning p0011 A74-14877
 - Use of satellite data for mapping snow cover in the estern United States p0047 A74-14882 Remote sensing for the Lake Ontario Hydrology Test
 - Cite Analysis of ERTS-relayed water-resources data in th p0048 A74-14884 Delaware River Basin
- Spectral geological content of ERTS-1 imagary over a variety of geological terranes in New York Stat
- p0027 A74-14891 Automated thematic mapping and change detection of p0022 A74-14897 FRTS-1 images
- Advanced solid state sensor system for remote sensing p0069 A74-14904 from satellite
- Applications of ERTS-I data to landscape change in istern Tennessee p0012 A74-14907 Classification of multispectral ERTS images --- in
- computer compatible magnetic tape format
- p0059 A74-17226 Classification of turbidity levels in the Texas marine p0038 A74-17564 coastal zone
- Application of ERTS-1 imagery in geology and hydrology
- to selected test sites in Iran [AIAA PAPER 74-251] p0028 A74-18659 Land classification of the Lake Dakota Plain in South
- Dakota with remote sensing methods [NASA-CR-135841] p0013 N74-10357
- Skane from an altitude of 900 kilometers ··· ERTS-1 imagery of Sweden [NASA-TT-F-15201] p0064 N74-11215
- The first ERTS-pictures over Skane ... Swedish participa
- tion in ERTS program [NASA-TT-F-15202] n0064 N74-11216 Multi-Spectral reproduction from ERTS-1 --- Sweden [NASA-TT-F-15203] a0064 N74-11217 Terminal morames observed in ERTS-1 pictures --

An ERTS view of Alaska, a regional analysis of earth

Users guide to high altriude imagery of Michigan (NASA-CR-136222) pO024 N74-13148 Some forest interpretation potentials of hyper-altritude photography and ERTS-A imagery applications and prognos-

ERTS-1 flight evaluation report, 23 April - 23 July

High resolution multispectral camera system for ERT5 A & B p0067 A74-10110

Recent advances in geologic applications of remote insurg from space p0027 A74-12803

Use of Space Shuttle for earth resource mapping. iventory and evaluation p0079 A74-14110

An international outlook of the second fifteen years in

Population estimation from ERTS imagery - Methodology

d evaluation Cartographic accuracy of E.R.T.S. Images p0021 A74-14489

A performance and cost analysis of aircraft and satellites

Utilization of remotely-sensed data in the management inland wetlands 00047 A74 14880

Evaluation of digitally corrected ERTS imagery p0057 A74-14885

Some digital techniques for enhancing ERTS imagery p0069 A74-14890

Combining human and computer interpretation capability

for operational earth resources systems

Remote sensors - Prospects and li

ERTS Quicklook system at PASS ---

equipment at Prince Albert Satellite Station

Digital correction for high-resolution images

00050 N74-11218

p0082 N74-11280

n0010 N74-15071

n0083 N74-15073

p0080 A74-14473

pOG11 A74 14488

00080 A74-14873

p0058 A74 14898

display and recording

p0070 A74-16249

p0059 A74-16266

nitetion D0069 A74 14910

ERTS-1 imagery of Sweden and Norway [NASA-TT-F-15204] pC

tications, Tennessee Valley test site [NASA-CR-136591]

[NASA-CR-136073]

[NASA-CR-136617]

sensing from space

973

soace

and evaluation

of inland wetlands

ties to analyze ERTS imagery

d water resources based on satellite imagery

Users guide to high altitude imagery of Michigan (NASA-CR-136222)

EARTH RESOURCES TECHNOLOGY SATELLITES

SURJECT INDEX

Ground stations, especially user stations for meteorology and earth resources surveys - State of the art and develop-----

[DGLR PAPER 73-111] N0059 A74-17207 Film/chemistry selection for the earth resources technol-ogy setellite /ERTS/ ground data handling system

-0060 A74.17243 The earth resources technology satellite · Photographic cility quality control program p0070 A74-17244 facility quality control program

Information from remote sensed data DOD60 A74-17525 Combining human and a ties to analyze ERTS image en and com uter interpretation cameb p0060 A74-17546

Correlation of ERTS MSS data and earth coordi Ovelame p0061 A74-17557

Mapping soil associations using ERTS MSS data p0002 A74-17560

Computerized interpretation of ERTS data for forest enagement p0003 A74-17563 ____ Mechine processing of ERTS and ground truth data

00067 474.17577 Tests for the determination of the geometric accuracy EDTC multisneetral pictures p0022 A74-18928 of ERTS multispectral pictures Investigation of techniques for corre

tion ERTS data for solar and atmosph ric effects INASA-CR-132860 00062 N74 10280

A study on processing equip [ESRO-CR(P)-306] or large strays p0074 N74-12903 Notes for the improvement of the spatial and sp

data classification method --- automatic classification and mapping of earth resources satellite data mapping of earth reso [NASA-TM-X-64801] n0066 N74-15058

FARTH SATELUTES

Space Shuttle psyloads: Proceedings of the Symposium, Washington, D.C., December 27, 28, 1972 n0079 A74-14102

Snow survey from earth satellites. A technical review of methods [WMO-353]

00065 N74-15078 EARTH SURFACE

Brightness means of the serth, plotted from Zond interplan-stary probe photographic data p0021 A74-12579 The determination of bright and spacial characteristics p0021 A74-12579

of the earth and the planets from space photograph the

thods of the optical correlation p0068 A74-12856 The Skylerk earth-observation platfo linescen equipmy 00070 A74-17520

Synoptic observations at a global sce p0022 A74-17523

A computerised system for identifying changes in the profile surface cover p0080 A74-17828 Correlation of ERTS MSS data and earth coordinate earth's surface cove

aystems [E74-10110] p0085 N74-13037 Experimental evaluation of atmospheric effects on radiometric measurement using the EREP of Skyleb ---multispectral reflectance properties of earth surface

1574.10130 0074 N74 13085 ANTHOUAKE DAMAGE

The Nicerague entropueke - Aorist photography for sester assessment and damage _____00027 A74-17805 EARTHQUAKES

Fault tectonics and earthquake hazards in the Peninsular tins, southern Celifornia

[E74-10042] p0029 N74-11163 E74-10042) p0029 N74-11163 Studies of images of short-lived events using ERTS data --- forest fires, oil apills, vegetation damage, volcanology, storm råges, sarthquakes, and floods [E74-10081] p0082 N74-11193

The application of Skylab imagery to analysis of fault tectonics and earthquake hazards in the Peninsular Ranges, southern California

1674.10114 p0032 N74-13041 Skylab short-lived event alert program --- volcanid eruptions, forest fires, forest infestation, earthquakes, floods, d infestation [E74-10147]

00032 N74-14015 Fault tectonics and earthquake hazards in the Peninsular anges, southern California

[E74-10179] p0032 N74-14045 dies of images of short-lived events using ERTS data forest fires, oil spills, vegetation damage, volcances,

storm ridges, earthquakes, and floods [E74-10192] 00033 N74-14056 Seismically active structural lineaments in south-central

Alaska as seen on ERTS-1 imagery [E74-10194] p0033 N74-14998 ECOLOGY

Remote sensing as an environmental too

p0012 A74-18127 Pattern analysis and recognition techniques applied to the identification of ecological anomalies

p0013 A74-17565 EPTS-1 data user investigation of wetlands ecology ---th Carolina and Georgia

[E74-10003] p0049 N74-11144 [E74-10003] putter international data from Collection and analysis of remotaly sensed data from the Rhode River estuary watershed --- ecological parameters of Chesepsets 8ay

NASA-CR-82097 p0051 N74-12166 Applications of ERTS-1 Data Collection System (DCS) in the Arizona Regional Ecological Test Site (ARETS) ----

ment, streamflow rates, flood control p0052 N74-13031 water manager [E74-10104]

Central Atlantic Regional Ecological Test Site (CARETS): A prototype regional environmental info [F74-10109] information system

Effects of construction and staged filling of cese on the environment and ecology -Sangamon River, Illingis ··· impoundments on

[E74-10168] p0017 N74-14036 [E74-10168] p0017 N74-14036 Skylab/EREP application to ecological, geological and oceanographic investigations of Dalaware Bay [E74-10204] p0083 N74-15012 p0083 N74-15012

ECONOMIC FACTORS Remote sensing and the urban environment: sessment of usefulness p0018 N74-1

p0018 N74-14071 ECOSYSTEMS

Identification, definition and mapping of terrestrial cosystems in interior Alaska --- vegetation, land use. gfaciology [F74-10137]

00024 N74-13063 The hydrology of prehistoric farming systems in a central Arizona ecotore

[E74-10175] 00055 N74 14042 EDUCATION

Teledetection of terrestrial reso rces and pedagogy Belance sheet of a first experiment in over-all teach 00079 A74-12795

ERTS-A data as a teaching and research tool in the Department of Geology [E74-10117]

p0082 N74-13044 [E74-10117] puud ELECTRICAL MEASUREMENT GEOS, ESRO's first geostationary satellite

00072 A74-18903

FLECTRICAL RESISTIVITY

Detection and delineation of faults by surface resistivity measurements: Gas Hills region. Framont and Natrona unties, Wyo [BM. BI. 7824] p0035 N74-15057

ELECTRO-OPTICAL PHOTOGRAPHY dimensional sampled

The aliasing problems in two-dimensional samples image display 00070 A74-16281 FLECTRO OPTICS

Research programs in electro-optics and optical communications [AD. 78805 7]

00074 N74-11574 ELECTROMAGNETIC RADIATION

Anrial electromag netic teledetection ptive terrains 00027 474.12955

Traditional research and taleda ion at the National p0001 A74-12957 Institute of Agronomic Research ECTROMAGNETIC SPECTRA

Mapping of subsurface natural ra noise electromagnetic signals ELECTROMAGNET(SM urces using pseudo-p0027 A74-17988

Equipment for carrying out quantitative "geoelectromag-tic model experiments - p0027 A74-14932 ENGLAND

Skylab short-lived event alert program --- volcanic eruptions, forest fires, forest infestation, earthquakes, floods, d seaweed infestation

ENVIRONMENT EFFECTS n0032 N74-14016

Urban and regional land use analysis: CARETS and Consus Cities experiment package --- tand use information system and environmental impact [F74.10049]

p0014 N74-11189 Urban and regional land use enaly CARETS Cansus Cities experiment package --- fand use classification and information system

E74-100491 p0014 N74-11170 Mapping coastal vegetation, land use and environmental mpact from ERTS-1 --- Delaware coastal zone

[F74-10132] 00016 N74-13059 Effects of construction and staged filling of reservoirs the environment and acology --- impoundments on

on River, filinois Sangamon Ri [E74-10168] . p0017_N74-14036

ENVIRONMENT MANAGEMENT Solid waste and remote sensing --- waste disposal

planning vis high attitude photographic data inte p0013 A74-18576

An integrated study of earth resources in the State of California based on Skylab and supporting alicraft data ----Resource and environment management in northern and southern California and desert areas [E74-10019]

p0082 N74-12118 Coordination and establishment of centralized facilities in services for the University of Alaska ERTS survey of the Alaskan environment [274-10131]

p0065 N74-13058 Environmental monitoring and ass sement in southern California using remote sensing techniques ---- water resources and lend management planning p0017 N74-14012

ENVIRONMENT MODELS

Kansas environmental and resource study: A Great Plains

[E74-10091] p0015 N74-12140 ENVIRONMENT POLLUTION

The systems structure and the evaluation of future trends in a study of sulfur as an environmental pollutent [PT-1972:1] p0017 N74-13281

ENVIRONMENT PROTECTION Application of ERTS-1 data to the protection and

nagement of New Jersey's coastal en [E74-10010] p0014 N74-11149 ENVIRONMENTAL CONTROL mote sensing as an environmental root

p0012 A74-16127 ENVIRONMENTAL MONITORING

FUROPE

Detection of particulate air pollution plumes from major point sources using ERTS-1 imagery p0011 A74-14019 Oevelopment and field tests of a laser fluorosensor for ironmental monitoring 00012 474 16241

Solid state high resolution multi-spectral imager CCD est obse [NASA-CR-132833] 00072 N74-10419

Stichting National Aerospace Laboratory, rev year 1972 n0081 N74-10861

The use of color infrared photography for wetlands mapping with special reference to shoraline and waterfree

habitat essessment [NASA-CR-136271] 00052 N74-19101

ENVIRONMENTAL QUALITY Interdisciplinary applications and interpretations of ERTS data within the Susquehanna River Basin (resource inventory, land use, and pollution) [E74-10061] p0049 N74-11182

The systems structure and the evaluation of future trends in a study of suffer as an environmental pollutant [PT-1972:1] p0017 N74-13291

Proceedings of the Conference on Practical Applications of Remote Sensing [NASA-CR-136316] p0083 N74-14068 p0083 N74-1406B

A land use and environ Norfolk-Portsmouth SMSA pool8 N74-14073 Research on the application of satellite remote sensing

to local state, regional, and national programs involved with resource management and ovironmental quality p0083 N74-14093 [NASA-CR-136472]

ENVIRONMENTAL SURVEYS

Man and enviro

- Remote sensing from space p0011 A74-12788 Space sensing of harm to the mari arine environment -p0011 A74-12902 Space sensing of narm to the manne environment amages in international law p0011 A74-129 Manned Earth Observatory · Possible contributio

towards enhanced understanding of the marine environ 10038 A74-16105

International Decade of Ocean Exploration, January 1970 to July 1972 [PB-223331]

00043 N74-14109 ENVIRONMENTS

Basic principles of remote sensing --- bibliography p0075 N74-14069 Plan for the uniform mapping of earth resources and

environmental complexes from Skylab imagery --- Colorado Pieteeu [E74-10222] 00009 N74-16027

EOLE BATELLITES French experie -ments with buows --application to Edu atellite program D0073 N74-11238

Mission planning aspects of Skylab Earth Resources

ATM C and D panel/EREP cooling system contamination

Feature selection via an upper bound /to any degree

Evaluation of digital correction techniques for ERTS

currents, estuarine Rushing, season river discharges, and

California coast nearshore processes study --- nearshe

currents, sediment transport, estuaries, and river dis-

Collection and analysis of remotely sansed data from the Rhode River estuary wstershed --- ecological parameters

Mapping of the major structures of the African rift

model derived from satellite tracking and surface gravity

Metsoralogical interpretation of clouds or cloud systems appearing on pictures of the Alpine region received from the Earth Resources Technology Satellite (ERTS-1)

An earth resources sircraft facility ---

rth resources sircreft facility --- remote sensing itform p0088 A74-12974 detailed gravimetric good --- based on gravity

tracking to determine p0040 N74-11258

p0079 A74-13202

p0072 N74-10792

p0022 A74-16265

00070 A74-17567

Series 1: Original

00025 N74-15055

n0063 N74-11167

p0050 N74-12113

p0061 N74-12138

p0051 N74-12166

p0028 N74-11153

p0023 N74-10374

p0063 N74-11172 A-9

nearshore

The Eole experiment --- belloon marine atmospheric circulation

EROS cartographic progress

ERROR CORRECTING DEVICES

neershore sediment disperaton

tightness/ on probability of misclassif

Cartographic and surveying reports.

studies --- orthographic arrors in photogrammetry

California coast nearshore processes study -

Experiment [AIAA PAPER 73-618]

problem --- on Skylab [NASA-TM-X-64788]

EROS (SATELLITES)

ERROR ANALYSIS

BULL 60)

ESTUARIES

images [E74-10022]

[E74-10011]

charge [E74-10079]

THIOPIA

EUROPE

'n

data

6ystem [E74-10015]

flying platform

1274-100511

[NASA-TM-X-70492]

of Chesapeake Bay [NASA-CR-82097]

EREP

Meteorological data. Volume 139, no. 1: The European climatology 1973, Weather satellite data from the Berlin p0055 N74 15324 zone of reception, part 1 EUROPEAN SPACE PROGRAMS

eview of European space projects after 1980 00080 A74-14472 Spacetably Europe's participation in manned space flight

end its long-term aspects [DGLR PAPER 73-075] 00080 A74-17182 GEOS, ESRO's first geostationary satellite p0072 A74-18903

SUTROPHICATION S190 interpretation techniques development and applice

tion to New York State water resources --- monitoring lake fe74-10235 D0055 N74-15040

EVHALLET GARCE Atmospheric constituent measurements using com-marcial 747 airliners

[NASA-TM-X-71469] 00014 N74-10359

F

EACTOR ANALYSIS

- Numerical classification procedures in fluvial geomorphol 0048 A74-17562 -FARM CROPS
- Applications of remote sensing to agr 00009 N74-14076 FARMLANDS
- The hydrology of prehistoric farming systems in a central frizona ocozona
- [E74-10175] p0055 N74-14043 FILTER WHEEL INFRARED SPECTROMETERS
- Determination of the earth's serosol albedro using Skytab data --- White Sands, New Maxico and Lake Michigan and Lake Michigan p0075 N74-14054 1674-10190 FISHES
- Creanic gamefish/Skylab project field operating plan for operations 4, 5 August --- in Gulf of Mexico [NASA-CR-136032] ____00038 N74-10352
- and seaweed infestation n0032 N74-14015 [£74-10147]
- Application of remote sensing for fishery resource ment and monitoring [E74-10232] p0044 N74-15037
- Application of remote sensing for fishery resource essessment and monitoring. Skylab oceanic gemetish project (F74-10234)
- n0044 N74-15039 FLIGHT TESTS
- Development and flight test of the Multichannel Dcean Color Sensor (MOCS) [NASA-CR-2311] D0074 N74-11290
- FLOODS
- Seasonal, multispectral flood inundation mapping in p0047 A74-14879 lowa Studies of images of short-lived events using ERTS data forest fires, oil spills, vegetation damage, volcanology, storm ridges, earthquakes, and floods [E74-10081] p0082 N74-11193
- Skylab short-lived event alert program --- volcanic eruptions, forest fires, forest infestation, earthquakes, floods, and seaweed infestation [E74-10147] 50032 N74-14015
- Studies of images of short-lived events using ERTS data p0033 N74-14056
- FLORIDA Ocean current monitoring employing a new satellite
- p0037 A74-13700 sensing technique Experimental application of remote ensing to solid waste p0011_A74-14479 planning and management
- Utilization of remotely-sensed data in the management of inland wettands p0047 A74-14880
- Remote sensing as an environmental tool pD012 A74-16127 Planning applications in east central Florida --- resources
- management and planning, land use, and lake algal blooms in Brevard County from Skylab imagery [E74-10064] 00051 N74-12131
- Planning applications in East Central Florida --- computer mapping of Titusvilla, Florida [E74-10140] n0017 N74-13066
- FLUORESCENCE Development and field tests of a laser fluoroseosor for
- environmental monitoring p0012 A74 16241 FLYING PLATFORMS
- An earth resources aircraft facility p0068 A74-12974 flying platform Evaluation of the helicopter as a camera platform
- 00069 A74-14480 FOCUSING
- Automatic focus control for facsimile cameras (NASA-CASE-LAR-11213-1) p0072 N p0072 N74-10420 FOREST FIRE DETECTION
- Skylab short-lived event elert program --- volcanic eruptions, forest fires, forest infestation, earthquakes, floods, and seaweed infestation [E74-10147] n0032 N74-14015

Studies of images of short-lived events using ERTS data -- forest fires, oil spills, vegetation damage, volcances, storm ridges earthquakes and Boots

[E74-10192] -0032 N74.14058 FOREST FIRES

Studies of images of short-lived events using ERTS data - forest fires oil spills, vegetation damage, volcanology, dges, earthquakes, and floods

DO082 N74.11193 1574.30091 FOREST MANAGEMENT

- Computarized interpretation of ERTS data for forest p0003 A74-17563 management Are reforestation surveys with aerial photographs actical p0003 A74-18578
- practical Inventory of forest and rangeland resources, including forest stress
- [F73.11166] n0004 N74-10349 Utilization of ERTS-A data in geological evaluation. regional planning, forest manage ment in North Carolina it, and water manage-
- [\$74.10035] -0092 N74 12122 Proceedings of the Conference on Practical Applications
- of Ramote Sana of Remote Sensing [NASA-CR-136316] D0083 N74-14068
- Application of remote sensing in forestry DOD8 N74-14075
- Utilization of EREP data in geological evaluation regional planning, forest managament, and water managament in North Carolina [E74-10231] p0035 N74-15036
- FORESTS solar reflection pro Hot spot determination -
- color and color variation of a hardwood forest as imaged pool forest as imaged p0001 A74-14482 on color inferred film
- The development and implementation of orthophotogra phy as a management tool by the Oregon State Forestr -0002 A74-14901 Department
- Inventory of forest and rangeland resources, including forest stres D0004 N74-10349 [E73 11166]
- Applications of ERTS imagery to investigating land use Id natural resources --- agriculture, forests, and residential as of New York
- [F74-10072] p0015 N74-11197 Inventory of forest and rangeland resources, including forest stress --- Black Hills, Manitou, Colorado, and Atlanta, eorgia test sites
- [E74, 10123] p0007 N74-13050 Inventory of forest and rangeland and detection of forest stress --- Manitou, Colorado, Atlanta, Georgia, and Black Hills test sites 20007 N74-13054
- [E74-10127] bility of ERTS-1 data covering the major The applica landforms of Kenva --- landforms, vegetation, soils,
- [E74-10134] p0032 N74-13061 Inventory of forest and rangeland resources, including forest stress --- Georgia, Colorado, and Black Hills test sites DOODS N74-14029
- [E74-10161] pc/08 N74-14029 Some forest interpretation potentials of hyper-ahtitude photography and ERTS-A imagery applications and prognos-tications, Tennessee Valley test site [NASA-CR-136591] p0010 N74-15071
- FORTRAN A FORTRAN 4 computer program for determination of
- airborne camera and scanner variables in geologic remote sensing [PB-222862/5] p0065 N74-14109
- FOURIER TRANSFORMATION Application of Fourier analysis to multispectral/spatia D0058 474-14889 ممندنه
- FRACTURING Study of application of ERTS-A imagery to fractureelated mine safety hazards in the coal mining industry ---Indiana
- [674.10093] p0030 N74-11195 RAMING CAMERAS
- Skylab's photographic workhorse --- Data Acquisition Camera system p0070 A74-15800
- FRANCE Aerial electromagnetic teledetection in eruptive terrains p0027 A74-12955 The techniques of exploitation of ERTS-1 data used in
- e FRALIT program pO037 A74-12958 Structural investigations in the Massif-central, France --geological faults, structural properties, mineral deposits [E74-10135] p0032 N74-13062
- [E74-10135] pO032 N74-13062 FRAUNHOFER LINE DISCRIMINATORS Quantification of the luminescence intensity of natural
- p0069 A74-14892 materiais FREEZING
- [E74-10052] p0004 N74-11173
- The interdependence of lake ice and climate in central North America --- correlation between freeze/than cycles of lakes and regional weather variations D0054 N74-14017 [F74-10149]
- FRUITS A study of the early detection of insect infestations and density/distribution of host plants --- fruits, nuts, and crops in Rio Grande Valley, Texas p0008 N74-14039
 - [E74-10171]

- GAS LASERS Proliminary design criteria, performance and limitations rrouminary design criteria, performan of an airborne laser bethymetric system [AD-767391] -0076 N74-15164

G

- GEOCHEMISTRY Application of real-time mass spectrometric techniques
- sanvironmental organic geochemistry. II Organic matter San Francisco Bay area water p0027 A74-17870 An integrated system of peologic mapping and peochemi-
- cal sample I sampling by light sircraft SGS-BULL-1361 00031 N74-12162
- GEODESY Application of laser techniques to geodesy and geophys-s p0021 A74-11728 -
- Calibration and evaluation of Skylab altimetry for geoderic datermination of the goold [E74-10013] 00023 N74.11151
- Geodetic analysis of Skylab altimetry preliminary data L/2 ERP pass 9 --- time series analysis of geoldal
- [E74-10086] p0023 N74-11197 Application of kinematical geodesy for determining the
- Application of kinematical geodesy for determining the short wave length components of the gravity field by satellite oradipmetry pO23 N74-12107 oradiometry Celibration and evaluation of Skylab altimetry for people
- ermination of the geoid [ETA. 10129] p0024_N74.13064
- Calibration and evaluation of Skylab altimetry for geodetic determination of the geoid E74-101991 a0025 N74-15007
- The space shuttle peyload planning working groups.
- Volume 8: Earth and ocean physics [NASA-TM-X-69460] GEODETIC SATELLITES n0046 N74-15525
- Analyses of precision reduced optical observations from the International Satellite Geodesy Experiment /ISAGEX/ periment /ISAGEX/ p0021 A74-12827
- GEODETIC SURVEYS
 - Satellite radar altimetry Application to geodesy 60021 A74-12787 Data acquisition and retrieval system for a geodetic ennefinde
 - p0074 N74-11276 AD-766460] Cartographic and surveying reports, series 1: Original
- andiaa -- light surveying aircraft development BULL 63 00025 N74-15054 GEOELECTRICITY
- Equipment for carrying out quantitative geoelectromag-tic model experiments p0027 A74-14932 netic model experiments GEOIDS
- Detailed geoid computations for GEOS-C altimeter experiment areas ---- gravimetric geoid for Atlantic and northeast Pacific Ocean areas [NASA-TM-X-70503] p0023 N74-10371
- Global detailed gravimetric geoid --- based on gravity model derived from satellite tracking and surface gravity
- data p0023 N74-10374 [NASA-TM-X-70492]
- Calibration and evaluation of Skytab attimetry for geodetic determination of the geoid
- [E74-10013] p0023 N74-11151 Geodetic analysis of Skylab altimetry pretiminary data -SL/2 EREP pass 9 --- time series analysis of geoidal heights

Calibration and evaluation of Skylab altimetry for geodetic

Calibration and evaluation of Skylab altimetry for geodetic

Gravity model improvement investigation --- improved avity model for determination of ocean geoid (ASA-TM-X-70550) p0045 N74-15063

Application of ERTS-1 imagery in geology and hydrology

MAA PAPER 74-251 p0028 A74-18659 Mapping of the major structures of the African rift

Fault tectonics and earthquake hazards in the Peninsular

Evaluation of feasibility of mapping seismically active

Facilitating the exploitation of ERTS 1 imagery using w enhancement techniques --- geological fault maps

Geological study in the southern part of Madagascar

The application of Skylab imagery to analysis of fault tectonics and earthquake bazards in the Peninsular Ranges.

Evaluation of feasibility of mapping seismically active

p0032 N74-13043 Utilizing ERTS-1 imagery for tectonic analysis through study of the Bighorn Mountains Region [E74-10122] D0032 N74-13049

[E74-10086]

[E74-1013B]

determination of the geoid

determination of the geoid [E74-10199]

selected test sites in Iran

AIAA PAPER 74-251

Ranges, southarn California [E74-10042]

of Massachusetts and Connecticut

GEOLOGICAL FAULTS

[E74-10015]

faults in Alaska

[E74-10045]

[E74-10080]

[E74-10090]

[E74-10114]

[E74-10116]

faults in Alaska

uthern Celifornia

D0023 N74-11197

p0024 N74-13064

p0025 N74-15007

p0028 N74-11153

n0029 N74-11163

n0029 N74-11166

p0030 N74-11192

p0030 N74-11201

p0032 N74-13041

p0032 N74-13043

SUBJECT INDEX

- Structural investigations in the Massif-central, France feults. structural properties. mi [£74-10135] DODD N74-13087
- The hydrologic significance of faults in the Great Smoky ountains National Park 1E74-10172 -0064 NZ4 14040
- Fault rectonics and earthquake hazards in the Peninsular
- southern California 1E74-10179 -0032 N74-14045
- Seismically active structural lineaments in south-central Aleska as seen on ERTS-1 imagery [F74.10194]
- n0033 N74-14998 Fault pattern at the northern and of the Death Vallay -urnace Creek fault zone, California and Navada
- 00033 N74-15013 [E74.10205] Pahranagat Shear Surtam Lincoln County Neuroda
- [E74.10208] p0034 N74-15014 Volcatiism subprogram: Volcanological interpretation of the northern part of the Occidental Cordillera of Belivia, utilizing ERTS imagery
- [F74, 107 18] 00034 N74-15025
- Detection and delineation of faults by surface resistivity reasurements: Gas Hills region, Fremont and Natrona Counties, Wyo.
- 00035 N74-15057 GEOLOGICAL SURVEYS
- Recent advances in geologic applications of rsensing from snace p0027 A74-12803 Iceland - Preliminary results of geologic, hydrologic, oceanographic, and agricultural studies with ERTS-1
- p0080 A74-14874 An ERTS-1 study of the land use and geophysical character of the Great Salt Lake area pO047 A74-14875
- Seasonal, multispectral flood inundation mapping in we p0047 A74-14879 Inwo
- Spectral geological content of ERTS-1 imagary over a variety of geological terranes in New York State
- p0027 A74-14891 Spectral ratio imaging methods for geological remote sansing from aircraft and sateflites p0027 A74-14893
- Geological survey of Marytand using EREP flight data mining, mapping, Chesapeake Bay islands, coastal water faatura [E74-10004] n0028 N74-11145
- Geologic analysis and evaluation of ERTS-A imagery for the State of New Mexico
- 1574-10008 n0030 N74-12111 Utilization of ERTS-A data in geological evaluation.
- equination of En IS-A bate in geological svaluation regional planning, forest management, and water manage-ment in North Carolina [E74-10035] /* p0082 N74-12123 p0082 N74-12123 Application of remote sensing to selected Bureau of
- Reclamation projects --- geological survey in Lower Missouri p0031 N74-12128 1274.100401
- Terrain properties and topography from Skylab altimp0024 N74-14038 E74-101701
- Utilization of EREP data in geological evaluation regional planning, forest management, and water management in North Carolina
- 00035 N74-15026 [E74-10231] GEOLOGY
- The Great Basin investigation --- geology and geophysics from aerial and Skylab photography [E74-10012] 00028 N74-11150
- Geologic and mineral and water resources investigations western Colorado, using Skylab EREP data p0028 N74-11152 [F74-10014]
- Interdisciplinery applications and interpretations of ERTS data within the Susquehanna River Basin Iresource inventory, land use, and pollution)
- p0049 N74-11182 [E74-10081] Setellite oeological and geophysical remote sensing of
- Iceland [E74-10073] D0029 N74-11188
- p0029 N74-11188 Application of ERTS-1 imagery to detecting and mepping modern erosion features, and to monitoring erosional changes, in southern Arizona [E74-10074] p0029 N74-11189
- Ground pattern analysis in the Great Plains --- mapping
- areal geology of Kansas from ERTS-1 MSS (REPT-2266-7) MSS imagery p0031 N74-12146 Fanth observations from space: Outlook for the geological
- sciences [NASA-TM-X-70519] p0031 N74-12157
- An integrated system of geologic mapping and geochemiat sempling by light aircraft p0031 N74-12162
- [USGS-BULL-1361] ERTS-A data as a teaching and research tool in the epartment of Geology
- o0082 N74-13044 [F74-10117] Investigations using data in Alabama from ERTS-A ---
- land use, mineral exploration, geology, hydrology, water resources, data processing, data management, marine ovironments p0065 N74-13051 [E74-10124]
- Facilitating the exploitation of ERTS imagery using snow enhancement techniques --- geological mapping of New Fooland test area [E74-101B0] p0024 N74-14046

- Satellite geological and geophysical remote sensing of Preliminary results of geologic, hydrolog Iceland: oceanographic, and agricultural studies with FRTS-1 imagery [F74-10185] n0033 N74-14996
- Gaologic and mineral and water resources investigations western Colorado, using Skylab EREP data
- /4-10202j p0033 N74-15010 The Great Basin investigation --- photomension ---[F74.10202]
- [ETA 10203] -0032 N74 16011 Skylab/EREP application to ecological, geological and oceanographic investigations of Dalaware Bay
- p0083 N74-15012 [ETA 1020A] GEOMAGNETISM
- A new method for the study of magnetic anomalies of le 'sea shore' type pO038 A74-17342 GEOS, ESRO's first geostationary satellite
- n0072 474-18903 Geophysical investigations in Marie Byrd La Byrd Land, Anterc-p0022 N74-10345
- GEOMORPHOLOGY
 - Numerical classification procedures in fluxial geomorpholpO048 A74-17562 Application of ERTS-1 imagery to detecting and mapping modern erosion features, and to monitoring erosional southern Arizona ndes
 - [F74.10074] n0029 N74-11189 Geomorphology subprogram: Geomorphological map of Occidental region of Bolivia, utilizing ERTS imagery [E74-10215] p0034 N74-15022
 - Regional geology subprogram: Geological interpretation of ERTS imagery of the occidental region of Bolivia
 - 00034 N74 15024 [F74.10217] Evaluation of data utility for earth sciences from methodi-
- cal point of view --- geomorphology, climatology, structural geology, cloud formations, tectonics [E74-10249] p0035 N74-15050 GEOPHYSICAL SATELLITES
- A geopause satellite system concept [NASA-TM-X-70548] n0076 N74-15544 GEOPHYSICS
- Application of laser techniques to geodesy and geophys p0021 A74-11728
- An ERTS-1 study of the land use and geophysical character of the Great Salt Lake area p0047 A74-14875 Microwave spectrometer on the Nimbus 5 satellite -Meteorological and geophysical data p0069 A74-15785
- The Great Basin investigation --- geology and geophysics from aerial and Skylab ohotography
- 1E74-10012 n0028 N74-11150 Remote sensing geophysics from Skylab --- comparison of theoretical scattering model with Skylab Radscat data for Tonopah, Nevada test site
- p0029 N74-11178 [E74-10057] Satellite geological and geophysical remote sensing of
- [274-10073] p0029 N74-11188
- Remote sensing geophysics from Skylab --- MSS data r Southern Celifornia and Nevada [F74-10100] a0031 N74-13027
- Satellite geological and geophysical remote sensing of eland. Vatnajoekull area, Iceland: New volcanic and tructural features on ERTS-1 imagery
- [F74-10184] p0033 N74-14995 Satellite geological and geophysical remote sensing of eland: Pretiminary results of geologic, hydrologic, Iceland: oceanographic, and agricultural studies with ERTS-1
- [F74-10185] n0033 N74-14996 Remote sensing geophysics from Skylab --- Southern alifornia and Nevada
- [F74-10226] n0034 N74-15031 Detection and delineation of faults by surface resistivity
- measurements: Gas Hills region, Fremont and Natrona Counties, Wyo. [BM-RI-7B24] p0035 N74-15057
- Processing and theoretical analysis of oceanographic observations
- [JPRS 60808] n0066 N74-15069 GEOPOTENTIAL HEIGHT
- Determination of stratospneme temperature gradients from Nimbus 3 radiation data p0067 A74-11338
- GEORGIA
 - Inventory of forest and rangeland resources, including mant atra [E73 11166] p0004 N74-10349
- ERTS-1 data user investigation of wattands ecology ---South Carolina and Georgia
- [E74-10003] D0049 N74-11144 Inventory of forest and rangeland resources, including orest stress --- Black Hills, Manitou, Colorado, and Atlanta, Georgia test sites
- [E74-10123] n0007 N74-13050 Inventory of forest and rangeland and detection of forest tress ---- Manitou, Colorado, Atlanta, Georgia, and Black Hills test sites
- p0007 N74-13054 [E74-10127] Inventory of forest and rangeland resources, including forest stress --- Georgia, Colorado, and Black Hills test
- sites [E74-10161] n0008 N74-14029

GREAT LAKES (NORTH AMERICA)

GEOS SATELLITES (ESRO)

- GEOS ESBO's first deostationary satellite p0072 A74-18903 GEOS-C SATELLITE
 - Detailed geold computations for GEOS-C altimeter axperiment areas --- gravimetric geold for Atlantic and northeast Pacific Ocean areas
 - 50023 N74-10371 [NASA-TM-Y-70503] The elevation, sione, and curvature spectra of a wind
 - roughened sea sur [NASA-CR-2247] urface n0045 N74-15068
- Ocean geoid determination investigation --- by GEOS-C [NaSA-TM-X-70551] p0D45 N74-15074
- GEOTHERMAL RESOURCES Aerial electromagnetic teledetection in eruptive terrains D0027 A74-12955

GERMANY

- Mateorological data. Volume 139. no. 1: The European climatology 1973. Weather setellite data from the Berlin zone of reception, part 1 p0055 N74-15324
- GLACIAL DRIFT Terminal moraines observed in ERTS-1 pictures ----
- ERTS-1 imagery of Sweden and Norway [NASA-TT-F-15204] p0 00050 N74-11218 GLACIERS
- Evaluate ERTS imagery for mapping and detection of changes of snowcover on land and on glaciers --- Washing-ton, Alaska, and British Columbia
- -0049 N74-11143 [F74-10002] Evaluate ERTS imagery for mapping and detection of
- charges of snowcover on land and on glaciers --- Washing-ton, Alaska, British Columbia, and U.S.S.R. p0051 N74-12125 [E74-10037]
- GLACIOLOGY Terminal moraines observed in ERTS-1 pictures ---
- ERTS-1 imagery of Sweden and Norway [NASA-TT-F-15204] pC P0050 N74-11218
- Glaciological and volcanological studies in the Wrangell Mountains Alaska [E74-10078] n0031 N74-12137
- Evaluation of placier mass balance by observing variations r transient snowline positions --- Jostedelsbreen ice cap, Nonway
- 1574-10128 o0052 N74-13055 Identification, definition and mapping of terrestrial
- acosystems in interior Alaska --- vegetation, land use. glaciology [E74-10137] n0024 N74-13063
- GLOBAL AIR SAMPLING PROGRAM Atmospheric constituent measurements using com-mercial 747 airliners
- [NASA-TM-X-71469] pO014 N74-10359 GLOBAL ATMOSPHERIC RESEARCH PROGRAM
- On the plan of AMTEX observational problem p0040 N74-11246 GOE SATELUTES Marine applications of the US environmental satellite program --- polar and geostationary satellites for remote

Detailed goold computations for GEOS-C altimeter experiment areas --- gravimetric geold for Atlantic and

Global datailed gravimatric geoid --- based on gravity model derived from satellite tracking and surface gravity

Application of kinematical peodesy for determining the

On computing the correction for sea-bottom topography

short wave length components of the gravity field by satellite

Application of kinematical geodesy for determining the short wave length components of the gravity field by satellite

[A0:/653/9] p0042 N74-13111 Gravity model improvement investigation --- improved gravity model for determination of ocean geoid [NASA-TM-X-70550] p0045 N74-15063

The Great Basin investigation --- geology and geophysics

74-10012] p0028 N74-11150 The Great Basin investigation --- sedimentary and

The Great Basin investigation --- photomapping of

A new method for the study of magnetic anomalies of

Remote sensing for the Lake Ontario Hydrology Test

olcanic rock related to mineral deposit in White Pine

ity surveys of the Arctic Ocean Basin

Gravity surveys of the Arctic Ocean Basin [AD-766979] p004

from aerial and Skylab photography [E74-10012]

the 'sea shore' type GREAT LAKES (NORTH AMERICA)

p0040 N74-11257

p0023 N74-10371

p0023 N74-10374

p0023 N74-12107

p0042 N74-13116

D0023 N74-12107

p0042 N74-13111

p0045 N74-15063

p0042 N74-13111

o0032 N74-13067

n0033_N74-15011-

p0038 A74-17342

p0047 A74-14883 A-11

observation of oceanographic parameters

northeast Pacific Ocean areas [NASA-TM-X-70503]

[NA\$A-TM-X-70492]

in gravity profiling surveys [AD-766550]

CRAVITATIONAL FIELDS

liometry grac

[AD-766979]

GRAVITY ANOMALIES

GREAT BASIN (US)

County, Nevada

[E74-10141]

geology [E74-10203]

GREAT BRITAIN

Site

GRAVIMETERS

GRAVIMETRY

GREAT PLAINS CORRIDOR (NORTH AMERICA)

Application of SLAR for monitoring Great Lakes total D0048 A74-17808 ice c

ice cover pU04-6 A/4-17avo Application of thermal imagery to the development of a Great Lakes ice information system p2048 A74-17809 Application of SLAR for monitoring Great Lakes total

ice cover --- for winter ship navigation [NASA-TM-X-71473] p0039 N74-10360 Evaluation of ERTS data for certain hydrological uses - Sierra Nevade Mountains and Lake Ontario

(EZA_10000) n0050 N74-11199 Application of thermal imagery to the development of a Great Lakes ice information system --- infrared and SLAR

imagery of fresh water ice thickness INASA-TM-X-71478 o0050 N74-11205 Dynamics of suspended sediment plumes in Lake 0-10-10

[F74-10038]

Eveluation of ERTS data for certain oceanographic uses --- sunglint, sigal bloom, water temperature, upwelling, and turbidity of Great Lakes waters

[E74-10093] p0041 N74-12147 Multidisciplinary research from ERTS-1 data --- weter depth measurement, Yelkowstone Park, stmospheric effects. lake ice surveillance, recreational land use. IFYG1, image enhancement, water quality monitoring, oil pollution detection, mapping iron compounds [E74-10097] D0082 N74 13024

Determination of the earth's aerosol albedo using Skylab ata --- White Sands, New Mexico and Laka Michigan [E74-10190] [E74-10190] p0075 N74-14054 GREAT PLAINS CORRIDOR (NORTH AMERICA)

Kansas environmental and resource study: A Great Plains model

[E74-10091] p0015 N74-12140 Ground pattern ensivers in the Great Plains --- mapping areal geology of Kansas from ERTS-1 MSS image [REPT-2266-7] p0031 N74-12146

Monitoring the vernal advancement and retrogradation (green wave effect) of natural vegetation --- Great Plains Corridor [E74-10113]

74-10113] p0006 N74-13040 Monitoring the vernal advancement and retrogradation (green wave effect) of natural vegetation

[E74-10143] p0007 N74-13069 Kansas environmental end resource study: A Graze Plains model --- land use, image enhancement, winter wheat, agriculture, water resources, and pattern recognition (E74-10228).

GREEN WAVE EFFECT

Monitoring the vernal advancement and retrogradation (green wave effect) of natural vegetation --- Great Plains Corrido [E74-10113] b0006 N74-13040

Monitoring the vernal edvancement and retrogradation (green wave effect) of natural vogetation [E74-10143] p0007 N74-13069

GREENLAND Microwave maps of the polar ice of the earth --- from

Nimbus 6 estellite [NASA-TM-X-70493] p0039 N74-10373

GROUND STATIONS ERTS Quicklook system at PASS --- display and recording equipment at Prince Albert Satellite Station

D0070 A74-18748 Ground stations, especially user stations for meteorology and earth resources surveys - State of the art and developantel trande

[DGLR PAPER 73-111] 00059 A74-17207 GROUND TRUTH

Analyses and applications of multiple cycles of ERTS-1 Analyses and approactions or multiple cycles or children imagery over County of Los Angeles - Assessment of date utility for urban development and regional planning p0011 A74-14877

Machine processing of ERTS and ground truth data n0082 A74-17572

Acquisition and analysis of coastal ground-truth data for correlation with ERTS-1 imagery --- surface radiance data for Santa Monica Bay and Santa Barbara Channel [E74-10023] p0063 N74-11158

Investigation of Skylab data --- collection of ground fruth date for economic essessment of crop and vegetation acreage in Michigan [E74-10226] p0083 N74-16030

GROUND WATER

Multispectral scanning studies in the fields of land and water use by a ground-aircraft-satellite measurement [OGLR PAPER 73-098] 00070 A74-17199

GUATEMALA

Skylab short-lived event alert program --- volcanic tions, forest fires, forest infestation, earthquakes, floods, and seaweed infestation F74.10147 p0032 N74-14015

BULF OF MEXICO

Cesaric gamefish/Skytab project field operating plan for operations 4, 5 August --- in Gulf of Maxico [NASA-CR-136032] p0038 N74-10352

Remote sensing of ocean currents --- detection of current boundary in Gulf of Maxico through changes in sea state or ocean colo [E74-10025] p0039 N74-11160

Study of the application of remote sensing date to land use planning on the Mississippi Gulf Cosst [674-10115] p0016 N74-13042

p0016 N74-13042 A-12

Remote sensing of ocean current boundary layer --- Loop Current in Gulf of Mexico. 1574 10242] 00045 N74-15048

GILLE STREAM

Eddies along a Gulf Stream boundary viewed from a ery high resolution radiometer p0037 A74-11400 very high resolution radiometer Ocean current monitoring employing a new satellite

00037 474-13700 sensing technique GYROSTABILIZERS

A new system for recording aircraft attitude --- airborne gyrostabilized opto-electronic sensing p0070 A74-16246

н

HABITATS

p0051 N74-12126

Utilization of Skylab (EREP) system for appraising continental migratory bird habitat 00005 N74-12112 [F74.10009]

Appraising changes in continental migratory bird hab-[F74-10039] n0005 N74-12127

Utilization of Skylab (EREP) system for appraising hanges in continental migratory bird habitat

p0005 N74-12130 [E74-10063] The use of color infrared photography for wetlands mapping with special reference to shoreline and waterfowl habitat assessment

00052 N74-13101 [NASA-C8-136271] Utilization of Skylab (EREP) system for appraising

changes in continental migratory bird habit. [E74-10152] p0008 N74-14020 Raptor conservation and manage ment applications of

bio-telemetry studies from Cedar Creek Natural History [COO-1332-87] n0009 N74.14906

Evaluation of satellite imagery as an information service for investigating land use and natural resources (Skylab) --- wildlife and habitat management [E74-1023] p0019 N74-15042

HARBORS

ERTS-1 Virgin Islands experiment 589: Datermine boundaries of ERTS and sincreft data within which useful weter quality information can be obtained --- water collution in St. Thomas harbor, Virgin Islands [E74-10197] n0018 N74-15001

Summary of ERTS-1 Virgin Islands experiment 589 ---water quality in St. Thomas harbor, Virgin Islands n0019 N74-15002

Correlation of ERTS-1 and aircraft optical data with water quality parameters of Charlotte Amalie Harbor, St. Thomas, Virgin Islands 00019 N24-15003 Water quality parameters of harbors of Charlotte Amalia.

Vater queury parameters or nervors or unanous exmense. 51. Thomes, Virgin Islands: Acquisition of in situ water date, intercorrelation of selected water parameters, and initial correlation of these in situ biologicsi, chemical and physical data with ERTS-1 bulk CCT MSS band 5 data 00019 N74-15004

Date processing for the ERTS-1 Virgin Islands Experiment 589 --- water quality measurements in St. Thomas harbor p0068 N74-15005 HAWAII

A note on the FM-CW rader as a m Pacific trade wind invarsion remote probe of the p0041 N74-11265 HAZARDS

Study of application of ERTS-A Imagery to fracture-related mine safety hezerds in the coal mining industry ----

Indiane [E74-10083] p0030 N74-11195 HEAT TRANSFER

Space Simulation, 7th --- fecilities and testing tech-185

[NASA.89.336] p0081 N74-10232 On the plan of AMTEX observational proble D0040 N74-11246

HELICOPTERS

Evaluation of the helicopter as a camera platform 00069 A74-14480 HELIUM-NEON LASERS

Remote water quality measurems polarimeter ments with a lider p0067 A74-12763 HIERARCHIES

Deriving epectral and spetial features to establish hierarchical classification system p0062 A74-175 D0082 A74-17575 HIGH ALTITUDE

Users guide to high stittude imagery of Michig [NA'SA-CR-136222] p0024 NJ p0024 N74-13148

HIGH RESOLUTION olid state high resolution multi-spectral imager CCD è.

test phase [NASA-CR-132833] n0072 N74-10418 HIGHWAYS

Detection and monitoring of vegetation demage associsted with highway facilities --- Maine [E74-10076] p0015 N74-12136

HOLOGRAPHY OGRAPHT Characteristics of holographic stereomodels p0068 A74-14478

HUMAN PERFORMANCE

The role of man in conducting earth resources observa-tions from space [AIAA PAPER 74-250] p0071 A74-18658

HUMIDITY MEASUREMENT

UMIDITY MEASUREMENT An iterative scheme for datermining sea surface tempera-tures, temperature profiles, and humidity profiles from satellite-measured infrared data p0038 A74-19032 NURBICANES

SUBJECT INDEX

Use of satellite infrared imagery, sirborne expendable bathythermographs and airborne precision infrared ther-mometers to infer the mutual interaction of humicanes and

the upper mixed layer of the ocean p0040 N74-11245 HYBRID COMPUTERS Analog to digital conversion and processing of MSS data

using a hybrid computer [E74-10033] 00063 N74-11140

NYDBOODADHY Remote sensing at the Marine Sciences Directorate /Pacific Region/ c0038 A74-16247

Hydrographic verification of wattand defineation by pouga A74-10242 Hydrographic verification of wattand defineation by pouga A74-10242

HYDROLOGY

Satellites - What can they offer hydrology --- remote sensor platforms or real time data reley stations p0047 A74-10339

The applications of remote sensing to hydralogy ... Watershed simulation model for streamflow forecessing p0047 A74-12183

Iceland - Preliminary results of geologic, hydrolo Iceland - Preliminary results of geologic, hydrologic, oceanographic, and agricultural studies with ERTS-t imagery p0080 A74-14874

Remote sensing for the Lake Ontario Hydrology Test n0047 A74-14892 Cita Application of ERTS-1 imagery in geology and hydrology

to selected test sites in Iran [AIAA PAPER 74-251] 00028 A74-18669

Interdisciplinary applications and interpretations of ERTS data within the Susquehanna River Basin (resource inventory, land use, and pollution) [E74-10081] o0049 N74.11182

Eveluation of ERTS data for cartain hydrological uses --- Sierra Nevada Mountains and Lake Ontario [£74-10088] p0050 N74-11199

Study of time-tense data processing for dynamic hydrol-

ic conditions ··· Texas [E74-10102] n0052 N74-13029

Investigations using date in Alabama from ERTS-A ... land use, mineral exploration, geology, hydrology, water resources, data processing, data management, marine [F74-10124]

p0065_N74-13051

Remote sensing data as an aid to resource management in northern California --- water resources, land use, and wildlands p0054 N74-14009

Study of time lapse date processing for dynamic hydro-logic conditions --- Mt. Rainier, Washington [674-10154] p0054 N74-14022 The hydrologic significance of faults in the Great Smoky

s National Park [E74-10172] n0054 N74-14040

The hydrology of prehistoric farming systems in a central Arizona ecotone

[E74 10175] p0055 N74-14043

Satellite geological and geophysical remote sansing of Iceland: Preliminary results of geologic, hydrologic, oceanographic, and agricultural studies with ERTS-1 E74-10185 p0033 N74-14996

Hydrology subprogram: Preliminary study of the Salar de linnet e d Coipasa region [E74-10214] p0085 N74-16021

1

Sea, ice and surface water circulation, Alaskan continental

Application of SLAR for monitoring Great Lakes total e cover p0048 A74-17808

Application of SLAR for monitoring Great Lakes total

Microwave maps of the polar ice of the earth --- from

Arctic and subarctic environmental analyses utilizing RTS-1 imagery --- snow cover, permatrost, vegetation,

Airborne profiting of ice thickness using a short pulse

Application of thermal imagery to the development of a

Great Lakes ice information system --- infrared and SLAR imagery of fresh water ice thickness [NASA-TM-X-71478] pO050 N74-11205

Microwave signatures of snow and frash water ice [NASA-TM-X-70515] p0049 N74-10

Application of thermal imagery to the development of a Great Lakes ice information system p0048 A74-17609

ice cover --- for winter ship navigation [NASA-TM-X-71473]

Nimbus-5 satellite [NASA-TM-X-70493]

and ice mapping in Alaska [E74-10005]

[NA\$A-TM-X-71481]

Mateorel Meteorology [JPRS-60787]

E74-10118

ICE MAPPING

ice cover

ICE

and hydrology no. 9, 1973 p0055 N74-15338

00041 N74-13046

00039 N74-10360

n0039 N74-10373

p0049 N74-10381

p0049 N74-11146

n0050 N74-11204

SURJECT INDEX

The interdependence of lake ice and climate in central orth America --- correlation between freeze/than cycles of lakes and regional weather variations [E74-10149] 00054 N74-14017

Arctic and subarctic environm ntal analyses utilizing ERTS-1 imagery --- sediment transport, ice mapping, water

runoff, permafrost areas in Arctic regions of Alaska [E74-10166] D0054 N74-14034 Possibility of mapping the ice situation on large takes by photographs from artificial earth satellites

ICE REPORTING

Snow and ice depth measurements by high range resolution redar 00048 A74-16247

Airbome profiling of ice thickness using a short pulse p0048 A74-17810 Remote sensing system for the oil

and ice watch in the p0013 A74-18904 Rattic Application of thermal imagery to the development of a

Great Lakes ice information system --- infrared and SLAR imagery of fresh writer ice thickness [NASA-TM-X-71478] p0050 N74-11205

Sea ice reconneiseance with the rade 00040 N74-11224

Arctic and subarctic environmental analyses utilizing ERTS-1 imagery --- permatrost sedimen cover, ice conditions, and water runoff in ent transport, sou Alask cover, ice con [E74-10017] 00050 N74-12114

Multidisciplinary means from ERTS-1 data --- water denth measurement. Velimentone Park, etmospharic effects lake ice surveillance, recreational land use. IFYGL image enhancement, water quelity monitoring, oil gollution detection, mapping iron compounds [E74-10097]

n0082 N74-13024 Polar sea ice observations by means of microwave radiometry [NASA-TM-X-70529]

-0042 N24-13090 ICEBERGE

0044 N74-15008

Applicability of ERTS for surveying Antarctic iceberg

[E74, 10200] -0044 N74-15008 ICELANO

Iceland - Preliminary results of geologic, hydrologic, ceanographic, and agricultural studies WHAT COTE 1 p0080 A74-14874 imagen Setellite geological and geophysical remote sensing of

Iceland [E74-10073] 0029 N74-11188

Setellite geological and geophysical remote sensing of eland. Vatnaioekull area, loeland: New volcanic and Instand structural features on ERTS-1 imagery [E74-10184]

00033 N74-14995 Satalitie geological and geophysical remote sensing of eland: Preliminary results of geologic, hydrologic, Iceland: oceanographic, and agricultural studies with ERTS-1

Imagery [E74-101B5] o0033 N74-14998 IDAHO

Application of remote sensing in the study of vegetation and soils in Idaho

p0004 N74-11154 [E74-10016] Crop identification and screage r asurement utilizing ERTS imagery --- Idaho, South Dakota, Kansas, and

[F74.10070] D0006 N74-12134 Multidisciplinary research from ERTS-1 data --depth measurement. Yellowstone Park, atmospheric effects, lake ice superillance, recreational land use IFYGL, imag enhancement, water quality monitoring, all pollution

detection, mapping iron compounds [E74-10097] p0082 N74-13024
 [E74-10097]
 poulse investigation and screage measurement utilizing

 ERTS imagery --- Idaho and Missouri
 [E74-10211]

Application of ERTS imagery to geologic mapping in the

nic terrane of northwest Wyoming [E74-10244] 0035 N74-15048 **IDENTIFYING**

The applicability of remote sensing to the detection identification, and monitoring of power transmission right-of-ways within selected areas of the [NASA-CR-135868] p0015 TVA n p0015 N74-11212

ILLINOIS

A study of the utilization of ERTS-1 data from the Webs River Besin --- soil mapping, crop identification, water

- E74-10125 p0007 N74-13052 Effects of construction and staged filling of reservoirs --- impoundments on
- on the environment and ecology Sangamon River, Illinois [E74-10168] p0017 N74-14036

IMAGE CONTRAST Percention of displayed information p0059 A74-16276 IMAGE CONVERTERS

Getting it together - Multispectral imager data and the p0057 A74-12777 munity ng equipment fo

p0074 N74-12903 A study on proc [ESRO-CR(P)-306]

IMAGE CORRELATORS Automatic focus control for facsimila o [NASA-CASE-LAR-11213-1] pC 00072 N74-10420

IMAGE ENNANCEMENT

me digital techniques for enhancing ERTS imagery -0069 A74.14890 ssing and enh ant applied to ERTS Image proc

nhotographs . A case study of the Ray of Camenta -0058 A74.14899 Facilitating the exploitation of ERTS-1 imagery using

snow enhancement techniques --- geological fault maps of Massachusetts and Connecticut [574.10080] 0030 N74-11192

Interpretation and externatic impose enhancement facility digital software for processing ERTS-1 MSS data for Kansas -0004 N74 19149

[REPT-2262-7] Multidisciplinary research from ERTS-1 data --- water depth measurement Vellowstone Park atmospheric effects lake ice surveillance, recreational fand use, IFYGL, image enhancement, water quality monitoring, pil pollution mapping iron compounds

[E74-10097] p0082 N74-13024 Digital handling and processing of remote sensing data --- photointerpretation, electronic image enhancement, and eutometic processing of ERTS data p0065 N74-14013

Kansas environmental and resource study: A Great Plains --- land use, image enhancement, winter wheat, information water resources, and pattern recognition

1¢74.10229 00010 N74-15024 IMAGERY

The englicientity of remote sensing to the detection ntification, and monitoring of power transmission ntof-ways within selected areas of the TVA region ASA-CR-1358688] p0015 N74-11212 right-of-ways within selected areas INAGA.CR. 195868 IMAGING TECHNIQUES

Multi-spectral imaging sensor vidicon spectral 0067 474-1275 signature system Multichannel image analysis system .. for soaceborne and serial photography of earth surface

00057 A74-12778 From obotointerpretation to the telede tection of pat p0068 A74-12952 Characteristics of holographic sto

n0068 674 14478 A regional approach to wildland resource distributio analysis utilizing high sititude and earth orbital imagery urce distributional

D0001 A74-14483 Population estimation from ERTS imagery - Methodology p0011 A74-14498

and evaluation Cartographic accuracy of E.R.T.S.

bges p0021 A74-14489 oeripheral change date s --- digital process-p0058 A74-14895

ing for on-line registration change detection of p0022 A74-14897 Automated thematic mapping and ERTS-1 images

Digital correction for high-resolution images -0159 A74-18788

The aliasing problems in two-dimensional sampled

imagery --- lattice optimization for electro-optical sensor display p0070 A74-16281 Digitised analysis of Skylerk rocket

imagery n0070 A74-17522

p0061 A74-17548 ation using a math echniques for image registration A method for digital image reg Tee

DOD61 A74-17549 natical programming technique Multitemporal geometric distorti affine transformation orrection utilizing the n0061_A74-17550

Affine transformation Comparative evaluation of spatial features in automatic land use classification from photographic imagery p0013 A74-17556

Experience with the program system Karin for the mapping of remote sensing information

p0022 A74-17558 Mapping soil associations using ERTS MSS date

p0002 A74-17560 Extraction and classification of objects in multispectral p0062 A74-17568

imease Tests for the determination of the of ERTS multispectral pictures p0022 A74-18928

EQS mapping accuracy study [NASA-CR-132820] oD022 N74-10354

Image data processing system requirements study. Volume 1: Analysis --- for Earth Resources Survey Program

[NASA-CR-132852] p0063 N74-10365 Solid state high resolution multi-spectral imager CCD

[NASA-CR-132B33] p0072 N74-10418

Advanced scanners and imaging systems for earth observations --- conferences p0074 N74-11287 [NASA-SP-335]

A study on processing equipment for large arrays [ESR0-CR(P)-306] p0074 N74-12903

EOS image data processing system definition study [NASA-CR-132892] p0085 N74-13086

Investigation of atmospheric effects in image transfer -- models of atmospheric effects on image transfer p0075 N74-14014

Evaluation of digital correction techniques for ERTS

Images [E74-10148] p0075 N74-14016 Overall evaluation of Skylab (EREP) images for carto-phic application

E74-10220 o0025 N74-15026 Snovy survey from earth satellites. A technical review metho

[WMO-353] p0055 N74-15078 IMPERIAL VALLEY (CA) .A method for digits

A method for digital image registration using a meth-ematical programming technique p0061 A74-17549 INDIANA

INFRARED PHOTOGRAPHY

Land use classification of Marion County Indiana by spectral analysis of digitized satellite data p0012 A74-17553

Mapping soil associations using ERTS MSS data p0002 A74-17560

Study of application of ERTS-A imagery to fracturarelated mine safety bazants in the coal mining industry ---

[E74-10083] -0030 N74-11195 A study of the utilization of ERTS-1 data from the Wabash River Besin --- soil mapping, crop identification, water

Tesources [E74-10125] n0007 N74-13052 The application of remote sensing technology to the

solution of problems in the management of resources in 50.14 [NASA.CR.136470] n0083 N74-14090

INDUSTRIAL AREAS

Detection of nerticulate air pollution plumes from wint sources using ERTS-1 imagery p0011 A74-14019 INCLOTO AL BLANTE

Industrial site study with remote sensit nsing p0013 A74-1858D

INCESTATION

INFORMATION SYSTEMS

and information system [E74-10049]

[E74 10053]

INFRARED IMAGERY

INFRARED PHOTOGRAPHY

film transparencies

on color infrared film

[NASA-CR-136195]

altitude and space photography

Peformance evaluation of a passive system --- for remote sensing [NASA-TM-X-58109]

limitations

Census Cities experiment oackage

system and environmental impact [E74-10048]

Land use management in Minnesota

Skylab short-lived event elert program --- volcanic eruptions, forest fires, forest infestation, earthquakes, floods. and seaweed infestation 0032 N74-14015

[E74 10147] A study of the early detection of insect infestations and ensity/distribution of host plants --- fruits, nuts, and crops

in Rio Grande Valley, Taxas n0008 N74-14039 [F74-10171] A study of the early detection of insect infestations and

density/distribution of host plants --- Rio Grande Valley, Texas

[574.10174] 00008 N74-14042 INFORMATION MANAGEMENT

On the management and processing of earth rep0080 A74-17544 information

INFORMATION RETRIEVAL Autometic information extraction for land use and agricultural applications p0001 A74-14888

Throughput model of EROS Data Center p0058 A74-14900

d less data --- from p0058 A74-14902 The need for more information remote sensors

Information from remote sensed data p0060 A74-17525 Information preserving coding for multispectral data p0062 A74-17573

Unsupervised classification techniques as components

a data and information system pO058 A74-14887 Urban and regional land use analysis: CARETS and

Urban and regional land use enelysis: CARETS and Centus Cities experiment package --- land use classification

Evaluation of satellite imagery as an information service

(144-10082) p0015 N74-11194 Central Atlantic Regional Ecological Test Site (CARETS):

for investigating land use and natural resources (Skylab) [E74-10082]

A prototype regional environmental information syste [E74-10109]

Location of flowing artesian wells and natural springs using thermal infrared imagery p0047 A74-14881

A nalysis of remotely sensed date for detecting soil nitations p0003 A74-17561

Application of thermal imageny to the development of a

Application of thermal imagery to the development of a

Great Lakes ica information system --- infrared and SLAR imagery of fresh water ica thickness [NASA-TM-X-71478] p0050 N74-11205

The activities of the BRGM - the National Geological Service - in the field of remote detection

Plant eize leef structure spectre end chlorophyll content of normal and chlorotic sorghum plants and correlations

with density readings from aerial, infrared color, positive

Potential of land use mapping in the TVA with hyper-

The use of color infrered photography for wetlands

habitat assessment [NASA-CR-136271] p0052 N74-13101

Color and color variation of a hardwoo

land use information

p0014 N74-11169

p0014 N74-11170

p0014 N74-11174

p0016 N74-13036

p0048 A74-17809

DOD68 A74-12953

p0001 A74-14481

nod forest as imaged

D0016 N74-12188

microwave imaging

00076 N74-14386 A-13

INCRARED RADIATION

- tion temperatures of ground cover in the microw and infrared ranges measured from the Cosmos 384 00087 A74-10770 ---INFRARED SCANNERS
- Remote sensors and their application to oceanonran nitoring p0040 N74-11222 Review of operational applications of infrared and
- 00075 N74-14074 multispectral concerns INFRARED SPECTROMETERS Statistical estimation of precipitable water with SIRS.8
- ter vapor radiation measurements p0047 A74-11335 Data acquisition for a remote sensing field measure 0071 674.17994
- INFRARED SPECTROSCOPY Determination of stratospheric temperature and beight gradients from Nimbus 3 radiation data
- INCOM
- A study of the early detection of insect infestations and density/distribution of host plants --- fruits, nuts, and croos in Rio Grande Valley, Texas [F74-10171] n0008 N74-14039
- A study of the early detection of it ect infestations and Rio Grande Valley density/distribution of host plants ... Texas
- [674.10174] n0008 N74-14042 INTERNATIONAL COOPERATION
- Possibility of technical control over re resource surveying oD079 A74-12807 from space NASA's International Satellite Projects /A technical p0080 A74-16124 enconvinue /
- Distribution of precipitation in mountainour areas Volume 2: Tech al papers [WMO-326-VOL-2] n0053 N74-13339
- Joint IOC/WMD planning group for IGOSS p0083 N74-15075 INTERNATIONAL LAW
- The teledetection of terrestrial resources by satellites -ridical espects p0079 A74-12850 Juridical aspects Space sensing of harm to the Damages in international law arina environment -pO011 A74-12902
- Espionage by satellites and interna tional orde 00081 474-19766
- IOWA Seasonal, multispectral flood inundation mapping in wa p0047 A74-14879 iowa
- Remote sensing in Iowa agriculture cropland inventory oils, forestland, and crop diseases p0004 N74-11155 [F74-10020]
- Remote sensing in lowa agriculture --- land use, crop identification, and soil mapping [E74-10167] n0008 N74-14035 IBAN
- Application of ERTS-1 imagery in geology and hydrology to selected test sites in fran [AIAA PAPER 74-251] n0028 474-18659
- IRON tronsorution band analysis for the discrimination of
- iron-rich zones ··· Nevada [F74-10096] o0031 N74-13023
- IRON COMPOUNDS Multidisciplinery research from ERTS-1 data --- water
- depth measurement, Yellowstone Park, atmospheric effects, lake ice surveillance, recreational land use, IFYGL image enhancement, water quality monitoring, cil pollution detection, mapping iron compounds [E74-10097] n0082 N74-13024 INRIGATION
- Moisture dependency of radar backscatter from irrigated and non-irrigated fields at 400 MHz and 13.3 GHz 00002 A74-17488
- Spectral survey of irrigated region crope and soils [NASA-CR-126195] n0004 N74-10361 irrigation scheduling, fraeze warn ng and soil salinity
- etecting --- starr and Cameron Counties, Taxas E74-10052 00004 N74-11173 ISLANDS
- Geological survey of Maryland using EREP flight data -- mining, mapping, Chesapeake Bay islands, coastal water fast.....
- [E74-10004] 00028 N74-11146 **ITERATIVE SOLUTION**
- An iterative approach to the feature selection D0081 A74-17568 Iterative techniques to estimate
- signature vectors for mixture processing of multispectral data p0062 A74-17670
- An iterative scheme for determining sea surface temperatures, temperature profiles, and humidity profiles from satellite-measured infrared data p0038 A74-18032 **ITOS** 1
- Operational products from ITOS scanning radiometer -ateh [NOAA-TM-NESS-52] p0072 N74-10813
- - J
- JAPAN
- On the plan of AMTEX observational problems p0040 N74-11246
- A-14

KANSAS

- Crop identification and acreage measurement utilizing ERTS imagery --- Idaho, South Dekota, Kansas, and
 - [574.10070] p0008 N74-12134 Kansas environmental and resource study: A Great Plains
 - [F74-10091] 00015 N74-12140
 - Use of feature extraction techniques for the texture and context information in ERTS imagery --- discrimination of land use categories in Kansas from MSS textural-spectral
 - [REPT. 2261.7] -0016 N74 12141 Interpretation and automatic image enhancement facility - digital software for processing ERTS-1 MSS data for
 - Vancar [REPT. 2282.7] 00064 N74-12142
 - Wheat: Its water use, production and disease detection and prediction --- ERTS-1 MSS imagen of Kanes [REPT-2263-7] n0006 N74-12143
 - Extraction of agricultural statistics from ERTS-A data of
 - [BEPT-2264-7] 0006 N74-12144 Monitoring fresh water resources --- ERTS-1 MSS
- imagery of reser [REPT-2265-7] monins in Kansas n0051 N74.12145
- areal geology of Kansas from ERTS-1 MSS imagery (REPT-2266-7) Ground pattern analysis in the Great Plains --- mapping 00031 N74-12146
- Skylab study of water quality --- Kansas reservoirs E74-10162 p0054 N74-14030
- Detection of moisture and moisture related phenomena from Skylab --- correlation of S-194 antenna temperature and soil moisture content messurements for Kansos and
- [E74-10188] o0008 N74-14052 Research on the application of satellite remote sensing to local, state, regional, and national programs involved anagement and env
- nvironmental quality p0083 N74-14093 [NASA-CR 136472] Kansas environmental and resource study: A Great Plains model wheat
- odel --- tand use, image enhancement, winter riculture, water resources, and pattern recogniti recognition [E74-10229] n0010 N74-15034 KENTUCKY
- The applications of remote sensing to hydrology ---Watershed simulation model for streamflow forecesting DOD47 474.12183
- The applicability of remote sensing to the detection, identification, and monitoring of nower transmission right-of-ways within selected areas [NASA-CR-135888] of the TVA region p0015 N74-11212 Potential of land use mapping in the TVA with hyper-
- altitude and space photography [NA5A-CR-136195] p0016 N74-12188
- ERTS-A imagery interpretation techniques in the Tennesses Valley [E74-1009B] p0065 N74-13025
- Some forest interpretation potentials of hyper-altitude photography and ERTS-A imagery applications and prognostications, Tennessee Valley test site [NASA-CR-136591] n0010 N74-16071
- KENYA Mapping of the major structures of the African rife
- [E74-10015] o0028 N74-11153
- The applicability of ERTS-1 data covering the major landforms of Kenya --- landforms, vegetation, soils, E74-10134 n0032 N74-13081

L

LABRADOR

- Radio-frequency radiometry as a remote sensing technique in meritime reconneissance and marine sciences in a northern environment CRC-TN-860 n0075 N74-13164
- LAKE CHAMPLAIN BASIN (NY-VT)
- Application of ERTS-1 imagenry in the Vermont-New York dispute over pollution of Lake Champlei [E74-10062] p0014 N74-11183 LAKE ERIP
- Application of SLAR for monitoring Great Lakes total Ice cover p0048 A74-17808 Application of SLAR for monitoring Great Lakes total
- Ice cover --- for winter ship navigation [NASA-TM-X-71473] p0039 N74-10380 Evaluation of ERTS data for certain oceanographic uses - sunglint, algal bloom, water temperature, upwelling, and
- urbidity of Great Lakes waters [E74-10093] p0041 N74-12147 LAKE ICE
- The interdependence of lake ice and climate in central North America --- correlation between freeze/than cycles of takes and regional weather variations [E74-10149] p0054 N74-14017

Evaluation of ERTS data for certain oceanographic uses sunglint, sigal bloom, water temperature, upwalling, and turbinity of Great Lakes waters

SUBJECT INDEX

- 1674.100031 00041 N74.12147 LAKE ONTARIO
- Remote sensing for the Lake Ontario Hydrology Test te pO047 A74-14883 Site Development and field tests of a laser fluores
- winonmental monitoring Dynamics of suspanded sediment plumes in Laka Onto [574 10000]
- 0051 N74-12126 LAKE SUPERIOD
- LE SUPERIOR Airborne profiling of ice thickness using a short putse p0048 A74-17810 rada Aithome profiling of ice thickness using a short pulse
- NASA-TM-X-71481 00050 N74-11204 LAKES
- Dynamics of Playa lakes in the Texas high plains 74-10031] pO051 N74-12120 S190 interpretation techniques development and applica-[E74.10031]
- tion to New York State water resources --- monitoring lake E74-10235 0065 N74.15040
- Possibility of mapping the ice situation on large lakes by photographs from artificial earth satellites p0076 N74-15343
- LAND
- Evaluate ERTS imagery for mapping and datection of changes of snowcover on land and on glaciers --- Washing-ton, Alaska, and British Columbia [E74-10002] p0049 N74-11143
- Evaluate ERTS imagery for mapping and detection of changes of snowcover on land and on glaciers --- Washington, Alaska, British Columbia, and U.S.S.R. [E74-10037] 0051 N74-12125
- LAND MANAGEMENT
- ERTS-1 analysis of wildland resources using manual and automatic techniques pO001 A74-14878 Utilization of remotely-sensed date
- in the management p0047 A74-14880 niand wetlands vg ERTS date Critical land recommercian
- p0002 A74-14906 Hydrographic verification of wetland delineation by mote sensing p0048 A74-18579 remote sensing
- Land use management in Min [E74-10053] 0014 N74 11174
- Automatic photointerpretation for land use management in Minneroti [E74-10101] 00016 N74-13028
- Study of the application of remote sensi use planning on the Mississippi Gulf Coast [E74-10115] p00 sensing data to land
- 00016 N74-13042 Study of recreational land and open space using Skylab Oakland County, Michigan
- [E74-10121] 00016 N74-13048 Environmental monitoring and assessment in southern
- California using remote sensing techniques --- water resources and land management planning p0017 N74-14012 Automatic photointerpretation for land use management in Minnesota ---- timber identification from MSS photoars-
- [E74-10169] 00008 N74-14037 The comparative evaluation of ERTS-1 imagery for
- surce inventory in land use planning --- Orego [F74.10196] p0018 N74-15000 LAND USE An ERTS-1 study of the land use and geophysical character of the Great Salt Lake area p0047 A74-14875

Baricultural applications

[DGLR PAPER 73-098]

Department

sensor data

axamole

land us

Automatic information extraction for land use and

The development and implementation of orthophotogra-

Multispectral scanning studies in the fields of land and

phy as a management tool by the Oregon State Forestry Department 00002 A74-14901

water use by a ground-aircraft-satellite measurement

Combining human and computer interpretation capab ties to engine EATS imagery _____0060 A74-175

A land use classification system for use with remote-

Urban land-use mapping by mechine processing of ERTS-1 multispectral data - A San Francisco Bay Area

spectral analysis of digitized setallite data

ences and land use classification results

ERTS experiments benefit highlights

(AIAA PAPER 74-249)

[NASA-CR-135841]

e classification from photographi

Land use classification of Marion County, Indiana by

ERTS-1 aircraft support, 24-channel MSS CCT experi-

Comparative evaluation of spatial features in automatic

The United States earth resources survey program and

Land classification of the Lake Dekota Plain in South akota with remote sensing methods

p0001 A74-14888

n0070 A74-17199

00060 A74-17548

c0012 A74-17551

00012 A74-17552

p0012 A74-17653

p0013 A74-17554

hic imagery p0013 A74-17556

p0081 A74-18657

p0013 N74-10357

SUBJECT INDEX

Study of recreational land and ones source using Stylah Oakland County, Michigan Imagery --- 0 [274-10001]

Remote sensing in Iowa agriculture --- cropland inventory, solls, forestland, and crop diseasas

[E74-10020] D0004 N74-11155 Urban and regional land use analysis: CARETS and

Cansus Cities experiment package [F74.10047] -0014 N74-11168 Urban and regional land use analysis: CARETS and

Consus Cities experiment package ---- land use information system and environmental impact [E74-10048] p0014 N74-11169

Urbon and regionat land use analysis: CARETS and Consus Cities experiment package --- land use classification and information system

-0014 N74-11170 Land use management in Minnesote

0014 N74-11174 1574-10053 Investigation of Skylab data --- crop acreage estimation Skulab deta

[E74-10060] n0004 N74-11181

Interdisciplinary applications and interpretations of ERTS date within the Susaushanne River Basin fresource inventory, land use, and pollution) [E74, 10061]

n0049 N74-11182 Mapping coastal vegetation, land use and environmental impact from ERTS-1 --- Delaware Bay area

[E74-10069] 74-10069] pool N74-11186 Applications of ERTS imagery to investigating land use and natural resources --- agriculture, forests, and residential

areas of New York [E74-10072] p0015 N74-11187 Evaluation of satellite imagery as an information service for investigating land use and natural resources (Skylab) [274-10082]

Urban-field land use from RB-57 photography: The Boston and New Haven areas [NASA-CR-136078] p0015 N74-11213

Geologic analysis and evaluation of ERTS-A imagery for

the State of New Mexico [E74-10008] p0030 N74-12111 Agriculturel land use mepping ---- Pennsylvania, Montana, nd Texes

p0005 N74-12121 [E74-10032] Land use mapping and modelling for the Phoanix

[E74-10041] p0015 N74-12129

Crop identification and acreage measurement utilizing ERTS imagery --- Idaho, South Dakota, Kansas, and 1:-----

-0006 N74-12134 [E74-10070] Use of feature extraction techniques for the texture and context information in ERTS imagery --- discrimination of land use categories in Kansas from MSS textural-spectral faaturoe

[REPT-2261-7] n0018 N74-12141 Extraction of agricultural statistics from ERTS-A data of Fancas

[REPT-2264-7] p0009 N74-12144 Potential of land use mapping in the TVA with hyperaltitude and space photography

entruce and space pnotography [NASA-CP.136195] pO016 N74-12188 Multidisciplinary research from ERTS-1 data --- water depth measurement. Yellowstone Park, atmospheric effects, lake ice surveillance, norrestionel land use. IFYGL image enhancement, water quality monitoring, oil pollution detection, mepping iron compounds

Automatic photointerpretation for land use manageme in Minnesote n0082 N74-13024

p0016 N74-13028 [E74-10101] Study of the application of remote msing data to land

use planning on the Mississippi Gulf Coset [E74-10115] p00 p0016 N74-13042 Study of recreational land and open space using Skylab ageny --- Ostland County, Michigan

p0016 N74-13048 [E74-10121] Investigations using data in Alabama from ERTS-A land use, mineral exploration, geology, hydrology, water resourcea, data processing, data management, marine

imemonie p0086 N74-13051 [E74-10124] Identification of phenological stages and vegetative types

for land use classification [E74-10130] p0018 N74-13087

Mapping coastal vogetation, land use and environmental pact from ERTS-1 --- Delaware coastal zone p0016 N74-13059 [674-10132]

Identification, dofinition and mapping of torrestrial accessitems in interior Alaska --- vegetation, land use. glaciology [E74-10137] 0024 N74-13083

Image interpretation for a multilevel land use classification system

[NASA-CR-136264] p0017 N74-13147 Assessment of re sources in the control regional test site --- population estimation, vegetation mapping, and land

p0017 N74-14011 use analysis itomatic photointerpretation for land use management in Minnesota --- timber identification from MSS photogra

[E74-10169] p0008 N74-14037 A land use and environmental impact analysis of the Norfolk-Portsmouth SMSA p0018 N74-14073 Applications of remote sensing to agriculture 00000 N74.14076

Regional and local land use planning and mapping in Obio from Skylab EREP data [E74-10176] -0018 N74-14993

Evaluation of the application of ERTS-1 data to the nal land use planning process --- Wisconsin 1F74-10178

gional rand use planning process --- wisconsin (74-10178) p0018 N74-14994 The comparative evaluation of ERTS-1 imagery for resource inventory in land use planning --- Oregon IF74-10194I nO01B N74-15000

Study of recreational land and open space using Skylab imagery --- Oakland County, Michigan [F74-10210]

. p0019 N74-15018 Crop identification and acreage measurement utilizing TS imagery --- Idaho and Missouri

n0009 N74-15019 [E74.10211] Investigation of Skylab data --- collection of ground truth data for economic assessment of crop and vegetation icreace in Michigan

[E74, 10776] n0093 N74-15030 Kansas environmental and resource study: A Great Plains model --- land use, image enhancement, winter wheat, anriculture water resources, and pattern recognition

-0010 N74-15034 [F74-10229] Evaluation of satellite imagery as an information

LANDFORMS

The applicability of ERTS-1 data covering the major landforms of Kenva --- landforms, vegetation, soils,

forests [E74-10134] p0032_N74-13061 LASER OUTPUTS laser Buomennes

Development and field tests of a n0012 A74-16241 environmental monitoring LASER BANGE FINDERS

Application of laser techniques to geg odesy and geophys-p0021 A74-11728 LATTICES

The aliasing problems in two-dimensional sampled imagery --- lattice optimization for electro-optical sensor p0070 A74-16281 dies LAW (JURISPRUDENCE)

Oil pollution detection, monitoring and law enforce ment

00019 N74-15046 (174 10241) LEAST SQUARES METHOD

Techniques for image registration p0061 A74-17548 1 FAVES

Plant size, leaf structure, spectra, and chlorophyll content of normal and chlorotic sorghum plants and correlations with density readings from serial, infrared cold rared color, positive p0001 A74-14481 film transparencies LEGAL LIABILITY

Space sensing of harm to the mar n0011 A74-12902 Demages in international law LESSER ANTILLES

Remote detection of ocean features in the Lesser Antilles

using ERTS-1 data [E74-10240] p0044 N74-15044 LIÈVA

A study of morphology, provenance, and movement of desert sand seas in Africa, Asia, and Australia p0017 N74-14051 [574 10107]

LIGHT AIRCRAFT

An integrated system of geologic mapping and geochemi-cal sampling by light sircraft [USGS-BULL-1361] p0031 N74-12162

Cartographic and surveying reports. series 1: Original light surveying aircraft development studios 00028 N74-15054 [8011.63]

LIGHT SCATTERING

Remote water quality measurements with a lider poos poos A74-12783 LINEAR PREDICTION

Techniques for image registration p0061 A74-17548

LITHOLOGY Geological study in the southern part of Medagascer 74-10090 p0030 N74-1 1201 [E74-10090]

Regional geology subprogram: Geological interpretation of ERTS imagery of the occidental region of Botivia [E74-10217] p0034 N74-15024

IOCUSTS. Testing feasibility of detecting potential locust breeding sites by satellife --- Red Sea coast of Saudia Arabia [E74-10193] p0009 N74-14997

Application of ERTS-A data to agricultural practices in the Mississippi Delta region {274-10112} LOUISIANA

The Greater New Orleans STAR Project 0001B N74-14072

Μ

MAGNETIC ANOMALIES

A new method for the study of magnetic anomalies of the 'sea shora' type p0038 A74-17342 MAGNETIC MEASUREMENT

GEOS, ESRO's first geostationary sa . وذا الما p0072 A74-18903 MAGNETIC SURVEYS Geophysical investigations in Marie Byrd Land, Anterc n0022 N74-10345

MACNETIC TAPES Classification of multispectral ERTS images --- in computer compatible magnetic tape format

MAPPING

p0059 A74-17226 MAGNETIC VARIATIONS

A new method for the study of magnetic anomalies of the 'sea shore' type p0038 A74-17342 DO038 A74-17342 MAINE

Detection and monitoring of vegetation damage associated with highway facilities --- Maine [E74-10076]

p0015 N74-12136 MALAGASY REPUBLIC

Geological study in the southern part of Madaga n0030 N74-11201 [F74-10090] MAN MACHINE SYSTEMS

Combining human and computer interpretation capabilip0058 A74-14898 ties to analyze FRTS imagery

Combining human and computer interpretation capabili-ties to analyze ERTS imagery p0060 A74-17546

Multivariate interactive digital analysis system /MIDAS/ A new fast multispectral recognition system p0071 A74-17580

The role of man in conducting earth resources observa-

tions from space p0071 A74-18658 MANAGEMENT PLANNING Relevance of ERTS to the State of Ohio --- management

and planning of state resources [E74-10024]

p0028 N74-11159 Planning applications in east central Florida --- resources

management and planning, land use, and lake algal blooms in Brevard County from Skylab imagery 00051 N74-12131 [E74-10064]

An integrated study of earth resources in the State of California based on ERTS-1 and supporting aircraft data. volume 1 --- water resources, crop identification, computer programming, land use, and vegetation [F74-10065]

programming, land use, and vegetation [E74-10065] pO015 N74-12.132 An integrated study of earth resources in the State of California based on ERTS-1 and supporting elerant data, volume 2 -- river meanders, environmental changes, digital processing, agriculture, education, and mapping salt effected

[E74-10066] n0015 N74-12133 An integrated study of earth resources in the state of An integrated study of earth resources in the state of California using remote sensing techniques --- planning and menagement of water resources

[E74-10136] n0053 N74-14008 74-10136} public interview Definition of earth resource policy and management oblems in California p0082 N74-14007 problems in California

User requirements for the application of remote sensing in the planning and management of water resource systems

n0054 N74-1400B - Celifornia The comparative evaluation of ERTS-1 imagery for

resource inventory in land use planning --- Orego P0018 N74-15000 ETA IONOEL MANNED ORBITAL LABORATORIES

Manned Earth Observatory - Possible contributions towards enhanced understanding of the marine environ-ment p0038 A74-16105

MANNED SPACE FLIGHT

Spacebb - Europe's pericipation in manned space flight and its long-term aspects [OGLR PAPER 73-075] p0080 A74-17182 The role of man in conducting earth resources observa-tions from space
[AIAA PAPER 74-250] p0071 A74-18658

Mapping of subsurface natural resources using escude.

noise electromegnetic signals p0027 A74-17988 Tests for the determination of the geomatric accuracy

19813 TOT the Determination of the geometric accuracy of ERTS multispectral pictures p0022 A74-18828 Agricultural land use mapping --- Pennsylvania, Montana, and Texas

Land use mapping and modelling for the Phoenix

An Integrated system of geologic mapping and geochemi-cal sampling by light alrcraft [USGS-BULL-1361] p0031 N74-12162

(USUS-BULL-1361) p0031 N74-12162 Oversil evaluation of ERTS imageny for cartographic epplication --- Upper Chosapeaks Bay [E74-10106] p0024 N74-13033 The cartographic application of ERTS/REV imagery in

Evaluation of feasibility of mapping selamically active

Overall evaluation of ERTS imagery for cartographic

Skylab A proposal aerotriangulation with very small scale

lar regions --- Canada, Alaske, Antarctica

Geomorphology subprogram: Geom

Occidental region of Bollvia, utilizing ERTS imagery 74-10215] p0034 N74-15022 Overall evaluation of Skylab (EREP) images for cartogra-

MAPPING

[E74-10032]

[E74-10041]

E74-10108

faults in Alaska

[E74-10116]

E74-10183

otooraphy

E74-101911

[E74-10215]

[E74-10220]

p0071 A74-18858

p0027 A74-17988

p0005 N74-12121

p0015 N74-12129

p0024 N74-13035

p0032 N74-13043

n0025 N74-14049

n0025 N74-14055

to gen lacigolorigno

p0025 N74-15026 A-15

Application of ERTS imagary to gaologic mapping in the volcanic terrane of northwest Wyaming [E74-10244] p0035 N74-15048

[E74-10244] Notes for the improvement of the spatial and spectral data classification method --- automatic classification and mapping of earth resources satellite data [NASA-TM-X-64801] p0066 N74-15058

MADO

Users guide to high altitude imagery of Michigan NASA-CR-136222] p0024 N74-13148 [NASA-CR-136222] MARINE BIOLOGY

Mating BioLUGY Water quality parameters of harbors of Charlotte Amalie. St. Thomas, Virgin Islands: Acquisition of in situ water data, intercorrelation of selected water parameters, and initial correlation of these in situ biological, chemical and physical data with ERTS-1 bulk CCT MSS band 5 n0019 N74-15004

MARINE ENVIRONMENTS

MAPS

Manned Earth Observatory - Possible contributions towards enhanced understanding of the marine environ p0038 A74-16105 Nasa remote sensing of sea ice in AID.IEX

p0040 N74-11223 Investigations using data in Alabama from ERTS-A --land use, mineral exploration, geology, hydrology, water resources, dete processing, date management, marine environmente

[E74-10124] 74-10124] pO065 N74-13051 Application of remote sensing for fishery resource assessment and monitoring. Skylab oceanic gamefish

project [€74-10234] 20044 N74-15039 Processing and theoretical analysis of oceanographic observations

LIPES-60808] -0066 N74-15069 MARINE METEOROLOGY

Marine mateorological buoys of the Japan Meteorological Agency p0073 N74-11239 The Eole experiment --- balloon tracking to determine p0073 N74-11239 p0040 N74-11258 marine atmospheric circulation

MARINE TECHNOLOGY Radio-frequency radiometry as a ramote sensing tech-nique in maritime reconnaissance and marine-sciences in a northern environment

CBC.TN.660 n0075 N74-13154 MARSHLANDS

The techniques of exploitation of ERTS-1 data used in the FRAUIT program p0037 A74-12958 Application of automated multispectral analysis to p0037 A74-12958

Application of automateu munupation Delaware's coastal vegetation mapping p0037 A74-14486 MARYLAND

Hydrographic verification of wetland delineation by mote sensing p0048 A74-18579 remote sensing Geological survey of Maryland using EREP flight data

- mining, mapping, Chesaneake Ray islands, coastal water fans..... [E74.10004] p0028 N74-11145

Analog to digital conversion and processing of NSS data using a hybrid computer [E74-10033] pO053 N74-11162

p0063 N74-11162 Urban and regional land use analysis: CARETS and Census Cities experiment package [E74-10047]

n0014 N74-11189 Urban and regional land use analysis: CARETS and Census Cities experiment package --- land use info and environmental impact [E74-10048]

n0014 N74-11169 Urban and regional land use analysis: CARETS and Census Cities experiment package --- land use classification nd information system [E74-10049] 00014 N74-11170

Interdisciplinary applications and Interpretations of ERTS data within the Susquehanne River Basin Iresource , land use, and pollution) [F74 10061] p0049 N74-11182

Evaluation of ERTS data for certain oceanographic uses -- sunglint, algal bloom, water temperature, upwelling, and of Great Lakes waters turbidi [E74-10093] 00041 N74-12147

Central Atlantic Regional Ecological Test Site (CARETS) A prototype regional environmental informa [E74-10109] information system p0016 N74-13036

MASS SPECTROSCOPY

Application of real-time mass spectrometry, techniques to environmental organic geochemistry, II - Organic matter Des Examises Bay area water p0027 A74-17870 Application of real-time mass spectrometric techniques MASSACHUSETTS

Facilitating the exploitation of ERTS-1 imagery snow enhancement techniques geological fault maps of Massach usetts and Connecticut [E74 10080]

00030 N74-11192 Urban-field land use from RB-57 photography: The Boston and New Haven areas [NASA-CR-136078]

o0015 N74-11213 MATHEMATICAL MODELS

- Population estimation from ERTS image erv - Methodol/ and evaluation p0011 A74-14488 Weighting function techniques for storage and enalysis p0061 A74-17559
- of mass remote sensing data Remote sensing geophysics from Skylab --- comparison of theoretical scattering model with Skylab Radscat data for Tonopah. Nevada test site
- [E74-10057] p0029 N74-11178

An iterative approach to the feature a ---0061 474.17544 Estimation of proportions of objects and determination

nsing application of training sample-size in a remote sens Multivariate interactive digital analysis system /MIDAS/

- A new fast multispectrel recognition system p0071 A74-17580 MEANDERS

River meander studies --- correlation between discharge spectra and river meander power spectra n0054 N74-14010

MEASURING INSTRUMENTS Offshore telemetering buoy for real-tim sensor performance e monito

p0073 N74-11235 Measurement of environmental pollution and its systemi-----

APTIC 47406 -0018 N74-14265 MEITING

The interdependence of take ice and climate in central North America --- correlation between freeze/than cycles of lakes and regional weather variations p0054 N74-14017 [F74-10149]

Break-up characteristics of the Choos River watershed rrat Alaska

[F74-10151] p0054_N74-14019 MERIDIONAL FLOW

Transequatorial effects of sea-surface temperature anomalies in a global general circulation me 00037 A74-10383

METEOROLOGICAL BALLOONS

METEOROLOGICAL PARAMETERS

Microwave spectrometer on the Nimbus 5 satellite -Meteorological and geophysical data p0069 A74-15785 Climetology and the space program --- atmospheric rameters effects on space vehicles design and mission p0081 A74-17858 analysis

Means of acquisition and communication of ocean data. Volume 2: Surface, sub-surface and upper-air observations WMO conference, Tokyo, 1972

WMO-350 p0073 N74-11219 An automatic light buoy p0073 N74-11237 National data buoy sensor system --- for measuring

- meteorological and oceanographic parameters p0073 N74-11251
- NEXAIR: Development of a new upper-air sounding n0073 N74-11260 evetam Com uter-aided shipboard upper-air observation system -p0084 N74-11261 digital tracking radar system
- METEOROLOGICAL RADAR A note on the FM-CW radar as a remote probe of the
- p0041 N74-11265 Pacific trade wind investion METEOROLOGICAL SATELLITES

Remote sensors - Prospects and limitations

p0069 A74-14910 Ground stations, especially user stations for meteorology and earth resources surveys - State of the art and develo [DGLR PAPER 73-111]

p0059 A74-17207 Marine applications of the US environmental satellite program --- polar and geostationary satellites for remote observation of oceanographic parameters

p0040 N74-11257 Precipitation estimates from metoorological establide data polar orbiting satellite photographs of cloud cover to estimate total precipitation over Flathead River Basin in p0053 N74-13381 Montens METEOROLOGY

Meteorological interpretation of clouds or cloud system appearing on pictures of the Alpine region received from the Earth Resources Technology Satellite (ERTS-1)

[F74-10051] p0063 N74-11172 A joint meteorological, oceanographic and sensor evaluation program for experiment \$193 on Skylah

[E74-10142] p0074 N74-1306B A joint meteorological, oceanographic and sensor evaluation program for experiment \$193 on Skyl

[E74-10233] o0076 N74-15038 MEXICO

Skylab short-lived event atert program --- volcanic eruptions, forest fires, forest infestation, earthquakes, floods, wood infestation od same

[E74-10147] n0032 N74-14015 MICHIGAN

- Investigation of techniques for correction ERTS data for solar and atmospheric effects
- [NASA-CR-132850] p0063 N74-10380 Study of recreational land and open space using Skylab. · Oakland County, Michigan
- [E74-10001] p0014 N74-11142 Evaluation of ERTS data for certain oceanographic
- sunglinn, algal bloom, water temperature, upwelling, and bidity of Great Lakes waters [E74-10093] p0041 N74-12147
- Study of recreational land and open space using Skylab --- Oakland County, Michigan imagen E74-10121 p0016 N74-13048

The use of color infrared photography for wetlands mapping with special reference to shoreline and waterfowl habitat assessme [NASA-CR-136271]

p0052 N74-13101

Users guide to high attitude imagery of Michigan [NASA-CR-136222] p0024 N74-13148 Study of recreationel land and open space using Skylab imagery — Dekland County, Michigan [E74-10210]

SUBJECT INDEX

Investigation of Skylab data --- collection of ground muth data for economic assessment of crop and vegetation acreage in Michigan [E74-10225]

00093 N74-15020 MICROCUMATOLOGY

Meteorology and hydrology no. 9, 1973 [JPRS-60787] 00055 N74-1522P MICRODENSITOMETERS

Evaluation of ERTS-1 image sensor spatial resolution in chotographic form --- microdensitometer and radiometer

(E7A.10055) n0064 N74.11176 Investigation to relate the chlorophyll and suspended sediment content in the waters of the lower Chesanestry to ERTS-1 imagery

[F74.10067] n0060 N74-11184 Crop identification and acreage measurement utilizing ERTS imagery --- idaho, South Dekota, Kansas, and

Minnouri F74.10070 00006 N74-12134 NICROWAVE EMIRSION

- A theory of microwave apparent temperature over the
- INASA.CH.2320 00076 N74-14270 **MICROWAVE IMAGERY**

Peformance evaluation of a passive microwava imaging system --- for remote sensing [NASA-TM-X-58109] 00076 N74-14288

MICROWAVE RADIOMETERS

- A multisensor system for airborne surveillance of oil allution n0011 A74-12764 collution
- Deta acquisition for a remote sensing field me 00071 A74-17984 omorem
- Remote sensing of soil moisture with microweve diometers p0003 A74-19022
- Microwave mans of the polar ice of the earth --- fro Nimbus-5 satellite [NASA-TM-X-70493]

n0039 N74-10373 Microwave signatures of snow and fres [NASA-TM-X-70516] D00 fresh water ice p0049 N74-10381

A proof of concept test of a method for determining we wind and pressure fields in the planetary boundary layer and measuring wave beight over the ocean by means of combination radar-passive microwave-altimeter on kv/ab pOQ39 N74-11221

Nasa remote sensing of sea ice in AIDJEX p0040 N74-11223

A joint meteorological, oceanographic and sensor evalua-on program for experiment S193 on Skylab

[E74-10142] p0074 N74-13068 Polar sea ice observations by means of microwave

[NASA-TM-X-70529] n0042 N74-13090 A joint meteorological, oceanographic and se tion program for experiment \$193 on Skylab [E74-10233] p0076 and sensor evalua-

p0076 N74-15038 MICROWAVE BCATTERING

Moisture dependency of radar backscatter from imigated and non-irritated fields at 400 MHz and 13.3 GHz p0002 A74-17488

MICROWAVE RENRORS Survey of radio frequency techniques of soil moisture D0002 A74-16988

MICROWAVE SPECTRA

satellite

MICROWAVES

MIGRATION

[E74-10009]

[E74-10039]

[NASA-CR-2325]

Badiation temperatures of pround onver in the microw and infrared ranges measured from the Cosmos-384 satellite D0067 A74-1079 Cloud parameters measured from the Cosmos-384

Microwave spectrometer on the Nimbus 5 estelling

Meteorological and geophysical data p0069 A74-15785

Microwave signatures of snow and fresh water ice [NASA-TM-X-70515] p0049 N74-10381

The meteorological effects on microwave apparent

Utilization of Skylab (EREP) system for appraising

Appraising changes in continental migratory bird hab-

Utilization of Skylab (EREP) system for appraising

Utilization of Skylab (EREP) system for appraising

Geologic and mineral and water resources investigations western Colorado, using Skylab EREP date

temperatures looking downward over a s

nges in continental migratory bird hab

changes in continental migratory bird habitat [E74-10063] p0005

Espionage by satellites and international order

changes in continental migratory bird [E74-10152]

Equipment for carrying out-quantitatin natic model experiments

MILITARY SPACECRAFT

MINERAL DEPOSITS

[E74-10014]

p0037 A74 10780

a smooth sea pO039 N74-10580

p0005 N74-12112

p0005 N74-12127

p0005 N74-12130

p0008 N74-1402D

p0081 A74-18266

D0027 A74-14932

p0028 N74-11152

habits

SUBJECT INDEX

Recognition of the opplonic framework of porphyry concerosits on ERTS-1 imagery

1E74-10056) n0029 N74-11177 Evaluation of ERTS-1 data applications to geologic mapping, structural analysis and mineral resource invento of South America with special emphasis on the Andes Mountain region

p0030 N74-11190 Structural investigations in the Massif-central, France --eological faults, structural properties, mineral deposits

p0032 N74-13062 [F74-10135] The Great Basin investigation --- sedimentary and volcanic rock related to mineral deposit in White Pine

County Neverla [F74-10141] o0032 N74-13067

Geologic and mineral and water resources investigations Colorado, using Skylab EREP data in western Co [E74-10224] n0034 N74-15029

Recognition of the geologic framework of porphyry deposits on ERTS-1 imagery --- copper/molybdenum porphyrys [E74-10228] n0035 N74-15033

MINERAL EXPLORATION

ERTS-1 imagery use in reconnaissance prospecting: valuation of the commercial utility of ERTS-1 imagery in interpretation of Colorado region [£74-10007] n0028 N74-11148

Analysis study of multispectral data, ERTS-A, from an area in West Pakistan --- exploration for porphyry copper

[E74-10094] 00031 N74-12148 Iron-absorption band analysis for the discrimination of ron-rich zones --- Nevaria

p0031 N74-13023 [F74-10096] Investigations using data in Alabama from ERTS-A ----

land use, mineral exploration, geology, hydrology, water resources, data processing, data management, manne [E74-10124] p0085 N74-13051

Geologic and mineral and water resources in in western Colorado, using Skylab EREP data [E74-10202] p0033 rces investigations n0033 N74-15010

MINES (EXCAVATIONS) Geological survey of Maryland using EREP flight data -- mining, mapping, Chesepeake Bay islands, coastal water

fants on p0028 N74-11145 [£74-10004]

Study of application of ERTS-A imagery to fracture-related mine safety hazards in the coal mining industry ---00030 N74-11195

[F74-10083] MINNESOTA

management in Minnesota p0014 N74-11174 [E74-10053]

- Automatic photointerpretation for land use management in Minnesota p0016 N74-13028
- [E74-10101] Automatic photointerpretation for land use management in Minnesota --- timber identification from MSS photogra-
- phy [E74-10169] 00008 N74-14037 MISSION PLANNING
- Mission planning aspects of Skylab Earth Resources Experiment p0079 A74-13202
- AAA PAPER 73-819 Climatology and the space program --- atmospheric parameters effects on space vehicles design and mission analysis p0081 A74-17858
- p0031 A74-17858 The space shuttle peyload planning working groups. Volume 8: Earth and ocean physics [NASA-TM-X-59460] p0048 N74-15875

MISSISSIPPI

Study of the application of remote sensing data to land use planning on the Mississippi Gulf Cosst [E74-10115] p00 p0016 N74-13042

MISSISSIPPI DELTA (LA) Application of ERTS-A data to agricultural practices in

the Mississipol Delta region [674.10112] n0006 N74-13039

MISSOURI Application of remote sensing to selected Bureau of Reclamation projects --- geological survey in Lower Misson

[E74-10040] p0031 N74-12128 Crop identification and acreage measurement utilizing n0031 N74-12128

- ERTS imagery --- Ideho, South Dekote, Kansas, and
- [E74-10070] n0006 N74-12134 Crop identification and acreage measurement utilizing ERTS imagery --- Idaho and Missouri
- p0009 N74-15019 F74.10211 MOBILE MISSILE LAUNCHERS
- Small earth resource survey rockets p0067 A74-11013 MOIRE EFFECTS
- Moire patterns and two-dimensional allasing in line sunner data acquisition systems p0080 A74-17486 canner data acquisition systems MOISTURE CONTENT

Dataction of moisture and moisture related phenomena from Skyleb --- correlation of S-194 antenna temperature and soil moisture content measurements for Kanses and Taxa p0008 N74-14052

[E74-10188]

Survey of radio frequency techniques for teledetection for teledetection for teledetection frequency techniques for teledetection for the solution of the solution for the solution of the sol 00002 A74-16988 MOLVRDENIM

Recognition of the geologic framework of perphyry deposits on ERTS-1 imagery --- copper/molybdenum 0010hyrys [E74-10228]

00035 N74-15022 MONITORS

ONITONS The applicability of remote sensing to the detection, identification, and monitoring of power transmission right-of-ways within selected areas of the TVA region (NASA-CR-135868) p0015 N74-11212

[NASA-CH-135868] DOUTS N/4-11212 MONTAM ERTS-1 imagery use in reconnaissance prospecting: Evaluation of the commercial utility of ERTS-1 imagery in structural reconnaissance for minerals and petroleum ---terpretation of Colorado region

[F74 10007] p0028 N74-11148 Ancicultural land use manning --- Pennsylvania, Montana.

[E74-10032] p0005 N74-12121 Multidisciplinary research from ERTS-1 data --- water depth measurement. Yellowstone Park, atmospheric effects, take ice surveillance, recreational land use. IFYGL image enhancement, water quality monitoring, oil pollution detection manning iron compounds [E74.10097] -0082 N74-13024

Utilizing ERTS-1 imagary for tectonic study of the Bighorn Mountains Region ic analysis through -0027 N74-13049

[E74-10122] Precipitation estimates from meteorological satellite data --- polar orbiting satellite photographs of cloud cover to estimate total precipitation over Flathead River Basin in p0053 N74-13381 Montena

Application of ERTS imagery to geologic mapping in the volcanic terrane of northwest Wyoming [E74-10244] ____00035 N74-15048

MONTEREY BAY (CA)

OFIERET BATICA) Principal sources and dispersal patterns of suspended particulate matter in nearshore surface waters of the nonheast Pacific Ocean --- California coastal waters -0043 N74-14050 [E74-10188]

MOUNTAINS Fault tectonics and earthquake hazards in the Peninsular

ass, southern California p0029 N74-11163 [E74-10042]

[E74-10042] pouze h74-11103 Evaluation of ERTS-1 data applications to geologic mapping, structural analysis and mineral resource inventory of South America with special emphasis on the Andas Mountain region p0030 N74-11190 E74-10075

74-10075] Precipitation network design for large mountainous p0053 N74-13330

Distribution of precipitation in mountainous areas. Slume 2: Technical papers [WMO-326-VOL-2] p0053 N74-13339

Analysis of snow cover distribution from aerophotography data over experimental mountain basin of Varzob River p0053 N74-13348

An interdisciplinary analysis of multispectral satellite data for selected cover types in the Colorado Mountains. using automatic data processing techniques [E74-1019B] p0009 N74-14999

An interdisciplinary analysis of multispectral satellits data for selected cover types in the Colorado Mountains, using automatic data processing techniques p0066 N74-15016

[F74.10208] An interdisciplinary analysis of multispectral satellite data for selected cover types in the Coloredo Mountains, using automatic data processing techniques p0009 N74-16032 [E74-10227]

MULTISPECTRAL BAND CAMERAS orbital and suborbital

Stream network analysis from orb imagery, Colorsdo River Basin, Texes [E74-10050] p0049 N74-11171

Detection of moisture and moisture related phenomena n Sirviah --- Texas

p0005 N74-11191 [F74-10077] Radar backscattering as a means for measuring ocean surface parameters using \$193 attimetry and \$1908

photography [E74-10092] p0039 N74-11202 The first ERTS-pictures over Skens --- Swedish participa-

tion in ERTS program [NASA-TT-F-15202] D0064 N74-11218

Remote sensors and their application to oceanographic p0040 N74-11222 monitoring Study to develop improved spacecraft anow survey

ods using Skylab/EREP data [E74-10153] p0054 N74-14021

MULTISPECTRAL BAND SCANNERS

Utilization of Skylab (EREP) system for apprelsing ges in continental migratory bird habitat [E74-10063] p0005 N74-12130

The applications of remote sensing to hydrology ---Watershed simulation model for streamflow forecasti p0047 A74-12183

Aircraft multispectral data systems - Why use them p0069 A74-14485

espects in digital analysis of multi-spectral S/ data p0057 A74-14487 scanner /MSS/ data

Spectral ratio imaging methods for geological remote sensing from aircraft and satellites p0027 A74-14893

MULTISPECTRAL BAND SCANNERS

Advanced solid state sensor system for remote sensing p0069 A74-14904 from condito Multispectral scanning studies in the fields of land and water use by a ground-aircreft-satellite measurement

DCIR PAPER 73.098 -0070 A74-17199 Classification of multispectral ERTS images --- in

computer compatible magnetic tape format n0059 A74-17226

Urban land-use mapping by machine processing of ERTS-1 multispectral data - A San Francisco Bay Ante pool 2 A74-17552 ERTS-1 aircraft support, 24-channel MSS CCT experi-

ences and land use classification results -0013 474.17564

Correlation of ERTS MSS data and earth coordinate n0061 A74-17557 systems

Mapping soil associations using ERTS MSS data p0002 A74-17560

Computerized interpretation of ERTS date for forest p0003 A74-17563 mananement

Classification of turbidity levels in the Texas marine pools A74-17564

coastel zone Iterative techniques to estimate signature vectors for ixture processing of multispectral data

p0062 A74-17570 Information preserving coding for multispectral data

00062 A74-17573 Feature extraction of multispectral data

n0063 A74-17576

p0004 N74-11165

p0084 N74-11179

m0028 N74-11188

D0029 N74-11189

p0030 N74-11190

p0005 N74-11191

DO050 N74-11199

p0082 N74-11280

p0006 N74-12112

p0030 N74-1211B

p0015 N74-12140

A-17

Machine boundary finding and sample classification of D0003 A74-17578 remotely sensed agricultural data

Tests for the determination of the geometric accuracy n0022 A74-18928 of ERTS multispectral pictures

Spectral survey of intigated region crops and soils [NASA-CR-125195] Multispectral scanning systems and their potential

application to earth resource surveys: Volume 6: Sum-

[FRI/R-248] n0072 N74-10385 Application of multispectral remote sensing and spectral reflectance natterns to soil survey research

n0004 N74-11135 Study of recreational land and open space using Skylab -- Oakland County, Michigan

[574.10001] n0014 N74-11142 Acquisition and analysis of coastal ground-truth data for correlation with ERTS-1 imagery --- surface radiance data for Santa Monica Bay and Santa Barbara Channel

p0063 N74-11158 [F74-10023]

Remote sensing of ocean currents --- detection of current boundary in Gulf of Mexico through changes in sea state -

[E74-10025] -0039 N74-11160 Analog to digital conversion and processing of MSS data

using a hybrid computer [E74-10033] p0083 N74-11162 Reflectance of vegetation, soll, and water --- in Hidalog

ERTS and aircreft multispectral scanner digital data usora

Satellite geological and geophysical remote sensing of

Application of ERTS-1 imagery to detecting and mapping modem erosion features, and to monitoring erosional

Evaluation of ERTS-1 data applications to geologic

Detection of moisture and moisture related phenomene

Evaluation of ERTS data for certain hydrological uses Sierra Nevada Mountains and Lake Ontario

 LET#-10080j
 D0000 N74-11196

 Skane from an elititude of 900 kilometere --- ERTS-1 imagery of Sweden
 NASA-TT-F-18201]

 P0084 N74-11215
 P0084 N74-11215

The first ERTS-pictures over Skene --- Swedish perticipe-

 [NASA-TT-F-15202]
 p0064 N74-11216

 Multi-spectral reproduction from ERTS-1
 --- Sweden

 [NASA-TT-F-15203]
 p0064 N74-11217

and water resources based on satellite imagery [NASA-CR-136073] p0082 1

changes in continental migratory bird habitat

An ERTS view of Ataska, s regional analysis of earth

Utilization of Skylab (EREP) system for appreising

A reconnelseance epece sensing investigation of crustel

structure for a strip from the eastern Siarra Nevada to the Colorado Plateau

Developing processing techniques for Skylab data [E74-10084] p0064 N74-12139

Kansas environmental and resource study: A Great Plains

resping, structural analysis and minaral resource inventory of South America with special emphasis on the Andes

County Taxes

[F74-10044]

[E74-10058]

[E74-10073]

[E74-10074]

[E74-10076]

[F74-10077]

[E74-10088]

[274-10009]

[F74-10018] -

[274-10091]

Mountain region

Skvieb --- Texas

tion in EATS program

hances, in southern Arizona

eland

Use of feature extraction techniques for the texture and context information in ERTS imagery --- discrimination of land use categories in Kansas from MSS textural-spectral · p0016 N74-12141 REPT-2261-7

Monitoring fresh water resources --- ERTS-1 MSS imagery of reserved in the second sec ervoirs in Kansas p0051 N74-12145

A brief description of an Earth Resources Technology Satellite (ERTS) computer data analysis and management 0100127

NACA.TH.Y.64792] 00065 N74-12165 Remote sensing geophysics from Skylab --- MSS data for Southern Catifornia and Nevada

p0031 N74-13027 [E74-10100] Investigation of ERTS/RBV imagery for photomapping -f the United States

[E74-10107] p0024 N74-13034 Correlation of ERTS MSS data and earth coordinate

00065 N74-13037 [674.10110] A study to explore the use of orbital remote sensing to determine native and plant distribution --- Arizona [E74-1011] p0006 N74-13038

Monitoring the vernal advancement and retrogradation (green wave effect) of natural vegetation ---- Great Plains Comidar

[E74-10113] p0008 N74-13040 The application of Skylab imagery to analysis of fault tectonics and earthqueke hazards in the Peninsular Ranges, southern California

00032 N74-13041 [574.10114] Evaluation of glacier mass balance by observing veriations in transient snowline positions --- Jostedalspreen ice cap.

(F74-1012B) p0052 N74-13055 Experimental evaluation of atmospheric effects on radiometric measurement using the EREP of Skylab ----

multispectral reflectance properties of earth surface p0074 N74-13065 [E74-10139]

Monitoring the varnal advancement and retrogradation (green wave effect) of natural vegetation [E74-10143] p0007 N74-13069

Developing processing techniques for Skylab date [E74-10150] p0065 N74-1 p0065 N74-14018 Utilization of Skylab (EREP) system for appraising

changes in continental migratory bird habitet p0008 N74-14020 F74-10152 Determination of the earth's serosol albedo using Skylab ita --- White Sands, New Mexico and Lake Michigan

data . p0075 N74-14054 [E74-10190] Characteristics of remote sensing systems

00075 N74-14070 Review of operational applications of infrared and p0075 N74-14074 Arctic ice dynamics joint experiment, AIDJEX bulleti [P8-223387/2GA] p0043 N74-1410 00043 N74-14106

Satellite geological and geophysical remote sensing of celand: Preliminary results of geologic, hydrologic, oceanographic, and agricultural studies with ERTS-1 Inelandimager

E74-10185 p0033 N74-14996 ERTS-1 Virgin Islands experiment 589: Determine boundaries of ERTS and aircraft data within which useful water quality information can be obtained --- water pollution in St. Thomas harbor, Virgin Islands

[E74-10197] 00018 N74-15001 Water quality parameters of harbors of Chartotte Amalia, Water quality parameters of harbors of charborts Amane, St. Thomas, Virgin Islands: Acquisition of in situ water data, intercorrelation of selected water parameters, and initial correlation of these in situ biological, chemical and physical data with ERTS-1 bulk CCT MSS band 5 data

0019 N74-15004 Plan for the uniform mapping of earth resources and environmental complexes from Skylab imagery --- vegetation of Colorado Plateau and rice crops in California [E74-10201] p0009 N74-15009

Pahrenagat Sheer System, Lincoln County, Nevada [E74-10206] p0034 N74-15014 A reconnaissance space sensing investigation of crustal

structure for a strip from the eastern Sierra Neveda to the Colorado Plateau [E74-10207] p0034 N74-15015

Evaluation of ERTS-1 imagery in mapping and managing soil and range resources in the Sand Hills region of Nebraska [E74-10245] p0010 N74-15049

MULTISPECTRAL PHOTOGRAPHY High resolution multispectral camera system for ERTS A & B p0067 A74-10110

- Mapping from ERTS 1 imagery ---- multispectral band p0021 A74-10338 interpretation Multi-spectral imaging sensor --- vidicon spectral gnature system p0067 A74-12757
- signature system Getting it together . Multispectral imager data and the user community p0057 A74-12777

Multichannel image analysis system --- for spaceborne and aerial photography of earth surface

p0057 A74-12778 Application of automated multispectral analysis to Delaware's coastal vegetation mapping

p0037 A74-14486 Seasonal, multispectral flood inundation mapping in wa p0047 A74-14879 lowa

Evaluation of digitally corrected ERTS imagery

p0057 A74-14895 However, ited classification to the investments of a data and information system 00058 A74-14887

Application of Fourier analysis to multispectral/spatial cognition 0058 A74-1489 recognition

Spectral geological content of ERTS-1 imagery over a variety of opplogical terranes in New York State 00027 A74-14891

A review of remote sensing research ... for resource and environment managements tool o0012 A74-17524 Pattern enalysis and recognition techniques applied to the identification of ecological anomalies

00013 A74-17565 Extraction and classification of objects in multispectral

p0062 A74-1756R

Multivariate interactive digital analysis system A new fast multispectral recognition system p0071 A74-17580

Evaluation of ERTS-1 image sensor spatial resolution in chotographic form

[E74-10006] p0072 N74-11147 Evaluation of ERTS-1 image sensor spatial resolution in photographic form --- microdensitometer and rediometer calibration

[F74-10055] 00064 N74-11176 Radar backscattering as a means for measuring ocean surface parameters using \$193 aftimatry and \$190B

obotooreahu [E74-10092] n0039 N74-11202 Multi-spectral reproduction from ERTS-1 --- Sweden IA5A-TT-F-15203] p0064 N74-11217 [NA5A-TT-F-15203]

Use of multispectral systems to identify from remotely

sensed data the physical and thermal characteristics of plants and soil --- Rio Grande Valley, Texas [E74-10034] p0005 N74-12122 Use of feature extraction techniques for the texture and

context information in ERTS imagery --- discrimination of land use categories in Kansas from MSS textural-spectral [REPT-2261-7] o0016 N74-12141

Interpretation and automatic image enhancement facility digital software for processing ERTS-1 MSS data for Kansa [REPT. 7282.7]

-0064 N74-12142 What: Its water use, production and disease detection and prediction --- ERTS-1 MSS imagery of Kansas

REPT-2263-7] po006 N74-12143 Ground pattern analysis in the Great Plains --- mapping [REPT-2263-7]

areal geology of Kanses from ERTS-1 MSS image [REPT-2266-7] DO31 N74 p0031 N74-12146 (NET - 2200-7) poust N74-12140 Analysis study of multispectral data, ERTS-A, from an area in West Pakistan --- exploration for porphyry copper

[F74.10094] n0031 N74-12149

Overall evaluation of ERTS imagary for cartographic application --- Upper Chesepeake Say [E74-10106]

p0024 N74-13033 Application of ERTS-A data to agricultural practices in the Mississippi Delta region

[E74-10112] p0006 N74-13039 Photographic spectrophotometry and collection of date from a discharge of oil on water [ROA-2-C-2508-E1] p0017 N74-13159

Digital handling and processing of remote sensing data - photointerpretation, electronic image enhancement, and utomatic processing of ERTS data p0065 N74-14013 Evaluation of digital correction techniques for ERTS aut

imagas [E74-10148] 00075 N74-14016

Study to develop improved spacecraft snow survey ethods using Skytab/EREP data [F74-10153] p0054 N74-14021

Investigation of Skylab imagery for application to thematic manning [E74-10156] n0024 N74-14024

Cartographic evaluation of Skylab-A S-192 scanner mages -- Chesapeake Bay, San Francisco Bay, North and South Dakota E74-10157

p0024 N74-14025 Reder backscattering as a means for measuring ocean surface parameters using \$193 altimetry and \$190B

[E74-10164] p0043 N74-14032 In situ spectrorediometric calibration of EREP imagery

and oceanography of Block Island Sound [E74-10177] p0 D0075 N74-14044 The cartographic application of ERTS/REV imagery in

oolar regions E74-101821 p0025 N74-14048

Overall evaluation of ERTS imagery for cartographic polication E74-10183 p0025 N74-14049

An interdisciplinary analysis of multispectral satellite data for selected cover types in the Colorado Mountains, using tomatic data processing techniques [E74-10208]

74-10208) p0066 N74-15016 Radar backscattering as a means for measuring ocean surface parameters using S193 altimetry and S190B [E74-10209] 00044 N74-15017

Overall evaluation of Skylab (EREP) images for carto-graphic application [E74-10220] p0025 N74-15026

Remote sensing geophysics from Skylab --- Southern California and Neveda [E74-10226] p0034 N74-16031

An interdisciplinary analysis of multispe An interoisciptionary analysis or multispound submitte outor for selected cover types in the Colorado Mountains, using automatic data processing techniques

1874-10227] 00009 N74-15032 Application of ERTS data to the detection of thin cirrus and clean air turbulance

[E74.10230] 00076 N74-15075 Application of remote sensing for Fishery resource assessment and monitoring [E74-10232]

00044 N74-15037 Application of remote sensing for fishery resource assessment and monitoring. Skylab oceanic gamerish project [E74-10234]

00044 N74-15020

N

NASA PROGRAMS

The second fifteen years in space; Proceedings of the Eleventh Goddard Memorial Symposium, Washington, D.C., March 8, 9, 1973 p0079 A74-14483 Future national space efforts --- technology utilization p0080 A74-14466

NASA's International Satellite Projects /A technical DOBO A74-16124 munine /

overview/ processory and the space program -- atmospheric Climatology and the space program -- atmospheric parameters effects on space vehicles design and mission analysis p0081 A74-17858 NEARSHORE WATER

Application of remote sensing to study nearshore routation --- in coastal waters of Virginia IASA-CR-135827] p0038 N74-10356

[NASA-CR-135827] California coast nearshore processes study --- nearshore currents, estuarine flushing, season river discharges, and nearshore sediment dispersion

[E74-10011] p0050 N74-12113 California coast nearshore processes study --- nearshore currents, sediment transport, estuaries, and river dis-

charge [F74-10079] n0051 N74-12138 NEBRASKA

Evaluation of ERTS-1 imagery in mapping and managing soit and range resources in the Sand Hills region of abraska

[F74.10245] p0010 N74-15049 NETHERLANDS

Stichting National Aerospace Laboratory, review for the air 1972 pOC81 N74-10891 NETWORK ANALYSIS

Precipitation network design for large mountainous 985 p0053 N74-13330 NEVADA

Terrain properties and topography from Skylab altimetry --- Oregon, Utah, Texas, and Nevada [E74-10043] p0004 N74-11164

Remote sensing geophysics from Skylab --- comparison of theoratical scattering model with Skylab Redscat data for Tonopah, Nevade test site [E74-10057] n0029 N74-11178

fron-absorption band analysis for the discrimination of iron-rich zones --- Nevada

[E74-10096] p0031 N74-13023

Remote sensing geophysics from Skyleb --- MSS data r Southern California and Nevada [E74-10100] n0031 N74-13027

The Great Basin investigation --- sedimentary and volcanic rock related to mineral deposit in White Pine County, Nevada [E74.10141] n0032 N74.13087

Fault pattern at the northern and of the Death Valley Creek fault zone. California and Nevada Fummer

00033 N74-15013 [E74-10205] Pahranagat Shear System, Lincoln County, Nevada [E74-10206] p0034 N74-15014

A reconnaissance space sensing investigation of crustel structure for a strip from the eastern Sierra Nevada to the

olorado Plateau [E74-10207] e0034 N74-15015 Remote sensing geophysics from Skylab --- Southern

ERTS-1 data user investigation of the use of ERTS

New England reservoir management --- from Skylab and

Facilitating the exploitation of ERTS imagery using snow enhancement techniques --- geological mapping of New

ERTS-1 data user investigation of the use of ERTS

Application of ERTS-1 data to the protection and

enagement of New Jersey's coastal environme

imagary in raservoir management and operation --- New England area

imagery in reservoir management and operation [E73-11144] p0049 N

p0034 N74-15031

p0049 N74-10348

p0049 N74-11175

00024 N74-14046

p0055 N74-15028

p0014 N74-11149

California and Nevada

NEW ENGLAND (US)

aerial photography [E74-10054]

England test area

[E74-10180]

[F74-10223]

[E74-10010]

NEW JERSEY

[E74-10226]

SUBJECT INDEX

Urban and regional land use analysis: CARETS and Cities experiment package 0014 N74-11169 [F74-10047]

Urban and regional land use analysis: CARETS and Census Cities experiment package --- land use information system and environmental impact

p0014 N74-11169 Urban and regional land use analysis: CARETS and Census Cities experiment package --- land use classification and information system

[E74-10049] 00014 N74-11170 Central Atlantic Regional Ecological Test Site (CARETS): prototype regional environmental information system [E74-10109] .

NEW MEYICO

ERTS-1 imagenry use in recompliseence prospecting Evaluation of the commercial utility of ERTS-1 imagery in structural reconneissance for minerals and petroleum ----

interpretation of Colorado region [£74-10007] D0028 N74-11148 Geologic enalysis and evaluation of ERTS-A imagery for the State of New Mexico [E74-10008]

00020 N74-12111 Geologic analysis and evaluation of ERTS-A imageny for the state of New Mexico

E74-10159 n0032 N74-14027 Determination of the senth's aerosol albedo using Skylab date --- White Sands, New Mexico and Lake Michigan

[#74.10190] p0075 N74-14054 NEW YORK Spectral geological content of ERTS-1 imagery over a variety of geological terranes in New York State

n0027 A74-14891 Analog to digital conversion and processing of MSS data a hybrid computer

using a hybrid [E74-10033] n0063 N74-11162 Interdisciplinary applications and interpretations of ERTS

data within the Susquehanna River Basin (resource inventory, lan [E74-10061] , land use, and pollution) p0049 N74-11182

Application of ERTS-1 imagery in the Vermont-New York dispute over pollution of Lake Champlain [E74-10062]

p0014 N74-11183 Applications of ERTS imagery to investigating land use and natural resources ---- agriculture, forests, and residential areas of New York

p0015 N74-11187 1F74-10072 Dynamics of suspended sediment plumes in Lake Ontario

1E74-10038 p0051 N74-12126 S190 interpretation techniques development and applica-tion to New York State water resources --- monitoring lake

E74-10235 p0055 N74-15040 NICARAGUA

The Nicaragua earthquaka - Aerial photography for disaster assessment and damage p0027 A74-17805 NIMBUS & SATELLITE

Microwave spectrometer on the Nimbus ! Microwave spectrometer on the Nimbus 5 satellite -Meteorological and geophysical data p0069 A74-15785 Microwave maps of the polar ice of the earth --- from Nimbus,5 satellite

[NASA-TM-X-70493] p0039 N74-10373 NOISE INTENSITY

Hotspot determination --- solar reflection problem in aerial photographic survey of forests p0001 A74-12784 NONLINEAR PROGRAMMING

A method for digital image registration-using a m p0061 A74-17549 ematical onoramming technique NORTH AMERICA

Remote sensing for the Lake Ontario Hydrology Test Site

Application of SLAR for monitoring Great Lakes total rower p0048 A74-17808 ice cover Application of thermal imagery to the development of a

Application of thermal imageny to the development of a Great Lakes ice information system pO048 A74-17809 Application of SLAR for monitoring Great Lakes total

ice cover --- for winter ship navigation [NASA-TM-X-71473] p0039 N74-10360 Global detailed gravimetric geoid --- based on gravity model derived from satellite tracking and surface gravity

p0023 N74-10374 [NASA-TM-X-70492] ERTS-1 imagery use in reconnaissance prospecting: Evaluation of the commercial utility of ERTS-1 imagery in structural reconnaissance for minerals and petroleum

on of Colorado region [E74-10007] p0028 N74-11148 Evaluation of ERTS data for certain hydrological uses

--- Sierra Nevada Mountains and Lake Ontario [E74-10088] p0050 p0050 N74-11199 Application of thermal imagery to the development of a Great Lakes ice information system --- infrared and SLAR

imagery of fresh water ice thickness [NASA-TM-X-71478] p0050 N74-11205

Nasa remote sensing of sea ice in AIDJEX 00040 N74-11223

Dynamics of suspended sediment plumes in Lake Ontario [E74-10038] n0051 N74-12126

Kansas environmental and resource study: A Great Plains

[E74-10091] 00015 N74-12140

Ground pattern analysis in the Great Plains --- mapping areal geology of Kansas from ERTS-1 MSS imagery [REPT-2266-7] p0031 N74-12146 Evaluation of ERTS data for certain oceanographic uses

--- sunglint, algal bloom, water temperature, upwalling, and of Great Lakes waters

[E74-10093] n0041 N74-12147 Multidisciplinary research from ERTS-1 data --- water tepth measurement, Yellowstone Park, atmospheric effects, lake ice surveillance, recreational land use IFYGL image nhancement, water quality monitoring, oil pollution etaction manning imp compounds

[674.10097] 50092 N74-12024 Monitoring the vernal advancement and retrogra (green wave effect) of natural vegetation --- Great Plains

p0006 N74-13040 [F74-10113] Monitoring the vernal advancement and retrogradation rean wave effect) of natural vegetation D0007 N74-13089

[F74-10143] The interdependence of lake ice and climate in central North America --- correlation between freeze/than cycles of lakes and regional weather variations

74-10149) p0054 N74-14017 Determination of the earth's aerosol albedo using Skylab ata --- White Sands, New Maxico and Lake Michigan 74-101901 [F74-10149] [F74-10190]

Kansas environmental and resource study: A Great Plains model --- land use, image enhancement, winter wheat, egriculture, water resources, and pattern recognition [F74-10229] nOD10 N74-00010 N74-15014

NORTH CAROLINA Ocean current monitoring employing a new satellite

p0037 A74-13700 insing technique Utilization of remotely-sensed data in the management p0047 A74-14880 of inland wattende

Utilization of ERTS-A data in geological evaluation, regional planning, forest management, and water manage-ment in North Caroline

[E74-10035] n0082 N74-12123 The hydrologic significance of faults in the Great Smoky untains National Park

n0054 N74-14040 [F74-10172] [E74-10172] p0054 h74-14040 Utilization of EREP data in geological evaluation regional planning, forest management, and water management in North Carolina

[E74-10231] p0035 N74-15036 NORTH DAKOTA

Cartographic evaluation of Skylab-A S-192 scanner images --- Chesapeako Bay, San Francisco Bay, North and South Dakota [E74-10157] p0024 N74-14025

NORTH SEA

Offshore telemetering buoy for real-time monitorin sensor performance p0073 N74-11 NORTHERN HEMISPHERE p0073 N74-11235

Meteorology and hydrology no. 9, 1973 [JPRS-60787] p0055 N74-15338 NORWAY

Terminal moraines observed in ERTS-1 pictures ... ERTS-1 imagery of Sweden and Norway [NASA-TT-F-15204] pC

n0050 N74-11218 Evaluation of glacier mass balance by observing variations in transient snowline positions --- Jostedalsbreen ice cap,

Norway [E74-10128] o0052 N74-13055

NUMERICAL STABILITY The use of the modified Cholesky decomposition in divergence and classification calculations

p0082 A74-17589 NUMERICAL WEATHER FORECASTING

Meteorology and hydrology no. 9, 1973 [JPRS-60787]

n0055 N74-15338

Ô

OCEAN BOTTOM

In computing the correction for sea-bottom topography in gravity profiling surveys [AD-766550] p0042 N74-13116

Coastal bathymetric plotting [AD-767721]

p0045 N74-15082 Preliminary design criteria, performance and limitations

of an airborne laser bathymetric system [AD-767391] 00076 N74-15154 OCEAN CURRENTS

Eddies along a Gulf Stream boundary viewed from a very high resolution radiometer p0037 A74-11400

Ocean current monitoring employing a new satellite msing technique p0037 A74-13700 nsing technique Remote sensing of ocean currents --detection of current

boundary in Gulf of Mexico through changes in sea state r ocean colo [F74-10025] p0039 N74-11160

Remote sensing of ocean current boundary layer ---aribbean Sea and Pacific waters off Oragon

p0039 N74-11180 [F74-10059] Remote detection of ocean features in the Lesser Antilles using ERTS-1 data [E74-10240]

p0044 N74-15044 Remote sensing of ocean current boundary layer --- Loop Current in Gulf of Mexico

[E74-10242] n0045 N74-15046 Remote sensing of ocean current boundary layer [F74-10243] p0045 N74-15047

OCEANOGRAPHY

OCEAN SURFACE Transequatorial affects of sea-surface temperature malies in a global general circulation model

n0037 A74-10383 Redar satellite altimetry and ocean n0037 A74-12197 tion

turn --- composite p0037 A74-13866 Wind dependence of radar sea retur surface model

Aerospece remote sensing oceanography DO38 474-17857

An iterative scheme for determining sea surface temperatures, temperature profiles, and humidity profiles from satellite-measured infrared data p0038 A74-19032 The meteorological effects on microwave apparent

mparatures looking downward over a smooth set 0039 N74-10580 NASA CR 2325

Radar backscattering as a means for measuring ocean surface parameters using 5193 altimetry and S190B ntooranhy p0039 N74-11207 [574.10092]

A proof of concept test of a method for determining he wind and pressure fields in the planetary boundary layer and measuring wave height over the ocean by means of a combination radar-passive microwave-altimeter an p0039 N74-11221 Sindah

Use of satellite infrared imagery airborne expendable bathythermographs and airborne precision infrared thermometers to infer the mutual interaction of hurricenes a

the upper mixed layer of the ocean pOO40 N74-11245 The North Pecific Experiment: A study of large scale ocean and atmosphera fluctuations in the Pacific n0040 N74-11248

See-surface temperature by direct sampling p0040 N74-11255 The operation of rediciondes in the boundary layer over

boundary layer over p0041 N74-11254 the set adar backscattering as a means fo r measuring

surface parameters using 5193 altimetry and S190B E74-10164 n0043 N74-14032

A theory of microweve apparent temperature over the [NASA-CR-2329] p0076 N74-14270

Reder beckscattering as a means for measuring ocean surface parameters using \$193 altimetry and \$190B hotograph

E74-102091 p0044 N74-15017 The elevation, slope, and curvature spectra of a wind chened sea surface

[NASA-CR-2247] p0045 N74-15068

Ocean geoid determination investigation --- by GEOS-C [NASA-TM-X-70551] p0045 N74-15074 OCEANOGRAPHY

Iceland - Preliminary results of geologic, hydrologic, searographic, and agricultural studies with ERTS-1 agery p0080 A74-14874 imagen

Remote sensing at the Manne Sciences Directorate p0038 A74-16242 /Pacific Region/ Aerospace remote sensing oceanography

p0038 A74-17857 Means of acquisition and communication of ocean date.

Volume 2: Surface, sub-surface and upper-air observations WMO conference. Tokyo, 1972 p0073 N74-11219 [WM0-350]

Remota sensors and their application to oceanographic onitoring p0040 N74-11222 An automatic light buoy p0073 N74-11223 monitoring

National data buoy sensor system --- for measuring meteorological and oceanographic parameters

p0073 N74-11251 Marine applications of the US environmental satellite program --- polar and geostationary satellites for remote observation of oceanographic parameters

p0040 N74-11257 Development and flight test of the Multichannel Ocean

In situ spectroradiometric calibration of EREP imagery and oceanography of Block Island Sound --- surface rock

Evaluation of ERTS date for certain oceanographic uses

--- sunglint, algal bloom, watar temperature, upwelling, and turbidity of Great Lakes waters

A joint meteorological, oceanographic and sensor evalua-tion program for experiment \$193 on Skylab

In situ spectroradiometric calibration of EREP imagery

Marine Physical Laboratory deep tow instrumentation

In situ spectroradiometric calibration of EREP imagery

Evaluation of submarine strain-gage systems for monitor-

International Decade of Ocean Exploration, January 1970

.

and oceanography of Block Island Sound [E74-10144] p0

and oceanography of Block Island Sound [E74-10177]

ing coastal sediment migration [NASA-CR-132366]

p0074 N74-11290

p0041 N74-12135

p0041 N74-12147

p0074 N74-13068

p0042 N74-13070

p0042 N74-13113

n0075 N74-14044

n0043 N74-14081

p0043 N74-14108 A-19

Color Sensor (MOCS) [NASA-CR-2311]

structures of Arizona

[E74-10071]

1E74-100931

[E74-10142]

AD-7664771

to July 1972

[PB-223331]

NRL Progress Report, May 1973 --- including research y and oceanology

[PB-223053/0] p0044 N74-14700 Satellite geological and geophysical remote sensing of Iceland: Preliminary results of geologic, hydrologic oceanographic, and agricultural studies with ERTS-1 imager

[E74-10185] p0033 N74-14996 E74-10185j pools in the splication to ecological, geological and ceanographic investigations of Delaware Bay

p0083 N74-15012 [E74-10204] Application of remote sensing for fishery resource sment and monitoring

[E74-10232] p0044 N74-15037 A joint mateorological oceanographic and sensor avaluation program for experiment \$193 on \$kylab [E74-10233] p0076 N74-15038

Application of remote sensing for fishery resource assessment and monitoring. Skylab oceanic gamefish roject

Remote detection of ocean features in the Lesser Antilles using ERTS-1 data

p0044 N74-15044 [E74-10240] Remote sensing of ocean current boundary layer --- Loop

Current in Gulf of Mexico p0045 N74-15046 [E74-10242] Remote sensing of ocean current boundary laver

[E74-10243] p0045 N74-15047

74-10243j Detection of ocean color changes from high altitudes IASA-TM-X-70559] p0045 N74-15061 [NASA-TM-X-70559] Processing and theoretical analysis of oceanographic

rvations [JPRS-60808] p0066 N74-15069 Joint IOC/WMO planning group for IGOSS

p0083 N74-15075 The space shuttle payload planning working groups. Volume 8: Earth and ocean physics [NASA-TM-X-69460]

p0046 N74-15525 OCEANS Space sensing of harm to the manine environment

p0011 A74-12902 Damages in international law Gravity model improvement investigation --- improved ravity model for determination of ocean geoid NASA-TM-X-70550] p0046 N74-15083 gravity model for dete [NASA-TM-X-70550]

OHIO Relevance of ERTS to the State of Ohio --- management

and planning of state resources [E74-10024] o0028 N74-11159 A study of the utilization of ERTS-1 data from the Webash

River Basin --- soil mapping, crop identification, water [E74-10125] p0007 N74-13052

Applicability of Skytab remote serve ng for detection and Winginia, and Panaytyania E74-10180 p0032 N74-14028

Regional and local land use planning and mapping in Ohio from Skylab EREP data [674-10176] p0018 N74-14993

OIL EXPLORATION ERTS-1 imagery use in reconneissance prospecting: Evaluation of the commercial utility of ERTS-1 imagery in attructural reconneissance for minerals and petroleum ---

nterpretation of Colorado region 1E74-100071 p0028 N74-11148 An evaluation of the suitability of ERTS date for the

as of petroleum exploration --- geological structures of Oklaho [F74-10029] p0030 N74-12119

Petroleum exploration subprogram: Geological interpreof proportional imagery from ERTS A satellite 1E74-10213 p0034 N74-15020

Oil exploration subprogram geological interpretation of Images provided by the ERTS-A satellite -- Bolivia [NASA-TT-F-15265] p0035 N74-15070 OIL SLICKS

Radar Imagery of all slicks p0011 A74-10579 A multisensor system for airbome s e surveillance of oil p0011 A74-12764 pollution

Remote sensing system for the oil end ics watch in the p0013 A74-18904 Baltic

Studies of images of short-lived events using ERTS data Torest files, all spills, vegetation damage, volcanology, storm ridges, serthquekes, and floods [274-10081] p0082 N74-111B3

Evaluation of ERTS data for cartain oceanographic uses --- sunglint, alge! bloom, water temperature, upwelling, and turbidity of Great Lakes waters

E74-10093 p0041 N74-12147 Multidisciplinary research from ERTS-1 data --- water lepth measurement, Yellowstone Park, atmospheric effects, lake ice surveillance, recreational land use, IFYGL image enhancement, water quality monitoring, oil pollution detection, mapping iron compounds

[E74-10097] p0082 N74-13024 Photographic spectrophotometry and collection of data

from a discharge of pil on water [ROA-2-C-2508-E1] p0017 N74-13159 Studies of images of short-lived events using ERTS date

••• forest fires, oil spills, vegetation damage, volcances, storm ridges, earthquakes, and floods [274-10192] pO033 N74-14056

A-20

Oil pollution detection, monitoring and law enforce-[E74-10241] p0019 N74-15045

OILS

8 Development and field tests of a laser fluorosensor for wirenmental monitoring p0012 A74-16241 environmental monitoring OKHOTSK SEA

Sea ice reconnaissance with the radar p0040 N74-11224 OKLAHOMA

- An evaluation of the suitability of ERTS data for the rposes of petroleum exploration --- geological structures of Oklen [E74-10029] p0030 N74-12119
- ONBOARD EQUIPMENT
- Getting it together Multispectral imager data and the user community p0057 A74-12777 p0057 A74-12777 OPERATIONAL PROBLEMS

Problems in data management for earth monitoring missions [DGLR PAPER 73-109] p0059 A74-17205

OPTICAL COMMUNICATION Research programs in electro-optics and optical com-

ications [AD-768957] 00074 N74-11524

OPTICAL CORRECTION PROCEDURE Evaluation of digitally corrected ERTS

p0057 A74-14885 Digital correction for high-resolution images p0059 A74-16266

Multitemporal geometric distortion correction utilizing the affine transformation n0061 A74-17550

OPTICAL DATA PROCESSING Multi-spectral imaging sensor vidican spectral

p0067 A74-12757 signatura system Multichannel image analysis sys --- for spacebome and serial photography of earth surface

p0057 A74-12778 Analyses of precision reduced optical observations from

periment /ISAGEX/ p0021 A74-12827 the International Satellite Geodasy Experi ADP of airborne line scen imagery for near-shore

bathymetry --- Automatic Date Process 00037 474-14484

Aircraft multispectral date systems - Why use them p0069 A74-14485

Geometric aspects in digital analysis of multi-spectral senner /MSS/ data p0057 A74-14487 scenner /MSS/ data Cartographic accuracy of E.R.T.S. imag

p0021 A74-14489 Analyses and applications of multiple cycles of ERTS-1 imagery over County of Los Angeles - Assessment of data

sessment of data utility for urban development and regional plannin p0011 A74-14877

Analysis of ERTS-relayed water-re sources data in the p0048 A74-14884 Deleware River Basin Evaluation of digitally corrected ERTS imagery p0057 A74-14885

A semi-sutomated system for plotting and computer staloging of remote sensing imagery p0057 A74-14886

cataloging of remote sensing image rvised classification techn p0058 A74-14887 Un of a data and information system

Automatic information extraction for land use and proutoral applications p0001 A74-14888 agricultural applications

Application of Fourier analysis to multispectral/apatiel cognition p0058 A74-14889 ime digital techniques for enhancing ERTS imagery pO069 A74-14990

pools A74-14850 pools A74-14855 A paripheral change detection p

A peripheral change detection pro-ing for on-line registration SADE - A remote sensing system p0069 A74-14896 and computer interpretation capabili-imsoerv p0058 A74-14898 Combining human

ties to analyze ERTS imagery p0058 A74-14898 Image processing and enhancement applied to ERTS photographs - A case study of the Bay of Carpentaria

DO058 A74-14889 iters ··· Chine e pictograph character binary

image processor design for high speed applications p0059 A74-14903

Operational uses of satallite data in agriculture p0002 A74-14905

Classification of multispectral ERTS images ··· computer compatible magnetic tape format p0059 A74-17226

The earth resources technology p0070 A74-17244 facility quality control program

Moire patterns and two-dim pooso A74-17486 mer data acquisition systems information from remote sensed data

p0060 A74-17825

A computarised system for identifying changes in the rth's surface cover 00060 A74-17526 earth's surface cover

Combining human and computer interpretation capabili-ties to analyze ERTS imagery 900800 A74-17566 This design and use of special purpose processors for the machine processing of remotely sensed data

p0061 A74-17547

p0061 A74-17548 echniques for image registration

A method for digital image registration using a math-amatical programming technique pOOS1 A74-17549 Urban land-use mapping by machine processing of ERTS-1 multispectral data - A San Francisco Bay Aras p0012 A74-17552 example

Land use classification of Marion County, Indiana by spectral analysis of digitized satellite data p0012 A74 17553

A computer recognition of bridges, islands, rivers and kes from satellite pictures p0013 A74-17555 lakes from satellite pictures

Weighting function techniques for storage and analysis mass remote sensing data p0061 A74-17559 of mass ran Mapping soil associations using ERTS M55 data

p0002 A74 17560 Pattern analysis and recognition techniques applied to the identification of ecological anomalies

p0013 A74-17565

An iterative approach to the feature selection problem p0061 A74-17566 Extraction and classification of objects in multispectral nages p0062 A74-17568 images The use of the modified Cholesky decomposition in ergence and classification calculations

p0062 A74-17569 Iterative techniques to estimate signature vectors for mixture processing of multispectral data

p0062 A74-17570 Fast automated analysis and classification of color

pictures by signatura and pattern recognition using a color pocolar p0062 A74-17574

Deriving spectral and spatial features to astablish a o0062 A74-17575 ararchical classification system

Feature extraction of multispectral data p0063 A74-17578

Multivariate interactive digital analysis system / MIDAS/ A new fast multispectral recognition system p0071 A74-17580

Applications of real-time processing p0071 A74-17987

Textural features for image classification

p0063 A74-19081 A study on processing equipment for large arrays [ESRO-CR(P]-306] p0074 N74-12903

TICAL MEASURING INSTRUMENTS OP Optical instrumentation engineering in science, technol-ogy and society; Proceedings of the Sixteenth Annual Technical Meeting, San Mateo, Catif., Octobar 16-18, 1972 n0067 A74-12760

P72 Remote wind profile measurement at optical frequencies sing a spectral density approach p0071 A74-17571 using a spectral density approach OPTICAL RADAR

IICAL KADAK Remote water quelity measurements with a lidar planmeter p0067 A74-12763 polarimeter Laser-Raman radar for the remote

e measurement of p0068 A74-13138 ospheric mole cular constituents Applications of real-time processing to remote se p0071 A74 17987

OPTICAL SCANNERS

linescan equinment

affine transformation

ORBIT CALCULATION

A geopsuse satelliti [NASA-TM-X-70548]

shuttla program OREGON

Inemtrent

--- Oregon, UI [E74-10043]

E74-10089

[E74-10103]

DRGANIC COMPOUNDS

ORTHOPHOTOGRAPHY

and scattering calculations [674-10165]

.....

OXYGEN

ORBITAL SPACE STATIONS

scanner

OPTIMIZATION

Moire patterns and two-dimensional aliasing in line canner data acquisition systems p0060 A74-17486 The Skylark earth-observation platform --- camera and scanner p0070 A74-17520

Multitemporal geometric distortion correction utilizing the

Fast automated analysis and classification of color

The aliesing problems in two-dimensional sampled imagery --- lattice optimization for electro-optical sensor display p0070 A74-18281

Analyses of precision reduced optical observations from the International Satellite Geodesy Experiment /ISAGEX/ p0021 A74-12827

Research and applications modules / RAM/ --- for space

relopment and implementation of orthophotogra

stellite system concept

phy as a management tool by the Oregon State Fores

Terrain properties and topography from Skyleb altimetry Oregon, Utah, Texas, and Nevada

Arboes sensing of ocean current boundary layer ... arbbean See and Pacific waters off Oregon [74-10089] p0039 N74-11180

Thermal surveillance of volcances of the Cascade Range

The comparative evaluation of ERTS-1 imagery for resource inventory in land use planning --- Oregon [E74-10196] p0018 N74-15000

Application of real-time mass spectrometric techniques

to environmental organic geochemistry. II - Organic matter in San Francisco Bay area water p0027 A74-17870

The development and implementation of orthophotogra-

phy at a management tool by the Oregon State Forzstry Department p0002 A74-14901

A cloud physics investigation utilizing Skylab data

oxygen and carbon dioxide transmittances, cloud models,

ing ERTS DCP systems and imagery

pictures by signature and pattern recognition using

p0061 A74-17550

p0082 A74-17574

p0076 N74-16544

p0068 A74-14119

p0002 A74-14901

p0004 N74-11164

n0031 N74 13030

n0065 N74-14023

Þ

PACIFIC ISLANDS

Skyleb short-lived event alart program --- volcanic eruptions forest fires forest infestation parthquakes foods and seaweed infestation [E74-10147]

00032 N74-14016 PACIFIC OCFAN Transequetorial effects of sea-surface temperature aromalies in a global general circulation model

p0037 A74-10383

Cloud parameters measured from the Cosmos-394 atellite p0037 A74-10780 Detailed geoid computations for GEOS-C altimeter periment areas --- gravimetric geoid for Atlantic and rtheast Pecific Ocean areas

[NASA-TM-X-70503] p0023 N74-10371 Remote sensing of ocean current boundary layer ----

Remote sensing of ocean current boundary layer ----Caribbean See and Pecific waters off Oregon [E74-10059] p0039 N74-11180 The North Pacific Experiment: A study of large scale ocean and atmosphere fluctuations in the Pacifi

00040 N74-11248 An analog reception of the SSCC pictures --- description of ATS 1 spin scan cloud camera system

00073 N74-11259 A note on the EM-CNI radar as a

p0041 N74-11265 Pacific trade wind inversion Principal sources and dispersal patterns of suspended particulate matter in nearshore surface waters of the northeast Pacific Ocean --- California poastal waters

F74-10186 p0043 N74-14050 PAKISTAN

A study of merphology, provenance, and movement of desert sand seas in Africa, Asia, and Australia [E74-10187]

PANDRAMIC CAMERAS

Automatic focus control for facsimile camera [NASA-CASE-LAR-11213-1] 00072 h n0072 N74-10420 PASSIVE L-BAND RADIOMETERS

Detection of moisture and moisture related obtenomena from Skylab --- control and individual entrol and temperature and soil moisture content measurements for Kansas and Texas [F74.10188] n0008 N74-14052

PASSIVE L-BAND SCANNERS Detection of moisture and moisture related obenomena

from Skylab --- Texas [E74 10077] p0005 N74-11191

PATTERN RECOGNITION

Application of Fourier enables to m multispectral/spatial p0058_A74-14889 recognition A peripheral change detection process --- digital process

ing for on-line registration 0058 474 14895

Automated thematic mapping and change detection of RTS-1 images p0022 A74-14897 ERTS-1 images Urban land-use mapping by machine processing of ERTS-1 multispectral data · A San France sco Bav n0012 A74.17552 avemple

A computer recognition of bridges, islands, rivers and kes from satellite pictures p0013 A74-17555 lakes from satellite pictures Comparative evaluation of spatial features in automatic

land use classification from photographic hic imagery p0013 A74-17558

Numerical classification procedures in fluvial geomorphol-p0048 A74-17562 00V

Classification of turbidity levels in the Texas marine p0038 A74-17564 coastal zone

Pattern analysis and recognition techniques applied to the identification of ecological anomalie p0013 A74-17565

selection problem An iterative approach to the feature a

The use of the modified Cholesky decomposition in divergence and classification calculations

p0062 A74-17569 Fast automated analysis and classification of color pictures by signature and pattern recognition usin gnition using a color p0062 A74-17574

Deriving spectral and spatial features to establish hierarchical classification system p0062 A74-17576 The JSC tustering program ISOCLS and its applica-tions p0063 A74-17579

Multivariate interactive digital analysis system / MIDAS/

 A new fast multispectral recognition system p0071 A74-17580

Textural features for image classificati n0063 A74-19091 Recognition of the geologic framework of porphyry copper

on ERTS-1 imagery [E74-10058] p0029 N74-11177

Ground pattern analysis in the Great Plains --- mapping areal geology of Kansas from ERTS-1 MSS imagery [REPT-2266-7] p0031 N74-12146

A brief description of an Earth Resources Technology Satellite (ERTS) computer data analysis and management féorem [NASA-TM-X-64793]

p0065 N74-12165 Kansas environmental and resource study: A Great Plaine model --- land use, image enhancement, winter wheat, agriculture, water resources, and pattern re [E74-10229] p00 p0010 N74-15034 Automated thematic mapping and change detection of ERTS-A images -- digital interpretation of Arizona images

19. 1873 - VASSAT 00025 N74-15041 PATTERN REGISTRATION

Techniques for image registration _p0061 A74-17548 A method for digital image registration using a metho emotical programming technique

Multitemporal geometric distortion cond on utilizion th affine recolormetion p0061 A74-17550 PAVIOANS

of the Symposium, vicads; Pr Space Shuttle payloads; Proceedings of ti Washington, D.C., December 27, 28, 1972 p0079 A74-14102

Research and applications modules (RAM/ ... for a abuitle progri p0068 A74-14119 DE NHEVI VANIA

lication of r spectral remote sensing and spectral reflectance patterns to soil survey research

0004 N74-11135 Analog to digital conversion and processing of MSS data compute

using a hybrid [E74-10033] p0063 N74-11162 Urban and regional land use analysis: CARETS and

ensus Cities experiment cacirage [F74.10047] p0014 N74-11168

Urban and regional land use analysis: CARETS and Census Cities experiment package --- land use information weten and environmental impact [E74.10048] p0014 N74-11169

Urban and regional land use analysis: CARETS and isus Cities experiment package --- land use classification formation system [574.10049]

p0014 N74-11170 Interdisciplinary applications and interpretations of ERTS data within the Susquehanna River Basin (resource ry, land use, and pollution) [F74-10061]

p0049 N74-11182 Agricultural land use mapping --- Pennsvivania, Montena, d Tava [E74-10032]

p0005 N74-12121 Central Atlantic Regional Ecological Test Site (CARETS): A prototype regional environmental information syste [E74-10109] 00018 N74-130 00016 N74-13036

Applicability of Skylab remote rensing for detection and Monitoring of surface mining activities --- Ohio, West Virginia, and Pennsylvania 1674.10160

00032 N74-14028 PERSORMANCE TESTS

Offshore telemetering buoy for real-time m sensor performance p0073 N74-11235 Peformance evaluation of a passive microwave imaging system --- for remote sensing [NASA-TM-X-58109]

p0076 N74-14386 PERIODIC VARIATIONS

Meteorology and hydrology no. 9. 1973 [JPRS-60787] p0055 N74-15338 PERMAFROST

Arctic and subarctic environmental analyses utilizing

Arctic and subarctic environmental analyses summing ERTS-1 imagery --- snow cover, permafrost, vegetation, and ice mapping in Alaska [E74-10005] p0049 N74-11148

Arctic and subarctic environmental analyses utilizing ERTS-1 imagery --- permatrost sediment transport, anow cover, ice conditions, and water runoff in Alaska

p0050 N74-12114 [F74-10017] Arctic and subarctic environmental analyses utilizing ERTS-1 imagery --- sediment transport, ice mapping, water nunoff, permetrost areas in Arctic regions of Alaska [E74-10166] p0054 N74-14034

p0054 N74-14034 PERU Tectonic physics subprogram structural geology of

Bolivia's northern high plateau (southern Peru and northern Chile n0035 N74-15072

[NA5A-TT-F-15263] PETREL SOUNDING ROCKET

Small earth resource survey rockets p0067 A74-11013 PHENOLOGY

Identification of phenological stages and vegetative types for land use classification [E74-10130] p0016 N74-13057

Monitoring the vernal advancement and retrogradation (green wave effect) of natural vegetation [E74-10143]

p0007 N74-13069 PHOENIX OLIADBANGLE (A7)

Land use mapping and modelling for the Phoenix Quadrangle [F74-10041] p0015 N74-12129

PHOTOGEOLOGY

The activities of the BRGM - the National Geological Service - in the field of ramote datection p0068 A74-12953

ERTS-1 imagery use in reconnaissance prospecting: Evaluation of the commercial utility of ERTS-1 imagery in structural reconnaissance for minerals and petroleum interpretation of Colorado region [E74-10007] p0028-N74-11148

Evaluation of ERTS-1 data applications to geologic mapping, structural analysis and mineral resource inventory of South America with special emphasis on the Andes Mountain region [E74-10075]

p0030 N74-11190

PHOTOINTERPRETATION

The Great Basin investigation --- sedimentary and volcanic rock related to mineral deposit in White Pine vada

[F74.10141] n0032 N74.13067 Geologic analysis and evaluation of ERTS-A imagery for he state of New Mexico

[E74-10159] n0032 N74-14027 Petroleum exploration subprogram: Geological interpre-

of proportional imagery from ERTS-A 1874-102 131 p0034 N74 15020 Volcanism subprogram Volcanological intermetation of

the northern part of the Occidental Cordillera of Bolivia, utilizing ERTS imagery 674.10210 -0034 N74.15025

Recognition of the geologic framework of porphyry deposits on ERTS-1 imagery --- copper/molybdenum Recognition

porphyrys [E74-10228] 00035 N74-15033 Application of ERTS imagery to geologic mapping in the

olcanic terrane of northwest Wyomior [F74.10744] 00035 N74-15048 Oil evolution subsequent

ological interpretation of images provided by the ERTS-A satellite [NASA-TT-F-15285] pC n0035 N74-15070

Tectonic physics subprogram structural geology of Bolivia's northern high plateau (southern Peru and north

[NASA-TT-F-15263] -0035 N74-15072 PHOTOGRAMMETRY

American Society of Photogrammetry, Annual Meetir 39th. Washington, D.C. March 11-16, 1973, Procee m0021 A74-14478

Characteristics of holographic stereomodels DO068 A74-14478 p0022 A74-16265

EROS cartographic progress p0022 Digitised analysis of Skylark rocket imagen p0070 A74-17522

A review of remote sensing resea rch --- for resources p0012 A74-17524 and environment managements tool

Investigation of accuracy of individual phototriangulation ocess by methods of mathematical statistics n0073 N74-10406 AD.765967] Overall evaluation of ERTS imagery for cartographic

E74-10183 p0025 N74-14049

hic and surveying reports. Series 1: Original Cartograp p0025 N74-15055

HOTOGRAPHIC EQUIPMENT Marine Physical Laboratory deep tow instrumentation

system [AD-766477] p0042 N74-13113 PHOTOGRAPHIC FILM

Color and color variation of a hardwood forest as imaged on color infrared film p0001 A74-14482

Film/chemistry selection for the earth resources technol ogy satellite /ERTS/ ground data handling syste 00060 074-17743

Plent size, etc., and aerial films p0003 A74-18577 tion correlation to film density PHOTOGRAPHIC MEASUREMENT

ogy and society; Proceedings of the Sixteenth Annual Technical Meeting, San Mateo, Calif., October 16-18, 1972 p0067 A74-12750

Image processing and enhancement applied to ERTS photographs - A case study of the Bay of Carpentaria p0058 A74-14899 Film/chemistry selection for the earth resources technol-

ogy satellite /ERTS/ ground data handling system p0060 A74-17243

ERTS Quicklook system at PASS --- disptay and recording equipment at Prince Albert Satellite Station

Film/chemistry selection for the earth resources technol-ogy satellite / ERTS/ ground data handling system p0060 A74-17243

Recent advances in geologic applications of remote

From photointerpretation to the teledetection of natural

The activities of the French Petroleum Institute /IFF

Aerial electromagnetic taledetection in eruptive tarrains p0027 A74-12955

The activities of the CERGH in the field of teledetection

of terrestrial resources p0068 A74-12956 The techniques of exploitation of ERTS-1 data used in

the FRALT program p0037 A74-12958 ADP of airborne line scan imagery for near-shore

Applications of remote sensing in urban and region

planning p0011 A/4-14070 Combining human and computer interpretation capabili-ties to analyze ERTS imagery p0058 A74-14898 ties to analyze ERTS and computer interpretation capabili-

ties to analyze Erri S imagery poulo arr - resource Combining human and computer interpretation capabili-ties to analyze ERTS imagery po060 A74-17566 Analysis of remotely sensed data for datecting soil p0003 A74-17561

Mapping from ERTS 1 imagery --- multispectral b interpretation p0021 A74-10

ing in science, technol-

p0070 A74-16249

p0021 A74-10338

p0027 A74-12803

p0068 A74-12952

n0068 474-12954

p0037 A74-14484

p0011 A74-14878

0059 474-14898

A-21

Optical instrumentation enginee

PHOTOGRAPHIC PROCESSING

PHOTOGRAPHIC RECORDING

PHOTOINTERPRETATION

sensing from soace

in the field of teledetection

resources

Computatived interpretation of ERTS data for forest ianagement potos and recognition techniques applied to management the identification of ecological anomalies D0013 A74-17565 Application of thermal imagery to the development of a

Great Lakes ice information syste Interpretation of soils --- aerial color imagery data n0003 A74-18581 -----Experiments in the office decoding of serial photograp in combination with stereoscopic relief drawing for the

production of maps in a scale of 1:25,000 p0022 A74-19097 Meteorological interpretation of clouds or cloud systems

appearing on pictures of the Alpine region received from the Earth Resources Technology Satellite (ERTS-1) n0083 N74-11172 [E74-10051] Investigation of Skytah data --- crop acreage estimation

on Skulph data p0004 N74-11181 [F74-10060]

Research of land use manning in the TVA with hyperaltitude and space photography [NASA-CR-136195] n0016 N24-12188

Automatic photointerpretation for land use management

p0016 N74-13028 [674.10101] Image interpretation for a multilevel land use classification sustem

INASA.CR. 126264] m0017 N74-13147 Digital handling and processing of remote sensing data --- photointemretation, electronic image enhanceme automatic processing of ERTS data p0065 N74-14013 Cartographic evaluation of Skylab-A S-192 scanner

images --- Chesapeake Bay, San Francisco Bay. North and p0024 N74-14025 [674-10157]

Automatic photointerpretation for land use management in Minnesota --- timber identification from MSS photogra-

p0008 N74-14037 [E74-10169] Projection-viewer for microscale serial photography ---

photointerpretation and photomapping device [PB-223064/7] p0066 totointerpretation and photomapping device 8-223064/7] p0066 N74-14131 Patroleum exploration subprogram: Geological intergre-

anta Ilia tation of proportional imagery from ERTS-A rer 10213] p0034 N74-1\$020 Plan for the uniform mapping of earth resources and ivironmental complexee from the statement of t [F74-10213]

environmental complexes from Skylab imagery --- Colorado Distant p0009 N74-15027 [E74-10222]

Cartographic and surveying reports. Series 1: Original orthographic errors in photogrammetry 00025 N74-15055

(BULL-BO Oil evolution subprogram oppionical interpretation of imagas provided by the ERTS-A satellite [NASA-TT-F-15265] 0 p0035 N74-15070

PHOTOLUMINESCENCE Quantification of the luminescence in

intensity of natural p0069 A74-14892 materials PHOTOMAPPING

- Mapping from EATS 1 imagery --- multispectral band betweetstinn p0021 A74-10338 interpretation Brightness maps of the earth, plotted from Zond intern
- etary probe photographic data Aircraft multispectral data systems 00021 A74-12579 Why use them
 p0069 A74-14485

Application of automated multispectral analysis to Delaware's coastal vegetation mapping

00037 A74-14486 Cartographic accuracy of E.R.T.S. in nages p0021 A74-14489

Applications of remote sensing in urben and regional lanning p0011 A74-14878 pla Seasonal, multispectral flood inundation, mapping in

p0047 A74-14879 Use of satellite data for mapping an enow cover in the g0047 A74-14882 western United States

A semi-automated system for plotting and computer cataloging of remote sensing imagery p0057 A74-14886 The development and implementation of orthophotogra-phy as a management tool by the Oregon State Forestry Department p0002 A74-14901 EROS cartographic progress p0002 A74-16265

- EROS cartographic progress pOI Synoptic observations at a global scale
- p0022 A74-17823

Urban land-use mapping by machine processing of ERTS-1 multispectral data - A San Francisco Bay Area example p0012 A74-17552 Land use classification of Marion County, Indiana by

spectral analysis of digitized satellite data p0012 A74-17553

Comparative evaluation of spatial features in automatic land use classification from photographic imagery p0013 A74-17566

- Experience with the program system Karin for the mapping of remote sensing information p0022 A74-17558
- Technology of large-scale serial topographic surveys -Russian book p0022 A74-17792
- Are reforestation surveys with serial photographs p0003 A74-18578 practical Hydrographic verification of wetland delineation by
- p0048 A74-18579 remote sensing Industrial site study with remote a

nsing p0013 A74-18580

Evaluation of feasibility of mapping seismically active faulte in Alaska -0029 N74-11166 [E74 10046]

Evolution of ERTS 1 data amplications to contrain mapping, structural analysis and mineral resource inventory of South America with special emphasis on the Andes Mountain region

n0030 N74-11190 Plan for the uniform mapping of earth resources and environmental complexes from Skylab imagery ---- natural vegetation of Colorado Pfateau and rice crops in Northern Great Valley, California

[F74-10095] n0006 N74-12149 Investigation of ERTS/RBV imagery for photomapping

of the United States n0024 N74-13034 Identification, definition and mapping of terrestrial

ecosystems in interior Alaska --- vegetation, land use. glaciology [F74-10137] n0024 N74-13063

The use of color infrared photography for wetlands habitat assessment [NASA-CR-136271] p0052 N74-13101

Assessment of resources in the central regional test site mapping, and land p0017 N74-14011 --- population estimation, vegetation mapp

Study to develop improved spacecraft snow survey methods using Skylab/EREP data [E74-10153]

p0054 N74-14021 Cartographic evaluation of Skylab-A S-192 scanner - Chesapeake Bay, San Francisco Bay, North and ote

E74.10157 n0024 N74-14025 Facilitating the exploitation of ERTS imagery using snow

Intercement techniques ---- geological mapping of Naw ingland test area Engla [F74-10180] n0024 N74-14046

The cartographic application of ERTS/RBV imageny in alar n [E74-10182] n0025 N74-14048

Projection-viewer for microscale aerial photography --chorointerpretation and photomapping device

p0066 N74-14131 [PB-223084/7] An interdisciplinary analysis of multispectral satallite data for selected cover types in the Colorado Mountains, using automatic data processing techniques

00009 N74-14999 [E74-10195] Plan for the unitorm mapping of earth resources and environmental complexes from Skylab imagery --- vegeta-tion of Colorado Plateau and rice crops in California

p0009 N74-15009 [F74-10201] The Great Basin investigation --- photomanoing of

geology (F74-10203) n0033 N74-15011 tomap of the Subre - Bolivia re

- p0025 N74-15023 [F74-10216] Plan for the uniform mapping of earth resources and anvironmental complexes from Skylab imagery --- Colorado
- Plateau [574,10222] p0009 N74-15027
- PHOTOMAPS Combined restitution of serial and satellite photographs

p0021 A74-1034D r topographic mapping p0021 A74-10340 Characterisites of foreign photo maps --- from articles oublished outside USSR [AD-766899] p0023 N74-10398

PHOTOMETERS

Airborne spectroscopic measurement over wate p0048 A74-16245 PHOTORECONNAISSANCE

The determination of bright and spacial characteristics of the earth and the planets from space photographs by the methods of the optical correlation p0068 A74-12888 PHREATOPHYTES

Dynamics of distribution and density of phreatophytes and other arid-land plant communities 00006 N74-13032 [F74-10105]

ANETARY RADIATION The determination of bright and special characteristics of the earth and the planats from space photographs by the methods of the optical correlation p0088 A74-12866

- PLANKTON Dynamics of plankton populations in upwelling areas --coastal water off northwast Africa
- p0039 N74-11167 [E74-10046] Dynamics of plankton populations in upwelling areas ---Atlantic waters off Northwest Coast of Africa

[E74-10186] p0043 N74-14033 PLANTS (BOTANY)

Plant size, leaf structure, spectra, and chlorophyll content of normal and chlorotic sorghum plants and correlations with density readings from aerial, infrared color film transparencies p0001 A2 p0001 A74-14481 Plant size, etc., and serial films --- chlorophyll concentra

tion correlation to film density p0003 A74-18577 Determination of species --- spectral signatures for dominant Arizona desart scrub plant species and soil surface backgrounds

p0005 N74-11200 [E74-10089] Use of multispectral systems to identify from remotely sensed data the physical and tharmal characteristics of plants and soil --- Rio Grande Valley, Texas E74-10034 00005 N74-12122

A study to explore the use of remote sensing to determine ontive and plant distribution ... spectral reflectance monto

SUBJECT INDEX

E74-10099 D0008 N74-13024 Dynamics of distribution and density of phreatophytes other arid-land plant communities

1F74-10105 p0008 N74-13032 A study to explore the use of orbital remote sensing to ne native and plant distribution --- Arizona p0006 N74-13038

[F74-10111] A study of the early detection of insect infestations and density/distribution of host mants --- Rio Grande Value T......

[E74-10174] 00008 N74-14047 DIAVAS

cs of Ptaya takes in the Texas high plains 31] p0051 N74-12120 Dynamics o [E74-10031] DIMARC

Dynamics of suspended sediment plumes in Lake Ontario

p0051 N74-12126 (E74.1003R) POLAR REGIONS

- The cartographic application of ERTS/RBV imagery in polar regions --- Canada, Alaska, Antarctics [274-10108] p0024 N74-13035
- Polar sea ice observations by means of microwave radiometry

[MASA.TM.Y.70529] -0042 N74.12090 OLARIMETERS

Remote water quality measurements with a lider p0067 A74-12763 POLARIZATION (WAVES)

Wind dependence of radar sea return --- composite p0037 A74-13866 nace model POLITICS

Escionage by satellites and international orde p0081 A74-18266

0011117100 any applications and interpretations of FRTS Interdiscipl data within the Susquehanna River Basin (resource ntory, land use, and pollution)

[F74-10081] p0049 N74-11182 Oil pollution detection, monitoring and law enforce ment

[E74.10341] -0019 N74-15045

POPULATIONS Population estimation from ERTS imagery - Methodology nd evaluation p0011 A74-14488 Assessment of resources in the central regional test site and evaluation

population estimation, vegetation mapping, and land a analysis pOO17 N74-14011

POSITION ERRORS EOS mapping acci [NASA-CR-132B20] curacy study

n0022 N74-10354 DUMED IINCS

The applicability of remote sensing to the detection. identification and monitoring of nower transmission right-of-ways within selected areas of the [NASA-CR-135868] p0015 TVA m

p0015 N74-11212 POWER SPECTRA

River meander studies --- correlation between discharge spectra and river meander power spectra 00054 N74-14010

PRECIPITATION (CHEMISTRY)

The systems structure and the evaluation of future trends in a study of sulfur as an environmental pollutant [PT-1972:1] p0017 N74-13291

PRECIDITATION (METEOROLOGY) Statistical estimation of precipitable water with SIRS-B water vapor radiation measurements p0047 A74-11335

Precipitation network design for large mountainous eas p0053 N74-13330 areat Distribution of precipitation in mountainous areas. Volume 2: Technical papers [WMO-326-VOL-2] p0053 N74-13339

Feature selection via an upper bound /to any degree tightness/ on probability of misclassification

NASA's International Satellite Projects /A technical verview/ p0080 A74-16124

Projection-viewer for microscale aerial photography ---

Mapping of subsurface natural resources using paced noise electromagnetic signals p0027 A74-1798

Montana

E74-10119

PRODUCTIVITY

overview)

PROJECTORS

P8-223064/7]

PSEUDONOIBE

PULSE RADAR

redat

PROBABILITY THEORY

PROJECT MANAGEMENT

PULSE CODE MODULATION

PRINCE WILLIAM SOUND (AK)

The circulation of Prince William Sound

Remote sensing and agricultural productivity [AIAA PAPER 74-252] n0003 4

nterpretation and photomapping de

Information preserving coding for mu

Airborne profiling of ica thickness usin

D0063 N74-13381

p0052 N74-13046

00070 A74-17887

n0003 A74-18680

p0086 N74-14131

p0027 A74-17986

spectral data

p0082 A74-17573

using a short pulse p0048 A74-17810

SUBJECT INDEX

À

'n

Airborne profiling of ice thickness using a short pulse RADIOMETERS NASA-TM-X-71481 p0050 N74-11204

 \mathbf{O}

DUALITY CONTROL

- The earth resources technology satellite Photographic facility quality control program p0070 A74-17244 QUANTITATIVE ANALYSIS
- Quantitative determination of stratospheric serosol Characteristics [E74-10163]
- n0075 N74-14031
 - R

- A study of the applicability of weather radar in streamflow forecasting [AD-767556] p0053 N74-13413
- RADAR ECHOES Wind dependence of radar see return composite
- wrface model D0037 A74-12866 RADAR FOLLIPMENT
- Radar satellite altimetry and ocean tion n0037 474-12197 RADAR IMAGERY
- Redar imagery of oil slicks p0011 A74-10579 Application of SLAR for monitoring Great Lakes total e cover p0048 A74-17808
- RADAR MEASUREMENT
- Wind dependence of radar sea return surface mode p0037 A74-13B66 Snow and ice depth measurem ents by high range p0048 A74-16247 resolution rada Airbome profiling of ice thicknes using a short pulse p0048 A74-17810
- A note on the FM-CW radar as a remote probe of the Pacific trade wind inversion

RADAR SCATTERING Moisture dependency of radar backscatter from irrigated and non-irrigated fields at 400 MHz and 13.3 GHz

n0002 474.17488 Remote sensing geophysics from Skylab --- comparison of theoretical scattering model with Skylab Radscat data for Topponah. Neveral test site

[E74-10057] p0029 N74-11178 Radar backscattering as a means for measuring ocean surface parameters using \$193 attimetry and \$1908 2E74-10092

a0039 N74.11202 A proof of concept test of a method for determining the wind and pressure fields in the planetary boundary laver and measuring wave height over the ocean by means of a combination radar-passive microwave-altimeter on p0039 N74-11221

Reder backscattering as a means for measuring ocean surface parameters using \$193 altimetry and \$1908 photography [F74, 10164]

p0043 N74-14032 Radar backscattering as a means for measuring ocean surface parameters using \$193 altimetry and \$1908

- E74-10209 00044 N74.15017 RADAR TRACKING
 - Sea ice reconnaissance with the rada

D0040 N74-11224 Computer-sided shipboard up; digital tracking radar system observation system p0064 N74-11281 RADIANCE

Acquisition and analysis of coastal ground-truth data for correlation with ERTS-1 imagery --- surface radiance data for Santa Monice Bay and Santa Barbara Channel (E74-10023) p0063 N74-11158

RADIO ALTIMETERS

Radar satellite altimetry and ocean wa wave height estima-p0037 A74-12197 Stellite reder altimetry - Application to geodesy p0021 A74-12787 1101

Deteiled geoid computations for GEOS-C alt experiment areas --- gravimetric goold for Atlantic and northeast Pacific Ocean greas

NASA-TM-X-70503 o0023 N74-10371

RADIO PROBING

Survey of radio frequency techniques for teledetection moisture p0002 A74-16988 RADIO RELAY BYSTEMS

Satellites - What can they offer hydrology --- remote sensor platforms or real time data relay stations

p0047 A74-10339 RADIO SPECTROSCOPY

Microwave spectrometer on the Nimbus 5 satellite -Meteorological and geophysical data p0089 A74-15785 RADIO TELEMETRY

Offshore telemetering buoy for real-time monitoring insor performance p0073 N74-112 p0073 N74-11235 RADIO WAVES

Redio frequency radiometry as a remote sensing tech-rique in maritime reconnaissance and marine sciences in a Inemnovives methon -0076 N74-13154 Ic

nc-m•aaoj	pours m/4-1315

NOMETERS Ocean current monitoring employing a new satellite p0037 A74-13700 sension technique Investigation of techniques for correction ERTS data for

solar and atmospheric effects [NASA-CR-132860] -0062 NTA 10280 Operational products from ITOS scanning radiometer

riate INDAA.TM.NESS.62 p0072 N74-10813 Evaluation of ERTS-1 image sensor spatial resolution in photographic form --- microdensitometer and radiometer بنده بطئله

[E74-10055] n0064 N74-11176 Experimental evaluation of atmo xperimental evaluation of atmospharic effects on ometric measurement using the EREP of Skylah ---multispectral reflectance properties of earth surface

[F74-10139] 74-10139] p0074 nrv+ 13000 Redio-frequency radiomatry as a remote sansing 1 tech-D0074 N74-13065 nique in maritime reconnaissance and marinescis environment

[CRC.TN.680] -0075 N74-13164 Toward RADSCAT measurements over the sea and their iteroreta

NASA CR.2328 p0043 N74-14269 A theory of microwave apparent temperature over the

- ocean [NASA-CR-2329] D076 N74-14270 RADIOSONDES
- Statistical estimation of precipitable water with SIRS-R water vapor radiation measurements p0047 A74-11335 The operation of radiosondes in the boundary lave p0041 N74-11264 ----RAMAN SPECTRA

Laser-Barnan radar for the remote atmospheric molecular constituents p0068 A74-13138 RANGE FINDERS

Data acquisition and retrieval system for a geodetic rangefinder [AD-766460] 00074 N74.11276

RANGE RESOURCES Inventory of forest and rangeland resources, including

forest stre E73-11166 D0004 N74-10349

Inventory of forest and rangeland resources, including forest stress ---- Georgia, Colorado, and Black Hills tast [F74.10161]

n0008 N74-14029 Evaluation of ERTS-1 imagery in mapping and managing soil and range resources in the Sand Hills region of Nebroeks 102451

D0010 N74-15049 RANGELANDS

Inventory of forest and rangeland resources, including forest stress [273-11166] p0004 N74-10349

Inventory of forest and rangeland resources, including forest stress ---- Black Hills, Manitou, Colorado, and Atlanta, Georgia test sites [E74-10123]

p0007_N74-13050 Inventory of forest and rangeland and detection of forest stress ···· Manitou, Colorado, Atlanta, Georgia, and Black Hills test sites

[F74.10127] p0007 N74-13054 Vegetation analysis in the Laramie Basin. Wyoming from ERTS-1 imagery [E74-10145]

p0007_N74-13071 Inventory of forest and rangeland resources, including forest stress ---- Georgia, Colorado, and Black Hills test

..... (E74-10161) o0008 N74-14029

RAWINSONDES Computer-sided shipboard uppar air observation

··· digital tracking radar system p0064 N74-11261 REAL TIME OPERATION

Application of real-time mass spectrometric techniques environmental organic geochamistry. II - Organic matter San Francisco Bay area water p0027 A74-17870 in San Francisco Bay area water

Applications of real-time processing to remote sensi b0071 A74-17987

RECLAMATION

Application of ramote sensing to selected Bureau of Reclamation projects --- geological survey in Lower Missouri Region [E74-10040]

D0031 N74-12128 Applicability of Skylat remote sensing for detection and maniforring of surface minting ectivities --- Ohio. West Virginie, and Pennsylvania [274-10160] p0032 N74-14028

RECORDING INSTRUMENTS

A new system for recording sincreft attitude --- airbnme gyrostabilized opto-alectronic sensing p0070 A74-16248 Study on the conditions of application of thermal

nents to archeological prospecting p0012 A74-17343 RECREATION

Study of recreational land and open space using Skylab -- Oakland County, Michigan

imagary --- 0 [E74-10001] p0014 N74-11142 Study of recreational land and open space using Skylab ··· Oakland County, Michigan

[E74-10121] o0016 N74-13048 Study of recreational land and open space using Skylab nagery ---- Dakland County, Michigan

[E74-10210] p0019 N74-15018 DED CEA

Testing feasibility of datecting notential locust breading sites by satellite --- Red Sea coast of Saudia Arabia [E74-10193] n0009 N74-14997 REGIONAL PLANNING

REMOTE SENSORS

Analyses and applications of multiple cycles of FRTS-1 imagery over County of Los Angeles - Assessment of data utility for urban development and regional planning p0011 A74-14877

Applications of remote sensing in urben and regioned p0011 A74-14878 alenning

Solid waste and remote sensing --- waste disposal planning via high altitude photographic data interpretation n0013 474-18576

Urban and regional land use analysis: CARETS and Census Cities experiment package [574,10047] p0014 N74-11168

Lithan and regional land use anatysis: CARETS and Census Cities experiment package --- land use classification nd information system

[F74-10049] n0014 N74-11170 Evaluation of satellite imagery as an information service investigating land use and natural resources (Skylab)

[E74-100B2] n0015 N74 11194 Utilization of ERTS-A data in geological evaluation.

regional planning, forest manager ment in North Carolina ent, and water manage ment in Nortr [E74-10035] n0082 N74-12123

A tand use and environmental impact analysis of the lonfolk-Portsmouth SMSA p0018 N74-14073 Norfolk-Portsmouth SMSA

Regional and local land use planning and mapping in Ohio from Skylab EREP data

[E74-10176] a0018 N74-14993 Evaluation of the application of ERTS-1 data to the

egional land use planning process --- Wisconsin [F74-10178] p0018 N74-14994 Utilization of EREP data in geological evaluation regional

planning, forest management, and water management in orth Carolina [F74-10231] n0035 N74 15036

REGRESSION ANALYSIS

Statistical estimation of precipitable water with SIRS-B water vapor radiation measurements p0047 A74-11335 RELIEF MAPS

Experiments in the office decoding of serial photo in combination with stereoscopic relief drawing for the production of maps in a scale of 1:25.000

p0022 A74-19097 REMOTE CONSOLES

The role of computer networks in rer ote sensing data analysis n0060 474-17545 REMOTE SENSORS

Satellites - What can they offer hydrology --- remote nsor platforms or real time data relay star D0047 A74-10339

Remote sensing of the earth's resources - Applications p0079 A74-11204 benefits methods

The applications of remote sensing to hydrology ---Watershed simulation model for streamflow forecasting p0047 A74-12183

opliution

sensing from space

in the field of teledetection

of terrestrial resources

the FRAUT program

[AIAA PAPER 73-619]

flying platform

satellite

xperiment

from space

--- vidicon spectral p0067 A74-12757 Multi-spectral imaging sensor -signature system

Man and environment - Remote sensing from space p0011 A74-12788

Indice sepects p0079 A74-12650 Juridical sepects p0079 A74-12650 From photointerpretation to the telisdatection of naturel resources p0068 A74-12952 The activities of the BRGM - the National Geological

The activities of the priom - the instanta - Service - in the field of remote detection p0068 A74-12983

The activities of the French Petroleum Institute / IFP/ the field of teledetection p0088 A74-12954

The activities of the CERGH in the field of teledetection

Asrial electromagnetic teledetection in eruptive terra

Traditional research and teledetection at the National Institute of Agronomic Research DOCI A 74-12957

The techniques of exploitation of ERTS-1 data used in a FRAUT program

Laser-Raman radar for the remote measurement of mospheric molecular constituents p0068 A74-13138

Remote sensing of atmospheric turbidity variation by tellite p0068 A74-13153

Mission planning aspects of Skylab Earth Resources

Ocean current monitoring employing a new satellite ansing technique p0037 A74-13700

sensing technique p0037 A7/ Review of European space projects after 1980

es and pedagogy -

p0079 A74-12795

plications of remote p0027 A74-12803

p0079 A74-12807

purces by satellites -p0079 A74-12850

p0027 A74-12955

p0088 A74-12858

p0001 A74-12957

--- remote sensing p0068 A74-12974

p0079 A74-13202

p0080 A74-14472 A-23

Teledetection of terrestrial resources and pedag Balance sheet of a first experiment in over-all (cach

Recent advances in geologic app

Possibility of technical control over

The teledetection of terrestrial resou

An earth resources aircraft facility

atmospheric molecular constituents

ions

low

Site

ing

netry. Annual Meeting, 11-16,' 1973, Proceed-p0021 A74-14476 Correlation of ERTS MSS data and earth coordinate American Society of Photogram 39th, Washington, D.C., March 11-16, systems Experience with the program system Karin for the Experimental application of remote sensing to solid mapping of remote sensing information n0011 A74-14479 planning and management Aircraft multispectral data systems Why use the Weighting function techniques for storage and analysis many remote sensing data 0061 A74-17559 oD069 A74-14485 nf mass remote sensing date Geometric aspects in digital anal a of multi-spectral Rettore posteric and recoo D0057 A74-14487 scanner /MSS/ data the identification of ecological anomalies Management and utilization of remote sensing date; Proceedings of the Symposium, Sioux Falls, S. Dak., Octob An iterative enormach to the feature p0067 A74-14872 29. November 1 1973 Applications of remote sensing in when and reminnal Feature selection via an upper bound /to any degree DO011 A74-14878 nlanning tightness/ on probability of misclassification Seasonal, multispactral flood in in printer manping p0047 A74-14879 Extraction and classification of objects in multispectral Utilization of remotely-sensed dats in the management inland wetlands p0047 A74-14880 images of inland wetlands The use of the modified Cholesky decomposition in Remote sensing for the Lake Ontario Hydrology Test p0047 A74-14883 divergence and classification calculations Unsupervised classification techniques as components Remote wind profile measurement at optical frequencies of a data and information system Application of Fourier analysis to using a spectral density approach utrianant rol (apotio p0058 A74-14889 Deriving spectral and spatial features to establish gnition intensity of patura antification of the lumin hierarchical classification system p0069 A74-14892 materiale Feature extraction of multispectral date Spectral ratio imaging methods for sensing from aircraft and satellites neological re p0027 A74-14893 Estimation of proportions of objects and determination p0027 A74-14853 ss --- digital process-p0058 A74-14895 p0069 A74-14896 inherel change detection pro of training sample-size in a ramote sensing application p0071 A74-17577 on-line registration SADE - A remote sensing syste Throughput model of EROS Data Center Machine boundary finding and sa Throughput model of ENOS Data Center p0058 A74-14900 The need for more information and less data --- from more sensors p0058 A74-14902 motely sensed agricultural data The JSC clustering program ISOCLS and its applica-p0063 A74-17579 remote sensors Application of SLAR for monitoring Great Lakes total e cover p0048 A74-17808 Advanced solid state sensor system p0069 A74-14904 . consilier ice cover Operational uses of satellite data Aerospace remote sensing oceanography agriculture p0002 A74-14905 Oceans, streams and water re National Tel p0048 A74-14909 November 26-28, 1973, Conference Remote sensors - Prospects and limitations p0069 A74-14910 6.9 Data acquisition for a remote sensing field measure -- Date Acquisition p0070 A74-15800 Skylab's photographic workhorse Camera system nrogram Applications of real-time processing to remote sensing Manned Earth Observatory - Possible contributions towards enhanced understanding of the marine environ p0038 A74-16105 Espionage by satellites and international order ment Remote sensing as an environmental tool p0012 A74-16127 Solid waste and remote sansing ---- waste disposal planning via high altitude photographic data interpretation p0013 A74-18576 Development and field tests of a laser fluorosansor for p0012 A74-16241 Remote sensing at the Marine Sciences Directorate pools A74-16242 Industrial site study with remote si /Pacific Region/ adar p0048 A74-16247 Snow a Remote sensing and agricultural productivity [AtAA PAPER 74-252] p0003 / neerol ution radar EBTS Duicklook system at PASS --- display and recording Remote sensing system for the oil equipment at Prince Albert Satellite Statio p0070 A74-15249 Battic Remote sensing of soil moisture with microwave The aliasing problems in two-dimensional sampled imagary --- lattice optimization for electro ontion display p0070 A74-16281 Application of remote sensing to study nearshore circulation --- in coastal waters of Virginia [NASA-CR-135827] p00 Survey of radio frequency technique in for tolodotecti p0002 A74-16988 of soil moisture Spacelab - Europe's participation in manned space flight Spectral survey of irrigated region crops and soils [NASA-CR-125195] D0004 N74-1 and its long-term aspects [DGLR PAPER 73-075] p0080 A74-17182 Application of multispectral remote sensing and spectral Multispectral scanning studies in the fields of land and reflectance natterns to soil survey research water use by a ground-aircraft-satellite measurement The applicability of remote sensing to the detaidentification, and monitoring of power transmission ight-of-ways within selected areas of the TVA region [NASA-CR-135868] p0015 N74-11212 [DGLR PAPER 73-098] p0070 A74-17199 Analysis of German earth resources technology interests proble Remote sensors and their application to oceanographic [DGLR PAPER 73-100] n0081 A74-17200 monitarina Problems in data management for earth monitoring Nasa remote sensing of sea ice in AIDJEX p0059 A74-17205 [DGLR PAPER 73-109] Marine applications of the US environmental satellite A design proposal for an experimental data acquisition and data processing system within the framework of earth program --- polar and geostationary sati observation of oceanographic parameters sources technology programs [DGLR PAPER 73-110] DOD59 A74-17206 Advanced scanners and imagi Moire patterns and two-dimensional aliasing in line scanner data acquisition systems p0060 A74-17486 arvations --- conferences [NASA-SP-335] p0012 A74-17524 Development and flight test of the Multichannel Ocean plor Sensor (MOCS) A review of remote sensing resi and environment managements tool Information from remote sensed data [NASA-CR-2311] 00060 A74 17525 Research programs in electro-optics and optical com-A computerised system for identifying changes in the rth's surface cover p0060 A74-17526 AD-766957 earth's surface cove Earth observations from space: Outlook for the geological Machine processing of remotely sensed date; Proceedings of the Conference, Purdue University, West Lafavette, In: October 15-18, 1973 p0060 A74-1754 ciencas NASA-TM-X-705191 p0060 A74-17543 An annotated bibliography of serial remote sensing in poose sensing data poose A74-17545 The role of computer networks in coastal engineering anatysis [AD-766720] The design and use of special purpose processors for EOS image data processi the machine processing of remote sed data [NASA-CR-132892] p0061 A74-17547 On multidisciplinary res Multitemporal geometric distortion correction utilizing the sensing to water reso [NASA-CR-1362B0] affine transformation p0061 A74-17550 A land use classification system for use with remote-ensor data p0012 A74-17551 Conferences on remote sensing and USA sensor data [FOA-3-C-3689-E1] Image interpretation for a multilevel land use classification

ERTS-1 aircraft support, 24-channel MSS CCT experiand land use classification results o0013 A74-17554

Redio-frequency radiometry as a remote sensing tech-nigue in maritime reconneissance and mariversciences in a p0075 N74-13154 CRC-TN-660 Abstracts from a study visit to Switzerland --- remote sensors in geophysics [FOA-2-C-2530-M7] o0075 N74-13161 note Sensing Center p0075 N74-13951 [NASA-CR-136529] An integrated study of earth resources in the state of California using remote sensing techniques --- planning and mananement of water resources p0053 N74-14008 [F74-10136] Applicability of Skylab remote sensis no for detection Applicativity of surface mining activities --- Ohio. West Virginia: and Pennsylvania [E74-10160] p0032 N74-14028 Proceedings of the Conference on Practicel Applications of Remote Sensing of Remote Sensing [NASA.CB-138316] n0083 N74-14068 Basic principles of remote se hiblio -- cicklography p0075 N74-14089 recteristics of remote sensing s p0075 N74-14070 Remote sensing and the urban environment: An o0018 N74-14071 impact analysis of the p0018 N74-14073 A land use and enviro Norfolk-Portsmouth SMSA ortolk-Portsmouth SMSA pool-Application of remote sensing in forestry p0008 N74-14075 Applications of remote sensing to agricult p0009 N74-14076 The application of remote sensing technology to the solution of problems in the management of resources in Indiana n0083 N74-14090 [NASA-CR-136470] Research on the application of sate , lite remote sensing local, state, regional, and national programs involved th resource management and environmental quality [NASA-CR-136477] n0083 N74-14093 Projection viewer for microscale serial photography --photointerpretation and photomapping device 00066 N74-14131 Toward RADSCAT measurements over the sea and their p0043 N74-14269 [NASA-CR-2328] A theory of microwave apparent temperature over the [NASA-CR-2329] n0076 N74-14270 Peformance evaluation of a passive system --- for remote sensing [NASA-TM-X-58109] micmwave imeging n0076 N74-14386 A technical review Snow survey from earth satellites. of methods p0055 N74-15078 [WMO-353] Air pollution measurements from D0019 N74-15347 [NASA.CO.2224] RESEARCH AND DEVELOPMENT including research NRL Progress Report, May 1973 in astronomy and oceanology [PB-223053/0] 00044 N74-14700 RESEARCH FACILITIES NRL Progress Report, May 1973 ---- including research in astronon w and oceanology [PB-223053/0] 00044 N74-14700 RESEARCH PROJECTS Stichting National Aerospace Laboratory, review for the year 1972 p0081 N74-10891 Abstracts from a study visit to Switzerland --- remote sensors in geophysics [FOA-2+C-2530-M7] p0075 N74-13181 International Decade of Ocean Exploration, January 1970 to July 1972 o0043 N74-14108 [PB-223331] RESERVOIRS ERTS-1 data user investigation of the use of ERTS reservoir management and operation p0049 N74-10348 [71.11144] from Slovish and New England re aarial ohotooraohy 00049 N74-11175 [E74-10054] Effects of construction and staged filling of reservoirs the environment and ecology ---- impoundments on in the environment and ecology Sangamon River, Illingis p0017 N74-14038 [E74-10168] ERTS-1 data user investigation of the use of ERTS p0074 N74-11290 negary in reservoir management and operation --- New England area [E74-10223] n0055 N74-16028 p0074 N74-11524 RESIDENTIAL AREAS Applications of ERTS imagery to investigating land use and natural resources --- agriculture, forests, and residential w York p0015 N74-11187 [E74-10072] RESOURCES MANAGEMENT -0041 N74-12202 Management and utilization of ramote sensing date: Proceedings of the Symposium, Sioux Falls, S. Dak., October 29-November 1, 1973 p0057 A74-14872 p0057 A74-14872 The development and implementation of orthophotogra-

00022 A74-17558

p0013 A74-17565

e selection problem p0061 A74-17566

p0070 A74-17567

p0062 A74-17568

00062 A74-17569

p0071 A74-17571

n0062 A74-17575

p0063 A74-17576

ole classification of

D0003 A74-17578

00038 A74-17857

Record. Volumes 1 c0071 A74-17976

p0071 A74-17986

p0071 A74-17987

p0081 A74-18266

nsing n0013 A74-18580

p0003 A74-18660

and ice watch in the p0013 A74-189D4

p0038 N74-10356

D0004 N74-10361

n0004 N74-11135

p0040 N74-11222

p0040 N74-11223

satellites for remote

n0040 N74-11257

0074 N74-11287

n0031 N74-12157

ing system definition study p0065 N74-13086

[NASA-CR-136264]

the application of remote

n0053 N74-13102

p0074 N74-13103

p0017 N74-13147

ng systems for earth

communications Conference Atlanta Ga

ion techniques applied to

a management tool by the Oregon State Forestry p0002 A74-14901 Department . agriculture p0002 A74-14905 Operational uses of satellite data in

Critical land resources inventory using ERTS data p0002 A74-14906

SUBJECT INDEX

Oceans, streams and water resources

The United States earth resources survey program and ERTS experiments benefit highlights [AIAA PAPER 74-249]

p0081 A74-18657 Application of ERTS-1 data to the protection and ement of New Jersey's coastal

[F74-10010] NO01A N74-11149 Relevance of ERTS to the State of Ohio --- management

and planning of state resources [E74-10024] N0028 N74.11160 Interdisciplinary applications and intermetations of ERTS data within the Susquehanna Rivar Basin (resource

ventory, land use, and pollurioni 1574.10061 00049 N74-11182

Satellite geological and geophysical remote sensing of Ineland [E74-10073] 00029 N74-11188

Evaluation of satellite imagery as an information service for investigating land use and natural resources (Skylab) [F74-10082] p0015 N74-11194

Application and evaluation of ERTS color composites for natural resources inventory --- hydrology, geomorphology, volcanology, geology, soils, and vegetation of Bolivia [E74-10085] 00/92 N74-1 n0092 N74-11196

An integrated study of earth resources in the State of California based on Skylab and supporting aircraft data ----Resource and environment management in northern and southern California and desert areas

00082 N74-12116 E74-10019 An integrated study of earth resources in the State of California based on ERTS-1 and supporting aircraft data

[F74-10026] p0082 N74-12124 Planning applications in east central Florida --- reso addining opplications in east central monus --- resources begement and planning, land use, and lake algal blooms inevend County from Skylab imagery

[F74-10064] p0051 N74-12131 ter--ruvorg p0051 N74-12131 An integrated study of earth resources in the State of Californis based on ERTS-1 and supporting sincará data, volume 1 --- water resources, crop identification, computer programming, land use, and vegetation [274-10065] p0015 N74-12132

An integrated study of earth resources in the State of California based on ERTS-1 and supporting aircraft data, volume 2 ··· river meandera, environmental changes, cligital processing, agriculture, education, and mapping sate effected

[E74-10066] p0015 N74-12133 Kansas environmental and resource study: A Great Plains

IE74-100911 00015 N74-12140 An integrated study of earth resources in the state of

Cellfornia using remote sensing techniques --- planning and management of water resources [E74-10136] o0053 N74-14006

Definition of earth resource policy and management p0082 N74-14007 problems in California User requirements for the application of remote sensing

In the planning and management of water resource system p0054 N74-14008

Remote sensing data as an aid to resource management In northern California --- water resources, land use, and wildlands p0054 N74-14009 wildlands

Environmental monitoring and assessment in southern California using remote sensing techniques --- water resources and land management planning p0017 N74-14012

An integrated study of earth resources in the state of Celifornia based on ERTS-1 and supporting aircraft data --- agriculture survey, water resource management, river meanders, environmental changes, soil mapping

p0008 N74-14041 [E74-10173] Timber resource information system --- timber identifica-

tion and inventory in Washington [674-10181] 00008 N74-14047 The application of remote sensing technology to the solution of problems in the management of resources in

[NASA-CR-138470] p0083 N74-14090

[NASA-CR-136470] p0083 N74-14090 Research on the application of satislite remote sensing to local, state, regional, and national programs involved with resource management and environmental quality [NASA-CR-136472] p0098 N74-14093 The comparative svaluation of ERTS-1 imagery for

resource inventory in fand use planning --- Orego

p0018 N74-15000 [E74-10196] Evaluation of satallite imagery as an information service

for investigating land use and natural resources (Skylab) --- wildlife and habitat management [E74-10237] p0019 N74-15042 Evaluation of ERTS-1 imagery in mapping and managing soil and range resources in the Sand Hills region of

Matronica RESPONSE TIME (COMPUTERS)
 Multiveriste interactive digital analysis system / MIDAS/
 A new fast multispectral recognition system
 p0071 A74-17580

RETINAL IMAGES Perception of displayed information p0059 A74-16276 RETROREELECTION

Hot spot determination --- solar reflection problem in aerial photographic survey of forests p0001 A74-12784 RETURN BEAM VIDICONS

High resolution multispectral can ALL FOTO =0067 A74-10110

8 8 poor movies of a bigh-resolution images p0059 A74-16266 Investigation of ERTS/RBV imagery for photomapping

of the United States The United States (74-10107) p0024 N74-13034 The cartographic application of ERTS/R6V imagery in [E74-10107]

The cartographic application or Errisymov imaging in polar regions --- Canada, Alaska, Antarctica [574-10108] p0024 N74-13035 The cartographic application of ERTS/RBV imagery in

F74-10182 00025 N74-14048 toman of the Subre - Boli

ivia region p0025 N74-15023 [E74-10216] RHODE ISLAND In situ spectroradiometric calibration of FREP imagene

graphy of Block Island Sound E74-10144 00042 N74-13070

In situ spectroradiometric calibration of EREP imagery and oceanography of Block Istand Sound [E74-10177] D075 N74-14044

RICE Plan for the uniform mapping of earth resources and environmental complexes from Skylab imagery --- natural

vegetation of Colorado Plateau and rice crops in Northern ry. California [\$74.10095] p0006 N74.12149

Plan for the uniform mapping of earth resources and environmental complexes from Skylab imageny --- vegeta-tion of Colorado Plateau and rice crops in California

[E74-10201] o0009 N74-15009 RIVER BASINS

Stream network analysis from orbital and suborbital negary, Colorado River Basin, Texas E74-10050 -0049 N74.11171

Monitor weather or Colorado River Basin er conditions for cloud seeding control

E74-10146 p0052 N74-13072 Analysis of snow cover distribution from aerophotography data over experimental mountain basin of Varcob River

p0053 N74-13348 A study of the applicability of weather radar in streamflow

forecasting [AD-767556] p0053 N74-13413 RIVERS

Remote sensing as an environmental too

DOD12 A74-16127 Celifornia coast nearshore processes study --- nearshore currents, estuarine flushing, season river discharges, and nearshore sediment dispersion [E74-10011]

p0050 N74-12113 Celifornia coast nearshore processes study --- nearshore currents, sediment transport, estuaries, and river dis-

[274-10079] p0051 N74-12138

River meander studies --- correlation between discharge spectra and river meander power spectra p0084 N74-14010

An integrated study of santh resources in the state of elifomis based on ERTS-1 and supporting elicraft data Califo agriculture survey, water resource management, river meanders, anvironmental changes, soli mepping [274-10173] p0008 N74-14041

ROCKET LAUNCHERS Small earth resource survey rockets p0087 \$74-11013

ROCKET SOUNDING

The earth resource Skylark - A progress report p0070 A74-17521

ROCKET-BORNE PHOTOGRAPHY The Skylark earth-observation platform p0070 A74-17520

linescan equipment escan equipment Digitised analysis of Skylark rockst imagary p0070 A74-17522

ROCKS The Great Basin investigation --- sedimentary and volcanic rock related to mineral deposit in White Pine

County, Neveda E74-10141 p0032 N74-13087

RUN TIME (COMPUTERS)

The computers --- Chinese pictograph character binary image processor design for high speed applications p0059 A74-14903

The use of the modified Cholesky decomposition in divergence and classification calculations 00082 A74-17888

RURAL AREAS

Study of recreational land and open space using Skylab imagery --- Oskland County, Michigan [E74-10210] p0019 N74-15018

S

SALINITY

Irrigation scheduling, freeza warning and soil salinity detecting --- starr and Cameron Counties, Texas [E74-10052] p0004 N74-11173 p0004 N74-11173 SAN EBANCISCO BAY (CA)

Urban land-use mapping by machine processing of ERTS-1 multispectrel data A San Francisco Bay Area example p0012 A74-17552 Application of real-time mass spectrometric techniques

SATELLITE-BORNE PHOTOGRAPHY

to environmental organic geochemistry. II - Organic matter in San Francisco Bay area water p00027 A74-17870

Cartographic evaluation of Skylab-A S-192 scanner lades -- Chesapeake Bay, San Francisco Bay, North and manes -South Dakets [£74-10157]

-0024 N74-14025

Principal sources and dispersal patterns of suspended particulate matter in nearshore surface waters of the nonheast Pacific Ocean --- California coastal waters p0043 N74-14050 E74-10186

SAND HILLS REGION (NE)

Evaluation of ERTS-1 imagery in manning and managing soil and range resources in the Sand Hills region of Nebraska (E74-10245)

00010 N74.15049 SANDS

A study of morphology, provenance, and movement of desert sand seas in Africe, Asia, and Australia [E74-10129] p0016 N74-13056

A study of morphology, provenance, and movement of depert sand seas in Africa. Asia, and Australia p0017 N74-14051 [F74-10187]

SATELLITE DESIGN

GEOS. ESRO's first geostationary satellite

-0072 A74.19902 SATELLITE OBSERVATION

Satellites - What can they offer hydrology --- remote sensor platforms or real time data relay stations pO047 A74-10339

Radiation temperatures of ground cover in the microwave and infrared ranges measured from the Cosmos-384 satellite 00067 A74-10779

Cloud parameters measured from the Cosmos-384 atoline D0037 A74-10780 entilietee

Eddles along a Gulf Stream boundary viewed from e ary high resolution radiometer a0037 A74-11400 very high resolution radiometer

The teledetection of terrestrial resources by satellites -indical aspects p0079 A74-12850 Juridical aspects

Space sensing of herm to the marine environment -amages in international law p0011 A74-12902 Damages in international law Remote sensing of atmospheric

turbidity variation by p0068 A74-13153 Detection of particulate air pollution olumes from major

point sources using ERTS-1 imagery p0011 A74-14019 Critical land resources inventory ng ERTS data มร์ 00002 A74-14908 Applications of ERTS-I data to la

ndscape change in p0012 A74-14907 Applications of ENIS-1 data to land starn Tennessee g Identification of soil associations in

South Dakota on ERTS 1 imagary p0002 A74-14908 Problems in data management for earth monitoring

missione DOLR PAPER 73-109 p0059 A74-17206

Synoptic observations at a global scate p0022 A74-17523

Machine processing of ERTS and ground truth data p0062 A74-17572 Asrospece remote sensing oceanography p0038 A74-17857 Espionage by satellites and intermitional order p0081 A74-18268

The United States earth resources survey program and

An its the scheme for determining sea surface tempera-tures, temperature profiles, and humidity profiles from satellite-measured infrared data p0038 A74-19032

High resolution multispectral camora system for FRTS

Satellites - What can they offer hydrology --- remote sensor platforms or real time data relay stations

Redar setellite eltimetry and ocean wave height estimap0037 A74-12197 Advanced solid state sensor system for remote sensing am satellite p0069 A74-14904

Microwave apectrometer on the Nimbus 5 satellite -Meteorological and geophysical data p0069 A74-19785 Application of kinematical geodesy for determining the

short wave length components of the gravity field by satellite gradiometry pOO23 N74-12107

Combined restitution of serial and satellite photographs r topographic mapping p0021 A74-10340

nsing rom apace Ocean current monitoring employing a naw satellite insing technique p0037 A74-13700

Centographic accuracy of E.R.T.S. images p0021 A74-14489

Combined resolution of p0021 A74 toute for topographic mapping p0021 A74 toute Recent advances in geologic applications of ramate p0027 A74 12803

p0081 A74-16857

p0067 A74-10110

p0047 A74-10338

00059 A74-14910

p0019 N74-15347

multispectral band p0021 A74-10338

A-25

ERTS experiments benefit highlights (AIAA PAPER 74-248)

SATELLITE TELEVISION

SATELLITE TRANSMISSION

SATELUTE-BORNE INSTRUMENTS

Remote sensore - Prospects and limited

gradiometry p Air pollution measurements from sate

[NASA-CR-2324] SATELLITE-BORNE PHOTOGRAPHY

Mapping from ERTS 1 imagery ----interpretation

4.8.8

tion

fram satellite

aansing technique

SATELLITE-BORNE RADAR

Iceland - Pretiminary results of geologic, hydrologic, oceanographic, and agricultural studies with ERTS-1 tudies with ERTS-1 p0080 A74-14874 imager An ERTS-1 study of the land use and geophysical character of the Great Salt Lake area p0047 A74-14875 Analyses and applications of multiple cycles of ERTS-1 imagery over County of Los Angeles - Assessment of data for urban development and regional planning p0011 A74-14877 utility Use of satellite data for mapping snow cover in the restern United States p0047 A74-14882 western United States Some digital techniques for enhancing ERTS imagery Spectral geological contant of ERTS-1 imagery over a netty of neof-sized terrates in the second seco variety of geological terranes in New York State p0027 A74-14891 Spectral ratio imaging methods for sensing from aircraft and satellites p0027 A74-14893 Combining human and computer interpretation capabili-es to analyze ERTS imagery p0058 A74-14898 ties to analyze ERTS imagery Image processing and enhancem ent applied to ERTS nhotog raphs - A case study of the Bay of Carpentana p0058 A74-14899 Operational uses of satellite data in agriculture p0002 A74-14905 Remote sensing at the Marine Sc ciences Directorate p0038 A74-16242 /Pacific Region/ ERTS Quicklook system at PASS --- display and recording equipment at Prince Albert Satellite Station p0070 A74-16249 p0022 A74-16265 EROS cartographic progress Classification of multispectral ERTS images --- in computer compatible magnetic tape format p0059 A74-17226 Film/chamistry selection for the earth resources technology satellite /ERTS/ ground data handli dling system pDC60 A74-17243 The earth resources technology satellite - Photographic cility quality control program p0070 A74-17244 facility quality control program A computerised system for identifying changes in the pO060 A74-17526 earth's surface cove Combining human and computer interpretation cap ties to analyze ERTS imagery pOG60 A74-17546 Land use classification of Marion County. Indiana by spectrel analysis of digitized satellite data p0012 A74-17553 A computer recognition of bridges, islands, rivers and lakes from satellite pictures p0013 A74-17555 Application of ERTS-1 imagery in geology and hydrology to selected test sites in Iran [AIAA PAPER 74-251] p0028 A74-18659 Textural features for image classification p0063 A74-19081 Land classification of the Lake Dakota Plain in South Dakota with remote sensing methods [NASA-CR-135841] p0013 N74-10357 Skana from an altitude of 900 kilometers --- ERTS 1 nagery [NASA-TT-F-15201] p0064 N74-11215 Meteorological data. Volume 139, no. 1: The European climatology 1973. Weather satellite data from the Barlin zone of reception, part 1 p0055 N74-15324 SATELLITE-BORNE RADAR ELLITE-BORNE RADAN Satellite radar altimetry - Application to geodesy p0021 A74-12787 SAUDI ARABIA Testing feasibility of detecting potential locust breeding sites by satellite --- Red Sea coast of Saudia Arabia 10193 p0009 N74-14997 SCALE (RATIO) Combined restitution of aerial and satellite photo p0021 A74-10340 for topographic mapping SCANNERS Operational products from ITOS scanning radiomater dat [NOAA-TM-NESS-52] n0072 N74-10813 Advanced scanners and imaging systems for earth observations --- conferences p0074 N74-11287 [NASA-SP-335] SCATTERING A cloud physics investigation utilizing Skylab data --oxygen and carbon dioxide transmittances, cloud models, and scattering calculations [E74-10155] n0065 N74-14023 SCATTEROMETERS A joint meteorological, oceanographic and sensor avalua-tion program for experiment \$193 on Skylab p0074 N74-13068 [E74-10142] Toward RADSCAT measurements over the sea and their metetion [NASA-CR-2328] p0043 N74-14269 A theory of microwave apparent temperature over the [NASA-CR-2329] p0076 N74-14270 A joint meteorological, oceanograph ic and sensor evaluation program for experiment S193 on Skylab [E74-10233] p0076 p0076 N74-15038 SEA ICE Remote sensing system for the oil and ice watch in the Baltic p0013 A74-18904 Nasa remote sensing of sea ice in AIDJFX p0040 N74-11223 Sea ice reconnaissance with the radar p0040 N74-11224

Polar sea ice observations by means of microwave p0042 N74-13090 [NASA-TM-X-70529]

- Arctic ice dynamics joint experiment, AIDJEX bulletin [PB-223387/2GA] p0043 N74-14106 Applicability of ERTS to Antarctic iceberg resources ... harvesting sea ice for fresh water
- 1E74-1019B p0044 N74-15006 Applicability of ERTS for surveying Antarctic iceberg p0044 N74-15008

[E74-10200]

SEA OF JAPAN Marine meteorological buoys of the Japan Meteorologic n0073 N74-11239

SFA ROUGHNESS

- The elevation, slope, and curvature spectra of a wind roughened sea surface [NA5A-CB-7247] n0045 N74-15068
- SEA STATES
- Redar imagery of oil slicks n0011 A74-10579 An iterative scheme for determining sea surface tempera-tures, temperature profiles, and humidity profiles from poosa A74-19032 satellite measured infrared data Remote sensing of ocean currents ---detection of current boundary in Gulf of Mexico through changes in sea state
- p0039 N74-11160 [E74-10025] Effect of sea state on brightness temperat
- [AD-765996] D0041 N74-11282 SEA WATER
- A new method for the study of magnetic anomalies the isea shore' type p0038 A74-173 p0038 A74-17342 Sea, ice and surface water circulation, Alaskan continental
- [E74-10118] p0041 N74-13045 of ocean color changes from high altitudes X-70559] p0046 N74-15061 Detection [NASA-TM-X-70559] SEAS
- Toward RADSCAT measurements over the sea and their interpretation [NASA-CR-2328]
- n0043 N74-14269 SEAWEEDS
- Skylab short-lived event alert program --- volcanic aruptions, forest fires, forest infestation, earthquakes, floods, weed infestation p0032 N74-14015 [E74-10147]
- SEDIMENT TRANSPORT California coast nearshore processes study nearshore
- currents, estuarine flushing, season river discharges, and nearshore sediment dispersion [E74-10011] o0050 N74-12113
- Arctic and subarctic environmental analyses utilizing ERTS-1 imagery --- permatrost sediment transport, snow cover, ice conditions, and water runoff in Alaska [E74-10017] p0050 N74-12114
- Dynamics of suspanded sediment plumes in Lake Ontario
- [E74-10038] p0051 N74-12126 California coast nearshore processes study --- nearshore currents, sediment transport, estueries, and river dis-
- [E74-10079] p0051 N74-12138 Arctic and subarctic environmental analyses utilizi ERTS-1 imagery --- sediment transport, ice mapping, wa ng, water runoff, permafrost areas in Arctic regions of Alaska
- p0054 N74-14034 [E74-10166] Principal sources and dispersal patterns of suspende particulate matter in nearshore surface waters of the northeast Pacific Ocean --- California coastal waters [E74-10186] p0043 N74-14050
- [E74-10186] Evaluation of submarine strain-gage systems for monitor-ing coastal sediment migration [NASA-CR-132366] p0043 N74-14081
- SEDIMENTARY ROCKS
- Detection and delineation of faults by surface resistivity easurements: Gas Hills region, Fremont and Natrona Counties, Wyo. p0035 N74-15057 [BM-RI-7824]
- SEDIMENTS To relate chlorophyll and suspended sediment content
- in the lower Chesepeake Bay to ERTS-1 imagery p0049 N74-11156 [E74-10021]
- Investigation to relate the chlorophyll and suspanded sediment content in the waters of the lower Chesapeake Bay to ERTS-1 imagery [E74-10067] p0050 N74-11184 p0050 N74-11184
- SEISMOLOGY Evaluation of feasibility of mapping seismically active
- fautts in Alaska p0029 N74-11166 [E74-10045]
- Evaluation of feasibility of mapping seismically active faults in Alaska
- [E74-10116] p0032 N74-13043 Seismically active structural lineaments in south-central Alaska as see [E74-10194] en on ERTS-1 imagery p0033 N74-14998
- SENSITIVITY of infrared
- Review of operational applications p0075 N74-14074 multispectral scanners SHIPS
- Application of SLAR for manitoring Great Lakes total cover --- for winter ship nevigation

SIDE-LOOKING RADAR A multisensor system for airborne surveillance of pill p0011 A74-12764 pollution

- Application of SLAR for monitoring Great Lakas total e cover p0048 A74-17808 ice cover Application of SLAR for monitoring Great Lakes total
- ice cover --- for winter ship navigation [NASA-TM-X-71473] o0039 N74-10380 Base plant correlator --- with capability of processing phase histories of side-looking interferometric cohorent
- [AD-759512] o0072 N74-10405 Application of thermal imagery to the development of a
- Great Lakes ice information system --- infrared and SLAR imagery of fresh water ice thirmness. [NASA-TM-X-71478] 00050 N74-11205
- SIERRA NEVADA MOUNTAINS (CA) Adaptation of computer programming to output form of altimeter data --- Sierre Nevada and Grand Canyon
- regions [E74-10087] o0064 N74-11198
- Evaluation of ERTS data for certain hydrological uses Sierra Nevada Mountains and Lake Ontario
- E74-10088 p0050 N74-11199 A reconnaissa space sensing investigation of crustal
- structure for a strip from the eastern Sierra Nevada to the rado Plateau E74-10018 p0030 N74-12115
- A reconnaissance space sensing investigation of crustal structure for a strip from the aastem Sierra Nevada to the Colorado Plateau
- E74-10207 o0034 N74-15015 SIGNAL ANALYSIS
- SADE A remote sensing system p0069 A74-14896 SIGNAL ENCODING
- Information preserving coding for multispectral data p0062 A74-17573
- SIGNAL PROCESSING
- Investigation of techniques for correction ERTS data for solar and atmospheric effects [NASA-CR-132860] p0063 N74-10380
- SIGNAL TO NOISE RATIOS
 - High resolution multispectral camera system for ERTS A & B 00067 A74-10110 p0067 A74-10110
- SIGNATURE ANALYSIS
 - Iterative techniques to estimate signature vectors for mixture processing of multispectral data
 - p0062 A74-17570
 - Fast automated analysis and classification of color picturas by signature and pattern recognition using 6 color scanner p0062 A74-17574
- SIZE DETERMINATION
- Estimation of proportions of objects and determination of training sample-size in a remote sensing application p0071 A74-17577
- SKUA ROCKET VEHICLES
- Small earth resource survey rockets p0087 A74-11013 SKYLAB PROGRAM
- Mission planning aspects of Skylab Earth Resources
- [AIAA PAPER 73-619] p0079 A74-13202
- Use of Space Shuttle for earth resource mapp p0079 A74-14110 inventory and evaluation
- Skylab's photographic workhorse --- Date Acquisition amera system p0070 A74-15800 Camara system
- Oceanic gamefish/ Skylab project field operating plan for operations 4, 5 August --- in Gulf of Maxico [NASA-CR-136032] p003 p003B N74-10352
- ATM C and D panel/EREP cooling system contamination -- on Skylab
- [NASA-TM-X-64788] p0072 N74-10792
- A proof of concept test of a method for determining ind and pressure fields in the plenetary boundary layer and measuring weve height over the ocean by means of
- a combination radar-passive microwave-altimator on 00039 N74-11221 Skylab
- SKYLARK ROCKET VEHICLE
 - The Skylerk earth-observation platform pron --- carnora end p0070 A74-17520 linescan equipment The earth resource Skylark - A progress rep
 - D0070 A74-17521 Digitised analysis of Skylark rocket imagery
- p0070 A74 17522 SNOW

Break-up characteristics of the Chana River watershod. central Alaska

- p0054 N74-14019 [E74-10151] SNOW COVER
- satellite data for mapping snow cover in the p0047 A74 14882 western United States
- Snow and ice depth measurements by high range solution radar p0048 A74 16247 resolution radar
- Application of ERTS-1 imagery to the study of caribou mants and winter dispersal in relation to prevailing cover --- in Alaska
- p0004 N74-10347 [E73-11087]
- Microwave signatures of snow and fresh water ice [NASA-TM-X-70515] p0049 N74-10381 Evaluate ERTS imagery for mapping and detection of
- changes of snowcover on land and on glaciers --- Weshing-ton, Aleska, and British Columbia [E74-10002] p0049 N74-11143

A-26

Arctic and subarctic environmental analyses utilizing ERTS-1 imagery --- snow cover, permafrost, vegetation. and ice mapping in Alaska [E74-10005]

-0049 N74-11148 Facilitating the exploitation of ERTS-1 imagery using snow enhancement techniques --- geological fault maps of Massachusetts and Connecticut

[F74-10080] 50030 N74-12192 Correlation signatures of wet soils and snews --- algorithm evelopment and computer programming

INASA-CH-124004] p0064 N74-11214 Arctic and subarctic environmental analyses utilizing ERTS-1 imagery --- permafrost sediment transport, enow cover, ice conditions, and water runoff in Alaska

[574.10017] p0050 N74-12114 Evaluate ERTS imagery for mapping and detection of changes of snowcover on land and on glaciers --- Washing-ton, Alaska, British Columbia, and U.S.S.R.

p0051 N74-12125 [\$74.10037] Application of ERTS-1 imagery to the study of caribou overnants and winter dispersal in relation to prevailing owcover [E74.10120] 00007 N74-13047

Evaluation of glacier mass balance by observing variations in transient snowline positions --- Jostedalsbreen ice cap.

[E74.10128] p0052 N74-13055 Analysis of some cover distribution from aerophotography

date over experimental mountain basin of Verzob Ri p0053 N74-13348

p0053 N74-13348 Study to develop improved spacecraft snow survey methods using Skyleb/EREP date [E74-10153] m0664 N74-14021 p0054 N74-14021

Relationship between snow cover and discharge and water quality of watersheds, Ardennes (Belgium) [E74-10158]

74-10158] po054 N74-14026 Facilitating the exploitation of ERTS imagery using snow enhancement techniques --- geological mapping of New nd test area Englar

[E74-10180] n0024 N74-14046 Show survey from earth satellites. A technical review of methods

[WMO. 252] -0055 N74-15079 Meteorological data. Volume 139, no. 1: The European climatology 1973. Weather satellite data from the Berlin p0055 N74-15324

zone of reception, part 1 Remote sensing and the urban environment: sessment of usefulness p0018 N74-1 p0018 N74-14071

SOU EROSION

Application of ERTS-1 imagery to detecting and mapping modern erosion features, and to monitoring erosional

changes, in southern Arizona [E74-10074] p0029 N74-11189 BOIL MAPPING

Identification of soil associations in South Dakota n South Dakota on p0002 A74-14908 ERTS 1 imagery A review of remote sensing research

id environment managements tool p0012 A74-17524 Mapping soil associations using ERTS MSS data p0002 A74-17560

Analysis of remotely sensed data for detecting spil limitations

mitations p0003 A74-17561 Interpretation of soils ··· serial color imagery data aduction p0003 A74-18581 metuction plication of multispectral remote sensing and spectral

reflectance patterns to soil survey research p0004 N74-11135 Application of remote sensing in the study of vegetation

and soils in Idaho [E74-10016] n0004 N74-11154 Application of ERTS-1 imagery to detecting and mapping

modern erosion features, and to monitoring erosional is, in southern Arizona change p0029 N74-11189 [E74-10074]

Correlation signatures of wet soils and snows --- algorithm evelopment and computer programming p0064 N74-11214

[NASA-CR. 124004] An integrated study of earth resources in the State of California based on ERTS-1 and supporting aircraft data

[E74-10036] . p0082 N74-12124 A study of the utilization of ERTS-1 data from the Wabash River Basin --- soil mapping, crop identification, water resources

[F74-10125] p0007 N74-13052 Detection of moisture and moisture related phenomer from Skylab: Investigations in progress SL2 and SL3 radar and passive L-band radiometer measurements of

Texa [274-10126] p0074 N74-13053 Remote sensing in lows agriculture identification, and soil mapping ···· land use, crop

[E74-10167] p0008 N74-14035 An integrated study of earth resources in the state of California based on ERTS-1 and supporting aircraft data

[E74-10173] Evaluation of EATS-1 imagery in ma nd managing onidae soil and range resources in the Sand Hills region of

Nebraska [E74-10245] p0010 N74-15049

Moisture dependency of rader backscatter from irrigated and non-irrigated fields at 400 MHz and 13 p0002 A74-1748B

Remote sensing of soil maisture with microwave radiometers

Detection of moisture and moisture related phenomena -- Texas [F74-10077] 00005 N74-11193

Correlation signatures of wet soils and snows --- elgorithm development and computer programming [NASA-CR-124004] p0064 N74-11214 DOGA N74.11214

Detection of moisture and moisture related phen from Skylab: Investigations in progress SL2 and SL3 ----rader and passive L-band radiometer measurements of

[E74.10126] -0074 N74.12053 Detecti in of moisture and moisture related phenomena from Sixish --- correlation of S-194 antenna temperature and soil moisture content measurements for Kansas and Texas

[E74-10188] n0008 N74-14052 SOIL SCIENCE

Survey of radio frequency techniques for teledetection of eoil moisture p0002 A74-16988 Irrigation scheduling, freeze warning and soil salinity detecting --- starr and Cameron Countias, Texas 00002 A74-16989

[E74-10052] p0004 N74-11173 Detection of moisture and moisture related obenomena

from Skylab -[E74-10077] --- Texas p0005 N74-11191

Use of multispectral systems to identify from remotely sensed data the physical and thermal characteristics of plants and soil --- Rio Grande Valley, Texas p0005 N74-12122 E74-10034

Detection of moisture and moisture related phenomena from Skylab: Investigations in progress SL2 and SL3 ---radar and passive L-band radiometer measurements of Texas

p0074 N74-13053 [E74-10126] The applicability of ERTS-1 data covering the major landforms of Kenya --- landforms, vegetation, soils,

fonests [674.10124] 00032 N74.13061

SOLIS Reflectance of vegetation, soil, and water --- in Hidalgo

County. Texas [E74-10044] p0004 N74-11165 Determination of spacies --- spectral signatures for minant Arizone desert scrub plant species and soil surface

backgrounds [E74-10089] 00005 N74-11200 SOLAR ACTIVITY FFFECTS

Meteorology and hydrology no. 9, 1973 [JPRS-60787] p0055 N74-15338 SOLAR RADIATION

noticity variation by Remote sensing of atmospheric turb netollito

SOLAR SIMULATION

Space Simulation, 7th --- facilities and testing techni--[NASA.SP.336] 00081 N74-10232

SOLID STATE DEVICES

Advanced solid state sensor system (n0069 A74-14904 from satellite Solid state high resolution multi-spectral imager CCD

test obase [NASA-CR-132833] 0072 N74-10418

SOURS Solid weste and remote sensing -- waste discosal

planning via high altitude photographic data interpretation p0013 A74-18576 SOMALIA

Mapping of the major structures of the African rift

system [E74-10015] 00028 N74-11153 SONAR

Marine Physical Laboratory deep tow instrumentation [AD-766477]

DO042 N74-13113 SOUTH AMERICA

Evaluation of ERTS-1 data applications to geologic apping, structural analysis and mineral resource of South America with special emphasis on the Ander Mountain region [E74-10075] p0030 N74-11190

SOUTH CAROLINA

ERTS-1 data user investigation of wetlands ecology South Carolina and Georgia (E74-10003) p0049 N74-11144

SOUTH DAKOTA Identification of soil associations in South Dakota on

D0002 A74-14908 ERTS 1 imagery Inventory of forest and rangeland resources, including

n0004 N74-10349 [F73.11166] Land classification of the Lake Dakota Plain in South

Dakota with remote sensing methods [NASA-CR-135841] p0013 N74-10357 Crop identification and acreage ient utilizina ERTS imagery --- Idaho, South Dakota, Kansas, and

p0006 N74-12134

[E74-10070]

Inventory of forest and rangeland resources, including forest stress --- Black Hills, Manitou, Colorado, and Atlanta st sites

D0007 N74-13050 [E74-10123] Inventory of forest and rangeland and detection of forest stress Menitou Colorado Atlanta Georgia and Black

test sites p0007 N74-13054 [E74-10127] Cartographic evaluation of Skylab-A S-192 scanner images --- Chesapeake Bay, San Francisco Bay, North and

00024 N74-14025 [F74-10157] Inventory of forest and rangeland resources, including

forest stress --- Georgia, Colorado, and Black Hills test [E74-10161] DOODS N74-14029

SOUTHERN CALIFORNIA Analysea and applications of multiple cycles of ERTS-1 imagery over County of Los Angeles - Assessment of data

utility for urban development and regional planning n0011 474-14877 Fault tectonics and earthquake hazards in the Peninsular

Ranges, south [E74-10042] southern California p0029 N74-11163

Evaluation of remote sensing in control of pink bollworm in cotton --- Southern California desarts (E74-10026) p0005 N74-12117

Remote sensing geophysics from Skylab --- MSS data thern California and Nevada

p0031 N74-13027 [F74-10100] The application of Skylab imagery to analysis of fault tectonics and earthquake hazards in the Peninsular Ranges,

thern California c0032 N74-13041 [E74-10114]

Environmental monitoring and asses sment in south California using remote sensing techniques --- water resources and land management planning

DO017 N74-14012 Fault tectonics and earthquake hazards in the Peninsular

southern Celifornia [E74-10179] n0032 N74-14045

Remote sensing geophysics from Skylab --- Southern California and Nevada n0034 N74-15031 [F74-10226]

SOUTHERN HEMISPHERE

THERN HEMISPHERE The Eole experiment --- balloon tracking to determine time atmospheric circulation p0040 N74-11258 merine streambanc circulation

Atmospheric measurements over using superpressure balloons the tropical oceans p0041 N74-11263 Meteorology and hydrology no. 9, 1973 [JPRS-60787] p00

n0055 N74-15338 SPACE ENVIRONMENT SIMULATION

Space Simulation, 7th --- facilities and testing tech-

[NASA-SP-336] p0081 N74-10232

SPACE LABORATORIES

The space shuttle peyload planning working groups. Volume 8: Earth and ocean physics [NASA-TM-X-69450] p0046 N74-15525

n0046 N74-15525 SPACE LAW

The teledetection of terrestrial resources by satellite

The space shuttle payload planning working groups. Volume 8: Earth and ocean physics [NASA-TM-X-69460] p0046 N74-15525

The second fifteen years in space; Proceedings of the eventh Goddard Memorial Symposium, Washington, D.C.,

Climatology and the space program --- atmospheric parameters effects on space vehicles design and mission analysis pO081 A74-17858

Space Shuttle payloads: Proceedings of the Symposium, Washington, D.C., December 27, 28, 1972

Use of Space Shuttle for earth resource mapping, p0079 A74-14110

Future national space efforts --- technology utilization p0080 A74-14466

Review of European space projects after 1980 p0080 A74-14472

Spacelab - Europe's participation in manned space flight

An international outlook of the second fifteen years

Unsupervised classification techn

of a data and information system

and its long-term aspects [DGLR PAPER 73-075]

Research and applications modules /RAM/ --- for spa

An international outlook of the seco

p0079 A74-12807

D0079 A74-12850

D0080 A74-17182

n0079 474-14463

p0080 A74-14473

p0079 474-14102

00068 A74-14119

p0080 A74-14473

ques as components

p0058 A74-14887

p0080 A74-17182 A-27

rticipation in manned space flight

Possibility of technical control over resource surveying from soace

Juridical aspects

SPACE MISSIONS

SPACE PROGRAMS

March 8 9 1973

SPACE SHUTTLES

shuttle program

space

inventory and evaluation

Elevent

space

SPACE MANUFACTURING

Spacelab · Europe's pa

and its long-term aspects [DGLR PAPER 73-075]

The space shuttle payload planning working groups. Volume 8: Earth and ocean physics [NASA-TM-X-89460] p0046 N74-16525

SPACEBORNE PHOTOGRAPHY The applications of remote sensing to hydrology --

Watershed simulation model for streamflow forecasti p0047 A74-12183 Brightness mans of the earth plotted from Zond internian

etary probe photographic data p0021 A74-12579 Multichannel image enervisis system --- for spaceborne and aarial photography of earth surface ... p0057 A74-12778

The determination of bright and spacial characteristics of the earth and the planets from space photographs by the methods of the optical correlation pQ068 A74-12866 Skylab's photographic workhorse --- Data Acquisition

p0070 A74-15800 Camera system Camera system p0070 A74-15800 An analog reception of the SSCC pictures --- description of ATS 1 spin scan cloud camera system D0073 N74-11259

Skyleb A proposal aerotriangulation with very small scale photography [F74-10191]

n0025 N74-14055 Possibility of mapping the ice situation on large lakes by photographs from artificial earth satellites

D0076 N74-15343 SPACECRAFT CONTAMINATION

Space Simulation, 7th --- facilities and testing tech-

[NASA-SP-336]	p0081	N74-10232
SPACECRAFT INSTRUMENTS		
Research and applications modules	/RAM/	···· for space
shuttle program	n006B	A74-14119

EDS mapping accuracy study [NASA-CR-132820] n0072 1074-10354 SPACECRAFT MODILIES

Research and applications modules /RAM/ --- for space nutile program ______ p0058 A74-14119 shuttle program SPACECRAFT PERFORMANCE ERTS-1 flight evaluation report, 23 April - 23 July

n0083 N74-15073 [NASA-CR-136617] **GRACELAR**

Review of European space projects after 1980 p0080 A74-14472

pooperation pooper Unsupervised classification technic of a data and information system Specelab · Europa's participation in manned space flight ects

and its long-term espects [DGLR PAPER 73-075] p0080 474-17182 SPATIAL FILTERING

n0061 A74-17548 Techniques for image registration Comparative evaluation of spatial features in automatic land use classification from photoersphic imagery 00013 A74-17554

SPECTRAL CORRELATION The determination of bright and special characteristics of the serth and the planets from spece photographs by the methods of the optical correlation p0058 A74-12866 SPECTRAL RECONNAISSANCE

Spectral survey of irrigeted region crop [NASA-CR-125196] of بالمم امم 00004 N74-10361

- SPECTRAL REFLECTANCE Plant size, lasf structure, spectra, and chlorophyll content
- of normal and chlorotic sorghum plants and correlations with density readings from aerial, infrared color, positive 00001 A74-14481 film transcarencies
- Airborne spectroscopic measurement over water p0048 A74-18245 Multispectral econoing systems and their optential application to earth resource surveys: Volume 8: P

00072 N74-10385 [FRI / R-248] Application of multispectral remote sensing and spectral

reflectance patterns to soil survey research p0004 N74-11135

Reflectance of vegetation, soil, and water --- in Hidalgo County, Taxas p0004 N74-11165 [E74-10044]

A study to explore the use of remote sensing to determine native arid plant distribution --- spectral reflectance measurements

[E74-10099] 00006 N74-13026 Experimental evaluation of atmospheric effects on radiometric measurement using the EREP of Skylab ... multispectral reflectance properties of earth surface E74-10139 p0074 N74-13085

- SPECTRAL RESOLUTION The need for more information and less data 00058 A74-14902 ramote sensors Evaluation of ERTS-1 image sensor spatial resolution in graphic form
- [E74-10000] p0072 N74-11147 SPECTRAL SIGNATURES
- -- vidicon spectral p0067 A74-12757 Multi-spectral imaging sensor --signature system
- Spectral ratio imaging methods for geological remote ensing from aircraft and satellites p0027 A74-14893 sensing from aircraft and satellites Automated thematic mapping and change detection of RTS-1 images p0022 A74-14897 ERTS-1 images Mapping of subsurface natural reso urces using peeudo-p0027 A74-17988 noise electromagnetic signals
- Microweve signatures of snow and [NASA-TM-X-70515] fresh water ice p0049 N74-10381

A-28

Determination of species --- spectral signatures for

dominant Arizona desert scrub plant species and soil surface hackarounds [F74.10089] p0005 N74-11200

A study to explore the use of orbital remote sensing to stermine native arid plant distribution --- Arizona

(074.10111] 0006 N74-13038 Multispectral signatures in relation to pround control signature using nasted sampling approach --- selected California sites

[274.10189]

00075 N74-14053

- SPECTRORADIOMETERS Getting it together - Multispectral imager data and the ser community p0057 A74-12777 user community
- Development and flight test of the Multichannel Ocean Color Sensor (MOCS) [NASA-CR-2311] p0074 N74-11290
- In situ spectroradiometric calibration of EREP imagary and oceanography of Block Island Sound --- surface rock structures of Arizona [E74-10071] 00041 N74-12135
- In situ spectroradiometric calibration of EREP imagery and oceanography of Block Island Sound [E74-10144] 0042 N74-13070
- In situ spectroradiometric calibration of EREP imageny and oceanography of Block Island Sound [E74-10177] D0075 N74-14044

SPECTROSCOPIC ANALYSIS

- Airborne spectroscopic measurement over water 00048 A74-16245
- SPECTRUM ANALYSIS Land use classification of Marion County, Indiana by spectral analysis of digitized satellite date p0012 A74-17553
- Iterative techniques to estimate signature vectors for mixture processing of multispectral data
- p0062 A74-17570 Imp-absorption band analysis for the discrimination of
- es --- Nevada n0031 N74-13023 [F74-10096]
- Photographic spectrophotometry and collection of data from a discharge of oil on water [ROA-2-C-2508-E1] p0017 N74-13159 Multispectral signatures in relation to ground co
- signature using nested sampling approach --- selected atifornia site [E74-10189] n0075 N74-14053
- SPHERICAL WAVES Remote wind profile measurement at or using a spectral density approach p0 00071 A74-17571
- RINGS (WATER) 81 Location of flowing artesian wells and natural springs using thermal infrared imagery p0047 A74-14881
- STATISTICAL ANALYSIS Evaluation of digital correction techniques for ERTS images [E74-10022] D0083 N74-11157
- STATISTICAL WEATHER FORECASTING
- Statistical estimation of precipitable wa water vanor radiation measurements _ p0047 A74-11335 STEREOPHOTOGRAPHY
- Characteristics of holographic stere pmodals p0068 A74-14478
- STERFORCOPY Experiments in the office decoding of serial photographs In combination with starooscopic relief drawing for the production of maps in a scale of 1:25,000
- 00022 A74-19097 STORMS (METEOROLOGY)
- Studies of images of short-lived events using ERTS data -- forest fires, oil spills, vegetation damage, veicenology, storm ridges, earthquakes, and floods [E74-10081] n0082 N74-11193
- Studies of images of short-lived events using ERTS data --- forest fires, oil spills, vegetation damage, volcances, storm ridges, earthquakes, and floods [E74-10192] p0033 N74-14056
- STRAIN GAGES
- Evaluation of submarine strain-gage systems for monitoring coastal sediment migration [NASA-CR-132366] p0043 N74-14081
- STRATOSPHERE Atmospheric measurements over the tropical oceans
- p0041 N74-11283 using superpressure balloons Quantitative determination of stratospheric serosol [F74.10163] n0075 N74-14031
- STRATOSPHERE RADIATION
- Determination of stratospheric temperature and height gradients from Nimbus 3 radiation data p0067 A74-11338
- STREAMA Stream network enalysis from orbital and suborbital
- imagery, Colorado River Basin, Texas [E74-10050] p0049 N74-11171 A study of the applicability of weather radar in streamfic
- forecasting [AD-767556] p0053 N74-13413
- BTRIP MINING Applicability of Skylab remote sensing for detection and monitoring of surface mining activities --- Ohio, West Virginia, and Pennaylvania
- [E74-10160] p0032 N74-14028 Strip-mined watenahed hydrologic data acquisition study p0032 N74-14028 --- remote infrered aerial photography IP8-223558/8GAI
- p0055 N74-14105

STRUCTURAL BASINS Numerical classification procedures in fluvial geomorphot-n0048 A74-17582

STRUCTURAL PROPERTIES (GEOLOGY)

- ERTS-1 imagery use in reconnaissance prospecting: Evaluation of the commercial utility of ERTS-1 imagery in etructural reconnaissance for minerals and cetralaum interpretation of Colorado region [E74-10007] D002B N74-11148
- Mapping of the major structures of the African rith
- p0028 N74-11163 [F74-10015] Recognition of the geologic framework of porphyry copper aposits on ERTS-1 imageny

p0029 N74-11177 [E74 10068] Evaluation of ERTS-1 data applications to geologic

- mapping, structural analysis and mineral resource inventory South America with special emphasis on the Ander Mountain region [E74-10075] =0030 N74-1119a
- Facilitating the exploitation of ERTS-1 imagery using snow enhancement techniques --- geological fault maps Messechusetts and Connecticut
- p0030 N74-11192 [F74-10080] Geological study in the southern part of Medagescar 724-100901 p0030 N74-11201 [E74-10090]
- Genlonic analysis and evaluation of ERTS-A importy for e State of New Mexico
- -0030 N74-12111 [E74-10008] A reconnaissance space sensing investigation of crustel structure for a strip from the eastern Sierra Nevada to the Colorado Pinteru
- 1274-10018 F74-10018 p0030 N74-12115 An evaluation of the suitability of ERTS data for the oses of petroleum exploration --- geological structures
- of Oklah [524.10020] 20030 N74-12119
- [E74-10029] p0030 N/4-12119 In situ spectroradiometric calibration of EREP imagery and oceanography of Block Island Sound --- surface rock structures of Arizona
- Utilizing ERTS-1 imagery for tectonic analysis through study of the Bighorn Mountains Region [E74-10122]
- Structural investigations in the Massif-central, France ---
- E74-10135 Geologic analysis and evaluation of ERTS-A imagery for te state of New Mexico
- p0032 N74-14027 E74-10169 Stellite geological and geophysical remote sensing of Iceland. Vetnajoekull area, Iceland: New volcanic and structural features on ERTS-1 imagery
- D0033 N74-14995 [F74.101R4]
- Fault pattern at the northern end of the Death Valley -mace Creek fault zone. California and Nevada p0033 N74-15013 [F74-10206]
- Pehranagat Shear System, Lincoln County, Nevada [E74-10206] 00034 N74-15014
- A reconnaissance space sensing investigation of crustal structure for a strip from the eastern Sierra Nevada to the Calorado Plateau [F74.10207] n0034 N74-15015
- Regional geology subprogram: Geological Interpretation of ERTS imagery of the occidental region of Bolivia
- p0034 N74-15024 [E74-10217] Geologic and mineral and water resources in in western Colorado, using Skylab EREP date rces investigations
- n0034 N74-15029 [E74-10224] Recognition of the geologic framework of porphyry deposits on ERTS-1 imagery --- copper/molybdenum

Evaluation of data utility for earth eciences from metho

Evaluation of data utility for earth sciences from methodi-cal point of view -- geomorphology. Elimatology, structurel geology, cloud formations, tectonics [274-10249] p0035 N74-15050 FNUCTURAL VIERATION

Mapping of the major structures of the African rift

The systems structure and the evaluation of future trands in a study of sulfur as an environmental pollutan

Stichting National Aerospace Laboratory, review for the year 1972 p0081 N74-10691

Evaluation of ERTS data for certain oceanographic up

unpilint, algal bloom, water temperature, upwelling, and turbidity of Great Lakes waters [EZ4_10093] _____ p0041 N74-12147

surface parameters using \$193 altimetry and \$1908

Reder beckscattering is a meane for measuring ocean surface parameters using \$193 altimetry and \$1908

Evaluation of the ballconter as a camera platform

00035 N74-15033

00069 A74 14480

p0028 N74-11153

p0017 N74-13291

p0043 N74-14032

00044 N74-15044

eans for measuring

p0044 N74-15017 ction of ocean features in the Lesser Antillee

porphyrys [E74-10228]

system [E74-10015]

[PT-1972:1]

BUNLIGHT

SURFACE PROPERTIES

photography [E74-10164]

photography [E74-10209]

[E74-10240]

Remote detection sing ERTS-1 date

Reder beckscattering as a

AT

RUDAN

ธิบเร็บค

SURJECT INDEX

[BM-RI-7824]	p0035 N74-15057
SURFACE TEMPERATURE	•
Transaction to the second	

Transequatorial effects of sea-surface temperature anomalies in a global general circulation model pQQ37 A74-10383

Aerial electromagnetic teledetection in equative remain n0027 A74-12955

An iterative scheme for determining sea surface temperatures, temperature profiles, and humidity profiles from satellite-measured infrared dera n0038 474 19032

Effect of see state on brightness temperature [AD-765996] p0041 N74-11282 SURFACE WATER

Sea, ice and surface water circulation, Alaskan continental

[E74-10118] 00041 N74-13045 Photographic spectrophotometry and collection of data

- from a discharge of all on water [ROA-2-C-2508-E1] c0017 N74-13159 Principal sources and dispersal patterns of suspended particulate matter in nearshore surface waters of the northeast Pacific Ocean --- California coastal waters
- fertheast Pac [Ert4-10186] p0043 N74-14050 SURFACE WAVES
- The elevation, slope, and curvature spectra of a wind roughened sea surface [NASA-CR-2247] DO045 N74.15068
- SUSQUEHANNA RIVER BASIN (MD-NY-PA) Analog to digital conversion and processing of MSS data
- vbrid computer using a hybrid [E74-10033] 00063 N74.11182

Interdisciplinary applications and interpretations of ERTS data within the Susquehanna River Basin (resource eventory, land use, and pollution)

[E74-10061] 00049 N74.11192 SWEDEN Skane from an effitude of 900 kilomatera --- ERTS-1

- -1 8 [NASA TT F-15201] 00064 N74.11215 - Swedish participa-The first ERTS-nictures over Skane
- tion in ERTS program p0064 N74-11216
- Multi-spectral reproduction from ERTS-1 (NASA-TT-F-15203) Transia-TT-F-15203 pO064 N74-11217 Terminal moraines observed in ERTS-1 ... Sweden Terminal moraines observed in ERTS-1 pictures ... ERTS-1 imagery of Sweden and Norway [NASA-TT-F-15204] Evaluation of ...

Evaluation of data utility for earth sciences from methodi

cal point of view --- geomorphology, climatology, structural geology, cloud formations, tectonics geology, cloud [E74-10249] p0035 N74-15050

OWNER	
Abstracts from a study visit t	o Switzertand remote
sensors in geophysics	
EOA-2-C-2520-M21	-0016 N34 10101

SYNOPTIC MEASUREMENT Synoptic observations at a global scale p0022 A74-17523

- SYSTEMS ANALYSIS ERTS-1 flight evaluation report. 23 April 23 July 1973
- [NASA-CR-136617] p0083 N74-15073 SYNTEMA ENGINEERING Study of the problems of data man nagement for earth p0057 A74-11205 resources missions
- Unsupervised classification tech ues as components p0058 A74-14887 of a data and information system A design proposal for an experim
- tel data acq and data processing system within the framework of earth

resources technology programs [DGLR PAPER 73 110] 0059 A74-17206 **Data acquisition for a remote sensi** na field measuremen D0071 A74-17986 oniram VEXAIR: Development of a new

upper-air sounding p0073 N74-11260 system Т

TABLES (DATA)

International Decade of Ocean Exploration, January 1970 July 1972 [P8-223331] e0043 N74-14108

- TECHNOLOGY ABBESSMENT NASA's International Satellite Projects /A technical renziew/ p0080 A74-15124 nveniew/ A review of remote sensing research arch --- for resources p0012 A74-17524
- and environment menagements tool p0 Characterisites of foreign photo maps published outside USSR [AD-765899] p0 -- from articles n0023 N74-10398
- Advanced scanners and imaging systems for earth observations --- conferences [NASA-SP-335] p0074 N74-11287
- TECHNOLOGY UTILIZATION Remote sensing of the earth's resources benafits, methods p00 - Applications
- p0079 A74-11204 Application of laser techniques to geodesy and geophys-p0021 A74-11728

Future national space efforts -hnology utilization p0080 A74-14466 Review of European space projects after 1980 00000 674-14472

cond fifteen years in p0080 A74-14472 An international outlook of the 0---a streams and water

p0048 A74-14909 Ansivus of German earth resources technology interests

[DGLR PAPER 73-100] n0091 474-17200

A review of remote sensing research --- for resources and environment managements tool p0012 A74-17524 The application of remote sansing technology to the solution of problems in the management of resources in

Indiana INASA-CR-136420 -0092 N74 14000 TECTONICS

Fault factorics and earthquake bazards in the Peninsular an easthern California

- [£74-10042] n0029 N74-11163 The application of Skylab imagery to analysis of fault tectonics and earthquake hazards in the Peninsular Ranges. sthem California
- [F74.10114] n0032_N74-12041 Utilizing ERTS-1 imagery for tectonic analysis through study of the Bighorin Mountains Region [E74-10122] p0032 N74-13049
- Fault tectonics and earthquake hazards in the Peninsular Reposes southern California
- 1E74-10179 p0032 N74-14045 Fault pattern at the northern end of the Death Valley -
- mace Creek fault zone. California and Nevada · p0033 N74-15013 JE74-10205 Evaluation of data utility for earth sciences from methodi-
- cal point of view -- geomorphology, climatology, structural geology, cloud formations, tectonics [E74.10240] n0035 N74-15050
- Tectoric physics subprogram structural geology of Bolivia's northern high plateau (southern Peru and northern Chile , A-TT-F-15263 [NAS
- 0035 N74-15072 **TELECOMMUNICATION**
- National Telecommunications Conference, J November 26-28, 1973, Conference Record. vicetions Conference, Atlanta, Ga., Volue 8.2 p0071 A74-17976 TELEMETRY
- Mission planning aspects of Skylab Earth Res Experimen
- [AIAA PAPER 73-619] D0079 A74 12202 Marine Physical Laboratory deep tow instrumentation
- [AD-766477] p0042 N74-13113 TELEVISION CAMERAS
- High resolution multispectral camera system for ERTS . . . p0067 A74-10110 TELLURIC CURRENTS
- A new method for the study of magnetic anomalies of the ises shore type p003B A74-17342 TEMPERATURE
- The meteorological effects on microwave apparent temperatures looking downward over a smooth sea [NASA-CR-2325] p0039 N74-10580
- **TEMPERATURE MEASUREMENT**
- Determination of stratospheric temperature and height aradients from Nimbus 3 radiation data p0087 A74-11338
- Use of satellite infrared imagery airborne expendable ballythermographs and airborne precision infrared ther-mometers to infer the mutual interaction of hurricanes and the upper mixed layer of the ocean 00040 N74-11245
- e upper mixed layer of the ocean pourto in a sea-Sea-surface temperature by direct sampling p0040 N74-11255 TEMPERATURE MEASURING INSTRUMENTS
- Study on the conditions of application of thermal measurements to archeological prospecting
- p0012 A74-17343
 - The applications of remote sensing to hydrology ----Watershed simulation model for streamflow forecasting n0047 474.12183
- Applications of ERTS-I data to landscape change in eastern Tennessee p0012 A74-14907
- The applicability of remote sensing to the detection, identification, and monitoring of power transmission right-of-ways within selected areas of the TVA region [NASA-CR-135868]
- p0015 N74-11212 Potential of land use mapping in the TVA with hyperattitude and space photography
- [NASA-CR-136195] D0016 N74-12188 ERTS-A imagery interpretation techniques in the Tennes-
- a Valley [F74-10098] p0065 N74-13025
- The hydrologic significance of faults in the Great Smoky Mountei ns National Park [E74-10172] n0054 N74-14040
- Strip-mined watershed hydrologic data acquisition study remote infrared aerial photography
- [PB-223558/8GA] a0055 N74-14105 Some forest interpretation potentials of hyper-altitude otography and ERTS-A imagery applications and prognostications. Tennessee Vallay test site
- NASA-CR-136591] p0010 N74-15071
- TENNESSEE VALLEY (AL-KY-TN) The applications of remote sensing to hydrology --Watershed simulation model for streamflow for . Incast p0047 A74-12183

The applicability of grouts sensing to the detection identification, and monitoring of power transmission right-of-ways within selected areas of the TVA region NASA.CO.1360gol n0015 N74.11212 FRTS-A imageny intermetation techniques in the Tennes.

TEYAS

E74-100981 -0065 N74-13025

- Some forest interpretation potentials of hyper-altitude Dications, Tennessee Valley test site [NASA-CR-136591] nhotography and ERTS. A imagery applications and propage. 60010 NZA-15071
- TERRAIN ANALYSIS
 - Characteristics of holographic stereomodels

00069 474-14478 A temporal approach to wildland resource distributional analysis utilizing high altitude and earth th orbital imagery 00001 A74-14483

- Spectral geological content of ERTS-1 imagery over a variety of geological terranes in New York State
- D0027 A74-14891
- Applications of ERTS-I data to landscape change in stern Tennessee ______0012 A74-14907 astern Tenness South Dakota on Identification of soil associations in
- ERTS 1 imagery p0002 A74-14908 Digitized analysis of Skylark rocket
- imagery n0070 A74-17522 Synoptic observations at a global scale
- DO072 474.17579
- A land use classification system for use with remote p0012 A74-17551 sensor data
- Correlation of FRTS MSS data and earth convidinate p0061 A74-17557
- Industrial site study with remote nsing p0013 A74-18580
- Interpretation of soils --- aerial color imagery data p0003 A74-18581 reduction
- Application of ERTS-1 imagery in geology and hydrology selected test sites in fren
- [AIAA PAPER 74-251] D0028 474-18859 Experiments in the office decoding of aerial photographs
- in combination with stereoscopic relief de production of maps in a scale of 1:25,000 drawing for the 0022 474-19097
- Terrain properties and topography from Skylab attimetry Oregon, Utah, Texas, and Nevada
- n0004 N74-11164 [E74-10043] Terrain properties and topography from Skylab altim-
- [F74.10028] p0024 N74-12118 Terrain properties and tonography from Slodeb altim.
- etry [E74-10170] 00024 N74-14038
- TERRESTRIAL RADIATION Rediation temperatures of ground cover in the microwave and infrared ranges measured from the Cosmos-384

Equipment for carrying out quantitative 'geoelectromag-natic model experiments p0027 A74-14932

Marine Physical Laboratory deep tow instrumentation

Space Simulation, 7th --- facilities and testing tech-

ERTS-1 aircraft support, 24-channel MSS CCT experi-

Classification of turbidity levels in the Texas m

coastal zone p0038 A74-1/bb4 ERTS-1 imagery use in reconnaissance prospecting:

Evaluation of the commercial utility of ERTS-1 imagery in structural reconnaissance for minerals and petroleum ---

Terrain properties and topography from Skylab altimatry

Reflectance of vegetation, soil, and water --- in Hidalgo

Stream network analysis from orbital and suborbital

Irrigation scheduling, freeze warning and soil salinity detecting --- star and Cameron Counties, Texas [E74-10052] p0004 N74-11173

Detection of moisture and moisture related phenomena om Skylab --- Texas

Dynamics of Playa lakes in the Texas high plains [E74-10031] p0051 N74-12120

Use of multispectral systems to identify from remotely sensed data the physical and thermal characteristics of plants and soil --- Rio Grande Valley, Texas

Study of time-lepse data processing for dynamic hydrol-

Agricultural land use mapping --- Pennsylvania, Montana,

ences and land use classification results

interpretation of Colorado region

Oregon, Utah, Texas, and Nevada

imagery. Colorado River Basin, Texas [E74-10050]

p0067 A74-10779

00042 N74-13113

p0081 N74-10233

p0013 A74-17554

p0028 N74-11148

p0004 N74-11164

o0004 N74-11165

n0049 N74-11171

p0004 N74-11173

p0005 N74-11191

p0005 N74-12121

p0005 N74-12122

p0052 N74-13029 A-29

satellite

system [40.786477]

TEYAS

TEST EQUIPMENT

TEST FACILITIES

niques [NASA-SP-336]

[E74-10007]

[E74-10043]

County Texas

[E74-10044]

[E74-10077]

nd Texas

[F74-10032]

[£74-10034]

ogic conditions --- Texas [E74-10102]

[E74-10126] A study of the applicability of weather radar in streamflow

forecesting [AD-767556] o0053 N74-13413 A study of the early detection of insect infestations and density/distribution of host plants --- fruits, nuts, and crops in Rio Grande Valley, Texas [E74-10171]

p0008 N74-14039 A study of the early detection of insect infestations and density/distribution of host plants --- Rio Grande Valley. Texas [E74-10174] p0008 N74-14042

Detection of moisture and moisture related phenomena from Skylab --- correlation of S-194 antenna temperature and soil moisture content measurements for Kansas and

p0008 N74-14052

Texas [E74-10188] TEXTURES

Textural features for image classification

Use of feature extraction techniques for the texture and context information in ERIS imagery --- discrimination of land use categories in Kanan in Series in Series in Series (Series Series) land use categories in Kansas from MSS textural-spectral features [REPT-2261-7] p0016 N74-12141

THEMATIC MAPPING

- Automatic information extraction for land use and aricultural applications 00001 A74-14888 agricultural applications GRIDS and DNR --- Gridded Reso rce Inventory Data System for Washington State Department of Natura
- Resources o0058 A74-14894 Automated thematic mapping and change datection of RTS-1 images p0022 A74-14897 ERTS-1 images
- Numerical classification procedures in fluvial geomorphol-y p0048 A74-17562 Computerized interpretation of ERTS data for forust ogy
- p0003 A74-17563 management Management pools and incluse and environmental impact from ERTS-1 --- Delaware Bay area
- p0081 N74-11186 [E74-10069] Investigation of Skylab imagery for application to thematic
- [E74-10156] p0024 N74-14024 Automated thematic mapping and change detection of ERTS-A images -- digital interpretation of Anzona image-
- F74-10738 p0025 N74-15041
- THERMAL ENERGY
- Volcanic activity and satallite-detected thermal anomaties at Central American volcances p0029 N74-11185
- THERMAL RADIATION
- Thermal surveillance of volcances of the Cascade Range tilizing ERTS DCP systems and imagery [E74-10103] p0031_N74-13030
- THERMOMETERS

Sea-surface temperature by direct sampling p0040 N74-11255

- THICKNESS Airborne profiling of ice thickness using a short pulse idar p0048 A74-17810
- radar TIDAL FLATS
- Application of automated multispectral analysis to Delaware's coastal vegetation mapping D0037 A74-14486

TIMBER IDENTIFICATION

- Automatic photointerpretation for land use managament in Minnesota --- timber identification from MSS photogra-
- 0000B N74-14037 E74-10169] Timber resource information system --- timber identifica-
- and inventory in Washington [E74-10181] p0008 N74-14047
- Application of remote sensing in forestry p0008 N74-14075

TIMBER INVENTORY

- Hot spot determination --- solar reflection problem in aerial photographic survey of forests p0001 A74-12784 ERTS-1 analysis of wildland resources using manual and utomatic techniques p0001 A74-14876
- automatic techniques Are reforestation surveys with aerial photographs p0003 A74-18578 oractical
- Inventory of forest and rangeland resources, including forest stress --- Black Hills, Manitou, Colorado, and Atlanta
- Georgia test sites [E74-10123] D0007 N74-13050 Timber resource information system --- timber identifica-
- in and inventory in Washington [E74-10181] p0008 N74-14047
- TIMBER VIGOR

Inventory of forest and rangeland resources, including forest stress --- Black Hills, Manitou. Colorado, and Atlanta, Georgia test sites [E74-10123] p0007 N74-13050

- Inventory of forest and rangeland and detection of forest - Manitou, Colorado, Atlanta, Georgia, and Black Hills test sites [E74-10127]
- p0007 N74-13054 Application of remote sensing in fo p0008 N74-14075

TIME SERIES ANALYSIS

- Geodetic analysis of Skylab altimetry preliminary data -SL/2 EREP pass 9 --- time series analysis of geoidal
- [E74-10086] p0023 N74-11197 TIME SHARING
- The role of computer networks in remote sensing data p0060 A74-17545 analucic TOPOGRAPHY
 - combined restitution of aerial and satellite photographs topographic mapping p0021 A74-10340 for topographic mapping
- Technology of large-scale aerial topographic surveys ----ussian book p0022 A74-17792 Russian book Tests for the determination of the ge
- geometric accuracy p0022 A74-18928 of ERTS multispectral pictures Terrain properties and topography from Skylab altimetry Utah, Texas, and Nevada
- [E74-10043] o0004 N74-11164 Terrain properties and topography from Skylab altim-

n0024 N74-12118

p0076 N74-15544

[E74-10028]

- On computing the correction for sea-bottom topography ravity profiling surveys in gravity profil [AD-766550] p0042 N74-13116
- Terrain properties and topography from Skylab altimn0024 N74-14039
- [F74-10170]
- Space photomep of the Subre Bolivia region p0025 N74-15023 [E74-10216] TRACKING NETWORKS
- A geopause satellite system concept [NASA-TM-X-70548]
- TRANSEQUATORIAL PROPAGATION Transequatorial effects of sea-surface temperature anomalies in a global general circulation
- on model p0037 A74-10383 TRANSMISSOMETERS
- Investigation to relate the chlorophyll and suspended sediment content in the waters of the lower Chesapeaka Bay to ERTS-1 imagery [E74-10067] p0050 N74-11184
- TRANSPONDERS Marine Physical Laboratory deep tow instrumentation
- [AD-766477] p0042 N74-13113 TREES (PLANTS)
- Skylab short-lived event alert program --- volcanic emptions, forest fires, forest infestation, earthquakes, floods, nd seaweed infestation [E74-10147]
- p0032 N74-14015 TRIANGULATION
- Investigation of accuracy of individual phototriangulation ocess by methods of mathematical statistics [AD-765967] p0023 N74-10405
- Skylab A proposal aerotriangulation with very small scale photography [E74-10191] ACO25 N74-14055
- TROPICAL REGIONS Atmospheric measurements over the tropical oceans
- using superpressure balloons p0041 N74-11263 Meteorology and hydrology no. 9, 1973 [JPRS-60787] p0055 N74-15338
- TURBIDITY Remote sensing of atmospheric turbidity variation by areline p0068 A74-13153 satellite
- Classification of turbidity levels in in the Texas marine p0038 A74-17564 coastal zone Evaluation of ERTS data for certain oceanog --- sunglint, algat bloom, water temperature, upwelling, and turbidity of Great Lakes waters
- [E74-10093] pCO41 N74-12147

U

- U.S.S.R.
 - Characterisites of foreign photo maps --- from articles published outside USSR n0023 N74-10398 [AD-765899]
 - Evaluate ERTS imagery for mapping and detection of changes of snowcover on land and on glaciers --- Weshington, Alaska, British Columbia, and U.S.S.R [E74-10037] p00
 - p0051 N74-12125 Meteorology and hydrology no. 9, 1973 [JPRS-60787] g001 p0055 N74-15338
 - Possibility of mapping the ice situation on large lakes by photographs from artificial earth satellite D0076 N74-15343
 - UGANDA Mapping of the major structures of the African rift
 - system p0028 N74-11153 [F74-10015]
 - UNDERWATER TESTS General Electric Company Underwater Environmental Laboratory's zero G techniques applied to the environment to the environment p0013 N74-10235 -- water pollution simulation
 - UNITED STATES OF AMERICA
 - Use of satellite data for mapping sn western United States pl snow cover in the p0047 A74-14882 Analysis of ERTS-releved water-resources data in the elaware River Basin pC048 A74-14884
 - Delaware River Basin pCO48 A74-14884 ERTS-1 data user investigation of the use of ERTS reservoir management and operation [4] pCD49 N74-10348 imagery in res [E73-11144]

Global detailed gravimetric geoid --- based on gravity model derived from satellite tracking and surface gravity

SUBJECT INDEX

[NASA-TM-X-70492] n0023 N74-10374 restigation --- geology and geophysics The Great Basin in nd Skylab photography

- from aerial an [E74-10012] D0028 N74-11150 To relate chlorophyll and suspended sadiment content the lower Chesapeake Bay to ERTS-1 imagery
- [E74-10021] p0049 N74-11156 New England reservoir management --- from Skylab and
- aerial photography [E74-10054] p0049 N74-11175 Investigation to relate the chlorophyll and suspended
- sediment content in the waters of the lower Chesapeake Barv to ERTS-1 imagery [£74-10067] p0050 N74-11184
- Plan for the uniform mapping of earth resources and environmental complexes from Skylab imagery --- natural vegeration of Colorado Ptateau and rice crops in Northern at Valley, California
- [E74-10095] p0006 N74-12149 Collection and analysis of remotely sensed data from the Rhode River estuary watershed --- ecological parameters of Chesapeake Bey [RASA-CR-62097] p0051 N74-12168
- p0051 N74-12166 Overall evaluation of ERTS imagery for cartographic
- ··· Upper Chesapeake Bay F74-10106 p0024 N74-13033 Investigation of ERTS/RBV imagery for photomapping
- ited States E74-10107 p0024 N74-13034
- The Great Basin investigation --- sedimentary and volcanic rock related to mineral deposit in White Pine County, Nevada
- [E74-10141] p0032 N74-13067 The use of color infrared photography for wetlands mepping with special reference to shoreline and waterfowl
- habitat assessment [NASA-CR-138271] p0052 N74-13101 Skylab short-lived event alert program --- volcanic
- eruptions, forest fires, forest infestation, earthquakes, floods veed infestation [E74-10147] p0032 N74-14015
- Cartographic evaluation of Skylab-A S-192 scanner mages --- Chesapeake Bay, San Francisco Bay, North and South Dakota E74-10157 p0024 N74-14025 Facilitating the exploitation of ERTS imagery using s

enhancement techniques --- geological mapping of New

Plan for the uniform mapping of earth resources and environmental complexes from Skylab imagery --- vegeta-

A reconnaissance space sensing investigation of crustal

structure for a strip from the eastern Sierra Nevada to the Colorado Plateau

anvironmental complexes from Skylab imagery --- Colorado

74-10222] p0009 N74-15027 ERTS-1 data user investigation of the use of ERTS

Plan for the uniform mapping of earth resources

UNIVERSITY PROGRAM ERTS-A data as a toaching and research tool in the

Coordination and establishment of centralized facilities and services for the University of Ataska ERTS survey of

Atmospheric constituent measurements using com-mercial 747 airliners

Dynamics of plankton populations in upwalling Breas ---coastal water off northwest Africa

Evaluation of ERTS data for certain oceanographic uses

sunglint, algal bloom, water temperature, upwelling, and

Dynamics of plankton populations in upwelling areas ---

Analyses and applications of multiple cycles of ERTS-1 hagery over County of Los Angeles - Assessment of date

Planning applications in East Central Florida --- computer mapping of Titusville. Florida [E74-10140] p0017 N74-13066

antic waters off Northwest Coast of Africa

utility for urban development and regional planning

tion of Colorado Plateau and rice crops in California 74-10201 p0009 N74-15009 The Great Basin investigation --- photomapping of

o0024 N74-14048

p0033 N74-15011

p0034 N74-15015

n0055 N74-15028

p0082 N74-13044

p0085 N74-13058

p0014 N74-10359

upper-sir sounding p0073 N74-11260

p0039 N74-11167

p0041 N74-12147

p0043 N74-14033

p0011 A74-14877

ment and operation --- New

England test area [E74-10180]

E74-10201

[E74-10203]

[E74-10207]

[E74-10222]

England area [E74-10223]

[E74-10117]

[E74-10131]

system

imagery in reservoir manage

Department of Geology

the Alaskan anvironment

UPPER ATMOSPHERE

[NASA-TM-X-71469]

UPWELLING WATER

[E74-10046]

[E74-10093]

[£74-10165]

URBAN DEVELOPMENT

NEXAIR: Development of a new

turbidity of Great Lakes watera

nolon

Pieteau

SUBJECT INDEX

Remote sensing and the urban	environment: An
assessment of usefulness	p0018 N74-14071
URBAN PLANNING	
Applications of remote sensing in planning	urban and regional p0011 A74-14878
Urban land-use mapping by ma	chine processing of
ERTS-1 multispectrel data - A San example	Francisco Bay Årea p0012 A74-17552
Industrial site study with remote se	maino
• • • • • • •	p0013 A74-18580
Planning applications in East Central mapping of Titusville, Florida	Florida computer
[E74-10140]	p0017 N74-13066

Proceedings of the Conference on Practical Applications of Remote Sensing INASA-CR-1363181 -0003 N74 14060

Remote sensing and the urban environment: assessment of usefulness p0018 N74-1 A ... p0018 N74-14071 The Greater New Orleans STAR Broken 0018 N74.14072

USER MANUALS (COMPUTER PROGRAMS) ERTS and aircraft multispectral scanner digital data users

nanual [E74-10058] p0064 N74-11179 การสังเ

An ERTS-1 study of the land use and geophysical character of the Great Sati Lake area o/0147 A74-14875

Microwave signatures of snow and fresh water ice [NASA-TM-X-70515] 00049 N74-10 p0049 N74-10391 Terrain properties and topography from Skylab altimetry Utah, Texes, and Nevada 0----

E74-10043 p0004 N74-11164 A reconnaissance space sensing investigation of crustal

structure for a strip from the eastern Sierra Nevada to the Colorado Plateau [E74-10207] n0034 N74-15015

v

VAPORIZING

Directional properties of coal and their utilization in underground gasification experiments [BM-TPR-73] p0031 N74-12159

VEGETATION A regional approach to wildland resource distributional analysis utilizing high altitude and earth orbital imagen

p0001 A74-14483 Application of automated multispectral analysis to Delaware's coastal vegetation mapping

p0037 A74-14486 Remote sensing as an environmental tool n0012 A74-16127

Arctic and subarctic environmental analyses utilizing ERTS-1 imagery --- snow cover, permafrost, vegetation, and ice mapping in Alaska [E74-10005] p0049 N74-11146

Application of remote sensing in the study of vegetation Idaho

E74-10016 n0004 N74-11154 Remote sensing in lows agriculture soils, forestland, and crop diseases [E74-10020] cropland inventory.

n0004 N74-11155 Reflectance of vegetation, soil, and water --- in Hidaloo

County Texas [E74-10044] p0004 N74-11165

Mapping coastal vegetation, land use and e-impact from ERTS-1 --- Delaware Bay area mironmental 74-10069] p0081 N74-11186

Detection and monitoring of vegetation damage associated with highway facilities --- Maine [574-10076]

p0015 N74-12136 Plan for the uniform manning of earth resources and environmental complexes from Skyteb imagery --- natural vegstation of Colorado Plateau and rice crops in Northern

Great Valley, California p0008 N74-12149 Monitoring the vernel advancement and retrogradation (green wave effect) of natural vegetation --- Great Plains onido

p0006 N74-13040 [E74-10113] Identification of phenological stages and vegetative types

for land use classification p0016 N74-13057 4-10130 Mapping coastal vegetation, land use and environmental npact from ERTS-1 --- Delaware coastal zone

p0016 N74-13059 [E74-10132] The applicability of ERTS-1 data covering the maio landforms of Kanya --- landforms, vegetation, soils,

forests [E74-10134] p0032 N74-13061 Identification, definition and mapping of terrestrial osystems in interior Alaska --- vegetation, land use

E74-10137 p0024 N74-13063 Monitoring the vernal edvancement and retrogradation

(green wave effect) of natural vegetation [E74-10143] p0007 N74-13069 Vegetation analysis in the Laramie Basin, Wyoming from FRTS-1 imagery

[E74-10145] N0007 N74-13071 Assessment of resources in the central regional test site

'population estimation, vegetation mapp o, and land 00017 N74-14011 use analysis

An interdisciplinary analysis of multispectral satellite data for selected cover types in the Colorado Mountains, using automatic data processing techniques [F74-10195] n0009 N74-14999

Plan for the uniform mapping of earth resources and Man for the uniform inapping or dark reserves and environmental complexes from Skylab imagery --- vegata-tion of Coloredo Plateau and rice crons in California ion of Colorado Plateau and rice crops in [E74-10201] n0009 N74-15009

An interdisciplinery analysis of multispectral satellite data selected cover types in the Coloredo Mountains, using automatic data processing techniques p0066 N74-15016 [F74-10208]

Investigation of Skylab data --- collection of ground truth data for economic assessment of crop and vegetation na in Michigan

[F74-10226] n0083 N74-15030 An interdisciplinary analysis of multispectral satellite data for selected cover types in the Colorado Mountains, using

matic data processing techniques E74-102221 -0000 N74-16032 VERMONT

Application of ERTS-1 imagery in the Vermont-New York dispute over pollution of Lake Champlair [F74.10062] p0014 N74-11183

VIBRATION FEFECTS

Evaluation of the helicopter as a camera platform p0069 A74-14480 VIDEO DATA

Multichannel image analysis system --- for spacebome and serial photography of earth surface 0057 A74 12778

VIDICONS

vidicon sp Multi-spectral imaging sensor signature system p0067 A74-12757 VIRGINIA

Utilization of remotety-sensed data in of inland wetlands D0047 A74-14980 Application of remote sensing to study gearshore

circulation --- in coastal waters of Virginia [NASA-CR-135827] nO 00038 N74-10356 Urban and regional land use analysis: CARETS and

sus Cities experiment package [E74-10047] n0014 N74-11188

Urban and regional land use analysis: CARETS and Census Cities experiment package --- land use information system and environmental impact [E74-1004B] n0014 N74-11169

Urban and regional land use analysis: CARETS and Census Cities experiment package --- land use classification and information system. [F74-10049] p0014 N74-11170

Central Atlantic Regional Ecological Test Site (CARETS): prototype regional environmental information system [F74-10109] p0015 N74-13036

A land use and environmental Norfolk-Portsmouth SMSA npact analysis of the D0018 N74-14073 VISUAL PERCEPTION

Perception of displayed information p0059 A74-16276 VOLCANDER

Studies of images of short-lived events using ERTS data forest fires, oil spills, vegetation damage, volcances, m ridges, earthquekes, and floods

[F74-10192] p0033 N74-14055 VOLCANOLOGY

Aerial electromagnetic teledetection in eruntime terrains p0027 A74-12955

Volcanic activity and satellite-detected thermal anomalies entrel American volcarioes p0029 N74-11185 [F74-10088]

Studies of images of short-lived events using ERTS data - forest fires, oil spills, vegetation damage, volcanology, storm ridges, earthquakes, and floods

[E74-10081] p0082 N74-11193 Glaciological and volcanological studies in the Wrangell lountains, Alaska

[E74-10078] 00031 N74-12137 ance of volcances of the Cascade Range Thermal s

utilizing ERTS DCP systems and imagery [E74-10103] p0031 N74-13030

Skylab short-lived event alert program --- volcanic eruptions, forest fires, forest infestation, earthquakes, floods, seaweed infestation [F74-10147] n0032 N74-14015

Satellite geological and geophysical remote sensing of celand. Vatnajoekull area. Iceland: New volcanic and structural features on EATS-1 imagary

[F74-10184] p0033 N74-14995 Volcanism subprogr Volcanole ical interpretation of

the northern part of the Occidental Cordillera of Bolivia. tilizing ERTS imagery E74-10218 p0034 N74-15025

Application of ERTS imagery to geologic mapping in the Icanic terrane of northwest Wyoming [F74-10244]

0035 N74-15048 VORTICES

Eddies along a Gulf Stream boundary viewed from p0037 A74-11400 very high resolution radiometer

WATER MANAGEMENT w

WABASH RIVER BASIN (IL-IN-OH)

A study of the utilization of ERTS-1 data from the Wabash River Basin --- soil mapping, crop identification, water [F74-10125]

-0007 N74-12052

WASHINGTON GRIDS and DNR Gridded Resource Inventory Data System for Washington State Department of Natural Resources

Microwave signature [NASA-TM-X-70515] signatures of snow and fresh water in p0049 N74-10381 Evaluate ERTS imagery for mapping and detection of changes of snowcover on land and ton, Alaska, and British Columbia on land and on glaciers --- Washing-

[574 10007] -0040 NT4 11147 Evaluate ERTS imagery for manping and detection of n glaciers --- Washing-

changes of snowcover on land and on glacie ton. Alaska, British Columbia, and U.S.S.R. p0051 N74-12125 [F74-10037] Thermal surveillance of voicances of the Cascade Bance

ERTS DCP systems and image [F74-10103] n0031 N74-13030

Study of time lapse data processing for dynamic hydrol-ogic conditions --- Mt. Rainler, Washington p0054 N74-14022 [E74-10154]

Timber recourse information system --- timber identifican and inventory in Weshington n0008 N74-14047 [F74-10181]

WASTE DISPOSAL

Experimental application of remote sensing to solid waste planning and management p0011 A74-14479 Solid waste and remote sensing . • waste disposal in data interpretation planning via high altitude photograp n0013 A74-18576

WATER

Reflectance of venetation, soil, and water --- in Hidaloo anty. Texas n0004 N74-11165

[F74-10044] Wheat, its water use, production and disease detection prediction --- ERTS-1 MSS imagery of Kansas

p0006 N74-12143 [REPT-2263-7] WATER CIRCULATION

Image processing and enhancement applied to ERTS photographs - A case study of the Bay of Carpenteria p0058 A74-14899

Classification of turbidity levels in the Texas marine D0038 A74-17564 coastal zone

Application of remote sensing to study nearshore circulation --- in coastal waters of Virginia [NASA-CR-135827] pOC DO038 N74-10356

Sea, ice and surface water circulation. Alaskan continental [E74-10118] p0041 N74-13045

The circulation of Prince William Sound p0052 N74-13046 [E74, 101 19]

Monitoring coastal water properties and circulation from ERTS-1 --- Delaware Bay

[F74-10133] n0042 N74-13060 WATER COLOR

Remote sensing of ocean currents --- detection of current boundary in Gulf of Mexico through changes in sea state or ocean o lor

[£74.10025] n0039 N74-11160 WATER CURRENTS

California coast nearshore processes study --- nearshora currents, sediment transport, estuaries, and river diacharge

[E74-10079] p0051 N74-12138 Principal sources and dispersal patterns of suspende particulate matter in nearshore surface waters of the northeast Pacific Ocean --- California coastal water

[F74.10186] p0043 N74-14050 WATER DEPTH

Multidisciplinary research from ERTS-1 data --- water depth measurement, Yellowstone Park, atmospheric effects, lake ice surveillance, recreational land use, IFYGL, image enhancement, water quality monitoring, oil pollution detection, mapping iron compounds [E74-10097]

p0082 N74-13024 WATER FLOW

River meander studies

WATER MANAGEMENT

Delaware River Basin

aerial photography [E74-10054]

SDECtra and river meander nower spectra

Use of satellite data for mapping s western United States

imagery in reservoir management and operati [E73-11144] DOC49

water quality of watersheds, Ardenn [E74-10158]

New England reservoir manage

A study of the applicability of weather radar in streamflow Interactio [AD-767556] o0053 N74-13413

Relationship between snow cover and discharge and

Analysis of ERTS-relayed water-resources data in th

ERTS-1 data user investigation of the use of ERTS

- correlation between discharge

a (Relaium)

p0054 N74-14010

p0054 N74-14026

snow cover in the p0047 A74-14882

p0048 A74-1488

00049 N74-10348

n0049 N74-11175 A-31

-- from Skylab and

WATER POLLUTION

Utilization of ERTS-A data in geological evaluation, regional planning, forest management, and water manage ment in North Carolina

p0082 N74-12123 [E74-10035] Applications of ERTS-1 Data Collection System (DCS) in the Arizona Regional Ecological Test Site (ARETS) ----

water management, streamflow rates, flood control [E74-10104] p0052 N74p0052 N74-13031 On multidisciplinary research on the application of remote

d area

[E74-10223] n0055 N74-15028 Utilization of EREP data in geological evaluation regional planning, forest management, and water management in arolina

[E74-10231] p0035 N74-15036 WATER POLLUTION uweillance of oil

A multisensor system for airborne s p0011 A74-12764 pollution Space sensing of harm to the marine environment

p0011 A74-12902 Damages in international law p0011 A74-The activities of the CERGH in the field of teledel of terrestrial resources n0068 A74-12956

Application of real-time mass spectrometric techniques to environmental organic geochemistry. II - Organic matter p0027 A74-17870 San Francisco Bay area water

General Electric Company Underwater Environmental Laboratory's zero G techniques applied to the environment ---- water pollution simulation p0013 N74-10235 Application of ERTS-1 imagery in the Vermant-New York

dispute over pollution of Lake Champlain [E74-10062] p0014 N74-11183 Measurement of environmental pollution and its systemiz-

p0018 N74-14266 [APTIC-42405]

ERTS-1 Virgin Islands experiment 589: Determine boundaries of ERTS and aircraft data within which useful water quality information can be obtained --- water pollution St. Thomas harbor, Virgin Islands

[E74-10197] p0018 N74-15001 Summary of ERTS-1 Virgin Islands experiment 589 ---water quality in St. Thomas harbor. Virgin Islands

p0019 N74-15002 Correlation of ERTS-1 and aircraft optical data with water quality parameters of Charlotte Amalie Harbor, St. Thon p0019 N74-15003 Virgin Islands

Virgin Islands poulty parameters of harbors of Chalotte Amalie, Water quality parameters of harbors of Chalotte Amalie, St. Thomas. Virgin Islands: Acquisition of in situ water data, intercorrelation of selected water parameters, and initial correlation of these in situ biological, chemical and physical data with EATS-1 bulk CCT MSS band 5 data

p0019 N74-15004 Data processing for the ERTS-1 Virgin Islands Experiment 589 --- water quality measurements in St. p0066 N74-15005 harbor

WATER QUALITY

mote water quality measurements with r p0067 A74-12763 polarimeter

Airborne spectroscopic measurement over water p0048 A74-16245 Multidisciplinary research from ERTS-1 data --- water

depth measurement. Yellowstone Park, atmospheric effects, lake ice surveillance, recreational land use, IFYGL, image enhancement, water quality monitoring, oil pollution detection, mapping iron compounds

[E74-10097] p0082 N74-13024 Relationship between snow cover and discharge and water quality of watershods, Ardennes (Belgium) [E74-10158] p0054 N74-14026

Skyleb study of water quality --- Kanses reservoirs

p0054 N74-14030 [F74-10162] ERTS-1 Virgin Islands experiment 589: Determine boundaries of ERTS and aircraft data within which useful water quality information can be obtained --- water pollution in St. Thomas harbor. Virgin Islands

[E74-10197] D0018 N74-15001 Summary of ERTS-1 Virgin Islands experiment 589 ---water quality in St. Thomas harbor, Virgin Islands p0019 N74-15002

Correlation of ERTS-1 and aircraft optical data with water quality parameters of Charlotte Amalie Harbor, 5 Virgin Islands p0019 N74-15003

Water quality parameters of harbors of Charlotte Amalie, St. Thomas. Virgin Islands: Acquisition of in situ water data, intercorrelation of selected water parameters, and initial correlation of these in situ biological, chemical and physical data with ERTS-1 bulk CCT MSS band 5 data p0019 N74-15004

Data processing for the ERTS-1 Virgin Islands Experiment water quality measurements in St. Thomas p0056 N74-15005 589 harbor

WATER RESOURCES

The activities of the CERGH in the field of teledetection of terrestrial resources p0068 A74-12956

ERTS-1 analysis of wildland resources using manual and promatic techniques p0001 A74 14876 Oceans, streams and water resource

p0048 A74-14909 ERTS-1 data user investigation of the use of ERTS

imagery in reservoir management and operation [E73-11144] p0049 N p0049 N74-10348

A-32

Geologic and mineral and water resources investigations western Colorado, using Skylab EREP data p0028 N74-11152

[E74-10014] Evaluation of ERTS data for certain hydrological uses ierra Nevada Mountains and Lake Ontario

p0050 N74-11199 [E74-1008B] An integrated study of earth resources in the State of California based on ERTS-1 and supporting aircraft data --- agricultural surveys, regional planning, water resources management, soil mapping, and environmental manage-

[E74-10036] p0082 N74-12124 Planning applications in east central Florida --- resources management and planning, land use, and lake algel blooms in Brevard County from Skylab (magery p0051 N74-12131 [E74-10064]

Monitoring fresh water resources --- ERTS-1 MSS agery of reservoirs in Kansas

[REPT-2265-7] p0051 N74-12145 Investigations using data in Alabama from ERTS-A --land use, mineral exploration, geology, hydrology, water resources, data processing, data managament, marine

p0065 N74-13051 [E74-10124] A study of the utilization of ERTS-1 data from the Wahash River Basin --- soil mapping, crop identification, water

p0007 N74-13052 [E74-10125] On multidisciplinary research on the application of remote sensing to water resources problems --- Wisce [NASA-CR-136280] p0053 p0053 N74-13102

An integrated study of earth resources in the state of California using remote sensing techniques --- planning and management of water resources [E74-10136]

p0053 N74-14006 User requirements for the application of remote sensing in the planning and management of water resource

p0054 N74-14008 --- California Remote sensing data as an aid to resource management in northem California --- water resources, land use, and wildlands p0054 N74-14009

Environmental monitoring and asse nent in south California using remote sensing techniques --- water resources and land menagement planning

p0017 N74-14012 Skylab study of water quality --- Kansas reservoirs

p0054 N74-14030 [E74-10182] Effects of construction and staged filling of reservoirs on the environment and ecology --- impoundments on

Sengamon River, Illinois [E74-10168] p0017 N74-14036 An integrated study of earth resources in the state of

fornia based on ERTS-1 and supporting aircraft agriculture survey, water resource management, river neanders, environmental changes, soil mapping moo p0008 N74-14041 [E74-10173]

International Decade of Ocean Exploration, January 1970 to hele 1077

p0043 N74-14108 [PB-223331] Applicability of ERTS to Antarctic iceberg resources ---

harvesting sea ice for fresh water [E74-10198] n0044 N74-15006

Geologic and mineral and water resources investigations western Colorado, using Skylab EREP data in western p0033 N74-15010 [E74-10202]

Hydrology subprogram: Preliminary study of the Salar de Uyuni and Coipasa region

[E74 10214] p0055 N74-15021 EATS-1 data user investigation of the use of ERTS imagery in reservoir management and operation --- New

[E74-10223] p0055 N74-15028 Geologic and mineral and water resources i western Colorado, using Skylab EREP data urces investigations p0034 N74-15029 [E74-10224]

Kansas environmental and resource study: A Great Plains model --- land use, image enhancement, winter wheat, agriculture, water resources, and pattern recognition

[E74-10229] 74-10229 p0010 N74-15034 S190 interpretation techniques development and application to New York State water resources --- monitoring lake

[E74-10235] p0055 N74-15040 WATER RUNOFF

Arctic and subarctic environmental analyses utilizing ERTS-1 imagery --- permatrost sediment transport, snow cover, ice conditions, and water runoff in Alaska [E74-10017] p0050 N74-12114 p0050 N74-12114

Arctic and subarctic environmental analyses utilizing ERTS-1 imagery --- sediment transport, ice mapping, water runoff, permetrost areas in Arctic regions of Alaska

[E74-10166] p0054 N74-14034 WATER TEMPERATURE

Evaluation of ERTS data for certain oceanographic uses --- sunglint, algal bloom, water temperature, upwetling, and turbidity of Great Lakes waters D0041 N74-12147 [E74-10093]

WATER VAPOR

Statistical estimation of precipitable water with SIRS-B eter vapor radiation measurements p0047 A74-11335 WATER WAYES ve beight estim

Radar satellite altimetry and ocean w p0037 A74-12197

Wind dependence of radar sea return composite p0037 A74-13866 surface mode

WATERSHEDS

The applications of remote sensing to hydrology ... Watersh ed simulation model for streamflow forecast p0047 A74-12183 ERTS-1 analysis of wildland resources using manual and

SUBJECT INDEX

tomatic techniques p0001 A74-14876 Stream network analysis from orbital and suborbital p0001 A74-14876 magery, Colorado River Basin, Texes

[E74-10050] p0049 N74-11171 Collection and analysis of remotely sensed data from the Rhode River estuary watershed --- ecological parameters of Chesapeake Bay

[NASA-CR-62097] p0051 N74-12166

Break-up characteristics of the Chena River watershed, ntraf [E74-10151] p0054 N74-14019

Relationship between snow cover and discharge and

water quality of watersheds, Ardennes (Belgium) [E74-10158] p0054 N74-14026 Strip-mined watershed hydrologic data acquisition study

--- remote infrared aerial photography [PB-223558/8GA] p0055 N74-14105

WEATHER

conditions for cloud seeding control ... Monitor weet Colorado River Basin [E74-10146] p0052 N74-13072

The interdependence of lake ice and climate in central

North America --- correlation between freeze/than cycles d regional weather variations

D0054 N74-14017 [E74-10149] WEATHER FORECASTING

Marine meteorological buoys of the Japan Meteorolo Agency p0073 N74-11239

A study of the applicability of weather rader in streamflow forecasting [AD-767556] p0053 N74-13413

WEATHER STATIONS

Precipitation network design for large mountainous eas p0053 N74-13330 81685

WEIGHTING FUNCTIONS

Weighting function techniques for storage and analysis of mass remote sensing data p0061 A74-17559 WEIGHTLESSNESS SIMULATION

Space Simulation, 7th --- facilities and testing techni-

[NASA-SP-336] p0081 N74-10232 General Electric Company Underwater Environmental Laboratory's zero G techniques applied to the e p0013 N74-10235 water pollution simulation

WELLS ion of flowing artesian wells and natural sp Loca

using thermal infrared imagery p0047 A74-14881 WEST INDIES

ERTS-1 Virgin Islands experiment 589: Determine boundaries of ERTS and aircraft data within which useful water quality information can be obtained --- water polyution in St. Thomas harbor, Virgin Islands [E74-10197]

p0018 N74-15001 Summary of ERTS-1 Virgin Islands expariment 589 ----

water quality in St. Thomas harbor, Virgin Islands p0019 N74-15002 Correlation of ERTS-1 and eircraft optical data with water

quality parameters of Charlotte Amalie Harbor, St. Thomas, Virgin Islands p0019 N74-15003 Water quality parameters of harbors of Charlotte Amalia.

St. Thomas, Virgin Islands: Acquisition of in situ water deta, intercorrelation of selected water parameters, and initial correlation of these in situ biological, chemical and physical data with ERTS-1 bulk CCT MSS band 5 data p0019 N74-15004

Data processing for the ERTS-1 Virgin Islands Experiment 589 --- water quality measurements in St. Th pD066 N74-15005 harbor

WEST PAKISTAN Analysis study of multispectral data, ERTS-A, from an area in West Pakistan --- exploration for porphyry copper denosits

Applicability of Skylab remote sensing for detection and

monitoring of surface mining activities --- Ohio. West Virginia, and Pennsylvania

Application of automated monophing Delaware's coastal vegetation mapping p0037 A74-14486

Utilization of remotely-sensed data in the management

Hydrographic verification of wetland delineation by

ERTS 1 data user investigation of watlands acology ...

The use of color infrared photography for wetlands mapping with special reference to shoreline and waterfowl

Wheat: Its water use, production and disease detection and prediction --- ERTS-1 MSS imagery of Kanses

p0031 N74-12148

p0032 N74-14028

p0047 A74-14880

p0048 A74-18579

p0049 N74-11144

p0052 N74-13101

p0006 N74-12143

[E74-10094]

WEST VIRGINIA

[E74-10160]

of inland wetlands

South Carolina and Georgia

remote sensing

[E74-10003]

habitat accord

REPT-2263-7

WHEAT

[NASA-CR-136271]

WETLANDS

SUBJECT INDEX

Kansas environmental and resource study: A Great Plains model ---- tand use, image enhancement, winter wheat, agriculture, water resources, and pattern recognition D0010 N74.15024

WINDEBNERE

ILDENNESS A regional approach to wildland resource distributional analysis utilizing high altitude and earth orbital imagery p0001 A74-14483

ERTS-1 analysis of wildtand resources using manual and utomatic techniques p0001 A74-14876 automatic techniques WILDLIES

The use of color infrared photography for wetlan habitst assessment [NASA-CR-136271] p0052 N74-13101

p0052 N74-13101 Reptor conservation and management applications of bio-talemetry studies from Cedar Creek Natural History

[COO-1332-87] 00009 N74-14906

Evaluation of satellite imagery as an information service for investigating land use and natural resources (Skylab) --- wildlife and fabitat management [E74-10237] 00019 N74-15042 00019 N74-15042

WILDLIFE RADIOLOCATION Reptor conservation and management applications of bio-telemetry studies from Ceder Creek Natural History

Area [[[]]. 1322.07] 00009 N74.14006

WIND EFFECTS Eddies along a Gulf Stream boundary viewed from very high resolution radiometer p0037 A74-1140

p0037 A74-11400 Wind dependence of redar sea return tum --- composite p0037 A74-13866 surface model

The elevation, slope, and curvature spectra of a wind roughaned sea surface NASA-CR-22471 00045 N74-15068

WIND MEASUREMENT

Remote wind profile measurement at optical fre using a spectral density approach 00071 474-17571 WIND PROFILER

INCO PROFILE & Remote wind profile measurement at optical frequ using a spectral density approach p0071 A74-1 p0071 A74-17571 using a spectral censity approach pour I A/F-1/for A proof of concept test of a method for determining the wind and pressure fields in the planetary boundary layer and measuring wave height over the ocean by means of a combination radar-passive microwave attimeter on Skylab p0039 N74-11221

Atmospheric measurements over the tropical oceans sing superpressure balloons p0041 N74-11283 using superpressure balloons WINTER

Application of ERTS-1 imagery to the study of caribou movements and winter dispersal in relation to prevailing snowcover --- in Alaska

[E73-11087] 00004 N74-10347 Application of ERTS-1 imagery to the study of caribou movements and winter dispensal in relation to preveiling

[E74 10120] b0007 N74-13047 WISCONSIN

Critical land resources inventory using ERTS date p0002 A74-14906

On multidisciplinary research on the application of remote sensing to water resources problems --- Wisconsin [NASA-CR-138280] p0053 N74-13102

Evaluation of the application of ERTS-1 data to the regional land use planning procese ··· Wise [E74-10178] ______ p0018 N74-14994

WRANGELL MOUNTAINS (AK) Glaciological and volcanological studies in the Wrangell Mountains, Alaska

[E74-1007B] p0031 N74-12137 WYOMING

Inventory of forest and rangeland resources, including forest stress [E73-11166]

p0004 N74-10349 Multidisciplinary research from ERTS-1 data ---- water depth messurement. Vallowatione Park, atmospheric effects, (eke ice surveillance, recreational land use, IFYGL imaga enhancement, water quality monitoring, oil pollution detection, mapping Iron compounds [E74-10097]

p0082 N74-13024 Utilizing ERTS-1 imagery for tectonic analysis through study of the Bighorn Mounteins Region [E74-10122] p0032 N74-13049

p0032 N74-13049 Inventory of forest and rangeland resources, including forest stress --- Black Hills, Manitou, Colorado, and Atlanta,

Georgia test sites [E74-10123] 00007 N74-13080 Inventory of forest and rangeland and detection of forest stress --- Manitou, Colorado, Atlanta, Georgia, and Black

Hills test sites [E74-10127] p0007 N74-13054

Vegetation analysis in the Laramle Basin. Wyoming from ERTS-1 imagery [E74-10145] p0007 N74-13071

Inventory of forest and rangeland resources, including forest stress --- Georgia, Colorado, and Black Hills test eites [E74-10181] p0008 N74-14029

[E74-10161] poulo in the Application of ERTS imagery to geologic mapping in the volcanic tarrane of northwest Wyoming [E74-10244] p0035 N74-15048

[E74-10244]

YELLOWSTONE NATIONAL PARK (ID.MT.WV)

A-33

Detection and delineation of faults by surface resistivity measurements: Gas Hills region, Fremont and Natrona Counties, Wyo. p0035 N74-15057

A semi-automated system for plotting and computer cataloging of remote sensing imagery p0057 A74-14886

v

YELLOWSTONE NATIONAL PARK (ID-MT-WY) Multidisciplinary research from ERTS-1 data --- wster depth messurement. Yellowstone Park, atmospheric effects, lake ice surveillance, recreational land use, IFYGL image enhancement, water quality monitoring, oil pollution determine composite (in composite)

Application of ERTS imagery to geologic mapping in the

00082 N74-13024

00035 N74.16040

detection, mapping iron compounds [E74-10097]

Icanic terrane of northwest Wyoming

х

X-Y PLOTTERS

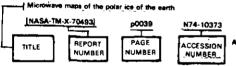
[E74-10244]

Earth Resources / A Continuing Bibliography (Issue 1)

JUNE 1974

Typical Personal Author Index Listing





Listings in this index are arranged alphabetically by personal author. The title of the document provides the user with a brief description of the subject matter. The report number helps to indicate the type of document listed (e.g., NASA report, translation, NASA contractor report). The page and accession numbers are located beneath and to the right of the title, e.g., p0603 N73-30864. Under any one author's name the accession numbers are arranged in sequence with the AIAA accession numbers appearing first.

Α

- ARALJAN, T. S. Analysis of snow cover distribution from aerophotography date over experimental mountain basin of Varzo n0053 N74-13348
- ABBOTT. J. K.
- The Skylark earth-observation platform 00070 A74-17520
- ABDEL-GHANI, A. H. An international outlook of the second fifteen years in pQ080 A74-14473
- ACKERMAN, S. Data acquisition and retrieval system for a geodetic rangefin
- [AD.766460] 00074 N74-11276 ADELMAN A The applications of remote sensing to hydrolog
- p0047 A74-12183 ADEY, A. W.
- Radio-frequency radiometry as a remote sensing technique in maritime reconnaissance and marine sciences in a northern environment
- p0075 N74-13154 CRC-TN-660 AGGERS, L. W.
- The development and implementation of orthophotography as a management tool by the Oregon State For Department D0002 A74-14901 AKVILONOVA, A. B.
- Cloud parameters measured from the Cosmos-384 p0037 A74-10780 satellite
- ALDRICH, R. C. Inventory of forest and rangeland resources, including forest stress p0004 N74-10349 [E73-11166]
- Inventory of forest and rangeland resources, including forest stre [E74-10123] p0007 N74-13050
- Inventory of forest and rangeland and detection of forest stress [E74-10127]
- o0007 N74-13054 Inventory of forest and rangeland resources, including forest stres
- p0008 N74-14029 [E74-10161] Projection-viewer for microscale aerial photography p0066 N74-14131
- [PB-223064/7] ALEXANDER. R. H. Urban and regional fand use analysis:" CARETS and
- Cansus Cities experiment package 00014 N74-11168 [E74-10047]
- Urban and regional land use analysis: CARETS and Cities experiment package Cansus p0014 N74-11169 [E74-10048]
- Urban and regional land use analysis: CARETS and Census Cities experiment package p0014 N74-11170 [F74-10049]
- Central Atlantic Regional Ecological Test Site (CARETS): A prototype regional environmental information syste [E74-10109] p0016 N74-1303 p0016 N74-13036

ALGAZI. R.

- An integrated study of earth resources in the state of California using remote sensing techniques [F74.10136] p0053 N74-14006
- Digital handling and processing of ramote sensing data p0065 N74-14013 ALGAZI, V.
- An integrated study of earth resources in the State of based on ERTS-1 and supporting aircraft data (ASA) pO082 N74-12124 [E74 10036] An integrated study of earth resources in the State of California based on ERTS-1 and supporting aircraft data.
 - volume 2 [E74-10066] 00015 N74-12133
- An integrated study of earth resources in the state of California based on ERTS-1 and supporting aircraft data [E74-10173] p0008 N74-14041 ALISHOURE
- A cloud physics investigation utilizing S [E74-10155] nO 00065 N74-14023 ALLEN. G. R.
- The design and use of special purpose processors for the mechine processing of remotely sense ensed data p0061 A74-17547
- ALMAZOV, L. V The determination of bright and special characteristics of the earth and the planets from space photographs by the methods of the optical correlation p0068 A74-12866
- AMATO, R. V. Facilitating the exploitation of ERTS-1 imagery using enhancement techniques
- [E74-10080] c0030 N74-11192 Study of application of ERTS-A imagary to fracture
- related mine safety hazards in the coal mining industry [E74-10083] p0030 N74-11195 [E74-10083] Facilitating the exploitation of ERTS imagery using snow
- ancement techniques [E74-10180] 00024 N74-14046 AMBABUCH B
- The applications of remote sensing to hydrology p0047 A74-12183
- ANDERSON, A. T. NDERSON, A. T. An ERTS-1 study of the land use and geophysical character of the Greet Selt Lake area p0047 A74-14875 ANDERSON, D.
- New England reservoir management [E74-10054] . 00049 N74-11175
- ANDERSON, D. M. Arctic and subarctic environmental analyses utilizing ERTS-1 imagery [E74-10005] p0049 N74-11146
- An ERTS view of Alaska, a regional analysis of earth
- and water resources based on satellite imagery [NASA-CR-136073] 00082 N 00082 N74-11280 Arctic and subarctic environmental analyses utilizing
- ERTS-1 imagery [E74-10017] 0050 N74-12114
- Arctic and subarctic environmental analyses utilizing ERTS-1 imagery [E74-10166] p0054 N74-14034
- ANDERSON, J. H.
- Identification, definition and mapping of terrestrial ecosystems in interior Alaska E74-10137 p0024 N74-13063
- ANDERSON J.R. A land use classification system for use with remote-nsor data p0012 A74-17551 sensor data
- ANDERSON, R. R.
- ERTS-1 data user investigation of wetlands ecold [E74-10003] 00049 N74-11144 ANIKOUCHINE, W. A.
- Acquisition and analysis of coastal ground-truth data for correlation with ERTS-1 imagery [E74-10023] p0063 N74-11158
- ANSON A Management and utilization of remote sensing data; Proceedings of the Symposium, Sioux Falls, S. Dak., Octob 29-November 1, 1973 p0057 A74-14872 ANTOS, R. L.
- Evaluation of EATS-1 image sensor spatial resolution in hatoaraphic form
- [E74-10006] p0072 N74-11147 Evaluation of ERTS-1 image sensor spatial resolution in photographic form [E74-10055] p0064 N74-11176

APPLEGATE, D. N.

- ERTS and aircraft multispectral scanner digital data users manual -0064 N74-11179 [ETA 10059]
- ADAL T Measurement of environmental pollution and its systemiz-
- APTIC.A2406 n0018 N74-14266
- The activities of the CERGH in the field of teledetection p0068 A74-12956 of terrestrial resources
- relief drawing for the
- n0022 474-19097
- Ramote sensing of the earth's reso benefits, methods Application p0079 A74-11204 AVIAS. J.
- The activities of the CERGH in the field of teledetection of terrestrial resources p0068 A74-12956 AVIION R.R.
- Regional geology subprogram: Geological interpretation of ERTS imagery of the occidental region of Bolivia [E74-10217]

в

BABOUR, K.

- A new method for the study of magne D0038 A74-17342 the 'sea shore' type BAEHR, H.-P.
- Tests for the determination of the metric accurac of ERTS multispectral pictures p0022 A74-18928 BAJCSY, R.
- A computer recognition of bridges, islands, rivers and n0013 A74-17555 lakes from satellite pictures RAKER J. R.
- icts in digital analysis of multi-sp Geometric of scanner /MSS/ data D0057 A74-14487 BAKER, V. R.
- Stream network analysis from proital and suborbital imagery, Colorado River Basin, Texas [E74-10050] p0049 N74-11171
- BALE, J. B.
- Environmental monitoring and assessment in southern California using remote sensing techniques p0017 N74-14012 BALMINO, G.
- Satellite radar altimetry Application to peodest D0021 A74-12797
- RADATH F T Microwave spectrometer on the Nimbus 5 Meteorological and geophysical data p0069 A74-15785
- BARLETTA, J. M. High resolution multispectral camera system for ERTS A & B p0067 A74-10110
- p0067 A74-10110 BARNES, J. C.
- RNES, J. C. Use of satellite data for mapping snow cover in the restorn United States p0047 A74-14882 western United States Study to develop improved spacecraft show survey
- methods using Skylab/EREP data [€74-10153] n0054 N74-14021 BARNETT, T. P
- The North Pacific Experiment: A study of large scale ocean and atmosphere fluctuations in the Pacif p0040 N74-11248
- BARR B G
- Research on the application of satellite remote sensing to local, state, regional, and national programs involved with resource management and [NASA-CR-136472] anvironmental quality p0083 N74-14093 BARR D. J.
- Industrial site study with remote sensing poor13 A74-18580
- BARRETT, A. H. Microwave spectrometer on the Nimbus 5 setellite
- Meteorological and geophysical data p0069 A74-15785 BARRINGTON, R. E. ERTS Quicklook system at PASS n0070 A74-16249
- BARTLE, E. R. measurements from satellites
- Air pollution me [NASA-CR-2324] p0019 N74-15347

- -tion ARMANGAU C
 - ASTAKHOVA, N. P. Experiments in the office decoding of serial photographs in combination with stereoscopic relief d production of maps in a scale of 1:25,000
 - AUSTEN, H -J

- Application of sutomated multispectral analysis to Delaware's coastal vegetation mapping
- 00037 A74-14486 BASHARINOV, A. E.
- Radiation temperatures of ground cover in the microv and infrared ranges measured from the Cosmos-384 p0067 A74-10779 satellite Cloud parameters measured from the Cosmos-384 D0037 A74-10780 satellite
- Effect of sea state on brightness temp p0041 N74-11282
- BAUMGARDNER, M. F. Land use classification of Marion County, Indiana by spectral analysis of digitized satellite data p0012 A74-17553
- BAZHEEVA, A. V. Experiments in the office decoding of aerial photographs in combination with stareoscopic relief drawing for the production of maps in a scale of 1:25.000 p0022 A74-19097
- **BEAN, B. R.** A note on the FM-CW radar as a remote probe of the p0041 N74-11265 Pacific trade wind inversion
- BEATTIE, 8. S. E. The earth resource Skylark - A progress report p0070 A74-17521
- BECK, G. A. poo67 A74-10110 High resolution multispectral carnera
- AAR BEHRENS, S. Evaluation of data utility for earth sciences from methodi-
- cal point of vi [E74-10249] p0035 N74-15050
- BEITZEL J. E. Geophysical investigations in Marie Byrd Land, Antarcp0022 N74-10345 tica
- BELMONT, A. D. Determination of stratospheric temperature and height gradients from Nimbus 3 radiation data
- p0067 A74-11338 BELON. A. E.
- Coordination and establishment of centralized faciliti and services for the University of Alaska ERTS survey of the Alaskan environment p0065 N74-1305B 1F74-10131
- BELYAVEV, V. I. Processing and theoretical analysis of oceanographic
- observation p0066 N74-15089 [JPRS-50808]
- RENSON & S. Operational uses of satellite data in agriculture p0002 A74-14905
- Remote sensing data as an sid to resource manag p0054 N74-14009 in northern Catifornia BENSON, C. S. Glaciological and volcanological studies in the Wrangall
- Intains, Ataska p0031 N74-12137 [E74-10078]
- BENSON, L A.
- Analysis of remotely sensed data for detecting soil missions p0003 A74-17581 limitations Land classification of the Lake Dakots Plain in South Dakota with remote sensing meth [NASA-CR-135841] da
- p0013 N74-10357 BEREGOVOI, G. T.
- Man and environment Remote sensing from space p0011 A74-12788 BERGE, K. D.
- Specelab Europe's participation in manned space flight and its long-term aspects p0080 A74-17182 [DGLR PAPER 73-075]
- BERGER, J. Application of laser techniques to geodesy and geophys-s p0021 A74-11728 ics.
- BERGSTEN, K. E. Evaluation of data utility for earth sciences from methodi-
- cal point of view [E74-10249] p0035 N74-15050 BERLIN, G. L
- A land use and environmental impact analysis of the p0018 N74-14073 Norfolk-Portsmouth SMSA BERNSTEIN, D. A.
- Are reforestation surveys with aerial photographs actical p0003 A74-18578 practical BERNSTEIN, R.
- Digital correction for high-resolution images 00059 A74-16266
- BIBERMAN, L.M. Perception of displayed information p0059 A74-16276
- BILLINGSLEY, F. C. Some digital techniques for enhancing ERTS imag p0069 A74-14890
- BJORKLUND, K.
- Assessment of resources in the central regional test p0017 N74-14011 BLACK, P. G.
- Use of satellite infrared imagery, airbome expendable bathythermographs and airbome precision infrared thatmometers to infer the mutual interaction of hurrican 00040 N74-11245 the upper mixed laver of the ocean BLACKWELL M. J.
- Offshore telemetering buoy for real-time monitoring of p0073 N74-11235 sensor performance

- Detection of ocean color changes from high altitud [NASA-TM-X-70559] p0045 N74-1506 p0045 N74-15061
- BOBERG, A. Photographic spectrophotometry and collection of data from a discharge of oil on water [ROA-2-C-2508-E1] p0017 N74-13159
- BOCK. P. ERTS-1 data user investigation of the use of ERTS
- imagery in reservoir management and operation [E73-11144] p0049 ft p0049 N74-10348 ERTS 1 data user investigation of the use of ERTS
- imagery in reservoir management and operation [E74-10223] p0055 M n0055 N74-15028 BODENHEIMER, R. E.
- ERTS-A imagery interpretation techniques in the Tennesoo Vailey
- [E74 10098] p0085 N74-13025 BOECKEL J. H.
- Third ERTS Symposium: Abstracts [E74-10027] p0081 N74-11161
- BOEOVARSSON, A. Satellite geological and geophysical remote sensing of tecland: Preliminary results of geologic, hydrologic, oceanographic, and agricultural studies with ERTS-1
 - p0033 N74-14996 [E74-10185]
- BOESE, P. Remote sensing of the earth's resources urces - Applications, p0079 A74-11204 henefits methods BOISSARD, P.
- The activities of the French Petroleum Institute /IFP, in the field of teledetection p0068 A74-1295 p0068 A74-12954 BOND, A. D.
- Automatic information extraction for land use and p0001 A74-14888 agricultural applications BONRUD, L O.
- The design and use of special purpose processors for the machine processing of remotely sensed data
- p0061 A74-17547 BOOVARSSON, A.
- Iceland Preliminary results of geologic, hydrologic oceanographic, and agricultural studies with ERTS-1 imagery p0080 A74-14874 BORDEN, F. Y.
- ERTS and eircreft multispectral scenner digital data users اعتبط p0064 N74-11179 [E74-1005B]
- BOSLEY, R. J. Use of feature extraction techniques for the texture and
- context information in ERTS imagery (REPT-2281-7) p0016 N74-12141 Interpretation and automatic image enhancement
- p0064 N74-12142 [REPT-2262-7]
- Kansas environmental and resource study: A Great Plains model n0010 N74-15034 [674.10229]
- BOSMAN, E. R. Experience with the program system Karin for the
- mapping of remote sensing information p0022 A74-17558 BOUCHILLON, C. W.
- Application of ERTS-A data to agricultural practices in the Mississippi Delta region p0006 N74-13039
- [E74-10112] BOWDEN, L W.
- An integrated study of earth resources in the State of Celifornia based on Skylab and supporting aircraft data [E74-10019] p0082 N74-12116 [E74-10019] 74-10019] Double the state of an integrated study of earth resources in the State of alfomic based on ERTS-1 and supporting sircraft data p0082 N74-12124 p0082 N74-12124 [E74-10036]
- An integrated study of earth resources in the State of Catifornia based on ERTS-1 and supporting aircraft data. volume 2 p0015 N74-12133 [E74-10068]
- An integrated study of earth resources in the state of California using remote sensing techniques [E74-10136] p0053 N74-14006
- Environmental monitoring and assessment in southern California using remote sensing techniques p0017 N74-14012
- An integrated study of earth resources in the state of California based on ERTS-1 and supporting sitcraft data [E74-10173] p0008 N74-14041 BOWKER, D.
- Investigation to relate the chlorophyll and suspended sediment content in the waters of the lower Chesapeake Bay to ERTS 1 imagery p0050 N74-11184
- [E74-10067]
- LC 4-10007] D0050 N74-11184 BOWLEY, C. J. Use at satellite dats for mapping snow cover in the western United States D0047 A74-14882 BRECKENRIDGE, R. M.
- Application of ERTS imagery to geologic mapping in the volcanic terrane of northwest Wyoming 0035 N74-15048 [F74-10244] BREED, C. S.
- A study of morphology, provenance, and movement of desert sand seas in Africa, Asia, and Australia [E74-10129] p0016 N74-13056
- A study of morphology, provenance, and movement of sent sand seas in Africa. Asia, and Australia p0017 N74-14051 [F74-10187]

BRISTOW, M.

- Development and field tests of a laser fluorosensor for p0012 A74-16241 ronmental monitoring BRITT, C. L., JR.
- Radar backscattering as a means for measuring ocean surface parameters using \$193 altimetry and \$190B shotography
- [E74-10092] p0039 N74-11202 Radar backscattering as a means for measuring ocean surface parameters using \$193 altimetry and \$1908
- photography [E74-10164] p0043 N74-14032 Rader backscattering as a means for measuring ocean surface parameters using S193 altimetry and S1908
- ohotoaraphy [E74-10209] n0044 N74-15017
- BRITTON G P
- The operation of radiosondes in the boundary layer over e sea p0041 N74-11264 the sea BROCKMANN, C.
- Application and evaluation of ERTS color composites for natural resources inventory [E74-10085] p0082 N74-11196
- BROCKMANN, C. E.

ABUNFILE D.

ERUNO, R. O.

BRYAN, J. W.

BRYAN, M. L.

Mastridi

[E74-10097]

BURCHER, E. E.

[E74-10036]

[F74-10065]

r emulov

BURGY, R. H.

systems

BURNS, J. J.

shelf [E74-10118]

BURSNALL W. J.

BUZNIKOV, A. A.

BURUNGAME, A. L

RURGY, R.

[AD-76672D]

manual engineering

Gravity model impro [NASA-TM-X-70550]

Bite

- Patroleum exploration subprogram: Geological interpretetion of proportional imagery from ERT5-A satellite [E74-10213] p0034 N74-1 p0034 N74-15020
- Hydrotogy subprogram: Preliminary study of the Salar de Uyuni and Coipasa region p0055 N74-15021 [E74-10214]
- Geomorphology subprogram. Geomorphological map of Occidental region of Bolivia, utilizing ERTS imagery [E74-10215] p0034 N74-15022
- Space photomap of the Subra Bolivia region [E74-10216] p0025 N74-15023 Regional geology subprogram: Geological interpretation
- of ERTS imagery of the occidental region of Bolivia [E74-10217] p0034 N74p0034 N74-15024
- Volcanism subprogram: Volcanological interpretation of the northern part of the Occidental Cordillara of Bolivia. utilizing ERTS imagery [E74-10218]
- p0034 N74-15025 BROOKS, L. W
- Radar satellite altimetry and ocean wave hei p0037 A74-12197 tion
- BROOKS, R. L. Applicability of Skylab ramota sensing for detection and onitoring of surface mining activities . p0032 N74-14028 [F74-10160]
- BROWN, S. C. Climatology and the space program p0081 A74-17858

Assessment of resources in the central regional test

An annotated bibliography of aerist remote sensing in

mprovement investiga

Ocean geoid determination investigation [NASA-TM-X-70551] p0045 N74-15074

ciplinery research from ERTS-1 deta

California based on ERTS-1 and supporting aircraft data [F74.10036] p0082 N74-12124

An integrated study of earth resources in the State of Celifornia based on ERTS-1 and supporting aircraft data.

An integrated study of earth resources in the state of California using remote sensing techniques [E74-10136] p0053 N74-14006

User requirements for the application of remote sensing

in the planning and management of water resource

An integrated study of earth resources in the state of California based on ERTS-1 and supporting aircraft data [E74-10173] p0008 N74-14041

Application of reel-time mass spectrometric techniques to environmental organic geochemistry, II - Organic matter in San Francisco Bay area water p0027 A74-17870

Sea, ice and surface water circulation, Ataskan continental

Spece Shuttle payloads; Proceedings of the Symposium. Washington, D.C., December 27, 28, 1972

Man and environment - Remote sensing from space p0011 A74-12788

Automatic focus control for facsimile

[NASA-CASE-LAR-11213-1]

An integrated study

p0017 N74-14011

p0041 N74-12202

p0045 N74-15063

p0082 N74-13024

p0072 N74-10420

n0015 N74-12132

p0054 N74-14008

p0041 N74-13045

p0079 A74-14102

of earth resources in the State of

C

CAMPBELL W. L

- Microwave maps of the polar ice of the earth [NASA-TM-X-70493] ____0039 N D0039 N74-10373 Nasa remote sensing of sea ice in AIDJEX
- p0040 N74-11223 Polar sea ice observations by means of microwave radiomata
- INASA-TM-X-705291 -0042 N74-12090 CARDENAS R Plant size, leaf structure, spectra, and chlorophyll content
- rian size, lear structure, spectra, and chlorobie of normal and chlorobie sorghum plents and correlations with density readings from aeriel, infrared color, positive film transparencies p0001 A74-14481 Plant size, etc., and serial films -0003 A74-18577
- CARLSON, P. R. Principal sources and dispersal patterns of suspended
- particulate matter in nearshore surface waters of the northeast Pacific Ocean [F74-10186] n0043 N74-14050
- CARLSON, R. F. nsing in lowa agriculture Barnet [E74-10020]
- D0004 N74-11155 Remote ser [E74-10167] sing in lows agriculture 50008 N74-14035
- CARLSON R. F. Break-up characteristics of the Chena River watershed
- central Alaska [E74-10151] p0054 N74-14019 CARNEGGIE. D. M.
- Remote sensing data as an aid to reso in northern California n0054 N74-14009 CARTER, V.
- Utilization of remotely-sensed data in the management D0047 A74-14880 of inland wetlends CARTER, W. D.
- ITER, W. D. Use of Space Shuttle for earth resource mapping, ventory and evaluation p0079 A74-14110 inventory and evaluation Evaluation of ERTS-1 data applications to geologic
- mapping, structural analysis and mineral resource inventory of South America with special emphasis on the Andes Mountain region p0030 N74-11190
- CASSIS, R. H. National data buoy sensor system p0073 N74-11251 CASTIN
- Application of remote sensing to selected Bureau of Racis mation projects
- p0031 N74-12128 [E74-10040] CATOF C
- A multisensor system for sirbome surveillance of oil pollution p0011 A74-12764 CHAMBERS, W
- HAMMER'S. w. An integrated study of earth resources in the State of California based on Skyleb and supporting eircraft data [E74-10019] p0092 N74-12116 [E74-10019]
- CHAN, H. L Toward RADSCAT measurements over the see and their interpretation [NA5A-CR-2328]
- p0043 N74-14269 CHANG D T
- RANG, D. T. Experimental evaluation of stm ospheric effects on radiometric measurement using the EREP of Skylab [E74-10139] p0074 N74-13065 CHANG, T. C.
- Microwave maps of the polar ice of the earth [NASA-TM-X-70493] p0039 N
- p0039 N74-10373 Polar sea ica observations by means of microwave radiometry [NASA-TM-X-70529] p0042 N74-13090
- CHEESEMAN, C. E., JR. A performance and cost analysis of sircraft and satellites
- for operational earth resources systems DO060 A74-14873
- CHEUNG, M. Automatic photointemretation for land use management
- in Minnesota [E74-10169] p0008 N74-14037 CHHIKARA, R. S.
- Estimation of proportions of objects and determination of training sample-size in a remote sensing application p0071 A74-17577
- CHILDS, J. F.
- Fault pattern at the northern end of the Death Valley -Furnace Creek fault zone. California and Nevada [E74-10205] p0033 N74-15013
- CHOW, M. D An iterative scheme for determining sea surface tempera-tures, temperature profiles, and humidity profiles from
- satellite-measured infrared data p0038 A74-19032 CHRISTOL C. Q.
- Space sensing of harm to the marine environment Damages in international isw p0011 A74-1290 CHURCHMAN, C. W. p0011 A74-12902
- An integrated study of earth resources in the state of An integrated study of services California using remote sensing techniques p0053 N74-14006 [E74-10138] Definition of earth resource policy and management mitigan in California p0082 N74-14007
- roblems in Celifornia CIPRA, J. E.
 - Mapping soil associations using ERTS MSS data p0002 A74-17560

CITRON, R. A.

- Skylab short-lived event alert program [E74-10147] D0032 N74.14015 CLAASSEN.
- Toward RADSCAT measurements over the sea and their
- [NASA-CR-2328] -0043 N74-14269 CLAPP I I
- On multidisciplinary research on the application of remote sensing to water resources problems [NASA.CR. 136780]
- p0053 N74-13102 p0075 N74-14069 Basic principles of remote sensing Evaluation of the application of ERTS-1 data to the nal land use planning proce
- regional lance [E74-10178] 0018 N74-14994 CLANTON M
- Synoptic observations at a global see n0022 A74-17523 CLERICI, E.
- Experience with the program system Karin for the mapping of remote sensing information p0022 A74-17558
- COLEMAN, V. nental monitoring and assessment in southern California using remote sensing techniqu
- ques ∞0017 N74-14012 COLEMAN, V. B.
- Evaluation of remote sensing in control of pink bollworm in cotton [F74.10026] -0005 N74-12117
- COLLINS, R. J. An evaluation of the suitability of ERTS data for the
- purposes of petroleum exploration [674.10020] p0030 N74-12119 COLLINS, W. G.
- A review of remote sensing research D0012 A74-17524
- COLVOCORESSES. A. P.
 - EROS cartographic progress p0022 A74-16265 Overall evaluation of ERTS imagery for cartographic ------[E74-10108] p0024 N74-13033
- Overall evaluation of ERTS imageor for cartoprephic - I (maile [E74-10183] p0025 N74-14049
- Overall evaluation of Skylab (EREP) images for cartographic application [E74-10220] 00025 N74-15028
- COLWELL B N
- An integrated study of earth resources in the State of California based on Skyleb and supporting aircraft data E74-10019] p0082 N74-12116 [274.10019] An integrated study of earth resources in the State of California based on ERTS-1 and supporting pircraft data (E74-10036) p0082 N74-12124
- (E74-10036) . p0082 N74-12124 An integrated study of earth resources in the State of California based on ERTS-1 and supporting aircraft data. ume 1
- [E74-10065] 00015 N74-12132 An integrated study of earth resources in the State of California based on ERTS-1 and supporting aircraft data,
- [E74-10066] p0015 N74-12133 An integrated study of earth resources in the state of
- using remote sensing technique California E74-10138 D0053 N74-14008
- Definition of earth resource policy and management problems in Celifornia p0082 N74-14007 User requirements for the app ication of remote sensing
- in the planning and management of water resource systems p0054 N74-14008
- Remote sensing data as an aid to resource management in northern California p0054 N74-14009 River meander studies n0054 N74-14010
- Assessment of resources in the central regional test te p0017 N74-14011
- site ental monitoring and as sment in southern California using remote sensing techniques
- p0017 N74-14012
- Digital handling and processing of remote saming data p0065 N74-14013 Investigation of atmospheric effects in image transfer p0075 N74-14014
- An integrated study of earth resources in the state of elifornia based on ERTS-1 and supporting sincraft data [74-10173] p0008 N74-14041
- [E74-10173] CONLAN, E. F.
- Operational products from ITOS scanning radiometer INDAA-TM-NESS-52 p0072 N74-10813
- COOLEY. M. E.
- Application of ERTS-1 imagery to detecting and mapping modern erosion features, and to monitoring erosional changes, in southern Arizone [E74-10074] p0029 N74-11189
- COOPER, 8. ERTS 1 data user investigation of the use of ERTS
 - magary in reservoir management and operation [E73-11144] p0049 N74-10348
 - New England reservoir manage [E74-10054] p0049 N74-11175 ERTS-1 data user investigation of the use of ERTS agery in reservoir management and operation
 - [F74-10223] p0055 N74-15028

COPE, P. E. G. Small earth resource survey rockets p0087 A74-11013 CORNELL C

Multivariate interactive digital analysis system / MIDAS/ A new fast multispectral recognition a n0071 A74-17580

DAVIS. J. C.

- CORNWELL, J. A. The comparative evaluation of ERTS-1 imagery for
- ince inventory in land use planning [E74-10196] p0018 N74-15000 COSGROVE, J. J.
- The design and use of special purpose processors for the machine processing of remotely sensed data p0061 A74-17547
- COTTRELL, D.
- Assessment of resources in the central regional test p0017 N74-14011 COULBOURN, W. C.
- ERTS-1 Virgin Islands experiment 589: Determine boundaries of ERTS and aircraft data within which useful water quality information can be obtained [E74-10197] pOC
- p0018 N74-15001 Summary of ERTS-1 Virgin Islands experiment 589 p0019 N74-15002
- Correlation of ERTS-1 and aircraft optical data with water quality parameters of Charlotte Amelie Marbor, St. Thomas 00019 N74-16003 Virgin Islands
- Water quality parameters of harbors of Charlotte Amalia st. Thomas, Virgin Islands: Acquisition of in situ water data, intercorrelation of selected water parameters, and
- data, intercorrelation of selected model and data, intercorrelation of these in situ biological, chemical and initial correlation of these in situ biological, chemical and physical data with ERTS-1 bulk CCT MSS bend 5 data po019 N74-15004 Data processing for the ERTS-1 Virgin Islands Experiment
- 590 n0066 N74-15005 COLUEON K.L.
- An integrated study of earth resources in the state of California using remote sensing techniques [E74-10136] p0053 N74-14008
- Investigation of etmospheric effects in image transfer p0075 N74-14014
- CRANE. R. B Feature extraction of multispectral data

Feature extraction of multispectral date

Unsupervised classification technique

CUSTANCE, N. D. E. Digitised analysis of Skylark rocket imagen

Wind dependence of radar sea return

of a data and information system

cal sempling by light electraft (USGS-BULL-1361)

CR088, F. R.

CROWDER, W. K.

CUMMINGS R.F.

CURRY, K. J.

CURRY R G

DAIBER, F.

DALEY. J. C.

DALTON. C. C.

DAUSES, M. A.

DAVENPORT, W.

DAVIDSON, A.

DAVIS. J. C.

6.00

[REPT-2266-7]

resources technology programs [DGLR PAPER 73-110]

forecasting [AD-767556]

- A0082 A74.17576 CRAWFORD, A. B.
- Sea-surface termerature by direct sampling p0040 N74-11255 CRICHTON, O
- Application of automated multispectral analysis to Delaware's coastal vegetation mapping 00037 A74-14486 CRIMMINS. T.

Snow and ice depth measurements by high range resolution radar p0048 A74-16247

An ERTS view of Alaska, a regional analysis of earth and water resources based on satellite imagery [NASA-CR-136073] p0082 N74-11280

An integrated system of geologic mapping and geochemi-

A study of the applicability of weather reder in streamflow

D

Application of eutomated multispectral analysis to Deleware's coastal vegetation mapping

Notes for the improvement of the spatial and spectral data classification method [NASA-TM-X-64801] p0066 N74-15058

Mapping of subsorface natural resources using pseudo-pise electromagnetic signals pO027 A74-17988

A design proposal for an experimental data acquisition and data processing system within the framework of earth

d pettern analysis in the Great Plain:

Espionage by satellites and international order

n0063 474-17576

vet as components p0058 A74-14887

p0031 N74-12162

n0053 N74-13413

p0070 A74-17522

D0037 A74-14488

D0037 A74-13868

p0081 A74-18266

o0059 A74-17206

p0031 N74-12146 B-3

Kansas environmental and resource study: A Great Plaine

[£74-10229] p0010 N74-15034 DAVIS. M. R.

- A study of the early detaction of insect infestations and density/distribution of host plants [E74-10171] p0008 N74-14039
- A study of the early detection of insect infestations and ensity/distribution of host plants E74-10174 o0008 N74-14042
- DAVIS, P. A. Precipitation estimates from meteorological satellite p0053 N74-13381 data
- DEATKINE, D Mission planning aspects of Skylab Earth Resources Experiment

[AIAA PAPER 73-619] p0079 A74-13202 DECELL H. P., JR.

- An iterative approach to the feature selection problem p0061 A74-17568 DEEAING. D. W.
- Monitoring the vernal advancement and retrogradation (green wave effect) of natural vegetation ([274-10113] 00008 N74-12040
- DEMATHIEU, P. The techniques of exploitation of ERTS-1 data us p0037 A74-12958 the FRALIT program
- DERE, W. Digital handling and processing of remote sensing data p0065 N74-14013
- DERYCKE, R. J. Eddies along a Gulf Stream boundary viewed from a any high resolution radiometer p0037 A74-11400 very Ocean current monitoring employing a new satellite mising technique p0037 A74-13700
- DEUTSCHMAN, W. A. Studies of images of short-lived events using ERTS
- p0082 N74-11193 [E74-10081] Studies of images of short-lived events using ERTS
- date [E74-10192] p0033 N74-14056
- DICKEY, F. M Moisture dependency of radar beckscatter from irrigated and non-irrigated fields at 400 MHz and 13.3 GHz p0002 A74-17488
- DINSTEIN, I Textural features for image classification
- p0063 A74-19081 DIRMHIRN, I.
- Microwave signatures of snow and fresh water ice [NASA-TM-X-70515] p0049 N74-10 p0049 N74-10381 DOOLEY, R. P.
- Radar satellite altimetry and ocean wave height estimate p0037 A74-12197 DOUGLAS, B. C.
- Analyses of precision reduced optical observations from the International Satellite Geodesy Experiment /ISAGEX/ periment /ISAGEX/ p0021 A74-12827
- DOUGLASS, T. J. Small earth resource survey rockets p0067 A74-11013
- DRAEGER W C Operational uses of satellite data in agricultur
- p0002 A74-14905 Remote sensing data as an aid to re in northern California ource manacer p0054 N74-14009 DREW, J. V.
- Evaluation of ERTS-1 imagery in mapping and managing soil and range resources in the Sand Hills region of Nebraska [E74-10245] p0010 N74-15049
- DRISCOLL L B. Remote sensing and the urban environment: essessment of usefulness p0018 N74-1 p0018 N74-14071
- DRISCOLL R. S. Inventory of forest and rangeland resources, including forest stress p0004 N74-10349
- [E73-11166] Inventory of forest and rangeland resources, including forest stress [E74-10123] o0007 N74-13050
- Inventory of forest and rangeland and detection of forest E74-10127 p0007 N74-13054
- inventory of forest and rangeland resources, including forest stress [E74-10161] p0008 N74-14029
- DUAN, J. R.
- Information preserving coding for multispectral data p0062 A74-17573

Ε

- EAGLEMAN, J. R. Detection of moisture and moisture related phenomena from Skylab
- p0005 N74-11191 [F74-10077] Detection of moisture and moisture related obenomena Investigations in progress SL2 and SL3 p0074 N74-13053 [E74-10126]
- Detection of moisture and moisture related phenomena from Skylab [E74-10188] p0008 N74-14052
- B-4

- EARL O. S.
- nation from remote sensed data p0060 A74-17525
- EASTMOND, R. J. Research on the application of satellite remote sent to local, state, regional, and national programs involved with resource management and environmental quality [NASA-CR-136472] p0083 N74-14093 p0083 N74-14093
- EBTEHADJ, K. Application of ERTS-1 imagery in geology and hydrology to selected test sites in Iran [AIAA PAPER 74-251] o0028 A74-18659
- FCKHART, D.
- Exparience with the program system Kann for the napping of remote sensing information p0022 A74-17558
- ECONOMY, R. Analyses and applications of multiple cycles of ERTS-1 imagery over County of Los Angeles - Assessment of data utility for urban development and regional planning p0011 A74-14877
- EDGERTON, A. T. A multisensor system for airborne surveillence of oil pollution p0011 A74-12764 p0011 A74-12764
- EGAN, W. G. ERTS-1 Virgin Islands experiment 589: Determine boundaries of ERTS and aircraft data within which useful
- water quality information can be obtained [E74-10197] p00 p0018 N74-15001
- Correlation of ERTS 1 and aircraft optical data with water guality parameters of Charlotte Amelia Harbor, St. Thomas. p0019 N74-15003 Virgin Islands EQUINTON. G.
- Application of real-time mass spectrometric techniquee to environmental organic geochemistry. II Organic matter in San Francisco Bay area water p0027 A74-17870 EGOROV, S. T.
- ation temperatures of ground cover in the microwave Rediation temperatures of ground cover in the microwava and infrared ranges measured from the Cosmos-384 satellite p0067 A74-10779 EHRENSPRECK, H. E.
- Pahranagat [E74-10206] Shear System, Lincoln County Nevada p0034 N74-15014 EKLUND, F.
- Conferences on remote sensing and USA [FOA-3-C-3689-E1] p0074 N74-13103 FLLEFSEN. R.
- rban land-use mapping by machine processing of ERTS-1 multispectral data - A San Francisco Bay Area example p0012 A74-17552 EMMERT, R. A.
- Multitemporal geometric distortion correction utilizing the affine transformation p0061 A74-17550 EPPES, T. A.
- EOS mapping accuracy study [NASA-CR-132820] p0022 N74-10354
- ERBSLOEH, F. GEOS, ESRO's first geostationary satellite p0072 A74-18903
- ERNST, B. F Ground stations, especially user stations for me oralogy and earth resources surveys - State of the art and develop
- mental trends [DGLR PAPER 73-111] o0059 A74 17207 ESPARZA, F.
- Planning applications in east central Florida [E74-10064] p0051 p0051 N74-12131 Planning applications in East Central Florida [E74-10140] p0017 I
- p0017 N74-13066 ESTES. J. E.
- An integrated study of earth resources in the State of California based on ERTS-1 and supporting aircraft data E74-10038] p0082 N74-12124 [E74-10036] An integrated study of earth resources in the State of California based on ERTS-1 and supporting aircraft data, olume 2
- [£74-10066] p0015 N74-12133 An integrated study of earth resources in the state of California using remote sensing techniques [E74-10136] p0053 N74-14006
- Assessment of resources in the central regional test te p0017 N74-14011
- An integrated study of earth resources in the state of California based on ERTS-1 and supporting aircreft data [E74-10173] p0008 N74-14041 EVANS M. A
- Vegetation analysis In the Laramie Basin, Wyoming from ERTS-1 imagery p0007 N74-13071 [E74-10145]

F

- FALCONER, A. Remote sensing for the Lake Ontario Hydrology Test ite p0047 A74-14883 Site
- FEINBERG, E. B. Application of ERTS-1 data to the protection and management of New Jersey's coastel en n0014 N74-11149 [F74-10010]
- FENTON, T. E. Remote sensing in Iowa agriculture
- [E74-10167] p0008 N74-14035

The second fifteen years in space: Proceedings of the Eleventh Goddard Merronal Symposium, Washington, D.C., March B, 9, 1973 p0079 A74-14463 FERGUSON H L

PERSONAL AUTHOR INDEX

- Precipitation network design for large mountainous p0053 N74-13330
- FERNANDEZ. A. C. Application and evaluation of ERTS color composites for natural resources inventory
- [E74-10085] p0082 N74-11196 FERNEYHOUGH, D. G.
- Digital correction for high-resolution images p0059 A74-16288
- FLEISCHER, P.
- To relate chlorophyll and suspended sediment content in the lower Chesapeake Bay to ERTS-1 imagery [E74-10021] p0049 N74-11156
- Investigation to relate the chlorophyll and suspended sediment content in the waters of the lower Chesepeake Bay to ERTS-1 imagery [E74-10087] p0050 N74-11184
- FLORES, C. V.
- Petroleum exploration subprogram: Geological interpre-ation of proportional imagery from ERTS-A satellite p0034 N74-15020 [E74-10213] FONTANEL Á.
- The activities of the French Petroleum Institute /IFP/ the field of teledetection p0068 A74-12954 in the field of teledetection FOF
- the held on tercourse IMAN, M. L Detection of ocean color changes from high altitudes Detection of ocean color changes from high altitudes p0045 N74-15061 [NASA-TM-X-70559] ORNES. A.
- Application of automatov means Delawara's coastal vegetation mapping p0037 A74-14486
- FORREST, R. B.
- EOS mapping accuracy study [NASA-CR-132820] p0022 N74-10354 FRANK, D.
- Microwave signatures of snow and fresh water ice [NASA-TM-X-70515] p0049 N74-1 p0049 N74-10381
- [NBD4-tm-------FRAZEE, C. J. Analysis of remotely sensed data for detecting soil p0003 A74-17561 FREDEN, S. C.
- Third ERTS Symposium: Abstracts [E74-10027] p0081 N74-11161
- FRIEDMAN, J. D. Thermal surveillance of volcannes of the Cascade Range
- utilizing ERTS DCP systems and imagery [E74-10103] p0031 N74-13030 FRIORIKSSON, S.
- Iceland Preliminary results of geologic, hydrologic, oceanographic, and agricultural studies with ERTS-1 DODED A74-14874 imagery
- Satellite geological and geophysical remote sensing of leeland: Preliminary results of geologic, hydrologic, oceanographic, and agricultural studies with ERTS-I imagery [E74-10185]
 - p0033 N74-14996
- FRY. R. H.

determination of the geoid 1E74-10138

determination of the geoid [£74-10199]

ULLER. M. R

FUNG, A. K.

[COO-1332-87]

interpretation [NASA-CR-2328]

[NASA-CR-2329]

planning and management

disaster assessment and damage

Solid waste and remote sensing

GAROFALO, D.

GATTO, L. W.

- General Electric Company Underwater Environmental Laboratory's zero G techniques applied to the enviro p0013 N74-10235 FURARA, D. M. J.
- Celibration and evaluation of Skylab eltimetry for geodetic determination of the geoid
- [F74-10013] p0023 N74-11151 Geodetic analysis of Skylab altimetry preliminary date -SL/2 EREP pass 9 [E74-10086]

Calibration and evaluation of Skylab altimetry for geodetic

Calibration and evaluation of Skytab altimetry for geodetic

Reptor conservation and management applications of

Toward RADSCAT measurements over the sea and their

A theory of microwave apparent temperature over the

Experimental application of remote sensing to solid waste

The Nicaragua earthquake - Aerial photography for

Arctic and subarctic environmental analyses utilizing ERTS-1 imagery [E74-10005] p0049 N74-11146

G

bio-telemetry studies from Cedar Creek Natural History

p0023 N74-11197

n0024 N74-13064

a0025 N74-15007

p0009 N74-14908

p0043 N74-14269

p0076 N74-14270

p0011 A74-14479

p0027 A74-17805

p0013 A74-18576

PERSONAL AUTHOR INDEX

An ERTS view of Alaska, a regional eligination and water resources based on satellite imagery pO082 N74-11280 An ERTS view of Alaska, a regional analysis of earth NASA-CR-136073 Arctic and subarctic environmental analyses utilizing imagery 1674.10017 p0050 N74-12114 Arctic and subarctic environmental analyses utilizing FRTS-1 imagery [F74-10166] 00054 NTA-14034 GAUR, V. K. Equipment for carrying out quantitative

netic model experiments n0077 474,14932 GAUSMAN H Plant size, etc., and serial films -0003 A74.18577

GALICHAAN H W Plant size, leaf structure, spectra, and chloronbyll content

riant size, real structure, spectra, and chiorophyli comtern of normal and chiorotic sorghum plants and correlations with density readings from aerial, infrared color, positive film transparencies p0001 A74-14481 GAUT. N. E.

Microwave spectrometer on the Nimbus 5 satellite -Meteorological and geophysical data p0069 A74-15785 GAUTREAUX M R

aircraft support 24-channel MSS CCT experiences and land use classification results n0013 474.17554

- GAVNONOV & C
- On computing the correction for sea-bottom topography in gravity profiling surveys [AD-766550] D0042 N74-13116
- GEONEY 1

Evaluation of feasibility of mapping seismically active faults in Alaska

IETA LOGASI D0029 N74-11166 Seismically active structural lineaments in south-central

Alaska as seen on ERTS-1 imagery [E74-10194] 50022 N74.14008 GEDNEY, L D.

Evaluation of feasibility of mapping seismically activa faults in Alaska [E74-10116]

n0037 N74-13043 GEDNEY, R. Airborne profiling of ice thickness using a short pulse

radar [NASA-TM-X-71481] D0050 N74-11204

GEDNEY, R. T. Application of SLAR for monitoring Great Lakes total CO COVEL p0048 A74-17808

Airborne profiling of ice thickness using a short pulse idar pO048 A74-17810 radar Application of SLAR for monitoring Great Lakes total

ice cover [NASA-TM-X-71473] p0039 N74-10360

GEIGER E Remote sensing of soil moisture with microwave diometers p0003 A74-19022

'radiometers GENZEL J. P

Analysis of German earth resources technology interests Uses and problems
 [DGLR PAPER 73-100] o0081 A74-17200

GENZEL, J.-P. Bampta sensing of the earth's resources - Applications

benefits, methods p0079 A74-11204 GERRERMANN & H

Plant size, leaf structure, spectra, and chlorophyll content of normal and chlorotic sorphum plants and correlations with density readings from aerial, intrared color, positive ilm transparencies p0001 A74-14481 film transparencies Plant size, etc., and serial films p0003 A74-18577

GERDING, R. B. Manned Earth Observatory - Possible contributions Manned Earth Observatory - Council towards enhanced understanding of the marine environ-p0038 A74-16105

GERLACH, R. Skylab's photographic workhorse p0070 A74-15800

GHOVANLOU, A. H. Preliminary design criteria, performance and limitations of an airborne laser bathymetric system

[AD-767391] n0076 N74-15154 GIFFORD D. L.

teristics of holographic stere p0068 A74-14478

GILBERT, J. EOS image data processing system definition stud [NASA-CR-132892] p0065 N74-1308

p0065 N74-13086 GILG, W. Study of the problems of data management for earth

p0057 A74-11205 inces missions GILMOUR, G. A.

National data buoy sensor system p0073 N74-11251 GLOERSEN, P.

- Remote sensing of soil moisture with microwa ers p0003 A74-19022 vave maps of the polar ice of the earth M-X-70493] p0039 N74-10373 radiometers Місточ
- [NASA-TM-X-70493] Microwave signatures of snow and fresh water ice [NASA-TM-X-70515] p0049 N74-10
- p0049 N74-10381 Polar sea ice observations by means of microwave rediometry [NASA-TM-X-70529]

p0042 N74-13090 GNAUCK, G. E.

A semi-automated system for plotting and computer cataloging of remote sensing imagery p0057 A74-14886

GOENBING D

Analyses and applications of multiple cycles of ERTS-1 imagery over County of Los Angeles - Assessment of data utility for urban development and regional planning ional planning p0011 A74-14877

Environmental monitoring and assessment in southern California using remote sensing techniques -0017 N74 14017

COLLICT C LLD1, c. Traditional research and teledetection at the National structs of Agmnomic Research _____0001_A74-12957 Institute of Agronomic Research

GOLDMAN, L.M.

- Characteristics of foreign photo maps [AD-765899] n0023 N74-10398 GOLDSTEIN, H. M.
- An annotated bibliography of serial remote sensing in coastal angineering [AD-766720] p0041 N74-12202
- GONZALEZ B C On the management and processing of earth resources -00080 474.17544 information
- CORDON, M. Multivariate interactive digital analysis system / MIDAS/
- A new fast multispectral recognition system p0071 474.17590
- GORODETSKII, A. K.
- Radiation temperatures of ground cover in the microwave and infrared ranges measured from the Cosmos-384 estallite n0067 A74-10779 Cloud parameters measured from the Cosmos-384 atellite p0037 A74-10780
- catellite GOSINK T Investigation to relate the chlorophyll and suspended
- sediment content in the waters of the lower Chesapeake Bay to ERTS-1 imagery [E74-10067] p0050 N74-11184
- GOTCHER W Definition of earth resource policy and management
- p0082 N74-14007 problems in California GOWER J. F. R.
- Remote sensing at the Marine Sciences Directorat /Pacific Region/ p0038 A74-1624 p0038 A74-16242 GRAMENOPOULOS, N.
- Automated thematic mapping and change detection of RTS-1 images p0022 A74-14897 FRTS-1 images Automated thematic mapping and change detection of
- ERTS-A images [E74-10236] oD025 N74-15041
- GREENTREE. W. Projection-viewer for microscale estial photoprap [PB-223064/7] p0066 N74-14131
- GREGG, L. E. Digital correction for high-resolution
- images p0059 A74-16266 GREGORY, A. F.
- Recent advances in deologic applications of rem sensing from space p0027 A74-12803 GREY. A. L
- Applications of remote sensing in urban and region planning p0011 A74-14878 GRIGGS, M
- Air pollution measurements from satellites [NASA-CR-2324] p0019
- p0019 N74-15347 GRIGOR'EV, A. A.
- Man and environment Remote sensing from space p0011 A74-12788
- GRIMALDI, J. E. SADE - A remote sensing system _____00069_A74-14898 GRYBECK D
- ERTS-A data as a teaching and research tool in the Department of Geology
- [F74-10117] p0082 N74-13044 GUILLEMOT. J.
- The activities of the French Patroleum Institute /IEP/ in the field of teledetection p0068 A74-12954 GUMERMAN, G. J.
- The hydrology of prehistoric farming systems in a central Arizona ecotone [E74-10175] n0055 N74-14043
- GUPTA, J. N.
- Machine boundary finding and sample classification of remotely sensed agricultural data p0003 A74-17578 GURK. H. M.
- The need for more information and lass data p0058 A74-14902
- GURVICH, A. S. Radiation temperatures of ground cover in the microwave and infrared ranges measured from the Cos
- p0067 A74-10779 satellite Cloud parameters measured from the Cosmos-384 satellite D0037 A74-10780
- GUSTAFSON, G. C. Numerical classification procedures in Ruvial geomorphol-
- p0048 A74-17562 ogy GUTTMAN, N. B.
- Climatology and the space program p0081 A74-17858 GUY. M.
- The activities of the French Petroleum Institute /IFP/ in the field of teledetection D0068 A74-12954

- HAAS, L
- Application of remote sensing to study nearshore circulation [NASA-CR-135827] n0038 N74-10356

HAUGEN D. P.

- HAAS. R. H. Monitoring the versal advancement and retrogradation
- (----effecti of natural vegetation [E74-10113] 00006 N74-13040 HAASE, E. F.
- A study to explore the use of orbital remote sension to determine native and plant distribution E74-10111
- HALLBERG, G. R Seasonal multispectral flood mundation manning in 0047 474 14979
- HALLUM C.R.
- Feature selection via an upper bound /to any degree tightness/ on probability of misclessification 00070 474-17567
- HAMID. M. A. K. Survey of radio frequency techniques for teledetection of soil moisture p0002 A74-16988
- HAMILTON, J. C. An integrated system of neologic manning and geochemical sampling by light aircraft [USGS-BULL-1361]
- 00031 N74-12162 HANNA
- Investigation to relate the chlorophyll and suspended sediment content in the waters of the lower Chesapeeke Bay to ERTS-1 imagery [E74-10067] p0050 N74-11184
- HANNAH I W
- Planning applications in east central Florida [E74-10064] n0051 p0051 N74 12131 Planning applications in East Central Florida [E74-10140] n0017 N74-13066
- HANSEN, J. H Color and color variation of a bardwood forest as imager
- p0001 A74-144R2 on color infrared film HANSON K I

Remote detection of ocean features in the Lesser Antilles using ERTS-1 data n0044 N74 15044 [F74, 10240]

HARALICK R M Textural features for image classification

n0063 A74-19081 Kansas environmental and resource study: A Great Plains model

Use of feature extraction techniques for the texture and

Interpretation and automatic image enhancement

Kensas environmental and resource study: A Great Plains

Applications of ERTS imagery to investigating land use

Evaluation of satellite imagery as an information service for investigating land use and natural resources (Skylab) [E74-10082] p0015 N74-11194

[E74-10237] pO019 N74-15042

Detection of moisture and moisture related phenomena

Detection of moisture and moisture related phenomena

Data acquisition for a remote sensing field measurem

A FORTRAN 4 computer program for determination of airborne camara and scanner variables in geologic remote

NT, W. G. A study of the early detection of insect infestations and ensity/distribution of host plants

A study of the early detection of insect infestations and density/distribution of host plants [E74-10174] p0008 N74-14042

Applications of remote sensing in urban and regional

The Arctic data buoy. A system for environmental anitoring in the Arctic p0073 N74-11240

Evaluation of satellite imagery as an information service

E. use classification system for use with remote-p0012 A74-17551

context information in ERTS imagery [REPT-2261-7]

[F74-10091]

[REPT-2262-7]

model [E74-10229]

HARDING, R. A.

HARDY E E

sensor data

[E74-10072]

HARDY, N

from Skylan

[E74-10077]

om Skylab

[E74-10188]

HARLAN, J. C.

HART, S. S

sensina

HART, W. G.

olanning

HAUGEN D. P.

[E74-10171]

HARTLMUELLER, G. J.

monitoring in the Arctic

PB-222862/5

GRIDS and DNR

and natural resources

facility

p0015 N74-12140

-0016 N74-12141

o0064 N74-12142

=0010 N74-15034

D0058 A74-14894

n0015 N74-11187

p0005 N74-11191

p0008 N74-14052

p0071 A74-17986

p0065 N74-14109

n0008 N74-14039

p0011 A74-14878

B-5

- HAUGEN, R. K. Arctic and subarctic environmental analyses utilizing ERTS-1 imagery p0049 N74-11146 F74-10005 An ERTS view of Alaska, a regional analysis of earth An EKIS view of Alaska, a regional analysis of earth and water resources based on satellite imagery [NaSA-CR-136073] D0082 N74-11280 [NASA-CR-136073] Arctic and subarctic environmental analyses utilizing ERTS-1 imagery [E74-10017] n0050 N74-12114 Arctic and subarctic environmental analyses utilizing ERTS-1 imagery p0054 N74-14034 E74-10166 HAY. C. M. Applications of remote sensing to agriculture p0009 N74-14076 HEASLIP, G. B. ERTS-1 Virgin Islands experiment 589: Determine boundaries of ERTS and sincreft date within which useful ater quality information can be obtained p0018 N74-15001 E74-10197 74-10197 Data processing for the ERTS-1 Virgin Islands Experiment p0066 N74-15005 5.89 HEATH, G. R. p0001 A74-12784 Hot spot determination HEIGHWAY, J. Airborne profiling of ice thickness using a short pulse en das p0050 N74-11204 NASA-TM-X-71481 HEIGHWAY, J. E. Airborne profiling of ice thickness using a short pub p0048 A74-17810 HELBIG. H. S. Fast automated analysis and classification of color pictures by signature and pattern recognition using a color scanner p0062 A74-17574 HELLER. R. C. Inventory of forest and rangeland resources, including forest stress [E73-11166] p0004 N74-10349 Inventory of forest and rangeland resources, including forest street [E74-10123] p0007 N74-13050 Inventory of forest and rangeland and detection of forest p0007 N74-13054 [E74-10127] Inventory of forest and rangeland resources, including forest stress [E74-10161] o0008 N74-14029 HEMPHUL W R Quantification of the luminescence intensity of natu p0069 A74-14692 materials HENDERSON, F. M Potential of land use mapping in the TVA with hyperaltitude and space photography 00016 N74-12188 [NASA-CR-136195] HENRY, M. R. Investigatio HENSEL, C. L. Throughout model of EROS Data Center
- p0058 A74-14900 HENSEY, M. D. ISEY, M. D. Industrial site study with remote sansing p0013 A74-18580 HERZOG, J. H. Comparative evaluation of spatial features in automatic
- Comparative evaluation of spotter functionagery land use classification from photographic imagery p0013 A74-17556
- The comparative evaluation of ERTS-1 imagery for resource inventory in land use planning [E74-10196] 00018 N74-15000 HESSIN. T. D.
- Quantification of the luminescence intensity of natural ateriats p0069 A74-14892 materials
- HICKMAN, G. D. Preliminary dasign critaria, performance and limitations of an airborne laser bathymetric system
- [AD-787391] p0076 N74-15154 HIEBER, R. H. Correlation of ERTS MSS data and earth coordinate
- p0061 A74-17557 systems Correlation of ERTS MSS data and earth coordinate \$¥816 [E74-10110] p0085 N74-13037
- HILL I. E. A computerised system for identifying changes in the
- earth's surface cover p0060 A74-17526 HODDER, D. T.
- Coastal bathymetric plotting [AD-767721] p0045 N74-15082 HOFFER, R. M
- An interdisciplinary analysis of multispectral satellite data for selected cover types in the Colorado Mountains, using sutomatic data processing techniques [E74-10195] DOOD9 N74-14998
- An interdisciplinary analysis of multispectral satellite data for selected cover types in the Colorado Mountains, using sutomatic data processing techniques Eutomatic dat [E74-1020B] D0086 N74-15016
- An interdisciplinary analysis of multispectral satellite data for selected cover types in the Colorado Mountains, using eutomatic data processing techniques [E74-10227] p0009 N74-15032
- B-6

- HOFFMAN, R.
- Assessment of resources in the central regional test p0017 N74-14011
- HOFFMANN, R. J. Pattern analysis and recognition techniques applied to the identification of ecological anomalias p0013 A74-17565
- Deriving spectral and spatial features to establish a hierarchical classification system p0082 A74-17575 p0062 A74-17575 HOLLEY, W. A.
- The JSC clustering program ISOCLS and its applica tinne n0063 A74-17579 HOLLYDAY, E. F.
- The hydrologic significance of faults in the Great Smoky Mountains National Park p0054 N74-14040
- [E74-10172] HOLMES, R. E.
- Multichannel image analysis system p0057 A74-12778 HOLTZMAN, J. C.
- Moisture dependency of radar backscatter from irrigated and non-irrigated fields at 400 MHz and 13.3 GHz pD002 A74-17488 HONEY, F. R.
- Multispectral signatures in relation to ground control signature using nested sampling approach [E74-10189] p0075 N74-14053 HONIKMAN, T.
- Image data processing system requirements study Volume 2: Appendixes [NASA-CR-132853]
- n0063 N74-10180 Image data processing system requirements study.
- Volume 1: Analysis [NASA-CR-132852] p0063 N74-10385 EOS image data processing system definition study [NASA-CR-132892] p0065 N74-13088 p0065 N74-13086
- HOOS. I.
 - Definition of earth resource policy and management problems in California p0082 N74-14007 HOOSTY, J. R.
 - ERTS and aircraft multispectral scanner digital data users алыа [E74-10058] p0064 N74-11179

 - EPA-10050; HOPPIN, R. A. Utilizing ERTS-1 imagary for tectonic analysis through study of the Bighorn Mountains Region [E74-10122] p0032 N74-13049 HORNUNG, R. J.
- Application of Founer analysis to multispectral/spatial cognition p0058 A74-14889 HORVATH. R.
 - Multidisciplinary research from ERTS-1 [E74-10097] p0 p0082 N74-13024 Oil pollution detection, monitoring and law enforcement
- [E74-10241] o0019 N74-15045 HOUSTON, W.
- Development and field tests of a laser flu environmental monitoring p0012 A74-16241 HOVIS, W. A.
- Detection of ocean color changes from high altitudes INASA-TM-X-70559 p0045 N74-15081 HOVLAND, D. N.
- Determination of stratospheric temperature and height gradients from Nimbus 3 radiation data . 00067 A74-11338
- HOWARD, W. B. Remote sensing and the urban e assessment of usefulness p n0018 N74-14071 HOYER, B. E.
- Seasonal multispectral flood inundation manning lowa p0047 A74-14879 HSU. S.-Y
- J. S.-Y. Population estimation from ERTS imagery Methodology p0011 A74-14488 and evaluation HULT, J. C.
- Applicability of ERTS for surveying Antarctic iceberg [E74-10200] n0044 N74-15008
- HULT, J. L Applicability of ERTS to Antarctic iceberg resources [E74-10198] DOMA hits 15000
- p0044 N74-15006 HUMISTON, H. A A peripheral change detection proces
- 00058 A74-14896 HUNING, J.
- Environmental monitoring and assessment in southern California using remote sensing techniques p0017 N74-14012
- HUNTINGTON, G. L. An integrated study of earth resources in the State of California based on ERTS-1 and supporting aircraft data [E74-10036] p0092 N74-12124
- An integrated study of earth resources in the State of California based on ERTS-1 and supporting aircraft date. volume 2 [E74-10066]
- p0015 N74-12133 An integrated study of earth resources in the state of slifornis based on ERTS-1 and supporting alicraft data 74-10173 p0008 N74-14041 [E74-10173] HURD, D. J.
- A sami-automated system for plotting and computer cataloging of remote se insing imagery p0057 A74-14886

Environmental monitoring and assessment in southern Catifornia using remote sensing techniques p0017 N74-14012

I

ILIJIC, G. M.

- Hydrology subprogram: Preliminary study of the Salar de Uyuni and Coipase region [E74-10214] p0055 N74-15021
- INABA, H.
- Laser-Raman radar for the remote measurement of atmospheric molecular constituents p0068 A74-13138 INGELS F.
- Study of the application of remote sensing data to land use planning on the Mississippi Gulf Coast [E74-10115] p001 INGELSTAM, L p0016 N74-13042
- The systems structure and the evaluation of future trends in a study of sulfur as an environmental po [PT-1972:1] p00
- p0017 N74-13291 INGLE, S. J.
- A study of the early detection of insect infestations and density/distribution of host plants 00008 N74-14020 [E74-10171]
- A study of the early detection of insect infestations and density/distribution of host plants [E74-10174] p0008 N74-14042
- ISACHSEN, Y. W.
- Spectral geological content of ERTS-1 imagery over a variety of geological terranes in New York State 00027 A74-14891

. I

- JACOBOWITZ, H.
- A cloud physics investigation utilizing Skylab data [E74-10155] p0065 N74-14023 JAFFE, L
- The United States earth resources survey program and ERTS experiments benefit highlights [AIAA PAPER 74-249] p0081 A74-18657
- JAIN. R. K. Effects of construction and staged filling of reservoirs
- on the environment and ecology p0017 N74-14036 E74-10168 JANCAITIS, J. R.
- Weighting function techniques for storage a of mass remote sensing data p0061 a nd enelveie p0061 A74-17559 JANDA, R. J.
- Principal sources and dispersel patterns of suspended particulate matter in nearshore surface waters of the northeast Pacific Ocean
- [E74-10186] p0043 N74-14050 JAYROE, R. R., JR.
- Unsupervised classification techniques as components of a data and information system p0058 A74-14887 A brief description of an Earth Resources Technology
- Satetlite (ERTS) computer data analysis and managame program [NASA-TM-X-64793] nDO65 N74-12165
- JELACIC, A. J.
 - The interdependence of take ica and climate in central North America pD054 N74-14017 [E74-10149]

JENKIN, K. R.

- Setting it together Multispectral imager data and the set community p0057 A74-12777 user community Development and flight test of the Multichannel Ocean Color Sansor (MOCS)
- [NASA-CR-2311] o0074 N74-11290
- JENKINS, D. W. Collection and analysis of remotely sensed data from the Rhode River estuary watershed [NASA-CR-62097] p0051 N74-12166
- JIRBERG, R. J.
- Application of SLAR for monitoring Great Lakes total a cover p0048 A74-17608 ica cove Application of SLAR for monitoring Great Lakes total
- ICe cover [NASA-TM-X-71473] 00039 N74.10360
- JOHNSON, C. W.
- Environmental monitoring and assessment in southern Catifornia using remote sensing techniques p0017 N74-14012 JOHNSON, G. F.
- Manned Earth Observatory Possible contributions towards enhanced understanding of the marine enviro
- p0038 A74-16105 ment JOHNSTON, E. J.
- Microwave spectrometer on the Nimbus 5 satellits -Meteorological and geophysical data p0069 A74-15785 JONES, E. S. O. Digitised analysis of Skylark rocket imagery
- p0070 A74-17522 JUDE 9. J.
- The Skylark earth-observation platform n0070 A74-17520
- JUNKINS, J. L
 - Weighting function techniques for storage and analysis of mass remote sensing data pOD61 A74-17559

.

•

HUTCHINSON, C.

к

KAHAN, A. M.

- Manitor weather conditions for cloud seeding control [E74-10146] n0052 N74-13072 KAHN W D
- Gravity model improvement investigation 00045 N74-15083
- Ocean geoid determination investigation [NASA-TM-X-7055 t] p0045 N74-15074 KAN F P
- The JSC clustering program ISOCLS LS and its applica-p0063 A74-17579 tions KANE D
- Break-up characteristics of the Cheng River watershed control Alacka [E74-10151] n0054 N74-14019
- KANEMASU, E. T Kansas environmental and resource study: A Great Plains model
- [E74-10091] p0015 N74-12140 Wheat: Its water use, production and disease detection and mediation
- And prediction [REPT-2263-7] 00006 N74-12143 Kanses environmental and resource study: A Great Plains mode
- [E74-10229] DOD10 N74-15034 KASHIWAZAKO K
- Measurement of environmental pollution and its systemization [APTIC-42405] n0018 N74-14266
- KATZ Y H Optical instrumentation engineering in science, technol-ogy and society; Proceedings of the Sixteenth Annual Technical Meeting, San Mateo, Calif., October 16-18.
- 1072 D0067 A74-12750 KATZBERG, S. J. Automatic focus control for facsimile [NASA-CASE-LAR-11213-1]
- n0072 N74-10420 KAWANO, Y.
- Marine mateorological buoys of the Japan Meteorological 00073 N74-11739 MELLED 14
- Skylab A proposal aerotriangulation with very small scale photography
- [E74-10191] p0025 N74-14055 KELLY, G. L. Use of feature extraction techniques for the texture and
- information in ERTS imagery ontexi [REPT-2261-7] DO016 N74-12141
- Interpretation and automatic image enhancement fecility [REPT-2262-7] 00064 N74-12142
- KEAUT, E. G. The Arctic data buoy. A system for environmental
- monitoring in the Arctic KETCHAL, R. p0073 N74-11240
- A multisensor system for sirborne surveillance of oil p0011 A74-12784 KETTIG, R. L
- Machine boundary finding and sample classification of smotely sensed agricultural data p0003 A74-17578 KEYES, D. L
- Critical land resources inventory using ERTS data p0002 A74-14906
- KHRUNOV E V Man and environment - Remote sen nsing from space p0011 A74-12788
- #18280 0 W Critical land resources inventory using ERTS data
 - D0002 A74-14906 Characteristics of remote sensing systems
- KING. C. Moisture dependency of rader backscatter from irrigated
- and non-irrigated fields at 400 MHz and 13.3 GHz p0002 A74-1748B
- KINSMAN, F. F. ERTS 1 imagery use in reconnaissance prospecting: Evaluation of the commercial utility of ERTS-1 imagery in structural reconneissance for minerate and petroleum [F74-10007] p0028 N74-11148
- KINVIDA. L Computerized interpretation of ERTS data for forest anagement p0003 A74-17583
- management Automatic photointerpretation for land use management
- p0016 N74-13028 [F74-10101] Automatic photointerpretation for land use management in Minnesote
- 00008 N74-14037 [E74-10169]
- KISTLER, A. Multivariate interactive digital analysis system /MIDAS/ A new fast multispectral recognition system
- p0071 A74-1758D KIEMAS V
- Application of automated multispectral analysis to Delaware's coastal vegetation mapping 00037 A74-14486 Mapping coastal vegetation, land use and environmental
- impact from ERTS-1
- p0081 N74-11186 Megping costal vegetation, land use and environmental impost from ERTS-1 [674-10132]

- Monitoring coastal water properties and circulation from COTC 1 p0042 N74-13060 [F74.10133]
- LEVA-VOI33 p0042 N74-13060 Skylab/EREP application to ecological, geological and oceanographic investigations of Delaware Bay [E74-10204] p0083 N74-15012
- KI05KO. S. M Analyses of precision reduced antical observations from the International Satellite Geodesy Experiment /ISAGEX/ p0021 A74-12827
- KOBAVASI, T. Laser-Aaman radar for the remote measurement of p0068 A74-13138 tmospheric molecular constituents KOCH B
- Geological study in the southern part of Madagi [E74-10090] D0030 N74-1 p0030 N74-11201 KOEHLER, R. A.
- Airborne spectroscopić measurement over wate -0048 A74-18245 KOELBL, O.
- Combined restitution of aerial and satellite obotographs for topographic mapping KOMAR, C. A. p0021 A74-10340
- Directional properties of coal and their utilization in underground gasification experiments [BM-7PR-73] p0031 N74-12159
- KONDRAT'EV K IA Man and environment - Remote sensi
- nsing from space p0011 A74-12788 KOTORSKALA V G Experiments in the office decoding of aerial photographs
- in combination with stereoscopic relief drawing for the production of maps in a scale of 1:25,000 n0022 A74-19097
- KOTTIOWSKI E E Geologic analysis and evaluation of ERTS-A imagery for the State of New Maxico
- [E74-1000B] 0030 N74 12111 Geologic analysis and evaluation of ERTS-A imagery for
- the state of New Mexico [E74-10159] p0032_N74-14027 KRATKY V
- Cartographic accuracy of E.R.T.S. imag p0021 A74-14489
- KRAUS S Assessment of resources in the central regional test in pOD17 N74-14011 site
- KRIEGLER, F Multivariate interactive digital analysis system / MIDAS/ - A new fast multispectral recognition system
- D0071 A74-17580 KROECK, R. M.
- A semi-automated system for plotting and computer cataloging of remote sensing imagery p0057 A74-14886 KRUMPE, P. F.
- A regional approach to wildland resource distributional analysis utilizing high eltitude and earth orbital imagery 0001 A74-14483
- ERTS-1 analysis of wildland resources es using menual and p0001 A74-14878 automatic techniques
- Remote sensing data as an aid to res in northern California p0054 N74-14009 KRYLOVA, M. S.
- Cloud parameters measured from the Cosmos-384 tellite p0037 A74-10780 estaliita KUBIK K
- Experience with the program system Karin for the mapping of remote sensing information p0022 A74-17558
- KUHIMEY . E. L.
- Critical fand resources inventory using ERTS data p0002 A74-14906 KURASHIGE, T.
- Computer-aided shipboard upper-air observation sys-m .pO064 N74-11261 KURSKAIA A A
- Redistion temperatures of ground cover in the microwave and infrared ranges measured from the Cosmos-384 p0067 A74-10779 e et allite KUSSMAUL S.
- Volcanism subprogram: Volcanological interpretation of the northern part of the Occidental Conditian of Bolivia, utilizing ERTS imagery
- (F74-10218) p0034 N74-15025 KUTUZA, B. G.
- Cloud perameters measured from the Cosmos-384 ttellite p0037 A74-10780 satellite

L

- LACHOWSKI, H. M.
- ERTS and aircraft multispectral scenner digital data users
- E74-10058 n0064 N74-11179 LALLY, V. E.
- Atmospheric measurements over the tropical oceans using superpressure balloons p0041 N74-11263 LAMPERT S
- Multivariate interactive digital analysis system /MIDAS/ A new fast multispectral recognition system
- p0071 A74-17580 LANDGREBE, D. A.
- Machine boundary finding and sample classification of remotely sensed agricultural data p00003 A74-17578

- A study of the utilization of FRTS-1 data from the Wahash F74-10125 00007 N74-13052
- The application of remote sensing technology to the solution of problems in the management of resources in Indiana
- Inglane INASA-CR-136470 00083 N74-14090
- LAPIDES, M. E. Aircraft multispectral data systems - Why use them p0069 A74-14485
- IER, D. T. ERTS-1 analysis of wildland resources using manual and itomatic techniques p0001 A74-14876 automatic techniques
- An integrated study of earth resources in the State of California based on ERTS-1 and supporting aircraft data [E74-10036] pO082 N74-12124
- Remote sensing data as an aid to resource managament porthern California p0054 N74-14009 in northern California
- In northern California putter integrated study of earth resources in the state of California based on ERTS-1 and supporting sircreft data [E74-10173] p0008 N74-14041 Application of remote sensing in forestry
- p0008 N74-14075 LAVROVA, N. P.
- Brightness maps of the earth, plotted from Zond interplanp0021 A74-12579 etary probe photographic data The determination of bright and spacial characteristics
- of the earth and the planets from space photothe methods of the optical correlation p0068 A74-12866 LAWRENCE, R. D.
- The comparative evaluation or comparative evaluation or comparative evaluation or company source inventory in land use planning p0018 N74-15000 E74-10196
- LEAGUE, L. Detection of maisture and maisture related chanomena
- from Skylah [E74-10077] o0005 N74-11191
- Detection of moisture and moisture related phenomena from Skylab [F74-10188] 00008 N74.14052
- IEE K ices investigations
- EE, K. Geologic and mineral and water resources in in wastern Colorado, using Skylab EREP data [E74-10014] p0028 p0028 N74-11152
- Geologic and mineral and water resources investigations vestern Colorado, using Skylab EREP date [E74-10202] p0033 N74-15010
- Geologic and minaral and water resources investigations in western Colorado, using Skylab EREP data [E74-10274] p0034 N74-15029

The aliasing problems in two-dimensional sempled

Remote sensors - Prospects and limitations p0069 A74-14910

Microwave spectrameter on the Nimbus 5 satellite Meteorological and geophysical data p0069 A74-15785

Application of ERTS-1 imagery to the study of caribou

Application of ERTS-1 imagery to the study of caribou

movements and winter dispersal in relation to prevailing

ADP of airborns line scan imagery for near-shor

Facilitating the exploitation of ERTS-1 imagery using

Study of application of ERTS-A imagery to fracture-

Facilitating the exploitation of ERTS imagery using snow

Urban and regional land use analysis: CARETS and

Urban and regional land use analysis: CARETS and

LEWIS, L N. Evaluation of remote sensing in cantrol of pink bollworm

Evaluation of data utility for earth sciences from methodi-cal point of view [E74-10249] p0035 N74-15050

related mine safety hazards in the coal mining industry [E74-10083]

Review of European space projects after 1980

movements and winter dispersal in relation to prevailing

p0040 N74-11222

D0070 A74-16281

o0004 N74-10347

n0007 N74-13047

p0037 A74-14484

p0030 N74-11192

p0030 N74-11195

p0024 N74-14046

p0080 A74-14472

oD014 N74-11168

p0014 N74-11170

p0005 N74-12117

p0035 N74-15050 B-7

Remote sensors and their application to oce

LEFOHN A S

monitarina LEGAULT, R

imagery

LEHMANN I

LENOIR, W. B.

[F73.11087]

snowcover [E74-10120]

LESCHACK. L A.

bathymetry

LESHENDOK T

(F74, 10080)

LEVY. M

LEWIS, J.

[E74-10026]

.

LIDMAR-BERGSTROEM, K.

now enhancement techniques

Cansus Cities experiment package [E74-10047]

Consus Cities experiment package [E74-10049]

enhancement techniques [E74-10180]

LENT P.C.

LIGGETT, M.	
A reconnaissance space sensing in	vestigation of crustal
structure for a strip from the eastern	Sierra Nevada to the
Colorado Ptateau [E74-10018]	p0030-N74-12115
LIGGETT, M. A.	
Fault pattern at the northern and	of the Death Valley -
Furnace Creek fault zone, California a	nd Nevada
[E74-10205]	p0033 N74-15013 oln County, Nevada
Pahranagat Shear System, Linc [E74-10206]	p0034 N74-15014
A reconnaissance space sensing in	vestigation of crustal
structure for a strip from the eastern	Sierra Nevada to the
Colorado Plateau	
[E74-10207]	p0034 N74-15015
LIN, W. Detection of moisture and moisture	e related obsocrates
from Skylab	e leieten printinitieren
[E74-10077]	p0005 N74-11191
Detection of moisture and moisture	s related phenomena
from Skylab	p0008 N74-14052
(E74-10188) LIND, A. O.	DOOR N/4-14025
Application of ERTS-1 imagery in th	e Vermont-New York
dispute over pollution of Lake Champ	
[E74-10062]	p0014 N74-11183
LIND, H.	and anti-control but
Hydrographic verification of we remote sensing	pOO48 A74-18579
LINDENLAUB, J. C.	poorto 7114-10070
The role of computer networks in	
analysis	p0060 A74-17545
LINDGREN, D. T.	
Urban-field land use from RB-57 Boston and New Haven areas	photography: Ina
[NASA-CR-136078]	p0015 N74-11213
LINDQVIST, S.	
Evaluation of data utility for earth sc	ences from methodi-
cal point of view	p0035 N74-15050
[E74-10249]	
LINDSAY, J. E., JR. Mapping of subsurface natural reso	ources using pseudo-
noise electromagnetic signals	p0027 A74-17988
LINGENFELTER, R. E.	
River meander studies LOCKMAN, W. O.	p0054 N74-14010
Potential of land use mapping in t	he TVA with hyper-
situtude and space photography	
[NASA-CR-136195]	p0016 N74-12188
[NASA-CR-136195] LOVKAY, J., JR.	
[NASA-CR-136195] LOVKAY, J., JR. NEXAIR: Development of a new	upper-air sounding
[NASA-CR-136195] LOVKAY, J., JR. NEXAIR: Development of a new system	
[NASA-CR-136195] LOVKAY, J., JR. NEXAIR: Development of a new system LOWE, C. N.	upper-air sounding
[NASA-CR-136195] LOVKAY, J., JR. NEXAIR: Development of a new system LOWE, C. H. Datermination of species [E74-10089]	upper-air sounding
[NASA-CR-136195] LOVKAY, J., JR. NEXAIR: Development of a new system LOWE, C. H. Datermination of species [E74-10089] LOWMAN, P. D., JR.	p0073 N74-11260
[NASA-CR-136195] LOVKAY, J., JR. NEXAIR: Development of a new system LOWE, C. N. Datermination of spocies [E74-10089] LOWMAN, P. D., JR. Earth observations from space: Out	p0073 N74-11260
[NASA-CR-136195] LOVKAY, J., JR. NEXAIR: Development of a new system LOWE, C. H. Datermination of spocies [E74-10089] LOWMAN, P. D., JR. Earth observations from space: Out sciences	p0073 N74-11280 p0075 N74-11280 p0005 N74-11200 look for the geological
[NASA-CR-136195] LOVKAY, J., JR. NEXAIR: Development of a new system LOWE, C. H. Datermination of species [E74-10089] LOWMAN, P. D., JR. Earth observations from space: Out sciences [NASA-TM-X-70519]	p0073 N74-11260
[NASA-CR-136195] LOVKAY, J., JR. NEXAIR: Development of a new system LOWE, C. H. Datermination of species [E74-10089] LOWMAN, P. D., JR. Earth observations from space: Out sciences [NASA-TM-X-70519] LUDWICK, J. C. Investigation to relate the chlorog	v uppar-air sounding p0073 N74-11280 p0005 N74-11200 look far the geological p0031 N74-12157 phyll and suspended
[NASA-CR-136195] LOVKAY, J., JR. NEXAIR: Development of a new system LOWE, C. H. Datermination of species [E74-10089] LOWMAN, P. D., JR. Earth observations from space: Outl sciences [NASA-TM-X-70519] LUDWICK, J. C. Investigation to relate the chlorop sediment content in the waters of th	v uppar-air sounding p0073 N74-11280 p0005 N74-11200 look far the geological p0031 N74-12157 phyll and suspended
[NASA-CR-136195] LOVKAY, J., JR. NEXAIR: Development of a new system LOWE, C. H. Determination of species [274-10089] LOWMAN, P. D., JR. Earth observations from space: Out sciences [NASA-TM-X-70519] LUDWICK, J. C. Investigation to relate the chlorop sediment content in the waters of th Bay to ERTS-1 imagery	p0073 N74-11260 p0073 N74-11260 p0005 N74-11200 look far the geological p0031 N74-12157 phyll and suspended le lower Chesapeake
[NASA-CR-136195] LOVKAY, J., JR. NEXAIR: Development of a new system LOWE, C. H. Datermination of species [E74-10089] LOWMAN, P. D., JR. Earth observations from space: Out aciences [NASA-TM-X-70519] LUDWICK, J. C. Investigation to relate the chlorop sediment content in the waters of th Bay to ERTS-1 imagery [E74-10067]	v uppar-air sounding p0073 N74-11280 p0005 N74-11200 look far the geological p0031 N74-12157 phyll and suspended
[NASA-CR-136195] LOVKAY, J., JR. NEXAIR: Development of a new system LOWE, C. N. Determination of spocies [E74-10089] LOWMAN, P. D., JR. Earth observations from space: Outl sciences [NASA-TM-X-70519] LUOWICK, J. C. Investigation to relate the chlorog sediment content in the waters of th Bay to ERTS-1 imagery [E74-10067] LUOWICK, C. B.	v uppar-air sounding p0073 N74-11280 p0005 N74-11280 look far the geological p0031 N74-12157 phyll and suspended te lower Chesapeake p0050 N74-11184 atallites
[NASA-CR-136195] LOVKAY, J. JR. NEXAIR: Development of a new system LOWE, C. H. Determination of spocies [E74-10089] LOWMAN, P. D., JR. Earth observations from space: Out aciances [NASA-TM-X-70519] LUOWICK, J. C. Investigation to relate the chlorop sediment content in the waters of th Bay to ERTS-1 imagery [E74-10067] LUDWIG, C. B. Air pollution measurements from s [NASA-CR-2324]	p0073 N74-11280 p0073 N74-11280 p0005 N74-11200 look far the geological p0031 N74-12157 shyll and suspended le lower Chesapeake p0050 N74-11184
[NASA-CR-136195] LOVKAY, J., JR. NEXAIR: Development of a new system LOWE, C. H. Determination of spocies [E74-10089] LOWMAN, P. D., JR. Earth observations from space: Out sciences [NASA-TM-X-70519] LUDWICK, J. C. Investigation to relate the chloro; sediment content in the waters of th Bay to ERTS-1 imagery [E74-10067] LUDWIC, C. B. Air pollution measurements from s [LUDWIC, B.	e upper-air sounding p0073 N74-11280 p0005 N74-11200 p0005 N74-11200 p0031 N74-12157 p0031 N74-12157 phyll and suspended re lower Chesapeake p0050 N74-11184 atellites p0019 N74-15347
[NASA-CR-136195] LOVKAY, J., JR. NEXAIR: Development of a new system LOWE, C. H. Datermination of species [E74-10089] LOWMAN, P. D., JR. Earth obseivations from space: Out sciences [NASA-TM-X-70519] LUDWICK, J. C. Investigation to relate the chlorop sediment content in the waters of th Bay to ERTS-1 imagery [E74-10067] LUDWIG, C. B. Air pollution measurements from s [NASA-CR-2324] LYNN, M. S. The use of the modified Choles	v upper-air sounding p0073 N74-11280 p0005 N74-11280 look far the geological p0031 N74-12157 phyll and suspended e lower Chesapeake p0050 N74-11184 atallities p0019 N74-15347 ky decomposition in
[NASA-CR-136195] LOVKAY, J., JR. NEXAIR: Development of a new system LOWE, C. H. Determination of spocies [E74-10089] LOWMAN, P. D., JR. Earth observations from space: Out sciences [NASA-TM-X-70519] LUDWICK, J. C. Investigation to relate the chloro; sediment content in the waters of th Bay to ERTS-1 imagery [E74-10067] LUDWIC, C. B. Air pollution measurements from s [LUDWIC, B.	v upper-air sounding p0073 N74-11280 p0005 N74-11200 look far the geological p0031 N74-12157 ohyll and suspended te lower Chesapeake p0050 N74-11184 atallites p0050 N74-15347 ky decomposition in ons
[NASA-CR-136195] LOVKAY, J., JR. NEXAIR: Development of a new system LOWE, C. H. Determination of species [E74-10089] LOWMAN, P. D., JR. Earth observations from space: Out sciences [NASA-TM-X-70519] LUDWICK, J. C. Investigation to relate the chlorop sediment content in the waters of th Bay to ERTS-1 imagery [E74-10067] LUDWIG, C. B. Air pollution measurements from s [NASA-CR-2324] LVNN, M. S. The use of the modified Choles divergence and classification calculate	v upper-air sounding p0073 N74-11280 p0005 N74-11280 look far the geological p0031 N74-12157 phyll and suspended e lower Chesapeake p0050 N74-11184 atallities p0019 N74-15347 ky decomposition in
[NASA-CR-136195] LOVKAY, J, JR. NEXAIR: Development of a new system LOWE, C. H. Determination of species [F74-10089] LOWMAN, P. D., JR. Earth observations from space: Out sciences [NASA-TM-X-70519] LUOWICK, J. C. Investigation to relate the chlorog sediment content in the waters of th Bay to ERTS-1 imagery [F74-10067] LUDWIG, C. B. Air pollution measurements from s [NASA-CR-2324] UDWIG, C. B. Air pollution measurements from s [NASA-CR-2324] The use of the modified Choles divergence and classification calculate LYON, R. J. P.	y upper-air sounding p0073 N74-11280 p0005 N74-11200 look far the geological p0031 N74-12157 phyll and suspended e lower Chesapeake p0050 N74-11184 atallites p0019 N74-15347 ky decomposition in ons p0062 A74-17569
[NASA-CR-136195] LOVKAY, J., JR. NEXAIR: Development of a new system LOWE, C. H. Determination of species [E74-10089] LOWMAN, P. D., JR. Earth observations from space: Out sciences [NASA-TM-X-70519] LUDWICK, J. C. Investigation to relate the chlorop sediment content in the waters of th Bay to ERTS-1 imagery [E74-10067] LUDWIG, C. B. Air pollution measurements from s [NASA-CR-2324] LYNN, M. S. The use of the modified Choles divergence and classification calculato LYON, R. J. P. Multispectral signatures in relation signature using nested sampling appr	x uppar-air sounding p0073 N74-11280 p0005 N74-11280 look far the geological p0031 N74-12157 phyll and suspended te lower Chesapeake p0050 N74-11184 atallites p0019 N74-15347 ky decomposition in ons p0062 A74-17569 n to ground control oach
[NASA-CR-136195] LOVKAY, J., JR. NEXAIR: Development of a new system LOWE, C. H. Determination of spocies [F74-10089] LOWMAN, P. D., JR. Earth observations from space: Out sciences [NASA-TM-X-70519] LUOWICK, J. C. Investigation to relate the chloroy sediment content in the waters of th Bay to ERTS-1 imagery [E74-10067] LUOWICK, B. Air pollution measurements from s [NASA-CR-2324] LUOWIG, C. B. The use of the modified Choles divergence and classification calculate LYON, R. J. P. Multispectral signatures in relation	y uppar-air sounding p0073 N74-11280 p0005 N74-11280 look far the geological p0031 N74-12157 ohyll and suspended te lower Chesapeake p0050 N74-11184 atallites p0019 N74-15347 ky decomposition in ons p0062 A74-17569 n to ground control

Detection of particulate air pollution plumes from major point sources using ERTS-1 (magary p0011 A74-14019

Μ

MACDONALD, J. M.

Research and applications module	is / RAM/
	p0069 A74-14119
MACDONALD, J. S.	
ERTS Quicklook system at PASS	p0070 A74-16249
MACDONALD, W. R.	
The cartographic application of E	RTS/RBV imagery in
polar regions	
[E74-10108]	p0024 N74 13035
The cartographic application of E polar regions	RTS/RBV imagery in
[E74-10182]	p0025 N74-14048
MACOMBER, R. T.	
Application of ERTS-1 data to	the protection and

nt of New Jersey's coastal em [E74-10010] environment p0014 N74-11149 MAGATA, M.

On the plan of AMTEX observational problems p0040 N74-11246 MAHLSTEDE, J. P.

- Remote sensing in lows agriculture [E74-10020] p0004 N74-11155
- B-8

- Application of ERTS-1 data to the protection and management of New Jersey's coastal e [F74-10010] o0014 N74-11149
- MALILA, W. A Correlation of ERTS MSS data and earth coordinate p0061 A74-17557 systems ocessing techniques for Skylab data
- Developing pr [E74-10084] p0064 N74-12139 Multidisciplinary research from ERTS-1 data
- [E74 10097] p0082 N74-13024 Correlation of ERTS MS5 data and earth coordinate systems
- [E74-10110] n0065 N74-13037 for Skylab data p0065 N74-14018 Developing processing techniques [E74-10150]
- MALKMUS, W
- neasurements from satellites 4 p0019 N74-15347 Air pollution me [NASA-CR-2324] MALLINGER, W. D.
- Use of satellite infrared imagery, airborne expendable bathythermographs and airborne precision infrared ther-mometers to infer the mutual interaction of hurricanes and p0040 N74-11245 the upper mixed layer of the ocean MANDERSCHEID, L. V.
- Investigation of Skylab data [E74-10060] p0004 N74-11181 Investigation of Skylab data (£74-10225)
- p0083 N74-15030 MARK, H. Application of SLAR for monitoring Great Lakes total p0048 A74-17808 ice cove Application of SLAR for monitor ng Great Lakes totai ice cover [NASA-TM-X-71473] p0039 N74-10360 MARKARIAN, H. Digital correction for high-resolution image p0059 A74-16266 MARLAR, T Arctic and subarctic environmental analyses utilizing ERTS-1 imagery E74-10166 p0054 N74-14034 MARLAR, T. L
- Arctic and subarctic environmental analyses utilizing ERTS-1 imagery [E74-10005] p0049 N74-11146
- An ERTS view of Alaska, a region al analysis of earth and water resources based on satellite imagery [NASA-CR-136073] p0082 N74-11280 Arctic and subarctic environme ERTS-1 imagery tal analyses utilizing
- [F74-10017 n0050 N74-12114 MARSH, J. G
- Analyses of precision reduced ontical observations from the International Satellite Geodesy Experiment /ISAGEX/ p0021 A74-12827 Detailed geoid computations for GEOS-C altimeter
- experiment areas [NASA-TM-X-70503] p0023 N74-10371 Global detailed gra [NASA-TM-X-70492] imetric geoid
- p0023 N74-10374 MARSHALL A. R. Remote sensing as an environ
- p0012 A74-16127 MARSHALL R.
- Multivariate interactive digital analysis system /MIDAS/ A new fast multispectral recognition system p0071 A74-17580
- MARTIN. K. R. Facilitating the exploitation of ERTS-1 imagery using snow enhance [E74-10080] ment techniques p0030 N74-11192
- Facilitating the exploitation of ERTS imagery using snow enhancement techniques [E74-10180] p0024 N74-14046 MARTIN, P Arctic data buoys and AIDJEX D0073 N74-11241 MARTINAIS, M. An automatic light buoy MARTINEZ, C. p0073 N74-11237
- Tectonic physics subprogram structural geology of Bolivia's northern high plateau (southern Peru and northern Chitel
- [NASA-TT-F-15263] p0035 N74-15072 MATHEWS, H. L.
- Application of multispectral remote sensing and spectral reflectance patterns to soil survey research p0004 N74-11135
- MATSUL N. Measurement of environmental poliution and its systemization
- p0018 N74-14266 [APTIC-42405] MATTESON, J. Evaluation of data utility for earth sciences from methodi-
- cal point of v [E74-10249] view p0035 N74-15050
- MATVEEV. D. T. Radiation temperatures of ground cover in the microwave and infrared ranges measured from the Cosmos-384 p0087 A74-10779 Cloud parameters measured from the Cosmos-384 satellite p0037_A74-10780

MAUL G. A. Remote sensing of ocean currents

- [E74-10025] p0039 N74-11180 Remote sensing of ocean current boundary lave [E74 10059] p0039 N74-11180
- Remote sensing of ocean current bound [E74-10242] DD undary layer p0045 N74-15046
- Remote se [E74-10243] p0045 N74-15047
- Lt/A+ IUC+0, MAYO, W. T., JR. Remote water quality measurements with a lidar p0067 A74-12263 Applications of real-time processing
- D0071 A74-17987 MCALLUM, W. E.
- formance evaluation of a passive microwave imaging svstem [NASA-TM-X-58109] 00076 N74-14386
- CCAULEY, J. R. Skylab study of water quality
- [E74-10162] p0054 N74-14030 Kansas environmental and resource study: A Great Plains
 - model [E74 10229] p0010 N74-15034
- MCCLAIN, E. P
- A joint meteorological oceanographic and sensor evaluan for experiment \$193 on \$kyla progra [E74-10142] p0074 N74-1306B
- A joint meteorological, oceanographic and sensor evaluation program for experiment \$193 on Skylab [E74-10233] p0076 N74-15038
- MCCLEER, A. P
- Correlation of ERTS MSS data and earth coordinate n0061 A74-17552 systems Correlation of ERTS MSS data and earth coordinate
- system: [E74-10110] p0065 N74-13037
- MCEWEN, R. B. EROS cartographic progress p0022 A74-16265
- MCGAVIN, R. E. A note on the FM-CW redar as a remote probe of the p0041 N74-11265 Pacific traffe wind inversion MCGILLEM, C. D.
- Moire patterns and two-dimensional aliasing in lina anner data acquisition systems p0050 A74-17485 Multitemporal geometric distortion correction utilizing the fine transformation p0061 A74-17550
- affine transformation MCGINNIES, W. G. A study to explore the use of remote sensing to determine
- native arid clant distribution [E74-10099] p0006 N74-13026
- A study to explore the use of orbital remote sensing to dater native arid plant distribution [E74-10111] p0006 N74-13038
- MCGINNIS, D. F
- Evaluation of ERTS data for certain hydrological uses [E74-10088] MCGRATH, D. G.
- Evaluation of submarine strain-gage systems for monitoring coastal sediment migration [NASA-CR-132366] pDO43 N74-14081
- MCIVOR. D. E.
- ADP of eirborne line scan imagery for near-shore bathymetry p0037 A74-14484 MCKEE, E. D.
- A study of morphology, provenance, and movement of desert sand seas in Africa, Asia, and Australia
- p0018 N74-13056 [E74-10129] A study of morphology, provenance, and movement of desert sand seas in Africa, Asia, and Australia
- E74-10187 p0017 N74-14051 MCKENDAICK, J. D.
- Identification of phenological stages and vegetative types for land use classification [E74-10130] p0016 N74-13057
- MCKIM, H. L
- Arctic and subarctic environmental analyses utilizing FRTS-1 p0049 N74-11146
- [E74-10005] An ERTS view of Alaska, a regional analysis of earth and water resources based on satellite imagery
- p0082 N74-11280 [NASA-CR-136073] Arctic and subarctic environmental analyses utilizing
- S-1 imagery [E74-10017] p0050 N74-12114
- Arctic and subarctic environmental analyses utilizing
- ERTS-1 imagery [E74-10166] p0054 N74-14034 MCKNIGHT, J.
- Analyses and applications of multiple cycles of ERTS-1 imagery over County of Los Angeles - Assessment of date utility for urban development and regional planning p0D11 A74-14877
- MCLAURIN, J. D.
- Cartographic evaluation of Skylab-A S-192 scenner images [E74-10157]
- a0024 N74-14025 MCLELLAN, A
- Remote sensing of atmospheric turbidity variation by p0068 A74-13153 satellite MCMAHON, E.
- Image data processing system requirements study Volume 2: Appendixe: [NASA-CR-132853] p0053 N74-10180 o0063 N74-10180

PERSONAL AUTHOR INDEX

Image data processing system requirements study.
Volume 1: Analysis
[NASA-CR-132852] p0063 N74-10365
EOS image data processing system definition study [NASA-CR-132892] p0065 N74-13086
MCMURTRY, G. J.
Analog to digital conversion and processing of MSS data
using a hybrid computer
E74-10033 p0063 N74-11162
ERTS and aircraft multispectral scanner digital data users menual
[E74-10058] p0064 N74-11179
Interdisciplinary applications and interpretations of ERTS
data within the Susquehanna River Basin (resource
inventory, land use, and pottution) [E74-10061] o0049 N74-111B2
Agricultural land use mapping
[E74-10032] p0005 N74-12121
MCNAUGHTON, J. L
Kansas environmental and resource study: A Great Plains model
[E74-10229] pQ010 N74-15034
MEASURES, R. M.
Development and field tests of a laser fluorosensor for
environmental monitoring p0012 A74-16241
MELER, M. F. Microwave signatures of snow and fresh water ice
[NASA-TM-X-70515] p0049 N74-10381
Evaluate ERTS imagery for mapping and detection of
changes of snowcover on land and on placiers
[E74-10002] p0049 N74-11143
Evaluate ERTS imagery for mapping and detection of
changes of snowcover on land and on glaciers [E74-10037] p0051 N74-12125
MELIKHOV, V. P.
On computing the correction for sea-bottom topography
in gravity profiling surveys
[AD-766550] p0042 N74-13116 MERIFIELD, P. M.
Fault tectonics and earthquake hazards in the Peninsular
Ranges, southern California
[E74-10042] p0029 N74-11163
The application of Skylab imagery to analysis of fault
tectonics and earthquake hazards in the Peninsuler Ranges, southern California
[E74-10114] p0032 N74-13041
Fault tectonics and earthquake hazards in the Penínsular
Fault tectonics and earthquake hazards in the Peninsular Ranges, southern California
Fault tectonics and earthquake hazards in the Peninsular Ranges, southern California [E74-10179] p0032 N74-14045
Fault tectonics and earthquake hazards in the Peninsular Ranges, southern California [E74-10179] p0032 N74-14045 MIKMAIL, E. M.
Fault tactonics and earthqueke hazards in the Peninsular Ranges, southern California [E74-10179] p0032 N74-14045 MIKMAIL, E. M. Characteristics of holographic stereomodels p0068 A74-14478
Fault tectonics and earthqueke hazards in the Peninsular Ranges, southern California [E74-10179] p0032 N74-14045 MIKMAIL, E. M. Characteristics of holographic stereomodels p0068 A74-14478 Geometric aspects in digital enalysis of multi-spectral
Fault tectonics and earthqueke hazards in the Peninsular Ranges, southern California [E74-10179] p0032 N74-14045 MIKMAIL, E. M. Characteristics of holographic stereomodels p0068 A74-14478 Geometric aspects in digital enalysis of multi-spectral scanner /MSS/ data p0057 A74-14487
Fault tectonics and earthqueke hazards in the Peninsular Ranges, southern California [E74-10179] p0032 N74-14045 MIKMAIL, E. M. Characteristics of holographic stereomodels p0068 A74-14478 Geometric aspects in digital enalysis of multi-spectral
Fault tectonics and earthqueke hazards in the Peninsular Ranges, southern California [E74-10179] p0032 N74-14045 MIKMAIL, E. M. Characteristics of holographic stereomodels p0068 A74-14478 Geometric aspects in digital enalysis of multi-spectral scanner /MSS/ data p0057 A74-14887 MILLER, A. H. Critical land resources inventory using ERTS data p0002 A74-14906
Fault tactonics and earthqueke hazards in the Peninsular Ranges, southern California [E74-10179] p0032 N74-14045 MIKMAIL, E. M. Characteristics of holographic stereormodels p0068 A74-14478 Geometric aspects in digital enalysis of multi-spectral scanner /MSS/ data p0057 A74-14487 MILLER. A. H. Critical land resources inventory using ERTS data p0002 A74-14906
Fault tectonics and earthqueke hazards in the Peninsular Ranges, southern California [E74-10179] p0032 N74-14045 MIKMAIL, E. M. Characteristics of holographic stereomodels p0068 A74-14478 Geometric aspects in digital enalysis of multi-spectral scanner /MSS/ data p0057 A74-14487 MILLER, A. H. Critical land resources inventory using ERTS data p0002 A74-14906 MILLER, B. P.
Fault tectonics and earthqueke hazards in the Peninsular Ranges, southern California [E74-10179] p0032 N74-14045 MIKMAIL, E. M. Characteristics of holographic stereomodels p0068 A74-14478 Geometric aspects in digital enalysis of multi-spectral scanner / MSS/ data p0057 A74-14487 MILLER. A. H. Critical land resources inventory using ERTS data p0002 A74-14906 MILLER. B. P. High resolution multispectral camera system for ERTS A 8 B p0067 A74-10110
Fault tactonics and earthqueke hazards in the Peninsular Ranges, southern California [E74-10179] p0032 N74-14045 MIKMAIL, E. M. Characteristics of holographic stereomodels p0068 A74-14478 Geometric aspects in digital enalysis of multi-spectral scanner /MSS/ data p0057 A74-14487 MILLER, A. H. Critical land resources inventory using ERTS data p0002 A74-14906 MILLER, B. P. High resolution multispectral camera system for ERTS A '8 B p0067 A74-10110 MILLER, E. Image data processing system requirements study.
Fault tectonics and earthqueke hazards in the Peninsular Ranges, southern California [E74-10179] p0032 N74-14045 MIKMAIL, E. M. Characteristics of holographic stereomodels p0068 A74-14478 Geometric aspects in digital enalysis of multi-spectral scanner / MSS/ data p0057 A74-14487 MILLER. A. H. Critical land resources inventory using ERTS data p0002 A74-14906 MILLER. B. P. High resolution multispectral camera system for ERTS A 8 B p0067 A74-10110

- Image data processing system requirements study. Volume 1: Analysis [NASA-CR-132852] p0063 N74-10365 EOS image data [NASA-CR-132892] processing syst
- D0065 N74-13086 MILLER . L. R. Airborne spectroscopic measurement
- n0048 A74-16245 MITCHEL, W. B.
- A land use and environmental impact analysis of the Norfolk-Portsmouth SMSA p0018 N74-14073 MOHR. P
- Mapping of the major structures of the African rift
- [E74-10015] p0028 N74-11153 MOORE, D. G Location of flowing artesian wells and natural sp
- p0047 A74-14881 using thermal infrared imagery MOORE, G. K.
- The hydrologic significance of faults in the Great Smoky Mountains National Park p0054 N74-14040 [E74-10172]
- MOORE H D
- Recent advances in geologic applications of remote ensing from space p0027 A74-12803 p0027 A74-12803 MOORE, R. K.
- loisture dependency of radar backscatter from irrigated and non-irrigated fields at 400 MHz and 13.3 GHz n0002 474.17488
- Detection of moisture and moisture, related phenomena from Skylab p0005 N74-11191
- [E74-10077] A proof of concept test of a method for determining vind and pressure fields in the planetary boundary lave *ha and measuring wave height over the ocean by means of a combination radar-passive microwave-altimeter on kylab p0039 N74-11221 Detection of moisture and moisture related phenomena
- Investigations in progress SL2 and SL3 p0074 N74-13053 from Skylab: [E74-10126]

- A joint meteorological, oceanographic and sensor evaluafor experiment \$193 on Sky tion program (F74-10142) 5KY180 p0074 N74-13068
- Detection of moisture and moisture uned phen from Skylab [F74-10188] -0000 N74 14063
- joint meteorological, oceanographic and s tion program for experiment \$193 on Skylab [874-10233] ohic and sensor evalua-
- 00076 N74.15029 MORAIN, S. A. Kausas environmental and resource study A Great Plane
- ____ [E74-10091] n0015 N74-12140
- Extraction of agricultural statistics from FATS-A data of Kansas [REPT-2264-7]
- n0006 N74-12144 Kansas environmental and resource study: A Great Plains model [£74-10229] -0010 N74-15034
- MOREL P 00040 N74-11258
- MOREL, P. The Eole experiment MORGAN C A
- Date acquisition for a remote sense id measurem na I 00071 074.17996 MORGENTHALER, G. W.
- Space Shuttle payloads; Proceedings of t Washington, D.C., December 27, 28, 1972 nos of the Symposium p0079 A74-14102
- MORDICON R 6
- Application of ERTS-1 imagery to detecting and mapping modern erosion features, and to monitoring erosional southern Arizona changes, in s [E74-10074] p0029 N74-11189
- MOSNIER, J. A new method for the study of magnetic anomalies of
- the 'sea shore' type p0038 A74 17342 MOGE E E
- Future national space efforts n0080 A74-14466 MOTT, P. G.
- Mapping from ERTS 1 imagery n0021 A74-10338 MOURAD, A. G.
- Calibration and evaluation of Skylab altimetry for geodetic determination of the geoid [E74-10013] p0023 N74-11151
- Geodetic analysis of Skylab altime SL/2 EREP pass 9 try pretiminary data
- [F74-10086] p0023 N74-11197 Calibration and evaluation of Skylab altimetry for geodetic in of the geoid
- determination [E74-10138] n0024 N74-13064 Calibration and evaluation of Skyleb altimetry for geodetic determination of the geoid
- [F74-10109] p0025 N74-15007 MUENCH P. D
- The circula [E74-10119] tion of Prince William Sou n0052 N74-13048
- MURRAY, R. J The comparative evaluation of ERTS-1 imagery for
- resource inventory in land use planning [E74-10196] o 0001B N74-15000 MUSICK, H. B.
- A study to explore the use of orbital remote sensing to etermine native arid plant distribution **te**tarmin [E74-10111] p0006 N74-13038
- MYERS, V. I.
- Location of flowing artesian wells and natural springs sing thermal infrared imagery p0047 A74-14881 using thermal infrared imagery Use of multispectral systems to identify from remotely sensed data the physical and thermal characteristics of plants and soil [E74-10034] 00005 N74-12122

N

NALEPKA, R. F.

- Developing processing techniques for Skylab data [E74-10084] D0064 N74-DO064 N74-12139 Multidisciplinary research from ERTS-1 data
- [E74-10097] p0082 N74-13024
- Developing processing techniques for Skylab data [E74-10150] p0065 N74-1 p0085 N74-14018 NELSON H K
- Utilization of Skylab (EREP) system for appraising changes in continental migratory bird habitat p0005 N74-12112 [F74-10009]
- Appraising changes in continental migratory bird habit as
- (E74-10039) n0005 N74-12127 Utilization of Skyleb (EREP) system for appraising
- changes in continental migratory bird habitat [E74-10063] p0005 N74-12130
- Utilization of Skylab (EREP) system for appraising changes in continental migratory bird habitat [E74-10152] p0008 N74-14020 NEWTON, R. W.
- Data acquisition for a remote sensing field measure p0071 A74-17986 program NICHOLAS, G. W.
- Determination of stratospheric temperature and height gradients from Nimbus 3 radiation data

p0067 A74-11338

NICHOUS T H

Raptor conservation and management applications of bio-telemetry studies from Cedar Creek Natural History

OUSLEY, G. W.

- Area [COO-1332-87] -0000 N74-14006 NICHOLS, J. D.
- ERTS-1 analysis of wildland resources using manual and tormatic techniques p0001 A74-14876 automatic techniques
- Combining human and computer interpretation capabilities to analyze ERTS imagery p0058 A74-14898 nD058 A74-14898
- Combining human and comput-ties to analyze ERTS imagery terpretation capabili-p0060 A74-17546 An integrated study of earth resources in the State of
- California based on Skylab and supporting aircraft data [E74-10019] pO082 N74-12116 [E74.10019]
- Remote sensing data as an aid to resource management northern California p0054 N74-14009 NIELSEN, U.
- A new system for recording aircraft attitude p0070 A74-18248
- NIEMANN, B. J., JR Critical land resource: inventory u an ERTS date pD002 A74-14906
- NIKOLAEV, A. G. Man and environment . Remote s osina from soa
- -DO11 A74.12790 NORDBERG W
- of the polar ice of the east Microwave maps or [NASA-TM-X-70493] p0039 N74-10373 NORDSTROEM, S.
- Evaluation of data utility for earth sciences from methodirel norni of view
- [£74 10249] 00035 N74-15050 NORGREN. J. A.
- The comparative evaluation of ERTS-1 imagery for rce inventory in land use planni ng p0018 N74-15000 [E74-10196]
- NUWER, J. E. Remote wind profile measurement at optical frequencies
- using a spectral density approach p0071 A74-17571

0

OCKERT R

- Rent, R. Remote sensing of the earth's resources Applications, po079 A74-11204 benefits, methods Analysis of German earth resources technology interests
- Uses and problems [DGLR PAPER 73-100] D0081 A74 17200
- - Estimation of proportions of objects and datermination of training sample-size in a remote sensing application p0071 A74-17577
- OESTREM R Evaluation of glacier mass balance by observing variations
- in transient snowline positions [F74-10128] 00052 N74-13055
- OGBURN, R. H. Base plant correlator [AD-759512]
- 00072 N74-10405
- CLEEN, D. A. CLEEN, D. A. ERTS-1 Virgin Islands experiment 589: Determine boundaries of ERTS and aircraft data within which useful p0018 N74-15001 [E74-10197]
- Water quality parameters of harbors of Charlotte Amalie, St. Thomas, Virgin Islands: Acquisition of in situ water data, intercorrelation of selected water parameters, and initial correlation of these in situ biological, chemical and physical data with ERTS-1 bulk CCT MSS band 5 data pD019 N74-15004
- OMINO, J. H. O. he applicability of ERTS-1 data covering the major
- landforms of Kenva [E74-10134] p0032 N74-13061
- ORHAUG. T. Abstracts from a study visit to Switzerland
- [FDA-2-C-2530-M7] p0075 N74-13161 ORLOV. A. P.
- Radiation temperatures of ground cover in the micro and infrared ranges measured from the Cosmos-384 Cloud parameters measured from the Cosmos-384 satellita m the Cosmos-384 p0037 A74-10780
- satellite OBV T P Review of operational applications of infrared and
- multispectral scanners p0075 N74-14074
- OSTRANDER, N. C. Applicability of ERTS to Antarctic iceberg resources [E74-10198] p0044 N74-15006 Applicability of ERTS for surveying Antarctic iceberg resources
- [F74-10200] p0044 N74-15008 OTTERSTEN, H.
- Conferences on remote sensing and USA [FOA-3-C-3689-E1] p0074 N74-13103 OUELLETTE, R. J.
- EOS mapping accuracy study {NASA-CR-132820} p0022 N74 10354
- OUSLEY, G. W. SLEY, G. WY, NASA's International Satellite Projects / A technical verview/ p0080 A74-16124
- overview/ B-9

Directional properties of coal and their utilization in underground gasification experiments (BM-TPR-73) OVERBEY, W. K., JR.

Ρ

- Snow and ice depth measurements by high range scolution radar p0048 A74-16243 resolution radar PAINE. D. P.
- The comparative evaluation of ERTS-1 imagery for resource inventory in land use planning [E74-10196] p0018 N74-15000
- PAINTER, R. B. Satellites - What can they offer hydrology
- 0047 474 10339
- PALMASON, G. Iceland Preliminary results of geologic, hydrologic Iceland Bretiminary studies with EATS-1 oceanographic, and agricultural studies with ERTS-1 imageny p0080 A74-14874 Satellite geological and geophysical remote sensing of Iceland. Preliminary results of geologic, hydrologic, oceanographic, and agricultural studies with ERTS-1
- [E74-10185] p0033 N74-14996
- PALMER. B. Assessment of resources in the central regional test p0017 N74-14011
- PANTELEEV, V. L On computing the correction for sea-bottom topography in gravity profiling surveys
- p0042 N74-13116 (AD-766550) PARKER, H. D., JR.
- The JSC clustering program ISOCLS and its application p0063 A74-17579 tions PASINI, J., III
- Directional properties of coal and their utilization in underground gasification experiments p0031 N74-12159 [BM-TPR-73]
- PAUL S. Aerial electromagnetic teledetection in eruptive terrain
- p0027 A74-12955
- PAULSON, R. W. Analysis of ERTS-relayed water-reso Delaware River Basin pD048 A74-14884 PEACOCK, K.
- Machine processing of ERTS and ground truth data p0062 A74-17572
- PEASE, S. R. Detection of particulate air pollution plumes from major point sources using ERTS-1 imagery p0011 A74-14019
- PEDGLEY, D. E. Testing feasibility of detecting potential locust breeding
- sites by satellite p0009 N74-14997 [E74-10193]
- PENNEWELL J. D. Applicability of Skylab remote sensing for detection and monitoring of surface mining activities [E74-10160] p0032 N74-14028
- PERKINS, P. J.
- Atmospheric constituent measurements using commercial 747 airling p0014 N74-10359
- [NASA-TM-X-71469] PETERSEN, G. W.
- Analog to digital conversion and processing of MSS data using a hybrid computer [E74-10033] p0063 N74-11182
- ERTS and aircraft multispectrel scenner digital data users manual
- 1574-100581 n0064 N74-11179 Interdisciplinary applications and interpretations of ERTS
- data within the Susquehanne River Basin (resource inventory, land use, and pollution) p0049 N74-11182 [E74 10061]
- Agricultural land use mapping [E74-10032] n0005 N74-12121
- PETRONE, A. An ERTS view of Alaska, a regional analysis of earth
- and water resources based on satellite imagery [NASA-CR-136073] p0082 1 p0082 N74-11280 PHELPS. R. A.
- Remote sensing and agricultural productivity [AIAA PAPER 74-252] p0003 A74-18660 PHILLIPS, M. R.
- Correlation signatures of wet soils and snows [NASA-CR-124004] p0084 Ni p0084 N74-11214
- PHILLIPS, T. L. The role of computer networks in remote sensing data natyeis p0060 A74-17545
- analysis PIAGET. A Meteorological interpretation of clouds or cloud systems
- appearing on pictures of the Alpine region received from the Earth Resources Technology Satellite (ERTS-1) [E74-10051] p0063 N74-11172 PIECH. K. R.
- p0003 A74-18581 Interpretation of soils
- S190 interpretation techniques development and application to New York State water resources (E74-10236) p0055 N74-15040

- PIERSON, W. J.
- A proof of concept test of a method for determining the wind and pressure fields in the planetary boundary layer and measuring wave height over the ocean by means of combination radar-passive microwave-altimeter on p0039 N74-11221 Skylab
- A joint meteorological, oceano apply and sensor evaluation program for experiment S193 on 5 Skylab p0074 N74-13068 [F74-10142]
- A joint meteorological, oceanograp ic and sensor evaluation program for experiment S193 on Skylab [E74-10233] p0076 p0076 N74-15038
- PIERSON, W. J., JR.
- The elevation, slope, and curvature spectra of a wind roughened sea surface [NASA-CR-2247] p0045 N74-15068
- PIETRZAK, L Image data processing system requirements study.
- Volume 2: Appendixes [NASA-CR-132853] p0063 N74-10180 Image data processing system requirements study. Voluma 1: Analysis [NASA-CR-132852] p0063 N74-10365
- EOS image data processing system definition study [NASA-CR-132892] p0065 N74-13086
- PIKUS, I. M. Possibility of technical control over resource survey p0079 A74-12807
- from space PILON, R. O. Radar imagery of oil slicks oDO11 A74-10579
- PILONERO, J. T. Investigation of ERTS/RBV imagery for photomapping of the United States n0024 N74-13034 [E74-10107] p0024 N74-13034
- PIRIE, D. M.
- California coast nearshore processes study 74-10011] p0050 N74-12113 [E74-10011] California coast nearshore processes study
- p0051 N74-12138 [E74-10079] PLACE, J. L.
- Land use mapping and modelling for the Phoanix Quadrancia 0015 N74-12129 [E74-10041]
- PLEVIN, J. An earth resources aircraft facility _ p0068 A74-12974
- PLUHOWSKI, E. J. Dynamics of suspended sediment plumes in Lake Ontario p0051 N74-12126
- E74-10038) POGGE, E. C. Detection of moisture and moisture related phenomena
- from Skylab [E74-10077] p0005 N74-11101 Detection of moisture and moisture related phenomena
- from Skylab: Investigations in progress SL2 and SL3 [E74-10126] p0074 N74-13053 Detection of moisture and moisture related phenomena
- from Skylab [E74-10188] p0008 N74-14052
- POLCYN, F. C Multidisciplinary research from ERTS-1 data D0082 N74-13024 [E74-10097]
- POUS. D. F.
- Hydrographic verification of watland delineation by mote sensing p0048 A74-18579 remote sensing POLYAKOVA, V. A.
- Investigation of accuracy of individual phototriangulation process by methods of mathematical statistics [AD-765967] p0023 N74-10406
- POPE, G. L. re, o. L. Mapping of subsurface natural resources using pseudo-pisa electromagnetic signals p0027 A74-17988 noise electromagnetic signals
- POULTON, C. E. Plan for the uniform mapping of earth resources and
- anvironmental complexes from Skylab imagery p0006 N74-12149 [E74-10095] Plan for the uniform mapping of earth resources and
- Plan for the uniform mapping of earth resources are environmental complexes from Skylab imagery [E74-10201] p0009 N74-15009 Plan for the uniform mapping of earth resources and
- [E74-10222] p0009 N74-18027 PRIES. T. H.
- Remote wind profile measurement at optical frequen using a spectral density approach p0071 A74-17571 PROKACHEVA, V. G. Possibility of mepping the ice situation on large takes
- by photographs from artificial earth satellites p0078 N74-15343
- PURVES, C. G. Radar imagery of oil slicks p0011 A74-10879
- PYOTT, W. T. The comparative evaluation of ERTS-1 imagery for resource inventory in land use planni [E74-10196] p0018 N74-15000

Q

- QUADE, J. G.
- The Great Basin investigation [E74-10012] The Great Basin investigation
- [E74-10141]

The Great Basin investigation [E74-10203] p0033 N74-15011 OBINCY E A

Mapping of subsurface natural resources using pseudo-ise electromegnetic signals p0027 A74-17988 noise electromagnetic signals

OUIBEIN, J. A. An iterative approach to the feature selection problem p0061 A74-17566

R

RABCHEVSKY, G. A.

- Image processing and enhancement applied to ERTS photographs A case study of the Bay of Carpentaria p0058 A74-14899 RAJE. S
- Analyses and applications of multiple cycles of ERTS-1 imagery over County of Los Angeles - Assessment of data utility for urban development and regional planning p0011 A74-14877
- RAMBERT, C. E.
 - Analog to digital conversion and processing of MSS data using a hybrid computer [E74-10033] p0063 N74-11162
 - RAMSEY, R. C. Development and flight test of the Multichannel Ocean
 - Calor Sensor (MOCS) [NASA-CR-2311] p0074 N74-11290
 - RANGO, A An ERTS-1 study of the land use and geophysical character of the Great Salt Lake sreat p0047 A74-14875
 - BAO P. K. Eddies along a Gulf Stream boundary viewed from
 - p0037 A74-11400 very high resolution radiometer RAQUET, C. A.
 - Application of thermal imagery to the development of a Great Lakes ice information system
 - p0050 N74-11205 [NASA-TM-X-71478] RATHJA, R. C.
 - Comparative evaluation of spatial features in automatic land use classification from photographic image p0013 A74-17556
 - RAUSCH, G. Analysis of German earth resources technology interests Uses and problems

Atmospheric constituent measurements using com-

Vegetation analysis in the Laramie Basin. Wyoming from ERTS-1 imagery [E74-10145] p0007 N74-13071

Application of kinematical geodesy for determining the

Classification of turbidity levels in the Texas marine

Applications of ERTS-I data to landscape change in

eastern Tennessee p0012 A74-14907 The applicability of remote sensing to the detection.

identification, and monitoring of power transmission

right-of-ways within selected areas of the TVA region [NASA-CR-135868] DD015 N74-11212

From photointerpretation to the teledetection of natural

ERTS-1 aircraft support, 24-channel MSS CCT experi-

Moire patterns and two-dimensional aliasing in line scanner data acquisition systems p0080 A74-17486

AAN, S. S. Evaluation of digitally corrected ERTS imagery pD067 A74-14885

Evaluation of digital correction techniques for ERTS

Evaluation of digital correction techniques for EATS

Iceland - Preliminary results of geologic, hydrotogic

oceanographic, and agricultural studies with ERTS-1 imagery p0080 A74-14874

short wave length components of the gravity field by sat

Radio-frequency radiometry as a remote sensing <u>t</u> nique in maritime reconnaissance and marine sciences

Dynamics of Playa lakes in the Texas high plains [E74-10031] p0051 N74-

Feature extraction of multispectral data

ences and land use classification results

p0081 A74-17200

p0014 N74-10359

p0023 N74-12107

p0075 N74-13154

p0038 A74-17564

p0051 N74-12120

p0012 A74-14907

p0015 N74-11212

p0088 A74-12952

p0063 A74-17576

p0013 A74-17554

o0063 N74-11157

D0075 N74-14016

tech-

[DGLR PAPER 73-100]

mercial 747 eirliners [NASA-TM-X-71469]

orthern environment

RECK, G. M.

REDFERN, F. R.

REED, G. B.

REED, G. N.

arediometry

CRC-TN-660]

coastal zone REEVES, C. C., JR.

REEVES. C. A.

REHDER J. R

REY, P.

REYER, J. F.

RIEMER, T. E.

RIFMAN, S. S.

[E74-10022]

imagas [E74-10148]

RIST. S.

c0028 N74-11150

e0032 N74-13067

RICHARDSON, A. J.

PAGE, D. F.

Satallite geological and geophysical remote sensing of Iceland: Preliminary results of geologic, hydrologic, oceanographic, and agricultural atudies with ERTS-1 imagery [E74-10185]

n0033 N74-14996 **AOBERTSON, T. V.**

Extraction and classification of objects in multispectral nages p0062 A74-17568

The comparative evaluation of ERTS-1 imagery for resource inventory in land use planning [574 10106] 9 p0018 N74-15000

ROBERS R H

Machine processing of ERTS and ground truth date p0062 A74-17572

Investigation of techniques for correction ERTS data for solar and atmospheric effects NASA-CR-132860

n0083 N74-10380 BOLEE W FE, TV. ERTS Quicklook system at PASS p0070 A74-16249

- ROMBERGER, B.
- Digital handling and processing of remote sensing data 00065 N74-14013 ROSE W 1 18
- Volcanic activity and satellite-detected thermal anomalies at Central American volcances
- [F74.10068] n0029 N74-11185 ROSENKRANZ P W
- Microwave spectrometer on the Nimbus 5 satellite -Meteorological and geophysical data p0069 A74-15785 ROSS. M. H.

A study on processing equipment for large arrays [ESRO-CR(P)-306] n0074 N74-12903 BOUSE I W ID

Remote water quality measurements with a lidar polarimeter p0067 A74-12763 Applications of real-time processing to remote sensing

p0071 A74-17987 Monitoring the vernal advancement and retrogradation

Igreen wave effect) of natural vegetation [E74-10113] 60006 N74-13040 Monitoring the vernal advancement and retrogradation

(green wave effect) of natural vagetation [E74-10143] 00007 N74-13069 ROWAN, L.C.

fron-absorption band analysis for the discrimination of ron-rich zones

[F74-10096] p0031 N74-13023 BUISSEUL O B

Study of application of ERTS-A imagery to fracturerelated mine safety hazards in the coal mining industry [E74-10083] p0030 N74-11195 RYUGUJI. O.

An analog reception of the SSCC pictures p0073 N74-11259

S

SAEMUNDSSON, K.

Iceland - Preliminary results of geologic, hydrologic oceanographic, and agricultural studies with ERTStudies with ERTS-1 p0080 A74-14874 imagen

Satellite geological and geophysical remote sensing of lociand. Vatnajoekull area, Icaland: New volcanic and structural features on ERTS-1 imagery [E74-10184] 00033 N74-14995

Satellite geological and geophysical remote sensing of locand: Preliminary results of geologic, hydralogic, oceanographic, and agricultural studies with ERTS t

pC033 N74-14996 [674,10186]

SAINSBURY C I An integrated system of geologic mapping and geochemi-

cal sampling by light aircraft [USGS-BULL-1381] p0031 N74-12182 BAKA. K.

Measurement of environmental pollution and its systemiz-

- [APTIC-42406] p0018 N74-14266 RAKRIRON D J.
- Digital handling and processing of rem p0065 N74-14013

SALOMONSON, V. V. An ERTS-1 study of the land use and geophysicat character of the Great Salt Lake area p0047 A74-14875 SALTER. M.

Hydrographic verification of watland delineation by remote sensing SALVATO, P., JR. 00048 474 18579

Iterative techniques to estimate signature vectors for mixture processing of multispectral dete

p0062 A74-17570 SAMULON, A. Digital handling and processing of ren

- emote sensing data p0065 N74-14013 SANDOMIRSKIL A. B.
- Brightness maps of the earth, plotted from Zond interplanpD021 A74-12579 etary probe photographic data SANDS, K. J. T.

Offshore telemetering buoy for real-time manitoring of sensor performance p0073 N74-11235

SARTORI, M

Multispectral scanning studies in the fields of land and water use by a ground-aircraft-satellite measurement ----

OGLE PAPER 73-098 00070 474.17199 SASAMA J

- Measurement of environmental pollution and its systemiz-
- APTIC 42405 p0018 N74-14268 TTINGER, I. J. EA.
- Study of recreational land and open space using Skylab [E74-10001] p0014 N74-11142
- Multidisciplinary research from ERTS-1 data [E74-10097] o0082 N74-13024
- Study of recreational land and open space using Skylab (E74-10121) 0016 N74-13048
- Study of recreational land and open space using Skylab imagery [E74-10210]
- p0019 N74-15018 SAUNDERS, D. F. ERTS-1 imagery use in reconnaissance prospecting: Evaluation of the commercial utility of ERTS-1 imagery in
- structural reconnaissance for minerale and petroleum [574_16567] n0028 N74-11148
- SAVASTANO K I AVASTARIO, N. J. Application of remote sensing for fishery resource assessment and monitoring. Skylab oceanic gamefish
- [274-10234] n0044 N74-15039
- SAYERS. W. T. Remote sensors and their application to ocean on to oceanographic p0040 N74-11222
- monitoring SCANVIC. J. Structural investigations in the Massif-central, France [E74-10136] p0032 N74-13082
- SCANVIC, J. Y. The activities of the BAGM - the National Geological
- Service in the field of remote detection D0068 A74-12953 SCHELL J. A.
- Applications of real-time processing to remote sensing p0071 A74-17987 Monitoring the vernet advancement and retrogradation

Igreen wave effect) of natural vagetation [E74-10113] a0006 N74-13040

- CONCRTICE & I Application of SLAR for monitoring Great Lakes total ice cover
 - a cover p0048 A74-17808 Application of thermal imagery to the development of a reat Lakes ice information system p0048 A74-17809 Great Lakes ice information system p0048 A74-17809 Application of SLAR for monitoring Great Lakes total ice cover [NASA-TM-X-71473] p0039 N74-10360
 - Application of thermal imagery to the development of a Great Lakes ice information system [NASA-TM-X-71478] p0050 N74-11205
- SCHMIDT, R. G.
- Analysis study of multispectral data, ERTS-A, from an area in West Pakistan [E74-10094] p0031 N74-12148
- SCHMUGGE T
- Remote sensing of soil maisture with microy p0003 A74-19022 radiometers Microwave signatures of snow and fresh water ice NASA-TM-X-70515] p0049 N74-10381 [NASA-TM-X-70515]
- SCHOWENGERDT, R. A. Evaluation of ERTS-1 image sensor spatial resolution in abotographic form [E74-10006]
- p0072 N74-11147 Evaluation of ERTS-1 image sensor spatial resolution in photographic form [E74-10055] p0064 N74-11176
- p0064 N74-11176 SCHRIEBMAN, J.
- Digital handling and processing of rem te sensing date D0085 N74-14013

SCHUBERT, G.

- An integrated study of earth resources in the State of An integrated study or earth resources in the California based on ERTS-1 and supporting aircraft data (574.10038) p0082 N74-12124 [E74-10036] An integrated study of earth resources in the State of California based on ERTS-1 and supporting sircreft data.
- olume 7 E74-10066 n0015 N74-12133
- An integrated study of earth resources in the state of alifornia using remote sensing techniques 00053 N74-14008 [E74-10136]
- p0054 N74-14010 River meander studies An integrated study of earth-resources in the state of elifornia based on ERTS-1 and supporting aircraft data [74-10173] p0008 N74-14041 Celifornia
- [E74-10173] SCHUHR, W. Tests for the determination of the geometric accuracy
- of ERTS multispectrel pictures p0022 A74-18928 SCHUMANN, H. H.
- Applications of ERTS-1 Data Collection System (DCS) in the Arizona Regional Ecological Tast Site (ARETS) [E74-10104] p0052 N74-13031 p0052 N74-13031 SEEVERS, P. M.
- Evaluation of ERTS-1 imagery in mapping and managing soil and range resources in the Sand Hills region of Nebreska [E74-10245] p0010 N74-16049

- SENGER I W
- Assessment of resources in the central regional test te ______0017_N74-14011 eite. SENKUS W M

SIMPSON P P

- Combining human and computer interpretation capabili-ties to analyze ERTS imagery p0058 A74-14898 teroretetico canabili. Combining human and computer in
- ties to analyze ERTS imagery D0060 A74 17546 SEREBRENY, S. M.
- Study of time-lanse data nucessing for dynamic hydrat-[E74-10102] 00052 N74.13029
- Precipitation estimates from meteorological satellite data
- Study of time lapse date processing for dynamic hydrolonic conditions
- [574 10164] n0054 N74-14022 SEVASTIANOV V I
- Man and environment Remote sensing from space n0011 A74-12788
- Film (chemistry relaction for the earth recourses tectural ogy satellite /ERTS/ ground data handli dling system p0060 A74-17243
- ellite Photographic The earth resources technology s. facility quality control program
- SHANMUGAM, K. Textural features for image classification p0063 A74-19081
- SHAPIRO, A. Terrain properties and topography from Skylab eitim-
- [E74-10043] n0004 N74 11164 Adaptation of computer programming to output form of
- ltimeter data [F74-10087] -0064 N74-11100
- Terrain properties and topography from Skylab altim-[F74-10028] p0024 N74-12118
- Terrain properties and topography from Skylab altim-
- [E74-10170] p0024 N74-14038
- SHARMA, G. D. Sea, ice and surface water circulation. Alaskan continental shelf [F74-10118] p0041 N74-13045

Digital correction for high-resolution images p0059 A74-16266

Man and environment - Remote sensing from space p0011 A74-12788

Statistical estimation of precipitable water with SIRS-B ater vapor radiation measurements p0047 A74-11335

Evaluation of submarine strain-gage systems for monitor-

Earth observations from space: Outlook for the peological

[NASA-TM-X-/UG12] SHUTKO, A. M. Radiation temperatures of ground cover in the microwave and infrared ranges measured from the Cosmos-384 p0067 A74-10779

Effect of sea state on brightness temperature 20.765998] p0041 N74-11282

lociand - Preliminary results of geologic, hydrologic, oceanographic, and agricultural studies with ERTS-1

imagery p0080 A74-14874 Satellite geological and geophysical remote sensing of Iceland: Preliminery results of geologic, hydrologic, oceanographic, and egricultural studies with ERTS-1

ISTANDES, D. A. Use of satellite date for mapping snow cover in the Use of satellite date for mapping snow cover in the p0047 A74-14882

The applications of remote sensing to hydrology p0047 A74-12183

Application of real-time mass spectrometric techniques to environmental organic geochemistry. If - Organic matter in San Francisco Bay area water p0027 A74-17870

The comparative evaluation of ERTS-1 imagery for

Urban-field tand use from RB-57 photography: The Boston and New Haven areas [NASA-CR-138078] pO015 N74-11213

resource inventory in land use planning

t over water 00048 A74-16245

n0048 A74 14909

p0038 A74-17857

p0043 N74-14081

p0031 N74-12167

n0033 N74-14996

p0018 N74-15000

p0015 N74-11213 B-11

Airborne spectroscopic measurement of

Oceans, streams and water resources

Aerospace remote sensing oceanogra

ing coastal sediment migration [NASA-CR-132368]

sciences [NASA-TM-X-70519]

SHARP, F. S.

SHEN W C

SHATALOV V A

SHEPHERD C C

SHERMAN, J. W., HI

SHIDELER ALL

SHORT, N. M.

AD 20000

imagary [£74-10185]

SIMMONS, J. W.

BIMONEIT, 8. R.

SIMONSON, G. H.

[E74-10196]

SIMPSON, R. B.

SIGTRYGGSSON, H.

SIMPSON, R. C.	
SIMPSON, R. C. Research programs in electro-opti	cs and optical com-
munications [AD-766957]	p0074 N74-11524
SINCLAIR, A. R. Automatic focus control for facsim	
[NASA-CASE-LAR-11213-1] SIRY, J. W.	p0072 N74-10420
Gravity model improvement investi [NASA-TM-X-70550]	p0045 N74-15063
Ocean geoid determination investig [NASA-TM-X-70551]	p0045 N74-15074
A geopause satellite system conce [NASA-TM-X-70548] SIZER, J. E.	p0076 N74-15544
Land use management in Minneso [E74-10053] SKALEY, J. E.	p0014 N74-11174
Deriving spectral and spatial fea hierarchical classification system SKINNER, C. W.	atures to establish a p0062 A74-17575
On the management and processi information SLATER, P. N.	p0060 A74-17544
Evaluation of ERTS-1 image senso photographic form	r spatial resolution in
[E74-10006] Evaluation of ERTS-1 image senso	p0072 N74-11147 r spatial resolution in
Photographic form [E74-10055]	p0064 N74-11176
SLAUGHTER, C. W. Arctic and subarctic environments	al enalyses utilizing
ERTS-1 imagery [E74-10005] Arctic and subarctic environmen	p0049 N74-11146 Ital analyses utilizing
ERTS-1 imagery [£74-10017] Arctic and subarctic environment:	p0050 N74-12114 al analyses utilizing
ERTS-1 imagary [E74-10166] SLAYMAKER, D.	p0054 N74-14034
Determination of species [E74-10089]	p0005 N74-11200
SLOAN, D. S. ERTS Quicklook system at PASS	p0070 A74-16249
SMITH, A, F. An ERTS-1 study of the land character of the Great Salt Lake area	use and geophysical
SMITH, D. G. Multichannel image analysis system	
Utilization of remotely-sensed data of inland wetlands	pO047 A74-14880
Investigation of Skylab imagery for a mapping	
[E74-10156] SMITH, D. H.	p0024 N74-14024
Application of real-time mass spe- to environmental organic geochemist in San Francisco Bay area water	ctrometric techniques ry. II - Organic matter p0027 A74-17870
SMITH, J. Remote wind profile measurement	at optical frequencies
using a spectral density approach SMITH, J. A.	p0071 A74-17571
Application of Fourier analysis to recognition SMITH, W. L	multispectral/spatial p0058 A74-14889
Statistical estimation of precipitab water vapor radiation measurements	le water with SIRS-8 p0047 A74-11335
SMOKTII, O. 1. Man and environment - Remote s	ansing from space p0011 A74-12788
SMOLLEN, J. W., III The Greater New Orleans STAR P	roject p0018 N74-14072
SNYDER, C. H. The use of the modified Cholest	y decomposition in
divergence and classification calculat SOKOLOVA, N. A.	p0062 A74-17569
Technology of large-scale aerial to SORKIN, M.	pographic surveys p0022 A74-17792
Development and flight test of the Color Sensor (MOCS)	e Multichannel Ocean
[NASA-CR-2311]	p0074 N74-11290
SPAR, J. Transequatorial effects of sea anomalies in a global general circula	
SPIESS, F. N.	p0037 A74-10363
Marina Physical Laboratory deep	tow instrumentation
System [AD-766477]	n0042 N74-13113

AD 7664771 p0042 N74-13113 STACY. R. A. The elevation, slope, and curvature spectra of a wind roughened sea surface [NASA-CR-2247] p0045 N74-15068

STAELIN, D. H. Microwave spectrometer on the Nimbus 5 satellite -Meteorological and geophysical data pO069 A74-15785 STAFFORD, D. B. An annotated bibliography of aerial remote sensing in

coastal engineering [AD-766720] p0041 N74-12202

B-12

Detection and delineation of faults by surface resistivity measurements: Gas Hills region, Fremont and Nationa inties, Wy IBM RI 7824] p0035 N74-15057

STANCZUK, D.

- Application of ERTS-1 data to the protection and ent of New Jersey's coastal env management [E74-10010] p0014 N74-11149 STELLER, D. D.
- California coast nearshore processes s s study p0050 N74-12113 [E74-10011]
- California coast nearshore processes st study p0051 N74-12138 [E74-10079]
- STEPHENS, C. W. o0067 A74-12757 Multi-spectral imaging sensor
- STEVENSON, W. H. Application of remote sensing for fishery resource assessment and monitoring p0044 N74-15037 [E74-10232] Application of remote sensing for fishery resource assessment and monitoring. Skylab oceanic gamefish
- project n0044 N74-15039 F74.107341
- STOEBNER A W. Teledetection of tarrestrial resources and pedagogy -Balance sheet of a first experiment in over-all teaching over-all teaching p0079 A74-12795
- STOECKELER, E. G.
- Detection and monitoring of vegetation damage associated with highway facilities [E74-10076] p0015 N74-12136
- STOIBER, R. E. Volcanic activity and satellite-detected thermal anomalies at Central American volcances [E74-10068] p0029 N74-11185
- STONE, R. M.
- The design and use of special purpose processors for the machine processing of remotely sensed data p0061 A74-17547
- STRONG, A. E.
- Ocean current monitoring employing a new satellite p0037 A74-13700 ing technique Evaluation of ERTS data for certain oceanographic uses E74-10093] p0041 N74-12147 [E74-10093] STRONG J. P., III
- p0059 A74-14903 computers STURM, R.
- Remote sensing system for the oil and ice watch in the p0013 A74-18904 Ratric SUAREZ, M. M.
- Geomorphology subprogram: Geomorphological map of Occidental region of Bolivia, utilizing ERTS imagery [E74-10215] p0034 N74-15022 SVEHLA, R. A
- Application of thermal imagery to the development of a Great Lakes ice information system p0048 A74-17809 Application of thermal imagery to the development of a
- Greet Lakes ice information system [NASA-TM-X-71478] p0050 N74-11205 SVENSSON, H.
- Skene from an altitude of 900 kilometers p0064 N74-11215 [NASA-TT-F-15201] The first ERTS-pictures over Skane
- [NASA-TT-F-15202] p0064 N74-11216 Multi-spectral reproduction [NASA-TT-F-15203] m ERTS-1 p0064 N74-11217
- Terminal moraines observed in ERTS-1 pictures p0050 N74-11218 [NASA TT F-15204] Evaluation of data utility for earth sciences from methodi-
- cal point of view [E74-10249] p0035 N74-15050 SWAIN P
- Urban land-use mapping by machine processing of ERTS-1 multispectral data A San Francisco Bay Area example SWAIN, P. H. p0012 A74-17552
- The role of computer networks in remote sensing data DOD60 A74-17545 SWANLUND, G. D.
- Automatic photointerpretation for land use management in Minney
- p0016 N74-13028 [E74-10101] Automatic photointerpretation for land use management
- [E74-10169] p0008 N74-14037 SWEET, D. C
- Relevance of ERTS to the State of Ohio [E74-10024] p0028 N74-11159 Regional and local land use planning and mapping in Ohio from Skylab EREP data
- (E74-10176) SZEKIELDA, K. n0018 N74-14993 Dynamics of plankton populations in upwelling areas
- p0039 N74-11167 [E74-10046] V4-10040j post in upwelling areas 74-10165] p0043 N74-14033 [E74-10165]

Т

TABATA, T.

Sea ice reconnaissance with the radar p0040 N74-11224

- TABBAGH, A. Study on the conditions of application of thermal measurements to archeological prospecting p0012 A74-17343 TABER, J. E. Evaluation of digital correction techniques for ERTS [E74-10022] p0063 N74-11157 Evaluation of digital correction techniques for ERTS images [E74-10148] D0075 N74-14016 TANAKA, H. An analog reception of the SSCC pictures p0073 N74-11259 TARANIK, J. V. Seasonal, multispectral flood inundation mapping in wa p0047 A74-14879 Inwa TAREL G Satellite radar altimatry - Application to geodesy p0021 A74-12787 TARRANT, J. R. A computerised system for identifying changes in the earth's surface cover n0060 A74-17526 TAVAKOU, M. A computer recognition of bridges, islands, rivers and takes from satellite pictures p0013 A74-17555 TAVERNIER, R. Relationship between snow cover and discharge and water quality of watersheds. Ardennes (Beigum) [E74-1015B] p0054 N74-14026 TAYLOR, F. J. Remote wind profile measurement at optical fre using a spectral density approach TCHERNONOG, A. D0071 A74-17571 The teledetection of terrestrial resources by satellites -inidical assacts p0079 A74-12850 Juridical aspects TEGTMEIER, A. Spacelab - Europe's participation in manned space flight and its long-term aspects [DGLR PAPER 73-075] p0080 A74-17182 TELEKI. P. G. Image processing and enhancement applied to ERTS Image processing and ennancements photographs - A case study of the Bay of Carpentaria p0058 A74-14899 TESTER, J. R. Reptor conservation and management applications of bio-telemetry studies from Cedar Creek Natural History Area [COD-1332-87] p0009 N74-14906 THAMAN, R. R. Assessment of resources in the central regional test ite p0017 N74-14011 site THOMAS. D. T. Automatic information extraction for land use and p0001 A74-14888 ultural applications THOMAS, G. ERTS-1 imagery use in reconnaissance prospecting: Evaluation of the commercial utility of ERTS-1 imagery in structural recommaissance for minerals and petroleum D0028 N74-11148 [E74-10007] THOMAS, G. L Planning applications in east central Florida Planning applications in East Central Florida [E74+10140] [274-10140] p0017 N74-13066 THOMAS, R. W. Remote sensing data as an aid to resource m p0054 N74-14009 in northern California THOMPSON, L L Advanced solid state sensor system for remote sensing from satellite THOMSON, F. J. p0069 A74-14904 Multidisciplinary research from ERTS-1 data p0082 N74-13024 [E74-10097] Study of atmospheric effects in Skylab data [E74-10239] p0076 N74-15043 HORARINSSON, S. Iceland - Preliminary results of geologic, hydrologic oceanographic, and agricultural studies with ERTS-1 p0080 A74 14874 imagery Satellita geological and geophysical remote sensing of loeland. Vatnajoekull area, loeland: New volcanic and structural features on ERTS-1 imagery [E74-10184] p0033 N74-14995 Satellite geological and geophysical remote sensing of Iceland: Preliminary results of geologic, hydrologic, oceanographic, and agricultural studies with ERTS-1 imagery [E74-10185] p0033 N74-14996 THORLEY, G. A. An integrated study of earth resources in the State of California based on ERTS-1 and supporting aircraft data. volume 1 p0015 N74-12132 [F74-10085] Remote sensing data as an aid to resource managen in northern California p0054 N74-14009 THORSTEINSSON, L Iceland - Preliminary rasults of geologic, hydrologic, oceanographic, and agricultural studies with ERTS-1 imagery p0080 A74-14874
 - Satellite geological and geophysical remota sensing of Iceland: Praliminary results of geologic, hydrologic, oceanographic, and egricultural studies with ERTS-1 iceland:
 - magen [E74-10185] n∩033 N74-14996

PERSONAL AUTHOR INDEX

i Endonine Rombin molex	
THRALL H. O.	
Remote sensing data as an aid to re-	source management
in northern California	p0054 N74-14009
TIEFENBACH, W.	
A design proposal for an experiment	tal data acquisition
and data processing system within the resources technology programs	mamework of earth
	D0059 A74-17206
TINGEY, D. L	
Quantitative determination of st	ratospheric serosol
characteristics	
[E74-10163] TISDALE, E. W.	p0075 N74-14031
Application of remote sensing in the	study of vegetation
and soils in Idaho	ocost or regulation
	p0004 N74-11154
TISDALE. G. E.	
A peripheral change detection proce	ss p0058 A74-14895
TODD, W. J.	DOD2R 414- (4832
Land use classification of Marion	County, Indiana by
spectral analysis of digitized satellite d	
-	p0012 A74-17553
TORRES, C.	
The activities of the French Petrole in the field of teledetection	0006B A74-12954
TRACY, R. A.	DOOR 414-12554
Advanced solid state sensor system	for remote sensing
from satellite	p0069 A74-14904
TRIENOL, E. E.	
Classification of multispectral ERTS	
TSCHANTZ, B. A.	p0059 A74-17226
Strip-mined watershed hydrolog	ic data acquisiting
study	
	p0055 N74-14105
TSUCHIYA, K.	
Application of ERTS data to the det and clean air turbulence	ection of thin cirrus
	00076 N74-15035
TURINETTI, J. D.	
Pattern analysis and recognition ter	
the identification of ecological anomali	
	p0013 A74-17565
TÜRNER, B. J. ERTS and aircraft multispectral scann	er digital data users
manual	ier orgital vala users
	p0064 N74-11179
TURNER, R. E.	
Determination of the earth's aerosol	albedo using Skylab
data [E74-10190]	p0075 N74-14054
TURNER, A. M.	000131474-14034
Dynamics of distribution and densit	y of phreatophytes
and other and-lend plant communities	
	p0006 N74-13032
TURRIERE, M.	00073 N74-11237
An automatic light buoy TYCE, R. C.	000731079-01237
Marine Physical Laboratory deep to	w instrumentation

Marine Physical Laboratory deep tow instrumentation system [AD-766477] m0042 N74.13113

IJ ULABY, F. T. Kenses environmental and resource study: A Great Plains model [F74-10091] D0015 N74-12140 Ground pattern analysis in the Great Plains [REPT-2266-7] p0031 N74-12146

Kansas environmental and resource study: A Great Plains mode [F74-10229] p0010 N74-15034

ν

- VAN ROOY, D. L The use of the modified Cholesky decomposition in divergence and classification calculatio
- p0062 A74-17569 VANWORMER, J. Seismically active structural lineaments in south-central
- Alaska as seen on ERTS-1 imagery p0033 N74-14998 [E74-10194] VARGAS F., C.
- Oil exploration subprogram geological interpretation of images provided by the ERTS-A satellite [NASA-TT-F-15265] p0035 N74-15070
- VASIL'EV. O. B. Man and environment - Remote sensing from space p0011 A74-12788
- VELTEN, E. Study of the problems of data management for earth p0057 A74-11205 resources missi Problems in data management for earth monitoring
- missions [DGLR PAPER 73-109] p0059 A74-17205 VENIER, G. D.
- Snow and ice depth measurements by high range solution rader p0048 A74-16247 resolution radar

VERESS S A

- ESS, 5. A. Evaluation of the helicopter as a camera platform p0069 A74-14480 VERCER C
- The techniques of exploitation of ERTS-1 data use the FRALIT program p0037 A74-12 n0037 A74-12958 VERMA, O. P. Equipment for carrying out quantitative
- e geoelectromagetic model experiments
- Anoorne proviling of ice thickness using a short pulse DOM8 A74 17910 enda Airborne profiling of ice thickness using a short pulse
- end a MACA TM.Y.71491 p0050 N74-11204
- VIELLENAVE J Environmental monitoring and assessment in southern California using remote sensing technique
- ngees no 00 17 N74-14-012 VILLA, F. O.
- Soace photomap of the Subre Bolivia region [E74, 10216] n0025 N74-15023 VINCENT. R. K.
- Spectral ratio imaging methods for geological remote assing from aircraft and satellites p0027 A74-14893 Multidisciplinary research from ERTS-1 data [E74.10097] 00082 NT4.12024
- ... INCENT. S. Detailed geoid computations for GEOS-C altimater experiment areas [NASA-TM-X-70503] p0023 N74-10371
- Global detailed gravimetric geoid [NASA-TM-X-70492] p0023 N74-10374 VITUREAU. M.
- o0073 N74-11236 French agreetiments with buoys VONBUN, F. F.
- Gravity model improvement investigation [NASA-TM-X-70550] p004 p0045 N74-15063 VONBUN E O
- Ocean geoid determination investigation [NASA-TM-X-70551] p0045 N74-15074 VONMOSCH J
- Projection-vie [PB-223064/7] viewer for microscale savist obstagraph p0066 N74-14131 VONSTEEN D M
- Crop identification and acreage measurement utilizing ERTS imagery [E74-10070] p0006 N74-12134
- Crop identification and acreage measurement utilizing FRTS imagery [E74-10211] p0009 N74-15019

w

- WALKER, J. E. vietation of soils
- p0003 A74-18581 WALDAVEN R I
- LNAVEN, N. L Investigation of atmospheric effects in image transfer p0075 N74-14014 WALTERS R. L.
- Research on the application of satellite remote sensing to local, state, regional, and national programs involved with resource management and environmental quality [NASA-CR-136472] p0083 N74-14093 0083 N74-14093 WALTZ E A
- SADE A remote sensing system p0069 A74-14896 Analysis of remotely sensed data for detecting soil p0003 A74-17561 itations WARK, D.
- A cloud physics investigation utilizing Skylab data [E74-10155] 00065 N74-14023 WARNERT, B. D.
- A note on the FM-CW radar as a remote probe of the Pacific trade wind inversion p0041 N74-11265 p0041 N74-11265 WATERS, J. W.
- Microwave spectrometer on the Nimbus 5 satellite -Meteorological and geophysical data p0069 A74-15785 WATERS, R. H.
- NEXAIR: Development of a new p0073 N74-11260 system WATRASIEWICZ B. M
- A study on processing equipment for large arrays [ESRO-CR(P)-306] p0074 N74p0074 N74-12903 WATSON K
- Remote sensing geophysics from Skylab p0029 N74-11178 [E74-10057]
- Remote sensing geophysics from Skylab [E74-10100] n000 0031 N74-13027
- Remote sensing geophysics from Skylab [E74-10226] p0034 N74-15031 WATSON, R. D.
- Quantification of the luminescence intensity of nat pD069 A74-14892 materials-WEAVER, K. N.
- Geological survey of Maryland using EREP flight data 74-10004] p0028 N74-11145 [E74-10004] WEBBER, W. F
- Techniques for image registration p0061 A74-17548 WEBER, F. P.
- Inventory of forest and rangeland resources, including forest stre [E73-11166] p0004 N74-10349

Inventory of forest and rendeland resources including forest stress [F74.10123] 00007 N74-13050 Inventory of forest and rangeland and detection of forest -0007 N74-13064 [F74.10127] Inventory of forest and rangeland resources, including n0008 N74-14029 E74-10161 WEECKSTEEN, G. The activities of the BRGM , the National Generatical Service - in the field of remote detecti 00068 A74-12953 Geological study in the southern part of Madagascar [E74-10090] p0030 N74-11201 Structural investigations in the Massif-central France 1674.10125 -0072 NT4 13067 WEIDNER D K Manned Earth Observatory - Possible contributions towards enhanced understanding of the marine environ-ment p0038 A74-16105 WEISBLATT E A Classification of turbidity levels in the Texas marine p0038 A74-17564 coastal zone WEITZ P. J. The role of man in conducting earth resources observations from space D0071 474-18658 WELBY, C. W. Utilization of ERTS-A data in geological evaluation. ent. and water manane. regional planning, forest manager ment in North Carolina [F74.10035] n0082 N74-12123 Utilization of EREP data in geological evaluation regional planning, forest management, and water management in North Camina North Carolina [E74-10231] p0035 N74-15036 WELCH, C. S. Application of remote sensing to study nearshore circulation [NASA-CR-135827] n0038 N74-10356 WENDLER, G. Break-up characteristics of the Chena River watershed, mitral Alaska [E74-10151] p0054 N74-14019 WESTERLUND, F. V. Applications of remote sensing in urban and regional planning D0011 A74-14878 WESTIN, F. C. Identification of soil associations in So ERTS 1 imagery p0002 A74-14908 WEZERNAK, C. T. Multidisciplinary research from ERTS-1 date [E74-10097] p0082 N74-13024 WHITE, J. W. Image processing and enhancement applied to ERTS photographs - A case study of the Bay of Carpentari p0058 A74-14899 WHITE, P. G. Development and flight test of the Multichannel Ocean Color Sensor (MOCS) NASA-CR-2311] p0074 N74-11290 WHITTLE G. P. Investigations using data in Alabama from ERTS-A [E74-10124] WIEGAND, C. L. ERTS-1 aircraft support, 24-channel MSS CCT experi-ences and land use classification results 00013 A74-17554 Reflectance of vegetation, soil, and water [E74-10044] p000 n0004 N74-11165 Irrigation scheduling, freeze warning and soil satinity detecting [E74-10052] 00004 N74-11173 WIER, C. E. Study of application of ERTS-A imagery to fracturerelated mine safety hazards in the coal mining industry [E74-10083] p0030 N74-11195 WIESNET, D. R.

- RESNET, D. M. Evaluation of ERTS data for certain hydrological uses [E74-10088] p0050 N74-11199 WILDMAN, W. E.
- An integrated study of earth resources in the State of California based on ERTS-1 and supporting aircraft data [E74-10036] p0082 N74-12124 An integrated study of earth resources in the State of
- California based on ERTS-1 and supporting aircreft data, me 2 p0015 N74-12133 [F74-10086]
- [E/4-10000]
 point

 An integrated study of earth resources in the state of California based on ERTS-1 and supporting alircraft data [E74-10173]
 p0003 N74-14041
 WILHEIT, T.
- Remote sensing of soil moisture with microwave diameters p0003 A74-19022 adiometers WILHEIT, T. T.
- Microwave maps of [NASA-TM-X-70493] of the polar ice of the earth
- [NASA-TM-X-70493]
 p0039 N74-10373

 Microwave signatures of snow and fresh water ice
 p0049 N74-10381

 [NASA-TM-X-70515]
 p0049 N74-10381
 Polar sea ice observations by means of microwave adiome
- [NASA-TM-X-70529] o0042 N74-13090
 - B-13

- WILHELMI, G. J. Remote water quality measurements with a lidar p0067 A74-12763 oplarimeter
- WILKE, P. Environmental monitoring and assessment in southern California using remote sansing techniques p0017 N74-14012
- WILLIAMS, D. L Extraction of agricultural statistics from ERTS-A data of
- Kansas [REPT-2264-7] p0006 N74-12144 Kansas environmental and resource study: A Great Plains
- model [E74-10229] p0010 N74-15034
- WILLIAMS, R. S., JR. Iceland Preliminary results of geologic, hydrologic oceanographic, and agricultural studies with ERTS-1 n0080 A74-14874 imageny
- Satellite geological and geophysical remote sensing of Iceland [E74-10073] p0029 N74-11188
- [E74-10073] Satellite geological and geophysical remote sensing of Iceland, Vatnajoekull area, Iceland: New votcanic and structural features on ERTS-1 imagery 2022 N74 14005 p0033 N74-14995 1E74-10184
- Satellite geological and geophysical remote sensing of Iceland: Preliminary results of geologic, hydrologic, oceanographic, and agricultural studies with ERTS-1 imagery [£74-10185]
- p0033 N74-14996 WILLIAMSON, J. G. ATM C and D panel/EREP cooling system contamination
- noblem [NASA-TM-X-64788] p0072 N74-10792
- WILLOUGHBY, G.
- Analyses and applications of multiple cycles of ERTS-1 imagery over County of Los Angeles Assessment of data utility for urban development and regional planning DO011 A74-14877 WILSON, A. D.
- Agricultural land usa mapping [E74-10032] p0005 N74-12121
- WILSON, J. C. Recognition of the geologic framework of porphyry copper deposits on ERTS-1 imagery [E74-10056] p0029 N74-11177
- p0029 N74-11177 Recognition of the geologic framework of porphyry deposits on ERTS-1 imagery [E74.10228] p0035 N74-15033
- WINTZ, P. A.
- Information preserving coding for multispectral date p0082 A74-17573
- Machine boundary finding and sample classification of matery sensed agricultural data p0003 A74-17578 remotely sensed agricultural data WITMER, R. E. Some forest interpretation potentials of hyper-altitude
- photography and ERTS-A imagery applications and prognos-tications. Tennessee Valley test site [NASA-CR-136591] p0010 N74-15071
- WOBBER, F. J. Experimental application of remote sensing to solid waste
- p0011 A74-14479 planning and management The Nicaragua eerthquake - Aerial photography for disaster assessment and damage p0027 A74-17805 Solid waste and remote sensing p0013 A74-18576
- Application of ERTS-1 data to the protection and nanagement of New Jersey's coastal environment E74-10010 00014 N74-11149 [E74-10010]
- Facilitating the exploitation of ERTS-1 imagery using snow enhancement techniques [E74-10080] p0030 N74-11192
- Study of application of ERTS-A imagery to fracturerelated mine safety hazards in the coal mining industry p0030 N74-11195 [E74-10083]
- Facilitating the exploitation of ERTS imagery using snow enhancement techniques [E74-10180] p0024 N74-14046
- WOLD, R. J. Gravity surveys of the Arctic Ocean Basin
- [AD 766979] p0042 N74-13111 WOLF. D. O. A.
- Espionage by satellites and international order p0081 A74-18266
- WOLL A. M.
- Timber resource information system [E74-10181] p0008 N74-14047 WORK, E. A., JR.
- Utilization of Skylab (EREP) system for appreising changes in continental migratory bird habitat [E74-10009] p0005 p0005 N74-12112
- Utilization of Skylab (EREP) system for appreising changes in continental migratory bird hab [E74-10063] habitat p0005 N74-12130
- WRAY, J. Urban land-use mapping by machine processing of ERTS-1 multispectral data - A San Francisco Bay Area example p0012 A74-17552
- WRAY, J. R. Urban and regional land use analysis: CARETS and
- Census Cities experiment package E74-10047 p0014 N74-11168
- Urban and regional land use analysis: CARETS and Census Cities experiment package [E74-10048] p0014 N74-11169
- B-14

- WRIGHT, F. F.
- Sea, ice and surface water circulation. Alaskan continental chalf [E74-10118] p0041 N74-13045
- WU.S. The meteorological effects on microwave apparent
- WU, S. T. Toward RADSCAT measurements over the sea and their
- interpretation [NASA-CR-2328] p0043 N74-14269
- A theory of microwave apparent temperature over the ocean [NASA-CR-2329] p0076 N74-14270

γ

- YAO, S. S.
- A method for digital image registration using a mat-ematical programming technique p0061 A74-17549 p0061 A74-17549 YARGER, H. L Kenses environmental and resource study: A Great Plains
- [E74-10091] p0015 N74-12140
- Monitoring fresh water resources [REPT-2265-7] p0051 N74-12145 Skylab study of water quality
- p0054 N74-14030 [E74-10162] Kansas environmental and resource study: A Great Plains nadal
- [E74-10229] p0010 N74-15034 YATES, H. W.
- Marine applications of the US environmental satellite p0040 N74-11257 program YORSZ. W.
- Image data processing system requirements study. Volume 2: Appendixes [NASA-CR-132853] p0063 N74-10180
- Image data processing system requirements study. Volume 1. Analysis [NASA-CR-132852]
- p0063 N74-10365 EDS image data processing system definition study [NASA-CR-132892] pD065 N74-13086
- YOST. E. In situ spectroradiometric calibration of EREP imagery and oceanography of Block Island Source [E74-10071] nd
- p0041 N74-12135 In situ spectroradiometric calibration of EREP imagery and oceanography of Block Island Sound [E74-10144] p0042 N74-13070
- In situ spectroradiometric calibration of EREP imagery and oceanography of Block Island Sound [E74-10177] p0075 N74-14044
- VUILL, R. S. Urban-field land use from RB-57 photography: The
- p0015 N74-11213 NASA-CR-138078
- VUNGHANS, R. S. Application of ERTS-1 data to the protection and management of New Jersey's cosstal environment [E74-10010] p0014 N74-11149

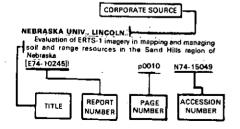
Ζ

ZAITZEFF, J. B. Classification of turbidity levels in the Texas marine p0038 A74-17564

temperatures looking downward over a smooth set p0039 N74-10580 [NA5A-CR-2325]

Earth Resources / A Continuing Bibliography (Issue 1)

Typical Corporate Source Index Listing



The title of the document is used to provide a brief description of the subject matter. The page number and the accession number are included in each entry to assist the user in locating the abstract in the abstract section. If applicable, a report number is also included as an aid in identifying the document.

Δ

- ACADEMY OF SCIENCES (USER) MORCOW
- Effect of sea state on brightness temperature [AD-765996] p0041 N74-11282
- AGRICULTURAL RESEARCH SERVICE, WESLACO. TEX
- Spectral survey of [NASA-CR-125195] r of irrigated region crops and soils 95] pODO4 N74-10361
- Reflectance of vegetation, soil, and wat [E74-10044] 00004 N74-11165 Irrigation scheduling. Inseze warning and soil selinity
- detection [E74-10052] p0004 N74-11173
- A study of the early detection of in ansity/distribution of host plants sect infestations and [E74-10171] n0008 N74-14039
- A study of the early detection of insect infestations and distribution of host plants density/distri [E74-10174] D0008 N74-14042
- AIR FORCE SYSTEMS COMMAND,
- WRIGHT-PATTERSON AFB. OHIO
- Effect of sea state on brightness tem [AD-765996] p0041 N74-11282
- ALABAMA UNIV., UNIVERSITY. Investigations using data in Alabama from ERTS-A [E74-10124] n0065 N74-13051 p0065 N74-13051
- ALASKA UNIV. FAIRBANKS Application of ERTS-1 imagery the study of caribou movements and winter dispersal in relation to prevailing
- [E73-11087] p0004 N74-10347 Evaluation of feasibility of mapping seismically active
- faults in Alaska [E74-10045] 00029 N74-11166
- Glaciological and volcanological studies in the Wrangell Mountains, Alaska [E74-1007B] p0031 N74-12137
- Evaluation of feasibility of mappi ng seismically active its in Alaska [E74-10116] p0032 N74-13043
- ERTS-A data as a teaching and research tool in the artment of Geology
- [E74-10117] 00082 N74-13044 Sea, ice and surface water circulation. Alaskan continental
- [E74-10118] 00041 N74-13045 circulation of Prince William S
- [E74-10119] p0052 N74-13046 [E74-10119] p0052 N74-13046 Application of ERTS-1 imagery to the study of caribou movements and winter dispersal in relation to provailing ween the
- [E74-10120] D0007 N74-13047 Coordination and establishment of centralized facilities and services for the University of Alaska ERTS survey of --влуіла
- p0065 N74-13058 [E74-10131] Identification, definition and mapping of terrestrial systems in interior Alaska
- p0024 N74-13063 [E74-10137]

Break-up characteristics of the Chana River watershed. onntrol Alanka [274.10151]

- n0054 N74-14019 Seismically active structural linearn ents in south-central en on ERTS-1 imagery [F74.1010A]
- -0032 N74 14009 ALASKA UNIV., PALMER.
- Identification of phenological stages and vegetative types for lend use clessification [E74-10130] n0016 N74-13057
- AMERICAN UNIV., WASHINGTON, D.C. ERTS-1 data user investigation of wetlands ecological
- [E74-10003] n0049 N74-1114 ARGUS EXPLORATION CO., LOS ANGELES, CALIF. A reconnaissance space sension investigation of crustel structure for a strip from the eastern Sierra Nevada to the
- Plateau Colorado Plat [E74 10018] n0030 N74-12115 Fault pattern at the northern end of the Death Valley -
- Furnace Creek fault zone, California and Nevada [E74-10205] 00033 N74-15013
- Pahranagat [E74-10206] Shear System, Lin oln County Nevada p0034 N74-15014
- A reconnais ance space sensing investigation of crustal structure for a strip from the eastern Sierra Nevada to the Colorado Plateau [E74-10207] p0034 N74-15015
- ARIZONA UNIV., TUCSON. Evaluation of ERTS-1 image sensor spatial resolution in
- vanion u. [F74.10006] N0072 N74-11147
- Evaluation of ERTS-1 image sensor spatial resolution in ohotographic form [E74-10055] D0064 N74-11178
- Determinatio n of species
- [E74-10089] p0005 N74-11200 A study to explore the use of remote sensing to determine native and plant distribution [E74-10099]
- 00006 N74.13026 A study to explore the use of orbital remote sensing to native arid plant distribution
- [\$74-10111] p0006 N74-13038 ARMY COASTAL ENGINEERING RESEARCH CENTER,
- ARMY COAD INT LING. WASHINGTON, D.C. An annotated bibliography of asrial remote sensing in
- coastal engineering [AD-768720] p0041 N74-12202 ARMY COLD REGIONS RESEARCH AND
- ENGINEERING LAB., HANOVER, N.H.
- Arctic and subarctic enviro nmental analyses utilizing imagery 00049 N74-11144 [E74-10005]
- An ERTS view of Alaska, a regional analysis of earth and water resources based on satallite image [NASA-CR-136073] D0082 N74-11280
- Arctic and subarctic environmental analyses utilizing imagery E74-10017 00050 N74-12114
- Arctic and subarctic environmental analyses utilizing imegery
- [E74-10168 DO064 N74-14034 ARMY CONSTRUCTION ENGINEERING RESEARCH
- LAB., CHAMPAIGN, ILL. Effects of construction and staged filling of reservoirs ent and ecology
- [E74-10168] p0017 N74-14036 ARMY ENGINEER DISTRICT, SAN ERANCISCO.
- CALIF .F. California coast nearshore processes study
- p0050 N74-12113 [E74-10011]
- California coast nearshore processes study [E74-10079] p0051 N74-12138
- ARMY FOREIGN SCIENCE AND TECHNOLOGY
- CENTER, CHARLOTTESVILLE, VA
- Characterisitca of foreign photo maps [AD-765899]
- p0023 N74-10398 Investigation of accuracy of individual phototniangulation process by methods of mathematical statistics AD-7659671 p0023 N74-10408
- ATMOSPHERIC ENVIRONMENT SERVICE, DOWNSVIEW (ONTARIO).
- Precipitation network design for large mountainout p0053 N74-13330

B

JUNE 1974

- BATTELLE COLUMBUS LABS., OHIO. Catibration and evaluation of Skylab altimatry for geodetic mination of the geoid [E74-10013] p0023 N74-11151 Geodetic analysis of Skylab altimetry preliminary data -CI/2 EDED note D [E74-10086] o0023 N74-11197 Calibration and evaluation of Skylab altimatry for geodetic
- n of the peoid [574.10138] 50024 N74-13064
- Calibration and evaluation of Skylab altimetry for geodetic n of the geoid [E74-10199] p0025 N74-15007
- BENDIX CORP., ANN ARBOR, MICH.
- Investigation of techniques for correction ERTS data for olar and atmospheric effects [NASA-CR-132860] p0063 N74-10380
- BENDIX CORP., SOUTHFIELD, MICH.
- EOS mapping accuracy study [NASA-CR-132820] 00022 N74-10354 ROFING CO. KENT WASH
- Quantitative determination of stratospheric serosol characteristics
- 00075 N74-14031 [ETA. 10167 BREVARD COUNTY PLANNING DEPT., TITUSVILLE,
- Planning applications in east central Florida [E74-10064] b0051 p0051 N74-12131
- Planning applications in East Central Florida [E74-10140] p0017 p0017 N74-13086
- BUREAU DE RECHERCHES GEOLOGIQUES ET MINIERES, ORLEANS (FRANCE).
- Geological study in the southern part of Madagasca [E74-10090] p0030 N74-11201 Structural investigations in the Massif-central, France [E74-10135] p0032 N74-13062
- BUREAU OF INDIAN AFFAIRS, WASHINGTON, D.C. Timber resource information system
- LE74-10181] p0008 N74-14047 BUREAU OF MINES, DENVER, COLO. Detection and delivery
- Gas Hills region, Fremont and Natrona easurements: Counties, Wyp. [BM-RI-7824]
- LIM-RI-7824] p0035 N74-15057 BUREAU OF MINES, MORGANTOWN, W.VA. Directional property of Mines underground gasification experimenta [BM-TPR-73]
- p0031 N74-12159 BUREAU OF RECLAMATION, DENVER, COLO. Application of remote sensing to selected Bureau of
- eclamation projects p0031 N74-12128 [£74-10040] Monitor weather conditions for cloud seeding control [E74-10146] p0052 N74-13072
- BUREAU OF SPORT FISHERIES AND WILDLIFE. JAMESTOWN, N. DAK.
- Utilization of Skylab (EREP) system for appraising anges in continental migratory bird habitat [E74-10009] n0005 N74-12112
- Appraising changes in continental migratory bird habital
- [E74-10039] p0005 N74-12127 Utilization of Skylab (EREP) system for appraising changes in continental migratory bird habitat
- p0005 N74-12130 lE74 10063
 (74-10063)
 pools

 Utilization of Skylab (EREP) system for appraising hanges in continental migratory bird habitat 74-10152
 p0008 N74-14020
 [E74-10152]

С

CALIFORNIA EARTH SCIENCE CORP., SANTA MONICA.

- Fault tectonics and earthquake hazards in the Peninsular Ranges, southern California [E74-10042]
- p0029 N74-11169 The application of Skylab imagery to analysis of fault tectonics and earthquake hazards in the Peninsular Ranges, southern California
- [E74-10114] p0032 N74-13041 Fault tectonics and earthquake hazards in the Penin: southern California E74-10179
 - o0032 N74-14045

CAUFORNIA UNIV., BERKELEY.

ALIFORNIA UNIV., BERKELEY. An integrated study of earth resources in the State of Celifornis based on Skylab and supporting aircraft data [274-10019] p0082 N74-12115 An integrated study of earth resources in the State of Celifornis based on ERTS-1 and supporting aircraft data [274-10036] p0082 N74-12124

An integrated study of earth resources in the State of Celifornia based on ERTS-1 and supporting aircraft data. ıme 1 [674-10065] p0015 N74-12132

- An integrated study of earth resources in the State of California based on ERTS-1 and supporting aircraft data, otume 2 p0015 N74-12133
- [E74-10066] An integrated study of earth resources in the state of California using remote sensing techniques
- p0053 N74-14008 [E74-10138] 74-10138] Definition of earth resource policy and management p0082 N74-14007
- problems in California pO082 N74-14007 Remote sensing data as an aid to resource management in northem California p0054 N74-14009 in northem California An integrated study of earth resources in the state of Californic based on ERTS-1 and supporting aircraft data p0008 N74-14041
- Application of remote sensing in fo p0008 N74-14075
- Applications of remote sensing to a p0009 N74-14076
- CALIFORNIA UNIV., DAVIS. User requirements for the application of remote sensing
- in the planning and management of water resource systems p0054 N74-14008 Digital handling and processing of poo65 N74-14013
- in image transfer p0075 N74-14014 Investigation of atmospheric effects
- CALIFORNIA UNIV., LOS ANGELES. 00054 N74-14010 ver meander studi
- CALIFORNIA UNIV., RIVERSIDE. Evaluation of remote sensing in control of pink bolhworm
- cotton o0005 N74-12117 [574-10026] Environmental monitoring and assessment in southern
- Celifornia using remote sensing techniques p0017 N74-14012
- CALIFORNIA UNIV., SANTA BARBARA. Assessment of resources in the central p0017 N74-14011
- CALSPAN CORP., BUFFALO, N.Y. S190 interpretation techniques development and applica-tion to New York State water resources [E74-10235] p0055 N74-15040
- CAMBRIDGE CONSULTANTS LTD. (ENGLAND).
- A study on processing equipment for large arrays [ESR0-CR(P)-306] p0074 N74-12903
- CENTRE FOR OVERSEAS PEST RESEARCH, LONDON (ENGLAND).
- Testing feasibility of detecting potential locust breading sites by satellite [E74-10193] p0008 N74-14997
- CENTRE NATIONAL POUR L'EXPLITATION DES OCEANS, PARIS (FRANCE).
- French experiments with buovs n0073 N74-11236 CITY COLL OF THE CITY OF NEW YORK.
- A joint meteorological, oceanographic and sensor evalua-tion program for experiment \$193 on Skylab [E74-10142] p0074 N74-13069 Skylab p0074 N74-13068
- A joint mateorological, oceanographic and sensor evaluation program for experiment \$193 on Skylab
- [E74-10233] p0076 N74-15038 COLORADO SCHOOL OF MINES, GOLDEN.
- Geologic and mineral and water resources in in western Colorado, using Skylab EREP data ources investigations [E74-10014] p0028 N74-11152
- Geologic and mineral and water res ources investigations in western Colorado, using Skylab EREP data [E74-10202] p0033 N74-15010
- Geologic and mineral and water res ources investigations in western Colorado, using Skylab EREP data
- [E74-10224] p0034 N74-15029 COMMUNICATIONS RESEARCH CENTRE, OTTAWA
- Radio-frequency radiometry as a remote sensing technique in mantime reconnaissance and marine sciences in a northern environment
- CRC-TN-660 p0075 N74-13154 CORNELL UNIV., ITHACA, N.Y.
- Applications of ERTS imagery to investigating land use and natural resources
- [E74-10072] p0015 N74-11187 Evaluation of satellite imagery as an information service
- investigating land use and natural resources (Skylab) [E74-10082] p0015 N74-11194 Evaluation of satellits imagery as an information service
- estigating land use and natural resources (Skylab p0019 N74 15042 [E74-10237] CORPS OF ENGINEERS, WALTHAM, MASS.
- ERTS-1 data user investigation of the use of ERTS imagery in reservoir management and operation [E73-11144] p0049 N74-10348
- New England reservoir management [E74-10054] p0049 N74-11175

C-2

ERTS-1 data user investigation of the use of ERTS in reservoir management and operation p0055 N74-15028 [674-10223]

D

- DAEDALUS ENTERPRISES, INC., ANN ARBOR, MICH. Review of operational applications of infrared and multispectral scanners p0075 N74-14074 DARTMOUTH COLL, HANOVER, N.H.
- Volcanic activity and satellite-detected ther at Central American volcances
- [574-10068] o0029 N74-11185 Urban-field land use from RB-57 photography: The
- Boston and New Haven areas [NASA-CR-136078] p0015 N74-11213 DEFENSE MAPPING AGENCY AEROSPACE CENTER.
- ST. LOUIS, MO. On computing the correction for sea-bottom topography
- in gravity profiling surveys [AD-766550] p0042 N74-13116
- DELAWARE UNIV., NEWARK. Dynamics of plankton populations in upwelling areas [E74-10046] p0039 N74-11167
- Mapping coastal vegetation, land use and environmental npact from ERTS-1 impact from E [E74-10069] p0081 N74-11186
- Mapping coastal vegetation, land use and environmental space from ERTS-1 [E74-10132] p0016 N74-13059
- Monitoring coastal water properties and circulation from [F74 10133] p0042 N74-13060
- Dynamics of plankton populations in upwelling areas [E74-10165] p0043 N74-14033
- Skylab/EREP application to ecological, geological and hic investigations of Dalaware Bay
- oceanographic [E74-10204] p0083 N74-15012 DENVER UNIV., COLO.
- Remote sensing and the urban environment assessment of usefulness p0018 N74-1 o0018 N74-14071 DEPARTMENT OF AGRICULTURE, WASHINGTON,
- D.C. Crop identification and acreage measurement utilizing ERTS imagery [E74-10070] p0006 N74-12134
- Crop identification and acreage measurement utilizing ERTS imagery [E74 10211]
 - p0009 N74-15019

Ε

- EARTH SATELLITE CORP., BERKELEY, CAUF. Plan for the uniform mapping of earth resources and wironmental complexes from Skylab imagery [74-10095] p0006 N74-12149
 - [E74-10095] Plan for the uniform mapping of earth resources and
 - nvironmental complexes from Škylab imagery 574-10201] p0009 N74-15009 [E74-10201] Plan for the uniform mapping of earth resources and wironmental complexes from Skylab imagery
 - p0009 N74-15027 [E74-10222]
- [E74-10222] DUGG N/4-1002, EARTH SATELUTE CORP., WASHINGTON, D.C. Application of ERTS-1 data to the protection and management of New Jersey's coastal environment, [E74-10010] D014 N74-11149
 - Facilitating the exploitation of ERTS-1 imagary using snow enhancement techniques
 - p0030 N74-11192 [E74-10080] Study of application of ERTS-A imagery to fracture-related mine safety hazards in the coal mining industry
- p0030 N74-11195 [E74-10083] Facilitating the exploitation of ERTS imagery using snow nhancement techniques
- [E74-10180] p0024 N74-14046 FASON OIL CO. OKLAHOMA CITY, OKLA.
- An evaluation of the suitability of ERTS data for the purposes of petroleum exploration F74-10029 n0030 N74-12119
- EAST TENNESSEE STATE UNIV., JOHNSON CITY. The applicability of remote sensing to the detection, identification, and manitaring of power transmission right-of-ways within selected areas of the TVA region (MASA-CR-135868) p0015 N74-11212
- Potential of land use mapping in the TVA with hyper altitude and space photography [NASA-CR-136195] p0016 N74-12188
- LIVADA-CH-136195] p0016 N74-12188 Some forest interpretation potentials of hyper-altitude photography and ERTS-A imagery applications and prognos-tications, Tennessee Valley test site [NASA-CR-136591] p0010 N74-15071 MURCHERTS
- ENVIRONMENTAL PROTECTION AGENCY,
- WASHINGTON, D.C.
- Remote sensors and their application to oceanographic monitoring p0040 N74-11222 ENVIRONMENTAL RESEARCH AND TECHNOLOGY,
- INC., LEXINGTON, MASS. Experimental evaluation of atmospheric effects on radiometric measurement using the EREP of Skylab p0074 N74-13065 [E74-10139]

Study to develop improved spacecraft snow survey methods using Skylab/EREP data

p0054 N74-14021 1674-101538 ENVIRONMENTAL RESEARCH INST. OF MICHIGAN. ANN ARBOR

- Study of recreational land and open space using Skylab
- imagery [E74-10001] 00014 N74-11142 Developing processing techniques for Skylab data [E74-10084] p0064 N74-12139
- Multidisciplinary research from ERTS-1 data p0082 N74-13024 [E74-10097]
- Correlation of ERTS MSS data and earth coord systems [E74-10110] p0065 N74-13037
- Study of recreational land and open space using Skylab
- imagery [E74-10121] p0016 N74-13048
- Developing processing techniques for Skylab data (£74-10150) p0065 N74-14018 Determination of the earth's aerosol albedo using Skylab
- data [E74-10190] p0075 N74-14054
- Study of recreational land and open space using Skyleb imagery [E74-10210] n0019 N74-15019
- Study of at [E74-10239] mospheric effects in Skylab
- p0076 N74-15043 Oil pollution detection, monitoring and taw enforce
- ment [E74-10241] p0019 N74-15045 EQUIPMENT DEVELOPMENT LAB., SILVER SPRING, MD.
- NEXAIR: Development of a new upper-sir sounding p0073 N74-11260 system

F

- FAIRCHILD SPACE AND DEFENSE SYSTEMS.
- OSSET, N.Y. Solid state high resolution multi-spectral imager CCD test nhase
- test presse [NASA-CR-132833] pour a transmission FRELE UNIV., BERLIN (WEST GERMANY). Meteorological data. Volume 139, no. 1: The European climatology 1973. Weather satellite data from the Benlin po055 N74-15324

G

GENERAL RESEARCH CORP., ARLINGTON, VA.

ndixes

GEOLOGICAL SURVEY, DENVER, COLO. Remote sensing geophysics from Skylat [E74-10057] p00

Remote sensing geophysics from Skylab

1973

[NASA-CR-136817]

Volume 2: Appendix [NASA-CR-132853]

Volume Q Analysis [NASA-CR-132852]

[E74-10172]

[E74-10074]

[E74-10100]

[F74-10129]

[E74-10187]

[PB-222862/5]

[E74-10186]

anein

GENERAL DYNAMICS/CONVAIR, SAN DIEGO, CALIF. Air pollution measurements from satellite [NASA-CR-2324] p001 [NASA-CR-2324] pO019 N74-15347 GENERAL ELECTRIC CO., PHILADELPHIA, PA.

General Electric Company Underwater Environmental Laboratory's zero G techniques applied to the environ-

ERTS-1 flight evaluation report. 23 April - 23 July

Image data processing system requirements study.

Image data processing system requirements study. Volume D. Analysis

EOS image data processing system definition study [NASA-CR-132892] p0065 N74-13086

GEOLOGICAL SURVEY. BAY SAINT LOUIS. MISS. The hydrologic significance of faults in the Great Smoky Mountains National Park

Application of ERTS-1 imagery to detecting and mapping

Thermal surveillance of volcanoes of the Cascade Range

A study of morphology, provenance, and movement of esert sand seas in Africa. Asia. and Australia

A FORTRAN 4 computer program for determination of

airborne camera and scanner variables in geologic remote

Principal sources and dispersal patterns of suspanded particulate matter in nearshore surface waters of the northeast Pacific Ocean

Remote sensing geophysics from Skylab [E74-10226] n003

GEOLOGICAL SURVEY, MENLO PARK, CALIF.

utilizing ERTS DCP systems and imagery [E74-10103] p0031 N74-13030 A study of morphology, provenance, and movement of desert sand seas in Africa, Asia, and Australia

modern erosion features, and to monitoring erosional changes, in southern Arizona

p0013 N74-10235

n0083 N74-15073

p0063 N74-10180

· p0063 N74-10365

p0065 N74-13086

p0054 N74-14040

p0029 N74-11178

p0029 N74-11189

n0031 N74-13027

p0016 N74-13056

p0017 N74-14051

p0065 N74-14109

p0034 N74-15031

n0043 N74-14050

CORPORATE SOURCE INDEX

- GEOLOGICAL SURVEY, PHOENIX, ARIZ.
- Applications of ERTS-1 Data Collection System (DCS) in the Anizona Regional Ecological Test Site (ARETS) [E74-10104] 0052 N74-13031 p0052 N74-13031
- GEOLOGICAL SURVEY, RESTON VA Dynamics of suspended sediment plumes in Lake
- [E74-10038] n0051 N74-12128
- Cartographic evaluation of Skylab-A S-192 scanner images [F74.10157] n0024 N74-14025
- The cartographic application of ERTS/RBV imagery in polar regions [E74-10182]
- 00025 N74-1404P
- [274-10162]
 p0025 N74-14048

 Satellite geological and geophysical remote sensing of Iceland. Vatnajoekull area, Iceland: New volcanic and structural features on ERTS-1 imagery [274-10184]
 p0023 N74-14995
- Satellite geological and geophysical remote sensing of localand: Preliminary results of geologic, hydrologic, oceanographic, and agricultural studies with ERTS-1
- [F74.10185] n0033 N74-14996
- Overall evaluation of Skylab (EREP) images for cartographic application [E74-10220] 00025 N24 15026
- GEOLOGICAL SURVEY, TACOMA, WASH
- Evaluate ERTS imagery for mapping and detection of changes of snowcover on land and on glaciers glaciers n0049 N74-11143 [F74-10002]
- Evaluate ERTS imagery for mapping and detection of changes of snowcover on land and on glaciers [E74-10037] p0051 N74-12125
- GEOLOGICAL SURVEY, TUCSON, ARIZ. Dynamics of distribution and density of phreatophytes and other arid-land plant communities
- [E74-10105] 00006 N74-13032
- GEOLOGICAL SURVEY, WASHINGTON, D.C. Urban and regional land use analysis: C Census Cities experiment package CARETS and [F74-10047]
- p0014 N74-11168 Urban and regional land use analysis: CARETS and ensus Cities experiment package
- [F74-10048] 00014 N74-11169
- Urban and regional land use analysis: CARETS and Census Cities experiment package [E74-10049] p0014 N74-11170 Satellite geological and geophysical remote sensing of
- eland [E74.10073] p0029 N74-11188
- Evaluation of ERTS-1 data applications to geologic mapping, structural analysis and mineral resource inventory of South America with special emphasis on the Andes Mountain region [E74-10075]
- p0030 N74-11190 Land use mapping and modelling for the Phoenix Quadrang
- [E74-10041] p0015 N74-12129 Analysis study of multispectral data. ERTS-A. from an
- area in West Pakistan [E74-10094] p0031 N74-12148
- An integrated system of geologic mapping and geochami-cat sampling by light aircraft [USGS-BULL-1361] p0031 N74-12162
- Iron-absorption band analysis for the discrimination of movich zones [274-10096] p0031 N74-13023
- Overall evaluation of ERTS imagery for cartographic application
- [E74-10106] n0024 N74-13033 Investigation of ERTS/RBV imagery for photomapping
- he United States [F74-10107] n0024 N74-13034 The cartographic application of ERTS/RBV imagery in
- polar regions [E74-10108] o0024 N74-13035 Central Atlantic Regional Ecological Tast Site ICARETS):
- A prototype regional environmental information system [E74-10109] p0016 N74-13036 Investigation of Skylab imagery for application to thematic
- mannine p0024 N74-14024 [E74-10156] Overall evaluation of ERTS imagery for cartographic
- polication [E74-10183] D0025 N74-14049
- A land use and environmental impact analysis of the orfolk-Portsmouth SMSA p0018 N74-14073 Norfolk-Portsmauth SMSA GHENT UNIV. (BELGIUM).
- Relationship between snow cover and discharge and water quality of watersheds, Ardennes (Belgium) [E74-10158] p0054 N74-14026
- GOODYEAR AEROSPACE CORP., LITCHFIELD PARK. ARIZ. Rase niani correlator
- [AD-759512] p0072 N74-10405 GRUMMAN AEROSPACE CORP., BETHPAGE, N.Y. Correlation of ERTS-1 and aircraft optical data with water quality parameters of Charlotte Amelie Harbor, St. Thomas,
- Virgin Islands GRUMMAN DATA SYSTEMS CORP., BETHPAGE, N.Y. Data processing for the ERTS-1 Virgin Islands Experiment 589 p0066 N74-15005

- GRUMMAN ECOSYSTEMS CORP., BETHPAGE, N.Y. ERTS-1 Virgin Islands experiment 589: Determine boundaries of FRTS and aircraft data within which useful water quality information can be obtained [F74-10197]
 - 00018 N74-15001 Summary of ERTS-1 Virgin Islands experim experiment 589 p0019 N74-15002

н

- HITACHI, LTD., TOKYO (JAPAN). Measurement of environmental pollution and its systemization
- ARTIC ADADE p0018 N74-14266 HOKKAIDO UNIV., SAPPORO (JAPAN).
- Sea ice reconnaissance with the radar D0040 N74-31224 HONEYWELL INC. MINNEAPOLIS MINN
- Automatic photointerpretation for land use ma Minnesota [F74-10101] p0016 N74-13028
- Automatic photointerpretation for land use management in Minnesota
- D0008 N74-14037 1E74.10169 HOUSTON UNIV. TEX.
- Research programs in electro-optics and optical com------[AD-766957] nD074_N74-11524
- HYDROMETEOROLOGICAL SCIENTIFIC RESEARCH CENTER (USSR).
- Analysis of snow cover distribution from aerophotography data over experimental mountain basin of Varzob R p0053 N74-13348
 - ł

IDAHO UNIV., MOSCOW.

- Application of remote sensing in the study of vegetation and soils in Idaho p0004 N74-11154 [F74.10016]
- IIT RESEARCH INST., CHICAGO, ILL
- Correlation signatures of wet soils and sne [NASA-CR-124004] n0064
- Correlation signatures or include [NASA-CR-124004] p0064 N74-11214 INDIANA GEDLOGICAL SURVEY, BLOOMINGTON. Study of application of ERTS-A imagery to fracture-related mine sefety hazards in the coal mining industry p0030 N74-11195
- INSTITUT FUER ANGEWANDTE GEODAESIE, FRANKFURT AM MAIN (WEST GERMANY)
- Cartographic and surveying reports, series 1: Original [8011-63] p0025 N74-15054
- Cartographic and surveying reports. Series 1: Original studios
- [BUUL-60] p0025 N74-15055 IOWA STATE UNIV. OF SCIENCE AND TECHNOLOGY,
- AMES. e. Remote sensing in lowe agriculture
- p0004 N74-11155 [E74-10020] Remote sensing in Iowa agriculture
- [E74-10167] p0008 N74-14035
- IOWA UNIV., IOWA CITY. Utilizing ERTS-1 imagery for tectonic analysis through study of the Bighorn Mountains Region
- [E74-10122] p0032 N74-13049 ITEK CORP., LEXINGTON, MASS. Automated thematic mapping and change detection of ERTS-A images
 - [E74-10236 p0025 N74-15041

J

- JAPAN METEOROLOGICAL AGENCY, TOKYO.
 - Marine meteorological buoys of the Japan Meteorological p0073 N74-11239 Agency On the plan of AMTEX observational problems
- n0040 N74-11246 JOINT PUBLICATIONS RESEARCH SERVICE.

ARLINGTON, VA. Processing and theoretical analysis of oceanographic

- observations [JPRS-60808] D0066 N74-15069
- Meteorology and hydrology no. 9, 1973 [JPRS-60767] p0055 N74-15338
- Possibility of mapping the ice situation on large lakes by photographs from artificial earth satellites
 - p0076 N74-15343

К

- KANSAS UNIV. CENTER FOR RESEARCH, INC., LAWRENCE.
 - The meteorological effects on microwave apparent temperatures looking downward over a s p0039 N74-10580 [NASA-CR-2325]
 - Detection of moisture and moisture related phenomena from Skylab [E74-10077] p0005 N74-11191

METEOROLOGICAL OFFICE (GT. BRIT.).

- Kansas environmental and resource study: A Great Plains [E24.10091] DOD15 N74-12140
- Use of feature artraction techniques for the texture and ntext information in ERTS imagery
- Concext Informat n0016 N74-12141 Interpretation and automatic image enhancement
- IDEDT 3363 7 n0064 N74-12142 Wheat: Its water use production and disease detection
- IREPT.2262.71 50006 N74-12143
- Extraction of agricultural statistics from ERTS-A data of p0006 N74-12144 IREPT-2264-7
- Monitoring fresh water resources [REPT-2265-7] n0051 N74-12145
- Ground pattern analysis in the Great Plain [REPT-2266-7] p0031 p0-031N74-12146
- Detection of moisture and moisture related phenomena from Skylab: Investigations in progress SL2 and SL3 [E74-10126] p0074 N74-13053
- Detection of moisture and moisture related obenomena from Skylab
- n0008 N74-14052 Research on the application of satellite remote sensing
- to local, state, regional, and national programs involved with resource management and environmental quality [NASA-CR-136472] p0093 N74-14093 Toward RADSCAT measurements over the sea and their
- nterretation INASA CR 2228 00043 N74-14269
- A theory of microwave apparent temperature over the ocean
- [NASA CR-2329] 00076 N74-14270 Kenses environmental and resource study: A Great Plains model
- [574-10229] n0010 N74-15034 KANSAS UNIV. LAWRENCE Skylab study of water quality [E74-10162]

VENNECOTT EXPLORATION. INC., SALT LAKE CITY.

1

LABORATOIRE DE METEOROLOGIE DYNAMIQUE, PARIS (FRANCE),

and oceanography of Block Island Sound [E74-10071] p0

LOWELL TECHNOLOGICAL INST. RESEARCH

The Eole experiment pO040 N74-11258 LONG ISLAND UNIV., GREENVALE, N.Y. In situ spectroradiometric calibration of EREP imagery

p0041 N74-12135 In situ spectroradiometric calibration of EREP imagery and oceanography of Block Island Sound [E74-10144]

In situ spectmradiometric calibration of EREP imagery and oceanography of Block Island Sound

Data acquisition and retrieval system for a geodetic

LUND UNIV. (SWEDEN). Evaluation of data utility for earth sciences from methodi-

М

Detection and monitoring of vegetation damage associ-

Water quality parameters of harbors of Charlotte Amalia,

St. Thomas, Virgin Islands: Acquisition of in situ water data, intercorrelation of selected water parameters, and initial correlation of these in situ biological, chemical and

physical data with ERTS-1 bulk CCT MSS band 5 data

MARITIME WEATHER OFFICE, CAPE TOWN (SOUTH

Sea-surface temperature by direct sampling

MARYLAND GEOLOGICAL SURVEY. BALTIMORE.

Geological survey of Maryland using EREP flight data [E74-10004] p0028 N74-11145 MEISEI ELECTRIC CO. LTD., TOKYO (JAPAN).

Computer-aided shipboard upper-air observation

tem pO064 N74-11261 METEOROLOGICAL OFFICE (GT. BRIT.).

Offshore telemetering bucy for real-time monitoring of poor3 N74-11235

MARINE RESOURCES DEVELOPMENT FOUNDATION.

MAINE STATE HIGHWAY DEPT., BANGOR.

ated with highway facilities

SAN GERMAN (PUERTO RICO).

on ERTS-1 imagery

Recognition of the geologic framework of pornhypy cooper

Recognition of the geologic framework of porphyry eposits on ERTS-1 imagery

UTAH.

Innorit

[E74-10056]

[F74-10228]

[F74.10177]

rangefinder (AD-766460)

cal maint of view

[E74-10249]

F74.10076

AFRICA).

sensor performance

FOUNDATION, MASS.

n0054 N74-14030

p0029 N74-11177

D0035 N74-15033

n0075 N74-14044

p0074 N74-11276

n0035 N74-15050

p0015 N74-12136

p0019 N74-15004

n0040 N74-11255

C-3

MIAME UNIV., CORAL GABLES, FLA.

Use of stallite infrared imagery, airborne expendable bethythermographs and airborne precision infrared ther-mometars to infar the mutual interaction of hurricanes and the upper mixed layer of the ocean p0040 N74-11245 the upper mixed layer of the ocean p0040 MICHIGAN STATE UNIV., EAST LANSING.

Investigation of Skylab data [E74-10060] n0004 N74-11181 The use of color infrared photography for wetlands mapping with special reference to shoreline and waterfowl habitat assessment

p0052 N74-13101 [NASA-CR-138271] Image interpretation for a multilevel land use classification syste

[NASA-CR-136264] D0017 N74-13147 Users guide to high altitude imagery of Michigan [NASA-CR-136222] p0024 N74-13148

Proceedings of the Conference on Practical Applications Remote Sensing of Remote Sensing [NASA-CR-136316] pD083 N74-14068

Investigation of Skylab data [E74-10225] p0083 N74-15030

MINISTRY OF NATURAL RESOURCES, NAIROBI (KENYA). The applicability of ERTS-1 data covering the major

landforms of Kenya

[E74-10134] p0032 N74-13061 MINISTRY OF POSTS AND TELECOMMUNICATIONS, TOKYO (JAPAN).

An analog reception of the SSCC picture p0073 N74-11259

MINNESOTA STATE PLANNING AGENCY, ST. PAUL Land use management in Minnasota [E74-10053]

MINNESOTA UNIV., ST. PAUL Reptor conservation and management applications of bio-telemetry studies from Cedar Creek Natural History

Area [COO-1332-87] p0009 N74-14906 MISSISSIPPI STATE UNIV., STATE COLLEGE. Application of ERTS A data to agricultural practicas in

tha Mississippi Delta region [E74 10112 p0006 N74-13039

Study of the application of remote sensing data to land use planning on the Mississippi Gulf Coast [E74-10115] p00 p0016 N74-13042

N

NATIONAL AERONAUTICS AND SPACE ADMINISTRATION. GODDARD SPACE FLIGHT CENTER, GREENBELT, MD.

Space Simulation, 7th	
[NASA-SP-336]	p0081 N74-10232
Detailed geoid computation	is for GEOS-C altimeter
experiment areas	
[NASA-TM-X-70503]	p0023 N74-10371
Microwave maps of the pole	r ice of the earth
[NASA-TM-X-70493]	p0039 N74-10373
Global datailed gravimetric g	eoid
[NASA-TM-X-70492]	p0023 N74-10374
Microwave signatures of sho	w and fresh water ice
[NASA-TM-X-70515]	p0049 N74-10381
Third ERTS Symposium: Ab	strects
[E74-10027]	DOCS1 N74-11161

Advanced scanners and imaging systems for earth observations [NASA-SP-335]

- p0074 N74-11287 Earth observations from space: Outlook for the geological
- INASA-TM-X-705191 p0031 N74-12157 Polar sea ice observations by means of microwave
- radiometry [NASA-TM-X-70529] p0042 N74-13090 Detection of ocean color changes from high altitudes [NA5A-TM-X-70559] p0045 N74-15061
- Gravity model immin ent investigation [NASA-TM-X-70550] p0045 N74-15063
- Ocean good determination investigation [NASA-TM-X-70551] p0 p0045 N74-15074

The space shuttle payload planning working groups. Earth and ocean physics [NASA-TM-X-69460] p0046 N74-15525

A geopause satellite system concept [NASA-TM-X-70548] p0076 N74-15544

NATIONAL AERONAUTICS AND SPACE

ADMINISTRATION. JOHN F. KENNEDY SPACE CENTER, COCOA BEACH, FLA.

- Planning applications in east central Florida [E74-10064] 00051 p0051 N74-12131
- Planning applications in East Central Florida [E74-10140] p0017 p0017 N74-13066
- ANTIONAL AERONAUTICS AND SPACE ADMINISTRATION, LANGLEY RESEARCH CENTER, LANGLEY STATION, VA.

- Automatic focus control for facsimile cameras [NASA-CASE-LAR-11213-1] p0072 N p0072 N74-10420 NATIONAL AERONAUTICS AND SPACE
- ADMINISTRATION. LEWIS RESEARCH CENTER, CLEVELAND, OHIO.
- Atmospheric constituent measurements using com-mercial 747 airliners [NASA-TM-X-71469] p0014 N74-10359
- C-4

Application of SLAR for monitoring Great Lakes total

p0039 N74-10360 [NASA-TM-X-71473] Airborne profiling of ice thickness using a short pulse

[NASA-TM-X-71481] n0050 N74-11204

- Application of thermal imagery to the development of a Great Lakes ice information system [NASA-TM-X-71478] p0050 N74-11205
- NATIONAL AERONAUTICS AND SPACE

ADMINISTRATION. LYNDON B. JOHNSON SPACE CENTER, HOUSTON, TEX.

Peformance evaluation of a passive microwave imaging system [NASA-TM-X-58109]

p0076 N74-14386 NATIONAL AERONAUTICS AND SPACE ADMINISTRATION. MARSHALL SPACE FLIGHT

- CENT
- ATM C and D panel/EREP cooling system contamination
- p0072 N74-10792 [NASA-TM-X-64788]

A brief description of an Earth Resources Technology Setellite (ERTS) computer data analysis and management ouran NASA TM X-64793] p0065 N74-12165

- ASA-TM-X-64793) The Greater New Orleans STAR Project p0018 N74-14072
- Notes for the improvement of the spatial and spectral data classification mathod
- [NASA-TM-X-64801] o0066 N74-1505B NATIONAL AERONAUTICS AND SPACE
- ADMINISTRATION, WASHINGTON, D.C. Skane from an altitude of 900 kilometers [NASA-TT-F-15201] p009 p0064 N74-11215
- The first ERTS-nictures over Skane [NASA-TT-F-15202] p0064 N74-11216
- Multi-spectral reproduction from ERTS-1 [NASA-TT-F-15203] p0084 N74-11217
- Terminal moraines observed in ERTS-1 pictures [NASA-TT-F-15204] p0050 N74-11218
- NATIONAL CENTER FOR ATMOSPHERIC RESEARCH, BOULDER, COLO.
- Atmospheric measurements over the tropical oceans using superpressure balloons p0041 N74-11263 NATIONAL ENVIRONMENTAL SATELLITE SERVICE,
- SUITLAND, MD.
- Marine applications of the US environmental satellite p0040 N74-11257 rogram NATIONAL ENVIRONMENTAL SATELLITE SERVICE.
- WASHINGTON, D.C. Operational products from ITOS scanning radiometer
- NOAA-TM-NESS-52] p0072 N74-10813
- Evaluation of ERTS data for certain hydrological uses E74-10088] 74-10088] Evaluation of ERTS data for certain oceanographic uses p0041 N74-12147 p0050 N74-11199 [E74-10093]
- A cloud physics investigation utilizing Skylab data [E74-10155] p0065 N74-14023
- NATIONAL MARINE FISHERIES SERVICE, BAY SAINT LOUIS, MISS.
- Oceanic gamefish/Skylab project field operating plan for operations 4, 5 August [NASA-CR-136032] p003B N74-10352
- Application of remote sensing for fishery resource sessment and monitoring
- E74-10232 p0044 N74-15037 Application of remote sensing for fishery resource ssessment and monitoring. Skyleb oceanic gamefish project
- E74-10234 p0044 N74-15039 NATIONAL OCEAN SURVEY, ROCKVILLE, MD.
- Skylob A proposal aerotriangulation with very small scale photography [E74-10191] n0025 N74-14055
- NATIONAL OCEANIC AND ATMOSPHERIC
- A note on the FM-CW radar as a remote probe of the
- Pacific trade wind inversion p0041 N74-11265 ATIONAL OCEANIC AND ATMOSPHERIC **ADMINISTRATION, MIAMI, FLA.**
- Remote sensing of ocean currents
- [E74-10025] p0039 N74-11160 Remote sensing of ocean current be pundary layer p0039 N74-11180 [E74-10059]
- Remote detection of ocean features in the Lesser Antilles ising ERTS-1 data
- [E74-10240] D0044 N74-15044 Remote sensing of ocean current boundary layer p0045 N74 15046 [E74-10242]
- Remote sensing of ocean current boundary layer 74 10242] p0045 N74-15047 [F74-10243]
- NATIONAL OCEANIC AND ATMOSPHERIC
- ADMINISTRATION, SILVER SPRING, MD. International Decade of Ocean Exploration, January 1970 to July 1972
- n0043 N74-14108 [PR.223331] NAVAL RESEARCH LAB., WASHINGTON, D.C. Terrain properties and topography from Skylab altim-
- [E74-10043] p0004 N74-11164 Adaptation of computer programming to output form of
- [E74-10087] p0064 N74-11198

CORPORATE S	OURCE INDEX
Terrain properties and topography	from Skulah alri-
Terrain properties and topography etry	ngin okyiao alum-
[E74-10028]	p0024 N74-12118
Terrain properties and topography atry	from Skylab altim-
[E74-10170]	p0024 N74-14038
NRL Progress Report, May 1973	
[PB-223053/0] NEBRASKA UNIV., LINCOLN.	p0044 N74-14700
Evaluation of ERTS-1 imagery in ma	nning and managing
soil and range resources in the S	
Nebraska [E74-10245]	-0010 NT4 15040
ⁱ NEVADA UNIV., RENO.	p0010 N74-15049
The Great Basin investigation	
[E74-10012]	p0028 N74-11150
The Great Basin investigation [E74-10141]	p0032 N74-13067
The Great Basin investigation	pood (114 / 100)
[E74-10203]	p0033 N74-15011
NEW JERSEY DEPT. OF ENVIRONM	ENTAL
PROTECTION, TRENTON. Application of ERTS-1 data to 1	he exotection and
management of New Jersey's coastal	
[E74-10010]	p0014 N74-11149
NEW MEXICO STATE BUREAU OF M	AINES AND
MINERAL RESOURCES, SOCORRO, Geologic analysis and evaluation of	FRIS-A imagent for
the State of New Mexico	Litte it thagety is
[E74-10008]	p0030 N74-12111
Geologic analysis and evaluation of the state of New Mexico	ERTS-A imagery for
[E74-10159]	p0032 N74-14027
NEW YORK UNIV., N.Y.	
A proof of concept test of a met	
the wind and pressure fields in the plan and measuring wave height over the	
a combination radar-passive micr	
Skylab	p0039 N74-11221
The elevation, slope, and curvatur	e spectra of a wind
roughened sea surface [NASA-CR-2247]	p0045 N74-15068
NORTH CAROLINA STATE UNIV., R	
Utilization of ERTS-A data in geo	ological evaluation,
regional planning, forest management. ment in North Caroline	and water manage-
[E74-10035]	p0082 N74-12123
Utilization of EREP data in geologic	
planning, forest management, and w	ater management in
North Carolina [E74-10231]	p0035 N74-15036
NORWEGIAN WATER RESOURCES	•
ELECTRICITY BOARD, OSLO.	

ELECTRICITY BOARD, OSLO. Evaluation of glacier mass balance by observing variations transient snowline positions [E74-10128]

00052 N74-13055

0

DCEANOGRAPHIC SERVICES, INC., SANTA BARBARA, CALIF.

Acquisition and analysis of coastal ground-truth data for correlation with ERTS-1 imagery n0063 N74-11158

[F74-10023] OHIO DEPT. OF ECONOMIC AND COMMUNITY

DEVELOPMENT, COLUMBUS, Regional and local land use planning and mopping in Ohio from Skylab EREP data

p0018 N74-14993 [E74-10176] OHIO STATE UNIV., COLUMBUS.

Application of kinematical geodesy for determining the short wave length components of the gravity field by satellite p0023 N74-12107 métra

OLD DOMINION UNIV. RESEARCH FOUNDATION,

ing coastal sediment migration [NASA-CR-132366]

prest stress

1E73-111661

[E74-10123]

OREGON STATE UNIV., CORVALLIS.

- NORFOLK, VA. To relate chlorophyll and suspandad sediment contant in the lower Chesapeake Bay to ERTS-1 imagery -0049 NZ4-11156 [E74-10021] p0049 N74 11156
- Investigation to relate the chlorophyll and suspended sedment content in the waters of the lower Chesapeake Bay to ERTS-1 imagery E74-10067 p0050 N74-11184 Evaluation of submarine strain-gage systems for monitor-

The comparative evaluation of ERTS-1 imagery for tesource inventory in fand use planning [E74-10196] p0018 N74-15000

P

EXPERIMENT STATION, BEAKELEY, CAUF. Inventory of forest and rangeland resources, including

Inventory of forest and rangetand resources, including

PACIFIC SOUTHWEST FOREST AND RANGE

p0043 N74-14081

p0004 N74-10349

p0007 N74-13050

CORPORATE SOURCE INDEX

Inventory of forest and rang stress	geland and detection of forest
[E74-10127]	p0007 N74-13054
Inventory of forest and ra forest stress	ingeland resources, including
[E74-10161]	p0008 N74-14029
Projection-viewer for m {PB-223064/7}	icroscale aerial photography p0066 N74-14131
PENNSYLVANIA STATE U	NIV., UNIVERSITY PARK.

Application of multispectral remote sensing and spectral reflectance patterns to soil survey research p0004 N74-11135

- Analog to digital conversion and processing of MSS data using a hybrid computer [E74-10033] p0063 N74-11162
- ERTS and aircraft multispectral scenner digital data users [E74-10058]
- p0064 N74-11179 Interdisciplinary applications and interpretations of ERTS data within the Susquehanna River Basin (resource inventory, land use, and pollution)
- [E74-10061] D0049 N74-11182 Agricultural land use mapping [E74-10032]
- n0005 N74-12121 PLESSEY CO., LTD., HAVANT (ENGLAND).
- Multispectral scanning systems and their potential application to earth resource surveys: Volume 6: Sum-[ERL/R-248] D0072 N74-10385
- PRESCOTT COLLEGE, ARIZ. The hydrology of prehistoric ferming systems in a central
- PCOTOR8 [E74-10175] p0055 N74-14043

PUGET SOUND UNIV., TACOMA, WASH Nasa remote sensing of sea ice in AIDJEX

p0040 N74-11223 PURDUE UNIV LAFAYETTE IND

A study of the utilization of ERTS-1 data from the Wabash River Basin p0007 N74-13052 [F74-10125]

The application of remote sensing technology to the solution of problems in the management of resources in ndiana

- p0083 N74-14090 [NASA-CR-138470] An interdisciplinary analysis of multispectral satellite data for selected cover types in the Colorado Mountains, using automatic data processing techniques
- [E74-10195] p0009 N74-14999
- An interdisciplinary analysis of multispectral satellite data for selected cover types in the Colorado Mountains. using automatic data processing techniques [E74-10208] p0066 N74-15016 . p0066 N74-15016

An interdisciplinary analysis of multispectral satellite data for selected cover types in the Colorado Mountains, using automatic data processing techniques [E74-10227] p0009 N74-15032

p0009 N74-15032

R

RAND CORP., SANTA MONICA, CALIF.

- Applicability of ERTS to Antarctic iceberg resources [E74-10198] p0044 N74-15006 Applicability of ERTS for surveying Antarctic iceberg
- **MSOUICES** [E74-10200] D0044 N74-15008
- READING UNIV. (ENGLANDI The operation of radiosondes in the boundary layer over a sea p0041 N74-11264
- the sea RESEARCH INST. OF NATIONAL DEFENCE. STOCKHOLM (SWEDEN).

- Conferences on remote sensing and USA [FOA-3-C-3689-E1] p007 p0074 N74-13103 Photographic spectrophotometry and collection of data from a discharge of oil on water [ROA-2-C-2508-E1] p0017 N74-13159

Abstracts from a study visit to Switzerland [FOA-2-C-2530-M7] p0075 p0075 N74-13161 RESEARCH TRIANGLE INST., RESEARCH TRIANGLE

PARK N.C. Radar backscattering as a means for measuring ocean surface parameters using \$193 altimetry and \$1908 shotooraphy

- [E74-10092] p0039 N74.11202
- Radar backscattering as a means for measuring ocean surface parameters using S193 altimetry and S190B nhotography

[E74-10164] p0043 N74-14032 Radar backscattering as a means for measuring ocean surface parameters using S193 altimetry and S1908

- photography [E74-10209] n0044 N74-15017 ROCKWELL INTERNATIONAL CORP., DOWNEY,
- CALIF. Coastal bathymetric plotting
- AD-767721 p0045 N74-15082 ROYAL INST. OF TECH., STOCKHOLM (SWEDEN). The systems structure and the evaluation of future trends in a study of sulfur as an environmental pollutant
- [PT-1972:1] n0017 N74-13291

C

SCIENCE AND TECHNOLOGY AGENCY, TOKYO LAPAN

Application of ERTS data to the detection of this circus and clean air turbulance [E74-10230]

[E74-10230] p0076 N74-15035 SCIENTIFIC TRANSLATION SERVICE, SANTA

SCIENTIFIC TRANSLATION SERVICE. SAN IA BARBARA, CALIF. Oil exploration subprogram geological interpretetion of images provided by the ERTS-A satellite [NASA-TT-F-15265] p0035 N74-15070

Tectonic physics subprogram structural geology of Bolivia's northern high plateau (southern Peru and northern (Drile)

INACA.TT E. 16262 p0035_N74-15072 SCRIPPS INSTITUTION OF OCEANOGRAPHY, LA

- JOLLA, CALIF. The North Pacific Experiment: A study of large scale
- ocean and atmosphere fluctuations in the Pacific n0040 N74-11248 SCRIPPS INSTITUTION OF OCEANOGRAPHY, SAN
- DIEGO, CALIE. Marine Physical Laboratory deep tow instrumentation
- system [AD-766477] n0042 N74.13113 SERVICIO GEOLOGICO DE BOLIVIA, LA PAZ.

Application and evaluation of ERTS color composites for atural resources inventory

- [F74-10085] n0082_N74-11196 euroieum exploration subprogram: Geological interpre-tation of proportional imagery from ERTS-A satellite, [E74-10213]
- Hydrology subprogram: Preliminary study of the Salar de Uyuni and Coipasa region [E74-10214] p0055 N74-15021
- Geomorphology subprogram: Geomorphological map of Occidental region of Bolivia, utilizing ERTS im [E74-10215] p0034 ERTS imagery p0034 N74-15022
- Space photomap of the Subre Bolivia region [E74-10216] p0025 N74-15023
- Hegional geology subprogram: Geological interpretation of ERTS imagery of the occidental region of Botivia [E74-10217] p0034 N74-15024
- Volcanism subprogram: Volcanological interpretation of the northern part of the Occidental Condillera of Bolivia. utilizing ERTS imenery p0034 N74-15025
- [E74-10218] Oil exploration subprogram geological interpretation of images provided by the ERTS-A satellite [NASA-TT-F-15265] p0035 N74-15070
- SMITHSONIAN ASTROPHYSICAL OBSERVATORY. CAMBRIDGE, MASS.
- Mapping of the major structures of the African rift
- p0028 N74-11153 [F74.10015] Studies of images of short-lived events using ERTS
- [E74-10081] n0082 N74 11193
- Skylab short-lived event elert progra [E74-10147] p0032 N74-14015
- Studies of images of short-lived events using EATS data 00033 N74-14056 [674.10102]
- SMITHSONIAN INSTITUTION. WASHINGTON, D.C. Collection and analysis of remotely sensed data from the Rivade Rivar estuary watershed
- [NASA-CR-62097] o0051 N74-12166 SOUTH DAKOTA STATE UNIV. BROOKINGS
 - Land classification of the Lake Dakota Plain in South Dakota with remote sensing methods [NASA-CR-135841] p0013 N74-10357
- Use of multispectral systems to identify from remotely sensed data the physical and thermal characteristics of plants and soil [E74-10034]
- p0005 N74-12122 SPARCOM, INC., ALEXANDRIA, VA.
- Preliminary design criteria, performance and limitations an airborne laser bathymetric system [AD-767391] 00076 N74-15154
- STANFORD RESEARCH INST., MENLO PARK, CALIF. Study of time-lapse data processing for dynamic hydrol-gic conditions
 - [E74-10102] p0052 N74-13029 Precipitation estimates from meteorological satellite
 - p0053 N74-13381 data Study of time lapse data processing for dynamic hydrol-
- ogic conditions [E74-10154] p0054 N74-14022
- STANFORD UNIV., CALIF.
- Multispectral signatures in relation to ground control signature using nested sampling approach [E74-10189] p0075 N74-14053
- STATE OF OHIO DEPT. OF DEVELOPMENT, COLUMBUS.
- Relevance of ERTS to the State of Ohio
- [E74-10024] p002B N74-11159
- STICHTING NATIONAAL LUCHT- EN RUIMTEVAARTLABORATORIUM, DELFT

(NETHERLANDS)

Stichting National Aerospace Laboratory, review for the vear 1972 g0081 N74-10891

Mateorological interpretation of clouds or cloud systems appearing on pictures of the Alpine region received from the Earth Resources Technology Satellite (ERTS-1) n0063 N74-11172 [674.10061]

т

SWISS INST. OF METEOROLOGY, 7URICH

TENNESSEE UNIV KNOXVILLE

- ERTS-A imagery interpretation techniques in the Tennesoo Valley
- [F74-10099] n0065 N74-13025 Strip-mined watershed bydrologic deta acquisition
- study [PB-223558/BGA] n0055 N74-14105 TEXAS AAM UNIV., COLLEGE STATION.
- Monitoring the vernal advancement and retrogradation rean wave effect) of natural vegetation
- [E74-10113] p0006 N74-13040 Monitoring the vernal advancement and retrogradation
- loreen wave effect) of natural vegetation 00007 N74-13044 [F74-10143] A study of the applicability of weather radar in streamflow
- forecasting [AD-767556] p0053 N74-13413
- Remote Sensing Center [NASA-CR-136529] n0075 N74-13951
- TEXAS INSTRUMENTS, INC., DALLAS. ERTS-1 imagery use in reconnaissance prospecting: Evaluation of the commercial utility of ERTS-1 imagery in
- structural reconneignance for minerals and petroleur [F74-10007] p0028 N74-11148
- TEXAS TECHNOLOGICAL UNIV., LUBBOCK. Dynamics of Playa lakes in the Texas high plains [E74-10031] p0051 N74-12120
- TEXAS UNIV., AUSTIN.

Development and fli Color Sensor (MOCS) [NASA-CR-2311]

images [€74-10022]

(mages [F74-10147]

[F74-10062]

INASA-CR-135827

POINT

- Stream network analysis from orbital and suborbital magery, Colorado River Basin, Texas
- [E74-10050] n0049 N74-11171 TRW SYSTEMS GROUP, REDONDO BEACH, CALIF Evaluation of digital correction techniques for ERTS

Evaluation of digital correction techniques for ERTS

U

UNITED NATIONS EDUCATIONAL: SCIENTIFIC AND

v

Application of ERTS-1 imagery in the Vermont-New York ispute over pollution of Lake Champlein

Application of remote sensing to study nearshore

VIRGINIA INST. OF MARINE SCIENCE, GLOUCESTER

w

Arctic della soura nice a pour a november Arctic lee dynamics joint experiment. AIOJEX bulletin [PB-223387/2GA] p0043 N74-14106 WESTINGHOUSE ELECTRIC CORP., ANNAPOLIS, MD.

National data buoy sensor system p0073 N74-11251 WISCONSIN UNIV., MADISON.

Geophysical investigations in Marie Byrd Land, Antar

On multidisciplinary research on the application of remote

Basic principles of remote sensing p0075 N74-14069

Evaluation of the application of ERTS-1 data to the

AD-766979] DO042 N74-13111 OLF RESEARCH AND DEVELOPMENT CORP.,

POCOMOKE CITY, MD. Applicability of Skylab remote sensing for detection and

CULTURAL ORGANIZATION, PARIS (FRANCE). Joint IOC/WMO planning group for IGOSS

VERMONT UNIV., BURLINGTON.

WASHINGTON UNIV., SEATTLE.

monitoring in the Arctic Arctic data buoys and AIDJEX

sensing to water resources problems [NASA-CR-136280]

regional land use planning process [E74-10178]

WISCONSIN UNIV., MILWAUKEE.

[E74-10160]

Characteristics of remote sensing systems

Gravity surveys of the Arctic Ocean Basin [AD-766979]

nitoring of surface mining activities

The Arctic data buoy. A system

ant and flight test of the Multichannel Ocean

oD063 N74-11157

a0074 N74.11790

00075 N74.14016

p0083 N74-15075

D0014 N74-11183

p0038 N74-10356

for anvironmental

p0073 N74-11240 p0073 N74-11241

ent. AIOJEX bulletin p0043 N74-14106

p0022 N74-10345

p0053 N74-13102

00075 N74-14070

p0018 N74-14994

p0032 N74-14028 C-5

WOLF RESEARCH AND DEVELOPMENT CORP., RIVERDALE, MD.

.

.

[WMO-350]	p0073 N74-11219
An euromatic light buoy	p0073 N74-11237
Distribution of precipitation in m	nountainous areas.
Volume 2: Technical papers	
[WMD-326-VOL-2]	p0053 N74-13339
Joint IOC/WMO planning group fo	r IGOSS
	p0083 N74-15075
Snow survey from earth satellites.	A technical review
of methods	

of methods p0055 N74-15078 [WM0-353] p0055 N74-15078 WYOMING UNIV. LARAMIE. Vegetation analysis in the Laramie Basin. Wyoming from ERTS-1 imagery [E74-10145] p0007 N74-13071 Application of ERTS imagery to geologic mapping in the volcanic terrane of northwest Wyoming [E74-10244] p0035 N74-15048

CONTRACT NUMBER INDEX

Earth Resources / A Continuing Bibliography (Issue 1)

JUNE 1974

Typical Contract Number Index Listing



Listings in this index are arranged alphanumerica by contract number. Under each contract numb the accession numbers denoting documents the have been produced as a result of research do under that contract are arranged in ascending or with the AIAA accession numbers appearing fi The accession number denotes the number by whi the citation is identified in the abstract section Preceding the accession number is the page numl on which the citation may be found.

.....

.....

.....

.....

.....

.....

BMBW-RVII1-V17/72-KA-15 p0059 A74-172 BMBW-RVII1V9/72KA-10-00-00 p0081 A74-172

N00014-69 A-0200 6006

DA PROJ. 170-14501-B-81A DA8607-68-C-0073 DAAK02-70-C-0388

DAAK02-72-C-0256 DFG-GI-9/17 DI-14-31-0001-3843 D0T-CG-34017-A DRB-3801-42

NASA ORDER C-21372-C NASA ORDER CC-30281-A NASA ORDER H-2810-B-DOI

NASA ORDER L-58514 NASA ORDER R-09-038-002

NASA ORDER S-70243-AG

NASA ORDER S-70243-AG-2 ...

NASA ORDER 5-70243-AG-3

NASA ORDER S-70243-AG-4

NASA ORDER S-70243-AG-7

NASA ORDER S-70243-AG-8

NASA ORDER S-70246-AG

NASA ORDER S-70246-AG-1 NASA ORDER S-70251-AG

NASA ORDER S-70251-AG-3

NASA ORDER S-70253-AG

AF PROJ 7600

ARPA H0.210041

BRL PROJ. 2516

DAAK02-70-C-0388 DAAK02-71-C-0113 DAAK02-72-C-0063 DAAK02-72-C-0256

FPA.R.800873 ESOC-464/72-AR ESTEC-1673/72-EL

F19628-72-C-0328 F40600-73-C-0003 F44620-71-C-0052

ACCESSION						
NUMBER .	-005	N74-14034	NAS5-21793		0061 4	474-17657
		N74-14034	NHOU-LITUU		0082 1	13024
NASA ORD	ER S-70255-AG p0013 ER S-70256-AG p0049	N74.10348				174-13037
alphanumerically	-EH 3-70230-AG	N74-15028				
	ER 5-70257-AG p0050		NA\$5-21795 .		00030	
contract number, I	n005	IN74-12138	NAS5-21796 .		pouza i	N/4-11198
documents that NASA ORD	ER T-4105-B p000	N74-11173	NAS5-21799		p0007 I	N74-130/1
INASA DRD	ER T-4106-B	N74-10349			p0035	N74-1504B
of research done	p000	7 N74-13050	NA55-21801 .		p0014	N74-11174
n ascending order		3 N74-14029	NACE 11909		n0083	N74-150/3
* I NASA ORU	ER T-4109-8		NAS5-21809		00030	N/4-12115
rs appearing first.	p000q	3 N74-14042			p0033	N/4-10013
NASA ORD	ER T-4110-B p002	5 N74-14055	-			N74-15014
number by which NASA ORD	DER T-4111-B p002	4 N74-14025			o0034	N74-15015
abstract section NASA ORC	DER T-4114-B	5 N74-12112	NAS5-21811		p0018	N74-15001
	· p000	5 N74-12130 8 N74-14020	NAS5-21812		DUUUD	N74-13020
the page number	p000 DER T-4646-B	N74-14020			_0000	A74-13030
ind. NASA ORC	DER T-4649-8	4 N74 14024	NA\$5-21814		0063	N74-11157
	DER T-4713-8	9 N74-111BO	·		00075	N74-14016
	p004	5 N74-15046	NAS5.21816		00049	N74-11156
p0040 N74-11248	p004	5 N74-15047	2		n0050	N74-11184
00074 N74-11276 NASA OFE	DER T-4715-B	5 N74-14023	NAS5-21817		p0016	N74-13042
0027 A74-14893 NASA ORC	DER T-4716-B pOOO	4 N/4-11154	I NAS5 21919		puuus	(4) (4) (1) (2) (4) (4) (7) (7) (7) (7) (7) (7
		4 N74-11198	NASS 21822		p0063	A/4-19001
p0059 A74-17205		4 N74-12118	ł		p0015	N/4-1214U
p0081 A74-17200		4 N74-14038	1		p0010	N74-15034
	DER T-5290-B p001	4 N74-11168	NAS5-21827		p0082	N74-12124
p0053 N74-13413	-001	4 N74-11169 4 N74-11170			p0015	N74-12132
p0053 N74-13413	DER T-5395-B					N74-12133 N74-14041
p0063 A74-19081 NASA OR p0072 N74-10405 NASA OR	DER T-6555-8	9 N74-11178	NACE 31831		-0013	A74-17556
20068 A74-14478	p002	1 N74-13027	NA\$5-21831		0018	N74-15000
p0061 A74-17559	p003	4 N74-15031	NACE 21933		00004	N74-10347
p0048 A74 17562 NASA OR	DFR T-8217-B	4 N74-15037	10435-21055		n0029	N74-11166
p0055 N74-14105	p004	4 N74-15039	ł			N74-12137
00071 A74-17987 NASA OR	DER W-13318 p001	5 N74-11213				N74-13043
p0002 A74-16988 [NASW-24	83 p003	5 N74-15070				N74-13044
p0011 A74-14019		IS N74-15072				N74-13045
p0074 N74-12903 NAS1-943	μ ⁰⁰⁴	3 N74-14081				N74-13046
	900	19 N74-10580	1			N74-13047
. p0074 N74-11276		3 N74-14269	1			N74-13057
p0071 A74-17987	p00.	6 N74-14270				N74-13058
. p0061 A74-17548 NAS1-100	p004 166	9 N74-15008				N74-13063 N74-14019
p0018 N74 14993 NAS1-104 p0051 N74-12131 NAS1-109	p00	4 N74-11290				N74-14998
p0054 N74-14040 NAS1-119	p00	1 A74-17580	NA 65 21924			
	904	3 N74-15012	NA35-21034		0065	N74-13037
D0003 A74-18577 NAS2-756	52	32 N74-12116	NA55-21837			
D0004 N74-10361 NAS2-765	18 p00	29 N74-11163			p0081	N74-11186
p0047 A74 14880	p003	32 N74-13041	1			N74-13059
00029 N74-11188	p O Q	32 N74-14045				N74-13060
p0030 N74-11190 NAS5-216	p Q Q	27 A74-14893	NAS5-21839		p0004	N74-11155
	529 p00	50 A74-17243				N74 14035
pDD15 N74-12129	p00	70 A74-17244	NAS5-21841		p0052	N74 13029
p0031 N74-12148 NAS5-110	521	57 A74-IULIU			p0054	N74-14022
p0031 N74-13030 NAS5-21	597	51 N74-12120	NA55-21847		-0072	N74-13000
p0024 N74-13034 NAS5-213 p0049 N74-11143 NAS5-213	724	16 N74-12126	NAS5-21849		-008A	N74-11176
p0051 N74-12125 NAS5-21	727	22 N74-10354	NACE BURES			
p0051 N74-12126 NAS5-21	732	B2 N74-12123	NAS5-21850		00032	N74-13049
p0006 N74 13032 NAS5-21	735 pOO	30 N74-12119	NAS5-21857		00006	N74-13040
a0024 N74-13033 NAS5-21	736	11 A74-14019			p0007	N74-13069
p0024 N74-13035 NAS5-21	742 p00	16 N74-13028	NAS5-2185B			
00025 N74-14048	p0q	08 N74-14037			p0033	N74-14056
	744 p00	30 N74-11192	NA\$5-21861		p0030	N74-12111
. n0016 N74-13036	p00	24 N74-14046			- p0032	2 N74-14027
	748 p00	28 N74-11153	NAS5-21863	.,,,,,,,,,,,,,,,,,,,,,,,,,,,,,,,,,,,,,,	. p0063	3 N74-10380
	752 p00	49 N74-14860	NAS5-21875		. ρ0065	5 N74-13025
p0005 N74-12127			NA55-21876		. p0065	5 N74-13051
p0031 N74-13023 NAS5-21	753	02 474-14906	NAS5-21877			8 N74-11158
	/34	18 N74-14994	NAS5-21681		. puoue	5 N74-13039
p0017 N74-14051 p0052 N74-13031 NAS5-21	756		NA55-21884	,,,,,,,,,,,,,,,,,,,,,,,,,,,,,,,,,,,,,,,	00/1	5 N74.11197
p0043 N74-14050 NAS5-21	761	54 N74 14013	NAS5.21000		0006	7 A74-10110
			NAS5.21909		nDO44	4 N74 15006
0000 NT4 11100 NA30-21	765 pOC		1		p004	4 N74-15008-
p0050 N74-11199 NAS5-21	766 pOC	20 N/4-15041	NA\$5-21920)	p006	3 N74-10180
p0041 N74-12147 NAS5-21	769 pOC				μουο	3 11/14/10/202
p0044 N74-15044		35 N74-15033			p006	5 N74-13086
p0004 N74-11165 NA\$5-21	771		NA\$5-23133	,	p006	3 N74-11162
p0007 N74-13054 NASS-21	773				p006	4 N74-11179
p0006 N74-12134		62 A74-17568				9 N74-11182
p0009 N74-15019	•				p000	5 N74-12121
	000	07 N74-13052			- 001	1 1074 10400
p0049 N74-11146			INAS6-1913		. p005	1 N74-12166
	۵۵۵ 774 ۵۵۵ 782 ۵۵۵	02 A74-14908	NAS6-1913		. р005 . р003	1 N74-12166 7 A74-12197

D-1

CONTRACT NUMBER INDEX

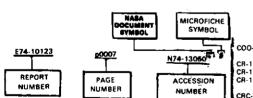
			CONTRACT NUMBE	
NAS7-100	p0069	A74-14890	N5G-239-62	p0067 A74-12763
NAS7-100	-0069 -0067	A74-15785	N00014-67-A-0128-0006 N00014-67-A-0467-0022 N00014-69-A-0200-6002 N00014-69-A-0407	n0038 A74 19032
NAS8-25949	-0064	N74 11330	N00014-01-A-0407-0022	n0042 N74-13113
VASB-26797	00004	N74-11214	N00014-69-A-0207-0002	-0037 A74-14496
			N00014-69-A-0407 N00014-71-C-0202 N00014-71-C-0327 N00014-72-C-0085 N00014-72-C-0188 N60921-72-C-0018 N60921-72-C-0018 N60921-72-C-0018 VSDA PROJECT 1650 USDA PROJECT 1650 USGS-14-08-0001-12864 USGS-14-08-0001-12510 USGS-14-08-0001-12510	DO49 A74 18579
NAS8-27539	-0022	A74-14119	N00014 73 C-0202	DOTE N74-15154
NA59-9784	-0027	A74-14093	N00014-71-C-0202	DO010 074-10104
AS9-12200	E acoo	A74-17570 1	N00014 72 C 0095	-0074 N74-14404
NAS9-12200	p0063	A74-17575	N00014 72 C 0149	-0045 N74-15082
			N00014-72-C-0189	-0037 A74-14484
NAS9-12775	-0061	A74-17577	N60011 72 C 0078	p0071 474 17987
IAS9-12776	-00e1	A74-17505	BOOL TUENIS	-0053 N74.13413
AS9-12777	-0050	A74-17500		n0001 A74.14493
NAS9-12972	-0054	N74-14009	USDA PROJECT 1670	n0001 A74.1448
NAS9-13271	-0076	N74 16042	USCS 14 09 001.12864	_0011 A74.1487
NAS9-13272	-000F	N74-15045	USCS-14-08-001-12510	p0047 A74-1488
NA59-13273	-0074	N74-13053	HSGS-14-08-0001-12958	0015 N74-1121
	-0009	N24-13033	UECS 14 09 0001-12169	-0047 A74-1488
NA59-13274	-0020	N74-14052	160.44-84-01	-0019 N74.1534
NA59-13274	-0023	N74-13067	640 DI 01 00 73	-0076 N74-1439
		N74-15011	040-01-01-00-72	,,,,,,,,,,,,,,,,,,,,,,,,,,,,,,,,,,,,,,
NAS9-13276	~0022	N74 11161		
NA59-13276	-0023	N74-11107		
		N74-11197		
		N74-13064		
···	p0025	N74-15007		
NA59-13279	p00/5	N74-14054		
NA\$9-13280	p0064	N74-12139		
NA\$9-13281	p0065	N74-14018		
NA\$9-13281	p0019	N74-15045		
NAS9-13283	p0014	N/4-11142		
	p0016	N74-13048		
NAS9-13286	p0019	N74-15018	1	
NAS9-13286	p0006	N/4-12149		
	60009	N/4-15009	1	
NAS9-13294	p0009	N74-15027	1	
NAS9-13294	p0028	N74-11145		
NA\$9-1303	p0075	N74-14031		
NAS9-13304	p0039	N74-11202		
	p0043	N74-14032		
NAS9-13305	p0044	N74-15017		
NA59-13305	p0054	N74-14021	1	
NA59-13300	μυνι+ ι	11/4-12133	t	
	00042	N74-13070	1	
	p0075	N74-14044		
NAS9-13310	p0032	N74-1402B	1	
NAS9-13311	p0029	N/4 11185	1	
NAS9-13312	p0049	N74-11171		
NAS9-13321	p0035	N74-15036		
NAS9-13332	_n0004	N74 11181	1	
NA59-13336	p0083	N74-15030	1	
NA59-13336	00055	N74-15040		
NAS9-13337	p0005	N74-12122		
NA59-13342	p0055	N74-14043		
NAS9-13343	00074	N74-13065		
NAS9-13344	00039	N74-11167		
	p0043	N74-14033		
NAS9-13364	p0015	N74-11194		
	p0019	N74-15042		
NAS9-13380	p0009	N74-14999		
	00066	N74-15016	1	
	p0009	N74-15032	1	
NAS9-13394	0028	N74-11152		
		N74-15010	1	
	p0034	N74-15029		
NAS9-13474	D0032	N74-14015		
NAS9-13642	n0074	N74-13068		
NGL-05-003-003	-0076	N74-15038		
NGL-05-003-003	0022	A74-17870		
NGL-05-003-404	n0051	N74-14006	1	
NGL-14-005-202	001	A74-17557		
NGL-15-005-112		A74-17486	1	
		A74-17545	4	
		2 A74-17552		
		2 A74-17573		
		A74-17578		
NGL-15-005-186	DO05	N74.14000		
NGL-17-004-024	p000.	3 N74-14030	1	
NGL-23-004-083	-005	2 N74-14033	1	
		7 N74-13147		
		4 N74-13147		
		3 N74-13148		
NGL-42-003-007		3 474-14008	'	
		3 N74-17561 3 N74-10357		
NGL-44-001-001	1	5 N74 +207 -		
NGL-44-001-001	.000	5 N74-13951 9 N74 105-0		
NG1-50-002 122	p003	0 1174-10356 9 N74 10106	1	
NGL-50-002-127	-005	- 1014-10102	1	
NGR-15-005-152				
NCD 33 010 134	p000	3 A74-17578		
NGR-33-016-174				
NGT-01-003-044				
NOAA-N-22-17-72(G)				
NOAA-NG-31-72				
NR PROJ. 260-103				
NR PROJ. 307-316	p004	2 N74-13111		
NR PROJECT 387-055				
NR PROJECT 387-068				
NRC A-3326				
NRC A-3326 NSF C-625				
NRC A-3326 NSF C-625 NSF GA-20014	. p004	2 N74-13113	3	
NRC A-3326 NSF C-625 NSF GA-20014	. p004	2 N74-13113	3	
NRC A-3326 NSF C-625 NSF GA-20014 NSF GA-25700	. р004 . р002	2 N74-13113 1 A74-11728	3	
NRC A-3326 NSF C-625 NSF GA-20014 NSF GA-25700 NSF GA-31377X	. р004 . р002 . о004	2 N74-13113 1 A74-11728 2 N74-13113	3	
NRC A-3326 NSF C-625 NSF GA-20014 NSF GA-25700 NSF GA-31377X NSF GI-33369	. p004 . p002 . σ004 . p003	2 N74-13113 1 A74-11728 2 N74-13113 7 A74-14486	3 3 6	
NRC A-3326 NSF C-025 NSF GA-20014 NSF GA-25700 NSF GA-31377X	. p004 . p002 . σ004 . p003 . p004	2 N74-13113 1 A74-11728 2 N74-13113 7 A74-14486 4 N74-15008	3 3 6 8	

D-2

REPORT/ACCESSION NUMBER INDEX

Earth Resources / A Continuing Bibliography (Issue 1)

JUNE 1974



Typical Report/Accession Number Index Listina

Listings in this index are arranged alphanumerically by report number. The page number indicates the $\frac{D}{D}$ page on which the citation is located. The accession $\frac{D}{D}$ number denotes the number by which the citation is so number denotes the number by which the citation is identified. An asterisk (*) indicates that the item is a ${}^{\bullet}_{\mathrm{D}}$ NASA report. A pound sign (#) indicates that the item is available on microfiche. A plus sign (+) indicates a document that cannot be microfiched but for which one-to-one facsimile is available.

A/M-REF-73-3-T	p0053	N74-13413	#
AD-759512	p0072	N74-10405	ŧ
AD-765442	p0082	N74-11280*	f
AD-765899	p0023	N74-10398	Ŧ
AD-765967	p0023	N74-10408	ŧ
AD-765996	00041	N74-11282	ŧ
AD-766460	p0074	N74-11276	ŗ,
AD-766477	p0042	N74-13113	1
AD-766550	p0042	N74-13116	f
AD-766720	p0041	N74-12202	Ħ
AD-766957	p0074	N74-11524	ŧ,
AD-766979	p0042	N74-13111 N74-15154	<i>Ħ</i>
AD-767391	p0076 p0053	N74-15104	#
AD-767721	p0033	N74-15082	4
	p0040	1074-13004	Ħ.
AFCRL-TR-73-0401	p0074	N74-11276	#
AIAA PAPER 73-619	p0079	A74-13202*	Ħ
AIAA PAPER 74-249	p0081	A74-18657*	1
AIAA PAPER 74-250	p0071	A74-18658*	Ħ
AIAA PAPER 74-251	p0020	A74-18659	Ħ.
AIAA PAPER 74-252	p0003	A74-18660	Ħ
AIDJEX-BULL-21	p0043	N74-14106	#
AIDJEX-73-21	p0043	N74-14106	Ħ
APTIC-42405	p0018	N74-14266	#
AR-1	p0038	N74-10356*	#
8M-RI-7824	p0035	N74-15057	#
8M-TPR-73	p0031	N74-12159	#
BMPR-6	p0049	N74-11146*	ŧ.
BMPR-7	p0029	N74-11165*	ŧ,
BMPR-7	p0031 p0065	N74-12137* N74-13051*	#
BMPR-7	p0065	N74-14034*	ŧ.
Diffi .	p0032	N74-13043*	#
BMPR-8	p0032	N74-13044*	#
	p00041	N74-13045*	
SMPR-S	p0052	N74-13045*	#
BMPR-8		N74-13047*	Ħ.
BMPR-8	p0007	N74-13057*	Ħ,
BMPR-8	p0016		Ħ,
BMPR-8	p0065 p0024	N74-13058* N74-13063*	# #
BMPR-8	p0024	N/4-13063*	R
8MR-7	p0082	N74-13024*	Ħ
BRL-6582	p0022	N74-10354*	Ň
BULL-60	p0025	N74-15055	Ħ
BULL-63	p0025	N74-15054	H
CERC-MISC-PAPER-2-73	ρ 004 1	N74-12202	Ħ
CONF-730340-1	p0009	N74-14906	Ħ

COO-1332-87	p0009	N74-14906 #	E74-1
CR-1-417	n0063	N74-10180* #	E74-1
CR-1-417-VOL-1 CR-1-457	p0063	N74-10365* #	E74-1
CR-1-457	p0065	N74-13066* #	E74-1
CRC-TN-660	0075	N74-13154 #	E74-1
		-	E74-1
CRAEL-TR-241	p0082	N74-11280*∦	E74-1
DGLR PAPER 73-075			E74-1
DGLR PAPER 73-078	p00a0 p0070	A74-17182 # A74-17199 #	E74-1
DGLR PAPER 73-100	p0081	A74-17200 #	E74-1
DGLA PAPER 73-109		A74-17205 #	E74-1 E74-1
DGLR PAPER 73-110		A74-17206 # A74-17207 #	E74-1
	P 0000		E74-1
DMAAC-TC-1949	p0042	N74-13116 #	E74-1 E74-1
DOC-73SD4260	n0083	N74-15073* #	E74-1
	μουου	1174 13073 <i>H</i>	E74-1
E-7770	p0014		E74-1 E74-1
E-7786	p0039	N74-10360* #	E74-1
ECOM-0073-T-7-68	p0053	N74-13413 #	E74-1
		-	E74-1
ED-AX-12	p0072	N74-10418* #	E74-1
ERIM-101700-11-L	p0076	N74-15043* #	E74-1
ERIM-101800-8-L	p0019	N74-15045* #	E74-1
ERIM-101900-17-L ERIM-101900-19-L	p0064		E74-1
ERIM-102200-7-L	p0075	N74-14054* #	E74-1
ERIM-103300-12-L	p0014	N74-11142*#	E74-1
ERIM-103300-14-L ERIM-103300-17-L	p0016	N74-13048* #	E74 1
ENIN-103300-1772	p0015	N74-15018* #	E74-1
ERL/A-248	p0072	N74-10385 #	E74-1
FOTC 1 1 5	-0050	N74 101108 #	E74-1
ERTS-1-1-5	p0030	N74-12113* # N74-15048* #	E74-1
ERTS-1-573-5		N74-13071* #	E74-1
555 AA	0000		E74-1
ESC-141	poulo	N74-11192- #	E74-1
ESRO-CRIPI-236	p0072	N74-10385 ∦	E74-1
ESRO-CRIPI-306	p0074	N74-12903 🗍	E74-1
ETL-CR-73-3	p0072	N74-10405 #	E74-1
			E74-1
E73-11087			E74-1
E73-11144			E74-1
E74-10001	p0014	N74-11142* #	E74-1
E74-10002			E74-1
E74-10003	p0049	N74-11144*#	E74-1
E74-10005	p0049	N74-11146* #	E74-1
E74-10006	p0072	N74-11147* #	E74-1
E74-10007	p0028 p0030	N74-12111*#	E74-1
E74-10009	p0005	N74-12112* #	E74-1
E74-10010	p0014	N74-11149* #	E74-1
E74-10011	n0028	N74-12113" # N74-11150 ⁺ #	E74-1
E74-10013	p0023	N74-11151*#	E74-1
E74-10014	p0028	N74-11152*#	E74-1
E74-10015	p0028	N74-11153* # N74-11154* #	E74-1
E74-10017	p0050	N74-12114 [*] #	E74-1
E74-10017	p0030	N74-12115* #	E74-1
E74-10019 E74-10020	p0082 p0004	N74-12116* # N74-11155* #	E74-1
E74-10021	p0049	N74-11156* #	E74-1
E74-10022	p0063	N74-11157* #	E74-1
E74-10023 E74-10024	р0063 р0028	N74-11158* # N74-11159* #	E74-1
E74-10025	p0039		E74-1
E74-10026	p0005	N74-12117* #	E74-1
E74-10027	p0081	N74-11161* 🗍	E74-1
E74-10028	p0024	N74-12118* #	E74-1
E74-10029		N74-12119* #	E74-1
E74-10031	p0051	N74-12120* #	E74-1
E74-10032		N74-12121*#	E74-1
E74-10034	p0005	N74-12122*#	E74-1 E74-1
E74-10035	p0082	N74-12123* #	E74-1

E74-10036	p0082	N74-12124* #
E74-10030	 p0051	N74-12125* #
E74-10038	 p0051	N74-12126* #
E74-10039	 p0005	N74-12127* #
E74-10040	 p0031	N74-12128* #
E74-10041	 ρ0015	N74-12129* #
E74-10042	 p0029	N74-11163* #
E74-10043	 p0004	N74-11164* #
E74-10044	 p0004	N74-11165* #
E74-10045 E74-10046	 р0029 р0039	N74-11166* #
E74-10040	 p0035	N74-11168* #
E74-10048	 p0014	N74-11169* #
E74-10049 E74-10050	 p0014 p0049	N74-11170* #
E74-10051	 p0063	N74-11172* #
E74-10052	 p0004	N74-11173* #
E74-10053 E74-10054	 p0014 p0049	N74-11174* #
E74-10055	 p0064	N74-11176* #
E74-10058	 p0029	N/4-111//*#
E74-10057 E74-10058	 р0029 р0064	N74-11178* #
E74-10059	 p0039	1174-11100 2
E74-10060	 p0004	N74-11181*#
E74-10061 E74-10062	 р0049 р0014	N74-11182* # N74-11183* #
E74-10063	 p0005	
E74-10064	 ρ0051	N74-12131*#
E74-10065 E74-10066	 p0015 p0015	N74-12132* # N74-12133* #
E74-10087	 p0050	N74-11184* #
E74-10068 E74-10069	p0029	N74-11185* #
E74-10049	 p0081 p0006	N74-11186* # N74-12134* #
E74-10071	 p0041	N74-12135* #
E74-10072 E74-10073	 p0015 p0029	N74-11187* # N74-11188* #
E74-10074	 p0029	N74-11189* #
E74-10075 E74-10076	 p0030	N74-11190*#
E74-10076	 p0015 p0005	N74-12136* # N74-11191* #
E74-10078	 p0031	N74-12137* #
E74-10079 E74-10080	 p0051 p0030	N74-12138* # N74-11192* #
E74-10081	 p0082	N74-11193*#
E74-10082 E74-10083	 p0015 p0030	N74-11194* #
E74-10084	 p0064	N74-12139* #
E74-10085	 p0082	N74-11196* #
E74-10086 E74-10087	 p0023 p0064	N74-11197* # N74-11198* #
E74-10088	 p0050	N74-11199* #
E74-10089 E74-10090	 p0005	N74-11200* #
E74-10091	 p0030 p0015	N74-11201* # N74-12140* #
E74-10092	 p0039	N74-11202* #
E74-10093 E74-10094	 p0041 p0031	N74-12147* # N74-12148* #
E74-10095	 p0006	N74-12149* #
E74-10096	 p0031	N74-13023* #
E74-10097 E74-10098	 p0082 p0065	N74-13024* # N74-13025* #
E74-10099	 p0006	N74-13026* #
E74-10100 E74-10101	 p0031 p0016	N74-13027* # N74-13028* #
E74-10102	 p0052	N74-13028* # N74-13029* #
E74-10103	 p0031	N74-13030* #
E74-10104 E74-10105	 p0052 p0006	N74-13031* # N74-13032* #
E74 10106	 p0024	N74-13033* #
E74-10107 E74-10108	 p0024	N74-13034* #
E74-10108	 p0024 p0016	N74-13036* #
E74-10110	 p0065	N74-13037* #
E74-10111 E74-10112	 p0006 p0006	N74-13038* # N74-13039* #
E74-10113	 p0006	N74-13040* #
E74-10114	 p0032	N74-13041* #
E74-10115 E74-10116	 p0016 p0032	N74-13042* # N74-13043* #
E74-10117	 p0082	N74-13044* #
E74-10118 E74-10119	 p0041 p0052	N74-13045* #
E74-10120	 p0007	N74-13047* #
E74-10121 E74-10122	 p0016	N74-13048" #
674-10122	 p0032	N74-13049* #

REPORT/ACCESSION NUMBER INDEX

E74-10123			N74-13050* #	E74-10231
E74-10124		p0065	N74-13051* # N74-13052* #	E74-10232
E74-10125 .		p0007 p0074	N74-13053* #	E74-10233
		p0007	N74-13054* #	E74-10234
E74-10128		p0052	N74-13055* #	E74-10235 .
E74-10129		p0016	N74-13056* #	E74-10236
E74-10130		p0016 p0065	N74-13057* # N74-13058* #	E74-10237 . E74-10239 .
E74-10131 E74-10132		p0085	N74-13059* #	E74-10235
E74-10132		p0042	N74-13060* #	E74-10240
E74-10134		p0032	N74-13061* #	E74-10242
E74-10135		p0032	N74-13062 #	E74-10243 .
E74-10136		p0053	N74-14006* # N74-13063* #	E74-10244
E74-10137		p0024 ρ0024	N74-13063 #	E74-10245
E74-10138 E74-10139		p0074	N74-13065* #	E74-10248 .
E74-10140		p0017	N74-13066* #	FOA-2-C-253
E74-10141		p0032	N74-13067* # N74-13068* #	FOA-3-C-368
E74-10142 E74-10143		p0074 p0007	N74-13068* #	
E74-10143		p0042	N74-13070*	FS-I-6
E74-10145		p0007	N74-13071* #	FSRN-PSW-2
E74-10146		p0052	N74-13072 🖁	
E74-10147		p0032	N74-14015*# N74-14016*#	FSTC-HT-23-
E74-10148		p0075 p0054	N74-14017 #	FSTC-HT-23-
E74-10149 E74-10150		p0065	N74-14018* #	FTD-HT-23-0
E74-10151	,	p0054	N74-14019* #	1.0.0.0
E74-10152		p0008	N74-14020° #	GDCA-HAB-1
E74-10153		p0054	N74-14021* # N74-14022* #	
E74-10154 E74-10155		p0054 p0065	N74-14022*#	GERA-1900
E74-10156		p0024	N74-14024* #	ITRI-J6243-
E74-10157		p0024	N74-14025* 🖗	
E74-10158		p0054	N74-14026* #	IR-3
E74-10159		p0032	N74-14027*# N74-14028*#	
E74-10160 E74-10161		p0032 p0008	N74-14029* #	JPRS-60787 JPRS-60808
E74-10161		p00054	N74-14030* #	01 10-00000
E74-10163		p0075	N74-14031* #	JSC-08656
E74-10164		p0043	N74-14032*#	
E74-10165		p0043 p0054	N74-14033*∦ N74-14034*∦	LC-72-6002
E74-10166 E74-10167		p0008	N74-14035 #	LTIRF-359/A
E74-10168		p0017	N74-14036* #	Citter-Suarr
E74-10169		p0008	N74 14037 #	MPL-U-69/7
E74-10170		p0024	N74-14038* # N74-14039* #	
E74-10171 E74-10172		p0008	N74 14040 #	MPR-4
E74-10173		p0008		MPR-4
E74-10174		p0008	N74-14042* #	MPR-6
E74-10175		p0055	N74-14043* #	MPR-6
E74-10176		р0018 р0075		MPR-6
E74-10177 E74-10178		p0018		MPR-6
£74-10179		p0032	N74-14045* #	MPR-7
E74-10180		p0024		MPR-9
E74-10181		p0008		MPA-8
E74-10182 E74-10183		p0025 p0025		MPR-B
E74-10184		p0033	I N74-14995* #	MPR-9
E74-10185		p0033		
E74 10186		p0043		MR-1
E74-10187 E74-10188		p0012 p0008		MR-5
E74-10189		p007!	i N74-14053*∦	MSA-7-VOI
E74-10190		p0075	i N74+14054*∦	
E74~10191		p002	N74-14055 #	NASA-CAS
E74-10192		p0033 p0009		
E74-10193 E74-10194		p0003		NASA CR 2 NASA CR 2
E74-10195		p000) N74-14999* #	NASA CR-2
E74-10196	l	p001		NASA CR 2
E74-10197		p0011 p0044		NASA-CR-2
E74-10198 E74-10199		p004	5 N74-15007*#	NASA-CR-2 NASA-CR-6
E74 10200		p004	4 N74-15008*#	NASA-CR-1
E74-10201		p000	3 N74-15009*#	NASA-CE-1
E74-10202 E74-10203				NASA-CR-1
E74-10203				NASA-CR-1
E74-10205		000	3 N74-15013*#	NASA CR
E74-10206		p 0 03	4 N74-15014* #	NASA CR 1
E74-10207				
E74-10208 E74-10209		·	6 N74-15016*# 4 N74-15017*#	
E74-10210		·	9 N74-15018* #	
E74-1021	1	. р000	9 N74-15019*#	NASA CR
E74-10213				
E74-10214 E74-10219				NASA-CR-
E74-1021			5 N74-15023* 4	
E74-1021	7	p003	4 N74-15024* /	NASA CR
E74-1021	8	. p003		NASA CR
E74-1022		. p002	5 N74-15026* / 9 N74-15027* /	I MASA CH
E74-1022				
E74 1022				
E74-1022				NASA-CR-
E74-1022				NASA-CR-
E74-1022		· · · · ·		I NASA-CR-
E74-1022				_ MAGAACON-
		. p 00 3	15 N74-15033")	I NASA CO.
E74-1022	8		5 N74-15033*) 0 N74-15034*	NASA-CR-
	8 9	. p 00 1	0 N74-15034*	NASA-CR-
E74-1022	8 9	. p001	0 N74-15034*	NASA-CR-

74-10231		N74-15038* #	NASA-CR-1
74-10232		N74-15037* #	NASA-CR-1 NASA-CR-1
74-10233		N74-15038* #	E NASA-CR.1
74-10234		N74-15039* #	NASA-CR-1
74-10235		N74-15040" # N74-15041* #	
74-10236	p0025 p0019	N74-15041 #	
74-10237		N74-15043* #	
74-10239	p0044	N74-15044 #	NASA-CR-1
74-10241	p0019	N74-15045* #	NASA-CH-
74-10242	p0045	N74-15046* #	NASA-CR- NASA-CR-
74-10243	р0045 р0035	N74-15047* # N74-15048* #	NASA-CR-1
74-10244	p0035	N74-15049* #	I NASA-UH-
74-10249	p0035	N74-15050* #	
	p0075	N74-13161	NACA CO
OA-2-C-2530-M7	p0074		NASA-CR-
			NASA-CH-
FS-I-6	p0007	N74-13054* #	NASA-CR-
FSRN-PSW-277	p0066	N74-14131 #	NASA-CR-
			NASA-CR-
STC-HT-23-917-72	p0023	N74-10406 /	NASA-CR-
FSTC-HT-23-970-72	00023	N74-10356 }	NASA-UR-
FTD-HT-23-001-74	p0041	N74-11282	NASA-CR-
		N74 150478	1 11 10 1 00
GDCA-HAB-73-011	pours	N74-15347* /	NASA-CR-
GERA-1900	p0072	N74-10405 #	NASA-CR-
			/ NASA-CR- / NASA-CR-
IITRI-J6243-6	p0064	N74-11214* /	NASA-CR-
IA-3	p0054	N74-14017*	NASA-CR-
			NASA-CR-
JPRS-60787	p0055		NASA-CR
JPRS-60808	p0000	1174-15005	" NASA-CH-
JSC-08656	p0076	N74-14386*	NASA-CR-
	-0021	N74-12162	NASA-CR
LC-72-600230	p003 (1174-12102	" NASA-CR-
LTIRF-359/ACK	p0074	N74-11276	# NASA-CR NASA-CR
			NASA-CR
MPL-U-69/72	p0042	1174-13113	" NASA-CR
MPR-4		N74-11173*	NASA-CR
MPR-4			NASA-CR
MPR-5		N74.10349	NASA CR
MPR-6		N74-13041*	NASA-CR
MPR-6	p0044	N74-15039	L NASA CR
MPR-6		N74-1504B	🖞 NASA-CR
MPR-7	p0032	N74-14045*	NASA-CR
MPR-8		N74-12139* N74-13050*	7 I NACA CO
MPR-8		N74-15030*	NASA-CR
MPR-9	. p006!	5 N74-14018*	# NASA CR
MPR-10	. p0009	N74-15027*	# NASA-CR
MR-1	. p0064	N74-11198*	I NASA-CR
MR-5	p004	5 N74-15047*	NASA-CR
464 7 NOL 3	-007	3 N74-11219	NASA-CR
MSA-7-VOL-2		5 11/4-11218	NASA-CR
NASA-CASE-LAR-11213-1	. p007	2 N74-10420*	# NASA-CR
	-004	5 N74-15068*	
NASA-CR-2247 NASA-CR-2311			T I NACA CO
NASA-CR-2324		9 N74-15347*	NASA-CF
NASA-CR-2325	. p003		NASA.CE
NASA-CR-2328		3 N74-14269* 6 N74-14270* 1 N74-12165*	
NASA-CR-62097			
NASA-CR-124004	., p006		NASA-CF
NASA-CR-125195		3 N74-14081*	#
NASA-CR-132820		2 N74-10354*	in the second
NASA-CR-132833	. p007	2 N74-1041B*	# 1 1404 0
NASA CR 132852			UNASA-CF
NASA CR 132853		3 N74-10380*	A NASA-U
NASA-CR-132892	p006	5 N74-13086*	NASA-U
NASA-CH 135555			📲 NASA-CI
NASA-CR-135703	p003	1 N74-12137*	
NASA CR-135767	p000	4 N74-10349*	NASA-U
NASA-CR-135812 NASA-CR-135813			NASA-CI
NASA-CR-135813		O N74-11190	NASA-CI
NASA-CR-135815	p002	9 N74-11189	
NASA-CR-135816	p002 		NASA-C
NASA CR-135817		II N74-12135 ¹	NASA-C
NASA-CR-135819	p000	6 N74-12134	• J NASA-U
NASA-CR-135820			NASA-C
NASA-CR-135821			
NASA-CR-135822		50 N74-11184	r Nasa.r
NASA-CR-135822 NASA-CR-135823	p00 	50 N74-11184 15 N74-12132	* # NACA C
NASA-CR-135823 NASA-CR-135824	p009 	50 N74-11184 15 N74-12132 51 N74-12138	NASA-C
NASA-CR-135823 NASA-CR-135824 NASA-CR-135827		50 N74-11184 15 N74-12132 51 N74-12138 38 N74-10356 13 N74-10357	# NASA-C # NASA-C # NASA-C
NASA-CR-135823 NASA-CR-135824	00q 00q 00q 00q 00q	50 N74-11184 15 N74-12132 51 N74-12138 38 N74-10356 13 N74-10357	# NASA-C # NASA-C # NASA-C

p0049 N74-11143*# 135843 p0049 N74-11144* p0028 N74-11145* p0049 N74-11146* 135844 135846 135847 p0049 N74-11146* # p0072 N74-11148* # p0030 N74-12111* # p0030 N74-12111* # p0005 N74-12112* # p0014 N74-12113* # p0028 N74-12113* # p0028 N74-11150* # p0028 N74-11150* # 135848 135849 135850 135851 135852 135853 135854 p0023 N74-11151* # p0028 N74-11152* # p0028 N74-11153* # p0004 N74-11154* # p0050 N74-12114* # p0030 N74-12115* # 135855 135856 135857 135858 135859 p0030 N74-12115 p0082 N74-12116* p0004 N74-11155* p0049 N74-11156* 135860 135861 135862 p0063 N74-11157* p0063 N74-11157* p0063 N74-11158* p0028 N74-11159* 135863 135864 00028 N74-11158 00028 N74-11158 00058 N74-11159 0005 N74-12117 0005 N74-12117 0005 N74-12118 0005 N74-12118 0005 N74-12129 0005 N74-12129 0005 N74-12124 0005 N74-12124 0005 N74-12124 0005 N74-12126 00051 N74-12126 00051 N74-12126 00051 N74-12126 00051 N74-12128 00051 N74-12128 135865 135867 135868 135869 135870 135872 135873 135874 135875 135876 135877 135878 135879 135880 135881 135882
 p0015
 N74-12129*

 p0029
 N74-11164*

 p0004
 N74-11164*

 p0004
 N74-11166*

 p0029
 N74-11166*

 p0029
 N74-11166*

 p0039
 N74-11167*

 p0014
 N74-11167*

 p0014
 N74-11169*

 p0014
 N74-11170*

 p0063
 N74-11172*

 p0063
 N74-11172*
 135883 -----135884 135885 135886 135987 -135888 -135890 -135891 - 135892 p0004 N74-11173* p0014 N74-11173* p0049 N74-11175* -135893 -135894 -135895 135896 p0064 N74-11176* p0029 N74-11177* p0029 N74-11177* 135957 135958 p0064 N74-11179* p0039 N74-11180* p0004 N74-11181* -135959
 p0004
 N74-11181*

 p0049
 N74-11182*

 p0014
 N74-11182*

 p0015
 N74-11183*

 p0055
 N74-12130*

 p0030
 N74-11193*

 p0030
 N74-11193*

 p0030
 N74-11193*

 p0030
 N74-11195*

 p0064
 N74-1213*

 p0030
 N74-11195*

 p0082
 N74-1113*

 p0030
 N74-1113*

 p0032
 N74-1113*

 p0033
 N74-1113*

 p0054
 N74-1113*
 -135960 -135961 -135962 135963 135965 -135969 135970 3 135971 .135977 -135973 R-135974 135975 p0023 N74-11197 p0064 N74-11198* p0050 N74-11199* p0005 N74-11200* p0030 N74-11200* p0015 N74-112140* 135976 3-136000 136001 136002
 pod30
 N74-11201

 pod15
 N74-112140

 pod15
 N74-112140

 pod39
 N74-112140

 pod38
 N74-10352*

 pod815
 N74-10352*

 pod82
 N74-112137*

 pod15
 N74-112137*

 pod31
 N74-12148*

 pod015
 N74-12148*

 pod016
 N74-13023*

 pod015
 N74-13025*

 pod016
 N74-13026*

 pod015
 N74-13026*

 pod015
 N74-13027*

 pod15
 N74-13027*

 pod15
 N74-13028*

 pod52
 N74-13037*

 pod52
 N74-13037*

 pod24
 N74-13037*

 pod24
 N74-13037*

 pod24
 N74-13037*

 pod24
 N74-13037*

 pod24
 N74-13037*

 pod65
 N74-13037*
 A-136003 A-136004 9-136005 A-136032 R-136073 8-136078 R-136085 R-136086 R-136087 136088 R-136089 R-136090 A-136091 8-136092 136093 R-136094 R-136095 R-136096 R-136097 8-136098 R-136099 p0065 N74-13037* # p0006 N74-13038* # R-135101 R-136102 p0006 N74-13040* ş R-136103 p0006 N74-13039* # R-136108 p0032 N74-13041* # B-136126 p0016 N74-13042* # p0032 N74-13043* # R-136127 R-136128 00082 N74-13044* # R-136130 p0041 N74-13045* # R-136131 CR-136132p0052 N74 13046* #

REPORT/ACCESSION NUMBER INDEX

			-	
NASA-CR-13616	5	. 00007	N74-13047* #	NASA-CR-136483
NASA-CR-13616	6	. p0016	N74-13048* #	NASA-CR-136485
NASA-CR-13616	7	. p0032	N74-13049*#	NASA-CR-136486 NASA-CR-136487
NASA-CR-13616 NASA-CR-13616	aa			NASA-CR-136488
NASA-CR-136170	0		N74-13051*∦ N74-13052*∦	NASA-CR-136489
NASA-CR-13617	1	b0074	N74-13053* #	NASA-CR-136490 NASA-CR-136491
NASA-CR-136172	2	_p0007	N74-13054* #	NASA-CR-136492
NASA-CR-13617;	3	. p0052	N74-13055* #	NASA-CR-136493
NASA-CR-136174 NASA-CR-136175	4 5	p0016	N74-13056*# N74-13057*#	NASA-CR-136494
NASA-CR-136176	B	00065	N74-13058* #	NASA-CR-136496
NASA-CR-136171 NASA-CR-136178	7	p0016	N74-13059* #	NASA-CR-136501 NASA-CR-136502
NASA-CR-136179	•	p0042	N74-13060* ∦ N74-13061* ∦	NASA-CR-136502
NASA-CR-136180	7	0032	N74-13062* #	NA5A-CR-136535
NASA-CR-13618 NASA-CR-136182	1	p0053	N74-14006* #	NASA-CR-136538 NASA-CR-136539
NASA-CR-136183	3	p:024	N74-13063*# N74-13064*#	NASA-CR-136540
NASA-CR-136184		_p0074	N74 13065* #	NASA-CR-136541
NASA-CR-136185 NASA-CR-136186	i	-0022	N74-14015* # N74-13067* #	NASA-CR-136542 NASA-CR-136543
NASA-CR-136187	/	p0074	N74-13068* #	NASA-CR-136556
NASA-CH-130188	5	DO007	N74-13069* #	NASA-CR-136560 NASA-CR-136591
NASA-CR-136185 NASA-CR-136190	,	00042	N74-13070*# N74-13071*#	NASA-CR-136617
NASA-CH-136195	5	p0016	N74-12188* #	NASA-CR-236537
NASA-CR-136205 NASA-CR-136207	,	p0052	N74-13072* # N74-14016* #	NASA-SP-335
NASA-CR-136208	3	p0054	N74-14016* # N74-14017* #	NASA-SP-336
NASA-CR-136209	ł	p0065	N74-14018* #	NASA-TM-X-5810
NASA-CR-136210 NASA-CR-136211	,,	p0054 n0008	N74-14019*# N74-14020*#	NASA-TM-X-64788
1943A-UR-130222		nDOZ4	N74-13148* #	NASA-TM-X-6479
NASA-CR-136223		p0054	N74-14021* 🕌	NASA-TM-X-64801 NASA-TM-X-69302
NASA-CR-136264 NASA-CR-136271		p0017 p0052	N74-13147* # N74-13101* #	NASA-TM-X-89450
NASA-CR-136280	}	p0053	N74-13102* #	NASA-TM-X-69460
NASA-CR-136281 NASA-CR-136282		p0054	N74-14022* # N74-14023* #	NASA-TM-X-69470 NASA-TM-X-70492
NASA-CR-136283		p0024	N74-14024* #	NASA-TM-X-70493
NASA-CR-136284		p0024	N74-14025* 👭	NASA-TM-X-70503 NASA-TM-X-70515
NASA-CR-136285 NASA-CR-136286		n0032	N74-14026* # N74-14027* #	NASA-TM-X-70519
NASA-CR-136287 NASA-CR-136288		p0032	N74-14028* #	NASA-TM-X-70529 NASA-TM-X-70548
NASA-CR-136288 NASA-CR-136289		p0008 p0054	N74-14029*# N74-14030*#	NASA-TM-X-70550
NASA-CR-136290		p0075	N74-14031*#	NASA-TM-X-70551 NASA-TM-X-70559
NASA-CR-136291 NASA-CR-136292		p0043	N74-14032* ∦ N74-14033* ∦	NASA-TM-X-71469
NASA-CR-136293		pD054	N74-14034* #	NASA-TM-X-71473
NASA-CR-136294 NASA-CR-136295			N74-14035*∦ N74-14036*∦	NASA-TM-X-71478 NASA-TM-X-71481
NASA-CR-136296		p0008	N74-14037* 🗍	NASA-TT-F-15201
NASA-CR-136297 NASA-CR-136298		p0024 p0008	N74-14038* # N74-14039* #	NASA-TT-F-15202
NASA-CR-136299		p0054		NASA-TT-F-15203
NASA-CR-136300 NASA-CR-136303		p0008 p0008	N74-14040* # N74-14041* # N74-14042* #	NASA-TT-F-15204 NASA-TT-F-15263
NASA-CR-136304		p0055	14443 8	NASA-TT-F-15265
NASA-CR-136305 NASA-CR-136306		p001B p0075	N74-14993* # N74-14044* #	NOAA-TM-NESS-52
NASA-CR-136309		p0018	N74-14994* #	NEE/1005 33 10
NASA-CR-136310 NASA-CR-136311		ρ0032 ο0024	N74-14045* # N74-14046* # N74-14068* #	NSF/IDOE-73-19
NASA-CR-136316		p0083	N74-14068* #	OPR-2
NASA-CR-136320 NASA-CR-136321		p0008	N74-14068* # N74-14047* # N74-14048* #	ORSER-SSEL-TR-9-
NASA-CR-136322		p0025	N74-14049* #	ORSER-SSEL-TR-11
NASA-CR-136323 NASA-CR-136324		p0033	N74-14995" #	ORSER-SSEL-TR-24 ORSER-SSEL-TR-25
NASA.CR.138325		D0043	N74.14050* 4	
NASA-CR-136326		p0017	N74 140617 4	OWRR-A-030-TENN
NASA-CR-136327 NASA-CR-136328			N74-14051*# N74-14053*#	P-410-2
NASA-CR-136328 NASA-CR-136329 NASA-CR-136332 NASA-CR-136333		p0075	N74-14054* #	P-412-5 P-5137
NASA-CR-136332 NASA-CR-136333		p0025 p0033	N74-14055* # N74-14056* #	
NASA-CR-136362 NASA-CR-136363		p0018	N74-15001* #	P8-222862/5
NASA-CR-136363 NASA-CR-136364		p0044	N74-15006* # N74-14997* #	P8-223053/0 P8-223064/7
NASA-CR-136367 NASA-CR-136368		pD033	N74-14998* #	PB-223331
NASA-CR-136368 NASA-CR-136369		p0009	N74-14999* # N74-15000* #	P8-223387/2GA P8-223558/8GA
NASA-CR-136381		p0025	N74-15007* #	PB-226216/AS
NA5A-CR-136382 NASA-CR-136383 NASA-CR-136384	•••••	p0044	N74-15008* #]	PA-2
NASA CR-136384		p0033	N74-15010* #	PR-5
NA5A-CE-136385		p0033	N74-15011*#	PR-5
NASA-CR-136386 NASA-CR-136387		p0083	N74-15012* #	PR-5
NASA-CR-136388 NASA-CR-136387 NASA-CR-136388		p0034	N74-15014* #	PR-5 PR-5
NASA-CR-136389 NASA-CR-136390		p0034	N74-15016* #	PR-5
NASA-CR-136391 NASA-CR-136392		p0044	N74-15017* #	PR-6
		p0019	N74-16018* #	PR-6
NASA-CR-136470		p0083	N74-14090* #	PR-5
NASA-CR-136393 NASA-CR-136470 NASA-CR-136472 NASA-CR-136476		p0083	N74-14093* #	PR-7
NASA-CR-136476		p0055	N74-15020*#	PR-7
NASA-CR-136477 NASA-CR-136478		p0034	N74 15022* #	PR-8
NASA-CR-136479 NASA-CR-136480 NASA-CR-136481		p0025 p0034	N74-15023*#	PA-8
NASA-CR-136481		p0034	N74-15025* #	PR-8

.

i.

-CR-136483	p0025 N74-15026* #	
-CR-136485	· · · · · · · · · · · · · · · · · · ·	
-CR-136486		
-CA-136487	pC034 N74-15029* #	
-CR-136488	p0083 N74-15030* #	
-CR-136489	p0034 N74-15031* #	
-CR-136490	p0009 N74-15032* #	
-CR-136491	. puojs N/4-15033*#	
-CR-136492	. p0010 N74-15034* # . p0076 N74-15035* #	
-CR-136494		
-CR-136495	p0044 N74-15037* #	
-CR-136496	. p0076 N74-15038* 🖊	
-CR-136501	D0044 N74-15039* #	
-CR-136502	p0055 N74-15040* #	
-CR-136529		
-CR-136535 -CR-136538	p0019 N74-15042* # p0044 N74-15044* #	
-CR-136539	p0019 N74-15045* #	
-CR-136540	p0045 N74 15046 #	
-CA-136541	p0045 N74-15047* #	
-CR-136542		
-CR-136543		
-CR-136556		
-CR-136591		
-CR-136617		
-CR-236537	p0076 N74-15043* #	
-SP-335	p0074 N74-112B7* #	
-SP-336	p0081 N74-10232* #	
TM-X-58109	p0076 N74-14386* #	
TM-X-64788	p0072 N74-10792* #	i
TM-X-64793	p0065 N74-12165* 🖗	
TM-X-64801	p0086 N74-15058* 🗍	1
TM-X-69302		
-TM-X-69450		1
TM-X-69470	p0046 N74-15525* # p0051 N74-12131* #	
TM-X-70492	p0023 N74-10374* #	ì
TM-X-70493	D0039 N74-10373* # ↓	
TM-X-70503	p0023 N74-10371* #	1
TM-X-70515	_p0049_N74-10381*# 1	
TM-X-70519 TM-X-70529	p0031 N74-12157* # p0042 N74-13090* #	1
TM-X-70548	p0076 N74-15544* #	4
TM-X-70550	p0045 N74-15063* #	
TM-X-70551	p0045 N74-15074 #	1
TM-X-70559 TM-X-71469	p0045 N74-15061* # p0014 N74-10359* #	
TM-X-71473	p0039 N74-10360* #	1
TM-X-71478	p0050 N74 11205* #	1
TM-X-71481	p0050 N74-11204* #	1
TT-F-15201	-0084 1174 119368 //	1
TT-F-15201	p0064 N74-11215 # p0064 N74-11216 #	1
TT-F-15203	p0064 N74-11217* #	
TT-F-15204	p0050 N74-11218 #	ι
TT-F-15263	p0035 N74-15072* #	
TT-F-15265	p0035 N74-15070* #	ų
TM-NESS-52	p0072 N74-10813 #	ι
	,,,,,,,,,,,,,,,,,,,,,,,,,,,,,,,,,,,,,,,	
	p0043 N74-14108 #	
OOE-73-19	poord (074-14100 #	Ļ
		L L
DOE-73-19	p0049 N74-11175* #	Ļ
-SSEL-TR-9-73	p0049 N74-11175*∦	۱ ۱
-SSEL-TR-9-73 -SSEL-TR-11-73	p0049 N74-11175* # p0049 N74-11182* # p0064 N74-11182* #	Ļ
-SSEL-TR-9-73 -SSEL-TR-11-73 -SSEL-TR-24-73	p0049 N74-11175* # p0049 N74-11182* # p0064 N74-11187* # p0063 N74-11162* #	۱ ۱
-SSEL-TR-9-73	p0049 N74-11175* # p0049 N74-11182* # p0064 N74-11182* #	ι ι ι
-SSEL-TR-9-73 -SSEL-TR-11-73 -SSEL-TR-24-73 -SSEL-TR-25-73	p0049 N74-11175* # p0049 N74-11182* # p0064 N74-11179* # p0063 N74-11162* # p0005 N74-12121* #	נ נ נ
-SSEL-TR-9-73 -SSEL-TR-11-73 -SSEL-TR-24-73 -SSEL-TR-25-73 A-030-TENN(1)	p0049 N74-11175*# p0049 N74-11182*# p0064 N74-11182*# p0063 N74-11162*# p0005 N74-12121*# p00055 N74-14105 #	ι ι ι
-SSEL-TR-9-73 -SSEL-TR-11-73 -SSEL-TR-24-73 -SSEL-TR-25-73 A-030-TENN(1)	p0049 N74-11175* p0049 N74-11182* p0064 N74-11182* p0063 N74-11182* p0063 N74-11162* p0005 N74-12121* p0055 N74-14105 # p0074 N74-13065* #	ι ι ι ν
-SSEL-TR-9-73 -SSEL-TR-11-73 -SSEL-TR-24-73 -SSEL-TR-24-73 -SSEL-TR-25-73 -030-TENN(1) 2 	p0049 N74-11175*# p0049 N74-11182*# p0064 N74-11182*# p0065 N74-11162*# p0005 N74-12121*# p0005 N74-14105 # p0074 N74-13065*# p0054 N74-1402*##	ι ι ι ν
-SSEL-TR-9-73 -SSEL-TR-11-73 -SSEL-TR-24-73 -SSEL-TR-25-73 A-030-TENN(1)	p0049 N74-11175* p0049 N74-11182* p0064 N74-11182* p0063 N74-11182* p0063 N74-11162* p0005 N74-12121* p0055 N74-14105 # p0074 N74-13065* #	1 11 1 1 1999
SSEL-TR-9-73 SSEL-TR-11-73 SSEL-TR-24-73 SSEL-TR-25-73 	p0049 N74-11175* p0049 N74-11182* p0064 N74-11182* p0065 N74-11173* p0055 N74-11162* p0055 N74-12121* p0055 N74-14105 # p0074 N74-13065* p0044 N74-13065* p0044 N74-1306* p0044 N74-15006* p0045 N74-14109 #	ι ₁ ι ι γγγ γ
SSEL-TR-9-73 SSEL-TR-11-73 SSEL-TR-24-73 SSEL-TR-25-73 	p0049 N74-11175* p0049 N74-11182* p0064 N74-11182* p0065 N74-11173* p0055 N74-11162* p0055 N74-12121* p0055 N74-14105 # p0074 N74-13065* p0044 N74-13065* p0044 N74-1306* p0044 N74-15006* p0045 N74-14109 #	1 11 1 1 1999
-SSEL-TR-9-73 -SSEL-TR-11-73 -SSEL-TR-24-73 -SSEL-TR-24-73 -SSEL-TR-25-73 -SSEL-TR-25-73 -SSEL-TR-25-73 -SSEL-TR-26-73 -SSEL-TR-9-73 -SSEL-TR-9-73 -SSEL-TR-9-73 -SSEL-TR-9-73 -SSEL-TR-9-73 -SSEL-TR-9-73 -SSEL-TR-9-73 -SSEL-TR-9-73 -SSEL-TR-9-73 -SSEL-TR-11-73 -SSEL-TR-11-73 -SSEL-TR-11-73 -SSEL-TR-11-73 -SSEL-TR-11-73 -SSEL-TR-11-73 -SSEL-TR-11-73 -SSEL-TR-24-73 -	p0049 N74-11175*# p0064 N74-11182*# p0068 N74-11182*# p0065 N74-11179*# p0005 N74-12121*# p0005 N74-12121*# p0054 N74-14005# p0054 N74-14006*# p0065 N74-14109 # p0065 N74-14109 # p0066 N74-14131 #	1 11 1 1 222 222
-SSEL-TR-9-73 -SSEL-TR-11-73 -SSEL-TR-24-73 -SSEL-TR-25-73 -O30-TENN(1) 2 	p0049 N74-11175* # p0049 N74-11182* # p0064 N74-11182* # p0065 N74-11179* # p0005 N74-11162* # p0005 N74-12121* # p0055 N74-14105 # p0074 N74-13065* # p0054 N74-14021* # p0044 N74-15006* # p0044 N74-14109 # p0044 N74-14109 # p0044 174-14109 # p0044 174-14109 #	1 1 1 1 1 1 1 1 1 1 1 1 1 1 1 1 1 1 1 1
-SSEL-TR-9-73 -SSEL-TR-11-73 -SSEL-TR-24-73 -SSEL-TR-25-73 -O30-TENN(1) 2 	p0049 N74-11175* # p0049 N74-11182* # p0064 N74-11182* # p0065 N74-11179* # p0005 N74-11162* # p0005 N74-12121* # p0055 N74-14105 # p0074 N74-13065* # p0054 N74-14021* # p0044 N74-15006* # p0044 N74-14109 # p0044 N74-14109 # p0044 174-14109 # p0044 174-14109 #	ι ει ε νγγ νγγ γ
-SSEL-TR-9-73 -SSEL-TR-11-73 -SSEL-TR-24-73 -SSEL-TR-25-73 -O30-TENN(1) 2 5 	p0049 N74-11175* # p0049 N74-11182* # p0064 N74-11182* # p0065 N74-11173* # p0065 N74-11162* # p0055 N74-14105 # p0055 N74-14105 # p0054 N74-1402* # p0044 N74-15006* # p0044 N74-15006* # p0044 N74-14103 # p0043 N74-14106 # p0043 N74-14106 # p0055 #	1 11 1 1 222 222
-SSEL-TR-9-73 -SSEL-TR-11-73 -SSEL-TR-24-73 -SSEL-TR-24-73 -SSEL-TR-25-73 A-030-TENN(1) 2 	p0049 N74-11175*# p0064 N74-11182*# p0064 N74-11182*# p0065 N74-11173*# p0065 N74-11162*# p0005 N74-11162*# p0005 N74-1212*# p0055 N74-14105 p0074 N74-1306*# p0054 N74-1402 p0055 N74-1400 p0064 N74-14108 p0065 N74-14118 p0064 N74-14106 p0065 N74-14108 p0063 N74-14108 p0064 N74-14108 p0055 N74-14108 p0056 N74-14108 p0057 N74-14108 p0058 N74-14108 p0059 N74-14108 p0050 N74-14108 p0050 N74-14108 p0050 N74-14108 p0050 N74-14108	ι ει ε νγγ νγγ ν xxx
-SSEL-TR-9-73 -SSEL-TR-11-73 -SSEL-TR-24-73 -SSEL-TR-25-73 A-030-TENN(1) 2 5 	p0049 N74-11175 # p0049 N74-11182 # p0064 N74-11175 # p0065 N74-11175 # p0065 N74-11175 # p0055 N74-11162 # p0055 N74-12121 # p0055 N74-14105 # p0054 N74-1405 # p0055 N74-1408 # p0064 N74-14108 # p0065 N74-14108 # p0064 N74-14108 # p0043 N74-14106 # p0043 N74-14106 # p00500 N74-15007 # p0010 N74-1507 # p0055 N74-14108 # p0055 N74-12132 #	ι ει ε ε νγγ ν χχχχ
-SSEL-TR-9-73 -SSEL-TR-11-73 -SSEL-TR-24-73 -SSEL-TR-24-73 -SSEL-TR-25-73 -SSEL-TR-25-73 -SSEL-TR-26-73 -SSEL-TR-26-73 -SSEL-TR-26-73 -SSEL-TR-9-73 -SSEL-TR-9-73 -SSEL-TR-9-73 -SSEL-TR-9-73 -SSEL-TR-9-73 -SSEL-TR-9-73 -SSEL-TR-9-73 -SSEL-TR-9-73 -SSEL-TR-9-73 -SSEL-TR-9-73 -SSEL-TR-9-73 -SSEL-TR-9-73 -SSEL-TR-9-73 -SSEL-TR-11-73 -SSEL-TR-11-73 -SSEL-TR-24-73 -SSEL	p0049 N74-11175*# p0049 N74-11182*# p0064 N74-11182*# p0065 N74-11175*# p0065 N74-11175*# p0005 N74-11175*# p0005 N74-11175*# p0005 N74-11162*# p0074 N74-13065*# p0055 N74-14105 p0055 N74-14108 p0044 N74-14108 p0043 N74-14108 p0043 N74-14108 p0043 N74-14108 p0043 N74-14106 p0043 N74-14106 p0043 N74-14106 p0043 N74-14105 p0055 N74-14105 p0015 N74-12132*# p0015 N74-11158*#	ι ει ε τ ννν ν xxxxx
-SSEL-TR-9-73 -SSEL-TR-11-73 -SSEL-TR-24-73 -SSEL-TR-24-73 -SSEL-TR-25-73 -O30-TENN(1) 2 5 	p0049 N74-11175* p0049 N74-11182* p0064 N74-11175* p0065 N74-11175* p0065 N74-11175* p0065 N74-11162* p00050 N74-12121* p0055 N74-14105 p0055 N74-14021* p0055 N74-14021* p0055 N74-14109 p0044 N74-14006* p0043 N74-14108 p0043 N74-14105 p0043 N74-14105 p0043 N74-14105 p0043 N74-14105 p0045 N74-14105 p0010 N74-15071* p0015 N74-12132* p0015 N74-11158* p00043 N74-11158*	ι ει ε ε νγγ νγγ γ xxxxx
-SSEL-TR-9-73 -SSEL-TR-11-73 -SSEL-TR-24-73 -SSEL-TR-24-73 -SSEL-TR-25-73 A-030-TENN(1) 2 5 5 5 1862/5 1053/0 10664/7 331 387/2GA 558/8GA 216/AS	p0049 N74-11175* p0049 N74-11182* p0064 N74-11182* p0065 N74-11175* p0065 N74-11175* p0065 N74-11162* p0005 N74-11162* p0005 N74-11162* p0074 N74-12105* p0055 N74-1405* p0056 N74-1400* p0044 N74-14108 p0043 N74-14106 p0043 N74-14106 p0043 N74-14106 p0043 N74-14105 p0010 N74-14105 p0015 N74-14105 p0016 N74-11165* p0015 N74-11158* p0015 N74-11158* p00050 N74-11158* p00050 N74-11158* p00050 N74-11158* p00050 N74-11128* p00050 N74-11128*	ι ει ε τ ννν ν xxxxx
-SSEL-TR-9-73 -SSEL-TR-11-73 -SSEL-TR-24-73 -SSEL-TR-24-73 -SSEL-TR-25-73 -A-030-TENN(1) 2 	p0049 N74-11175* # p0049 N74-11182* # p0064 N74-11182* # p0065 N74-11162* # p0005 N74-11162* # p0005 N74-11162* # p0005 N74-12121* # p0055 N74-14105 # p0055 N74-14105 # p0056 N74-14108 # p0044 N74-14108 # p0043 N74-14108 # p0043 N74-14106 # p0043 N74-14106 # p0043 N74-14106 # p0043 N74-14105 # p0043 N74-1166 # p0043 N74-1168 # p0015 N74-12132* # p0005 N74-1156* # p0015 N74-1156* # p0005 N74-1115* # p0005 N74-1213* # p0005 N74-12	ι ιι ι ννν ννν ν xxxxxxx
-SSEL-TR-9-73 -SSEL-TR-11-73 -SSEL-TR-24-73 -SSEL-TR-24-73 -SSEL-TR-25-73 A-030-TENN(1) 2 	p0049 N74-11175* p0049 N74-11182* p0064 N74-11182* p0065 N74-11173* p0065 N74-11173* p0065 N74-11162* p0005 N74-121162* p0074 N74-12105 p0074 N74-1405 p0074 N74-1406* p0054 N74-14109 p0044 N74-14108 p0044 N74-14105 p0043 N74-14108 p0043 N74-14105 p0043 N74-14105 p0043 N74-14106 p0043 N74-14105 p0010 N74-1507* p0010 N74-1507* p0015 N74-11128* p00015 N74-1120* p0005 N74-1120* p0005 N74-1212* p0005 N74-1212* p0005 N74-1212* p0005 N74-1213* p0005 N74-1213* p0005 N74-1213* p0006	ι ει ε νγγ νγγ ν xxxxxx
-SSEL-TR-9-73 -SSEL-TR-11-73 -SSEL-TR-24-73 -SSEL-TR-24-73 -SSEL-TR-25-73 A-030-TENN(1) 2 5 	p0049 N74-11175* p0049 N74-11182* p0064 N74-11182* p0065 N74-11173* p0069 N74-11173* p0069 N74-11173* p0069 N74-11173* p0055 N74-11162* p0074 N74-12121* p0055 N74-14105 p0054 N74-14021* p0044 N74-1400* p0066 N74-14108 p0044 N74-14108 p0043 N74-14108 p0043 N74-14106 p0043 N74-14106 p0015 N74-12132* p0015 N74-11165* p0005 N74-11165* p0005 N74-11165* p0005 N74-11165* p0005 N74-11213* p0005 N74-1213* p0005 N74-1213* p0005 N74-1213* p00005 N74-1308*	ι ιι ι ννν ννν ν xxxxxxx
-SSEL-TR-9-73 -SSEL-TR-11-73 -SSEL-TR-24-73 -SSEL-TR-24-73 -SSEL-TR-25-73 A-030-TENN(1) 2 	p0049 N74-11175*# p0049 N74-11182*# p0064 N74-11182*# p0065 N74-11175*# p0065 N74-11175*# p0055 N74-11175*# p0055 N74-11175*# p0055 N74-11212*# p0055 N74-1402*# p0055 N74-1400*# p0044 N74-14108 p0044 N74-14108 p0044 N74-14108 p0043 N74-14108 p0043 N74-14108 p0043 N74-14108 p0043 N74-14108 p0043 N74-14108 p0047 N74-1500*# p0015 N74-1212*# p0015 N74-1212*# p0005 N74-1212*# p0005 N74-1212*# p0005 N74-1212*# p0005 N74-1213*# p0005 N74-1213*# p0005 N74-1303*# p0005 N74-1303*# p0005 N74-1303*#	ι ιι ι ννν ννν ν xxxxxxx
-SSEL-TR-9-73 -SSEL-TR-11-73 -SSEL-TR-24-73 -SSEL-TR-24-73 -SSEL-TR-25-73 A-030-TENN(1) 2 5 5 1862/5 1053/0 1066/7 331 331 337/2GA 1558/8GA 216/AS	p0049 N74-11175*# p0049 N74-11182*# p0064 N74-11182*# p0065 N74-11182*# p0065 N74-11182*# p0055 N74-11162*# p0005 N74-12121*# p0055 N74-14105 p0074 N74-13065*# p0055 N74-1400 p0044 N74-14700 p0043 N74-14108 p0043 N74-14108 p0043 N74-14108 p0055 N74-14108 p0010 N74-1507*# p0015 N74-12132*# p0015 N74-12132*# p0054 N74-11165*# p0005 N74-12132*# p0005 N74-12132*# p0005 N74-12132*# p0005 N74-12132*# p0005 N74-12132*# p0005 N74-1232*# p0005 N74-1232*# p0005 N74-1233*# p0005 N74-1233*# p00005 N74-1233*# <	ι ιι ι ννν ννν ν xxxxxxx
-SSEL-TR-9-73 -SSEL-TR-11-73 -SSEL-TR-24-73 -SSEL-TR-24-73 -SSEL-TR-25-73 -030-TENN(1) 2 5 	p0049 N74-11175* # p0049 N74-11182* # p0064 N74-11182* # p0065 N74-11175* # p0065 N74-11175* # p0065 N74-11162* # p0005 N74-11162* # p0074 N74-12121* # p0075 N74-14105 # p0076 N74-14021* # p0044 N74-14006 # p0044 N74-14108 # p0043 N74-14108 # p0043 N74-14106 # p0043 N74-14106 # p0055 N74-14105 # p0010 N74-1507* # p0015 N74-1158* # p0005 N74-11158* # p0005 N74-12132* # p0005 N74-1200* # p0005 N74-12132* # p0005 N74-12132* # p0005 N74-12132* # p0005 N74-12132* # p0005 N74-1303* # p0006 N74-1305* # p0006 N74-1305* # p0006 <	ι ιι ι ννν ννν ν xxxxxxx
-SSEL-TR-9-73 -SSEL-TR-11-73 -SSEL-TR-24-73 -SSEL-TR-24-73 -SSEL-TR-25-73 -A-030-TENN(1) 2 	p0049 N74-11175* # p0049 N74-11182* # p0064 N74-11182* # p0065 N74-11175* # p0065 N74-11162* # p0005 N74-11162* # p0005 N74-12121* # p0055 N74-12105 # p0055 N74-14105 # p0055 N74-14108 # p0066 N74-14108 # p0065 N74-14108 # p0065 N74-14108 # p0065 N74-14106 # p0044 N74-14106 # p0043 N74-14106 # p0043 N74-1106 # p0050 N74-12132* # p0010 N74-1507* # p0015 N74-12132* # p0003 N74-1115* # p0005 N74-1213* # p0005 N74-1213* # p0005 N74-1213* # p0005 N74-1128* # p0005 N74-1305* # p0005 N74-1305* # p0007 N74-1305* # p0008 N74-	ι ιι ι ννν ννν ν xxxxxxx
-SSEL-TR-9-73 -SSEL-TR-11-73 -SSEL-TR-24-73 -SSEL-TR-24-73 -SSEL-TR-25-73 A-030-TENN(1) 2 5 5 5 862/5 0054/7 331 337/2CA 1558/8CA 216/AS	p0049 N74-11175*# p0049 N74-11182*# p0064 N74-11182*# p0065 N74-11175*# p0065 N74-11175*# p0055 N74-11175*# p0055 N74-11175*# p0055 N74-11212*# p0055 N74-1405 p0055 N74-1400*# p0054 N74-1400 p0055 N74-14108 p0044 N74-14108 p0043 N74-14108 p0043 N74-14108 p0043 N74-14108 p0043 N74-14106 p0043 N74-14106 p0043 N74-14108 p0045 N74-11178* p0015 N74-1232*# p0005 N74-1118* p0005 N74-1303*# p0005 N74-1303*# p0006 N74-1303*# p0007 N74-1303*# p0016 N74-1304*# p0016 N74-1304*#	ι ιι ι ννν ννν ν xxxxxxx
-SSEL-TR-9-73 -SSEL-TR-11-73 -SSEL-TR-24-73 -SSEL-TR-24-73 -SSEL-TR-25-73 A-030-TENN(1) 2 5 	p0049 N74-11175* # p0049 N74-11182* # p0064 N74-11182* # p0065 N74-11173* # p0065 N74-11173* # p0055 N74-11173* # p0055 N74-11173* # p0074 N74-12121* # p0074 N74-1306* # p0055 N74-1400 # p0065 N74-14108 # p0044 N74-14108 # p0044 N74-14108 # p0043 N74-14108 # p0043 N74-14108 # p0043 N74-14108 # p0043 N74-14108 # p0010 N74-15212* # p0015 N74-11165* # p0010 N74-15212* # p0015 N74-11213* # p0005 N74-11213* # p0005 N74-11213* # p0005 N74-1213* # p0005 N74-13032* # p0006 N74-13042* # p0007 N74-13042* # p0008 N74-13042* # p0008	ι ιι ι ννν ννν ν xxxxxxx
-SSEL-TR-9-73 -SSEL-TR-11-73 -SSEL-TR-24-73 -SSEL-TR-24-73 -SSEL-TR-25-73 -A-030-TENN(1) 2 	p0049 N74-11175* p0049 N74-11182* p0064 N74-11182* p0065 N74-11175* p0065 N74-11175* p0065 N74-11162* p0005 N74-11162* p0005 N74-11162* p0074 N74-1105* p0055 N74-14105 p0056 N74-1400* p0044 N74-1400* p0043 N74-14106 p0043 N74-14106 p0055 N74-14106 p0058 N74-14105 p0010 N74-1507* p0015 N74-14105 p0015 N74-11507* p0058 N74-1115* p0015 N74-1202* p0005 N74-1112* p0005 N74-1203* p0005 N74-1203* p0005 N74-1203* p0006 N74-1308* p0007 N74-13042* p0008 N74-13042* p0009 N74-13042* p0004	ι ιι ι ννν ννν ν xxxxxxx
-SSEL-TR-9-73 -SSEL-TR-11-73 -SSEL-TR-24-73 -SSEL-TR-24-73 -SSEL-TR-25-73 A-030-TENN(1) 2 5 	p0049 N74-11175* p0064 N74-11182* p0064 N74-11182* p0065 N74-11175* p0065 N74-11175* p0065 N74-11162* p0005 N74-11162* p0005 N74-12121* p0074 N74-13065* p0074 N74-1400* p0064 N74-14109 p0044 N74-1400 p0043 N74-14108 p0043 N74-14106 p0043 N74-14106 p0010 N74-14105 p0015 N74-14106 p0016 N74-14106 p0015 N74-14108 p0016 N74-11105* p0015 N74-11105* p0015 N74-1112* p0005 N74-11105* p0005 N74-11305* p0005 N74-11305* p0005 N74-11305* p0006 N74-1305* p0007 N74-1305* p0008 N74-1305* p0007 <td>ι ιι ι ννν ννν ν xxxxxxx</td>	ι ιι ι ννν ννν ν xxxxxxx
-SSEL-TR-9-73 -SSEL-TR-11-73 -SSEL-TR-24-73 -SSEL-TR-24-73 -SSEL-TR-25-73 A-030-TENN(1) 2 5 	p0049 N74-11175* # p0049 N74-11182* # p0064 N74-11182* # p0065 N74-11175* # p0065 N74-11175* # p0065 N74-11175* # p0055 N74-11175* # p0055 N74-11162* # p0074 N74-1306* # p0055 N74-1400 # p0044 N74-14108 # p0044 N74-14108 # p0044 N74-14108 # p0043 N74-14108 # p0015 N74-12132* # p0015 N74-12132* # p0015 N74-12132* # p0005 N74-12130* # p0016	ι ιι ι ννν ννν ν xxxxxxx

PR-9		H
PR-9	p0024 N74-13064*	H.
PR-9	0000 NOA	# #
PA-11	p0009 N74-15009*	Ï.
PT- 1972: 1	p0017 N74-13291	į
OPR-2	p0049 N74-11171*	ŧ.
QPR-2		Ĥ Ĥ
QPR-3	p0054 N74-14021*	7
QPR-3	p0065 N74-14023*	1
OPR-3		#
QPR-3	p0076 N74-15043*	#
QPR-3	p0019 N74-15046*	#
QR-3		ii ii
R-1354-NASA/NSF	p0044 N74-15008*	#
	·	
REPT-2		Ĭ.
REPT-19	p0063 N74-11172*	ľ.
REPT-2261-7	p0016 N74-12141*	
REPT-2262-7	p0064 N74-12142* p0006 N74-12143*	
REPT-2264-7	p0006 N74-12144*	
REPT-2265-7	p0051 N74 12145* p0031 N74 12146*	
REPT-193300-18-SA/J	p0065 N74-13037*	#
REPT-193300-31-L		#
ROA-2-C-2508-E1	p0017 N74-13159	#
RR-35	· · · · · · · · · · · · · · ·	,
RSC-06 RSC-1978-2		i i
SAR-3		¥
SD-73-SA-0131	p0045 N74-15082	Ķ
SDSU-RSI-73-13	p0013_N74-10357*	ŧ
SIO-REF-73-4	p0042 N74-13113	Ŷ
TR-3	p0076 N74-15154	ų
TR-7 TR-11	p0053 N74-13413	ÿ.
TR-186-1	p0043 N74-14081* / p0039 N74-10560* /	8
TR-186-6	p0043 N74-14269	Į.
TR-186-7 TR-294-73	p0076 N74-14270* p0018 N74-14266	
US-PATENT-APPL-SN-406715		
	p0072 N74-10420*	
USGS-BULL-1361	p0031 N74-12162	
	p0065 N74-14109 /	
USGS-IR-NASA-245	p0010 N74-15071*	ł
USGS-1R-247 USGS-1R-252	p0015 N74-11212* (p0015 N74-11213* (
USG5-248	p0010 N74-15071*	ı
U1-702700-2	p0028 N74-11148* #	r
WGRC-73-3273-VOL-1	p0063 N74-10365* p0063 N74-10180*	r t
WGRC-73-3297	p0063 N74-10180* # p0065 N74-13086* #	1
WMO-326-VOL-2	p0053 N74-13339	
WMO-350	p0073 N74-11219 p0055 N74-15078	
	p0055 N74-15078	
W73-14368	p0055 N74-14105	
X-550-71-503 X-590-73-249		
X-590-73-249 X-590-73-250	p0045 N74-15063* # p0045 N74-15074* #	
X-592-73-266	p0023 N74-10374* #	
X-592-73-303 X-650-73-316	p0023 N74-10371* # p0031 N74-12157* #	
X-652-73-269	p0039 N74-10373* #	
X-652-73-335	p0049 N74-10381* #	
X-652-73-341 X-652-73-371	p0049 N74-10381* # p0042 N74-13090*.# p0045 N74-15061* #	

. .