ISSN: 1844-8577

ENDEMIC TAXA AND THEIR VULNERABILITY STATUS IN NORTH - EASTERN ALGERIA: CONSERVATION AND PROTECTION

S.CHERMAT^{1*}, R. BOUNAR^{2,} M. HADDADJI³, H. TERDJIMI³, I. DJEDI³

¹ University Ferhat Abbas Setif-1. Laboratory Project Urban City and Territory (LPUVIT); ² University Mohamed Boudiaf M' Sila .Laboratory for Biodiversity and Biotechnological Techniques and Valuation of Plant Resources (BTB_VRV);

³University Ferhat Abbas Setif-1.Faculty of natural and life sciences *Corresponding author: sabahchermat@yahoo.fr s.chermat@univ-setif.dz

Abstract: Our study aims to develop the first list of taxa endemic to the Sétif region. In this research, we mainly relied on floristic work carried out on a North-South transect covering two types of bioclimate and including forest and steppe massifs. Thus, we have counted 148 endemic taxa including 25 subspecies. Belonging to 33 botanical families and dominated by Asteraceae with 15.54%. The endemics of North Africa are the most representative with 62 taxa. The region of Sétif is very impacted; its plant cover is subject to climatic and anthropogenic constraints, which would certainly contribute to more scarcity or even to the gradual disappearance of endemic and rare species very soon.

Keywords: Endemic taxa, Degradation, Rarefaction, Preservation, Sétif

1. Introduction

The flora of a geographic area is the most important biotic component. It is clear that for flora, endemic taxa arise from a botanical curiosity, biogeographical importance, and rather specific ecological places. They reflect quite remarkable conditions of the type of environment in which they meet. Endemism is most often due to very old isolation of a given region, the rate of which increases with this age. Endemic species are not distributed at random, but are found in regions whose flora has been relatively isolated for geographic reasons, current or past [1].

The Mediterranean region is one of the world's major centers of plant diversity where 10% of higher plants can be found in an area which represents only 1.6% of the earth's surface [2,3]. This flora is currently undergoing a regressive evolution resulting in the destruction of the plant cover for which man is indisputably responsible for the unprecedented erosion that biological diversity is currently experiencing [4,5].

The mechanisms by which human activities cause the disappearance of animal or plant species are very diverse: modification, fragmentation or direct destruction of their

habitats, the introduction of invasive species, pollution, or even overexploitation.

in Algeria the phenomenon of degradation is already perceived particularly in the Setifen high plains where the plant formations were currently entering a phase of intense and continuous degradation, leading to a great disturbance of the plant cover with the regression and disappearance of endemic and vulnerable species [6].

Endemic species occupying small habitats, and limited areas remain the most vulnerable to extinction [7]. The conservation and enhancement of the diversity of the genetic resources of plants in a country first require precise knowledge of this heritage. Starting from the complexity of constantly evolving flora, the definition of an optimal strategy giving all the means to the operators constitutes the guarantee to achieve this objective.

Most of the work carried out on flora and vegetation in the Sétif region has focused on two lines of research involving phytosociological and phytodynamic studies. According to a North-South transect, we quote the stations explored in the Setif region: the Babors mountains, djebel Megress, djebel Yousse, djebel, Zdimm et djebel Boutaleb [8,9,10,11,12].

Currently, one of the priorities in terms of floristic and ecological diversity, but also

preservation and conservation is to diagnose the composition of the endemic flora of the Sétif region by determining the threats exerted on it by developing a most exhaustive inventory as possible to develop a monitoring strategy for their monitoring and conservation as well as their integration into and into the list of protected non-cultivated plant species.

2. Materials and Methods

2.1. Study area

The wilaya of Sétif is located in eastern Algeria (fig. 1), in the region of the highlands of Constantine, it occupies an area of 6504 km ² between a longitude of 5 ° 24 '34' 'East and a latitude of 36 ° 11 '29' 'North. It is bounded to the north by the wilayas of Bejaia and Jijel, to the south by the wilayas of Batna and M'Sila, to the east by the wilaya of Mila and to the west, we find the wilaya of Bordj Bou Arreridj. The relief of the Sétif region is distinguished by two main areas:

-The mountainous area extends over a hundred kilometers practically covering the north of the wilaya where the Babors mountains located in the eastern part of the Tellien Atlas meet and follows, to the east, the Djurdjura chain with the highest point of 2004 m altitude.

-The area of the high Setifian plains corresponding to the central and southern part of the wilaya, is characterized by isolated mountain ranges with the presence of chotts and Sebkhas: Djebel Megriss is located in the northern part of the high Sétifian plains with the highest point of 1737 m altitude.

Djebel Youssef stretches from East to West for about 10 km. It rises to 1442 m with foothills around 910 m altitudes.

Djebel Zdimm is located about twenty km west of djebel Youssef. It rises to an altitude of 1,258 m and foothills of 900 m.

Djebel Boutaleb is an important and well-individualized link in the southern part of the Sétif region with an area of 28427h. It has relatively high altitudes, varying between 980 m and 1886 m of which the Afghan djebel constitutes the highest point.

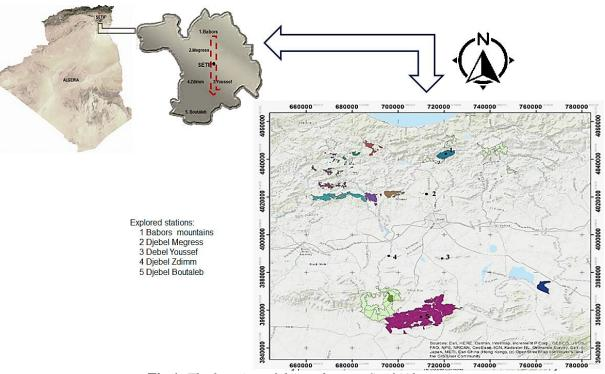


Fig 1. The location of the study area-Setif (Algeria)

In the Sétif region, the rainfall regime is characterized by annual and inter-annual variability. Generally, the rains are insufficient and irregular both in time and in space, the lengthening of the mountainous masses

perpendicular to the direction of the humid winds favors the condensation of the clouds on the northern slopes of Babors and on djebel Megriss where they receive most of the precipitation on average 500 mm / year, unlike on the southern

platform where djebel Youssef, Jebel Zdimm and djebel Boutaleb receive only 200 to 300mm / year. Thus there are two bioclimatic fringes, humid in the north and semi-arid lower in the south. From the point of view of plant formation, the Sétifienne region is characterized by a mosaic ranging from forest formation (djebel Babor and Boutaleb); lawns (djebel Megress), low matorrals, and chamaephytic steppes (djebel Youssef and Zdimm).

2.2. Methodology

Establishing such a study involves taking into account the data selected on the basis of purely phytosociological and phytoecological criteria in the Sétif region. Our choice fell on a North-South transect, going from the humid bioclimatic stage to the lower semi-arid stage, thus passing through various regions with specific ecological characteristics. The stations exploited concern the work carried out in the Babors [8,12], in djebel Megress [9], in djebels Zdimm and djebel Youssef [11,6] and in djebel Boutaleb [10].

The methodology adopted here is based on the exploitation and phytoecological surveys carried out in the various sites by the examination of endemic taxa appearing in the floristic lists taking into account their ecological coordinates, taxonomy, chorology, biological type, and vulnerability status. The initial data set was supplemented by follow-up surveys using other phytoecological surveys, carried out over two campaigns (2017, 2018). In total, we carried out a

batch of 88 readings on the various stations including 10 at Babors, 18 at Megress, 12 at djebel Youssef, 25 at Zdimm, and 23 at Boutaleb. For the determination and the nomenclature of the taxa we used the flora of Algeria and the southern desert regions [13] and flora practice in Morocco [14]. The biological types were determined with reference to the work of Raunkiaer [15] and the phytogeographic elements grouping together taxa with the same geographical distribution are described according to Ozenda and Bonnier [16,17].

The updating of nomenclature and chorology data was carried out following the use of the synonymic index of the flora of North Africa [18].

Subsequently, we carried out statistical analyzes to establish a list of endemic species typical of the Sétif region. The specimens were carefully stored in a herbarium in the city and territory urban project laboratory (LPUVT) at Ferhat Abbas University in Sétif 1.

3. Results

The research carried out through this study allowed us to count 148 taxa including endemic species and subspecies for the Sétif region. The highest rate of endemism is recorded at the Babors level with 80 taxa followed by djebel Megress with 42 taxa and djebel Youssef with 40 taxa. Djebel Zdimm and djebel Boutaleb are less represented by this element, they successively record 34 and 31 taxa (Table 1).

Table 1. Endemic taxa identified in the Sétif region (1) Babors. (2) Megriss. (3) Youssef. (4) Zdimm. (5) Boutaleb

Botanical family	Taxon	Chorology	Bio-T	Station
Abietaceae	Abies numidica De Lanno	End	Ph	1
	Cedrus atlantica Manetti	End N. A	Ph	1 - 5
Anacardiaceae	Pistacia atlantica Desf.	End N. A	Ph	3 - 4 - 5
	Ammoides atlantica (Coss. et Dur.) Wolf.	End	He	1 - 2 -5
	Balansaea glaberrima (Desf.) Lange	End N. A	Geo	1 - 5
	Bunium elatum Batt.	End	Geo	3 - 4
	Bunium Fontanesii (Pers.) Maire	End N. A	Geo	3 - 4
	Bunium mauritanicum Batt.	End N. A	Geo	5
	Bupleurum <i>Chouletti</i> Pomel.	End N. A	He	3 - 4
	Bupleurum montanum Coss.	End N. A	He	1 - 2
	Carum foetidum (Coss. et Dur) Benth. et Hook.	End Alg -Tun	He	2
	Carum montanum (Coss. et Dur.) Benth. Et Hook	End	Geo	1 - 2 - 3 - 5
	Daucus biseriatus.Murb	End	He	3 - 4
	Daucus crinitus Desf.	End Alg - Tun	He	2
	Eryngium triquetrum	End N. A	He	3
	Ferula cossoniana Batt. et Trab.	End N. A	He	4
	Oenanthe virgata Poiret	End .N. A	He	2
Apiaceae	Pimpinella battandieri Chabert	End	He	1 - 2

	Pituranthos chloranthus (Coss. et Dur). Benth. et	End N. A	Ch	4
	Hook. subsp. Cossonianus Maire			
	Pituranthos scoparius (Coss. et Dur.)B. Hook.	End N. A	Ch	3 - 4 - 5
	Anacyclus cyrtolepidioides Pomel.	End N. A	He	3 - 4
	Anthemis monilicostata Pomel	End Alg -Tun	Не	2
	Atractylis polycephala Coss.	End N. A	Ch	3 - 4
	Carduncellus ilicifolius Pomel	End	He	3 - 4
	Carthamus multifidus Desf.	End N. A	Ch.	1
	Catananche arenaria Coss.et Dur.	End	The	4
	Catananche montana Coss	End Alg -Mar	He	1
	Centaurea amara L. subsp rapalon (Pomel) A.	End Alg - Tun	He	2
	Centaurea parviflora Desf.	End Alg - Tun	Ch.	1- 5
	Chrysanthemum fontanesii (B. et R.) Q. et S.	End N. A	Ch	1
	Doronicum atlanticum (Chabert) Rouy	End N. A.	He	1
	Filago exigua Sbith	End	He	3
	Galactites mutabilis spach.	End Alg - Tun	Ch	1-5
Asteraceae	Helichrysum lacteum Coss. et Dur.	End N. A	Не	1
Tistoracoac	Hertia cheirifolia (L.) O.K.	End Alg - Tun	Ch	2 - 4 - 3
	Leontodon balansae Boiss.	End Alg - Mar	He	5
		End N. A	Ch.	1-3-4-5
	Ormenis africana (Jord. et F.) Lit. et M.			
	Picris duriaei Sch. Bip.	End	He	2
	Rhanterium suaveolens Desf.	End. N.A	N.Ph	4
	Senecio gallerandianus Coss. et Dur	End	He	1 - 5
	Senecio giganteus Desf.	End N. A	He	1
	Senecio perralderianus Coss. et Dur.	End Alg - Mar	He	1
	Taraxacum megalorrhizon (Forsk.) Hand. Mazz.	End N. A	He	1
Berberidaceae	Epimedium perralderianum Coss.	End	He	1
Boraginaceae	Echium suffriticosum Baratte	End Alg - Tun	He	2
U	Onosma fastigiata (Br. Bl.) Lacaita subsp.	End Alg - Mar	He	1 - 3
	mauretanica Maire	. 8		
	Arabis doumetii Coss	End	He	1
	Arabis pubescens (Desf.) Poir.	End N. A	The	1 - 2 - 3 - 4 -
	Arabis pubescens (Desi.) I on.	Eliu IV. A	THE	5
	Pigautalla vanhanifalia Doirot	End N. A	Не	5
D	Biscutella raphanifolia Poiret			
Brassicaceae	Brassica dimorpha Coss. et Dur.	End	Ch	3 - 4
	Iberis atlantica (Litard. et Maire) G.B.	End Alg - Mar	He	1
	Isatis djurdjurae Coss. Durieu.	End Alg - Mar	He	1
	Lonchophora capiomontana Dur.	End. N.A	The	3 - 4
	Rhaponticum acaule (L.) D.C	End N. A	He	1
	Rhaponticum acaule (L.) D.C.	End N. A	He	1 - 2
Campanulaceae	Campanula alata Desf.	End Alg -Tun	Ch	1
	Campanula trachelium L. subsp. mauritanica PQ.	End N. A	He	1
Caprifoliaceae	Knautia mauritanica Pomel	End Alg - Mar	He	1
1	Lonicera kabylica (Batt.) Rehder	End	Nph	1
	Cerastium atlanticum Dur	End N. A	He	2
	Moehringia stellarioides Coss.	End	Не	1
	Paronychia arabica (L.) DC subsp. aurasiaca W.	End. A. N	He	1 - 3 - 4
Caryophyllaceae	Silene andryalifolia Pomel	End. N. A	He	1 3 4
Caryophynaceae	Silene atlantica Coss.		He	1 - 2 - 5
		End Alg - Tun		
	Silene choulettii Coss.	End	Не	1 - 5 - 3
	Silene cirstensis Pomel	End	He	2
	Silene oropediorum Coss.	End	He	3
	Silene patula Desf.	End N. A	He	1
Cistaceae	Helianthemum apertum Pomel.	End N. A	Ch	3 - 4
	Helianthemum helianthemoides (Desf.) Grosser	End N. A	Ch	1 - 2
	Helianthemum salicifolium (L.) Mill. subsp.	End N. A	Ch	3
	brevipes Coss.			
Convolvulaceae	-	E 1 D:0 D 1	**	_
	Convolvulus dryadum Maire	End. Rif. Babors	He	1
Crassulaceae	Convolvulus dryadum Maire Sedum multiceps Coss. et Dur			1 1
Crassulaceae	Convolvulus dryadum Maire Sedum multiceps Coss. et Dur Sedum pubescens Vahl	End. Rif. Babors End End Alg - Tun	He He The	

		T 137 4		
Dipsaceae	Cephalaria mauritanica Pomel	End N. A	Geo.	1
	Argyrolobium saharae Pomel	End. N. Sah	Ch	4
	Astragalus falciformis Desf.	End N. A	Ch	3 - 4
	Astragalus armatus Willd. subsp tragacanthoides	End N. A	Ch	3 - 4 - 5
Fabaceae	(Desf.)Maire. Astragalus armatus Willd. subsp. numidicus	End N. A	Ch	1 - 2
Tabaceae	(Murb.) Emberger et Maire	Eliu N. A	CII	1 - 2
	Coronilla valentina L. subsp. speciosa (Uhrova)	End	Ch	1
	Greuter et Burdet	Liid	CII	1
	Ebenus pinnata L.	End N. A.	The	3 - 4 - 5
	Genista microcephala subsp. genuina M.	End N. A	Nph	5
	Genista tricuspidataDesf. subsp. tricuspidata M.	End N. A	Nph	1 - 5
	Hedysarum carnosum Desf.	End Alg - Tun	Ch	3 - 4
	Hedysarum naudinianum Coss.	End	He	3
	Hedysarum perraldrianum Coss.	End	He	5
	Hippocrepis atlantica Ball.	End Alg - Mar	He	1 -3 - 5
	Ononis incisa Coss. et Dur.	End	He	3 - 4
	Trifolium juliani Batt.	End N. A	The	2
	Vicia ochroleuca Ten. subsp. baborensis (Batt et	End	He	1
	Trabut) Greuter et Burdet			
Geraniaceae	Erodium battandieranum Rouy	End	He	1
	Geranium atlanticum B. et R.	End N. A	He	1-2
Iridaceae	Iris unguicularis Poiret	End Alg-Tun	Geo	2
	Lamium mauritanicum Gandoger	End N. A	The	5
	Origanum glandulosum Desf.	End Alg - Tun	He	2
	Origanum vulgare L. subsp. glandulosum (Desf.)	End Alg -Tun	He	1
	Letswaart			
	Phlomis bovei De Noe	End. A. N	He	1 - 2
	Rosmarinus tournefotii de Noé	End	N.Ph	5
	Satureja grandiflora subsp. baborensis (Batt.) M.	End. Rif. Babors	He	1
Lamiaceae	Stachys guyoniana De Noé	End N. A	He	2
	Stachys officinalis (L.) Trevisan subsp algeriensis (De Noé) Franco.	End	He	1
	Teucrium atratum Pomel	End Alg - Tun	He	1
	Teucrium kabylicum Batt.	End	He	1
	Teucrium pseudo-scorodonia Desf.	End N. A	He	1
	Thymus algeriensis Boiss et Reut.	End. N.A	Ch	3 - 4
	Thymus munbyanus Bois et Reut. subsp. coloratus	End Alg- Mar	Ch	1
	(Boiss. et Reuter) Greuter et Burdet			
	Thymus numidicus Poiret	End	Ch	2
	Thymus ciliatus Desf. subsp. eu-ciliatus Maire	End. N.A	Ch	2-3-4-5
	Allium trichocnemis J. Gay	End	He	2
Liliaceae	Asparagus altissimus Munby	End.Alg.Mar	He	5
	Gagea granatellii Parl. subsp. eu- granatellii M.	End N. A	Geo	3 - 4 - 5
	Gagea granetelli Parl. subsp chaberti terrace	End Alg	Geo	2
τ.	Scilla lingulata Poiret.	End N. A	Geo	3 - 4
Linaceae	Linum aristidis Batt.	End N. A	He	5
	Linum numidicum Murbeck	End N. A End N. A	He He	1 1 - 2
Onograceae	Linum tenue Desf. subsp. tenue Martinez Epilobium numidicum Batt.	End N. A End	He	2
Orchidaceae	Dactylorhiza maculata L. subsp. baborica M.W.	End	Geo	2
Paeoniaceae	Paeonia mascula (L.) Miller subsp. atlantica	End	Geo	1
1 deomacede	(Cosson) Greuter et Burdet	Liid	300	1
Plantaginaceae	Plantago mauritanica Boiss. et Reut.	End N. A	He	1
Poaceae	Cynosorus cristatus Poiret.	End Alg -Tun	He	2
	Cynosurus balansae Coss. et Dur.	End Alg -Mar	He	1
	Festuca algeriensis Trab.	End	He	1
	Festuca atlantica Duv. Jouve	End Alg - Mar	He	1-2 - 3- 5
	Festuca deserti (Coss. et Dur) Trab.	End Alg - Mar	He	1
	Festuca triflora Desf.	End Alg - Mar	He	1

	Vulpia obtusa Trab.	End	The	2
Polygonaceae	Rumex algeriensis Barr. et Murb.	End	He	2
Primulaceae	Cyclamen africanum Boiss. et Reut.	End N. A	Geo	1 - 2
	Primula acaulis (L.) L. subsp. atlantica (Maire &	End Alg - Mar	He	1
	Wilczek) Greuter et Burdet			
	Aquilegia vulgaris L. subsp. cossoniana (Maire et	End Alg -Mar	Geo	1
	Sennen) Dobignard			
Ranunculaceae	Delphinium balansae Boiss. et Reut.	End N. A	He	1 - 5
	Delphinium sylvaticum Pomel	End Alg - Tun	He	1-2
	Ranunculus spicatus Desf. subsp. maroccanus	End. A. N	Geo	1
	(Cosson) Greuter et Burdet			
Rubiaceae	Crucianella patula L.	End. N.A	The	3 - 4
	Galim tunetanum Lam.	End N. A	He	3
	Galium petraeum Coss	End Alg - Tun	He	3
	Galium brunnaeum Munby	End N. A	He	1
	Galium tunetanum Poiret	End N. A	He	1 - 2 - 5
Saxifragaceae	Saxifraga numidica Maire	End	He	1 - 2
	Anarrhinum pedatum Desf.	End N. A	The	1
	Linaria pinnifolia (Poiret) Maire	End N. A	He	1
Scrofulariace	Scrofularia tenuipes Coss. et Dur.	End	He	2
	Scrophularia laevigata Vahl	End N. A	He	1
	Linaria virgata Desf.	End N. A	The	1
Thymelaeaecea	Thymelaea microphylla Coss. et Dur.	End. N.A	N.Ph	3 - 4
-	Thymelaea virescens Coss. et Dur	End. N.A	N.Ph	4
Valerianaceae	Fedia sulcata Pomel	End	The	1
Abbraviations : En	d : Endomic A : Africa Ala : Algeria Tunicia M : Morod	eco N · North Bio T	· Riological t	wna Ch :

Abbreviations: End: Endemic, A: Africa, Alg: Algeria, Tunisia, M: Morocco, N: North, Bio-T: Biological type, Ch: Chamephyte, Geo: Geophyte, He: Hemicyptophyte, Ph: Phnerophyte, The: Therophyte

From a biodiversity point of view, the families represented by these endemics are among the most representative of the flora of Algeria, the largest number of endemic taxa is found in the Asteraceae family with 19 genus and 23 taxa, i.e. a rate of 15, 54% followed by the Apiaceae 11 genera with 17 taxa. The Fabaceae 10 genera and the Lamiaceae 8 genera are

manifested by a similar number of 15 taxa. Caryophyllaceae and Brassicaceae with 9 taxa each followed by Poaceae with 7 taxa, Scrofulariaceae, Liliaceae, and Rubiaceae with the same number of 5 taxa. The rest of the families include between 2 and 4 taxa. It should be noted that 12 families are monospecific (fig.2).

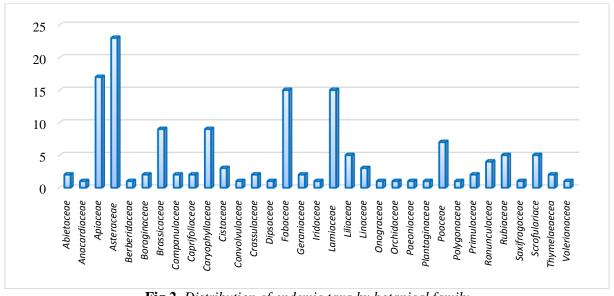


Fig.2. *Distribution of endemic taxa by botanical family*

According to phytochoric elements, the follows (fig. 3): the strict endemics of Algeria endemic flora of the Sétif region is distributed as represent 42 taxa (6.75%). The other taxa

consider as regional endemics including 69 North Africans, 19 Algerian-Tunisians and 18 Algerian-Moroccan with a single species endemic to the North of the Sahara distinguished in the semi-arid steppe in djebel Zdimm. However, among the 148 taxa inventoried, 25 subspecies are reported at the five stations. The Babors mountains individualize with 16 subspecies, djebel Megress with 7 subspecies, djebel Zdimm and Youssef with a similar number of 5 subspecies, and djebel Boutaleb with 3 subspecies.

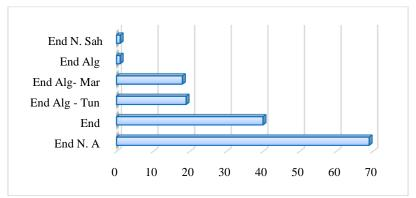


Fig. 3. Phytochoric distribution of endemic taxa in the Setif region

Morphologically, we found that the majority of species inventoried are perennials with predominant hemicryptophytes with 58.78% (87 taxa), followed by chamaephytes with 24 taxa (16.22%) and geophytes with 15 taxa (10.13%). The therophytes are manifested by 12 taxa (8%). The phanerophytes are represented by 10 taxa. So

we can adopt this classification of biological types: He> Ch> Geo> Th> N.ph> Ph (fig. 4).

Analysis of this structure revealed the existence of two lasting components representative of the resilience of endemic taxa in the Sétif region, the hemicryptophytes in the North and the chamaephytes in the South.

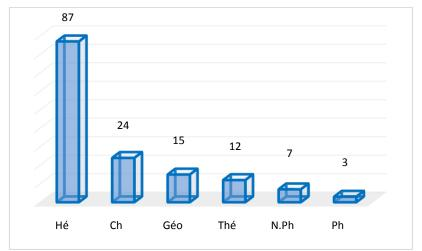


Fig.4. Different biological forms characterizing the endemic flora of Setif

4. Discussion

Knowledge of Algerian flora remains rather fragmentary and incomplete. Quézel (1964) [19] gives, for Algeria, 247 endemic species of Algeria, 126 endemic North African species, 117 West North Africa and 59 East North Africa. Enriquez-Barrosso and Gomez-Campo (1991) [20] put forward a figure of 176 species and 80

endemic subspecies, with 256 taxa specific to Algeria and 521 taxa (including species and subspecies) common with Tunisia and Morocco (endemic to North Africa in the broad sense). By updating this list, we note a higher figure of 320 endemic species for Algeria, without referring to the subspecies, and 1038 endemic species for all 3 countries of the Maghreb [21] (fig. 5).

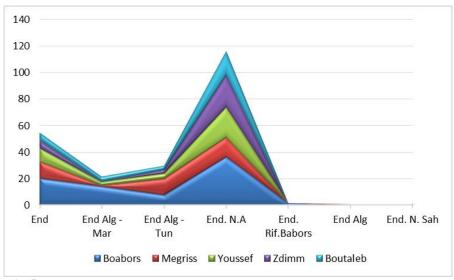


Fig.5. Frequency of endemic elements according to the ecosystems selected

The endemic taxa clearly ,mark the study region with 148 taxa including 25 subspecies with individualization of Babors by two endemic species of the Rif-Babors (Satureja grandiflora Maire, Convolvulus dryadum Maire), djebel Megriss by a species endemic to Algeria (Gagea granetelli Parl.) and djebel Zdimm by a strict endemic species of the North of the Sahara (Argyrolobium saharae Pomel). The relative importance of these species denotes the richness in endemic taxa of this region and thus makes it possible to reconstitute the history and the causes of endemism and the speciation of certain stations and to clarify the relationships and the evolution between the phenomena regional geological, pedological and climatic conditions in eastern Algeria.

It is in this sense that several authors have insisted on the importance of endemic species of well-defined regions in reconstructing the history of biogeographical zones [22, 23].

The distribution of the biological types of the species listed is highly variable within the ecosystems selected. Knowing that in forest and pre-forest ecosystems (Babors, Boutaleb and Megriss) the dominant biological type is represented by the hemicryptophyte where there are a total of 74 taxa unlike the steppe ecosystems (Zdimm and Youssef) which are distinguished by the predominance of Chamaephyte with 14 taxa.

According to the results obtained several endemic species are common between the different stations despite their difference in their climatic nuances (humid, semi-arid cool and semi-arid lower (fig. 4). The greatest correspondences in endemic taxa are

distinguished in steppe ecosystems in djebel Youssef and Zdimm where we find 28 taxa are common for the two massifs including 23 species and 5 subspecies: *Paronychia arabica* (L.) DC subsp. *aurasiaca* (Webb.) Maire and Weiller, *Astragalus armatus* Willd. subsp *tragacanthoides* (Desf.) Maire. *Thymus ciliatus* Desf. subsp. *euciliatus* Mayor *Gagea granatellii* Parl. subsp. *eugranatellii* M. *Genista microcephala* subsp. *genuina* M.

The common endemics between Babors and djebel Megress are 18 taxa including 16 species and 2 subspecies: Linum outfit Desf. subsp. outfit Martinez, Astragalus armatus Willd. subsp. numidicus (Murb.) Emberger and Maire. Concerning common endemics for r all the stations there are 5 species with only one sub specie; Thymus ciliatus Desf. subsp. eu-ciliatus Mayor. Also, it is important to note the specific uniqueness noted for each ecosystem knowing that the Babors are individualized with 50 taxa including 2 strict species from the Rif des Babors, the djebel Megress with 18 taxa, and in djebel Youssef, Zdimm, and Boutaleb we have find 6 uni-specific taxa for each one.

Endemism and species richness represent the complexity and uniqueness of natural ecosystems and allow the identification of hotspots of biodiversity [24,25]. For the historical reconstruction of the deferent biomes and biogeographical zones, it is necessary to take into account the notion of the overlapping areas of distribution of endemic species belonging to different taxonomic groups [22].

A fact of field observation deserves to be reported concerning rare and protected endemic species, it is the presence of 15 rare and protected

endemic species (According to decree n ° 93-285 corresponding to November 23, 1993) are declared in the list setting out the non-cultivated

plant species protected throughout the Algerian territory (Table 2).

Table 2. Endemic and protected species of the Sétif region

Species	Station	Species	Station
Allium trichocnemis J. Gay	2	Rumex algeriensis Barr. et Murb.	2
Arabis doumetii Coss	1	Saxifraga numidica Maire	1 - 2
Argyrolobium saharae Pomel	4	Scrofularia tenuipes Coss. et Dur.	2
Brassica dimorpha Coss. et Dur.	3 - 4	Senecio gallerandianus Coss. et Dur	1 - 5
Convolvulus dryadum Maire	1	Silene cirstensis Pomel	2
Convolvulus dryadum Maire	1	Stachys guyoniana De Noé	2
Epilobium numidicum Batt.	2	Teucrium atratum Pomel	1
Epimedium perralderianum Coss.	1	Teucrium kabylicum Batt.	1
Helianthemum helianthemoides (Desf.) Gr.	1 - 2	Vulpia obtusa Trab.	2
Pistacia atlantica Desf.	3 - 4 - 5		

The steppe ecosystems of Sétif have already suffered severe degradation due to climate change and strong anthropization. This situation is detrimental to plant resources and to the loss of endemic taxa and especially those representing specific and situational uniqueness [26].

This alarming level of vulnerability prompts us to recommend the establishment of an emergency intervention plan, the main conservation strategies of which are aimed at delimiting the protected areas of endemic species.

Conclusions

Data on endemism in Algeria are scarce and fragmentary. The region of Setif by its geographical position combines pedological factors and great climatic variations allowing the development of a rich and varied endemic flora with many subspecies reported for the first time. The results obtained inform us of a worrying state of degradation and rarefaction of the Setifian endemic flora because several taxa are declared rare and protected and others encountered only once in this region.

Knowing that there is no legislation protecting regional and endemic taxa in Algeria, it is, therefore, time to think seriously about the protection of these species and to establish urgently a management strategy to conserve these habitats and their plant heritage.

References

1. Laouina A., Chaker M., Nafaa R., Naciri R.: Forest and steppe grazing lands in Morocco,

- degradation processes and impacts on runoff and erosion. In: Land use changes and cover in the Mediterranean region. Ricamare International Workshope, Medenine (Tunisia), 2001;
- Medail F. and Quezel P.: Biodiversity
 Hotspots in the Mediterranean Basin: Setting
 Global Conservation Priorities.
 Conservation Biology, Vol. 13(6), 1999,
 p.1510-1513;
- 3. Myers N.and Mittermeier R. A., Mittermeier C.G., Fonsica G. A. B., Kent J.: *Biodiversity hotspots for conservation priorities*. Nature, Vol. 403 (24), 2000, p.853-858.
- 4. Vitousek, P.M., Mooney, H.A., Lubchenco, J. and Melilo, J.M.: *Human domination of earth's ecosystems*. Science, 1997, p. 494-499:
- 5. Pimm S.L.: *The Dodo went extinct and other ecological myths*. Annals of the Missouri Botanical Garden, Vol.89, 2002.p.190-198;
- Chermat S., Djellouli Y., Gharzouli R.: Phytodynamique des groupements steppiques de djebel Zdimm en Algérie nordorientale Revue Internationale d'Ecologie Méditerranéenne International Journal of Mediterranean Ecology, Vol. 42 (1), 2016, 51-63pp;
- 7. Zedam A.: Etude de la flore endémique de la zone humide de Chott el Hodna inventaire préservationThèse de Doct. Univ de Sétif, 2015, p.190;
- 8. Gharzouli R.: Flore et végétation de la Kabylie des Babors, Etude floristique et phytosociologique des groupements forestier et postforestioer des djebels Takoucht, Adrer ou ellel, Tababors et Babors. Thèse de Doct. Univ de Sétif, 2007, p. 273;
- 9. Boulaacheb, N.: *Étude de la végétation terrestre et aquatique du djebel Megriss*