DRAFT

ENVIRONMENTAL PROFILE

ON

BELIZE

Funded by A.I.D., Bureau of Science and Technology, Office of Forestry, Environment and Natural Resources under RSSA SA/TOA 1-77

with

7.S. Man and the Biosphere Frogram
Department of State
Washington, D.C.

February 1982

Prepared by the

Arid Lands Information Center Office of Arid Lands Studies University of Arizona Tucson, Arizona 85721

Stephen L. Hilty - Compiler

MAN AND THE BIOSPHERE

Department of State, IO/UCS

WASHINGTON. D. C. 20520

An Introductory Note on Draft Environmental Profiles:

The attached draft environmental report has been prepared under a contract between the U.S. Agency for international Development (AID), Office of Forestry, Environment, and Matural Resources (ST/FNR) and the U.S. Man and the Biosphere (MAB) Program. It is a preliminary review of information available in the United States on the status of the environment and the natural resources of the identified country and is one of a series of similar studies now underway on countries which receive U.S. bilateral assistance:

This report is the first step in a process to develop better information for the AID Mission, for host country officials, and others on the environmental situation in specific countries and begins to identify the most critical areas of concern. A more comprehensive study may be undertaken in each country by Regional Bureaus and/or AID Missions. These would involve local scientists in a more detailed examination of the actual situations as well as a better definition of issues, problems and priorities. Such "Phase II" studies would provide substance for the Agency's Country Development Strategy Statements as well as justifications for program initiatives in the areas of environment and natural resources.

Comments on the attached draft report would be welcomed by USMAB and ST/FNR and should be addressed to either:

James Corson
MAB Project Coordinator
IC/UCS/MAB
SA-5 Rm 410
Department of State
Washington, D.C. 20520

OR

Molly Kux
Office of Forestry, Environment, and
Natural Resources
U.S. AID
Washington, D.C. 20523

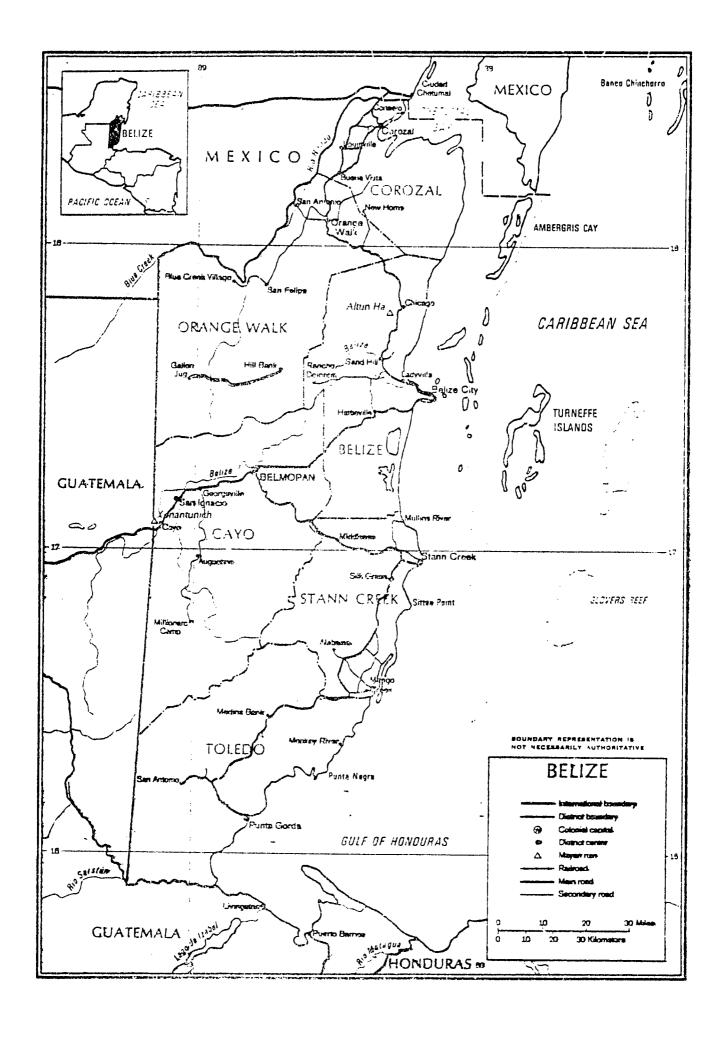


TABLE OF CONTENTS

			Page
List	of Fig	gures	iii
List	of Tal	oles	v
Summ	arv		vii
D G 11 B 11	- I		ATI
1.0	Intro	nuction	1
2.0	Genera	al Description	3
2.1	Relief	and Climate	3
	2.1.1	Relief	
		Rainfall	
		Temperature	
		Hurricanes	
2.2	Popula	tion	8
	2.2.1	Historical and Political Background	
	2.2.2	Cultural Background	
		Population Growth and Distribution	
		Health and Nutrition	
2.3	Land U	se	13
	2.3.1	Background and Trends	
	2.3.2	Forests and Crops	
	2.3.3	Cattle	
3.0	Enviro	nmental Resources	19
3.1	Geolog	y and Soils	19
	3.1.1	Geological Formations	
		Mineral Deposits and Petroleum Reserves	
	3.1.3	Soils	
3.2	Water 1	Resources	27
3.3	Vegetai	tion	28
	3.3.1	History of Botany in Belize	
	3.3.2	Floral Diversity and Biogeography	
	3.3.3	Vegetation Formations and Communities	
	3.3.4	Timber and Forest Reserves	

			Page
3.4	Fauna and	Conservation	. 41
	3.4.1 Ma:		
	3.4.2 Bi	rds phibians, Reptiles, and Fish	
		mmercial Fisheries	
		ldlife Protection Legislation	
		serves and Protected Areas urism and Other Related Uses of the Environment	
	3.4.7 10	ariam and other kelated oses of the Environment	
4.0	Environme	ntal Problems	53
4.1	Rural Land	d Use Problems	53
	4.1.1 His	storical and Cultural Uniqueness of Land Use	
	4.1.2 FO	restry Management Problems Llution and Agricultural Pesticides	
	4.1.4 Na	tional Land Use Policy	
4.2	Urban and	Rural Development Problems	57
	4.2.1 Res		
	4.2.2 Imm	nigration	
Lite	rature Cite	ed	59
Apper	ndix I.	U.S. AID Programs to Belize	63
Apper	ndix II.	Proposed Activity of U.S. National Park	
4 ft 34		Service in Belize	69
Apper	ndix III.	List of Mammals	72

List of Figures

			Page
Figure	1.	Relief	4
Figure	2.	Rainfall	6
Figure	3.	Population Density	12
Figure	4.	Geology of the Southern Two-thirds of Belize	20
Figure	5.	Generalized North-South Geological Cross-section of the Western Flank of the Maya Mountains	21
Figure	6.	Geological Map of the Maya Mountains	23
Figure	7.	Stratigraphic Correlation of the Maya Mountains	23
Figure	8.	Provisional Soil Map	25
Figure	9.	Vegetation Map of Belize	31

List of Tables

		Page
Table 1.	Land Use, 1964-76	14
Table 2.	Municipal Water Supply Systems	28
Table 3.	Common Trees of Tropical Dry Forest in Northern Belize	33
Table 4.	Common Trees of Tropical Moist Forest and Tropical Wet Forest in Southern Belize	34
Table 5.	Total Sawn Lumber Production, Mountain Pine Ridge, 1955-1970	39
Table 6.	Total Pine Lumber Production From Thinnings, Mountain Pine Ridge, 1967-1970	39
Table 7.	Total Sawn Lumber Production, 1967-71	40
Table 8.	Forest Reserves managed by the Belize Forestry Service, 1971	40
Table 9.	Vertebrates Listed by the U.S. Dept. Interior and the IUCN Red Data Book as Endangered or Threatened	42
Table 10.	Thirty-two Subspecies of Birds Endemic to Northern Belize and the Yucatan Peninsula	44
Table 11.	Species of Birds occuring in the Pinelands	46
Table 12.	Species of Birds known to have Bred on the Cays Offshore	46
Table 13.	Designated Protected Areas	49

SUMMARY

The remarkable growth of the timber industry and the corresponding failure of agriculture to expand until relatively recently are vital to an understanding of the environmental problems in Belize. Further, these factors have caused environmental problems in Belize that are less acute than in neighboring Latin American countries. For over 200 years exploitation of forests in Belize was the only reason for the existence of a British settlement in Central America. Timber was the basis of the economy, and without it the region would have held little attraction to colonists. The strong economic base of timber provided little incentive for people to become involved in agriculture. Ultimately, the timber industry executed a social as well as an economic influence on the attitudes of laborers, further contributing to a lack of interest in agriculture. By the early part of the twentieth century accessible stands of forest with valuable trees were nearly exhausted and the timber indutry began a sharp decline. Consequently, Belize found itself without a viable economic base, insufficient agricultural production to feed its population, and a very small labor force. Additionally, participation in agriculture was discouraged by the excessive land speculation of a few wealthy landowners. Finally, in an effort to encourage development of the agriculture sector, and in order to keep land prices affordable to small landholders, a Rural Land Utilization tax was introduced in 1966, and followed by the Aliens Landholding Ordinance in 1973. This landmark legislation was designed to attract greater participation in agriculture. and if successful, it will have a significant impact on Land use and the environment.

The chief environmental concerns in Belize are:

Deforestation - Reforestation. Logging of the most commercially valuable trees--manogany, logwood, and pine--has been extensive. In most areas that are accessible to the logging industry nearly all of the large, harvistable specimens of these trees have disappeared. Progress in reforestation has been limited, and hampered by the loss of extensive areas of coastal forest to destructive hurricanes. Associated environnmental problems of the pine logging industry include disease protection and fire protection.

Resetulement. The relocation of the country's capital seat from Belize to Belmopan, and the subsequent population surge in newly founded Belmopan will create an environmental impact that should be monitored. Likewise, the drive by the government to encourage greater participation in the agricultural sector, and the government's efforts to stimulate immigration to augment the small labor force could cause serious problems to the environment unless these phenomena are monitored closely. On the contrary, the small labor force in agriculture has encouraged adoption of modern production methods and use of the most productive lands. The introduction of newer technologies is not likely to put exploitational pressure on marginal or unsuitable agricultural lands. Chemical pest control in agriculture already may be a problem, or could become one in the future.

Lack of Parks and/or Preserves. Although not an environmental problem per se, the absence of any officially protected parks or preserves is of concern. Thirteen designated sanctuaries currently (October 1979) have not received protection.

1.0 Introduction

This draft environmental profile summarizes information available in the United Sates on the natural resources and environment of Belize. The report reviews the major environmental problems of Belize and the impact of the development process upon resources and the environment. This draft report represents the first step in developing an environmental profile for use by the U.S. Agency for International Development (U.S. AID) and government officials of Belize. The next step in this process should be a field study to evaluate the information presented here, obtain additional information, and define the issues, problems, and priorities in greater detail. This entire process should help provide direction in future efforts to deal with the management, conservation, and rehabilitation of the environment and natural resources.

The information and interpretations in this report are preliminary and are not intended to attain the detail and accuracy required for development planning. The report represents a cooperative effort by the Man and the Biosphere (MAB) project staff of the Arid Lands Information Center (ALIC). The primary research, writing, and analysis were done by Steven L. Hilty through the resources of ALIC and the University of Arizona Library. The text was edited by Robert G. Varady. The cooperation of James Corson, AID/MAB Project Coordinator, and other AID personnel is gratefully acknowledged.

2.0 General Description

2.1 Relief and Climate $\frac{1}{2}$

2.1.1 Relief

The former British Crown Colony of Belize is located along the eastern shore of Central America, immediately below the Yucatan Peninsula. It occupies a rectangular mainland area measuring only about 279 km (170 miles) from north to south and 98 km (60 miles) from east to west. The total land area is about 22,963 sq km (8,866 sq miles), including a number of cays (keys) lying off the the coast, and is only slightly larger than Massachussetts. Belize is, in fact, the second smallest nation in the Americas, being only slightly larger than El Salvador. It is separated along its northern boundary from Quintana Roo, Mexico, by the Rio Hondo. It is bordered on the west and south by Guatemala, the western boundary being approximately a straight north-south line. The southern boundary is formed by the Rio Sarstun. Caribbean Sea lies to the east of the mainland.

The coastline is fringed by a spectacular barrier reef that extends the length of Belize. In most places it is only about 25 km from the coast. Referred to as the Barrier Reef, it is second in length only to the Great Barrier Reef of Australia. Hundreds of tiny mangrove-covered cays (keys) dot the reef and shallow sea and a number of coral reef islands, including Clovers Reef, Lighthouse Reef, and the Turneffe Islands lie beyond the barrier reef.

The northern half of Belize is low and rather flat, although a few hills near the western boundary exceed 150 m (500 ft) (Fig. 1). Most of the larger streams of this region flow north or northeastward toward the Bahia de Chetumal.

The eastern lowlands are flat and form a narrow strip 16 km (10 miles) wide along the southern half of the country. Most of this region is swampy with many lagoons. At many points terraces approximately 13-15 m (42-50 ft) in elevation mark the inland limit of the coastal swamps.

Inland from the coastal plain and south of the Belize River are the low Maya Mountains. The higest point is Victoria Peak, which rises to 1,104 m (3,684 ft) and forms an important part of a ridge called the Cockscomb Mountains. Many ridges and peaks within the Cockscomb range exceed 950 m (3,000 ft) in elevation. The mountain slopes are steepest along

^{1/} Sources: Floyd. 1972b.
Russell. 1964.

U.S. Dept. of State. 1980.

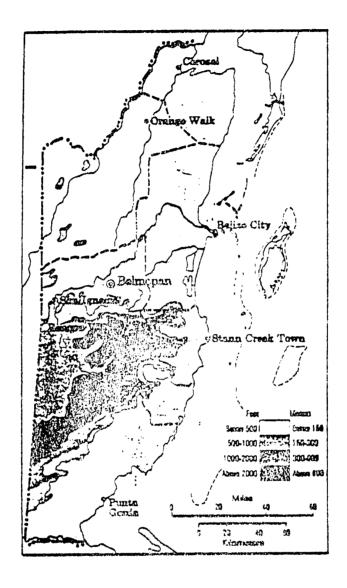


Figure 1. Relief

Source: Floyd. 1972a.

their northern, eastern and southern boundaries, and are drained by a rather straight river flowing in steep narrow valleys. The western slope of the mountains is gentle with an extensive area at an elevation of about 500 m (1,600 ft). Most of the western slopes drain into the Belize River. Only one stream flows into Guatemala. The Mountain Pine Ridge, covering about 324 km (125 sq mi), forms the northwestern portion of the Maya Mountains.

Belize's three chief geographical regions may be characterized as follows:

- the flat northern half, which is the driest, the most densely populated, and the most important for agriculture;
- 2) the southeastern coastal strip, which consists primarily of swamps, and is the second most populous region; and
- 3) the central-southern mountain region which is forested, very sparsely populated, and contains approximately 40 percent of the total land area.

2.1.2 Rainfall $\frac{2}{}$

The climate of Belize is characterized by rainfall that is seasonal and varies considerably from one part of the country to another. Precipitation is least in the north (Fig. 2) and gradually increases, southward. As an illustration, Corozal in the extreme north, has an annual rainfall of 1,300 mm (51 in); at Orange Walk, a little to the south, it is 1,550 mm (61 in), and at Belize City, 1,850 mm (73 in). Inland and in the central portion of the country in the Mountain Pine Ridge at Augustine and at Cayo, the mean annual rainfall is about 1,650 mm (65 in). Gallon Jug, just north of the Mountain Pine Ridge and situated within a region of tall luxuriant forest, receives only about 1,500 mm (59 in) per year. The southern portions of the Maya Mountains and Toledo District in the extreme south are reported to receive in excess of 4,060 mm (160 in) annually.

The seasonal distribution of rainfall in Belize (Fig. 2) is marked in the northern half of the country when a Wet/Dry Tropical, or Savanna, climate prevails. The southern sector is much less seasonal, being classified as Wet Tropical. January through April or May are the "dry months" in the northern localities; the remaining months are "wet" (e.g., > 100 mm per month). In the southern region the dry season is

^{2/} Sources: Floyd. 1972b. Russell. 1964. U.S. Dept. State. 1980.

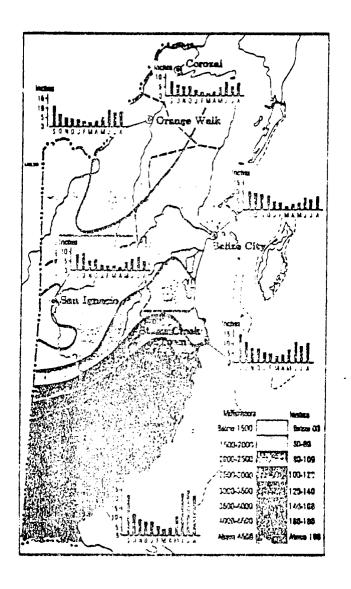


Figure 2. Rainfall

Source: Floyd. 1972a.

somewhat shorter, occurring primarily during February, March, and April. At Belize City, Gallon Jug, and Augustine, the four driest months receive only about 10 percent of the annual rainfall. At Punta Gorda in the extreme south the three driest months receive slightly less than 11 percent of the annual rainfall. There is usually a short "dry" season in August. The averages shown in Figure 1 disguise marked variations in monthly rainfall from year to year, as well as the degree of intensity of precipitation. The number of days with rain also varies considerably from place to place: San Ignacio averages 125 mm; Belize City, 171 mm; Stann Creek, 183 mm; and Punta Gorda in the extreme south, over 200 mm. Seasonal variations in rainfall are directly influenced by easterly trade winds that blow most strongly from the Caribbean Sea during December to April, the "dry" months. Both the seasonal and daily variability in rainfall have significant bearing on forestry, agriculture, transportation.

2.1.3 Temperature 3/

The climate of Belize is warm tropical, with temperatures determined primarily by elevation, rather than by time of year. In general, the climate is hot and humid in the lowlands, and decidedly cooler in the mountians. The annual mean shade temperature in Belize is about 26°C (79°F). The mean daily maximum is about 30°C (86°F) and the daily minimum is about 22°C (71°F). The highest temperature reported at Belize City is 35.5°C (96°F); the lowest was 9.4°C (49°F). The mean monthly average is 24°C (75°) in January and 27.2°C (81°F) in July. In the interior at San Ignacio, west of the Mountain Pine Ridge, readings of over 37.8°C (100°F) are not uncommon in April, while in the uplands, December nights may dip to below 4.4°C (40°F), with the northern winter months slightly cooler than the summer months. Freezing temperatures are unknown in Belize.

Relative humidity is high, but usually not oppressive. It is most noticeable in the coastal cities such as Belize City, Stann Creek, and Punta Gorda. In Belize City, the mean monthly relative humidity varies between 78 percent and 91 percent. Both heat and humidity are mitigated somewhat by the easterly trade winds and diurnal sea breezes.

^{3/} Sources: Floyd. 1972b. Russell. 1964.

2.1.4 Hurricanes 4/

Belize lies squarely within the "Hurricane Belt," and the entire eastern coastline is subject to major hurricane storms. Belize City, less than 0.7 m (2 ft) above sea level, was severely damaged by a hurricane in 1931 when some 1,000 lives were lost, and again in October 1961, when Hurricane Hattie struck the coast from Belize City to Point Placentia, claiming 275 lives. Chiefly because of Belize City's vulnerable location, the capital seat was moved to Belmopan, about 50 km (30 mi) inland. Hurricane Hattie, with winds reaching 300 km per hour and tides of 5 m (15 ft) also devastated agriculture and timber areas and destroyed thousands of hectares of banana, citrus, coconut and forest plantations and forest reserves. The lowlands were flooded and forested regions covering several hundred square kilometers were totally destroyed by winds and rain. Foresters estimated that 100 years would be required for the tall nonconiferous forests to return to pre-hurricane status. The hurricane season is principally July to October. Fortunately, severe storms such as Nattie are rare, and hurricanes of lesser magnitude are likely only every two or three years.

2.2 Population 5/

2.2.1 Historical and Political Background

Parts of present-day Belize were occupied by Mayan Indians long before the first Europeans arrived. The Mayan civilization is believed to have flourished in Belize between A.D. 300 and 900, but thereafter declined, and for reasons unknown, a major migration to Yucatan occurred. Their former presence in Belize is clearly indicated by numerous ruins of stone buildings in the western parts of the country, notably those at Altun Ha and Xunantunich. The Mayas are known to have developed advanced techniques for cultivation of maize, one of their principal agricultural products. Evidence for this may be found in the presence of canals and terraces, which are now largely obscured by the forest.

Europeans arrived in 1502, when Columbus explored the coast of Honduras. The barrier reef apparently discouraged attempts to colonize the coast of Belize. However, pirates

^{4/} Sources: Floyd. 1972b.
Russell. 1964.

^{5/} Sources: Floyd. 1972b. U.S. Dept. State. 1972. U.S. Dept. State. 1980. Wilk. 1981.

frequented the region, attracted by the protection the reef afforded from surprise attack and by oportunities to prey upon Spanish ships laden with dye-producing logwood extracted from adjacent coastlines. The first recorded European settlement was established in 1638 by a shipwrecked Scottish buccaneer, Peter Wallace, who was exploring the region in search of logwood.

During the next 150 years a number of English settlements were established despite vigorous Spanish efforts to retain a monopoly on logwood trade. The history of the region during this period was turbulent and marked by pirating, indiscriminate logging, and sporadic attacks on the English colonists by Indians and Spanish settlers. Eventually, the foundling Belize Bay colony enlisted help from the English Navy based in Jamaica. In 1786 an Anglo-Spanish treaty granted logging concessions to the British but maintained Spain's sovereignty over the region. The British gained effective control of the coastline in a decisive battle with the Spanish off St. George's Cay in 1798. By the early nineteenth century Britain exercised de facto control of the region, but did not assert its sovereignty until Belize formally became the Colony of British Honduras in 1840.

Prior to that, Mexico and the Central American Federation each had claimed the territory now comprising Belize after securing their own independence in 1821. The British contested this claim and a long, complicated history of disputes ensued between Great Britain, Guatemala, and Mexico over the status of the region. The situation was further complicated by a prolonged immigration between 1848 and 1858. During this period, a large number of Mexican refugees, fleeing an Amerinaian uprising in Yucatan, entered British Honduras. Many of these immigrants were white descendants of Spanish colonists, or Mestizos, who settled permanently in Corozal and Orange Walk. In 1862, in an attempt to solidify its claim to the territory, the British declared the region a Crown Colony.

Mexico and Guatemala, however, continued to ignore this declaration and the consequent diplomatic uncertainty remained the main impediment to complete independence for Belize. Complete internal self-government was granted in 1964. This was followed nine years later by the renaming of British Honduras to Belize, a word which may be an indigenous corruption of the name of the Scottish buccaneer Wallace (or Wallis), or a derivation of either the Prench word balise, meaning buoy, or of the Mayan world Be-Likin, meaning "land of the road toward the sea."

2.2.2 Cultural Background 6/

The ethnic composition of Belize's population is highly varied, partly due to its turbulent history. The major ethnic groups are Black, Mayan Indian, Latin American, Hispano-Indian, Black Carib, European, Syrian, East Indian, and Chinese. Blacks, or those of part-black ancestry, are usually called Creoles; those of mixed Spanish or Spanish-Indian origin are usually called Mestizos.

The dominant group is the Creoles, or Afro-Belizeans, forming about 70 percent of the population. They comprise the largest proportion of the inhabitants of Belize. Next most numerous are Mayan Indians, comprising about 17 percent of the population. They are distributed primarily in the north, west, and south and are employed in agriculture or forestryrelated activities. The Mopan and Ketchi Indians of the south remain the most isolated. Black Caribs represent about seven percent of the population and are distributed primarily in Punta Gorda and Stann Creek Town, where they outnumber all Physically they are almost ethnic groups. indistinguishable from Creoles, but cultural divisions are sharp. Black Caribs maintain their Indian-derived traditions and language and infrequently intermarry with other ethnic The remaining ethnic groups, Spanish-speaking groups. Whites, Mestizos, and East Indians, are concentrated primarily in the north. Most notable among recent immigrants are the Mennonites from Canada and Merico. They are a closeknit religious community, successful in agriculture, and confined to a few settlements in the northwestern region. Their total population is about 2,000-3,000 persons.

English is the official language of the colony and is spoken by everyone. Approximately 40 percent of the population are native Spanish speakers, and Spanish is spoken by another 20 percent as a second language. Various Indian groups have retained their original languages, and a Creole dialect is spoken by many Blacks. About half of the population is Roman Catholic, the remainder belong to a number of other religions.

2.2.3 Population Growth and Distribution 2/

Based on the 1980 census, Belize's population is about 144,650. An average density of 6.3 persons per sq km (15 per

^{6/} Sources: Dobson. 1973.

Floyd. 1972.

U.S. AID. 1979.

U.S. Dept of State. 1980.

^{☑/} Sources: U.S. AID. 1979.

U.S. Dept. of Commerce. 1980.

U.S. Dept. of State. 1980

sq mi) is the lowest in Central America and is less than one-tenth that of similar-sized El Salvador. The annual growth rate is only one percent, due primarily to a very high emigration rate. The national rate of increase is about three times the annual growth rate.

The crude birth rate was an estimated 34 per 1,000 in 1970 bur rose to 38-40 per 1,000 in 1976 (U.S. AID 1979; U.S. Dept. State 1980). As in most developing countries the population is young; almost half (49 percent) were under 15 years of age in 1970 (U.S. AID 1979). Because the population density is very low, Belize has not implemented a national policy to reduce the birth rate.

The population of Belize is markedly uneven (Fig. 3). More than half (54 percent) of the 1960 population was urban (U.S. AID 1979). Fully one-third of the country's residents live in Belize City. An additional 17 percent of the population is concentrated in six small towns: Corozal, Orange Walk, San Ignacio, Stann Creek Town, Punta Gorda, and Benque Viejo. The remainder of the population is scattered in over 100 isolated villages. These villages are concentrated in the north between Corosal and Orange Walk, the extreme south in Toledo District, along the coast south of Belize City, and westward along the Belize-San Ignacio road. Much of the remainder of the country-including southern Orange Walk District, the coast north of Belize Ciny, southern Cayo, and northern Toledo District -- remains virtually uninhabited, averaging fewer than one person per sq km.

2.2.4 Health and Nutrition $\frac{8}{}$

The number of health centers and hospitals is probably adequate for the population although most facilities suffer from inadequate financing and a shortage of trained personnel. There are few health services in remote areas.

The five leading causes of death in 1972 we'e: heart diseases (12.4 percent), malignant neoplasms (10.2 percent), influenza and pneumonia (9.4 percent), enteritis and diarrheal diseases (8.5 percent), and perinatal mortality (5.8 percent). A malaria eradication program had largely brought the disease under control until a recent upsurge. The number of reported cases rose from an annual average of 93 in 1972-1975 to over 1,000 in 1978. One malarial vector, the mosquito Aedes aegypti, is believed eradicated in Belize but remains epidemic in many neighboring Middle American countries and thus could reappear at any time.

^{8/} Source: U.S. AID. 1979.

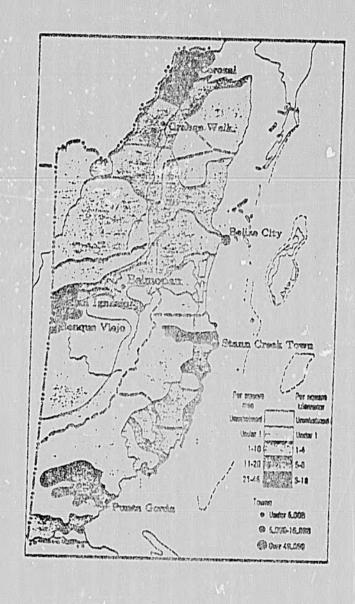


Figure 3. Population Density

Source: Floyd. 1972a.

Other important health problems in Belize include bacillary dysentery, infectious hepatitus, tuberculosis, various infectious and parasitic diseases, and venereal diseases. Encephalitus, rabies, and leishmaniasis have also been reported.

Nutritional health of the Belizean population is reported by U.S. AID (1979) to be below the level of much of the Commonwealth Caribbean. Adequate nutrition should be possible when full agricultural potential is realized. Post or inadequate nutrition among infants often results from chronic diarrhea caused by feeding them condensed milk mixed with unsterile water. Among eight— to nine-year olds, physical growth patterns are significantly below normal (U.S. AID).

Safe water supplies exist in the new capital city of Belmopan, but in delize City which has one-third of the country's population, water supplies are unsafe and treatment facilities primitive. Rural water supplies are generally unsafe. There are projects underway to provide potable water to Orange Walk, Coronal, and San Pedro. These have been financed entirely by the United Kingdom.

2.3 Land Use $\frac{9}{}$

2.3.1 Background and Trends

Land use trends in Belize are similar to those in neighboring Latin American countries. According to PAO data compiled between 1961 and 1976, land use trends show a decreasing exploitable forest base and an increase in the amount of land under cultivation or permanent pasture (Table 1). Data from U.S. AID (1979), the most current available to this study, suggest that agriculture accounts for 38 percent of land use in Belize. Only about 5 percent of agricultural land is in cultivation. Of the remaining land, 46 percent is exploitable forest and 16 percent is urban. These values correspond closely to the 1976 values published by FAO.

A detailed land use map entitled, "British Honduras Potential Land Use Map" (2 sheets), published by Wright et al. (1958) shows detailed land use in belize. Portions of the map, especially northern regions where agriculture is increasing, may be somewhat out of date.

^{9/} Sources: FAO. 1975. U.S. AID. 1979. Wright et al. 1958.

Table 1. Land Use, 1964-76

	Estimated Area (1,000 ha)						
Use	1964	1966	1968	1970	1972	1974	1976
Total Arable and Perm. Crop	31	38	47	47	47	49	49
a) Arable	21	27	26	26	28	30	30
b) Perm. Crop	10	11	11	21	19	19	19
Perm. Pastures	16	17	17	18	13	21	21
Forest & Woodland	1,052	1,049	1,048	1,047	1,012	1,012	1,012
Other	1,197	1,192	1,184	1,184	1,219	1,214	1,198
Total Land (approximate)	2,327	2,334	2,333	2,343	2,343	2,345	2,329

Source: FAO. 1976.

2.3.2 Forests and Crops 10/

Until the last two decades, the primary economic activity in Belize was forest exploitation. As recently as 1955, over 60 percent of the country's export revenues were derived from lumber and chicle. By 1968 the once important commercial stands of mahogany, tropical cedar and pine were so depleted that their value declined to only 5 percent of total export revenues. At the same time that lumber production was declining, the amount of land under cultivation, and hence, farm production, began to increase. In 1968 agricultural products, mainly sugar and citrus crops, accounted for nearly 60 percent of the country's export revenues. The production of subsistence crops such as beans and rice also increased markedly. Despite this rapid shift in land use and economic base, forest and cutover land still cover much of the country and a substantial amount of food is imported.

^{10/} Sources: Evans. 1973.

Johnson and Chaffey. 1973. West and Augelli. 1976.

Within the commercial agricultural sector, the fastest developing farming sectors are in the northern districts of Orange Walk and Corozal where sugar cane is predominant. The Rio Hondo area is now extensively devoted to sugar cane and hundreds of smaller plantations are expanding southward along the alluvial soils of the New River.

Forty miles south of Belize City lies Stann Creek, another highly developed agricultural valley. This region has undergone a number of agricultural booms including the introduction of bananas at the turn of the century, followed by citrus orchards. Due to its proximity to the coast, the region has suffered repeated hurricane damage.

Other areas of concentrated agricultural activity include the Belize River flood plain in Cayo District, an important citrus growing area, and the Sibun River Valley southwest of Belize District, where cacao groves are established. The cacao groves have been subject to extensive damage from hurricanes. Another area of intensive agriculture is inland from Punta Gorda in Toledo District in the southern part of the country; this is predominantly a rice growing area. A few sizable rice farms also occur in various sections of Belize District near the former capital of Belize City.

One of the principal goals of agriculture in Belize is to make the country self-sufficient. Presently about 25 percent of the foodstuffs still have to be imported. To attain these goals, more land will almost certainly need to be brought into cultivation, creating an even greater need for a strong and effective land use policy that integrates agricultural and forestry sectors.

The Mountain Pine Ridge, one of the three largest forest reserves in Belize (see section 3.3.5), is currently managed for multiple use. Five major land uses can be identified, all compatible at present use levels and all spatially integrated. The two most important uses are timber production and in-forest cattle grazing. The other three important uses are public recreation, military training, and biological field studies. Each of these land uses is discussed below, except timber production which is treated in greater depth in section 3.3.5.

- 1) In-Forest Grazing. Slightly over a third of the reserve (12,000 of 30,000 ha) is licensed as a cattle range. A maximum stocking of 4,000 head (in 1973) is probably higher than the optimal carrying capacity for prudent long-term management.
- 2) <u>Public Recreation</u>. The Mountain Pine Ridge is acknowledged to be both scenically and climatically the most attractive region in mainland Belize (Johnson and

Chaffey (1974). Nevertheless, recreational use is low, in large measure because of the distance and difficulty of travel from Belize City and other large cities. There is one hotel and one overnight facility at Augustine. The latter is managed by the National Forest Service. Increased public recreational use is not presently encouraged because by increasing the risk of fire it conflicts with other uses, particularly timber production.

- 3) Biological Field Studies. A minor use at present, biological field work can be expected to increase substantially if it is encouraged by the Forest Service.
- 4) Military Training. The Mountain Pine Ridge is regularly used as a training area by the Belizean Armed Forces. These exercises are an important cause of fire because of the use of flares and explosives, and careless disposal of cigarettes.

Armed forces training has otherwise had a relatively minor effect on the environment of the Mountain Pine Ridge and these activities, at present levels, appear to be compatible with the Forest Service's program of multiuse for the area.

Information on several land use topics was not available for this study. Among these topices are: farm size distribution, breakdown of farmland by area of crops, farming methods (e.g., slach and burn, hillsides, etc.), pesticide use, land under irrigation, and current administrative policies and their enforcement.

2.3.3 Cattle 11/

There are an estimated 607,000 hectares (1.5 million acres) of land suited for cattle rearing in Corozal and Cayo Districts. Not all of this area has been converted to cattle land, nor have herd inventories or facilities been built up. Nevertheless, it is likely that Belize's livestock industry will continue to expand.

In 1970 the national herd numbered about 32,000 head. Since then there has been a substantial increase in imported stock from Jamaica, Costa Rica, Guatemala, Mexico and the United States, inceasing herd size at a rate of three to four percent per year. At the government controlled Central Farms

Floyd. 1972a.

Johnson and Chaffey. 1973. West and Augelli. 1976.

^{11/} Sources: Evans. 1973.

Experimental Station, there are Brahmans, Red Polls, Jamaica Blacks, Herefords, and Brown Swiss. Cattle auctions at the farm now provide an outlet for the purchase and sale of livestock by small farmers. Hog production is currently small, but is being encouraged; Hampshires, Durocs, and Large Whites are the most popular preeds.

3.0 Environmental Resources

3.1 Geology and Soils

3.1.1 Geological Formations 12/

Belize may be subdivided into two broad geomorphological units: a low-lying and generally flat plain occupying the northern half of the country, and an elevated mountain mass to the south which as bordered eastward by a narrow, low, coastal strip. The northern half is an extension of the Peter lowlands of Guatemals and is similar to it in geological These lowlands form a tropical plain whose structure. average elevation is less than 70 m (200 ft). A few hills near the western boundary exceed 150 m (300 fb). The rocks of this half of the country are young, primarily Cretaceous to Eocene limestones derived largely from marine sediments. These are overlaid in many places with white marks and gypsum of Eccene age (Fig. 4) Karst has developed over the Cretaceous carbonates. Near the coast these formations often give way to alluvial deposits of the Quaternary. lowlands also form a narrow strip about 16 km (10 mi) wide along the southern half of the country. Most of this lowland is overlain with alluvial deposits typical of associated with river valleys.

Inland from the coascal lowlands and south of the Belize River lie the Maya Modatains, which reach their highest elevation only 32 km (20 ml) from the sea. The northern and southern portions of the mountains extend westward, giving the range a crescent snape. Parts of the Maya Mountains exceed 900 m (3000 ft) in elevation, and the highest point is Victoria Peak at 1,023 m (3700 ft). The Maya Mountain region is covered by a peneplain but isolated ranges such as the Cockscomb Mountains rise well above the general level of the peneplain. Deeply increed river valleys dissect the peneplain and are especially prominent along the northern, eastern, and southern slopes.

Historically, the Maya Mountains of Belize are of considerable interest. They are perhaps the oldest portion of an ancient language that exists in Central America today. Maying measured above water since the Cretaceous, the Maya Moutains lie at the southern margin of a stable Precambrian platform that underlies the present Gulf of Mexico. They are a small block-faulced fragment of the ancient Antillean geanticline that extends westward from the stable platform. The northeast corner of the Maya Mountains is probably the oldest fragment within the range.

12/ Sources: Wloyd. 1971b. Russell. 1964. Weyl. 1986. PREVIOUS PAGE BLANK

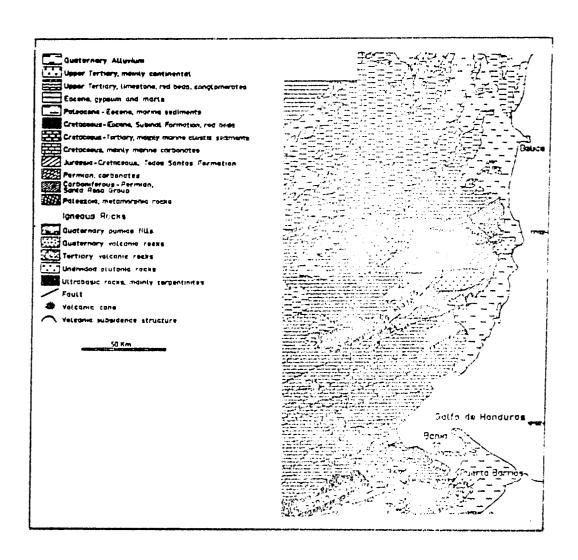


Figure 4. Geology of the Southern Two-Thirds of Belize Source: Weyl. 1980.

The uplifted block-fault of the Maya Mountains consists of a synclinorium ridge running generally east-west and sloping gently to the west at about 10 degrees. The region is bounded on the north and south by major faults (Fig. 5). The eastern boundary of the uplift is probably also formed by a major fault parallel to the coastline. The rocks of the higher ridges are Paleozoic and include granite, quartzites, slates and shales, many of which are extensively folded. These old rocks, the Santa Rosa Group, dip beneath more recent and gently folded Cretaceous-Eocene limestone toward the west and completely obscure the western boundary of the fault. This simple structure is complicated by the intrusion of granitic masses in the eastern, southern and western part of the region, and of several faults within the uplift. Some of the faults have considerable throw.

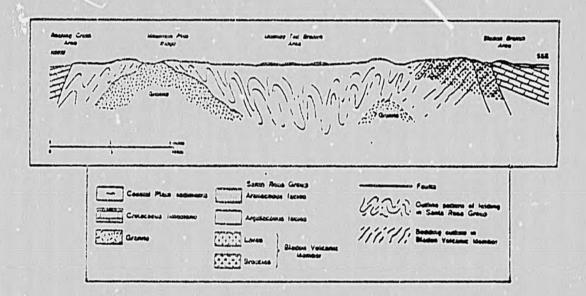


Figure 5: Generalized North-South Geological Crosssection of the Western Flank of the Maya Mountains

Source: Batson and Hall. 1980.

The Santa Rosa rocks, oldest of the Maya Mountains, are believed to be of Pennsylvanian to Middle Permian age. The most notable rocks of the Santa Rosa Group are conglomerates with pebbles of hard sandstone and quartzite, some phyllite and contact-metamorphosed sediments. However, fine-grained agrillaceous rocks compose the largest proportion of the Santa Rosa Group. The are frequently interrupted by dark limestone bands composed primarily of crinoids, bivalves, and in some cases both solitary and colonial corals.

The southern boundary of the Maya Mountains uplift block is formed by the Badden Volcanic Member (Figs. 5-7), a group of volcanic rocks that interlock with the more extensive Santa Rosa Group. The Badden Member appears to be a variegated sequence of acid rhyolitic lavas, pyroclasts, and volcanic sediments dating from the Upper Carboniferous to the Permian.

The intrusive rocks of the Maya Mountains occur as three separate granite masses (batholiths): the Mountain Pine Ridge granite, the Cockscomb-Sapote granite, and the Hummingbird-Mullins River granite (Fig. 6). The chemical compositions of these three regional granites indicate that they are distinct from the Caribbean Islands granites.

The region south of the fault forms the southern boundary of the Maya Mountain uplift and is primarily composed of Cretaceous or Cretaceous-Tertiary limestones derived from marine sediments (Pig. 4). This small region forms the southern tip of the country. Geologically, these limestones are closely allied to those along the western and northern boundaries of the Maya Mountains, and like them have the characteristic erosional features of tropical karst.

The single most characteristic geomorphological feature of Belize is probably the succession of coral reefs and atolls that lie about 30 km (19 mi) offshore and run virtually the length of the seacoast. The seas here are dotted with hundreds of small strand islets known locally as cays (pronouced keys). These reefs are of considerable importance as tourist attractions, and also as constraints on shipping because of the shallow water depth offshore. These latter topics are treated in greater detail in section 3.4.7.

3.1.2 Mineral Deposits and Petroleum Reserves

Over the last decade there has been considerable interest in potential mineral deposits. Prospecting rights for gold, silver, copper, lead and raw earth have been issued to a Canadian firm of consulting geologists. Several "encouraging" discoveries reportedly have been made.

In 1968, 21 cil prospecting licenses were granted to Belize Chevron Oil Company, a subsidiary of Standard Oil of California (Floyd 1972a). Although no important reserves have yet been discovered, the possibility of oil being discovered in Belizean waters still exists. Also, because offshore areas from Honduras to Jamaica have been leased to various oil companies many feel that important oil discoveries will be made somewhere in this region. It is also possible that significant oil deposits may be found in the northern Belizean lowlands, as there are now large proven reserves in the adjacent Peten lowlands of Guatemala.

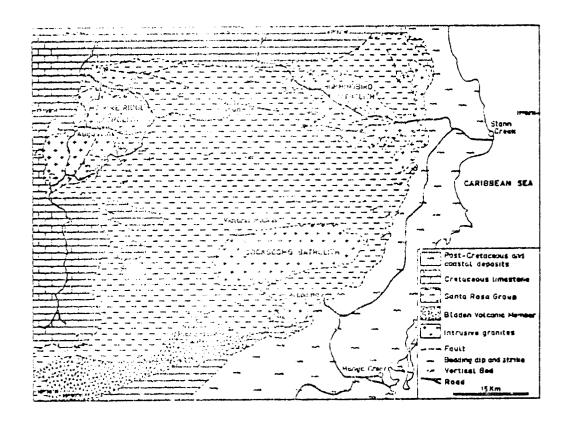


Figure 6. Geological Map of the Maya Mountains

Sources: Hall and Education. 1972. Kesler et al. 1980.

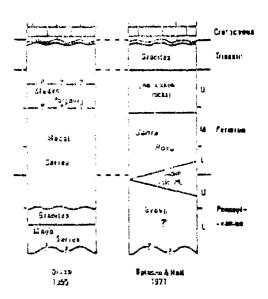


Figure 7. Stratigraphical Correlation of the Maya Mountains

Sources: Dixon. 1955.

Bateson and Hall. 1971.

By 1977 one well was drilled offshore and two more were planned onshore. After completing a geological survey of the 1562 square mile onshore area, Esso drilled one of the two onshore wells at Seal Cay but abandoned the effort in May 1977, at a depth of 10,322 feet. No wells were drilled in 176, and according to World Oil (1977) Belize has no established production or reserves. More recent data may be a allable in the Quarterly Economic Review of the Caribbean which includes Belize, but this publication was not available to the author.

3.1.3 Soils 13/

The distribution of the major soil association in Belize are relatively well known although a number of information sources were not available to this study. The following account is derived primarily from the FAO Soil Map of the World, Vol. III (1975), and the accompanying 1:5,000,000 map. Those wishing greater detail may refer to the British Honduras Provisional Soil Maps of the British Directorate of Overseas Surveys (1958). Other references on soil may be found in the bibliography.

Belize's soil distribution conforms closely to the major geomorphological units of the country, and consists of:

- soils of the northern half of the country that are formed under conditions of constant or intermittent lime enrichment,
- mountain soils formed under conditions of continuous acid leaching, and
- recent coastal soils, primarily alluvium and saline organic soils.

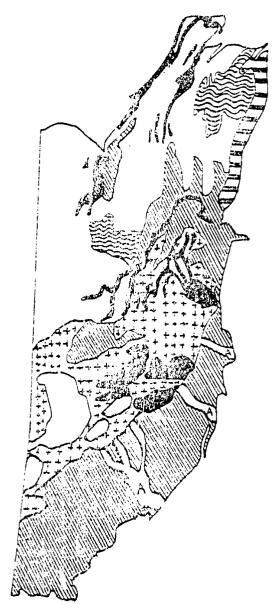
A generalized soil map (Fig. 8) shows the distribution of the soils discussed in the following sections.

3.1.3.1 Limestone soils of the northern lowlands

A belt of hard white crystalline limestone soils begins in southeast Mexico and the Peten lowlands of Guatemala, swings eastward across northern Belize and wraps around the northern side of the Maya Mountains. These soils have not been thoroughly studied but are the dominant soil in Belize. They are lithic chromic cambisols associated with hard pinkish limestone and dolomitic limestone. Along the western border of Belize and near the mountains, serpentinized ultrabasic

^{13/} Sources: FAO. 1975.

Directorate of Overseas Surveys. 1958.





Histosols



Dystric Histosols



(top group) Unidentified



(middle and pottom groups) Dystric and Orthic Cambisols



Chromic Cambisols



Humic Cambisols



Alluvial Soils (unidentified)



Gleyic Luvisols, Plinthic Luvisols, Gleipols, Histors, Gleyic Solonetz Planosols

Figure 3. Provisional Soil Map

Source: Adapted from Wright et al. 1958.

rocks occur mixed with limestone. Here the soils assemblages include lithic dystric cambisols and orthic luvisols, reflecting a close association with the mountains.

The lithic phase chromic cambisol soils that characterize much of northern Belize overlay calcareous parent rocks and contain volcanic minerals in the form of tuff. These soils are most frequently used to grow subsistence crops by traditional slash and burn methods. Under these conditions, production of maize and beans is moderate, and only fair for bananas, plantains, and root crops. Soil resting periods of 5-8 years between crops are normally required. Under more intensive management, regular additions of phosphates are required because excessive ferrous iron and aluminum compounds bind and restrict the availability of soil phosphates. Nutmeg, avocado, citrus, coffee, and cocpa can be grown satisfactorily with supplemental phosphate.

3.1.3.2 Soils of the Maya Mountains

This small but geologically distinct region is a very old mass of Jurassic quartzites, phyllitic shales, and sandstones with three batholithic granite core centers. The northern and oldest region is underlain mainly by granitic rocks while the lower western slopes are partially overlapped by Cretaceous limestones typical of the northern portion of the country.

The soils of the northern Maya Mountains are the oldest and least eroded of this ancient massif, and are largely humic cambisols similar to those occurring in Sao Paulo, Brazil. Other soils of the region are similar to humic acrisols; plinthic and gleyic luvisols occur alongside. Along the steep eastern slopes of the Maya Mountains there are lithic dystric cambisols, as well as lithic humic cambisols, lithic orthic acrisols (from sandstones and quartzites), and lithosols. In the south and west the soils are more varied and include rendzinas, lithic entric cambisols, chromic and dystric cambisols and lithosols.

The humic cambisols of the northern Maya Mountains are very limited in Central America, occurring only on the Costa Rica-Panama border. They are very acidic, usually high in free aluminum, and are not suitable for agriculture. The dominant natural vegetation cover over these soils is an open pine savanna. The humic acrisols, probably the second most widespread soil association of the Maya Mountains, are also not widely used in agricultural crop production because of nitrogen, phosphate, and potash deficiency, and because of the long time required for them to regain fertility. They are used chiefly as pasture land for grazing. Plinthic and gleyic luvisols are likewise of low natural fertility and are used mainly for rough pasturage.

3.1.3.3 Soils of the coastal lowlands

The narrow coastal lowland strip from Belize City north to Quintana Roo consists almost entirely of very recent (Quaternary) alluvial soils derived as alluvial outwash from parent soils of the interior northern half of Belize. The dominant soils are histosols.

The soils of the southern coastal strip south of Belize are more varied and complicated. The lowlands of this region are confined to a narrow coastal strip broken occasionally by low terraces. Further inland a foothill zone of Tertiary rhyolitic and basic volcanic tuff, or sandstones and shales gradually merge with the highlands of the interior. soils of this zone include: gleyic luvisols, plinthic luvisols, gleyse's, histosols, gleyic solonetz and planosols. The physical properties of all of these soils are rather similar and several, especially solonetz, the gleysols and histosols, are often found in association, as are gleyic and plinthic luvisols. In general all have low natural fertility and are easily compacted, which causes poor internal drainage. Because of the slow drainage they are easily flooded and subject to erosion. Planosols are further characterized by an almost impervious clay horizon in the upper part of the subsoil. Because planosols usualy occur on flattish terrain they also tend to remain waterlogged for considerable periods of time.

For the most part these soils can support rough pasturage but are difficult to use for nonirrigated crops. Some rice-growing experiments on plinthic luvisois are in progress. Considerable research on the improvements of solonetz soils (in the literature) suggests that successful agriculture on the soils depends upon replacing sodium by calcium in the exchange complex.

3.2 Water Resources

Water resources data are based on Smith in van der Leeden (1975) and are very incomplete. No data were obtained for total area under irrigation, water use for irrigation, drinking and industrial supply, hydroelectric generation, or of available groundwater or stream discharge. Data for the larger municipal water systems, mostly drawn from groundwater sources, are shown in Table 2. Only two of six towns for which data exists rely on treated river water for municipal supply. Approximately 48 percent of the urban population has piped water via house connections; an additional 27 percent reportedly have "easy access" to piped water. The situation in rural areas is very different. Fewer than six percent of the rural residents have piped water connections to their homes; an additional 3.4 perent have easy access to piped water supplies. Thus, only about nine percent of the rural population has ready access to piped water supplies.

Table 2. Municipal Water Supply Systems

Municipality	Source of water	Description of system		
Be/ize City (Pop. 40,000)	Ground water	Water numbed from 3 shallow wells 10 miles from city to 400,000 gallon cap, storago tank in Belize City.		
Belmopen	Surface water	Water from Balize River is treated and distributed.		
Benque Viejo del Cermen	Ground water	Spring water pumped to storage reservoir.		
Corozal Town	Ground water	Water from 2 wells 1 mile west of town stored in \$0,000 gallon cap, storage tank.		
Sen Ignacio	Surface water	Water from Modal River purposed into 2 reservoirs vern total cap, of 200,000 gallons.		
Stann Creek Town	N.A.	Capacity of system 150,000 gallons.		
Punta Gorda	Rain water and ground water	Rain water augmented by well; total storage cap, 360,000 gallons.		

¹⁾ Total population in urban areas served by public water systems: 33,0-30 (about 00% of urban population). N.A. — Not available.

Source: van der Leeden. 1975.

3.3 Vegetation

3.3.1 History of Botany in Belize

The flora of Belize is notably rich but because there are no high mountains, the forest types are rather undiversified. The flora of Belize has not been completely inventoried. One of the earliest and most complete publications dealing with the flora of Belize is Standley and Eccord (1936); other works include Lundell (1940, 1942), Dartlett (1935), Beard (1953), and Charter (1941). Several important regional inventories have been completed by Johnson and Chaffey (1973). The major vegetative communities are summarized in Russell (1964). There are numerous studies treating various timber species of Belize; some of the more important are: British Honduras Forest Dept. (1946), Frith (1963), Shank (1948) and Hunt (1962, 1970).

3.3.2 Floral Diversity and Biogeography 14/

Although the flora is still incompletely known there are possibly 4,000 vascular plant species in Belize, a large number considering the size of the country. Families with the greatest number of species include: Gramineae, Leguminosae, Cyperaceae, Rubiaceae, Compositae, Melastomataceae, Orchidaceae, Euphorbiaceae, Myrtaceae, Bignoniaceae, Moraceae, Acanthaceae, Solanaceae, Palmae, and Convolvulaceae. From an economic standpoint the most important families are Leguminosae, Meliaceae, Palmae, and Sapotaceae. Mahogany (Swietenia macrophylla) is the most valuable and widely sought tree but now occurs in very low density, typically about 2.5 trees of useful size per hectare (one per acre).

A majority of the plants of Belize are species widely distributed in the West Indies and along the Caribbean slope of Mexico and Central America. There are also many that are restricted in range, some even occurring only in Belize. With the exception of the pine, marsh, and swamp areas, the Tropical Dry Forests of the northern half of Belize are similar to those in Campachi, Quintana Roo, and northern Peten in adjacent Mexico and Guatemala. The pines of the central and southern highlands have their closest affinity with species in Cuba and south Florida. The tall "rainforests" (Tropical Moist and Tropical Wet Porests) of the southernmost portion of Belize are closely allied to those of adjacent Guatemala and Honduras, and contain many relict species of considerable age.

The age and high degree of endemism of the south central highlands flora, as well as the affinity to West Indies flora, doubtlessly reflects the age of the region. The south central mountain mass is believed to have been continuously above water since at least the Cretaceous. During the Cretaceous and subsequent periods it is also known to have been connected by a very broad land bridge with Central America (including Mexico), the northern West Indies, and South America. The presence of this very ancient land mass, and the former land connections help explain the antiquity of some plants, and the close relationship of the flora to these other areas. It is noteworthy that several South American plant species are known from Belize and/or the Yucatan Peninsula.

^{14/} Sources: Charter. 1941.
Holdridge. 1967.
Johnson and Chaffey. 1973.
Lyndell. 1942.
Russell. 1964.

3.3.3 Vegetation Formations and Communities

The life zones of Belize may be described according to the Holdridge classification (Holdridge 1967), a system based on average annual temperature, rainfall, and evapotranspiration rates.

The vegetation of most of the northern half of Belize is Tropical Dry Forest, bounded by the 24°C (75°F) isotherm and receiving 1,000-2,000 mm (39-79 in) of rainfall annually. Most of the southern half is Tropical Moist Forest, receiving between 2,000 and 4,000 mm (79-157 in) of rainfall annually. The vegetation of a few very small, local areas in the southern part of the country receives more than 4,000 mm of rainfall annually and may be classified as Tropical Wet Forest.

Russell's (1964) general summary of the vegetation types in Belize covers all of the major plant formations and summarizes pertinent work of others. Russell's summary forms the basis for the following discussion. The principal vegetation formations, communities, and associations include: mangroves, wet savannas, pinelands, and Dry, Moist, and Wet Tropical Forest (Fig. 9). The latter three forest types, popularly known as "rain forest," are not true rain forest as defined by Holdridge (1967) because there is insufficient rainfall. They do, however, embody most of the features commonly associated with "rain forest"—very tall buttressed trees, lianas, epiphytes, emergent trees, many canopy leaves with uniform "drip—tip shape," many lower story species with very large leaves and generally luxuriant appearance.

Tropical Dry Forest. The northern half of Belize south to the Sibun River and El Cayo receives about 1.650 mm (65 in) of rainfall per year. The vegetation of this region may be classified as Tropical Dry Forest (Holdridge 1967). The forest is not "virgin," but rather represents an advanced secondary stage. This region, as well as those elsewhere in Belize that are covered by limestone, were all believed to have been cleared for agriculture at one time or another by the Maya. Locally the forests are called "high ridge," or broken ridge. These terms refer to more luxuriant, and more open growth, respectively, and have nothing to do with elevation. Specifically, broken ridge is an open wooded cover bordering pinelands in coastal areas.

The dominant tree of the Tropical Dry Forest zone is Achras zapota (chicle). Other less numerous but characteristic trees of the Dry Forest community are listed in Table 3.

Tropical Moist Forest and Tropical Wet Forest. The southern half of Belize is much wetter than the north in half, and has annual average rainfall as high as 4,300 mm (170 in) at Punta Gorda. Tropical Wet Forest covers, or formerly covered, most

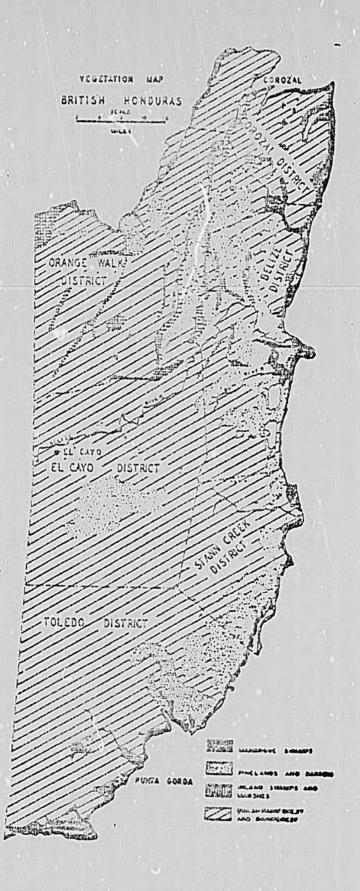


Figure 9. Vegetation Map of Belize

Source: Lundell. 1942.

of this region. In the central portions of the country where rainfall is somewhat lower, the Tropical Wet Forest gives way to a vegetation community called Tropical Moist Forest that is intermediate between that of dry and wet zones.

Throughout the southern half of the country, the combination of greater rainfall, greater relief, and more varied geological formations, has produced forests that are considerably more diverse than in the north. The most characteristic trees of the limestone region, and of the Toledo shales in the more central metamorphic region are shown in Table 4. The trees of the latter region are poorly known compared to other areas of Belize.

Pine Forest. Because of extensive modification by fire, Belize's pinelands do not readily fit into the life zone classification of Holdridge (1967). Upland pines of the Mountain Pine Ridge would fall roughly within the Premontane Moist Forest category, however, they appear to represent a fire and edaphic climax.

Pinelands are distributed on sandy, siliceous soils with poor external and internal drainage in areas where there is a distinct dry season. They occur in the lowlands, and in the Mountain Pine Ridge district of the uplands. At all elevations the pinelands are rather open and are often called pine savannas. Fires sweep most of the pineland periodically and sometimes stands are decimated over large areas. Where this has occurred and only barren treeless land remains, the areas are referred to as dry savannas. The most extensive pinelands (locally called pine ridges even though they may be flat) occur between the Rio Hondo and the New River, between the New and the Belize Rivers, between the Belize and Sibun Rivers, and in the coastal areas south to Deep River.

Pinus caribaea is the pine of the lowlands. It grows in stands resembling those of Slash Pine in the southern United States. According to Charter (1941), all pinelands in Belize formed after sheet erosion occurred over old sandy soils, and represent a stage of succession from savanna to pine to mixed broad eaf/pine forest to pure broadleaf forest. Clay underties the sandy soils where pines grow and most drainage is by surface runoff. Oaks (Quercus oleorides) are the most frequent tree associates, followed by yaha (Curatella americana), craboo (Brysonima crassifolia), and pine. Palmetto clusters (Acoelorraphe wrightii) are numerous in the most poorly drained areas. The herbaceous cover is largely grassy and sedgy, but there are many other perennials, including Polygala, Utricularia, Panicum, and Paspalum.

Broken pine ridge is a local term applied to the scrubby marginal growth that borders the lowland pine savannas. The term "ridge" is a misnomer because no ridge or slope is evident. This zone is characterized by low forest, including

Table 3. Common Trees of Tropical Dry Forest in Northern Belize

Dry Forest

Wetter Alluvial Areas in Dry Forest Zone

Achras zapota (dominant species)

Orbigyna cohune (Cohune palm)

(sapodilla) or chicle

Borsimum alicastrum

Swietenia macrophylla (mahogany)

Cryosophila argentea

Bursera simaruba

Protium copal

Matayba oppositifolia

Dipholis salicifolia

Dialium guianense (ironwood)

Metopium brownei

Mosquitoxylum jamaicense

Spondias mombin

Calophyllum brasiliense (Santa Maria)

Lucuma spp. (mamey cedrilla)

Sideroxylon spp.

Sabal spp.

Coccoloba spp.

Nectandra spp. (timber swect)

Ocotea spp.

Lonchocarpus spp.

Zanthoxylum spp.

Trichilia spp.

Sebastiania spp.

Ficus spp.

Cordia spp.

Source: Lundell. 1942.

Table 4. Common Trees of Tropical Moist Forest and Tropical Wet For st in Southern Belize

Limestone Area

Central Metamorphic Region and Yoledo Shales

Achras zapota A. chicle Sabal spp. Dipholis stevensonii Drypetes brownii Ilex belizensis Terminalia obovata Swietenia macrophylla Pseudolmedia spp. Sebastiania standleyana Vitex gaumeri Sideroxylon spp. Trichilia spp. Cufodontia lundelliana Cymbopetalum penduliflorum Protium spp. Calophyllum brasiliense Ficus spp. Bourreria oxyphylla Orbignya cohune Cryosophila argentea Brosimum alicastrum

Terminalia obovata
Calophyllum brasiliense
Symphonia globulifera
Vochycia bondurensis
Aspidosperma megalocarpon
Licaria bypoleuca
Tetragastris stavensonii
Mountain Cabbage Palm
Podocarpus pinetorum
Schizocardia belizensis
Picus ono.
Virola spp.
Dialium guianense
Dalbergia stevensonii
many shrubs
(family Melastomataceae)

Source: Lundell. 1942.

many thorny species, and dense undergrowth. Russell (1964) reported the following trees in broken pine ridge near Hill Bank: Acacia riparioides, Parathesis obovata, Eugenia winzerlingii (?), Miconia pteropoda, Calliandra houstoniana, and Xylosoma anisophylla. The "broken pine ridge" is a marginal growth area and is not identical to "broken ridge" which may be a tall mahogany-sapodilla forest (Russell 1964).

Pines occur in the uplands only in the Mountain Pine Ridge, the San Pastor Pine Ridge, and other smaller areas of pine ridge in Belize. Only Pinus caribaea occurs up to about 600 m (2,000 ft). Above this height, it is rapidly replaced by P. occarpa. Much of the Mountain Pine Ridge is at about 600-700 m (2,000-2,300 ft) and the forest represents a transitional phase with both species occurring in pure stands and mixed with each other. Pineland covers most areas of the Mountain Pine Ridge when the limestone has been eroded away and granite is exposed. When limestone remains, as in peripheral areas of the Mountain Pine Ridge, tall humid broadleaf forest occurs rather than pines.

Fire is a critical factor in the ecology of the Pine Ridge. In the absence of periodic burning, broadleaf species invade, notably oak (Quercus spp.). These form a principal component of the understory. However, Pinus caribaea is not well adapted to resist fire and young trees up to about 3 m (10 ft) are easily killed by scorching. Larger trees are more fire resistant although they do not have protective scales over their buds. Pinus occarpa, by contrast, is not fire-resistant, and normally is found in forest, rather than as a component of pine savannas where fires, at least before fire protection measures, may have occured almost annually.

Several other distinctive vegetation types occur in Belize, but their distribution is very limited. They are discussed under the following headings.

Brackish and Freshwater Savanna. These savannas comprise only about three percent of Belize. Brackish savannas occur above the tidal limits and are dominated by sedges, such as Fuirena and Mariscus (Standley and Record 1936). Freshwater savannas occur primarily within pine savannas where sandy depressions lie over impermeable clays. Drainage is impeded in these areas and occurs principally by evaporation. Consequently, freshwater savannas suffer a continuous cycle of flooding followed by descication. Sedges predominate, but the grass Panicum barbinode is also present. Other plants often present in freshwater savannas include a palm, Acoelorraphe wrightii, and two trees, Cresentia cujete and Cameraria belizensis.

Coastal and Inland Swamp. Above the tide line and the mangrove forests, a swamp formation often predominates. Trees of this zone include: Laquncularia racemosa, Avicennia

nitida, Conocarus erecta, Chrysobalanus icaco, Pachira aquatica, and Ptirocarpus officinalis. Manicaria saccifera dominate the swampy estuary of the Temash River. Inland swamps are more diverse, with species present being largely determined by edaphic conditions (Lundell 1942).

Mangrove. Mangroves occur along the entire length of coastal Belize (Fig. 9). Red Mangrove (Rhizophora mangle) is the dominant tree of the mangrove forests. It occurs on most of the keys, tidal lagoons, and brackish canals (Russell 1964). In the north, mangrove forest occurs far inland along the tidal shores of Lopez Creek and the Northern River, and along the Sibun River, south of Belize City.

Palm Breaks and Elfin Woodland. These vegetation types occur only on the upper slopes of the Cockscomb Mountains and are extremely limited in distribution, being confined to a vertical distribution of a few hundred feet. On the highest slopes, which are frequently blanketed by clouds, the vegetation resembles Elfin Woodland. The tallest trees attain heights of about 6 m (20 ft) and have slightly stilted roots. Virtually all bark surfaces are covered with moss, and even surface rocks and cliffs are coated with moss, ferns selaginellas, lycopodiums, and lichens. Elfin Woodland in Belize occurs near the summit of Victoria Peak and slightly lower at 790 m (2,570 ft) on one other peak. Below the mossy Elfin Woodland there is a narrow zone dominated by palms (Russell 1964). It is similar to the Palm Brake described by Bend (1944).

Keys (Cays). Most of the keys are level, sandy, and rise only a few feet above the surface of the ocean. The natural vegetation of the keys is dominated by Red Mangrove and several other broadleaf species such as Cordia sebestena, Bursera simaruba and Bumelia retusa. The larger keys may support a limited woodland dominated by Achras spp. (sapodilla). Much of the natural vegetation on the keys has been cleared and replaced by coconut palms (Cocos nucifera). Harvesting coconut fruit is a major occupation on the keys (Russell 1964).

3.3.4 Timber and Forest Reserves 15/

For three centuries the economy of Belize has depended upon the exploitation of its forests. Indeed for most of this period forest exploitation was the only reason for the existence of the British settlement in Central America. In 1925 timber production reached an output of 0.65 million cubic meters (23 million cu ft) of mahogany, cedar, pine,

^{15/} Sources: Belize Forest Service. 1972. Johnson and Chaffey. 1973.

and rosewood, but since then production has experienced a steady decline. As recently as 1955, lumber and chicle still accounted for over 60 percent of the country's revenue. More recently, lumber output has dropped sharply, and the once extensive stands of mahogany, cedar and pine were so decimated by 1968 that forest product exports accounted for only five percent of the country's revenues.

In an attempt to reverse this alarming trend, some steps have been taken, and forest exploitation should continue to play an important role in the economy of Belize. For example, shortly after World War II, about 325 ha (803 acres) of pine and 80 ha (198 acres) of mahogany were planted each year for 12 years. Although some of these stands were damaged in 1961 by Hurricane Hattie, commercial harvesting may be possible by 1990. In all, the damage to Belizean forests caused by Hurricane Hattie was immense, amounting to over 7,770 sq km (3,000 sq mi) and because hurricanes are frequent along the coastline of Belize, similar destruction can be expected again.

The principal forest areas where significant exploitable timber remains are in Chiquibul, the Mountain Pine Ridge, and the coastal plain. Sizable forests also remain in the Maya Mountains, but these are presently subject to considerable exploitative pressure. In this report the only region for which a major forest inventory was available is the Mountain Pine Ridge (Johnson and Chaffey 1973). This report concludes, as of 1973, that because the standing volume of pine in the Mountain Pine Ridge is very low and the proportion of the growing stock near the minimum exploitable size is very small, resumption of forest exploitation in the Mountain Pine Ridge will not occur for another 10-15 years. possibility of using logs below minimum sawlog size for such purposes as pulp, particle board, and cement bonded building board has been proposed. Forestry estimates suggest that even uses of this type would be economically small-scale because of the small inventory of pine in the Mountain Pine Ridge. To put into perspective the present volume of standing material of diameter at breast height (d.b.h.) of 7.6 cm (3 in) and larger, the Mountain Pine Ridge inventories represent about a year's supply for a pulp mill (300 ton/day), or a ten years' supply for a particle board plant (30 ton/day) (Johnson and Chaffey 1973).

Exploitation of the Mountain Pine Ridge began on a significant scale in 1955. Table 5 shows the amount of sawn lumber produced between 1959-70. It is clear from the table that the volume of sawn lumber peaked during the period 1961-65, and it was during this period that most of the larger-sized material was cut. By the end of the decade only small logs were entering the mills, and at such a reduced volume the operations were suspended in 1971.

Table 5 also shows that sawn lumber production was mainly from pine, but that other species were taken. These include primarily secondary hardwoods, such as nargusta, cypress, billy webb, and yemeri, but also primary hardwoods such as mahogany and cedar.

Pine production from thinnings is shown in Table 6 for 1967-70, the only period for which data were available in the Mountain Pine Ridge. As can be seen, the quantity of pine from thinnings was very small compared to sawn mill production.

Forest Preseves and Total Country Lumber Production. total production of sawn lumber for the period 1967-71 is shown in Table 7. The marked year-to-year variation in production of the four wood types seems remarkable. Because most of the accessible stands of mature pine had been harvested by the early 1970s, total pite production has declined. Concurrently, total hardwood harvest has increased sharply during this . whe period. More recent data were not available for this study but this trend will probably not be reversed until more road-building gives access to new stands of forest, and until forest plantations begin production.

Forest reserves managed by the Belize Forest Service in 1971 are shown in Table 8. The best remaining stands of mature pine remain in the Doep River Forest Reserve, largely because of the scarcity of roads. As of 1971 the major areas lacking a forestry inventory were the Columbia Reserve and the hardwood section of the Deep River Forest Reserve.

A relatively large number of sources on timber resources and forest plantations are shown in the bibliography but were unavailable for this report. Consequently, no data were found on rate of loss of pine and hardwoods, estimated loss due to fire, loss due to clearing, fuelwood gathering or other agrarian purpose, or data on timber production at any of the major forest reserves except the Mountain Pine Ridge.

Table 5. Total Sawn Lumber Production, Mountain Pine Ridge, 1955 - 1970

		Pine		Primary nerowoods/		Secondary hardwoods			
Year	Sawn-		ndwood ivalent	Sesti-	Million Article	ndwood ivalent	Save-		ndwood ivalent
	.000 pqt	23	£t3	one bart	23	ft3	'000 bdft	" 3	ft3
1955 1956/7 1958 1959 1960 1961 1962 1963 1964 1965 1966 1967 1968 1969 1970	1 137 1 214 1 070 1 269 1 471 2 555 4 689 4 412 3 970 2 617 2 224 2 152 2 157 1 758 1 278	4 506 4 810 4 246 5 830 10 129 13 579 17 479 15 729 10 360 8 819 8 526 6 950 5 850	159 200 170 000 149 800 177 700 206 000 357 700 656 500 617 700 555 800 748 400 511 400 301 300 302 000 245 800 178 900	15 11 4	60- 40- 20- 70	2 200 1 500 800	18 80 358 848 471 166 69 179 316	70 320 1 429 3 390 1 870 660 270 710 1 250	2 500 11 200 50 100 118 700 65 900 23 200 9 700 25 100 44 200
Total	33 971	134 539	4 756 000	48	190	6 800	2 505	9 930	350 600

^{*} Rossdwood equivalents based on PAO conversion factor: 1 000 bdft * 3,98 m² (Porestry Commission, 1960)

Source: Belize Forest Department. 1972.

Table 6. Total Pine Lumber Production from Thinnings, Mountain Pine Ridge, 1967 - 1970

	Sarrecod	Roundwood equivalent		
Year	.000 pqtt	₂)	ft ³	
1987	91	260	12 700	
1965	121	480	16 900	
1969	143	570	20 000	
1970	128	310	17 900	
Total	483	1 923	67 500	

^{*} Rossmand equivalents based on PAO conversion factor: 1 009 biff = 3.30 m^2 (Forestry Commission, 1960)

Source: Belize Forest Department. 1972.

[#] The absence of data in some years indicates 'no recorded production'

Table 7. Total Sawn Lumber Production, 1967-1971

Species	1967	1968	1969	1970	1971
		Total	Production (cu ft)	
Mahogany	353,537	810,665	359,720	630,000	490,756
Cedar	79,641	80,114	70,188	172,521	34,686
Pine	319,970	460,722	459,500	416,100	263,881
Hardwoods	96,672	365,876	326,710	300,000	441,400
Totals	849,820	1,717,377	1,216,118	1,518,621	1,230,723

Source: Belize Forest Dept. 1972.

Table 8. Forest Reserves Managed by the Belize Forestry Service, 1971.

		Ar	:ea	
Region		Sq km	Sq mi	
A - Nor	thern Division			
1.	Freshwater Creek	300	116	
B - Wes	stern Division			
1.	Mountain Pine Ridge	583	225	
2.	Chiquibul	1,865	720	
C - Sou	thern Division			
1.	Sibun	179	169	
2.	Manatee	458	177	
3.	Grant's Work	75	29	
4.	Silkgrass	28	11	
5.	Commerce Bight	52	20	
6.	Deep River	591	228	
7.	Swadey - Bladen	62	24	
D - Tol	edo Division			
1.	Machaca	52	20	
2.	Columbia	448	173	
E - Tot	als	3,810	1,912	

Source: Belive Forest Dept. 1972.

3.4 Fauna and Conservation

The native terrestrial vertebrates of Belize have been partially inventoried. The most complete distributional study of any vertebrate group in Belize is Russell's 1964 work, A Distributional Study of the Birds of British Honduras. For mammals, there exist several inventories, including Hershkovitz (1951), Laurie (1953), Murie (1935) and Kirkpatrick and Cartwright (1975). Reptiles and amphibians are known through a number of inventories, including Neill and Allen (1959a, 1959b, 1960, 1961a, 1961b, 1962), and Schmidt's (1941) The Amphibians and Reptiles of British Honduras. The freshwater ichthyofauna are not as well inventoried as in some other regions of Central America, namely Guatemala and Panama. Two reports dealing with the ichthyofauna of Belize are those of Hubbs (1935) and Miller (1966).

3.4.1 Mammals

Six species of mammals are listed as endangered by the U.S. Dept. Interior (1980); one additional species, the Black Howler Monkey (Alouatta pigra) is considered threatened (Table 9). The IUCN Red Data Book (1975) lists only four mammals for Belize. Two of these, the Giant Anteater (Myrmecophaya tridactyla) and Caribbean Manatee (Trichichus manatus) are not shown on the U.S. Dept. Interior (1980) list. The combined lists show a total of nine species either threatened or endangered in Belize. All are large forestdwelling mammals with the exception of the anteater, primarily a savanna species, and the manatee, a waterdweller. The seeming absence of small mammals, especially rodents, is doubtless due partly to incomplete documentation of the distribution and abundance of many members of these groups, as well as to the lack of any current or updated information useful for comparisons. Furthermore, the fact that all of the species listed are larger is certainly a reflection of their greater vulnerability, and in an absolute sense, a lower density than the smaller animals. It is not certain if the information upon which the listed species are included is current, or whether it is based upon work undertaken in Belize or in neighboring countries. In either case, it is likely that if inventories were complete the list of mammal species would be even larger. A current list of the mammals (Kirkpatrick and Cartwright 1975) of Belize may be found in Appendix III.

3.4.2 Birds

Only one bird, the Harpy Eagle (Harpia harpyja), is listed by the U.S. Dept. Interior (1980), and none are listed by the IUCN Red Data Book (1979). The fact that only one bird is listed almost certainly reflects an absence of recent information. Russell (1964) recognizes a total of 465 species recorded in Belize, of which 309 definitely breed, and another 19 possibly breed. The remainder are transients or vagrants.

Table 9. Vertebrates Listed by the U.S. Dept. Interior and the IUCN Red Data Book as Endangered or Threatenedl

		Status*		
Common Name	Scientific Name	Dept. Interior	IUCN	
Mammals				
Jaguar	Panthera (Felis) onca	E	X	
Black Howler Monkey	Alouatta pigra	T		
Howler Monkey ²	A. villosa	E		
Ocelot	Pelis pardalis	E	X	
Giant Anteater	Myrmecophaga tridactyla		X	
Caribbean Manatee	Tricheches ranatus		X	
Margay	Folis wiedii	E		
Central American Tapir	Rapitus bairdii	E		
Birds				
Harpy Eagle	Harpia harbyja	E		
Reptiles/Amphibians				
Central American Caiman	Caiman crocodilus fuscus		x	
American Crocodile	Crocodylus acutus	E	X	
Morelet's Crocodile	C. mornietii	E	X	
Green Sea Turtle	Chelonia mydas	T		
Hawksbill Sea Turtle	Brennochelys imbricata	E		
Kemp's (=Atlantic) Ridley	Depudschelys kerpi	E		
Leatherback Sea Turtle	Detubchelys conlacea	E		
Loggerhead Sea Turtle	Caretna caretta	T		
Fish				
None				

¹ T = Threatened, E = Endangered (Fed Reg.), X = listed by IUCN.

Sources: U.S. Dept. Interior (1980).
IUCN. 1969.

----. 1975. ----. 1978.

____. 1979.

² This species (?) not listed by Kirkpatrick and Cartwright (1975); apparently merged with \underline{A} . pigra.

Because Belizean forests are collinuous with forests of the Caribbean slope of Central America both to the south and to the northwest, the birds that occur in Belize are similar to those of adjacent regions of Mexico, Guatemala, and Honduras. There are no endemic species in Belize, although there are five endemic subspecies (below). Nevertheless, four species, the Ocellated Turkey (Agriocharis ocellata), Yucatan Poorwill (Otophanes yucatanicus), Yucatan flycatcher (Myiarchus yucatensis), and Black Catbird (Melanoptila glabrirostus) are restricted to the drier portions of the Yucatan Peninsula (including northern Guatemala) and the northern part of Belize. Two of these, the poorwill and flycatcher are not likely to face pressure from human activity in the near However, the long-term status of the turkey and future. catbird is less certain. Russell (1964) reported the turkey to be fairly common at the time of his work (1955-1963), although it was restricted to the northwestern section of the country. In the past two decades this region has been subject to a marked increase in agricultural activity and to an increase in human population. The Black Catbird, according to Russell, has not been reported in Belize since 1931, although it was once more widespread. Likewise, there are no recent records of it from the cays, though it was previously reported from three cays off Lighthouse Reef. Further, the species is local in the Yucatan Peninsula, although common on Cozumel Island off the Yucatan coast. Considering the continued advent of deforestation and disruption of other habitat types in northern Belize, it is likely that both the Ocellated Turkey and Black Catbird are candidates for inclusion on the threatened/endangered list in Belize. The turkey, at least for the short-term, is stil numerous locally in the Peten of northern Guatemala.

Even more importantly, of a total of about 238 breeding species in the Yucatan Peninsula and northern Belize, 46 are represented by endemic subspecies, and 32 of these occur in Belize (Table 10). This represents a significant number of endemic forms for which current information is largely lacking.

Five subspecies are endemic to Belize, Rallus longirostris belizensis, Centurus aurifrons turneffensis, Dendrocopus scalaris leucopitilurus, Vireo solitarius notius, and Dendroica graciae decora. The last three occur only in the pinelands.

The status of some other groups of birds that are found only in limited habitats or localities within Belize is of interest. For example, four species--Slate-colored Solitaire (Myadestes unicolor), Shining Honeycreeper (Cyanerpes lucidus), Common Bush Tanager (Chlorospingus ophthalmicus), and Stripe-tailed Hummingbird (Eupherusa eximia) -- are known only from the Cockscomb Mountains. All are forest or

Table 10. Thirty-two Subspecies of Birds Endemic to Northern Belize and the Yucatan Peninsula*

Buteo magnirostris conspectus Ortalis vetula intermedia Caprimulgus salvini badius Campylopterus curvipennis pampa Amazilia yucatanensis yucatanensis Pteroglossus torquatus erythrozonus Centurus aurifrons dubius Centurus pygmaeus rubricomus Sittasomus griseicapillus gracileus Xiphorhynchus flavigaster vucatanensis Thamnophilus doliatus vucatanensis Attila spadiceus gaumeri Platypsaris aglaiae yucatanensis Mylarchus tuberculifer platyrhynchus Platyrinchus mystaceus timothei Psilorhinus mexicanus vociferus Cissilopha vucatanica vucatanica Thryothorus maculipectus cannobrunneus Uropsila leucogastra brachyura Mimus gilvus leucophaeus Ramphocaenus rufiventris ardeleo Cyclarhis gujanensis yucatanensis Granatellus sallaei boucardi Icterus chrysater mavensis Icterus gularis vucatanensis Icterus cucullatus igneus Habia rubica nelsoni Habia gutturalis peninsularis Saltator atriceps raptor Saltator coerulescens vucatanensis Richmondena cardinalis flammigera Arremonops rufivirgatus verticalis

Does not include five species that are endemic only to Belize (see text)

Source: Russell. 1964.

woodland species, and the loss of a major portion of forest from this region would almost certainly threaten these species in Belize. The pinelands constitute a second major habitat that harbors birds found nowhere else in Belize. Further, as seen in Table 11 some species occur only in the low elevation pinelands, others only in the Mountain Pine Ridge in Belize. A larger number are found in both pinelands. Significantly, the pinelands of Belize constitute the only habitats of any size in Belize that are isolated from other similar areas in Central America. Thus, the loss of a species from land that has been undisturbed by man is probably more significant than the loss of one from humid lowland forest

which is more or less continuous with similar habitat elsewhere in Central America.

The birds that breed on the numerous cays scattered offshore comprise yet another group that is vulnerable to the activities of man. According to Russell (1964), 31 species are believed to breed on the cays. Eight of these (Table 12) have not been reported nesting there since 1862. Further, because many of the cays are potential locations for tourist facilities and increased tourism and because the cays are fequently ravened by hurricanes, some of these species eventually may also be candidates for inclusion by the U.S. Dept. Interior and the IUCN Red Data Book. At present most of the species breeding on the cays also breed on the mainland. All of this latter group have fairly large breeding ranges that also encompass portions of North and Central America.

Belize, because of its geographical proximity to the northern hemisphere breeding grounds, serves as an important wintering ground for long-distance north temperate migrants. Since species that breed over the entire eastern two-thirds of North America winter primarily in a far smaller area of the Caribbean, Mexico, and Central America, the preservation of wintering habitat becomes particularly germane. Further, since the majority of these species winter in forest or woodland habitat the loss of a hectare of forest on the wintering grounds is magnified severalfold when compared to a loss of breeding ground. The rapid loss of forestland in Belize, as well as in the rest of Central America, when viewed in this light is not just of local concern, but of global concern and could ultimately have adverse consequences as far away as the northern breeding limits of the migrants.

Data from Table 1 suggest a steady decline in forestland in Belize. The forestland which remains represents an important resource for the wintering population of migratory birds and deserves high priority in rational long-term management and preservation. Lastly, because of increasing human population pressure, more intensive land use practices, and unrelenting deforestation, it is likely that a number of birds neither mentioned by Russell (1964), nor listed by the IUCN Red Data Book, deserve review. Most of the species in this group are large, relatively high-visibility, low density birds of forested regions or wetlands and are sensitive environmental disturbances. Some of these have certainly been removed from portions of their former range in Belize, including: Jabiru (Jabiru mycteria), Muscovy Duck (Cairina moschata), King Vulture (Sarcoramphus papa), Black-and-white Hawk-Eagle (Spizastur melanoleucus), Ornate Hawk-Eagle (Spizaetus ornatus), Great Curassow (Crax rubra), Scarlet Macaw (Ara macao), Yellow-headed Parrot ochrocephala) and Keel-billed Motmot (Electron carinatum). This list could doubtless be extended if current information were available.

Table 11. Species of Birds Occuring in the Pinelands

Species occurring in pinelands at al elevations

Amazilia cyanocephala Melanerpes fornicivorus Cistothorus platensis Vireo solitarius Dendroica graciae Icterus chrysater Pirangi, Hava Loxia curvirostra Ammodramus savannarum Aimonhila rufescens Spizelia passerina

Species occurring only in pinciands at low elevations

Colinus nigrogularis Columbina minuta Amazona xantholora Dendrocopos scalaris Evrecephalus rubinus Sturnella magna Almophila bocterii

Species occurring only in pinelands of the Mountain Pine Ridge

Buteo jamaicensis Contopus pertinax Thrvothorus modestus Sialia sialis
Basileuterus rufifrons
Spinus notatus

Source: Russell. 1964.

Table 12. Species of Birds Known to Have Bred on the Cavs Offshore

Pelecanus occidentalis Sula sula Phalacrocorax auritus* Fregata magnificens Leucophovx thula* Cochlearius cochlearius Eudocimus albus* Pandion haliaetus Rallus longirostris Charadrius wilsonia* Sterna dougallii* Sterna anaethetus* Sterna fuscata Sterna albifronse Thalasseus sandvicensis* Anous stolidus

Anous tenuirostris
Columba leucocephalat
Crotophaga sulcirostrist
Anthracotherax prevostii
Amazilia rutila
Centurus aurifrons
Tyrannus melancholicus
Elaenia martinien
Melanoptiia giabrirostrist
Mimus gilvus
Vireo pallent

Vireo pallent
Vireo pallent
Vireo magister
Dendroica aestiva
Cassidix menicanus
Icterus cucullatus

Source: Russell. 1964.

No breeding evidence since 1862

3.4.3 Amphibians, Reptiles, and Fish

No amphibians are listed as threatened or endangered in Belize by the IUCN Red Data Book (1975) or the U.S. Dept. Interior (1980). Inventories and information for this group of vertebrates in Belize, however, appears very scanty. The reptiles listed fall into two groups: (1) crocodiles and Among members of the first caimans, and (2) sea-turtles. group, the status of Morelet's Crocodile may be of greatest concern, because of its restricted distribution. Formerly it was found along the Caribbean shore from southeastern Mexico to Honduras and on the Pacific coast in the Iztapa region of Its present distribution is scarcely known, Guatemala. although there are thriving populations in Veracruz, Province In the wild, the of Mexico, and near Iztapa, Guatemala. species may be difficult to distinguish from the American Crocodile (Ciacutus). No information on the status of any of the three Crocodylidae in Belize is known to the author.

The situation in Belize with respect to the various species of sea-turtles is equally uncertain. Breeding sites in Belize, if present, are not reported in literature available to this study.

No freshwater or marine fish in Belize are listed by the IUCN Red Data Book (1969) or by the U.S. Dept. Interior (1980). Surveys of the river systems are incomplete but the ichthyofauna of the coastline and coral reefs is essentially undisturbed and considered to be of world significance.

3.4.4 Commercial Fisheries $\frac{16}{}$

Belize has good fishing resources which are exploited by over 500 members of five well-organized fishing cooperatives. The cooperatives supply both domestic and export markets. export markets are expanding and have considerable growth The most important export product of the potential. fisheries industry is Rock Lobster (crawfish) which is shipped primarily to the United States. Other products include frozen and salted red snapper, shrimp and conch, and a limited amount of sea-turtle meat. In an average year (based on pre-1972 data) 0.68 million kg (1.5 million pounds) of fish products are exported, valued at about \$2 million. Two-thirds of these export earnings are from lobster tails. Substantial gains in the industry's revenue may be expected in the future (Floyd 1972a). Since 1966 Belizean fishermen have been exploiting the rich shrimp beds at the mouth of the Sarstoon River in the extreme southern part of the country.

^{16/} Sources: Collar and Collar. 1972. Floyd. 1972a. U.S. AID. 1979.

There are several freezing and packing plants for fish, lobster, conch, and shrimp in Belize City. Fishing resource potential beyond the barrier reef is believed to be extensive because there are abundant feeding grounds for fish. This promising area remains virtually untapped.

3.4.5 Wildlife Protective Legislation

Belize has protective legislation for its wildlife but none of the tropical forest areas have been designated as natural parks or preserves. Forest is estimated to cover about 65 percent of the country at present but the amount of forestland may be gradually reduced as the agricultural sector increases.

3.4.6 Reserves and Protected Areas

Belize has no national parks or equivalent reserves at present, although several areas have been recommended for preservation by the IUCN (n.d.) and by La Bastille (1978). Under the authority of the Crown Lands Ordinance (Chapter 110 of the Laws of Belize, revised ed. 1958, sec. 6), the Minister of Agriculture and Lands has the power to reserve from sale or lease, blocks of national land for special purposes. Also, forest reserves, fisheries and marine resources can be established by the Minister of Trade and Industry. Responsibility for the administration of areas formerly known as Crown Reserves lies with the Commissioner of Lands; forest reserves are administered by the Chief Forest Office; fishery marine resources are bandled by the Fisheries Administration; the Commissioner of Land has now delegated administrative responsibility of the nine reserves to the Belize Audubon Society. Table 13 lists nine reserves and their present sizes. These are administered by the Belize Audubon Society, but none has yet received official legislative status.

According to La Dastille (1978) the two areas worthy of greatest protection are the Chiquibul/Maya Mountain Forest Reserve and the Belize Barrier Reef Reserve. At present neither area has been officially designated as a reserve. The Chiquibul/Maya Mountain Reserve, as presently perceived, would encompass 186,480 ha of undisturbed broadleaf and pine forests in the southcentral portion of the country. The area reportedly has the highest density of "spotted" dats (jaguar, ocelot, margay, etc.) of any Central American region. In addition to its potential as a faunal and cloral reserve, a number of Mayan ruins dating from ca. 800-1200 A.D. are situated within the projected preserve boundaries. None of these ruins have been restored, although it is believed that some may equal those of adjacent Tikal, Guatemala in In fact, the region would be worthy of significance. protection on archaeological grounds alone. La Bastille (1978) has suggested that ideally the area should be

Table 13. Designated Protected Areas

Name		Size	(ha)	Description
1.	Unnamed Mangrove Caye		0.4	A red mangrove (Rhizophora mangle) cayland oreeding site for Great Egret (Egretta thula), 3 mi NNE Monkey River Town in southern Belize.
2.	Unnamed Mangrove Caye		0.8	A red mangrove caye and breeding site for Roseate Spoonbill (Ajaia ajaja) off northern coast of Belize (17057'N, 88006'W).
3.	Unnamed Mangrove Caye		0.4	An inland red mangrove lagoon and breeding rookery for Great Egret, Cattle Egret (Bubulcus ibis), Boat-billed Heron (Cochlearius cochlearius), Anhinga (Anhing anhinga) and Neotropical Cormorant (Phalacrocorax olivaceus) in central Belize (17°20'N, 88°20'W).
4.	Bird Cage Crown Reserve (Bird Sanctuary)		0.8	Red mangrove and coconut palm (Cocus nucifera) island with breeding rookery of waders as in No. 3, and additionally, White Ibis (Endocimus albus), and an inland lagoon. Central Belize (17°32'N, 88°17'W).
5.	Man-O-War Caye Crown Preserve (Bird Sanctuary)		0.8	A small red mangrove caye in Tobacco Range, on western side of barrier reef, 12 mi SE Dangriga Town, Stann Creek District. Preeding site for White-crowned Pigeon (Columba leucocephla), Magnificent Frigatebird (Fregata magnificens), and the only Belize nesting site of Brown Booby (Sula leucogaster).

Name		Size	(ha)	Description
6.	Little Guana Caye (or Cayo Pajaros) Crown Reserve (Bird Sanctuary)		1.8	Mangrove swamp (3 species of mangroves) and only place in Belize where Reddish Egret (Dichromanassa rufescens) and Tricolored Heron (Hydranassa tricolor) breed together. Largest breeding colony of Reddish Egrets in Caribbean. Roseate Spoonbills formerly bred in colony also. West of Ambergris Caye, northern Belize (1802'N, 87058'W).
7.	Doubloon Bank Caye Crown Reserve (Bird Sanctuary)		0.8	Mostly a red mangrove island lagoon. Large mixed rookery, notable for large concentration of Wood Storks (Mycteria americana). Northern Belize (18°3'N, 88°27'W).
8.	Guanacaste Park Bird Sanctuary		21.0	Small remnant of Tropical Moist Forest with mixed flora and fauna, including one exceptionally large Enterolobium cyclocarpum (monkey-ear tree) at confluence of Belize River and Roaring Creek, in central Belize.
9.	Half-Moon Caye Natural Monument		15.0	The southeastern part of Lighthouse Reef, a coral atoll (one of only 3-4 in Caribbean). Peatures very high quality coral formations, sandy beaches, variety of trees, and breeding colony of white phase Red-footed Boobies (Sula sula), estimated to be 3,000-5,000 individuals. Rich intertidal and subtidal zones.

Name		Size (ha)	Description
10.	Mountain Pine Ridge Forest Reserve	69,412.0	Mixed broadleaf/pine forest in highlands.
11.	Columbia Forest Reserve	52,500.0	
12.	Chiquibul Forest Reserve	186,480.0	Predominantly broadleaf, evergreen, Tropical Wet Forest in Maya Mountains. Representative flora and fauna.

Sources: IUCN. n.d.

Ta Bastille. 1978.

designated a MAB Biosphere Reserve and should include Victoria Peak, the highest point in Belize.

The second area of major importance is the barrier reef that extends the entire length of the Belize coastline and is continuous northward to Yucatan and southward into Guatemalan waters. The reef is noted for a rich diversity of fish (second only to the South Pacific), phenomenal water clarity, and remarkable coral formations. The Belize barrier reef is exceeded in size only by the Great Barrier Reef off northwestern Australia.

According to La Bastille (1978) the two finest areas are Lighthouse Reef Cay, and Glover's Reef, both of which are self-contained coral complexes that lie outside the main barrier reef line. The cays, in effect, resemble the fringing reefs of the South Pacific. Lighthouse Reef Cay harbors the American Crocodile, and is a nesting location for Red-footed Boobies. Glover's Reef is reported to have the best coral formation in the entire Barrier reef.

Other areas that have attracted attention and have been proposed as faunal and floral reserves include the Mountain Pine Ridge Porest Reserve and the Columbia Forest Reserve. The Mountain Pine Ridge Forest, located in the west central mountain region, contains the largest zone of highland pine in Belize. Much of the Mountain Pine Ridge has been subjected to extensive logging, primarily long-term selective cutting of pine (see Section 3.3.4). No information is available on the proposed Columbia Forest Reserve for this report.

3.4.7 Tourism and Other Related Uses of the Environment $\frac{17}{}$

The greatest natural asset of Belize is its cays, and they have not been fully exploited for tourism. Considered second only to the Great Barrier Reef in beauty, the area offers unprecedented opportunity for fishing, snorkling, scuba diving, and sailing. Prominent sport fish include tarpon, pompano, barracuda, wahoo, marlin, sailfish, mackerel, bonefish, snook, snapper, and grouper, as well as shark, lobster, and crab. There are a large number of habitats ranging from open sea to sheltered reefs, saltwater lagoons and freshwater rivers, usually all in close proximity. barrier reef offers protection from weather and rough seas. There are abundant opportunities for beachcombing, boating, sailing, spear fishing, and exploring shipwrecks and numerous uninhabited cays. The region is well known to divers, but is not used extensively for other tourist activities. The chief drawback to extensive use of the cays as tourist resorts is the frequency of hurricanes and reluctance by builders to establish large permanent settlements on the cays. Nevertheless, the region remains a substantial though little exploited natural resource for tourists.

On the mainland, tourist activities that utilize the natural environment include bird-watching, spelunking, hunting, and sightseeing at Mayan ruins. Jaguar and small cat hunting still attract attention, though international import-export restrictions have reduced this activity. Some wildlife are also hunted for local consumption, and can be purchased in local markets. Those used for food include peccary, paca, armadillo, raccoon, and rabbit. Other animals frequently sold in markets for pets include various species of monkeys and parrots. There is little crocodile hide hunting presently, although this was formerly widespread.

17/ Sources: Collar and Collar. 1972. Ployd. 1972a. U.S. AID. 1979.

4.0 Environmental Problems 18/

This section reviews environmental problems in Belize. The major problems are similar to those facing its developing Latin American neighbors, with the important exception that in Belize these problems are far less acute. For example, deforestation has been extensive in portions of the country, but major reserves still remain. In addition, there are significant natural and cultural resources, and a very low population. Further, the old British Colonial system left a fairly well-organized forestry management program and there are strict hunting regulations. The chief problems are related to soil conservation, water quality, management of flora and fauna, and effective preservation and exploitation of natural resources. Remarkably, the very low population is also a problem within the agriculture sector, primarily because of laborintensive methods still employed. The first section discusses land use problems and policy and environmental law; the second section treats problems arising from urban and rural development, especially development resettlement, health, and related topics.

4.1 Rural Land Use Problems

4.1.1 Historical and Cultural Uniqueness of Land Use

Belize is faced with land use problems that are unlike those of neighboring countries. The important difference is that the problems at present, remain minor and are overshadowed by others of a more socioeconomic nature. The two most important problems are: (1) the gradual change from a forest-based economy to an agriculture-based economy, and (2) Belize's very low rural population.

Forestry was the only economic activity of any importance well into the 20th century. As the available timber supply gradually diminished, agricultural activity has increased. Sugar is now the principal export, but efforts are underway to increase the acreage of rice, bananas, tropical fruit, and land available for cattle for export. Virtually all of these activities are occurring on the flat northern plain, or in the coastal region. There is currently little pressure from the population to expand into marginal lands, or into steep slopes for agriculture. Indeed, of approximately 0.89 million hectares (2.2 million acres) of land that is considered arable, only a fraction is presently being exploited. It is estimated that about 0.61 million

^{18/} Sources: Belize Forest Service. 1972.
Evans. 1973.
Floyd. 1972b.
Johnson and Chaffey. 1973.
La Bastille. 1979.
Shane. 1978.

hectares (1.5 million acres) in the Corozal and Cayo Districts alone have suitable grasslands for cattle-rearing.

Coupled with the very low pressure for exploitation, Belize may also be anomalous in that, according to Shane (1980), its soils are reported to be of better quality than those of the adjacent Peten of Guatemala. The traditional milpa (slash and burn, or shifting cultivation) method of farming in Belize may aid in maintaining the soil in relatively fertile condition as well. Most of the Mayan Indians practice this method of farming. Consequently, at any one time only about one-fifth of their land is under actual cultivation, the rest being idle and allowed to regenerate through regrowth of forest. Presently about 113,000 hectares (280,000 acres) of land are farmed by the milpa method (Floyd 1972b).

Secondly, with respect to the change from a forestrydependent to un agriculture-dependent economy, it important to note that the Belize Government has enacted the Aliens Landholding Ordinance of 1973. This legislation is aimed at curbing land speculation by non-Belizeans because most of the largest land owners are non-resident foreigners. The law requires non-Belizeans to develop a portion of the land they purchase according to a specified program before obtaining clear title to plots of more than 4.05 ha(10 acres) in rural areas, or 0.20 ha (1/2 acre) in urban areas. legislation is economic in orientation, in that it is intended to: (1) break up the large landholdings that are held primarily for speculation rather than for development, and (2) encourage greater participation in the agriculture sector by laborers who were formerly employed in the forestry The long-term results will surely bring much presently undeveloped land into agricultural production, but perhaps more importantly from an ecological standpoint, this program will bring greater pressure to bear on the land and the environment.

Of critical importance is whether the land use policy that is eventually implemented is effective, whether long-term agricultural practices adopted by new landowners are rational, and whether such land use policies are enforceable.

The second factor of importance, with respect to land use problems in current agriculture is the very low rural population. This small rural population exerts relatively little pressure to exploit marginal lands. In fact, the low rural population and small labor force has encouraged the introduction of modern labor-saving technology. The government has been actively encouraging foreign immigration into Belize in an effort to provide a larger labor force and a stronger economic base. These attempts have not met with notable success, except for the special case of the Mennonite settlers who have established a large agricultural community in the northwest. For the long-term, the country's low

population will doubtless remain an asset, encouraging the introduction of modern labor-saving technology, reducing pressures to exploit unsuitable agricultural lands, and permitting greater flexibility in national planning and management of natural resources. As the agricultural sector strengthens, significant environmental problems will doubtless emerge. These can be expected to include: soil erosion and infertility; difficulties in water quality regulation, and consequent reduction in water quality; and toxic chemical poisoning resulting from pest control measures. These problems may be the most important ones to affect the long-term economic health of newly independent Belize.

4.1.2 Forestry Management Problems

Well into the 20th century forestry remained an economic mainstay of Belize, but in the past few decades its importance has decreased markedly. Mahogany has been the most important forestry export, followed by cedar wood, rosewood and pine. Selective cutting of these tree species has nearly exhausted supplies in the northern plain where most hardwood cutting has occured. Likewise, few pines of harvestable size remain in the Mountain Pine Ridge which, because of its extensive road system, has the most accessible stands of pine forest in the country. The main cutting for pine at present is in the government's Chiquibul Forest Reserve in the Maya Mountains.

Against this background, it is clear that forestry exploitation cannot continue indefinitely unless some attempts are made to allow the valuable mahogany, pine and other products to regenerate.

Development of a workable and enforceable program of forest management may be the most pressing management concern facing the Belize Forest Service. As noted in Section 3.3.4, a program begun in 1948 has achieved only modest success and suffered a serious setback when in 1961, Hurricane Hattie destroyed over 800 hectares (2,000 acres) of plantations and 1,160 sq km (3,000 sq mi) of forest.

According to La Bastille (1979) Belize has a "fairly wellorganized forestry management program." Efforts in the
Mountain Pine Ridge are probably representative of the degree
of government involvement in many parts of the country where
significant exploitable forest lands remain. In the Mountain
Pine Ridge, fire protection measures were established in the
mid-forties, and between 1948 and 1961 five forest fire
lookout towers were erected, an impressive road-building
program was begun, and two airstrips were constructed. In
1956 a Forest Management Working Plan was drawn up for the
entire Mountain Pine Ridge Porest Reserve and the Chiquibul
Forest Reserve. These management plans were particularly

significant because prior to that time there had been no recognized management plan, and the only form of management was fire protection.

A final forest management problem of some importance is disease control of the Caribbean pine (P. caribaea). Two pathogenic parasites affect this species: the dwarf mistletoe (Arceuthobium globosum), and the cone rust (Cronartium conigenum). The mistletoe attacks trees of all ages, but particularly affects seedlings and saplings. The vigor of the host tree is reduced, the seed crop is adversely affected, and ultimately the tree becomes highly susceptible to insect and fungal attack. Because spread is normally very slow it can be controlled by clear cutting affected areas. The dwarf mistletoe is also an important pathogen in the western United States. A true mistletoe (Psittacanthus) that occurs on pine in Belize is harmless.

The second important pathogen is cone rust, a parasite particularly prevalent at middle elevations (600-750 m) in the Mountain Pine Ridge. Reportedly, the incidence of infection can run as high as 15 to 25 percent, and an average number of infected cones per tree may reach eight percent. The alternate hosts of cone rust are oak species, and control can be effected by removing the oak from pine stands. The seriousness of the disease is well known in the southeastern United States where cone rust regularly destroys up to 20 percent of the cone crop of slash pine (P. elliottii).

4.1.3 Pollution and Agricultural Pesticides

No information was available to the author on the extent (if any) of poisoning or pollution due to the use of toxic chemicals in agriculture. Areas that should be monitored are the middle and upper Stann Creek Valley where there are extensive citrus groves, primarily in large estates, and in the Cayo District where lesser amounts of citrus are grown. Data on the extent of chemical pest control used in production of the main food crops—maize, beans, and rice—, were similarly unavailable for this report. Cotton, which traditionally requires massive infusions of chemical control, and has been linked to serious environmental and human health problems in Central America (e.g., in Guatemala), is not an important cash crop in Belize.

4.1.4 National Land Use Policy

Two significant and remarkably bold land use policies have been implemented in Belize. The first was a Rural Land Utilization Tax, introduced in 1966. This tax, aimed at encouraging rural land development, placed a levy on private holdings of woodland or forest (but not pine ridge or savanna) of 40.5 ha (100 acres) or larger. Further, the tax

rate increases progressively over both space and time. For example, land within two kilometers of a passable road is taxed at a higher rate than land at a greater distance from And, for each year that the land remains the road. undeveloped the tax rate per acre increases. If a landowner to undertake the regional unwilling or unable developments, his estate may be sold on the open market, or may ultimately revert to the government which acts as an agent for the property (Floyd 1972b). No information on the success of this bold legislation is available to this report. The hope is to bring more medium-sized land holdings into productivity and thereby, ultimately to boost the nation's economic growth.

The second important land use legislation is the Aliens Landholding Ordinance of 1973 (See 4.4.1, above). This ordinance was intended to reduce land speculation by foreign investors, and in turn prevent speculation from driving the price of land beyond the means of residents engaged in agricultural activities. The ordinance requires non-Belizeans to complete a development program on land they purchase before obtaining clear title to plots of more than 4.05 ha (10 acres) in rural areas or half an acre in urban areas. The success of this legislation, to date, is not known.

Long-term policies of the Forest Service appear to be similar to those originally established in 1954. As stated in the 1972 Annual Report of the Belize Forest Department (1972), the policy:

... makes provision for the reservation of forest land in perpetuity to conserve water, prevent soil erosion, and to insure a continuous supply of timber on National and private land. In addition it recognizes the need to maintain the forest law, increase the value of timber and other forest produce growing on forest land, expand forest industries and maintain an adequate number of trained technical and professional nationals.

4.2 Urban and Rural Development Problems 19/

4.2.1 Resettlement

The town site of Belize City has a number of serious shortcomings. Originally a loading point for logwood and

^{19/} Sources: Dobson. 1973. Evans. 1973. U.S. AID. 1979.

mahogany at the mouth of the Belize River, the town is now a bustling metropolitan center of nearly 50,000 people. Unfortunately, the town is built over a series of sand dunes and swampland less than 60 cm (2 ft) above sea level. As a result, the town is faced with problems of protection from hurricanes and flooding, sewage disposal, lack of drinking water, and even scarcity of building stones. When Hurricane Hattie struck Belize City in 1961, over 260 persons lost their lives, approximately three-quarters of the houses were destroyed, and the town was inundated to depths of between 1.5 m (5 ft) and 4.5 m (15 ft) for several days. In 1962, following the hurricane, plans were made to move government offices to a new resettlement site much further inland. Construction on the first stages of the new capital site, Belmopan, was completed in 1970. The first stage included government offices, a small hospital, and about 700 houses. Construction costs of these buildings were paid by the British Colonial Development and Welfare Fund. Ultimately Belmopan may have 30,000 inhabitants or more by 1990, but many people have been reluctant to leave Belize City. Consequently, the various environmental and health-related problems that have plagued Belize City still remain, and appear to have few financially viable solutions.

4.2.2 Immigration

Government planners, managers of commercial enterprises, foreign investors, and educators have long argued that a large-scale influx of immigrants would greatly benefit the economy of Belize. In the context of a labor-intensive economy that relies primarily upon agriculture, forestry, and fishing, these observers argue that more people are needed to develop the economy. Some reports have suggested that a population twice the present size would be necessary to provide the economic work force to meet the social, technical, and financial commitments of an independent country (Floyd 1972b).

Conversely, it is argued that large-scale immigration might disrupt established political parties, and that the process of assimilation could cause serious social and economic problems. Immigrants are most likely to come from Caribbean Commonwealth countries but most of these immigrants would likely have few technical skills, little education, no capital, and would place an even greater burden on the Belizean economy.

Efforts to attract immigrants have not achieved measurable success. In fact, with the notable exception of the Mennonite settlement in the western region, Belize has had little success in attracting skilled or unskilled immigrants. It is likely that efforts to significantly increase the labor force will be unsuccessful unless there is clear evidence of a strengthening economy.

Literature Ciced

- Bartlett, H.H. 1935. A Method of Procedure for Field Work in Tropical American Phytogeography Based upon a Botanical Reconnaissance in Parts of British Honduras and the Peten Forest of Guatemala. Washington, Carnegic Tast. Publ. 461:1-25.
- Bateson, J.H. and I.H.S. Hall. 1971. Revised geologic nomenclature for pre-Cretaceous rocks of British Honduras. Map in R. Weyl, Geology of Central America (1980). Gebrüder Borntraeger, Berlin. p. 91.
- Beard, J.S. 1944. Climax vegetation in tropical America. Ecology 25:127-158.
- _____. 1953. The savanna vegetation of northern tropical America. Ecol. Monographs 23:149-215.
- Belize Forest Service. 1972. Annual Report of the Forest Department for the Years 1968-1971. Belize: Government Printer.
- British Honduras Forest Department. 1946. Notes on forty-two secondary hardwood timbers of British Honduras. Bull. For. Dep. Br. Hond. No. 1. 116 pp.
- Charter, C.G. 1941. A Reconnaissance Survey of the Soils of British Honduras. Trinidad, Government Printer.
- Collar, J.D. and G.H. Collar, Jr. 1972. Belize, the Country and People, Tourism and Investment. Salas Offset, Durango, Dgo. Mexico. 52 pp.
- Directorate of Overseas Survey (DOS). 1958. British Honduras Natural Vegetation Map. Sheet 1 and 2. 1:250,000, Long Acre, London: Edward Stanford Ltd., 12/14.
- 1958. British Honduras Provisional Soil Map. Sheet 1 and 2. 1:250,000, Long Acre, London: Edward Stanford Ltd., 12/14.
- Dixon, C.G. 1955. Geology of Southern British Honduras with notes on adjacent areas. Map in R. Weyl, Geology of Central America (1980). Gebruder Borntraeger, Berlin. p. 87.
- Dobson, N. 1973. A History of Belize. Longman Caribbean Ltd., Trinidad and Jamaica. 362 pp.
- Evans, F.C. 1973. The West Indies. Cambridge, Massachusetts: Cambridge University Press. 123 pp.
- Floyd, B. 1972a. Belize (British Honduras). Focus by the Amer. Geogr. Soc. 23(2)1-8.
- Using Land Resources. Focus by the Amer. Geogr. Soc. 23(3):1-8.

- Food and Agriculture Organization of the United Nations (FAO) United Nations Educational, Scientific and Cultural Organization (UNESCO). 1975. Soil Map of the World. 1:5,000,000. Vol. III Mexico and Central America. Paris, France: UNESCO.
- ----. 1976. Production Yearbook, Vol. 30. Geneva, Switzerland: FAO.
- Frith, A.C. 1963. History of Forest in British Honduras. Internal. Rep. For. Dep. Br. Hond.
- Hall, I.H.S. and J.H. Bateson. 1972. Late Paleozoic lavas in Maya Mts., British Honduras, and their possible regional significance. Map in R. Weyl, Geology of Central America (1980). Gebruder Borntraeger, Berlin. p. 87.
- Hershkovitz, P. 1951. Mammals from British Honduras, Mexico, Jamaica, and Haiti. Fieldiana: Zoology 31: 547-569.
- Holdridge, L.R. 1967. Life Zone Ecology. Trop. Sci. Center, San Jose, Costa Rica.
- Hubbs, C.L. 1935. Fresh-Water Fishes Collected in British Honduras and Guatemala. Univ. of Michigan Mus. Zool. Misc. Publ. No. 28. Ann Arbor, Michigan. 22 pp.
- Hunt, D.R. 1962. Some notes on the pines of British Honduras. Emp. For. Rev. 41:134-145.
- ---- 1970. Some observations on the pine savannas of British Honduras. Internal Rep. R. Bot. Gdns., Kew.
- International Union for the Conservation of Nature and Natural Resources (IUCN). 1969. Red Data Book, Vol. 4: Pisces. Morges, Switzerland: IUCN.
- ---- 1975. Red Data Book, Vol. 3: Amphibia and Reptilia. Morges, Switzerland: IUCN.
- ---- 1978. Red Data Book, Vol. 1: Mammalia. Morges, Switzerland: IUCN.
- ----. 1979. Red Data Book, Vol. 2: Aves. Morges, Switzerland: IUCN.
- ---- n.d. Commission on National Parks and Protected Areas "World Directory of National Parks and Other Protected Areas." Country Information Sheet: Belize.
- Johnson, M.S. and D.R. Chaffey. 1973. A Forest Inventory of Part of the Mountain Pine Ridge, Belize. Land Resource Study No. 13. Land Res. Div., Surbiton, U.K.
- Kesler, S.E., C.F. Kienle and J.H. Bateson. 1974. Tectonic Significance of Intrusive Rocks in the Maya Mountains, British Honduras. Map in R. Weyl, Geology of Central America (1980). Gebruder Borntraeger, Berlin. p. 87.

- Kirkpatrick, R.D. and A.M. Cartwright. 1975. List of mammals known to occur in Belize. Biotropica 7:136-140.
- La Bastille, A. 1978. Facets of Wildland Conservation in Middle America, murrialba, Costa Rica: Wildlands and Watershed Unit, Natural Renewable Resources Program, Centro Agronomica Tropical de Investigacion y Ensenanza.
- ----. 1979. Facets of wildland conservation in Central America. Parks 4(3):1-6.
- Laurie, E.M.P. 1953. Rodents from British Honduras, Mexico, Trinidad, Haiti, and Jamaica collected by Mr. I.T. Sanderson. Ann. and Mag. Nat. Hist. 6:382-394.
- Leeden, F. van der. 1975. Water Resources of the World. Port Washington, New York: Water Information Center. 568 pp.
- Lundell, C.L. 1940. The 1936 Michigan-Carnegie Botanical Expedition to British Honduras. Carnegie Inst. Washington Publ. 522:1-57.
- ----. 1942. The vegetation and natural resources of British Honduras. Chronica Botanica 7(4):169-171.
- Miller, R.R. 1966. Geographical distribution of Central American freshwater fish. Copeia 4:773-802.
- Murie, A. 1935. Mammals from Guatemala and British Honduras. Misc. Pub. Mus. Zool., Univ. Michigan, No. 26, 30 pp.
- Neill, W. and R. Allen. 1959a. Additions to the British Honduras herpetofaunal list. Herpetologica 15:235-240.
- Honduras. Ross Allen's Inst. Publ. No. 2. Silver Springs, Fla.
- ----. 1960. Noteworthy snake from British Honduras. Herpetologica 16:145-162.
- ----. 1961a. Colubrid snakes (Tantilla, Thamnophis, Tropidodipsas) from British Honduras and near-by areas. Herpetologica 17:90-98.
- ----. 1961b. Further studies on the herpetology of British Honduras. Herpetologica 17:37-52.
- ----. 1962. Reptiles of the Cambridge expedition to British Honduras, 1959-1960. Respetologica 18:79-91.
- Russell, S.W. 1964. A Distributional Study of the Birds of British Honduras. Ornithol. Monogr. No. 1. Amer. Ornithol. Union.
- Schmidt, K.P. 1931. The amphibians and reptiles of British Honduras. Field Mus. Nat. Hist. Zool. Ser. 22:475-510.

- Shane, D.R. 1978. A Latin American Dilemma: Current Efforts to Develop the Tropical Forest Areas of Thirteen Latin American Nations. Mus. Nat. Sci., Natl. Mus. of Canada. 82 pp.
- Shank, P.J. 1948. Forest resources of Honduras. Proc. Inter. Am. Conf. Conserv. Renewable Resources, 559-563.
- Standley, P.C. and S.J. Record. 1936. The forests and flora of British Honduras. Chicago. Field Mus. Nat. Hist., Bot. Ser. 12(350). 432 pp.
- U.S. AID. 1979. Countries of the Caribbean Community: A Regional Profile. U.S. AID. Office of Foreign Disaster Assistance. Washington, D.C.
- U.S. Department of Commerce. 1980. World Population Statistics in Brief: 1979. Washington, D.C.: U.S. Government Printing Office.
- U.S. Department of the Interior. Fish and Wildlife Service. 1980. List of endangered and threatened wildlife and plants. Federal Register 45(99):33768-33781. (Tues, 20 May 1980, Part II.)
- U.S. Department of State. 1972. Background Notes: British Honduras. Washington, D.C.: U.S. Government Printing Office.
- ----. 1980. Background Notes: Belize. Washington, D.C.: U.S. Government Printing Office.
- West, R.C. and J.P. Augelli. 1976. Middle America. Its Land and Peoples. Englewood Cliffs, New Jersey: Prentice Hall, Inc. 494 pp.
- Weyl, R. 1980. Geology of Central America. 2nd ed. Berlin: Gebruder Borntraeger. 371 pp.
- Wilk, R.R. 1981. Agriculture, Ecology and Domestic Organization among the Kekchi Maya. Ph.D. Dissertation, University of Arizona, Tucson. 562 pp.
- World Oil. 1977. Central America/West Indies: Belize. Vol. 185(3):75, Aug. 15, 1977. Gulf Publ. Comp.
- Wright, A.C.S. 1962. Soils of ancient land surfaces of British Honduras. NZ Soil News 4:90-102.

Appendix I

U.S. AID Programs to Belize

24 Mar 1981

COUNTRY/BURFAU PROJECT BURBER

OTHER WEST INDIRS-EASTERN CARIBBEAN REG.

538000700

PROJECT TITLE FOUR CHOP PRODUCTION (CARDI)

PROJECT SUMMARY

MOST CARICON STATES DO NOT HAVE RANPOWER, RESOURCES, OR INSTITUTIONS TO ADDRESS AGRICULTURAL DEVELOPMENT PROBLEMS, INCLUDING THOSE OF SHALL PARMER FOOD PRODUCERS. THIS PROJECT PROVIDES BEGIONAL COMMON SERVICE, WITH EMPHASIS ON LDCS, FOR RESEARCH AND EXTENSION, DEMONSTRATION AND TRAINING. AID GRANT FUNDING PROVIDED TO CARDI WILL BE USED FOR ESTABLISHMENT OF OPERATIONAL/DEMONSTRATION CENTERS IN BELIZE, ST. KITTS, AND ST. LUCIA FOR CONDUCTING ADAPTIVE RESEARCH AND RELATED PROMOTIONAL/EXTENSION/TRAINING ACTIVITIES IN SELECTED FOOD CROPS. PUNDS WILL BE USED FOR COMMODITIES, STAFF SALARIES, AND OPERATION COSTS OF THESE CENTERS. CARDI FUNDS WILL SUPPORT COSTS OF DOCUMENTATION/INFO CENTER OR ST AUGUSTINE CAMPUS OF URI.

COUNTRY/BURFAU PROJECT NUMBER PROJECT TITLE PROJECT SUMMARY REG OFFICE CEN ANER & PANANA-BOCAP 596001202

DEVELOPMENT INSTITUTIONS HIGHER EDUC

GRANT AND TECHNICAL ASSISTANCE PROVIDED TO THE PEDERATION OF FRIVATE UNIVERSITIES OF CENTRAL ABERICA (PUPAC) TO INCLEMENT A REGIONAL, INTEGRATED, HIGHER EDUCATION SISTEM OF CURRICULA AND ADMINISTRATIVE REFORMS DESIGNED TO IMPROVE PRIVATE, POST-SECONDARY EDUCATION. AS A REGIONAL ORGANIZATION, PUPAC CONSISTS OF 5 UNIVERSITIES PROB GUATEMALA, EL SALVADOR, BICARAGUA, PARAMA AND BELIZE. SPROJECT WILL ESTABLISH AND SUPPORT THE OPERATION OF PUPAC'S GENERAL SECRETARIAT IN GUATERALA CITY, THE SECRETARIES WILL SERVE AS THE BECHANISH POR THE INTEGRATION OF REGIONAL, PRIVATE, HIGHER EDUCATION AND WILL PUBLISH & COMMON REGIONAL CATALOGUE, STATISTICAL BULLETINS AND QUARTERLY NEWS BULLETIES, CONDUCT EVALUATIONS OF THE ERGIOS'S SYSTEM OF PRIVATE, HIGHER EDUCATION AND COORDINATE THE CONTINUING PROCESS OF UPGRADING CURRICULUM AND ADMINISTRATIVE TECHNIQUES OF THE REGION'S POST-SECONDARY EDUC INSTITUTIONS. THE SECRETARIAT WILL ALSO DESIGN COMPREHENSIVE YEARLY WORK PLANS FOR ITS MEMBERS AND ATTEMPT TO ACHIEVE 100% MEMBER PINANCING FOR ITS PROGRAMS. SPUPAC'S PROGRAMS WILL BE DESIGNED TO: 1. REGIONALLY INTEGRATE THE EBUCATION SYSTEM; 2.TRAIS ACADEMIC PERSONNEL AND ADMINISTRATORS IN CURRICULA AND ADMINISTRATIVE REPORT TECHNIQUES; 3. DEVELOP SPECIALIZED REGIONAL SCHOOLS INSUCH DISCIPLINES AS SANITARY ENGINEERING, VETERINARY MEDICINE AND AGRICULTURAL SCIENCES TO TRAIN MANPOWER FOR CURRENT AND PUTURE DEVELOPMENT BEEDS: 4. INFROVE BETHODS OF STUDENT TRANSPERS BETWEEN SCHOOLS; 5. INTEGRATE ADDITIONAL PRIVATE UNIVERSITIES AND INSTITUTIONS OF HIGHER LEARNING INTO PUPAC; 6. UPGRADE MEMBER SCHOOLS LIBRARIES; 7. PROVIDE A COMMON CURRICULUM FOR PIRST 2 YEARS OF UNDERGRADUATE STUDE. GPROP OF 10/9/70 IMPLEMENTS A SERIES OF SEMINARS OF FUPAC MEMBERS AND OUTSIDE EXPERTS AND SPONSORS A REGIONAL FOOD HARKETING INSTITUTE TO MEET SPECIFIC REGIONAL MANPOWER MEEDS AND TO SERVE AS A MODEL POR COORDINATING SPECIALIZED EDUCATION PROGRAMS IN PUPAC BEGION. SPROAG 6/19/74 EXTENDED PINAL CONTRIBUTION DATE TO 9/31/74. SPROJECT'S PRIMARY PENEFICIARIES ARE THOSE BRING TRAINED UNDER PUPAC'S REGIONAL PROGRAMS. SECONDARY BENEFICIARIES WILL BE THE REGIONAL CITIZENRY SERVED BY THE TRAINED EXPERTS.

COUNTRY/BUREAU PROJECT NUMBER PROJECT TITLE

PROJECT SUMMARY

REG OPPICE CEN AMER & PANAMA-ROCAP

5960 10 000

HUMAN RESOURCES DEVELOP

AGRANT FOR PARTICIPANT TRAINING IN US AND CONTRACT TECHNICAL ASSISTANCE TO INCREASE SUPPLY OF CIVIL SERVANTS AND VOCATIONAL WORKERS IN BRITISH HONDURAS (BH) . TO IMPROVE GOVERNMENT DEVELOPMENT PLANNING AND ADMINISTRATION. MIDDLE- AND UPPER-LEVEL CIVIL SERVANTS WILL BE TRAINED IN THE US IN THE AREAS OF AGRICULTURE, ECONOMICS, INDUSTRIAL DEVELOPMENT, AND CIVIL ADMINISTRATION. TRAINING WILL BE NON-DEGREE, LASTING LESS THAN 12 MONTHS. 20-30 PARTICIPANTS WILL BE TRAINED PER TEAR. ROCAP (REGIONAL OPPICE-CENTRAL AMERICA AND PANAMA) WILL ASSIST BE IN IMPHOVING ITS TRAINER SELECTION AND POLLOW-UP PROCEDURES. AVOCATIONAL SKILLS SUCH AS MASONEY, CAPPENTRY, FLECTRICITY, AND PLUMBING WILL BE IMPROVED BY ASSISTING THE NEWLY ESTABLISHED BELIZE VOCATIONAL INSTITUTE. USAID WILL PROVIDE CONTRACT INSTRUCTORS TO THE INSTITUTE - BOTH TO TEACH AND TO IMPROVE THE TEACHING SKILLS OF THE PRESENT STAFF. A BEVOLVING LOAN PUND WILL BE ESTABLISHED TO PROVIDE 80-120 ADULT VOCATIONAL STUDENTS WITH A SMALL WEEKLY ALLOWANCE DURING THE 3-4 MONTH TRAINING PROGRAMS. OTHE BH GOVERNMENT WILL MANAGE THE TRAINING PROGRAMS. CANADA AND THE UK WILL SUPPORT UNDERGRADUATE PARTICIPANT TRAINING FOR CIVIL EMPLOYEES AT THE UNIVERSITY OF THE REST INDIES AS WELL AS GRADUATE TRAINING IN CANADA AND THE UK. PPROP 9/7/72 PROVIDES FOR THE ESTABLISHMENT OF AN INVESTMENT PROMOTION CENTER TO HELP STIMULATE FOREIGN AND DOMESTIC INVESTMENT IN BH. THOMAS H. MINER AND ASSOCIATES WILL BE CONTRACTED TO WRITE PRE-INVESTMENT FEASIBILITY STUDIES AND PROMOTIONAL PROCHURES. BIBER & ASSOC WILL ALSO DEVELOP TRAINING MATERIALS IN INVESTMENT PROMOTION AND HELP TRAIN THE TWO GOVERNMENT EMPLOYEES HEADING OF THE CENTER. SPROP ALSO PROVIDES FOR LIBITED ASSISTANCE TO PRIVATE ORGANIZATIONS. FOR EXAMPLE, ONE BONTH OF TIMPORARY DUTY ASSISTANCE RIGHT OF PROVIDED BY A USDA INPERT TO TRAIN MEAT GRADERS FOR THE BELIZE BEAT PACKIEG COMPANY, SUCH ASSISTANCE WOULD NOT EXCLLU \$2,000 FOR A SINGLE ACTIVITY. THE VOCATIONAL TRAINING ACTIVITIES ARE

ŭ

COUNTRY/BUREAU PROJECT NUMBER PROJECT TITLE

PROJECT SUMBLRY

HEG OFFICE CEN AMEN & PANAMA-HOCAP 5960 10 00 3

BURN RESOURCES DEVELOPMENT

JBKITISH HONDURAS (BELISE) PROVIDED WITH GRANT, TECHNICAL ADVISORY ASSISTANCE, ON-JOB AND U.S. PARTICIPANT THAIRING TO STRENGTHEN INVESTMENT PROMOTION SKILLS AND ESTABLISH PERMANENT ADMINISTRATIVE STRUCTURE WITHIN GOVT TO IDENTIFY AND PROMOTE PRIVATE INVESTMENT OPPORTUNITIES. U.S. TECHNICAL ADVISORS WILL COLLABORATE WITH MINISTER OF TRADE AND INDUSTRY IN ORGANIZATION AND STAPPING OF INVESTMENT PROMOTION CENTER. INVESTMENT PROMOTION OPPICER. ADBIBISTRATIVE ASSISTANT AND OTHER APPROPRIATE OPPICERS WITHIN HIMISTRY WILL BE TRAINED. MCKNTER S WORK WILL CONCLES IDENTIFICATION AND PROMOTION OF SPECIFIC INDUSTRIAL OPPORTUBITIES. CENTER WILL CONDUCT 6-8 WEEK SURVEY TO DETERMINE INVESTMENT PRIORITIES, POTENTIAL AND GENERAL INVESTMENT CLIMATE, PRE-INVESTMENT STUDIES OF OPP-SHORE INDUSTRY. TOURISM, LIVESTOCK PRODUCTION AND MECHANIZED PIELD CHOPS WILL ALSO BE HADE. PROMOTIONAL BROCHUMES AND INVESTMENT GUIDE WILL BE PREPARED. POLLOWING PHELIMINARY STUDIES. THERE WILL BE AGREESIVE SEEKING-OUT OF HEW INVESTORS IN WHICH CERTER WILL COOPERATE WITH SUCH GROUPS AS DEVELOPMENT PINANCE CORPORATION, BELIZE AND MICHIGAN PARTNESS OF ALLIANCE. CHAMBERS OF CORNERCE AND LOCAL BANKS, U.S. AND CANADIAN INVESTMENTS WILL BE ENCOURAGED. INVESTMENT PROJECTS WILL BE PULLY DEVELOPED AND PRESENTED IN PORMAT ACCEPTABLE TO POTENTIAL INVESTORS. CENTER WILL PREPARE 3-5 YR RECRUITMENT PLAS. SUSAID PUNDING WILL BE CHARMELED THROUGH ROCAP. HONDURAS WILL PROVIDSTAFF SERVICES, OPPICE SPACE AND LONG-TERS MAINTENANCE, OF I HARY BENEFICIARIES ARE HONDURAN CIVIL SERVANTS WHO RECLIVE TRAINING. SECONDARY BENEFICIABLES INCLUDE JOB-HOLDERS BLOUTING PROM NEW INVESTMENTS. UNDP ALSO PROVIDED TECHNICAL ADVISORS.

COUNTRY/BUREAU PROJECT NUMBER PROJECT TITLE PROJECT SUMMARY OTHER WEST INDIES-EASTERN CARIBBEAN REG.

538002200

CARTHREAN REGIONAL NUTBERTION (CPNI)

PROJECT SUBBLEY GGRANT AND TECHNICAL ASSISTANCE (TA) PROVIDED TO THE CARIBBEAN REGIONAL NUTRITION INSTITUTE (CFN1) TO IMPROVE THE CAPABILITY OF ENGLISH-SPEAKING CARIBBEAN COUNTRIES IN DESIGNING NATIONAL FOOD AND MUTRITION PROGRAMS. THEREBY INCHEASING POOD AVAILABILITY AND NUTRIENT INTAKE AT THE HOUSEHOLD LEVEL. SPROJECT COMPONENTS INCLUDE: 1. EXPANDING THE TYPE AND LEVEL OFTECHNICAL COOPERATION (ADVISORY SERVICES) ALBEADY BRING PROVIDED TO COUNTRIES IN THE DEVEL OF FOOD AND MUTH POLICIES. 2 HEOADENING THE SCOPE AND INCREASING THE NUMBER OF TECH GROUPERSTINGS AND TRMG COURSES (BOTH IN-SERVICE AND INTENSIVE) WHICH CYMI HAS CONDUCTED IN THE PAST: IN PARTICULAR. THE GRANTWILL ENABLE CPHI TO UNDERTAKE THE 2ND STAGE OF THE THM PROGRIN THEIR OVERALL STRATEGY TO TRAIN MIDDLE-LEVEL PERSONNEL (EXECUTIVE BATHER THAN POLICY) TO IMPLEMENT POLICIES AND PROGRAMS. 3. DETERMINING THE NAMPHE AND TRUG MEEDS OF THE REGION POR MIDDLE-LEVEL PERSONNEL IN COOD AND NUTRITION. 4. EXPANDING THE PRODUCTION OF PRINTED AND ANDIO-VISUAL MATERIALS FOR USE IN THE REGION TO RESPOND TO THE INCREASED DENAMD FOR SUCH BATERIALS IN ALL TERRITORIES. . BENEFICIARIES WILL BE THE HOUSEHOLDS IN CARIBBEAU COUNTRIES SERVED BY CPNI WHICH ARE: ANTIGUA. BARBADOS, BELIZE, BRITISH WIRGIN ISLANDS, CAYMAN IS, DOMINICA, GRENADA, GUYANA, JAMAICA, MONSERRAT, ST. KITTS-MEVIS-ANGUILLA, ST. LUCIA, ST. VINCENT, SURIMAN, TRINIDAD AND TODAGO, TURKS AND CAICOS ISLANDS. SECONDABILY, CPNI WILL BE BENEFITTED BY A STHENGTHENED CAPABILITY. SOTHER DONORS TO PROJ (CPNI) INCLUDE POOD AND AGE ORGANIZ (PAO). WILLIAMS-WATERMAN PROGRAM OF THE RESEARCH CORP. UNIT JP WEST INDIES. AND THE GOVTS OF JAMAICA. TRINIDAD AND TOBAGO. DOMONS WHO HAVE CONTRIBUTED OVER THE YEARS INCLUDE UNICEP (1972 TO PRESENT). ROCKEFELLER PDB (1970-73), PRELDOM PHON HUNGER (1971-74), AND THE FORD FOR (1974 TO PRESENT). AUSAID PROVIDES PERSONNEL (SALAHIES PLUS TRAVEL), SHORT-TERM CONSULTANTS, THIG, LDUC NATERIALS, PROGRAM SUPPORTS COSTS, INPL/CONTGRCY. HOST COUNTRY PROVIDES PRESONNEL ISALARIES PLUS TRAVELL. INPL/CONTINCY, OTHER DONORS PROVIDE PERSONNEL AND TRAINING.

COUNTRY/BUREAU
PROJECT NUMBER
PROJECT TITLE

OTHER WEST INDIES-EASTERN CARIBBEAN REG.

538001000

REGIONAL AGRI-BUSINESS DEVELOPMENT

PROJECT SUMMARY

GRANT & LOAN ARE PROVIDED TO THE CARIBBEAN DEVELOPMENT BANK (CDb) TO ESTABLISH AN AGRIBUSINESS DEVELOPMENT FUND
WHICH WILL PROVIDE LOANS & EQUITY INVESTMENTS TO AGRIBUSINESS & OTHER LABOR INTENSIVE ENTERPRISES IN THE CARIBBEAN
REGION. THE CDB WILL HAVE PRIMARY RESPONSIBILITY FOR OVERALL PROJ ADMIN & COORDINATION. THE CDB WILL SELECT THE
RECIPIENT ENTERPRISEON THE BASIS OF THEIR POTENTIAL BENEFIT TO SHALL FARNERS & RUBAL POOR OF THE BABADOS AND
OTHER IDC S IN THE CARIBBEAN REGION—ANTIGUA, BELIZE, DOMENICA, GRENADA, MONTSERRAT, ST KITTS/NEVIS/ANGUILLA, ST LUCIA &
ST VINCEHT. THREE TYPES OF ENTERPRISES WILL BE ELIGIBLE UNDER THE PROGRAM: 1) THOSE THAT BUPAND AND/OR STABLIZE
THE MARKET FOR SHALL PARMER PRODUCTION; 2) THOSE THAT REDUCE THE COST OF SHALL PARMER PRODUCTION; AND 3) THOSE WAICH
INCHEASE EMPLOYMENT FOR BURAL MORKERS. FOOD PROCESSING ENTERPRISES ARE EXPECTED TO ACCOUNT FOR THE HAJORITY OF

2,

INVESTMENTS, OTHER POSSIBILITIES INCLUDE FERTILIZER MIXING ENTERPHISES & MANUFACTURING OF PARM IMPLEMENTS. \$TO COMPLEMENT ITS AGRIBUSINESS PEND, THE CDB WILL FINANCE ADAPTIVE RESERCH TO DEVELOP AGRIBUSINESS TECHNOLOGIES APPROPRIATE TO THE RECION'S RESOURCE BASE & MARKETS, RESEARCH SUB-GRANTS WILL INVOLVE PACKAGING TECHNOLOGY, CROP SYSTS, PROCESSING EQUIP, MULTI-PURPOSE PROCESSING FACILITIES & GROWER-PROCESSOR CONTRACTS. THE MAJOR INSTITUTIONS WITH WHICH COB WILL CONTRACT FOR RESEARCH & TECH ASSIST INCLUDE THE CARIBBEAN RESEARCH INSTITUTE, CARIBBEAN AGR RESEARCH & DEVEL INSTITUTE, THE UNIV OF THE WEST INDIES, PRODUCE CHEMIST LARS (ONE IN EACH LDC), JAMAICA MATL SCIENTIFIC RESEARCH COUNCIL, REGIONAL PROPESSIONAL ASSOC'S OF INDUS & CONNERCE AND THE JAMAICA INDUS DEVEL CO. (TECH ASSIST WILL BY FINANCED THROUGH THE AGRIBUSINESS DEVEL FUND & THE GRANT WILL COVER ALL RESEARCH ACTIVITIES). IN ORDER TO BE FUNDED, THE RESULTING TECHNOLOGIES MUST HAVE DIRECT UTILITY IN THE AGRIBUSINESS DEVEL PROG & MUST BE OF USE TO MORE THAT I AGRIBUSINESS PACIFITIE. IN ADDITION, ALL BASIC RESCH MUST ALREADI BE COMPLETED. RESECH PROJS WILL RORMALLY BE FORMULATED BY THE COB. ALSO, CDB RAY PINANCE PROPOSALS FROM BERCH TESTITUTIONS, ENTREPRENEURS AND OTHER SOURCES.

COUNTRY/BUREAU PROJECT NUMBER PROJECT TITLE PROJECT SUBMARY OTHER WEST INDIES-BASTERN CARTEBEAN REG. 538001400

REGIONAL DEVELOPMENT TRAINING

GRANT PROVIDED TO: 1) THE EAST CARIBBEAN COMMOS MARKET (ECCH) SECRETARIAT TO IMPLEMENT A TRAINING PROGRAM POR ALL LEVELS OF PUBLIC SERVICE PERSONNEL FROM MEMBER COUNTRIES (ANTIGUA, DOMINICA, GRENADA, HONTSEREAT, ST KITTS-REVIS, ST LUCIA & ST VINCENT); AND 2) THE CARIBBEAN COMMUNITY (CARLCON) SECRETARIAT TO SUPPORT EXISTING AND HER THAINING PROGRAMS FOR PUBLIC S PRIVATE SECTOR PERSONNEL IN DEVELOPMENT-RELATED OCCUPATIONS FROM ITS MEMBER COUNTRIES (BEC LOUNTRIES PLUS BELIZE, BARBADOS, GUYANA , JAMAICA, AND TRINADAD & TOBACO; SECCH PROG WILL BE DIVIDED INTO SEPARATE PROGS FOR VARIOUS LEVELS & CLASSIFICATIONS OF PERSELL. TOP-LYL HANAGERS WILL BE SENT TO ECCH-AREA INSTITS TO ATTEND A SERIES OF SIX 3-DAY SEMINARS COVERING ORGANIZATIONAL BEHAVIOR & DESIGN, HIGHT OF CHANGE, DEVEL PLANNING & AURIS, COMMUNICATIONS, PRESENT MERT, AND SERVICING OF INTERMATL/INTER-REGIONAL ORGANIZATIONS. THIS SPECIALISTS HILL DIRECT SEMINARS AND ALSO PROVIDE INSTRUCTION IN TRNG HETHODOLOGY TO A CADRE OF PERSURL(2 PROM BACH BCCM GOVT) BHO WILL CONSTITUTE & PERHABERT ECCH TREG DIVISION. THIS DIV WILL BE RESPONSIBLE PORDESIGNING & IMPLEMENTING THESE OTHER PROGS UNDER THE RUCH COMPONENT: II SEMINARS IN HUMAN RESOURCES DEVEL AND ORGHZATHL PLRING & BUDGETING FOR HID-LEL ENGRO; 2) SEMIRARS IN HUM RESORD DEVEL, ORG PLANG 5 BUDGEING, AND OFFICE AGRT FOR JH-LVL BUGRS; AND 3) WORKSHPS & OR-THE-JOB BENT TRME FOR ECCH SECRETARIATPERSNEL. CLERICAL PERSUNL WILL RECEIVE SKILLS THRE AT INSTITS IN THEIR RESPECTIVE COUNTRIES. SHAJOH ELEMENT OF CARICON COMPONENT IS THE PROVISION OF SHRT-TRE, IN-SEVO PARTIC TRNG GRANTS TO PRIMARILI GOVERNMENTAL OFFICIALS. SOME GRANTS WILL BE GIVEN TO PRIVATE-SECTOR PERSONA HHOSE ORGS ARE INVOLVED IN PRIORITY DEVEL PIELDS. THIS TRAG BILL BE PROVIDED AT REGIONAL LASTITS SUCH AS THE UNIV OF THE MEST INDIES (UNI) WHENEFEE POSSIBLE. A LIMITED MURBER OF DIPLOMA S CERTIFICATE DEGREE TANG GRANTS WILL BE GIVEN POR STUDY IN PRICRITY AREAS (AGROBORY, AGR ECON, REDICAL TECHNOLOGY, ET AL) AT UNI 6 US UNIVS. REMAINDER OF SUPPORT TO CARLCON FILL BE USED FOR SEMINARS IN ADMIR & HIGHT (FOR SMALL ENTREPREHEURS), EXPORT DEVEL (FOR PRIVATE-SECTOR BUSINESSMEN) AND ADMIN & MGMT (FOR FUB-SCTR MID/UPPR-LYL MGRS) .

COUNTRY/BUREAU PROJECT NUMBER TROJECT TITLE BOJECT SUMMARY

OTHER WEST INDIES-EASTERN CARIBBEAN REG. 538001600

CARIBBLAS INSTITUTIONAL DEVELOPMENT

GRANT IS PROVIDED TO THE CARIBBEAN DEVLENT HANK (CDB), A REGIONAL PINANCE INSTITUTION, TO ASSURE THE CONTINUATION OF ITS ROLE AS A HADDE SOURCE OF TECH ASSISTANCE TO THE ENGLISH-SPEAKING NATIONS OF THE CARIBBEAN. A PERMANENT FUND WILL BE ESTABLISHED TO PROVIDE PINANCING TO INDIVIDUAL GOVTS FOR TECH ADVISORS, TRNG 6 STUDIES IN SUPPORT OF THEIR INSTITUTIONAL GROWTH AND/OR NATL DEVLEANT PROGS. &THE CDB IS COMPOSED OF 18 REGIONAL 6 2 NON-HEGIONAL GOVTS ITS UNITED KINGDOM 6 CANADA). AT LEAST 70% OF ITS FUNDS WILL BE DIRECTED TOWARD THOSE COUNTRIES DESIGNATED AS LOCAS (ANTIGUA, BELIZE, DOMINICA, GRENADA, MONTSERRAT, ST KITTS-NEW S, ANGUILLA, ST LUCIA, ST VINCENT, THE HRITISH VINGIN ISLANDS, CATHAN ISLANDS, ETHE TURKS 8 CAICOS ISLANDS). THE REMAINDER WILL BE ALLOCATED TO MORE DEVELOPED MEMBERS THE BANDAHAS, DARHADOS, JAHAICA, TRINIDAD, TORAGO, GOVANA 5 TO REGIONAL INSTITUTIONS. THE CDE FUND WILL PROVIDE LENDING—AGRI, LIVESTOCK, FISHKRIKS, MARKETING MARKETING RANGE COUNTRING BURNERS CHARACTER FOR THE COUNTRIES OF THE CDE FUND WILL PROVIDE

LENDING-AGRI, LIVESTOCK, PISHERIES, HARKETING, HANDFACTURING, PUNNG, PUBLIC PINANCES, PUBLIC PROGRAMMING D
BEDGETING, HOUSING, HETH & EDUC. NON-PROJECTATED ASSIST WILL BE PROVIDED IN SUCH SPECIALIZED AREAS AS SOILS
PESPERCH, CROP PRODUCTION HANDLING OF PERISHABLES, HARKETING POLICY, LIVESTOCK & FOOD PROCESSING & SHALL-SCALE
MANUFACTURING. ADVISORY STRVICTS WILL INCLUDE BOTH EXPERTISE FOR SPECIFIC PROBLEM AREAS & PERSONNEL TO PILL MEN
STAFF POSITIONS. ATHE COD WILL USE THE FUND TO SET UP SPECIAL COURSES OR REGIONAL SEMINARS AS WELL AS TO PIKANCE
JUNESCHEF TENG PROGS IN PLANG, STATISTICS & ACCOUNTING. ACOB WILL EXPAND ITS OWN TECH EXPERTISE IN FORESET HOME &

EXPLORATION, AGRO-INDUSTRY & SYSTS MGHT. CDB WILL CONTRIBUTE 25% OF THE COSTS. WA TOTAL OF 17 STUDIES WILL BE PINANCED TO DEVELOP A "SHELF" OF PROJS READY FOR IMPLEMENTATION. THESE WILL INCLUDE PRE-INVESTMENT STUDIES, SUNVEYS OF POTENTIAL RECIPIENTS TO DETERMINE PROJ DESIGN SEEDS, PROJ PRASIBILITY STUDIES, PINAL DESIGNS & POST-PROJ EVALUATIONS. GOTHER DONORS, THE UNITED KINGDOM & CANADA WILL PROVIDE MATCHING GRANTS.

COUNTRY / DUREAU PROJECT NUMBER PROJECT TITLE PROJECT SUMMARY OTHER WEST INDIES-EASTERN CANIBBEAN REG. 538002901

CARIBBEAR EDUCATIONAL DEVELOPMENT

GRANT AND TECHNICAL ASSISTANCE ARE PROVIDED TO THE UNIVERSITY OF THE WEST INDIES (UWI) TO IMPROVE PRIMARY EDUCATION IN THE CARIBBEAR. UNI, IN CONJUNCTION WITH THE MINISTRIES OF EDUCATION OF THE VARIOUS PARTICIPATING TERRITORIES, WILL REVISE AND IMPROVE SYLLABI, CURRICULUM UNITS, AND TEACHERS GUIDES IN THREE OF POUR BASIC PRIMARY SCHOOL UNITS--LANGUAGE ARTS, MATHEMATICS, SOCIAL STUDIES, AND SCIENCES. LOW-COST TEACHER AND PUPIL INSTRUCTIONAL AND LEARNING MATERIALS WILL THEN BE DEVELOPED AND TESTED IN FIVE PILOT SCHOOLS IN EACH OF THE PARTICIPATING TENRITORIES OF ARTIGUA, BARBADOS, BRITISH VIRGIN ISLANDS, BELIZE, DOMINICA, GRENADA, MONTSERRAT, ST KITTS/NEWIS/ANGUILLA, ST LUCIA, AND ST VINCENT. HEADTEACHERS, PHINCIPALS, AND SUPERVISORY STAPP WILL BE THAD IN THE USE OF NEW MATERIALS IN REGIONAL, TERRITORIAL, AND LOCAL MORKSHOPS. (80 TERRITORIAL, 48 ADMINISTRATIVE, AND 480 LOCAL WORKSHOPS ARE PLANNED.) THE USAID GEANT PUNDS HILL SUPPORT A CORE UNI PROJECT STAPP CONSISTING OF ONE PHOJECT COORDINATOR AND FIVE PULL-TIME EDUCATION CONSULTANTS. IN ADDITION, 52 MONTHS OF SHORT-TERM ASSISTANCE ARE PLANNED IN SPECIALIZED AREAS OF ADMINISTRATION, CURRICULUM DEVELOPMENT AND IN THE PRODUCTION OF PRIMARY CURRICULUM

COURTRY AUGREAU PROJECT BUMBER PROJECT TITLE O PROJECT SUMMARY OTHER WEST INDIES-EASTERN CARINBEAR REG. 538002902

CARIBBEAN EDUCATIONAL DEVELOPMENT

GRANT AND TECHNICAL ASSISTANCE ARE PROVIDED TO THE CARIBBEAN EXABINATIONS COUNCIL (CEC), A REGIONAL INSTITUTION DEDICATED TO SECONDARY SCHOOL CURRICULUM-BELATED ACTIVITIES, TO IMPROVE THE QUALITY OF SECONDARY EDUCATION IN THE ENGLISH-SPEAKING CARIBBEAK. CXC WILL REVISE AND NODERWIZE SECONDARY SCHOOL STLLABT FOR THE REGION. THE SUBJECTS COVERED BY THE NEW SYLLABI WILL INCLUDE SPANISH, AGRICULTURE SCIENCE, ENGLISH, HATHERATICS, CARIBBRAN HISTORY, GEOGRAPHY, SOCIAL STUDIES, INTEGRATED SCIENCE, OFFICE PROCEDURES, TECHNICAL DRIVING, AND HORE ECONOMICS. FINAL, SECONDARY CERTIFYING EXAMINATIONS WILL ALSO BE BEVISED -- PROVIDING MORE BELEVANT RIABINATIONS IN MORE SUBJECTS TO A LANGER PROPORTION OF THE STUDENT POPULATION. AID PUNDS WILL SUPPORT AN EXTENSIVE SERIES OF MORKSHOPS TO PANILIARIZE SECONDARY TEACHERS AND ADBINISTRATORS WITH THE NEW MATERIALS. (THE TOTAL NUMBER OF TRAINING WORKSHOPS WILL INCLUDE 10 SUBJECT DEVELOPMENT MORESHOPS, 17 SUBJECT REVIEW WORKSHOPS, 2 SCHOOL-BASED ASSESSMENT, 40 TEREITORIAL, 40 EVALUATION TESTING, AND 40 SUBBEGIONAL WORKSHOPS.) CIC WILL SUBCONTRACT WITH THE UNIVERSITY OF THE WEST INDIES, THE UNIVERSITY OF GUYANA, AND PERHAPS OTHER INSTITUTIONS TO CARRY OUT HANY OF THESE TRACKER THAINING ACTIVITIES. PARTICIPATING TERRITORIES WILL INCLUDE ANTIGUA, BARUADOS, BRITISH VIRGIN ISLANDS, BELIZE, DOMINICA, GRENADA, MONTSENBAT, ST KITTS/MEVIS/ANGUILLA, ST LUCIA, ST VINCENT, TURKS, CAICOS, TRINIDAD, AND TORAGO. USAID WILL ALSO PINANCE MATERIALS PRODUCTION, EQUIPMENT, AND TRAINING TO EXPAND THE CXC DATA PROCESSING

COUNTRY / BUREAU PROJECT NUMBER PROJECT TITLE PROJECT SUMMARY

OTHER WEST INDIES-EASTERN CARIBBEAR REG. 538002403

CARIBBEAN EDUCATIONAL DEVELOPMENT

GRANT IS PROVIDED TO THE CARIBBEAN DEVELOPMENT BANK (CDB) TO PINANCE AND MANAGE THE IMPROVEMENT OF PRIMARY SCHOOL PACILITIES IN THE EASTERN CARIBBEAN REGION. THROUGH A SPECIAL FUND TO BE ESTABLISHED BY THE COB, MATCHING GRANTS WILL BE PROVIDED TO EACH PARTICIPATING COUNTRY TO IMPLEMENT PLANS FOR IMPROVED PRIMARY SCHOOL MAINTENANCE. SPECIFICATIONS POR SCHOOL FACILITIES, MAINTENANCE MANUALS, AND A SELF-HELP SYLLABUS ON TECHNIQUES FOR COMMUNITY PARTICIPATION IN SCHOOL CONSTRUCTION AND MAINTENANCE WILL BE PREPARED AND DISTRIBUTED IN ALL THE TERRITORIES. CDB WILL ALSO PINANCE SELECTED ACTIVITIES INVOLVING NEW CONSTRUCTION, EXTENSION, AND REHABILITATION OF PRIMARY SCHOOL PACILITIES. IN ADDITION, COUNTRY-LEVEL WORKSHOPS (PART OF THE PRIMARY CURRICULUM SUBPROJECT 538002901) WILL INCLUDE COMPONENTS ON CONCEPTS AND PRACTICES OF EFFECTIVE SCHOOL HAINTENANCE, AND SELF-HELP TECHNIQUES FOR MINISTRY AND PRIMARY SCHOOL PERSONNEL. PARTICIPATING COUNTRIES WILL INCLUDE ANTIGUA, DOMINICA, GRENADA, MONTSERRAT, ST KITTS/HEVIS, ST LUCIA, AND BELIZE.

Appendix II

Proposed Activity of U.S. National Park Service in Belize Fiscal Year 1981

BEST AVAILABLE DOCUMENT

Country: 36LIIE Subject Area: Environmental Interpretation Planning Project Title: Interpretive Plan-Half Moon Caye Natural Monument Dojectives: -Prepare detailed interpretive plan. -Provide in-service training. Activities: -rield work at monument (2 weeks) -Write up in Selize City (1 week) which should include exhibit plans, draft of text for displays and publications. Financing: Total Cost: Undetermined. Govt. of Belize and Belize Audubon to provide camping equipment, local transportation and food at Monument YPS Cast: Planner salary (3 weeks) YPS Resoonsibility: Interpretive Planner Authority: Engangered Species Act Other Organizations Involved: Government of Belize, Belize Auguson Society, Approximate Dates and Duration: Fall 1981 (3 weeks) YPS Personnel involved or Requested: Interpretive Planning with marine park Comments: Coordinated with CATIE. Team to include participants from Forestry Department, Fisheries Administration, Tourism Board, Audupon Society. Management plan to be prepared by Belize in collaboration with CATIE in March 1981.

Appendix III

List of Mammals

Taxon

MARSUPIALIA — Marsupials
Didelphidae — Opossums
Didelphis marsupialis caucae Allen
Didelphis virginiana yucatanensis Allen
Metachirops opossum pallidus (J. A. Allen)
Marmosa alstoni nicaraguae Thomas
Marmosa robinsoni ruatanica Goldman

Marmosa mexicana mayensis Osgood Caluromys derbianus fervidus (Thomas)

INSECTIVORA — Insectivores
Soricidae — Shrews
Cryptotis parva tropicalis (Merriam)
Crytotis nigrescens mayensis (Merriam)

CHIROPTERA — Bats
Emballonuridae — Sac-winged Bats
Rhynchonycteris naso (Wied-Neuwied)
Saccopteryx bilineata (Temminck)
Peropteryx macrotis macrotis (Wagner)
Centronycteris maximillani centralis Thomas

Balamiopieryx Thomas

Mormoopidae — Leaf-chinned Bats

Pteronotus parnellii mesoamericanus J. D. Smith

Pteronotus davyi Gray

Phyllostomidae — American Leaf-nosed Bats

Tonatia minuta Goodwin

Tonatia sylvicala sylvicala (D'Orbigny)

Trachops cirrhosus coffini Goldman

Glossophaga soricina leachii (Gray)

Carollia brevicanda (Schinz)

Carollia perspicillata (Linnaeus)

Sturnira lilium parvideris Goldman

Uroderma bilobatum molaris (W. B. Davis)

Vampyressa pusilla thyone Thomas
Artibeus jamaicensis yucatanicus J. A. Allen
Artibeus lituratus palmarum J. A. Allen and Chapman
Artibeus phaeotis phaeotis (Miller)
Artibeus watsoni Thomas

Desmodontidae — Vampire Bats
Desmodus rotundus murinus Wagner
Thyropteridae — Disk-winged Bats
Thyroptera tricolor albigula G. M. Allen
Vespertilionidae — Vespertilionid Bats
Myotir keursi pilosatibialis LaVal

Epiesicus surinalis gaumeri (J. A. Allen) Rhogeessa turnida H. Allen

Molossidae — Free-tailed Bats Tadarida laricaudata yucatanica (Miller)

Molossus ater Geoffroy Molossus sinaloae J. A. Allen Molossus molossus ansecus Saussure Common name

Opossum
Opossum
Four-eyed opossum
Alston's opossum
South American mouse-opossum
Mexican mouse-opossum
Wooly opossum

Guatemalan least shrew Yucatan small-eared shrew

Brazilian long-nosed bat Greater white-lined bar Lesser doglike bat Thomas' bat Thomas' sac-winged bat

Parnell's mustache bat

Davy's naked-backed bat

Pygmy round-eared bat D'Orbigny's round-eared bat Fringe-lipped bat Pallas' long-tongued bat Short-tailed bat Seba's short-tailed bat Yellow-shouldered bat Tent-making bat Yellow-eared bat Jamaican fruit-eating bat Big fruit-eating bat Watson's fruit-eating bat

Vampire bat

Spix's disk-winged bat

Myoris Tropical brown bat Little yellow bat

Yucam free-miled bar Red mastiff bar Allen's mastiff bar Little mastiff bar PRIMATES - Monkeys

Cebidae - Howlers and Spider Monkeys

Alouatta pigra Lawrence

Ateles genifroyi Hasselt a d Kuhl

EDENTATA - Anteaters and Armadillos

Myrmetophagidae — Anteaters Myrmecophaga tridactyla centralis Lyon

Tamandua tetradactyla mexicana (Saussure)

Cyclopes didactylus mexicanus Hollister

Das podidae - Armadillos

Dasypus novemcinctus mexicanus Peters

LAGOMORPHA -- Rabbits

Leporidae — Rabbits

Sylvilagus floridanus (Bachman)

(observed by Dora Weyer, AUIE)

Sylvilagus brasiliensis (Linnaeus)

(observed by Dora Weyer, AUIE)

RODENTIA — Rodents

Sciuridae - Squirrels

Sciurus yucatanensis yucatanensis J. A. Allen

Sciurus variegatoides Ogilby Sciurus deppei vivax Nelson

Glaucomys volans (Lit rus)

Geomyidae — Pocker Gophers

Orthogeomys bispidus cayoensis (Burr)

Orthogeomys hispidus yucatanensis (Nelson and Goldman)

Heteromyidae — Heteromyids Heteromyi desmareitianus Gray

Criceridae - New World Rats and Mice

Oryzomys palustris pinicola A. Murie

Oryzomys melanotis Thomas

Oryzomys alfaroi alfaroi (J. A. Allen)

Oryzomys fulvescens mayeniis Goldman

(collected by John C. Brier in 1973)

Tylomys nudicaudus nudicaudus (Peters)

Ototylomys phyllotis phyllotis Merriam Nyctomys sumichrasti decolorus (True)

Otonyctomys hasti Anthony

Reithrodontomys gracilis gracilis J. A. Allen and Chapman

Sigmodon hispidus furvus Bangs

Sigmodon hispidus saturatus V. Bailey Muridae — Old World Rats and Mice

Rattus rattus (Linnaeus)

Rattus norvegicus (Berkenhout)
(observed by Dora Weyer, AUIE)

Mus muscalus Linnaeus

Erethizontidae - New World Porcupines

Coendou mexicanus yucataniae Thomas

Dasyproctidae — Agoutis and Pacas Agouti paca nelsoni Goldman

Agouti paca netsoni Goldman Dasyprocta punctata richinondi Goldman Dasyprocta punctata yucatanica Goldman Black howler monkey Geoffroy's spider monkey

Giant anteater Tamandua

Two-toed anteater

Nine-banded armadillo

Eastern cottontail

Forest rabbit

Yucatan squirrel Variegated squirrel Deppe's squirrel Southern flying squirrel

Belize)

Hispid pocket gopher Hispid pocket gopher

Desmarest's spiny pocket mouse

Coues' rice rat Black-eared rice rat Alfaro's rice rat Pygmy rice rat

Peters' climbing rat Big-eared climbing rat Sumichrast's vesper rat Yucatan vesper rat Slender harvest mouse Hispid cotton rat Hispid cotton rat

Black rat Norway rat

House mixise

Mexican porcupine

Paca Agouri Agouti CARNIVORA - Carnivores

Canidae - Foxes

Urneyon einerenargenteus fraterculus Elliot Procyonidae - Raccoons and Allies

Battariseut tumicheasti campechensis (Nelson and Goldman)

Bassariscus sumuchrasti variabilis (Peters) Procyon lotor shufeldti Nelson and Goldman

Nasua nasua narica (Linnaeus) Nasua nasuo yucatanica J. A. Allen Potos flavus chiriquensie J. A. Allen

Mustelidae - Mustelids

Mustela frenata perda (Merriam) Eira barbara senex (Thomas)

Galictis allamandi canaster Nelson (observed by Dora Weyer, AUIE)

Spilogale putorius yucatanensis Burt

Conepatus semistriatus yucatanicus Goldman

Lontra longicandis annecteus (Major)

Felidae -- Cars

Felis onca goldmani Mearns

Felis concolor mayensis Nelson and Goldman

Felis pardalis pardalis Linnaeus

Felis wiedii yucatanica Nelson and Goldman

Felis yagonaroundi fossata Mearns

Gray fox

Cacomistle Cacomistle Raccoon

Coati Coati Kinkajou

Long-tailed weasel

Tayra Grison

Southern sported skunk Striped hog-nosed skunk Southern river ofter

Jaguar

Mountain lion

Ocelor Margay Jaguarundi

SIRENIA — Manatees

Trichechidae - Manatees

Trichechus manatus manatus Linnaeus

PERISSODACTYLA - Perissoclaciyls

Tapiridae -- Tapirs

Tapirus bairdii (Gill)

ARTIODACTYLA - Arriodactyls Tavassuidae - Peccaries

Dientyles tajacu nelsons (Goldman) Dicorgies tajacu yucatanentis (Merriam) Tayassu pecari ringens Merriam

Cervidae - Cervid

Odocoileus virgimar.us truci (Mertiam) Mazama americana cerasina Hollister Mazama americana temama (Kerr)

Manarce

Baird's tapir

Collared peccary Collared peccary White-lipped peccary

White-tailed deer Red brocker Red brocker

Source: Kirkpatrick and Cartwright. 1975.

Appendix IV

Bibliography

- 1. General and Land Use
- 2. Physical Resources
- 3. Biological Resources
- 4. Health and Urban Environment

Bibliography

1. General and Land Use

- Anonymous. 1967. The sugar industry in Belize or British Honduras. Latin American Report 6(5):6-7.
- Comitas, L. 1968. Caribbeana, 1900-1965: A Topical Bibliography. Seattle and London: University of Washington Press.
- Craig, A.K. 1968. The Role of Logwood in the Settlement of the Western Caribbean. Honda: Department of Geography, Atlantic University.
- Crosbie, A.J. and A.P. Furley. 1967. The new Belize prospects for British Honduras. Scottish Geographical Magazine 83(1):53-63.
- Dozier, C. 1958. Indigenous Tropical Agriculture in Central America: Land Use, Systems, and Problems. National Research Council, Division of Earth Sciences, Foreign Research Program Report No. 3. Washington: National Research Council.
- Elliott, B. 1935. British Honduras future. Saturday Review 159:858.
- Fox, D.J. 1962. Recent work on British Honduras. Geographical Review 52(1):112-117.
- Gaudet, W.G. 1962. Ventures takes a look at the land development and resort projects along the coasts and cays of Belize. Ventures in Latin America 37(8):1-4.
- Gregg, A.R. 1968. British Honduras. 2nd ed. London: Her Majesty's Stationery Office. 158 pp.
- Goodban, J.W.D. 1955. The Cohune Palm in British Honduras. Commodity Series Paper No. 4. Belize.
- Naylor, R.A. 1967. Guatemala: Indian attitudes towards land tenure. J. Inter. Am. Stud. 9:619-639.
- Raymond, N.C. 1968. Land reform and the structure of production in Yucatan. Ethnology 7:461-470.
- Republica de Guatemala. OSS Branch of Research and Analysis. 1943. Natural Resources and Land Use Map, Guatemala. 1:2,000,000. Rome: Food and Agriculture Organization.
- Rocher, M. 1954. Guatemala. Forest Conservation and Stream Plow Control (Conservacion de bosques y la regulación del regimen hidrologico). FAO/EPTA Rep. No. 306.
- Romney, O.M., ed. 1959. Land in British Honduras. Report of the British Honduras Land Use Survey Team. Colon. Res. No. 24.

- Stoddart, D.R. 1969. Post-hurricane changes on the British Honduras reefs and cays: Re-survey of 1965. Atoll Res. Bull. No. 131. (Geogr. Abstr. 71A, abs. 1020).
- Walker, F.L., III. 1969. The Feasibility of Cattle Operations in Belize.
 Owosso, Michigan (Mimeographed). 133 pp.
- White, M. 1968. The Citrus Industry of the Stann Creek Valley, British Honduras. M.A. Thesis, Department of Geography, Michigan State University.
- Wilson, P.N., A.L. Jolly and M.K. Chopin. 1961. Report on Damage by Hurricane Hattie to the Agriculture of British Honduras. Belize. 10 pp.

2. Physical Resources

- Anonymous. 1958. Bandini gets drilling rights in British Honduras. 1958. Oil and Cas Journal 56:105.
- British Hondurus. 1961. Report on the Sugar Cane Soils and Agriculture of the Coroxal Region, British Hondurus. London: Crown Agents.
- Caribbean Commission Central Secretariat. 1950. Soil Science in the Caribbean. A Report of the Soils Conference held in Puerto Rico March 30th to April 8. Port of Spain: Kent House.
- Cockburn, S. 1367. Report on the River Belize. Belize.
- Charter, C.F. 1941. A Recommaissance Survey of the Soils of British Honduras, North of the Central Metamorphic and Igneous Massif with Special Reference to their Utilisation in Agriculture. Belize: Government Printer.
- ---- 1941. The Soils of British Honduras. Port of Spain Government Printer.
- Darcel, F.C. 1951. A Reconnaissance Soil Survey of the Southern Section of the Kendal Estate, Sittee River. Internal Rep. Colon. Dev. Corp.
- Dixon, C.G. 1953. The geology of the Maya Mountains. Internal Rep. Geol. Serv. Br. Hond.
- Government Printer.
- Adjacent Areas. Pelize: Government Printer. (Ref.)
- Halorow, Sir William and Partners. 1952. Report on Water Power and Flood Control of the River Macaw with a Note on Wind Power. London: Sir William Halorow and Partners.
- Hardy, F. 1963. The soils of British Honduras. Internal Rep. Imp. Coll. Trop. Agric. Trin.
- Tech. Bull. Commonw. Bur. Soils. No. 46.
- Hardy, P., H.P. Smart and G. Rodriquez. 1935. Studies in West Indian Soils. 9 Some Soil Types of British Henduras, Central America. Port of Spain: Imperial College of Trepical Agriculture, Trinidad.
- Food and Apriculture Organization of the United Nations (FAO). 1954. Soil erosion survey of Latin America. Fart I: Middle America. J. Soil. Wat. Conserv. 9(10):158-168.
- Fiores, G. 1952. Geology of northern British Honduras. Bull. Am. Assoc. Petrol. Geol. 36:404-413.

- Ower, L.H. 1928. Geology of British Honduras. J. Geol. 36:494-509.
- ----. 1928. Silica lime of British Honduras. Geol. Mag. 65:507-510.
- ----. 1930. Geology of British Honduras. Belize:
- Pendleton, R.L. 1944. General soil conditions in Central America. Proc. Soil Sci. Soc. Am. pp. 403-407.
- Plant Sciences in Latin America, F. Verdoorn, ed. pp. 163-165.
- Romney, D.M. 1962. The fertility of the lowland soils of British Honduras. Emp. J. Exp. Agric. 30:95-107.
- Scott, M.I.R. 1966. Distribution of Clay Minerals on the British Honduras Shelf. Thesis, Rice University, Houston, Texas. 116 pp. (Diss. Abstr. Ser. B. 27:1193.)
- Stoddart, D.R. 1962. Cambridge expedition to British Honduras. Pt. II: Physiographic studies on British Honduras reefs and cays. Geogr. J. 128:161-175.
- U.S. Department of Interior. Bureau of Mines. 1934. Mining Laws of British Honduras. Information Circular No. 6778. Washington: U.S. Government Printing Office.
- ---- 1966 and 1967. Mineral Industry of British Honduras, Costa Rica, El Salvador, Guatemala, Honduras, Nicaragua, and Panama. Washington: U.S. Government Printing Office.
- Vermeer, D.E. 1959. The Cays of British Honduras. Berkeley, California: Office of Naval Research. 127 pp.
- Walker, S.H. 1970. The Belize and Sibun Rivers: Analysis and implications. Unpubl. Misc. Rep. I. and Resour. Div. Dir. Overseas Surv. No. 94.
- Wilson, G.H. 1886. Notes on river surveys. Belize.
- Wright, A.C.S. 1962. Soils of ancient land surfaces of British Honduras. NZ Soil News 4:90-102.

3. Biological Resources

- Bolt, A. 1961. Chicle chewing gum from British Honduras. World Crops 13(2):58-59.
- Bradley, E.P. 1956. Fish in British Honduras. Commodity Series Paper No. 12. Belize: Government Printer. 15 pp.
- British Honduras. Forestry Department. 1956. Forestry in British Honduras: A Statement Prepared for the British Commonwealth Forestry Conference, Australia and New Zealand, 1957. Belize: Government Printer. 18 pp.
- ---- 1947. The Influence of Modern Trends in Timber Utilization on Silvicultural Policy in Etitish Honduras. Paper prepared for the 5th British Empire Forestry Conference of Great Britain, 1947. Belize: Government Printer. 4 pp.
- Craig, A.K. 1966. Geography of Fishing in British Honduras and Adjacent Coastal Waters. Coastal Studies Series No. 14. Baton Rouge, Louisiana: Louisiana State University Press. 143 pp.
- ----. 1968. The Spiny Lobster industry of British Honduras. Scottish Geographical Magazine 84(3):172-178.
- Duncan, K.D. 1966. Some Aspects of the Economic Geography of the Forests of British Honduras. Thesis. Edinburgh: University of Edinburgh.
- Lindo, D.R. 1958. The Utilisation of the Forests of British Honduras. Thesis. New York: University of New York.
- ----. 1983. The effect of hurricanes on the forest of British Honduras. Proc. Com. For. Conf.
- ----. 1964. The Exploration and Exploitation of the Mixed Hardwood Forests of British Honduras. Thesis. Edinburgh: University of Edinburgh.
- Masson, R.K. 1949. Fisheries and fishing methods in British Honduras. Caribbean Commission Monthly Information Bulletin 2(7):181-182.
- Nikles, D.G. 1966. Comparative Variability and Relationship of Caribbean Pine (Pinus caribaea Mor.) and Slash Pine (Pinus elliottii Engelm). Thesis. Raleigh: North Carolina State University.
- Record, S.J. 1925. Preliminary check list of British Honduras woods. Trop. Woods 1:14-16.
- Standley, F.C. and S.J. Record. 1936. The forests and flora of British Honduras. Field Mus. Nat. Hist., Bot. Ser. 12:1-432.
- Stehle, H. 1945. Forest types of the Caribbean. Caribb. Forester 6:273-393.

- Stevenson, D. 1929. Forest types of British Honduras. Stat. Br. Emp. For. Conf. 1925.
- Stillings, F. 1955. Report on Logging Operations and Logging Roads in British Honduras. Washington, D.C.
- Stoddart, D.R. 1965. British Honduras cays and the low wooded island problem. Trans. Inst. Br. Geogr. 36:131-147.
- Story, F., ed. 1928. Mahogany in British Honduras. Emp. For. J. 7:9-10.
- Teeter, J.W. 1966. The Distribution of Recent Marine Ostracodes from British Honduras. Thesis. Houston, Texas: Rice University. 156 pp.

4. Health and Urban Environment

- Firschein, I.L. 1961. Population dynamics of the sickle-cell trait in the Black Caribs of British Honduras. American Journal of Human Genetics 13(2):233-254.
- ---- 1962. Population Dynamics of the Sickle-Cell Trait in the Black Caribs of British Honduras, Central America. Ph.D. Dissertation, Columbia University.
- Humphreys, H. 1925. Reports upon: I: Surface Drainage; II: Water Supply for the Town of Belize. Belize. 44 pp.
- Lainson, R. 1965. Parasitological studies in British Honduras. Annals of Tropical Medicine and Parasitology 59(1):37-42.
- Shedd, M. 1938. Death in this torrid zone. North American Review 246:360-371.
- United Nations. International Children's Emergency Fund. 1956. British Honduras: Malaria Eradication (E/ICEF/L. 969). 8 pp.
- ---- 1957. British Honduras: Feeding: Maternal, Pre-School, and School (E/ICEF/L. 1065). 4 pp.
- ---- 1961. British Honduras: Malaria Eradication (E/ICEF/L. 107). 6 pp.
- ----. 1965. British Honduras Environmental Sanitation (E/ICEF/L. 601).
- Williams, P. 1970. Phlebotomine sandflies and Leishmaniasis in British Honduras (Belize). Transactions of the Royal Society of Tropical Medicine and Hygiene 3:317-364.