

European Union | European Regional Development Fund



Pleven District & EPO

12-13 of May Kick off meeting







Area: 4 333 km²

Population: 269 760

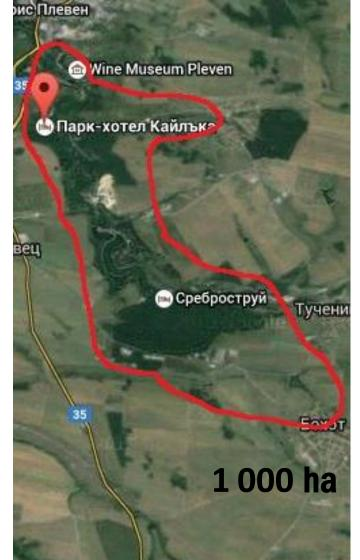
11 Municipalities







Natural sites: Park Kaylaka











Natural sites: River Canyon Chernelka














Natural sites: Reselets dolls









Natural sites: Cave Sedlarkata



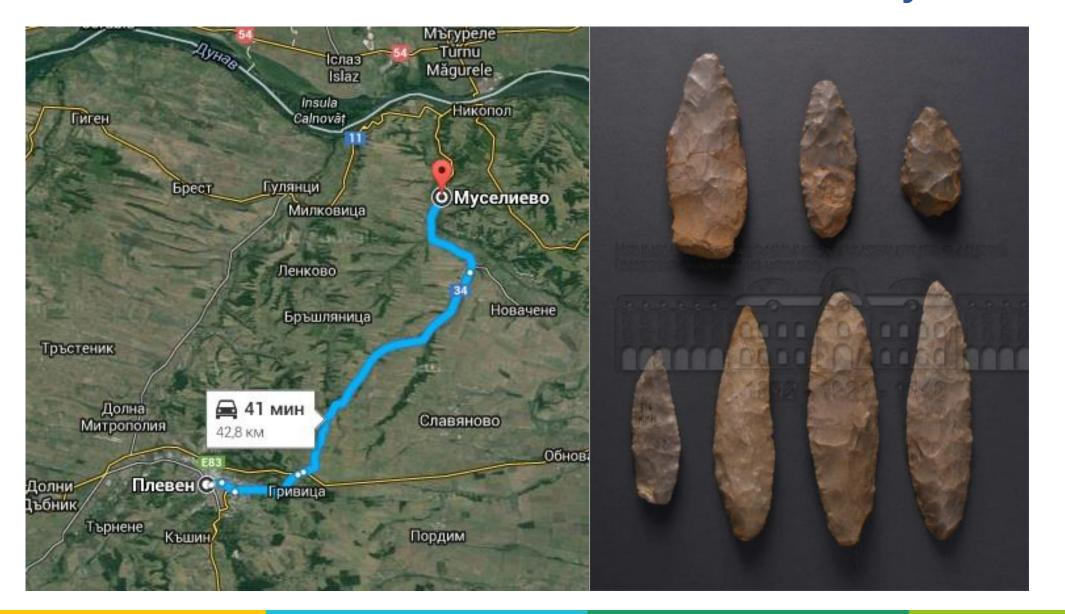






Muselievo- finds of Paleolithic – 45 000 years BC







Excavations at village Telish – 4-3000 years BC

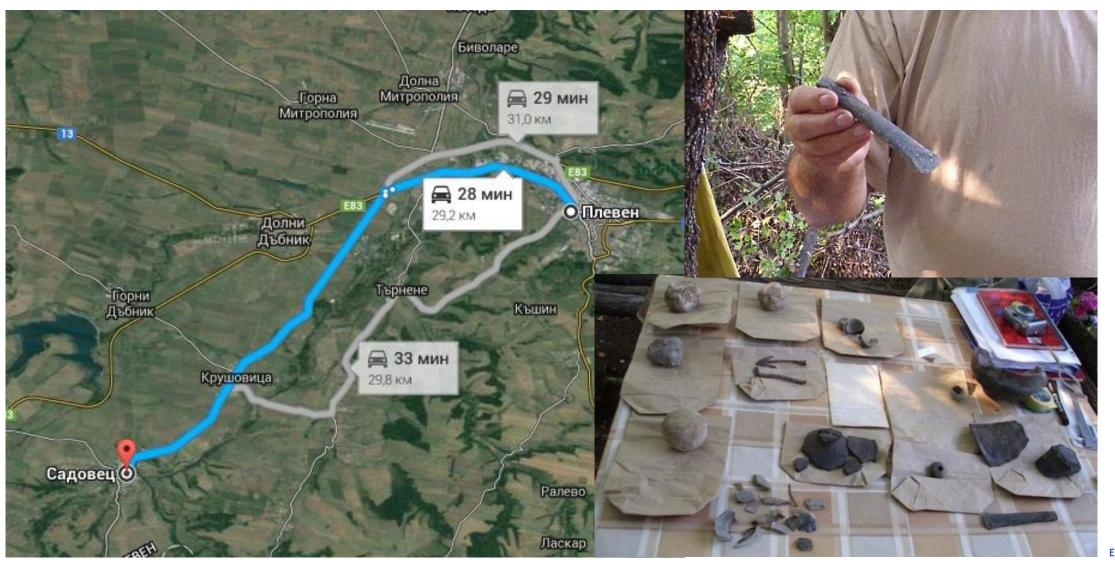




UROREGION PLEVEN - (

Excavations at village Sadovets - 4-3000 years BC







Vulchitrun gold treasure – XVI-XII century BC





Ulpiya Eskus – I century







Fortress Storgozia – IV century

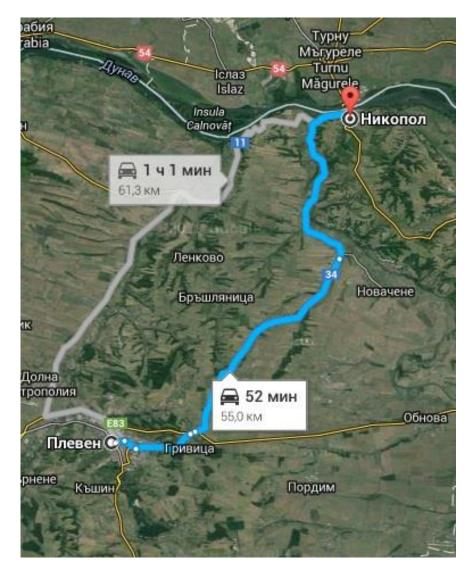






Nikopol (Ivan Shishman`s) fortress - XI century









Nikopol treasure – gold & silver – XIII-XIV century







Regional historical Museum - Pleven



The biggest provincial Museum in Bulgaria – 180 000 museum valuables 7000 m² covered area and 3,7 ha outdoor exposure



Art gallery "Svetlin Rusev"

Art gallery "Iliya Beshkov"





400 exhibits



6000 exhibits



Theater "Ivan Radoev"


























ЕВРОРЕГИОН ПЛЕВЕН - ОЛТ





Project

"Renewable energies - tool for preventing and combating climate change, economic growth and social welfare"













Project

"Accelerating cross border economic development – competitiveness through quality and innovation"







"Informational Centers Pleven-Craiova-Slatina, bridge between two countries"













www.cbicenterspks.eu





Thank you for attention!

Prepared by Iliana Georgieva
Presented by Svetlana Dimitrova - Sotirova

