

Distribution and Abundance of Least Bell's Vireos (*Vireo bellii pusillus*) and Southwestern Willow Flycatchers (*Empidonax traillii extimus*) on the Middle San Luis Rey River, San Diego County, Southern California—2020 Data Summary



Data Series 1134

U.S. Department of the Interior U.S. Geological Survey

Cover photo: Photograph showing Least Bell's Vireo (*Vireo bellii pusillus*). Photograph by Lisa D. Allen, U.S. Geological Survey, April 15, 2019.

Distribution and Abundance of Least Bell's Vireos (*Vireo bellii pusillus*) and Southwestern Willow Flycatchers (*Empidonax traillii extimus*) on the Middle San Luis Rey River, San Diego County, Southern California—2020 Data Summary

By Lisa D. Allen and Barbara E. Kus

Data Series 1134

U.S. Department of the Interior U.S. Geological Survey

#### U.S. Geological Survey, Reston, Virginia: 2021

For more information on the USGS—the Federal source for science about the Earth, its natural and living resources, natural hazards, and the environment—visit https://www.usgs.gov or call 1–888–ASK–USGS.

For an overview of USGS information products, including maps, imagery, and publications, visit https://store.usgs.gov/.

Any use of trade, firm, or product names is for descriptive purposes only and does not imply endorsement by the U.S. Government.

Although this information product, for the most part, is in the public domain, it also may contain copyrighted materials as noted in the text. Permission to reproduce copyrighted items must be secured from the copyright owner.

#### Suggested citation:

Allen, L.D., and Kus, B.E., 2021, Distribution and abundance of Least Bell's Vireos (*Vireo bellii pusillus*) and Southwestern Willow Flycatchers (*Empidonax traillii extimus*) on the middle San Luis Rey River, San Diego County, southern California—2020 data summary: U.S. Geological Survey Data Series 1134, 11 p., https://doi.org/10.3133/ds1134.

ISSN 2327-638X (online)

# Contents

1
1 4
4
4
4
5 5
5
5
5
8
8
8
8
10
10
10

## Figures

1.	Map showing location of Least Bell's Vireo (Vireo bellii pusillus) and	
	Southwestern Willow Flycatcher (Empidonax traillii extimus) survey area and	
	boundaries of the Lilac fire on the middle San Luis Rey River, San Diego County, southern California, 2020	3
2.	Map showing Least Bell's Vireo detections ( <i>Vireo bellii pusillus</i> ) and breeding status on the middle San Luis Rey River, San Diego County, southern California, 2020	6
3.	Map showing Southwestern Willow Flycatcher ( <i>Empidonax traillii extimus</i> ) detections and breeding status on the middle San Luis Rey River, San Diego County, southern California, 2020	0
		J

## Tables

1.	Total number and breeding status of Least Bell's Vireo ( <i>Vireo bellii pusillus</i> ) territories detected in the study area on the middle San Luis Rey River, San Diego County, southern California, 2008–20	5
2.	Habitat types used by Least Bell's Vireos ( <i>Vireo bellii pusillus</i> ) on the middle San Luis Rey River, San Diego County, southern California, 2020	
3.	Band status of Least Bell's Vireos ( <i>Vireo bellii pusillus</i> ) detected on the middle San Luis Rey River, San Diego County, southern California, 2020	7
4.	Movement of banded Least Bell's Vireos ( <i>Vireo bellii pusillus</i> ) and Southwestern Willow Flycatchers ( <i>Empidonax traillii extimus</i> ) detected on the middle San Luis Rey River, San Diego County, southern California, 2020	8

## **Conversion Factors**

International System of Units to U.S. customary units

Multiply	Ву	To obtain		
	Length			
meter (m)	3.281	foot (ft)		
kilometer (km)	0.6214	mile (mi)		
kilometer (km)	0.5400	mile, nautical (nmi)		
meter (m)	1.094	yard (yd)		
	Area			
hectare (ha)	2.471	acre		
hectare (ha)	0.003861	square mile (mi <sup>2</sup> )		

## Datum

Horizontal coordinate information is referenced to the World Geodetic System of 1984 (WGS 84).

## **Abbreviations**

LSLR	lower San Luis Rey River
MCBCP	Marine Corps Base Camp Pendleton
USFWS	U.S. Fish and Wildlife Service
USGS	U.S. Geological Survey

# Distribution and Abundance of Least Bell's Vireos (*Vireo bellii pusillus*) and Southwestern Willow Flycatchers (*Empidonax traillii extimus*) on the Middle San Luis Rey River, San Diego County, Southern California—2020 Data Summary

By Lisa D. Allen and Barbara E. Kus

## **Executive Summary**

We surveyed for Least Bell's Vireos (*Vireo bellii pusillus*; vireo) and Southwestern Willow Flycatchers (*Empidonax traillii extimus*; flycatcher) along the San Luis Rey River, between College Boulevard in Oceanside and Interstate 15 in Fallbrook, California (middle San Luis Rey River), in 2020. Surveys were conducted from April 13 to July 13 (vireo) and from May 14 to July 13 (flycatcher). We found 192 vireo territories, at least 150 of which were occupied by pairs. Vireo territories increased by 40 percent from 2019 to 2020 in the portion of the middle San Luis Rey River that burned as a result of a wildfire in 2017. In contrast, vireo territories decreased by 5 percent from 2019 to 2020 in the unburned portion of the middle San Luis Rey River.

Vireos used six different habitat types in the survey area: (1) willow-cottonwood, (2) mixed willow riparian, (3) riparian scrub, (4) upland scrub, (5) willow-sycamore, and (6) non-native. Forty-nine percent of the vireos were detected in habitat characterized as willow-cottonwood, and 93 percent of the vireos were detected in habitat with greater than 50-percent native plant cover. Of the 17 banded vireos detected in the survey area, 6 were resighted with a full color-band combination. Two other vireos with single (natal) federal bands were recaptured, identified, and color-banded in 2020. Eight vireos with a single dark blue federal band, indicating that they were banded as nestlings on the lower San Luis Rey River (LSLR), could not be recaptured for identification. One vireo with a single gold federal band, indicating that it was banded as a nestling at Marine Corps Base Camp Pendleton (MCBCP), could not be recaptured for identification. The two natal vireos that were recaptured

on the middle San Luis Rey River dispersed from 2.6 to 6.2 kilometers (km) from their natal territories. Banded vireos with a known age ranged from 1 to 8 years old.

One resident flycatcher was observed in the survey area in 2020. The resident flycatcher (male) was detected in a territory of mixed willow habitat with greater than 50-percent native plant cover. He was detected as a single male from May 27 to July 2, 2020, and no evidence of pairing or nesting was observed. The male flycatcher was resignted with a unique color-band combination and had occupied the same territory since 2018.

## Introduction

The Least Bell's Vireo (Vireo bellii pusillus; vireo) is a small, migratory songbird that breeds in southern California and northwestern Baja California, Mexico, from April through July. Historically abundant within lowland riparian ecosystems, vireo populations began declining in the late 1900s as a result of multiple anthropogenic factors, including habitat loss and alteration associated with urbanization and agricultural conversion of land adjacent to rivers, the expansion in range of the brood-parasitic Brown-headed Cowbird (Molothrus ater; cowbird), and the introduction of invasive exotic plant species such as giant reed (Arundo donax) into riparian systems (U.S. Fish and Wildlife Service, 1986, 1998; Franzreb, 1989; Kus, 1998, 1999; Riparian Habitat Joint Venture, 2004; Kus and others, 2010). By 1986, the vireo population in California numbered just 300 territorial males (U.S. Fish and Wildlife Service, 1986).

#### 2 Distribution and Abundance of Least Bell's Vireos and Southwestern Willow Flycatchers on the Middle San Luis Rey River

In response to the considerable numeric decline of vireos in California, the California Fish and Game Commission listed the species as endangered in 1980, and the U.S. Fish and Wildlife Service (USFWS) followed suit in 1986. Since listing, the vireo population in southern California has rebounded, largely in response to cowbird control and habitat restoration and preservation (Kus and Whitfield, 2005). As of 2006, the statewide vireo population was estimated to be approximately 2,500–3,000 territories (U.S. Fish and Wildlife Service, 2006), of which approximately 10 percent occurred along the San Luis Rey River between Interstate 15 and Interstate 5.

Male vireos arrive on breeding grounds in southern California in mid-March. Male vireos are vocally conspicuous and frequently sing their diagnostic primary song from exposed perches throughout the breeding season. Females arrive approximately 1-2 weeks after males and are more secretive, but they often are seen early in the season traveling through habitat with the males. The female, with the male's help, builds an open cup nest in dense vegetation approximately 1 meter (m) above the ground. Clutch size for Least Bell's Vireos averages three to four eggs. Typically, the female and male incubate the eggs for 14 days and young fledge from the nest at 11-12 days of age. Nesting occurs from early April through July, but adults and juvenile birds remain on the breeding grounds into late September and early October before migrating to their wintering grounds in southern Baja California, Mexico.

The Southwestern Willow Flycatcher (Empidonax traillii extimus; flycatcher) is one of four subspecies of Willow Flycatcher in the United States, with a breeding range including southern California, Arizona, New Mexico, extreme southern parts of Nevada and Utah, and western Texas (Hubbard, 1987; Unitt, 1987). Restricted to riparian habitat for breeding, the flycatcher has declined in recent decades in response to widespread habitat loss throughout its range and, possibly, brood-parasitism by cowbirds (Wheelock, 1912; Willett, 1912, 1933; Grinnell and Miller, 1944; Remson, 1978; Garrett and Dunn, 1981; Unitt, 1984, 1987; Gaines, 1988; Schlorff, 1990; Whitfield and Sogge, 1999). By 1993, the species was believed to number approximately 70 pairs in California (U.S. Fish and Wildlife Service, 1993) in small, disjunct populations. The flycatcher was listed as endangered by the State of California in 1992 and by the USFWS in 1995.

Flycatchers in southern California co-occur with vireos. However, unlike the vireo, which has increased tenfold since the mid-1980s in response to management practices alleviating threats (U.S. Fish and Wildlife Service, 2006), the number of flycatchers has remained low. Currently, most flycatchers in California are concentrated in two sites—the Owens River Valley in Inyo County (Lacey Greene, California Department of Fish and Wildlife, written commun., 2015) and the upper San Luis Rey River, including a part of the Cleveland National Forest in San Diego County (S.L. Howell, U.S. Geological Survey, unpub. data, 2019). Outside of these sites, flycatchers occur as small, isolated populations of one to six pairs. Data on the distribution and demography of the flycatcher, as well as identification of factors limiting the species, are critical information needs during the current stage of recovery planning (Kus and others, 2003; Kus and Whitfield, 2005).

Male flycatchers begin arriving in southern California at the end of April and females arrive approximately 1 week later. Males sing repeatedly from exposed perches while on the breeding grounds. Once the pair bond is established, the female builds an open cup nest that is usually placed in a branch fork of a willow (*Salix* spp.) or plant with a similar branching structure approximately 1–3 m above the ground. The typical clutch of three to four eggs is laid in May–June. Females incubate for approximately 12 days and nestlings fledge within 12–15 days, in early July. Adults usually depart from their breeding territory in mid-August and early September to their wintering grounds in central Mexico and northern South America.

The purpose of this study was to document the status of vireos and flycatchers along an 18-km stretch of the San Luis Rey River from College Boulevard in Oceanside, California, east to Interstate 15 (middle San Luis Rey River; fig. 1).

Our goals for vireos were to (1) determine abundance and distribution of vireos on the middle San Luis Rey River to facilitate population trend analyses and (2) collect information on dispersal and site fidelity of banded vireos. Our goals for flycatchers were to (1) determine the size and composition of the flycatcher population on the middle San Luis Rey River, (2) document and monitor the nesting activities of resident flycatchers, and (3) band and resight all flycatchers to facilitate the estimation of flycatcher survivorship and movement.

These data, when compared to data from other sites, will inform natural resource managers about the status of these endangered species on the San Luis Rey River and guide modification of land-use and management practices as appropriate to ensure the species' continued existence.

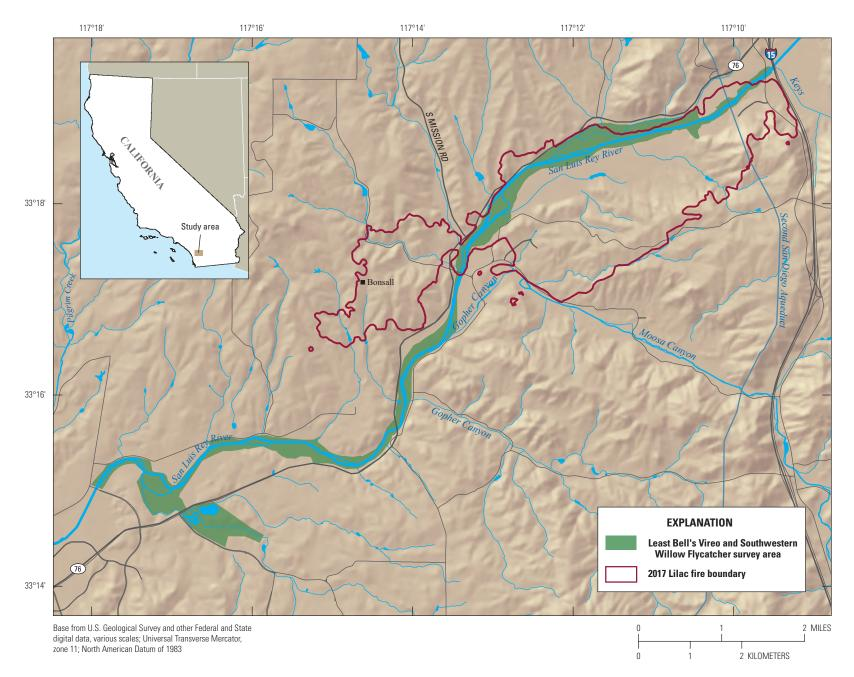


Figure 1. Location of Least Bell's Vireo (*Vireo bellii pusillus*) and Southwestern Willow Flycatcher (Empidonax traillii extimus) survey area and boundaries of the Lilac fire on the middle San Luis Rey River, San Diego County, southern California, 2020.

## **Methods**

### **Surveys**

U.S. Geological Survey (USGS) biologists conducted vireo and flycatcher surveys on the middle San Luis Rey River by following standard survey techniques for vireos (U.S. Fish and Wildlife Service, 2001) and flycatchers (Sogge and others, 2010). Vireo and flycatcher surveys were conducted under USFWS permit TE-829554. Four surveys for vireos were conducted throughout the study area between April 13 and July 13, 2020, and three surveys for flycatchers were completed between May 14 and July 13, 2020. Observers walked slowly through or adjacent to suitable riparian habitat, listening and searching for vireos and flycatcher song to elicit a territorial response. Surveys typically began at sunrise and were completed by early afternoon, depending on wind and weather conditions.

For each vireo or flycatcher encountered, observers recorded age (adult or juvenile), sex, breeding status (paired, single, undetermined, or transient), and whether the bird was banded. A vireo or flycatcher was considered transient if detected only once, or if more than once, detections were less than 2 weeks apart. Transient status was assigned only in years with more than three surveys. The vireo and flycatcher locations were mapped using the ESRI Collector application (Environmental Systems Research Institute, 2020) on an Android phone with 1- to 15-m accuracy to determine geographic coordinates (World Geodetic System of 1984, WGS 84). Dominant native and exotic plants were recorded at each territory location, and percent cover of native vegetation was estimated using cover categories of less than 5 percent, 5-50 percent, 51-95 percent, and greater than 95 percent. Overall habitat type was specified according to the following categories:

- *Mixed willow riparian*: Habitat dominated by one or more willow species, including Goodding's black willow (*Salix gooddingii*), arroyo willow (*Salix lasiolepis*), and red willow (*Salix laevigata*), with mule fat (*Baccharis salicifolia*) as a frequent co-dominant.
- *Willow-cottonwood*: Willow riparian habitat in which Fremont cottonwood (*Populus fremontii*) is a co-dominant.
- *Willow-sycamore*: Willow riparian habitat in which California sycamore (*Platanus racemosa*) is a co-dominant.
- *Sycamore-oak*: Woodlands in which California sycamore and coast live oak (*Quercus agrifolia*) occur as co-dominants.

- *Riparian scrub*: Dry or sandy habitat dominated by sandbar willow (*Salix exigua*) or mule fat, with few other woody species.
- *Upland scrub*: Coastal sage scrub adjacent to riparian habitat.
- *Non-native*: Areas vegetated exclusively with non-native species, such as giant reed (*Arundo donax*) and tamarisk (*Tamarix ramosissima*).

A large wildfire event (Lilac Fire) occurred at the San Luis Rey River in December 2017, during the time of year when vireos and flycatchers were not present. The wildfire burned approximately 1,651 hectares (ha), including 300 ha of riparian habitat within the middle San Luis Rey River study area (fig. 1).

### **Nest Monitoring**

The flycatchers observed during surveys that were suspected to be resident birds (for example, observed in more than one survey period, pair vocalizations heard, or evidence of nesting observed) were revisited within 3 days of the detection date. When present, resident birds were observed for evidence of nesting, and nests were located and monitored following standard protocol (Rourke and others, 1999). To minimize the chances of leading predators or cowbirds to nest sites, nests were visited only as frequently as needed to collect sufficient data. Typically, there were three to four visits per nest, spaced approximately 5-10 days apart, depending on the stage of the nest when initially detected. The first visit was timed to determine the number of eggs laid, the next to confirm hatching and age of young, and the last to band the nestlings. After a nest became inactive, six possible nest fates were assigned based on the following parameters:

- 1. Nests that fledged at least one flycatcher young were considered successful. Fledging was confirmed by detection of young outside the nest.
- 2. Nests found empty or destroyed before the estimated fledge date and where the adult flycatchers were not found tending fledgling(s) were considered depredated.
- 3. Previously active nests that were subsequently abandoned by adult flycatchers after one or more cowbird eggs were laid in the nest were considered to have failed because of nest parasitism. Any nests that fledged cowbird young without fledging flycatcher young also were considered to have failed because of nest parasitism.
- 4. Nests that were seen under construction but were never completed were classified as incomplete.

- 5. Nests failing for reasons such as poor nest construction, the collapse of a host plant that caused a nest's contents to be dumped onto the ground, or the presence of a clutch of infertile eggs, were classified as failing because of other causes that were known.
- Nests that appeared intact and undisturbed but were abandoned with flycatcher eggs or nestlings were classified as having failed because of unknown causes.

#### Banding

Mist nets were used to recapture adult vireos and flycatchers previously banded as nestlings with a single metal band (natal) to determine their original banding location. When captured, birds were fitted with colored leg bands in a unique color-band combination so that individuals could be identified in the future without recapture. Additionally, attempts were made to capture and color-band unbanded adult flycatchers. Flycatcher nestlings, when present, were banded at 7–10 days of age. Each flycatcher nestling received a silver aluminum federal numbered band on the left leg.

All summary data are presented as mean  $\pm$  standard deviation. Data from 2008 to 2019 used in comparison with current (2020) data are available in Allen and others (2017, 2018), and Allen and Kus (2019, 2020).

### Least Bell's Vireo

#### **Distribution and Abundance**

A total of 192 vireo territories (150 pairs, 42 undetermined status) and 4 transients were detected on the middle San Luis Rey River in 2020 (table 1 and fig. 2). Population size increased by 7 percent relative to 2019 and was well above the 12-year average (2008-2019) of 135±25 territories. Within the burned area, the number of vireo territories dropped by 55 percent, from 56 territories in 2017 before the December fire, to 25 territories in 2018. In 2019, the number of vireo territories within the burned area increased by 100 percent to 50 territories, and in 2020, the number of vireo territories within the burned area increased by 40 percent to 70 territories. In contrast, the number of vireo territories increased by 37 percent from 2017 to 2018 (90-123 territories) and by 5 percent from 2018 to 2019 (123–129 territories) outside of the burned area. In 2020, the number of vireo territories outside of the burned area decreased by 5 percent from 2019 (129 to 122 territories).

Least Bell's Vireos used six different habitat types in the survey area. Forty-nine percent of the vireos were detected in habitat characterized as willow-cottonwood, 27 percent were detected in mixed willow riparian, 16 percent were detected in riparian scrub, 5 percent were detected in upland scrub, 2 percent were detected in willow-sycamore, and 1 percent were detected in non-native habitat. Ninety-three percent (177/191) of vireo territories were detected in habitat with greater than 50-percent native plant cover (table 2).

The most commonly recorded dominant species at vireo territories included red or arroyo willow, Fremont cottonwood, mule fat, and Goodding's black willow. The most prevalent exotic species were poison hemlock (*Conium maculatum*) and black mustard (*Brassica nigra*).

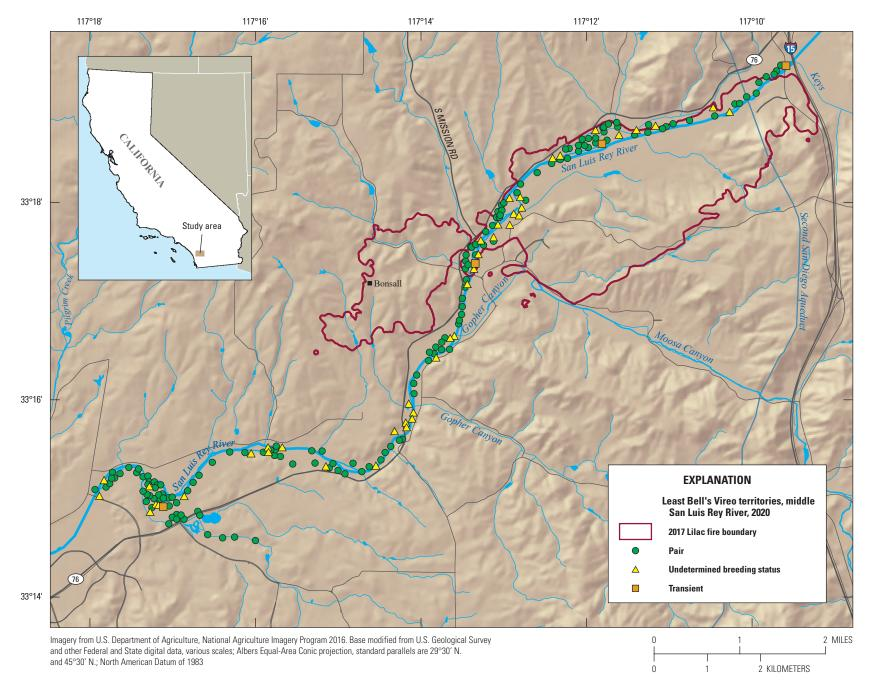
#### **Banded Birds**

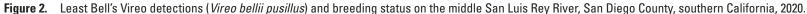
Seventeen banded vireos were detected on the middle San Luis Rey River in 2020 (tables 3 and 4). Six banded vireos (all male) that were banded before 2020 were resighted with a unique color-band combination and were previously detected on the middle San Luis Rey River in 2019. All six of the color-banded male vireos that were detected on the middle San Luis Rey River moved 0.1 km or less from their 2019 territories (table 4).

Table 1. Total number and breeding status of Least Bell's Vireo(Vireo bellii pusillus) territories detected in the study area on themiddle San Luis Rey River, San Diego County, southern California,2008–20.

[*Number of single males*: Least Bell's Vireo nest monitoring did not occur in 2008, 2011, and 2015–20; therefore, the number of times a territory was visited was not sufficient to determine whether the territory contained a single male. *Transients*: Transients not included in the total number of territorial males. Transient status not assigned in years when fewer than four surveys were conducted (2008–14, 2019). **Abbreviation**: NA, not applicable]

Year	Total number of territories	Number of pairs	Number of birds with undetermined status	Number of single males	Transient
2008	100	47	53	NA	NA
2009	115	67	48	NA	NA
2010	146	115	30	1	NA
2011	126	69	57	NA	NA
2012	101	66	29	6	NA
2013	110	69	39	2	NA
2014	168	134	33	4	NA
2015	141	92	49	NA	2
2016	142	106	36	NA	6
2017	146	107	39	NA	5
2018	148	90	58	NA	6
2019	179	124	55	NA	NA
2020	192	150	42	NA	4





6

There were 11 natal vireos (4 males and 7 females) detected on the middle San Luis Rey River in 2020, 10 of which (4 males and 6 females) were detected with only a single (natal) dark blue federal band, indicating that they were originally banded as nestlings on the LSLR. One natal vireo (female) was detected with a single (natal) gold federal band, indicating that it was originally banded as a nestling at MCBCP. Two of the natal vireos were recaptured, identified, and given a unique color-band combination; nine vireos (four males and five females) were not recaptured (table 3). The two natal vireos that were recaptured on the middle San Luis Rey River dispersed from 2.6 to 6.2 km from their natal territories.

Banded vireos of known age ranged from 1 to 8 years old. The oldest identified vireo was an 8-year-old male that was banded in 2012 as a nestling on the LSLR. This male has occupied a territory on the middle San Luis Rey River for multiple years (table 4).

# **Table 2.**Habitat types used by Least Bell's Vireos (*Vireo bellii pusillus*) on the middleSan Luis Rey River, San Diego County, southern California, 2020.

[*Mixed willow riparian*: Habitat dominated by one or more willow species, including Goodding's black willow, arroyo willow, and red willow, with mule fat as frequent co-dominant. *Willow-cottonwood*: Willow riparian habitat in which Fremont cottonwood is a co-dominant. *Riparian scrub*: Dry or sandy habitat dominated by sandbar willow or mule fat, with few other woody species. *Upland Scrub*: Coastal sage scrub adjacent to riparian habitat. *Willow-sycamore*: Willow riparian habitat in which California sycamore is a co-dominant. *Non-native*: Areas vegetated exclusively with non-native species, such as giant reed and tamarisk. **Abbreviation**: >, greater than]

	Number of Least Bell's Vireo territories					
Habitat type	>95 percent native plant cover	50–95 percent native plant cover	5–50 percent native plant cover	Total	Percentage of total	
Willow-cottonwood	48	37	8	93	49	
Mixed willow riparian	28	19	5	52	27	
Riparian scrub	5	25	1	31	16	
Upland scrub	0	10	0	10	5	
Willow-sycamore	2	1	0	3	2	
Non-native	2	0	0	2	1	
Total	85	92	14	191	100	

**Table 3.** Band status of Least Bell's Vireos (*Vireo bellii pusillus*)detected on the middle San Luis Rey River, San Diego County, southernCalifornia, 2020.

[*Previously identified on the middle San Luis Rey River*: All birds were originally banded as nestlings or adults outside of the study area but have had established territories in the study area for multiple years.]

Band status	Previously identified on the middle San Luis Rey River	Immigrants		Total
	Male	Male	Female	-
Uniquely banded prior to 2020	6	0	0	6
Natal recaptured in 2020	0	0	2	2
Natal not recaptured	0	4	5	9
Total	6	4	7	17

#### 8 Distribution and Abundance of Least Bell's Vireos and Southwestern Willow Flycatchers on the Middle San Luis Rey River

**Table 4.** Movement of banded Least Bell's Vireos (*Vireo bellii pusillus*) and Southwestern Willow Flycatchers(*Empidonax traillii extimus*) detected on the middle San Luis Rey River, San Diego County, southernCalifornia, 2020.

[2019 and 2020 territory: LSLR, lower San Luis Rey River (Interstate 5 to College Boulevard); MCBCP, Marine Corps Base Camp Pendleton; Natal, natal vireos were originally banded as nestlings with a single numbered federal band. *Color-band combination*: Left Leg: Right Leg (colors read top to bottom). *Metal band acronyms*: Mdb, numbered dark blue band; Mgo, numbered gold band; Msi, numbered silver band; pupu, purple band. *Plastic Band acronyms*: BPST, black-pink striped; BWST, blue-white striped; DBDP, dark blue-pink split; DBWH, dark blue-white split; PUWH, purple-white split; PUYE, purple-yellow split; WHDB, white-dark blue split; WHDP, white-dark pink split; WHPU, white-purple split; YEBK, yellow-black split; YEYE, yellow band. *Pin-striped metal band acronyms*: rprp, royal purple. *Sex*: F, female; M, male. Abbreviation: km, kilometer]

Year originally banded	2019 Territory	2020 Territory	Distance moved (km)	Color-band combination	Sex	Minimum age in 2020 (years)
		L	east Bell's Vireos			
2012	MSL121	MSL163	0	BWST Mdb: WHDP	М	8
2016	DT01	DT03	0.1	WHDP Mgo:	М	4
2017	MSL129	MSL131	0.1	BWST Mdb: PUWH	М	3
2017	MSL143	MSL103	0.1	BPST pupu: Mdb	М	3
2018	CSTR (LSLR Natal)	MSL204	6.2	YEYE Mdb: DBDP	F	2
2019	CSNE (LSLR Natal)	MSL113	2.6	DBWH: BPST Mdb	F	1
2018	MSL141	MSL105	0	WHDB Mdb: WHPU	М	2
2018	MSL313	MSL313	0.1	YEBK Mdb: PUYE	М	2
Unknown	LSLR	MSL103	Unknown	-: Mdb	М	1
Unknown	LSLR	MSL127	Unknown	-: Mdb	М	1
Unknown	LSLR	MSL161	Unknown	-: Mdb	М	1
Unknown	LSLR	MSL187	Unknown	-: Mdb	М	1
Unknown	LSLR	EA09	Unknown	-: Mdb	F	1
Unknown	LSLR	EA12	Unknown	-: Mdb	F	1
Unknown	LSLR	MSL122	Unknown	-: Mdb	F	1
Unknown	LSLR	MSL162	Unknown	-: Mdb	F	1
Unknown	MCBCP	RI05	Unknown	Mgo: -	F	1
		Southwe	stern Willow Flyca	tchers		
2016	BO01F	BO01F	0	Msi: rprp	М	4

## **Southwestern Willow Flycatcher**

#### **Distribution and Abundance**

One resident male flycatcher was observed on the middle San Luis Rey River from May 27 to July 2, 2020. This was consistent with the population in 2019, when one resident male flycatcher was observed. The male flycatcher established a territory in mixed willow habitat with greater than 50-percent native plant cover, but he never paired with a female (fig. 3).

### **Nest Monitoring**

No nesting activities were observed on the middle San Luis Rey River in 2020.

#### **Banded Birds**

One resident flycatcher (male) with a unique color-band combination was detected on the middle San Luis Rey River in 2020. The male flycatcher has occupied the same territory (BO01F) from 2018 to 2020. The flycatcher was originally banded as a nestling on the middle San Luis Rey River in 2016 at BO02F territory and given a unique color combination in 2018 (table 4).

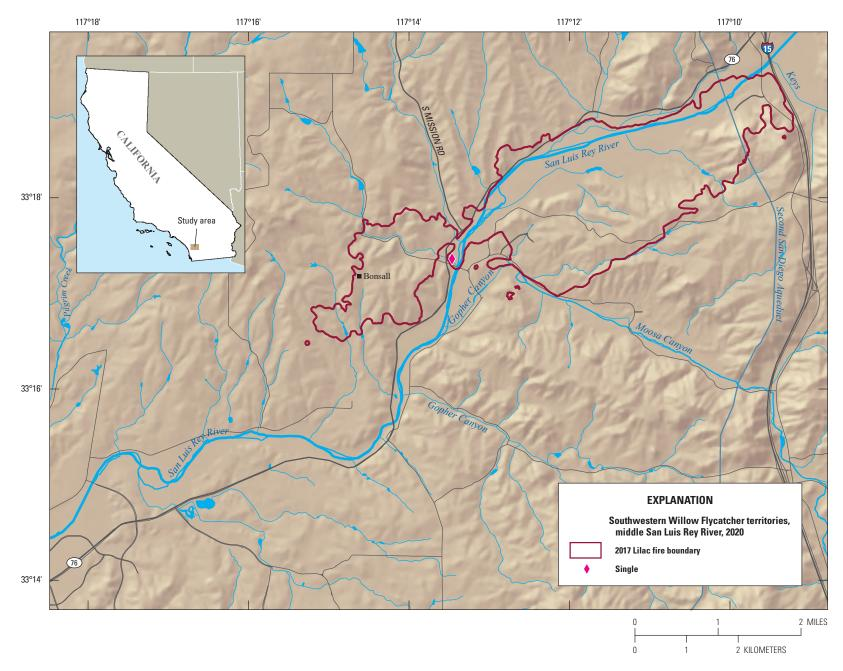


Figure 3. Southwestern Willow Flycatcher (*Empidonax traillii extimus*) detections and breeding status on the middle San Luis Rey River, San Diego County, southern California, 2020.

## Summary

The number of Least Bell's Vireo territories on the middle San Luis Rey River increased by 7 percent from 2019 (179) to 2020 (192). The number of vireo territories on the middle San Luis Rey River has fluctuated between 100 and 192 since 2008. In 2020, the vireo population increased to its highest level since surveys began, exceeding the 12-year mean (135±25). This increase likely was driven by an increase in the range-wide vireo population and the continuing recovery of the area of the middle San Luis Rey that burned in 2017. Vireo territories within the burned portion of the middle San Luis Rey River increased by 40 percent from 2019 (50) to 2020 (70), compared to vireo territories that decreased by 5 percent outside of the burned area from 2019 (129) to 2020 (122). Similarly, vireos increased by 26 percent downstream on the lower San Luis Rey River and increased by 39 percent on Marine Corps Base Camp Pendleton in 2020 (B. Kus, U.S. Geological Survey, unpub. data, 2020).

In 2020, we documented vireos immigrating to the survey area from the lower San Luis Rey River and Marine Corps Base Camp Pendleton. Eight natal vireos that were originally banded as nestlings on the lower San Luis Rey River and one natal vireo that was originally banded as a nestling on Marine Corps Base Camp Pendleton immigrated to the middle San Luis Rey River in 2020.

Southwestern Willow Flycatcher territories were consistent with 2019; only one resident male was detected, with no successful breeding documented in 2020. In contrast, the flycatcher population on Marine Corps Base Camp Pendleton decreased relative to 2019; two resident flycatchers were detected, and one breeding territory was established in 2020 (B. Kus, U.S. Geological Survey, unpub. data, 2020).

### Acknowledgments

The authors would like to thank the biologists who assisted in the data collection for this project: Armand Amico, Alex Bartolo, Trevin Braun, Rachel Guinea, Alex Houston, Scarlett Howell, Rachelle McLaughlin, Jessica Medina, Shannon Mendia, Max Moore, Molly Morrissey, Ryan Pottinger, and Ben Stubbs.

## **References Cited**

- Allen, L.D., Howell, S.L., and Kus, B.E., 2017, Distribution and abundance of Least Bell's Vireos (*Vireo bellii pusillus*) and Southwestern Willow Flycatchers (*Empidonax traillii extimus*) on the middle San Luis Rey River, San Diego, southern California—2016 data summary: U.S. Geological Survey Data Series 1065, 11 p., https://doi.org/10.3133/ds1065.
- Allen, L.D., Howell, S.L., and Kus, B.E., 2018, Distribution and abundance of Least Bell's Vireos (*Vireo bellii pusillus*) and Southwestern Willow Flycatchers (*Empidonax traillii extimus*) on the middle San Luis Rey River, San Diego, southern California—2017 data summary: U.S. Geological Survey Data Series 1082, 12 p., https://doi.org/10.3133/ds1082.
- Allen, L.D., and Kus, B.E., 2019, Distribution and abundance of Least Bell's Vireos (*Vireo bellii pusillus*) and Southwestern Willow Flycatchers (*Empidonax traillii extimus*) on the middle San Luis Rey River, San Diego, southern California—2018 data summary: U.S. Geological Survey Data Series 1109, 12 p., https://doi.org/10.3133/ds1109.
- Allen, L.D., and Kus, B.E., 2020, Distribution and abundance of Least Bell's Vireos (*Vireo bellii pusillus*) and Southwestern Willow Flycatchers (*Empidonax traillii extimus*) on the Middle San Luis Rey River, San Diego County, southern California—2019 data summary: U.S. Geological Survey Data Series 1122, 11 p., https://doi.org/10.3133/ds1122.
- Environmental Systems Research Institute [ESRI], 2020, Collector Release 20.0.1: Redlands, Calif., Environmental Systems Research Institute.
- Franzreb, K.E., 1989, Ecology and conservation of the endangered Least Bell's Vireo: U.S. Fish and Wildlife Service, Biological Report, v. 89, no. 1, 17 p., https://apps.dtic.mil/dtic/tr/fulltext/u2/a322886.pdf.
- Gaines, D., 1988, Birds of Yosemite and the east slope: Lee Vining, Calif., Artemesia Press, 352 p.

Garrett, K., and Dunn, J., 1981, Birds of southern California— Status and distribution: Los Angeles, Calif., Los Angeles Audubon Society, 408 p.

Grinnell, J., and Miller, A.H., 1944, The distribution of the birds of California: Berkeley, Calif., Pacific Coast Avifauna, no. 27, 608 p.

Hubbard, J.P., 1987, The status of the Willow Flycatcher in New Mexico: Santa Fe, N. Mex., New Mexico Department of Game and Fish, Endangered Species Program, 29 p.

Kus, B.E., 1998, Use of restored riparian habitat by the endangered Least Bell's Vireo (*Vireo bellii pusillus*): Restoration Ecology, v. 6, no. 1, p. 75–82, https://doi.org/10.1046/j.1526-100x.1998.06110.x.

Kus, B.E., 1999, Impacts of Brown-Headed Cowbird parasitism on the productivity of the endangered Least Bell's Vireo: Studies in Avian Biology, v. 18, p. 160–166.

Kus, B.E., Beck, P.P., and Wells, J.M., 2003, Southwestern Willow Flycatcher populations in California—Distribution, abundance, and potential for conservation: Studies in Avian Biology, v. 26, p. 12–21.

Kus, B.K., Hopp, S.L., Johnson, R.R., and Brown, B.T., 2010, Bell's Vireo (*Vireo bellii*), *in* Poole, A.F., ed., The birds of North America online: Ithaca, N.Y., Cornell Lab of Ornithology, https://doi.org/10.2173/bna.35.

Kus, B.E., and Whitfield, M.J., 2005, Parasitism, productivity, and population growth—Response of Least Bell's Vireos (*Vireo bellii pusillus*) and Southwestern Willow Flycatchers (*Empidonax traillii extimus*) to cowbird (*Molothrus* spp.) control: Ornithological Monographs, v. 2005, no. 57, p. 16–27, https://doi.org/10.2307/40166811.

Remson, J.V., Jr., 1978, Bird species of special concern in California: California Department of Fish and Game, Wildlife Management Division, Administrative Report 78–1, 67 p.

Riparian Habitat Joint Venture, 2004, The riparian bird conservation plan—A strategy for reversing the decline of riparian associated birds in California (ver. 2): California Partners in Flight, 156 p., http://www.prbo.org/calpif/pdfs/riparian\_v-2.pdf.

Rourke, J.W., McCarthey, T.D., Davidson, R.F., and Santaniello, A.M., 1999, Southwestern Willow Flycatcher nest monitoring protocol: Phoenix, Arizona Game and Fish Department, Nongame and Endangered Wildlife Program, Technical Report 144, 34 p. Schlorff, R.W., 1990, Report to the Fish and Game Commission—Status review of the Willow Flycatcher (*Empidonax traillii*) in California: State of California, Resources Agency, Department of Fish and Game, Wildlife Management Division, Department Candidate Species Status Report 90–04, 23 p., https://nrm.dfg.ca.gov/ FileHandler.ashx?DocumentID=22572.

Sogge, M.K., Ahlers, D., and Sferra, S.J., 2010, A natural history summary and survey protocol for the Southwestern Willow Flycatcher: U.S. Geological Survey Techniques and Methods 2–A10, 38 p., https://doi.org/10.3133/tm2A10.

Unitt, P., 1984, The birds of San Diego County: San Diego Society of Natural History, Memoir 13, 276 p.

Unitt, P., 1987, *Empidonax traillii extimus*—An endangered subspecies: Western Birds, v. 18, p. 137–162.

U.S. Fish and Wildlife Service, 1986, Endangered and threatened wildlife and plants; Determination of endangered status for the Least Bell's Vireo: Federal Register, v. 51, p. 85, p. 16474–16481.

U.S. Fish and Wildlife Service, 1993, Proposal to list the Southwestern Willow Flycatcher as an endangered species and to designate critical habitat: Federal Register, v. 58, p. 39495–39522.

U.S. Fish and Wildlife Service, 1998, Draft recovery plan for the Least Bell's Vireo (*Vireo bellii pusillus*): Portland, Oreg., U.S. Fish and Wildlife Service, 139 p.

U.S. Fish and Wildlife Service, 2001, Least Bell's Vireo survey guidelines: U.S. Fish and Wildlife Service, Internal Memo, accessed August 30, 2017, at https://www.fws.gov/ pacific/ecoservices/endangered/recovery/documents/ LBVireo.2001.protocol.pdf.

U.S. Fish and Wildlife Service, 2006, Least Bell's Vireo (*Vireo bellii pusillus*) 5-year review summary and evaluation: Carlsbad, Calif., U.S. Fish and Wildlife Service, Carlsbad Fish and Wildlife Office, 24 p.

Wheelock, I.G., 1912, Birds of California—An introduction to more than three hundred common birds of the state and adjacent islands: Chicago, Ill., A.C. McClurg and Company, https://archive.org/details/birdsofcaliforni00whee/page/18/ mode/2up.

Whitfield, M.J., and Sogge, M.K., 1999, Range-wide impact of Brown-headed Cowbird parasitism on the Southwestern Willow Flycatcher (*Empidonax traillii extimus*): Studies in Avian Biology, v. 18, p. 182–190.

Willett, G., 1912, Birds of the Pacific slope of southern California: Pacific Coast Avifauna, v. 7.

Willett, G., 1933, A revised list of the birds of southwestern California: Pacific Coast Avifauna, v. 21.

For more information concerning the research in this report, contact the

Director, Western Ecological Research Center

U.S. Geological Survey

3020 State University Drive East

Sacramento, California 95819

https://www.usgs.gov/centers/werc

Publishing support provided by the U.S. Geological Survey Science Publishing Network, Sacramento Publishing Service Center

ISSN 2327-638X (online) https://doi.org/10.3133/ds1134