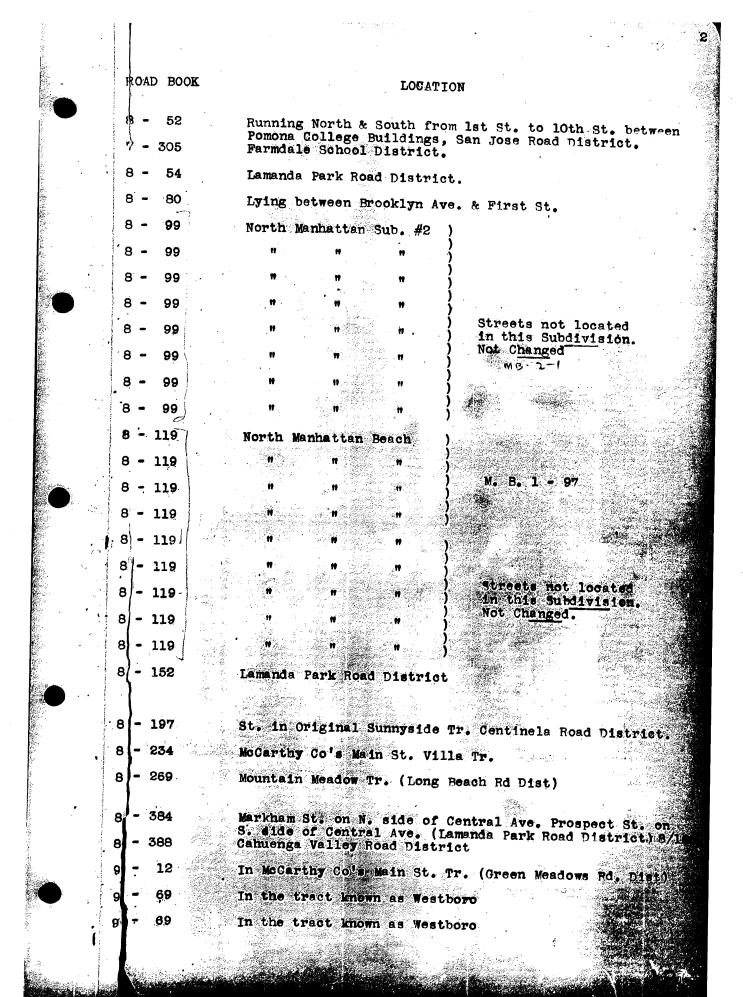


	DATE	OLD NAME	NEW NAME
A109 Sht 14	3-27-1905	Warren Avenue	College Avenue
1 <u>99</u> Sht <u>7</u>	1- 5-1904	Brown Road	Farmdale Avenue
56 Sht 7	3-27-1905	Sans Souci Street	Prospect Street
67 Sht 11	4-18-1905	Federico Street	Michigan Avenue
•		Tenth Street	Twenty-third Stree
		Eleventh Street	Twenty-fourth Street
		Twelfth Street	Twenty-fifth Street
	5-16-1905	Thirteenth Street	Twenty-sixth Street
		Fourteenth Street	Twenty-seventh Street
		Fifteenth Street	Twenty-eighth Street
		Sixteenth Street	Twenty-ninth Street
	5 14 - 32 ¹⁰ 11	Seventeenth Street	Thirtieth Street
691 Sht 10	5- 6-1905	First Street	Fourteenth Street
891 Sht 10		Second Street	Fifteenth Street
Sht OK		Third Street	Sixteenth Street
		Fourth Street	Seventeenth Stree
		Fifth Street	Eighteenth Street
	in the second	Sixth Street	Nineteenth Street
		Seventh Street	Twentieth Street
		Eighth Street	Twenty-first Street
		Ninth Street	Twenty-second Street
Sha lox	7-18-1905	Piedmont Drive	Carter Avenue
	9-25-1905	Easy Street	Liberty Street
02 Sht <u>6</u>	11-21-1905	71st and 72nd Street	68th and 69th Star
155 Sht 12	12-26-1905	Spring Street	Ocean View Stree
66 Sht 13	4-2 -1906	Markham St & Prospect	Lima Street
	4-3- 1906	Ave. Bedford Avenue	Oxford Boulevard
Sht OK		Sixty-fifth Street	Sixty-sixth Street
	7-17-1906	Union Avenus	Wilton Place

MARCON.



		1997 - 1997 - 1997 - 1997 - 1997 - 1997 - 1997 - 1997 - 1997 - 1997 - 1997 - 1997 - 1997 - 1997 - 1997 - 1997 - 1997 - 1997 - 1997 - 1997 - 1997 - 1997 - 1997 - 1997 - 1997 - 1997 - 1997 - 1997 - 1997 - 1997 - 1997 - 1997 - 1997 - 1997 - 1997 - 1997 - 1997 - 1997 - 1997 - 1997 - 1997 - 1997 - 1997 - 1997 - 1997 - 1997 - 1997 - 1997 -	
	DATE	OLD NAME	NEW NAME
A109 Sht 14	10-29-1 9 06	Palmer Ave & Fremont St.	Yale Avenue
A 84 Sht 5	11-20-1906	Ray Avenue	Cahuenga Boulevard
A 84 Sht 5	11-20-1906	Burlington Avenue	Commonwealth Ave
	12-31-1906	Linton Avenue	Carmelo Avenue
A200 Sht 6	1-14-1907	Florence Avenue	Redondo Avenue
A OK Sht 5	1-22-1907	Central Avenue	Delaware Avenue
A107 Sht 13	1-22-1907	Vineland & Depot Road	Alderson Avenue
Sht 13	4- 8-1907	Vineland (Town of)	Baldwin Park(Town of
A88 - A78,84	8-12-1907	Center Street	Normandie Avenue
Sht 5-8 A88 Sht 8	8-12-1907	Plummer Street	La Brae Avenue
A85 Sht 10 A114 Sht 14	11-4- 190 7	Grand Avenue	Bellevue Avenue
A <u>114</u> sht 14	11-4- 1907	Park Avenue	Glen Avenue
All4#Sht 14	11-4- 1907	Washington Avenue	Dudley Street
A114 Sht 14	11-4- 1907	Orange Avenue	Eric Street
194C Sht 5	11-18-1907	Jasmine Park & Jasmine	Ardmore Avenue
A78-84A Sht	1-13-1908	St. Lolieta & Alma Streets	Holmby Avenue
5 Sht 10	3 1-20-1908	Mountain View Avenue	Friend Avenue
64A Sht 5	1-20-1908	Enmet Street	Lexington Avenue
64A Sht 5	1-20-1908	Seneca Avenue	La Mirada Avenue
34 A Sht 5	1-20-1908	Cedar Street	Lexington Avenue
OK Sht OK	3- 5-1908	Adobe Road	Huntington Blvd.
99 Sht 11	3- 5-1908	Mission Rose Co. Road	
	6- 8-1908		Avenue 65
891 Sht 10	2-20-1906		Ingleside Drive
89 5 Sht OK	2-20-1906	Corte Street	Horner Avenue
10 10 10 10 10	2-20-1906	Stratford Avenue	Shakespeare Avenue
89 sht OK	2-20-1906	Duedamona Finne	Browning Avenue
10 1891 Sht OK		Keats Street	Ruskin Avenue
10 184B Sht 5		Anna Street	Oxford Blvd.
84B Sht 5		Allen Street	
		all and the second s	New Hampshire St.
	·····································	Hodge Street	South Ditmen St.

LOCATION ROAD BOOK In Town of Claremont 9 - 148 Between Temple & 3rd Sts. Cahuenga Valley Road Dist. 170 9 In Dayton Heights. Cahuenga Valley Road Dist. 25/35 173 In New Alta Vista Place #2 210 Com. at N. Line of W. Vernon Ave.& cont'g to or near 223 a Santa Barbara St. 229 In Western Add. Tract. In Vineland (that portion paralleling the S.P.R.R. 9 299 (be changed to Railroad Ave.) 301 Q -(This change not made) 381 9 Center St. extending from Melrose Ave. to the Mountains to Normandle Ave.-Cahuenga Valley Road District. Extending from the N.line of Santa Monica Ave. to the g 381 S. line of Sunset Blvd.-Cahuenga Valley Road District 21 10 In Orange Grove Tract adjoining City of Pomona. 10 -21 do do do 10 -21 . 10 -21 Cahuenga Valley Road Dist. between Wilshire Blvd. & 10 -_30 6th St. (Make this to 4th St.) 67 Cahuenga Valley Road District. 10 -10 -70 Cahuenga Valley Road District, in Hollywood Valley Vie Tract. Cahuenga Valley Road District, being practically a ce tinuation of Lexington Ave. 10 -70 10 -70 Cahuenga Valley Road District. 10 -70 Cahuenga Valley Road District. 108 The road E. of limits of City of L.A. in Alhambra Road 10 -District. 10 108 do đo đo L. A. Road Dist, Continuation of Ave. 65 N.Garvanse 10 ۵ 155 339 In Manhattan Beach 8 -8 ⁻ -339 In Manhattan Beach 339 In Shakespeare Beach) Redondo Road District. 8 -339 In Shakespeare Reach) 8 -In Shakespeare Beach) 339 8. je. -274 From Temple St, to Melrose Ave, -Cabuenga Valley Ro 10-10 -274 From Temple St. to Melrose Ave. One continuous St. from Washington to Melrose Ballona 10 - 303 Road District. 10 - 309 Extend from Aliso St. south in E.S.Fields Occidental 173 B 229 Heights Treot, 309 mado totot 10

			ĎATE	OLD NAME	NEW NAME
A82		5	3- 2-1909	Powell Street	West 18th Street
A86B		5 5	3-22-1909	Canal Street	Lincoln Avenue
A78	Sht	40	3-22-1909		Hoover Street
A84B	Sht	5	4- 5-1909	Hoover Avenue Victory Street	St. Andrews Place
A89 B			4- 6-1909	Moneta Avenue	Arlington Street
ABO B		25 41	6- 1-1909	Laurel Street	Laurel Avenue
A99A	Sht	1	6-14-1909	Pasadena Avenue	Hasse Street
A792	Sht	41	7-26-1909	Means Street, also	Irvington Place
<u> </u>	Sht	5	7-26-1909	New York Street Graham Avenue	Hobart Blvd.
	- 11 - 1	· •		는 것은 소리는 영양을 수 있었다. 이 것	

방향 송종한 주변을 얻는

	Flavon	th Street	
	PTOACH	011 201.000	
1971 -	and the second		
54 A.			
9 a.	Lomita	Avenue -	
100	al freedy that		
Sec. 1	a second s		

8- 2-1909 Ruddy Street Palmetto Drive

A80B Sht 41 A77B Sht 40 9- 7-1909

Kalamazoo Street 4A Sht 5 9-13-1909

9-21-1909 Dozier Street 14 Sht 5 Lincoln Avenue & Sht 40 10-18-1909 \mathbf{r} Old Sunset 78 Sht 40 10-18-1909 Georgia Avenue

Sycamore Street 11-22-1909 77B Sht 40

New York Street 1-17-1910 433 Sht 41

Lockwood Avenue Em11 Street

Dozier Street

5,5243

Fleming Street

Seventh Street

Sec. 16

York Blvd.

N			2
-	ROAD BOOK	LOCATION	
	10 - 345	Continuation of 18th St. from L.A.City. Bal	boa Rd Dist.
	10 - 360	Bet. Hoover St. & Vermont Ave. in Conner's Johansen Tr. Cahuenga Valley Road Dis	Sub. of
	10 - 361	Being continuations of Hoover St. in L.A. C Cahuenga Valley & Tropico Road Distri	lity in
•	10 - 370	victor St. from Melrose Ave. to Sly end of	said St.
	10 375	in Cahuenga Valley Road District. In McDonald Tr. Moneta Road District.	
	11 - 14	In Tropico	· · · · · · · · · · · · · · · · · · ·
<u>24</u>	11 - 25	Pas. Ave. from Lockwood St. to E. boundary	of City of
Â.	11 - 57	L.A. in Alhambra Road District. A cortain public highway in Highland Park.	
	11 - 62	For the reason that Graham Ave. is practice	91 1y
• ;		new and has no commemorative significe and Hobart Blvd. is almost a true exte of said Ave. Cahuenga Valley Road Dis	ance ension
	11 - 67	In Tropice and known as Rudy Court.	40 - 1 - 1
	11 - 96	That certain street lying about 1/2 mile N Tropico Post Office and running between Cer and Columbus Ave.	. of the ntral Ave.
	11 - 103	A certain public highway running East and between Hoover St. & Vermont Ave.	West
		· · · · · · · · · · · · · · · · · · ·	
	11 - 109	In Cahuenga Valley Road District.	
	11 - 109		·
	11 - 125	Old Sunset being continuation of Lincoln A	
	11 - 125	Georgia Ave, from New Sunset Blvd. to Linc	oln Ave.
•			
	11 - 155	In Glendale Valley View Tr.	
	11 - 204	Between Avenue 57 & Vine Street.	
		.	
	.4		

			DATE	OLD NAME	NEW NAME
222 S	ht	<u>40</u>	1-17-1910	Prospect Avenue	Hollywood Blvd.
212 s	ht	40	1-17-1910	New Sunset Blvd.	Hollywood Blvd.
		1.54.			
ok s	ht	40	2-14-1910	Art Avenue	Acacia Street
<u>77</u> A S	ht	41	2-21-1910	Wollacott Street	Arden Avenue
36B S	ht	5	3-14-1910	Francisquits Street	Sprague Avenue
<u>12</u> 7 S	ht		3-28-1910	Fifth Street	McCormick Avenue
	1 	•	3-28-1910	Sixth Street	Weddington Avenue
127 s	ht	18	3-28-1910	Seventh Street	Wilcox Avenue
S	ht	OK	3-28-1910	Eighth Street	Blakeslee Avenue
			3-28-1910	Ninth Street	Cumpston Avenue
86B S	ht	5	4-18-1910	Rosemary Avenue	West Boulevard
18 S	ht	1	4-19-1910	Salt Lake Right of Way	Harriet Street
		•			
<u>7</u> S	ht	4	5-31-1910	Pinelly Street	Eastern Avenue
	l-fan 11			27 - 19 - 19 - 19 - 19 - 19 - 19 - 19 - 1	
D BS	ht	41	5-31-1910	Depot Street	Cerritos Avenue
	6 8 8			n an	
dor s	ht	40	5-31-1910	Central Street	Central Avenue
				200 - S.	
<u>80</u> 8 S	ht	41	5-31-1910	No name	Depot Street
79 S	ht	41	6-20-1910	この「「「「「「「「」」」」「「「「「「」」」「「「「」」」」「「」」」「「」	Coringa Drive
line Line Line		a she			
ok s	ht	OK		Lincoln Street	Lincoln Avenue
				n an	

		• • •
RÓAD BOOK	LOCATION	
11 - 205	Running between Normandie	Ave. & Vermont Ave.
11 - 205	Between Vermont Ave. & the Highway with Old Sunset	intersection of sold
•		DTAA*
11 - 240	Shown in Tract #644 (M B 1	5, pages 198 and 9)
11 - 244	In North Glendale	
11 - 268	Between 16th & Washington	Sts. Ballona Road District.
11 - 288	In the Townsite of Toluca	•
11 - 288	In the Townsite of Toluca	
11 - 288	In the Townsite of Toluca	•
11 - 288	In the Townslite of Toluca	
11 - 288	In the Townsite of Toluca	
11 - 310	Between Washington St. & L	A. Pac. Co's 16th St. Line.
11 - 320	A sign at Fair Oaks Ave on Lincoln Ave on the W. Pa	the E and one at
11 - 364	That certain St. running be College St. being first	stween Rowan Ave. & Street N. of Brooklyn Ave.
11 - 364	Depot Street now existing (in Tropico Road Dist.	
11 - 364	In Tropico Road Dist.	
	As per deed 37 60 - 221	
11 - 386	L, A. Road District	
11 - 386	L. A. Road District	

		DATE	OLD NAME	NEW NAME	
<u>79</u> Sht	<u>41</u>	6-20-1910	Jackson Avenue	Almaden Drive	
79 Sht	41	6-20-1910	Munroe Avenue	Stratford Road	
67 t Sht	11	6-27-1910	Florence Avenue	Percy Street	
99A Sht	<u>1</u>	7-19-1910	Newton Avenue	Hornbrook Avenue	
79] Sht	<u>41</u>	8- 1-1910	Walmut Avenue	San Rafael Avenue	
791 Sht	41	8- 1-1910	Hillside Drive	San Rafael Avenue	
. Sht	<u>41</u>	8-15-1910	إ (also known Jefferson Sur)		?
		Ŷ	Libson Drive	Range View Avenue	J U
	A Jan 1	11-14-1920	Sierra Street	Azusa Ayenuə	
BA Sht	<u>24</u>	1-16-1920	Centinela Avenue	Prairie Avenue	
			an a		
				az a zere Uniterational Contractor	
ok snt	OT	3-01-1411			
A Sht			Micholas Street Burlingame Avenue	Erle Street	
of sat		0- 0-1911	Duriingame avanue	Main Street	
		1997 - 1997 - 1997 - 1997 - 1997 - 1997 - 1997 - 1997 - 1997 - 1997 - 1997 - 1997 - 1997 - 1997 - 1997 - 1997 - 1997 - 1997 - 1997 - 1997 - 1997 - 1997 - 1997 - 1997 - 1997 - 1997 - 1997 - 1997 - 1997 - 1997 - 1997 - 1997 - 1997 - 1997 - 1997 - 1997 - 1997 - 1997 - 1997 - 1997 - 1997 - 1997 - 1997 - 1997 - 1997 - 1997 - 1997 - 1997 -	and a state of the state of th		
	la de la constante de la const				
Sht.	7	6- 5-1911	Censeba Street	Comerce Avenue	
			norte anno 18 a Tarlacha anno 18	Genesia, Avoinue	
	1999 1999 - 1999 1999 - 1999 1999 - 1999 1999 - 1999			in Second Sec Second Second Second Second Second	
			and the second		•
		A Constant of the			
	West -	- (* 200 4) 1 1			
			and a second s		
	, rannar Maria				
			n an	A A A A A A A A A A A A A A A A A A A	
- 					

ROAD ROOK	LOCATION
11 - 386	L. A. Road District.
11 - 386	. L. A. Road District.
11 - 398	That certain highway in Belvedere School District .
12 - 17	Certain public highway in Bairdstown
12 - 24	Situated in Highland Park Extension Tr.
12 - 24	Situated in West Highland Park Tract
ر <u>ا</u> 2، - 40	In North Highland Park
12 - 125	A continuation of said Azusa Avenue, Azusa Road Dist.
12 - 194	Fronting on that certain street whose center line is coincident with easterly lines of Sec. 4, Twp. 3 S,R. 14 W. & Sec. 33, Twp. 2 S, R. 14 W. That the continuation of said street, northerly of Santa Fe Railroad track is shown on County records as Prairie Avenue and said street is commonly known as Prairie Avenue.
12 - 270	In Lamanda Park Road District
12 - 329	That certain public highway heretofore known as Birlingame Ave. in Wilmington Road District and its extension from where said highway joins Main St. at the City limits to City of Wilmington, May 8, 1911.
12 - 352	The name of the street designated as Lot C on map of Tract No. 441 (M B 15, page 30) and heretofore named as Genesha Street is changed to Ganesha Avenue.
	•
	18

1

10

þ.

	DATE	OLD NAME	NEW NAME
A <u>55</u> C Sht 4 A <u>562</u> Sht '	4 7-3-1911 7 7-3-1911	Hill Avenue Wabash Avenue	Holliston Avenue Hill Avenue
A <u>75</u> Sht §	3 8-14-1911	Fourth Street	Walnut Street Avenue
		South Spreet	La Manzanita Drive
A <u>119a</u> Sht <u>12</u>	2 8-28-1911	Old Wilmington Road sometimes called Downey & Clearwater Ro	d. College Avenue
177B Sht 40) 10- 2-1921	Fark Avenue	Pacific Avenue
779 Sht 41	. 10-2-1911	Rutham Street,	Meriland Avenue
5 Shit 13	10-9-1911	ben, Lamont, Redd	Ben Lamond Avenue
	10-9-1011	Konkös Avenus	Royth Resservers Avenue
ani) ein 41	11-1-1001	The second state of the se	Altana Service
ees Sht 1	11-1-1914		GAS CONTRACTOR
	100 A	Telly account	
		$\langle \lambda \rangle$	
	l an the second s		
A			
Sht 13			
	an a saint in An an		
	•		

	1	ß
	ROAD BOOK	LOCATION
	12 - 384	North of Pasadena City limits. Changes being to have names of said Streets correspond with the extension thereof in City of Pasadena.
	13 - 33	In Monte Vista as per Misc. Records 6: page 324.
	13 • 33	do do do
•.	13 - 51	That certain road running from N. W. corner of lands owned by Ella J. Squires to S. W. corner of lands owned by Daniel Lane known as Old Wilmington Road and sometimes called Downey & Clearwater Poad.
	13 - 84	Situated near Casa Verdugo in Tropico Poad District.
	13 - 84	Putnam Street (Casa Verdugo) between Pandolph St. and Mountain St.
	· ·	
	13 - 93	In Covina Road District.
	13 - 95	In Lamanda Park Poad District.
1	13 -118	In Highland Park Heights.
	13 -118	Farmdale School Dist. from P. E. Station to School House.
_	13 - 68	Park Ave. extending from Burnett N. to Kenneth Road N. W. of City limits of Glendale
		This was not voted but later changed as shove
	13 - 225	That certain public highway commencing on Whittier Road near Pico Station and running in a Northerly direction to a point on El Monte or San Bernardino Boulevard at or near the Long Bridge.
	1	
		13

	DATE	OLD NAME	NE" NAME
A55C Sht 44	2-13-1912	Lake Avenue	Virginia Poad
	(3-25-1912	Seventy-Fourth Street	Eighty-Seventh St.
	3-25-1912	Seventy-Fifth Street	Eighty-Eighth St.
	(3-25-1912	Seventy-sixth Street	Eighty-ninth St.
	(3-25-1912	Seventy-seventh Street	Ninetieth St.
	(3-25-1912	Seventy-eighth Street	Ninetieth Place
A87B Sht 24	3-25-1912	Seventy-eighth Street	Ninety-first Street
	(3-25-1912	Seventy-ninth Street	Ninety-first Street
	3-25-1912	Seventy-ninth Street	Ninety-second Street
	(3-25-1912	Eightleth Street	Ninety-second Street
• ·	(3-25-1912	Ida Street	Ninety-third Street
	(3-25-1912) 3-25-1912	Rosamond Street Edith Street	Ninety-fourth Street Minety-fifth Street
A87A Sht 24	4-29-1912	Santa Monica Avenue	Rodeo Road
A135ASht 30	5- 7-1912	Horner Street	Spaulding Avenue

A850 Sht 22 7-29-1912

14

Harratt Street

Hammond Street

ł

A85C Sht 22 7-29-1912

ROAD BOOK LOCATION 13 - 233 In Oak Knoll "Sht C" San Gabriel Road District. 13 - 255 In Manchester Heights Tr. extending from Vermont Avenue to Normandie Avenue. 13 - 255 In same locality 13 - 255 đo đo 11 = 13 - 255 n extending from Pudlong Ave. to Normandie Avenue. 13 - 255 11 extending from Vermont Ave, to 13 - 255 Pudlong Avenue. = extending from Pudlong Ave. to 13 - 255 Normandie Avenue. 13 - 255 extending from Vermont Ave. to Fudlong Avenue. 17 Ħ extending from Pudlong Ave. to 13 - 255 Normandie Avenue. 13 - 255 In Olivita Heights Tr. extending from Vermont Ave. to Normandie Avenue. In same locality 13 - 255 13 - 225 do đo 13 - 281 Shown on North side of Tr. #809 and on South side of "Tract #1322. 13 - 289 That certain public highway between 15th St. * 14th St. running westward from Temple Ave. adjoining the City of Long Beach (See The Ewing Tract M.R. 12: page 29) 13 - 348 In Town of Sherman between Clark St. and Hammond St. 13 - 349 In Town of Sherman between Harratt St, and Cynthia Street. 13

LOCATION ROAD BOOK In Oak Knoll "Sht C" San Gabriel Road District. 13 - 233 13 - 255 In Manchester Heights Tr. extending from Vermont Avenue to Normandie Avenue. 13 - 255 In same locality do do 13 - 255 Ħ 11 13 - 255 n 11 extending from Pudlong Ave. to 13 - 255 Normandie Avenue. ŧŧ extending from Vermont Ave. to 13 - 255 Pudlong Avenue. extending from Pudlong Ave. to 11 -11 13 - 255 Normandie Avenue. 21 13 - 255 extending from Vermont Ave. to Pudlong Avenue. 12 extending from Rudlong Ave, to 13 - 255 Normandie Avenue. In Olivita Heights Tr. extending from Vermont Ave. to Normandie Avenue. 13 - 255 In same locality 13 - 255 13 - 225 do đo Shown on North side of Tr. #809 and on South side of Tract #1322. 13 - 281 13 - 289 That certain public highway between 15th St. * 14th St. running westward from Temple Ave. adjoining the City of Long Beach (See The Ewing Tract M.B. 12: page 29) 13 - 348 In Town of Sherman between Clark St. and Hammond St. In Town of Sherman between Harratt St. and Cynthia 13 - 349 Street.

13

		- · · ·		
16				
	DATE	OLD NAME	NEW NAME	
A85C Sht 22	7-29-1912		Larrabee Street	
A85C Sht 22	7-29-1912		Sherman Avenue	
A85C Sht 22	7-29-1912		Palm Avenue)
A85월 Sht 22	7-29-1912		Santa Monica Avenue	
	8-10-1018	Santa Monica Avenue	Colegrove plvd.	
	9-19-1915	Santa Montea Avenue		
A89a Sht 26	8-26-1912	Orange Avenue	Vermont Avenue	
A89a Sht 26	8-26-1912	Orange Street	Vermont Avenue	
A89a Sht 26 A89b Sht 26	8-26-1912	Vermont Ave. or Centinella Ave.	Normandie Ave	
A146 Sht 32	9-23-1912	Long Beach Blvd.	Belle Vernon Plvd	
A146 Sht 32				
		•		
			· · · · · ·	

L	BOAD BOOK	LOCATION
	13- 349	That certain street between its northerly terminus and Santa Monica Ave. In town of Sherman.
	13 - 349	In town of Sherman. That certain street between the produced westerly line of A.A.Barnett Tr. (MB: 13, page 103) and the produced westerly line of Sherman (MR: 60, page 26)
•	13 - 349	In town of Sherman between Santa Monics Ave. and Sherman Ave.
	13 - 349	Town of Sherman. That certain street between easterly line of Pico Cahuenga Valley Tr. (MR: 59, page 73) to westerly line of Tract No. 344 (MR: 14, page 108) heretofore unnamed or known as or called Santa Monica Foot Hill Road or Santa Monica Ave. estab- lished and changed to Santa Monica Ave.
	13 - 369	Extending from western limits of City of L.A. to eastern limits of City of Sawtelle (See page 19 this book).
	13 - 373	All that portion of that certain street known as Orange Ave. and shown on Map of Gardena Tr. (MP: 43, page 5) which lies West of the boundary line, of L.A. City.
:	13 - 373	In Hayden Tr. (MB: 11, page 56)
	13 - 374	That certain road along the easterly line of Mc. Donald Tr. (MR: 15,pages 21 and 22) extending from City limits of L.A. northerly to N. line of Ro. San Pedro, a distance of about 1.8 miles.
	13 - 396	Funning North and South through the center of Pelle Vernon Acres Tr.

t

	DATE	OLD NAME	NEW NAME
.550 Sht 7	10-21-1912	Highland Avenue	Michigan Avenue
	10-28-1912	Ocean View Avenue	Ocean View Blvd.
	•		
70 Sht 8 Sht 41	10-28-1912	Ocean View Avenue	Ocean View Blvd.
			•
	•		
56월 Sht 7	11- 4-1912	Buena Loma Place	Puena Loma Court
	12-30-1912	San Fernando Poad	Jankershim Blvd.
87 <u>a</u> Sht 24	1-6-1913	Grand Avenue	Mesa Drive
85B Sht 21 85C Sht 22	2-4-1919	Collegrove Blvd. (Note by Sur: This is apparently runs only with Sherman Av.)	Santa Monica Plvd indefinite, but as far W. as junct.
127B			
Sht 18 Sht 54	2-10-1913	San Fernando Ave.	Lankershim Blvd.
127B	2-10-1913	Eucalyptus Ave. or	Lankershim Plvi.
Sht 18		San Fernando Ave.	
	·		
	,		

FOAD BOOK	LOCATION
14 - 7	Being a continuation of Michigan Ave. in City of Pasa.
14 -15	Ocean View Ave, from S. line of Michigan Ave, to N. line of Ro. San Rafael and the 60 foot Poad some- times called Ocean View Ave. from North line of Ro. San Rafael to northerly line of La Canada-Verdugo Rd.
14 - 15	From S. line of Michigan Ave. to Y. line of Po. San Rafael and the sixty foot road, sometimes called Ocean View Ave. from the N. line of Po. San Rafael to northerly line of La Canada-Verdugo Road.
•	
14 - 17	In Altadena
14 - 54	From the end of the City limits of Follywood on the S. to San Fernando Road on the north.
14 - 59	Shown on plat of Hyde Park Subd. recorded in book 14, page 20 of maps, 14-27 VR.
14 - 75	From western limits of City of L. A. to eastern limits of City of Sawtelle. (See page 16this book)
14 - 77	Shown on map of property of Lankershim Panch Land & Water Co. (MR: 31, pages 39 to 46) from L. A. & Ventura Co. Road, to intersection with Eucalyptus Ave. at 7th St.
· ·	Eucalyptus Ave. or San Fernando Ave. from 7th St. to northerly line of said Property of Lankershim Panch Land & Water Co.
•	

	~	^	
¢	1	()	

DATE

OLD NAME

.

San Fernando Avenue

Sometimes called Brooklyn Avenue.

Granger Street

Brooklyn Place

Piedmont Avenue

Sunset Blvd.

4

Kays Ave.

14

1

Pine Street

1

Strickland Road

NEW NAME

Lankershim Plvd.

Lexington Avenue Morada Place

Garey Avenue

Summer Avenue

A128 Sht 18

A55C Sht 44

A109 Sht 49

A109 Sht 49

A85B Sht 22

A85B Sht 22

A78 Sht OK

A124 Sht 16

A113a Sht 48

99a-99b 114a-114b 115a-115b A113b Shts: 1-37-28-39 44-46-48 43-49 El Monte-Pomona Rd (See p. 26 for later desc. of same)

. . .

Crescent Heights Plyd

Hayvenhurst Drive

Strickland Avenue

Main Street

Walker Street

Pomona Blvd.

ROAD BOOK	LOCATION
14 - 77	San Fernando Ave. as shown on West side of Lots 1,2 % 5 of Tract No. 1583 (MB: 20, page 92)
14 - 87	Situate in Britton Tr. (MP: 13, page 5)
14 -119	Altadena Lamanda Park Road District.
14 -124	North of Dertmouth St. in San Jose Road District.
14 -124	That certain unnamed St. in San Jose Road District running N. from Foot Hill Rlvd. about midway between Garey Ave. & San Antonio Ave. is named Summer Ave.
14 -129	Between Sunset Blvd. & Santa Monica Blvd. shown on Map of Crescent Heights (MB: 6, page 92 and 93)
14 -130	From Santa Monica Elvd. to Sunset Elvd. as shown on Map of Crescent Heights (MB: 6, pages 92 and 93)
14 -137	
14 -168	Shown on Map of Town of Palmdale (MR 52: pages 55 % 56)
14 -172	Covering portions of Lots 463, 465, 466, and 467 of Town of San Dimas (See D:17 - 295)

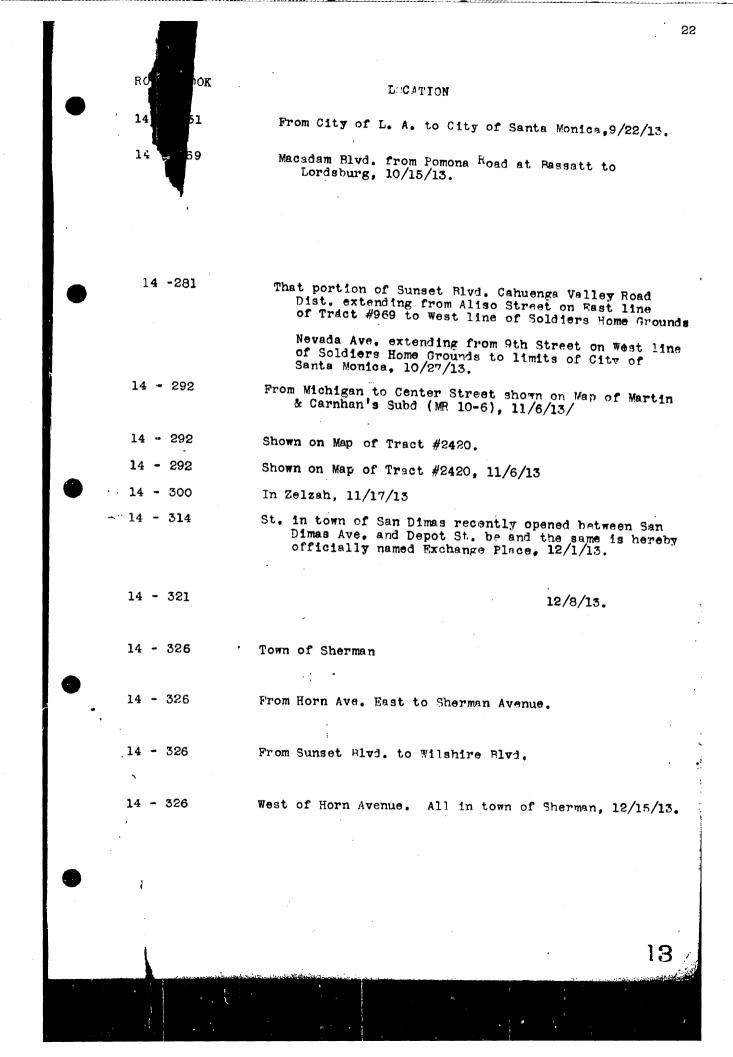
14 -243

The main highway extending from the eastern limits of the City of L.A. to the City of Pomona. 9/15/13

20

22			• · · · ·	
	DATE	OLD NAME	NEW NAME	
nc	9-23-1913	Nevada Avenue	Wilshire Blvd.	
Sht 46 47,48,49.	10-15-1913	El Monte-Covina Rd	Covina Blvd.	
A114B 107B		Citrus Ave & Covina		
107C 113B		Lordsburg Road		
113A 109 1 112		-	· · · · · · · · · · · · · · · · · · ·	,
Sht 21	10-27-1913	Sunset Hlvd. &	Wilshire Blvd.	
A84 94 14Ca		Nevada Avenue		
A7 <u>0a</u> Sht 8	11-6 - 1913	Olsen Street (Sse also page 24)	Woodleigh Lane	
A100 Sht 35	11-6-1913	Los Angeles St.	Lorna Vista St.	
A100 Sht 35	11-6-1913	San Pedro St.	Orchard Drive	
A131B Sht 56	11-17-'13	Main Street	Reseda Avenue	•
300 QU ?	12- 1-'13		Exchange Place (See page 13)	- 8 44
	12-8-1913	Verdugo Road	Verdugo Avenue	
A85C Sht 22	12-15-1913	Conklin St. & Whipple Avenue	Hilldale Avenue	
850 Sht 22	12-15-1913	Santa Monica Ave or Blvd.	Hollowsy Drive	
A84 Sht 22 A850	12-15-1913	Clearwater Canyon Road	Doheny Drive	•
A850 Sht 22 85	12-15-1913	Santa Monica Ave.	Sunset Blvd.	}
Ý				

:3



RCUD BOOK	LCATION	
14 - 251	From City of L. A. to City of Santa Monica,9/22/13	5.
14 - 269	Macadam Blvd. from Pomona Road at Bassatt to Lordsburg, 10/15/13.	
14 -281	That portion of Sunset Blvd. Cahuenga Valley Road Dist. extending from Aliso Street on East line of Tract #969 to West line of Soldiers Home Gro	unda
	Nevada Ave. extending from 9th Street on West 1 of Soldiers Home Grounds to limits of City of Santa Monica, 10/27/13.	
14 - 292	From Michigan to Center Street shown on Map of Mart & Carnhan's Subd (MR 10-6), 11/6/13/	in
14 - 292	Shown on Map of Tract #2420.	
14 - 292	Shown on Map of Tract #2420, 11/6/13	
14 - 300	In Zelzah, 11/17/13	
- 14 - 314	St. in town of San Dimas recently opened between San Dimas Ave, and Depot St. be and the same is here officially named Exchange Place, 12/1/13.	n sby
14 - 321	12/8/13.	
14 - 326	. Town of Sherman	
14 - 326	From Horn Ave. East to Sherman Avenue.	
		•
14 - 326	From Sunset Blvd. to Wilshire Blvd.	
`		
14 - 326	West of Horn Avenue. All in town of Sherman, 12/15/	13.
•		
•		
1		
1	•	ຕ
		3 /

OID NAME

"oodleigh Lane

A70a Sht 8 1-21-14 Olsen Street

DATE


Change of name of Olsen Street to Woodleigh Lane.

It is ordered that the name of that certain street known esolsen Street or Woodleigh Lune, and recorded in Book 5627, page 193 of Deeds, from the south line of Michigan Avenue to the north line of Center Street, and Olsen Street recorded in Book 5640 page 153 of Deeds from the south line of Center Street to the north line of Rancho San Rafael, be and the same is hereby officially established as "Woodleigh Lane".

A70a Sht 8 1-21-14 Verdugo Road Verdugo Pouleverd A77a Sht 41 A77b

> It is ordered that the name of that certain road known as Verdugo Road, Verdugo Avenue or Verdugo Canon Road as shown on County Surveyors map No. 6707 extending from the northerly boundary line of the City of Los Angeles to the southerly boundary line of the City of Glendale, being also the prolongation westerly of the southerly line of the 21.60 acres of land allotted to Jose M. Verdugo shown on map filed in Superior Court Case No. 7054 of Los Angeles County, be and the same is hereby changed to Verdugo Roulevard. Also thet the name of that portion of Verdugo Road, Verdugo Avenue cr Verdugo Canon Road, lying outside of and east of the east boundary line of the City of Glendale and west of and through lot 86 of Watts Subdivision be and the same is hereby changed to Verdugo Fouleyard; also that the name of that certain road known as Verdugo Road, Verdugo Canon Road, La Canada-Verdugo Road, Verdugo Avenue and Homewerd Avonue as shown on County Surveyors map No. 7690 from the northerly houndary line of the City of Glendale to the southerly line of Michigan Avenue be and the same is hereby changed to Verdugo Boulevard.

ABOb



26			
	DATE	OLD NAME	אנייש א ע א יב
A113a Sht 48	2- 9-14	Walker Street	Exchange lace
Shta. 1-37-38- 39-44-43 46-48-49 A63b A113b	4-27-14	El Monte Road El Monte & Los Angeles County Road Los Angeles & San Bernardi Road Puente Road Front Avenue La Puente-Spadra Road Puente-Spadra Road El Monte Pomona Road	Pomona Flvd. no (See page 20 for former description)
All4B Shts All4A 37 38 46	7- 6-14	Jrwindale Avenue	Orange Avanue
47			
3			

POAD BOOK

14 - 380

15 -

61

Being portion of lots 463, 465, 466 and 467 of Town of San Dimas, lying between San Dimas and Depot St. extending from Covina Flvd. formerly Bonita Ave. to 1st Street. 2/9/14.

LOCATION

El Monte Road shown on County Surveyor's Map No. 7155 from easterly boundary line of City of Los Angeles to westerly boundary line of City of Alhambra and El Monte or El Monte and Los Angeles County Road from easterly boundary line of City of Alhambra at N.E. corner of Shorb Tr (MR 5-580) to westerly boundary line of City of El Monte; and Los Angeles & San Bernardino Road El Monte & Los Angeles Road, Puente Poad, Front Avenue La Puente-Spadra Road, Puente-Spadra Road or that road sometimes known as El Monte-Pomona Road from easterly boundary line of City of El Monte to west boundary line of City of Pomona. 4/27/14.

15 - 125

Orange Avenue.

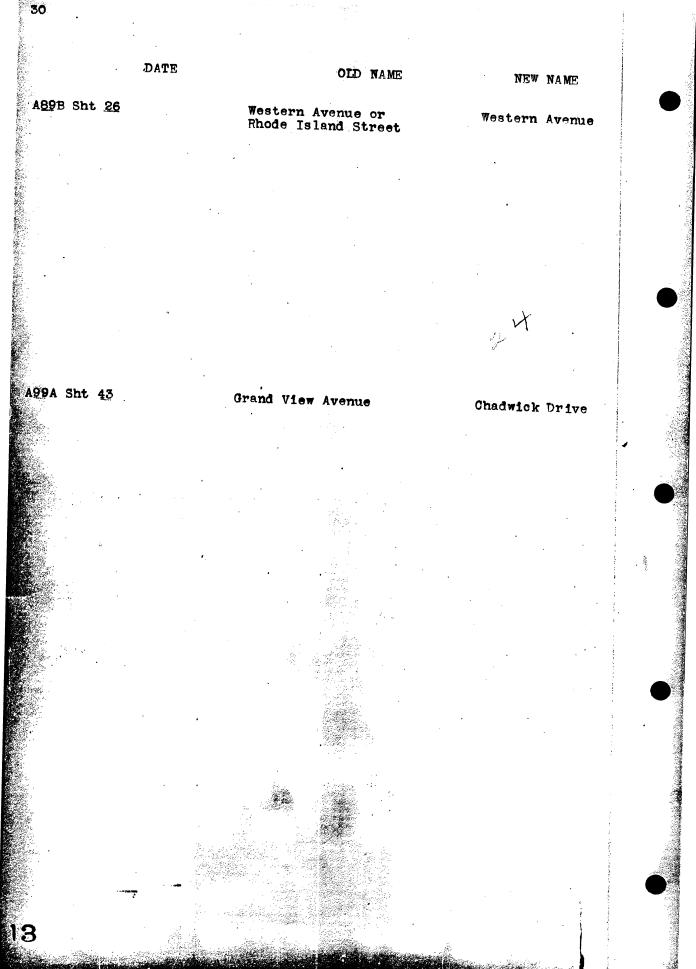
It is ordered that the name of that certain street in Bald in Park and Rowland Poad Districts known as Irwindale Avenue as shown on map of F. J. Baldwin's 4th Subdivision recorded in map book 8 page 186 and on map of Tract No. 606 recorded in map book 15 pages 142 and 143 records of Los Angeles County, from Arroyo Avenue southwesterly to Pomona Boulevard, or Puente Poad as shown on map of Tract No. 1343, recorded in map book 20 pages 10 and 11 records of soid County, be and the same is hereby changed to Orange Avenue. 7/6/14

26

Su

	DA T ዋ	OLD NAME	NEW NAME
A114A Sht 38		Azusa Poad Glendora Avenue	Glendora Boad
		٥ţ	
	9-29-14	Sierra Madre Street	Foothill Boulevard
A67 Sht 4 A67 Sht 36		Aliso Avenue	Third Street
A67 Sht 4 A672 Sht 36		Aliso Ave., Aliso St. Aliso Ave. Ext. Aliso St. Ext.	Third Street
A65A Sht 44 A65B Sht 45 A68B Sht 46 106A Sht 47 102 Sht 48 108A Sht 49 113A 109 1092		Sierra Madre Avenue Hastings Street White Oak Ave. Sierra Madre St. Shamrock Ave. Duarte Ave. Highland Ave. Falling Leaf Ave. Centre St. Citrus Ave. Minnehaha Ave. Amelia Ave. Compromise Line Road San Dimas Ave. Base Line Ave. Irving Street Mesa Ave.	Foothill Blvd.

ROAD BOOK	LOCATION
15 - 125	Lying West of Town of Puente and East of Tract No. 606 (MB 15-142-143) known as Azusa Road or Glendora Avenue from Pomona Plvd., northerly to South line of E. J. Baldwin's 5th Sub. 7/6/14
15 - 182	Beginning at Santa Anita Ave. and Colorado St. and ending at the San Bernardino County line. 8/24/14
15 - 18 2	From Indiana Ave. to its easterly terminus. 8/24/14
15 - 232	Shown on County Surveyor's Map No. 3547 extending from easterly boundary of City of Los Angeles to southwesterly line of Ro. La Merced. 9/29/14
15 - 232	Change of name of vortous streets to FOOTHILL PONLEVARD.
	It is ordered that the name of that certain contin- uous highway extending from the intersection of Sante Anita Avenus and Sierra Madre Avenue, located at the northwest corner of L. J. Rose's Subdivision of Lamanda Park, recorded in Rock 7, page 38, Miscellaneous Records of Los Angeler County; thence east along Sierra Madre Avenue, Hastings Street, White Oak Avenue, Sierra Madre Street Extension and White Oak Avenue to Shamrock Avenue; thence south along Shamrock Avenue to the center line of Section 25, T 1 N., P. 11 W., S.B.B.M.; thence east along County Road and Duarte Avenue to Highland Avenue; thence south along Highland Avenue to Falling Leef Avenue; thence east along Centre Street to Citrus Avenue; thence North along Citrus Avenue to Minnehaha Avenue; thence east along Composite Line Pood; thence south along Composite Line Pood; thence south along San Minnehaha Avenue to Amelia Avenue; thence east along Composite Line Road to San Dimas Avenue; thence east along San Dimas Avenue to Base Line Avenue; thence east along San Dimas Avenue to Base Line Avenue; thence east along Trving Street and Mesa Avenue to the easterly boundary of Los Angeles County; excepting any portion thereof within the limits of an incorporated city, be and the sume is changed to and es- tablished as Foothill Poulevard. 9/29/14.



ROAD BOOK

LOCATION

15 - 263

Western Avenue

It is ordered that the name of that certain street between Manchester Avenue and 182nd Street and lying along east line of section 35, T.2 S, R. 14 W, S.B.B & M., sections 2, 11, 14 and 23 T.3 S, R.14 W and Lots 77, 76, 75, 74, 73 and 72 McDonald Tract, as per map recorded in Book 15 pages 21 and 22 Miscellaneous Records of Los Angeles County, heretofore unnamed or known as or called Western Avenue or <u>Rhode Island Street</u> be and the same is hereby changed to and established as Western Avenue. 11/2/14.

15 - 275

Change of Name of Grand View Ave. to Chadwick Drive.

It is ordered that the name of that certain street heretofore known as or called Grand View Avenue, located in the Navarro Tract as per map recorded in map book 15 pages 14 and 15, records of Los Angeles County and extending from Navarro Street to the west line of said Navarro Tract, be and the same is hereby changed to Chadwick Drive. 11/10/14.

NEWE OLNAKE NEWENCE A155 Sht 30 A156 A156 A156 A156 A156 A156 A156 A156					
A156 Dakota Avenue Hermosa Avenue A155A Preun Avenue Grocket Pouleverd A135A Grocket Avenue Grocket Pouleverd A141P Grocket Avenue 76th Street A141P Onlo Avenue 77th A141P Onlo Avenue 77th A141P Onlo Avenue 77th A141P Astel (Ave) 87th A141P Onlo Avenue 77th A141P Onlo Avenue 77th A141P Astel (Ave) 87th A83 A Geneva Street 83rd A83 A Geneva Street 83rd A99B Sht 44 Hellman Avenue Jackson Avenue A99B Sht 44 Hellman Avenue		ተላዋዊ	OLD NAWE	NEW NAVE	
AB3 A Grocket Avenue) Grocket Poulevard A141P Grocket Avenue) 76th Street A141B Indiana Avenue 77th " A141B Ohio Avenue 77th " A141B Pennsylvania 77th " A83 A Axtal (Ave) 87th " A83 A Geneva Street 83rd " 56) A67 Sht 4 Belinda Street -1915- A99B Sht 44 Hellman Avenue Jenne	A156 A156 A135A A135A A135A		Dakota Avenue) Rose Avenue) Brawn Avenue) Braun Avenue) Braun Avenue)	Hermosa Avenue	
-1915- A99B Sht 44 Hellman Avenue Jackson Avenue	A83 A A141P A141B A141B A141B A141B A83 A	1	Crocket Avenue) Crocket Avenue) Indiana Avenue Ohio Avenue Pennsylvania Axtel (Ave)	76th Street 77th " 78th " 87th " (See page	•
-1915- A99B Sht 44 Hellman Avenue Jackson Avenue			•		
	A67 Sht 4		-1915-	Floral Drive	
A99B Sht 36 Jackson Avenue Hellman Avenue	A99B Sht 44		Hellman Avenue	Jackson Avenue)))	
	A998 Sht 36	- -	Jackson Avenue	Hellman Avenue)	•
				,	•
				b and the second se	

POAD BOOK

15 - 379

Shown on map of Weber Tr No. 2 (M.F. 11 - 69) Shown on map of Crescent Agts Tr (M.F. 5 - 63) Shown on map of Tract No. 1215 (M.F. 21-53). Shown on map of Pussell Tr. (M.F. 6-21) Shown on map of Walnut Villa Tr. (V.F. 12-92) Shown on Replat of pt. of W.A.Off.Subd.(ME 3-96) Shown on map of Peterson Tr. No. 2 (ME 9-26) 2/23/15

LOCATION

15 - 380

Shown on map or Florence Villa Tr (MB 6-150) Shown on map of Cleland Home Tr (MP 5 -185) Shown on plat of Nadeau Park Villa Tr (MR 5-79) Shown on map of Cleland Home Tr. (MB 5 - 185) 11 11 11 11 4 17 11 = H Shown on Plat of Nadrau Park Villa Tr. (MR 5-79) That cartain street lying along North side of Florentine Tr. (MR 28-57) now known as Geneva St. 2/23/15

15 - 375

15-394-5

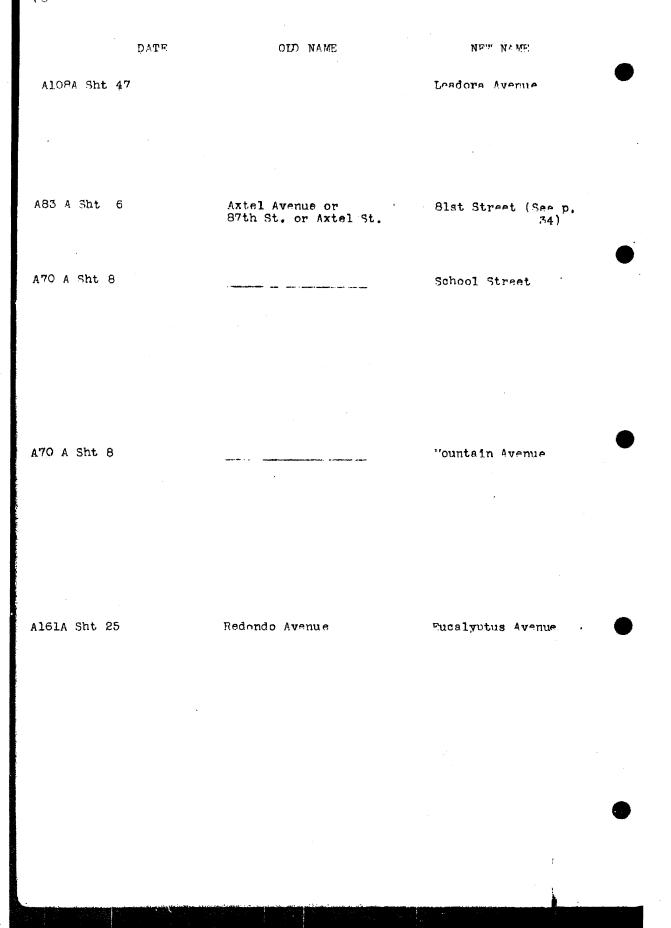
Lying between easterly boundary line of City of Los Angeles and easterly line of H. T. Hazard's east side add. (MR: 24-28) 2/17/15

Change of Name of Hellman and Jackson Avenues.

It is ordered that the name of thet certain street heretofore known as or called <u>Hellman Avenue</u>, as shown upon the subdivision of the Garvey Rench, as per map in hook 52 pages 43 and 44 Miscellaneous Records of Los Angeles County, and extending from the north to the south line of said subdivision, he and the same is hereby changed to <u>Jackson Avenue</u>.

Also that the name of that certain street heretofore known as or called Jackson Avenue, as shown on map of Andover Frect, in Map Pook 21 page 155 and on map of Tract No. 2078 in Map Pook 22 page 135 records of said County, and extending from New Avenue easterly to Del Var Avenue, be and the same is hereby changed to Fellman Avenue. 3/2/15





	POM	BOOK	LOCATION
Ŧ	16 -	91	That certain Street on Avenue beretofore known as or called Leadors Avenue or Leodors Avenue, running easterly from Citrus Avenue shown on County Surveyor's Map No. 6659, along East and Eest center line through Section 25, Twp. 1 N., B 10 W., S.F.M. to Grand Ave. is established as Leadors Avenue, 5/7/15
	18 -	99	Shown on Plat of Nadeau Park Villa Tr. (MR 5-79) formerly known as Axtal St. Axtal Ave. or 87th St. 5/17/15
•	15 -	157	That certain streat lying along easterly line of Lots 11 and 13 of Will W. Reach's Home Place (MR 39 - 100) and along easterly line of Lots 1 and 2 5 and 6 of Ketcham's Subd. of Lot 16 Ro. Le Canada (MR 22 - 63) and extending from Michigan Avenue to southerly line of Lots 5 and 6 of Will W. Beach's Home Place aforesaid, heretofore unnamed. known as, or called School St. or School Ave. is established as School St. 7/12/15.
			<u>School St.</u> 7/12/15.
	16 -		That certain street or road lying slong southerly line of Lots 5, 6, 7, and 8 of Will W. Beach's Home Place (MR 39 - 100) heretofore unnamed or known as, or called Mountain Ave. he and the same is hereby ss- tablished as Mountain Ave. 7/20/15
	16 -	224	Between Raymond Ave. and Ballona Ave. 9/13/15.
•			
			•
•			
			13

38

ኮላጥም OLD NAME NEW NAME A87B Sht 6 76th Street 88th Street A878 Sht 6 77th Street 89th Street Ohio St. or Ave. Burr Avenue A70A Sht 8 (Chicago Avenue La Rica Avenue A107B Sht 46 Chicago Avenue La Rica St. or La Pica A1078 Sht 46 La Pica Avenue ((Avanue Palm Drive Dunham Avenue A70A Sht 8 1916 Section Line Rd or A119B Sht 33 New River School House) Woodruff Ave. Road or Woodruff Ave.) A120B A119 A350 A351

₽04 [™] В 04	LOCATION
POR SODA	LOCATION
16 - 301	Described in deed 2649-21 and on map of Allen Tr. (M.B. 7-117) and extending from the easterly houndary line of City of Los Angeles to Moneta Ave.
16 - 30 1	Shown on map of Beath's Figueros Voneta Ave. "r. (M.F. 10 - 25) and extending from easterly boundary line of City of Los Angeles to Moneta Avenue.
16 - 331	11/15/15. Heretofore known as or called McArthur Road, Ohio Street or Ohio Avenue, described in deed 611-150- 151, extending from Verdugo Boulevard, northerly to Michigan Avenue. 12/17/15.
17 - 19	Chicego Ave, shown on Map of Replat of Block 20 of Vineland (M.R. 66 - 43) extending from the South line of Los Angeles Street, southerly to the South
17 - 19	line of Clark Street, also, extending southerly from the function of Chicago Ave. and Clark St. shown on said map to El Monte St.
	as shown on Map of Tr. No. 718 (M.P. 17-17) be changed to and established as La Pica Ave. 2/1/1916.
17 - 19	Extending from Michigan Ave. northerly to Mountain Ave. in Road District No. 5. 2/1/1916.
17 - 106	Extending from Center St. (formerly Jordan Ave.) shown on map of Somerset Acres (M.P. 13 - 81 & 149) northerly along the west line of Sec. 26, Twp.3 S, R. 12 W.S.B.V. easterly along north side of SW 1/4 of NW 1/4 of said Sec. 23 to southerly prolongation
	of W. line of that portion of Sec. 14, sold Twp. and Range, located in Bo. Smite Gertrudes and northerly along said prolongation and along section lines to the Santa Gertrudes Poad shown on County Surveyor's Map No. 7729, 3/27/16.
× .	
,	
0	
-	
· j	
	13

• •

10		
DATE	OLD NAME	NE™ NAME
A63A Sht 44 A301 A99B A-99	San Gabriel & El Monte Rd.	Mission Drive
A168 Sht 22	Sprague Avenue	Vineyard Avenue
		-
A74B Sht 40 A77B A77 A308		Grand View Avenue
A307		
A100A Sht 35 A-100 Sht 35	Arcadia Avenue	Randolph Street

17 - 107

That certain Road 60 feet wide, lying 30 feet on each side of the surveyed center line of said road shown on County Surveyor's Map No. 7733, Sheet 3, extending from San Gabriel Plvd. to Pomona Plvd. (formerly Los Angeles San Pernardino Road or El Monte-Pomona Road) as shown on said map. 3/27/16

LOCATION

17 - 107

That certain Street or highway heretofore known as or called Francisquito Avenue or Sprague Ave. shown on map of Arlington Heights Terrace Subd. No. 1 (M.B. 9, page 166) extending from Washington Street northerly to the boundary line of the City of Los Angeles. 3/27/16


17 - 144

Being that certain road or highway lying easterly of and adjacent to the easterly line of Plocks 109, 110, and 122 of Subd. of Ro. Providencia and Scott Tr. (M.R. 43, page 47) and extending from Mountain Street southerly to northerly line of the right of way of the Southern Pacific Railway as shown on said Map, is established as <u>Grand View Ave</u>. 4/24/16

17 - 157

· _

Shown on Map of Tr #2420 (M.B. 23, page 57) & Tr. #2487 (M.B. 31 page 71) from Vernon & Downey Road as shown on said map of Tr. #2420, to the easterly line of said Tr. #2487. 5/3/16.



17 - 323

Santa Gertrudes Road No. 2, Orr & Day Road or Baker Ave. 4th Road District, being that certain road lying along the North line of the Sg of the Sg of Sec. 1, Twp. 3 S., R. 12 W. and Secs. 5 & 6, Twp. 3 S, R. 11 W., S.B.B.& M. and located in Ro. Santa Gertrudes extending from the westerly line of the A. T. & Santa Fe Ry. Co's. right of way (San Diego Branch), westerly to the West line of said Sec. 1, be and the same is hereby changed to and established as Little Lake Road. 8/14/16.

LOCATION

17 - 341

That certain highway heretofore unnamed, known as or called Anaheim Street, Anaheim Road or Santa Fe Avenue, shown on Map of Townsite of Santa Fe Springs (M R 26, page 37) map of Dunn, Smith & Cornwell's Subd. (M.P. 18, page 98) and County Surveyor's Map No. 8051 extending from the northerly line of said Santa Fe Springs Townsite, southerly to Section Line Road, as shown on said County Surveyor's Map No. 8051. 8/23/16.

18 - 49

Rescinded. The name of that certain road lying on each side of Southeasterly line of Lots 11 to 15 inclusive and northeasterly prolongation of Southeasterly line of a resurvey of Gunn & Hazzards Plat of Cullen Tr. (M.R.34-64, extending from La Mirada & Whittier Poad, Northeasterly to Los Angeles & Santa Ana Road, heretofore known as Bartron Ave. to Walnut Ave., be and the same is hereby rescinded and that the name of <u>Barton Avenue</u> be restored to said road. 10/3/16.

18 - 59

Occidental Ave. extending from Indiana St. to Laguna St. shown on Map of E. S. Field's Occidental Heights Tr. (M R 15 - 99 & 100) 10/10/16.
 44
 DATE
 OLD NAME
 NEW NAME

 A89
 Sht 24
 Prairie Avenue
 NEW NAME

 A153
 Sht 25
 Prairie Avenue
 Prairie Avenue

 A161
 Centennalia Avenue
 Prairie Avenue

 A167
 Avenue Six
 Prairie Avenue

 A98
 Chicago Street
 Prairie Avenue

 A318
 -1917



That certain street or road, lying along and on either side of the westerly line of Sec. 34, Twp. 25, R. 14 W. and the westerly lines of Secs. 3-10-15-22 and 27, Twp. 3 S., R. 14 W., extending from the southerly boundary line of the City of Inglewood, southerly to northerly line of McDonald Tr. (MR 15-21 and 22) and Chicago Street, being the continuation southerly and the above described street or road, and being that certain street or road, lying West of and adjacent to the westerly line of Lots 24 to 29 inclusive, said McDonald Tr. 10/18/16.

LOCATION

18 - 164

A petition signed by Frank P. Flint, et al, a sking that the name of Texas Street, La Canada in Poad District No. 5, be changed to Massachusetts Avenue, or Commonwealth Avenue is presented and read; and upon motion of Supervisor Woodley, duly seconded and carried, it is ordered and declared that the name of that certain street heretofore unnamed, known as or called Texas Street, located in Road District No. 5 and shown on Maps of Flint Ridge recorded in Map Book 26, page 23, et seq. Martin & Carnahan's Subd. of Lots 7-10 & 11 of Rancho La Canada, recorded in Book 10, page 6, Miscellaneous Records, R. S. Lan-terman's Subdivision of Lot 9, Pancho La Canada, recorded in Book 10, page 6, Miscellaneous Records, R. S. Lanterman's Subdivision of Lot 9, Rancho La Canada, recorded in Map Book 7, page 75; La Canada Land & Water Co. Subdivision of Lot 12 of the Pancho La Canada, recorded in Book 30, page 38, Miscellaneous Records & La Canada Land & Water Co's Re-plat of Subdivision of Lot 12 of Rancho La Canada, recorded in Book 39, page 75, Miscellaneous Records, all records of the County of Los Angeles and extending from Flint Ridge Avenue as shown on said map of Flint Ridge, northerly to the northerly line of the Pancho La Canada, be and the same is hereby changed to and established as <u>Commonwealth Ave.</u> 12/26/16.

10

DATE

OLD NAME

NEW NAME

A116 Sht 34 A348 Sht

Barton Avenue

Laurel Avenue

Description: Said Earton Avenue being that certain road lying on each side of the southeasterly line of Lots 11, 12, 13, 14 and 15 and the northeasterly prolongation of the southeasterly line of said Lot 11, of a resurvey of Gunn & Hazzards Plat of the Cullen Tract as shown on map thereof recorded in Book 34, page 64, Misc. Records of Los Angeles County, extending from La Mirada & Whittier Road, northeasterly to the Los Angeles and Santa Ana Road.

Gubser Street

Emerald Avenue

A339 Sht 49


18 - 193

This being the time heretofore set for hearing on petition of name of Barton Avenue, East Whittier, to Laurel Avenue or Floret Avenue, said matter is called up, said petition is presented and read and a remonstrance signed by E. M. Wheatland, et al, protesting against the change of name of said Barton Avenue is also presented and read, whereupon, on motion of Supervisor Woodley, duly seconded and carried and in accordance with the recommendation of Supervisor Hamilton, it is ordered that said betition be granted, and that the name of Barton Avenue referred to in said petition be and the same is hereby changed to Laurel Avenue (Description of said street - opposite page) 1/15/17.

LOCATION

18 - 251

A petition signed by J. F. Cumberland and 22 others praying for the change of name of Gubser Street in Road District No. 1 to Emerald Ave. is presented; and on motion of Supervisor Norton, duly seconded and carried, it is ordered that the name of that certain Street or Road, heretofore unnamed, known as or called Gubser Street, being that certain Poad or Street lying along and on either side of the Westerly lines of Sec. 6, Twp. 1 S., R. S W. and Sec. 31, Twp. 1 N., R. S W. S. B. B. & M., and extending from Foothill Blvd. northerly to the 1/4 Section corner on the West line of said Section 31, be and the same is hereby changed to and established as <u>Emerald Avenue.</u> 3/5/17.



13 - 265

On motion of Supervisor Dodge duly seconded and carried, it is ordered and declared that the name of that certain street, heretofore unnamed, known as or called Sans Souci Street, Prospect Street or Altedena Drive, located in the 1st Poad District, and being that certain street, lying along the southerly line of Tract No. 2040 (MB 21, page 112) and extending from easterly line of said Tract No. 2040 (or its southerly prolongation) westerly to Lake Avenue, shown on map of Green's Subd. (MB 6, page 176) and al so including that certain parcel of land conveyed to County of Los Angeles for road purposes (deed 4794 - 32) be and the same is hereby changed to and established as Altadena Drive. 3/19/17.

LOCATION

18 - 290

A petition signed by "hedore C. Tanke, et al, praying for change of name of Westwood Lane to Tanoble Drive is presented and read; and on motion of Supervisor Norton duly seconded and carried, it is ordered that said petition be and the same is hereby granted and that the name of Westwood Lane Road District No. 1 shown upon Map of Tract No. 2141 (MB 21, page 192) be and the same is hereby changed to and established as Tanoble Drive. 4/16/17.

48 -

50				
	DATE	OLD NAME	NEW NAME	
A168 Sht 22		17th Street Collita Street or Gollita Street	17th Place 17th Drive	
		Roberto Street or Roberto Avenue	Mineral Avenue	
		Mesa Street	18th Place	
,				٠
				•

ň

.

18 - 317

LOCATION

A communication signed by C. T. Scholtz, dated May 8th, 1917, relating to a petition heretofore

filed with this Board praying for the change of name of 17th Street and other streets in Poad District No. 4 and a report by J. E. Pockhold, County Surveyor, dated May 12th, 1917, relating to said matter are presented and read and on motion of Supervisor McClellan, duly seconded and carried, it is ordered; that the name of that certain street, known as 17th Street, extending from Poberto Street, Roberto Avenue, (or Mineral Ave.) easterly to houndary line of City of Los Angeles (Palms Addition) as said 17th Street appears on Map of Arlington Heights Terrace Subd No. 1 (MB 9 - 166) be and the same is hereby changed and established as 17th Place; that the name of that certain Street known as Collita Street or Gollita Street, extending from Roberto Street, Roberto Avenue (or Mineral Avenue) easterly to Rimpau Avenue and from Fimpau Avenue easterly to boundary line of City of Los Angeles (Palms Add) as said Collita Street or Gollita Street appears on map of Arlington Heights Terrace Subd. No. 1 (MB 9, page 166) he and the same is hereby changed to and established as 17th Drive. That the name of that certain Street Known as Roberto Street, Roberto Avenue (or Mineral Avenue) extending from Mascot Street northerly to boundary line of the City of Los Angeles (Palms Add) as said Roberto Street or Roberto Ave., appears on Map of Arlington Heights Terrace Subd. No. 1 (MB 9, page 166) be and the same is hereby changed to and established as Mineral Avenue and that the name of that certain Street known as Mesa Street extending from Roberto Street, Roberto Avenue (or Mineral Avenue, easterly to boundary line of City of Los Angeles (Palms Add.) as said Mesa Street appears on map of Arlington Heights Terrace Subd. No. 1 (MB 9, page 166) he and the same is hereby changed to and established as 18th Place. May 21, 1917.



A72%121 Sht 15-16 Hovey Avenue, or Sierra Madre Road Sferra Madre Poad

Paca 54

A-193 Sht 50

Maine Street

Albany Street

18 - 335

18 - 353

LOCATION

A petition signed by Russ Avery, et al., requesting that the name of Hovey Avenue or Sierra Madre Foad be changed to and established as Sierra Madre Foad is presented and read, and on motion of Supervisor Dodge, duly seconded and carried, it is ordered that that certain public road heretofore unnamed, known as or called Hovey Avenue or Sierra Madre Road, lying along and on either side of the following described line: Beginning at the northwest corner of Section 15, Township 7 North, Range 12 West; thence easterly along section lines to the northeast corner of Section 14, Township 7 North, Range 11 West, be and the same is hereby changed to and established as <u>Sierra Madre</u> <u>Road.</u> 6/18/17.

Pege 54

52

A petition signed by Elizabeth H. Herx, et al, requesting that the name of <u>Maine St.</u> extending from Holliston Ave. (formerly Hill Ave.) to Hill Ave. (formerly Wabash Ave.) shown on map of iract No. 904 (MB 17, page 69), be changed to Albany St. is presented; and on motion of Supervisor Norton duly seconded and carried, it is ordered that said petition be granted and that the name of Maine St. as herein described be and the same is hereby changed to and established as <u>Albany St.</u> 7/10/17.

54							
		Date	OLD	NA ME		NET NAME	
A70	Sht 8		School	Street		La Canada Boulevard	•
							•
A369 A 94	Sht 22					Sherman Place	
	,	-				.	
							•
							U
					,		
							A

18 - 360

LOCATION

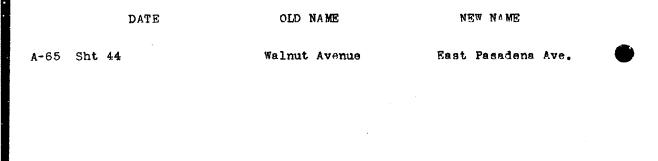
A petition signed by Frank H. Granger, et al, praying for the change of name of School St. in La Canada Road District No. 5 to La Canada Plvd. is presented and read and on motion of Supervisor Dodge, duly seconded and carried, it is ordered that the name of that certain public street or highway, heretofore unnamed, known as or called <u>School St.</u> extending from Mountain Ave. (from the West) southerly to Michigan Ave. shown on County Surveyor Map No. 7723 on file in the office of the Surveyor of Los Angeles, be and the same is hereby changed to and established as <u>La</u> <u>Canada Boulevard.</u> 7/23/17

18 - 367

A report by the County Surveyor dated July 24th, 1917, recommending that the name of that certain unnamed road at the Palma, lying southwesterly of Higuera Road and extending southeasterly from Washington St. be established as Sherman Place, is presented and read; and on motion of Supervisor McClellan duly seconded and carried, it is hereby ordered that the name of that certain public road or street in Road District No. 4, heretofore unnamed, known as or called Street, or Sherman Place which lies southwesterly of and adjoining lot 2 of Subdivision of the Southern portion of Re. Fincon de los Bueyes (MR 53-25) and which extends from Washington St. southeasterly to its southeasterly terminus, be and the same is hereby changed to and established as Sherman Place. 7/30/17.

54

~	~
	σ.



A353 Sht 23

First & Flower Sts. Overland Avenue

LOCATION

56


13

18 - 379

This being the time heretofore set for further hearing on petition for change of name of Walnut or Chapman Ave. to East Pasadena Ave., the matter is called up and on motion of Supervisor Norton, duly seconded and carried, it is ordered that the name of that certain highway in the County of Los Angeles running south from Foothil? Flvd. to Duarte Road, sometimes known and designated as <u>Chapman Ave</u>. and sometimes known as <u>Walnut Ave</u>. be and the same is hereby changed to and established as <u>East Pasadena</u> Ave. 8/6/17.

19 - 21

On motion of Supervisor McClellan, duly seconded and carried, it is hereby ordered that the name of that certain street or road heretofore unnamed, known as or called First St., Road to Palms, Road to Los Angeles or Flower St., located in Road District No. 4 shown on Map of Tract No. 84 (14-41)nn a map of Subd. of Lots 6, 7, and 8 or John D. Young Tr. (MR 28-79) on map of Elenda Young Tr. (MR 54-43) on Map filed in Case #2000 District Court of Los Angeles Co. and on Map of a portion of Ro La Ballona (MR 3-204 to 209) lying northerly of a straight line extending from SEly cor. of Candelaria Machado 21,84 acre parcel of land and the most Nly cor. of the Candelaria Machado 32,95563 acre parcel of land, as shown on aforesaid Map of a portion of Ro La Pallona excepting therefrom any portion thereof within the bdy. lines of any incorporated City; be and the same is hereby changed to and established as Overland Avenue. Sept. 24, 1917.



19 - 65

LOCATION

A report by the County Surveyor dated November 1?, 1917, recommending that the name of Azusa Canyon Road be changed to Cypress Ave. is presented and read and on motion of Supervisor Dodge, duly seconded and carried, it is ordered that the name of that certain street heretofore unnamed known as or called <u>Azusa Canyon Road, Covins Avenue</u>, or <u>Cypress Avenue</u>, extending from an angle in Azusa Canyon Road at the Northwest corner of Lot 9, Orange Pelt Tract (MR 37, page 67) in an easterly direction to Grand Avenue at the Northeast corner of Lot F, Tract No. 863 (MB 16, pages 138 & 139) be and the same is hereby established as <u>Cypress Avenue</u>, November 19, 1917.

58

	60				
		DATE	OLD NAME	NEW NAME	
	A-114 Sht 47 A335 A337		Puente & AzuseBridge Rd.	Irwindale Ave.	
	•			•	
					•
				•	
	All4 and A337 Sht 38-47		Azusa Street	Lark Ellen Ave.	•
	Sht 38-47				
ĺ					
					•
				•	
				,	
			in the second		:

LOCATION

ROAD BOOK

19 - 66

19 - 66

A report by the County Surveyor dated November 12, 1917, recommending that the name of Puente & Azusa Bridge Read be changed to Irwindale Ave. is presented and on motion of Supervisor Dodge, duly seconded and carried, it is ordered that the name of that certain Street heretofere unnamed, known as or called Puente & Azusa Bridge Road, Puente Azusa Bridge Road, Puente & Azusa Read, or Irwindale Ave. extending Northeny from Arreye Avenue at the Southeast corner of the Reichard TF. (MB 10, page 121) to Covina Blvd. at the Northwesterly corner of Tr. No. 2985 (MB 32-7) and extending Northerly from Covina Blvd. near the Southeasterly cerner of fractional N.E.† of N.W.† of fraetional See. 16, TWP. 1 S., R. 10 W. S.B.B. & M. to the portion of Foothill Blvd. extending Westerly from Easterly line of Lot 22, Subd. No. 2 Azusa Land & Water Ce. (ME 43 - 94) be and the same is hereby changed to and established as Irwindale Ave. 11/19/17.

A report by the County Surveyor dated November 12th, left, recommending that the name of Azusa Street be of Supervisor Dudge, duly seconded and carried, it is ordered that the name of that certain street hereter dumaned, known as, or called Azusa Street or Lark fill evenue, extending from Asusa Canyon Road at the R.E. of a pertion of Re La Buente (MB 12, pages 154 and 137 as Larr, Flace Ave. 11/19/17.

A report by the County Surveyor dated November 12th, 1917, recommending that the name of Azusa St be changed to Lark Ellen Ave., is presented; and on motif of Supervisor Dodge, duly seconded and carried, it is fore unnamed, known as, or called Azusa St. or Lark Ellen Ave.. extending from Azusa Canyon Rd at the N. B. cor of the S. E. t of the S. W. t of Sec. 10, Tp 1 S, R 10 W. S. B. B. & M. in a Sly direction to its Sly termimus at the S. E. cor of Lot 359 E. J. Baldwin's 5th St. Subd. of a portion of Ro. La Puente (M.B. 12established as Lark Ellen Ave.

Nov. 19, 1917.

19 - 99

In re change of name of Beverly Road to Reverly Glen Flvd.) Petition granted.

A petition signed by J. M. Danziser, et al, requesting that the name of Brown Canon and Beverly Foad, he changed to Beverly Glen Blvd. is presented and a report by the County Surveyor dated December 7, 1917, relating to said petition, is also presented; and on motion of Supervisor McClellan, duly seconded and carried, it is ordered that the name of that portion of that certain street or road, heretofore unnamed, known as or called Beverly Road, extending northerly from the westerly prolongation of the southerly line of Lot 37, Block 2, Tract No. 1033, Sht 1, shown on map recorded in MB 17 - 90 and 91, to the westerly prolongation of the northerly line of Lot 21, Block 82, Tract No. 1033, Sht 7, (MB 17, pages 122 and 123) he and the same is hereby changed to and established as <u>Peverly</u> Glen Boulevard. 12/17/17.

Platted on Cadastral Map Nº 156 B 149 By Minyshury 163 8 40 106 36

-1918-

19 - 116

In re Viola Ave. Road District No. 4) Order changing name to 5th St.

A petition signed by J. T. Steward, et al, requesting that the name of Viola Ave. Road District No. 4, be changed to East 5th St. is presented; and a report by the County Surveyor, dated Jan. 9, 1918, recommending that the name of Viola Ave. be changed to 5th Street is also presented and read and on motion of Supervisor McClellan duly seconded and carried, it is ordered that the name of that certain street heretofore unnamed, known as or called Viola Ave., extending easterly from Indiana Street to Laguma Street, shown on Map of E.S.Field's Occidental Heights Tr. (MR 15-99 & 100) and also extending southeasterly and easterly from the southerly prolongation of the westerly line of Lot 37, Block A, Ilona Heights (MB 13-73) to Bonnie Beach Place, shown on map of Hillvale Tr. (MR 14, pages 106 and 107) be and the same is hereby changed to and established as 5th Street, and it is also ordered that · ROAD BOOK

the name of that certain street, heretofore unnamed known as or called Laguna Street or Viola Ave. extending southerly from the northwesterly corner of Lot 37, Plock A, of aforesaid Ilona Heights Tr. to the northeasterly line of Lot 1, Plock P of said Ilona Heights Tr. be and the same is hereby changed to and established as 5th Street. 1/14/18.

Platted on Cadastrol Map Nº 200 By Kinstory

19 - 140

A-356 A-143

Sht 35

In re Change of name of) Acacia St. Rd. Dist. No. 4) to Arbutus Ave. Order) A petition signed by granting petition.) R. C. Wilcox, et al

requesting that the name of Acacia St. Rd. District No. 4 be changed to Arbutus Avenue, is presented; and on motion of Supervisor McClellan, duly seconded and carried it is ordered that said petition be granted, and that the name of that street heretofore known as or called Acacia Street, extending from Belgrave Avenue to Laguna & Florence Road, as shown on map of Tract No. 3158 (MB 33-28) be and the same is hereby changed to and established as <u>Arbutus Avenue</u>. 2/25/18.

19-143	In re change of name of Pine Ave. to Alpine Ave.	
A-174	Road District No. 4, order granting petition.) A petition signed by) A. J. Frumley, et al,
Sht 32	granting petition.	/ A. S. Franzey, St ar,

requesting that the name or <u>Pine Ave.</u> extending from Euclid Ave. northerly to Cedar Ave. as shown on Map of Tract No. 3025 (MB 35 - 43and 44) be changed to Alpine Ave. is presented; and on motion of Supervisor McClellan duly seconded and carried, it is ordered that said petition be granted and that the name of Pine Ave. as hereinabove described, be changed to and established as <u>Alpine Ave.</u> 2/27/17

19-146 A-311

Sht 22

In re change of name of) Hay Ave. to Hayworth Ave.) Road District No. 3.) Petition granted.)

On motion of Supervisor Woodley,

duly seconded and carried, it is ordered that the petition of F. W. Smith, et al, for change of name of Hay Ave. to Hayworth Ave. be granted and that the name of that certain street heretofore known as or called Hay Ave., extending from Sunset Blvd. to Santa Monica Blvd. as shown on map of Crescent Heights (MB 6 - 92 & 93) be and the same is hereby changed to and established as Hayworth Ave. 3/4/18

19 - 165

In re Order changing and establishing the names of Arlington Ave. Cabrillo Ave., Carson St., Madrona Ave., El Prado, Marcelina Ave., Western Ave., East Poad, Rorder Ave., and Redondo Boulevard, in the unincorporated Town of Torrance.

It is ordered

a 316

See C.F. 897 lst. That the name of that certain Street heretofore unnamed, known as, or called Arlington Ave., or Narbowne Ave., being all those portions of Parcels No.14, No. 15 No. 16, No. 17, No. 18, No. 19, No. 20, No. 21, No. 22 and No. 23, as shown on map filed in Superior Court of L. A. County. Gase No. B47645, lying southerly of the southeasterly prolongation of the southwesterly line of Block 15, Torrance Tr. (MB 22, 94 and 95); and also all that portion of that certain parcel of land, conveved to L. A. County by Deed 6436-21, lying southerly of the above described line and easterly of the southerly prolongation of the easterly line of Plock 46 above mentioned tract, be and the same is hereby changed to and established as <u>Arlington Avenue.</u>

A 316

2nd. That the name of that certain street heretofore unnamed, known as, or called Cabrillo Ave., being all those portions of Parcels No. 7, No. 11, No. 12, and No. 13, as shown on map filed in the above mentioned Superior Court Case, lying southerly of a line, which extends from the Northwesterly corner of Lot 1, Block 2 Torrance Tract above mentioned, to the northerly corner of Lot 1, Block 2, Torrance Tract, a bove mentioned and easterly of the easterly line of said Block 2 and its southerly prolongation and also all that certain parcel of land, conveyed to Los Angeles County by deed 6436-121, lying easterly of the southerly prolongation of the easterly line of Block 2, Torrance Tr. above mentioned, be and the same is hereby established as <u>Cabrillo Ave.</u>

A 316

3rd. That the name of that certain street heretofore unnamed, known as, or called Carson St. being Parcels No. 24, No. 25, No. 26, No. 27, and al' that portion of No. 28. lying southerly of the south line and westerly prolongation thereof of lot 55 Tract No. 2675 , MB 27 - 33) said parcels being shown on map filed in the above mentioned Superior Court Case, be and the same is hereby established as Carson Street.

4th. That the name of that certain street heretofore unnamed, known as, or called Madrona Avenue, being all those portions of Parcels No. 28, No. 29, No. 30 and No. 31 as shown on map filed in the above mentioned Superior Court Case. lying northerly of the South line and westerly prolongation thereof, of Lot 55, Tract No. 2675 above mentioned, he and the same is hereby established as Madrons Ave.

That the name of that certain street heretofore un-5th. named, known es, or called El Prado, being all those portions of Parcels No. 4, No. 5, No. 8, No. 9, No. 10, No. 11, as shown on map filed in the above mentioned Superior Court Case, lying northeasterly of, the Northwesterly and southeasterly prolongation of the northeasterly line of Lot S-32, Torrance Tr. shove mentioned and westerly of the southerly prolongation of the westerly line of Percel No. 3 as shown on map filed in the above mentioned Superior Court Case, be and the same is hereby established as El Prado.

That the name of that certain street heretofore un-6th. named, known as, or called Marceline Avenue, being all those portions of Parcels No. 12, No. 13, No. 14 and No. 15, as shown on map filed in the above mentioned Superior Court Case, lying northerly of the southeasterly prolongation of the southwesterly line of Block 15, Torrance Tr. above mentioned and westerly of the southerly prolongation of the easterly line of Plock 2. Torrance Tr. above mentioned he and the same is hereby established as Marcelina Avenue.

> That the name of that certain street heretofore un-7th. named, known as or called Western Avenue, heing all those portions of Parcels No. 2, No. 3, No. 4 and No. 8 as shown on map filed in the above mentioned Superior Court Case, lying easterly of the southerly prolongation of the westerly line of Parcel Bo. 3, showe mentioned, be and the same is hereby established as Western Avenue.

66

A 316

A 316

A 316

A 316

105

8th. That the name of that certain street heretofore unnamed, known as, or called East Road, being Parcel No. 1 as shown on map filed in the above mentioned Superior Court Case, be and the same is hereby established as <u>East Road</u>.

A 316

9th. That the name of that certain street heretofore unnamed, known as, or called Border Ave. or El Predo, being all these Pertions of Parcels No. 6, No. 7, No. 11 and No. 12 as shown on map filed in the above mendioned Superfor Court case, lying SWLY of the NWLY and SELY prolengation of the NELY line of lot S 32 being electrical time: Beginning at the most Ely off of lot 12, ELK 71, said Torrance Tr.; thence SELY in a dates the to the mest Ely off. of lot 3, Edd 1, torrance Ty; thence SELY in a direct line to most Mus of No. 1 in the 2, said Torrance Tr.; thence SELY in a direct line to the NWLY cor. of lot 1, Edd 1, the direct line to most Mus of No. 1 is the to the NWLY cor. of lot 1, Edd 1, the direct line to ind the same is hereby enanged to a direct by the widther Kys

10th. That the name of that certain street heretofore known as, or called Redondo Boulevard, Redondo Avenue, or El Prado, being all those portions of Parcels No. 6, No. 7, and No. 12, as shown on map filed in the above mentioned Superior Court Case, lying southwesterly of the following described line: Beginning at the most easterly corner of Lot 12, Block 71, Terrance Tract, above mentioned; thence southeasterly in a direct line to the most easterly corner of Lot 5, Block 1, said Torrance Bract be and the same is hereby changes to and established as Redondo Boulevard.

and Anton

April 1, 1918.

TROY N.

The performed D 1865, No. 1519; On metion of Supervisor Dodge, Ferdunyton Ew/DDW and a suly seconded and carried, it is Name, objectively provide and carried, it is That why fallening recommon ba, and the same dathereby CODS 1000 by Att Indeoly ed as Coble (1) That that contain the state the owner and the winaned or known HULLOCAL MARK SCIED, ST the central states ellong the Marine Thes, of Secs. 14 Twine Tailo Re HO Works, BU BE & M. NG CO INVALACTIONS 10, 10, 11 t. m. m. S. B. B. C. = IN PRESSY as Shorre Madeo Roya (2)) that the big of the CLASS CONTRACTOR as Howey Aves, being and converse adapt North Lines of See 1/2 the S. & R. June of S

ROAD BOOK

A 316

80

S.B.B.M.

NOAD BOOK

a 121

A 121

Sht 15

known as "A" Street, being that certain highway along the E line of Ng of Sec. 30, Twp. 8 N., R. 10 W. S. B. B. & M. shall hereafter be named and known as <u>"A" Street.</u>
(4) That that certain highway heretofore unnamed or known as Reede Road, being that certain highway along the E. line of Sec. 9, Twp. 7 N. R. 11 W. S. B. B. & M. shall hereafter be named and known as Reed Road. 4/10/18.

(3) That that certain highway heretofore unnamed or

19-194

A-114

Sht 38

 c_{2}

()

In re Maple Ave. Road) On motion of Supervisor McClellan Dist. No. Order Estab-) duly seconded and carried, it is lishing name.) ordered that,

the name of that certain unnamed road or highway, southerly Lot 345 F.J.Raldwin's 5th Jubd. of a portion of of and adjoining the southerly line of/Ro. La Puente
(MB 12-134-135) extending from easterly line of Glendora
Road to easterly line of Griffith Ave. be and the same is hereby established as Maple Avenue. 4/24/18.

19-262

175

+, *0

In re Order establish-) On motion of Supervisor Dodge, ing name of Shade Lane)

duly seconded and carried, it is ordered that the name of that certain highway heretofore unnamed, known as or called <u>Shade Lane</u>, extending southeasterly from Rivera and Stewart Lane Road to Orange Avenue and being that certain highway acquired by the County of Los Angeles by deed 706-164, be and the same is hereby established as <u>Shade Lane</u>. 7/22/18.

19-288 On motion of Supervisor McClellan, duly seconded and carried, it is ordered that the name of that certain street in the metofore known or as called <u>Anna Street</u> extending from Wright Foad, to its terminus easterly of Wilcox Avenue as shown on map of Tract No. 180 (MB 13-198) be and the same is hereby changed to and established to <u>Santa Ana Street</u>. Sept. 3, 1918.

19-293 On motion of Supervisor Delorey, duly seconded and carried, it is hereby ordered that the name of that certain streat heretofore known as or called Olive St. as shown upon map of Tract No. 3078 (MB 31-48) and extending from Louise St. northerly to Lynwood Road be and the same is hereby changed to and established as <u>Birch Street</u>. Sept. 18, 1918.

19-365 On motion of Supervisor McClellan, duly seconded and carried, it is hereby ordered that the name of that certain street or road, located in Road District No. 4, County of Los Angeles, heretofore known as or called <u>Berlin Avenue</u>
Sht 25 extending from Prairie Avenue (formerly Centennalia Ave.) easterly to Cypress Ave. as shown on maps of Tract No. 874 (MB: 17-110-111) and MB: 18-133 & 136), be and the same is hereby changed to and established as <u>Bergren Avenue</u>. rebruary 7, 1919.

20-26

-. L

20-31

19-368 On motion of Supervisor Cogswell, duly seconded and A-147 carried, it is ordered that the name of that certain Sht 43 highway heretofore known as or called <u>Harrington Ave</u>. extending southerly a distance of 630 feet from the southerly line of Hellman Ave., as shown on map of Ramona Acres Plat 2, Sheet No. 3, (MB: 17-26-27), be and the same is hereby changed to and established as <u>Midwick Drive.</u> Feb. 10, 1919.

-1919-

A petition signed by C. Weesner and 13 others, requesting that the name of <u>Crites Street</u> extending from the easterly line of Eagle Rock Avenue to westerly line of Lot 89, as shown on Myers and Kulli's Annandale Heights Tr. (MB 9-145), be changed to and established as Crestwood Way is presented and on motion of Supervisor Woodley, duly seconded and carried, it is ordered that said petition be granted, and that the name of Crites Street as herein described, be and the same is hereby changed to and established as <u>Crestwood</u> Way. 5/19/19

A report by the County Surveyor dated May 22nd, 1919, relating to the petition of T. A. Gillum, et al, heretofore presented to this Board, for change of name of <u>Oakhurst St</u>. to <u>Fuller Ave</u>. and recommending that the name of said street be changed as requested in said petition is presented and on motion of Supervisor Woodley duly seconded and

carried, it is ordered that the name of that certain street,

71

being lot 49 Plummer Place (MB 8-31), which was declared a public highway by the Board of Supervisors, Feb. 4th, 1913, as noted in Road Book 14-74, heretofore known as or called <u>Oakhurst St.</u> and extending from Fountain Ave. to Santa Monica Blvd. through said Plummer Place, be and the same is hereby changed to and established as <u>Fuller Ave.</u> And on motion of Supervisor Woodley duly seconded and carried, it is ordered that a copy of report of the County Surveyor in the matter be furnished the petitioners. 5/23/19.

20-55

1.55

A petition signed by E. S. Gosney, et al, for change of name of Luverne Ave. to Catalina Ave. having been heretofore presented to this Board, a report by the County Surveyor dated June 24th, 1919, recommending the granting of said petition, is presented: and on motion of Supervisor Cogswell, duly seconded and carried, it is ordered that said petition be granted and that the name of that portion of <u>Luverne Ave.</u> as shown on map of Pasadena Highland Tr. (MR 24-99) extending southerly from New York Ave. as shown on said map, to northerly boundary line of City of Pasadena, be and the same is hereby changed to and established as <u>Catalina Ave.</u> June 27, 1919.

A-174 Sht 32

.20-61

A petition signed by J. W. Buzzell, et al, requesting that the name of Oak Ave. Road District No. 4, be changed to Short St. is presented: and on motion of Supervisor McClellan, duly seconded and carried, and in accordance with a recommendation by the County Surveyor, it is ordered that the name of that certain road or street, heretofore unnamed, known as or called <u>Oak Ave.</u> located in Road District No. 4 and extending from Euclid Ave. southerly to Orchard Ave. as shown on map of Tract No. 3022 (MB 35-43 and 44), be and the same is hereby changed to and established as Short Street. July 7, 1919.

20-83 A-311 Sht 22 A report by the County Surveyor dated July 31st, 1919, recommending that petition of Charles L. Munro, et al, for change of name of Stanley Ave. south of Fountain Ave. to Spaulding Ave. be granted, is presented on motion of Supervisor Woodley, duly seconded and carried, it is hereby ordered, that the name of that certain highway heretofore known as or called <u>Stanley Ave.</u> extending from Fountain Ave. to Santa Monica Blvd. (formerly Santa Monica Ave.) as shown on map of Tract No. 450 (MB 16-158 and 159) and <u>Stanley Ave.</u> extending from Santa Monica Blvd. to the southerly line of McNair Flace, as shown on map recorded in MB 22-40, be and the same are hereby changed to and established as <u>Spaulding Ave.</u> Aug. 11, 1919.

A-195

20-84 On motion of Supervisor Bean, duly seconded and carried, and A-86 in accordance with the recommendation of the County Surveyor, A-195 it is ordered that the petition of Western Extension Co. for Sht 22 change of names of certain streets in tracts Nos. 1446 and 1601, be granted: and that the names of the following described streets, as shown upon map of Tract No. 1446 (MB 20-34 and 35) and upon map of Tract No. 1601 (MB 21-6 & 7) are changed and established as follows:

A-86 1st. That the name of <u>28th Ave.</u> from Adams St. to Westhaven
A-195 St. (formerly Pine St.) be and the same is hereby changed and est-blished as <u>Vancouver Ave.</u>

A-195 2nd. That the name of <u>29th Ave.</u> from Adams St. to Westhaven St. Sht 22 (formerly Pine St.), be and the same is hereby changed to and established as Calais Ave.

A 195 3rd. That the name of <u>30th Ave.</u> from Adams St. to Westheven St. (formerly Pine St.) be and the same is hereby changed to and established as <u>Marne Ave.</u>

> 4th. That the name of <u>31st Ave.</u> from Adems St. to Westnaven St. (formerly Fine St.) be and the same is hereby changed to and established as <u>Verdun Avenue.</u>

A-86 5th. That the name of <u>Spruce St.</u> from the southeasterly A-195 line of the aforesaid fract No. 1601, to a line midway between 31st. Ave. (which name is changed to Verdun Ave. by this order) and Alsace Ave. (formerly 32nd Ave. be and the same is hereby changed to and established as <u>Ferndale</u> <u>St.</u> August 2, 1919.

ROAT POOK

Sht(4 (36 A (67 (360 Sht 36

-0-101

On motion of Supervisor Cogswell, duly seconded and carried, and in accordance with recommendations of the County Surveyor, it is ordered that names of certain highways be, and they are hereby changed as hereinafter specified, to-wit:

First: That the name of <u>Federico St.</u> as shown on map of Home Acre Tr. (MB 10-154-155), from the southerly prolongation of the westerly line of Lot 1, said Home Acre Tr. to be northerly prolongation of the easterly line of Lot 162, said Home Tr. is changed to and established as <u>Michigan Ave</u>.

Second: That the name of <u>College St.</u> extending from Brooklyn Ave. as shown on map of the Sales Tr. (MR: 28-74) northerly line of Sec. 31, Twp. 1 South, Range 12 West, S.B.M. is changed to and established as <u>Brannick St</u>. Third: That the name of <u>Frankie St.</u> from the southerly line of Brooklyn Ave. to the northerly line of Federico St. (known as Michigan Ave.) and from the southerly line of rederico St. (known as Michigan Ave.) to the southerly terminus of Frankie St. all as shown on map of Home Acre Tr. (MB: 10-184 and 155) is changed to and established es <u>Richards St.</u> Aug. 29, 1919. <u>Mothed on Cadastral Map No.</u> by

20-107 Sht 22 A-311 OK On motion of Supervisor Woodley, duly seconded and carried it is ordered that the petition for change of name of <u>Citrus Ave.</u> Road District No. 3, to <u>Orchid Ave.</u> be granted and that the name of that certain street heretorore known as or called <u>Citrus Ave.</u> or <u>Olive Ave.being</u> Olive Ave. as shown on map of the Hollywood dighland Ave. Tr. (MB: 8-5), and extending from Santa Monica Blvd. to Emelita Ave. be and the same is hereby changed to and established as <u>Orchid Avenue.</u> August 29, 1919.

75

(32

(119 (120

(333 (347

(350 (351

Sht (33 (32 (36

> (333 (350

102 8 241

20-102

Sht(33 (36

76

On motion of Supervisor Woodley, duly seconded and carried and in accordance with the recommendations in the foregoing report, it is ordered that the names of highways, referred to therein, be and they are hereby changed to and established as hereinafter designated, to-wit:

First. That the name of that certain highway heretofore unnamed, known as or called <u>Jaboneria Road</u>, <u>Tweedy Road</u>, <u>County Road</u>, <u>Santa Gertrudes Road</u>, <u>Santa Gertrudes Road</u>, <u>No. 2 or Hunts Crossing Road</u>, extending southeasterly from ' Laguna & Florence Road, at or near the Northeast corner of the property shown on map of the Lugo Home Tr. (MR 99-36), to and along the northeasterly line of Tract No. 3327 (MB 36-38) and southwesterly along the southeasterly line of said Tract No. 3327 and continuing southwesterly to that certain road shown along the southwesterly line of Block B Tract No. 212 (ME 14-54 and 55), thence southeasterly along said last mentioned road to the easterly line of said Tract No. 212, be and the same is hereby changed to and established as Vernon & Downey Road.

Second. That the name of that certain nighter deretofore unnamed, known as, or called, <u>Hunts Grossies Read</u>, or County Road, extending easterly and southerstands from



(119 A(333 (350 Sht (32

(36 -

0 : 36

Compton and Jaboneria Road at the northwesterly corner of the Subdivision of Lot 6 of the I. Heyman Tract (M R 59, page 19) to Santa Gertrudes Road, as shown on, map recorded in Book 2181 pages 249 and 250, be and the same is hereby changed to and established as <u>Hunts Crossing</u> <u>Road</u>.

3rd. That the name of that certain highway heretofore unnamed, known as, or called <u>Bangle Road</u>, extending about 1500 ft. northerly from the first angle in Telegraph and Jaboneria Road southwesterly from Anaheim Telegraph Road and shown on County Surveyor's Map No. 7708, Sheet 1, on file in the office of the Surveyor of Los Angeles County be and the same is hereby changed to and established as <u>Bangle Road</u>.

4th. That the name of that certain highway here ofore unnamed, known as or called <u>Telegraph</u> and Jabonaria Road, <u>Telegraph</u> and Jobonaria Road, <u>Telegraph</u> and Jabonaria <u>Road</u>, <u>Santa Gertrudes Road</u> and shown on County Surveyor's <u>Map No. 7708</u>, Sheet 1, extending southwesterly from Anaheim Telegraph Road to Vernon and Downey Road, (formerly Tweedy Road) as shown on Map of Tract No. 3327 (M B 36, page 38), be and the same is hereby changed to and established as <u>Telegraph</u> and Jaboneria Road.

5th. That the name of that certain highway heretofore unnamed, known as or called <u>Gallatin and Old River School</u> House Road, <u>Gallatin & Cld River School House Road</u>, <u>Gallatin tin Road</u>, <u>School House Road</u>, <u>Old River School House Road</u>, and <u>Old River & Gallatin School House Road</u>, extending southwesterly from Hunts Crossing Road, as shown on map of Tract No. 1290 (M B 20, page 155) to the Compton and Downey Road, as shown on County Surveyor's Map No. 7583, Sheet 3, be and the same is hereby changed to and established as <u>Old River School Road</u>.

A-350 Sht 36

> A(119 (350

Sht 32 🧹

(119

.Sht 32

350

A

6th. That the name of that certain highway heretofore unnamed, known as or called <u>Alley</u>, <u>Compton and Downey Road</u>, and <u>Rives Avenue</u>, extending northeasterly from Compton and Downey Road (at or near the westerly corner of Lot E of the Ro. Santa Gertrudes, Subdivision for the Santa Gertrudes Land Association (M R 1, page 502) as shown on County Surveyor's Map No. 7943, and northeasterly along the northwesterly line of Rives Tract (M B 8, page 177), to Hunts Crossing Road, as shown on County Surveyor's Map No. 7708, Sheet 2, be and the same is hereby changed to and established as <u>Rives Avenue</u>.

A-350 Sht 32

∧ 350 Sht 32 ✓

That the name of that certain highway heretofore un-7th. named, known as or called Horton Drive, extending from Compton and Downey Road, southwesterly about 1200 feet, as shown on County Surveyor's Map No. 7576, Sheet 1, be and the same is hereby changed to and established as Horton Lane. 8th. That the name of that certain highway heretofore unnamed, known as, or called Compton and Downey Road, Eucalyptus Avenue, Old River School House Road, extending northwesterly from College Avenue along the northeasterly line of Lot E, as shown on Map of the Ro. Santa Gertrudes Subdivision for the Santa Gertrudes Land Association (M R 1, page 502) and continuing northwesterly to the Gallatin and Old River School House Road as shown on County Surveyor's Map No. 7583, Sheet 3, be and the same is hereby changed to and established as Downey Compton Road.

Sht <u>32</u>√ A <u>350</u> 9th. That the name of that certain highway heretofore unnamed, known as, or called <u>County Farm Road</u>, extending Northwesterly from College Avenue to its terminus along the Southwesterly line of Lot I as shown on map of Ro Santa Gertrudes Subdivision for the Santa Gertrudes Land Association (MR 1-502) be and the same is hereby changed to and established as <u>County Farm Drive</u>.

Sht <u>32</u> A <u>120</u>

10th. That the name of that certain highway heretofore unnamed, known as or called <u>Ocean Avenue, College Avenue,</u> <u>College Road No. 1</u>, <u>Valley Road</u>, <u>Gounty Road</u> or <u>Road to</u> <u>Downey</u>, extending Northerly from State Street as shown on Map of Tract No. 2054 (MR 21-129) to a line drawn at right angles to the Northwesterly line of Lot 4, Block 2, Traot No. 1973 (MB 22-188) from the angle print in the Westerly line of said Lot 4, be and the same is hereby **Charged** to and established as <u>Ocean Avenue</u>.

Sht 32 II.a. That the name of that certain highway heretofore (119 unnamed, known as or called <u>College Avenue</u>, Valley Boad <u>Callatin Ed</u>, <u>Count</u> <u>Road to Dewney</u>, <u>Downey and Clearwater Road</u>, <u>Public Road</u> **by** prescription and <u>Old Wilmington Road</u>, extending No easterly from a line drawn at right angles to the North westerly line of Lot 4, Block 2 (MB 22-188) from the angle in Westerly Nine of said Lot 2, to Vernon and Dewney Road (formerly Santa Gertrudes Road No. 2) and the mame of Fract No. 212 (MB 14-54 and 55) be and the mame is hereby changed to and established as <u>College</u> Avenue:

80

Sht <u>32</u> A(<u>119</u> (<u>350</u> Sht <u>33</u> A 350 12th. That the name of that certain highway heretofore unnamed, known as or called County Road, Santa Gertrudes Road, Valley Boulevard, Valley Road, Long Beach Avenue, Gallatin & College Road, Grawford Street, College Road, or College Road No. 1, extending Southwesterly from Vernon & Downey Road (formerly Santa Gertrudes Road No. 2) as shown on map of map of Tract No. 212 (MB 14-54 and 55) along the alignment as shown on Gounty Surveyor's Map No. 7676, Sheet 1 and continuing Southwesterly to Curtain Road at or near the southerly corner of Lot F as shown on map of Ro Santa Gertrudes subdivigue for the Santa Gertrudes Land Association (MR 1, page 502) be and the same is hereby changed to and established as Crawford Street, 13th. That the name of that certain highway beretofore unnamed, known as or called College Road To. S -County Road or Gellege No. 5 Road extending Muchaesterly from Gallatin & College Road, Flownown on any Lot Times No. 2723 (MB 27, page 84) to the southwesters of the Southern Pacific Ballread Company (Banta And B elector way line as shown on the starty Sortes as a Map New be and the same is hereby changed to an antipart and a second the hereby 14th ... That the mean of the torrest at the unnamed, knows as offering Street

and <u>Clern Gund</u> and 1228, page 15 Road (formerly Golders (formerly Golders Road)

changed to and material and a state of the

n Pattona

bak

NOAD BOOK

Sht 33

A 119

A 350

Sht 32 Sht 33

Sht <u>33</u> / A <u>119</u> A 389 15th. That the name of that certain highway heretofore unnamed, known as, or called <u>First Street</u>, <u>Front Street</u>, <u>Santa Gertrudes Road</u>, <u>County Road</u>, or <u>Downey</u>, <u>Norwalk and</u>

Orange County Line Road, being the first street Northeasterly of the Southern Pacific Railroad Company (Santa Ana Branch) right of way and extending from College Avenue (formerly County Road) to the beginning of a curve concave to the Southwest, designated as Engineer's Station 72+61.14 on County Surveyor's Map No. 7729, be and the same is hereby changed to and established as <u>First Street</u>. 16th. That the name of that certain highway, unnamed, known as or called <u>New Street</u>, extending Northeasterly from the Southwesterly line of Lot 8, Block 9 as shown en map of the Tract of the Downey Land Association (Mr 2, page 434), to the Southwesterly line of Gramine Street, as shown on County Surveyor's Map No. 7676, Sheet 1, be and the same is hereby changed to and est-

That the name of that certain highway heretains unnamed, known as or called College Read, College Read Neg 2, Curtin and Bacon Road, or County Road, extended Mertheasterly from Curtain & Bacon Road as shown on Dounty-Surveyor Neg 3265, at a point westerly of the Damay Censtery as shown on Map No. 219 on file in the sector of the Recorder, to Cerritos Avenue as it extended source with stone the easterly line of Lot 1, fractional Sector 9, Twp. 3 South, Range 12 West, shown on map an about Source Curtudes subdivided for the Santa Certa Sector State Sector (MR 1, page 502), be and the same in mercetain state of the same in

Sht 33

350

82

18th. That the name of that certain highway heretofore unnamed, known as, or called College Road No. 2, County

Note: This is Road, or Cerritos Avenue, extending Northeasterly, North-SWly in Orig. erly and Northeasterly along the Southwesterly lines of but should have been SElj Blocks 20 and 3, Bixby's Subdivision (MR 2, pages 234 and There is no doubt of the intent so it 235) and along the easterly line of fractional Sections 16 will not be necessary to and 9. Township 3 South, Range 11 West, as shown on map of have same the Ro Santa Gertrudes subdivided for the Santa Gertrudes corrected.

> Land Association (MR 1, page 502) and along the Northwesterly line of fractional Section 10, said Township and Range and its continuation Northeasterly to First Street (formerly Santa Certrudes Road as shown on County Surveyor's Map. No. 7729 be and the same is hereby changed to and established as Cerritos Avenue.

19th. That the name of that certain nighway heretofore unnamed, known as or called Curtis & King Road, or Foster Roady extending easterly from Cerritos Avenue at a point near the Southwest corner of the Northwest guarter of Sec. 15, Two, S. South, R. 12 West, In Ro Santa Certrudes Subd. for the Santa Certrudes Land Association (MR 1, page 502) to the Southeast corner of the Northeast quarter of Sec. 14, aforesaid Township and Respective and the same is hereby changed to and established an independent r paragraph 21st That the name of that servain har as heretofore unsee page

> named, known as or called Horven & Schuller Road or Hall Road, extending easterly along the source time of Block Q, as shown on map of the donka Consumation Santa Gertrudes Land Association (MR 1, page 502), to the

dided for the

Sht <u>33</u> V A <u>350</u> Northeasterly line of the Southern Pacific Railroad Company (Santa Ana Branch) right of way as shown on County Surveyor No. 6307; thence Southeasterly along the Northeasterly line of said right of way to Woodruff Ave., be and the same is hereby changed to and established as Hall Road.

22nd. That the name of that certain highway heretofore

Ball Road extending Southeasterly, along the Southwesterly

unnamed, known as or called Ball & Brookshire Road or

line of that certain property shown on map recorded in

83

Sht <u>33</u> A. 389-A-0.K

Sht 33 A 350 1-0

Sht 33%36 A 350 Book 6583, pages 293 and 294 of Deeds from Crawford St. (formerly Valley Blvd.) as shown on said map, be and the same is hereby changed to and established as <u>Ball Roek</u> <u>23rd.</u> That the name of that certain highway heretofore unhamed, known as or called <u>Ball & Brookshire Road</u> extending Northeasterly from Ball Road (formerly Ball and Brookshire Road) along the Southeasterly line of Parcels 8 and 6 as shown on map recorded in Book 6583, pages 295 and 294 to the Lexington & Gallatin Read, as shown on County Surveyor Map No. 7676, Sheet 1, be and the same is hereby changed to and established as <u>Brookshire Road</u>. <u>24th</u>. That the name of that certain highway heretofore unsamed, known as or called <u>Santa Gertrudes Road</u>, ex-

tending in a general Southwesterly direction from Analog m Telegraph Road, along and adjacent to the Northwesterly and Southwesterly lines of Block K along the Northwesterly and Southwesterly lines of Block H and alo the Southeasterly lines of Blocks G C and B to Santa Gertrudes Road No. 2, all as shown on Map of Tract No. 21

(MB 14, pages 54 and 55) be and the same is hereby changed to and established as Santa Gertrudes Road.

25th. That the name of that certain highway heretofore unnamed, known as or called Santa Gertrudes Road No. 2 Downey & Little Lake Road, or Easy Street, extending Southeasterly along the Northeasterly line of Block R as shown on Map of Ro Santa Certrudes subdivided for the Santa Gertrudes Land Association (MR 1, page 502) from Lexington & Gallatin Road to its Southeasterly terminus near the Northeasterly corner of Lot R, Ro Santa Gertrudes Subdivided for the Santa Gertrudes Land Association (MR 1, page 502) be and the same is hereby enabged to and established as Easy Street.

26th, That the name of that pertain alphway heretofore Achown as or called Downey & Santord Bridge Road unnamed. or Septions Brildge & Mays Montelon Conventions for a general a shell an arriver of Northeastersky-direction merly Santa A TOTAL TO DESCRIPTION OF THE PARTY OF Gertundles-Read- action 68 (MB 20, d also

thet representation that

N 200 1 Augo Man Personal

established as

11988/11

<u>Stor</u>

ROAD BOOK

eet.

347

Sht 33

A-347

A-350

20-112

Sht <u>33</u> 34

A-117

a-347 A-348

A-351

86

27th. That the name of that certain highway heretofore unnamed, known as or called County Road, Downey, Norwalk & Orange County Line Road, and Santa Gertrudes Road, extending in a general Southeasterly direction from the beginning of a curve concave to the Southwest designated as Engineer's Station 72+61.14 as shown on County Sur⁴ veyor's Map No. 7729, to that certain highway running North and South along the 1/4 quarter section line in the E 1/2 of Sec. 11, Twp. 3 South, R. 12 West, in Ro Santa Gertrudes Subdivided for the Santa Gertrudes Land Association (MR 1, page 502) be and the same is hereby changed to and established as <u>Downey Norwalk Road</u>. Aug. 29, 1919.

On Motion of Supervisor Cogswell duly seconded and carried, and in accordance with the request of the County Surveyor, it is ordered that the name of that certain highway heretofore unnamed, known as or called <u>Center Street</u>, <u>County Road</u>, or <u>Artesia Avenue</u> and extending easterly along the North line of Sections 26 and 25, Twp. 3 South, Range 12 West, and along the North lines of Sections 30, 29, 28, 27 and 26, Twp. 3 South Range 11 West, in Ro Los Coyotes as shown on County Surveyor's Map No. 6282, be and the same is hereby changed to and established as <u>Center Street</u>.

Sept. 5th, 1919.

13

20 - 126

Sht 6

A-87

Sht 33 4

A-347

A-350

On motion of Supervisor Woodley, duly seconded and carried, and in accordance with a recommendation by the County Road Commissioner, it is ordered that the name of <u>75th_Street</u> as shown on map of Allen Tract (MB 7-117) and map of E. W. Lee's 75th Street Tract (MB 11-38), extending from Moneta Avenue westerly to the easterly boundary of the city of Los Angeles, be and the same is hereby changed to and established as <u>87th Street</u>. Sept. 26, 1919.

(Paragraph 20 omitted from page 82 this book.)

20th. That the name of that certain highway heretofore unnamed, known as, or called <u>Zinn Road</u>, extending easterly from the Northwesterly line of fractional Section 16, Twp. 3 South, Range 12 West, in the Ro Santa Gertrudes Subdivided for the Santa Gertrudes Land Association (MR 1, 502), along the Northerly line of fractional Section 16 and the Northerly lines of Sections 15 and 14 aforesaid township and range, to the Westerly line of the official bed of New San Gabriel River, be and the same is hereby changed to and established as <u>Zinn Road</u>. August 29, 1919.

20-138On motion of Supervisor Bean, duly seconded and carried andSht 40in accordance with the recommendation of the County Surveyors,A-370it is ordered that name of <u>Remington Street</u> as shown on mapof Tract No. 3131 (MB 32, page 68) be and the same is hereby
changed to and established as <u>Columbus Avenue</u>. Oct. 8, 1919

20-158

Sht 49 " 50 A-365 On motion of Supervisor Cogswell, duly seconded and carried, it is ordered that the name of that certain highway heretofore unnamed, extending from Base Line Avenue, northerly to Miramar Avenue, along the easterly line of the Southeast Quarter of Section 33, Township 1 North, Range 8 West, S. B. M. be and the same is hereby established as <u>Forbes Avenue</u>. Oct. 29, 1919.

19-390 Sht 22 A-311 A petition signed by Samuel E. Farcat, et al, requesting that the name of <u>Holland Avenue</u> Road Division No. 301, be changed to Sycamore Avenue, is presented and on motion of Supervisor McClellan, duly seconded and carried, it is ordered that said petition be granted, and that the name of that certain street lying between Santa Wonice Blvd. and Fountain Ave., heretofore unnamed, known as or called Holland Avenue, as shown on Map of Tract No. 1658 (MB 20 page 64) be and the same is hereby changed to and established as <u>Sycamore Avenue</u>. March 21, 1919.

20-172 Sht 4 A-304 A report by the County Surveyor dated October 31st, 1919, referring to petition of C. C. Phillips, et al, for change of name of University Avenue to East Sixth and recommending that the name of University Avenue be changed to Sixth Street is presented; and on motion of Supervisor Bean, duly seconded and carried, it is ordered that the name of University Avenue, extending easterly from Indiana Street, to South Rowan Street (formerly Hodge St.) as shown on map of E. S. Field's Occidental Heights Tr. (MR 15, pages 99 and 100) and extending easterly from Laguna Street, as shown on map of Ilona Heights Tr. (MB 13, page 73) to Downey Road, as shown on map of Hilldale Tr. (MB 14, pages 106 and 107) be and the same is hereby changed to and est-blished as S<u>ixth Street</u>.

November 5, 1919.

13

Platted on Cadastral Map Nº

88

ROAD BOOK

20-232 On motion of Supervisor McClelland duly seconded and carried and in accordance with recommendation by the
 Sht 25 County Surveyor, it is ordered that the name of <u>Virginia</u>
 A-167 <u>Avenue</u>, extending easterly from Burleigh Avenue, shown on map of Tract No. 1391 (MB 21, page 73), to the westerly line of Lot D of Burleign (MB 13, pages 122 and 123) be and the same is hereby changed to and established as <u>Shirley</u>
 <u>Avenue</u>. January 7th, 1920.

F.W.Haskell April-1920

20-224

A-337

A-342 A-385

Sht 47

48

- 1920 -

On motion of Supervisor Cogswell, duly seconded and carried it is ordered that name of that certain street, known as or called Budillo Avenue, or Badillo Street, extending from Lark Ellen Avenue (formerly Azusa Street) to the westerly boundary line of the City of Covina shown on County Surveyor Map No. 3599 of Los Angeles County, also extending from the easterly boundary line of the City of Covina to Lyndan Avenue as shown on the following Maps: First. That certain map recorded in Book 4261, page 115 of deeds; Second. Map of Phillips Tract (MR 9, page 304). Third. Map of Partitions of Hollenbeck Ranch, shown on Recorder's Filed Map No. 144 of Los Angeles County. Fourth. That certain map recorded in Deed Book 6919, page 85, be and the same is hereby changed to and established as <u>Badillo Street</u>.

Decomber 29, 1919.

20 -246 A-174 A-321 A-350

Sht 32

On motion of Supervisor McClellan, duly seconded and carried, and in accordance with the recommendation of the County Surveyor, it is ordered that the name of that certain road, heretofore unnamed, known as, or called Morton Road, Morton County Road, or Wright Road, extending in a general southerly direction from Downey and Florence Road to northerly terminus of Gibson Street, along the following described line: Beginning at the Northeast Corner of the Westerly ten acres of Lot 4 of Downey & Hellman Tract, (MR 3, page 31); thence southerly along the easterly line of the westerly ten acres of said to the Sly line of said Lot 4: Lot 4/ thence S 832° E. 298,92 feet along the southerly line of said lot No. 4 to a point; thence S 19. 40' W. 1671' feet to a point; thence S 21. 00' W. 1086.05' feet to the center line of a 33 ft. Road; thence continuing S 21° 00' West, 24.93 chains more or less to a point; thence 21° 15' West 9.33 chains mor or less to a point; thence N 70* 30' W. 5.74 chains more or less to a point; thence S. 12 * 30' W. 20.11 chains more or less to a point; thence S. 9. 30' W. 26.57 chains more or less to Northerly Tine of Lot 1, Range 9 of Temple & Gibson Tract (MR 2, pages 540 and 541); thence N. 83. 00' W. 12.24 chains more or less along the northerly line of Temple and Gibson Tract to the northerly terminus of Gibson Street shown on said last mentioned map, be and the same is hereby changed to and established as Wright Road. January 19, 1920.

90

20-247 A-174

Sht 32

On motion of Supervisor McClellan, duly seconded and carried, and in accordance with a recommendation by the County Surveyor, it is ordered that the name of that certain road, heretofore unnamed, known as or called Morton Road, shown on County Surveyor Map No. 6756 of Los Angeles County, extending easterly from the southerly prolongation of the easterly line of that portion of Bullis Road (50 ft. wide) which lies easterly of Lot 1297, Tract No. 3335 (MB 36, page 42); thence S. 70* 30' E. 62.86 chains more or less to a point; thence N: 19* 00' East 14.70 chains more or less to a point; thence S. 70° 15[†] East 29.20 chains more or less to center line of Wright Road; thence continuing S. 70° 15' East 42.70 chains more or less to easterly terminus of said Morton Road, be and the same is hereby established as Morton Road. 1/19/20.

A-117 A-347 A-348 Sht 31 " 34

-34

20-283

On Motion of Supervisor McClellan duly seconded and carried, and in accordance with a recommendation by the County Surveyor, it is ordered that the name of that certain , highway, heretofore unnamed, known as, or called Westminster Avenue, Westminister Avenue, Carmenita Avenue, Carmenita Road, or County Road extending southerly from the Northwest corner of fractional Section 9, Twp. 3 S. Range 11 West in Ro Los Coyotes, shown on County Surveyor's Map No. 6282, to the Northeast corner of Southeast quarter of Sec. 5, Twp. 4 South, Range 11 West, in Ro Los Coyotes, shown on County Surveyor's Map No. 6282, to the Northeast corner of Southeast quarter of Sec. 5, Twp. 4 S. Range 11 West, in Ro Los Coyotes shown on County Surveyor's Map No. 6282, be and the same is hereby changed to and established as Carmenita Road. March 3, 1920.

20-284

A-100 Sht 35

19-295

A-67

Sht 4

name of Bernal Street, be changed to Corona Street, is presented and a report by the County Surveyor dated March 4th, 1920, recommending that said petition be granted L.C.T. 4-16-20 is also presented and on motion of Supervisor Cogswell. duly seconded and carried, it is ordered that the name of Bernal Street, as shown on Map of Grider & Hamilton Subdivision of easterly portion of Bell Tract (ME 3, page 36) and extending from Bell Avenue, as shown on shaid Map southerly to Florence Avenue, be and the same is hereby changed to and established as Corona Street. On motion of Supervisor Cogswell, duly seconded and carried, and in accordance with a recommendation by the County Surveyor, it is ordered that the petition of George Pokisich, et al, for change of name of Sunol Drive to Brannick Street, in Road Dist. No. 1, be and the same is hereby granted, and that the name of Sunol Drive, extending northerly from 3rd St. (formerly Aliso Avenue) to Michigan Avenue (formerly Federico Street), and that the name of College Street or Sunol Drive, extending northerly from Michigan Avenue (formerly Federico Street) to San Carlos Avenue, all as shown on Map of Home Acre Tract (MB 10, pages 154 and 155), be and the same is hereby changed to and established as Brannick Street. March 19, 1920.

A petition signed by Louise Baker, et al, asking that the

91

18-218

92

Sht 22 A-311

20-324

Sht 30

" 28

A-105

A-321

26

it is ordered that the name of that certain street heretofore known as, or called <u>Wilson Avenue</u> located in Road District No. 3, and described as follows: That portion of <u>Wilson Avenue</u> extending from Harper Avenue to Sweetzer Ave. as shown on Map of Tract No. 2266 (MB 22, page 64) and that portion of <u>Wilson Ave.</u> extending from Sweetzer Ave. to Fountain Ave. as shown on map of Tract No. 1501 (MB 23, page 64), be and the same is hereby changed to and established Fs De Longpre Avenue. February 5th, 1917.

On motion of Supervisor Woodley, duly seconded and carried

On motion of Supervisor McClellan, duly seconded and carried, it is ordered and declared that the name of that certain highway heretofore unnamed, known as, or called Alameda Street, or Railroad Avenue, lying westerly of and adjacent to the westerly line of Southern Pacific Railroad Company's right of way (San Fedro Branch) from the southerly boundary line of the City of Compton southerly to Dominguez Street and all of that certain highway heretofore unnamed known as or called Alameda Street, or Railroad Avenue, lying easterly of and adjacent to the easterly line of the Southern Pacific Railroad Company's right of way (San Fedro Branch) from its terminus northerly from Los Angeles Street southerly to the northeasterly boundary line of the City of Los Angeles at Wilmington, be and the same is hereby changed to and established as Alameda Street.

April 19, 1920.

D - 13

好 (20)2-

328 sht 35 " 36 A-100 A-333 A-356

1028241

On motion of Supervisor McClellan, duly seconded and carried, it is ordered that the name of that certain highway heretofore unnamed, known as or called <u>Laguna</u> & Florence Road, Laguna & Florence County Road, Irvington <u>Avenue, Vernon-Downey Road, San Diego Road, Gage Road,</u> & County Road, extending easterly from the southerly prolongation of the easterly line of C. S. Miles Addition to Huntington Park (MB 5, page 161), to the southwesterly prolongation of the southeasterly line of Compton and Jaboneria Road or Lugo Road and Ten Mile House Road, conveyed to County of Los Angeles by Deed Book 678, page 312, be and the same is hereby changed to and established as <u>Baker Avenue</u>. April 19, 1920.

19-100 Sht 6 " 26 A-93 A&# 33 A-95 A&K A-87 A&K A report by the County Surveyor dated December 13th, 1917, recommending that the name of Wilmington Avenue Road District No. 4, be changed to South Park Avenue, is presented and on motion of Supervisor Delorey, duly seconded and carried, it is ordered that the name of that certain street heretofore unnamed, known as, or called <u>Old Wilmington Road</u>, <u>Wilmington Avenue</u> or South Park Ave. extending southerly from Manchester Ave. at the Northeast corner of the Northwest quarter of Section 32, Twp. 2 S., Range 13 W. S.B.B. & M. to Compton & Santa Monica Road at the Southwest corner of Lot 1 of Section 17, Twp. 3 S., Range 13 W. be and the same is hereby changed to and established as <u>South Park Avenue</u>. December 17, 1917.

93

94

On motion of Supervisor Woodley, duly seconded and carried 20-193 it is ordered that the name of Friend Avenue (formerly Sht 22 Mountain View Avenue), extending from the southerly line of A-311 Fountain Avenue to the Northerly line of Santa Monica Blvd. (formerly Santa Monica Avenue) as shown on map of Hollywood Valley View Tract (MB 10, page 192), be and the same is hereby changed to and established as Ogden Drive. November 24, 1919. On motion of Supervisor Norton, duly seconded and carried 18-146 it is ordered that the name of that certain street or read, sht 23 heretofore unnamed, known as or called Compton & Santa A-332 Monica Road, located in the 4th Road District and being that certain road lying westerly and adjacent to the Jose J. Machado 17.90 Acre allotment, the J de la Luz Machado the Andrea Mechado 17.90 core allotent 17.90 Acre allotment/and the Ramona S. de Machado 86.95 Acre allotment as shown on map of the Ro La Ballona (MR 3, page 204, et seq.) and extending from (Plaza Street as shown on said Map, Northwesterly, Northeasterly and Northwesterly to the Compton & Santa Monica Road, (from the Northeast) shown on County Surveyor Map No. 6795, on file in the office of the Surveyor of Los Angeles County, be and the same is hereby changed to and established as December 11, 1916. Port Road. Platted on C.S. Map No. 7174 - Sht. 2

18-348 Sht 35 A-100

A-100

Sht 35

A-100

Sht 35

A-100

Sht 35

On motion of Supervisor McClellan, duly seconded and carried, it is ordered that the petition of Laguna Land & Water Company for change of names of Bear, Carmelita, Corona, Everett, Fishburn, Flora, Gifford, King, Loma Vista, Otis, Riverside, and San Ysidro Streets and Orchard Drive to Bear, Carmelita, Corona, Everett, Fishburn, Flora, Gifford, King, Loma Vista, Otis, Riverside, San Ysidro and Orchard Avenues, respectively, be granted, and that: 95

13

The name of Bear Street, extending from Florence Avenue to Baker Avenue (formerly Laguna & Florence Road) shown on map of Grider & Hamilton's Bell Tract (MB 2, page 94) and extending from said Baker Avenue to Randolph Street (formerly Arcadia Avenue) as shown on map of Tract No. 2420 (MB 23, page 57), be and the same is hereby changed to and established as <u>Bear Avenue</u>.

The name of Carmelita Street extending from Baker Ave. (formerly Laguna and Florence Road) to Randolph Street (formerly Arcadia Avenue) as shown on map of Tract No. 2420 (MB 23, page 57) extending from Randolph Street to Slauson Avenue as shown on map of Tract No. 3126 (MB 33, page 51), be and the same is hereby changed to and established as Carmelita Avenue. The name of Corona Street extending from Bell Avenue to Baker Ave. (formerly Laguna & Florence Road) as shown on map of Grider & Hamilton's Subdivision of the easterly portion of Bell Tract (MB 3, page 36) and extending from said Baker Avenue to Randolph Street (formerly Arcadia Ave. (as shown on map of Tract No. 2420 (MB 23, page 57) and extending from Randolph Street to Slauson Ave. as shown on map of Tract No. 2487 (MB 31, page 71), be and the same is hereby changed to and established as

Corona Avenue.

96

A-100 The name of <u>Everett Street</u> extending from 60th Street to Sht 35 Siauson Avenue as shown on map of Tract No. 3241 (MB 37, page 39) be and the same is hereby changed to and established as <u>Everett Avenue</u>.

A-100 Sht 35 The name of <u>Fishburn Street</u> extending from Baker Avenue (formerly Laguna & Florence Road) to Randolph Street as shown on map of Tract No. 2127 (MB 33, page 52) and extending from Randolph Street as shown on map of Tract No. 2487 (MB 31, page 71) to its Northerly terminus as shown on map of Tract No. 3087 (MB 32, page 3), be and the same is hereby changed to and established as <u>Fishburn Avenue</u>. The name of <u>Flora Street</u>, extending from Florence Avenue to Baker Avenue (formerly Laguna & Florence Road) as shown on map of Grider & Hamilton's Subdivision of easterly portion of Bell Tract (MB 3, page 36), and extending from said Eaker Avenue to Randolph Street, as shown on map of Tract No. 2127 (MB 33, page 52) be and the same is hereby changed to and established as <u>Flora Avenue</u>.

The name of <u>Gifford Street</u> extending from Bell Avenue to Baker Avenue (formerly Laguna & Florence Road), as shown on map of Grider & Hamilton's Subdivision of the easterly portion of Bell Tract (MB 3, page 36) and extending from said Baker Avenue as shown on map of Tract No. 2420 (MB 20, page 57) to Slauson Avenue, as shown on map of Tract No. 3544 (MB 38, page 58 be and the same is hereby changed to and established as <u>Gifford Avenue</u>.

A-100 Sht 35

A-100

Sht 35

A-100 Sht 35

> A-100 Sht <u>35</u>

The name of <u>King Street</u>, being Lot 48 of Clutter & Long Tract (MB 12, page 153) and <u>King Street</u>, extending from Baker Avenue (formerly Laguna & Florence Road) as shown on map of Tract No. 2487 (MB 31, page 71) to its Northerly terminus, as shown on map of Tract No. 2989 (MB 36, page 13) be and the same is hereby changed to and established as <u>King Avenue</u>.

The name of Loma Vista Street (formerly Los Angeles St.) extending from Baker Avenue (formerly Laguna & Florence Road) to Randolph Street (formerly Arcadia St.), shown on Map of Tract No. 2420 (MB 23, page 57) and extending from Randolph St. to Slauson Ave. as shown on map of Tract No. 3126 (MB 33, page 51), be and the same is hereby changed to and established as Loma Vista Avenue. The name of Orehard Drive extending from Bell Avenue shown on map of Tract No. 2396 (MB 23, page 25) to Baker Avenue (formerly Laguna & Florence Road) shown on Map of Grider & Hamilton's Bell Tract (MB 2, page 94), and that the name of Orchard Drive (formerly San Pedro Street) extending from said Baker Avenue to Randolph Street (formerly Arcadia Ave.) shown on map of Tract No. 2420. (MB 23, page 57) be and the same is hereby changed to and established as Orchard Avenue. The name of Otis Street, extending from Independence Avenue to Santa Ana Street shown on map of Tract No. 3411 (MB 37, page 48) and extending from Salt Lake Ave. shown on Map of Tract No. 349 (MB 14, page 194 and 195) to Baker Ave. (formerly Laguna & Florence Road) shown on Map of Grider & Hamilton's Subdivision of the easterly portion of Bell Tract (MB 3, page 36) and extending

A-100 Sht <u>3</u>5

A+333 A-394 Sht 35

A-100

13

97 98

. ROAD BOOK

	from said Baker Avenue to Randolph Street (formerly
	Arcadia Ave.) shown on map of Tract No. 2420 (MB 23, page
	57), be and the same is hereby changed to and established
	as Otis Avenue.
A-100	The name of Riverside Street, extending from Faker Ave.
Sht 35	(formerly Laguna and Florence Road) to Randolph Street
	(formerly Arcadia Ave.) shown on map of Tract No. 2420
	(MB 23, page 57), be and the same is hereby changed to
	and established as <u>Riverside Avenue</u> .
A-100	The name of San Ysidro Street extending from Baker Ave.
Sht 35	(formerly Lagune & Florence Road) to Randolph Street
	(formerly Arcadia Avenue) shown on map of Tract No. 2420
	(MB 23, page 57) and extending from Randolph Street as
	shown on Map of Tract No. 2487 (MB 31 page 71) to its
	Northerly terminus as shown on Map of Tract No. 3087 (MB 32,
	page 3), be and the same is hereby changed to and estab-
	lished as San Ysidro Avenue. May 5th, 1920.
21-31	On motion of Supervisor Cogswell, duly seconded and
Sht 6	carried, and in accordance with the recommendation of the
A-87	County Surveyor, it is ordered that the name of that cer-
	tain highway heretofore unnamed, known as, or called
•	Poinsettia Avenue, extending from the easterly boundary
	line of the City of Los Angeles to Moneta Avenue and
	lying along the southerly line of Worthmore Tract (MB 14,
	page 44) and along the southerly line of Block E, Moneta
	Ave. Home Tract $\begin{pmatrix} WB & 11-58 \end{pmatrix}$ (WB 5, pages 119 and 120) and also ex-
	tending from Moneta Ave. to Main St. and lying along the
	southerly line of Block A of said Moneta Ave. Home Tract
	he and the same is hereby changed to and established as
/°5	97/th Street and
	It is ordered that the name of that certain highway here-
	tofore unnamed, known as or called Howlands Lane, or
	Howland's Lane, being the first street southerly of 97th

A-87 .

Sht 28 OK

Sht 6

Street and extending the Easterly boundary line of City of Los Angeles to Main Street as shown on Map of Sunny Side (MB 5, pages 119 and 120), be and the same is hereby changed to and established as <u>98th St.</u> and It is ordered that the name of that certain highway heretofore unnamed, known as or called <u>88th Street</u>, 99th Street, or <u>Green Meadows Road No. 6</u> extending from the Easterly boundary line of the City of Los Angeles to Main Street and lying along the Northerly line of Tract No. 3064 (MB 36, pages 1 and 2) be and the same is hereby changed to and established as 99th Street.

July 23, 1920.

21-43 Sht 40 " 41 A-370 A-77 On motion of Supervisor McClellan, duly seconded and carried, it is ordered that the name of that certain highway, heretofore unnamed, known as or called <u>County Road, Kenneth Road, Kenneth Street, Baugh Road,</u> <u>Baugh Street, or Central Avenue</u>, extending easterly from Grand View Ave. at the Northwest corner of Lot 8, to Hunter Subdivision (MR 5, page 395)/the Northerly prolongation of the easterly line of Central Avenue at the Southeast corner of Lot 25, Baugh Tract (MR 9, page 23) be and the same is hereby changed to and established as <u>Kenneth Road</u>, August 2, 1920.

13

100

21 - 5

Sh 49

Sh 48

A 342

A 110 OK

21 - 44On motion of Supervisor McCiellan, duly seconded and
carried, it is ordered that the name of that certainSh 36highway heretofore unnamed, known as or called Temple"37Road, Valley Road, Lexington & Gallatin Road, Old Mission
Road, or San Gabriel Boulevard, extending Southeasterly1-14-20from the Southerly line of Tract No. 701 (M B 16, piges
10 and 11) and along the Southwesterly line of Tract
No. 3638 (M B 38, page 82) to Durfee Avenue, also shown
on sdid last mentioned map, be and the same is hereby
changed to and established as San Gabriel Boulevard.

August 2, 1920.

On motion of Supervisor McClellan, duly seconded and carried, it is ordered that the name of that certain road heretofore known as or called Holt Avenue or Extension of Holt Avenue, or Pomona and Covina Road, being that portion of that certain strip of land sixty feet wide, described in deed to County of Los Angeles by deed 1043 page 60 et seq. which lies East of a line bearing North 26. 00' West drawn through the center line of said strip of land (60 feet wide) at a point in said center line 36.01 chains westerly from the point of beginning of said center line as described in deed to the County of Los Angeles by deed 1176 + 178, et seq., be and the same is hereby changed to and established as Holt Avenue.

It is also ordered that the name of that certain road heretofore known as or called <u>Holt Avenue</u>, <u>Extension of</u> <u>Holt Avenue</u> or <u>Pomona & Covina Road</u>, or <u>Pomona or County</u> <u>Road</u>, being those certain strips of land 60 feet wide, described in deeds to the County of Los Angeles in Deed Book 1056, 14 to 18 inclusive, and Book 1056, pages 18 & 19 and that portion of that certain strip of land 60 feet

Sht. 48 A 342 - OK A 385

21 - 168

Sht 4

A 304

wide, described in Deed to County of Los Angeles in Deed Book 1043, page 60 et seq., lying West of a line bearing North of 26° 00' West drawn through the center line of said last mentioned strip of land (60 ft. wide) at a point 'n said center line 36.01 chains westerly from the point of beginning of said center line as described in said last mentioned deed, be and the same is hereby changed to and established as <u>Pomona & Covina Foad</u>.

June 25, 1920.

On motion of Supervisor McClellan, duly seconded and carried, it is ordered that the name of Randolph Avenue extending from Indiana Street to its terminus 887.46 feet easterly from Laguna Street, as shown on map of E. S. Field's Occidental Heights Tract, recorded in Book 15, pages 99 and 100, Miscellaneous Records of Los Angeles County and extending from Bonnie Beach Place to Downey Road, as shown on map of the Sylvan Tract, recorded in Map Book 23, pages 78 and 79, records of said county, be and the same is hereby changed to and established as <u>Fourth</u> Street. November 17, 1920

> Platted on Cadastral Map 1238233 by Parker 6-4-36 1238233 10 drawn 1-34

Copied Jan. 5, 1921 JDB Comp JMK

13

102

POAD POOK

21-192On motion of Supervisor Cogswell, duly seconded and carried,Sht 42it is ordered that the name of that portion of that certain ...Sht 44street extending from Allen Avenue to the easterly boundaryA 302of the City of Pasadera, being the first parcel of landdescribed in deed recorded in Book 5200, page 101 of Deeds,records of Los Angeles County, heretofore known as, orcalled Chardevoix Street or Charlevoix Street, be, and thesame is hereby changed to and established as CharlevoixStreet.December 6, 1920

Copied Jan 5,1921, JDB Comp. JMK

81-201

1.7

101

 $168 \\ 86$

see (1:13-170

On motion of Supervisor McClellan, duly seconded and carried, it is ordered that the name of that portion of that certain highway, heretofore unnamed, known as or called Washington Street, Washington Boulevard, Ballona Road No. 2, La Ballona Road No. 2, Compton and Santa Monica Poad, Zanja Street, Poad No. 3. Poad and County Road, which lies outside of any incorporated city, extending from the westerly boundary of the City of Los Angeles, near the northwest corner of Tract No. 869, as shown on map recorded in Map Book 16, pages 130 and 131, records of Los Angeles County; thence westerly to a point near the northwest corner of Tract No. 1566, as shown on map recorded in Map Book 20, page 106 and 107, records of said county; thence southwesterly to a point near the intersection of Oxford Lane and Kensington Road as shown on map of Truct No. 2425, recorded in Map Book 23, page 16, records of said county;

POAD BOOK

thence westerly to a point near the most northerly corner of Tract No. 2453, as shown on map recorded in Map Book 24, page 25, records of said county; thence southwesterly to the northeasterly boundary of the City of Venice, near the westerly corner of Cribb and Sinclair's Venice Annex, as shown on map recorded in Map Book 7, page 179, records of said county, he and the same is hereby changed to and established as Washington Street.

Confed Jan 5. 1921. ЛDВ Comp. JMK

211)

··· (010-

Sht 16

A 72

A 72

3ht 15

A 72

December 13, 1920.

and on motion of Supervisor McClellan duly seconded and carried, it is ordered and declared that the mame of that certain highway heretofore unnamed, known as or called Midway Road, lying 20 feet on each side of the easterly line of Cection 14, Twp. 7, North, Range 12 West, S. B. M. be and the same is hereby changed to and established as Meder Road; that the name of that certain highway heretofor: unnamed, known as or called Midway Road, lying 20 feet each side of the easterly line of Section 13, Twp. 7 North Sht 15 * 16 Range 12 West, S. B. M. be and the same is hereby changed to and established as Hetchie Road.

> That the name of that certain highway heretofore unnamed, known as or called Midway Foad, lying 20 feet each side of the easterly line of Section 18, Twp. 7 North, Bange 11 West, S. B. M. be and the same is hereby changed to and established as Johnson Poad.

> > (See next page)

ROAD BOOK

the same is hereby changed to and established as Vermont Avenue.
73, Miscellaneous Records of Los Angeles County, be and
Gardena Tract, as shown on map recorded in Book 52, page
ing from the northerly line to the southerly line of the
Pacific Electric Railway Company's right of way and extend-
Orange Avenue or Vermont Avenue, lying on each side of the
certain highway, heretofore unnamed, known as or called
County Surveyor, it is ordered that the name of that
carried, and in accordance with the recommendation of the
On motion of Supervisor McClellan, duly seconded and
December 22, 1920.
to and established us Hogan Road.
Range 11 West, S. B. M. be and the same is hereby chaged
of the southwest one-quarter of Section 15, Twp. 7 North,
of the easterly line of the southwest of the easterly line
known as or called Midway Road, lying 20 feet each side
That the name of that certain highway heretofore unnamed
Road.
the same is hereby changed to and established as U <u>msted</u>
Section 16, Twp. 7 North, Range 11 West, S. B. M. be and
of the easterly line of the northeast one-quarter of
known as or called Midway Road, lying 20 feet each side
That the name of that certain highway heretofore unnamed,
hereby changed to and established as Burris Road.
Twp. 7 North, Range 11 West, S. B. M. be and the same is
20 feet each side of the easterly line of Section 17,
known as or called Midway Road or Forquer Road, lying
That the name of that certain highway heretofore unnamed,

POAD POOK

n-ons

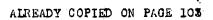
On motion of Supervisor McClellan, duly seconded and cawried, it is ordered that the name of that certain highway heretofore known as or called Marshall Field Avenue, Marshall Field Lane or Marshall Lane, extending from Harper Avenue at the most southerly corner of Block 5 of Redondo Villa Tract No. 4 as shown on map recorded in Map Book 10, page 198, Records of Los Angeles County; thenc northeasterly and easterly to Phelan Lane at the southeasterly corner of Block 79 of the Redondo Villa Tract as shown on map recorded in Map Book 10 pages 22 and 83 Records of Los Angeles County, be and the same is hereby changed to and established as <u>Marshall Field Lane.</u>

Copied Jan 6, 1921, JDB Comp. JMK

December 24, 1920

ALREADY COPIED ON PAGE 103





108

ALREADY COPIED ON PAGE 105

21-217 On motion of Supervisor McClellan duly seconded and carried, it is ordered that the names of those portions of those certain highways heretofore described, be and the same are hereby changed to and established as Angeles Mesa Drive, said highways being described as Sht 24 follows: A 313 First - That portion of Mesa Drive conveyed to County A 314 of Los Angeles by Deed 6053, page 120, extending from the most southerly boundary of the Palms Addition to City of Los Angeles to the northerly boundary of the West Coast Addition to City of Los Angeles. Second - East Mesa Drive, as shown on Map of Tract No. 3365 (Map Book 38, page 57). Third - Mesa Drive extending from a straight line connecting the Northeast corner of Lot 86 with the Northwest corner of Lot 57 Hyde Park (M R 14, page 21), to the Southeast corner of the Northeast quarter of the Northwest quarter of the Southeast quarter of Section 27, Twp. 2 South, Range 14 West, S. B. M. December 27th, 1920.

108

ROAD BOOK

21#045

Sht 44 A 302

81-546

··.+_ · ·.

100

21-253

Sht 4

A 67

On Motion of Supervisor McClellan, duly seconded and carried, it is ordered and declared that the name of Meharry Street as shown on Map of Avondale Tract (M E 8, page 117), be and the same is hereby changed to and established as Locust Street.

January 21, 1921.

On motion of Supervisor McClellan, duly seconded and carried, it is ordered that the name of that certain highway heretofore unnamed, known as or called <u>Vernon and Downey</u> <u>Road</u>, Vernon-Downey Road, Downey Road, or Laguna & Florence Road, extending Southeasterly and Southerly from the Southerly prolongation of the Easterly line of Lot 983 of Tract No. 3524 (M B 38, page 47), to the Northerly line of Baker Avenue (formerly Laguna & Florence Poad) as shown on Map of Tract No. 3398, (M B 37, page 43) be and the same is hereby changed to and established as <u>Maymood Avenue</u>. January 21, 1921.

On motion or Supervisor Bean duly seconded and carried, it is ordered that the name of <u>East First Street</u>, extending from Indiana Street to Alma Street, shown on Map of Belvedere Tract (M R 18, page 48) and the name of <u>East First Street</u> extending from Alma Street to Rowan Street shown on Map of H. T. Hazard's East Side Addition (M R 24, page 25 et seq) be and the same is hereby changed to and established as <u>First Street</u>.

and a set alors they are his start and

February 2, 1921.

£

L

21 - 256

Shi 20 A 95

- 1

On Metion of Supervisor Woodley duly seconded and carried it is ordered that the name of that portion of that certain highway which lies along the southerly line of Doheny Kanch Tract (W B 24, page 91) and slong the Southerly line of Section 7, Twp. 1 South, Range 14 Sect 3. E. M. and extends Easterly from Northeasterly boundary line of City of Beverly Hills to Northe sterly prolongation of Southeasterly line of Lot 4, Block 121 of Beverly Hills Sheet 4 (M B 22, page 145) heretofore known as or called Santa Monica Avenue, Santa Monica Foot Hill Road, Los Angeles and Santa Monica Foot Hill Road, Foothill Road or Sunset Boulevard, be and the same is hereby changed to and established as Dohcny Road, and on motion of Supervisor Woodley duly suconded and carried, it is ordered that the name of that portion of that certain highway which lies along the Southerly line of Section 7, Twp. 1 South, Range 14 West, S. B. M. and extends westerly from the southwesterly prolongation of the ling Southeasterly/of Sunset Boulevard as conveyed toCounty of Los Angeles by Deed 3713, page 117, et seq. to the Northeasterly prolongation of the Southeasterly line of Lot 4, Block 121 of Beverly Hills, Shoet #4 (MB 22, page 145) heretofore known as or called Santa Monica Avenue Santa Monica Boulevard, Santa Monica Foot Hill Road, Los Angeles & Santa Monica Foot Hill Hoad, Sunset Bouleward, or Holloway avenue, be and the same is hereby changed to and established as Sunset Boulevard.

February 2, 1921.

13

21-257

Sht 24

Sht 25

A-161 A-167

A-153 A-89 On motion of Supervisor Woodley duly seconded and carried it is ordered that the name of that certain Street heretofore unnamed, known as or called <u>Hawthorne Avenue</u>, <u>Ocean</u> <u>Avenue</u>, <u>Burleigh Avenue</u>, <u>Railroad Avenue</u>, or <u>Cypress Avenue</u>, extending southerly from southerly boundary line of City of Inglewcod to southerly line of McDonald Tract (MR 15, pages 21 and 22) and lying on each side of the North and South center lines of Section33, Twp. 2 South, Range 14 West, and Bections 4, 9, 16, 21, 28, and 33, Twp. 3 South, Range 14 West be and the same is hereby changed to and established as Hawthorne Avenue, and

Sht 25

A-<u>32</u>0

It is ordered that the name of <u>Gladys Street</u> extending from the easterly prolongation of the northerly line of Huntington Street to the northerly line of Redondo Torrance Road, all shown on map of Tract No. 2895 (MB 33, page 94) and Map of * Tract No. 3218 (MB 33, pages 48 and 49) be and the same is hereby changed to and established as <u>Hawthorne Avenue</u>, and It is ordered that the name of that portion of that certain highway, heretofore unnamed, known as or called Dominguez Street, which lies along the southerly line of the McDonald Tract (MR 15, pages 21 and 22) and extends from the southerly prolongation of the easterly line **GLot** 74 of said McDonald Tract, to westerly corner of said McDonald Tract be and the same is hereby changed to and established as Dominguez Street, and

A-88 A-89 A-320 Sht 25 Sht 26

It is ordered that the name of that certain highway heretofore unnamed, known as, or called <u>Redondo Beach Road</u>, conveyed to County of Los Angeles, by deed 1107 - 196, which lies northerly of the westerly prolongation of the southerly line of the easterly portion of said highway, be and the

same is hereby changed to and established as Dominguez Street and

It is ordered that the name of that certain highway heretofore unnamed, known as, or called <u>Redondo Beach</u> <u>Road</u>, conveyed to County of Los Angeles by Deeds 1107-196 and 204, extending from easterly line of Townsite of Redondo Beach (MR 39-1) et seq. to the westerly prolongation of the southerly line of the easterly portion of that part of said highway described in said Deed 1107-196, be and the same is hereby changed to and established as Beryl Street.

111

February 2, 1921. On motion of Supervisor Cogswell, duly seconded and carried, it is ordered that the name of that certain highway heretofore known as or called <u>Fulton Avenue</u> extending from Norwalk & Puente Mills Road, easterly *Meters* to Southwesterly line of Los Metos & La Mirada Road, shown on County Surveyor Map No. 7924 of Los Angeles Geunty, be and the same is hereby changed to and established as <u>Anaheim Telegraph Road</u>. Also, that the name of that certain highway heretofore unnamed, known as, or certain bighway heretofore unnamed, known as

 Sht 34
 Les mires Le Mirede Road, or Fulton Avenue, extending

 A-348
 sentimeterly from easterly prolongation of the northering

 A-116
 line of the highway hereinabove described to Colina Road,

 County, be and the same is hereby changed to and estab

 Lister: meterly relegraph Road.

That the name of that certain highway heretofore unnamed, known as or called 6th Street, Los Metos Ave., La Mirada

Sht <u>25</u> A-320

21-261

Sht 33

Sht 34

A-<u>347</u>

a-348

112

Sht <u>33</u> Sht <u>34</u> A-<u>348</u> A-<u>349</u>

Sht 33

Sht 34

-347

#<u>348</u>

Sht 34

81-260 Sht 22

A-168

and <u>Whittier Road, Los Nietos & La Mirada Road,</u> or Rivera and Los Nietos Road, extending Northwesterly from easterly prolongation of the northerly line of Fulton Avenue, shown on County Surveyor's Map No. 8110 of Los Angeles County to the intersection of Carpenter Lane and Rivera & Los Nietos Road, as shown on County Surveyor's Map No. 8059, Sheet No. 2 of Los Angeles County, be and the same is hereby changed to and established as <u>Los Nietos</u> <u>Road</u>.

That the name of that highway heretofore known as or called <u>Anaheim Telegraph Road</u>, <u>San Diego Telegraph Road</u>, <u>Road</u> <u>No. 304</u>, or <u>Old Telegraph Road</u>, extending easterly from Butler Road about one-half mile; thence in a general southeasterly direction to westerly prolongation of the southerly line of Lot 6, Tract No. 3152 (36-53 to 57), be and the same is hereby changed to and established as <u>Meyer Road</u>, and that the name of that certain highway heretofore known as or called <u>Carlton Road</u>, shown on Map of Bell & Carlton's Santa Gertrudes Acres(MB IO-73); also that portion of Carlton Road, extending northerly of Fulton Avenue as shown on County Surveyor's Map No. 8110 of Los Angeles County, be and the same is hereby changed to and established as <u>Painter</u> Avenue. February 4th, 1921.

On motion of Supervisor Cogswell duly seconded and carried, it is ordered that the name of Wildomar Avenue, extending from <u>Wilshire Boulevard</u>, to West 8th Street, shown on Map of Tract No. 3556 (MB 41 - 52 and 53), be and the same is hereby changed to and established as <u>Highland Avenue</u>.

February 4, 1921.

, ROAD BOOK

21-260

Sht 30

A-150

A-156

21-281

Sht 52

A-171

On motion of Supervisor Cogswell, duly seconded and carried, it is ordered that the name of that certain highway heretofore known as or called <u>Heyle Avenue</u>, <u>Poin-</u> <u>setta Avenue</u> or <u>Poinsettia Avenue</u>, extending northerly from northerly line of Anaheim Street, near the southeasterly corner of Heyl Tract (MB 6 - 13), to southerly line of Nineteenth Street near northwesterly corner of Lot 25 of Tract No. 1215 (MB 21 - 53), be and the same is hereby changed to and established <u>Poinsettia Avenue</u>. February 4th, 1921.

On motion of Supervisor McClellan, duly seconded and carried, it is ordered that the name of that certain highway, heretofore known as or called <u>Michigan Avenue</u> or <u>Hill Crest Drive</u>, extending from the westerly line of Fairview Avenue and its southerly prolongation as shown on Map of Tract No. 2197, recorded in MB: 35 - 34, records of Los Angeles County to the southerly prolongation of the easterly line of Kings Highway, as shown on map of Descanse Tract, recorded in MB: 22 - 66 and 67, records of said county, be and the same is hereby changed to and established as Hill Crest Drive.

February 16, 1921.

2

21-29Q Sht 44 A-301 On motion of Supervisor Cogswell, duly seconded and carried it is ordered that the name of that portion of <u>Olive</u> <u>Street</u>, extending from First Street to Orange Avenue,

as shown on map of Tract No. 3625, recorded in M B: 42-53 records of Los Angeles County, be and the same is hereby changed to and established as <u>Olive Avenue.</u>

February 28th, 1921.

Sht <u>24</u> A-<u>314</u>

21-318

Sht 24

A-314

21-318

21-317

On motion of Supervisor McClellan, duly seconded and carried, it is ordered: That the name of Hill Street extending from Walnut Avenue to Cypress Avenue, as shown on Map of Hyde Park, recorded in Book 14, page 21, Misc. Records of Los Angeles County, be and the same is hereby changed to and established as <u>Sixty-third</u> Street.

21-318That the certain unnamed street lying each side of the
east and west center line of Section 22, Twp. 2 South,Sht 24Range 14 West, San Bernardino Meridian, and extendingA-314westerly from Walnut Avenue, as shown on Map of Hyde Park,
recorded in MR: 14-21, to the northeasterly boundary line
of the City of Inglewood and the northerly prolongation
thereof, be and the same is hereby established as Sixty-
fourth Street.

That the name of <u>Chestnut Street</u>, extending from Walnut Avenue to Cypress Avenue, as shown on Map of Hyde Park (MR 14-21) be and the same is hereby changed to and established as <u>Sixty-fifth Street</u>.

That the certain unnamed street shown as Lot H on Map of Tract No. 1560

Sht 24

A-<u>314</u>

Sht 24recorded in MB: 20 - 16, be and the same is herebyA-314changed to and established as Sixty-sixth Street.21-318That the centrain uncount of the same is hereby

That the certain unnamed street shown as Lot J on map of Tract No. 1560, recorded in MB: 20 - 16, be and the same is hereby changed to and established as <u>Sixty-sixth</u> <u>Place.</u>

21-318That the name of Flower Street extending from WalnutSht 24Avenue to Cypress Avenue as shown on Map of Hyde ParkA-314(MR: 14 - 21) be and the same is hereby changed to and
established as Sixty-seventh Street.

21-318That the name of Pine Street, extending from WalnutSht 24Avenue to Cypress Avenue, as shown on Map of Hyde ParkA-314(MR: 14 - 21) be and the same is hereby changed to andestablished as Seventieth Street.

21-318That the name of Lake Street extending from Walnut AvenueSht 24to Cypress Avenue, as shown on map of Hyde Park (MR: 14-21)A-314be and the same is hereby changed to and established asFlorence Avenue.

21-318That the name of Cypress Avenue, extending from LakeSht 24Street to Sixtieth Street (formerly Elm Street), as shownA-314on map of Hyde Park (MR: 14 - 21)

be and the same is hereby changed to and established as	
Eighth Avenue.	
That the name of Evergreen Avenue, extending from Lake	
Street to Sixtieth Street (formerly Elm Street) as shown	
on map of Hyde Park (MR: 14-21) be and the same is here-	
by changed to and established as Tenth Avenue.	
That the name of Mountain Avenue, extending from Lake	
Street to Sixtieth Street (formerly Elm Street) as shown	'. '.
on map of Hyde Park (MR: 14-21) be and the same is hereby	
changed to and established as Eleventh Avenue.	
March 21, 1921.	•
On motion of Supervisor McClellan, duly seconded and	
carried, it is ordered that the name of 79th Street,	
extending from Moneta Avenue to Main Street, as shown on	
map of Westland Tract (MB: 13-61) be and the same is	
hereby changed to and established as <u>Ninety-first Street</u> .	
On motion of Supervisor McClellan, duly seconded and	
carried, it is ordered that the name of that certain	
highway heretofore unnamed, known as or called Slauson	•
Avenue, North Avenue, Vernon and Florence Road, Nadeau	
Street, or County Road,	
	That the name of Evergreen Avenue, extending from Lake Street to Sixtieth Street (formerly Elm Street) as shown on map of Hyde Fark (MR: 14-21) be and the same is here- by changed to and established as <u>Tenth Avenue</u> . That the name of <u>Mountain Avenue</u> , extending from Lake Street to Sixtieth Street (formerly Elm Street) as shown on map of Hyde Fark (MR: 14-21) be and the same is hereby changed to and established as <u>Eleventh Avenue</u> . March 21, 1921. On motion of Supervisor McClellan, duly seconded and carried, it is ordered that the name of <u>79th Street</u> , extending from Moneta Avenue to Main Street, as shown on map of Westland Tract (MB: 13-61) be and the same is hereby changed to and established as <u>Ninety-first Street</u> . On motion of Supervisor McClellan, duly seconded and carried, it is ordered that the name of that certain highway heretofore unnamed, known as or called <u>Slauson</u> Avenue, North Avenue, Vernon and Florence Road, Nadeau

116

a manager and a second

Sht <u>6</u> Sht <u>35</u> A-<u>141</u> A-261 A-<u>317</u> A-260 A-356

22-6

sht 22

A-311

extending along the northerly line of Sections 21 and 22, Township 2 South, Range 13 West, from Central Avenue, at the northwest corner of Lot 1, Block A of Whitmore Park, as shown on map recorded in Map Book 15, page 61, records of Los Angeles County, to the westerly boundary of the City of Huntington Park be and the same is hereby changed to and established as Slauson Avenue.

April 29, 1921

On motion of Supervisor Woodley, duly seconded and carried, and in accordance with a recommendation by the County Surveyor, it is ordered that the name of that certain highway heretofore unnamed, known as or called <u>Crescent Avenue</u>, extending from the northerly line of Fountain Avenue, at the Southeast corner of Block A, Crescent Heights, as shown on MB: 6-92 and 93 to the northerly line of Wilshire Boulevard at the Southwest corner of Lot 12, Tract No. 215, as shown on map recorded in MB: 14 - 42 and 43, be and the same is hereby changed to and established as <u>Fairfax Avenue</u>. May 18, 1921.

22-3

highway

On motion of Supervisor McClellan, duly seconded and carried, it is ordered that the name of that certain

Sht 51

A-70

118

heretofore unnamed, known as or called Green Lane, extending from the westerly line of Section 36, Township 2 North, Range 13 West, along the northerly line of the South 1/2 of said Section 36 to a point distant easterly 165 feet from the Southeast corner of the Southwest 1/4 of the Northwest 1/4 of said Section 36, be and the same is hereby changed to and established as <u>Green Lane</u>. May 16, 1921.

> That the name of that certain highway heretofore unnamed known as or called Haskell Street, extending from the Southwest corner of Lot J of the La Canada Land and Water Company's Re-plat of Subdivision of Lot 12 of Rancho La Canada, as shown on map recorded in Book 39, page 75, Miscellaneous Records of Los Angeles County to the Northwest corner of the Southeast 1/4 of the Northwest 1/4 of Section 36, Township 2 North, Range 13 West, be and the same is hereby changed to and established as <u>Haskell Street</u>. May 16, 1921.

> On motion of Supervisor McClellan, duly seconded and carried, it is ordered that the name of that certain road, heretofore unnamed, known as or called Scott Avenue, extending from Los Angeles & Santa Ana Road at the Northwesterly corner of Lot 1, Tract No. 3359 as shown on map recorded in MB: 38 - 17, 18, 19, to Leffingwell Road at the Southwesterly corner of Lot 28 of said Tract No. 3359, be and the same is hereby established as

22-3

Sht <u>51</u> A-70

116 A.O.K.

22-17

Sht 16

A-124

Scott Avenue.

May 23, 1921.

On motion of Supervisor McClellan, duly seconded and carried, it is ordered that the name of that certain highway heretofore unnamed, known as or called <u>Hatch</u> <u>Street, Fort Tejon Road</u> or <u>Mint Canyon Road</u>, extending along the entire length of the easterly line of Section 35, Township 6 North, Range 12 West, S. B. M. be and the same is hereby changed to and established as <u>Glenarm Street.</u> May 25, 1921.

•

22-29

Sht 26 A-318 On motion of Supervisor McClellan, duly seconded and carried, and in accordance with a recommendation by the County Surveyor, it is ordered that the names of certain streets in the vicinity of Woodcrest be changed as follows:- <u>Edgar Avenue</u>, extending from Western Avenue at the Southwesterly corner of Lot 20 of Sunnyside Heights, as shown on map recorded in MB: 8-88, to Normandie Avenue, at the Southeasterly corner of Lot 1 of said Sunnyside Heights, and extending from Normandie Avenue at the Southwesterly cerner of Lot 40 of Original Sunnyside, as shown on map recorded in MB: 7, page 171, to Vermont Avenue at the Southeasterly cerner of Lot 4 of said Original Sunnyside, be and the same is hereby changed to and established as 「ない」の「ないのになっている」

Sht 26

A-318

Sht 26

-318

ht 26

120

One Hundred Fifth Street.

Independence Avenue, extending from its westerly terminus at the southwesterly corner of Lot 20, Tract No. 2754, as shown on map recorded in MB: 33, page 59, to Vermont Avenue at the Southeasterly corner of Lot 120 of Original Sunnyside, as shown on map recorded in MB: 7, page 171, records of said county, be and the same is changed to and established as One Hundred Sixth Street.

Liberty Street, extending from Western Avenue at the of Sunnyside Heights, as shown Northwesterly corner of Lot 51/on Map recorded in MB: 8, page 88, to Normandie Avenue at the Northeasterly corner of Lot 70 of said Sunnyside Heights be and the same is hereby changed to and established as <u>One Hundred Seventh</u> Street.

Easy Street, extending from Normandie Avenue at the Northwesterly corner of Lot 201, of Original Sunnyside, as shown on map recorded in MB: 7, page 171, to Vermont Avenue at the Northeasterly corner of Lot 235 of said Original Sunnyside be and the same is hereby changed to and established as One Hundred Seventh Street.

Lincoln Street, extending from an alley (sometimes known as Normandie Avenue) at the Northwesterly corner of Lot 122 of Woodcrest Tract, as shown on map recorded in MB: 9, page 40, to Vermont Avenue, at the Northeasterly corner of Lot 144 of Woodcrest Tract, as shown on map recorded in MB: 10, page 111, be and the same is hereby changed to and established ROAD BOCK

as One Hundred Ninth.

Sht 26 A-318

Sht 26

A-<u>371</u>

<u>Garfield Street</u>, extending from an alley (sometimes known as Normandie Avenue) at the Northwesterly corner of Lot 44 of Woodcrest Tract, as shown on map recorded in MB: 9 - 40, to Vermont Avenue, at the Northeasterly corner of Lot 6 of said Woodcrest, be and the same is changed to and established as <u>One Hundred Tenth Street</u>. <u>Corinth Avenue</u>, extending from Normandie Avenue at the Northwesterly corner of Lot 270 of Corinth Heights, as shown on map recorded in MB: 11 - 36, to Vermont Avenue, at the Northeasterly corner of Lot 11 of said Corinth Heights, be and the same is hereby changed to and established as <u>One Hundred Twelfth Street</u>. <u>May 31, 1921</u>.

121

Sht **44** Sht <u>37</u> A-<u>99</u> A-<u>375</u>

22-30

On motion of Supervisor McClellan, duly seconded and carried, and in accordance with a recommendation by the County Surveyor, it is ordered that the name of San Julian Avenue, extending from Garvey Avenue at the Southeasterly corner of Lot 77 of Tract No. 3706 as shown on map recorded in MB: 40-39, to Amarillo Way at the Northeasterly corner of Lot 10, Tract No. 3752, as shown on map recorded in MB: 40 - 69 be and the

same is hereby changed to and established as <u>Michigan</u> OK. List of names to P.J. <u>Avenue</u> Cross referenced.

F. W. H. June 18 22 - 38

Sht <u>25</u> A-<u>144</u> A+145

2-58

ht 51

171

2-58

On motion of Supervisor McClellan, duly seconded and carried and in accordance with a recommendation by the County Surveyer, it is ordered that the name of <u>Los Angeles</u> <u>Boulevard</u>, extending from Santa Fe Avenue at the Northwesterly corner of Lot 7, Block 51, Redondo Villa Tract, as shown on map recorded in MB: 10 - 86 and 87 to an unnamed road at the Southeasterly corner of Lot 27, Block 40, Redondo Villa Tract, as shown on map recorded in MB: 10 - 82 and 83, be and the same is hereby changed to and established as <u>Grant Avenue</u>.

On motion or Supervisor Wright duly seconded and carried, and in accordance with a recommendation by the County Surveyor, it is ordered that the name of <u>Begue Read</u> extending from Michigan Avenue to its Southwesterly terminus as shown on map recorded in D: 1291-27, be and the same is hereby changed to and established as <u>Honclulu Avenue</u> June 22, 1921.

On motion of Supervisor McClellan duly seconded and carried, it is ordered that that certain travelled highway.

.FOAD BOOK

Sht 44 A-302 OK List of Names Cross Referenced. F:W.H. June 18

known as White Avenue being Lot 51 of New Alta Vista Place No. 2 as shown on map recorded in MB: 10 - 179 be and the same is hereby declared a public highway, and the name of same is hereby established as White (Also in D: 29-256). Avenue.

On motion of Supervisor McClellan, duly seconded and

June 24, 1921.

13

- mely 22, 122,

21-377 Sht 36 Sht 44

carried, it is ordered that the name of that certain highway heretofore unnamed, known as or called Del Mar Avenue, San Gabriel and Mission Road, Old & New San Gabriel Road, Old Mission San Gabriel Road, New Mission A-301 A= O.K. San Gabriel Road or San Gabriel Road, extending from the A-375A-0.K Southerly boundary of the City of San Gabriel near the Northeast corner of Lot 1, Tract No. 3473 as shown on map recorded in MB: 37-98, along the Westerly lines of Sections 24 and 25, Township 1 South, Range 12 West, to the Southwest corner of Lot 13 of Richard Garvey's Addition No. 2 to the Tract known as the Garvey Ranch as shown on map recorded in MR: 70 - 69, et seq. be and the same is hereby changed to and established as Del

21-373 Sht <u>26</u> A-371 A-318

Mars Avenue,

On motion of Supervisor Bean, duly seconded and carried, it is ordered that the name of that certain street heretefere unnamed known as or called Harmony Avenue, Monte Vista Avenue or 114th Street, extending along the

Apr. 27, 1921.

Along the Southerly line of Sec. 1, Twp. 3 South, Range 14 West, from Vermont Avenue to Western Avenue, be and the same is hereby changed to and established as <u>One Hundred</u> Fourteenth Street.

A-<u>371</u> Sht 26

A-<u>371</u> A 95

Sht 26

ht 26

-<u>371</u> 95

Sht 26

A-371

A-95

ROAD BOOK

_T%4

That the name of Delta Avenue, extending from Vermont Avenue to Budlong Avenue as shown on amended map of Athens Heights recorded in MB: 9 - 170, be and the same is hereby changed to and established as <u>One Hundred</u> <u>Seventeenth Street.</u>

That the name of that certain street heretofore unnamed, known as or called <u>Avenue 5</u>, Vi<u>rgil Avenue</u> or <u>19th Street</u> extending along the Southerly line of Lot A of Athens Heights as shown on amended map recorded in MB: 9 - 170 from Vermont Avenue to Budlong Avenue be and the same is hereby changed to and established as <u>One Hundred Nineteenth</u> <u>Street</u>.

That the name of <u>School Street</u> as shown on map of Tract No. 25, recorded in MB: 13 - 150-151, be and the same is hereby changed to and established as <u>One Hundred Nineteenth</u> <u>Place</u>.

That the name of that certain street heretofore unnamed known as or called <u>Ienia Avenue</u>, <u>Salina Avenue</u>, Av<u>enue 5</u>, or <u>120th Street</u>, extending from Vermont Avenue at the Northeasterly corner of Lot 89, Tract No. 25, as shown on map recorded in MB: 13 - 150-151 to Chestnut Street, at the Northwesterly corner of Lot 64 of said Tract No. 25

be and the same is hereby changed to and established as One Hundred Twentieth Street.

Sht <u>26</u> A-<u>95</u> A-<u>371</u>

Sht 26

A-95

That the name of <u>Salina Avenue</u> extending from Chestnut Street to Western Avenue as shown on map of the Townsite of Harvard (formerly named Townsite of Rosecrans) recorded in MR: 22, page 59, et seq. be and the same is hereby changed and established as One Hundred Twentieth Street.

And the name of <u>Prospect Avenue</u> extending from Vermont Avenue at the Northeasterly corner of Tract No. 3217, as shown on map recorded in MB: 29, page 92 to Western Avenue at the Northwesterly corner of Block 81 of the Townsite of Howard (formerly Townsite of Rosecrans) be and the same is hereby changed to and established as One Hundred Twenty-first Street.

And it is also ordered that the matter of the proposed numbering of houses on streets at Athens Heights be referred to Supervisor McClellan.

April 25, 1921.

On metion of Supervisor Wright, duly seconded and carried, it is ordered that the name of <u>Second Street</u> as shown on map of Rancho Providencia and Scott Tract, recorded in MR: 43, page 47, et seq. extending from the Southeasterly line of the City of Burbank to the

22-116 Sht <u>40</u> A-307

1. 12

126

Northwesterly line of the City of Glendale, be and the same is hereby changed to and established as <u>San Fernando</u> <u>Road.</u> August 1, 1921.

22-116 Sht <u>26</u> A-95

22-116

On motion of Supervisor Cogswell, duly seconded and carried it is ordered that the name of Rosecrans Avenue extending from Vermont Avenue at the Northwesterly corner of Block J of the Townsite of Howard (formerly Townsite of Rosecrans) as shown on map recorded in MR: 22, page 59, et seq. to Western Avenue at the Northwesterly corner of Block 80 of said Townsite of Howard be and the same is hereby established as <u>One Hundred Twenty-second Street</u>.

August 1, 1921.

On motion of Supervisor Cogswell, duly seconded and carried, it is ordered that the name of that certain highway heretofore unnamed known as or called <u>Amestoy Avenue</u> or <u>Goodrich Avenue</u> extending from Vermont Avenue at the Southeasterly corner of Lot 1 of Amestoy Tract, as shown on map recorded in MB: 7-39 to Strawberry Park Avenue at the Southwesterly corner of Messilita Tract as shown on map recorded in MB: 17, page 132, and extending from Strawberry Park Avenue at the Northeasterly corner of Lot 21, Chrisman Tract as shown on map recorded in MB: 10, page 66 to its westerly terminus at the Northwesterly corner of Lot 38 of said Chrisman Tract and the same is hereby changed to and established as <u>Goodrich Avenue</u>.

August 1, 1921,

22-156

Sht. 36

360

147

On motion of Supervisor Woodley, duly seconded and 21-393 carried, it is ordered that the name of that certain unnamed highway which extends from Pomona Boulevard to Sht 46 Oxford Street along the northwesterly lines of Blocks A-344 B and D of Maxson's subdivision of McLain Estate, as OK List of names cross refer-shown on map recorded in MR: 31-50, be established as enced. F.W.H. Cogswell Road. May 6th, 1921. 9-13-21

> On motion of Supervisor Cogswell duly seconded and carried, it is ordered that the name of that certain road heretofore unnamed, known as or called Monterey <u>Pass Read</u>, Menterey Pass County Road, or Old Monterey <u>Pass Road</u>, extending from the easterly prelongation of the northerly line of Chicage Avenue, as shown on County Surveyor's Map No. 3623 to a line, which is parallel to and distant 60 feet northwesterly, measured at right angles from the southwesterly course of the southeasterly line of Garvey Avenue as shown on map de Tract No. 1320, particulated in NB: 27 43-44 be and the sem to be the southwesterly course of the c.M. 126 B 237 By K.Y.PedrKoff g.

Aug. 25, 1921.

127

22-159 Constitut of Supervisor Bean, duly seconded and carried out in apportance with the recommendation of the County Read Commissioner it is ordered that the petition

	ROAD	BOOK
--	------	------

Sht 6 A-317

22-180

<u>Sht 33</u> A 347 A 351 of O. L. Fuller, et al, for change of name of Mobeck Avenue to Miramonte Boulevard, be granted.

Aug. 29, 1921. Now therefore, it is ordered, and declared by this Board that said piece or parcel of land, being known as or called Norwalk & Clearwater Road be and the same is a public highway, and the same is hereby dedicated to the use of the public for highway purposes. The parcel of land hereinabove referred to is described as follows, to-wit: A strip of land 60 feet wide, being portions of Secs. 14 and 25, T 3 S., R 12 W., in the Ro los Coyotes; lying 30 feet on each side of the North line of said Section 23, as shown on County Surveyor's Map No. 7492 and extending westerly from the Northeast corner of the Northwest quarter of said Section 23, to the Northwest corner of the Northeast quarter of the Northwest quarter of said Section 23. (Also copied in D:29 September 15, 1921.

268)

On motion of Supervisor Cogswell duly seconded and carried, it is ordered that the name of that certain road, heretofere unnamed, known as or called <u>Mentercy Pass Road</u> <u>Montercy Pass County Road or ald Mentercy Pass Road</u> extending from the easterly prolongation of the northerly line of Chicage Avenue as shown on County Surveyor's Map No. 3625, to a line which is parallel to and distant 60 feet northwesterly measured at right angles, from

TSR

22-181

Sht 49

A-365

the southwesterly course of the southeasterly line of Garvey Avenue, as shown on map of Tract No. 1329, in MB: 27-43 and 44, be and the same is hereby changed to and established as <u>Garvey Avenue</u>.

Aug. 25, 1921.

On motion of Supervisor Cogswell, duly seconded and carried and in accordance with a recommendation by the County Surveyor, it is ordered that the name of that certain street, heretofore unnamed, known as or called <u>Harrison Avenue</u> or <u>Grove Street</u>, extending from San Antonio Avenue at the southeasterly corner of Lot 1, of Androus Hacienda Tract as shown on map recorded in MB: 1-42, to its westerly terminus at the southwesterly corner of said Lot 1, be and the same is hereby changed to and established as <u>Grove Street</u>.

Sept. 15, 1921.

18

On motion of Supervisor Cogswell, duly seconded and carried, and in accordance with the recommendation of the County Surveyor, it is ordered that the names of the following named streets, all as shown on map of Tract No. 1701, recorded in MB: 22-178 and 179, be and the same are hereby changed and established as follows:

22-193 Sht <u>51</u>

A-306

7 20

Sht. 51

A-306

130

The name of Orangedale Avenue extending from the southerly line of Montrose Avenue at the northerly corner of Lot 368, said Tract No. 1701, to the Northeasterly line of Honolulu Avenue is hereby established as Orangedale Avenue.

The name of Florencita Drive, extending from the southerly line of Montrose Avenue at the northwesterly corner of Lot 458, said Tract No. 1701, southeasterly to the westerly line of Ocean View Boulevard at the southeasterly corner of Lot 339, said Tract No. 1701, and the name of Waltonia Drive, extending from the easterly line of Ocean View Boulevard at the northwesterly corner of Lot 289, said Tract No. 1701, to the westerly line of Montrose Avenue, at the northeasterly corner of Lot 80, said Tract No. 1701, are hereby changed to and established as Florencita Drive.

Sht. 51 /

The name of Miravista Avenue, extending from the easterly line of Orangedale Avenue at the most westerly corner of Lot 367, said Tract No. 1701, to the westerly line of Ocean View Boulevard at the southeasterly corner of Lot 359, said Tract No. 1701, and the name of Delmar Road extending from the easterly line of Ocean View Boulevard at the southwesterly corner of Lot 269, said Tract No. 1701 to the southwesterly line of Montrose Avenue, at the most northerly corner of Lot 276, said Tract No. 1701, are hereby changed to and established as Miravista Avenue.

Sht 51

A-306

Sht 51 .

A-306

The name of Miravista Avenue, extending from the northerly line of Montrose Avenue at the westerly corner of Lot 380 sa'd Tract No. 1701, to the westerly line of Ocean View Boulevard at the Southeast corner of Lot 385, said Tract No. 1701, and the name of <u>Delmar Road</u>, extending from the easterly line of Ocean View Boulevard at the Northwest corner of Lot 340, said Tract No. 1701, to the westerly line of Crescent Avenue at the southerly corner of Lot 230, said Tract No. 1701, are hereby changed to and establisbed as Delmar Road.

The name of Florencita Drive, extending from the northerly line of Montrose Avenue at the southwesterly corner of Lot 396, said Tract No. 1701, to the westerly line of Ocean View Boulevard at the southeasterly corner of Lot 408, said Tract No. 1701, and the name of <u>Glenade Avenue</u>, extending from the easterly line of Ocean View Boulevard, at the northerly corner of Lot 218, said Tract No. 1701, southeasterly, southerly and southwesterly to the easterly line of Montrose Avenue, at the westerly corner of Lot 213

> TOR CONTRACTION CAN 15 -The Contract of the Contract of Contract

131

132

ROAD BOOK

Sht 51

A-306

Sht 51 A-306

Sht 51

A-306

22-204

Sht 37

3 344

The name of Waltonia Drive, extending from the northeasterly line of Glenada Avenue at the southerly corner of Lot 137, said Tract No. 1701, northeasterly, southeasterly end southwesterly to the easterly line of Montrose Avenue, at the southwesterly corner of Lot 194, said Tract No. 1701, is hereby established as <u>Waltonia</u> Drive.

The name of Crescent Avenue, extending from the northerly line of Waltonia Drive at the southerly corner of Lot 134, said Tract No. 1701, northeasterly, southeasterly and southwesterly to the northeasterly line of Waltonia Drive at the westerly corner of Lot 112, said Tract No. 1701, is hereby established as Crescent Avenue.

The name of Crescent Avenue, extending from the southwesterly line of Waltonia Drive at the easterly corner of Lot 170 said Tract No. 1701, to the northeasterly line of Montrose Avenue at the westerly corner of Lot 213, said Tract No. 1701 is hereby changed to and established as Rincon Avenue. Sept. 22, 1921.

On motion of Supervisor Cogswell, duly seconded and carried, and in accordance with the recommendation of the County Surveyor, it is ordered that the name of that certain highway, extending from Mountain View Road at the most northerly corner of Lot 1, Block B, Subdivisiens of the

Ro Patrero de Felipe Lugo, as shown on map in MR: 43-43, et seq. southeasterly to its terminus at the most easterly corner of Lot 4, Block R, aforesaid sub., heretofore unnamed, known as or called Magnolia Avenue is hereby changed to and established as Magnolia Avenue.

133

13

That the name of that certain highway, extending from Lexington and Gallatin Poad at the southwesterly corner of Lot 8, Tract No. 565, as shown on map in MB: 15-97, easterly to Mountain View Road, at the southeasterly corner of Lot 1, said Tract No. 565, and southeasterly from said Mountain View Road at the most northerly corner of Lot 1, Block C, aforesaid sub. of the Ro Potrero de Felipe Lugo, to its terminus at the most easterly corner of Lot A, Tract No. 2847, as shown on map in MB: 28-49 heretofore unnamed, known as or called Elliott Avenue, is hereby changed to and established as Elliott Avenue.

Sht 37 A-344

Sht 37

That the name of that certain highway extending from Lexington and Gallatin Road at the southwesterly corner of Lot 9, aforesaid Tract No. 565, easterly to Mountain View Road at the southeasterly corner of Lot 16, said last mentioned tract and from Mountain View Road at the most northerly corner of Lot 1, Block D, aforesaid Subdivisions o' the Rancho Potrero de Felipe Lugo,

southeasterly to the highway at the most easterly corner of Lot 4, Block P, said last mentioned subdivision, heretofore unnamed, known as or called Lugo Avenue, is hereby changed to and established as <u>Klingerman Avenue</u>.

35t 27

That the name of that certain highway extending from Mountain View Road at the most northerly corner of Lot 1, Block E, aforesaid Subdivisions of the Rancho Potrero de Felipe Lugo, southeasterly to the highway at the most easterly corner of Lot 4, Flock 0, said last mentioned subdivision heretofore unnamed, is hereby established as Slaughter Road.

Sht 37 A 844 That the name of that certain highway extending from Vilson Avenue at the most northerly corner of Lot 10, E. J. Baldwin's Second Subdivision, as shown on map recorded in Book 70, page 92, Miscellaneous Records of said County, southeasterly to the highway at the most easterly corner of Lot 4, Block N, aforesaid subdivisions of the Rancho Potrero de Felipe Lugo, heretofore unnamed is hereby established as Pollard Avenue.

Sht 37

That the name of that certain highway extending from Wilson Avenue at the most northerly corner of Lot 12,

Sht 37

A-344

Sht 37

46

aforesaid E. J. Baldwin's Second Subdivision, southeasterly to most easterly corner of Lot B. Tract No. 2948, as shown on map recorded in MB: 30, page 48, records of said county, heretofore unnamed, known as or called Davidson Avenue, is hereby changed to and established as <u>Thienes Avenue</u>.

That the name of that certain highway extending from Lexington and Gallatin Road at the most northerly corner of Lot 14, aforesaid E. J. Baldwin's Second Subdivision, southeasterly to the terminus of Fickert Avenue, as shown on map of Tract No. 2948, aforesaid heretofore unnamed, known as or called Fickert Avenue, is hereby changed to and established as Slack Road.

That the name of that certain highway extending from the south ely prolongation of the northeasterly line of Lot 9, aforesaid E. J. Baldwin's Second Subdivision Northeasterly to Pomona Boulevard, being that certain unnamed road lying southwesterly of and adjacent to Block A of Maxson's Sub. of McLain Estate, as shown on map recorded in Book 31, page 50, Miscellaneous Records of said county, heretofore unnamed, known as or called Mountain View Road, is hereby changed to and established as Mountain View Road.

13

Sht 37

A-344

That the name of that certain highway extending from Lexington and Gallatin Road at most southerly corner of Lot 4, aforesaid E. J. Baldwin's Second Subdivision northeasterly to Weaver Avenue at the most easterly corner of Lot 7, said last mentioned subdivision, and northerly from Weaver Avenue at the southwesterly corner of Lot 19, aforesaid Tract No. 565 to its northerly terminus at the northwesterly corner of Lot 5, said last mentioned tract heretofore unnamed, is hereby established as <u>Wilson Avenue</u>.

That the name of that certain highway extending from Lexington and Gallatin Road at the southwesterly corner of Lot 23, aforesaid Tract No. 565, southeasterly to Mountain View Road at the southeasterly corner of Lot 19, said last mentioned tract, heretofore unnamed is hereby established as <u>Weaver Avenue</u>.

5 843 Sht 46

Sht 37

A-344

That the name of that certain highway extending from Pomona Boulevard, at most westerly corner of Lot 1, Block F, aforesaid Maxson's Subdivision of the McLain Estate, northeasterly to the southwesterly line of the Southern Pacific Railroad Company's right of way and northeasterly from the northeasterly line of said right of way to its northerly terminus at the most easterly corner of Lot 4, Block A, aforesaid Cogswell Tract,

HOAT BOOK

Sht 46

A-344

heretofore unnamed, known as or called Maxson Avenue, is hereby changed to and established as Maxson Road.

That the name of that certain highway extending from Pomona Boulevard at the most Southerly corner of Lot 8, Block F, aforesaid Maxson's Subdivision of the McLain Estate, northeasterly to the southeasterly line of the Southern Pacific Railroad Company's right of way, and from the northeasterly line of said Southern Pacific Railroad Company's right of way, northeasterly to its northerly terminus at the most easterly corner of Lot 4, Block E, said last mentioned subdivision, heretofore unnamed, is hereby established as G<u>ilman</u> Road.

That the name of that certain highway extending along the southwesterly lines of Blocks C, D, E & H aforesaid Maxson's Subdivision of the McLain Estate, heretofore unnamed, is hereby established as Ferris Road.

And that the name of Cogswell Boulevard, extending from Ramona Boulevard to Pomona Boulevard, (formerly Los Angeles San Bernardino Road,) as shown on map of Tract No. 32, recorded in MB: 13-90-91, be and the same is hereby changed to and established as <u>Pitcher Avenue</u>.

Sht <u>44</u> A-115

Sht 46 A-344

Sept. 29, 1921.

138

ROAD BOOK

22-226

Sht 46

A-102

Sht 46

A-102

í.

ì

On motion of Supervisor Cogswell, duly seconded and carried and in accordance with the recommendation by the County Surveyor, it is ordered that the name of that certain highway, heretofore known as or called <u>Central</u> <u>Avenue, Central Avenue Extension</u> or <u>Grape Street</u>, extending from Mountain Avenue at the southwest corner of Lot 15, Section 25, Township 1 North, Range 11 West, as shown on map of the Subdivision of the Ro Azusa De Duarte recorded in MR: 6-80 et seq. along Section lines to Bradbury Avenue, at the Southeast corner of Lot 16, Section 30, Township 1 North, Range 10 West, said Subdivision of Ro Azusa de Duarte be and the same is hereby changed to and established as <u>Central Avenue;</u> and

That the name of that certain highway, heretofore unnamed known as or called <u>Highland Avenue</u> or Bowman Avenue extending from Foothill Boulevard at the Northwest corner of Lot B, Tract No. 1829, as shown on map recorded in MB: 20-193 to Berry Street, at the southeasterly corner of Block 24, Davis Addition to Duarte, as shown on map in MR: 11-72 be and the same is hereby changed to and established as Highland Avenue.

October 17, 1921.

22-230

Sht 24

A-98

22-233

Sht 6

A-317

1

On motion of Supervisor Cogswell, duly seconded and carried and in accordance with a recommendation by the County Surveyor, it is ordered that the name of that certain highway, heretofore unnamed, known as or called <u>Olivia Avenue</u> or <u>Lennox Avenue</u>, extending westerly from Prairie Avenue (formerly Centennalia Avenue) at the southeasterly corner of Lot 460 of Tract No. 211, as shown on map recorded in MB: 15-50 and 51, to the southerly prolongation of the westerly line of Lot 311 of Tract No. 286, as shown on map in MB: 14, pages 94 and 95, be changed to and established as <u>Lennox Avenue</u>.

October 20, 1921.

On motion of Supervisor Woodley, duly seconded and carried and in accordance with the recommendation of the County Surveyor it is ordered that the name of that certain highway heretofore unnamed, known as or called <u>Mobeck Avenue</u>, extending from Florence Avenue at the northwesterly corner of Lot 12, Moore's Florence Avenue, Tract as shown on map in MB: 12-78 to its southerly terminus at the southwesterly corner of said Lot 12, be and the same is hereby changed to and established as Miramonte Poulevard.

October 24, 1921.

On motion of Supervisor Cogswell, duly seconded and 22-245 carried and in accordance with a recommendation of the County Surveyor, it is ordered that the name of Sht 22 Alfred Street extending from Fountain Avenue to Holloway Drive (formerly Santa Monica Avenue) as shown on map of the Rush Tract, recorded in MB: 15-181, be and the same is hereby changed to and es-

tablished as Hacienda Place.

October 31, 1921.

i ik

22-291

A-311

On motion of Supervisor Bean, duly seconded and carried, it is ordered that the name of Patton Street extending from the west line of Tract No. 286, (MB: 14, 94-95) at the Northwest corner of Lot 310 of said Tract No. 286, to Oak Street at the Northeast corner of Lot 301 of said Tract No. 286, and extending from Hawthorne Avenue, at the Northwest corner of Lot 480, Tract No. 211, as shown on map recorded in Map h Prairie Ave. Brok 15, pages 50 and 51 (formerly Centennalia Avenue) at the Northeast corner of Lot 461 of said Tract No. 211, and extending from Frairie Avenue, at the

POAD BOOK

22-298

Also in

D:32-46

<u>1921</u> 1922

Northwest corner of Lot 1, Block 3, of Tract No. 2464 as shown on map recorded in MB: 27, page 3, to an alley (known as Walnut Avenue) at the Northeast corner of Lot 17. Block 6 of said Tract No. 2464, be and the same is hereby changed to and established as Bryson Drive. November 28,1921. MAACELI & S. 18-19

WITTED GALAGER GOR STORE K POUT 1. 115 86.1 . TERRED BY

Now therefore, it is hereby ordered and declared by this said Board that said piece or parcel of land be and the same is a public highway and that the same is hereby dedicated to the use of the public for highway purposes. The parcel of land hereinabove referred to is described as follows, to-wit: A strip of land 40 feet wide, lying westerly of and adjacent to the Los Angeles Railway Corporation's right of way, as shown on County Surveyor's Map No. 8079, and extending southerly from the northerly line of Lot 1, of the see. D: 32-46 Allen Tract, as shown on map recorded in MB: 7-117, and the easterly prolongation of said northerly line of Lot 1, to the southerly line of Lot 15 of the Moyer Tract, as shown on map recorded in MB: 15, page 172, and the easterly prolongation of said Southerly line of Lot 15.

And it is also ordered that the name of the road herein above described be and the same is hereby established as Moneta Avenue.

December 8, 1921.

LATTED ON HADER and MO HAITED ON ASSESSOR'S BOOK NO. C 7 BY Gamer Jock 4 - Cel CROSS REFERENCED BY HECKED BY - · · · · an.... ele contrata de la contra

D-13

and the state of the second

142	,
ROAD BOOK	·
22-312	On motion of Supervisor Cogswell, duly seconded and
	carried, it is ordered that the name of Liberty Street
	in Road District No. 4 be and the same is hereby changed
	to East 78th Street. December 19, 1921.
LAT	TED ON INCER MARINO 6 Eleath 16- 1- 5:
	TED ON ASSESSOR'S BOOK NO -917 6 SchnockenDerk 2-9-27
i. Li	CROSS REFERENCED BY AND
22-302	On motion of Supervisor Cogswell duly seconded and
_	carried and in accordance with the recommendation of
	the County Surveyor, it is ordered that the name of
	Weber Street, extending from Compton Avenue to its
.;	westerly terminus, as shown on map of Tract No. 4472,
	recorded in MB: 48-69 be and the same is hereby changed
	to and established as Weber Avenue.
r. • • • •	December 12, 1921.
22-270	On motion of Supervisor Wright, duly seconded and carried
A- 306 A-3-0	and pursuant to a request by Trusten P. Dyer, it is
三九年(ordered that the County highway extending 2 blocks North
	and 2 blocks South of Michigan Boulevard and located 1
	block West of Los Angeles Avenue, in Crescenta Townsite
	be named and hereafter known as Dyer Street.
	November 17, 1921.
22-347	A petition signed by Samuel Jones, et al, requesting that the name of that certain highway heretofore unnamed, known as or called Bonita Avenue, Walnut Street, Walnut Street Extansion, Road Allowance or Central Avenue, extending from Mains Avenue, as shown on map of Tract No. 1917, in MB:21-48; Ely to Covina Blvd at the NE corner of Sec. 7 of the Sub of the Ro Addition to San Jose and a portion of the Ro San Jose, as shown on map in MR:22-21 et seq, be changed to and established as <u>Bonite Avenue</u> , is presented and on motion of Supervisor Cogswell, duly seconded and carried and in accordance with the recommendation of the County Road Commissioner it is ordered that said petition be and the same is hereby granted. January 19, 1922.
,	LATTED ON INDEX MAP NO. 46 47 15 Welt of the
	LATTED ON ASSESSON'S BOOK NO/07-35 Sandarenter Se
	CHECKED BY OROSO REFERENCES STATES

a an an the second state of the

÷

742

- 5

• • . BOOK 22-352 In re Cypress Avenue; Road District) No. 1; Resolution declaring a portion of) a road a public highway.)

ROAD

NOW THEREFORE, IT IS HEREBY (RDERED AND DECLARED by said Board that said piece or parcel of land be and the same is a public highway and that the same is hereby dedicated to the use of the public for highway purposes. The parcel of land hereinabove referred to is described as follows, to-wit: A strip of land 16.50 ft wide, being the Sly 16.50 ft of the NW1 of the SE1 of Sec 9. T 1 S, R 10 W, and it is also ordered that the name of the highway hereinabove described be and the same is established as <u>Cypress Avenue</u>. (Also in D:32-122) January 23, 1922.

· ·

Copied by Byers. Compared by Mitchell.

PLATTED ON INDEX MAP NO. 27 BY . M.

PLATTED ON ASSESSOR'S BOOK NO. 337 BY Manchanter & 5 17 02

HEICKED BY CROSS BEFERENCED BY

. .

22-346 On motion of Supervisor Woodley, duly seconded and carried and in accordance with the recommendation of the County Surveyor it is ordered that the name of that certain street heretofore known as or called Off Avenue, Flower Street or Gardena Avenue, extending from 11th Street at the SELy corner of Lot 12, Kendall Tract, as shown on map recorded in MB:8-154, Nly to 19th St at the NELy corner of Lot 61, Tract No. 1215, as shown on map recorded in MB:21-53, be and the same is hereby changed to and established as <u>Gardenia Avenue</u>.

January 19, 1922. Copied by Byers. Compared by Mitchell. PLATTED ON INDEX MAP NO. 30 V MATTED ON ASSESSOR'S BOOK NO.50 155 DY AMOUNT AND A 472 42

BUCKED BY WASH OF TOF BEFERTNORD BY BIOLOGY 4 127

22-347 ¹ On motion of Supervisor Bean, duly seconded and carried and in accordance with the recommendation by the County Surveyor, it is ordered that the name of that certain street heretofore unnamed, known as or called Jupiter Street, <u>Wehrle</u> Street, <u>Weherle Street</u>, <u>Wehrle Road</u>, <u>30 FT LANE</u>, <u>Alley</u> or Fourteenth Street, extending from Orange Avenue at the Northwesterly corner of Lot 1, Tract No. 4011, as shown on map recorded in MB:44-62, Ely to Temple Avenue at the SELV corner of Lot 24, Tract No. 1577, as shown on map in MB:21-94-95, be and the same is hereby changed to and established as Fourteenth Street. January 19, 1922.

Copied by Byers. Compared by Mitchell.

all states and a

CACKED BY AN IS CARSS ATELETING TO AN

ROAD BO	ο¢κ
22-353	January 23, 1922. On motion of Supervisor Bean, duly seconded and car- ried, it is ordered that the name of that certain highway, here- tofore known as or called Mountain View Avenue, <u>Russ Avenue</u> , <u>Eighty-sixth Street or Ninety-sixth Street</u> , extending from the <u>Ely boundary of the City of Los Angeles</u> , near the NE corner of Lot 11, of worthmore Tract, as shown on map in MB:14-44, to South Park Avenue (formerly Wilmington Avenue), at the SE corner of New Main St and Wilmington Ave Tract, as shown on map in MB:37-65, be and the same is hereby changed to and established as <u>Ninety-sixth</u> <u>Street</u> .
	Copied by Byers. Compared by Mitchell.
	PLATTED ON INDEX MAP NO. 6 St Easth - 10-10-22
	FLATTED ON ASSESSOR'S BOOK NO 87 BY River head on A stand
	THECKED BY THAT ALL CROSS REFERENCED BY
22-361	Jan. 26, 1922. On motion of Supervisor Cogswell, duly seconded and carried and in accordance with a recommendation by the County Surveyor, it is ordered that the name of that certain highway heretofore known as or called <u>Allen Avenue</u> or <u>Orizaba Avenue</u> , ly- ing Ely of Tract No. 1937, as shown on map in <u>MB:21-129</u> , and ex- tending from the Sly boundary line of the City of Pasadena, Sly to the Nly boundary line of the City of San Marino, be and the same is hereby changed to and established as Allen Avenue.
	Copied by Byers. Compared by Mitchell.
	STED ON INDEX MAP NO. 14 BY BOOK 475
	MERCED ON ASSESSOR'S BOOK NO. 24 ST BY 1 ST
	ALEONAD BY CONDER REFERENCED BY -
22-363	Jan. 30, 1922. A petition signed by G. H. Westcott, et al. praying for change of name of Eycalyptus Drive to 99th St and for change of name of 99th St to 100th St is presented, and on motion of Supervisor Bean, duly seconded and carried and in accordance with the recommendation of the Gounty Surveyor, it is ordered that the name of that certain highway heretofore known as or called 88th St or 99th St. extending from the Ely boundary line of the City of Los Angeles, near the NEly corner of Lot 609, Tract No. 3064, as shown on map recorded in MB:36-1 & 2, Ely to Main St, at the NEly corner of Lot 1, said Tract No. 3064, be and the same is here- by changed to and established as One Hundredth Street; and It is also ordered that the name of that Certain high- way heretofore known as or called Eucalyptus Drive, as shown on map of Tract No. 3831, in MB:41-37; and that certain highway heretofore known as or called Eycalyptus Drive, as shown on map of Tract, recorded in MB:11-58, extending from Moneta Ave at the SWly corner of Lot 6, Blk C, of said last mentioned tract, Ely to Main Street at the NEly corner of Lot 35, Blk D, of said last nen- tioned tract, be and the same is hereby changed to and established as <u>Ninety-ninth Street</u> . Copied by Byers. Compared by Mitchell.
	HE AND ON INDER MAP NO 6 26 BY BOOK - MAY 22+12-22 22
	$\sum_{i=1}^{n} \sum_{j=1}^{n} \sum_{i=1}^{n} \sum_{i=1}^{n} \sum_{i=1}^{n} \sum_{j=1}^{n} \sum_{i=1}^{n} \sum_{i=1}^{n} \sum_{i=1}^{n} \sum_{i=1}^{n} \sum_{i=1}^{n} \sum_{i=1}^{n} \sum_{i=1}^{n} \sum_{i=1}^{n} \sum_{i$
	The second s

ROAD BOOK

February 6, 1922.

22-372 An order having been adopted by this Board on Sept. 22, 1921, establishing the name of Glenada Avenue, for a County highway located at Montrose, Road District No. 5, and it now sppearing to this Board that the description contained in said order was incorrect, on motion of Supervisor Wright, duly seconded and carried it is ordered that said order of September 22, 1921, be amended by substituting for said order the following:

It is ordered that the name of <u>Florencita Drive</u>, extending from the Nly line of Montrose Avenue at the SWly corner of Lot 396, Tract No. 1701, as shown on map in MB: 22-178-179, to Wly line of Ocean View Blvd at the SEly corner of Lot 408, said Tract No. 1701, and the name of <u>Glenada Avenue</u>, extending from the Ely line of Ocean View Blvd, at the Nly corner of Lot 218, said Tract No. 1701, SEly, Sly and SWly to the Ely line of Montrose Ave, at the Wly corner of Lot 194, said Tract No. 1701, be and the same are hereby changed to and established as <u>Glenada Avenue</u>.

Copied by Byers. Compared by Mitchell.

FLATTED ON INDEX MAP NO 51 RYAHCING 7-7-2.

CROSS REFERENCED HY

TY TOKED BY

February 14, 1922.

22-379 On motion of Supervisor Cogswell, duly seconded and carried and in accordance with a recommendation by the County Road Commissioner, it is ordered that the name of that certain highway heretofore unnamed, known as or called <u>Budlong Avenue</u>, extending from the NWly corner of Lot 12, Grider & Hamilton's Sunny Side No. 2, as shown on map in MB:6-88, Sly to the SWly corner of Lot 61, said Sunny Side No. 2, be and the same is hereby established as <u>Budlong Avenue</u>. (Also in 0:32-109).

Copied by Byers. Compared by Mitchell.

BALLYN OL DADER MAE NO. 24

23-41

NY OKED BY

March 20, 1922.

any many for the

On motion of Supervisor Cogswell, duly seconded and carried, it is ordered that the name of <u>Vineyard Avenue</u>, within the hereinafter described boundary lines be and the same is hereby changed to and established as <u>Lucerne Avenue</u>.

CROSS DE V +0 HY

NATTED ON ASSESSOR'S BOOK IN STREAM AND AND AND AND AND

Beginning at the southeast corner of Lot 327, of Tract No. 4416, as shown on map recorded in Map Book 48, pages 81, 82 and 83; thence northerly, northeasterly, easterly and northerly along the westerly and northerly lines of Vineyard Avenue, as shown on said map, to a point in the easterly line of Lot 360, of said Tract No. 4416, said point being 100.95 feet southerly, measured along the easterly line of said Lot 360, from the most easterly corner ther.of; thence southerly along the easterly line of that portion of Vineyard Avenue which was dedicated on said map of Tract No. 4416, to a point in the easterly line of Lot 411 of said Trect No. 4416

D-13

÷.,

ROAD BOOK

said point being 26.65 ft MELY, measured along said Ely line of Lot 411 from the most Sly corner thereof; th Nly, NWly and Wly, along the Ely and Nly lines of said Lot 411, to the NWly corner thereof; th Wly, Sly, SWly and Sly along the Sly and Ely lines of Vineyard Ave, as shown on said map, to the most Sly corner of Lot 386 of said Tract No. 4416; th Wly in a direct line to the point of beginning.

BY Booth - 2-10-22

•

20.5

Copied by Byers. Compared by Mitchell.

PLATTED ON INDEX MAP NO. 22 S BOOK NO. So BY Stripter Starts CROSS REFERENCED BY Stort of 11 15 22

FL TTED ON ASSESSOR'S BOOK NO. . ORD.

CHLOKED BY

23-16

March 6, 1922. 2005 (MARC) On motion of Supervisor Cogswell, duly seconded and On motion of Supervisor Cogswell, duly seconded and carried, it is ordered that the name of that certain Highway, heretofore unnamed, known as or called. Stephenson Avenue, East Second Street, Whittier Hoad, Whittier Avenue, Los Angeles and Whittier Road, Los Angeles and Whittier County Road, old Los Angeles and Anaheim Co. Road, Los Angeles and Anaheim Co. Road, Road, Los Angeles and Whittier Benderard, Los Angeles and Santa Ana Road, and County Road, extending from the Ely boundary of the City of Los Angeles near the NW corner of Lot 75, Almayo Tract, as shown on map in MB 12-168, Ely, Shiy and Ely to the Ely boundary of the County of Los Angeles near the SEly corner of Lot 20, Blk A, of the Lowell Tract, as shown on map in MR:54-17. be and the same is hereby changed to and established as Whittier Boulerard. Mathematical Celestrel Map N² [20 B 233] By Kingshury Topied by Byers. Compared by Mitchell.

F ATTED ON INDEX MAP NO. 4 36-37 - 34 BY Torrad - 1 20 33

LATTED ON ASSESSOR'S BOOK NO 16-349-118 BY Schnockenteck 4-25-22 THE CKED BY THUN FOR CROSS REFERENCED BY LOUTIN

April 24, 1922. On motion of Supervisor Woodley, duly seconded and carried, and in accordance with a recommendation by the County Surveyor, it if ordered that the name of Lenkill Avenue, as shown on map of Tract No. 628, recorded in Boor 18, page 125 of Maps, records of Los Angeles County, extending from Front Street at the southeasterly corner of Lot 108, said Tract, mortherly to the boundary line of the City of Los Langeles, at the most easterly corner of Ect 96, said Tract, end from the next easterly corner of Lot 90, said Tract, northerly to Ivy lines, at the most northerly corner of Lot 6, said fract, the most same is hereby changed to and established as angles Avenue. agles Ayonue.

It is also ordered that the name of Delmar Avenue, is shown on map of Tract No. 625, recorded in Book 18, page 125, of Maps, records of Los Angeles County, extending from Front Street at the southeasterly corner of Lot 143, said Tract, northerly to the boundary line of the City of Los ngeles, at the most easterly corner of Lot 130, said Tract, be and the same is hereby changed to and established as <u>Canfield</u> Avenue.

It is also ordered that the name of Heston Avenue,

146

BOOK as shown on map of Tract No. 625, recorded in MB 18-125, records of Los Angeles County, extending from Front Street at the southeasterly corner of Lot 179, said Tract, nly to the bdy line of the City of Los Angeles, at the most ely corner of Lot 165, said Tract, be and the same is hereby changed to and established as <u>Durango Avenue</u>. It is also ordered that the name of Livingston

It is also ordered that the name of Livingston Avenue, as shown on map of Tract No. 625, recorded in MB: 18-125, records of L.A.County, extending from the Sely cor of Lot 215, said Tract, nly to the bdy line of the City of Los Angeles, at the Nely cor of Lot 206, said Tract, be and the same is hereby changed to and established as Livonia Avenue.

Copied by Gregg. Compared by Mitchell.

PLATTED ON INDEX MAP NO. 22 22 BY Booth - 7-10-22 PLATTED ON ASSESSOR'S BOOK NO. 94 BY Hundred 4-13-23 CHECKED BY They CROSS REFERENCED

i ngto de pr

ROAD BOOK 23 Page 73

ROAD BOOK 23 Page 101

> IN HE II DANNAN S NO. 4:

Bean, dura Twenty-I.: Gundry Anner and estimate

from the

RÓAD

April 17th, 1922

347

EN RE CYPRESS AVENUE, ROAD DISTRECT NO. 1: ORDER BELANCISCHE NAME

Con mation of Supervisor Cogswell, duly seconded and carries it is ordered that the name of that certain highway, herefolders unnemed, known as or called Azusa Canon Road, Covins Avenue is Syperse Avenue, which extends ely from Grant Avenue on the Mars bdy of Sec. 7. T 1 S, R 9 W, S.B.M., to Amelia the set on the e boundary of Sec 9, T 1 S, R. 9 W., S.B.M. and the same is hereby changed to and established as Cr. Marsher

may compared by Mitchell.

and MODES

BYAtkins, 6-7-22.

SLATTE DA CONTRACTOR BOOK NO TA //3 WY Frange 24 4.2

CROSS REFERENCED W Loorhon 6-19-22

May 4, 1922

On motion of Supervisor of Corried, it is ordered that the name of ertending from Alamitos Avenue ely to the line of Blk A, Signal Hill be, and the same is hereby changed to instead Street, and eres whill the name of Ine Street, extending 1.4 Co. at the nwly cor. of lot 13, Tr.No. 1319, asomri Book 21-137, ely to Vine Ave. at the sely cor, of. lot 12, Schlobohm Tract No. 5, asomri Book 11-58 of Maps, be and the same is hereby changed to and established as Nineteenth Street, and

It is also ordered that the name of Twentieth Street, extending from Alamitos Avenue ely to Gundry Ave., lying along the N line of Blk B, Signal Hill Annex, asomri Book 6-91 of Maps, be, and the same is hereby changed to and established as Dayman Street.

Copied by Waterman.

PLATTED ON INDEX MAP NO. 30 PLATTED ON ASSESSOR'S BOOK NO # 156 BYN

BY Sommer Jan. 12 14 1923

CHECKED BY THAN CROSS REFERENCED BY Górman 6-29-22

ROAD BOOK 23 Page 103

May 8, 1922

IN RE CHANGE OF NAME OF ALICE AVE TO MONTEREY AVE ROAD DISTRICT NO. 1

On motion of Supervisor Cogswell, duly seconded and carried, it is ordered that the name of Alice Avenue extending from El Monte Street at the NE cor of Lot 6 of Tr 718 asett Boor 17-17 of Maps to Frazier Street at the SE cor of Lot 7 of said Tr. No. 718, be and the same is hereby changed to Monterey Avenue.

Dopied by Waterman.

ELATTED ON INDEX MAP NO. 46

BY Booth 4-7-23

PLATTED ON ASSESSOR'S BOOK NO. 07 BY MIMBALL

HECKED BY ORD. CROSS REFERENCED BY Gorm on 6-19-22 the substance interesting of the state

23 PAGE 133

GEARY STREET AND May 22, 1922 ONETA AVENUE TO NORMANDIE AVENUE On motion of Supervisor Bean, 4 duly seconded and carried, it is ordered that the name of Geary Street extending from Southern Avenue to its Verminus southerly thereof, as shown on map of Aberdsen Tract, recorded in Map Book 7, page 45, records of Los Angeles County, be, and the same is hereby changed to and established as Wormandie Ave, and that the name of Meneta Avenue, extending from Rosserans Avenue as shown on map of Ralph Rogers Co.'s Subdivision of the J.T. Dunn Tr., recorded in May Book 9, page 108, records of Los Angeles County, southerly to the Los Angeles and Redonde Road, as shown on County Surveyor's map Te. 2006, on file in the office of the Surveyor of said downly, be records is hereby changed to and established as Germandie Avenue. Geary Street extending from Southern Avenue to its terminus

Copied by Waterman 6-194

PLATTED ONSINDEX

2**B**,23-49

RÓAD

IN RE CHANGES OF NAMES OF BOOK 23 LUCAS AVENUE AND OLIVE AVENUE TO MYRTLE AVENUE

June 1 1922

ROAD DISTRICT NO. 4 On motion of Supervisor Bean, duly seconded and carried, it is ordered that the name of Lucas Avenue extending from Willow Street to the southerly line of Lots C and D of the Butler Tract, as shown on map recorded in Map Book 10, page 89, records of Los Angeles County, be, and the same is hereby changed to and established as Myrtle Avenue; and that the name of Olive Avenue, extending from Wardlow Road to Bixby Road as shown on map of Tract No. 3725, recorded in Map Book 40, page 85, records of Los Angeles County, be and the same is hereby changed to and established as Myrtle Avenue.

1

Copied by Waterman 6-19-22.

PLATTED ON INDEX MAP NO. 30

BY Sommer Jan. 12# 1923

PLATTED ON ACTUON BROOK NO. 40 Ho 3 BT And Ar Hou

CHECKED BY THE OROSS REFERENCED BY Lorman 8-1-22

ROAD BOOK 23 PAGE 161

IN RE CHANGE OF NAME OF) MELVILLE AVENUE AC, DUARTE) ROAD, ROAD DISTRECT NO: 1.)

On motion of Supervisor Cogswell, duly seconded and carried, it is ordered that the name of that certain highways heretofore known as of salled Melville Avenue, extending from the susterly boundary line of the City of San Marino at the northweaterly certer of Lot 1. State 1. Dubdivision Wo. 3 Sunnyslope Estate, as shown on map recorded in Ford 55, page 33 et seq., Miscellanco us Records of Lot 2 single of the corthweaterly corner of Lot 1 Sunny Slope the city of Armen and the morthweaterly boundary line of the City of Armen and the in orthweaterly corner of Lot 1 Sunny Slope Vine write the cords of sald County, be and the same is hereby changed to a successfue of a Duarte Road.

Copies by the second states PLATTED ON INCOM MARINE 44 PLATTED ON CONTRACT BOOK NO 50 65 BY Tilton 1/3 23 Ju

ROAD BOOK 25 DECE 165

ORDER 2

18 88

ing

S OP

the bound

BY Booth - 3-20-23

CHECKED BY CHECKED BY Lormon 8-1-22

IN RE ROMENTE ATATE

be have a that duly seconded and carried it the name of that certain street heretofore known Avous Bareat, Roanoke Avenue or Rosedale Avenue, extend-be the city of Los Angeles at the south-

150 easterly corner of Lot 1, Block U, St. Francis Heights, as shown on Map recorded in Book 11, pages 138 and 139 of Maps, . Records of Los Angeles County, northerly to Oak Grove Avenue at the northwesterly corner of Lot 143, Myers & Kulli's Oak Grove Tract, as shown on map recorded in Book 11, page 148 of Maps, Records of said County, be and the same is hereby changed to and established as Rosedale Avenue. And on motion of Supervisor Wright, duly seconded and carried, it is ordered that the matter of the proposed preparation of a map showing house numbers on Rosedale Avenue, be referred to Supervisor Wright. Copied by Wilson 6-26-22.

> BY Sommer Sept. 28th 1922 PLATTED ON INDEX MAP NO. 241 PLATTED ON ASSESSOR'S BOOK NO. 7 78 BY Wildows & R.S. H.S. FOROSS REFERENCED BY Lorman 8-1-22 CHECKED BY

IN RE VENTURA BOULEVARD) ORDER ESTABLISHING NAME.) ROAD BOOK 23 - PAGE 87. いっ アチント

on motion of Supervisor Wright, duly seconded and carried, it is ordered that the name of that certain highway heretofore unnamed, known as or called Los Angeles and Ventura County Road, Los Angeles and Ventura Road, Los Angeles-Ventura Road, Ventura County Road, or State Highway, extend-ing from the southwesterly boundary of the City of Los Angeles, be and the same is hereby changed to and established as Ventura Boulevard.

Copied by Wilson July 17th, 1922; compared by Wilson. PLATTED ON INDEX MAP NO. 60 59, 19

REATTED ON ASSESSING BOOK NO. 2 131 - 4-27-23

CNECKED AN AN CHAR REFERENCED BY GORMAN 8-1-22 -----

IN RE CHANGE OF NAME OF PAIM AVENUE) ROAD BOOK 23 - PAGES 213 TO SIERRA MADRE AVENUE.

and 214.

On motion of Supervisor Cogswell, duly seconded and carried, and in accordance with a recommendation by the County Surveyor, it is ordered that the name of Palm Avenue extending from Michigan Avenue at the southwest corner of Lot 2 of Beach's Addition to Crescenta Canada, as shown on map recorded in Book 7, page 25, Miscellaneous Records of Los Angeles County, to Cross Street at the northwest corner of Lot 11 of said Beach's Addition to Crescenta Canada, be, and the mame is hereby changed to and established as <u>Sterra Madre</u> Avenue.

Copied by Wilson July 27th, 1922.

ATTED ON INDEX MAP NO. 51 A. Sommer CO ON ARBERSOR'S BOOK NO. 306 W M

ten site or REFERENCED BY workdon 8-1-22

IN RE CHANGE OF NAME OF) SAN YSIDRO AVENUE TO PINE (AVENUE, ROAD DISTRICT NO.4.)

ROAD BOOK 23 - PAGE 235

151

On motion of Supervisor Woodley duly seconded and carried, it is ordered that the name of that certain highway, heretofore known as or called San Ysidro Avenue or San Ysidro Street, extending from Fifty-Fourth Street at the northeast corner of Lot 1930, Tract No. 4386, as shown on map recorded in Book 48, page 55 of Maps, records of Los Angeles County to Bell Avenue at the southeast corner of Lot 25, Tract No. 4213, as shown on map-recorded in Book 44, page 90 of Maps, records of said County, be and the same is hereby changed to and established as <u>Pine Avenue</u>.

Copied by Wilson August 7, 1922; compared by Lugo.

ATTED ON INDEX MAP NO. 35

DISTED ON ASSESS OF BOOK NO. 100 409 Anight Distant 2/21

IN RE WILLOUCHBY AVENUE.) RCAD DISTRICT NG. 2: (CRDER.ESTABLISHING DAME.)

ROAD BOCK 23 - PAGE 248.

13 Sommer , Feb. 71/1928

Cn motion of Supervisor Cogewell duly seconded and 'carried, it is ordered that the name of that certain avenue extending along the southerly side of Tract No. 3567, as shown on mapire county, and extending along the southerly of Los Angeles county, and extending along the southerly side of Metair Place, as shown on map recorded in Book 22, page 40 of Metair Place, as shown on map recorded in Book 22, page 40 of Metair Place, of said County, from the southwest corner of Let 44, and Tract To, 3567 to the southeast cor ner of Lot 467, and Metair Place, be and the same is hereby established as <u>Will Newsby Ayence</u>.

Copied by Mileon August 7th, 1922; compared by Lugo.

LATTED ON INDEX MAPINO 22

LATTED ON INCOM MAPINON 22

TTED ON ASSISSONS BOOK NO.

Copied by

CHACKED

ACKED DI THE THE BOOK NO SIT

A**nnun** -8, 1922.

BOAD BOOK 23, PAGE 258.

Booth . 11-16-22

b. Culy seconded and carried vertain street, heretory breat, estending from Sartun denor of Tract No. 5150, co base of of Mays, records of the Delta at the southwest the sums is hereby estab-

53. 1922% compared by Lugo.

Booth. 11-16-22

IN RE CHANGING OF NAME OF JARGO AVENUE) TO LINDA ROSA AVENUE

152

) ROAD BOOK 23. PAGE 259.

On motion of Supervisor Bean, duly seconded and carried, it is ordered that the name of Jargo Avenue, extending from Mountain View Place at the southeast corner of Lot 87 of Glenullen Tract, as shown on may recorded in Book 12, page 50 of Maps, records of Los Angeles County, to Villa Street, at the northeast corner of Lot 59 of said Glenullen Tract, be and the same is hereby changed to and established as LINDA ROSA AVENUE.

Copied by Lugo August 31, 1922; compared by Wilson.

LATTED ON INDEX MAP NO. 44 B. Booth - 3-20-23 MECKED BY TIMON , 1975 REFERENCED BY Longham 10-5-22

IN RE MARY STREET, ROAD DISTRICT) ROAD BOOK 23 - PAGE 297. NO. 5: ORDER ESTABLISHING NAME.)

On motion of Supervisor Woodley duly seconded and carried, it is ordered that the name of the first street southwest of Michigan A wonte extending from an unnamed street at the south-west corner of Block L of the rewnsite of Crescents, as shown on Plat of Crescents Canada, recorded in Book 5, pages 574 and 576, Miscelling out Records of Los Angeles County to an unnamed Street at the setupeat cerner of Block I of said Townsite of Crescents, be and the same is hereby established as MARY SERET.

Coyled by Wilman Sopt. 2, 1922; compared by Lugo.

LATTED ON INDEX MAP NO. 51

MELTE THOM

PLATTED ON ASSA BOOK NO. 30 306 DY Thin the REFERENCED BY Lomman 10-6

DY Sommer - 5- 17-23.

IN RE ERIE STREET NORTHEAST OF) PASADENA: ORDER ESTABLISHING) ROAD BOUT #5 - PAGE 521. NAME .

On motion of Supervisor Gegewell, anly escended and carried, it is ordered that the name of that sortain Bighway heretofore known as or called Atalicon Street or Erie Street extending from Mar Vista Avenue at the southwesterly conter of Block 15. Pasadem Highland Tract. as shown on may recorded in Book 24, page 99. Missellaneous Recorder of Los Angeles County, easterly to Hellisten Avenue at the Countersterly source of Block 16, said Pasadems Highland Tract. We and the same is hereby changed to and established as ERES MORENT.

Copied by Wilson Sept. 1258, 1922; compared by Lugo.

PLATTED ON INDEX MAP NO. 44 BY Booth - 3-20-23 . PLATTED ON ASSESSOR'S BOOK NO. 55 BY Kimbell 4-1-13

CHECKED BY TILton CROSS REFERENDED BY Loman 13.5-22

IN RE MICHIGAN AVENUE ROAD DISTRICT) NO. 5: ORDER ESTABLISHING NAME.) ROAD BOOK 23 - PAGE 328.

On Motion of Supervisor Wright, duly seconded and carried, it is ordered that the name of that certain highway heretofore unnamed, known as or called Road, Summit Avenue, State High-way, Michigan Avenue Extension, or Michigan Avenue, extending from the easterly line of the Sity of Los Angeles at the westerly line of Lot 84, Tract No. 102, as shown on map recorded in Book 13, page 57 of Maps, Records of Los Angeles County, southeasterly to the northwesterly corner of Umpleby's Subdivision as shown on map recorded in Book 59, page 100, Miscellaneous Records of said County, easterly to the westerly corner of Lot 26, White Gate Tract, as shown on map recorded in Book 50, page 19 of Maps, records of said County, southeasterly to the easterly corner of Tract No. 3311, as shown on map record-ed in Book 36, page 44 of Maps, records of said County, and easterly to the southeasterly line of the Rancho Tujunga as shown on map recorded in Book 1, pages 561 and 562 of Patents, records of said County, be and the same is hereby changed to and established as Michigan Avenue.

Copied by Wilson September 13th, 1922; compared by Lugo.

Sommer 5-11-23 CARED ON INDEX MAP NO. 52 · 4.,

- TO ON ASSUSSOR'S BOOK NO.

and the state of the state

CROSS REFERENCED BY H Gormon 10-31-22

IN RE HILL STREET NORTHWEST OF TUJUNGA: ORDER ESTABLISHING) NAME .

ROAD BOOK 23 - PAGE 328.

On Motion of Supervisor Wright, duly seconded and carried, it is ordered that the name of that certain highway heretofore known as or called Hill Avenue and Hill Street, extending from Western Avenue at or near the southwesterly corner of Lot 35, Montevista, as shown on map recorded in Book 6, pages 324 and 325, Miscellaneous Records of Los Angeles County, easterly to the easterly line of Walnut Avenue at the Bouthwesterly corner of Lot 146, Western Empire Tract, Sheet No. 1, as shown on map recorded in Book 18, pages 150 and 151 of Maps, records of said County, be and the same is hereby changed to and established as Hill Street

Copied by Wilson September 13th, 1922; compared by Lugo.

52 Sommer 5-17-23 LATTEL UN INDEX MAP NO. PITTED ON ASSESSOR'S BOOK NO.

VHEOKED LY

HECKED BY

THORS REFERENCED BY

IN RE LOTUS STREET, ROAD DISTRICT) NO. 4: ORDER ESTABLISHING NAME.) ROAD BOOK 23 - PAGE 325.

and a production of the second state of the se

On Motion of Supervisor Woodley, duly seconded and carried, it is ordered that the name of that certain unnamed highway, extending from Downey-Norwalk and Orange County Line Road at the southwest corner of Track No. 5260, as shown on map recorded in Book 57, page 63 of Maps, Records of Los Angeles County, to "H" Street at the southeast corner of said Tract No. 5260, be and the same is hereby established as Lotus Street.

D-1.

Copied by Wilson September 18th, 1922; compared by Lugo.

LATTED ON INDEX MAP NO. 33 IN Flickwir 1-9-23 PITTED ON ASSESSOR'S BOOK NO. 3 347 DY Knight 3-30-23 HECKED BY TILLON CROSS REFERENCED BY Common 10-31-2

IM RE ROSECRANS AVENUE) ROAD DISTRICT NO. 4: (OR DER ESTABLISHING NAME.)

ROAD BOOK 23 - PAGE356.

N. 6499. 21 - Block M. Altar B.

On motion of Supervisor Cogswell, duly seconded and carried, it is hereby ordered, that that certain highway, heretofore un-named, known as or called Orange Street, Compton and Santa Monica Road, Rosecrans Avenue and County Road from Compton to Santa Monica, and extending from the westerly boundary line of the City of Compton at the northeasterly cerner of that certain parcel marked "Mrs. M. A. Morten 10,004", as shown on map of a portion of Hancho San Podro, recorded in Book 3, page 520, Miscellaneous Records of Los Angeles County, west-erly to the northerly boundary line of the San Pedro Rancho to the northerly thoundary line of the San Pedro Rancho to the northerly thoundary line of the San Pedro Rancho to the northerly thousand Section 20, Ta 5 S., R. 13 %, S. 19 M. and weterly allow be anortherly lines of Sections 20 and 19, 7, 5 S., H. 13 M., S. B. M. to the easterly there of the City of doe Angeles County. West-changed to and established astroctionas Avenue. Copied by Witsen Orther 20, 1022, Compared Us, Lugo.

CROSS PERENCED ST 4000 - 31-2 C BY

THERE ALLEY IN THACT MO. 6741 ACAD DISTRICT NO. CONTRACT ESTABLISHING MARE AS KORNELOMO STRUCT STREET

Copied by Wilson October 20th, 2022; Compared by Engel

LATTED ON INDEX MAP NO 20 LATTED ON ASBEESCR'S BOOK HEAKED BY ING

ROAD BOOK 23 - PAGE 364.

On motion of Sucherisary control and set recorded and ourried, and in accordance a control and the by the County Surveyor, it is erdened that the set of the set of the set of the County an alley and lying moutherly of the control actions in the set of t

- IN RE CHANGE OF NAMES OF) RHOD & ENDRON DRIVE TO FIR (AVENUE, AND CHRISANTHEUM) AVENUE TO WALNUT STREET, (ROAD DISTRICT NO. 4.)

Road Book 24 - Page 65.

155%

On motion of Supervisor Cogswell duly seconded and carried, it is ordered that the name of Rhododendron Drive extending from the southerly line of Arbor Vitae Street at the northwesterly corner of Lot 30, Block B, Arbor Villa Square, as shown on map recorded in Book 21, page 99 of Maps, Records of Los Angeles County, southerly to the southerly line of said Arbor Villa Square at the southwesterly corner of Lot 16, said Block B, be and the sume is hereby changed to and established as FIR AVENUE; and

It is also ordered that the name of Chrysantheum Avenue extending from the southerly line of Arbor Vitae Street at the northeasterly corner of Lot 1, Block B, aforesaid Arbor Villa Square, southerly to the southerly line of said Arbor Villa Square at the southeasterlycorner of Lot 15, said Block B, be and the same is hereby changed to and established as WALNUT "STREET.

c Copied by Wilson November 21st, 1922; compared by Lugo.

PLATTED ON INDEX MAP NO. 24 BY Booth - 9-19-23 PLATTED ON A HILBOOK NO. 7/ BY AIMIBALL 4-16-23 CHECKED BY WAR CROSS REFERENCED BY OVER TON 1-26-23

IN RE MUT DISTRICT ESTABLISIO

as or extend Blook 67 and

het

Copie

PLATIN

CHE

IN RE C

ORDER NAME. Correctl duly seconded and carried, Correction street heretofore known Correction of Newcemb Street, Correction northwesterly corner of moles County, southerly Corner of South Street, corner of Corned in Book 52, pages 23, County, be and the same 18 County, be and the same

an Watt 12-6-23

C. 3. 8081

D VOVERTON 1-26-23

PAGE 106.

original seconded and carried, a correct of the second of a correct of the second of a correct of the second of th

-easterly and southwesterly of and adjacent to, the Pacific Electric Railway Company's right of way, as shown on map of the Alamitos Bay Tract, recorded in Book 5, page 137 of Maps, records of Los Angeles County, and extending from 52nd Place as shown on said map, to their present termini southeasterly of Avenue 19, as said Avenue is shown on said map; said highways being heretofore unnamed or known as 15 foot and 5 foot walk, respectively, be and the same are hereby changed to and established as OCEAN BOULEVARD. Copied by "ilson January 10, 1923; compared by Brown.

BY A. A. SUMMER 10-13-23

BY A.A. SOMMER 6 21-2.3

PLATTED ON ASSESSOR'S BOOK NO. Hoto By Turnet trans

PLATTED ON INDEX MAP NO. 31

CHECKED BY THAN CROSS REFERENCED BY Overton 1-26-23

IN RE: SAN FERNANDO ROAD, ROAD DISTRICT NO. 5: CHDER ESTABLISHING (NAME.

ROAD BOOK 24 - PAGE 115. C.S. 8044 C.S. 6297

On motion of Supervisor Wright, duly seconded and carried, it is ordered that the name of that certain highway heretofore unnamed, known as, or called Railroad Avenue or Los Angeles County. unnamed, known as, or called Railroad Avenue or Los Angeles County Highway, extending from the intersection of Tenth Street and Spruce Street, as shown on mep of Newhall recorded in Book 53, page 21, Miscellaneous Records of Los Angeles County, northerly through Bisel 9 of said Newhall; thence in a general northwesterly and northerly direction along the southvesterly and westerly lines of the right of way of the Southern Pacific Railroad Company(Valley Line) to the beginning of a curve in said highway, which is concave to the southwest and has a radius of 850 feet, which point is at or near the Southern Facific Station grounds at Saugus, as shown on County Surveyor s Map No. 8044, on file in the office of the Surveyor of Los Angeles County, be and the same is nereby changed so and established as BAN FERNANDO ROAD.

PLATTED ON INDEX MAP NO 62

ATTED ON ASSERCEOR'S BOOK NO 22 BY Haught 1643

CHECKED BY 7/1/4017 ONOSE INTERIDED BY OCHANOL -7-23

IN RE CHANGE OF NAME OF FIG.) STREET TO FIGUERGA DE INZ, S. CAD BOOK 94 - PAGE 115. RCAD DI STRICT NO. 5:

On motion of Supervisor "Fight deut deut seconder and servisd, it is ordered that the name of the deut seconder and servisd, tofore unnamed, known as concalled Fig Supervise second in from Casitas Avenue; as shown on roblet of Blocks 5 Feld 4, Byron C. Clark's Subdivision, recorded in Fork 12 recently. Missellaneous Records of Los Americas Founty, concerning Missellaneous Records of Los Americas Founty, concerning Missellaneous Fair Oaks Avenue, as shown on roblet of Flocks 0. F, and F of Amos Wright's Subdivision recorded in Book 10 Flocks 0. F, and F of Amos Wright's Subdivision recorded in Book 10 Flocks 0. F, and F of Amos Wright's Subdivision recorded in Book 10 Flocks 0. F, and F of Amos Wright's Subdivision recorded in Book 10 Flocks 0. F, and Scopied to and established as recorded in Book 10 Flocks Copied by Misser Janeour 10, for the temperce Sylerom.

PLATTED ON INDEX MAPINO 30

PLATTED ON ASSESTION'S BOOK NOT 195 BY Thing the 3-78 7

CHECKED BY JUNES

IN RE CHANGE OF NAME OF OLIVE STREET) TO LAS TUNAS AVENUE: PETITION.

ROAD BOOK 24 - PAGE 120.

See R.B.2 1-150

A petition signed by B. F. Manns, et al., asking that the name of the street known as Olive Street and located west of San Gabriel Boulevard, be changed to Las Tunas Drive, is presented; and on motion of Supervisor Cogswell, duly seconded and carried, it is ordered that work the country of that the Country it is ordered that said petition be granted and that the County Surveyor be requested to prepare a description to be used in former order changing name of said street. Copied by Wilson January 10, 1923; compared by Brown.

PLATTED ON INDEX MAP NO. OK BY Trifon

PLATTED ON ASSESSOR'S BOOK NO. ACK BY

CHECKED BY

PLATIT \PLATTED D

IN REACH

haretof

CROSS REFERENCED BY Overton 3-21-23

IN RE: MANZAN DEA DRIVE AT) TUJUNGA, ROAD BISTRICT No. (5: ORDER ESTABLISHING NAME.)

ROAD BOOK 23 - PAGE 250 July 21, 1922,

5: ORDER TETABLICHTING NAME.) On mobiles of Deservisor Cogawell, duly seconded and carried, it is ordered dist the name of that certain highway heretofore known as or called Chlover Lane, Cutover Trail, or Michigan Aveaue. extend of the name of the certain highway heretofore known as or called Chlover Lane, Cutover Trail, or Michigan Aveaue. extend of the name of the certain highway heretofore known as or called Chlover Lane, Cutover Trail, or Michigan Aveaue. extend of the name of the certain highway heretofore as shown in the received of the certain highway is not be averaged to and establish from th of Lot be averaged to and as the set of the certain highway in the of the certain highway is not of the northeasterly line of the set of the certain highway is not of the northeasterly line of the set of the northeasterly line from th of Lot souther the set of the northeasterly line of the set of the northeasterly line is a shown on map recorded in Book 49, as the line average of the south southwesterly southeasterly to the westerly is the set of the set of the set of the set of the is thereby changed to and set of with copies the set of the set of the set of the copies the set of the set of the set of the set of the copies the set of the set of the set of the set of the copies the set of the set of the set of the set of the copies the set of the set of the set of the set of the copies the set of the set of the set of the set of the copies the set of the copies the set of the set o

NA.A. SOMMEN] 5-17-23

CANUE BOOK 24 - PAGE 175.

Dist certain public highway

northweiterly line of El Monte Street, as shown on map of of Los Angeles County, northerly to the southerly line of Los Angeles Street, as shown on map of Weller Veller Los Angeles Street, as shown on map of Valley View Acres, recorded in Book 12, pages 86 and 87 of Maps, records of said County, be and the same is hereby changed to and estab-lished as <u>Merced Avenue</u>. Copied by Wilson January 30th, 1923; compared by Dowdall.

PLATTED ON INDEX MAP NO. 46 BY Booth 4-7-23 PLATTED ON ASSESSE'S BOOK NO. 107 BYMMEALL AT 19 33

CHECKED BY ORD. OF CES REFERENCED BY Overton 3-11-23

IN RE CHANGE OF NAME OF) BRANNICK STREET TO SUNOL DRIVE: ROAD DISTRICT NO.1.) ROAD BOOK 24 - PAGE 175. January 8, 1923.

BY AA SOMMER 7-70 PT

On motion of Supervisor Woodley, duly seconded and carried, it is hereby ordered that the name of that certain public highway heretofore known as or called Brannick Street of Sunol Drive, extending from the northerly line of Third Street (formerly Aliso Avenue) as shown on map of Home Acre Tract, recorded in Book 10, pages 154 and 155 of Maps, line of San Car jee Avenue; as shown on said map, be and the copied by Wilson January 80, 1925; compared by Doweall Marked on Carles (128233) (2742) 213-32

PLATTED ON INDEX MAP NO. 4

PLATTED ON ASSESS POOK NO GT BY PLATE 2 4-6-23

CHECKED BY 7// 07 CHOSS REPERENCED BY Crepton & 11-23

IN RE VILSON AVENUE AND HART) AVENUE, MONTE VISTA, ROAD IN (... NOAD HOOT BE - DAGE 174. DESTRICT NO. 5. OFDER BETADON LISHING NAME LISHING WAR

On Belion of Belion of Belion Arts and Belion and Belion and Constant and Belion and Constant and Belion and Belion and Belion and Belion Belion Belion and Belion and Belion Belion Belion and Belion

DI Maps, rederde et street at th Patient of a boom as shot of

by Dowdall

ot 38, H111

tend and carried gaway extending

> lic highway enue, corner **6 41**11

and established

PLATTED ON INDEX MAP NO. 52

BY SOMMER 5-17-23

159

PLATTED ON ASSESSOR'S BOOK NO.

CHECKED BY Tohm CROSS REFERENCED BY Overton 3-11-23

IN RE CENTINELA AVENUE,) ROAD DISTRICT NO. 4, (CRDER ESTABLISHING NAME.)

PLATTED

CHECKI

ROAD BOOK 24 - PAGE 174. January 8, 1923. C. 5. 7/74-3 S. R.M.- 1571-114

BY

On motion of Supervisor Wright, duly seconded and carried, it is ordered that the name of that certain highway heretofore unnamed, known as, or called, <u>Columbus Avenue</u>, <u>Ballona Road No. 7</u>. Port Road, Playa Street, Laurel Street, <u>Road No. 1</u>. County Road, Centinela Road and <u>Centinela Avenue</u>, <u>extending from Mashington Street</u>, at the most westerly corner of <u>Culver Oardens</u>, as shown on map recorded in Book 40, page 56 of Maps, records of Los Angeles County, southeasterly to <u>Perwons</u> Street, at the most westerly corner of street, at the most wasterly corner of Venice Del Rey Tract, as shown on map recorded in Book 6, page 135 of Maps, records of sid County, and extending from Port Road, at or near the next vesterly corner of that certain parcel of land marked Mars Mande 17.903725 Acres on map of Parts of the Rancho 10 street, at the most sutherly corner of that certain parcel at the most southerly corner of that certain parcel at the most southerly corner of that certain parcel at the most southerly corner of that certain parcel at the most southerly corner of that certain parcel at the most southerly corner of that certain parcel at the most southerly corner of the certain parcel at the most southerly corner of the certain parcel at the most southerly corner of the certain parcel at the most southerly corner of the certain parcel at the most southerly corner of the certain parcel at the most southerly corner of the certain parcel at the most southerly corner of the sterly line of Compton at the most southerly thence in Book 28, page 82 of Maps, and the southerly thence in a general souther souther the southerly thence in a general souther souther the southerly thence in a general souther souther the southerly thenc

24 2 4BY A.A. SOMMER 8-24-23 Boold 9:5 23 SOR NO. 101 BY Himball - A-70-123 SOR NO. 101 BY Wimball - A-70-123 SOR DEFENSED BY Overton 3-12-23

> ROAD BOOK 24 - PAGE 188. January 15, 1925.

dey, duly seconded and carried, a certain highway heretdform Sante Menisa Soulevard Doheny Drive at the most No. 4945 as shown on map by, Records of Los Angeles Prive at the most easterly by resolved in Beok 50, of said County, and easterly artiwesterly corner of Lot Fesorded in Beok 57, pages County, be and the same as Santa Monice Boulevard. PLATTED ON INDEX MAP NO. 22

PLATTED ON ASSESSOR'S BOOK NO.

CHECKED BY

CROSS REFERENCED BY Overton 3-12-23

IN RE NINETEENTH STREET, ROAD DISTRICT NO. 4: ORDER ESTABLISHING NAME.)

ROAD BOOK 24 - PAGE 206. January 22, 1923.

12 12 BY Samworth 10-6-2.5

On motion of Supervisor Bean, duly seconded and carried, it is ordered that the name of that certain public highway heretofore known as or called <u>Nineteenth Street</u> or <u>Twenty-</u> **First** Street, extending from Grandy Avenue, as shown on map of Tract No. 4974, recorded in Book 45, page 93 of Maps, records of Los Angeles County, easterly to May Avenue, as shown on said map, be and the same is hereby changed to and established as <u>Nineteenth Street</u>. Could by Wilson February 9. 1923; compared by Dowdall.

Copied by Wilson February 9, 1923; compared by Dowdall. -

PLATTED ON INDEX MAP NO. 30% 20 20 EY Malonneld Co PLATTED ON ASSESSOR'S BOOK NO. 200 200 CROSS REFERENCED BY Overton 3-12-23 CHECKED BY

IN RE ROSA LINDA COURT, ROAD) DISTRICT NO. 1: ORDER ES-TABLISHING NAME:

ROAD BOOK 24 - page 206. January 22, 1923.

On motion of Supervisor Wright, duly seconded and carried, it is ordered that the name of those certain alleys lying northerly of and adjacent to Lots 7 and 58, and Lot 62, Glenullon Tract, as shown on map recorded in Book 12, page 50 of Maps, records of Los Angeles County, be and the same is hereby established as Linda Rosa Court. Copied by Wilson February 9, 1923; compared by Dowdall.

PLATTED ON INDEX MAP NO. 44 BYA.A.Sommer 12-12-BY BY Anny Mit & PLATTED ON ASSESSOR'S BOOK NO. CRUSS REFERENCED BY Overton 3-12-23 CHECKED BY Martines

IN RE WALSH AVENUE, ROAD DISTRICT) ROAD BOOK 24-PAGE 213 NO. 4: ORDER ESTABLISHING NAME.) January 29, 1923.

On motion of Supervisor Wright duly seconded and carried, it is ordered that the name of that certain public highway heretofore unnamed, extending from Alla Koad, at the most westerly corner of Venice Del Rey Tract No. 2, as shown on map recorded in Book 8, page 33 of Maps, records of Los Angeles County, northeasterly of Centinella Road (formerly Columbus Avenue), at the most northerly corner of said tract be, and the same is hereby established as WAISH AVENUE. Copied by Wilson February 19, 1923; compared by Dowdall.

BY A. A. SOMMER 8-29-23 PLATTED ON INDEX NAP NO. 23 PLATTED ON ASSESSOR'S BOOK NO. 101 BY Kimball 4-20-14 CHECKED BY Shight CROSS REFERENCED BY Overton 3-12-23.

IN RE OCEAN BOULEWARD:) ORDER ESTABLISHING ROAD BOOK 24 - page 231. NAME .

C.S. 7524

On motion of Supervisor Woodley duly seconded and carried. it is ordered that the name of all that certain highway heretofore known as or called Bay Lane or Ocean Boulevard lying southwesterly of and adjacent to the Facific Electric Kailway Company's right of way as shown on map of Ajamitos Bay Townsite recorded in Book 4, pages 75 and 76, records of Los Angeles County, which lies 4, pages 75 and 70, records 51 Los Angeles County, which lies southeasterly of the City of Long Beach, as the same existed February 5, 1923, is hereby changed to and established as <u>Ocean Boulevard; and</u> It is also ordered that the name of those certain seven foot and seventeen foot strips of land, lying northeasterly

and souther there of Ocean Boulevard and shown on map recorded in Book 1415, pages 287 and 288, Official Records of Los Angeles County, be and the same is hereby established as <u>Ocean Boulevard</u>. Copied by Wilson February 27, 1923; compared by Dowdall.

PLATTED ON INDEX MAP NO. 34

PLATTED ON ASSESSOR'S BOOR NO. 406 BY Ord 6-18-23

CHECKED ENTEL AT CLOSS REFERENCED BY Houston 4-16-23

CHECK

IN RI

AND.

IN RE CHANGE OF MANY OF: OLIVE AVENUE COLLOG TUNAS: DRIVE, READ LIBRECCE VO.1.) See D:13 - 157.

A.SO.MMER 10-13 23

On the Line of Reperviser Cogswell, duly seconded and carried? In the the name of that certain highway herefore any a constructed clave Avenue on Olive Street extending of an of the Street of the contrasterly corner of the contrasterly the southwasterly corner of the contrast of the southwasterly corner of the contrast of the contrasterly corner of the contrast of the southwasterly to an alley at the souther of the contrast of the southwasterly to an alley at the souther of the contrast of the contrast of the southwasterly county the south of the contrast of the southwasterly county to an alley at the southwasterly to an alley at the souther of the contrast of the contrast of the southwasterly county to and the south of the contrast of the southwasterly county to be and the south of the southwasterly county the south of the southwasterly to an alley of south of the southwasterly county the south of the southwasterly to an alley of south of the southwasterly county the south of the southwasterly to an alley of south of the southwasterly county the south of the southwasterly to an established

14. 2725; compared by Dowdall.

Booth - 3-21-23 726-71-23

ROAD BOOK 24 - PAGE 249

leyduly seconded and carrie certain public highway Ditending from Compton Dingetion of the westerly is shearn on map recorded is of Lod Angeles County

be and the same hereby is changed to and established as 74TH PLACE;

That the name of that certain public highway heretofore known as ELWOOD AVENUE, extending from Compton Avenue westerly

known as ELWOCD AVENUE, extending from Compton Avenue westerly to the southerly prolongation of the westerly line of Block 5, said Tract No. 2286, be and the same hereby is changed to and established as 75TH STREET; That the name of that certain public highway heretofore known as <u>ROSE STREET</u> extending from Compton Avenue westerly to Hooper Avenue, all as shown on map of Tract No. 4492, recorded in Book 53, rage 6 of Maps, records of said County, be and the same hereby is changed to and established as 76TH be and the same hereby is changed to and established as 76TH STREET;

That the name of that certain highway heretofore known as <u>CONRAD STREET</u>, extending from Compton Avenue westerly to the westerly line of Conrad Tract as shown on map recorded in Book 12, page 28 of Maps, records of said County, be and the same hereby is changed to and established as SEVENTY-

SEVENTH STREET; That the name of that certain public highway heretofore known as LIBERTY STREET or EAST 78tH STREET, extending from Compton Avenue westerly to the westerly line of aforesaid Conrad Tract, be and the same hereby is changed to and

Conred Treet, be and the same hereby is offinged to and establicing as 78TH FLACE. That the Him of that certain public highway heretofore known as 78TH STORT, extending from Compton Avenue easterly to Miramonte Bourbyard all as shown on map of Treet No. 5126, recorded in Book 54, page 51 of Maps, records of said County, be and the same hereby is changed to and established as 78TH PLACE; and

PLACE; and That the name of that certain public highway heretofore known as DETION STREET, extending from Compton Avenue westerly to the westerly line of the above mentioned Consad Tract, be and the size hereby is obshed to and established as 78TH STREET.

Copied by Wilson March 19th, 1925 Compared by Dewdall.

PLATTED ON INDEX MAP NG. OM

PLATTED ON ASSESSCR'S BOOR NO ÷. CHECKED-OY CROSS REFERENCED BY Hauston S-1-23

Chimotion of Supervisor Cocswelleduly seconded and carried, it is endered that the name of E Street, extending from Los Mietos & La Miraca Road southwenterly to the easterly line of the Atomicen, Terein 2 Santa Pe Jallsond Right of Way, all as shown on map of Treet Mc ended recorded in Book 58, pages 56 and 57 of Meps, to the ended recorded in Book 58, pages 56 and 57 of Meps, to the of the Atomics Santa Po Springs and Mcrittly, Leontend, is a second content the name of <u>interst</u>, easterly to Murfer Avenue, and of Morrely Avenue from the easterly prolongetion Prochements and in Street.

northerly, easterly and northerly to its northerly terminus at or near the most easterly corner of Lot 1, Tract No. 5326, as shown on map recorded in Book 58, pages 56 and 57 of Maps, Records of Los Angeles County, be and the same hereby are changed to and established as <u>Santa Fe Springs</u> and <u>Whittier Road</u>. Copied by Wilson March 19th, 1923; compared by Dowdall.

PLATTED ON INDEX MAP NO. 33 PLATTED ON ASSESSOR'S BOOM NO. 398 344-78402 - 19-17-23 PLATTED ON ASSESSOR'S BOOM NO. 398 344-78402 - 19-17-23 CHECKED BY The 34-7840 - 20-23 CHECKED BY THE

IN RE CHANGE OF NAME OF PARE STREET). ROAD BOOK 24 - PAGE 290 TO RIVERSIDE DRIVE,). February 26, 1923.

On motion of Supervisor Cogswell duty seconded and carried, it is ordered that the name of Park Street, extending from the westerly line of Pract No. 4606, Sheet 4, as shown on map recorded in Book 62, page 45 of Maps, records of Los Angeles County, enterly to the westerly line of Vineland Avenue at the southeast serier of Lot 175, said Tract No. 4606, Sheat 4, be and the sens is wrety changed to and established as <u>RIVERSIDE</u> DRIVE.

Contractor Therein 19th, 1926; compared by Dowdall.

PLATTED DHANGER MAPINO 34 DV. Bout 5-9-23 PLATTED THERE TO THE BOOK NO 128 BY May for 2 71-53 CHECKED W. 1990 CROSS HERENCED BY Mayston 5-8-28

Convoli, duly seconded and in numbor that cortain highway in is an entropy of the coverde the coverds of the angeles is coverds of the angeles is coverds of the angeles

Construction of the cortain bighner, Dual Strok of Jurch La Manzarthe Construction Strok by Date La Manzarthe Construction Rook LS, pages 152 and This County, be and the same is Construction Manzanita Drive.

By Tringher 5-17-23

CEDEN Houston 5-1-21

IN RE CITRUS AVENUE AT) TUJUNGA. ORDER ESTAB- (LISHING NAME.)

104

ROAD BOOK 23 - PAGE 250.

On motion of Supervisor Cogswell, duly seconded and carried, it is ordered that the name of that certain highway heretofore known as or called <u>Michigan Avenue</u> extending from Palm Avenue, at the southwesterly corner of Lot 36, Tract 3519, as shown on map recorded in Book 46, page 67 of Maps, records of Los Angeles County, southeasterly to the northeasterly prolongation of the southeasterly line of Lot 31, said Tract 4319, be and the same is hereby changed to and established as <u>Citrus Avenue</u>.

Copied by Wilson April 9, 1923; compared by Dowdall.

PLATTED ON INDEX MAP NO. 52

BY Sommer 5-17-23

Mic Connail Oct 415

ROAD BOOM OF PAGE 387.

By Anight 6-21-23

PLATTED ON ASSESSOR'S BOOK NO. / 7/

CHECKED BY Ord CROSS REFERENCED BY Houston 5-1-23

IN RE GRANGE OF NAME OF LEIAND) STREET TO BARBARA STREET, (ROAD BOOE 24 - PAGE 374. ROAD DISTRICT NO. 4

Ch Midlen af Superviser Fieldley, Cult seconded and earried is is preved by the anso of Minard Samoot excention contained by from Minister Avenuary of the morthververy and the second second for the second second the second s

souther the second of the second states of the seco

Costal Shawking Mante and Aller Chiperod by Dendell.

PLATTED ON INDEX MAP NO.

PLATTED ON ASSESSOR'S BOOK NO. 315 - BY Ord 4/25/24 GRECKED BY 779404 CROSS REFERENCED BY Houston 5-1-23

29 -

TO RIVERSIDE DESIGN.

On modern of Baper start Band, during seended and extending from the protocourt in the second street extending from the protocourt in the second bin of the northenstering line of Rissian and the second second second during the second second second second second second Survey and the second second second second second second Survey and the second presents of use second second

on map recorded in Bock of the Solar sector is sellaneous Records of Solar sector is borred of the Solar sector is borred of the sector is set in the set in the sector is sector is set in the sector

AV Booth-1-11-24 54 PLATTED ON INDEX MAP NO. PLATTED ON ASSESSOR'S BOOK NO. 543129 BY H.Sch. 5-21-24 CHECKED BY 72 How CROSS REFERENCED BY Houston 5-1-23

IN RE CHANGE OF NAME OF FOURTH STREET TO THIRD STREET, ROAD DISTRICT NO.3.)

ROAD BOCK 24 - PAGE 388. April 9, 1923.

On motion of Supervisor Bean, duly seconded and carried, it is ordered that the name of that certain highway heretofore known as or called Fourth Street, Monte Vista County Road, or Monte Vista and Los Angeles Ballona Station County Road, extending from the westerly boundary line of the City of Los Angeles as it existed April 4, 1923, being the northeast corner of Lot 1, Tract No. 5273, as shown on map recorded in Book 55, page 52 of Maps, records of Los Angeles County westerly to the easterly line of Doheny Road (formerly Clearwater Canon Road), as shown on County Surveyor's Map No. 7596 on file in the office of the Surveyor of said County, be and the same is hereby changed to and established as On motion of Supervisor Bean, duly seconded and and the same is hereby changed to and established as Third Street.

Copied by Wilson April 25, 1923; compared by Leffer.

PLATTED ON INDEX MAP NO. 22

PLATTED ON ASSESSOR'S BOOK NO. 85-163-311 BY and 1/2/24

CHECKED BY CROSS REFERENCED BY Houston 8-2-23

IN RE MANYAWA ROAD, ROAD DISTRICT NO. (1) . ORDER ESTABLISHING MAME). Road Book 25 - page 101. May 21, 1923.

22 By Samworth . 10-6-23

On motion of Supervisor Cogswell, duly seconded and carried, if is every that the name of that certain lane lying each bay of the easterly lines of Lots 9 to 16 inclusive of Track is done is shown on map recorded in Book 43, page 26 of Manufactures if Los Angeles County, and the name of that county inclusive of Tract No. 3956, as shown on map recorded in Book 30, page 83 of Maps, records of said County, wreats is changed to and established as Manyana Road. Road .

Ocolled by Wilson July 16, 1923; compared by Dowdall.

TED ON HOEX MAP NO.

52 BY Hayden-Nov. 659923

ED ON ABERERS BOOK NO 401 BY Johnackenbeck. 5-17-24

KED BY TATA CHOSS REFERENCED & Houston 8-2-23 *

IN RE GRANCE OF MANE) OF FRIEND AVENUE TO) OGDEN DELTE, ROLD DISTRICT NO. 3.

Road Book 25 - page 102. May 21, 1923.

165

On motion of Supervisor Cogswell duly seconded and carried, it is ordered that the name of Friend Avenue extending from the southerly line of Santa Monica Boulevard to the northerly line of Willoughby Avenue, as dedicated on the map of MoNair Place, recorded in Book 22, page 40 of Maps, records of Los Angeles County, be, and the same is hereby changed to and established as <u>OCDEN DRIVE</u>. Copied by Wilson July 16, 1923; compared by Dowdall.

PLATTED ON INDEX MAP NO. 22 PLATIED ON ASSESSOR'S DOOK NO. JH CHECKED BY CAROSS REFERENCED BY Houston 8-2-23

BY Schnackenberg, 6-5 24

IN RE CHANGE OF NAME OF) GREEN STREET, ALTADENA,) TO BEVERLY WAY.

100

and the second Road Book 25'- page 131. June 4, 1923.

Sammarth 10-5-2

On motion of Supervisor Wright, duly seconded and carried, it is ordered that the name of that certain street heretofore known as or called Green Street, extending from the easterly line of Lake Avenue, as shown on map of Green's Subdivision, recorded in Book 6, page 176 of Maps, Records of Los Angeles County, easterly to the southerly prolongation of the easterly line of Lot 23, Tract No. 547, as shown on map recorded in Book 15, pages 118 and 119 of Maps, records of said County, be and the same is hereby changed to and established as Beverly Way. Beverly Way.

Copied by Wilson July 16, 1923; compared by Dowdall.

PLATTED ON INDEX MAP NO. 50 BY A.A. SOMMER 1-16-24 PEATTED ON ASSESSOR'S BOOK NO. 1.93 BY Schnackenback g CHECKED BY The CROSS REFERENCED BY Houston 8-2-23

IN RE ATLANTIC AVENUE) Road Book 25 - page 110. ORDER ESTABLISHING NAME.) May 28. 1923.

On motion of Supervisor Wright, duly seconded and carried, it is ordered that the name of that certain road, heretofore unnamed, which lies westerly of the westerly lines of Lots 1 to 13 inclusive, Tract No. 5686, as shown on map recorded in Book 62, page 69 of Maps, records of Los Angeles County, hereby is established as <u>Atlantic Avenue</u>. Copied by Wilson July 16, 1925; compared by Dowdall.

PLATTED ON INDEX MAP NO. 32 BY Booth - 8-3-23 PLATTED ON ASSESSOR'S BOOK NO. 321 321 BY Ord 3/28/24 CROSS REFERENCED BY Houston 8-2-23 CHECKED BY 77 Low

IN RE CHANGE OF NAME OF ALLEYS NEAR SAN PEDRO, TO LA ALAMEDA) ά. AVENUE.

Road Book 25 - page 132. June 4, 1923.

On motion of Supervisor Wright, duly seconded and carried,

it is ordered that the name of those certain public highways, heretofore known as La Alameda Alley, extending southeasterly from the easterly prolongation of the northerly line of Lot 5, Block 6, as shown on map of Centinela Tract, recorded in Book 8, page 175, of Maps, records of Los Angeles County, to the westerly prolongation of the northerly line of Block 11, said Tract, hereby is changed to and established as La Alameda Avenue.

Copied by Wilson July 16, 1923; compared by Dewdall.

PLATTED ON INDEX MAP NO. 29 BY mall, and fit 23 PLATTED ON ASSESSOR'S BOOK NO. 103 . BY Member 1 & 15 get CHECKED BY Tillion CROSS REFERENCED BY Houston 9-7-23

IN RE CHANGE OF NAME OF) HOME AVENUE TO MARBRISA) AVENUE.

Road Book 25 - page 177 June 18, 1923.

On motion of Supervisor Bean, duly seconded and carried, it is ordered that the name of that certain public highway heretofore known as Home Avenue, extending from the southerly line of Tract No. 5722, as shown on map recorded in Book 61, page 65, of Maps, records of Los Angeles County, northerly to the southerly boundary of the City of Huntington Park Tract hereby is changed to and established as MARBRISA AVENUE. Copied by Wilson July 16, 1923; compared by Dowdall.

BY A.A. Sommer 10-19-23 PLATTED ON INDEX MAP NO. 35 . 141 BY Ord 3/28/24. PLANTED ON ASSE STAND OF NO. 141 CHECKED BY T. The CLOSS REFERENCED BY Houston 9-8-23

IN RE INCLEMENT (ROLD LISHING NAME.) Road Book 25 - page 177 June 18, 1923.

On metion of Bipervisor Bean, duly seconded and carried, it is ordered that the name of that certain public highway heretofers unmanned, known as, or called Llewellyn Avenus, Seventh Firest, or Inglewood Avenue, extending from Gould Land at or near the southeasterly corner of Redondo Villa Tract We as a shown on my recorded in Book 10, page 101 of Maps, Recents of Los Angeles County, northerly to Ballona Avenue, as or mar the northwesterly corner of Inglewood Acres, Bowet Me. 3, as shown on map recorded in Book 21, pages 76 and 75 of Maps, records of said County, be, and the same hereby is changed to and established as Inglewood Avenue. Avenue

Copied by Milson July 16, 1923; compared by Dowdall.

PLATTED ON INDEX MAP NO. 25

BY A. A. SOMMER 9-13-23

PLATTED ON ASSEESOR'S BOOK NO. 422 BY "imball 4" 15-24 Ord, 4/3/24 CHECKED BY 11/4 CROSS REFERENCED BY Houston 9-8-23 IN RE WRIGHT ROAD, ROAD) DISTRICT NO. 1: RESOLUT-) ION DECLARING ROAD A) PUBLIC HIGHWAY.

ROAD BOOK 25 - PAGE 272 July 23, 1923.

On motion of Supervisor Cogswell duly seconded and carried, it is ordered that the following resolution be, and the same is hereby adopted. WHEREAS, it has come to the attention of the Board of Supervisors of the County of Los Angeles, that that certain

WHEREAS, it has come to the attention of the Board of Supervisors of the County of Los Angeles, that that certain piece or parcel of land hereinafter described has been used as a route of pravel by the public for highway purposes for many years last past; and,

WHEREAS, it has come to the attention of said Board of Supervisors that said piece or parcel of land is now being used by the public for highway purposes,

NOW, THEREFORE, it is hereby ordered and declared by the said Board that said piece or parcel of land be, and the same is a public highway, and the same is hereby dedicated to the use of the public for highway purposes, to be known as Wright Road.

The parcel of land hereinabove referred to, being described as follows:

A strip of land 50 feet wide lying easterly of and adjacent to Blocks E & F of Grider & Hamilton's Subdivision of Easterly Portion of Bell Tract, as shown on map recorded in Book 5, page 56 of Maps, records of Los Angeles County, and extending southerly from the easterly prolongation of the southerly line of Baker Avenue (formerly Laguna & Florence Road) as shown on map of Tract No. 2420, recorded in Book 23, page 57 of Maps, Records of said County, to the westerly, prelongation of the northerly line of Florence Avenue, as shown on map of Tract No. 2765, recorded in Book 27, page 95 of Maps, records of said County.

page 93 of Maps, records of said County. Reference is hereby made to map recorded in Book 6, page 38 of Record of Surveys, on file in the office of the Recorder in Los Angeles County. Copied by Wilson August 20, 1925; compared by Dowdall.

PLATTED ON INDEX MAP NO. 35

MA.A.SOMMER 10-22-23

PLATTED ON ASSESSOR'S BOOK NO. 10 GOUNEY Schmackencock & 200

CHECKED BY TIT FOR CPOBE REFERENCED BY Houston 9-8-23

IN RE CHANGE OF NAME OF SAN) GABRIEL AVENUE TO LAS TUNAS) ROAD BO DRIVE.

ROAD BOOK 25 - PAGE 233. July 9, 1923

On motion of Supervisor Woodley duly seconded and carried, it is ordered that the name of that certain public highway heretofore known as San Gabriel Avenue, as dedicated on map of the Santa Anita Land Company's Fract recorded in Book 6, page 137 of Maps, records of Los Angeles County, hereby is changed to and established as Las Tunas Drive. Copied by Wilson August 31, 1923; compared by Laffler.

ECKED BY THE CROSS REFERENCED Houston 9-8-23

IN RE COVINA BOULEVARD : ORDER) ESTABLISHING NAME.)

18100

OT

ROAD BOOK 25 - PAGE 228. July 5. 1923.

169

On motion of Supervisor Cogswell, duly seconded and carried, it is ordered that the name of Section Center Avenue extending easterly from Covina Boulevard as same extends northerly between Sections 7 and 8 of the Subdivision of the Ro Addition of San Jose and a portion of the Ro San Jose, as shown on map recorded in Book 22, pages 21, et seq., of Miscellaneous Records of Los Angeles County, to the westerly line of Latoskey Ranch, as shown on map recorded in Book 38, page 94 of Maps, records of said County, be and same is hereby changed to and established as <u>Covina Boulevard</u>. Copied by Wilson August 31, 1923; compared by Leffler.

TTED ON INDEX MAP NO. 48 - 🖤 G. A. Sommer Jan. 30 1. 1924 LATTED ON ASSESSOR'S ECOK NO. 342 342 Ord 4/7/24 EOKED BY THE CHOSS REFERENCED . Houston 9-11-23

IN RE BONICA AVENUE:) ROAD BOOK 25 - PAGE 228. ORDER SOUGELISHERS NAME. July 5, 1923. IN RE BONICA AVENUE:

Supervisor Cogswell, duly seconded and ordered that the name of Covina Boulevard, hird Street, extending from Bonnie Cove travest conner of Section 8 of the Subdiv-sitism to Section 8 of the

G.A. Sommer Jan. 30th 24. BY A. A. SOMMER 1-10-24.

G.A. Sommer Jan. SU BY A.A. SOMMER 1-10-US RS BOOK NO 235 BY Old 4/1/24 332 Old 1/1/24 CROSS HEFERENCED BY Houston 9-11-23

ROAD BOOK 25 - PAGE 228. July 5, 1923.

or Cogswell, duly seconded and Avenue of that certain street in the of that certain street and avenue of coving bodieve the of the Rancho La Puente winue in the north line of a portion of the Ro San Jose 122, pages 21, et seq., of to County, be and the same is the same is Bonnie Cove Avenue. 1923; compared by Loff Ler.

SGA.Sommer Jan. 30th 1924

HOUSTON 9-11-23

142 342 BY 4/1/24

IN RE LOTS B & C, TRACT NO. 1981:) PROPOSED ORDER DECLARING PUBLIC) ROAD BOOK 25 - PAGE 299 July 30, 1923. HIGHWAYS. (See D-42: 276-7.)

A report by the Road Commission dated July 20th, 1923, recommending that Lots B & C in Tract No.1981, near Long Beach, be declared to be public highways, is presented; and on motion of Supervisor Cogswell, duly seconded and carried, it is ordered that the County Surveyor be requested to prepare descriptions of the lots referred to, said descriptions to be used in orders declaring said lots to be public highways. Copied by Wilson August 31, 1923; compared by Leffler.

TIED ON INDEX MAP NO. O.K.

WATED ON ASSESSOR'S BOOK NO.O.K.

IN RE CHANGE OF NAME OF WASHINGTON) STREET TO WASHINGTON BOULEVARD:

SOKED BY.

ROAD DISTRICT NO. 4.

170

ROAD BOOK 25 - PAGE 320 August 23, 1923.

BY Houston

OFICE REFERENCED Houston 9-11-23.

BY Houston

NOAD DISTRICT NO. 4.) August 23, 1923. On motion of Supervisor Wright, duly seconded and carried, it is ordered that the name of that portion of that certain highway heretofore established as Washington Street as noted in Road Book 21, page 201 on file in the office of the Board of Supervisers of Los Angeles County, which extends from the westerly boundary of the City of Los Angeles, near the north-westerly boundary of the City of Los Angeles, near the north-westerly cerner of Tract NO. 4416, as shown on map recorded in Book 43, page 31 to 83 ef Maps, records of said County; westerly and southwesterly testhe easterly boundary of the City of Oulver City near the northerly corner of Tract No. 5345, as shown on map recorded in Book 57, page 57 of Maps, records of Les Angeles County, and all that portion of a foresaid highway extending from the memory boundary of said Gidy of Oulver City near the northerly corner of Tract No. 5345, as shown on sup recorded in Book 57, page 57 of Maps, records of Les Angeles County, and all that portion of a foresaid highway extending from the memory boundary of said Gidy of Oulver City near the newsperies in Book Maps, pages 16 and 17 of Maps, records of said county, south-westerly, masterly and southwesterly to the membraterly bundary, of the City of Yestee way the underly counter of Fibb & Sidelsing Venice Angeles the accurate is map for orded in -Book 7, page 179 of Maps, records of said County, we and the same hereby is planged to and established as <u>machington</u> Boulevard. Copied Fy Wilson August 31, 1925; compared by Letter.

Copied by Wilson August 31, 1923; compared by L

ATTED ON INDER MAP NO.

LATTED ON INDER MAP NO. CROSSTREPERENCED - Houston 9-10-23

IN RE SAM PRORO STREET) ROAD DISTRICT NO. 14) OFDER ESTABLISHING NAME.)

heretofore

ROAD HON 20 - PAOE 347

On motion of dapersdam the gait, drive separated and carried, it is obtained the most of the section subits highway heretofore depresented by or subled in parts Stream, is Porte

Avenue, or San Pedro Street, extending from the center line of Manchester Avenue near the northeast corner of Tract No. 4664, as shown on map recorded in Book 51, page 52, of Maps, records of Los Angeles County, southerly to the southerly line of 96th Street (formerly Russ Avenue), at the northwesterly corner of Tract No. 6401 as shown on map recorded in Book 68, page 43 of Maps, Records of said County, be and the same hereby is changed to and established as San Pedro Street. Copied by Wilson August 31, 1923; compared by Leffler.

والمستعدين والمراجعة والمنافعة والمنافعة والمنافعة والمعادية والمحافية والمعالية والمعالية والمعالية والمعالية

6 6 TTED ON INDEX MAP NO. WY Cloud Comment LATTED ON ASSESSOR'S BOOK NO. 87 87 W Chnackenbeck. 3-18-24 OLOCS REFERENCES / Flickwir 1-8-24 SCIERD BY Ord

IN RE CHANGE OF NAME OF) IN RE CHANGE OF HALL (ELECTRIC AVENUE TO) VEWICE BOULEVARD, ROAD) DISTRICT NO. 4.

ROAD BOOK 25 - PAGE 373. August 20, 1923.

On motion of Supervisor Cogswell, duly seconded and carried, it is ordered that the name of that certain public highway correspondent unnamed, known as or called Electric Evenue. Interstity from the southwesterly boundary of the City of the Angeles, being the southwesterly line of Overland Angeles, being the southwesterly line of or Trile Councerly First Street) as shown on map of Trile Councerly First Street) as shown on map of Trile Councerly First Street) as shown on map of Trile Councerly First Street) as shown on map of Trile Councerly First Street) as shown on map of Trile Councerly First Street) as shown on map of Trile Councerly First Street of the north-easterly councerly for the City of Venice, being the north-easterly councerly first No. 2090, recorded in Book 25 and the councerly Street No. 2090, recorded in the source of the councerly of said County, be and the source of the councerly Street No. 2090, recorded in Bould Copyet councerly Street Street Street by Leffler.

BY L. Cole 3-14-24 A.A. SOMMER 3-26-24 354 BY Ord 4/4/24 578 426 BY Ord 4/4/24 578 426 BY Ord 3/22/24 KJ. 4-9-24 FERENCED Flickwir 1-9-24

ROAD BOOK 25 - PAGE 376. August 20, 1923.

erevell, duly seconded and following resolution be,

Attention of the Board of Angeles, that that certain desoribed has been used

setention of said Board of parcel of land is now being

NOW, THEREFORE, it is ordered and declared by this Roard that said piece or parcel of land be, and the same is a public nighway, and the same is hereby dedicated to the use of the public for highway purposes, to be known as Pass and Lovina Road. The parcel of land nereinahove referred to, being described as tollows:

That portion of Lots 305, 315 and 322 of E. J. Buldwin's rifth Subdivision as shown on map recorded in wap book 12, pages 134 and 135, records of Los Angeles County, within a strip of land 40 feet wide, 20 feet on each side of the .ollowing described center line:

Beginning at a point on the southerly line of said Lot 322, distant S 88* 56' E thereon 784.21 feet from the southwest corner of said Lot 322; thence N 0* 37' E 990.03 iest to a point in the center line of Francisquito Avenue distant easterly thereon 776.44 feet from the northerly prolongation of the westerly line of said Lot 305. Copied by Wilson October 22, 1923; compared by Leffler. 38 47. - 13-24

IN HE COVERLY STREET,) ICDIANA STREET AND COOLEY PLACE. ORDERS) ESTABLISHING NAMES.)

3.7

17. JER 10 P 100

ROAD BOOK 25 - PAGE 583. August 27, 1923.

toopie 1 . .

J. Salara

محصر والمستويد بالمترج المسترج المحاص والمحرج فترج المحرج المحرج المحرج المحرج المحرج المحرج المحرج المحرج المح

266

On motion of Supervisor Woodley, duly seconded and a carried, it is ordered that the name of that certain street "dedicated as Coverly Avenue on map of Tract Ho. 6333, recorded in Book 71, peges 11 to 14 inclusive of mans, records of Los Angeles County, be and the same hereby ic changed to and established as Coverly Street;

That the name of that certain street dedicated as

Indiana Avenue, as shown on aforesaid map be, and the same hereby is changed to and established as Indiana Street;

That the name of that certain street dedicated as Indiana Avenue, as shown on map of Tract No. 6332, Sheat NO. 2, recorded in Book 67, page 90 of Maps, records of said County, be and the same hereby is changed to and 4 established as Indiana Street;

That the name of that certain street dedicated as Indiana Avenue, as shown on map of Tract No. 6144, recorded in Book 66, pages 29 to 32 inclusive of maps, records of said County, be and the same hereby is changed

to and established as Indiana Street, and That the name of that certain street dedicated as Usas Grande Koad, as snown on map of tract No. 4041 Fecorded in Book 47, page 66 of Maps, records of said County, be, and the same hereby is changed to and established as <u>Cooley Place</u>, Copied by Wilson October 23, 1923; compared by Lefiler.

: 1: · ·

; · · **)**

4

65 538 5

57 M

IN RE CHANGE OF MAME OF) SHORT STPEET TO CALIFORNIA) AVENUE.

Road Book 26 - Page 134 October 22, 1923.

On motion of Supervisor Wright, duly seconded and carried, it is ordered that the name of that certain public highway dedicated as Short Street on map of Tract No. 5178, recorded in Book 55, pages 75 and 76 of Maps, records of Los Angeles County, be, and the same hereby is changed to and established as California Avenue.

Copied by Wilson December 18, 1923; compared by Leffler.

16 1.1 1 PLATTED ON INDEX MAP NO. BY ' Com CLARTED ON ASSOCIOPIO POOK NO. 7, 72 RY

TO TOKED BY CORE OF OFFICE DENCED BY Flickwir 1- 4-14

IN RE DELPHI AVENUE RLECLUTION DECLARING) PUBLIC HIGHWAY.

Road Book 26 - Page 165 Octuber 29, 1923.

On motion of Supervisor Bean duly seconded and carried, it is ordered that the collowing resolution be adopted:

Whereas, it has come to the attention of the Board of Surervisors of the County of Los Angeles, that that certain piece or parcel of land hereinafter described, has been used as a route of travel by the public for highway

purposes for many years last past; and, Whereas, it has come to the attention of said Bord of Supervisors that said piece or parcel on land is now being used by the public for highway purposes:

Now, therefore, it is hereby ordered and jeclared by this Board that said piece or parcel of land be, and the same is a public highway, and the same is hereby dedicated to the use of the public for highway purposes, to be known as Delphi Avenue.

The piece or parcel of land hereinabove referred to being described as rollows:

A strip of land 60 feet wide, lying 30 feet on each side of the following described center line: Beginning at the intersection of the center line of

Moneta Avenue with the southerly line of Delphi Avenue, as shown on map of Athens Subdivision No. 4, recorded in Book 12, pages 114 and 115 of Maps, records of Los Angeles County; thence southerly along the southerly line of anid Delphi Avenue and easterly along the southerly line of Delphi Avenue, a s shown on map of Athens Acres, recorded in Book 11, page 18 of Maps, records of said County, to the easterly line of South Park Avenue, as shown on said last mentioned map.

Copied by Wilson December 19, 1923; compared by Leffler.

PLATTED ON INDEX MAP NO. 24 FLATTED ON ASSESSOR'S BOOK NO. 23 68 BY FINCOKED BY CHOSS REFERENCED BY

SECOND STREET; SUPERVISCRIAL DISTRICT NO.5) Cotober 29.1923.

TINE SHIT IS FIRST OF

9-13

- casterly

174

On motion of Supervisor Woodley duly seconded and carried, it bs ordered that the name of that certain public highway beretofore mentioned, known as, or called Magnolia Avenue, extending from Carmelita Avenue, as shown Magnolia Avenue, extending from carmetita Avenue, as shown on map of Tract No. 5329, recorded in Book 60, page 39 of Maps, records of Los Angeles Cpunty, easterly to Ocean View Street, as shown on map of Maravilla Tract, recorded in Book 18, page 168 of Maps, records of said County, be and the same hereby is changed to and established as Second Street. Copied by Wilson December 19, 1923; compared by Leffler. Plated on Cadastral Mop No. BY Bonth -1 25-14

PLATTED ON INDEX MAP NO. 36

POTITION ON ARGEOSORIS BOOK NO. TOTAL - BY AND - SHEAT

172 L.V. CONSTREES THORN BY FICKING 1-9-24

IN RE FLANDERS LCAD) (RDEP ESTABLISHING) NAME

Road Bock 26 - Page 187 November 5, 1923.

On motion of Supervisor Wright, duly seconded and carried, it is ordered that the name of that certain public highway heretofore unnamed, lying along the southerly line of the Eg of Lot 5 of Ketcham's Subdivision of Lot 16, Rancho la Canada, as shown on map recorded in Book 22 Page 63, Miscellaneous Records of Los Angeles County, be and the same hereby is established as Flanders Road. Copied by Wilson December 19, 1923; compared by Leffler.

S. C. a. M. 1.1 51 PLATER ON IN N.X. MAP NO. 6Y -11 2 4 THE PERMIT ALSE TROPTS ABOK NO. J. 70 . BY T. A. S. P. J. and the second contract flick with 1- the wat

IN RE LEMKE BRIVE SUPERVISORIAL DISTRICT) NO. 5: RESOLUTION DECLARING POAD A PUBLIC) HIGHWAY.

Road Book 26 - Page 199 November 13, 1923.

) See D: 19-34 gricet of sences intor. 15 11

On motion of Supervisor Cogswell duly seconded and carried, it is ordered that the following resolution be, and the same is hereby adopted.

Whereas, it has come to the attention of the Board of Supervisors of the County of Los Angeles, that that certain piece or parcel of land hereinafter described, has been used as a road of travel by the public for highway purposes for many years last past; and,

Whereas, it has come to the attention of said Board of Supervisors that said piece or parcel of land is now being used by the public for highway purposes:

Now, Therefore, it is hereby ordered and declared by this Board that said piece or parcel of lend be, and the same is a public highway, and the same is hereby dedicated to the use of the public for highway purposes, to be known as Lemke Drive.

The parcel of land hereinahove referred to, being described as collows:

Two strips of land 20 feet wide, being the easterly 20 feet of Lote 59, 78, 79 and 98 of the Property of the

Iankershim Ranch Land & Water Co. as shown on map recorded in Book 31, page 39, et seq., Miscellaneous Records of Los Angeles County. Copied by Wilson December 19, 1923; compared by Leffler.

5. .

BY

BY Parts Indian

and the second second second second second

PLATTED ON INDEX MAP NO.

PLATTED ON ASSECTOR'S BOOK NO.

CHACKED BY

CROSS REFERENCED BY

IN RE BEETHOVEN STREET IN) DEL MAR: ORDER EST/ELISH-) Road Book 26 - Page 183 ING NAME.) November 5, 1923.

On motion of Supervisor Cogswell duly seconded and carried, it is ordered that the name of that certain public highway 30 feet wide, shown as "Alley", lying along the westerly line of Del Mar, as shown on map recorded in Book 10, page 76 of Maps, records of Los Angeles Jounty, be, and the same hereby is changed to and established as Beethoven Street.

Copied by Wilson December 18, 1923; compared by Leffler.

PLATTED ON INDEX MAP NO. 23 BY PROPERTY

PLATTED ON ASSECSOR'S BOOK NO. BY

CHECKED BY CROSS REFERENCED BY // ...

IN RE STREETS IN TOWN) OF NORWALK: OR DERS) ESTABLISHING NAMES)

. 1

Road Book 26 - Page 121 October 8, 1923.

On motion of Supervisor Cogswell, duly seconded and carried, and in accordance with a recommendation by the County Surveyor, it is ordered:

That the name of Church Street, extending southeasterly from the southeasterly line of West Street, as shown on map of Carlton Addition to the town of Norwalk, recorded in Book 43, page 100, Miscellaneous Records of Los Angeles County, to the southwesterly prolongation of the southeasterly line of Block 5 of Norwalk, as shown on map recorded in Book 3, Page 423, Miscellaneous Records of said County, hereby is changed to and established as Broadway:

of said County, hereby is changed to and established as Broadway; That the name of that certain public highway heretofore unnamed, known as, or called South Front Street or Front Street, extending from Sproul Avenue at the most northerly corner of Block 1 of Sproul's Addition to Norwalk, as shown on map recorded in Book 18, page 87, Miscellaneous Records of said County, south easterly to the Northeasterly corner of Block 4 of said Addition, be and the same hereby is changed to and established as Locust Street;

That the name of that certain public highway, heretofore unnamed, known as or called <u>County Road</u>, extending from the northe. easterly corner of Block 4 of Sproul's Addition to Norwalk as shown on map recorded in Book 18, page 87, Miscellaneous Records of Los Angeles County, southerly to Section line Road, hereby is changed to and established as <u>Sixth Avenue</u>;

Ľ.≁

176

That the name of Sproul Avenue, as shown on map of Tract No. 1760, recorded in Book 20, page 162 of Maps, records of Los Angeles County be and the same hereby is changed to and established as First Street;

That the name of Center Street, as shown on map of Sproul's Addition to Norwalk, recorded in Book 18, page 87, Miscellaneous, Records of Los Angeles County, be and the same hereby is changed to and established as Pine Street; and That the name of Front Street as dedicated and shown on map

That the name of Front Street as dedicated and shown on map of Tract No. 534 8, Sheet No. 2, recorded in Book 74, page 68 of Maps, records of Los Angeles County, and as dedicated on map of Tract No. 5348, Sheet No. 1, recorded in book 63 page 72 of maps, records of said county, and that the name of Front Street, formerly an unnamed road, lying southerly of Block 1 to 4 inclusive, of Norwalk, as shown on Map recorded in Book 3, page 423, Miscellaneous Records of said county, hereby is changed to and established as Main Street.

Copied by Watland, January 11, 1924; compared by Leffler.

PLATTED ON INDEX MAP NO. 3

PLATTED ON ASSESSOR'S BOCK NO

CHECKED BY CAME CROSS REFERENCED BY WITTIGH 5 27-24

IN PE BEETHOVEN STREET) ORDERS ESTABLISHING) NAME.)

Road Book 26, Page 241, Nov. 19, 1923.

On motion of Supervisor Bean, duly seconded and carried, it is ordered

BY Conserve to get the

that the name of Bethoven Street, as shown on map of Venice Del Rey, Tract No. 2, recorded in Book 8, Page 33 of Maps, Records of Los Angeles County, be and hereby is changed to and established as Beethoven Street; and,

It is also ordered that the name of Bethoven Street, as shown on Map of Tract No. 7212, Recorded in Book 78, Page 76 of Maps, Records of said County, be and hereby is changed to and established as <u>Beethoven Street</u>.

fopied by Watland, January 11, 1924; compared by Leffler.

TTED ON INDEX MAP NO.

. . . . KED BY

BY

₿Y

STED ON ASSESSOR'S BOOK NO.

CROSS REFERENCED BY VV/Trich 5-27-29

IN RE MAIN STREET,) SUPERVISORIAL DISTRICT) No. 1: OFDER ESTABLISH-) ING NAME.) Road Book 26, Page 279, Dec. 3, 1923.

On motion of Supervisor Cogswell, duly seconded and carried, it is ordered

that the name of that certain public highway, heretofore unnamed, known as or called, Downey, Norwalk, and Orange County line road or Main Street, as hereinafter described, he and the same hereby is changed to and established as Main Street: Beginning at the N.E. corner of Section 24, Township 3 S., Hange 12 W. of the Hancho LOS Coyotes, as shown on County Surveyor's Map No. 5313 on file in the office of the Surveyor of Los Angeles County; thence Southerly along section line to the quarter section corner on the Easterly line of Section 12, Township 4 S., Hange 12 W. of said Kancho Los Coyotes. Copied by Watland January 11, 1924; compared by Leffler.

PLATTED ON INDEX MAP NO.	8Y
PLATTED ON ASSESSOR'S BOOK NO.	347 BY
CROSS REFERENCED BY WITTICH 5-27-24	
IN RE CHANGE OF NAMES) OF HULME AND LOONEY) AVENUES TO SCHOOL STREET)	Road Book 26, Page 297, Dec. 10, 1923.

AND HARDING AVENUE, RE-) On motion of Supervisor Wright, duly SPECTIVELY, SUPERVISORIAL) seconded and carried, it is ordered that the name of that certain public

highway dedicated as Hulme Avenue, on map of Tract No. 5445, sheet No. 2, recorded in Book 59, Page 70 of Maps, Records of Los Angeles County, be, and the same hereby is changed to and established as School Street; and, It is ordered that the name of that certain public highway dedicated as Looney Avenue on said Map of Tract No. 5445, sheet

No. 2, be, and the same hereby is changed to and established as Harding Avenue.

Copied by Watland, January 11, 1924; compared by Leffler.

PLATTED ON INDEX MAP NO. 36

SY FORWOOD 7-24-24

a chan d

D-13

PLATTED ON ASSESSOR'S BOOK NO. 447

BY Sommer 2-20-4 CROSS REFERENCED BY WITTILH 5-27-24

CHECKED BY CV. 176245

DISTFICT NO. 1.

IN RE CHANGE OF NAME OF ROY AVENUE AT CRESCENTA CANADA TO QAKWOOD AVENUE) Road Book 26, Page 297, Dec. 10, 1922.

On motion of Supervisor Wright, duly seconded and carried, it is ordered that the name of <u>Roy Avenue</u>, extending from the Northeasterly line of Rancho La Canada, Southerly to Michigan Avenue, be, and the same hereby is changed to and established as <u>Oakwood Avenue</u>. Copied by Watland January 11, 1924; compared by Leffler.

84 Ar. 1. 22 PLATTED ON INDEX MAP NO. 7 51

PLATTED ON ASSESSOR'S BOOK NO. Ø٧

CROSS REFERENCED BY VVI TAVE A STATE CHECKED BY

178

IN RE PARK AVENUE OPDER CHANGING NAME TO FAIRVIEW AVENUE.) Road Book No. 26, Page 353, December 31. 1923.

SPER LON

On motion of Supervisor Wright; duly seconded and carried, it is ordered that the name of <u>Park Avenue</u> as dedicated on map of Central Park, Recorded in Book 12, Page 166 of Maps, Records of Los Angeles County, be, and the same hereby is changed to and established as <u>Fairview Avenue</u>. Copied by Watland 1/23/24; compared by Leffler. PLATTED ON INDEX MAP NO. 41-40 BY Informed filler Forwood 7-1-24.

PLATTED ON ASSESSOR'S BOOK NO. 370 BY Schnochenbeck. 6-18-24 CHECKED BY Tilton CROSS REFERENCED BY WITTICH 5-27-24

IN RE CHANGE OF NAME OF 99th STREET TO 100th STREET

Road Book 25, Page 221,

July 2, 1923.

STREET Gn motion of Supervisor Woodley, duly seconded and carried, it is ordered that the name of that certain Highway dedicated as Ninety Ninth Street, as shown on Tract No. 5298 recorded in Book OF, page 72 Of Mans, Records of Los Angelas County, be, and the same is breby changed to and established as 100th Street. Genled by Wathand Jan 26, 1024. Compared by Leffler. Fiatred ON INDEX MAP MO. 6-26 Fiatred ON INDEX MAP MO. 6-26 Fiatre Changelas County (18) Street (18) St

ALATATED ON ASSESSOR'S BOOK NO 438 43 5 BY CAN Schmockenbeck 6/18/34

CROSS REFERENCED BY VYIT TURN 5-27-24

BOARSON SITURE) Roat Book 27, Page 39, DOHN ROAD: S DERS) JANUARY 20, 1924.

netlen of Supervisor Bean, duit seconded and again it is seed that the nemoted that denote in Dualty second and again it is retof of long Beach, as the memory black down to the Southerly line of these peaks the too the testions 7 and 8, to me high a line it when Sections 7 and 8, to me high a line it when a Coyotes; to the Backerly to the too too to the section and hereby is stable too too to the section of the Backerly to stable too too too too and the seme hereby is stable too too to the

t is also ordered the tests unnamed, known as at de t tad, extending Souther 1, then and South quinter South of Low Township 4 South, Report 11 the Southerly booked hereby 45 one free con-from, any portion the opied by Wati

LU 18 Metofore Jof the along Outh, Althos Fencho Mageles, *

y hereto-Anaheim t the

the North **,**19, yotes,

same there-

IN RE NORTON AVENUE:) ORDER ESTAFLISHING) POAD BOOK 27 - PAGE 113 February 18, 1914.

On motion of Supervisor Bean, duly seconded and carried, it is ordered that the name of that certain public highway heretofore named, known as, or called "Downey and Florence Road", "Downey and Los Angeles Foad" "Compton and Downey Road", or "Norton Avenue", extending from the easterly boundary of the City of Lynwood et the southeasterly corner of ment No. 2004 as there on recorded in Book 65 of Tract No. 2794, as shown on map recorded in Book 2S, rage 6 of Maps, records of Los Angeles County, easterly and southeasterly to Rives Avenue, be and the same bereny is changed and established as NONTON AVENUE. Copied by Wilson March 11th, 1924; compared by Leffler.

LATTED ON INDEX MAP NO. 32

BY O.F. Ford Standard A.

179

0-13

CHTIED ON ASSESSOR'S BOOK NO. 174 BY Ord 1/2 5 44 Son STD BY OKOSA REFERENCED BY

IN RE CHANGE OF NAME) OF HUDSON STREETTO) 75TH STREET.

ROAD BOOK 27 - PAGE 149. February 25, 1924.

On motion of Supervisor Wright duly seconded and carried, it is ordered that the name of Hudson Street as shown on map of Tract No. 5212, recorded in Rook 55, page 94 of Maps, records of Los Angeles County, be and the same hereby is changed to and established as Seventy-fifth Street; and that the name of Hudson Street, as shown on map of Florence Villa Tract, recorded in Book &, page 150 of Maps, records of said county, be, and the same is changed LO and established as Seventy-fifth Street. Copiad by Wilson March 18, 1924; compared by Leffler.

C. GBY PLATTED ON INDEX MAP NO. BY OI 1 6/25/24 PLATTED ON ASSESSOR'S BOOK NO. 14/ CHECKED BY 27/2 CROSS REFERENCED B

IN RE CHANNE OF MANS. OF) STRANDER CANON ROAD TO) ROAD BOOK 27 - PAGE 282. CHEVY CHASE DRIVE.) ROAD BOOK 27 - PAGE 282. March 31, 1924.

BY

On motion of Supervisor Cogswell, duly seconded and carried, it is ordered that the name of Sycamore Canon carried, it is ordered that the name of Sycamore Canon Road, extending northeasterly from the boundary line of the Gity of Glendale, as shown on map of Tract No. 6933, recorded in Book 76, page 82 of Maps, records of Los Angeles County, to its northeasterly terminus, be and the same is hereby changed to and established as CHEVY. CHASE DRIVE.

CROSS REFERENCED BYRY

Copied by Wilson April 28, 1924; compared by Leffler.

PLATTED ON INDEX MAP NO. 41

STO BY

STY A. A. Sommer May String at

TTED ON ASSESSOR'S BOOK NO.

IN RE 74th STREET AND OTHER STREETS SOUTH OF CITY OF LOS APGEIES: ORDER AUTHORIZING CHANGE OF NAMES.

A417

A 427

A 427

A 427

ROAD BOOK 27 - PAGE 353 April 21st, 1924.

On motion of Supervisor Cogswell, duly seconded and carried, the following order is adopted;

V

It is ordered that the name of those certain public highways hereinafter mentioned, as shown on map of Tract No. 5450, Sheet NO. 2, recorded in Book 59, page 95 of Maps, records of Los Angeles County, be and the same are hereby changed and established as follows:

First: Seventy-Fourth Street to Seventy-Third Street. Second: Seventy-Fifth Street to Seventy-Fourth Street Third: Seventy-Bitth Street to Seventy-Fifth Street. Fourth: Seventy-Seventh Street to Seventy-sixth Street Seventy-Eighth Stree': to Seventy-Sixth Blace. Seventy-Minth Street to Seven ty-Seventh Street. : Eightieth STReet to Seventy-Seventh Flace. Fifth: Sixth; Seventh: Eighty-first Street to Seventy-Eighth STReet. Eighth: It is also ordered;

That the name of <u>Eighty-Third Street</u>, as shown on map of Tract No. 6314 recorded in Book 68, page 6 of MAPs, records of said county. -be and the same hereby is changed to and established as Eightleth Street; that the name of <u>Bighty-Fourth Street</u> as shown on said last mentioned map, be and the same hereby is changed to and established as <u>Eighty-First Street</u>; that the name of 73rd Place, as shown on map of Tract NO. 5046 recorded in Book 53, pages 57 & 58, of Maps, record / Adding of said county, be and the same is hereby changed to and established as Seventy-Third Street; that the name of Seventy-Fourth Place (formerly known as Garden Avenue), as shown on map of Tract No. 2286, recorded in Book 22, page 136 of Maps, records of said county, be and the same hereby is changed to and established as Seventy-Fifth And the same hereby is changed to and established as Seventy-Fifth Street; that the name of Seventy-Fifth Street (formerly known as hereby is changed to and established as Seventy-Sixth Street; that the name of Seventy-Sixth Street(formerly known as Rose Street), as shown on map of TRact No. 4492, recorded in Book 53, page 8 of Maps, records of said county, be and the same hereby is changed to and est tablished as Seventy-Sixth Place; that the name of Seventy-Eighth Street (formerly known as Justice Street), as shown on map of the Oursed Tract, recorded in Book 12, page 28 of Maps, recorded of the Oursed Tract, recorded in Book 12, page 28 of Maps, of said Conrad Tract, recorded in Book 12, page 28 of Maps, records of said county, be and the same hereby is changed to and established as <u>Seventy-Seventh Place</u>; that the name of <u>Rast 78th Place</u> (formerly known as <u>Inberty Street</u>), as shown on said last mentioned map, be and the same hereby is changed to and established as <u>Seventy-Fighth</u> <u>Street</u>; that the name of <u>74th Place</u>, as shown on map of Tract No. <u>6483</u>, recorded in Bock 69, page 82 of Maps, records of said county, be and the same hereby is changed to and established as <u>Seventy-Fighth</u> 427 be and the same hereby is changed to and established as Seventy-Fifth Street; that the name of 75th Street, as shown on said last as Seventy-Sixth Street; that the name of 78th Place (formerly known as 79th Street) as shown on map of Tract Nd. 5126, recorded in Book 54, page 51 of Maps, records of Los Angeles COUnty, be and the same hereby is changed to and established as Seventy-Eighth the same hereby is changed to and established as Seventy-Eighth Street the same hereby is changed to and established as Seventy-Eighth A 427 Street; that the name of <u>Io Street</u>, as shown on map of Nadeau Villa TRact, recorded in Book 2, page 56 of Mape, records of Los Angeles County, be and the same hereby is changed to and established 12.00 as <u>Seventy-Sixth Street</u>; that the name of <u>Minnespolis Avenue</u>, as shown on map of Florence Villa Tract, recorded in Book 6, page 150 of MAPs, records of said county, be and the same hereby is changed to and established as <u>Seventy-Third Street</u>; that the name of

Kennebec Street as shown on said last map, be and the same hereby 👘 is changed to and established as <u>Seventy-Fourth Street</u>, Copied by Wilson June 5, 1924; compared by Leffler. PLATCED OUT INDEX MAP NO. (RY BY BY PLATTEL ON ASSESSOR'S BOOK NO · · · · GROSS REFERENCED ON PRATICIPAL CONTRACTOR IN RE CHANGE OF NAME OF HOGAN AVENUE TO 62ND STREET. ADTIL 21. 1924. On motion of Supervisor Wright, duly seconded and carried, the following order is adopted: It is ordered that the name of that certain public highway, heretofore unnamed, known as or called <u>Hogan Avenue</u>. Hogan Street, or Hagan Avenue, extending from the easterly line of Compton Avenue, as shown on map of Ahren's Miramonte Tract Addition, recorded in Book 12, page 110 of Maps, records of Los Angeles County; easterly to the westerly line of Wilmington Avenue, as shown on map of First Addition to Huntington Park, recorded in Book 4, page 40 of Maps, records of said county; be and the same hereby is changed to and established as <u>62nd STreet</u>. On motion of Supervisor Wright, duly seconded and carried, PLATTED ON INDEX MAP NO. 8Y . ~ Sty (BY- " " And a start - Hert "LATTED ON ASSESSOR'S BOOK NO. " OUED BY TO HOW CROSS REFERENCED BY WIT INCH 10-28-24 (VOID - IN THE CITY OF LONG BEACH) IN RE BUFIER BOAD:) ROAD BOOK 27 - PAGE 361. ORDER ESTABLISHING NAME.) April 22; 1924. On motion of Supervisor Wright, duly seconded and carried, it is ordered that the name of that certain public highway heretofore unnamed, lying adjacent westerly to Lots 1, 11, & III, of the Hell-man Tract, as shown on map recorded in Book 2, pages 524 and 525 Miscellaneous Records of Los Angeles County, be, and the same hereby is established as BUTIER HOAD. Copied by Wilson June 5, 1924; compared by Letfler. PLATTED ON INDEX MAP.NO. PLATTED ON ASSESSOR'S BOOK NO. BY CROSS REFERENCED BY CHEOKED BY -IN RE EXPOSITION BOULE-) VARD: ORDER ESTABLISHING / ROAD BOOK 27 - PAGE 370 NAME. April 28, 1924. On motion of Supervisor Bean, duly seconded and carried, it is ordered that the name of that certain public highway heretofore known as or <u>called Front Street</u> or <u>Winship Avenue</u>, extending westerly from the southerly prolongation of the westerly line of Arnaz Avenue, as shown on map of Tract No. 625, recorded in Book 18, page 125 of Maps, records of Los Angeles County, to the westerly line of said tract, and the name of Winship Avenue as shown on map of Tract NO. 6786 recorded in Book 72, page 7 of Maps, records of said county, be and the same hereby are changed to and established as EXPOSITION BOULEVARD. Copied by Wilson June 5, 1924; compared by Leffler. D=15

1 82

Ą.

TOT

PLATTED ON INDEX MAP NO. 22 PLATTED ON ASSESSOR'S BOOK NO.

mc Conne H. 12/8/24 94 SYKINSALL 5-15-1925

CHOCKED BY 777 And CROSS REFERENCED BY WITTICH 10-28-24

IN RE CURTIN AND BACON) ROAD: ORDER ESTABLISH- (CROAD BOOK 28 - PAGE 38

والمرجعة وتجاري المسترجين والمترجي والمراجع والمعادين والمتراجع والمتعار المتعار

ING NAME.) May 12, 1924. On motion of Supervisor Cogswell, duly seconded and carried, it is ordered that the name of Fielding and Bacon Road, as shown on map of Tract No. 5501 recorded in Book 60, page 65 of Mps, Records of Los Angeles County, be and the same hereby is changed to and established as <u>Curvin and Macon Read</u>. Copied by Wilson June 25, 1924; compared by Leffler.

PLATTED ON INDEX MAP NO. 32 . m Van Nert -11.14-24

PLATTED ON ASSESSOR'S BOOK NO. 120 IN KIMBALL 5-12-15

CHEDKED BY TOTAL CROSS REFERENCED BY WITTICH 10-28-24

IN RE CHANGE OF NAME) OF LILIAN AVENUE TO (/ ROAD BOOK 28 - PAGE 20 KENMORE AVENUE.) On motion of Supervisor Wright, duly seconded and

carried, it is ordered that the name of Lilian Avenue, as shown on map of Tract No. 718, recorded in Book 17, page 17 of Maps, records of Los Angeles County, Se, and the same is hereby changed tot and established as Kenmere Avenue. Copied by Vilsen Sept, 11, 1927; compared by Keffler.

PLATTED ON INDEX MAP NO. 46 BY A.A. Sommer 12-11-24

PLATED ON ASSESSOR'S BOOK NO. 107 BY Conschenbeck 2-9-25

CHARLED BY TITHON . CROSS REFERENCED BY WITTICH 10-28-24

IN RE CHANGE OF NAME)

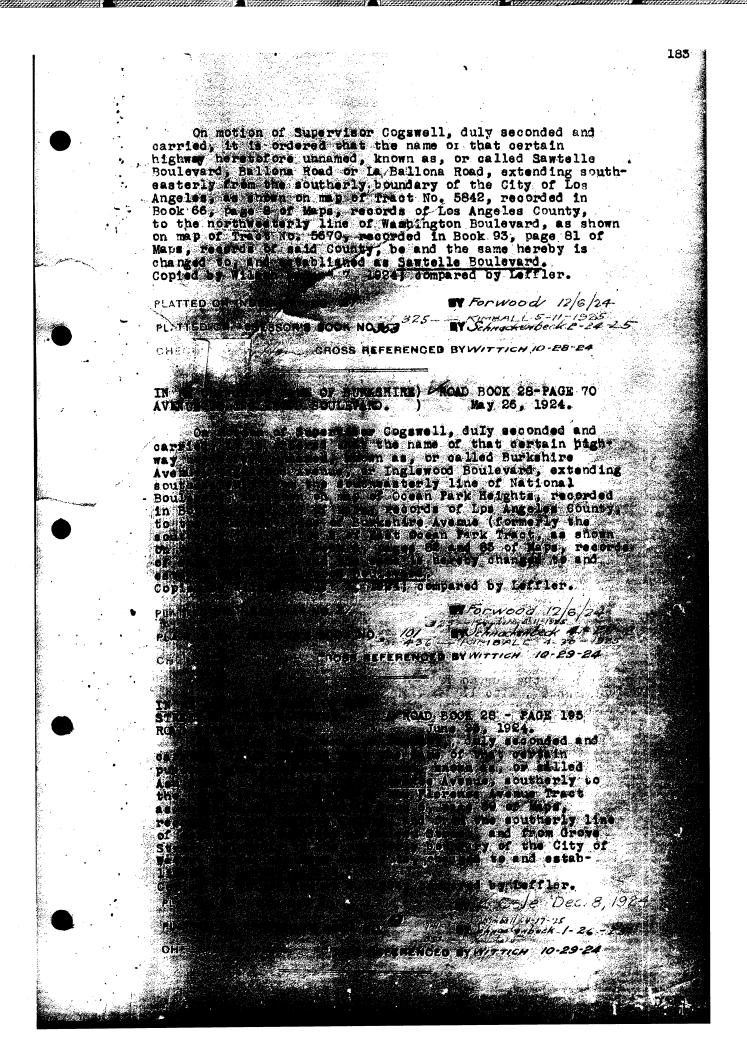
IN HE CHANGE OF NAME) OF 106th AVENUE to (ROAD BOOK 28 - PAGE 19 107th AVENUE. On motion of Supervisor Cogewell, duly seconded and carried, it is ordered that the man of 106th Avenue as shown on map of Tract No. 7888, reserved in Book 85, pages 57 and 58 of Maps, records of Los Angeles County be, and the same is hereby changed to, and established at 107th Avenue. Cepied Ser Wilser Mept. 11, 1984; compaced and control of the same is

F" TTED ON INDEX MAP NO. 21 BY FORWOOD 12-6-24

HATTED ON ASSESSOR'S BOOK NO. 325 BY Kubal P-11-25

CALLER BY TO TAKE CROSS REFERENCED BY WITTICH 10-28-24

IN RE CHANGE OF NAME OF IN AS CHANGE OF THE SAWTELLE (BOAD BOOK 28 - PAGE 70 BOULEVAND 26, 1924.



IN RE ATLANTIC AVENUE ROAD DISTRICT NO. 1: ORDER ESTABLISHING NAME.) June 23, 1924.

ROAD BOOK 28 - PAGE 196

On motion of Supervisor Woodley, duly seconded and carried, it is ordered that the name of that certain public, carried, it is ordered that the name of that certain public highway heretofore unnamed, knowness or oslied, Pasadena-Long Beach Boulevard, or Wright Road, Cudeny Avenue, or Atlantic Avenue, extending from the southeasterly corner of Block 33 of Tract No. 6436, as shown on map recorded in Book 70, pages 16 and 17 of Maps, records of Los Angeles County; northerly, northwesterly, northerly and northeasterly to the northeasterly line of the Flood Control Channel of the Los Angeles River: and extending from said line of the Los Angeles River; and extending from said line of Flood Control Channel abrillesterly along Fasadens Avenus, as shown on mp resorded in Book 864, pages 319 and 320, Official Records of said County, to Anaheim Telegraph Road, be, and the same is changed to, and established seatlantic Avenue.

Copied by Wilson August 7, 1924; compared by Leffler. L. Cole AUB. 4, 1914

PLATTED ON INDEX MAP NO.

S.F. Forwood 9-8-24. PLATTED ON ASSESSOR'S BOOK NO. 443 333 CHECKED BY TTHOM CROSS REFERENCED BY WITTION 10-29-24.

IN RE OLIVE STREET, RCAD DISTRICT NG. 4: ONDER EGTABLISHING NAME.)

RCAD BOOK 28 - PAGE 196 . June 23, 1924.

On motion of Supervisor Hood yduly second and carrie in 12 or ended they the name of this cortestion and the highway here the site of the southwester is an adding the southwester is southwester is south a second in the south of the southwester is southwester in Book 60; the faither That, as shown on map address in Book 60; the second is southwester is the southwester in the second is southwester is the southwester is the southwester in the second is southwester is the southwester is the southwester in the second is southwester is the southwester is the southwester in the second is south in the southwester is the southwester in the second is southwester is the southwester is the southwester is the second is southing second is the southwester is the southwester is the second is southing a shown of the southwester is in book in book is sand in the second is southwester is the southwester is and the same insert is southwest is shown of the southwester is southwester is southwest is southwester is southwester. Aureles County; Street

277-76-24 PLATTED ON INDEX MAP NO PEATTED ON ASSESSOR'S BOOK NO. CHECKED BY THE ON CROSS REFERENCED BY MITTAL DE 22-24.

IN RE CHANGE OF NAME CAR COFFMAN AND THO TO DUNLAT CHOMMENT

Chamotiles, et dependent ed, Ne. disconserved. carried. highway heres

Constant and and public and the op of 11ed Coffman and

10 25

Pico Road or County Road, extending from Lexington and Galletin Road in a northwesterly direction to the most westerly angle point therein in the southeasterly line of Lot F the Coffman Partition as shown on map recorded in Bock 78, 01 pages 25 and 26, Miscellaneous Records of Los Angeles County, be and the same hereby is changed to and established as Dunlap Crossing Road. Copied by Wilson August 7, 1924; compared by Leffler.

THETED ON INDEX MAP NO. 16 36 W HI. Connell 11.15.2.4 BY Schwarzenser 2-13-25 TO OH AGRESSOR'S BOOK NO //8 LINE PROVE TOOSE EVERADED EVER PROPERTY OF A CONTRACT &

ARIEL AVENUE TO MARTEL AVENUE.) JUDA 9 2004

On motion of Supervisor Cogswell, duly seconded and carried, it is ordered that the name of Ariel Avenue as shown on map of Tract Mo. 4220, recorded in Book 46, page 47 of Maps, Records of Los Angeles County, extending northerly the from the northerly boundary of the City of Los Angeles as same existed on May 26, 1924; be and the same hereby is changed to, and established as, Martel Avenue. Copied by Wilson August 7, 1924; compared by Leffler.

PLATTED ON INDEX MAP NO.

STED ON ASSESSOR'S BOOK NO 341

BY Somackerleck. 1-27-25

1. 1. 1. 1. 1. 1. 1. 1. 1. 4

DENTTIFOL CROSS REFERENCED BY WITTICH 10-30-24 and the second second

E.E.

TY.

IN RE CHANGE OF NAME OF HOBIE AVAILUE FO CROFT AVENUE: Change ion of Supervisor Cogswell, duly seconded and carried for is ordered that the name of Noble Avenue, as shown of the of Tract No. 5191, recorded in Book 57, pages 35 and Second as shown on map of Tract No. 6072, recorded in Book to the shown on map of Tract No. 6072, recorded in Book to the shown on map of Tract No. 6072, recorded in Book to the shown on map of Tract No. 4353, recorded to solve the same hereby is changed to and established as Greft Avenue; excepting therefrom that portion of the same eristed on May 26, 1924. Copies to the sugust 7, 1924; compared by Leffler.

PLATTED ON INDEX MAP NO. 22

N Inchancell Secolard

TTED ON ASSESSOR'S BOOK NO.3/

BY Stimester beat in the

CEED BY TAR CROSS REFERENCED BY METHON A JC 24

IN RE CHANGE OF NAME OF OLIVE) ROAD BOOK 29 - PAGE 34 DRIVETE GRIANDO AVENUE.) / June 2, 1924.

On motion of Supervisor Cogswell, duly seconded and carried, it is ordered that the name of Olive Drive, as shown on map of Tract No. 5191, recorded in Book 57, pages 85 and 86, and as shown on map of Tract 10. 4353, recorded in Book 74, pages 25 and 26, 911 of Maps, Records of Los Angeles County, be and the same hereby is changed to and established as Orlando Avenue; excepting therefrom that portion of Olive Drive within the boundaries of the City of Los Angeles, as the same existed on May 26, 1924. Copied by Wilson August 7, 1924; compared by Leffler.

22 W Millormell Replach PLATTED ON INDEX MAP NO. N Schwerkerbeck 1-27-13 PLATTED ON ASSESSOR'S BOOK NO.311 CROSS REFERENCED BY MATTICATE SO STO CHECKED BY

IN HE CHANGE OF NAME OF NEW STREET TO GRAND VIEW DRIVE ...

(RCAD BOOK 28 - PAGE 135 June 9, 1924.

On motion of Supervisor Cogswell, duly seconded and carried, it is ordered that the name of New Street, as shown on map of Rosemead, Sheet 2, recorded in Book 21, pages 114 and 115, of Maps, records of Los Angeles County, pages 114 and 115, of maps, records of hos Angeles county, be and the same hereby is changed to and established as Grand View **Drive**; [1]; that the name of New Street, as shown on map of a portion of Freer Tract recorded in Book 107, page 95, Miscellaneous Records of Los Angeles County, and the same hereby is changed to and established as Grand View **Drive**;; that the name of that parcel of land conveyed to the County of Los Angeles by dead recorded in Book 712 the County of Los Angeles by deed recorded in Book 5712, page 19 of Deeds, records of said County, be and the same hereby is named and established as Grand View Drive; that the name of New Street, as shown on map of Tract No. 7177 recorded in Book 84, page 43 of Maps, recerts of said County, be and the same hereby is changed to and established as Grand View Drives. Copied by Wilson August 7, 1924; compared by Leffler.

PLATTED ON INDEX MAP NO. ##

PLATTED ON ASSESSOR'S BOOK NO. 99

CHECKED BY TTHAN

CROSS REFERENCED BY WITTICH 14-29-24

IN RE CHANGE OF NAME OF PIEDMONT DRIVE TO ALTADENA (/ ROAD BOOK 28 - PAGE 166 DRIVE. June 17, 1924. June 17, 1924. DRIVE.

On motion of Supervisor Bean, duly seconded and carried, it is ordered that the name of that certain public highway heretofore unnamed, known as or called Piedmont Drive, or Foothill Boulevard, extending from the westerly line of Lake Avenue, as shown on map 1, Altadena, recorded in Book 16, page 45, Miscellaneous Records of Los Angeles County, to the easterly line of the City of Pasadena, be, and the same is hereby changed to and established as Altadena Drive. Copied by Wilson August 7, 1924; compared by Leffler.

CENTTED ON INDEX MAP NO. 50 TTED ON ASSESSOR'S BOOK NO.

🖤 G.A. Sommer, Nov.24 12 1924 373 BY timbel 1-12-25

Warder II and 4

W.Schnerchenber 2 3-6-15

AOSS HERENCED WWITTICH 10-30-24

IN HE CHANGE OF NAME OF) COMPTON AND SANTA MONICA (ROAD BOOK 28 - FAGE 166 , ROAD TO INGLEWOOD AVENUE.) JUNE 17, 1924. On motion of Supervisor Bean, duly seconded and carried, it is ordered that the name of that certain For further change of name, See D:13-187 public highway heretofore unnamed, known as or called Compton and Santa Monica Road from the southerly line of Washington Street, as shown on map of Tract No. 1971, Sheet 1, recorded in Book 22, page 185 of Maps, records of Los Angeles County, to the northerly line of Playa Street near the northwest corner of Tract No. 2859, as shown on map recorded in Book 28, page 82 of Maps, records of said County, be and the same is hereby changed to and established as Inglewood Avenue. Copied by Wilson August 7, 1924; compared by Leffler. PLATTED ON INDEX MAP NO. 23 BY Booth- 12-9-34 PLATTED ON ASSESSOR'S BOOK NO. 332 BY JULILON 421.00 Ennourenewer of 27-24 CHECKED BY TITA CROSS REFERENCED BY WITTICH 10-30-24 SEE D:42-PAGE 139 IN HE OXFORD AVENUE SUPERVISCE LA L DISTRICT (NO. RESOLUTION DECLARING) ROAD BOOK 28 - PAGE 169 June 17, 1924. ROAD & BUELEC HIGHWAY. (VOID) the ordered that the collewing be adopted: it is ordered that the collewing be adopted: it has come to the attention of the Board of CATT The County of Los Angeles, that that certain of land hereinafter described has been of travel by the public for highway purposes that come to the attention of said Board Supe pied us ed. for Public for highway purposes: TT IS ONDERED, ADJUDGED AND DECREED of bei thet exid piece or parcel of land be, while highway, and the same is hereby a of the public for highway purposes, The piece or parcel of land to being described as follows: Creat in width, lying 10 fest on Far aution line of Section 4, S. B. B. & M. and connecting with Foothill Boulevard on 1924; compared by Leffler. REFERENCED BY

IN RE LOS ANGELES AND REDONDO BOULEVARD: ORDER ESTABLISHING NAME.

ROAD BOOK 28 - PAGE 196 June 23, 1924.

BY G. A. Sommer 3-14-2

BY Vanwort 1110 24

N Chackenbeck 3-19 2

3-18:53

BY Schrough an

On motion of Supervisor Woodley, duly seconded and carried, it is ordered that the name of that certain public highway heretofore unnamed, known as, or called, Olive Avenue, Main Street, Lemon Avenue, Olive Street, Los Angeles & Redondo Road, or Los Angeles and Redondo Road, extending from Hawthorne Avenue, at or near the northwesterly corner of Lot 14 of the McDonald Tract, as shown on map recorded in Book 15, pages 21 and 22, Miscellaneous Records of Los Angeles County, northeasterly and easterly to the westerly line of the Los Angeles City Shoe String Strip; and extending from the easterly line of said Shoe String Strip easterly to the westerly line of the Wilmington and Los Angeles Road; and extending from the easterly line of the Wilmington and Los Angeles Road, at or near the northwesterly corner of Tract No. 2642, as shown on map recorded in Book 32, pages 62 and 63 of Maps, records of said County, easterly to the westerly boundary of the City of Compton, be, and the same hereby is, changed and established as Los Angeles and Redondo Boulevard. Copied by Wilson August 8, 1924; compared by Leffler.

RH

422

THED ON INDEX MAP NO. 25 321 PLATTED ON ASSESSOR'S BOOK NO CONDER BY TO APON CROSS REFERENCED BYWITTICH 10-31-24

IN RE STRAWBERRY PARK AVENUE:) ROAD BOOK 28 - PAGE 213 July 1, 1924. ORDER ESTABLISHING NAME.

the state with the state of the state

On motion of Supervisor Wright, duly seconded and carried, IT IS ORDERED that the name of that certain public highway heretofere unnamed, known as, or called Strawberry Park Avenue, extending from Olive Avenue, at the northwesterly corner of Lot 2 of Griffin's Subdivision, as shown on map recorded in Book.5, page 110 of Maps, records of Los Angeles County, southerly to its southerly terminus, be, and the same hereby is established as STRAWBERRY PARK AVENUE. TRAVBERRY PARK AVENUE.

Copied by Wilson September 12, 1924; compared by Leffler.

PRATTED ON INDEX MAP NO. 26

PLATTED ON ASSESSOR'S BOOK NO.

CHECKED BY Topper CROSS REFERENCED BY WITTICH 10-31-24

IN RE LOS FLORES DRIVE: ROAD BOOK 28 - PAGE 214 ORDER ESTABLISHING NAME.)

ORDER ESTABLISHING NAME.) July 1, 1924. On motion of Supervisor Wright, duly seconded and carried, it is ordered that the name of that certain public memoway dedicated as Bonnie View Street on map of Johnson and Hay Tract, decloated as Bonnie view serves on map of common and may frace, recorded in Book 9, page 50 of Maps, records of Los Angeles County, and the name of that certain public highway heretofre, named, known as, or called, Marathan Road or Olive Street, extending from Marengo Avenue easterly to Lake Avenue, in Altadena, be and the same hereby are changed to and established as 108 FLORES DRIVE

CROSS REFERENCED BY

PLATTED ON INDEX MAP NO. 50

1.1 1 1 100

W G. A. Sommer, Nov. 24th 1924

PLATTED ON ASSESSOR'S DOOK NO.

196 BY Kimball-4-9-25.

Sec later Name-change at 1:13-260

IN RE CHANGE OF NAME OF) CENTER STREET TO WASH- (ROAD BOOK 28 - PAGE 214 INGTON BOULEVARD. July 1, 1924.

On motion of Supervisor Wright, duly seconded and carried, it is ordered that the name of that certain public highway dedicated as Center Street on map of Tract No. 6423 recorded in Book 77, page 21 of Maps, records of Los Angeles County, be and the same hereby is changed to and established BS WASHINGTON BOULEVARD.

Copied by Wilson Sept. 12, 1924; compared by Leffler.

.

TITED ON INDEX MAP NO. . .

BY See " ... ON ASSESSOR'S BOOK NO IIB

TRANS BEFERENDED BY WITTILM IC 3124 1.21

10 IN RE PALM AVENUE: ROAD BOOK 28 - PAGE 229 ORDER ESTABLISHING NAME.) July 7, 1924.

On motion of Supervisor Bean, duly seconded and carried, it is ordered that the name of that certain public highway at the Town of Gardena heretofore named, known as, or called Palm Avenue or Gladstone Street, extending from Lowell Street, westerly to its terminus in the westerly line of MoCoyes Addition as shown on map recorded in Book 19, page 4, Miscellan-cous Records of said County, be and the same hereby is changed to and established as Palm Avenue;

And it is also ordered that the name of that certain public highway at the Town of Gardena, heretlfore named, known as, or called Palm Avenue or Gladstone Street, extending from Connectiout Street, easterly to Normandie Avenue, be and the same hereby is changed to and established as <u>Palm Avenue</u>. Copied by Wilson Sept. 12, 1924; compared by Leffler.

PLATTED ON INDEX MAP NO. PRATE

A TTED ON ASSESSOR'S BOOK NO

D. BY JI NO - GROSS REFERENCED BY WITTICH 10-30-24

IN RE CHANGE OF NAME OF) ERIKSSON STREET TO MENDOCINO STREET.

ROAD BOOK 28 - PAGE 289

MENDOCINO STREET.) July 7, 1924. On motion of Supervisor Bean, duly seconded and carried, it is ordered that the name of that certain public highway heretofore named, known as, or called Eriksson Street between Lincoln Avenue and Olive Avenue in Altadena, as shown on map of Eriksson to Moud Tract, recorded in Book 54, page 44 of Maps, records of Los Angeles County, be and the same hereby is changed to and established as <u>MENDOCINO STREET</u>. Copied by Wilson Sept. 12, 1924; compared by Leffler.

and the second state of the second state of the second

PLATTED ON INDEX MAP NO. 30

Lear Le .

SYLL S. S. BOLLE, MARTEN M.

BY Breas serve and a start of the

TITO ON ASSESSOR'S BOOK NO. 98 BY 28 42 1 2 2 2 3

WE BY THERE OBOSS REFERENCED BY WAR AND AN AN AN

IN NE 157TH STREET:) / ROAD BOOK 28 - PAGE 234 ORDER ESTABLISHING NAME.) July 10 1924

On motion of Supervisor Wright, duly seconded and carried, it is ordered that the name of that certain unnamed road, lying northerly of andadjacent to Lots 1, 3, 4, 5 and 6 of the Abbott Tract, as shown on map recorded in Book 5, page 103 of Maps, records of Los Angeles County, be and the same hereby is established as 167TH STREET.

Copied by Wilson Sept. 12, 1924; compared by Leffler.

PLATTER ON INDEX MAP NO. 4 PLATET OF WORLDE ISCHIS BOOK NO. BY A American a Martin

ر معود معور ولي م الد

TAGAN A ASPENDED BY WORK AND A CONTRACT AND

IN RE SANTA ROSA AVENUE. ALTADENA: ORDER ESTABLISHING(NAME.

ROAD BOOK 28 - PAGE 234 July 10, 1934.

a tractor to

On motion of Supervisor Wright, duly seconded and carried, it is ordered that the name of that certain public highway in Altadena heretofore unnamed, known as, or called Santa Rosa Avenue, Santa Rosa Street, or Los Robles Avenue, extending from Piedmont Drive northeasterly and northerly of Athens Street, be and the same hereby is changed to and established as Santa Rosa Avenue.

Copied by Wilson Sept. 12, 1924; compared by Leffler.

.

PLATTED ON INDEX MAP NO.

PLATTED ON ASSESSER'S BOOK NO. BY ·

CH - LD SY CHOSS REFERENCED BY MILLION IN SOLARY

IN RE CHANGE OF NAME OF EMILITA AVENUE TO LEXINGTON (AVENUE.

-- ··

ROAD BOOK 28 - PAGE 298 July 24, 1924.

WY

On motion of Supervisor Eright, duly seconded and carried, it is ordered that the names of those certain public highways in west Hollywood heretofore known as or called Emilita Avenue, extending from Genesse Avenue easterly to Gardner Street and from Formosa Avenue easterly to the westerly boundary of the City of Los Angeles (La Brea Addition) be and the same hereby are changed to and established as <u>Lexington Evenue</u>. Copied by Wilson Sept. 12, 1924; compared by Leffler.

BY Mertine States <u>.</u> PLATTED ON INDEX MAP NO.

WATA REFERENCED BY WITTICH 10-30-24 CHA DE SV د الرامنتين وليمو

IN RE DENKER AVENUE:) ROAD BOOK 28 - PAGE 299 ORDER ESTABLISHING NAME. (July 24, 1924. On motion of Supervisor Wright, duly seconded and carried, it is ordered that the name of that certain public highway dedicated As Harvard Avenue on map of Sunnyside Heights, recorded in Book 8, page 38 of Maps, records of Los Angeles County, be and the same hereby is changed to and established as <u>DENKER AVENUE</u>. IT IS ALSO ORDERED that the name of that certain alley(30

feet wide) lying in a northerly and southerly direction and adjacent/to the westerly line of Tract No. 3002, as shown on map recorded in Book 31, page 39 of Maps, records of said County, be and the same hereby is changed to and established as <u>DENKER AVENUE</u>. Copied by Wilson Sept. 12, 1924; compared by Leffler.

WITH ON INDEX MAP NO. 1

IN ASTERSOR'S BOOM OF 318

BY hand rate of the

8Y .

" Wirnien Wester AND STREETERS FOR FOR

IN RE CHANGE OF NAMES OF ARBOR) VITAE STREET AND 93ND PLACE to (/ROAD BOOK 28 - page 299 92ND STREET, AND CHANGE OF NAME) July 24, 1924. OF 92ND STREET TO 91ST PLACE.

On motion of Supervisor Wright, duly seconded and carried, it is ordered that the name of Arbor Vitae Street as dedicated on map of Tract No. 6320, recorded in Book 69, pages 69 and 70 of Maps, records of Los Angeles County, and that the name of Ninety Second Place as dedicated on map of Tract No. 6440, Allety Second Flace as dedicated on map of Fract No. 0440, recorded in Book 67, page 69, et seq., of Maps, records of said County, be and the same hereby are changed to and established as <u>NINETY SECOND STREET</u>; and IT IS ALSO ORDERED that the name of Minety Second Street as dedicated on aforementioned map of Tract No. 6440 be and

the same hereby is changed to and established as Ninety First <u>Place.</u> Copied by Wilson Sept. 12, 1924; compared by Leffler.

2.1 BY Booth - 11-19-24 CLATTED ON INDEX MAP NO. THE ON ASSESSOR'S BOOK NO. BY

TO THE TREAST WAS ENTERED OF A MANY AND A SECTOR

1. **242** at 12.11

IN RE CHANGE OF NAMES OF FULTON) AVENUE TO SPAULDING AVENUE, AND (SPAULDING AVENUE TO STANLEY AVE.)

IN RE CHANGE OF NAMES OF FULTON) AVENUE TO SPAULDING AVENUE, AND (ROAD BOOK 28 - PAGE 335 SPAULDING AVENUE TO STANLEY AVE.) August 1, 1924. On motion of Supervisor Cogswell, duly seconded and carried it is ordered that the name of Fulton Avenue, as shown on map of MoNair Place, recorded in Book 22, page 40 of Maps, records of Los Angeles County, be and the same hereby is changed to and established as SPAULDING AVENUE: IT IS ALSO ORDERED that the name of Spaulding Avenue (formerly Stanley Avenue) as shown on above mentioned map. he and the same

Stanley Avenue) as shown on above mentioned map, be and the same hereby is changed to and re-established as <u>STANLEY AVENUE</u>. Copied by Wilson Sept. 13, 1934; compared by Leffler.

22 PLATTED ON INDEX MAP NO. BY in

1 D ON ASSESSOR'S BOOK NO. JH RY

2.65

192

IN RE CHANGE OF NAME OF DHESEBRO(ROAD BOOK 28 - PAGE 338 ROAD TO LEWIS ROAD.) August 1, 1924.

On motion of Supervisor Cogswell, duly seconded and carried, it is ordered that the name of that portion of Chesebro Road, as shown on County Surveyor's Map No. 8078 on file in the office of the Surveyor of Los Angeles County, extending from Ventura Boulevard northerly 3804 feet to the first angle point in said road, be and the same hereby is changed to and established as LEWIS ROAD.

Copied by Wilson Sept. 12, 1924; compared by Leffler.

V

PLATTED ON INDEX MAP NO.

13 15

1 D ON ASSESSOR'S BOOK NO. /7.

CARE ELEFERENCES BY WIT THEY AT STATE

BY

BY

IN RE STREETS SOUTHERLY) OF 59th STREET AND (EASTERLY OF CITY OF LOS) ANGELES: ORDER ESTABLISH ING NAMES.)

ROAD BOOK 29 - PACE 33 August 25th, 1924.

A.S. 1. A. .

On motion of Supervisor Wright, duly seconded and carried, it is ordered that the name of Fifty-Ninth Street, extending from Central Avenue easterly to Compton Avenue, be and the same hereby is changed to and established as Fifty-Eighth Place;

That the name of Van Ness Avenue, extending from Wilmington Avenue westerly to its terminus in North Alley, be and the same hereby is changed to and established as <u>Fifty-Eighth Place</u>; That the name of Sixtieth Street, extending from Central Avenue easterly to Compton Avenue, and from Compton Avenue to

Avenue easterly to Compton Avenue, and from Compton Avenue to Miramonte Boulevard, be, and the same hereby is changed to and established as <u>Fifty-Eighth Drive</u>;

That the name of Sixty-First Street, extending from Central Avenue, easterly to Compton Avenue, and from Converse Avenue easterly to the Pacific Electric Railway Company's Right-of -Way, A the same hereby is changed to and established as Fifty-Ninth Street;

That the name of Sixty-First Place, extending from Central Avenue easterly to Compton Avenue, be, and the same hereby is changed to and established as Fifty-Ninth Place; That the name of that certain public highway heretofore

That the name of that certain public highway heretofore known as or called Hagan Avenue or Hogan Avenue, extending from Compton Avenue easterly to Wilmington Avenue, be, and the same thereby is changed to and established as Sixtieth Street; *

A 317 Central Avenue easterly to Compton Avenue, be, and the same hereby is changed to and established as Sixtieth Street;

That the name of Sixty-Third Street, extending from Central Age: Avenue, easterly to Compton Avenue, and from Converse Avenue easterly to Wilmington Avenue, be, and the same hereby is changed to and established as Sixty-First Street; -That the name of Sixty-Fourth Street extending from

Contral Avenue easterly to Compton Avenue and from Compton Avenue easterly to Wilmington Avenue, be and the same hereby is changed to and established as Sixty-Second Street; That the name of Sixty-Fifth Street, extending from Converse

That the name of Sixty-Fifth Street, extending from Converse Avenue easterly to Wilmington Avenue, be, and the same hereby is changed to and established as <u>Sixth-Third Street</u>;

.1

.11

A-317

NC That the name of Merrill Avenue, extending from Compton Avenue easterly to Hooper Avenue, be and the same hereby is changed to and established as <u>Sixty-Third Street</u>; That the name of that certain alley running easterly and

That the name of that cortain sity seventh Street, and westerly between Merrill Avenue and Sixty-Seventh Street, and Avenue easterly to Compton Avenue, be, and the same hereby is changed to and established as Merrill Avenue

That the name of Sixty-Seventh Street, extending from Central Avenue easterly to Compton Avenue and from South Avenue easterly to Alameda Street, be, and the same hereby is changed to with an established as <u>Sixty-Fourth Street</u>; with the name of Rexford Place, extending from Converse Avenue easterly to South Avenue, be, and the same hereby is the changed to and established as <u>Sixty-Fourth Street</u>.

That the name of Sixty-Fighth Street, extending from Central Avenue easterly to Compton Avenue, and from Converse Avenue easterly to Alameda Street, be, and the same hereby is changed to and established as Sixty-Fifth Street; 1 41

That the name of Sixty-Ninth Street, extending from Central Avenue, easterly to Converse Avenue, and from South Avenue easterly to Wilmington Avenue, be, and the same hereby is changed to and established as Sixty-Sixth Street;

- That the name of Emeraço Flace, extending from Converse Avenue easterly to South Avenue, be, and the same hereby is changed $_{A,M^2}$ to and established as Sixty-Sixth Street;" That the name of Seventieth Street extending from Central

A 317 Avenue easterly to Compton Avenue, from South Avenue easterly to Wilmington Avenue, and from Wilmington Avenue easterly to A . 14 1 447 Wilson Avenue, be, and the same hereby is changed to and established as Sixty-Seventh Street; " That the name of that certain unnamed street lying southerly

of and adjacent to E. B. Grandin's Subdivision as shown on map A-141 recorded in Book 29, page 87, Miscellaneous Records of Los Angeles County, be, and the same hereby is established as Sixty-Seventh Street;

That the name of Myrick Place, extending from Converse Avenue easterly to South Avenue, be and the same hereby is changed to 1, A-317 and established as Sixty-Seventh Street; -That the name of Seventy-First Street, extending from Central 4347

Avenue catterly to Compton Avenue, be, and the same hereby is changed to and established as Sixty-Eighth Street; That the news of Sente Maria Avenue, Extending from Compton Avenue catterly to Compton Avenue, be, and the same hereby is shanged to and established as Sixty-Eighth Street; A-427

That the name of Santa Maria Avenue, extending from Compton Avenue casterly to its terminus in the easterly line of Florencita 4.44 Park, as shown on map recorded in Book 6, page 138 of Maps, records A-347 of Los Angeles County, be, and the same hereby is changed to and

established as Sixty-Eighth Street;" That the name of Seventy-First Place, extending from Central Avenue easterly to its terminus in the easterly line of Tract No. 5450 as shown on map recorded in Book 59, pages 94 and 95 of Maps. records of Los Angeles County, be, and the same hereby is changed to and established as Sixty-Ninth Street; That the name of Orchard Flace, extending from Compton Avenue westerly to its terminus in the westerly line of Tract No.

2077 as shown on maprecordediin Book 22, page 80 of Maps, records of Los Angeles County, be, and the same hereby is changed to and

े. इ

D-13

A ...

2 4

3

established as Sixty-Ninth Street;	
That the name of Anita Place,	extending from Converse Avenue
easterly to Wilson Avenue, be, and	the same hereby is changed to
and patchlichad as Sixty-Ninth Sta	

That the name of Seventy-Second Street, extending from Central Avenue easterly to Compton Avenue, be, and the same hereby is changed

Avenue easterly to Compton Avenue, be, and the same hereby is changed to and established as Seventieth Street; " That the name of Santa Rosa Flace, extending from Compton Avenue easterly to Wilson Avenue, be, and the same hereby is changed to and established as Seventieth Street; " That the name of Seventy-Third Street, extending from Central Avenue easterly to Compton Avenue, be, and the same hereby is changed to and established as Seventy-First Street; That the name of San Rafael Flace, extending from Converse Avenue easterly to Wilson Avenue, be, and the same hereby is changed to and established as Seventy-First Street;

Avenue easterly to Wilson Avenue, be, and the same hereby is changed to and established as <u>Seventy-First Street</u>; That the name of Kennebed Street; to and established as <u>Seventy-Fourth Street</u>; That the name of <u>Seventy-Fourth Street</u>; That the name of <u>Seventy-Fourth Street</u>; to and established as <u>Seventy-Fourth Street</u>; that the name of <u>Seventy-Fourth Street</u>; the same hereby is changed to and established as <u>Seventy-Fourth Street</u>; the name of <u>Seventy-Fourth Street</u>; the same hereby is changed in the same hereby is changed in the same below by the sevent hereby is changed in the same below by the same hereby is changed in the same below by the same hereby is changed in the same below by the same hereby is changed in the same hereby is changed in the same hereby is changed in the same below by the same hereby is changed in the

Avenue easterly to Crocket Boulevard, be, and the same hereby is changed to and established as Seventy-Fifth Street; That the name of Hudson Street, extending from Bell Avenue easterly to Crocket Boulevard, and from Crocket Boulevard easterly if to Alameda Street, be, and the same hereby is changed to and established as Seventy-Sixth Street; That the name of Seventy-Sixth Street, extending from Compton

Avenue easterly to Miramonte Boulevard, be, and the same hereby is changed to and established as Seventy-Sixth Place; That the name of that certain public highway heretofore known

as or called Indiana Avenue or Seventy-Sixth Street, extending from Lou Dillon Avenue westerly to its terminus in the westerly line of Walnut Lawn, as shown on map recorded in Book 9, page 39 of Maps, records of Los Angeles County, be, and the same hereby 13 changed to and established as Seventy-Sixth Place;

That the name of Seventy-Eighth Street, extending from Compton Avenue easterly to Miramonte Boulevard, be, and the same hereby is changed to and established as <u>Seventy-Seventh</u> Place. Copied by Wilson September 24, 1924; compared by Leffler.

W. M. Colo Dec. + 12 Store and the balance of a second .../ and Alexandra Andrew Alexandra N. THE UNIX ASSESSORMANNAN 一、谷口しら、谷垣F鹿鉄道下(18)に、「「おりでア)では、 ついば、 なば、 い

IN RE CASA GRANDE STREET, COOLEY PLACE AND DUDLEY STREET: ORDERS ESTABLISH-) ING NAMES.

ROAD BOOK 29 - PAGE 10 August 25, 1924.

On motion of Supervisor Wright, duly seconded and carried, it is ordered that the name of Whitefield Road extending from Paladora Avenue to Martelo Avenue, located near the northeasterly corner of the City of Pasadana, be, and the same hereby is changed to and established as Cada Grande Street;

That the name of Casa Grande Road extending from Santa Anita Avenue to Rose Avenue, be and the same hereby is changed to and established as Cooley Place;

That the name of Casa Grande Street, extending from the

See lifer change in D:13-196

easterly boundary of the City of Pasadena to the easterly line 1.5 of Tract No. 5814 as shown on map recorded in Book 66, pages 6 & V. of Maps, records of Los Angeles County, be and the same hereby is changed to and established as Dudley Street. Copied by Wilson Sept. 24, 1924; compared by Leffler. · march and the 3. 1. 1. **1**. 1. 194 THE REAL ADDRESSORD OF UK SHE 615 1 CHOSS BEFERENDLID ST WITTIER TO SOUTH IN RE CHANGE OF NAME OF) K ROAD BOOK 29 - PAGE 10 MAIN STREET TO FRONT August 25, 1924. STREET. On motion of Supervisor Wright, duly seconded and cerried, it is ordered that the name of Main Street (formerly Front Street), in the Town of Norwalk, extending from the westerly line of Tract No. 5348, Sheet No. 2, as shown on map recorded in Book 74, page 58 of Maps, records of Los Angeles County, southeasterly to an angle point in said street, 680 feet more or less from the center line of 4th Street in said Town of Norwalk, be and the same hereby is changed to and reestablished as Front Street. Copied by Wilson Sept. 24, 1924; compared by Leffler. TO ON INSEX MAP NO.33 TY Forwood 11-15-24. 1477 BY Search 1 POLY TO ON ASSESSOR'S GOOK ROLE CROSS REFERENCED ONWITTION 11-5-24 1 1 5 1 5 68 11 / 1. IN RE CHANGE OF NAME OF BRIDGE STREET TO MEDFORD) ROAD BOOK 28 - PAGE 382 STREET, ROAD DISTRICT August 11, 1924. NO. 5. ON MOTION of Supervisor Cogswell, duly seconded and carried, it is hereby ordered that the name of Bridge Street, carried, it is hereby ordered that the name of Bridge Street, extending from the southerly boundary of the City of Los Angeles () and the wasterly line of Indiana Avenue, as shown on map of [] Tract No. 6333, recorded in Book 71, pages 11 to 14 of Maps, [] records of Los Angeles County, southeasterly and southerly to [] its terminus at Ramona Boulevard, as shown on map of Tract No. 6480, Sheet 3, recorded in Book 79, page 32 of Maps, records of [] said County, be and the same hereby is changed to and established [] as <u>MEDFORD STREET</u>. Confid by Wilscop Sept 25, 1924; compared by Leffler. Copied by Wilson Sept. 25, 1924; compared by Leffler. Booth - 11-25-24 GED ON BIDEX MAP NO. ME CIED ON ASSESSOR'S BOOK NO. 9**Y** CAS MED BY THE ALL CROSS REFERENCED BY MATTICH 11-5-24 IN RE CHANGE OF NAME OF ROAD BOOK 28 - PAGE 495 ERIE STREET TO WOODBURY ROAD August 19, 1924. On motion of Supervisor Wright, duly seconded and carried, it is ordered that the name of Erie Street, as shown on map of D-12-

Fasadena Highland Tract recorded in Book 24, page 99, Miscellaneous Records of Los Angeles County, be and the same hereby is changed to and established as <u>Woodbury Road</u>; That the name of Erie Street (formerly Atchison Street)

extending from Mar Vista Avenue at the southwesterly corner of Block 15, abovementioned Pasadena Highland Tract, easterly to Holliston Avenue, at the southeasterly corner of Block 16, soid tract, be, and the same hereby is changed to and established as Moodbury Road; That the name of Erie Street as shown on map of Tract

No. 1345, recorded in Book 18, pages 134 and 135 of Maps, records of said County, be, and the same hereby is changed to and established as <u>Woodbury Road</u>; and That the name of Erie Street, as shown on map of Tract No. 4256, recorded in Book 48, page 56 of Maps, records of said county, be, and the same hereby is changed to and established as <u>Woodbury Road</u>; Conjed by Wilson Sent. 25, 1924; compared by Leffler.

Copied by Wilson Sept. 25, 1924; compared by Leffler.

THED ON INDEX MAP NO.

FLATE TO ON ASSESSOR'S BOOK NO.55

LHECKED BY

CROSS REFERENCED BY W / MAL

BY the American to the 25

IN RE CHANGE OF NAME OF)

SANTA CLARA AVENUE TO (ROAD BOOK 28 - PAGE 388 EL MOLINO AVENUE.) August 18, 1924. On motion of Supervisor Wright, duly seconded and carried, it is ordered that the name of Santa Clara Avenue, extending from Woodbury Roadto Altadena Avenue (formerly Piedmont Drive) as shown on map 1 Altadena, recorded in Book 16, pages 45 and 46, Miscellaneous Records of Los Angeles County, be and the same is hereby changed to and established as El Molino Avenue.

Copied by Wilson Sept. 25, 1924; compared by Leffler.

PLATED ON INDEX MAP NO. 50 BYL CLE ROUT!

1 BY 10 45 115 1925 PLATTED ON ASSESSOR'S BOOK NO.

CHECKED WY CROSS REFERENCED BY ALL MED AND STAR

IN RE CHANGE OF NAME OF BROOKLYN STREET TO MORADA (ROAD BOOK 28 - PAGE 388

PLACE.) August 18, 1924. On motion of Supervisor Wright, duly seconded and carried, it is ordered that the name of Brocklyn Street, in Altadena, extending from Mar Vista Avenue, casterly to Hill Avenue, and from Sinaloa Avenue to Allen Avenue, be and the same is hereby changed to and established as <u>Morada Place</u>. Copied by Wilson September 25, 1924; compared by Leffler.

PLATTED ON INDEX MAP NO. 50

CHECKED BY

BY S. K. Sorn Ly, AVY 225 24

58

CHOSS REFERENCED BY WIN TICH 11-5-22

IN RE INGLEWOOD BOULEVARD,) CULVER DRIVE AND MESMER (AVENUE. ORDERS ESTABLISH-ING NAMES.

ROAD BOOK 29 - PACE 124 Sept. 18, 1924.

On motion of Supervisor Cogewell, duly seconded and carried, it is ordered that the name of that certain public highway heretofore unnamed, known as, or called Inglewood Avenue (formerly known as, or called Compton and Santa Monica Road), extending from the southerly line of Washington Bouleward (formerly known as Washington Street) as shown on map of Tract No. 1971, Sheet 1, recorded in Book 22, page 185 of Maps, records of Los Angeles County, southeasterly to the southwesterly prolongation of the southeasterly line of abovementioned Inglewood Avenue [from the northeast) as shown on County Surveyor's Map No. 6795, on file in the office of the Surveyor of Los Angeles County, be and the same is hereby changed to and established as INGLEWOOD BOULEVARD. Control County Sur-

That the name of Port Road extendingfrom the abovementioned southwesterly prolongation of the southeasterly line of <u>constant</u> inglewood Avenue (from the northeast) southeasterly to the <u>constant</u> northwesterly line of Port Road (from the southwest), be and the same is hereby changed to and established as Inglewood Bouleward.

same is hereby changed to and established as <u>Inglewood Boulevard</u>. That thename of abovementioned Inglewood Avenue extending from the northeasterly line of said Inglewood Avenue (from the northwest) northeasterly to the northwesterly prolongation of the southwesterly line of said Inglewood Avenue (from the southeast) be, and the same is hereby changed to and established as <u>CULVER DRIVE</u>. C 5.6795; C.5.7174-2

And that the name of abovementioned Inglewood Avenue extending from the northwesterly line of said Inglewood Avenue (from the southwest) southeasterly to the northerly line of Flaya Street near the northwest corner of Tract No. 2859, as shown on map recorded in Book 28, page 83 of Maps, records f Los Angeles County, be and the same is hereby changed and established as <u>MESMER AVENUE</u>. C.S 7/74-2/66 - 795 Copied by Wilson Dec. 10, 1924; compared by Leffler.

PLATTED ON INDEX MAP NO. 23

BY Root And

OHEORED BY TATASA OF OS REFERENCED BY MARKED STATES

IN RE OHANGE OF NAME) OF FINLAYSON STREET (TO HOLLENBECK STREET.)

ROAD BOOX 29 - PAGE 117 Sept. 15, 1924.

BY

BY States 2 1

D - 13

On motion of Supervisor Cogswell, it is ordered that the name of Finlayson Street, as shown on map of Crapo Tract, recorded in Book 7, page 81 of Maps, records of Los Angeles Co., be and the same hereby is changed to and established as <u>Hollenbeck Street</u>.

Copied by Wilson December 11, 1924; compared by Leffler.

ATTED ON INDEX MAP NO.

ALTITED ON ASSESSOR'S BOOK NO.

WAY THE CEOSS REFERENCED TO ME TICH . 9-25

IN RE CHANGE OF NAME OF) HANCOCK AVENUE TO BEACH(AVENUE.

ROAD BOOK 29 - PAGE 345 November 3, 1924.

On Motion of Supervisor Cogswell, duly seconded and carried, it is ordered that the name of Hancock Avenue, as shown on map of Tract No. 4688 recorded in Book 94, pages 37 & 38 of Maps, records of Los Angeles County, be and the same is hereby changed to and established as <u>BEACH AVENUE</u>. Copied by Wilson Dec. 11, 1924; compared by Leffler.

NOEX MAP NO. . . ¥0¥

- ABSESSOR'S BOOK NO.35

GROSS REFERENCES SUMMER AS A STAR

87 .

IN RE CHANGE OF NAME OF IN HE CHARGE OF MARE OF HAGAN AVENUE, HOGAN (AVENUE, HOGAN STREET, OF) 63nd STREET to SIXTIETH (STREET.

ROAD BOOK 29 - PAGE 364 November 10,1924.

On motion of Supervisor Cogswell, duly seconded and carried, it is ordered that the name of that certain public highway heretofore known as or called Hagan Avenue, Hogan Avenue, Hogan Street, or 62nd Street, extending from Compton Avenue easterly to Wilmington Avenue, be and the same hereby is changed to and established as <u>Sixtieth Street</u>. Copied by Wilson Dec. 11, 1924; compared by Leffler.

PLATTED ON INDEX MAP NO.

LATICO ON ASSESSOR'S BOOK NO

BY L.Cole June 16, 1910

CHECKED BY

CROSS BLEERENCED BY WITTICH I IC IN

W. BY CAR, DUR 25

IN RE CHANGE OF NAME OF) MINNEAPOLIS AVENUE TO (SEVENTY THIRD STREET.) ROAD BOCK 29 - PAGE 364 November 29, 1934.

On motion of Supervisor Cogswell, duly seconded and carried, it is ordered that the name of Minneapolis Avenue, as shown on map of Tract No. 5212, recorded in Book 58, page 94 of Maps, records of Los Angeles County, be and the same hereby is changed to and established as <u>Seventy Third Street</u>. Copied by Wilson December 11, 1924; compared by Leffler.

ATTED ON INDEX MAP NO. 6 6

BY L. Cole Some 16,1915.

ALATTED ON ASSESSOR'S BOOK NO. 744 BY A SHORT AND

and the second second

CHELOKED BY

CROSS REFERENCED BYDATION / 10 200

IN RE CHANGE OF NAME OF) HUDSON STREET, SEVENTY- (FIFTH STREET OR SEVENTY-) SIXTH STREET to SEVENTY-(SIXTH STREET.)

.

ROAD BOOK 29 - PAGE 364 November 10, 1924.

 $\frac{1}{2}$

On motion of Supervisor Cogswell, duly seconded and carried, it is ordered that the name of that certain public highway heretofore known as or called Hudson Street, Seventy-fifth Street or Seventy-sixth Street, extending from Bell Avenue easterly to Crocket Boulevard, and from Crocket Boulevard east-erly to Alameda Street, be and the same is hereby changed to and established as <u>Seventy-sixth</u> <u>Street</u>. Copied by Wilson December 11, 1924; compared by Leffler.

PLATTED ON INDEX MAP NO. 17 TY. PLUTICO ON ASSERSOR'S BOOK NO. 8Y CROSS REFERENCED BY MUTTICH 1 10 2.4

Cł.⊂...⊆Ú BY

IN RE CHANGE OF NAME OF) JOSEPHINE PLACE TO ST. ROAD BOOK 39 - PAGE 380 November 17,1924. REGIS PLACE.

On motion of Supervisor Cogswell, duly seconded and car-ried, it is ordered that the nameof Josephine Place, as shown on map of Hillorest Tract, recorded in Book 9, page 62 of Maps, records of Los Angeles County, be and the same hereby is chang-ed to and established as <u>ST. RIGIS PLACE</u>. Copied by Wilson December 11, 1924; compared by Leffler.

رد العور در د د اله

THER ON INDEX MAP NO.

.e ¥ _ · · ·

.1

BY A F. CORD BOOK NO. 12

OBOTS REFERENCED BY MITTICH 1-10-24

87Y

IN RE CHANGE OF NAME OF) WALNUT DRIVE TO SEPULVEDA(BOULEVARD.)

1. 1. -

1. .

IN RE CHANGE OF NAME OF) WALNUT DRIVE TO SEPULVEDA(BOULEVARD. On motion of Supervisor Cogswell, duly seconded and car-ried, it is ordered that that certain public highway heretofore unnamed, known as, or called Walnut Drive, extending from the northerly line of Lot 20 of the Partition of Pedro Talamantes 120.71 Acre Tract, as shown on map filed in Case No. 7078, of the Superior Court of the State of California in and for the County of Los Angeles. southeasterly to its southeasterly terms County of Los Angeles, southeasterly to its southeasterly term-inus in the northwesterly line of the Flood Control Channel of Ballona Creek, be, and the same hereby is, changed to and established as <u>Sepulveda Boulevard</u>. Copied by Wilson Jan. 2, 1925; compared by Leffler.

21 ... PLATTED ON INDEX MAP NO. 23 -- --BY Street Contract BY PLATTED ON ASSESSOR'S BOOK NO. . 4

CRECKLD BY THE CROSS REFERENCED BYWETTON 1-10-25 -----

This list obtained at office of City Clerk of Santa Monica Sept. 21/08 who said ordinance numbers were not available but promised to furnish them later. - SANTA MONICA -

Ord.	Old Name	New Name
66	Ashland St.	Ashland Ave. A 96 D
96 S, 230	Abbie St. also S. 4th St.	Fourth St. A 96 C - D
51	Ballona Ave.	Marine St. A 96 D
30, 396 S	California St. also S. 6th St.	Sixth St. A 96 C - D
	City Alley	Speedway A 96 D
9] S	Front St.	Fremont Ave. A96B A 97 A & B
12, 396 S	Grant Ave. also S. 14th St.	Fourteenth St. A 97 Bl
	Garfield Ave. also S. 16th St.	Sixteenth St. A 97 Bl
88	India St.	Raymond Ave. A 96 D
s	Irwin Ave.	Virginia Ave. A 97 A
	Joy St.	Ashland Ave. A 96 D
6 S, 252	Jones St. also S. 5th St.	Fifth St. A 96 C & D
S	Broad St.	Hollister Ave.
· : : :	L. St. (no such st.)	Pier Ave. A 962 ?
0, 230	Lucas Ave. also S. 2nd St.	Main St. A 96 C - D
2,396 S	-Lincoln Ave. also S. 13th St.	Euclid St. A 97 B 96 A & B
5 5	Ninth St. also S. 11th St.	Eleventh St. A 97 Bl
	Mills St.	Bentley Court A 96 D
S	Olive Ave.	Kansas Ave. A 97 A
), 396 s	Promenade Ave.	Ocean Aye. A 96 C only
	Railyoad Ave.	Colorado Ave.A96A; 97 A ¹ & B ²
396 S	Sheridan Ave. also S. 11th St.	Eleventh St. A ov pl
	Santa Monica Ave or St. also S. 3rd St.	Third St. A 96 S
	Surf St.	Mills St. A 96 D
S	So. Ocean Ave.	Ocean Ave. / A 96 C. D.
	Santa Monica & Compton Rd. also S. 8th St.	Eighth St. A 96 C & D 97 B ¹
s E	Towner Ave.	Delaware Ave. A 97 A 96 B
ע	Thirteenth St.	Euclid Ave.? A 96B A 97 B1
	H111 St.	Strand St. A 96 C
6	Ash St.	Ashland Ave.
5 - 1	Sherman Ave.	Seventeenth Strat 97 Bl

Contraction of

					201
	·/ ·		Location		
	From	W. side 8th St.	to Ocean front	on the W.	
	11	N. "Fremont	Ave. to S. side	City Limits	
		E. " Hatch St	. to Ocean from	nt on the W.	· · ·
	<u>,</u> п [.] .	Lot 43 Wave Crest	Tr. on the N.	to Central Ave. on	the S.
	, n	S. City Limits to	Hollister Ave.		
		E. side of 7th to	Ocean Front &	Front W side of 8t	h St. to Stewart Place
				St. on the S. side.	1
		in the second	" " (?) "	" " " " (t	o Walnut possibly)
	• •	L.A.P.R.R. R/W to	Ocean Front &	from W. side of 4t	h St. to E. side 8th
	• • •	W. side of 20th S	St. to Stewart H	Place on the E.	
	. 11	E. " (Sth St	. to Ocean from	nt.	
()	**	N. Bay St. to S. City Limits bet.	Hill St. & N. S Blks A and B Va	Side Marine St. to awter Marine St. Tr	20 ^{ft.} alley S. side act.
	"	E. side of Main S	St. to Ocean Fro	ont.	•
	19	N. "Fremon	nt Ave. to S. Ci	Lty Limits.	
		N. side of Montan			
	11	N. " Tremont	Ave. to S. eid	le Marine St.	
	11	S. "Det 18-19 B	31k A Ocean Parl	Terrace Tr. to N.	side Marine St.
	11		Stewart Place		
	. 11			to S. side of Holli	ster Ave.
		Cambriting St. on			
·	17	N. SHIC MAN	re. to S. Line I	31k. 31 E. Santa Mo	onica.
		S. CHERRICOLLIE TO			4
					Lake St. on the W.
	11	·		r Ocean View Tr.' 3	
	. 11				s property to Hollie ter Ave.
	H	N. side BremontAv	ve, to City Lim	Its on the South.	
	11	W. side of 14th S	St. to Stewart 1	Place on the E.	
	Ħ	N. Montar	na Ave. to S. si	ide of Cherry St.	:
	Bet	ween weeksth (1	In Ocean Spray 1	Fract) Now Ashland	Ave.
		"	Highland		
	See	D:10 00 0rd 82			
			n a stander an anderstander af		13
147 15 16			and south the		

200 (contd)

「「私のないない」をいうです。

- SANTA MONTGA -

Ord.	Old Name	New Name	
82 5	Logan Ave.	Eighteenth St. A 97 Bl	(
123 S	Cherry St.	Ashland Ave. A 97 Bl	
330 S	Oregon Ave.	Sonta Monica Blvd. A 96 B	
35	Ocean Ave.	Bicknell Ave.	
4 25 S	Nevada Ave.	Wilshire Blvd. A96 A & B;97 A	

(contd) 201

Location

See D: 18-159 Ord 82 S

Retween 8th & 14th

Between Promenade Ave. (now Ocean Ave) and Abbie St. (now 4th St.)

D 13

11

ate & O	rd.	Old Name	New Name	
dopted /16/13	396 S	South Ocean Ave.	To Ocean Ave.	
· 11	11	South Third St.	Third St.	
**	11 11	South Fourth St.	Fourth St.	
17 12	**	South Fifth St.	Fifth St. Sixth St.	
**	11	South Sixth St. South Seventh St.	Seventh St.	
	11	South Eighth St.	Eighth St.	•
11	11	South Ninth St.	Ninth St.	
19	11	South Tenth St.	Tenth 'St.	
**	11	South EleventhSt.	Eleventh St.	
11	11	South Twelfth St.	Twelfth St.	•
17 11	19 17	South Thirteenth St.	Euclid St. Fourteenth St.	. 🥔
11	11	South Fourteenth St. South Fifteenth St.	Fifteenth St.	2
11	11	South Sixteenth St.	Sixteenth St.	•
	11	South Seventeenth St.	Seventeenth St	`
11	11	South Eighteenth St.	Eighteenth St.	
17	11	South Nineteenth St.	Nineteenth St.	
11	**	South Twentieth St.	Twentieth St.	
11	11	South Twenty-First St.	Twenty-First S	
11	97 17	South Twenty-Second St	• Twenty-Second	
· ••		South Twenty-Third St.	Twenty-Third S er Changed to Alley	
8/7/11	191 S	AlleyFrom Marine To Pi "Pier Ki	nney "	"B")Alleys'
	11		land Ave. "	"C")are par-
/	Ħ		mond "	
· ·			.11 "	"E") with the
1	11		rf "	"F")Beach
; 2	11		and	"G") NW1y.
2/26/12	232 S	"Between Marine & Pi		Place) These
	11	rier of Alun	ley Vilueà)Places
	tt	"" Kinney & As "" Ashland & R		
9. 1 1	11	" " Raymond & H)North-
54 27 27	r t t	" " H111 & Surf		",)1y.
	17	" " Surf & Gran		n') = 3 = 1
· · ·		1915-1916	,	_
		· •		
e gen Fe				`
		.*		
ţ				•
				,
				•
		•		
•				
				-

ĸ,

We la

151.0

Obtained at office of City

- OCEAN PARK -

Millin Milling Milling

Date % Ord. Old Name		New Name	
12/18/07 155-1". Srr D. 33 37 Rafael St. Sht 23	3(A 138 e	Prooks Ave.	
10/23/05 74 Abbie St. See 0143-46	(Fourth St.	:
6/15/05 36) See 2163-15 10/23/05 75) Sec 2134-25	A 137	Lake Ave.	
2/19/06 84 Dec 2163 -26	((A 137 (Venice Ave.	
27/06 110 Sht. 23	(A 138 a ((Ocean Front Walk	
2/19/06) 64) (New Streets) See Distance	((A 137	Rialto Ave.	
) (New Streets) See 249946 2/19/06)	(A 137 (Short LineAye.	
lerk could not ind Ord. No. Santa Monica St.	(((A 138 a	Third St.	
1911 1912 1913 1915			
1916			
		,	
			, ,
			,
3			•
-			

204

Manna and and a state of the st

The second s

Clerk of Ocean Park, Sep. 12, 1908.

ſ

Location

From E side Electric Ave. to N. side Ballona Ave.
" N. " Rosemont " " E. " Electric Ave.
Lake St. or Lake Ave. Taltec Place, Ballona & So. Santa Monica Rd., Camino) Real, Washington St., or Washington Rd. and all streets which are exten-) sions of either or any of the above.)
Lot 12 and 20 ft. off W. side Lot 23 Blk 23 Venice of America Tr.
Com N. Wly Bdy line of Ocean Park. End N. W'ly B'd'y line of Zephyr Ave
Except when intersected by Public Sts.
Lot 22 and 20 ft. off W. side Lot 23 Blk 23 Venice of America IV.
Lot 1 Blk 23 Venice of America Tr. E'ly portion Lot 17 Blk. C.
Ralph Rogers Sub. of Blk V of Ocean Park Villa Tr. No. 2
From City B'dy on N. to E. Lena St. on the South.

250 Date and	PASADENA CITY Old Name	New Name
Ordinance No.	Arlington Court Sht.7 A 54 A 54	Arlington Drive
413/1899 Oct 10	Arroyo View Drive Sht.7 A 52 A52	
534/1903 Nov 3	Adella Ave Sht.7 A 50 A 50	(Worcester Ave See p.257
636/1905 Nov 28		(for copy of Ord. 636
759/1907 Apr 2	Alpine Ave (Vacated 107-170)	Holliston Ave.
759/1907 Apr 2	Arroyo Ave Sht 7 A 52 A 52 A 522)	Hayden Drive
759/1907 Apr 2	Arroyo Vista Drive Sht 7 A 522)	Del Rosa Drive
759/07 Apr 2	Arroyo Drive Sht 7 A 52 A 52	Linda Vista Ave.
534/03 Nov 3	Benefit Court Sht 7 A 50 A 50	-
579/05 Feb 21	(new name) Brainard Alley - Alley running E	·
679/05 Feb 2 1	Braley Court-new name-Court runn Ball Alley-new name-Alley Stof M	
579/05 Feb 21		ary St running E and W
759/07 Apr 2	Ballona Ave Sht 7 A 52 A 52	Lester Ave.
759/07 Apr 2	Belvedere Drive Sht 7 A55 A55	Elliott Drive
410/99 July 11	Concord Court Sht 7 A 53 A 53	Green St.
1/01 Aug 7	Colorado Court Sht 7 A52 A 52	Colorado St.
451/01 Aug 7	Colorado Court Sht 7 A 52 A 52	North Grand Ave.
641/05 Dec 9	County Road No 2 Sht 7 A 50-57	Sunset Ave.
13/99 Oct 10	Central St. Sht 7 A 54 A 54	Ritzman St.
79/05 Feb 21	Carr Alley-new name-Sht OK A 52	A 52 Alley running S from
		· · · · ·
9/ 05 Feb 21	Chrishansen Alley Sht OK A 52 A	52 Alley running E from
/05 Feb 21	Exchange Alley-new name-Sht OK A	53 A 53 Alley running E
	99 - 199 - 199 - 199 - 199 - 199 - 199 - 199 - 199 - 199 - 199 - 199 - 199 - 199 - 199 - 199 - 199 - 199 - 199	1
02/02 July 17	Evanston Place Sht OK. A 53 A 53	St. extending from Marengo
759/07 Apr 2	Ellis Ave Sht 7 A55 A55856 A56	Michigan Ave.
59/07 Apr 2	Elm St. Sht 7 A 55 A 55	Hiatt St.
759/07 Apr 2	Electric Drive-new name-Sht 7 A	53 A 53 Alley from N line
847/ 06 Jan 2	Florence St.Sht 7 A 53 A 53	Bellevue Drive
79/05 Feb 21	Frost Alley-new name-Sht 7 A 53	A 53 Alley running N and
		-
759/07 Apr 2	Fair Oaks Drive-new name-Sht 7 A	58 A58 Alley in John Allin
429/1900 May 22	Grace Ave Sht. 7 A 54 A 54	Avoca Ave.
5 59/06 Jan 16	Glendale St. Sht 7 A 53 A 53	Center St.
13	i se in a statistic service	
	and the state of the second second second	

mmmmm

from N line of Walnut St. to S. line Park St. from Mountain Ave to N line R Williams replat from Nly line of Hayden drive to Sly line of Summit Ave from Wly line of Orange Grove Ave to Wly line of Grand Ave from Wly line Orange Grove Ave to W City line

and Broadway and being situate between Colorado St. and Union St. and situate 180 ft. N. of Raymond Ave. being situate S. of lots 2-5 % 6 of Mosher Tr. from Sly line of Sunset Ave to Nly line Lester Ave. from F. line ET Molino Ave to W. line Oak Knoll Ave.

Running from Orange Grove Ave W. to Colorado (extended and running north from Colorado Court to Reservoir Terrace and (all that known as Reservoir Terrace. from Mountain St. to Dakota St.

Union St. and situate 107.6 ft E of Pasadena Ave; also alley running N from Union St. and being 1st Alley E of Pasadena Ave. Pasadena Ave and situate 110 ft N. of Colorado St. from E line of Fair Oaks Ave to 90 ft E of E line of Raymond Ave being 1st alley N of & to Colorado St.

Ave on E to Broadway on W and being N of Temple St and S of Glendale St. from N line Colorado St to S line of Washington St.

(In Wast Side Tract & W M Hiatt's & Colorado St Tr from Meredith Ave to E (City line. Holly St to S line Pacific Alley bet Fair Oaks & Raymond Aves.

from Marengo Ave to Euclid Ave.

3 between Union St and Colorado St and being situate between Marengo Ave and Broadway.

Tract 12/62 Misc Records from E line Morton Ave to W line Fair Oaks Ave.

from Fair Oaks Ave to Marengo Boulevard.

252 Date and Ordinance Mo.	Old Name	New Name
679/05 Feb 21	Hayes Alley-new name- A 53 Alley ru	nning E and W S of Holly
(579/05 Feb 21	Hopkins Alley-new name- A 53 Alley	running W from Raymond
(579/05 Fab 21	Herr Alley-new name-4522 Alley runn	ning N & S between Waverly
759/07 Apr 2	Hill Ave.3 t OK A 56 A 56	Holliston Ave
759/07 Apr 2	Hill St. 3ht OK & 54 A 54	Columbia St.
534/03 Nov 3	Illinois St. 3ht 7 & 50 & 50	Orange Grove Ave
759/07 Apr 2	Illinois St Sht 7 4 55 A 55	East Orange Grove / ve
232 /05 Pak to	Kansas St. Brt & OK A 52 🔒	Green St
579/05 Feb 21	Kendall Alley-new name-Sht. 7 A53 A	Alley running S from }
411/99 July 25	Little Ave Sht A 53 A 53	Broadway
413/ Oct 10	Locust St. 3ht 7 A 53 A 53	Holly St
579/05 Feb 21	Legge Alley-new name-Sht 7 A 53 A 3	38 Alley running S from
174/1900 May 31	Mountain Ave and portions of Illi- nois St Sht OK & 50 A 50	Orange Grove Ave
549/04 May 31	Mercer Ave Sht 7 A 52 A 52	Winona Ave
534/03 Nov 3	{A 50-50±-51 Moline Ave Sht 7(A 50-50±-81	El Molino Ave
507/03 Feb 10	Marengo Ave Sht 7 A50-51-53-54 . A50-51-53-54	Marengo Blvd
662/06 Fab 13	Morgan Alley	Mercantile Place
679/05 Feb 21	McCormick Alley Sht Ok A52 } A 522	Alley running W from
679/05 Feb 21	Morgan Alley Sht OK A 53 A 53 Alley	y running W. from
579/05 Feb 21	Miller Alley (A 52 vacated) Alley	running N from Union St
(579/05 Feb 2 1	Martin Alley A 52 A 52 A Alley ru	anning 8 and W between
579/05 Feb 21	May Alley A 52 ½ Alley in Legges Lo	ower Tr running E and W
365/97 July 6	Miles St Tht OK A 51 A Or street ex	tending from Los Robles
759/07 Apr 2	Montana St'Sht 7 A 52 A 53	Reed St
759/07 Apr 2	Madeline Road Sht 7 A 54 & 84	Glenarm St
759/07 Apr 2	Myrtle Lensenew name-Sht OK A 57 $_{\rm K}$	57 Alley from W line Fair
759/07 Apr 2	Myrtle Place Sht 7 A 585 A 52 🔒 -	Conger Place
759/07 Apr 2	Moline Ave Sht OK A 56 A 96	El Mo]tno Av≏.
759/ 07 Apr 2	Miles St Bat 7 A 52} A 52}	Ward Place
13	A 50-57 Old Fair Oaks Ave Sht 7 A 50-57	Lincoln Ave
Mailine W		

Location

St N of lots 1-2 & 3, Blk "D" Legge's Central Tr. Ave 133.3 ft. S of Walnut St. Drive and Bellevue Drive and situate W of lots 9 & 10 Legge's Lower Tr. from N line of Washington St to N City line from 107 ft. W of W line of Gartias Ave to 80 ft. E of E line of Grand Ave

from 204 ft E of E line of Mentor Ave to E line of City

Holly St to Union St situate 107 ft W of Raymond Ave also alley running S from Union St situated-100 ft W of RaymondAve.

from Fair Oaks Ave to N Broadway.

Holly St to Union St and situate 107.8 ft E of Raymond Ave also alley running S from Union St and situate 90 ft E of Raymond Ave.

lying between N end of Mountain Ave and W line of Fair Oaks Ave.

from N city limits to S city limits.

from E line of Fair Oaks to W line of Raymond Ave.)

Mills St and situate 201 ft S of Colorado St.

Broadway and situate 110 ft S of Colorado St, also certain alley running W from Marengo Aye and being 1st alley S of Colorado St.

and situate 150 ft E of De Lacy St.

De Lacy St and Pasadena Ave and situate 125 ft N of Green St. of Waverly Drive and extending between two N and S alleys in said Legge Lower Tr.

Ave to Eastern Ave & South of California St and N of Fillmore St. from E line of Vernon Ave to W line of Pasadena Ave.

from W line of Fair Oaks Ave to E line of Pasadena Ave.

Oaka Ave to E line Sunset Ave between Glorietta St and Hammond St. In Dr. Congar Home Tract

from Buskeye St to S line of Washington St and from N line of Rio Grande St to S line of Woodbury Road.

from N line Green St to S line Colorado St.

Drdinance No.	Old Name	New Name
465/ Nov 12	Orange Grove Ave Sht 7 $A52 \pm -54$	Qrange Grove Blvd.
759/07 Apr 2	Orange Grove Ave Sht 7 $\stackrel{A}{a}$ $\stackrel{50}{50}$ $\stackrel{a}{a}$ $\stackrel{55}{55}$	East Orange Grove Ave.
579/05 Fed 21	Pacific AlleyAn ame-Alley run	
759/07 Apr 2	Park Ave Sht 7 A 52 A 52	Linda Vista Ave.
759/07 Apr 2	Pacific Alley Sht 7 A 53	Pacific Place
151/01 Aug 7	Reservoir Terrace Sht 7 A 52 A 52	
759/07 Apr 2	Ramona Ave Sht 7 A 57 A 57	Mentone Ave
79/05 Feb 21	Stratton Alley-new-A 53 Alley run	
79/05 Fed 21	Skillen Alley-new-A 53 Alley runn	
79/05 Feb 21	Stalker Alley-new-A 53 Alley runn	
79/05 Feb 21	Smith Alley-new-(A 52 Vacated) Al	
79/05 Feb 21	Swearingen Alley-new-A 52 Alley	
59/07 Apr 2	Sunset Ave Sht 7 A 52 A 52	San Pedro St
Real Special March States March States		
59/07 Apr 2	Santa Fe St. Sht.7 A 51 A 51	Nont server St
04/95 Aug 26	Terrace Ave Sht OK A OK A 54	Montgomery St. Hurlbut St.
7/06 Jan 2	Temple St Sht 7 A 53 A 53	· ·
9/05 Feb 21		Bellevue Drive
	Tenhaeff Alley-new-A 52g A 52g A1	ley west of Fair Oaks Ave
9/07 Apr 2		-
	A 50	Townsend Place
5/99 Oct 10	Union Ave A 50 A 50	Manzanita St.
2/96 Mar 30	Webster Ave Sht 7 A OK A $50\frac{1}{2}$	Mentor Ave
3/99 Oct 10	West Columbia St and Hill St. Sht 7 A54 A 60 A 54-60	Columbia St.
9/05 Feb 21	Witherell Alley-new-A OK Alley run	
	Wabash Ave Sht 7 A 56 A56	Hill Ave
707 Apr 2	HADASII AVO BILL 7 A DO ADO	AILL AVE
9/07 Apr 2 9/07 Apr 2 9/07 Apr 2	Westlake St Sht 7 A 56 A 56	Boylston St.
9/07 Apr 2 9/07 Apr 2	Westlake St Sht 7 A 56 A 56 Windsor St Sht 7 A 55 A55	Boylston St. Division St
9/07 Apr 2 9/07 Apr 2 9/07 Apr 2	Westlake St Sht 7 A 56 A 56 Windsor St Sht 7 A 55 A55 Wallen St Sht OK A 55 A 55	Boylston St. Division St Walnut St.
9/07 Apr 2 9/07 Apr 2 9/07 Apr 2 1/05 Dec 19	Westlake St Sht 7 A 56 A 56 Windsor St Sht 7 A 55 A55 Wallen St Sht OK A 55 A 55 Yolo Ave Sht 7 A50 A57 A 50%57	Boylston St. Division St Walnut St. /Sunset Ave
0/07 Apr 2 9/07 Apr 2 9/07 Apr 2 1/05 Dec 19 dinance 862	Westlake St Sht 7 A 56 A 56 Windsor St Sht 7 A 55 A55 Wallen St Sht 0K A 55 A 55 Yolo Ave Sht 7 A50 A57 A 50%57 Arroyo St Buena Vista St	Boylston St. Division St Walnut St. /Sunset Ave Seco St
9/07 Apr 2 9/07 Apr 2 9/07 Apr 2 1/05 Dec 19 dinance	Westlake St Sht 7 A 56 A 56 Windsor St Sht 7 A 55 A55 Wallen St Sht 0K A 55 A 55 Yolo Ave Sht 7 A50 A57 A 50%57 Arroyo St	Boylston St. Division St Walnut St. /Sunset Ave Seco St Highland St Carey Ave
0/07 Apr 2 9/07 Apr 2 9/07 Apr 2 1/05 Dec 19 dinance 862	Westlake St Sht 7 A 56 A 56 Windsor St Sht 7 A 55 A55 Wallen St Sht 0K A 55 A 55 Yolo Ave Sht 7 A50 A57 A 50&57 Arroyo St Buena Vista St Carey St Howard St. Marengo Place	Boylston St. Division St Walnut St. / Sunset Ave Seco St Highland St Carey Ave Green St Union St.
0/07 Apr 2 9/07 Apr 2 9/07 Apr 2 1/05 Dec 19 dinance 862	Westlake St Sht 7 A 56 A 56 Windsor St Sht 7 A 55 A55 Wallen St Sht 0K A 55 A 55 Yolo Ave Sht 7 A50 A57 A 50&57 Arroyo St Buena Vista St Carey St Howard St.	Boylston St. Division St Walnut St. / Sunset Ave Seco St Highland St Carey Ave Green St
0/07 Apr 2 9/07 Apr 2 9/07 Apr 2 1/05 Dec 19 dinance 862	Westlake St Sht 7 A 56 A 56 Windsor St Sht 7 A 55 A55 Wallen St Sht 0K A 55 A 55 Yolo Ave Sht 7 A50 A57 A 50&57 Arroyo St Buena Vista St Carey St Howard St. Marengo Place	Boylston St. Division St Walnut St. / Sunset Ave Seco St Highland St Carey Ave Green St Union St.
0/07 Apr 2 9/07 Apr 2 9/07 Apr 2 1/05 Dec 19 dinance 862	Westlake St Sht 7 A 56 A 56 Windsor St Sht 7 A 55 A55 Wallen St Sht 0K A 55 A 55 Yolo Ave Sht 7 A50 A57 A 50&57 Arroyo St Buena Vista St Carey St Howard St. Marengo Place	Boylston St. Division St Walnut St. / Sunset Ave Seco St Highland St Carey Ave Green St Union St.

•

		255
	Loont ton	
 	from Columbia St to Colorado St -	
	from 2 line 204 ft F of Mentor Ave to F City boundary,	
-	Paymond Ave and Fair Oaks Ave situate 265 ft S of Walnut St.	
	from Wly line Orange Grove Ave to W city line	
	from " line Fair Caks Ave to W line Raymond Ave .	
ļ	from N line of Dennison St to S line Dakota St.	
	and situate 125 ft E of Marengo Ave.	
	and situate E of Lot 22 Skillen and Stratton's Sub.	
	being situate 163.5 ft W of Raymond Ave.	
	St situate 130' W of Fair Oaks Ave	
	Do Locy St situate W of lots 17 and 18 of A. F. Mills Sub.	
	from a line 93 ft W of Wly line Arroyo Ave to a line 380 ft E of E	line
	Rallona Ave.	
	from N line Glenarm St to S line Ohio St.	
•	· ·	
	from Broadway to Marengo	·
•	running N and 3 between Waverly Drive and Bellevue Drive situate E	of
	1 lots 35 and 36 Legges Lower Tr.	
	Certain alley from N line Chestnut St to Nly line of S Townsend's T between Summit Ave & Marengo Established as Townsend Place.	ract
	• •	
	" which streets are a continuation of Columbia St	
	and situate 120 ft S of Colorado St.	
₩.	from N line Washington St to N City line	
•.) from E line Wright Ave to W line Lake Ave	
I	- from T line Wilson Ave to W line Michigan Ave.	
	.from E line Modina Ave to 364.36 ft E of Modina Ave	
i	from Mountain St to Orange Grove Ave.	
I		
) See Ordinance 862 D:8-98	
)	
	1	3

aannaa (

56 Date and		
Ordinance No	Old Name	New Name
362 5/19/08	Fidge Drive	Watkins Drive
ri -	Summit Place	Summit Avenue
"	Vineyard Street	Dayton Street
- 11	Walnut Drive	Thompson Drive
11 .	Merchantell Drive	Norwood Drive
A .	Ruby Avenus	Galena Ave
11	Hillaide Drive	Bonite Drive
18	Cherry St	Elizabeth St.
11	Santa Fe St	Elizabeth St
17	Meharry St.	Locust St.
11	Riddle St.	Iadera St.
966-10/13/09	Carey Ave 52_2°	California Terrace
17	Short Ave 55 5	Sierra Bonita /ve
33	Modena Ave A 55	\$9 88 17
n	Eugene Ave A SS	FF 17 19
11	Unnamod Court A 56	Prime Court.
1913 1915 1916		

and Million

Contraction of the

See Ordinance No. 862 17 D:8-98

from N line California St to N line of Sheldon G. Smith Tr.

" Sly line Lot 21 San Marino Tr to South line San Pasqual St.

" Nly line E. H. Royce Sub to South line Santa Fe R/W.

" Sly line Santa Fe R/W to south line Villa St.

25' Court extending from N line of Washington St to S line of L. M. Wherritt Sub as per MB:5-126.

Sht. 42

29

A. 374

257

, ORDINANCE NO. 636

An Ordinance of the City of Pasadena Changing the Name of Adella Avenue to Worcester Avenue.

The Mayor and City Council of the City of Pasadena do ordain as follows:

Section 1. That the name of Adella Avenue in said City, from the north line of Walnut Street to the south line of Park Street, be, and the same is hereby changed to Worcester Avenue, and shall be hereafter known and designated as such.

Section 2. The City Clerk shall certify to the adoption of this ordinance, and shall cause the same to be published once in the Pasadena Evening Star.

I hereby certify that the foregoing ordinance was adopted by the City Council of the City of Pasadena, at its meeting held November 28th, 1905, by the following vote:

Ayes, Messrs. Ashby, Barnes, Braley, Crandall, Dyer, Loughery, and Root. Noes, none.

> HEMAN DYER, Clerk of the City of Pasadena.

Approved this 28th day of November, 1905.

WILLIAM WATERHOUSE, Mayor of the City of Pasadena. IN RE CHANGE OF NAME OF VENICE) Road Book 30 - Page 55 BCULEVARD TO RICHARD STREET.) December 1, 1924.

On motion of Supervisor Cogswell, duly seconded and carried, it is ordered that that certain public highway heretofore unnamed, extending from Venice Boulevard northwesterly through Tract No. 1358 as shown on map recorded in Book 20, page 180 of Maps, records of Los Angeles County, to Charnock Road, be and the same hereby is established as <u>Richard Street</u>. Copied by Wilson Jan. 2, 1925;-compared by Leffler.

PLATTED ON INDEX MAP NO.

EY.

PLATTED ON ASSESSOR'S BOOK NO.

CHEUKED BY

CRODS REFERENCED BY WITTICH 1-12-24

IN RE ESTABLISHING NAMES OF LOWELL AVENUE, BOSTON AVENUE, DUNSMORE AVENUE, NEW YORK AVE., PENNSYLVANIA AVENUE, RAMSDELL AVENUE, LOS AJGELES AVENUE, ROSEMONT AVENUE and BRIGGS AVENUE.

ROAD BOOK 30-PAGE 83. December 8,1924.

On motion of Supervisor Cogswell, duly seconded and carried, it is ordered:

That the name of that certain public highway heretofore unnamed, known as, or called Lowell Avenue, extending from or near the most northerlycorner of Lot 11, Block 0 of Crescenta Canada, as shown on map recorded in Book 5, pages 574 and 575, M. R. of L.A.Co., southerly to its southerly terminus, be and the same hereby is established as LOWFLL AVENUE.

That the name of that certain public highway heretofore unnamed, known as, or called Boston Avenue, extending from or near the most northerly corner of Lot 14, Block L of abovementioned Crescenta Canada, southerly to its southerly terminus, he and the same hereby is established as <u>BOSTON AVENUE</u>.

That the name of that certain public highway heretofore unnamed, known as, or called Dunsmoore Avenue, extending from a standard or near the most northerly corner of Lot 14, Block K, of abovementioned Crescenta Canada, southerly to its southerly terminus be and the same hereby is established as <u>DUNSMORE AVENUE</u>.

That the name of that certain public highway heretofore unnamed, known as, or called New York Avenue, extending from or near the most northerly corner of Lot 15, Block H, of abovementioned Crescenta Canada, southerly to its southerly terminus, be and the same hereby is established as <u>NEW YORK AVENUE</u>.

That the name of that certain public highway heretofore unnamed, known as, or called Pennsylvania Avenue, extending from or near the most northerly corner of Lot 15, Block G, of Area abovementioned Crescenta Canada, southerly to its southerly terminus, be and the same hereby is established as <u>PENNSYLVANIA</u> <u>AVENUE</u>.

That the name of that certain public highway heretofore unnamed, known as, or called Ramsdell Avenue, extending from an abovementioned Crescenta Canada, southerly to its southerly terminus, be and the same hereby is established as <u>RAMSDELL</u>.

AVENUE.

That the name of that certain public highway heretofors unnamed, known as, or called Los Angeles Avenue, extending from the most northerly corner of Lot 3 of Tract No. 4121, as shown on map recorded in Book 43, page 67 of Maps, records of Los Angeles County, southerly to its southerly terminus, be and the same hereby is established as <u>LOS ANGELES AVENUE</u>. That thename of that certain public highway heretofore unnered known as on called Records Avenue extending from

unnamed, known as, or called Rosemont Avenue, extending from the most northerly corner of Lot 2 of Tract No.2616 as shown on map recorded in Book 33, page 3 of Maps, records of Los Angeles County, southerly to the northerly line of Sparr Height as shown on map recorded in Book 59, pages 34 to 36 of Maps, records of said County, be and the same hereby is established as <u>ROSEMONT AVENUE</u>.

That the name of that certain public highway heretofore 47. unnamed, known as, or called Briggs Avenue, extending from the most easterly corner of abovementioned Lot 2 of Tract No. 2016 southerly to Michigan Avenue, and extending from Michigan Avenue southerly to Florencita Drive be, and the same hereby is established as <u>BRICOS AVENUE</u>. Copied by Wilson Jan. 2, 1925; compared by Leffler.

IN RE ESTABLISHING NAMES) OF: RUSSEL STREET, MARSHALL(STREET, ALLIN STREET and) LINCOLN STREET. (

ROAD BOOK 30-PAGE 82 December 8, 1924.

On motion of Supervisor Cogswell, duly seconded and carried, it is ordered that the name of Russell Street as shown on map of Tract No. 7428 recorded in Book 100, pages 34 and 35 of Maps, records of L.A.Co., be and the same hereby is changed to and established as <u>RUSSEL STREET</u>. That the name of Russel Road as shown on map of Tract No.

That the name of Russel Road as shown on map of Tract No. 6051 recorded in Book 99, pages 31 & 32 of Maps, records of said county, be and the same hereby is changed to and established as RUSSEL STREET.

as RUSSEL STREET. That the name of Sweetbrier Avenue as shown on said map of Tract No. 6051, be and the same hereby is changed to and established as <u>MARSHALL STREET</u>.

That the name of Allin Avenue as shown on said map of Tract No. 6951, be and the same hereby is changed to and established as ALLIN STREET. That the name of Lincoln Avenue as shown on said map of

That the name of Lincoln Avenue as snown on said map of Tract No. 6051 be and the same hereby is changed to and established as LINCOLN STREET.

Copied by Wilson Jan. 2, 1925; compared by Leffler.

PLATTED ON INDEX MAP NO.

FLATTED ON ASSESSOR'S BOOK NO. 232

CHECKED BY

......

CROSS REFERENCED BY 1000 N

RY

IN RE CHANGE OF NAME OF PIEDMONT) - DRIVE, ALTADENA DRIVE, PROSPECT STREET, (SAN SOUCI STREET, SANTA ANITA AVE.,) CCUNTY ROAD, SANTA ANITA COUNTY ROAD (OF FOOTHILL BOULEVARD tO FOOTHILL BLVD.)

) Road Book 30-Page 92 Dec. 8, 1924.

D-13

あいたいしょうない 二次のないないないないないないないない

On motion of Supervisor Wright, duly seconded and carried, it is ordered, that the name of that certain public highway heretofore unnamed, known as, or called Piedmont Drive, Altadena Drive, Prospect Street, San Souci Street, Santa Anita Avenue, County Road, Santa Anita County Road, or Foothill Blvd, extending from its northwesterly terminus in the southeasterly line of the City of Pasadena (Arroyo Addition), in general southeasterly, easterly, southeasterly, and southerly directions to the northerly line of the City of Pasadena (East Side Annexation) be and the same hereby is changed to and establish-ed as FOOTHILL BOULEVARD.

Copied by Wilson Jan. 2, 1925; compared by Leffler.

PLATTED ON INDEX MAP NO. 50 LATTED ON ASSESSOR'S BOOK NO! CROSS REFERENCED BYWTTICH CHECKED SYTTHAN

Book - 3-9-25 Cole Apr. 17, 1925

196-193 BY Sund for 6-20-26 302-373 BY Sund for 4-17-25

IN RE RIVERSIDE-REDONDO BLVD.) ROAD BOOK 29-PAGE 202 ORDER ESTABLISHING NAME.) October 6,1924. On motion of Supervisor Cogswell, duly seconded and car-ried, it is ordered that the name of that certain public high-way heretofore unnamed, known as, or called Olive Avenue, Main Street, Lemon Aver, Olive St., Los Angeles & Redondo Road, or Los Angeles and Redondo Road, extending from Hawthorne Ave:, at or near the northwesterly corner of lot 14 of the McDonald Tract, as shown on map recepted in M.R. 15, pages 21 (and 22 records of L.A.Go., northwesterly and exterly to the westerly line of the Los Angeles City Shoe String Strip and extending from the centerly line of said Shoe String Strip easterly to the westerly line of the Wilmington and Los Angeles Road and extending from the easterly line of the Wilmington and Los Angeles Road, at or near the northwesterly corner of Tract to 2642 (MaS, 52-62 A 63) records of L.A.Go., Sasterly to the sesterly boundary of the Oitybof Compton, be and the same hereby is Changed to and established as Riverside Medondo Blvd. Sepied by Wilson Jan. 2, 1935; compared by Leffler.

PLATELD ON INDEX MAP NO. 2 PLATELD ON INDEX MAP NO. 2 PLATELD ON ASSESSOR'S BOOK NO 3 ALL - NIMO ALL STA ALL - NIMO ALL STA CALL ON ASSESSOR'S BOOK NO 3 ALL - NIMO ALL STA ALL - NIMO ALL STA ALL - 25 ALL - 2

IN RE CHANGE OF NAME OF MERRILL) ROAD BOOK 30-PAGE 111 AVENUE TO SIXTY-THIRD STREET:) December 15, 1924. On metion of Supervisor Woodley, duly seconded and carried, it is ordered that the name of Merrill Avenue, extend-ing from Central Avenue easterly to Hooper Avenue, be and the same is hereby changed to and established as <u>Sixty-Third Street</u>. Copied by Wilson January 15, 1925: compared by Leffler. Copied by Wilson January 15, 1925; compared by Leffler.

WL.Cole June 16, 1925 PLATTED ON INDEX MAP NO. 6 6 PLATTED ON ASSESSOR'S BOOK NO. 427 BY KINGALL 4-18-25 CHECKED BY JILton CROSS REFERENCED BY WITTICH 3-4-25

٦

Vallannannanna

amamman

-	IN RE CHANGE OF NAME OF NEWCOMB)	
	STREET OR NEWCOMB DRIVE to LA (ROAD BOOK 30 - FAGE 145	
	CIENEGA BOULDVARD.) December 22, 1924.	
	On motion of Supervisor Cogswell, duly seconded and carr	
	it is ordered that the name of that certain public highway	160,
	heretofore known as or called Newcomb Street or Newcomb Drive	
	from Sunset Boulevard southerly to the northerly line of Evan	•
	Addition to the City of Los Angeles and from the southerly li	S
	of seid Addition southerly to the northerly line of the Feirf	ne
	Addition to said City, be and the same hereby is changed to a	8.X.
	established as La Cienega Boulevard.	na
	Copied by Wilson January 15, 1925; compared by Leffler.	
	PLATIED ON INDEX MAP NO. 22 22 MY L. Cold July 13	1925.
	ALASTED ON ASSESSOR'S BOOK NO. 95 Machine Commercial SE-12-2	57
	HECKED BY TITHO CROSS REFERENCED BY MITTICH 3-4-25	•
•	HARAD BY 11/10 CHUSS HAPBRENURD BYNIFTICH 3-4-20	•
• .		
	IN RE CHANGE OF NAME OF)	
•	FRANCES N. AVENUE TO DOAD DOOR TO DAGE TAG	
• .	FRANCES N. AVENUE TO (ROAD BOOK 30 - PAGE 146 FRANCES AVENUE.) December 33, 1924. On motion of Supervisor Bean, duly seconded and carried,	
	On motion of Supervision Boon duly accorded as	
1	it is ordered that the name of Frances N. Avenue, as shown on	
	mep of Tract No. 7192, recorded in Book 78, pages 37 & 38 of	
Ľ	Haps, records of Los Angeles County, be and the same hereby	an a
	19 Changed to and established so FRANCES AVENUE	
	Curited by Vilson January 15, 1925; compared by Leffler. Platted on Cadastral Map Nº /20 B 237 By Kingsbury 5-11-36 TIED ON INDEX MAP NO.	
	Platted on Calostral Man NS /30 8 337 B. King Kur String	
	TTED ON INDEX MAP NO. 30 ET Lont - 3-20-25	
		1012
	PLATTED ON ASSESSOR'S BOOK NO. 408 BY H. Sch. 4-22-25	
	and the second sec	
	CROSS REFERENCED BY WITTICH 3-4-25	
·		
	ORDER ESTABLISHING NAME ROAD BOOK 30 - PAGE 146	
	OF HOWARD AVENUE.) December 22, 1924. Of motion of Supervisor Bean, duly seconded and carried,	
	it is groupertest the name of thet cartain while him	
	. it is or fred that the name of that certain public highway (herevold a unnamed) which lies southerly of and adjacent to	
	'Lot 15, Low Kon 21, 1. 3 S., R. 14 W., as shown on Recorder's	
	Filed rep 10 on file in the office of the Recorder of Los	. eut
	Also to show an	
1		
	Copiedabing ison Jenuary 15, 1925; compared by Leffler.	
· • •	PLATTED ON INVER HAP NO. 25 T Booth- 6-12-25	
	PLATTED OS AREEASOR'S BOOK NO. 153 BY Amball' +14-25	
1	PLATTED ON AFFEASOR'S BOOK NO. 13.3 UT (Imball 4-14-25	1999 - 1999 - 1999 - 1999 - 1999 - 1999 - 1999 - 1999 - 1999 - 1999 - 1999 - 1999 - 1999 - 1999 - 1999 - 1999 - 1999 - 1999 - 1999 - 1999 - 1999 - 1999 - 1999 - 1999 - 1999 - 1999 - 1999 - 1999 - 1999 - 1999 - 1999 - 1999 -
	CHECKER BY CROBE REFERENCES BYWETTICH 3-4-25	
•	IN RE OFFICER OF TAME OF	
	MARSHALL DELTE to GRAEDI ROAD BOOK 30 - DAGE 207	
•	VIEW BOILEVAND.	
	·····································	۵. ا
	shown on map of Culver Gardens, recorded in Book 40, page 56	
	рани и на	
		熱な
•	an a	
•		
•		
		D-13

1

1

1

Manna and Anna and An

of Maps, records of L.A.Co., and as shown on map of Tract No. -7829, recorded in Book 86, pages 87 and 88 of Maps, records of said Co., be and the same hereby is changed to and estab-lished as <u>Grand View Blvd</u>. Copied by Wilson Jan. 27, 1925; compared by Leffler.

A DOM INDEX MAP NO. 23

000

Hilgebrand 2. 8-25 BY Comments of the March of the

THE THE LEVEL POUR FOOK NO. 136 A MAN TO THE ONDER THE FERENCE SUITTICH 3-4-25

IN RE CHANGE OF NAME OF) FLOYD AVENUE to HELLMAN (ROAD BOOK 30 - PAGE 223 January 12, 1925. AVENUE.

AVENUE. On motion of Supervisor Cogswell, duly seconded and carried, it is ordered that the name of Floyd Avenue, as shown on map of the Lands of the San Gabriel Improvement Company, recorded in Book 54, pages 71 & 72, M.R. of L.A.Co., and as shown on map of Tr. No. 7353, recorded in Book 99, pages 27 & 28 of Maps, records of L.A.Co., be and the same hereby is changed to and established as <u>Hellman Avenue</u>. Copied by Wilson Jan. 27, 1925; compared by Leffler.

44 . **SY** -THE AND THE INDEX MAP NO. 44

Separate 11 to a set 375 BY SHORE ASSAGOOR'S BOOK NO.

THROKED BY TI HOW CHOSS REFERENCE BY MITTICH 24-25

IN RE CHANGE OF NAME OF) PLEHN AVENUE TO MAPLE (

ROAD BOOK 30 - PAGE 220

AVENUE.) January 12, 1925. On motion of Supervisor Cogswell, duly seconded and car-ried, it is ordered that the name of Plehn Avenue as shown on map of Tract No. 6494 recorded in Book 96, pages 17 and 18 of Maps, records of Maria A.Co., be and the same hereby is changed to and established as <u>Maple Avenue</u>. Copied by Wilson Jan. 12, 1925; compared by Leffler.

CLASSED ON INDEX MAP NO. 33 33

Hildebrand 8.12. CS BY Schnuckenbeck. 3-11-25

Booth . 3-9-25

PLATED ON ASSESSOR'S BOOK NO.351

THEORED BY TO JAK OROSS REFERENCES BY WITTICH 3-4-25

IN RE CHANGE OF NAME OF) ALLEY IN TRACT NO. 3623(TO ROSEMEAD AVENUE.)

RCAD BOOK 30 - PAGE 258 January 19, 1925.

On motion of Supervisor Cogswell, duly seconded and carried, it is ordered that the name of that certain alley along the easterly line of Tract No. 3623, as shown on map recorded in Book 40, page 52 of Maps, records of Los Angeles County, be and the same hereby is changed to and established as ROSEMEAD AVENUE.

Copied by Wilson Feb. 9, 1925; compared by Leffler.

FEATTED ON INDEX MAP NO. 44 44 Booth - 3- 3-25 301 BY H. Sch. 5. 4.25 . ASSESSOR'S BOOK NO.

CROSS REFERENCES WITTICH 3-4-25 SESCHED BY Toldow

. 263. 3 IN RE CHANGE OF NAME OF) ALLEY IN TRACT NO. 3599 (IN RE CHANGE OF NAME OF) ALLEY IN TRACT NO. 3599 (ROAD BOOK 30 - PAGE 258 TO ALLAN AVENUE.) January 19, 1925. On motion of Supervisor Cogswell, duly seconded and carried, it is ordered that the name of that certain alley ad-jacent to Lots 13, 15 & 17 of Tract No. 3599, as shown on map recorded in Book 41, page 45 of Maps, records of Los Angeles County, be and the same hereby is changed to and established as ALLEN AVENUE. ALLAN AVENUE Copied by Wilson Feb. 9, 1925; compared by Leffler. W Hildebrand 8-22-25 I TED ON INDEX MAP NO. 44 444 99 BY J. WILL 6-3-05. AND ON ASSESSOR'S BOOK NO. CHECKED BY TI Some CROSS REFERENCED BY WITTICH 5-1-25 IN RE CHANGE OF OCEAN VIEW) ROAD BOOK 30 -PAGE 303 AVENUE TO PACIFIC AVENUE. (January 26, 1925. On motion of Supervisor Cogswell, duly seconded and carried, it is ordered that the name of that certain public highway unnamed, known as, or called Ocean View Avenue, extending from Beethoven Street northeasterly to Burkshire Avenue, be, and the same hereby is, changed to and established as <u>PACIFIC AVENUE</u>. Copied by Wilson Feb. 9, 1935; compared by Leffler. PLATTED ON INDEX MAP NO.2/ Forwood - 6-16-25. PLATTED ON 49 . OH'S ROOK NO. 426 BY interf 5 39 11:5 CHECKED OF THOSE CROSS REFERENCED BY WITTICH 5-1-25 IN RE CHANGE OF NAME OF VINEYARD AVENUE TO ENCINAL (ROAD BOOK 30 - PAGE 303 AVENUE. January 26, 1925. On motion of Supervisor Cogswell, duly seconded and carried, it is ordered that the name of Vineyard Avenue, as shown on map of Tract No. 7786 recorded in Book 84, pages 58 to 60, of Maps, records of L.A.Co., and that the name of Jak Street, as shown on map of Tract No. 8447, recorded in Book 106, pages 90 to 92, of Maps, records of said county, be and the same hereby are changed to and established as <u>ENCINAL AVENUE</u>. Copied by Tilson Feb. 9, 1935; compared by Leffler. IN RE CHANGE OF NAME OF N/UNT 10-30-25 PLATTED ON INDEX MAP NO. 51 51 453 54 Jan 1, 1500 6 1 - 25 PLATTED ON / 352-630R'S BOOK NO. CHECKED OF A HOW CROSS REFERENCED SYMPTICM 5-1-25 IN RE CHANGE OF NAME OF LOUISIANA AVENUE TO EAGLE (ROAD BOOK 30 - PAGE 303, STREET. January 26, 1925. STREET. January 26, 1925. On motion of Supervisor Cogswell, duly seconded and carried, it is ordered that the name of Louisiana Avenue, as shown on map of E.S.Field's Occidental Heights Tract, recorded in Book 15, pages 39 and 100, M.R. of L.A.Co., and extending from Indiana Street easterly to the southeast corner of lot 9, D-13

Block 5 of said last mentioned tract, be and the same is hereby changed to and established as EAGLE STREET. Copied by Wilson Feb. 9, 1925; compared by Leffler.

PLATTED ON INDEX MAP NO. 4. BYLECOLE May 27, 1925 304 BYKIMBALL May 26-192 PLATTES ON ASSESSOR'S BOOK NO. CHECKED IN STITAT & CROSS REFERENCED BY WITTICH 5-1-25

IN RE CHANGE OF NAME OF) VINE AVENUE TO BARFIAS) DRIVE.

ROAD BOOK 30 - PAGE 333 February 2, 1925.

DRIVE.) February 2, 1925. On motion of Supervisor Wright, duly seconded and carried, it is ordered that the name of Vine Avenue as shown on map of Tract No. 6801, recorded in Book 80, pages 22 & 23 of Maps, records of L.A.Co., as shown on map of Tract Number 875 recorded in Book 16, pages 102 & 103 of Maps, records of said county; and as shown on map of Tract No. 6433 recorded in Book 104, page 20 of Maps, records of said county, extending from Olive Drive, easterly to Foothill Boulevard (formerly known as Santa Anita Avenue) be and the same hereby is changed to and established as <u>Garfias Drive</u> Copied by Wilson Feb. 25, 1925; compared by Leffler.

BY Hildebrand 8-22-25 44 PLATTED ON INDEX MAP NO. 465 BY Kimball 5-28-1925 PLATTED ON ASSESSOR'S BOOK NO.

CHECKED BY THAN CROSS REFERENCED BY WITTICH 5-1-25

IN M CHANCE OF NAME OF) CARTER STREET OF HOWARD) ROAD BOOK 30 - PAGE 333 AVESUE TO SERVE STREET.) On notice of Superviser Cogswell, duly seconded and serviced, it is ordered that the hane of that certain public highway hereoffere unnemed, known as or called Carter Street of Meward Avenue, extending from the casterly boundary of the City of Memattan Seech, casterly to Prairie Avenue, be and the same hereby is changed to and established as <u>GENTER STREET</u>. Uspied by Wilson Feb. 25, 1925; compared by Leffler,

18

PLATTED ON INDEX MAP NO.

25 BY Booth - 6-12-25 153 BY MIMOALL 5-29-1925

6. 9 - 12.

PLATTED ON ASSE SOR'S BOOK NO.

CHECKED at Titto CROSS REFERENCED BYWITTICH 5-4-25

IN RE CHANCE OF NAME OF) NORTH ALLEY TO RANDOLPH) STREET.

ROAD BOOK 30 - PAGE 365 February 9, 1925.

Of Number, Second and Control of Supervisor Cognetell, duly seconded and carried, it is ordered that the name of North Alley as shown on map of First Addition to Huntington Park recorded in Book 4, page 40 of Maps, records of Contangeles County, extending from Slauson Avenue southeasterly and easterly to Wilmington Avenue, be, and the same is changed to and established as RANDOLPH STREET. STREET.

It is also ordered that the name of South Alley as shown on said map, extending from 60th Street, northeasterly and easterly to Wilmington Avenue, be and the same hereby is charged to and established as RANDOLPH STREET. Copied by Wilson March 6, 1925; compared by Leffler.

. . DN INDEX MAP NO. - 6 BY Kind Come 's AND AND AND R'S BOOK NO. **RY**

. IN RECHANCE OF NAME OF)

EIGHTY-THIRD STREET to (EIGHTIETH STREET and) ROAD BOOK 31 - PAGE 18 EIGHTY-FOURTH STREET TO(February 24, 1925. EIGHTY-SECOND STREET.)

BY I I A A A A A A A A A A A A

ca Hand Add

D-13

CHOLS HEREBENCHI IN COMMENT OF PORT

EIGHTY-SECOND STREET.) On motion of Supervisor Wright, duly seconded and carried, IT IS ORDERED that the name of Eighty-Third Street, as shown on map of Tract No. 8559, Sheet No. 2, recorded in Book 101, page 48 of Maps, records of L.A.Co., be and the same is hereby changed to and established as Eightieth Street. That the name of Eighty-Fourth Street, as shown on said may be and the same hereby is, changed to and established as

map be, and the same hereby is, changed to and established as

Eighty First Street. That the name of Eighty Fifth Street, as shown on said map be, and the same hereby is, changed to and established as Eighty Second Street.

Copied by Wilson March 12, 1925; compared by Leffler. · Se

ON INDEX MAP NO.

TT. 5 ON ASSESSOR'S BOOK NO.

CROSS REFERENCED STATTICH 5-1 25

BY

IN RE CHANGE OF NAME OF) CULLEN STREET to WALNUT) COURT.)

1. A. M. 1. M. 1.

ROAD BOOK 31 - PAGE 18 ROAD BOOK 01 February 24, 1925.

EY.

COURT. On motion of Supervisor Cogswell, duly seconded and carried, it is ordered that the name of Cullen Street, as shown on map of Tract No. 7510, Sheet 2, recorded in Book 104, page 17 of Maps, records of L.A.Co., be and the same hereby is changed to and established as Walnut Jourt. Copied by Wilson March 12, 1925; compared by Leffler.

AT AD ON INDEX NAP NO. 34- 34

TTED ON ASSESSOR'S BOOK NO. 115

THE BY CALL CROSS REFERENCED BY BURNER AND A STATEMENT

ROAD BOOK 31 - PAGE 159 March 16, 1925. 1N RE CHANGE OF NAME OF) SOTH STREET to SIST ST.) On motion of Supervisor Wright, duly seconded and carried, it is ordered that the name of Eightieth Street as shown on maps of Tracts Nos. 5978, 6373, 4507 and Mary Bell Tract, recorded in Book 65, page 67, Book 75, page 43, Book 51, page 96 and Book 47, page 72, respectively, of Maps, records of said

266.

e .

county, be and the same hereby is changed to and established as

Eighty-First Street. That the name of Woodland Avenue as shown on map of Wood-land Park recorded in Book 6, page 175 of Maps, records of said county, be and the same hereby is changed to and established as Eighty-Second Place.

That the name of that portion of Woodside Avenue as shown Second Place.

That the name of Woodside Avenue, extending from Maie Ave. as shown on said last mentioned map, westerly to the westerly line of the Ingils Tract, as shown on map recorded in Book 8, page 52 of Maps, records of said county, be and the same hereby is changed to and established as Eighty-Third Street.

That the name of Water Street, as shown on aforesaid map of Woodland Park, and as shown on map of Tr. No. 4637, recorded in Book 50, page 2 of Maps, records of said county, be and the same hereby is changed to and established as <u>Eighty-Third</u> Street.

That the name of <u>Grove Street</u> as shown on map of Edgewood Park, recorded in Book 6, page 123 of Maps, records of said county, be and the same hereby is changed to and established as <u>Eighty</u>-Third Street.

That the name of Lakeside Avenue, as shown on aforesaid map of Woodland Park, be and the same hereby is changed to and

established as <u>Eighty-Fourth Street</u>. That the name of <u>Greenwood Street</u>, as shown on aforesaid map of Edgewood Perk, be and the same hereby is changed to and

established as <u>Eighty-Fourth Street</u>. That the name of that portion of <u>Florentine Street</u>, as shown on map of the Florentine Gract, recorded in Book 28, page 57, M.R. of said Co., which lies easterly of Manchester Street, as shown on said last mentioned map, be and the same hereby is changed to and established as <u>Eighty-Fourth Street</u>.

That the name of <u>Meadow Avenue</u> as shown on map of the Nadeau Homestead Tract, recorded in Bock 5, page 143 of Maps, records of said county, and as shown on map of the aforesaid Edgewood Park, be and the same hereby is changed to and established as Eighty-Fifth Street.

That the name of <u>Hampshire Street</u>, as shown on aforesaid map of Edgewood Park, be and the same hereby is changed to and established as <u>Eighty-Fifth Street</u>. That the name of that portion of <u>Naples Street</u>, as shown

on aforesaid map of the Florentine Tract, which lies easterly of Manchester Street, as shown on said last mentioned map, be and the same hereby is changed to and established as <u>Eighty</u>-Fifth Street

That the name of Tilton Avenue, as shown on aforesaid map of Edgewood Park and as shown on map of Tract No. 6373, recorded in Book 75, page 43 of Maps, records of said county, be and the same hereby is changed to and established as Beach Stredt.

That the nameof Manchester Street, as shown on aforesaid map of the Florentine Tract, be and the same hereby is changed to and established as Lou Dillon Avenue. Copied by Wilson April 17, 1925; compared by Leffler.

> CHOOS REPRISE

LOW UN MAP NO.

LE COR'S BOOK NO.

BY (

'3Y 1

267.

1.11.1.

1-11-11

1111-

D-13

IN RE CHANGE OF NAME OF) WASHINGTON STREET to WASHINGTON BOULEVARD.

ROAD BOOK 31 - PAGE 163 March 16, 1925.

On motion of Supervisor Wright, duly seconded and carried, it is ordered that the name of Washington Street, as conveyed - Didd of to the County of Los Angeles, by deed recordedin Book 3523, page. 315, O.R. of said county, be and the same hereby is changed to and established as <u>Washington Boulevard</u>. Copied by Wilson April 17, 1925; compared byLeffler.

BY

BY Forwood 9-16.6.5. PLATTED ON INDEX MAP NO. 23

PLATTED ON ASSESSOR'S BOOK NO. 🔨 👘

CROSS REFERENCED BY House St 24 CHECKED BY

IN RE CHANGE OF NAME OF

268.

METZ STREET to LOS OLIVOS (ROAD BOOK 31 - PAGE 180

LANE, and others.) March 23, 1925. It is ordered that the name of <u>Metz Street</u>, as shown on map of Tract No. 6157, recorded in Book 95, pages 46 & 47 of Maps, records of L.A.Co., be and the same hereby is changed to and established as <u>Los Olivos Lane</u>. That the name of <u>Midd Avenue</u>, as shown on map of Tr. No. 7076, recorded in Book 89, pages 36 & 37 of Maps, records of Los Angeles County, be and the same hereby is changed to and esta-blished as Cloud Avenue.

Angeles county, be and the same hereby is changed to and treat blished as <u>Cloud Avenue</u>. That the name of <u>Myrtle Avenue</u>, as shown on map of Tract No. 7631, recorded in Book 83, page 59, of Maps, records of Los Angeles County, be and the same hereby is changed to and estab-lished as <u>Henrietta Avenue</u>. That the nameof <u>Ellictt Avenue</u>, as shown on map of Tract No. 7631, recorded in Book 83, page 59 of Maps, records of Los Angeles County be and the same hereby is changed to and estab-

Angeles County, be and the same hereby is changed to and estab-lished as <u>Cloud Avenue</u>.

That the name of <u>Hunter Avenue</u> as shown on map of Tract No. 7631, medorded in Book 83, page 59 of Maps, records of Los Ange-les County, be and the same hereby is changed to and established as <u>Frances Avenue</u>.

as <u>Frances Avenue</u>. That the name of <u>Henrietta Street</u>, as shown on map of Tr. No. 7639, recorded in Book 82, page 53 of Maps, records of Los Angeles County, be and the same hereby is changed to and estab-lished as <u>Henrietta Avenue</u>. That the name of <u>Virginia Avenue</u>, as shown on map of Tr. No. 7844, recorded in Book 103, page 36 of Maps, records of L. A.Co., and as shown on map of Tr. No. 7639, recorded in Bk. 83, page 53, of Maps, records of said Co., be and the same hereby is changed to and established as <u>Glenwood Avenue</u>. That the name of Klatt Avenue, as shown on map of Tr. No.

That the name of <u>Klatt Avenue</u>, as shown oh map of Tr. No. 7401, recorded in Book 103, page 37, of Maps, records of Los Angeles County, and as shown on map of Tr. No. 6779, recorded F in Book 91, page 4 of Maps, records of said county be and the same break is changed and established as Claused America the same hereby is changed and established as <u>Glenwood Avenue</u>.

That the name of Encino Avenue, as shown on map of Tract No. 6700, recorded in Book 75, page 84 of Maps, records of L.A. Co., be and the same hereby is changed to and established as Glenwood Avenue.

That the name of <u>Metz Street</u>, as shown on map of Tract No. 5038, recorded in Book 56, page 20 of Maps, records of Los Angeles Co., be and the same hereby is changed to and established as Los Olivos Lane.

That the name of Los Olivas Avenue, as shown on map of Tract No. 6594, recorded in Book 100, pages 36 & 37 of Maps, re-cords of L.A.Co., as shown on map of Tr. No. 6358, recorded in Book 103, pages 21 & 22 of Maps, records of said county, and as shown on map of Brown Janview Tract, recorded in Book 9, page 165 of Maps, records of L.A.Co., be and the same hereby is changed to and established as Los Olivos Lane. That the name of Los Olivas Lane, as shown on map of Tract No. 6226, recorded in Book 74, page 60 of Maps, records of Los. Angeles County, be and the same hereby is changed to and establish-ed as Los Olivos Lane. A-454 4-US4 ed as Los Olivos Lane. That the name of Los Olivas Lane, as shown on map of Tract LNo. 7076, recorded in Book 89, page 36 of Maps, records of Los Angeles County, be and the same is hereby changed to and establish-Angeles County, be and the same is hereby changed to and establish-ed as Los Olivos Lane. That the name of Los Olivas Lane, as shown on map of Tract No. 5543, recorded in Book 63, page 8 of Maps, records of Los Angeles County, be and the same hereby is changed to and estab-lished as Los Olivos Lane. That the name of Fairview Avenue, as shown on map of Tract No. 4645, recorded in Book 52, page 89, of Maps, records of Los Angeles County, be and the same hereby is changed to <u>Sunset Avenue</u>. That the name of Fairview Avenue, as shown on map of Tract No. 4645, recorded in Book 52, page 89, of Maps, records of Los Angeles County, be and the same hereby is changed to <u>Sunset Avenue</u>. That the name of Fairview Avenue, as shown on map of Tract No. 4423, recorded in Book 53, page 82 of Maps, records of Los Angeles County, be and the same hereby is changed to <u>Sunset Avenue</u>. That the name of <u>Stephen Avenue</u>, as shown on map of Tract No. 5098, recorded in Book 102, pages 40 & 41 of Maps, records of Los Angeles County, be and the same hereby is changed to and established as <u>Cloud Avenue</u>. That the name of <u>Marion Avenue</u>, as shown on map of Tract No. 7631, recorded in Book 83, page 59 of Maps, records of Los Angeles County, be and the same is hereby changed to and established as <u>Gertrude Avenue</u>. Copied by Wilson April 17, 1925; compared by Leffler. LIN A- 11 4 A- 453 A 306 A-453 A 306 A. 453 PLATTED ON INDEX MAP NO. 51 BY LUNT 10-31-25 PLATTED ON ASSESSOR'S BOOK NO. 453 Bainum 5-20-26 MEGKE W Bainum 306 CROSS REFERENCED BY WITTIGH 10-2-25 The Why 15ft of Lot 46 of Altadena Map No3 os shownon map in Book 52-50 MR. ROAD BOOK 31 - PAGE 198 Mar. 30, 1925. IN HE ESTABLISHING NAME) OF HOAD IN ALTADENA AS (EL NIDO DRIVE: .) On motion of Supervisor Woodley, duly seconded and carried, IS ORDERED that the hame of that certain road in Altadena, declared a public highway as noted in Road Book 30, page 223, on file in the office of the Board of Supervisors of L.A.Co., be and the same hereby is established as <u>EL NIDO DRIVE</u>. Copied by Wilson Apr. 28, 1925; compared by Leffler. PLATTED ON INDEX MAP NO. 50 50 BY Lunt 10-21-25 PLATTED ON ASSESSOR'S BOOK NO. 195 DY Hithe 5-21-2 HECKED BY Bainum CROSS REFERENCED BY Houston 11-28-25 Car

IN RE CHANGE OF NAME OF MELROSE DRIVE TO MELROSE AVENUE; COVERLY DRIVE TO ROSEWOOD AVE; CLINTON ST. (TO ROSEWOOD AVE; and GARDNER AVE. TO GARDNER STREET.

ROAD BOOK 31 - PAGE 201 March 30, 1925.

On Motion of Supervisor Woodley, duly seconded and carri-ed IT IS ORDERED that the name of <u>Melrose Drive</u> as shown on map of Tr.No. 6072, recorded in Bk. 66, pg. 98 of Maps, rec-ords of L.A.Co., lying Sly. of the Sly. Bdy. of the City of L.

ords of L.A.Co., lying Sly. of the Sly. Bdy. of the City of L. A., as shown on said map, be and the same hereby is changed to and established as <u>MELROSE AVENUE</u>. *A311* The name of <u>Coverly Dr</u>., as shown on map of Tr.No.5125, recorded in Bk. 62, pgs. 39 & 40, and as shown on map of Tr. No. 5939, recorded in Bk. 62, pgs. 43 & 44, all of Maps, re-cords of L.A.Co., be and the same hereby is changed to and established as <u>ROSEWUOD AVENUE</u>. *A446* The name of <u>Clinton St.as</u>shown on map of Tr.No. 5105 re-corded in Bk. 61, pgs. 68 & 69 of Maps, records of L.A.Co., lying westerly of the Wly. Bdy. of the City of L.A., as the same existed on Mar. 19, 1925, be and the same hereby is chang-ed and established as <u>Rosewood Avenue</u>. *A446* The name of <u>Clanter Ave</u>. as shown on map of McNair Place,

The name of <u>Gardner Ave</u>. as shown on map of McNair Place, recorded in Bk. 32, pg. 40 of Maps, records of L.A.Co. be and the same hereby is changed to and established as <u>GARDNER STREET</u> Copied by Wilson Apr. 28, 1925; compared by Leffler. A30

22 PLATTED ON INDEX MAP NO.

- L.Cole July 15, 1925

PLATTED ON ASSESSOR'S BOOK NO. 311 2 BY KINIGHT 218 26

CHECKED BY TTHE CROSS REFERENCED BY MITTICH 10-2-35

MOD

IN RE CHARGE OF NAME OF) ROAD BOOK 31 - PAGE 234 CONCORD TE TO BELL AVE.) April 6, 1925. On tion of Supervisor Woodley, duly seconded and Carried. To ORDERED that the name of <u>Concord Ave.</u>, as shown on map the Florentine Tr., recorded in Bk. 10, pg. 144, of Mana cords of said Co., be and the same hereby is changed to and ELL AVENUE. Copied The Ave. 28, Tere5; compared by Leffler.

- (- **6**-

BYL. Cole June 23, 1925.

83 BY J.Wilson-5-13-26 ESSOR'S BOOK NO.

GROSS REFERENCED BY NITTICH 10-5-85

ROAD BOOK 31 - PAGE 328 April 20, 1925.

of Eugeneteor Cogswell, duly seconded and Min the name of that certain public unward inform as, or called <u>Belleview</u> Sector View Avenue, Compton and Santa T. Venue, Wente Vista Avenue, and 114th The Inglewced and Redondo Road, at or near of Section 5, Township 3 South, Range 14 he Westerly boundary of the City of Ingle Sto

269.

270.		,
		N.
ų ·		
	•	
	wood, and extending from the easterly boundary of said City of	
	Inglewood easterly to the westerly boundary of the City of	
	Los Angeles, and extending from the easterly boundary of said	
	City of Los Angeles, easterly to the westerly boundary of the City of Watts, be, and the same hereby is changed to and es-	、
•	tablished as 114TH STREET.	
	Copied by V.Wilson May 12, 1925; compared by Leffler.	
	PLATTED ON INDEX MAP NO. 26 CLARK 1-13-26	
	CHECKED BY TIHON REFERENCED BY HOUSTON 11-28-25	
•	HATLED ON ASSAMBLING BOOK NOT A START HAT KINGAT STR-1916	
	CHECKED BY TILL TO BEFERENCED BY TOUS 10 11-40-40	(
	400 Bainum 469 Bainum 357 Bainum 5-12-26	
	IN RE CHANGE OF NAME OF)	
	BROOKLYN STREET TO (ROAD BOOK 31 - PAGE 406 MORADA PLACE.) April 27, 1925.	
14. 1	MORADA PLACE.) April 27, 1925. On motion of Supervisor Woodley, duly seconded and	.
	carried, it is ordered that the name of Brooklyn Street: as	
	shown on map of Tract No. 7343, recorded in Book 110, pages	
E.	11 & 12 of Maps, records of Los Angeles County, extending from Hill Avenue easterly fersinales Avenue, be and the same hereby	•
so i	is changed to and established as MORADA PLACE.	
	Copied by Wilson May 27, 1925; compared by Leffler.	
	PLATTED ON INDEX MAP NO. 50 BY LUNT 10-21-25	
923	PLATTED ON INDEX MAP NO. 50 BY LUNT 10-21-25 PLATTED ON ASSESSOR'S BOOK NO. 193 BY Schmacksnooch 275-25	•
97.9 1971 - 1972 - 1973 - 1974 - 1974 - 1974 - 1974 - 1974 - 1974 - 1974 - 1974 - 1974 - 1974 - 1974 - 1974 - 1974 - 1974 - 1974 - 1974 - 1974 - 1974 - 1974 - 1974 - 1974 - 1974 - 1974 - 1974 - 1974 - 1974 - 1974 - 1974 - 1974 -	CHECKED BY TANT COOLS REFERENCED BYWATTICH 10-5-25	•.
	CHECKED BY THE STATE CONTRACTOR DE CONTRACTOR	
	IN RE CHANGE OF NAME OF)	-
	PREUSS ROAD TO SAN (ROAD BOOK 33 - PAGE 24	•
	VICENTE BOULEVARD.) May 4, 1925.	;
#	On motion of Supervisor Cogswell, duly segended and carried it is ordered that the name of Preuss Road, as shown on map of	•
	Tract No. 5039 recorded in Book 62, pages 43 2 44 of Maps	
	records of Los Angeles County, as shown on map of Tract No.3616 recorded in Book 40, page 11 of Maps, records of said county,	•
S. D. S. L.	the bound of the b	
	THAN THE DUISTOIL OI FIGURE MORD. IVING NOTIDERLY OI THE ASSTRTIC.	•
	prolongation of the northerly line of Lot 31 of the Rancho Bodeo de las Aguas as shown on wen recorded in Book 1 mages	
	prolongation of the northerly line of Lot 31 of the Rancho Rodeo de las Aguas as shown on map recorded in Book 1, pages 570 & 571 of Miscellaneous Records of said county, be and the	
	prolongation of the northerly line of Lot 31 of the Rancho Rodeo de las Aguas as shown on map recorded in Book 1, pages 570 & 571 of Miscellaneous Records of said county, be and the same hereby is changed to and establighed as SAN VICENTE BLVD.	
	prolongation of the northerly line of Lot 31 of the Rancho Rodeo de las Aguas as shown on map recorded in Book 1, pages 570 & 571 of Miscellaneous Records of said county, be and the	
	prolongation of the northerly line of Lot 31 of the Rancho Rodeo de las Aguas as shown on map recorded in Book 1, pages 570 & 571 of Miscellaneous Records of said county, be and the same hereby is changed to and establighed as SAN VICENTE BLVD.	
	prolongation of the northerly line of Lot 31 of the Rancho Rodeo de las Aguas as shown on map recorded in Book 1, pages 570 & 571 of Miscellaneous Records of said county, be and the same hereby is changed to and established as <u>SAN VICENTE BLVD</u> . Copied by Wilson May 27, 1925; compared by Leffler.	
	prolongation of the northerly line of Lot 31 of the Rancho Bodeo de las Aguas as shown on map recorded in Book 1, pages 570 & 571 of Miscellaneous Records of said county, be and the same hereby is changed to and established as <u>SAN VICENTE BLVD</u> . Copied by Wilson May 27, 1925; compared by Leffler. ATTED ON INDEX MAP NO. 2 ⁻² 22 EY LEAT 12-18-25 PLATTED ON ASSESSOR'S BOOK NO. 246 By drugt 716 VL	
	prolongation of the northerly line of Lot 31 of the Rancho Rodeo de las Aguas as shown on map recorded in Book 1, pages 570 & 571 of Miscellaneous Records of said county, be and the same hereby is changed to and established as <u>SAN VICENTE BLVD</u> . Copied by Wilson May 27, 1925; compared by Leffler.	
	prolongation of the northerly line of Lot 31 of the Rancho Bodeo de las Aguas as shown on map recorded in Book 1, pages 570 & 571 of Miscellaneous Records of said county, be and the same hereby is changed to and established as <u>SAN VICENTE BLVD</u> . Copied by Wilson May 27, 1925; compared by Leffler. ATTED ON INDEX MAP NO. 2 ⁻² 22 EY LEAT 12-18-25 PLATTED ON ASSESSOR'S BOOK NO. 246 By drugt 716 VL	
	prolongation of the northerly line of Lot 31 of the Rancho modeo de las Aguas as shown on map recorded in Book 1, pages 570 & 571 of Miscellaneous Records of said county, be and the same hereby is changed to and established as <u>SAN VICENTE BLVD</u> . Copied by Wilson May 27, 1925; compared by Leffler. -ATTED ON INDEX MAP NO. 22 EY LUNT 12-18-25 PLATTED ON ASSESSOR'S BOOK NO. 246 By County 216 %. CHECKED BY THE CROSS REFERENCED BY MITTICH 10-5-25 IN RE CHANGING MAME OF ALLEY) ROAD BOOK 32 - PAGE 24	
	IN RE CHANGING MAME OF ALLEY) REC CHARGING MAME OF ALLEY) REC COURT: REC CHARGING MAME OF ALLEY) REC CHARGING MAME OF ALLEY) REC CHARGING MAME OF ALLEY REC CHARGING MAME OF ALLEY REC CHARGING MAME OF ALLEY REC CHARGING MAME OF ALLEY REC CHARGING MAME OF ALLEY CHARTYSDALE COURT: CHECKED BY CONTRACTOR CONTRACTOR CONTRACTOR CONTRACTOR CONTRACTOR CONTRACTOR CONTRACTOR CONTRACTOR CONTRACTOR CONTRACTOR CONTRACTOR CONTRACTOR CONTRACTOR CONTRACTOR CONTRACTOR CONTRACTOR CONTRACTOR CONTRACTOR CONTRACTOR CONTRACTOR CONTRACTOR CONTRACTOR CONTRACTOR CONTRACTOR CONTRACTOR CONTRACTOR CONTRACTOR CONTRACTOR CONTRACTOR CONTRACTOR CONTRACTOR CONTRACTOR CONTRACTOR CONTRACTOR CONTRACTOR CONTRACTOR CONTRACTOR CONTRACTOR CONTRACTOR CONTRACTOR CONTRACTOR CONTRACTOR CONTRACTOR CONTRACTOR CONTRACTOR CONTRACTOR CONTRACTOR CONTRACTOR CONTRACTOR CONTRACTOR CONTRACTOR CONTRACTOR CONTRACTOR CONTRACTOR CONTRACTOR CONTRACTOR CONTRACTOR CONTRACTOR CONTRACTOR CONTRACTOR CONTRACTOR CONTRACTOR CONTRACTOR CONTRACTOR CONTRACTOR CONTRACTOR CONTRACTOR CONTRACTOR CONTRACTOR CONTRACTOR CONTRACTOR CONTRACTOR CONTRACTOR CONTRACTOR CONTRACTOR CONTRACTOR CONTRACTOR CONTRACTOR CONTRACTOR CONTRACTOR CONTRACTOR CONTRACTOR CONTRACTOR CONTRACTOR CONTRACTOR CONTRACTOR CONTRACTOR CONTRACTOR CONTRACTOR CONTRACTOR CONTRACTOR CONTRACTOR CONTRACTOR CONTRACTOR CONTRACTOR CONTRACTOR CONTRACTOR CONTRACTOR CONTRACTOR CONTRACTOR CONTRACTOR CONTRACTOR CONTRACTOR CONTRACTOR CONTRACTOR CONTRACTOR CONTRACTOR CONTRACTOR CONTRACTOR CONTRACTOR CONTRACTOR CONTRACTOR CONTRACTOR CONTRACTOR CONTRACTOR CONTRACTOR CONTRACTOR CONTRACTOR CONTRACTOR CONTRACTOR CONTRACTOR CONTRACTOR CONTRACTOR CONTRACTOR CONTRACTOR CONTRACTOR CONTRACTOR CONTRACTOR CONTRACTOR CONTRACTOR CONTRACTOR CONTRACTOR CONTRACTOR CONTRACTOR CONTRACTOR CONTRACTOR CONTRACTOR CONTRACTOR CONTRACTOR CONTRACTOR CONTRACTOR CONTRACTOR CONTRACTOR CONTRACTOR CONTRACTOR CONT	
	IN RE CHANGING MAME OF ALLEY) REFERENCED BY TO HARFEYSDALE COURT Con motion of Supervisor Cogneell, duly seconded and	
	IN RE CHANGING MAME OF ALLEY) REC CHARGING MAME OF ALLEY) REC COURT: REC CHARGING MAME OF ALLEY) REC CHARGING MAME OF ALLEY) REC CHARGING MAME OF ALLEY REC CHARGING MAME OF ALLEY REC CHARGING MAME OF ALLEY REC CHARGING MAME OF ALLEY REC CHARGING MAME OF ALLEY CHARTYSDALE COURT: CHECKED BY CONTRACTOR CONTRACTOR CONTRACTOR CONTRACTOR CONTRACTOR CONTRACTOR CONTRACTOR CONTRACTOR CONTRACTOR CONTRACTOR CONTRACTOR CONTRACTOR CONTRACTOR CONTRACTOR CONTRACTOR CONTRACTOR CONTRACTOR CONTRACTOR CONTRACTOR CONTRACTOR CONTRACTOR CONTRACTOR CONTRACTOR CONTRACTOR CONTRACTOR CONTRACTOR CONTRACTOR CONTRACTOR CONTRACTOR CONTRACTOR CONTRACTOR CONTRACTOR CONTRACTOR CONTRACTOR CONTRACTOR CONTRACTOR CONTRACTOR CONTRACTOR CONTRACTOR CONTRACTOR CONTRACTOR CONTRACTOR CONTRACTOR CONTRACTOR CONTRACTOR CONTRACTOR CONTRACTOR CONTRACTOR CONTRACTOR CONTRACTOR CONTRACTOR CONTRACTOR CONTRACTOR CONTRACTOR CONTRACTOR CONTRACTOR CONTRACTOR CONTRACTOR CONTRACTOR CONTRACTOR CONTRACTOR CONTRACTOR CONTRACTOR CONTRACTOR CONTRACTOR CONTRACTOR CONTRACTOR CONTRACTOR CONTRACTOR CONTRACTOR CONTRACTOR CONTRACTOR CONTRACTOR CONTRACTOR CONTRACTOR CONTRACTOR CONTRACTOR CONTRACTOR CONTRACTOR CONTRACTOR CONTRACTOR CONTRACTOR CONTRACTOR CONTRACTOR CONTRACTOR CONTRACTOR CONTRACTOR CONTRACTOR CONTRACTOR CONTRACTOR CONTRACTOR CONTRACTOR CONTRACTOR CONTRACTOR CONTRACTOR CONTRACTOR CONTRACTOR CONTRACTOR CONTRACTOR CONTRACTOR CONTRACTOR CONTRACTOR CONTRACTOR CONTRACTOR CONTRACTOR CONTRACTOR CONTRACTOR CONTRACTOR CONTRACTOR CONTRACTOR CONTRACTOR CONTRACTOR CONTRACTOR CONTRACTOR CONTRACTOR CONTRACTOR CONTRACTOR CONTRACTOR CONTRACTOR CONTRACTOR CONTRACTOR CONTRACTOR CONTRACTOR CONTRACTOR CONTRACTOR CONTRACTOR CONTRACTOR CONTRACTOR CONTRACTOR CONTRACTOR CONTRACTOR CONTRACTOR CONTRACTOR CONTRACTOR CONTRACTOR CONTRACTOR CONTRACTOR CONTRACTOR CONTRACTOR CONTRACTOR CONTRACTOR CONTRACTOR CONTRACTOR CONTRACTOR CONTRACTOR CONT	
	IN RE CHANGING MAME OF ALLEY) REFERENCED BY TO HARFEYSDALE COURT Con motion of Supervisor Cogneell, duly seconded and	
	IN RE CHANGING MAME OF ALLEY) REFERENCED BY TO HARFEYSDALE COURT Con motion of Supervisor Cogneell, duly seconded and	
	IN RE CHANGING MAME OF ALLEY) REFERENCED BY TO HARFEYSDALE COURT Con motion of Supervisor Cogneell, duly seconded and	

lying westerly of and adjacent to Lots 121 to 128 inclusive, of Original Sunnyside, as shown on map recorded in Book 7, page 171 of Maps, records of Los Angeles County, be and the same hereby is changed to and established as Harveysdale Court. Copied by Wilson May 27, 1925; compared by Leffler. A PATED ON INDEX MAP NO. 21 24 W CLARK BY Ji homa as to rit. E 16 46 . TO ON ASSESSOR'S BOOK NO 313 DUCED HEFERENCED BYJERTAN TO DEEL 1 4 IN RE CHANGE OF NAME) OF ALLEY TO HANDY ROAD BOOK 52 - PAGE 24 May 4, 1925. DRIVE. ON motion of Supervisor Cogswell, duly seconded and carried, it is ordered that the name of that certain alley lying westerly of and adjacent to Lot 1 of Ferndale, as shown on map recorded in Book 13, page 92 of Maps, records of Los Angeles County, be and the same hereby is changed to and estab-lished as HANDY DRIVE. Copled by Wilson May 27, 1925; compared by Leffler. 5 Forwood 9- 9.25 ATTED ON INDEX MAP NO. G 14: BY RAIDUN 5-15-26 LATTED ON ASSESSOR'S BOOK NO. HECKED BY Jainum O. CES REFERENCED BY/P. COMP. 10 5 25 1 IN RE CHANGE OF NAME) OF FRANCISQUITO AVENUE(ROAD BOOK 32 - PAGE 24 May 4, 1925. TO HARRIS WAY. On motion of Supervisor Cogswell, duly seconded and carried, it is ordered that the name of Francisquito Avenue as described in deed to the County of Los Angeles recorded in Book 4831, page 284 of Official Records of said county, and that the name of that portion of Power Street, as shown on map of Tract No. 718, recorded in Book 17, page 17 of Maps, records of said county, lying within the prolongation of said Francisquito Avenue, be and the same hereby are changed to and established as HARRIS WAY. Copied by Wilson May 27, 1925; compared by Leffler. BY manufe Tetrances 46 PLATTED ON INDEX MAP NO. PLATTED ON ASSESSOR'S BOOK NO. $\frac{70.7}{J_{10}}$ BY. Andersection a second OHECKED BY CROSS REFERENCED BY BATTACH AND A IN RE CHANGE OF NAME OF VIA MIRLO TO HAWTHORNE AVE: GRAND VIEW AVE. TO HAWTHORNE) ROAD BOOK 32 - PAGE 49 May 11, 1925. AVE; HAWTHORNE BLVD. TO VIA LAS VEGAS. On motion of Supervisor Cogswell, duly seconded and carried, it is ordered that the name of Via Mirlo as shown on maps of Tracts Nos. 6887 and 7143, recorded in Book 96, page 28 ef seq. and Book 99, page 46, et seq.respectively, of D-13

272.

Maps, records of Los Angeles County, and as described in deeds to the County of Los Angeler, recorded in Book 3447, page 77, and Book 3497, page 6, both Official Records of said county, and as described in Certificate C 4379 on file in the office of the Registrar of Titles of said county; be and the same hereby is changed to and established as <u>Hawthorne Ayenue</u>.

That the name of Grand View Avenue, extending from State Street, at or near the northeasterly corner of Tract No. 454, as shown on map recorded in Book 15, page 13 of Maps, records of said county, southerly to its southerly terminus in the northerly line of Short Street, vacated, as noted in Road Book 17, page 249 on file in the office of the Board of Supervisors of Los Angeles County, be and the same hereby is changed to and established as Hawthorne Avenue.

That the name of Hawthorne Boulevard as shown on abovementioned map of Tract No. 6887 be and the same hereby is changed to and established as <u>Via Las Vegas</u>. Copied by Wilson May 27, 1925; compared by Leffler.

PLATTED ON INDEX MAP NO.

PLANE SHE SESSOR'S BOOK NO.

27 57 1227 3.12-20 320 - Bainum 5-15-26 BY

Super Carrier

BY CALLANDA CORES

1

THE THEY CONTRACT AND BY GAR A DO - 20

IN RE CHANGE OF NAME OF) DEPOT STREET TO MONTE (ROAD BOO VISTA AVENUE.) May

ROAD BOOK 32 - PAGE 49 May 11, 1925. Corewell, duly seconded

BY

On motion of Supervisor Cogswell, duly seconded and carried, it is hereby ordered that the name of Depot Street extending southerly from the southerly line of Gladstone Avenue, as shown on map of Tract No. 1311, recorded in Book 18, page 50 of Maps, records of Los Angeles County, to the northerly line of Cienega Avenue, as shown on a Supplemental Map of the Replat of the Town of San Dimas, recorded in Book 43, page 70, Miscellaneous Records of said Co., be and the same is hereby changed to and established as <u>MONTE VISTA AVENUE</u>. Copied by Wilson May 27, 1925; compared by Leffler.

-LATTED ON INDEX MAP NO. 44

PLATTED ON ASSESSOR'S BOOK NO.

ONALL STATE TO STOLD REFERENCED BY/WITTILH TO SEE DO

IN RE CHANGE OF NAME OF MONETA AVENUE TO BROADWAY.) On motion of Supervisor Cogswell, duly seconded and carried, it is ordered that the name of Moneta Avenue extending southerly from the northerly line of Ionia Avenue, as shown on map of Tract No. 3216, recorded in Book 33, page 45 of Maps, records of Los Angeles County, to the southerly line of Lot B of Tract No. 819, as shown on map recorded in Book 16, pages 154 and 155 of Maps, records of said county, be and the same is hereby changed to and established as <u>BROADWAY</u>. Copied by Wilson May 27, 1925; compared by Leffler.

TELED ON INDEX MAP NO.

THE ON ASSESSOR'S BOOK NO. ST BY Bainon 5-14-26

BY CARRES SHEET

CONTRACTOR CROSS REFERENCED BY

יינים בשינוניטיייי בענייני יניי, אי שנע יני יי

--- OF HALLS MAP NO.

11110

¢

ditter there

DID NOTE PROCESSESS NOTE STORE

GROSS REFER 1 4.

IN RE CHANGE OF NAME OF BAY STREET TO AYRES AVE., etc.

ROAD BOOK 32 - PAGE 188 June 1, 1925.

On motion of Supervisor Cogswell, duly seconded and carried, it is ordered that the name of Bay Street, as shown on map of Tract 7861, recorded in Book 90, pgs. 27 & 28 of Maps, records of Los Angeles County, and as shown on map of Tract No. 5498 recorded in Book 90, pgs. 10 & 11 of Maps, records of said co., be and the same hereby is changed to and تواريك

established as <u>AYRES AVENUE</u>. That the name of <u>Pearl Avenue</u> as shown on map of Tract Ne. 7782, recorded in Book 85, pg. 63 of Maps, records of said Co., be and the same hereby is changed to and estab-lished as <u>PEARL STREET</u>. That the name of that certain public highway known as Locust Street and Locust Avenue estanding from Category 4365

as Loquot Street and Loquot Avenue, extending from Gateway Blvd. as shown on map of Tract No. 5498, recorded in Book 90, pgs. 10 and 11 of Maps, records of said Co., NEly to Sawtelle A325 Blvd. as shown on map of Tract No. 5842, recorded in Book 66, pg. 8 of Maps, records of said Co., be and the same hereby are changed to and established as PEARL STREET.

That the name of <u>Austin Avenue</u>, as shown on map of Tract No. 6939 recorded in Book 93, pg. 92 of Maps, records of said Co., be and the same hereby is changed to and establish-ed as <u>BROOKHAVEN AVENUE</u>. A325

That the name of <u>Machado Avenue</u> as shown on map of the Mesa Ballona Tract, recorded in Book 5, pg. 184 of Maps,

the Mesa LaBallona Tract, recorded in Book 5, pg. 184 of Maps, recordered said co., be and the same hereby is changed to and established as <u>STANWOOD DRIVE</u>. That the name of <u>McCallum Street</u>, as shown on map of Tract No. 6139, recorded in Book 65, pg. 51 of Maps, records of said Co., be and the same hereby is changed to and establish-ed as <u>STANWOOD DRIVE</u>. That the name of <u>La Ballona Avenue</u>, as shown on map of the Mesa La Ballona Tract, recorded in Book 5, page 184 of Maps, records of said county, be and the same hereby is changed to and established as <u>ROSE AVENUE</u>. A shown on map of Tract No. 6153, recorded in Book 72, page 92 of Maps, records of said Co., and as shown on map of Paramount Square recorded a *A325

of said Co., and as shown on map of Paramount Square recorded in Book 78, page 79 of Maps, records of said county, be and the same hereby is changed to and established as OCEAN PARK A 25 AVENUE.

That thename of Sloan Street as shown on map of said Paramount Square, and as shown on map of Tract No. 7265, re-corded in Book 82, pgs. 20 and 21 of Maps, records of said county, be and the same hereby is changed to and established A325 ć as WESTMINSTER AVENUE.

That thename of Cypress Avenue, extending NEly from . the SWly line of Tract No. 8282, as shown on map recorded in Book 99, pgs. 29 & 30, of Maps, records of said county, to the SWly line of Lot 9 of the Will C. Prather Tract, as shown on map recorded in Nook 16, pg. 80 of Maps, records of said county, be and the same hereby is changed to and established 1315

D-13

273.

274.

as WESTMINSTER AVENUE.

A 37.5 That the name of Palms Drive, as shown on map of Replat of Ocean Park Heights, recorded in Book 6, page 139 of Maps, records of said county, be and the same hereby is changed to and established as <u>CHARNOCK ROAD</u>.

That the name of <u>Rose Avenue</u>, as shown on map of a Replat of Ocean Park Heights, recorded in Book 6, page 199 of Maps, records of said county, be and the same hereby is changed to and established as VICTORIA AVENUE.

A-01-325 That the name of <u>Bungalow Avenue</u>, also known as Bungalow Ave. extending NELY from the most Wly. corner of Lot 14, Block A, East Ocean Park Villa Tract, as shown on map recorded in Book 6, pages 98 & 99 of Maps, records of said county, to the NELY line of Tract No. 7919, as shown on map recorded in Book 103, pages 8 to 10 of Maps, records of said county, be and the same hereby is changed to and established as <u>VICTORIA AVENUE</u>. 4.325 That the name of <u>Parker Place</u>, as shown on map of Tract No. 6933, recorded in Book 76, page 34 of Maps, records of said Co., and as shown on maps of Tract No. 5848, recorded in Book 68, page 34, Book 67, page 57, and Book 61, page 59 of Maps, records of said county, be and the same hereby is changed to and established as <u>REGENT STREET</u>. That the names of <u>Woodlawn Avenue</u> as shown on map of

That the names of woodlawn Avenue as shown on map of Tract No. 7271, recorded in Book 79, page 8 of Maps, records of said county, and Lucille Avenue, as shown on map of Tract No. 7626, recorded in Book 101, pages 89 to 91, records of said Co. ~ be and the same hereby are changed to and established as <u>McCune Avenue.</u> ~ ~~~

A-327 That the name of <u>Miriam Way</u> as shown on map of Tract No. 7919 recorded in Book 103, pages 8 to 10 of Maps, records ~ of seid county, be and the same hereby is changed to and established as <u>MCCUNE AVENUE</u>. That the name of Miriam Way as shown on map of Tract

That the name of Miriam Way as shown on map of Tract No. 7919 recorded in Book 193, pages 8 to 10 of Maps, records of said county, be and the same hareby is shanged to and established as McCune Avenue.

established as <u>McCune Avenue</u>. 3305 That the name of <u>Lucille Avenue</u>, as shown on mop of Tract No. 7408, recorded in Book 96, page 82 of Maps, records for of said county, be and the same hereby is changed to and established as <u>McCUNE AVENUE</u>.

Lished as <u>McCUNE AVENUE</u>. A:325. That the name of <u>Electric Avenue</u> as shown on map of Tract No. 7919 recorded in Book 103, pages 8 to 10, of Maps, records of said county, be and the same hereby is changed to and established as <u>VENICE BOULEVARD</u>.

That the name of Seventeenth Street, as shown on map of Tract No. 7668, recorded in Book 83, pages 1 to 3 of Maps, reords of said county, and as shown on map of Tract No. 6936, recorded in Book 76, page 34 of Maps, records of said county, be and the same is hereby changed to and established as <u>MATTESCN</u> <u>AVENUE</u>.

That the name of Walnut Avenue, extending NEly from Ballona Road No. 2, to Inglewood Blvd. (formerly Lot A) of East Ocean Park Tract, as shown on map recorded in Book 6,

pages 82 & 83 of Maps, records of said county, be and the same hereby is changed to and established as <u>MITCHELL AVENUE</u>. That the name of Rosabell Street, as shown on map of Tract No. 7147, recorded in Book 80, pages 36 & 37 of Maps, records of said county, be and the same hereby is changed to and established as <u>IDA AVENUE</u>. A same That the name of Wayne Avenue as shown on map of Tract No. 7543 recorded in Book 81, page 56 of Maps,

records of said County, be and the same hereby is changed to and established as <u>HERBERT STREET</u>. And

That the names of that certain public highway, heretofore known as <u>Louise Avenue</u>, also known as <u>Oxford</u> <u>Lane</u>, extending from McOonnell Blvd. as shown on map of Tract No. 3617, recorded in Book 68, page 70 of Maps, records of said county, easterly and NEly to Washington Blvd. (formerly Washington Street) as shown on map of Tract No. 2425, recorded in Book 23, page 16 of Maps, records of said county, be and the same hereby are changed to and established as LOUISE AVENUE.

That the name of that certain alley lying Sly of and adjacent to Lots 103, 154 and 204 of Tract No.7135, as shown on map recorded in Book 76, pages 88 & 89 of Maps, records of said county; and that the name of Walnut Court, as shown on map of Tract No. 7358, recorded in Book 84, pages 25 to 28 of Maps, records of said county, be and the same are hereby changed to and established as <u>MAXELLA AVENUE</u>. $A-302^2$ That the name of Oxford Blvd., as shown on map

of Tract No. 7728 recorded in Book 85, pages 49 & 50 of Maps, records of said county, be and the same hereby is changed to and established as <u>Short Avenue</u>.

That the name of <u>Putman Avenue</u>, as shown on map of Tract No. 2425 recorded in Book 23, page 16 of Maps, records of said Co., be and the same hereby is changed to and established as <u>DEL REY BOULEVARD</u>. A^{-101} West

That the name of <u>Del Rey Boulevard</u>, as shown on map of Tract No. 7419, recorded in Book 84, pages 54 & 55 of Maps, records of said county, be and the same hereby is changed to and established as <u>DEL REY BOULEVARD</u>.

That the names of Del Rey Boulevard West, and Del Rey Boulevard East, as shown on map of Tract No. 7026 recorded in Book 79, page 42 of Maps, records of said county, and as shown on map of Tract No. 7749 recorded in Book 86, pages 46 & 47 of Maps, records of said county, be and the same hereby are changed to and established as DEL REY BOULEVARD. $A^{-3.53}$

That the name of Avenue Bonapart as shown on map of Venice Del Rey Tract No. 2, recorded in Book 8, page 33 of Maps, records of said county, be and the same hereby is changed to and established as <u>BONAPARTE AVENUE</u>. A.C.

That the name of <u>Avenue Admiral Togo</u>, as shown on map of <u>Venice Del Rey Tract No. 2</u>, recorded in Book 8, page 33 of Maps, records of said county, be and the same hereby is changed to and established as ADMIRAL AVENUE. And

That thename of Avenue Rubens as shown on map of Venice Del Rey Tract No. 3, recorded in Book 8, page 33 of Maps, records of said county, be and the same hereby is changed to and established as RUBENS AVENUE. A.ICI

A 325 That <u>Summit Avenue</u>, as shown on map of Tract No. 84, recorded in Book 14, page 41 of Kaps, records of said county, be and the same hereby is changed to and established as <u>MALCOLM AVENUE</u>. A 325 That the name of Hacienda Avenue, as shown on

s

~~~ C

map of Tract No. 7408, recorded in Book 96, page 82 of Maps, and Hacienda Court, as shown on map of Tract No. 5172 A.375 recorded in Book 54, page 49 of Maps, both records of said county, be and the same hereby are changed to and established as MALCOLM AVENUE.

275.

Access That the name of Alpha Avenue, extending nwly. from Charnock Road, as shown on map of Tract No. 7265, recorded in Book 82, pages 20 & 21 of Maps, records of said county, to Woodbine Street, as shown on map of Tract No. 6153, recorded in Book 72, page 92 of Maps, records of said county, be and the same hereby is changed to and established as <u>GLENDON AVENUE</u>.

4.3.47 That the names of Alpha Street, as shown on map of Tract No. 7088, recorded in Book 76, page 84 of Maps, Alpha Avenue, as shown on map of Tract No. 7408, recorded in Book 96, page 82 of Maps, and Alpha Avenue, as shown on " map of Midway Park, recorded in Book 22, pages 114 & 115 of Maps, all records of said county, be and the same hereby are changed to and established as <u>GLENDON AVENUE</u>.

.4.325 That the name of <u>Culver Avenue</u>, as shown on map of Midway Park, recorded in Book 32, pages 114 and 115 of Maps, records of said county, be and the same hereby is changed to and established as <u>WESTWOOD BOULEVARD</u>. A.325 That the name of **Girard** Avenue, as shown on map

A-325 That the name of Girard Avenue, as shown on map of Midway Park, recorded in Book 22, pages 114 and 115 of Maps, records of said county, be and the same nereby is changed to and established as <u>MIDVALE AVENUE</u>.

Jack That the names of Langford Street, as shown on map of Tract No. 3939 recorded in Book 93, page 92 of Maps, and as shown on map of Tract No. 6139 recorded in Book 65, page 51 of Maps, and Attridge Street, as shown on map of Tract No. 5848 recorded in Book 67, page 57, Book 61, page 59, of Maps, all of said county, be and the same hereby are changed to and established as <u>KELTON AVENUE</u>.

1\*25 That the names of <u>Brady Street</u>, as shown on map of Tract No. 6939 recorded in Book 93, page 92 of Maps, and of Tract No. 6139 recorded in Book 65, page 51 of Maps, and Findlay Street, as shown on map of Tract No. 5848 recorded in Book 67, page 57, Book 61, page 59, of Maps, all records of said county, be and the same hereby are changed to and established as <u>VETERAN AVENUE</u>.

A 32.5 That the names of Myman Street, as shown on map of Tract No. 6939 recorded in Book 93, page 92 of Maps, and as shown on map of Tract No. 6139 recorded in Book 65, page 51 of Maps; and Edward Street, as shown on map of Tr. No. 5848, recorded in Book 68, page 34 of Maps, all records of said county, be and the same hereby are changed to and established as <u>GREENFIELD AVENUE</u>.

A of Tr.No. 1858 as shown on map recorded in Book 20, page 180 of Maps, records of said county, extending from Venice Blvd. (formerly Electric Ave.) NELY to Charnook Read, as shown on said last mentioned map, be and the same hereby is changed to and established as <u>BENTLEY AVENUE</u>.

map of Tr.No. 7676, recorded in Book 90, page 62 of Maps, records of said county, be and the same hereby is changed to and established as <u>COTNER AVENUE</u>.

That the name of <u>Sycamore Drive</u>, as shown on map of Tr.No. 7749, recorded in Book 86, pages 46 & 47 of Maps, records of said county, be and the same hereby is changed to and established as <u>TULLER AVENUE</u>. A. 30

That the name of <u>Rockwell Avenue</u>, as shown on map of Tract No. 7749, recorded in Book 86, pages 46 & 47 of Maps, as shown on map of Tr.No. 7026, recorded in Book 79, page 42 of Maps, both records of said county, be and

D-13

the same hereby is changed to and established as <u>GLOBE AVE</u>., A325 That the name of <u>Lashbrooke Ave</u>., as shown on map of Tr. No. 8282 recorded in Book 99, pages 29 & 30 of Maps, as shown on map of Tr.No. 7226 recorded in Book 78, page 94 of Maps, both records of said county, be and the same hereby is changed to and established as <u>CORINTH AVENUE</u>. 7215 That the names of <u>Mobile Ave</u>., as shown on map of Tr.No. 5842, recorded in Book 66, page 8 of Maps, <u>Wilson</u> <u>Ave</u>., as shown on map of Tr.No. 8282, recorded in Book 99,

277.

.D-13

pages 39 & 30 of Maps, and as shown on map of Tract No. 7236, recorded in Book 78, page 94 of Maps, <u>Naptune Way</u>, as shown on map of Tr.No. 7919 recorded in Book 103, pages 8 to 10, inc., of Maps, all records of said county, be and the same hereby afe changed to and established as PURDUE AVENUE.

A 324 That the name of 107th Ave. (formerly 106th Ave.) extending from the SELy line of Tr.No. 7888, as shown on map recorded in Book 85, pages 57 & 58 of Maps, NWly to Pico Blvd., as shown on said last mentioned map; the name of Knowles Ave., as shown on map of Tr. No. 8282, recorded in Book 99, pages 29 & 30 of Maps, and as shown on map of  $T_T$ . No. 7223, recorded in Book '78, page 94 of Maps, the name of Clevelly Way, as shown on map of Tr. No. 7919, recorded in Book 103, pages 8 to 10, of Mags. all records of said county, be and the same hereby are changed to and established as BUTLER AVENUE.

A 325 That the name of Eastlane Blvd. as shown on map of Tr. No. 7888 recorded in Book 85, pages 57 & 58 of Maps, records of said county, be and the same hereby is changed to and established as COLBY AVENUE.

map of Tr.No. 3901, recorded in Book 42, page 55 of Maps, records of said county, be and the same hereby is changed to and established as Berryman Avenue. A

A 325' That the name of <u>One Hundred-Eighth Ave.</u>, as shown on map of Tr.No. 5498, recorded in Book 90, pages 10 & 11 of Maps, records of said county, be and the same hereby is changed to and established as <u>COOLIDGE AVENUE</u>. A 325 That the name of <u>One Hundred Minth Ave.</u>, as

shown on map of Tr.No. 5498, recorded in Book 90, pages 10 & 11 of Maps, records of said county, be and the same hereby is changed to and established as <u>FEDERAL AVENUE</u>. <u>A325</u> That the names of <u>Eastlane Ave.</u>, as shown on map of the East Ocean Park Villa Tract, recorded in Book 3,

pages 98 & 99 of Maps, records of said county, and Eastlane Avenue, as shown on map of Tr. No. 7919 recorded in Book 103, pages 8 to 10 of Maps, records of said county, be and the same hereby are changed to and established as McLAUGHLIN AVENUE. A.- 101

That the name of Inglewood Avenue, as shown on map of Tract No. 3901, recorded in Book 42, page 55 of Maps, records of said Co., be and the same hereby is changed to and established as <u>McLAUGHLIN AVENUE</u>.

That the name of One Hundred Tenth Ave., as A.32 . shown on map of Tr.No. 5498 recorded in Book 90, pages 10 & 11 of Maps, records of saidcounty, and Josephine Place as shown on map of Hillcrest Tract, recorded in Book 9, page 62, of Maps, records of said county, be and the same hereby are changed to and established as <u>BARRY AVENUE</u>. 35 That the names of <u>One Hundred-Eleventh Avenue</u>,

as shown on map of Tr. No. 5498, recorded in Book 90, pages

278.

10 & 11, of Maps, records of said county, and Hillcrest Blvd. as shown on map of East Ocean Park Villa Tract, recorded in Book 6, pages 98 & 99 of Maps, records of said county, be and the same hereby are changed to and established as BARRINGTON AVENUE. A - 101 A 325 That the name of One Hundred Fourteenth Avenue,

A 325 That the name of <u>One Hundred Fourteenth Avenue</u>, as shown on map of Tract No. 7861, recorded in Book 90, pages 27 & 28 of Maps, records of said county, be and the same hereby is changed to and established as <u>GRANVILLE</u> <u>AVENUE</u>.

A 32.5 That the names of <u>One Hundred Fifteenth Avenue</u>, as shown on map of Tract No. 7861, recorded in Book 90, pages 27 & 28 of Maps, and <u>115th Ave</u>., as shown on map of Tr.No. 7782, recorded in Book 85, page 63 of Maps, both records of said county, be and the same hereby are changed to and established as <u>WESTGATE AVENUE</u>.

4.325 That the names of One Hundred Sixteenth Avenue, as shown on map of Tract No. 7861, recorded in Book 90, pages 27 and 28 of Maps, and <u>116th Avenue</u> as shown on map of Tr. No. 7782, recorded in Book 85, page 63 of Maps, both records of said county, be and the same hereby are changed to and established as <u>ARMACOST</u> AVENUE.

A 325 That the names of <u>One Hundred Eighteenth Avenue</u>, as shown on map of Tract No. 7861, recorded in Book 90, pages 27 & 28 of Maps, and <u>118th Ave.</u>, as shown on map of Tr. No. 7782, recorded in Book 85, page 63 of Maps, both records of said county, be and the same hereby are changed to and established as <u>BUNDY DRIVE</u>. A 3.5 That the names of <u>One Hundred Nineteenth Avenue</u>, as shown on map of Tract No. 7861, recorded in Book 90,

A. 7.5 That the names of <u>One Hundred Mineteenth Avenue</u>, as shown on map of Tract No. 7861, recorded in Book 90, pages 27 & 28 of Maps, and <u>119th Ave.</u> as shown on map of Tr. No. 7782, recorded in Book 85, page 63 of Maps, both records of said county, be and the same hereby are changed to and established as <u>AMHERST AVENUE</u>.

A.\*15 That the names of <u>OnecHundred Twentieth Avc.</u>, as ehown on map of Tr.No. 7861 recorded in Book 90, pages 27 & 28 of Maps, and <u>120th Ave</u>. as shown on map of Tr. No. 7782, recorded in Book 85, page 63 of Maps, both records of said Co., be and the same hereby are changed to and established as WELLESLEY AVENUE.

A.215 434 That the names of that certain public highway known as <u>Ballona Road No. 2</u>, <u>Ballona Road #2</u>, and that portion of <u>National Blvd</u>. lying adjacent to and SWly of Lot 1 of Tr.No. 6437, as shown on map recorded in Book 69, page 25 of Maps, records of said county) extending from Pico Blvd. as shown on map of Tr.No. 7861, recorded in Book 90, pages 27 & 28 of Maps, records of said county, SEly to Washington Blvd. as shown on map of Tr.No. 7863, recorded in Book 93, pages 26 & 27 of Maps, records of said county, be and the same hereby are changed to and established as <u>CENTING 1- AVENUE</u>.

That the name of Evanston Avenue, as shown or map of Tr.No. 6052, recorded in Book 67, pages 71 & 72, of Maps, records of said Co., be and the same hereby is changed to and established as <u>COLONIAL AVENUE</u>.

That the name of Chase Avenue, as shown on map of Tr.No. 7863, recorded in Book 93, pages 26 & 27 of Meps, recorde of said Co., be and the same hereby is changed to and established as <u>COLONIAL AVENUE</u>. That the name of <u>Roseboro Avenue</u> as shown on map of Tract No. 7336, recorded in Book 90, page 60 of Maps, and the name of Roseboro Ave., as shown on map of the Roseboro Villa Tract, recorded in Book 6, page 72 of Maps, both records of said Co., be and the same hereby are changed to and established as <u>WASATCH AVENUE</u>. 279.

That the name of that certain unnamed public highway, formerly Lot D of the Venice View Heights Tract, as shown on map recorded in Book 8, page 34 of Maps, records of said co., be and the same hereby is named and established as WASATOH AVENUE.

of Tr.No. 7336, recorded in Book 90, page 60 of Maps, records of said co., be and the same hereby is changed to and established as <u>BOISE AVENUE</u>.

That the name of that certain public highway heretofore unnamed, extending NWly from Windward Aye., as shown on map of Tr.No. 6052, recorded in Book 67, pages 71 & 72 of Maps, records of said county, to its NWly terminus at or near Lot 16, Block C, of Venice View Heights. Tract, as shown on map recorded in Book 8, page 34 of Maps, records of said county, be and the same hereby is named and established as FRANCES AVENUE.

That the name of that certain public highway dedicated as Alley by the Roseboro Villa Tract, recorded in Book 6, page 73 of Maps, and by Del Mar, recorded in Book 10, page 76 of Maps, both records of said county, extending SEly from Venice Blvd. formerly Electric Ave. as shown on said maps to Fink Street, as shown on said last mentioned map of Del Mar, be and the same hereby is named and established as <u>FRANCES AVENUE</u>.

named and established as <u>FRANCES AVENUE</u>. That the names of <u>Irma Street</u>, as shown on map of Tr.No. 5951, recorded in Book 77, page 72 of Maps, records of said co., and Irma Street, as shown on map of Tr.No. 2453, recorded in Book 24, page 25 of Maps, records of said co., be and the same hereby are changed to and established as <u>MEIER STREET</u>.

That the name of <u>Burbank Avenue</u> extending from Zanja Street, as shown on map of said Tract No. 5951, recorded in Book 77, page 72 of Maps, records of said county, SEly to the SEly line of Tr.No. 7728, as shown on map recorded in Book 85, pages 49 & 50, of Maps, records of said county, be and the same hereby is changed to and established as MOORE STREET. A-JEC

That the names of that certain public highway heretofore known as, called or named <u>Beethoven Avenue</u>, <u>Gertrude Avenue</u>, <u>Beethoven Street</u>, <u>Bethoven St.</u> or <u>Beethoven St.</u> extending SEly from the SEly line of Tract No. 8395, as shown on map recorded in Book 95, pgs. 4 & 5 of Maps, records of said Co., to Oxford Blvd. as shown on map of Tr. Mo. 7728, recorded in Book 85, pgs. A 352 49 & 50 of Maps, records of said county, be and the same hereby are changed to and established as <u>BEETHOVEN STREET</u> A.

That the name of <u>Gore Avenue</u>, as shown on map of Tract No. 5951, recorded in Book 77, page 72 of Mape, records of said county, be and the same hereby is changed to and established as <u>ALLA ROAD</u>. That the names of Santa Monica Ave., also known

That the names of Santa Monica Ave., also known as Santa Monica Avenue, extending SEly from Zanja Street, as shown on map of Tract No. 5951 recorded in Book 77, pg. 72 of Maps, records of said county, to Maxella Avenue, as

280.

shown on map of Tract No. 6735 recorded in Book 77, pgs. 99 & 100 of Maps, records of said county, be and the same hereby are changed to and established as <u>Redwood Avenue</u>.

280.

That the name of that certain public highway, heretofore unnamed, known as Westminster Ave., and extend-ing SWly from Centinela Ave., formerly Ballona Road No. 2, as shown on map of the Venice View Heights Tract, recorded in Book 8, page 34, of Maps, records of said county, to the NEly line of Frances Ave., as described in a deed to L.A. Co., recorded in Book 2745, page 165 of Deeds, records of said county be and the same hereby is named and established as <u>WESTMINSTER AVENUE</u>. That the name of that certain public highway

heretofore unnamed, known as <u>Windward Avenue</u>, and extending SWly from Centinela Avenue, formerly Ballona Road No. 2, as shown on map of the Venice View Heights Tract, recorded in Book 8, page 34 of Maps, records of said county, to the NEly line of Frances Ave., as described in a deed to L.A. Co., recorded in Book 2745, page 165 of Deeds, records of said county, be and the same hereby is named and established as WINDWARD AVENUE.

As with Durand Avenue, as A 22.6 That the name of <u>One Hundred Twelfth Avenue</u>, as shown on map of Tract No. 5498, recorded in Book 90, pgs. 10 & 11 of Maps, records of said county, be and the same hereby is changed to and established as <u>STONER AVENUE</u>.

That the name of Richard Wagner Street, as shown on map of Venice Del Rey Tract, recorded in Book 6, page 135 of Maps, records of said county, be and the same hereby is changed to and established as <u>WAGNER STREET</u>. 4032 That the name of <u>Linblade Drive</u> as shown on map. of Tract No. 6051, recorded in Book 99, pages 31 & 32 of Non-the same hereby is

haps, records of said county, be and the same hereby is changed to and established as <u>LINDBLADE DRIVE</u>. That the names of that certain public highway,

heretofore unnamed, known as <u>Automobile Boulevard</u>, <u>Speedway</u>, <u>Del Rey Blvd.</u>, <u>Automobile Speedway</u>, <u>Del Rey B'l'v'd.</u>, or <u>Auto Blvd.</u>, extending SWly from Centinela Ave., as shown on map of Tr.No. 7829 recorded in Book 86, pgs. 87 & 88 of Maps, records of said county, to the NWly line of Playa Street, as shown on map recorded in Book 4049, page 267 of Deeds, records of waid county, be and the same hereby are obspeed 

from Inglewood Boulevard as shown on map of Tract No. 8034, recorded in Book 106, pages 49 and 50 of Maps, records of said county to Sabichi St. as shown on map of Tract No. 784, recorded in Book 16, page 56, of Maps, records of said county, be and the same hereby is changed to and established as <u>RUSSEL\_STREET.</u> J. 302 Copied by H.Wilson July 8,1925; compared by B.Leffler.

23

مه ميو <del>مورد و در مي در بر محمد و محمد و مع</del>دي

. CHINDEX MAP NO.

1 AF .....

For wood - 9 16 25. **BY: BY: B**  IN RE CHANGE OF NAME ) OF PALOMA AVENUE AND ( ROSSITER STREET TO ) 111th PLACE. (

ROAD BOOK 32 - PAGE 242 June 15, 1925.

On motion of Supervisor Cogswell, duly seconded and carried, it is ordered that the names of that certain public highway known as <u>Paloma Avenue and Rossiter Street</u>, extending from the easterly boundary of the City of Los Angeles (Shoe String Strip) at or near the NEly corner of Lot 45, of Bowens Main Moneta and Figueroa Tract, as shown on map recorded in Book 11, page 85 of Maps, records of L.A.Co.; Ely and NEly to the NEly terminus of said Rossiter Street at or near the SEly corner of Block 41, of Tr. No. 6478, as shown on map recorded in Book 68, page 93, etseq., of Maps, records of said County, be and the same hereby are changed to and established as <u>lith PLACE</u>.

That the name of Homeward Avenue, extending from the above mentioned easterly boundary of the City of Los Angeles, at, or near the NEly corner of Lot 90, of above mentioned Bowens Main Moneta and Figueroa Tract, Ely. to South Park Avenue, as shown on map of Tract No. 4449, recorded in Book 48, page 44 of Maps, records of said county; and that the name of Homeward Avenue, as shown on map of Tract No.3754 recorded in Book 41, page 7 of Maps, records of said county, be, and the same hereby is changed to and established as 112th STREET.

That the name of <u>Goss Avenue</u>, extendint from above mentioned Ely. boundary of the City of Los Angeles, at, or near the NEly corner of Lot 133 of above mentioned Bowens Main Moneta and Figueroa Tract, Ely. to Del Mar Place, as shown on above mentioned map of Tract No. 4449, and that the name of <u>Goss Avenue</u>, as shown on above mentioned map of Tract No. 3754, be, and the same hereby is changed to and established as <u>ll3th STREET</u>.

That the name of that certain public highway heretofore unnamed, known as or called Hyde Park Road, or Monte Vista Avenue, extending from above mentioned Easterly boundary of the City of Los Angeles, at, or near the SEly corner of Lot 138, of above mentioned Bowens Main Moneta and Figueroa Tract, Ely. to Central Avenue, at, or near the SEly corner of Lot 34, of Tract No. 7137, as shown on map recorded in Book 76, page 16 of Maps, records of said county, be, and the sare hereby is changed to and established as <u>114th Street</u>. Copied by H. Wilson July 8, 1925; compared by B.Leffler.

and a set to Afor ORDSS HEFT I BE Mathin of the 25

IN RE CHANGE OF NAME OF) STORY CIRCLE TO ALMA ROAD BOOK 32 - PAGE 299 June 22, 1925. On motion of Supervisor Cogswell, duly seconded and

carried, it is ordered that the name of <u>Story Circle</u> extending from Alma Street northerly to the southerly prolongation of Qthe westerly line of Lot 27, Block 5 of Tract No. 5750, as shown on map recorded in Book 62, pages 74 to 85, inc., of

D-13

Maps, records of L.A. Co., be, and the same hereby is changed to and established as <u>ALMA STREET</u>.  $\mathcal{A}_{+}$ .  $\mathcal{A}_{-}$ . That the name of that certain public highway known

That the name of that certain public highway known as, or called, <u>Hicks Street</u>, <u>Bishop Lane</u>, and <u>Story Circle</u>, extending Nly. from Ramona Blvd. to the Sly. prolongation of the Wly. line of Lot 27, Block 5 of Tr. No. 5750, as shown on ap recorded in Book 62, pages 74 to 85, inc., of Maps, records of said county, be and the sime hereby is changed to and established as <u>HICKS STREET</u>.  $\mathcal{A} \neq 33$ That the name of Smith Circle, lying adjacent to the SELV and ELV. lines of Block 7. and adjacent to the NLV. line

That the name of Smith Circle, lying adjacent to the SEly and Ely. lines of Block 7, and adjacent to the Nly. line of Lot 9, Block 6, all of Tract No. 5750, as shown on map recorded in Book 62, pages 74 to 85, inc., of Maps, records of said county, and extending from the Nly. prolongation of the Wly.line of Lot 1, Block 6 of said last mentioned Tract to Dickson Circle, as shown on said last mentioned map, be and the same hereby is changed to and established as DODDS STREET. A.4.3.3

That the name of <u>Smith Circle</u>, lying adjacent to the SWly and NWly lines of Block 7 of Tract No. 5750, as shown on map recorded in Book 62, pages 74 to 85, inc. of Maps, records of said county, and extending from the Nly. prolongation of the Wly. line of Lot 1, Block 6, of said last mentioned tract to the Nly. prolongation of the Ely. line of Lot 5, Block 7 of said last mentioned tract, be and the same hereby is changed to and established as <u>DODDS CIRCLE</u>. A. 433 That the name of <u>Gananl Street</u> extending Nly. from the

That the name of Ganahl Street extending Nly. from the NWly prolongation of the SWly line of Lot 1, Block 16, to Marengo Street, all as shown on map of Tract No. 5750, recorded TM Book 62, pages 74 to 85 inc., of Maps, records of said county; the name of Smith Street, as shown on map of Tract No. 6332, recorded in Book 67, pages 89 to 97 inc., of Maps, records of said county; and the name of McKee Street, as shown on map of Tract No. 6333 recorded in Book 71, pages 11 to 14, of Maps, records of said county, be and the same hereby are changed to and established as DITMAN STREET. A. -433 That the name of McEse 2, pages 74 to 85, inc., of

That the name of <u>Meisner Place</u> as shown on map of Tract No. 5750, recorded in Book 62, pages 74 to 85, inc., of Maps, records of said county; that the name of Flores Street extending Nly. from Gage Street to the SEly prolongation of the NEly line of Lillian Way, as shown on map of Tract No. 5920 recorded in Book 65, pages 33 to 41 incl. of Maps, records of said county; and the name of Lillian Way, as shown on said last mentioned map, be and the same hereby are changed to and established as ROWAN AVENUE. A.433

lished as <u>ROWAN AVENUE</u>. A 433 That the name of Hollenbeck Street as shown on map of Tract 5750 recorded in Bock 52, pages 74 to 85 incl. of Maps, records of said county, and the name of <u>Hollenbeck Street</u> extending NEly from Gage Street to La Veque Street, as shown on map of Tract No. 5920, recorded in Book 65, pages 33 to 41 incl. of Maps, records of said county, be and the same hereby is changed to and established as <u>EASTMANT STREET</u> A 433 That the name of that portion of Grace Circle lying

That the name of that portion of Grace Circle lying adjacent to the Ely. line of Block 22 of Tract No. 5930, as shown on map recorded in Book 65, pages 33 to 41, inc., of Maps, records of said county, and extending Nly. from the northerly from the Nly. prolongation of the center line of Herbert Street on the south, to a straight line which joins the most Nly. corner of Lot 3 of said last mentioned block with the most Sly. corner of Lot 13, Block 20 of said last mentioned tract, be and the same hereby is changed to and established as <u>HERBERT STREET</u>. That the name of that portion of Grace Circle, lying adjacent to the Wly. line of Block 22 of Tract No. 5920, as shown on map recorded in Bock 65, pages 33 to 41, incl. of Maps, records of said county, and extending Wly. and Nly. from the Nly. prolongation of the center line of Herbert St. on the south, to a straight line which joins the most Nly. corner of Lot 3 of said last mentioned block with the most Sly. corner of Lot 16, Block 20 of said last mentioned tract, be and the same hereby is changed to and established as <u>HERBERT CIRCLE</u>. A = 433

That the name of Dwiggins Street, as shown on ma, of Tract No. 5920, recorded in Book 65, pages 33 to 41, incl. of Maps, records of said county, and extending NEly from a straight line which joins the most Ely. corner of Lot 1, Block S of said last mentioned tract, with the most Wly.extremity of Lot 1, Block 9 of said last mentioned tract, be and the same hereby is changed to and established as LA VEQUE STREET.

1

284.

That the name of Medford Street, formerly known as Bridge Street, as shown on map of Tract Nc. 6332, recorded in Book 67, pages 89 to 97 inc. of Maps, records of said county, of and extending Sly. from a straight line which joins the most Wly. corner of Lot 31, Block 1 of said last mentioned tract, with the most Ely. corner of Lot 66, Block 2 of said last mentioned tract, to a line which joins the most SWly extremity of a curve in the southerly line of Lot 1, Block 11 of said last mentioned tract, with the most Sly. corner of Lot 108 of Tract No. 6144, as shown on map recorded in Book 66, pages 29 to 32 inc., of Maps, records of said county, be and the same hereby is changed to and established as <u>BRIDGE STREET</u>. A. +33

That the name of Ramona Place as shown on map of Tract No. 6480 recorded in Book 79, pages 31 to 38, inc. of Maps, records of said county, be and the same hereby is changed to and established as <u>BRIDGE STREET</u>.  $\mathcal{A} \neq \mathcal{F}\mathcal{F}\mathcal{F}$ That the name of <u>Ellison Street</u>, as shown on map of Tract No. 6332, recorded in Book 67, pages 89 to 97 inc. of Maps, records of said county, extending from a straight line which joins the SWIN corner of Let 24 Block 2 of said lest

That the name of <u>Ellison Street</u>, as shown on map of Tract No. 6332, recorded in Book 67, pages 89 to 97 inc. of Maps, records of said county, extending from a straight line which joins the SWly corner of Lot 24, Block 2 of said last mentioned tract, with the NEly corner of Lot 15, Block 8 of said last mentioned tract, SEly to the Nly. line of Whiteside Ave., as shown on said last mentioned map; be and the seme hereby is changed to and established as <u>ATTRIDGE AVENUE</u>. A.4.33

That the name of that certain public highway beretofore unnamed, extending NWly from Ramboz Drive to Blair Street as shown on map of Tract No. 6430 recorded in Book 79, pages 31 to 38 inc., of Maps, records of said county, and as shown on map of Tr. No. 5920, recorded in Book 65, pages 33 to 41, of Maps, records of said county, be and the same hereby is established as <u>RAMBOZ PLACE</u>.  $A + 3 \beta$ That the name of Blair Street, as shown on map of Tract No. 6480, recorded in Book 79, pages 31 to 38 incl. of

That the name of Blair Street, as shown on map of Tract No. 6480, recorded in Book 79, pages 31 to 38 incl. of Maps, records of said county, and as shown on map of Tract No. 5920, recorded in Book 65, pages 33 to 41 incl. of Maps, records of said county, extending from a straight line which joins the most Ely. corner of Lot 9, Block 5, of said last mentioned tract, with the most SW1y extremity of Lot F of said last mentioned tract, NEly and N1y. to Woolwine Drive, as shown on aforesaid map of Tr. No. 6480, be and the same hereby is changed to and established as <u>RAMBOZ PLACE</u>. A.

That the name of Ramboz Drive, as shown on map of Tract No. 6480, recorded in Book 79, pages 31 to 38, inc. of 03

S Q

35

283.

Maps, records of said county, extending from a line which joins the most Sly. corner of Lot 512 of said last mentioned tract, with the most Wly. extremity of Lot 453 of said last mentioned tract, Nly. to the NEly prolongation of the NWly line of Lot 303 of said last mentionedtract, be and the same hereby is changed to and established as <u>BONNIE BEACH PLACE</u>. A 133

That the name of <u>Coverly Avenue</u>, as shown on map of Tract No. 6480, recorded in Book 79, pages 31 to 38, inc. of Maps, records of said county; the nameof Coverly St. as shown on map of Tract No. 6332, recorded in Book 67, pages B9 to 97, inc. of Maps, records of said county; Coverly Street as shown on map of Tract No. 7812 recorded in Book 82, pages 1 to 7 inc. of Maps, records of said county, the name of Coverley Avenue, also known as Coverly Street, as shown on map of Tract No. 6333 recorded in Book 71, pages 11 to 14 incl., of Maps, records of said county; and the name of Coverly Avenue, as shown on map of Tract No. 6479 recorded in Book 75, pages 1 to 5 inc., of Maps, records of said county, be and the same hereby are changed to and established as <u>BONNIE BEACH</u> <u>PLACE.</u> A. A 33

and the same hereby are changed to and established as BONNIE BEACH PLACE. A. A33That the name of Cooper Street as shown on map of Tract No. 6479 recorded in Book 75, pages 1 to 5, of Maps, records of said county, be and the same hereby is changed to and established as <u>KNOWLES STREET</u>. A. A33That the name of Utation Dates and the same hereby is changed to and established

That the name of Vista Drive, as shown on map of Tract No. 6480, recorded in Book 79, pages 31 to 38 inc., of Maps, records of said county, and as shown on map of Tract No. 6481, re cords in Book 90, pages 74 to 77 inc. of Maps, records of said county, and the name of Coniff Place, as shown on map of Tract No. 7812 recorded in Book 82, pages 1 to 7 inc. of Maps, records of said county, be and the same hereby are changed to and established as <u>CARMELITA AVENUE</u>. A.433 Secasar for Maps of Mass of period the Mars 1973.

A46/ That the names of that certain public highway known as Helen Avenue and Rogers Avenue, extending from the northerly line of Ramona Avenue, northerly to a line which joins the lost westerly corner of Lot 114 of Tract No. 7813, as shown on map recorded in Book 99, pages 95 to 98 inc. of Maps, records of said county, with and is tangent to the northerly line of Lot 85 of said last mentioned tract, all as shown on said last mentioned map, be and the same hereby are changed to and established as <u>HELEN DRIVE</u>.

That the name of the southerly portion of Tarzon Circle, extending from a line which joins the most westerly corner of Lot 209 of Tract No. 7813, as shown on map recorded in Book 99, pages 95 to 98, inc. of Maps, records of said county, with and is tangent to the southerly line of Lot 203 of said last mentioned tract, southerly and easterly to the northerly prolongation of the westerly line of Rollins Drive, all as shown on said last mentioned map, be and the same hereby is changed to and established as <u>STERLE</u> AVENUE.

That the name of Van Pelt Street, as shown on map of Tract No. 6480 recorded in Book 79, pages 31 to 38 inc. of Kaps, records of said county, and the name of Rogers Place, as shown on mep of Tract No. 7812, recorded in Book 82, pages 1 to 7, inc., of Kaps, records of said county, be and the same hereby are changed to and established as HAZARD STREET.  $\mathcal{A}, \mathcal{A}, \mathcal{A}$ 

That the name of Mandalay Drive as shown on map of Tract No. 7812 recorded in Book 82, pages 1 to 7 inc., of Mape, records of said county, extending from the Wly. prolongation of the Nly. line of Lot 371 of said last mentioned tract, to the Sly. line of Cotton Avenue, as shown on said last mentioned map, be and the same hereby is changed to and established as <u>GRAVOIS AVENUE</u>.

AA.13

205.

20 QD

SON

That the name of <u>Buelah Circle</u> as shown on map of Tract No. 6480 recorded in Book 79, page 31 to 38 of Maps, records of said county, extending from the Nly. prolongation of the Wly. line of Lot 563 of said last mentioned tract, Nly. to the Nly. prolongation of the Ely. line of Geraghty Street, as shown on said last mentioned map, be and the same hereby is changed to and established as <u>BUELAH STREET</u>. A. 433

That the name of <u>Dickson Circle</u> as shown on map of Tract No. 5750, recorded in Book 62, pages 74 to 85 inc., of Maps, records of said county, extending from a straight line which joins the most Sly. corner of Lot 1, Block 6, of said last mentioned tract with the NWIY extremity of Lot 5, Block 5 of said last mentioned tract, Nly. to the Nly. prolongation of the Wly. line of not 14, Block 8 of said last mentioned tract, be and the same hereby is changed to and established as <u>DICKSON STREET</u>. A. 433 That the name of <u>Baker St</u>. extending from the Ely. boundary of the City of Los Angeles (as the same existed on

boundary of the City of Los Angeles (as the same existed on June 10, 1925) Ely. to Marianna Avenue, as shown on map of Tract No. 6479 recorded in Book 75, pages 1 to 5 inc., of Maps, records of said county, be and the same hereby is changed to and established as WORTH STREET. A. 433 That the name of that portion of Baker Street, as shown on map of Tract No. 6333 recorded in Book 71, pages 11 to 14 inc., of Maps, and as shown on map of Tract No. 6479, recorded in Book 75, pages 1 to 5 inc., of Maps, both records of said county, lying Sly. of the boundary of the City of Los Angeles, as the same existed on June 16, 1925, be and the same hereby is changed to and established as WORTH STREET. same hereby is changed to and established as WORTH STREET. A.

Los Angeles, as the same existed on June 16, 1925, be and the same hereby is changed to and established as WORTH STREET. That the name of Fowler Ave. extending from Medford St. (formerly known as Eridge St.) Ely to Coverly St. LEOrmerly known as Coverley Ave.) as shown on map of Tr. No. 6335 feoorded in Bk. 71, pages 11 to 14 of Maps, and as shown on map of Tr.No. 6332, recorded in Bk. 67, pages 89 to 97, Inc. of Maps, records of said Co; and the name of Eowler Ave. is shown on map of Tr.No. 6479 recorded in Bk. 75, pages 1 is inc. of Maps, records of said Co; be and the same heren are changed to and established as <u>MEDFORD STREET</u>. Arg. That the name of Rogers Arenue, as shown on map of Tract to Tall, recorded in Bk. 99, pages 95 to 98 inc. of Add. Maps feedras of said Co., extending from a straight line which east the motioned tract, Ely. to the Ely. bdy of Maps feedrad as <u>Cortor of Lot 114 of said last</u> mant the fact with and is tangent to the northerly line of Lates blished as <u>COTTON AVENUE</u>. That the name of Taylor Drive as shown on map of Taket the name of Taylor Drive as shown on map of that statistical as the motioned tract, Ely. to the Ely. bdy of Maps feedrade in Bk. 99, pages 95 to 98 inc. of Arder Maps feedrade statistical as <u>ROCENS AVENUE</u>. That the name of Taylor Drive as shown on map of That as stablished as <u>ROCENS AVENUE</u>. That the name of the northerly portion of <u>Tarzon</u> Guide as statistical as the most Nly. corner of Lot 230 of said lest matter i line which joins the most Nly. corner of Lot 230 of said lest mentioned tract with and is tangent to the Sly. Ard. Inc. of Maps, records of said co., extending from a straight line which joins the most Nly. corner of Lot 230 of said lest mentioned tract with the same hereby is changed Ø

pages mentioned tract with the most southerly point of Lot 187 of said hert mentioned tract, be and the same hereby is changed

**4 0 0 8** 

to and established as <u>TARZON STREET</u>. 5/4 360 That the name of <u>Dickson Circle</u> extending Ely. from the Nly. prolongation of the Wly. line of Lot 7, Block 9 of Tr.No. 5750, as shown on map recorded in Bk. 62, pages 74 to 85 inc. of Maps, records of said co., to the Nly. prolongation of the Ely. line of Lot 12 of said last mentioned Block 9, be and the same hereby is changed to and established as STORY STREET AND AT A

That the name of Flores Street, extending from the northwesterly prolongation of the southwesterly line of Lot 23, Block 6 of Tr. No. 5920, as shown on map recorded in Bk. 65, pages 12,

Block 6 of Tr. No. 5930, as shown on map recorded in BK. co, pages
 33 to 41 of Maps, records of said county, to Ramona Place, as
 shown on said last mentioned map, be and the same hereby is changed of and established as WOOLWINE DRIVE. A. 433
 That the name of Blair Street, as shown on map of Tr.
 No. 5920, recorded in Bk. 65, pages 33 to 41, inc. of Maps,
 N records of said county, and the name of Miller Place, as shown on
 Maps, records of said county, and the same hereby are changed.

Nape, records of said county, be and the same hereby are changed. Nape, records of said county, be and the same hereby are changed. To and established as <u>RAMBOZ DRIVE</u>. A. 433 A-461 That the name of <u>Milburn Drive</u>, as shown on map of Tr.No. 6481, recorded in Bk. 90, pages 74 to 77, inc. of Maps, records of said Go., extending from a straight line which joins the most Nly. corner of Lot 574 of said last mentioned tract with the most Sly. point of Lot 307, said last mentioned tract, in a general Elv. direction to a line which joins the most Sly. corner general Fly. direction to a line which joins the most Sly. corner of Lot 414 of said last mentioned tract with the most NWly point in the NWly line of Lot 388 of said last mentioned tract, whe and

the same hereby is changed to and established as <u>MACHADO</u> STREET. That the name of <u>La Vecue Street</u>, as shown on map of Tr. No. 5920, recorded in Bk. 65, pages 33 to 41 inc. of Maps, records of said Co., extending from a straight line which joins the most Wly. corner of Lot 6, Block 7 of said last mentioned tract with the most northerly point in Lot 1, Block 12 of said last mentioned tract, Ely. to a straightline which joins the NWLy corner of Lot 4, Block 13 of said last mentioned tract with the most WLy. point of Lot 1, Block 11 of said last mentioned tracty the name of <u>derome Street</u>, as shown on said last mention-ed map, extending Ely. from Dwiggins St. to Stringer St. as shown on said last mentioned map; the name of <u>Stringer St</u>, as shown on map of Tract No. 5920, recorded in Bk. 65, pages 33 to 41 inc. at Maps, and as shown on map of Tr.No. 6480, recorded in Bk. 79, son a straight line which joins the most why. corner of Lot 13, Block 10 of aforesaid Tr.No. 5920, with the most Fly. point of Lot 15, Block 11 of said last mentioned tract, Ely. to Alta Cir-cle as shown on map of said Tr.No. 5480; and the name of Alta Circle as shown on map of said last montioned tract, be and the A4 same hereby are changed to and established as <u>DWIGGINS STREET</u>. That the name of La Verae Street extending from Dwiggins

Street to Hollenbeck Street, as shown on map of Tract No. 5920, recorded in Book 65, pages 33 to 41 inc. of Maps, records of said Co, the name of Hollenbeck Street extending from a straight line which joins the most Wly corner of Lot 14, Block 14of said last mentioned tract with the most Nly, point in the Nly. line of bot 8, Block 13 of said last mentioned tract, NEly (elso as shown on map of Tract No. 6480, recorded in Book 79, pages 31 to 38, inc. of Maps, records of said Co.) to the Ely, prolongation of the Nly. line of Lot 9, Block 10 of sforesaid Tr.No. 5920, be and the same hereby is changed to and stablished as BOSTWICK A.433 加速的國家自由市場 STREET.

That the name of Gage Street as shown on map of Tract No. 5920, recorded in Book 65, pages 33 to 41 inc. of Meps, records of said Co., extending from a straight line Which joins the most westerly corner of Lot 7, Block 1 of said last mentioned tract, with the most westerly point of Lot 3, Block 23 of Tr.No. 5750, as shown on map recorded in Book 62, pages 74 to 85 inc. of Maps, records of said Co., Ely. to Hollenbeck St. as shown on aforesaid map of Tract No. 5920; the name of Gage St., as shown on map of Tr. No. 5750, recorded in Book 62, pages 74 to 85 inc. of Maps, records of said Co. extending from Hicks St. to Ramona Blvd. as shown on said last mentioned map; the name of <u>Martin St</u>. as shown on map of said Tr.No. 5920, extending from Stringer St. to Coates St. as shown on said last mentioned map, be and the same hereby is changed to and established as <u>POMEROY AVENUE</u>. A. 433 to and established as <u>POMEROY AVENUE</u>. A. 433 That the name of <u>Rowan Avenue</u> extending from Ramona

Blvd. SEly to Meisner Pl. as shown on map of Tr. No. 5750, recorded in Book 62, pages 74 to 85 inc. of Maps, records of said county; the name of <u>De Germo Drive</u>, extending from the SELV prolongation of the SWLY line of Lot 26, Block 26 of said last mentioned tract, ELV. to Hollenbeck Street, as shown on said last mentioned map; and the name of Williams Street, as shown on map of Tract No. 5920, recorded in Book 65, pages 33 to 41 of Maps, records of said county, extending from Herbert Street Ely, to a straight line which joins the most Ely. corner of Lot 9, Block 17 of said last mentioned tract, with the most Nely point in the Nly. line of Lot 15, Block 21 of said last

Nely point in the Niy. Line of Lot 15, Block 21 of said last mentioned tract, be and the same hereby are changed to and establianed as <u>MEISNER STREET</u>. A 433 Asis That the name of <u>Remboz Way</u>, as shown on map of Tract No. 6490, resented in Book 79, pages 31 to 38 inc. of Maps, or records of said county, extending from a streight line which joins the most Fly; corner of Lot 522 of said last mentioned tract site the feet of Niy. point of Lot 617 of said last mentioned of tract site the same hereby is changed to and established as <u>DEMENSON STREET</u>. That the name of <u>Nybro May</u> extending/from Lafler A-461 Drive to the Sily prolongation of the SEly line of Lot 63, all as move as not of Tract No. 6481, recorded in Book 90, pages where 7 ins. of Maps, records of said county, be and the same hereby is and established as <u>SERVICE STREET</u> ST That the name of Ramons Avenue, as shown on map of The same area of Ramons Avenue, as shown on map of The same area of Ramons Avenue, as shown on map of The same area of Ramons Avenue, as shown on map of The same area of Ramons Avenue, as shown on map of The same area of Ramons Avenue, as shown on map of The same area of Ramons Avenue, as shown on map of The same area of the same hereby is changed to a recorded in Book 99; pages 95 to 98, of Maps, A-40 einty, be and the same hereby is changed to

N.K. Pehkoff 9-18-36 K.Y. Pehkoff 9-18-36 K.Y. Pehkoff 9-18-36 1.2

DE CHIER DER MAP NO.

DR'S BOOK RO

W L. Cole Sept. 22, 1925. Booth - 9-29-25

433 BY H. Schn. 5-17-26

TO REFERENCED BY WITTICH 11-2-25

ROAD BOOK 32 - PAGE 315 June 32, 1925. Visor Cogswell, duly seconded and the name of that certain public

288.

highway heretofore known as or called Durfee Street or Nadeau Street, extending Ely. from the Ely. line of the S.P.R.R.Company's Right of way (San Pedro Branch) to the Wly. line of Santa Fe Ave. (formerly known as Boulevard) all as shown on map of Florence Station Tract, recorded in Book 24, page 33, of Miscellaneous Records of Los Angeles County, be and the same hereby is changed to and established as <u>NADEAU STREET</u>. That the name of Florence Avenue as shown on map of That the name of <u>Florence</u> Avenue as shown on map of Florence Station Tract, recorded in Book 24, page 33 of Miscel-laneous Records of said County, be and the same hereby is changed to and established as <u>Marbrise Avenue</u>. Copied by H.Wilson July 20,1925; compared by B.Leffler. 35 R Booth - 9-25 25 PLATTED ON INDEX MAP NO. J.W//Som 5-13-26 PLATTED ON ASSESSOR'S BOOK NO. 83 RY THEORED BY TILton CROSS REFERENCED BY WITTICH 11-2-25 -----IN RE CHANGE OF NAMES OF ) PLAYA STREET, ( ROAD BOOK 33 - PAGE 2 SPEEDWAY, PLAYA STREET, ( MACHADO STREET, etc. to ) JEFFERGON BLVD. ( July 13, 1925 JEFFERSON BLVD. (DE MOTION OF SUPERVISOR CONSERVEL), duly seconded and parried, it is ordered that the names of that certain public high-say, hordered in High extending from the MENY like of Fichol-bards, as shown on may of Plays Of Lay formalts recreased in Bt. 100, 33 to 66 af the structure of Loloc, sely to the SELY 100, 53 to 66 af the structure of Loloc, sely to the SELY 100, 53 to 66 af the structure of Loloc, sely to the SELY 100, 53 to 66 af the structure of Loloc, sely to the SELY 100, 53 to 66 af the structure of Loloc, sely to the SELY 100, 54 to 55 to 66 af the structure of Loloc, sely to the SELY 100, 54 to 55 to 66 af the structure of the structure public highway hereto-100, 54 to 55 to 66 af the structure of the structure public highway hereto-100, 55 to 55 to 66 af the structure of the structure public highway hereto-100, 55 to 55 to 66 af the structure of the structure public highway hereto-100, 55 to 55 to 66 af the structure of the structure public highway hereto-100, 55 to 55 to 66 af the structure of All GO Constitutes Li Del Long, Bras of Macha all GO Constitutes Li Del Long, Bras read all GO Constitutes are horsely all the second second and the second seco 111 A stable of the ₩150 Wood 9-16-25 Stranget 5-11-26 Stranget S-11-26 ATTED ON INDEX MAP NO. 23 TILLITED ON ASSESSOR'S BOOK NO 332 KED BY TI HON CROSS REFERENCED BY WITTICH 11-2-25 KO7 COA

On motion of Supervisor Cogswell, duly seconded and carried, it is ordered that the name of <u>Dorris Street</u>, as shown on map of Tr. No. 3840, recorded in Bk. 49, pg. 85, of Maps, records of L.A.Co., and recorded in Bk. 46, pgs. 41 and 42, of Maps, records of said Co., and the name of Dorris St. as shown on map of Verona Tr., recorded in Bk.14, pg. 80 of Maps, records of said Co., and as shown on map of Almayo Tr., recorded in Bk. 12, pg. 168, of Maps, records of said Co., be and the same hereby are changed to and established as <u>ALMA STREET</u>

and the same hereby are changed to and established as <u>ALMA STREET</u> That the name of <u>Jane Street</u>, as shown on map of Tract No. 3840, recorded in Book 49, pg. 85 of Maps, records of said co., and recorded in Bk. 46, pgs. 41 and 42, of Maps, records of said county, and the name of Jane St., as shown on map of Verona Tr., recorded in Bk. 14, pg. 80 of Maps, records of said Co., and as shown on map of Almayo Tr., recorded in Bk. 12, pg. 168 of Maps, records of said co., be and the same hereby are changed to and established as <u>HICKS STREET</u>.

*Sourse* That the name of that certain public highway heretofore known as or called <u>S.Ditman St., South Ditman St., S.Ditman Street</u> or <u>South Ditman Street</u>, extending Nly. from the Nly. line of Cheney Street, as shown on map of Tract No. 3840, recorded in Bk. 50, pg. 20, of Maps, records of said co., to the Sly. line of Third St. (formerly known as Aliso Avenue) as shown on map of *128* Tract No. 2353, recorded in Bk. 22, pg. 128 of Maps, records of said county, be and the same hereby is changed to and established as <u>DITHAN STREET</u>.

That the name of Delphi Street, as shown on map of Tract No. 3840, recorded in Bk. 50, page 20, of Maps, records of said county, and recorded in Ek. 47, page 65, of Maps, records of said county, and the name of Delphi St., as shown on map of Dorris Stract, recorded in Bk. 15, pg. 33 of Maps, records of said county, and as shown on map of E. S. Field's Occidental 3.4 Heights Tract, recorded in Book 15, pgs. 99 to 100, of N.R. of said co., be and the same hereby are changed to and established as <u>TOWNSEND STREET</u>.

1.3 B229 That the name of that certain public highway heretofore unnamed, known as, or called <u>S.Rowan St.</u>, <u>South Rowan St.</u>, <u>So. Rowan St.</u>, <u>South Rowan Street</u>, and <u>Hodge St.</u>, extending <u>Nly. from the Sly. line of Tr.No. 4510</u>, as shown on map recorded <sup>304</sup> in Bk. 49, pgs. 27 & 28 of Maps, records of said county, to Third Street (formerly known as Aliso Ave. as shown on map of E.S. Field's Occidental Heights Tract, as shown on map recorded in Bk. 15, pgs. 99 & 100, M.R. of said Co., be and the same hereby are changed to and established as <u>Rowan Avenue</u>.

• 6

LE3 P 229 That the name of Laguna St. also known as Laguna Street, extending Nly. from the Sly. line of Tr.No. 4510, as shown on map recorded in Bk. 49, pgs. 27 & 28 of Maps, records of said Co., to Lan Franco St. (formerly known as Occidental Ave.) as shown of map of E. S. Field's Occidental Heights Tract, referred in Bk. 15, pgs. 99 &100, M.R. of said county; the name of Laguna St. extending Nly. from Eagle St. (formerly known as Louisians Ave.) to Third St. (formerly known as Aliso Ave.) all asshown on said last mentioned map; the name of Hollenbeck St. extending Nly. from Third St. (formerly Aliso Ave.) as shown on map of Hazard's Annex, recorded in Bk.7, pg. 89 of Maps, records of said county, to Brocklyn Ave. as shown on map of Subdivision No. 1 Wellington Heights, recorded in Bk. 5, pg. 7 of Maps, records of said county; the name of Hollenbeck St. (formerly known as Finlayson St.) as shown on

A CONTRACTOR OF A CONTRACTOR OF

p-13

map of the Grapo Tract, recorded in Bk. 7, pg. 81 of Maps, records of said Co; the name of Hollenbeck St., as shown on map of the Janss Tract, recorded in Bk. 15, ngs. 38 & 39 of Maps, records of said county, be and the same hereby are changed to and established as <u>Eastman Street</u>.  $\mathcal{A} = 40^{-7}$ That the name of Sam Antonio Ave. extending Nly. from

That the name of San Antonio Ave. extending Nly. from the Sly. line of Tr.No.4510, as shown on map recorded in Bk. 49, pgs. 27 & 28, of Maps, records of said county, to Hubbard Ave. as shown on map of Laguna Tract, recorded in Bk. 12, pg. 173 of Maps, records of said county, be and the same hereby isnchanged to and established as <u>Gage Street</u>. nue

123 F 23 That the name of Arcadia Ave/ also known as Arcadia Ave. extending Nly. from the sly. line of Tr. No. 4510, as shown on map recorded in Bk. 49, pgs. 27 & 28 of Maps, records of said county, to Hubbard Ave. as shown on map of Laguna Tr. recorded in Bk. 13, pg. 173 of Maps, records of said county; the name of Wellington St. as shown on map of Ilona Heights Tr., recorded in Ek. 13, pg. 73 of Maps, records of said county, and as shown on map of Hazard's Annex, records of said county, and as shown on map of Hazard's Annex, recorded in Bk. 7, pg. 89 of Maps, records of said county; the name of Wellington St., extending NWly from the Nly. prolongation of the wly. line of Lot 263 of Home Acre Tract, as shown on map recorded in Bk. 10, pgs. 154 & 155 of Maps, records of said county to First St., as shown on said last mentioned map; the name of Wellington St. extending from First St. Nly. to Brocklyn Ave., all as shown on map of Subdivision No. 2, Wellington Heights, recorded in Bk. 6, pg. 58 of Maps, records of said county; the name of Goldsworthy St., as shown on map of the Hammell Tract, recorded in Bk. 66, pg. 13, M.R. of said Co., be and the same hereby are changed to and established as Herbert Street. A. 57

123 6 229 That the name of <u>Hillvale Place</u>, as shown on map of Tr.No. 4510, recorded in Bk. 49, pgs. 27 & 28 of Maps, records of said co; the name of <u>Hillvale Place</u>, as shown on map of Stephenson Ave. Tr., recorded in Bk. 10, pg. 183 of Maps, records of said co., extending Nly. from the sly. line of said last mentioned tract to Hubbard Ave., as shown on said last mentioned map; the name of Hillvale Place, as shown on map of the Hillvale Tr. recorded in Bk. 14, pgs. 106 & 107 of Maps, records of said county; the name of Undercliff Road (formerly known as Lot A of the Sylvan Tract, as shown on map recorded in Bk. 25, pgs.78 & 79 of Maps, records of said county), extending Nly. from Louisiana **Twe**.to Third St. (formerly known as Aliso Ave.) as shown on said last mentioned map; the name of Records Street, also known as Records St., extending Wly. and Nly. from the Nly. prolongation of the Wly. line of Lot 86 of the Home Acre Tract, as shown on map recorded in Bk. 23, pgs. 154 & 155 of Maps, records of said county, to the Nly. line of Tr.No. 2159, as shown on map recorded in Bk. 23, pg. 149 of Maps, records of said co., be and the same hereby is changed to and established as <u>Undercliff Street</u>.

123 B 229 That the name of Livermore Ave. as shown on map of the Home Acre Tract, recorded in Bk. 10, pgs. 154 & 155 of Maps, records of said county; the name of Richards St. (formerly known as Frankie St.) lying south of Michigan Ave. (formerly khown as Federico St.)all as shown on map of the Home Acre Tract, recorded in Bk. 10, pgs. 154 & 155 of Maps, records of said co; the name of Richards St. (formerly known as Frankie St.), as shown on map of Subdivision No. 2, Wellington Heights, recorded in Ek. 6, pg. 58 of Maps, records of said county, extending Nly. from Michigan Ave. (formerly known as Federico 8t.) to Brooklyn Ave. all as shown on said last mentioned map; the name of <u>Richards St.</u> also known as <u>Richards Street</u>, extending from Hammel Street, as shown on map of the Aurora Heights Tract, recorded in Bk. 9, pg. 152 of Maps, records of said co., to the Nly. line of H.T. Hazard's East Side Addition, as shown on map recorded in Bk. 24, pgs. 25 to 28 inc. M.R. of said Co., be and the same hereby are changed to and established as <u>Bonnie Beach Place</u>.

That the name of that certain public highway her tofore unnamed, known as, or called <u>Downey Road</u>, <u>Downey Rd</u>. <u>Referr</u> or defined extending Nly. from Noakes Street as shown on map of Tract where a No. 4301, recorded in Bk. 50, pgs. 98 to 99 of Maps, records <u>the street</u> as of said co. to Third St. (formerly known as Aliso Ave.) as <u>A.3C.4</u> shown on map of the Sylvan Tract, recorded in Book 33, pgs. <u>A.405</u> 78 & 79 of Maps, records of said Co., be and the same hereby is changed to and established as <u>Hazard Street</u>. <u>A.3C.4</u>

**691.** | ( )

D-13

That the name of <u>Harding Avenue</u> as shown on map of Tract No. 7707, recorded in Bk. 92, pg. 8 of Maps, records of said dounty, be and the same hereby is changed to and established an <u>Sunol Drive</u>. That the name of that certain public highway hereto-

That the name of that certain public highway heretofore unnamed, known as <u>College St.</u>, <u>Brannick St.</u> and <u>Sunol</u> <u>Drive</u>, extending Nly. from the Ely. prolongation of the Sly. line of Michigan Avenue, (formerly known as Federico Street), as shown on map of the Home Acre Tract, recorded in Book 10, pgs. 154 & 155 of Maps, records of said county, to a straight line which joins the NELY corner of Lot 18 of said last mentioned tract with the SELY corner of Lot 14 of Tract No. 1037, as shown on map recorded in Bk. 17, pg. 81 of Maps, records of said county, be and the same hereby is changed to and established as <u>Brannick Street</u>. A. 40 7

of said county, be and the same hereby is changed to and established as <u>Brannick Street</u>. A. 6. 7 That the neme of <u>Cleveland Avenue</u>, as shown on map of Tract No. 7707, recorded in Bk. 92, pg. 8 of Maps, records of said county, be and the same hereby is changed to and established as <u>Brannick Street</u>.

established as <u>Brannick Street</u>. That the name of <u>Evans Ave</u>. as shown on map of Tr. No. 5024, recorded in Bk. 53, pgs. 53 & 54, of Maps, records of said county, and as shown on map of Tract No. 7707, recorded in Bk. 92, pg. 8 of Maps, records of said county, be and the same hereby is changed to and established as <u>Carmelita Avenue</u>.

<u>Carmelita Avenue.</u> That the name of <u>Eastern Place</u>, as shown on map of Tract No. 5329, recorded in Bk.60, pg. 39, of Maps, records of said county, and as shown on map of Tr. No. 4864, recorded in Bk. 54, pg. 11 of Maps, records of said county, be andthe same hereby is changed to and established as <u>Gifford Street</u>.

That the name of San Pablo Court as shown on map of Tract No. 5329, recorded in Bk. 60, pg. 39 of Maps, records of said county, be and the same hereby is changed to and established as <u>Gifford Street</u>.

established as <u>Gifford Street</u>. That the name of that certain public highway heretofort known as <u>Pasadena Ave.</u>, <u>Pasadena Avenue</u>, <u>Mountain View</u> <u>Ave.</u>, <u>Mountain View Avenue</u>, extending Nly. from the Nly. line of the L.A. & S.L. R.R.Co's R/W, as shown on map of Tract No. 5100, recorded in Bk. 53, pgs. 90 & 91 of Maps, records of said county, to the Wly. prolongation of the Nly. line of Lot A of Tract No. 5582, as shown on map recorded in Bk. 63, pgs. 14 & 15 of Maps, records of said county, be and the same hereby is changed to and established as <u>Eastern Avenue</u>. Tract No. 5582, recorded in Bk. 63, pgs. 14 & 15, of Maps, records of said county, be and the same hereby is changed to and established as <u>Reiker Avenue</u>.

4.4.5 That the name of <u>Douglas Ave</u>. as shown on map of Tract No. 4768, recorded in Bk. 52, pgs. 58 & 59, of Maps, records of said county, and as shown on map of Tract No. 4190, recorded in Bk. 46, pgs. 79 & 80 of Maps, records of said county, be and the same hereby is changed to and established as <u>Burger Avenue</u>.

A.405 That thename of John St. also known as John Street, extending Nly. from the Sly. line of Tr.No. 5100, as shown on map recorded in Bk. 53, pgs. 90 & 91 of Maps, records of said county, to Sixth St. as shown on map of Tr. No. 4190, recorded in Bk. 44, pgs. 87 & 88 of Maps, records of said county, be and the same hereby is changed to and established as <u>Duncan Avenue</u>.

That the name of that certain public highway known as Ocean View St., Ocean View Street, Oceanview Street, John St. and John Street, extending Nly. from the SEly. line of Tr.No. 5100 as 4408 shown on map recorded in Bk. 53, pgs. 90 & 91 of Maps, records of said Co., to Chicago Ave., as shown on map of Tr. No. 5283, recorded in Bk. 56, pg. 79 of Maps, records of said county, be and the same hereby is changed to and established as <u>McDonnell Avenue</u>. 1448-147 That the name of that certain public highway known as

1248-07 That the name of that certain public highway known as Ocean View Street and Ocean View St. extending Nly. from Third St., (formerly known as Aliso St. Extension) as shown on map of Maravilla Park, recorded in Bk. 18, pg. 168, of Maps, records of said county, to Chicago Avenue as shown on map of Tr.No. 4949, recorded in Bk. 64, pgs. 51 & 52 of Maps, records of said county, be and the same hereby is changed to and established as <u>Douglas</u> Avenue for the change

123 B 287 That the name of <u>Ventura Avenue</u>, as shown on map of Maravilla Park, recorded in Bk. 19, pg. 168, of Maps, records 1f said co., and the name of Ventura Ave., as shown on map of Tr.No. 4824, recorded in Bk. 52, pg. 74, of Maps, records of said co., be and the same hereby are changed to and established as <u>Mednik</u> Avenue.

Ave., extending Nly. from the Anaheim Telegraph Road, as shown on map of Tr.No. 7366, recorded in Bk. 78, pgs. 56 & 57 of Maps, records of said county, to Third St., as shown on map of Tr. No. 4074, recorded in Bk. 44, pgs. 76 & 77 of Maps, records of said county; the name of Riverside Ave. extending Nly. from Third Street, (formerly known as Aliso St. Extension) as shown on map of Maravilla Park, recorded in Bk. 18, pg, 168 of Maps, records of said co., to Brooklyn Ave., as shown on map of Tr.No. 4074 and the same of Riverside Ave. extending Nly. from Third Street, (formerly known as Aliso St. Extension) as shown on map of Maravilla Park, recorded in Bk. 18, pg, 168 of Maps, records of said co., to Brooklyn Ave., as shown on map of Tr.No. 4824, recorded in Bk. 52, pg. 74 of Maps, records of said co., be and the same hereby is changed to and established as Fetterly Avenue. *A tog* That the name of Riverside Avenue, also known as Riverside Ave., extending Nly. and Ely. from Anaheim Telegraph Rd., as shown on map of Tr.No. 7366, recoreed in Bk. 78, pgs. 56 & 57 of Maps, records of said co., to Imperial Ave., as shown on map of Tr.No. 4074, recorded in Bk. 44, pgs. 76 & 77 of Maps, records of said co., be and the same hereby is changed to and established as Ferris Avenue. <sup>12,3 B 0,37</sup>

A 405 That the name of Dawson Avenue, as shown on map of Tr. No. 7366, recorded in Bk. 78, pgs. 56 & 57, of Maps, records of said co.; the name of Dawson Ave. as shown on map of Tr.No. 5433 recorded in Bk. 58, pg. 33, of Maps, records of said co; the name of Imperial Ave. as shown on map of Tr.No. 4074, recorded in Bk. 44, pgs. 25 & 26 of Maps, records of said co., and the name

1111

of Imperial Avenue, as shown on map of Tr.No. 4074, recorded in Bk. 44, pgs. 76 & 77 of Maps, records of said co; be and press the same hereby are changed to and established as <u>La Verne Avenue</u>.

1230237 That the name of <u>Victoria Ave.</u> as shown on map of Tr.No. 5391, recorded in Bk. 54, pgs. 23 of Maps, records of said co., and the name of Victoria Avenue, as shown on map of Tr.No. 7659, recorded in Bk. 83, pgs. 11 & 12, of Maps, records of said co., be and the same hereby are changed to and established as <u>Clela Avenue</u>.

123 0 237 That the name of <u>Vancouver Ave</u>. as shown on map of Tr. No. 5391, recorded in Bk. 54, pg. 22 of Maps, records of said co., and the name of <u>Vancouver Ave</u>, as shown on map of <u>A 408</u> Tr. No. 7659, recorded in Bk. 83, pgs. 11 & 12, of Maps, records of said county, be and the same hereby are changed to and established as <u>Pribson Avenue</u>.

(23 6237 That the name of Frances Avenue, as shown on map of Tr. No. 7192, recorded in Bk. 78, pgs. 37 & 38, of Maps, records of said Co; and the name of Francis Avenue, as shown on map of A40g Tr. No. 7066, recorded in Bk. 110, pgs. 13 & 14 of Maps, records of said county, be and the same herebyare changed to and established as Woods Avenue. That the name of East Side Boulevard, also known as East Side Blvd., extending Ely. from Indiana Street, as shown on

That the name of <u>East Side Boulevard</u>, also known as <u>East Side Blvd.</u>, extending Ely. from Indiana Street, as shown on mep of Janes Tract, recorded in Book 15, pg. 38 of Maps, records of said county, to Recorde St. as shown on map of Tr.No.6269, % recorded in Bk. 66, pgs. 14 & 15 of Maps, records of said county; the name of <u>Leigh St</u>. as shown on map of H.T.Hazard's East Side Addition recorded in Bk. 24, pgs. 35 to 28 inc., of M.R. of said Co; the name of <u>Leigh Street</u>, extending Ely. from Brannick Street, as shown on map of Tr.No.4607, recorded in Bk. 51, pgges 95 & 96 of Maps, records of said co., to the Fly. line of Tr.No. 5582, as shown on map recorded in Bk. 63, pgs. 14 & 15 of Maps, records of said Co., be and the same hereby is changed to andestablished as Folsom Street. -4 = 6 - 46/That the name of Floral Drive. formerly known as

That the name of <u>Floral Drive</u>, formerly known as <u>Belinda Street and Belinda St</u>. extending Ely. from Indiana St. <u>as shown on map of Falma Heights</u>, recorded in Bk. 10, pg. 126 of Maps, records of said co., to Brannick St. (formerly known as College Street) as shown on map of the Aurora Heights Tract, recorded in Bk. 9, pg. 152 of Maps, records of said co; the name of Chicago Ayenue, extending Ely. from Brannick Street, as shown on map of Tr. No. 4864, recorded in Bk. 54, pg. 11 of Maps, records of said co., to the Nly. prolongation of the Ely. line A400 of Tr. No. 4824, as shown on map recorded in Bk. 52, pg. 74 of. Maps, records of said co., be and the same hereby is changed to and established as <u>Ballinger Avenue</u>. That the name of <u>Illinois Street</u>, extending Ely. from Mountain View Ave., as shown on map of Observation Heights Tr.

That the name of <u>Illinois Street</u>, extending Ely. from Mountain Wiew Ave., as shown on map of Observation Heights Tr. recorded in Bk. 10, pg. 75 of Maps, records of said co., to the Ely. line of Tr.No. 4824, as shown on map recorded in Bk. 52, pg. 74 of Maps, records of said Co. be and the same hereby is changed to and established as <u>Fisher Street</u>.

is changed to and established as <u>Fisher Street</u>. That the name of <u>St. Louis Avenue</u>, extending Ely. from Mountainview Avenue as shown on map of Observation Heights Tr., recorded in Bk. 10, pg. 75 of Maps, records of said Co. to the Ely. line of Tr.No. 4824, as shown on map recorded in Bk. 52, pg. 74 of Maps, records of said Co., be and the same ''' hereby is changed to and established as <u>Hammel Street</u>.

That the nameof Eastern Ave. (formerly known as Pinnelly St.) as shown on map of H.T. Hazard's East Side Addition,

D-13

293.

Spr

recorded in Bk. 24, pgs. 25 to 28 inc. of Maps, records of said co. extending Ely. from the Ely. line of Rowan Ave. (being the Wly. line of Blk. 64 of said H.T. Hazard's East Side Addition, and the Nly. prolongation thereof, to the Wly. line of Brannick ST. (being the Ely. line of Blk. 61 of said H.T. Hazard's East Side Addition, and the Nly. prolongation thereof); the name of Eastern Averuas shown on map of Tract No. 4864, recorded in Bk. 54, pg. 11 of Maps, records of said co; the name of Missouri Avenue, extending/from Mountain View Avenue, as shown on map of Observation Heights Tract, recorded in Bk. 10, pg. 75 of Maps, records of said co. to the Ely. line of Tr.No. 4824, as shown on map records of said co. be and the same hereby are changed to and established as Dozier Avenue. A 54

That the name of that certain public highway, heretofore known as <u>Brooklyn Avenue</u>, <u>Brooklyn Ave. Extension</u> and <u>Brooklyn Ave. Extenin</u>, extending Ely. from Brannick St. as shown on map of Tr.No. 4864, recorded in Bk. 54, pg. 11 of Maps, records of said co. to the Ely. line of Tr.No.4824, as shown on map recorded in Bk. 52, pg. 74 of Maps, records of said co., be and the same hereby is changed to and established as <u>Brooklyn Avenue</u>.

That the name of <u>Grand View Avenue</u>, also known as <u>Grand View Ave.</u> extending Ely. from the Ely. line of Sunol Drive (also being the Sly prolongation of the Wly. line of Lot 15, Elk. 1, of Tr. No. 5539), as shown on map recorded in Bk. 60, pg. 39 of Maps, records of said co. to Ocean View St. as shown on map of Tr.No. 3989, recorded in Bk. 43, pg. 54 of Maps, records of said co., be and the same hereby is changed to and established as <u>Michigan Avenue</u>.

1238:37 That the name of <u>Whitmore St.</u> as shown on map of Home Acre Tract, recorded in Bk. 10, pgs. 154 & 155 of Maps, records of said co; the name of that certain public highway known as <u>Orange Ave.</u>, <u>Orange Street</u> and <u>Orange Avenue</u>, extending Ely. from Carmelita Avenue as shown on map of Tr.No. 5329, recorded in Bk. 60, pg. 39 of Maps, records of said county, to Ocean View Street, as shown on map of Tract No. 5514, recorded in Bk. 59, pg. 39, of Maps, records of said county, be and the same hereby

are changed to and established as <u>Glesson Avenue</u>. A C That the name of <u>Fourth St</u>. formerly known as <u>Randolph</u> Ave. as shown on map of Sylvan Tract, recorded in Ek. 23, pgs. 78 & 79 of Maps, records of said co., and the names of Randolph Ave., and Randolph Avenue, as shown on map of Tract No. 4190, Sht. No. 10, recorded in Ek. 48, pgs. 7 and 8, of Maps, records of said co., and Sht. No. 8, recorded in Ek. 47, pgs. 78 & 79, of Maps, records of said co., be and the same hereby are changed to and established as <u>Gratian Street</u>.

That the name of <u>Strang Ave</u>. as shown on map of Sylvan Tract, recorded in Bk. 23, pgs. 78 & 79 of Maps, records of said Co., be and the same hereby is changed to and established as Fourth <u>Street</u>./?

RTERIO That the name of Louisiana Ave. as shown on map of the Sylvan Tract, recorded in Bk. 23, pgs. 78 & 79 of Maps, records of said co; the name of Louisiana Ave. as shown on map of Tract No. 4190, recorded in Bk. 48, pgs. 7 & 8 of Maps, and recorded AAV in Bk. 47, pgs. 39 & 40, of Maps, both records of said county; the name of Louisiana Ave. extending Ely. from Arizona Avenue as shown on map of Tract No. 4190, recorded in Bk. 47, pgs. 39 & 40 of Maps, recorded in Bk. 47, pgs. 39 & 40, state and the second of the shown on map of the said county; the name of Louisiana Ave. extending Ely. from Arizona Avenue as shown on map of Tract No. 4190, recorded in Bk. 47, pgs. 39 & 40 of Maps, records of said co., to the NEly line of Tr. No. 5445 as shown on map recorded in Bk. 59, pgs. 69 & 70 of Maps, records

of said county, be and the same hereby are changed to and established as <u>Eagle Street</u>. That the name of <u>Seventh Street</u>, as shown on map of Tract No. 7707, recorded in Book 92, page 8, of Maps, records of said county, he and the same hereby is changed to and of said county, be and the same hereby is changed to and established as <u>Verona Street</u>. 1238229 That the name of <u>Hill Place</u>, as shown on map of the

Home Acre Tract, recorded in Bk. 10, pages 154 & 155 of Maps, records of said county, be and the same hereby is changed to

and established as <u>Second Place</u>. A. C. 7 That the name of that certain public highway hereto-fore known as <u>Ford St.</u>, or <u>Ford Street</u>. Ford Avenue and <u>Ford</u> Ave. extending Nly. and Ely, from Anaheim Telegraph Road, as shown on map of Tract No. 5135, recorded in Bk. 54, pgs. 1.360 29 & 30, of Maps, records of said county, to the Ely. line of Tr. No. 5582, as shown on map recorded in Bk. 63, pgs.

corded in Bk. 63, pgs. 14 & 15 of Maps, records of said county, be and the same hereby is changed to and established. as McBride Avenue. A +01

1238 2E9 That the name of <u>First St.</u> extending SEly and Ely. from the NELY prolongation of the NWLy line of Lot 248 of the Home acre Tract, as shown on map recorded in Bk. 10, pgs. 154 & 155 of Maps, records of said Co.; to Sunol Drive, as shown on said last mentioned map, be and the same hereby is changed to and established as <u>Second Street</u>; A. 4.7 120 8241 That the name of <u>Park Place</u>, as shown on map of Tract No. 7192, recorded in Bk. 78, pgs. 37 & 38 of Maps, records of

said county, and as shown on map of Tract No. 7193, recorded in Bk. 78, pg. 100 of Maps, records of said co., be and the same 4-408 hereby is changed to and established as <u>Hasting Street</u>.

That the name of that certain public highway heretofore known as <u>Redding St.</u> or <u>Redding Street</u>, as shown on map of Tr. No. 6944, recorded in Bk. 72, pg. 56 of Maps, records of A-400 said county, and as shown on map of Tract No. 5445, recorded in Bk. 59, pgs. 69 & 70 of Maps, records of said co. be and the same hereby is changed to and established as <u>Percy Street</u>.

123 5229 That the name of <u>Harold St.</u> as shown on map of Hillvale Tract recorded in Bk. 14, pgs. 106 & 107 of Maps, records of in\$ said county, be and the same hereby is changed to and established as Langford Street.

1238237 That the name of that certain public highway known as Palm Ave. or Palm Avenue, extending Ely. from Carmelita Avenue as shown on map of Tr. No. 5329, recorded in Bk. 60, pg. 39 of Maps, records of said co. to Ocean View Street, as shown on map of Humphrey's First Addition to Boyle Heights recorded in Bk. 34, pg. 90, M.R. of said co; be and the same hereby is

changed to and established as <u>First Street</u>. Thet the name of <u>Smith Drive</u>, as shown on map of Tract No. 5438, recorded in Bk. 65, pg. 26 of Maps, records of said Co. be and the same hereby is changed to and established in the same hereby is changed to and established in the same hereby is changed to and established in the same hereby is changed to and established in the same hereby is changed to and established in the same hereby is changed to and established in the same hereby is changed to and established in the same hereby is changed to and established in the same hereby is changed to and established in the same hereby is changed to and established in the same hereby is changed to and established in the same hereby is changed to and established in the same hereby is changed to an established in the same hereby is changed to an established in the same hereby is changed to an established in the same hereby is changed to an established in the same hereby is changed to an established in the same hereby is changed to an established in the same hereby is changed to an established in the same hereby is changed to an established in the same hereby is changed to an established in the same hereby is changed to an established in the same hereby is changed to an established in the same hereby is changed to an established in the same hereby is changed to an established in the same hereby is changed to an established in the same hereby is changed to be an established in the same hereby is changed to be an established in the same hereby is changed to be an established in the same hereby is changed to be an established in the same hereby is changed to be an established in the same hereby is changed to be an established in the same hereby is changed to be an established in the same hereby is changed to be an established in the same hereby is changed to be an established in the same hereby is changed to be an established in the same hereby is changed to be an established in the same hereby is changed to be an established i as Mobile Avenue.

That the name of Bell Street, as shown on map of Tr. No. 5445, recorded in Bk. 59, pgs. 69 & 70 of Maps, records  $A \cup A \cup A$ of said Co., be and the same hereby is changed to and established

295.

301

D-13

as Findlay Avenue.

296.

That the name of Moore Avenue as shown on map of Tr. No. 5445, recorded in Bk. 59, pgs. 69 4 70 of Maps, records of said Jun Co., be and the same hereby is changed to and established as Brady Avenue.

с. С

A 408 Unnamed, lying Ely. of and adjacent to the Ely. lines of Lots 47 to 50, inc. Blk. 21 of Tr. No. 4190, recorded in Bk. 47, pgs. 39 &

to 50, inc. Bik. 21 of Tr. No. 4190, recorded in Bk. 47, pgs. 39 & 40 of Maps, records of said co., be and the same hereby is estab-lished as <u>Nymen Avenus</u>. /23 B/33 7/23 B/237 123 B/29 That the name of that certain public highway heretofore unnamed, or known as <u>Vellington St. or first St.</u> extending MEly from the Nly. prolongation of the Nly. Line of Lot 263 of the Home Acre Tract, as shown on map recorded in Bk. 10, pgs. 154 & 155 of Maps, to the NWly prolongation of the NEly line of Lot 124 of said last mentioned tract, be and the same hereby is changed to or established as <u>Dickerson Street</u>. A. 67 Copied by H. Wilson Aug. 4, 1925; compared by B. Leffler. Platted on Codestrol Map NO. 36 BY L. Cole Sept 22, 1925 CM INDEX MAP NO. 36 BY L. Cole Sept 22, 1925

Add for the second of the

That the name of Office, Affinia, as shown in map of the safet, regulation and the same source of the safet lange, percends of sando the and the same approxy is claubed by and estimitished to AVENUE:

That the name of <u>Triest Street</u>, as shown on map of Tract No. 71<sub>2</sub>3; recorded in Bk. 82, pgs. 72 to 74, of Meps, --records of said county, and as shown on map of Tract No. 8003 recorded in Bk. 102, pgs. 86, of Maps, records of said county; the name of <u>Kent Street</u>, as shown on map of Trect No.7324, re-corded in Bk. 77, pg. 41, of Maps, records of said county; the name of <u>Kent St.</u>, as shown on map of Tract No. 7353, recorded in Bk. 99, pgs. 27 and 28, of Maps, records of said county; and the name of <u>Denton Ave.</u>, as dedicated on map of Tract No.8214,-recorded in Bk. 102, pgs. 74 and 75, of Maps, records of said county; be and the same hereby are changed to and established

13

es <u>KELBURN AVENUE</u>. That the name of <u>Mildred Ave.</u>, as shown on map of Tract No.7353, recorded in Bk. 99, pgs. 27 to 28, of Maps, records of said county, and the name of <u>Fight St.</u>, extending from the Niy. line of Dewey Ave., northerly to the southerly line of Fomona Blvd. (formerly El Monte Ave.) as shown on map of Lands of the San Gabriel Improvement Company, recorded in Bk. 54, pg. 71, of M.R. of said county, be and the same hereby are changed to and established as <u>LAFAYETTE STREET</u>.

That the name of <u>Kehn Street</u>, as shown on map of Tract No. 7123, recorded in Bk. 82, pgs. 72 to 74, of Maps, recorded in Bk. 102, pg. 86, of Maps, records of said county, and the name of <u>Eighth</u> Street, as shown on map of Tract No. 7224 recorded in Book 77, pg. 41 of Maps, records of said county, be and the same hereby are changed to and established as <u>FALLING</u>

be and the same hereby are changed to and established That the name of <u>Behrend Street</u>, as shown on map of Tr. No. 7123, recorded in Bk. 82, pgs. 72 to 74, of Maps, records of sold bounty, be and the same hereby is changed to and estab-lished as <u>ICWART STREET</u>. They the name of that certain alley lying westerly of and adjacent to the Ely. Line of Mission Court, as shown on map recorded in Bk. 50, pg. 133, of Maps, records of sold county, be and the same hereby is established as <u>EEKART STREET</u>. That the name of <u>8th St.</u>, as shown on map of Treet No. 7553, **Streeted** in Ek. 99, pgs. 27 and 28, of Maps, records of seid court, end the name of Eighth Street, extending Nly. from the inner for Melman ave. (formerly known as Floyd Ave.) to inner the mane of sell as shown on map of L nds of the inner for Melman ave. Sold are shown on map of L nds of the inner for Melman ave. Sold are shown on map of L nds of the inner for Melman ave. Sold are shown on map of L nds of the inner for Melman ave. Sold are shown on map of L nds of the inner for Melman ave. Sold are shown on map of L nds of the inner for Melman ave. So and the same hereby are ohended in the inner of all cos be and the same hereby are ohended in the inner of all cos be and the same hereby are ohended in the inner of all cos be and the same hereby are ohended in the inner of all cos be and the same hereby are ohended in the inner of all cos be and the same hereby are ohended in the inner of all cos be and the same hereby are ohended in the inner of all cos be and the same hereby are ohended in the inner of all cos be and the same hereby are ohended in the inner of all cos be and the same hereby are ohended in the inner of all cos be and the same hereby are ohended in the inner of the same street, as shown on map of Tmeet

**Control Street**, as shown on map of Thect **Description** of Project of 74 inc. of Maps, When the of Project Avenue, as shown on coron in Bk. 74, pg. 31, of Maps, records when on map of Tr. No. 5435, recorded When on map of said county; and the Maps of Street No. 7254 shown on map of Tract No. 7254, pr Avenue extending from the set of said county, be and cetoblished as <u>PINE STREET</u>. Avenue extending from the basel, recorded in Bk. 78, pg. 68 by, Nay, to the Sly. line of the said lest mentioned tract; the MLy. from the Sly. boundary of the thown on map recorded in Bk. 21 and Co. to the SWly line of St. 51 and last mentioned tract; and

name of Sixth St. extending Nly. from Live Oak Ave. to Elm Ave. as shown on map of said last mentioned tract; be and the same hereby are changed to and established as <u>GLADYS AVENUE</u>. A-99-301 That the name of Sixth Street, as shown on map of Tr. No. 7848, recorded in Bk. 106. pg. 52, of Maps, records of said county, be and the same hereby is changed to and established as PETTNER AVENUE. A301 1

a. 70 .

PETTNER AVENUE. AND That the name of Grand Avenue, as shown on map of Tract No. 4610, recorded in Bk. 93, pgs. 12 and 13 of Maps, records of said county, as shown on map of Tract No. 5343, recorded in Bk. 58, pg. 10, of Maps, records of said county, and as shown on map of Tract No. 6677, recorded in Bk. 74, pg. 42 of Maps, records of aid county; the name of Fifth St. extending Nly. from the southerly boundary of the Town of East San Gabriel, as shown on map recorded in Bk. 21, pgs. 79 to 82, inc. of M.R. of said co. to the Sly. line of Grand Ave. as shown on said last mentioned map; the name of Fifth St. extending Nly. from the Nly. line of Spring St. to the SWly line of Santa Fe Avenue, as shown on said last mentioned map; and the name of Fifth St. extending Nly. from the NELY line of Commercial Avenue to Maple Ave., as shown on said last mentioned map; be and the same hereby are changed to and established as <u>CHARLOTTE AVENUE</u>. AND Map of a replat of part of the Town of East San Gabriel, in Book 83, pg. 36, of M.R. of said Co., extending from the Sly. line of Grand Ave., at or mear the NWly corner of Block 44, said replat, southerly to the NELY line of Massion Drive as shown on map of

That the name of that portion of Fourth St. as shown on map of a replat of part of the Town of East San Gabriel, in Book S3, pg. 38, of M.R. of said Co., extending from the Sly. line of Grand Ave., at or near the NWly corner of Block 44, said replat, southerly to the NELY line of Mission Drive as shown on map of Tract No. 6261, recorded in Bk. 109, pgs. 22 and 23 of Maps, records of said county, and the name of Fourth St., as shown on map of Replat of a portion of East San Gabriel, recorded in Bk. 72, pg. 30, of M.R. of said co. and the name of Fourth Street, as shown on map of Tr.No. 8432, recorded in **Bk.** 105, pgs. 99 and 100, of Maps, records of said county, be and the same hereby are changed to and established as <u>ANGELUS AVENUE</u>. 140

Maps, records of said county, be and the same hereby are changed to and established as <u>ANGELUS AVENUE</u>. And Jo/ That the name of <u>Fourth Street</u> as dedicated on map of Tract Now 7848, recorded in Bk. 106, pg. 52, of Maps, records of said county, be and the same hereby 18 changed to and established as <u>EVANSTON AVE</u>. And

That the name of <u>Central Ave.</u> as shown on map of Tract No. 701, recorded in Bk. 16, pgs. 110 and 111 of Maps, records of sold county; the name of Central Avenue, as shown on map of Fract No. 5242, recorded in Bk. 56, pg. 77, of Maps, records of said county; the name of Allan Ave., formerly shown as an alley and Allan Avenue on map of Tract No. 3599, recorded in Bk. 41, pg. 45 of Maps, records of said county; thename of Allan Ave. as shown on map of Tract No. 3599 recorded in Bk. 41, pg. 45 of Maps, records of said county; the name of Allan Avenue, as shown on map of Tract No. 8472, recorded in Bk. 98, pg. 10, of Maps, records of said county; the name of that certain public highway heretofore unnamed, known as, or called Allen St. Allah Avenue or Allen Avenue, lying adjacent to and westerly of the Wly. bdy. of Tr.MO. 5803, as shown on map recorded in Bk. 64, pg. 94 of Maps, records of said county, and the name of Allen St. as shown on map of said county; be and the same hereby are changed to and established as <u>DELTA</u> <u>STRUET.</u> A 99:301451

That the name of Elliott Avenue, as shown on map of Traci No. 7063, recorded in Bk. 100, pro. 30 and 31 of Maps, records of said county; the name of front Street, as shown on map

099.

of Tract No. 5505 recorded in Book 64, page 94 of Maps, records of said county; the name of Second St. as shown on map of Tract No.7666, recorded in Book 91, pages 99 and 100 of Maps, records of said county; and the name of Third St. as shown on map of Tract No.6771, recorded in Book 77, page 37 of Maps, records of said county; be and the same hereby are changed to and established as <u>EARLE STREET</u>. 4 29 5.

as <u>EARLE STREET</u>. A 29 That the name of Olive Avenue, as shown on map of fract No. 5242, recorded in Book 56, page 77 of Maps, records of said county, and as shown on map of Tract No. 3706, recorded in Book ANT \* 40, page 39 of Maps, records of said county, and the name of Second St. extending from Las Tunas Dr. as shown on map of Tract No. 6771, recorded in Book 77, page 37 of Maps, records of said county, northerly to Beverly Drive as shown on map of Tract No. 5367, recorded in Book 72, page 13 of Maps, records of said county, be and the same hereby are changed to and established as WILLARD AVENUE.

WILLARD AVENUE. That the name of Range Ave., as shown on map of Tract No. 701, recorded in Book 16, pages 110 and 111 of Maps, records of said county, be and the same hereby is changed to and established as WALNUT GROVE AVENUE. That the name of Orange Ave., as shown on map of Sub-

That the name of Orange Ave., as shown on map of Subdivision No.3 of the Sunny Slope Estate, recorded in Book 55, pages 33 to 342 inclusive, Miscellaneous Records, of said county, be and the same hereby is changed to and established as <u>VISTA</u> STREET. 4-302

That the name of Flower Avenue, as shown on map of 4-76. Tract No. 3706, recorded in Book 40, page 39 of Maps, records of said county, and as shown on map of Tract No. 3752, recorded in 373 Book 40, page 69 of Maps, records of said county; the name of Hubbard Street, as shown on map of Hubbard Ranch Tract, recorded in Book 10, page 173, of Maps, records of said county; and the name of Orange Ave. extending from the southerly boundary of Tract No. 3623, recorded in Book 40, page 52 of Maps, records of said county, northerly to the southerly line of Longden Ave.as shown on map of Tract No. 5903, recorded in Book 67, page 59 of Maps, records of said county; be and the same hereby are changed to and established as BURTON AVENUE. 4-99.374 430 That the name of Michigan Avenue, (formerly San Julian Avenue) extending from the northerly line of Garvey Avenue, as shown on map of Tract No. 3706, recorded in Book 40, page 39 of

That the name of Michigan Avenue, (formerly San Julian Avenue) extending from the northerly line of Garvey Avenue, as shown on map of Tract No. 3706, recorded in Book 40, page 39 of Maps, records of said county, northerly to the southerly line of Amarillo Way, as shown on map of Tract No. 3752, recorded in Book 40, page 69 of Maps, records of said county, and the name of Villa Ave., as shown on map of Tract No. 5903, recorded in Book 67, page 59 of Maps, records of said county, be and the same hereby are changed to and established as BARTLETT STREET. A y = -320

That the name of that certain public highway heretofore known as or called Nieto Ave. or Nieto Avenue, extending northeasterly and northerly from the northeasterly line of San Cabriel Boulevard to the southerly line of Rush Ave., as shown on map of Tract No. 701, recorded in Book 16, pages 110 and 111 of Maps, records of said county; the name of Cottage Avenue, as shown on map of Tract No. 3706, recorded in Book 40, page 39 of Maps, records of said county, and as shown on map of Tract No. 4778, recorded in Book 53, pages 92 and 93 of Maps, records of said county; and the name of that certain public highway heretofore known as or called San Julian Ave. or Griffith Avenue, extending northwesterly and northerly from the westerly prolongation of

D-13

30

the northerly line of Griffith Avenue, as shown on map of Trect No. 2277, recorded in Book 31, page 56 of Maps, records of said county, to the southerly line of Grand Ave. as shown on map of Rosemead, recorded in Book 12, pages 194 and 195 of Maps, records of said county; be and the same hereby are changed to and estab-lished as MUSCATEL AVENUE. 4.24

. 🥊

That the name of <u>Mission Avenue</u>, as shown on map of Tract No. 3706, recorded in Book 40, page 39 of Maps, records of said county, and as shown on map of Tract No. 4778, recorded in said county, and as shown on map of Tract No. 4778, recorded in Book 53, pages 92 and 93 of Maps, records of said county; the name of Douglas Avenue, as shown on map of Tract No. 8179, record-ed in Book 112, pages 89 to 90 of Maps, records of said county; and the name of Douglas Ave., as shown on map of Tract No. 4771, recorded in Book 97, pages 1 and 2 of Maps, records of said county, and as shown on map of Tract No. 5195, recorded in Book 109, pages 51 and 52 of Maps, records of said county; be and the same hereby is changed to and established as <u>IVAR AVENUE</u>. : 39 That the name of Douglas Avenue as shown on map of

That the name of Douglas Avenue, as shown on map of Alleyne Acres, recorded in Book 37, pages 41 and 42 of Maps, records of said county; be and the same hereby is changed to and established as RENO AVENUE. A-99

That the name of River Ave., as shown on map of Tract No. 530, recorded in Book 16, page 117 of Maps, records of said county, and the name of that certain public highway, heretofore unnamed, lying between Lots 13 and 14 of E.J.Baldwins First Subdivision, as shown on map recorded in Book 66, pages 94 and 95 of (Maps), records of said county; be and the same hereby are changed to and established as ROSEMEAD AVENUE.

That the name of Manzanita Avenue, or Manzanita Ave., as shown on map of Sunny View Tract, recorded in Book 13, page 156, of Maps, records of said county, and as shown on map of Tract No. 5905, recorded in Book 72, page 91 of Maps, records of said county, be and the same hereby is changed to and established as SULTANA AVENUE.

That the name of Leon Avenue, or Leon Ave., as shown on map of Tract No, 5905, recorded in Book 72, page 91 of Maps, records of said county, and as shown on map of Tract No. 5904, recorded in Book 60, pages 74 and 75 of Maps, records of said county; and the name of that certain public highway heretofore known as or called East Pasadena Ave., or East Pasadena Avenue, extending from the northerly line of Melville Avenue, (formerly Durite Book) as shown on map of Tract No. 3747, recorded in Book Duarte Road), as shown on map of Tract No. 3747, recorded in Book 40, page 95, of Maps, records of said county, northerly to the

southerly line of Foothill Boulevard (formerly White Oak Ave.), as shown on map of Tract No. 901, recorded in Book 16, pages 174 and 175 of Maps, records of said county; be and the same hereby are changed to and established as HART AVENUE. 4.65 201

That the name of <u>Bridge Are.</u>, as shown on map of Tract No. 830, recorded in Book 16, page 117 of Maps, records of said county; the name of <u>Hynes Ave.</u>, as shown on map of Tract No.5165, recorded in Book 58, page 11 of Maps, records of said county; and the name of Mogal Street, as shown on map of Tract No. 7796, recorded in Book 94, page 99 and 100 of Maps, records of said county; be and the same berger charged to and established as county; be and the same hereby are changed to and established as LOMA AVENUE. / 99-1100

PLATED OF INDEX MAP NO. 44 PLATED UN ASSESSOR'S BOOK NO. Construction of States

37 BY SEForwood 3-1-25 - THE BYD - A-99 Lines And CROSS REFERENCED BY MELTE

A Jos province A Jos province 2 server Apple - server a tray A.430-Pamora 5-444

A set

-1926-