



Vertical Distribution Patterns of Cephalopods in the Northern Gulf of Mexico

Heather Judkins1* and Michael Vecchione2

¹ Department of Biological Sciences, University of South Florida St. Petersburg, St. Petersburg, FL, United States, ² NMFS National Systematics Laboratory, National Museum of Natural History, Smithsonian Institution, Washington, DC, United States

Cephalopods are important in midwater ecosystems of the Gulf of Mexico (GOM) as both predator and prey. Vertical distribution and migration patterns (both diel and ontogenic) are not known for the majority of deep-water cephalopods. These varying patterns are of interest as they have the potential to contribute to the movement of large amounts of nutrients and contaminants through the water column during diel migrations. This can be of particular importance if the migration traverses a discrete layer with particular properties, as happened with the deep-water oil plume located between 1000 and 1400 m during the Deepwater Horizon (DWH) oil spill. Two recent studies focusing on the deep-water column of the GOM [2011 Offshore Nekton Sampling and Analysis Program (ONSAP) and 2015–2018 Deep Pelagic Nekton Dynamics of the Gulf of Mexico (DEEPEND)] program, produced a combined dataset of over 12,500 midwater cephalopod records for the northern GOM region. We summarize vertical distribution patterns of cephalopods from the cruises that utilized a 10 m² Multiple Opening/Closing Net and Environmental Sensing System (MOC10). About 95% of the cephalopods analyzed here either move through or live within 1000-1400 m zone. Species accounts include those with synchronous (e.g., Pterygioteuthis sp.) and asynchronous (e.g., Stigmatoteuthis arcturi) vertical migration. Non-migration patterns of some midwater cephalopods (e.g., Vampyroteuthis infernalis) are also highlighted. Ontogenic shifts are noted for some species examined.

OPEN ACCESS

Edited by:

Jose Angel Alvarez Perez, Universidade do Vale do Itajaí, Brazil

Reviewed by:

Helena Passeri Lavrado, Federal University of Rio de Janeiro, Brazil Richard Schwarz, GEOMAR Helmholtz Centre for Ocean Research Kiel, Germany

> ***Correspondence:** Heather Judkins Judkins@mail.usf.edu

Specialty section:

This article was submitted to Deep-Sea Environments and Ecology, a section of the journal Frontiers in Marine Science

> Received: 17 August 2019 Accepted: 24 January 2020 Published: 21 February 2020

Citation:

Judkins H and Vecchione M (2020) Vertical Distribution Patterns of Cephalopods in the Northern Gulf of Mexico. Front. Mar. Sci. 7:47. doi: 10.3389/fmars.2020.00047 Keywords: squid, octopod, vertical migration, DEEPEND, Deepwater Horizon, deep-sea, development

INTRODUCTION

The Deepwater Horizon (DWH) oil spill generated one of the largest oil spill responses to date, including millions of dollars allocated to scientific research to examine the impacts of this devastating event (i.e., Gulf of Mexico Research Initiative, NAS Gulf Research Program). It was not only a blowout that affected the seafloor immediately surrounding the wellhead, the surface, and coastline, but also a midwater event. One of the questions post-spill was "Where has all the oil gone"? Passow and Hetland (2016) determined that a deep plume of trapped oil formed between 1000 and 1400 m depth (Socolofsky et al., 2011) due to the petrocarbons that became neutrally buoyant in seawater at that depth. This contaminated layer dispersed from the site via subsurface

1

currents that impinged on the continental slope of the region, leaving extensive oiled sediment (Romero et al., 2015).

Two comprehensive, long-term programs established postspill have examined the faunal groups found within the water column (0–1500 m) in the northern Gulf of Mexico (GOM). The Offshore Nekton Sampling and Analysis Program (ONSAP) and the Deep Pelagic Nekton Dynamics of the Gulf of Mexico (DEEPEND) consortium have compiled an immense dataset for midwater fauna over a period of 8 years (2011–2018) examining biodiversity and contaminant questions about multiple deepwater pelagic faunal groups (Judkins et al., 2016; Burdett et al., 2017; Richards et al., 2018; Romero et al., 2018).

Historically, the oceanic midwater environment has received little attention (Webb et al., 2010), as it is very difficult to study. However, it is the largest biome on Earth (Robison, 2004; Sutton, 2013). Past deep-sea cephalopod inventories include work conducted using various methods such as closing-net systems as well as large, open trawl nets (Nesis, 1972, 1993; Lu and Clarke, 1975a,b; Young, 1978; Vecchione and Pohle, 2002; Judkins et al., 2016). Recently, remotely operated vehicles have been used to collect precise observations on vertical distribution and other properties (Vecchione et al., 2001; Widder et al., 2005; Robison et al., 2017).

Another, less direct technique that has been utilized to assess cephalopod biodiversity and distributional patterns is the examination of stomach contents from predators. Cephalopods are major prey items for many vertebrates, including seabirds, large tunas and billfishes, and marine mammals (Summers, 1983; Williams, 1995; Lansdell and Young, 2003; Xavier et al., 2018). These studies have examined gut contents and through knowledge of the predators and their migrations and feeding grounds, inferred cephalopod distributions, both spatially as well as vertically.

While faunal inventories and indirect methods to assess deep-sea cephalopod diversity and distribution are important, few vertical distribution patterns have been compiled. Efforts in the 1970s reported vertical distribution of cephalopods in various regions (Clarke and Lu, 1975; Lu and Clarke, 1975a,b; Roper and Young, 1975; Young, 1978). Since that time, vertical distribution patterns have been documented for various zooplankton groups such as fish larvae and cephalopod paralarvae (Hopkins, 1982; Ropke et al., 1993; Salman et al., 2003) but larger specimens have not been included. There are approximately 700 species of cephalopods worldwide (Young et al., 2019) with great morphological and genetic variation among the families, especially those of oceanic habitats. Vertical distribution patterns vary among cephalopod taxa and developmental stages.

The deep oil plume of the DWH oil spill was detected in May, 2010 (Dierks et al., 2010) and persisted for months after that (Camilli et al., 2010; Joye et al., 2011; Reddy et al., 2014) as a horizontal plume that moved toward the southwest with deepwater currents (Melvin et al., 2016). There was also an anomaly of low dissolved oxygen observed at depths of 1100–1200 m below the surface (Kessler et al., 2011). This deep-water oil plume exposed any meso- and/or bathypelagic organisms living in or moving through this plume to potential toxicity.

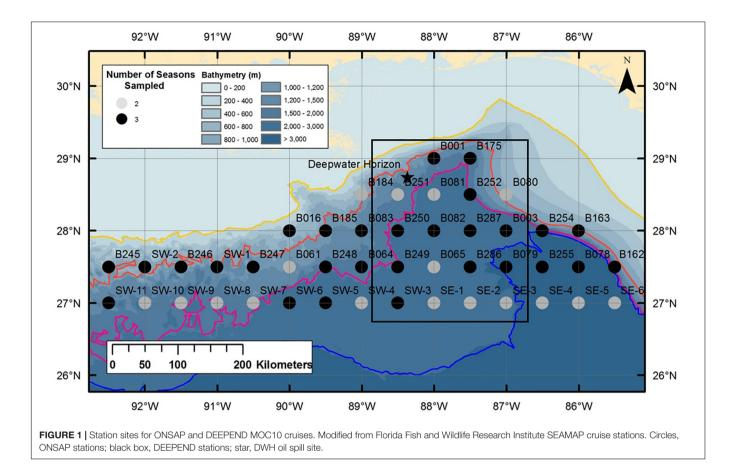
In light of the need to know which cephalopods may have been exposed to the deep oil plume, as well as a need for comprehensive accounts on deep-sea species, this study reports on 39 cephalopod species from the northern GOM, examining the following questions: (1) How many species move through or are found within the deep oil plume located between 1000 and 1400 m? (2) What are the vertical distribution patterns of deep-sea cephalopods in water column of the northern GOM and how does this relate to past accounts of these species? (3) Are there developmental shifts in vertical distribution of these cephalopods?

MATERIALS AND METHODS

Two midwater sampling programs provided all material for this analysis. ONSAP (2011) and the DEEPEND (2015-2018) programs sampled in the northern GOM (Figure 1). A 10 m² Multiple Opening and Closing Net and Environmental Sensing System (MOC10) (Wiebe et al., 1976) with 3 mm mesh was used by both programs (as described in DEEPEND, 2015). The following depths were targeted on each MOC10 tow during both cruise programs: 1200-1500, 1000-1200, 600-1000, 200-600, and 0-200 m at all 169 stations where cephalopods were collected and tows quantified. Sampling depths were chosen based on the following premise: 1200-1500 m was a depth range below where a subsurface hydrocarbon plume was detected during the initial spill; 1000-1200 m fished through the hydrocarbon plume (Reddy et al., 2012); 600-1000 m fished where the vertically migrating species are known to reside during the day; 200-400 m fished where vertical migrators are known to move through during daily migrations; and 0-200 m fished the epipelagic zone where vertical migrators gather at night (Burdett et al., 2017). Sampling was conducted twice at each station per cruise (~solar noon and \sim midnight).

Three thousand seven hundred and thirty cephalopods were documented using the MOC10 from both programs. Flow metering on the trawls allowed inference of the amount of water filtered through each net and these were used to standardize abundance per volume of water per tow. The 2150 specimens included in the analyses here were those individuals collected in quantifiable trawl tows. Specimens were measured and identified to species level when possible at sea and either sampled for molecular projects (i.e., Sosnowski, 2017; Timm et al., 2020), frozen, or preserved (10% formalin). Identifications were verified or corrected post-cruise. Non-parametric Kruskal– Wallis analyses were conducted to compare the standardized abundances of the six most abundant species (**Table 1**) among depth bins, day vs. night.

The vertical distribution plots (VDP) include 2150 individuals while the ontogenic shift plots (OSP) include 1820 individuals. The numbers vary between the two analyses due to the lack of measurable size (dorsal mantle length) for the ontogenic shift analyses because of collecting damage to some specimens. Plots of vertical migration and ontogenic shifts were created using the R program (**Figures 3–10** and **Supplementary Materials A, B**)



(R Core Team, 2013). VDP's were created for cephalopod species where possible and species were grouped according to their VDP patterns (**Figures 3**–7 and **Supplementary Material A**). These groups are based on patterns identified for deep-water fishes of the GOM by T. Sutton (unpublished).

We felt it important to include rare species as **Supplementary Material** because reports from multiple projects will eventually allow enough published information to accumulate for ecological patterns to be discerned (Vecchione and Pohle, 2002). We arbitrarily chose 20 individuals as an adequate number of individuals to include in VDP and OSP descriptions.

RESULTS

Cephalopods are found throughout the water column with the mesopelagic zone containing more individuals than the epipelagic or the upper bathypelagic zones (**Figure 2**). Of the 39 species examined for this analysis, 37 species (95%) are found to either live within or move through the 1000–1400 m depth zone (**Table 1**). Occupancy of this zone varied among species (i.e., 2 of 70 *Abralia redfieldi* individuals vs. 21 of 39 *Bathyteuthis* sp. individuals, **Table 1**).

The DEEPEND team is in the process of analyzing vertical distribution patterns for multiple faunal groups including fishes, crustaceans, gelatinous organisms, and cephalopod, pteropod, and heteropod mollusks¹. T. Sutton et al. (unpublished) examined distributional data for oceanic fishes and the results revealed seven major diel vertical patterns for the 151 fish taxa examined. Based on plots of diel vertical distribution, we grouped cephalopods into six of the seven possible vertical-distributional patterns following T. Sutton et al. (unpublished). Although these patterns were visually obvious in the pooled samples presented in the figures, the Kruskal–Wallis analyses of the underlying data failed to reject the null hypothesis of no statistically significant differences in diel patterns in vertical distribution even for the six most abundant species (**Table 2**). This is likely because of high within-group variance (i.e., variance in abundance among samples within day and night depth bins) not obvious in the pooled figures.

Based on visual assessment of pooled samples, six species were holoepipelagic non-migrators with centers of abundance the upper 200 m day and night (Figure 3 and Supplementary Material A). The seven nyctoepipelagic synchronous vertically migrating species inhabit the meso- and/or the bathypelagic zones during the day and migrate to the epipelagic zone nightly (Figure 4). The 14 species of mesopelagic asynchronous vertical migrators are found primarily in the mesopelagic during the day and move into or between the epi- or the upper mesopelagic at night (Figures 5, 7 and Supplementary

¹http://www.deependconsortium.org/images/documents/publications_1-12-18. pdf

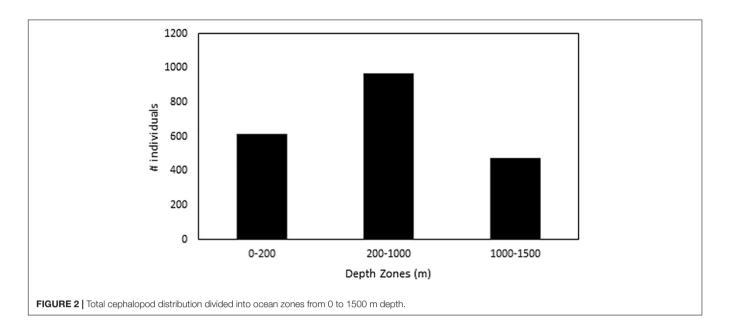
TABLE 1 | Midwater cephalopods ordered by abundance; total individuals examined; mantle length range; evidence of vertical migration; evidence of ontogenic shift; percent of species that was found between 1000 and 1400 m.

Species	Total # individuals	Mantle length range (mm ML)	Vertical migration Y/N/weak	Ontogenic shift Y/N/weak	% total located between 1000 and 1400 m
Cranchia scabra	353	4–115	Ν	Ν	11
Vampyroteuthis infernalis	157	4–135	Ν	Ν	44
Japetella diaphana	153	5–92	Ν	Y	37
Leachia atlantica	110	7–80	Ν	Ν	38
Pyroteuthis margaritifera	106	8–33	Y	Y	17
Stigmatoteuthis arcturi	102	2-69	Y	Ν	13
Mastigoteuthis agassizii	82	13–110	Ν	Weak	48
Bolitaena pygmaea	77	6–64	Ν	Y	43
Abralia redfieldi	70	5–13	Y	Ν	1
Onychoteuthis banksii	61	4–326	W	Y	13
Grimalditeuthis bonplandi	53	6–84	Ν	Weak	49
Histioteuthis corona	50	6–46	Y	Ν	28
Pterygioteuthis gemmata	45	6–28	Y	Ν	<1
Chiroteuthis sp.	42	6–121	Y/W	Ν	19
Pterygioteuthis giardi	40	6–37	Y	Ν	<1
Octopoteuthis sp.	40	5–100	Y	W	<1
Ornithoteuthis antillarum	39	5–40	Y	W	18
<i>Bathyteuthi</i> s sp.	39	6–72	Ν	Ν	54
Selenoteuthis scintillans	37	8–29	Y	Y	<1
Abraliopsis atlantica	35	6–27	Y	Ν	<1
Argonauta argo	35	3–7	Ν	Ν	1
Brachioteuthis sp.	35	6–47	Ν	Ν	11
Helicocranchia pfefferi	32	10–59	Ν	Y	20
Helicocranchia sp. A	31	6–44	Ν	Y	35
Haliphron atlanticus	29	4–32	Ν	Y	10
Heteroteuthis dagamensis	27	3–15	Y	Ν	11
Discoteuthis discus	22	6–50	Y	Ν	<1
Sandalops melancholicus	20	7–46	Ν	Y	15
Joubiniteuthis portieri	19	5–159	Ν	Ν	21
Cycloteuthis sirventi	18	9–28	Ν	Ν	22
Sthenoteuthis pteropus	18	5–25	Ν	W	11
Macrotritopus defilippi	17	4–12	Ν	Ν	18
Walvisteuthis jeremiahi	17	5–24	Ν	Y	N/A
Bathothauma lyromma	16	5–82	Ν	W	31
Taningia danae	12	7–34	W	W	N/A
Galiteuthis armata	11	12–53	Ν	Y	82
Chtenopteryx sicula	10	7–15	Y	W	10
Hyaloteuthis pelagica	9	4–8	N/A	Ν	22
Ancistrocheirus lesueurii	7	4–18	N/A	N/A	29

Material A). *Chtenopteryx sicula* is placed as a mesopelagic non-migrator (**Supplementary Material** A). There is one species, *Joubiniteuthis portieri*, that falls into the deep meso-/bathypelagic asynchronous migrator category (**Supplementary Material** A). The seven deep-meso/bathypelagic non-migrating species are found between 600 and >1000 m depth during the day and night (**Figure 6** and **Supplementary Material** A). Two squid species (*Leachia atlantica, Sandalops melancholicus*) do not fit into a described pattern and are labeled as "unclassified" here (**Figure 7**). The nine species with less than 20 individuals are found in the **Supplementary Material**.

Ontogenic shift plots' were created (Figures 8–10 and Supplementary Material B) and patterns reveal that seven cephalopod species descend deeper as they develop (Figure 8). Sixteen species show no evidence of ontogenic shift (Figures 9A,B). There are three species for which it appears that the adults live closer to the surface whereas smaller individuals inhabit a deeper zone (Figure 10). Those OSP's with less than 20 individuals examined can be found in Supplementary Material B (13 species).

 Table 1 summarizes the number of individuals included for each VDP, OSP, mantle length (ML) range, whether a species



is considered a vertical migrator and the percentage of the species that was found between 1000 and 1400 m. Caution is important when using this analysis because the sample sets in some cases are small. Kruskal–Wallis analyses did not reveal any statistically significant results with regard to distributional differences between day and night even for the six most abundant species (**Table 2**).

Family Accounts

Vampyroteuthidae

Among 157 *Vampyroteuthis infernalis* individuals, the majority were below 600 m both day and night (4–135 mm ML). Two individuals (ML = 5 mm, 7 mm) were found between 200 and 600 m. We do not believe that this depth layer is characteristic of juveniles as over 30 individuals of similar MLs found between 600 and 1500 m. Vampires are non-migrators and do not appear to exhibit an ontogenic shift during their life history (**Figures 6, 9**).

Alloposidae

Twenty-nine *Haliphron atlanticus* were collected from the surface layer down to 1200 m. Mantle lengths ranged from 4 to 32 mm with no evidence of diel vertical migration. Larger *H. atlanticus* were found in the upper layers (**Figures 5, 10**).

Argonautidae

Thirty-five individuals (3–7 mm ML) were examined for the VDP (**Figures 3, 9**). Nine were collected during day tows and 26 collected at night. *Argonauta argo* were found in the surface layer both day and night but also down to 1500 m deep. They are classified as holoepipelagic non-migrators here but it should be noted with more sampling, a vertical migration pattern may become apparent. There is no evidence of ontogenic shift.

Octopodidae

Only 5 of 17 *Macrotritopus defilippi* paralarvae (4–12 mm ML) were collected in day tows at the surface (0–200 m) while

during the night tows, 12 specimens were collected from 0 to 1500 m. They appear to be holoepipelagic non-migrators (**Figure 3**). Additional material needs to be collected to make firm conclusions on vertical migration and any possible ontogenic shift (**Supplementary Material B**).

Amphitretidae

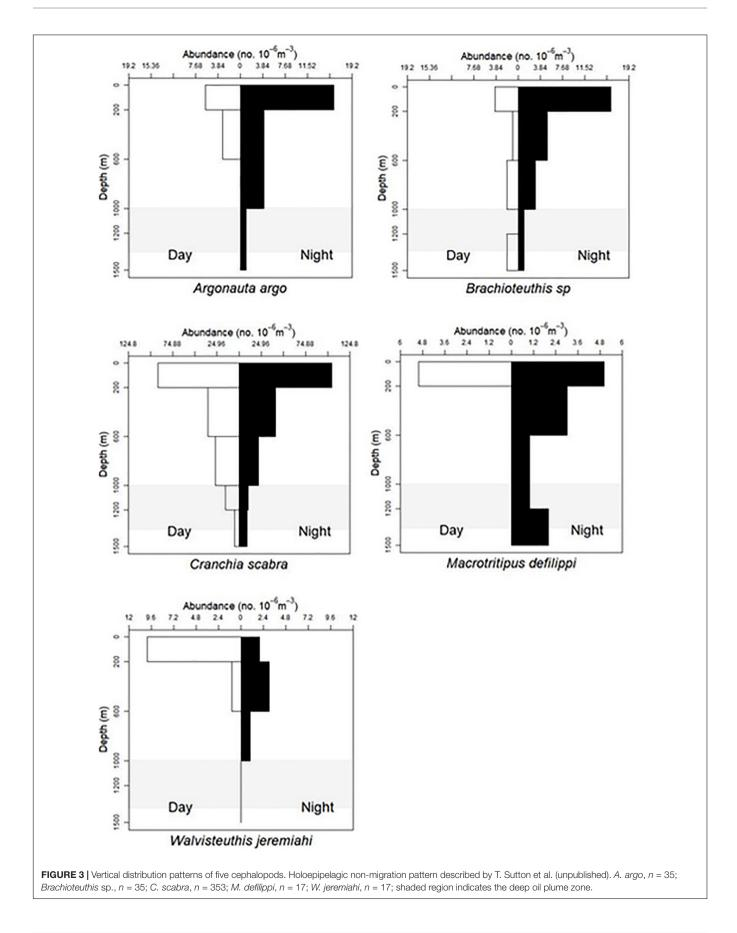
Seventy-seven *Bolitaena pygmaea* (6–64 mm ML) are distributed from 0 to 1500 m with no diel migration pattern observed. They do shift to deeper water as they develop with all individuals larger than 20 mm ML caught below 600 m (**Figures 6, 8**). One hundred fifty-three *Japetella diaphana* (5–92 mm ML) follow a similar pattern, with no obvious diel migration pattern, and those larger than 26 mm ML living below 600 m, with one exception where a 44 mm ML specimen was collected between 0 and 200 m (**Figures 6, 8**). For both species, the peak abundance both day and night was in the 600– 1000 m depth zone.

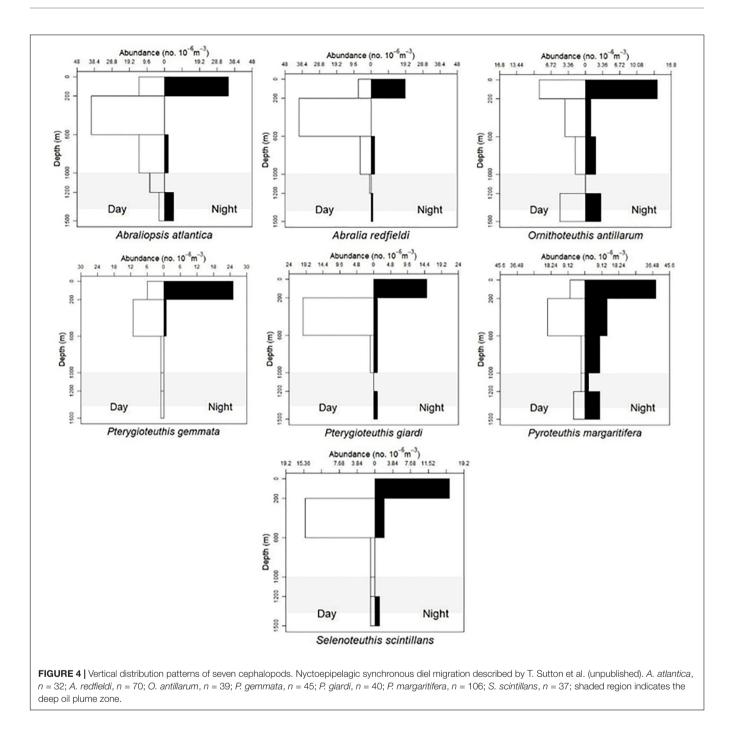
Brachioteuthidae

Thirty-five *Brachioteuthis* sp. (6-47 mm ML) were available for examination of vertical migration and possible ontogenic shifts. Brachioteuthids were found throughout the water column (0-1500 m) during day and night. There is no

 TABLE 2 | Results of Kruskal–Wallis test comparing day/night standardized abundances per species per depth bin.

Species	Kruskal–Wallis H	df	Significance
Cranchia scabra	5.782	4	0.216
Japetella diaphana	8.400	4	0.078
Leachia atlantica	4.473	4	0.346
Pyroteuthis margaritifera	5.782	4	0.216
Stigmatoteuthis arcturi	6.545	4	0.162
Vampyroteuthis infernalis	7.354	4	0.118





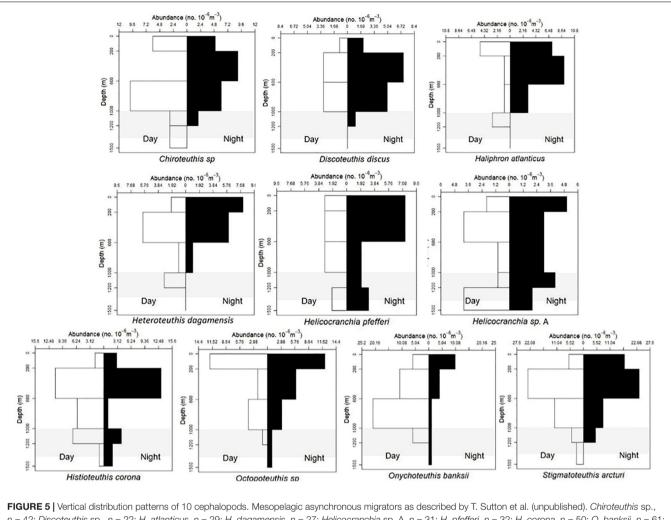
evidence in this analysis of vertical migration or ontogenic shift (Figures 3, 9).

Chiroteuthidae

Forty-two *Chiroteuthis* sp. (6–121 mm ML) showed that individuals were caught from 0 to 1500 m during the day and from 0 to 1200 m during the night (**Figure 5**). There is some evidence of diel vertical migration but plots would need to be broken out by species for further clarification. We found no evidence of ontogenic shift for this genus (**Supplementary Material B**). Fifty-three *Grimalditeuthis* *bonplandi* (6–84 mm ML) were analyzed. They were found from the surface to 1500 m during day and night with the majority of individuals found between 600 and 1500 m. We found no evidence of vertical migration but an ontogenic shift for this species is evident, with larger individuals found in the lower meso- and upper bathypelagic zones (**Figures 6, 8**).

Joubiniteuthidae

Nineteen J. portieri (5-159 mm ML) documented the species living throughout the water column; six were found



n = 42; *Discoteuthis* sp., n = 22; *H. atlanticus*, n = 29; *H. dagamensis*, n = 27; *Helicocranchia* sp. A, n = 31; *H. pfefferi*, n = 32; *H. corona*, n = 50; *O. banksii*, n = 61; *S. arcturi*, n = 102; *S. melancholicus*, n = 20; *Cycloteuthis sirventi*, n = 18; *Sthenoteuthis pteropus*, n = 18; *Octopoteuthis* sp., n = 40; shaded region indicates the deep oil plume zone.

in day tows inhabiting the upper and lower mesopelagic zone while thirteen individuals were collected at night from the surface to 1500 m. There is some evidence of vertical migration but no ontogenic shift for this species (**Supplementary Materials A, B**).

Mastigoteuthidae

The majority of *Mastigoteuthis agassizii* (13–110 mm ML) were found below 600 m. They are deep meso-/bathypelagic non-migrators. There appears to be a weak ontogenic shift to deeper water as this species becomes larger (**Figures 6, 8**).

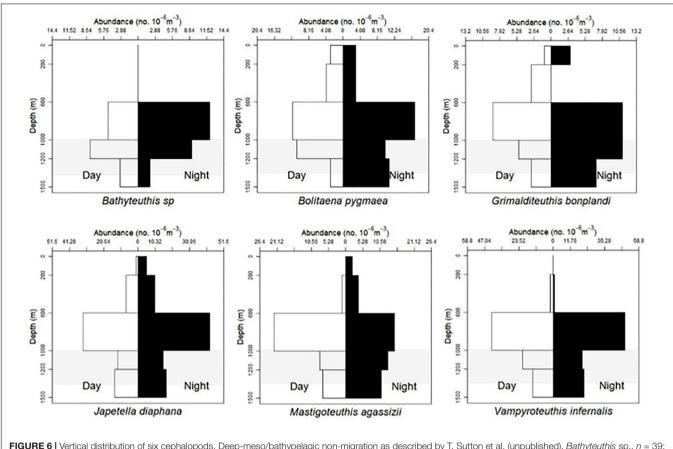
Cranchiidae

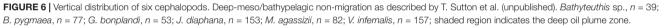
Three hundred fifty-three *Cranchia scabra* (4–115 mm ML) were used for the VDP and the ontogenic shift analysis. They are found distributed between 0 and 1500 m. There is no evidence of vertical migration or ontogenic shift for this species (**Figures 3**, **9**).

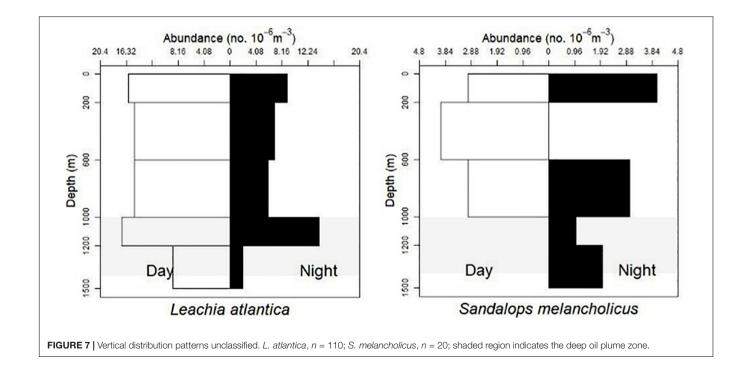
Leachia atlantica (7–80 mm ML) demonstrate a nonmigration vertical pattern (n = 110) as they are found at all depths (**Figure 7**). They are currently placed as "unclassified" here. There is no evidence of ontogenic shift (**Figures 9A**,**B**).

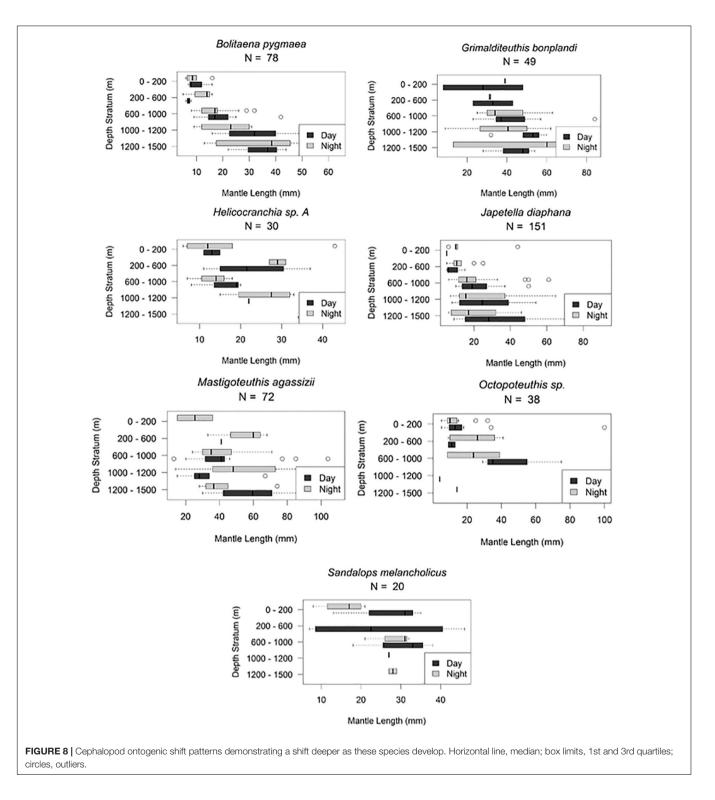
Thirty-two *Helicocranchia pfefferi* (10–59 mm ML) were included in the VDP, which showed individuals distributed throughout the water column both day and night with some weak diel vertical migration occurring at the deeper depths (**Figure 5**). There does not appear to be an ontogenic shift for this species (**Figures 9A,B**). The VDP and ontogenic shift patterns for a currently undescribed *Helicocranchia* species, *Helicocranchia* sp. A (6–44 mm ML) show the same diel vertical distribution pattern but the species does appear to move deeper in the water column as it develops (**Figures 5**, **8**).

The diel vertical distribution of sixteen *Bathothauma lyromma* (5–82 mm ML) was skewed, as there were 12 collected during day tows but only four individuals captured at night. This species was found throughout the water column during the day and deeper depths (below









600 m) at night. A weak ontogenic shift was noted for this species but more material is required to confirm this pattern (**Supplementary Materials A, B**).

The distribution of 20 S. *melancholicus* (7-46 mm ML) encompasses the water column from 0 and 1500 m with no evidence of diel vertical pattern within this small sample set.

There appears to be an ontogenic shift with larger animals found at deeper depths (**Figures 7**, **8**).

Eleven *Galiteuthis armata* (12–53 mm ML) were considered for this analysis. All individuals were found between 600 and 1500 m with no evidence of vertical migration. There appears to be an ontogenic shift by this species (>12 mm ML) but additional material is needed to confirm this (**Supplementary Materials A, B**).

Cycloteuthidae

Cycloteuthis sirventi (n = 18) are distributed throughout the water column from 0 to 1500 m depth with more collected during night tows than day tows (9–28 mm ML) (**Supplementary Materials A, B**). *Discoteuthis discus* (n = 22)was also documented from the surface to 1200 m and is a mesopelagic asynchronous migrator (6–50 mm ML). No ontogenic shift was apparent for either taxon (**Figure 5** and **Supplementary Material B**).

Ancistrocheiridae

Preliminary findings indicate that *Ancistrocheirus lesueurii* (4–18 mm ML) is found throughout the water column from 0 to 1500 m. Additional records are needed to confirm any pattern of vertical distribution or ontogenic shift as there are only seven specimens available for analysis (**Supplementary Materials A, B**).

Enoploteuthidae

Thirty-five *Abraliopsis atlantica* (6–27 mm ML) and 70 *A. redfieldi* (5–13 mm ML) were plotted and both species are found from 0 to 1500 m. Both are nyctoepipelagic synchronous vertical migrators, living primarily at mesopelagic depths during the day and moving up to the epipelagic zone nightly (**Figure 4**).

However, there is no evidence of ontogenic shift for either species (Figures 9A,B).

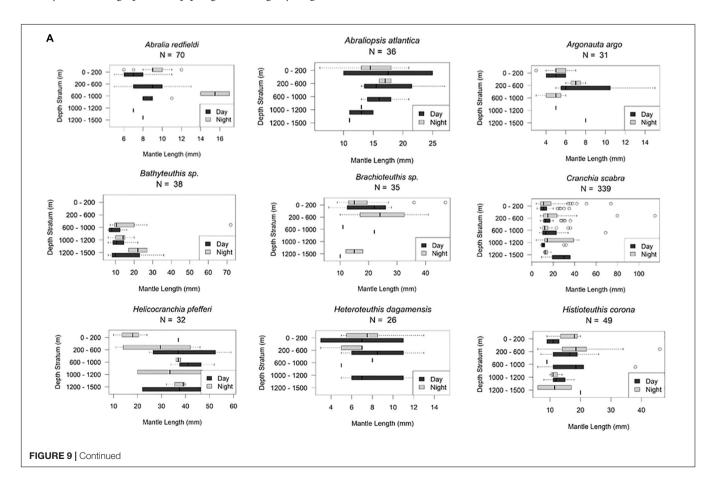
Lycoteuthidae

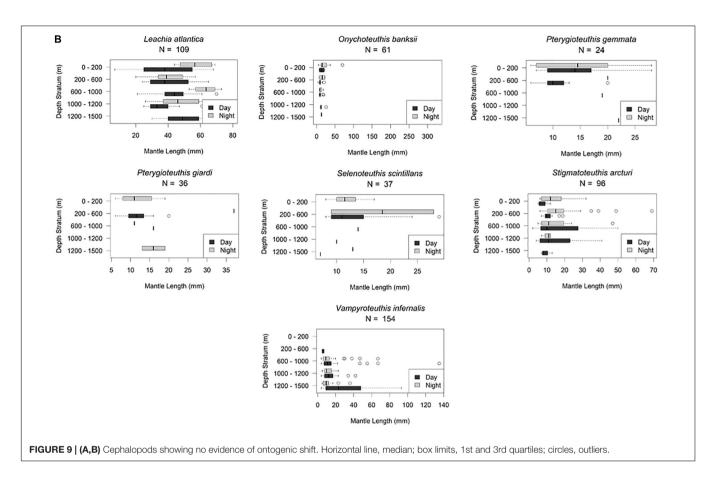
Selenoteuthis scintillans (8–29 mm ML) are nyctoepipelagic synchronous vertical migrators, moving from mainly the upper mesopelagic zone to the epipelagic zone nightly (n = 37). Larger individuals are found in the upper mesopelagic zone (**Figures 4, 9**).

Pyroteuthidae

One hundred and six *Pyroteuthis margaritifera* (8–33 mm ML) were distributed throughout the water column (0–1500 m) both day and night but overall they are nyctoepipelagic synchronous migrators, with the majority of the population found in the upper mesopelagic zone during daytime and moving to the epipelagic zone nightly (**Figure 4**). Smaller individuals were living at depth whereas larger individuals were shallower (**Figure 10**).

Pterygioteuthis gemmata (6–28 mm ML) were also found mainly in the upper mesopelagic zone in daytime, migrating nightly to the epipelagic zone (**Figure 4**). *Pterygioteuthis giardi* (6–37 mm ML) is also a nyctoepipelagic synchronous migrator (**Figure 4**). Neither of these species appear to undergo an ontogenic shift during development (**Figures 9A,B**) within the limits of our methods.





Histioteuthidae

Histioteuthis corona (6–46 mm ML) and *Stigmatoteuthis arcturi* (2–69 mm ML) are found throughout the water column with high concentrations found in the upper mesopelagic zone. They are mesopelagic asynchronous migrators, living primarily from the lower to upper mesopelagic zone at night. We found no evidence of ontogenic shift for either species (**Figures 5, 9**).

Octopoteuthidae

The two *Octopoteuthis* species (*O. sicula*, *O. megaptera*) found in the northern GOM were combined into one VDP due to the difficulty of identifying specimens confidently to species because many were badly damaged (5–100 mm ML). Forty *Octopoteuthis* sp. display a mesopelagic asynchronous migration pattern (**Figures 5**, **8**).

Twelve Taningia danae (7 - 34)mm ML) were included in a VDP (Supplementary Materials A, B) little distribution information in there is past as literature about this species. They were caught from 0 to 1000 m deep with the majority living above 600 m, and indicated a weak vertical migration pattern. Additional material is needed to confirm this assessment (Supplementary Materials A, B).

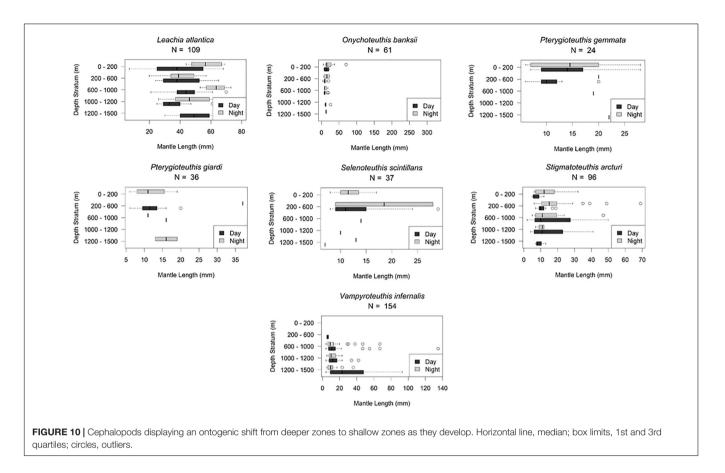
Ommastrephidae

Ornithoteuthis antillarum (5-40 mm ML) follows the nyctoepipelagic synchronous diel migration pattern with

some vertical migration from the meso- to the epipelagic zone. Smaller individuals were found throughout the water column (<15 mm ML) while larger individuals (>23 mm ML) were above 600 m (**Figures 4, 10**). This could be evidence of a weak ontogenic shift for this species moving upwards as they get larger. Eighteen *Sthenoteuthis pteropus* (5–25 mm ML) display a uniform distribution from 0–1500 m (**Supplementary Material A**) with a weak ontogenic shift (**Supplementary Material B**). We include a VDP for *Hyaloteuthis pelagica* (4–8 mm ML) in spite of its rarity because of scarce historical records. Nine specimens show a vertical distribution from 0 to 1200 m. No ontogenic pattern is documented at this time (**Supplementary Materials A, B**).

Onychoteuthidae

Sixty-one *Onychoteuthis banksii* (4–326 mm ML) showed that the species is found from the surface to 1500 m, with more collected during daytime hours than at night. We found evidence of a mesopelagic asynchronous migration for this species (**Figure 5**). There is no strong evidence of ontogenic shift as this species grows (**Figures 9A,B**). *Walvisteuthis jeremiahi* (5–24 mm ML) were documented from 0 to 1000 m as holoepipelagic non-migrators with a similar ontogenic shift pattern (**Supplementary Materials A, B**).



Sepiolidae

Heteroteuthis dagamensis (3–15 mm ML) are found from 0 to 1200 m in the northern GOM with evidence of the species being mesopelagic asynchronous vertical migrators. Six larger individuals (>9 mm ML) were found above 600 m while only one was found in the 1000–1200 m depth zone. There is no evidence of ontogenic shift (**Figures 5, 9**).

Bathyteuthidae

Thirty-nine *Bathyteuthis* sp. (6–72 mm ML) were used to create a VDP that shows they live solely in the lower meso- and upper bathypelagic zones at all sizes. They are considered deep meso-/bathypelagic non-vertical migrators with no evidence of ontogenic shift (**Figures 6**, **9**).

Chtenopterygidae

Although only 10 specimens of *C. sicula* (7–15 mm ML) were collected, a VDP is included due to the scarcity of available literature. They occupy depths from the surface to 1200 m with many inhabiting the upper mesopelagic zone. From the plot, they appear to move down the water column at night but this is likely a product of a low sample size (**Supplementary Material A**). They also exhibit a weak ontogenic shift, as they get larger, they move deeper into the water column (**Supplementary Material B**). More material is needed for a robust assessment.

DISCUSSION

The DWH spill was an ecological disaster from the surface to the seafloor. The midwater plume lasted for months (Camilli et al., 2010; Melvin et al., 2016) and numerous taxa interacted with it as they either lived within it or moved vertically through it on their nightly migrations (Burdett et al., 2017; Romero et al., 2018). Multiple faunal groups are found within the upper bathypelagic zone including fishes, cephalopods, crustaceans, and gelatinous organisms (Pond et al., 2000; Robison et al., 2010; Sutton et al., 2010; Letessier et al., 2011; Cook et al., 2013; Judkins et al., 2016; Hosia et al., 2017). All of these taxa play a role in the carbon flux from the surface to benthic habitats. This biological carbon pump becomes vulnerable as oil drilling moves farther off the coast into deeper waters. When another spill occurs, knowing the migrating and non-migrating populations that may interact with any contamination will provide a baseline of sorts for species that may be impacted in the upper bathypelagic zone.

We found that 95% of oceanic cephalopod species of the northern GOM spend time in the upper bathypelagic zone for some portion of their lives (1000–1500 m), either migrating through or living within it (**Figure 2** and **Table 3**). Past records support these 37 cephalopod species having been collected from similar depths in various regions around the world (Lu and Clarke, 1975a; Roper and Young, 1975; Young, 1978; Lu and Roper, 1979; Vecchione and Pohle, 2002; Shea et al., 2017). Although the Kruskal–Wallis results reveal no significance for

TABLE 3 | Current study species and our placement of cephalopods within the vertical migration pattern categories according to T. Sutton et al. (unpublished) and Roper and Young (1975).

Species	Sutton et al. classification	Roper and Young classification
Cranchia scabra	Holoepipelagic non-migrator	Non-migrator
Argonauta argo	Holoepipelagic non-migrator	Does not fit well by definition
Brachioteuthis sp.	Holoepipelagic non-migrator	First order diel vertical migrator
Macrotritopus defilippi	Holoepipelagic non-migrator	Non-migrator
Walvisteuthis jeremiahi	Holoepipelagic non-migrator	Non-migrator
Bathothauma lyromma	Holoepipelagic non-migrator	Non-migrator
Abraliopsis atlantica	Nyctoepipelagic synchronous diel migrator	First order diel vertical migrator
Abralia redfieldi	Nyctoepipelagic synchronous diel migrator	First order diel vertical migrator
Pyroteuthis margaritifera	Nyctoepipelagic synchronous diel migrator	First order diel vertical migrator
Pterygioteuthis gemmata	Nyctoepipelagic synchronous diel migrator	First order diel vertical migrator
Pterygioteuthis giardi	Nyctoepipelagic synchronous diel migrator	First order diel vertical migrator
Selenoteuthis scintillans	Nyctoepipelagic synchronous diel migrator	First order diel vertical migrator
Ornithoteuthis antillarum	Nyctoepipelagic synchronous diel migrator	Non-migrator
Haliphron atlanticus	Mesopelagic asynchronous migrator	Second order diel vertical migrator
Chiroteuthis sp.	Mesopelagic asynchronous migrator	Second order diel vertical migrator
Helicocranchia pfefferi	Mesopelagic asynchronous migrator	Second order diel vertical migrator
Helicocranchia sp. A	Mesopelagic asynchronous migrator	Second order diel vertical migrator
Sandalops melancholicus	Mesopelagic asynchronous migrator	Non-migrator
Histioteuthis corona	Mesopelagic asynchronous migrator	Second order diel vertical migrator
Stigmatoteuthis arcturi	Mesopelagic asynchronous migrator	Second order diel vertical migrator
Cycloteuthis sirventi	Mesopelagic asynchronous migrator	Diel vertical spreader
Discoteuthis discus	Mesopelagic asynchronous migrator	Non-migrator
Sthenoteuthis pteropus	Mesopelagic asynchronous migrator	Non-migrator
Octopoteuthis sp.	Mesopelagic asynchronous migrator	Non-migrator
Heteroteuthis dagamensis	Mesopelagic asynchronous migrator	Second order diel vertical migrator
Onychoteuthis banksii	Mesopelagic asynchronous migrator	Second order diel vertical migrator
Joubiniteuthis portieri	Deep meso-/bathypelagic asynchronous migrator	Diel vertical spreader
Vampyroteuthis infernalis	Deep meso-/bathy non-migrator	Non-migrator
Grimalditeuthis bonplandi	Deep meso-/bathy non-migrator	Non-migrator
Mastigoteuthis agassizii	Deep meso-/bathy non-migrator	Non-migrator
Bolitaena pygmaea	Deep meso-/bathy non-migrator	Non-migrator
Japetella diaphana	Deep meso-/bathy non-migrator	Non-migrator
Bathyteuthis sp.	Deep meso-/bathy non-migrator	Non-migrator
Leachia atlantica	Does not fit well by definition	Non-migrator

any of the six species examined, this is most likely due to small sample sizes and large within-group variation. Erickson et al. (2017) showed that sampling variability is very high in young pelagic cephalopods. Large sample sizes are needed for a robust statistical analysis.

Cephalopods are important links among various components of marine ecosystems. The contribution of nektonic squids to the coupling of energy flows among marine ecosystems during their ontogenic migrations is poorly understood (Arkhipkin, 2013). It is often neglected in ecosystem models despite their capacity to move significant amounts of resources between ecosystems (Arkhipkin, 2013). The vertically migrating squids contribute to this resource flux throughout the water column.

The bathypelagic zone is part of the largest unexplored realm on Earth (Webb et al., 2010). There have been multiple programs to close the gap of deep-sea exploration such as MAR-ECO and CMarZ, both supported by the Census of Marine Life as well as the DEEPEND consortium supported by the Gulf of Mexico Research Initiative (GoMRI). These programs have scratched the surface of the bathypelagic zone which continues to require focused, collaborative sampling efforts. The dataset created here is currently the largest of its kind for midwater cephalopods.

Vertical Migration Patterns

Past studies of cephalopod vertical migration have been conducted using a modified Isaac-Kid midwater trawl (IKMT) or rectangular midwater trawls (RMT 8) (Lu and Clarke, 1975b; Lu and Roper, 1979; Salman et al., 2003; Shea and Vecchione, 2010). One caution using these types of nets, fished either open or with a closing cod-end, is the possibility of organisms being captured during descent or ascent to the desired discreet depth. The RMT8 and MOC10 are opening/closing net systems, which can descend closed to the desired depth and then open, so we have higher confidence in inferred vertical distribution patterns using this type of gear. Roper and Young (1975) **TABLE 4** | Cephalopod species found living between (10% or more of abundance) or moving through 1000–1400 m.

Living between 1000 and 1400 m	Moving through 1000–1400 m		
Ancistrocheirus Iesueurii	Abralia redfieldi		
Bathothauma lyromma	Abraliopsis atlantica		
<i>Bathyteuthi</i> s sp.	Histioteuthis corona		
Bolitaena pygmaea	Onychoteuthis banksii		
Brachioteuthis sp.	Ornithoteuthis antillarum		
Chtenopteryx sicula	Pterygioteuthis gemmata		
Chiroteuthis sp.	Pterygioteuthis giardi		
Cranchia scabra	Selenoteuthis scintillans		
Cycloteuthis sirventi	Stigmatoteuthis arcturi		
Galiteuthis armata			
Grimalditeuthis bonplandi			
Haliphron atlanticus			
Helicocranchia pfefferi			
<i>Helicocranchia</i> sp. A			
Heteroteuthis dagamensis			
Hyaloteuthis pelagica			
Japetella diaphana			
Joubiniteuthis portieri			
Leachia atlantica			
Macrotritipus defillipi			
Mastigoteuthis agassizii			
Pyroteuthis margaritifera			
Sandalops melancholicus			
Sthenoteuthis pteropus			
Vampyroteuthis infernalis			

examined three programs that documented cephalopod vertical migration patterns using IKMTs. They created categories for the cephalopods based on the vertical migration patterns noting that these are not mutually exclusive; some species may exhibit a combination of patterns and that all patterns are not sharply defined (Roper and Young, 1975).

Many of the plots in the current study reinforce the patterns defined by Roper and Young (1975). Some plots (i.e., P. margaritifera, Octopoteuthis sp., O. banksii, H. pfefferi, A. argo) extend the known depth range for the species. This is likely due to our deeper trawling efforts. The current study found that while some cephalopod species fit within the Roper and Young (1975) categories, others did not because there was not a clear pattern or few individuals included in their original analysis (Table 4). We used the categories created by T. Sutton et al. (unpublished) to compare with those of Roper and Young (1975) as they align better with our observations regarding cephalopods. The categories are more specific by depth zones than those reported by Roper and Young (1975) used due to the capability of the MOC10 to collect discreet depth zone samples in this study (Table 4). Examples of this can be found when looking at certain species (i.e., S. melancholicus, D. discus, S. pteropus) as Roper and Young (1975) classified them as non-migrators but the patterns exhibited with the current plots demonstrate a nightly upward movement into the upper mesopelagic or epipelagic which places these species into the asynchronous migrator category.

It should be noted that some groups need additional material to strengthen the patterns inferred here (i.e., *Chiroteuthis*, *Brachioteuthis*, and *Octopoteuthis*) because they are grouped by genus and not compared at the species level. As more material becomes available, clearer conclusions can be made.

Ontogenic Shifts

Past studies have focused on ontogenic shifts of various cephalopod groups, notably the ommastrephids (Shigeno et al., 2001; Shea, 2005). Ontogenic examination of deep-water cephalopods is less available; some work has been presented by Villanueva (1992), Quetglas et al. (2010), and Shea and Vecchione (2010). Developmental strategies such as anti-predator behavior changes through ontogeny have been examined as well (York and Bartol, 2016).

Shea and Vecchione (2010) examined paralarvae of three mesopelagic cephalopod species from the North Atlantic Ocean and compared allometric changes with ontogenic changes in their diel vertical migration patterns. They found that the brachioteuthids were caught primarily during the day while we recorded the opposite pattern (**Figure 3**). We examined 35 brachioteuthids ranging in size from 6 to 47 mm ML and found them in the upper 600 m during the day and from 0 to 1500 m at night. This aligns with a holoepipelagic vertical distribution pattern where the majority of the species spends time in the upper 200 m but can be found deeper as well. There does not appear to be an ontogenic shift within the specimens we examined. These findings do not align closely with what Shea and Vecchione (2010) report but this could be due to differences in sampling depths, specimen sizes, or species considered (**Figures 3**, **9**).

Shea and Vecchione (2010) also documented that *C. sicula* paralarvae were found between 0 and 300 m when <6.5 mm ML as well as allometric changes that occur once they are below the euphotic zone. We find that *C. sicula* (7–15 mm ML) are found from 0 to 600 m during the day and from 0 to 1200 m at night. This could align with Shea and Vecchiones' (2010) thought that there is an ecological change that corresponds with allometric change for this group. However, note that our study has only 10 specimens to examine for this comparison (**Supplementary Materials A, B**).

The ontogenic migration of *Histioteuthis reversa* to deeper waters has been observed in the Mediterranean Sea (Quetglas et al., 2010). They concluded that adult females ascend the water column to spawn because spent females have been collected at the surface, as reported elsewhere (Voss et al., 1998). The two histioteuthid species studied here (*H. corona* and *S. arcturi*) were found throughout the water column when smaller than 20 mm ML and the larger animals (>20 mm ML) were found at shallower depths both day and night indicating that the pattern inferred for *H. reversa* may be consistent for the family.

CONCLUSION

Cephalopods are widely distributed throughout the water column down to 1500 m with the mesopelagic zone containing the largest number of individuals. This study reveals that 95% of the species examined spent all or part of their lives in the upper bathypelagic zone which is where the deep oil plume was located during the DWH oil spill. This study provides new details, as there were no baseline data for midwater cephalopods of the GOM prior to the spill. The VDP and ontogenic shifts analyzed with a reliable collection method contribute additional evidence and include large sample sizes for many species, providing reference data for midwater cephalopods in the GOM.

DATA AVAILABILITY STATEMENT

The datasets generated for this study are available on request to the corresponding author.

ETHICS STATEMENT

Ethical review and approval was not required for the animal study because this is not required for cephalopods in the United States at this time.

AUTHOR CONTRIBUTIONS

HJ and MV were responsible for cephalopod collection and identification as well as writing and reviewing the manuscript.

REFERENCES

- Arkhipkin, A. (2013). Squid as nutrient vectors linking South-west Atlantic marine ecosystems. Deep Sea Res. II 95, 7–20. doi: 10.1016/j.dsr2.2012.07.003
- Burdett, E. A., Fine, C. D., Sutton, T. T., Cook, A. C., and Frank, T. M. (2017). Geographic and depth distributions, ontogeny, and reproductive seasonality of decapod shrimps (Caridea: Oplophoridae) from the northeastern Gulf of Mexico. *Bull. Mar. Sci.* 93, 743–767. doi: 10.5343/bms.2016. 1083
- Camilli, R., Reddy, C. M., Yoerger, D. R., Van Mooy, B. A. S., Jakuba, M. V., Kinsey, J. C., et al. (2010). Tracking hydrocarbon plume transport and biodegradation at deepwater horizon. *Science* 330, 201–204. doi: 10.1126/science.119 5223
- Clarke, M. R., and Lu, C. C. (1975). Vertical distribution of cephalopods at 18°N 25°W in the North Atlantic. J. Mar. Biol. Assoc. U.K. 55, 165–182. doi: 10.1017/ s0025315400015812
- Cook, A. B., Sutton, T. T., Galbraith, J. K., and Vecchione, M. (2013). Deeppelagic (0-3000m) fish assemblage structure over the Mid-Atlantic Ridge in the area of the Charlie-Gibbs Fracture Zone. *Deep Sea Res. II* 98, 279–291. doi: 10.1016/j.dsr2.2012.09.003
- DEEPEND, (2015). DEEPEND Cruise Report DP01. Available at: http: //www.deependconsortium.org/images/documents/DP01_report.pdf (accessed October 4, 2019).
- Dierks, A. R., Highsmith, R. C., Asper, V. L., Joung, D., Zhou, Z., Guo, L., et al. (2010). Characterization of subsurface polycyclic aromatic hydrocarbons at the Deepwater Horizon site. *Geophys. Res. Lett.* 37:L20602. doi: 10.1029/ 2010GL045046
- Erickson, C. A., Roper, C. F. E., and Vecchione, M. (2017). Variability of paralarvalsquid occurrence in meter-net tows from east of Florida, USA. *Southeastern Naturalist.* 16, 629–642. doi: 10.1656/058.016.0411
- Hopkins, T. L. (1982). The vertical distribution of zooplankton in the eastern Gulf of Mexico. Deep Sea Res. I 29, 1069–1083. doi: 10.1016/0198-0149(82)90028-0

FUNDING

This research was made possible by a grant from the Gulf of Mexico Research Initiative. GOM data are publicly available through the Gulf of Mexico Research Initiative Information and Data Cooperative (GRIIDC) at https://data.gulfresearchinitiative. org, doi: 10.7266/N70P0X3T and doi: 10.7266/N7XP7385.

ACKNOWLEDGMENTS

We would like to thank the crews of the NOAA Ship *Pisces* and the R/V *Point Sur* during the sampling process. We thank Tracey Sutton for the use of his vertical migration pattern definitions he is creating for fishes. We would also like to acknowledge April Cook and Rosanna Milligan for their assistance with data and graphs.

SUPPLEMENTARY MATERIAL

The Supplementary Material for this article can be found online at: https://www.frontiersin.org/articles/10.3389/fmars. 2020.00047/full#supplementary-material

MATERIAL A | Cephalopod vertical distribution plots for species with fewer than 20 individuals for analysis.

MATERIAL B | Ontogenic shift plots of cephalopods with fewer than 20 individuals for analysis.

- Hosia, A., Falkenhaug, T., Baxter, E. J., and Pagès, F. (2017). Abundance, distribution and diversity of gelatinous predators along the northern Mid-Atlantic Ridge: a comparison of different sampling methodologies. *PLoS One* 12:e0187491. doi: 10.1371/journal.pone.0187491
- Joye, S. B., MacDonald, I. R., Leifer, I., and Asper, V. (2011). Magnitude and oxidation potential of hydrocarbon gases released from the BP oil well blowout. *Nat. Geosci.* 4, 160–164. doi: 10.1038/ngeo1067
- Judkins, H., Vecchione, M., Cook, A., and Sutton, T. (2016). Diversity of midwater cephalopods in the northern Gulf of Mexico: comparison of two collecting methods. *Mar. Biodivers*. 47, 647–657. doi: 10.1007/s12526-016-0597-598
- Kessler, J. D., Valentine, D. L., Redmond, M. C., Du, M., Chan, E. W., Mendes, S. D., et al. (2011). A persistent oxygen anomaly reveals the fate of spilled methane in the deep Gulf of Mexico. *Science* 331, 312–315. doi: 10.1126/science.1199697
- Lansdell, M., and Young, H. (2003). Pelagic cephalopods from eastern Australia: species composition, horizontal and vertical distribution determined from the diets of pelagic fishes. *Rev. Fish. Biol. Fish.* 17, 125–138. doi: 10.1007/s11160-006-9024-8
- Letessier, T. B., Falkenhaug, T., Debes, H., Bergstad, O. A., and Brierly, A. S. (2011). Abundance patterns and species assemblages of euphausiids associated with the Mid-Atlantic Ridge. North Atlantic. J. Plank. Res. 33, 1510–1525. doi: 10.1093/plankt/fbr056
- Lu, C. C., and Clarke, M. R. (1975a). Vertical distribution of cephalopods at 11°N 20°W in the North Atlantic. *J. Mar. Biol. Assoc. U.K.* 55, 369–389.
- Lu, C. C., and Clarke, M. R. (1975b). Vertical distribution of cephalopods at 40°N 53°W in the North Atlantic. J. Mar. Biol. Assoc. U.K. 55, 143–163. doi: 10.1017/s0025315400015800
- Lu, C. C., and Roper, C. F. E. (1979). Cephalopods from Deepwater Dumpsite 106 (Western Atlantic): Vertical Distribution and Seasonal Abundance. Smithsonian Contributions to Zoology; #288. Washington, DC: Smithsonian Institution Press.
- Melvin, A. T., Thibodeaux, L. J., Parsons, A. R., Overton, E., Valsaraj, K. T., and Nandakumar, K. (2016). Oil-material fractionation in Gulf deep water

horizontal intrusion later: field data analysis with chemodynamic fate model for Macondo 252 oil spill. *Mar. Pol. Bull.* 105, 110–119. doi: 10.1016/j.marpolbul. 2016.02.043

- Nesis, K. (1972). Oceanic cephalopods of the Peru Current: horizontal and vertical distribution. *Okeanologiya* 12, 506–519.
- Nesis, K. (1993). Vertical migration of the micronektonic squids *Pyroteuthis* margaritifera (Ruppell) and *Pterygioteuthis gemmata* (Chun) from catches with a non-closing net. *Okeanologiya* 33, 110–115.
- Passow, U., and Hetland, R. D. (2016). What happened to all of the oil? Oceanography 29, 88–95. doi: 10.5670/oceanog.2016.73
- Pond, D. W., Sargent, J. R., Fallick, A. E., Allen, C., Bell, M. V., and Dixon, D. R. (2000). 813C values of lipids from phototropic zone microplankton and bathypelagic shrimps at the Azores sector of the Mid-Atlantic Ridge. *Deep Sea Res. I* 47, 121–136. doi: 10.1016/s0967-0637(99)00050-3
- Quetglas, A., de Mesa, A., Ordines, F., and Grau, A. (2010). Life history of the deepsea cephalopod family Histioteuthidae in the western Mediterranean. *Deep sea Res. I* 57, 999–1008. doi: 10.1016/j.dsr.2010.04.008
- R Core Team (2013). R: A Language and Environment for Statistical Computing. Vienna: R Foundation for Statistical Computing.
- Reddy, C. M., Arey, J. S., Seewald, J. S., Sylva, S. P., Lemkau, K. L., Nelson, R. K., et al. (2012). Composition and fate of gas and oil released to the water column during the Deepwater Horizon oil spill. *Proc. Matl. Acad. Sci. U.S.A.* 109, 20229–20234. doi: 10.1073/pnas.1101242108
- Reddy, R. K., Rao, A., Yu, Z., Wu, X., Nandakumar, K., Thibodeaus, L., et al. (2014). Challenges in and Approaches to Modeling the Complexities of Deepwataer Oil and Gas Release. Oil Spill Remediation: Colloid Chemistry-Based Principles and Solutions, 1st Edn, Chap. 4. Hoboken, NJ: John Wiley & Sons, Inc, 89–126.
- Richards, T. M., Gipson, E. E., Cook, A., Sutton, T. T., and Wells, R. J. D. (2018). Trophic ecology of meso- and bathypelagic predatory fishes in the Gulf of Mexico. *ICES J. Mar. Sci.* 76, 662–672. doi: 10.1093/icesjms/fsy074
- Robison, B. (2004). Deep pelagic biology. J. Exp. Mar. Bio. Ecol. 300, 253–272. doi: 10.1016/j.jembe.2004.01.012
- Robison, B. H., Reisbichler, K. R., and Sherlock, R. E. (2017). The coevolution of midwater research and ROV technology at MBARI. *Oceanography* 30, 26–37. doi: 10.5670/oceanog.2017.421
- Robison, B. H., Sherlock, R. E., and Reisenbichler, K. R. (2010). The bathypelagic community of Monterey Canyon. *Deep Sea Res. II* 57, 1551–1556. doi: 10.1016/ j.dsr2.2010.02.021
- Romero, I. C., Schwing, P. T., Brooks, G. R., Larson, R. A., Hastings, D. W., Ellis, G., et al. (2015). Hydrocarbons in deep-sea sediments following the 2010 Deepwater Horizon blowout in the northeast Gulf of Mexico. *PLoS One* 10:e0128371. doi: 10.137/journal.pone.0128371
- Romero, I. C., Sutton, T., Carr, B., Quintana-Rizzo, E., Ross, S. W., Hollander, D. J., et al. (2018). Mesopelagic fishes from the Gulf of Mexico reveals exposure to oil-derived sources. *Environ. Sci. Tech.* 52, 10985–10996. doi: 10.1021/acs.est. 8b02243
- Roper, C. F. E., and Young, R. E. (1975). Vertical distribution of pelagic cephalopods; Smithsonian Contributions to Zoology, #209. Washington, DC: Smithsonian Institution Press.
- Ropke, A., Nellen, W., and Piatkowski, U. (1993). A comparative study on the influence of the pycnocline on the vertical distribution of fish larvae and cephalopod paralarvae in three ecologically different areas of the Arabian Sea. *Deep Sea Res. II* 40, 801–819. doi: 10.1016/0967-0645(93)90059-v
- Salman, A., Katagan, T., and Benli, H. A. (2003). Vertical distribution and abundance of juvenile cephalopods in the Aegean Sea. Sci. Mar. 67, 167–176. doi: 10.3989/scimar.2003.67n2167
- Shea, E., Judkins, H., Staudinger, M. D., Hartigan, V., Lindgren, A., and Vecchione, M. (2017). Cephalopod biodiversity in the vicinity of Bear Seamount, western North Atlantic. *Mar. Biodivers*. 47:699. doi: 10.1007/s12526-017-0633-633
- Shea, E. K. (2005). Ontongeny of the fused tentacles in three species of Ommastrephid squids (Cephalopoda, Ommastrephidae). *Invert. Biol.* 124, 25– 38. doi: 10.1111/j.1744-7410.2005.1241-04.x
- Shea, E. K., and Vecchione, M. (2010). Ontogenic changes in diel vertical migration patterns compared with known allometric changes in three mesopelagic squid species suggest an expanded definition of paralarva. *ICES J. Mar. Sci.* 67, 1436–1443. doi: 10.1093/icesjms/fsq104
- Shigeno, S., Kidokoro, H., Goto, T., Tsuchiya, K., and Segawa, S. (2001). Early ontogeny of the Japanese Common squid *Todarodes pacificus* (Cephalopoda,

Ommastrephidae) with special reference to its characteristic morphology and ecological significance. *Zool. Sci.* 18, 1011–1026. doi: 10.2108/zsj.18. 1011

- Socolofsky, S. A., Adams, E. E., and Sherwood, C. R. (2011). Formation dynamics of subsurface hydrocarbon intrusions following the Deepwater Horizon blowout. *Geophys. Res. Let.* 38:L09602. doi: 10.1029/2011GL047174
- Sosnowski, A. (2017). Genetic Identification and Population Characteristics of Deep-Sea Cephalopod Species in the Gulf of Mexico and Northwestern Atlantic Ocean. Master's Thesis, University of South Florida, Florida.
- Summers, W. C. (1983). Physiological and trophic ecology of cephalopods. The Mollusca. *Ecology* 6, 261–279. doi: 10.1016/b978-0-12-751406-2.50013-1
- Sutton, T. T. (2013). Vertical ecology of the pelagic ocean: classical patterns and new perspectives. J. Fish. Biol. 83, 1508–1527. doi: 10.1111/jfb.12263
- Sutton, T. T., Wiebe, P. H., Madin, L., and Bucklin, A. (2010). Diversity and community structure of pelagic fishes to 5000 m depth in the Sargasso Sea. *Deep Sea Res. II* 57, 2220–2233. doi: 10.1016/j.dsr2.2010.09.024
- Timm, L., Bracken- Grissom, H., Sosnowski, A., Breitbart, M., Vecchione, M., and Judkins, H. (2020). Population genomics of three deep-sea cephalopod species reveals connectivity between the Gulf of Mexico and northwestern Atlantic Ocean. *Deep Sea Res. I* (in press). doi: 10.1016/j.dsr.2020.103222
- Vecchione, M., and Pohle, G. (2002). Midwater cephalopods in the western North Atlantic Ocean off Nova Scotia. *Bull. Mar. Sci.* 71, 883–892.
- Vecchione, M., Young, R. E., Guerra, A., Lindsay, D. J., Clague, D. A., Bernhad, J. M., et al. (2001). Worldwide observations of remarkable deep-sea squids. *Science* 294:2505. doi: 10.1126/science.294.5551.2505
- Villanueva, R. (1992). Deep-sea cephalopods of the northwestern Mediterranean: implications of up-slope ontogenetic migration in two bathybenthic species. *J. Zool. Lond.* 227, 267–276. doi: 10.1111/j.1469-7998.1992.tb04822.x
- Voss, N. A., Nesis, K. N., and Rodhouse, P. G. (1998). "The cephalopod family Histioteuthidae (Oegopsida): systematics, biology, and biogeography," in *Systematics and Biogeography of Cephalopods*, eds N. A. Voss, M. Vecchione, R. B. Toll, and M. Sweeney, (Washington D.C: Smithsonian Contributions to Zoology).
- Webb, T. J., Vanden Berghe, E., and O'Dor, R. (2010). Biodiversity's "big wet secret" the global distribution of marine biological records reveals chronic underexploration of the deep pelagic ocean. *PLoS One* 5:e10223. doi: 10.1371/journal. pone.0010223
- Widder, E., Robison, B. E., Reisenbichler, K., and Haddock, S. (2005). Using red light for in situ observations of deep-sea fishes. *Deep Sea Res. I* 52, 2077–2085. doi: 10.1016/j.dsr.2005.06.007
- Wiebe, P. H., Burt, K. H., Boyd, S. H., and Morton, A. W. (1976). A multiple opening/closing net and environmental sensing system for sapling zooplankton. J. Mar. Res. 34:326.
- Williams, T. D. (1995). *The Penguins: Spheniscidae*. Oxford: Oxford University Press.
- Xavier, J. C., Cherel, Y., Allcock, L., Rosa, R., Sabirov, R. M., and Blicher, M. E. (2018). A review on the biodiversity, distribution, and trophic roles of cephalopods in the Arctic and Antarctic marine ecosystems under a changing ocean. *Mar. Biol.* 165:93. doi: 10.1007/s00227-018-3352-3359
- York, C. A., and Bartol, I. K. (2016). Anti-predatory behavior of squid throughout ontogeny. J. Exp. Mar. Biol. Ecol. 480, 26–35. doi: 10.1016/j.jembe.2016.03.011
- Young, R. E. (1978). Vertical distribution and photosensitive vesicles of pelagic cephalopods from Hawaiian waters. *Fish. Bull.* 76, 583–614.
- Young, R. E., Vecchione, M., and Mangold, K. M. (1922–2003). 2019. Cephalopoda Cuvier 1797. Octopods, Squids, Nautiluses, etc. Available at: http://tolweb.org/ Cephalopoda/19386/2019.03.26 (accessed March 26, 2019).

Conflict of Interest: The authors declare that the research was conducted in the absence of any commercial or financial relationships that could be construed as a potential conflict of interest.

Copyright © 2020 Judkins and Vecchione. This is an open-access article distributed under the terms of the Creative Commons Attribution License (CC BY). The use, distribution or reproduction in other forums is permitted, provided the original author(s) and the copyright owner(s) are credited and that the original publication in this journal is cited, in accordance with accepted academic practice. No use, distribution or reproduction is permitted which does not comply with these terms.