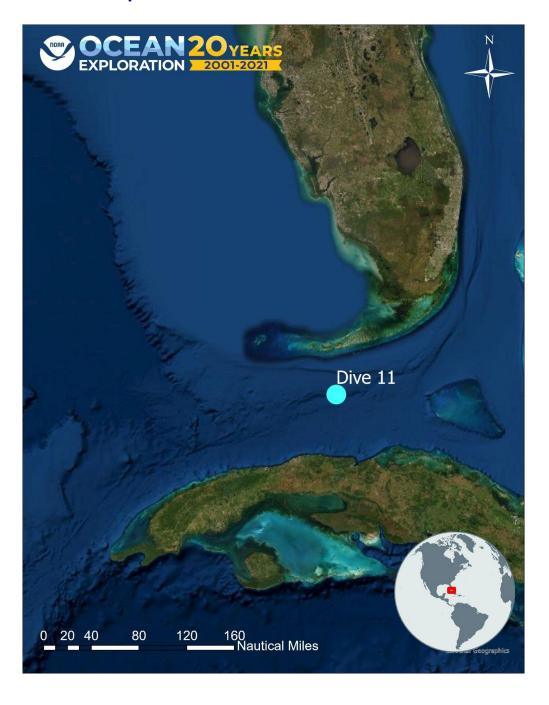


ROV Dive Summary, EX-21-07, Dive 11, November 10, 2021

General Location Map



Dive Information

Site Name	Key West Scarp
General Area Descriptor	South of Key West on Mitchell Escarpment
Science Team Leads	Stephanie Farrington, Allen Collins
Expedition Coordinator	Matt Dornback
Sample Data Manager	Matt Grossi
ROV Dive Supervisor	Chris Ritter
Mapping Lead	Derek Sowers
Dive Purpose	Exploration and collections
Was the dive restricted for Underwater Cultural Heritage?	No
ROV Dive Summary Data	Dive Summary: EX2107_DIVE11 AAAAAAAAAAAAAAAAAAAAAAAAAAAAAAAAAA



Dive Description

During the dive, five water samples were taken for eDNA processing: **EX2107_D11_01W** at 500 m during descent; **EX2107_D11_02W** at 1152 m after achieving bottom; **EX2107_D11_05W** at 1131 about 2 hours into the transect after ascending the scarp wall about 20 meters; **EX2107_D011_10W** at 1114 m near the top of the escarpment wall; and **EX2107_D11_14W** at 1111 m at the end of our transect before leaving bottom.

When we reached our target depth, we encountered 100% flat silty sandy sediment with light bioturbation. The first organisms encountered were a few red crabs *Chaceon quinquedens*, one that was infested with amphipods. Other invertebrates spotted on the sandy bottom were Pectinidae- scallops, a sea star (*Zoroaster fulgens*) and a cirrate octopod (*Opisthoteuthis* sp.). Fish observed at the beginning of the dive were a *Halosaurus* sp., cut throat eels, a gulper shark (*Centrophorus granulosus*), the rattail *Gadomus longifilis*, and notably a large black fish identified by Ken Sulak as *Bythites gerdae*. This cusk eel "swims in super slow-motion, a very rare fish, perhaps only imaged subsea once or twice. And, this dive is a depth record by about 200 m or more deeper than the known bathy range of 800 m." Additional fish included a *Polyacanthonotus rissoanus* (shortspine tapirfish) that was stuffed full of food. Also in the water column were numerous *Illex* squid, the rhopalonematid jellyfish *Crossota alba*, and water walker isopods (Munnopsidae).

As we made our way up the slope of the escarpment, we encountered a few boulders, white/cream in color with lots of pock holes. These rocks were inhabited by a yellow *Farrea* with zoanthid anemones (**EX2107_D11_03B**), *Sladenia shaefersi* – Shaffer's Anglerfish perched on top of a rock, a living *Solensmilla* coral (<10 cm; our first encounter of several throughout the dive), numerous small encrusting demosponges, hydroids, and some small octocoral colonies (including the primnoid *Candidella imbricata* that was hosting with worm tubes.

As we continued the transect, the slope increased to a nearly $^{\circ}90^{\circ}$ wall. The wall was solid FeMg crusted, pocked hard rock, with large scintillation holes. Fossils were observed, suggesting the underlying formation was a fossilized reef. With the harder substrate, the sessile biota increased. Numerous black corals were encountered, including many orange Aphanostichopathes and more rarely Tanacetipathes with robust polyps, Parantipathes and Stauropathes. Red Anthomastus-like colonies were observed. Among the sponges observed, were a few small, white ball sponges (the hexactinellid Leucopsacus?), a strikingly beautiful, large Cladorhizidae - Chondrocladia, a carnivorous sponge that was collected (EX2107_D11_04B), another yellow Farrea glass sponge hosting bright yellow zoanthids (EX2107_D11_06B), and a second small white, spiky cladorhizid ball sponges (EX2107_D11_07B) that are thought to represent an undescribed species of Abyssocladia. We also encountered a diversity of other cnidarians, including solitary cup corals, the colonial scleractinian Cladocora, an anemone (flytrap?), a dandelion siphonophore, and a gorgonian of the family Chrysogorgiidae (EX2107_D11_08B). With the development of a rich fauna of filter feeders, we observed numerous comatulid crinoids (Atelecrinus, with long bare tips on their 10 arms). Near the top of the wall, we observed a great deal of standing dead scleractinian coral and coral rubble, some quite eroded, likely Solenosmilia.

Near the top of the wall, we observed more clear geological layering, with steps alternating between flat tops and ~90° rises. The hard substrate continued to be very white/pale with pock holes. In one of the sandy patches, we collected *Hyalonema* cf. *conqueror* (**EX2107_D11_09B**) with Zoanthids (**09B_A01**) on its long stalk made up of long unconsolidated basal spicules. The stalk of the sponge didn't make it into the tube completely and when they rotated the buckets, the stalk was bent and many of the zoanthids and associates were scraped off. Much of it was



recovered on the surface and processed normally. A female Aldrovandia affinis (long snouted with jet black nostrils) was imaged above the Hyalonema prior to collection. The final portion of the wall, from bottom to top, had a reduced slope (25-30°), with sharp rocks eroded black on top of white smooth base rock wall. At the very top, the wall flattened out (<10° slope), becoming 100% sediment. As we traversed along the top of the wall, the sides of the slope were hard bottomed and dominated by large, white/cream boulders with scintillation holes with dead coral rubble and standing dead coral between. This upper slope was supporting a wide variety of cnidarians including a royal purple soft coral, Clavularia, colonies of Solensmilla (10-20 cm in size; collection made to confirm ID: EX2107_D11_12B). Among the abundant fans, we observed Candidella imbricata, including a large colony hosting worm tubes of the polychaete genus Gorgoniapolynoe, Acanthogorgia, and Chrysogorgia. Many of the fans were hosting commensal squat lobsters of the genus Uroptychus, and we collected an exemplar Chrysogorgia (EX2107_D11_11B) with associate squat lobsters (both escaped capture). We observed the asteroid Floriaster maya feeding on mostly dead fan coral. Among the other fauna observed in this part of the transect were soft corals (Pseudodrifa and Anthomastus-like), black corals (Leiopathes, Bathypathes, Aphanostichopathes), a pleurogorgiid hosting a hermit crab, a bright blue desmocellid sponge, additional Farrea with zoanthids, stylaterids, and white Echinus (but with tinges of orange, likely E. tylodes). The sand on the upper part of the reef had several colonies of an unusual gorgonian specialized to inhabit soft bottoms (with a root system), Acanella aurelia. One colony with 2 Uroptychus squat lobsters [(EX2107 D11 13B and 13B A01 (n=1; second escaped)] were collected, just the 2nd known sample of A. aurelia. Bathynomus was spotted swimming by in the water column and our final organism imaged was the skate Raja purpuriventralis. Human Debris: Fishing line, plastics, fabrics We observed the cusk eel Bythites gerdae, perhaps imaged in situ only once or twice Notable Observations before, and this at a depth 200 meters or more below its known depth range We observed and collected two carnivorous sponges, both perhaps representing species that have yet to be described We made just the second collection of an unusual gorgonian specialized to inhabit soft bottoms (with a root system), Acanella aurelia Community and Corals and Sponges - Present habitat Chemosynthetic Community - Absent observations High biodiversity Community - Present Active Seep or Vent - Absent Extinct Seep or Vent - Absent Hydrates - Absent CMECS Feature Scarp/Wall Type(s) SeaTube Link (science https://data.oceannetworks.ca/SeaTubeV3?resourceTypeId=600&resourceId=252 annotation 3 system)

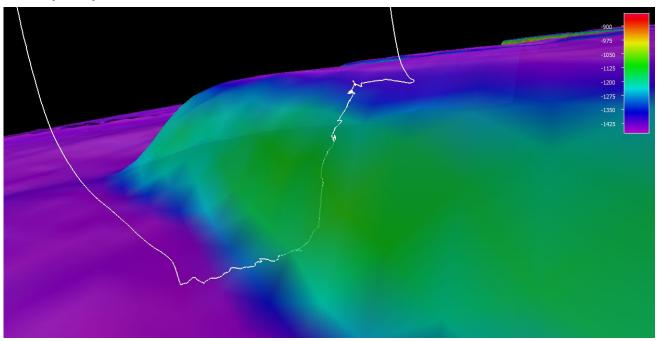
Equipment Deployed

ROV	Deep Discoverer
Camera Platform	Seirios



ROV Measurements	The following ROV measurements, data streams and equipment are used on each ROV deployment: CTD, depth, scanning sonar, USBL position, altitude, heading, attitude, high-resolution cameras, low resolution cameras, manipulator arms, suction sampler, sample drawers and thrusters. The section below notes if any of these sensors were malfunctioning or not operational
Equipment Malfunctions	


Close-up Map of Main Dive Site





Representative Photos of the Dive







Samples Collected -



Sample ID	EX2107_D11_01W
Date (UTC)	20211110
Time (UTC)	143135
Depth (m)	502.188
Latitude (decimal degrees)	23.9695
Longitude (decimal degrees)	-81.79865
Temp. (°C)	13.613
Field ID(s)	Water sample
Comments	eDNA

Associates Sample ID	Field Identification	Count
N/A	N/A	N/A





Sample ID	EX2107_D11_02W
Date (UTC)	20211110
Time (UTC)	151140
Depth (m)	1152.242
Latitude (decimal degrees)	23.96935
Longitude (decimal degrees)	-81.799160
Temp. (°C)	4.401
Field ID(s)	Water sample
Comments	eDNA

Associates Sample ID	Field Identification	Count
N/A	N/A	N/A








Sample ID	EX2107_D11_03B
Date (UTC)	20211110
Time (UTC)	161659
Depth (m)	1155.005981
Latitude (decimal degrees)	23.96971321
Longitude (decimal degrees)	-81.79990387
Temp. (°C)	4.401000023




Field ID(s)	Farreidae
Comments	Crispy, mostly yellow

Associates Sample ID	Field Identification	Count
EX2107_D11_03B_A01	Zoantharia	2
EX2107_D11_03B_A02	Polychaeta	1
EX2107_D11_03B_A03	Amphipoda	1








Sample ID	EX2107_D11_04B
Date (UTC)	20211110
Time (UTC)	171046
Depth (m)	1137.055054
Latitude (decimal degrees)	23.9697876
Longitude (decimal degrees)	-81.80013275
Temp. (°C)	4.492000103
Field ID(s)	Chondrocladia
	Sturdy central stalk with 1-2 cm large spherical semi-transparent lobe on tips of horizontal spines, deflated in lab; 0.5 cm spherical lobes on longer spines; cream colored on surface. Central stalk 0.5 cm diameter made up of spicule conglomerate

Associates Sample ID	Field Identification	Count
N/A	N/A	N/A






Sample ID	EX2107_D11_05W
Date (UTC)	20211110
Time (UTC)	172010
Depth (m)	1131.014
Latitude (decimal degrees)	23.969830
Longitude (decimal degrees)	-81.800070
Temp. (°C)	4.432
Field ID(s)	Water sample
Comments	eDNA

Associates Sample ID	Field Identification	Count
N/A	N/A	N/A







Sample ID	EX2107_D11_06B
Date (UTC)	20211110
Time (UTC)	175603
Depth (m)	1126.078979
Latitude (decimal degrees)	23.96988487
Longitude (decimal degrees)	-81.80012512
Temp. (°C)	4.429999828



Field ID(s)	Farreidae
Comments	Yellow, crispy, white at growing end, fluted, fragile

Associates Sample ID	Field Identification	Count
EX2107_D11_06B_A01	Zoantharia	2







Sample ID	EX2107_D11_07B
Date (UTC)	20211110
Time (UTC)	180003
Depth (m)	1125.969971
Latitude (decimal degrees)	23.96988487
Longitude (decimal degrees)	-81.80012512
Temp. (°C)	4.443999767
Field ID(s)	Abyssocladia
Comments	Spherical spiky ball, white, deflated in lab

Associates Sample ID	Field Identification	Count
N/A	N/A	N/A







Sample ID	EX2107_D11_08B
Date (UTC)	20211110
Time (UTC)	181243
Depth (m)	1126.024048
Latitude (decimal degrees)	23.9698658
Longitude (decimal degrees)	-81.80013275
Temp. (°C)	4.44299984



Field ID(s)	Chrysogorgiidae
Comments	Yellow, polyps exert, planar, attached to dead solitary cup coral

Associates Sample ID	Field Identification	Count
N/A	N/A	N/A







Sample ID	EX2107_D11_09B
Date (UTC)	20211110
Time (UTC)	184302
Depth (m)	1116.713013
Latitude (decimal degrees)	23.96994972
Longitude (decimal degrees)	-81.80025482
Temp. (°C)	4.459000111
Field ID(s)	Hyalonema
Comments	Spicule stalk, cream colored, spongy top, goblet-shaped, very soft sponge, compressible, resilient

Associates Sample ID	Field Identification	Count
EX2107_D11_09B_A01	Zoantharia	2
EX2107_D11_09B_A01	Paguridae	1





Sample ID	EX2107_D11_10W
Date (UTC)	20211110
Time (UTC)	185447
Depth (m)	1115.246
Latitude (decimal degrees)	23.96998
Longitude (decimal degrees)	-81.800260
Temp. (°C)	4.462
Field ID(s)	Water sample
Comments	eDNA

Associates Sample ID	Field Identification	Count
N/A	N/A	N/A







Sample ID	EX2107_D11_11B
Date (UTC)	20211110
Time (UTC)	191758
Depth (m)	1114.057007
Latitude (decimal degrees)	23.96997261
Longitude (decimal degrees)	-81.80020142
Temp. (°C)	4.46999979



Field ID(s)	Chrysogorgia
Comments	Zig-zag central axis, bushy in three dimensions, fine

Associates Sample ID	Field Identification	Count
N/A	N/A	N/A







Sample ID	EX2107_D11_12B
Date (UTC)	20211110
Time (UTC)	194248
Depth (m)	1113.725952
Latitude (decimal degrees)	23.96998405
Longitude (decimal degrees)	-81.80023193
Temp. (°C)	4.478000164
Field ID(s)	Solenosmilia
Comments	Slimey, ridges underneath coralites, barnicles on dead part of coral but still on

Associates Sample ID	Field Identification	Count
N/A	N/A	N/A








Sample ID	EX2107_D11_13B
Date (UTC)	20211110
Time (UTC)	200653
Depth (m)	1113.887939
Latitude (decimal degrees)	23.97003555
Longitude (decimal degrees)	-81.80021667



Temp. (°C)	4.47300005
Field ID(s)	Acanella aurelia
Comments	Gold nodes, nodal branching, up to 4 branches per node, 3D, bushy, slimey

Associates Sample ID	Field Identification	Count
EX2107_D11_13B_A01	Uroptychus	1



Sample ID	EX2107_D11_14W
Date (UTC)	20211110
Time (UTC)	203457
Depth (m)	1111.065
Latitude (decimal degrees)	23.97042
Longitude (decimal degrees)	-81.80019
Temp. (°C)	4.479
Field ID(s)	Water sample
Comments	eDNA

Associates Sample ID	Field Identification	Count



N/A N/A	N/A
---------	-----

Scientists Involved (provide name, email, affiliation)

First Name	Last Name	Email	Affiliation
Steve	Auscavitch	steven.auscavitch@temple.edu	Boston University
Nolan	Barrett	barrettnh56@gatech.edu	Georgia Institute of Technology
Cris	Diaz	taxachica@gmail.com	Harbor Branch Oceanographic Institute
Scott	France	france@louisiana.edu	University of Louisiana at Lafayette
Santiago	Herrera	sherrera@alum.mit.edu	Lehigh University
Christopher	Knowlton	cknowlton@uri.edu	University of Rhode Island
Chris	Mah	brisinga@gmail.com	National Museum of Natural History
Asako	Matsumoto	amatsu@gorgonian.jp	Chiba Institute of Technology
George	Matsumoto	mage@mbari.org	MBARI
Megan	McCuller	megan.mcculler@naturalsciences.org	NC Museum of Natural Sciences
Tabitha	Pearman	tpearman@saeri.ac.fk	SAERI
Kevin	Rademacher	kevin.r.rademacher@noaa.gov	NOAA/NMFS
John	Reed	jreed12@fau.edu	НВОІ
Adam	Skarke	adam.skarke@msstate.edu	Mississippi State University
Mike	Vecchione	vecchiom@si.edu	NMFS and NMNH
Steve	Auscavitch	steven.auscavitch@temple.edu	Boston University
Nolan	Barrett	barrettnh56@gatech.edu	Georgia Institute of Technology
Upasana	Ganguly	upasana.ganguly1@louisiana.edu	University of Louisiana at Lafayette

Please direct inquiries to:

NOAA Office of Ocean Exploration & Research 1315 East-West Highway, SSMC3 RM 10210 Silver Spring, MD 20910 oceanexplorer@noaa.gov

