

# The vegetation ecology of Ezemvelo Nature Reserve,

# **Bronkhorstspruit, South Africa**

Bу

Barbara Anna Swanepoel

Submitted in partial fulfilment of the requirements for the degree

# Magister Scientia

in the Faculty of Natural & Agricultural Science

University of Pretoria

Pretoria

Supervisor: Prof. Dr. G.J. Bredenkamp

November 2006



#### Abstract

#### The vegetation ecology of Ezemvelo Nature Reserve, Bronkhorstspruit, South Africa

by

Barbara Anna Swanepoel Supervisor: Prof GJ Bredenkamp Department of Botany

Submitted in partial fulfilment of the requirements for the degree

#### **Magister Scientia**

A vegetation survey, based on plant communities, was conducted on the Ezemvelo Nature Reserve. The aim of the study was to identify, describe and classify plant communities of Ezemvelo Nature Reserve, and interpret them ecologically. The information derived from this study can then be used in the management of the Reserve. The floristic composition and habitat information were recorded in 210 sample plots. The data was captured in the TURBOVEG database and classified using the TWINSPAN numerical classification algorithm. The resulting phytosociological tables were compiled and organised using the MEGATAB computerised table management programme according to Braun-Blaunquet procedures. The data was also subjected to a Detrended Correspondence Analysis (DECORANA), processed by the PCOrd numerical ordination programme, to confirm the results of the classification. The ordination also illustrates any environmental gradients controlling the existence and distribution patterns of the different plant communities. Twentytwo major plant communities and 4 sub-communities were identified, described, and ecologically interpreted. The localities of the plant communities are indicated on map, compiled by using GIS. The plant communities on the Reserve are distributed in a mosaic of woodlands, grasslands and wetlands, based on the heterogeneous habitats created by the variations in topography, which is typical of Bankenveld vegetation.



# TABLE OF CONTENTS

1	INTRO	DDUCTION	1
	1.1	Background	1
	1.2	Objectives	2
	1.3	References	3
2	STUD	Y AREA	4
	2.1	Location	4
	2.2	Climate	4
	2.3	Topography and Hydrology	6
	2.4	Geology	7
	2.5	Land Types and soils	10
	2.6	References	12
3	GRASSLANDS IN SOUTH AFRICA WITH A SPECIFIC FOCUS ON BANKENVELD 14		
	3.1	Introduction	14
	3.2	The grassland biome in South Africa	14
	3.3	Origin of South African grasslands	15
	3.4	Determinants of the grassland biome	17
	3.5	Grassland composition	19
	3.6	Bankenveld/ Rocky Highveld Grassland	20
	3.7	Conclusion	22
	3.8	References	23
4	METH	IODOLOGY	28
	4.1	Introduction	28
	4.2	Background Information	28
	4.3	Classification and Ordination	29
	4.4	Data Collection	29
	4.5	Data Analysis	31
	4.5.	1 Classification	31
	4.5.2 Ordination		32
	4.6	Describing Communities	32
	4.7	References	34
5	DESC	RIPTION OF THE WOODLAND COMMUNITIES	37
	5.1	Classification	37
	5.2	Description of plant communities	37
	5.3	References	54
6	DESC	RIPTION OF GRASSLAND COMMUNITIES	57



	6.1	6.1 Classification57		
	6.2	2 Description of plant communities		
	6.3 References			
7	DESCRIPTION OF WETLANDS COMMUNITIES			
	7.1	Classification73		
	7.2	Description of plant communities73		
	7.3	References		
8	8 DISCUSSION			
	8.1	Introduction		
	8.2	Classification		
	8.3	Synoptic Table		
	8.4	Ordination and habitat interpretation95		
	8.4.1	Rocky and Woodland Communities97		
	8.4.2	Grassland Communities99		
	8.4.3	Wetland Communities102		
	8.5	References		
9	CONCLUSION105			
	9.1	References		
10	0 REFERENCES			
SUMMARY118				
ACKNOWLEDGEMENTS				
SPE	CIES L	ST		



### LIST OF TABLES

Table 2.1. Average Temperatures measured at weather station in Witbank	5
Table 2.2. Average rainfall for the past 13 years	6
Table 5.1. Phytosociological table of the rocky and woodland communities on Ezemvelo	
Nature Reserve.	38
Table 6.1. Phytosociological Table of the Grasslands on Ezemvelo Nature Reserve	59
Table 7.1. Phytosociological table of the wetland communities on Ezemvelo Nature Reserv	e.
	74
Table 8.1. Synoptic table of the communities of the Ezemvelo Nature Reserve	91

### LIST OF FIGURES

Figure 2.1. Locality map4
Figure 2.2. Topography and hydrology of Ezemvelo Nature Reserve7
Figure 2.3. Geological Map of the study area (adapted from the 1:125 000 scale map of
2528D (Bronkhorstspruit) and 2529C (Witbank) geological map, Geological
Survey)
Figure 2.4. Locality map of the Waterberg Group in South Africa (As adapted from Callaghan
and Brandl 1991)9
Figure 2.5. Land types of Ezemvelo Nature Reserve11
Figure 3.1. The extent of the grassland biome in South Africa15
Figure 3.2. Location of Bankenveld in South Africa
Figure 5.1. Frithia humulis between the quartz gravel
Figure 5.2. A dense stand of <i>Populus X canescens</i> in a tributary of the Wilge River, as seen
from the outside44
Figure 5.3. The Combretum erythrophyllum–Panicum maximum Riverine Woodland
community on the banks of the Wilge River45
Figure 5.4. The Acacia caffra-Celtis africana Bush Clumps46
Figure 5.5. The undergrowth beneath the Acacia caffra-Celtis africana Bush clumps. Note
the presence of the weeds Tagetes minuta, Solanum eleagnifolium and
Achyranthes aspera47
Figure 5.6. The narrow gorge along the Wilge River on the south of the Reserve
Figure 5.7. Heteropyxis natalensis – Pteridium aquilinum Sheltered Woodland at a small
tributary to the Wilge River in the kloof of the Penduka trail
Figure 5.8. Burkea africana–Ochna pulchra–Croton gratissimus North-facing Slope
Woodland50
Figure 5.9. Loudetia simplex – Protea caffra South-facing Open Shrubland



Figure 6.1. Rhus magalismontana–Loudetia simplex Rocky Grassland with Protea
welwitschii63
Figure 6.2. Protea caffra in the Rhus magalismontana-Loudetia simplex Rocky Grassland.63
Figure 6.3. Loudetia simplex-Elionurus muticus Mixed Grassland64
Figure 6.4. Eragrostis curvula-Stoebe vulgaris Degraded Grassland
Figure 6.5. Burkea africana – Eragrostis curvula Bush Clumps68
Figure 6.6. Eragrostis curvula-Eragrostis plana Moist Degraded Grassland. The line of trees
in the background indicates the Wilge River69
Figure 6.7. Eucalyptus stands in the Eragrostis curvula-Eragrostis plana Moist Degraded
Grassland69
Figure 6.8. Acacia dealbata Riverine Woodland70
Figure 7.1. Hyparrhenia tamba-Imperata cylindrica-Paspalum urvillei Dry Disturbed
Wetland76
Figure 7.2. Ischaemum fasciculatum Wetland
Figure 7.3. Pennisetum macrourum Wetland78
Figure 7.4. Typha capensis–Paspalum urvillei Wetland78
Figure 7.5. Imperata cylindrica Seepage Wetland
Figure 7.6. Paspalum urvillei–Eragrostis inamoena–Mariscus keniensis Narrow Rocky
Wetland80
Figure 7.7. Leersia hexandra in the foreground and Typha capensis in the background81
Figure 7.8. Floscopa glomerata-Leersia hexandra Drainage Line Wetland
Figure 7.9. Phragmites australis-Thelypteris confluens Tall Dense Wetland
Figure 7.10. Schoenoplectus corymbosus Wetland
Figure 8.1. Distribution of plant communities on Ezemvelo Nature Reserve
Figure 8.2. Dendrogram illustrating the hierarchical classification of the communities on
Ezemvelo Nature Reserve88
Figure 8.3. DECORANA ordination of all the relevés except the Frithia humulis-Microchloa
caffra quartz community, with the communities overlain
Figure 8.4. DECORANA ordination of the woodland and rocky communities of Ezemvelo
Nature Reserve98
Figure 8.5. DECORANA ordination of the grassland communities of Ezemvelo Nature
Reserve, with the communities overlaid101
Figure 8.6. DECORANA ordination of the wetland communities on Ezemvelo Nature
Reserve



### **1** INTRODUCTION

#### 1.1 Background

The Ezemvelo Nature Reserve is situated to the extreme north of the grassland biome in South Africa. Acocks (1988) recognised the vegetation type as Bankenveld and Bredenkamp and Van Rooyen (1998) classified it as Rocky Highveld Grassland. On the new Vegetation Map of South Africa, Lesotho and Swaziland (Mucina *et al.* 2005), this area is known as the Rand Highveld Grassland. The grassland biome covers South Africa's agriculturally most productive area. It is the country's major source of beef, crops, dairy and timber, and the majority of South Africa's population lives in the grassland biome. Mining also poses a threat as large coal and gold deposits exist in this area. The eastern parts with the higher rainfall are under extensive exotic tree afforestation. Other less apparent threats exist such as soil erosion, invasion by alien species and acid rain due to the sulphur dioxide released by the coal power stations (Neke & Du Plessis 2004). All these activities pose a serious threat to the existence of grasslands, their biodiversity and ecological process.

South Africa's grassland biome has been identified as critically endangered based on total habitat loss, degree of fragmentation and taking into account future threats (Reyers *et al.* 2001). It is in need of conservation attention as little protection is given to this biome, despite its multiple sources and severity of threats to this biologically important resource (Neke & Du Plessis 2004). It is estimated that 60 to 80% of South African grasslands are already irreversibly transformed by agriculture, forestry, urbanisation and mining (Bredenkamp 1999) while only 2.3% of grasslands are currently conserved (Low & Rebelo 1998). This is below the recommended 10% of the IUCN (Reyers *et al.* 2001).

The Bankenveld vegetation type consists of diverse plant communities such as forest in sheltered ravines, woodland, grassland and wetlands. The location of these communities is dependent on the topography and their location in the landscape (Bredenkamp & Brown 2003). This diverse landscape houses many rare species, a rich biodiversity and provide habitat for many organisms. However, the urban and industrial centres of Gauteng as well as the major gold and coal mines are situated in this vegetation type. Revers *et al.* (2001) estimated that 33.6% of Bankenveld is transformed and only 0.8% is protected (Revers *et al.* 2001). This includes nature reserves such as Witbank, Suikerbosrand, Rustenburg, Abe Bailey, Boskop Dam and Rietvlei Nature Reserves.



The 11 000 ha Ezemvelo Nature Reserve is therefore an important conservation area in this biome. The diverse habitats provided by the Reserve are refuges for many birds, invertebrates, amphibians and plant species, including two Red Listed plant species, *Frithia humulis* and *Encephalartos middelburgensis* (Pfab & Victor 2002). The Reserve therefore needs to be properly managed to prevent its degradation by factors such as invasive alien species and veld degradation by overgrazing.

#### 1.2 Objectives

The aim of this study was to collect and scientifically analyse vegetation data to provide information on the vegetation of Ezemvelo Nature Reserve. This information will expand the current knowledge on the grassveld biome and more specifically the Bankenveld. This thesis provides a description of the study area, an explanation on the preferred methodology and a discussion on grasslands and Bankenveld in South Africa. The plant communities of the Reserve are identified and described, indicating their floristic composition and habitat features. A vegetation map was compiled for future use in management of the Reserve.



#### 1.3 References

- ACOCKS, J.P.H. 1988. Veld types of South Africa, 3<sup>rd</sup> edition. Memoirs of the Botanical Survey of South Africa 57: 1–146
- BREDENKAMP, G.J. & VAN ROOYEN, N. 1998. Rocky Highveld Grassland. In: Low, A.B. & Rebelo, A.G. (eds) Vegetation of South Africa, Lesotho and Swaziland. Department of Environmental Affairs and Tourism, Pretoria.
- BREDENKAMP, G.J. 1999. Grassland. In: Knobel, J (ed). The magnificent Natural Heritage of South Africa. Sunbird Publishing.
- BREDENKAMP, G.J. & BROWN, L.R. 2003. A reappraisal of Acocks' Bankenveld: origin and diversity of vegetation types. South African Journal of Botany 69(1): 7-26.
- LOW, A.B. & REBELO, A.G. (eds). 1998. Vegetation of South Africa, Lesotho and Swaziland. Department of Environmental Affairs and Tourism, Pretoria.
- MUCINA, L., RUTHERFORD, M.C. & POWRIE, L. 2005. Vegetation map of South Africa, Lesotho and Swaziland. Strelitzia, in press.
- NEKE, K.S. & DU PLESSIS, M.A. 2004. The threat of transformation: quantifying the vulnerability of grasslands in South Africa. Conservation Biology 18(2): 466-477.
- PFAB, M.F. & VICTOR, J.E. (2002). Threatened plants of Gauteng, South Africa. South African Journal of Botany 68: 370-375.
- REYERS, B., FAIRBANKS, D.H.K., VAN JAARSVELD, A.S. & THOMPSON, M. 2001. Priority areas for the conservation of South African vegetation: A course filter approach. Diversity and Distributions 7:77-96.



## 2 STUDY AREA

#### 2.1 Location

Ezemvelo Nature Reserve is located on the border of the Gauteng and Mpumalanga Provinces, South Africa. The Reserve is situated north of National Route 4, between Bronkhorstspruit (Gauteng) and Witbank (Mpumalanga) (Figure 2.1). The Reserve is located between the latitudes of 25° 38' 24" S and 25° 44' 24" S and the longitudes of 28° 55' 48" E and 29° 02' 24" E. The Wilge River, a tributary to the Olifants River flows through the Reserve. The extent of the Nature Reserve is approximately 11 000 ha.

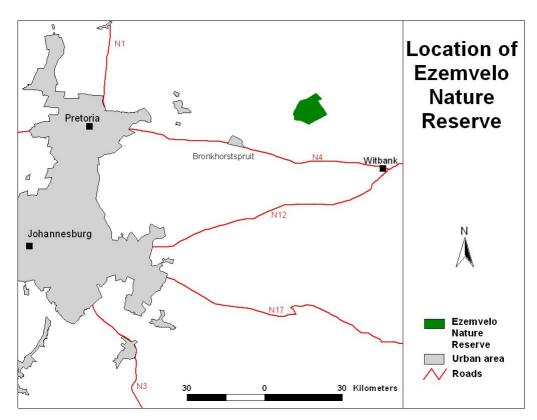


Figure 2.1. Locality map.

#### 2.2 Climate

The climate of an area indicates the prevailing weather conditions over a long period of time, including the daily, seasonal and annual variations. Climate shapes the vegetation patterns by influencing the plant's life cycle with factors such as light, temperature and moisture (Schulze 2003).



Southern Africa's climate is influenced by the mean circulation patterns of the atmosphere over the subcontinent and deviations from this mean circulation patterns. The mean circulation pattern of the atmosphere over southern Africa is anticyclonic (high pressure). This is interrupted by a weak heat-induced low pressure in the central interior during summer (Tyson & Preston-Whyte 2000).

#### Temperature

Air temperature influences the distribution of humans, animals and plants (Buckle 1996). Topography and aspect influence the temperature. Temperature varies with height with the general trend of being colder the higher the altitude. Aspect affects the amount of heat the ground can absorb. There is a marked difference in south and north facing slopes as in the southern hemisphere the sun does not shine directly on the south facing slopes during winter (Buckle 1996).

The temperature data measured was measured at the weather station at Witbank for the last 13 years. According to these statistics the highest temperatures occur during January and February when the average daily maximum temperature is 26 °C and the average daily minimum temperature ranges between 14 and 15 °C. The lowest temperatures occur during July where the daily maximum temperature averages around 18 °C and the daily minimum temperature 4 °C.

Month	Daily Maximum	Daily Minimum
	Temperature (°C)	Temperature (°C)
January	26.05	15.15
February	26.06	14.96
March	22.99	13.44
April	22.94	10.54
Мау	18.57	6.9
June	18.7	4.83
July	18.11	3.89
August	21.25	6.62
September	22.20	9.48
October	25.2	11.79
November	23.3	13.43
December	23.81	14.49

Table 2.1. Average	Temperatures mea	sured at weather s	tation in Witbank.
--------------------	------------------	--------------------	--------------------



#### Rainfall

Tropical anticyclones bring dry subsiding air to the interior plateau of southern Africa which causes a seasonal drought between April and September. From October to March the continental high weakens and is replaced by a shallow surface low which allows moist maritime air from the east and northeast to reach the interior and cause summer rain (Buckle 1996). Therefore, Ezemvelo Nature Reserve receives its rainfall during summer.

Rainfall data for the past 46 years was obtained from the weather stations at Witbank and Bronkhorstspruit. The rainy season peaks from October to March, while the driest months are in winter, between June and August. The mean annual rainfall is 625 mm at Bronkhorstspruit and 674 mm at Witbank. The data available for Witbank is only for the past 13 years; therefore it is not as accurate as those for Bronkhorstspruit.

Month	Average Rainfall (mm) Witbank	Average Rainfall (mm) Bronkhorstspruit
January	144	109
February	93	88
March	81	74
April	31	46
Мау	19	12
June	4	7
July	2	2
August	8	5
September	12	17
October	73	74
November	95	102
December	112	89
Total	674	625

Table 2.2. Average rainfall for the past 13 years.

#### 2.3 Topography and Hydrology

The Wilge River flows from south to north through the middle of Ezemvelo Nature Reserve (Figure 2.2). Several small streams form tributaries to the Wilge River. Many small dams and wetlands occur in the Reserve adding to the water availability and vegetation diversity. The Reserve lies at an altitude ranging from 1240 m to 1460 m above sea level. The natural long-term erosion by Wilge River formed ridges and plateaus. Where the Wilge River enters the Reserve in the south it converges with the Sterkfonteinspruit and a deeply incised gorge



was formed. From here the Wilge River meanders through the Reserve. On the east of the Wilge River is a plateau and to the west the topography is undulating with localised ridges and streams.

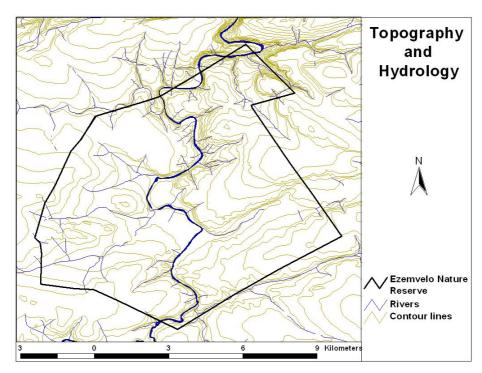


Figure 2.2. Topography and hydrology of Ezemvelo Nature Reserve.

#### 2.4 Geology

The geology of the study area was obtained from the geological map of sheet 2528D (Bronkhorstspruit) and 2529C (Witbank). The Ezemvelo Nature Reserve is underlain by rocks of varying age. The oldest rocks of the Waterberg Group are overlain by Karoo sediments (Mahanyele 2001). The geological formations of the study area are indicated in Figure 2.3.



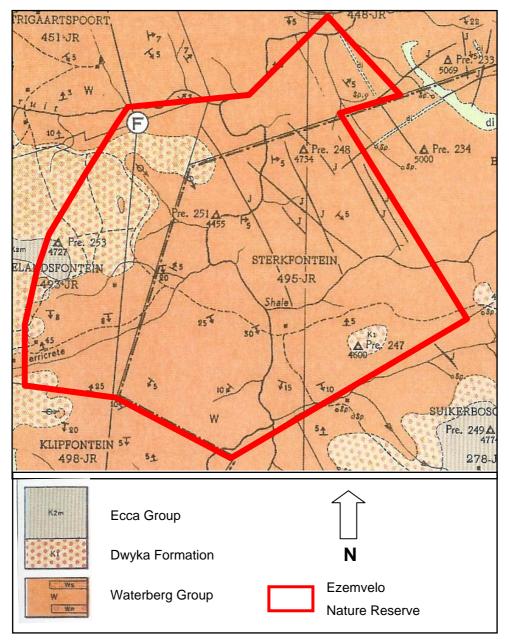


Figure 2.3. Geological Map of the study area (adapted from the 1:125 000 scale map of 2528D (Bronkhorstspruit) and 2529C (Witbank) geological map, Geological Survey).

#### Waterberg Group

The Waterberg Group occurs in the central and northwest Transvaal and stretches into eastern Botswana (Figure 2.4). It consists of 12 formations of which only the Wilge River Formation occurs in the study area (Callaghan & Brandl 1991). The age of the Waterberg Group is estimated to be 1800 – 1700 million years old (Snyman 1996). The Waterberg Group occurs in two basins, namely the Warmbaths basin and the Middelburg basin (Callaghan & Brandl 1991). The Waterberg sediments in the study area consist of conglomerate, grit, sandstone and quartzite with sub-ordinate shale. Colours vary from reddish-brown to purple while the texture is medium- to coarse-grained. Sandstone, quartzitic



sandstone, grit, conglomerate and shale predominates (Visser *et al.* 1961; SACS 1980) and cross-bedding occurs (Visser *et al.* 1961). The distinct reddish colour is due to the presence of the iron oxides in the rock (Viljoen & Reimold 1999).

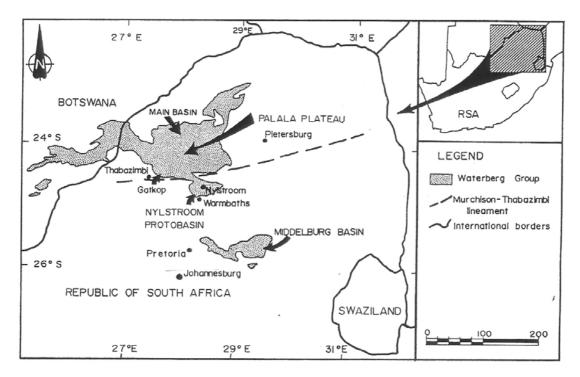


Figure 2.4. Locality map of the Waterberg Group in South Africa (As adapted from Callaghan and Brandl 1991).

#### Karoo Supergroup

The sedimentary and volcanic rocks of the Karoo Supergroup cover approximately two thirds of South Africa. These rocks are roughly 300 to 180 million years old. The Karoo sequence of rocks is several thousands of metres thick. During the Karoo Era, South Africa was a lowland area in the midst of the supercontinent Gondwana and was linked to Antarctica, Australia and South America. The Karoo succession was terminated by the eruption of basaltic lava. The only remnants of this basaltic lava are resistant caps in Lesotho and the Drakensberg (Viljoen & Reimold 1999). The Karoo Sequence consists of the Dwyka Formation, Ecca, Beaufort and Lebombo Groups (Snyman 1996). Only the Ecca Group and Dwyka Formation are evident in the study area, therefore only they will be discussed.

#### **Dwyka Formation**

During the Karoo era, sedimentation commenced with extensive deposits of Dwyka tillite. At the end of the carboniferous era the southern part of Gondwana migrated over the South Pole resulting in a major ice sheet over the Karoo basin. Evidence of glacial valleys, grooves and striations on pavements of older rock is still apparent today. Melting of these massive ice



sheets resulted in deposition of thick sequences of unsorted sediments containing rock fragments of different shapes and sizes. These ill-sorted glacial deposits are known as tillites (Viljoen & Reimold 1999). The Dwyka Group of the study area consists of tillite, shale and sandstone (Visser *et al.* 1961).

#### **Ecca Group**

As Gondwana migrated further from the South Pole the glaciers receded. An inland sea covered most of the present day South Africa. The north eastern part of the Karoo basin was covered by impenetrable forests of *Glossopteris* and swamps. As the vegetation became submerged in the swamps, chemical processes broke down the plant tissue, starting the conversion to coal (Viljoen & Reimold 1999). This gave rise to the rich coal seams in the area around Witbank and Middelburg. The Ecca Group consists of middle Ecca conglomerates, grit, sandstone and shale (Visser *et al.* 1961).

#### 2.5 Land Types and soils

The Department of Agriculture and Water Supply compiled an inventory of the natural factors that determine agriculture potential. These factors are climate, terrain form and soil type. When these factors are combined land types can be delineated that is more or less uniform with regard to terrain form, soil pattern and climate. The results were published as Memoirs on the Agricultural Natural Resources of South Africa (Land Type Survey Staff, 1987). Three different land types are distinguished in the study area, namely Ba, Bb and Ib land types.

The Ba and Bb land types are characterised by undulating landscapes with a gentle slope. Red and/or yellow apedal soils dominate these land types (Land Type Survey Staff 1987). Distrophic and mesotrophic red soils are widespread, whereas duplex and margalithic soils are rare. Approximately 71% of the land surface of the Ba land type is suitable for tillage with little physical limitations (Coetzee 1993). The Ib land type indicates areas where exposed rock covers 60 to 80 % of the area and is restricted to rocky outcrops and ridges (Land Type Survey Staff 1987; Coetzee 1993). Due to the high degree of rockiness and steep slope this land type is not suitable for agriculture.



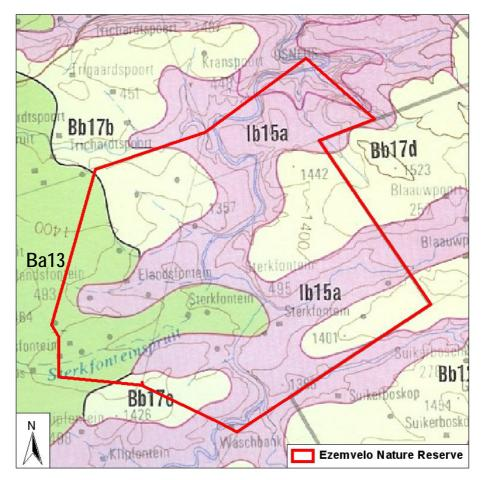


Figure 2.5. Land types of Ezemvelo Nature Reserve.



#### 2.6 References

BUCKLE, C. 1996. Weather and climate in Africa. Longman, England.

- CALLAGHAN, C.C. & BRANDL, G. 1991. Excursion guide to the Waterberg Group and Blouberg Formation. Conference on Precambrian Sedimentary Basins of Southern Africa. Geological Society of South Africa.
- COETZEE, J.P. 1993. Phytosociology of the Ba and Ib land types in the Pretoria-Witbank-Heidelberg Area. MSc Thesis. University of Pretoria, Pretoria.
- MAHANYELE, P.J. 2001. A geophysical interpretation of 2529CC Witbank 1:50 000 Sheet. Council of Geoscience. Report No: 2001-0104.
- LAND TYPE SURVEY STAFF. 1987. Land Types of the maps 2526 Rustenburg, 2528 Pretoria. Memoirs on the Agricultural Natural Resources of South Africa No. 8.
- SCHULZE, R.E. 2003. Climate. In: Cowling, R.M., Richardson, D.M. & Pierce, S.M. (eds). Vegetation of southern Africa. Cambridge University Press.
- SNYMAN, C.P. (ed). 1996. Geologie vir Suid-Afrika. Volume 1. Departement Geologie, Universiteit van Pretoria.
- SOUTH AFRICAN COMMITTEE FOR STRATIGRAPHY (SACS). 1980. Lithostratigraphy of the Republic of South Africa, South West Africa/Namibia, and the Republics of Bophuthatswana, Transkei and Venda. Handbook of the Geological Survey of Sough Africa No. 8.
- TYSON, P.D. & PRESTON-WHYTE, R.A. 2000. The weather and climate of southern Africa. Oxford University Press Southern Africa, Cape Town.
- VILJOEN, M.J. & REIMOLD, W.U. 1999. An introduction to South Africa's geological and mining heritage. The Geological Society of South Africa and Mintek.



VISSER, H.N., SPIES, J.J., FOURIE, G.P., VILJOEN, J.J., SöHNGE, A.P.G. & VENTER, F.A. 1961. Die geologie van die gebied tussen Middelburg and Cullinan, Transvaal. Explanation for the sheet 2528D (Bronkhorstspruit) and sheet 2529C (Witbank). The Geological Survey of South Africa.



# 3 GRASSLANDS IN SOUTH AFRICA WITH A SPECIFIC FOCUS ON BANKENVELD

#### 3.1 Introduction

The flora of South Africa is extremely rich in diversity, both in species and ecosystems. South Africa is one of the 25 most biodiverse countries and harbours the fifth highest number of plant species in the world (Reyers *et al.* 2001). South African grasslands too show considerable diversity containing several rare and endemic plants. Five centres of floristic endemism, the Maputaland-Pondoland, Drakensberg Alpine, Barberton, Wolkberg and Sekhukhuneland (Van Wyk & Smith 2001) are located in the grassland biome. Ezemvelo Nature Reserve is located in the grassland biome, in the Bankenveld vegetation type according to Acocks (1988) and Rocky Highveld Grassland according to Bredenkamp and Van Rooyen (1998). On the new Vegetation Map of South Africa, Lesotho and Swaziland (Mucina *et al.* 2005) this area is known as the Rand Highveld Grassland. This chapter aims to present a brief discussion on the grasslands of South Africa and specifically the Bankenveld.

#### 3.2 The grassland biome in South Africa

The grassland biome, occupying 26% of South Africa, is centrally located in the country (Bredenkamp 1999) (Figure 3.1). Environmental gradients exist, causing the floristic composition, vegetation dynamics and ecosystem functioning to vary considerably across this biome, despite the relatively uniform vegetation structure. These gradients include a rainfall gradient ranging from 400 to >1200 mm per year, a temperature gradient from frost-free to snow in winter and altitude ranging from sea level to 3300 m (O'Connor & Bredenkamp 2003).

Grasslands are important to the livestock industry, and agricultural scientists historically produced considerable research on this biome. Already in 1949 Codd recognised the importance of applying ecology to agricultural problems in South Africa (Codd 1949). The Grassland Biome Project was launched in 1982, which resulted in the widespread classification of the South African grassland according to the Braun-Blanquet method (Cowling *et al.* 2003). Since then, comprehensive knowledge has been attained regarding the phytosociology of the South African Grassland, notably in the form of theses and



resulting publications (Bredenkamp 1975; Van Wyk 1983; Bezuidenhout 1988, 1993; Bloem 1988; Turner 1989; Kooij 1990; Breytenbach 1991; Du Preez 1991; Matthews 1991; Coetzee 1993; Eckhardt 1993, 1998; Fuls 1993; Myburgh 1993; Burgoyne 1995; Hoare 1997; Perkins 1997; Bester 1998; Malan 1998; Robbeson 1998; De Frey 1999; Grobler 2000; Janecke 2002; Muller 2002; Phamphe 2003).

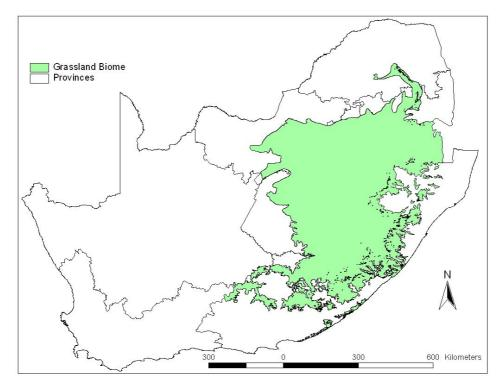


Figure 3.1. The extent of the grassland biome in South Africa.

#### 3.3 Origin of South African grasslands

The origin of most temperate grasslands in western and central Europe are linked to forest clearing and subsequent management such as fire and grazing. Unlike the northern hemisphere's grasslands, South Africa's grassland is primary, and is the result of climatic conditions rather than anthropogenic actions (Bredenkamp *et al.* 2002).

During the early Cretaceous, when the fragmentation of Gondwana commenced, early angiosperms already evolved but were not prominent in the South African flora. The cycad-like Bennettitales, and to a lesser extent ferns, cycads and conifers dominated the flora. From the mid-Cretaceous, Africa was isolated from other Gondwana landmasses. The global climate was warm and angiosperms widespread and showed considerable diversity (Scott *et al.* 2003; Bredenkamp *et al.* 2002). The high latitudes of the southern hemisphere were dominated by broad-leaved angiosperm forests and a variety of conifers during the late Cretaceous (Anderson 2001).



During the Cenozoic (60-2 mya) the vegetation in southern Africa developed into the equivalent of modern day biomes (Scott *et al.* 2003). The Poaceae (grass-family) originated in the Eocene (50 mya), at the same time grazing herbivores appeared (Anderson 2001; Bredenkamp *et al.* 2002). Lower levels of nutrients and CO<sub>2</sub>, drought, high temperatures and adaptation to oxygen-poor, water-saturated habitats led to the evolution of the herbaceous and annual growth habit. These angiosperm ruderals and colonisers could successfully compete in these harsh environments. The Poaceae adapted through the presence of the intercalary meristem, a characteristic trait of the Poaceae, which provides resistance to loss of biomass through fire, herbivory or other environmental factors. Many species associated with grasslands are adapted to the same constraints by developing organs such as bulbs and rhizomes (Bredenkamp *et al.* 2002).

During the Eocene-Oligocene the Antarctic current developed, causing a major increase in the temperature gradient from the South Pole to the equator, and a massive decrease in temperatures at high southern latitudes. Also during this time, rainfall decreased and became seasonal and the Antarctic ice sheet developed (Anderson 2001; Bredenkamp *et al.* 2002; Scott *et al.* 2003). Woodland and scrub originated during the Eocene in the south-west of Africa, where dry sites were available and by the Oligocene grasslands became a widespread vegetation type in South Africa (Bredenkamp *et al.* 2002).

During the Neogene, major tectonic activity elevated the central Highveld of South Africa and formed the high-altitude mountains of the Great Escarpment in the east. This brought cooler and drier conditions to the region (Bredenkamp *et al.* 2002; Scott *et al.* 2003). The formation of the cold Benguela current brought cold water to the west coast of Africa increasing the drought to the west of the subcontinent. Anticyclones in the lower middle latitudes became stronger increasing dry climates in the area (Bredenkamp *et al.* 2002) and seasonality (Keeley & Rundel 2005). All these events and a decrease in atmospheric CO<sub>2</sub> levels caused selection for drought-resistant vegetation such as savanna and grassland at the expense of forest (Bredenkamp *et al.* 2002; Keeley & Rundel 2005). During this time, C<sub>4</sub> grasses expanded at the expense of trees and C<sub>3</sub> grasses (Cerling *et al.* 1997; Bredenkamp *et al.* 2002). C<sub>4</sub> photosynthesis is a variation of the typical C<sub>3</sub> photosynthesis. C<sub>4</sub> photosynthesis has a competitive advantage in environments with low CO<sub>2</sub> concentrations and high temperatures (Keeley & Rundel 2005; Cerling *et al.* 1997). Today, tropical and subtropical savannas and grasslands are dominated by C<sub>4</sub> grasses (Keeley & Rundel 2005) while C<sub>3</sub> grasses dominate the higher latitudes (Cerling *et al.* 1997).



During the Quaternary, the cycles of glacial and interglacial events influenced the evolution and position of plant communities and modern biomes of the southern hemisphere continents. Biome composition and boundaries shifted due to fluctuations in temperature, precipitation and seasonal distribution patterns of moisture. For example, Pleistocene pollen records from the Pretoria Salt Pan, Wonderkrater and Equus Cave indicate that grassy vegetation occupied a much greater area to the north during cooler episodes in the past. During the last glacial maximum (18 000 years ago) the large decrease in the CO<sub>2</sub>/O<sub>2</sub> ratio would have disadvantaged trees and shrubs due to increased respiration and physiological drought shifting the competitive advantage to  $C_4$  grasses (Bredenkamp *et al.* 2002). This is confirmed by the hypothesis of Bond and Midgeley (2000) that increased CO<sub>2</sub> levels will have a positive effect on woody plant success and will favour tree thickening. Kerr (2001) calls attention to the fact that  $CO_2$  levels cannot be the only reason for  $C_4$  expansion as increasing aridity was just as important. The distribution of grasses in South Africa shows the geographic separation between C<sub>3</sub> and C<sub>4</sub> species. While C<sub>4</sub> species are abundant over most of the country (indicating higher temperatures), C<sub>3</sub> grasses are predominant in the winter rainfall region of the Western Cape and on the high altitude areas of the Drakensberg and other mountain ranges (indicating lower temperatures and more moisture) (Bredenkamp et al. 2002).

South African grasslands have a high level of endemic species as opposed to forest species, which indicates a long evolutionary history of the grasslands (Bredenkamp 1999) and cannot be accounted for by the hypothesis that South African grasslands are anthropogenically derived and maintained by fire.

#### 3.4 Determinants of the grassland biome

The extent of South African grasslands is limited by climatic factors and associated differences in topography, fire and grazing. Other biomes in South Africa can be distinguished from grassland based on the number of days with sufficient soil moisture for plant growth, the mean temperature of the days where soil temperature is sufficient for plant growth and the mean temperature of days too dry for plant growth (Rutherford & Westfall 1986). Based on these factors grassland can be distinguished from the Karoo by having a longer growing season with higher rainfall and higher temperatures during the non-growing season. Forest differs from grassland by receiving higher rainfall. Forests need more moisture and less radiation than grassland. In sheltered areas protected from fire, forest species may colonise the grassland. Islands of Fynbos occur in the grasslands of the eastern escarpment on nutrient-poor soils protected from fire; however fynbos predominantly occurs



in winter rainfall areas where grassland receives summer rainfall. A large portion of the grassland borders to the savanna biome and Ezemvelo Nature Reserve is located close to this boundary. Grassland tolerates a lower non-growing season temperature than savanna (O'Connor & Bredenkamp 2003; Bredenkamp 1999; Bredenkamp *et al.* 2002). Savanna species do not tolerate very low temperatures, such as those experienced during winter in the Grassland Biome area (Bredenkamp *et al.* 2002).

Many hypotheses exist regarding the absence of woody species in grasslands. Palynological and pedological data indicate that South African grasslands are not anthropogenically derived and maintained by fire. However, destruction of forest may produce grasslands, which are currently maintained by fire (O'Connor & Bredenkamp 2003). The high rainfall of the grassland biome produces a high fuel load for frequent and intense fires, which prevents species intolerant to fire from colonising. However, fire cannot be the factor excluding trees from grassland as the fire regime in the grassland and savanna biomes is similar and savanna trees are well-adapted to fire (Bredenkamp et al. 2002). However, the woody species of South African savanna are of tropical origin and are not adapted to cold temperatures and frost during the dry season (O'Connor & Bredenkamp 2003). In fact, Bredenkamp et al. (2002) state that there is no cold-adapted angiosperm or gymnosperm trees indigenous to South Africa. However, woodland patches do exist in the grassland biome and seem to be restricted to areas with differing topography such as ridges, hills and kloofs. This may be due to adiabatic cooling and temperature inversion on mountainsides. In conjunction with sheltering plants against cold temperatures, the shallow soil on steeper slopes reduces fuel loads and subsequently reduces the fire frequency and intensity. This prevents the mortality of seedlings of woody species, which are not tolerant to fire (O'Connor & Bredenkamp 2003). It is advocated that trees are absent in the southern African grasslands due to low temperatures and frost during the dry season (Bredenkamp et al. 2002). Therefore climate is the primary factor, with fire and topography secondary to contributing to the distribution of woody species in grassland (O'Connor & Bredenkamp 2003). In contrast to European grasslands, when South African grasslands are not managed it does not revert to forest or woodland (Bredenkamp et al. 2002).

Cold-resistant alien tree species such as *Pinus* sp. and *Eucalyptus camaldudensis* do well in the grassland biome (Bredenkamp *et al.* 2002). Few savanna trees are tolerant to the cold and dry conditions prevailing during the grassland biome's winter. These species that are adapted to colder conditions include *Acacia karroo, Cussonia paniculata, Diospyros lycioides, Euclea crispa and Rhus pyroides* (Bredenkamp *et al.* 2002).



#### 3.5 Grassland composition

The grassland biome of South Africa can be divided into three major vegetation types. The eastern escarpment with a high altitude, high rainfall and low temperature, is covered by temperate Afro-alpine or Afro-montane grassland with a great proportion of  $C_3$  species. The eastern and central plateau of South Africa of mid-altitudes has warmer temperatures and lower rainfall and is dominated by  $C_4$  grasses. The western part of the country is warmer and drier and support open bunchgrass communities (Bredenkamp *et al.* 2002).

The grassland biome of South Africa is dominated by grass species although some woody species do occur on mountain slopes. *Themeda triandra* is the most dominant species and other prominent grass species include *Eragrostis curvula*, *Cymbopogon plurinodis* (= *C. pospischilii*), *Setaria sphacelata, Digitaria eriantha, Hyparrhenia hirta* and *Cynodon dactylon*. On mountain slopes *Trachypogon spicatus, Tristachya leucothrix, Panicum natalense, Schizachyrium sanguineum, Loudetia simplex, Monocymbium ceresiiforme, Alloteropsis semialata* and *Eulalia villosa* are prominent. All the above-mentioned species are present on Ezemvelo Nature Reserve. Karroid shrubs such as *Stoebe vulgaris* may become dominant at degraded and overgrazed sites. Sedges dominate the wetland areas (O'Connor & Bredenkamp 2003).

In the drier areas differences in geology, topography and land type influence plant community distribution (Bezuidenhout 1988), whereas in the wetter areas of this biome the position in the landscape determine the distribution of plant communities (Fuls *et al.* 1993). In general grasses growing in high rainfall areas are unpalatable (sour), tufted and reproduce by means of seed. In more arid areas the grasses are more palatable (sweet), flower later in the season and most of the tufted species reproduce vegetatively by means of rhizomes (O'Connor & Bredenkamp 2003).

Within the grassland biomes, sweet and sour grasses are recognised, based on their suitability for grazing. Sweet grasses occur on fertile soils and are preferred by animals. It has a high nutritional value throughout the year and a low fibre content. Sour grasses lose its nutritional value in the winter as it occurs on infertile soil. For this reason it is avoided by animals. Sweet veld occurs in the drier warmer areas with little rainfall. Sour veld occurs in the cooler, high-rainfall areas (>625 mm) of South Africa, where sour grasses are dominant. High rainfall leads to leaching of nutrient from the soil. During cold winters the nutrients are transported from the leaves to the underground parts of grasses, where they are stored until spring (Bredenkamp 1999; Low & Rebelo 1998).



#### 3.6 Bankenveld/ Rocky Highveld Grassland

The vegetation of the Ezemvelo Nature Reserve and its surrounding area is transitional of the grassland of the high inland plateau and savanna of the low inland plateau (Figure 3.2). The area is characterised by rocky hills and ridges such as the Magaliesberg, Timeball Hill, Daspoort, Suikerbosrand and Witwatersrand. The soil is shallow and rocky. These rocky outcrops and surface rock gave the veld type its name Bankenveld or 'klipveld' (Louw 1951; Acocks 1988; O'Connor & Bredenkamp 2003) and Rocky Highveld Grassland (Bredenkamp & Van Rooyen 1998). This vegetation type is located to the extreme north of the grassland biome in South Africa (Figure 3.2) and central to grassland to the south, Drakensberg to the east, savanna to the north and Kalahari to the west, and its species composition is representative of all these areas (Bredenkamp & Brown 2003). This vegetation type covers 24 063 km<sup>2</sup> (Bredenkamp & Van Rooyen 1998) of which only 0.8% is protected (Reyers *et al.* 2001). It mainly occurs at an altitude ranging from 1500 to 1600 m above sea level. Summer rain brings 650 to 750 mm rainfall per year and temperatures vary between  $-12^{\circ}$ C and  $39^{\circ}$ C (Bredenkamp & Van Rooyen 1998).

The single common feature across the Bankenveld is shallow, leached, acid lithosols (Bredenkamp & Van Rooyen 1998). Deeper soils are limited and this veld type provides little grazing value as the high rainfall, frosty winters and regular burning renders this veld type particularly sour (Acocks 1988).

The great variety in topography and the resulting creation of a variety of microhabitats created by the rocky outcrops resulted in a large diversity of plant communities where no single species attain dominance (O'Connor & Bredenkamp 2003). Bredenkamp and Brown (2003) noted that Bankenveld vegetation consists of a mosaic of grassland and woodland communities controlled by microclimatic conditions that exist in the topographically heterogeneous landscape. Woodland communities occur in warm sheltered valleys and slopes, whereas grasslands occur on the cold, exposed plateaus and plains. Several studies suggest that a close affinity exist between certain grassland and woodland communities, especially if they exist on the same substrate (Bredenkamp 1975; Coetzee, 1993; Grobler 2000). The woody species, of sour bushveld affinity, that occur on the ridges and hills led Acocks (1988) to believe it is a 'false grassveld' where the climax of this veld type was open *Acacia caffra* savanna. He advocated that if fire was excluded from this grassland type it would develop into savanna. This statement is rejected by Coetzee (1993), O'Connor & Bredenkamp (2003), Bredenkamp (1999) and Bredenkamp & Brown (2003) as there is no



difference in the fire regimes between the grassland and savanna and it is rather the colder climate with frost during the non-growing season that exclude the woody species. The woodland communities occur on warmer locations such as sheltered valleys, kloofs and on slopes. Woody species are often associated with rocky areas where they are better protected against harsh conditions such as fire and frost (Bredenkamp and Brown 2003). The woody species show affinity to the Sour Bushveld and Sourish Mixed Bushveld described by Acocks (1988) when comparing it to species from communities in the Bushveld described by Theron (1973), Coetzee *et al.* (1976), Van der Meulen (1979), Van Rooyen (1983) and Westfall *et al.* (1985). Research suggest that the vegetation of the Bankenveld often changed in the past, ranging from savanna during warm interglacial phases to cool open grassland during glacial maxima. Wetter phases also provided the opportunity for the establishment of forests (Bredenkamp & Brown 2003).

The Bankenveld is related to the other grassland veld types described by Acocks (1988) (Bezuidenhout 1993; Coetzee 1993). The grass species of this vegetation type are also related to the Drakensberg flora (O'Connor & Bredenkamp 2003; Bredenkamp & Brown 2003) and the Kalahari Thornveld (Bredenkamp & Brown 2003).

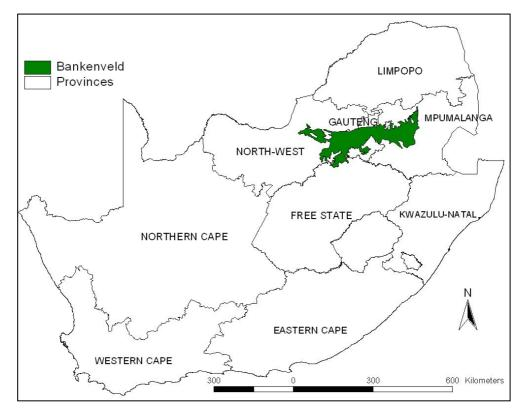


Figure 3.2. Location of Bankenveld in South Africa.



Bredenkamp & Brown (2003) identified six major physiognomic types in the Bankenveld, all of which do occur on Ezemvelo Nature Reserve:

- 1. Mixed, Short Grassland on flat to slightly undulating plains, rounded summits or in broad, shallow, alluvial valleys.
- 2. Tall Grassland occurs on well-drained, nutrient poor soils, or areas with strong human influence.
- 3. Cool Temperate Bushveld is situated on the cooler south-facing slopes of hills and ridges or on high-altitude areas.
- 4. Warm Temperate Bushveld occurring on warm north-facing slopes of hills and ridges, especially in the transition area to the savanna biome.
- 5. Temperate Microphyllous Bushveld on clayey deeper soils along river banks, on alluvial valley floors or at the foot of slopes on deeper colluvial soils.
- 6. Temperate Forest occurring along streams in deep sheltered kloofs and valleys.

#### 3.7 Conclusion

South Africa's grasslands are very diverse with many rare and endemic species, habitats and vegetation types. South African grasslands are primary and not anthropogenically derived. It originated in the Neogene due to increasing aridity and temperatures and lower CO<sub>2</sub> levels. Climate is the main determinant of the boundaries of the grassland biome with fire, topography and grazing playing a secondary role. Trees are absent from the grassland biome primarily because South African trees are from a tropical origin and are not adapted to cold and frost. Woody species do occur in warmer, sheltered valleys and ridges. The vegetation of the Bankenveld/Rocky Highveld Grassland is transitional between the grassland biome to the savanna. It consists of a mosaic of grassland and woodland communities based on their habitat preferences. Due to the diverse variety of species, plant communities and available habitat, this vegetation type should be conserved. The Ezemvelo Nature Reserve contains many elements of the Bankenveld, including a complex topography resulting in a great variety of habitats and plant communities.



#### 3.8 References

- ACOCKS, J.P.H. 1988. Veld Types of South Africa. Memoirs of the Botanical Survey of South Africa No. 57.
- ANDERSON, J.M. (ed). 2001. Towards Gondwana Alive, Vol 1. Assoc. eds. Berger, L., De Wit, M., Fatti, L.P., Holm, E., Rubidge, B., Smith, G., Thackeray, F. & Van Wyk, B. Gondwana Alive Society, Pretoria.
- BESTER, S.P. 1998. Vegetation and flora of the Southern Drakensberg escarpment and adjacent areas. M.Sc.Thesis. University of Pretoria, Pretoria.
- BEZUIDENHOUT, H. 1988. 'n Plantsosiologiese Studie van die Mooirivieropvanggebied.MSc Thesis. University of Potchefstroom for Christian Higher Education, Potchefstroom.
- BEZUIDENHOUT, H. 1993. Syntaxonomy and Synecology of Western Transvaal grasslands. PhD Thesis. University of Pretoria, Pretoria.
- BLOEM, K.J. 1988. 'n Plantsosiologiese studie van die Verlorenvaleinatuurreservaat, Transvaal. MSc Thesis. University of Pretoria, Pretoria.
- BOND, W.J. & MIDGLEY, G.F. 2000. A proposed CO<sub>2</sub>-controlled mechanism of woody plant invasion in grasslands and savannas. Global Change Biology 6:865-869.
- BREDENKAMP, G.J. 1975. 'n Plantsosiologiese studie van die Suikerbosrandnatuurreservaat. MSc Thesis. University of Pretoria, Pretoria.
- BREDENKAMP, G.J. & VAN ROOYEN, N. 1998. Rocky Highveld Grassland. In: Low, A.B. & Rebelo, A.G. (eds) Vegetation of South Africa, Lesotho and Swaziland. Department of Environmental Affairs and Tourism, Pretoria.
- BREDENKAMP, G.J. 1999. Grassland. In: Knobel, J (ed). The magnificent natural heritage of South Africa. Sunbird Publishing.
- BREDENKAMP, G.J., SPADA, F. & KAZMIERCZAK, E. 2002. On the origin of northern and southern hemisphere grasslands. Plant Ecology 163: 209-229.



- BREDENKAMP, G.J. & BROWN, L.R. 2003. A reappraisal of Acocks' Bankenveld: origin and diversity of vegetation types. South African Journal of Botany 69(1): 7-26.
- BREYTENBACH, P.J.J. 1991. The phytosociology of the Villiers-Grootvlei area. MSc Thesis. University of Pretoria, Pretoria.
- BURGOYNE, P.M. 1995. Phytosociology of the north-eastern Transvaal high mountain grasslands. MSc Thesis. University of Pretoria, Pretoria.
- CERLING, T.E., HARRIS, J.M., MACFADDEN, B.J., LEAKEY, M.G., QUADE, J, EISENMANN, V. & EHLERINGER, J.R. 1997. Global vegetation change through the Miocene/Pliocene boundary. Nature 389:153-158.
- CODD, L.E.W. 1949. The application of ecology to agricultural problems in South Africa. In statement and communication of the Africa Regional Scientific Conference, 17-18 October 1949, Johannesburg.
- COETZEE, B.J., VAN DER MEULEN, F., ZWANZIGER, S., GONSALVES, P. & WEISSER, P.J. 1976. A phytosociological classification of the Nylsvley nature Reserve. Bothalia 12:137-160.
- COETZEE, J.P. 1993. Phytosociology of the Ba and Ib land types of the Pretoria-Witbank-Heidelberg area. MSc Thesis. University of Pretoria, Pretoria.
- COWLING, R.M., RICHARDSON, D.M. & PIERCE, S.M. (eds). 2003. Vegetation of Southern Africa. Cambridge University Press.
- DE FREY, W.H. 1999. Phytosociology of the Mpumalanga high altitude grasslands. MSc Thesis. University of Pretoria, Pretoria.
- DU PREEZ, P.J. 1991. A syntaxonomical and synecological study of the vegetation of the southern and eastern Orange free State and related areas with special reference to Korannaberg. PhD Thesis. University of Orange Free State, Bloemfontein.



- ECKHARDT, H.C. 1993. A synecological study of the vegetation of the north-eastern Orange Free State. MSc Thesis. University of Pretoria, Pretoria.
- ECKHARDT, H.C. 1998. Vegetation ecology of the northern KwaZulu-Natal grasslands. PhD Thesis. University of Pretoria, Pretoria
- FULS, E.R. 1993. Vegetation ecology of the northern Orange Free State. PhD Thesis. University of Pretoria. Pretoria.
- FULS, E.R., BREDENKAMP, G.J., VAN ROOYEN, N. & THERON, G.K. 1993. The physical environment and major plant communities of the Heilbron-Lindley-Warden-Villiers area, northern Orange Free State. South African Journal of Botany 59: 345-359.
- GROBLER, C.H. 2000. The vegetation ecology of urban open space in Gauteng. MSc Thesis. University of Pretoria, Pretoria.
- HOARE, D.B. 1997. Syntaxonomy and synecology of the grasslands of the southern parts of the Eastern Cape. MSc Thesis. University of Pretoria, Pretoria.
- JANECKE, B.B. 2002. Vegetation ecology of Soetdorings Nature Reserve, Pan Grassland and Karroid communities. MSc Thesis. University of the Free State, Bloemfontein.
- KEELEY, J.E. & RUNDEL, P.W. 2005. Fire and the Miocene expansion of C<sub>4</sub> grasslands. Ecology Letters 8: 683-690.
- KERR, R.A. 2001. How grasses got the upper hand. Science 293: 1572-1573.
- KOOIJ, M.S. 1990. A phytosociological survey of the vegetation of the north-western Orange Free State. MSc Thesis. University of Pretoria, Pretoria.
- LOUW, W.J. 1951. An ecological account of the vegetation of the Potchefstroom area. *Botanical Survey Memoir* 24: 1-105.
- LOW, A.B. & REBELO, A.G. (eds). 1998. Vegetation of South Africa, Lesotho and Swaziland. Department of Environmental Affairs and Tourism, Pretoria.



- MALAN, P.W. 1998. Vegetation ecology of the southern Free State. PhD Thesis. University of the Orange Free State, Bloemfontein.
- MATTHEWS, W.S. 1991. Phytosociology of the North-eastern Mountain Sourveld. MSc Thesis. University of Pretoria, Pretoria.
- MUCINA, L., RUTHERFORD, M.C. & POWRIE, L. 2005. Vegetation map of South Africa, Lesotho and Swaziland. Strelitzia, in press.
- MULLER, M.E. 2002. The phytosociology of the central Free State. MSc Thesis. University of the Free State, Bloemfontein.
- MYBURGH, W.J. 1993. Die fitososiologie van die suurgrasveld in die suid-oos Transvaalse Hoëveld. MSc Thesis. University of Pretoria, Pretoria.
- O'CONNOR, T.G. & BREDENKAMP, G.J. 2003. Grassland. In: Cowling, R.M., Richardson, D.M. & Pierce, S.M. (eds). Vegetation of southern Africa. Cambridge University Press.
- PERKINS, L. 1997. Aspects of the syntaxonomy and synecology of the grasslands of the southern part of KwaZulu-Natal. MSc Thesis. University of Pretoria, Pretoria.
- PHAMPHE, A.R. 2003. Phytosociology of Transkei grasslands. MSc Thesis. University of Pretoria, Pretoria.
- REYERS, B., FAIRBANKS, D.H.K., VAN JAARSVELD, A.S. & THOMPSON, M. 2001. Priority areas for the conservation of South African vegetation: A course filter approach. Diversity and Distributions 7:77-96.
- ROBBESON, R.A.J. 1998. Phytosociology of northwestern KwaZulu-Natal. MSc Thesis. University of Pretoria, Pretoria.
- RUTHERFORD, M.C. & WESTFALL, R.H. 1986. The biomes of Southern Africa an objective categorization. Memoirs of the Botanical Survey of South Africa. 51: 1–98



- SCOTT, L., ANDERSON, H.M. & ANDERSON, J.M. 2003. Vegetation History. In: Cowling, R.M., Richardson, D.M. & Pierce, S.M. (eds). Vegetation of southern Africa. Cambridge University Press.
- THERON, G.K. 1973. 'n Ekologiese Studie van die Plantegroei van die Loskopdamnatuurreservaat. DSc Thesis. University of Pretoria, Pretoria.
- TURNER, B.J. 1989. A phytosociological study of the south-eastern Transvaal Highveld Grasslands. MSc Thesis. University of Pretoria, Pretoria.
- VAN DER MEULEN, F. 1979. Plant sociology of the western Transvaal Bushveld South Africa: A syntaxonomic and synecological study. Dissertationes Botanicae 49:192.
- VAN ROOYEN, N. 1983. Die plantegroei van die Roodeplaatdam-natuurreservaat II: Die plantgemeenskappe. South African Journal of Botany 2:115-125.
- VAN WYK, S. 1983. 'n Plantekologiese studie van die Abe Bailey-natuurreservaat. MSc Thesis. Potchefstroomse Universiteit vir Christelike Hoër Onderwys, Potchefstroom.
- VAN WYK, A.E. & SMITH, G.F. 2001. Regions of Floristic Endemism in Southern Africa. Umdaus Press, Hatfield.
- WESTFALL, R.H., VAN ROOYEN, N. & THERON G.K. 1985. The plant ecology of the farm Groothoek Thabazimbi District II: Classification. Bothalia 15:655-688.



## 4 METHODOLOGY

#### 4.1 Introduction

A plant community consists of a combination of plant species associated with each other and is restricted to a particular physical environment determined by climate, sunlight (energy), nutrients in the soil, geology, geomorphology and water availability for plants (Kent & Coker 2000; Bredenkamp 2001). Each plant community is unique in terms of plant species composition and their relative abundance (Bredenkamp 2001). Plant communities can be distinct, easily separable units or plant communities can occur in gradients as a result of continuity in environmental factors (Bredenkamp & Brown 2001).

A vegetation type or plant community can be seen as an area in which the climate, landscape, soil and plant species composition are homogeneous to such a degree that it has the same grazing and browsing value and potential for plant biomass production (Van Rooyen 2002). The vegetation and its abiotic environment form the habitat for animals and specific combinations of the plant species will determine the presence of specific animals. Vegetation is an easily recognisable expression of the ecology and the series of interactions and relationships among organisms and their environment and can be seen as the physical representation of the ecosystem (Bredenkamp 2001). Therefore it is important to know the vegetation before any conservation planning can be done. Because each plant community has its own floristic composition, physiognomy and habitat conditions, each community should be managed differently, as the different communities react differently to environmental conditions and utilisation by animals. For sound management purposes it is imperative to distinguish between the different plant communities, as each will need separate management (Bredenkamp & Brown 2001).

This is the reason a plant community approach has been chosen as the preferred method for this study.

#### 4.2 Background Information

The distribution of plant communities is closely related to environmental conditions (Daubenmire 1968; Gauch 1982). To understand the distribution of plant communities, it is inevitable to consider the environmental variables such as geology, topography and climate.



Aerial photographs were obtained from the Chief Directorate: Surveys and Mapping of the Department of Land Affairs. The most recent photographs (2003) on a scale of 1:50 000 were used. The photos was scanned and georeferenced in ArcGIS Version 9. The geology was described making use of the 1:125 000 geological map sheets of 2528D Bronkhorstspruit and 2529C Witbank (Geological Survey of South Africa 1961). Climatic data was obtained from the South African Weather Bureau. The land type maps of 2526 Rustenburg and 2528 Pretoria was used to distinguish the land types of the study area. A land type is an area which is uniform with respect to terrain form, soil pattern and climate (Land Type Survey Staff 1987).

#### 4.3 Classification and Ordination

Two broad types of data analysis are used for the analysis of vegetation data, namely classification and ordination. Classification is based on the Clementsian view that plant communities are clearly recognisable and definable entities, which repeat themselves over a given region of the earth. In classification it is assumed that there are distinct communities present at a site and that each of these communities will be clearly defined in the phytosociological table. The aim of classification is to group together a set of individuals (quadrats or vegetation samples) on the basis of their attributes (their floristic composition). The end product should be a set of groups derived from the individuals where every individual within a specific group is more similar to other individuals in that group than to any individuals in any other group (Kent & Coker 2000). Ordination follows Gleason's viewpoint that the distributions of plant species change gradually along an abiotic gradient, such as soil moisture. The ordination arranges the vegetation samples in relation to each other, in terms of their similarity in species composition and their associated environmental conditions (Kent & Coker 2000). Present-day viewpoints see vegetation as a complex mosaic of continuity and discontinuity. Methods for classification and ordination are techniques for data reduction and data exploration. They are used to look for a pattern and order in a set of data. Classification and ordination are not antagonistic and incompatible data processing techniques. Ordination and classification can be performed on the same data set (Kent & Coker 2000). The data analysis in this study includes both classification and ordination of the vegetation data.

#### 4.4 Data Collection

#### Distribution, number and size of sample plots

Ezemvelo Nature Reserve was stratified into relatively homogeneous vegetation units and habitat units on the basis of physiography and physiognomy using aerial photographs and



ground surveys. Sample plots were placed in each of the identified habitat units. The location of these plots was chosen visually and subjectively to ensure that it gives a representative view of the plant species and abundance in that unit. The plot must be in a homogenous unit regarding floristic composition, plant structure and habitat. Ecotones and obvious habitat and vegetation heterogeneity were avoided, as homogeneous vegetation is a prerequisite for sample plot location according to Braun-Blanquet (Werger 1974). A vegetation and habitat survey was conducted in each of these identified units. The vegetation surveys were conducted according to the Braun-Blanquet vegetation sampling method (Werger 1974).

The number of sample plots in a given area depends on the scale of the survey, heterogeneity of the area and the accuracy required for the classification of the data (Bredenkamp 1982). The number of sample plots in each identified habitat unit depended on the size of the unit. The number of plots was chosen to ensure that the unit was equally represented with the other units. A total of 210 plots were surveyed. The size of each plot depended on the habitat unit. In grassland and bushveld koppies the size of the plots were approximately 200 m<sup>2</sup> (10x20 m) and in wetland areas 4 m<sup>2</sup> (2x2 m). These are the generally recognised plot sizes for these vegetation types in South Africa.

#### **Sampling Method**

The Zürich-Montpellier or Braun-Blaunquet approach to the study of vegetation has proved to be an efficient and reliable method for vegetation survey and classification (Werger 1974). It is commonly used in South Africa and has been applied with great success specifically in the Grassland Biome (Bezuidenhout 1988; Bredenkamp 1975; Eckhardt 1993; Kooij 1990; Perkins 1997). The Braun-Blanquet method (Westhoff & Van der Maarel 1973; Mueller-Dombois & Ellenberg 1974; Werger 1974) was used as the sampling technique in this study.

Data collection took place between January 2005 and May 2005, as well as between January 2006 and March 2006. A list of observations of a sample plot with all its floristic and associated environmental data is called a relevé (Eckhardt 1993).

Data collected includes:

- A general impression of the habitat. This will give an indication of the abiotic characteristics of the plot, which can later help in describing the plant communities. Vegetation is dependent on its physical habitat (Daubenmire 1968; Gauch 1982). These include the following:
  - Geology



- Rockiness in percentage
- Soil characteristics
- Aspect (N, NE, E, SE, S, SW, W, NW)
- Gradient in degrees
- GPS points for location of the plot on a map.
- Other characteristics of note in the plot were also recorded such as erosion, trampling, disturbance, animal activities, invasion by alien species and any other notable characteristics.
- A floristic survey of all the plant species and their Braun-Blanquet cover abundance were noted in each sample plot. The following Braun-Blanquet cover abundance scale were used (Mueller-Dombois & Ellerberg 1974):
  - r one individual with a very small cover
  - + present, but not abundant with a crown cover of less than 1% of the plot
  - 1 any amount of individuals with a crown cover between 1% and 5% of the plot
  - 2a any amount of individuals with a crown cover between 5% and 12% of the plot
  - 2b any amount of individuals with a crown cover between 12% and 25% of the plot
  - 3 any amount of individuals with a crown cover between 25% and 50% of the plot
  - 4 any amount of individuals with crown cover between 50% and 75% of the plot
  - 5 any amount of individuals with a crown cover between 75% and 100% of the plot
- A quantitative point survey of the grass layer was carried out to determine the frequency of the grass species and other relevant herbaceous species.
- A photograph was taken for visual representation of the vegetation.

#### **Species Identification**

All the species on the Reserve were identified as far as possible. The plant species were identified in the veld or at the H.G.W.J. Schweickerdt Herbarium at the University of Pretoria. Various references were consulted including Van Wyk & Malan (1997), Van Wyk & Van Wyk (1997), Pooley (1998) and Van Oudtshoorn (2002). The names of the taxa are in accordance with Germishuizen & Meyer (2003).

# 4.5 Data Analysis

#### 4.5.1 Classification

The floristic data from each sample plot were captured in the vegetation database, TURBOVEG for Windows (Hennekens 1996a; Hennekens & Schaminee 2001). The database was exported as a Cornell Condensed Species File (CC-file) into a working directory in MEGATAB (Hennekens 1996b). MEGATAB is a DOS based programme used to



analyse vegetation data and compile the floristic table. One of the classification methods, the Two-Way Indicator Species Analysis (TWINSPAN) uses an ordination method, Correspondence Analysis (CA), as the basis on the classification methods (Hill 1979a). The groups of samples are split based on the results of a CA. Each of these groups is then split repeatedly up to a significant level (community or sub-community level). This method was applied to the dataset. The TWINSPAN table was refined by Braun-Blanquet procedures as described in Werger (1974) and Kent & Coker (2000). The final phytosociological table indicates the different identified plant communities. A dendrogram (phylogenetic tree) was drawn to illustrate the hierarchical levels of this classification. The phytosociological table analysis of the plant communities. A synoptic table was compiled for all the communities to indicate their relationships which cannot be recognised from the three separate tables. The entries in the synoptic table represent the constancy of the species as follows:

- 1:1-20%
- 2: 21 40 %
- 3: 41 60%
- 4:61 80%
- 5: 81 100%

All entries indicating a constancy less than 20% have been omitted from the table.

#### 4.5.2 Ordination

A Detrended Correspondence Analysis (DECORANA) ordination (Hill 1979b) were conducted on the data set, using the ordination programme PCOrd (McCune & Mefford 1999), to confirm the identification of plant communities and to illustrate the gradients between the different communities.

#### 4.6 Describing Communities

The communities with their sub-communities were then described in terms of distribution, broad habitat, diagnostic species, species with significant indicator value and dominant species. The plant community names are based on the representative and diagnostic species and dominant species of each community. The species names are followed by a physiognomic term to describe the general vegetation of the plant community.



The results are given in three chapters, Chapter 5 for the woodland communities, Chapter 6 for the grassland communities and Chapter 7 for the wetland communities. Following the results of the classification, the plant communities are numbered sequential, Communities 1-7 in Chapter 5, Communities 8-12 in Chapter 6 and Communities 13-22 in Chapter 7. A synoptic table and various ordinations are presented as a discussion of the results in Chapter 8.



#### 4.7 References

- BEZUIDENHOUT, H. 1988. 'n Plantsosiologiese studie van die Mooirivieropvangsgebied Transvaal. MSc Thesis. Potchefstroom University for Higher Christian Education, Potchefstroom.
- BREDENKAMP, G.J. 1975. 'n Plantsosiologiese studie van die Suikerbosrandnatuurreservaat. MSc Thesis. University of Pretoria, Pretoria.
- BREDENKAMP, G.J. 1982. 'n Plantekologiese studie van die Manyeleti-Wildtuin. DSc Thesis. University of Pretoria, Pretoria.
- BREDENKAMP, G. J. 2001. Vegetation more than just a species list! IAIA Newsletter 2001.
- BREDENKAMP, G.J. & BROWN, L. 2001. Vegetation A reliable ecological basis for environmental planning. Urban Greenfile, Nov/Dec 2001.
- DAUBENMIRE, R. 1968. Plant Communities. A textbook of plant synecology. Harper & Row, New York.
- ECKHARDT, H.C. 1993. A synecological study of the vegetation of the north-eastern Orange Free State. MSc Thesis. University of Pretoria, Pretoria.
- GAUCH, H.G. 1982. Multivariate analysis in community ecology. Cambridge University Press, New York.
- GEOLOGICAL SURVEY OF SOUTH AFRICA. 1961. Geological maps of 2528D (Bronkhorstspruit) and sheet 2529C (Witbank). The Geological Survey of South Africa.
- GERMISHUIZEN, C. & MEYER, N.L (eds). 2003. Plants of southern Africa: an annotated checklist. Strelitzia 14. National Botanical Institute, Pretoria.
- HENNEKENS, S.M. 1996a. TURBOVEG: A Software Package for Vegetation Data Input and Management. IDLO, Wageningen.



- HENNEKENS, S.M. 1996b. MEGATAB: A Software Package for Constructing Phytosociological Tables. IDLO, Wageningen.
- HENNEKENS, S.M. & SCHAMINEE, J.H.J. 2001. TURBOVEG, a comprehensive data base management system for vegetation data. Journal of Vegetation Science 12:589-591.
- HILL, M.O. 1979a. TWINSPAN: A Fortran Programme for arranging multivariate data in an ordered two-way table by classification of the individuals and attributes. Cornell Ecology Programme. Ecology and Systematics. Cornell University, Ithaca, New York.
- HILL, M.O. 1979b. DECORANA: A Fortran programme for detrended correspondence analysis and reciprocal averaging. Cornell University. Ithaca, New York.
- KENT, M. & COKER, P. 2000. Vegetation Descriptions and Analysis, A Practical Approach. John Wiley & Sons, Chishester.
- KOOIJ, M.S. 1990. A phytosociological survey of the vegetation of the north-western Orange Free State. MSc Thesis. University of Pretoria, Pretoria.
- LAND TYPE SURVEY STAFF. 1987. Land Types of the maps 2526 Rustenburg, 2528 Pretoria. Memoirs on the Agricultural Natural Resources of South Africa No. 8.
- McCUNE, B. & MEFFORD, M.J. 1999. Multivariate analysis of ecological data. Version 4.0. MjM Software, Gleneden Beach, Oregon, USA.
- MUELLER-DOMBOIS, D. & ELLENBERG, H. 1974. Aims and Methods of Vegetation Ecology. Wiley, New York.
- PERKINS, L. 1997. Aspects of the syntaxonomy and the synecology of the grasslands of southern KwaZulu-Natal. MSc Thesis. University of Pretoria, Pretoria.
- POOLEY, E. 1998. A field guide to wild flowers KwaZulu-Natal and the Eastern Region. Natal Flora Publications Trust, Durban.
- VAN OUDTSHOORN, F. 2002. Guide to Grasses of Southern Africa. Briza, Pretoria.



- VAN ROOYEN, N. 2002. Habitat evaluation. In: Bothma, J, Du P. (ed). Game Ranch Management. 4<sup>th</sup> edition. Van Schaik Publishers, Pretoria.
- VAN WYK, B. & MALAN, S. 1997. Field Guide to the Wild Flowers of the Highveld. Struik Publishers, Cape Town.
- VAN WYK, B. & VAN WYK, P. 1997. Field guide to the trees of southern Africa. Struik Publishers, Cape Town.
- WERGER, M.J.A. 1974. On concepts and techniques applied in the Zürich-Montpellier method of vegetation survey. Bothalia 11: 309–323.
- WESTHOFF, V. & VAN DER MAAREL, E. 1973. The Braun-Blanquet approach. In: R.H. Whittaker, Handbook of vegetation science. The Hague: Junk.



# 5 DESCRIPTION OF THE WOODLAND COMMUNITIES

This chapter consists of a description of all the rocky and woodland communities on Ezemvelo Nature Reserve. These communities are different from the other communities on the Reserve on account of their rocky habitat or woody nature.

# 5.1 Classification

The vegetation data was classified using TWINSPAN, as discussed in Chapter 4 to produce a first approximation of the plant communities. The large phytosociological table was divided into three separate tables to give a more accurate and easily representable analysis of the plant communities. Seven communities have been identified, represented by 64 relevés. One of these communities consists of two sub-communities. The communities and their species composition are shown in a phytosociological table (Table 5.1).

The communities are:

- 1. Frithia humulis Microchloa caffra Community on Quartz.
- 2. Populus X canescens Dense Woodland.
- 3. Combretum erythrophyllum Panicum maximum Riverine Woodland.
- 4. Acacia caffra Celtis africana Bush Clumps.
- 5. Heteropyxis natalensis Pteridium aquilinum Sheltered Woodland.
- 6. Burkea africana Ochna pulchra Croton gratissimus North-facing Slope Woodland.
- 7. Loudetia simplex Diheteropogon amplectens Rocky Open Shrubland.
  - 7.1 Loudetia simplex Diheteropogon amplectens Rocky Highveld Grassland.
  - 7.2 Loudetia simplex Protea caffra South-facing Open Shrubland.

### 5.2 Description of plant communities

General woodland vegetation on the Reserve is characterised by the trees *Croton gratissimus* and *Heteropyxis natalensis*, the shrubs *Englerophytum magalismontanum* and grasses such as *Setaria lindenbergiana, Loudetia simplex* and *Diheteropogon amplectens*. Along the rivers and on the foot of slopes *Combretum erythrophyllum, Panicum maximum, Acacia caffra* and *Celtis africana* are prominent. On the north-facing slopes *Burkea africana, Ochna pulchra* and *Elephantorrhiza burkeii* becomes prominent.



Table 5.1. Phytosociological table of the rocky and woodland communities on Ezemvelo Nature Reserve.











# 1. Frithia humulis–Microchloa caffra Community on Quartz.

This very sparse and rare plant community is represented by six relevés and is situated on the Ecca Shales on the Reserve. It is restricted to the extremely shallow (not deeper than one to two centimetres), gravelly quartz soils found on the rock sheets that occur on the plateau of the koppie on the western border of the study area. The vegetation occurs in small patches between the quartz gravel on rock sheets (Figure 5.1) and the cover abundance is low. No woody species occur in this community.



Figure 5.1. Frithia humulis between the quartz gravel.

This community is characterised by species group A (Table 5.1). The dominant and diagnostic species is *Frithia humulis*, with *Crassula schimperii* and *Microchloa caffra* also diagnostic. Other species that may be present are *Selaginella dregei*, *Cyperus rupestris* and *Sporobolus spicatus*, all lithophytic species.

The *Frithia humulis* – *Microchloa caffra* plant community does not have a high species diversity. However, *Frithia humulis* is a Red Data plant species and this community is therefore very important for conservation.

# 2. Populus X canescens Dense Woodland.

This *Populus X canescens*–dominated community is represented by only two relevés only. It occurs on the dark organic soil on the banks of the Wilge River and its tributaries.

The alien invasive *Populus X canescens* is the dominant species and it forms dense monostands in the shallow streams and wetlands of the Reserve (Figure 5.2), where it



encroaches into the surrounding indigenous vegetation and replaces it completely. Few other species may be present as single individuals, for example the grass *Panicum maximum* and weedy species such as *Achyranthes aspera*, *Tagetes minuta*, *Bidens pilosa*, *Verbena bonariensis* and *Conyza albida*. Relicts of the *Combretum erythrophyllum-Panicum maximum* Riverine Woodland (Community 3) may still be present, for example *Gymnosporia buxifolia* and *Diospyros lycioides* in relevé 145 (species group C, Table 5.1).



Figure 5.2. A dense stand of *Populus X canescens* in a tributary of the Wilge River, as seen from the outside.

*Populus X canescens* is an alien plant species found throughout South Africa on riverbanks and in wetlands, where it forms dense stands and spreads into surrounding vegetation (Henderson 2001). It is declared as a Category 2 invader species by the Conservation of Agricultural Resources Act (Act No 43 of 1983). Regulation 15 of this Act provides for Category 2 plants to be retained in areas demarcated for that purpose. However, any plants occurring outside the demarcated areas have to be controlled.

# 3. Combretum erythrophyllum–Panicum maximum Riverine Woodland.

This forest-like riverine community occurs along the Wilge River on the Reserve (Figure 5.3). It is represented by five relevés. The substrate is the deep, dark organic soil on the banks of the Wilge River.





Figure 5.3. The *Combretum erythrophyllum–Panicum maximum* Riverine Woodland community on the banks of the Wilge River.

Species group C (Table 5.1) is characteristic of this community. The diagnostic species include the trees and shrubs *Combretum erythrophyllum*, *Gymnosporia buxifolia* and *Diospyros lycioides*, the grass *Panicum maximum* and the weed *Achyranthes aspera*. Another diagnostic species is the reed *Phragmites australis*.

The dominant woody species include *Combretum erythrophyllum*, *Gymnosporia buxifolia*, *Diospyros lycioides* and *Ziziphus mucronata*. Alien encroacher species such as *Melia azedarach* and *Acacia mearnsii* are often found in the riverine vegetation. The grass *Panicum maximum* is commonly found in the herbaceous layer. As the riverine vegetation is often disturbed by flooding, weeds are commonly present, such as *Achyranthes aspera*, *Tagetes minuta* and *Conyza alba*.

Most of the riparian vegetation along the larger rivers in the Bankenveld can be classified as *Combretum erythrophyllum* Riparian Forest (Bredenkamp & Brown 2003). Alien invaders such as *Populus* species, *Acacia mearnsii* and *Melia azedarach* are often present along these river systems. The dense woody layer and regular disturbances along rivers resulted in a poorly developed herbaceous layer.



Examples of this vegetation were described from the Magaliesberg area by Coetzee (1975), from the Witwatersrand area by Behr & Bredenkamp (1988) and from the Johannesburg Northern Metropolitan area by Bredenkamp & Brown (1998b).

## 4. Acacia caffra–Celtis africana Bush Clumps on Foot of Slope.

Within the Reserve, bush clumps often occur on deep organic loamy soil, on the foot of north-facing slopes with a gradient of 3° to 18° (Figure 5.4). Many areas of this community show signs of disturbance, due to its close proximity to the camping area and roads on the Reserve (Figure 5.5). This community is represented by four relevés and is characterised by species group D (Table 5.1).



Figure 5.4. The Acacia caffra–Celtis africana Bush Clumps.

The tall trees *Acacia caffra* and *Celtis africana* are diagnostic and dominant, while the shrubby *Isoglossa grantii* is also diagnostic. The woody species *Ziziphus mucronata, Euclea crispa, Gymnosporia buxifolia, Rhus leptodictya* are often present in this community. Commonly occurring grasses in the community include *Setaria lindenbergiana* and *Eragrostis curvula*. The weeds *Achyranthes aspera, Lantana camara, Tagetes minuta, Zinnia peruviana* and *Bidens pilosa* (species group I, Table 5.1) occur regularly in the herbaceous layer.





Figure 5.5. The undergrowth beneath the *Acacia caffra–Celtis africana* Bush clumps. Note the presence of the weeds *Tagetes minuta*, *Solanum eleagnifolium* and *Achyranthes aspera*.

This type of vegetation is classified as the *Setaria lindenbergiana – Acacia caffra* Mountain Bushveld by Bredenkamp & Brown (2003). Coetzee (1993) named it the *Acacia caffra – Euclea crispa* Woodland of Sub-humid Cool Temperate Mountain Bushveld. The woody species are often grouped into bush clumps which occur on steep slopes of outcrops, hills and ridges with shallow and rocky soils (Bredenkamp & Brown 2003).

This community shows some similarity to the *Acacia caffra – Eragrostis chloromelas* Open Woodland that Smit *et al.* (1997) described from the Witbank Nature Reserve. Descriptions of this community are given by Bezuidenhout *et al.* (1988) from the Vredefort Dome area, Bezuidenhout & Bredenkamp (1991) from the North-West Province grasslands and Grobler *et al.* (2002a) from the Johannesburg-Pretoria area. Particularly good examples are provided by Coetzee (1975) from the Rustenburg Nature Reserve, Bezuidenhout *et al.* (1994a) from the slopes of the hills and ridges (Fb land type) in the North-West Province, and by Coetzee *et al.* (1995) from the Magaliesberg in the Pretoria area.

# 5. Heteropyxis natalensis – Pteridium aquilinum Sheltered Woodland.

This community occurs in the moist, sheltered kloofs and slopes of the Reserve. It is present along the Wilge River in the narrow gorge which is also the location of the Penduka hiking trail, and other sheltered areas (Figure 5.6). The environmental conditions are cooler, moister and more sheltered than the other rocky communities on the Reserve (Figure 5.7). The soil is



shallow, though with a high organic content. The substrate is very rocky with the average rockiness being 66%. The large rock boulders provide refuge and shelter for plants. This community is represented by 13 relevés.



Figure 5.6. The narrow gorge along the Wilge River on the south of the Reserve.




Figure 5.7. *Heteropyxis natalensis –Pteridium aquilinum* Sheltered Woodland at a small tributary to the Wilge River in the kloof of the Penduka trail.



This community is characterised by the presence of species group F (Table 1). The diagnostic species include the woody species *Brachylaena rotundata, Combretum apiculatum, Diospyros whyteana, Nuxia congesta* and *Apodytes dimidiata* and also the liana *Rhoicissus tridentata.* Diagnostic herbaceous species include the fern *Pteridium aquilinum,* the sedges *Cyperus esculentus* and *Cyperus sphaerospermus* and the succulent *Crassula setulosa* which grows in the drier rock crevices. Other prominent tree species in this community are *Heteropyxis natalensis, Rhus leptodictya, Croton gratissimus* and *Englerophytum magalismontanum.* Prominent herbaceous species include the fern *Pteridium aquilinum* which is dominant in some stands of this community.

The *Heteropyxis natalensis–Pteridium aquilinum* Sheltered Woodland community of Ezemvelo Nature Reserve has floristic similarity with the *Coleochloa setifera–Cheilanthes hirta* Open Shrubland as described by Coetzee (1993). It occurs on steep south-facing rocky slopes where drainage lines or seepages increase the amount of water available to the vegetation.

#### 6. Burkea africana–Ochna pulchra–Croton gratissimus North-facing Slope Woodland.

This woodland community is situated on the warmer northern slopes of the Reserve (Figure 5.8). The soil is shallow and rocky with the average rockiness 44%, ranging between 20% and 80%. The slope ranges from 2° to 20°, with an average of 12°. This community is represented by 18 relevés.

The Burkea africana-Ochna pulchra-Croton gratissimus North-facing Slope Woodland community is characterised by species group G where many diagnostic species were identified. These include the woody Burkea africana, Ochna pulchra, Gymnosporia tenuispina, Diplorhynchus condylocarpon, Strychnos pungens, Ozoroa paniculosa, Cryptolepis oblongifolia, Ficus ingens, Morella serrata and Dovyalis caffra. Diagnostic grasses are Enneapogon scoparius, Melinis repens, Eragrostis chloromelas and Sporobolus africanus. Diagnostic forbs include the succulents Kalanchoe paniculata and Crassula swaziensis, the geophyte Ledebouria species and the herbaceous Pavonia transvaalensis, Hibiscus aethiopicus, Pollichia campestris, Cryptolepis oblongifolia and the weed Solanum incanum.





Figure 5.8. *Burkea africana–Ochna pulchra–Croton gratissimus* North-facing Slope Woodland.

Burkea africana, Ochna pulchra, Croton gratissimus, Combretum molle, Elephantorrhiza burkei and Englerophytum magalismontanum are prominent trees in this community. Enneapogon scoparius, Setaria lindenbergiana, Loudetia simplex, Diheteropogon amplectens and Aristida transvaalensis are prominent grass species. Conspicuous herbaceous species include Bulbostylis hispidula, Pellaea calomelanos and Stylochiton natalensis. Weeds such as Tagetes minuta, Lantana camara, Zinnia peruviana and Bidens pilosa are often present. Representatives of species groups H, I, N and O (Table 5.1) also commonly occur in this community.

Bredenkamp and Brown (2003) classified this type of vegetation as *Ochna pulchra– Englerophytum magalismontanum* Warm Temperate Mountain Bushveld. Coetzee (1993) described a similar community as *Burkea africana–Ochna pulchra* Woodland of Sub-humid Warm Temperate Mountain Bushveld. It occurs on the warm northern slopes in the northern part of the Bankenveld and represents a transition from grassland to the savanna biome. The woody layer is well developed, whereas the herbaceous layer has a low cover.

Examples of this vegetation were described from the scarps and slopes of the Jack Scott and Rustenburg Nature Reserves by Coetzee (1974; 1975), from the Suikerbosrand Nature Reserve by Bredenkamp & Theron (1978), the Warm Temperate Mountain Bushveld within the Pretoria-Witbank-Heidelberg areas by Coetzee (1993), Melville Koppies Nature Reserve



by Ellery (1994), from the natural areas of the western local Metropolitan Council of Gauteng by Bredenkamp & Brown (1998a) and within various natural urban open spaces in Gauteng by Grobler *et al.* (2002).

#### 7. Loudetia simplex-Diheteropogon amplectens Rocky Open Shrubland.

This shrubland community occurs mostly on rocky south-facing slopes of the Reserve. It consists of two sub-communities:

- 7.1 Loudetia simplex–Diheteropogon amplectens Rocky Highveld Grassland.
- 7.2 Loudetia simplex–Protea caffra South-facing Open Shrubland.

Species group J (Table 1) is characteristic of this community. Several diagnostic species were identified. These include the grasses *Trachypogon spicatus*, *Melinis nerviglumis*, *Cymbopogon excavatus*, *Themeda triandra*, *Panicum natalense* and *Tristachya biseriata*, all typical of Bankenveld (Bredenkamp and Brown 2003). *Rhus magalismontana* and the geoxylophyte *Parinari capensis* are also diagnostic, as well as the forbs *Xerophyta retinervis*, *Selaginella dregei*, *Indigofera comosa*, *Senecio venosus*, *Senecio oxyriifolius*, *Rhynchosia monophylla* and *Hypoxis rigidula*.

Grasses dominate this community, including Loudetia simplex, Diheteropogon amplectens, Trachypogon spicatus, and Melinis nerviglumis. Dominant herbaceous species include Xerophyta retinervis and Selaginella dregei. Prominent woody species include Protea caffra, Rhus magalismontana, Elephantorrhiza burkei, Mundulea sericea, Heteropyxis natalensis and Englerophytum magalismontanum.

Acocks (1988) classified this as a false grassveld type belonging to the central variation of the Bankenveld, while Werger & Coetzee (1978) classified it as Upland (Temperate) Subhumid Mountain Bushveld. Many authors described this vegetation, including Coetzee (1974, 1975) from the Magaliesberg area, Bredenkamp & Theron (1978) from the Suikerbosrand, Behr & Bredenkamp (1988), from the Witwatersrand, Bezuidenhout *et al.* (1994b) from the Gatsrand area in North-West Province, Coetzee (1993) and Coetzee *et al.* (1995) and Bredenkamp & Brown (1998a,b) from the natural areas of the Northern and Western Metropolitan Local Council and Grobler *et al.* (2002 and 2006) within various natural open spaces in Gauteng. Bredenkamp and Brown (2003) described it as *Tristachya biseriata– Protea caffra* Cool Temperate Mountain Bushveld occurring on south-facing slopes throughout the Bankenveld.



# 7.1. Loudetia simplex–Diheteropogon amplectens Rocky Highveld Grassland.

This sub-community occurs on the extended rock sheets on the slopes of the Reserve. The slope ranges from 3° to 6° and are less steep than those of the *Loudetia simplex–Protea caffra* South-facing Open Shrubland (sub-community 7.2). Rockiness ranges from 45% to 70%. This sub-community differs from sub-community 7.2 due to the presence of the diagnostic species group K and the absence of species group L. This sub-community is represented by six relevés.

Diagnostic species of this sub-community include the grasses *Sporobolus pectinatus, Elionurus muticus, Eragrostis nindensis* and *Brachiaria serrata,* and the forbs *Fadogia homblei, Zornia milneana, Mariscus congestus* and *Cyperus rupestris.* This sub-community is dominated by the grasses *Loudetia simplex* and *Diheteropogon amplectens.* Other prominent species include *Xerophyta retinervis* and *Englerophytum magalismontanum.* 

## 7.2 Loudetia simplex–Protea caffra South-facing Open Shrubland.

This sub-community occurs on the south-facing slopes on the ridges of the Reserve. The soil is shallow and many rocks occur, with an average rockiness of 54%. It is situated on steeper slopes than the *Loudetia simplex–Diheteropogon amplectens* Rocky Highveld Grassland, which may account for the difference in species composition. Rocks and boulders provide protection for the seeds to germinate (Perkins 1997). This may be the reason for the absence of *Protea caffra* in the *Loudetia simplex–Diheteropogon amplectens* Rocky Highveld Grassland.



Figure 5.9. Loudetia simplex – Protea caffra South-facing Open Shrubland.



Species group L is characteristic of this sub-community. The diagnostic species are the woody *Protea caffra*, the grass *Cymbopogon nardus* = (*C. validus*), the forbs *Helichrysum* setosum, *Plectranthus madagascariensis* and *Stachys natalensis*, as well as the geophyte *Haemanthus humilis*. Prominent woody species include *Protea caffra, Elephantorrhiza burkei, Heteropyxis natalensis* and *Englerophytum magalismontanum*. Dominant grass species occurring in this sub-community are *Loudetia simplex* and *Diheteropogon amplectens*.

The Loudetia simplex-Protea caffra South-facing Open Shrubland sub-community shows similarities with the Protea caffra–Protea roupelliae–Themeda triandra Open Savanna community found on the stony slopes of the Kwazulu–Natal Drakensberg foothills and spurs (Perkins 1997). It also corresponds to the Protea caffra–Athrixia elata Open Woodland as described by Coetzee (1993).



#### 5.3 References

- ACOCKS, J.P.H. 1988. Veld types of South Africa, 3<sup>rd</sup> edition. Memoirs of the Botanical Survey of South Africa 57: 1–146.
- BEHR, C.M. & BREDENKAMP, G.J. 1988. A phytosociological classification of the vegetation of the Witwatersrand National Botanic Garden. South African Journal of Botany 54: 525-533.
- BEZUIDENHOUT, H., BREDENKAMP, G.J. & ELSENBROEK, J.H. 1988. Die plantegroei van die alkaligraniet en aangrensende kwartsiet in die Vredefortkoepel noordwes van Parys. Suid-Afrikaanse Tydskrif vir Natuurwetenskap en Tegnologie 7: 4-9.
- BEZUIDENHOUT, H. & BREDENKAMP, G.J. 1991. The vegetation of the Bc Land Type in the western Transvaal grassland, South Africa. Phytocoenologia 19: 497-518.
- BEZUIDENHOUT, H., BREDENKAMP, G.J. & THERON, G.K. 1994a. A Braun-Blanquet reclassification of the Bankenveld grassland in the Lichtenburg area, south-western Transvaal. South African Journal of Botany 60: 297-305.
- BEZUIDENHOUT, H., BREDENKAMP, G.J. & THERON, G.K. 1994b. Syntaxonomy of the vegetation of the Fb land type in the western Transvaal grassland, South Africa. South African Journal of Botany 60: 72-80.
- BREDENKAMP, G.J. & THERON, G.K. 1978. A synecological account of the Suikerbosrand Nature Reserve, Part I: The phytosociology of the Witwatersrand geological system. Bothalia 12: 513-529.
- BREDENKAMP, G.J. & BROWN, L. 1998a. A vegetation assessment of the open spaces in the Western Metropolitan Local Council area. Ekotrust CC, pp. 1-54.
- BREDENKAMP, G.J. & BROWN, L. 1998b. A vegetation Assessment of open spaces in the northern areas of the Northern Metropolitan Local Council. Ekotrust CC, pp. 1-60.
- BREDENKAMP, G.J. & BROWN, L. 2003. A reappraisal of Acocks' Bankenveld: origin and diversity of vegetation types. South African Journal of Botany 69(1): 7–26.



- COETZEE, B.J. 1974. A phytosociological classification of the vegetation of the Jack Scott Nature Reserve. Bothalia 11: 329-347.
- COETZEE, B.J. 1975. A phytosociological classification of the Rustenburg Nature Reserve. Bothalia 11: 561-580.
- COETZEE, J.P. 1993. Phytosociology of the Ba and Ib land types in the Pretoria-Witbank-Heidelberg area. MSc Thesis. University of Pretoria, Pretoria.
- COETZEE, J.P., BREDENKAMP, G.J. & VAN ROOYEN, N. 1995. Plant communities of the Sub-humid Cool Temperate Mountain Bushveld in the Pretoria-Witbank-Heidelberg area. South African Journal of Botany 61: 114-122.
- ELLERY, W.N. 1994. The vegetation ecology of Melville Koppies Nature Reserve and Louw Geldenhuys View Site: Proposals for their Management. Botanical Society of South Africa, Johannesburg Branch.
- GROBLER, C.H., BREDENKAMP, G.J. & BROWN, L.R. 2002. Natural woodland vegetation and plant species richness of the urban open spaces in Gauteng, South Africa. Koedoe 45: 19-34.
- GROBLER, C.H., BREDENKAMP, G.J. & BROWN, L.R. 2006. Primary grassland communities of urban open spaces in Gauteng, South Africa. South African Journal of Botany 72: 367-377.
- HENDERSON, L. 2001. Alien Weeds and Invasive Plants. A complete guide to declared weeds and invaders in South Africa. Plant Protection Research Institute. Agricultural Research Council. Plant Protection Research Institute Handbook No. 12.
- PERKINS, L. 1997. Aspects of the syntaxonomy and synecology of the grasslands of southern KwaZulu-Natal. MSc Thesis. University of Pretoria, Pretoria.
- SMIT, C.M., BREDENKAMP, G.J., VAN ROOYEN, N., VAN WYK, A.E. & COMBRINCK, J.M. 1997. Vegetation of the Witbank Nature Reserve and its importance for conservation of threatened Rocky Highveld Grassland. Koedoe 40(2): 85-104.



WERGER, M.J.A. & COETZEE, B.J. 1978. The Sudano-Zambezian region. In: Werger MJA (ed) Biogeography and ecology of southern Africa Vol 1. Dr W Junk, The Hague.



# 6 DESCRIPTION OF GRASSLAND COMMUNITIES

This chapter discusses and describes the grassland communities of the Ezemvelo Nature Reserve.

# 6.1 Classification

Through the use of TWINSPAN in the computer programme MEGATAB, 110 relevés from the collected 210 relevés, were classified as grassland. The results are shown in a phytosociological table (Table 6.1).

The floristic analysis revealed five major grassland communities and two sub-communities (8.1 and 8.2). The classification of these communities are:

- 8. Loudetia simplex–Trachypogon spicatus Rocky Highveld Grassland Major Community.
  - 8.1 Rhus magalismontana–Loudetia simplex Rocky Grassland.
  - 8.2. Loudetia simplex-Elionurus muticus Mixed Grassland.
- 9. Eragrostis curvula–Stoebe vulgaris Degraded Grassland.
- 10. Burkea africana–Eragrostis curvula Bush Clumps.
- 11. Eragrostis curvula–Eragrostis plana Moist Degraded Grassland.
- 12. Acacia dealbata Riverine Woodland.

# 6.2 Description of plant communities

The most abundant and conspicuous grass species throughout the Reserve are *Eragrostis curvula, Setaria sphacelata* and *Elionurus muticus. Themeda triandra* and *Eragrostis gummiflua* are also present. Although situated within the Bankenveld some of these grasslands, especially those on deeper soils without rocks are rather representative of the *Cymbopogon-Themeda* Veld Type (Acocks 1988), and especially the *Hyparrhenia hirta* Anthropogenic Grassland (Bredenkamp & Brown 2003). The grassland on rocky areas within this region represents the Bankenveld (Acocks 1988) or Rocky Highveld Grassland (Bredenkamp & Van Rooyen 1998).





Table 6.1. Phytosociological Table of the Grasslands on Ezemvelo Nature Reserve.







# 8. Loudetia simplex–Trachypogon spicatus Rocky Highveld Grassland Major Community.

This community occurs on the rocky outcrops and rock sheets of Ezemvelo Nature Reserve, and represents typical Bankenveld (Acocks 1988) or Rocky Highveld Grassland (Bredenkamp & Van Rooyen 1998). The soil is shallow and gravelly.

This vegetation is characterised by species group A (Table 6.1) and the diagnostic species are the typical Rocky Highveld Grassland grass species *Loudetia simplex*, *Trachypogon spicatus*, *Diheteropogon amplectens*, *Bewsia biflora*, *Tristachya biseriata*, *Melinis nerviglumis*, *Digitaria monodactyla* and *Urelytrum agropyroides*. The forbs *Chaetacanthus burchellii*, *Chlorophytum fasciculatum*, *Crinum graminicola*, *Pentanisia angustifolia*, *Xerophyta retinervis* and *Parinari capensis* are also diagnostic species.

This grassland community is classified as Moist Cool-temperate Grassland by Werger & Coetzee (1978). This community is comparable to the *Monocymbium ceresiiforme–Loudetia simplex* Grassland described by Bredenkamp and Brown (2003). Coetzee (1993) described a similar community as the *Bewsia biflora – Digitaria brazzae* Grassland (Moist Cool Temperate Grassland). Further examples of this grassland type were described by Coetzee (1974) from the Jack Scott Nature Reserve, Coetzee (1975) from the Rustenburg Nature Reserve, Bredenkamp & Theron (1978) from the grasslands of the Suikerbosrand Nature Reserve, Bezuidenhout *et al.* (1994) from the grasslands of the North-West Province, Grobler *et al.* (2002) from the urban open space areas of Gauteng and Myburgh (1993) from the high altitude areas in the eastern Bankenveld of Mpumalanga.

#### 8.1 Rhus magalismontana-Loudetia simplex Rocky Grassland

This sub-community is represented by 13 relevés. This vegetation is dominated by grasses with a few shrubby woody species (Figure 6.1). *Protea caffra* is the only woody species that attains a tree-like nature (Figure 6.2). This is a mixed short grassland found on the rocky midslopes of ridges. The soils are shallow with a high rock cover.

Species group B is characteristic of this sub-community, while species from species groups A, F and J (Table 6.1) are strongly represented. Several diagnostic species were identified for this sub-community. Diagnostic woody species include *Protea caffra, Vangueria infausta, Englerophytum magalismontanum, Protea welwitschii, Rhus magalismontana, Ancylobotrys capensis* and *Lopholaena coriifolia*. Diagnostic grasses are *Sporobolus pectinatus, Sporobolus festivus* and *Microchloa caffra,* while diagnostic forbs include *Selaginella dregei,* 



Pearsonia sessilifolia, Senecio venosus, Stylochiton natalensis, Zornia milneana, Cyperus rupestris, Cyanotis speciosa and Kyphocarpa angustifolia.



Figure 6.1. *Rhus magalismontana–Loudetia simplex* Rocky Grassland with *Protea welwitschii*.



Figure 6.2. Protea caffra in the Rhus magalismontana-Loudetia simplex Rocky Grassland.

The woody species, for example Vangueria infausta, Englerophytum magalismontanum, Protea welwitschii, Rhus magalismontana, Ancylobotrys capensis and Lopholaena coriifolia



occur scattered throughout this grassland but most of them remain low (1-1.5 m) and shrubby, except for *Protea caffra* which may occur in scattered groups where it may reach tree height (2-4 m) (Fig 6.2). Grasses are dominant and include *Loudetia simplex, Trachypogon spicatus, Diheteropogon amplectens, Elionurus muticus* and *Eragrostis gummiflua*. Prominent forbs include *Xerophyta retinervis* and *Selaginella dregei*.

#### 8.2. Loudetia simplex–Elionurus muticus Mixed Grassland.

This sub-community is represented by 15 relevés. The soil is a brown loam, mostly sandy. The slope is relatively flat and ranges between 1° and 5°. The percentage rockiness is not as high as in the *Rhus magalismontana–Loudetia simplex* Rocky Grassland. Rocks occur mostly as gravel but some rock sheets may be present. Grasses dominate this sub-community and the few woody species present are scattered and inconspicuous (Figure 6.3).



Figure 6.3. Loudetia simplex-Elionurus muticus Mixed Grassland.

This sub-community is characterised by species group C (Table 6.1). The diagnostic species include the forbs *Chascanum hederaceum* and *Gnidia caffra*. The presence of species from species group E (Table 6.1) also differentiates this community from the *Rhus magalismontana–Loudetia simplex* Rocky Grassland. These species are more typical of the communities representing the *Cymbopogon-Themeda* Veld Type (Acocks 1988) on the deeper soils without rocks and indicate that this community has floristic affinities to the *Eragrostis curvula–Stoebe vulgaris* Degraded Grassland on the Reserve.



Species from species groups A, F, J and M are also well represented. Although *Loudetia simplex*, *Trachypogon spicatus* and *Diheteropogon amplectens* are still dominant, the grasses *Themeda triandra, Elionurus muticus, Eragrostis gummiflua* and *Eragrostis curvula*, are also prominent, indicating the relationship with the communities found on the deeper soils. Prominent forb species include *Xerophyta retinervis* and the woody dwarf shrub *Stoebe vulgaris*, an encroacher species on disturbed soils.

#### 9. Eragrostis curvula–Stoebe vulgaris Degraded Grassland.

The *Eragrostis curvula–Stoebe vulgaris* Degraded Grassland is represented by 47 relevés. This tall anthropogenic grassland community occurs on the relatively flat plains where the slope ranges from 1° to 4°. It is commonly found in somewhat moister lower-lying depressions within the Reserve. Gravel is the only rocky elements in this community. The soil is a deep, not-rocky clay loam, which were ploughed in the past. This community has changed from natural grassland to a disturbed secondary grassland (Figure 6.4) due to previous ploughing or overgrazing. Some of the stands represent old planted pastures. The weedy dwarf shrub *Stoebe vulgaris* and the anthropogenic tall grass *Hyparrhenia hirta* formed dense stands throughout this community indicating disturbance. Although situated within the Bankenveld region, this grassland is rather representative of the *Cymbopogon-Themeda* Veld Type (Acocks 1988), or the Moist Cool Highveld Grassland (Bredenkamp & Van Rooyen 1998).

Species group D (Table 6.1) is characteristic of this community and several diagnostic species were identified. These species include the grasses *Eragrostis chloromelas*, *Hyparrhenia filipendula*, *Imperata cylindrica*, *Andropogon chinensis* and *Cymbopogon excavatus*. Diagnostic forbs are *Helichrysum rugulosum*, *Limeum viscosum*, *Oxalis corniculata*, *Cucumis zeyheri*, *Hypochaeris radicata*, *Conyza podocephala*, *Oxalis obliquifolia*, *Phyllanthus parvulus*, *Solanum sisymbrifolium*, *Gladiolus elliotii*, *Dichapetalum cymosum*, *Nemesia* species, *Striga elegans*, *Ceratotheca triloba*, *Eriosema salignum*, *Polygala hottentotta* and *Vernonia poskeana*. Most of these species are pioneers, indicating that this community is secondary and still in successional stage. Some species, for example *Imperata cylindrica*, *Conyza podocephala* and *Nemesia* species indicate the slightly moister conditions.





Figure 6.4. Eragrostis curvula-Stoebe vulgaris Degraded Grassland.

This community is dominated by the grasses *Eragrostis chloromelas, Eragrostis curvula, Setaria sphacelata, Cynodon dactylon, Hyparrhenia filipendula, Hyparrhenia hirta* and *Digitaria eriantha.* Woody species include the dwarf shrub *Stoebe vulgaris.* Both *Stoebe vulgaris* and *Hyparrhenia hirta* indicate a degraded condition or low successional status.

*Hyparrhenia* species is very useful for thatching purposes but provides poor grazing and becomes more unpalatable later in the growing season (Van Oudtshoorn 2002). A treatment action or management solution to return the veld to a better grazing condition and higher plant species diversity is yet to be found. Disturbed grassland or other disturbed areas such as road reserves or old fields, not cultivated for some years, are usually *Hyparrhenia*-dominated. Although some of these tall grasslands appear to be quite natural, they are mostly associated with an anthropogenic influence from recent or even iron-age times (Bredenkamp & Brown 2003). Very often "natural" *Hyparrhenia*-dominated grasslands occur on ancient lands in the Central Variation of the Bankenveld (Acocks 1988) where the inhabitants had a mosaic of cultivated lands and grazing of domestic stock. These degraded sites developed into to *Hyparrhenia*-dominated grassland, which tends to be stable for a very long time (Bredenkamp & Brown 2003).

*Hyparrhenia*-dominated grassland mostly has low species richness, with only a few other species able to establish or survive in the shade of the dense sward of tall grass. Most of these species are relict pioneers or early seral species (Bredenkamp & Brown 2003). This is



illustrated by the species from species group L (Table 6.1) which include the grasses *Cynodon dactylon, Hyparrhenia hirta* and *Sporobolus africanus*, the weedy forbs *Cyperus esculentus, Pseudognaphaleum luteo-album, Richardia brasiliensis, Cleome monophylla, Verbena bonariensis, Gomphocarpus physocarpus, Bidens pilosa, Schkuhria pinnata, Cleome rubella, Gomphrena celosioides* and *Conyza albida.* 

Examples similar to this type of grassland in the Bankenveld were described from the Jack Scott Nature Reserve (Coetzee 1975), Suikerbosrand Nature Reserve (Bredenkamp & Theron 1978), the eastern Bankenveld (Myburgh 1993) from the Pretoria-Heidelberg-Witbank area (Coetzee 1993, Coetzee *et al.* 1995), Witbank Nature Reserve (Smit *et al.* 1997) and from the Lichtenburg area (Bezuidenhout *et al.* 1994).

## 10. Burkea africana–Eragrostis curvula Bush Clumps.

This community occurs near the sandy plains, close to the foot slopes of the hills, on deep, reddish brown, sandy loam soil. The topography is relatively flat to gently sloping and very little to no rocks occur on the soil surface. This community is represented by 13 relevés. The most conspicuous feature of this community is the *Burkea africana* tree clumps within the grassland (Figure 6.5). These bush clumps are utilised by game for shade and shelter and the deep sandy soil for burrows. Signs of grazing, sleeping and trampling abound under these trees. This contributes to the disturbed nature of the herbaceous layer.

Species group G (Table 1) is diagnostic of this community. The diagnostic species are the woody *Burkea africana*, *Rhus pyroides*, *Euclea crispa*, *Rhus leptodictya*, *Faurea saligna*, *Ilex mitis*, *Terminalia sericea*, *Rhoicissus tridentata* and *Diospyros lycioides*. The diagnostic herbaceous species include *Tagetes minuta*, *Agathisanthemum bojeri*, *Hibiscus calyphyllus* and *Commelina erecta*.

The dominant woody species is *Burkea africana*. The dominant grasses are *Eragrostis curvula*, *Setaria sphacelata* and *Melinis repens*. *Fadogia homblei* is strongly associated with the *Burkea africana* bush clumps. Weedy species of this community include *Tagetes minuta*, *Agathisantemum bojeri*, *Solanum incanum*, *Pseudognaphalium luteo-album*, *Conyza albida*, *Bidens pilosa*, *Gomphocarpus physocarpa* and *Richardia brasiliensis*.

The *Burkea africana – Eragrostis curvula* Bush Clumps community has strong floristic affinity to the Sourish Mixed Bushveld (Acocks 1988) found on sandy plains (Coetzee 1993).





Figure 6.5. Burkea africana – Eragrostis curvula Bush Clumps.

## 11. Eragrostis curvula-Eragrostis plana Moist Degraded Grassland.

This community occurs at localities with moister conditions than the previous grassland communities. Some of the relevés in this community occur on the riverbanks and in the floodplain of the Wilge River (Figure 6.6). It is represented by 23 relevés and species group K is characteristic of this community.

Diagnostic species include the hygrophilous grasses *Cymbopogon nardus*, *Pennisetum sphacelatum* and *Eragrostis plana*, the sedges *Cyperus rotundus* and *Kyllinga alata* and the weedy hygrophilous forbs *Verbena brasiliensis*, *Helichrysum species*, *Oxalis* species and *Cirsium vulgare*.

Dominant grass species include *Eragrostis curvula, Cynodon dactylon, Pennisetum sphacelatum* and *Cymbopogon nardus*. In some relevés *Hyparrhenia hirta* forms dense stands. Prominent herbaceous species include *Verbena bonariensis, Richardia brasiliensis, Pseudognaphalium luteo-album, Cyperus esculentus* and *Cyperus rotundus*.

The invasive alien trees *Eucalyptus camaldudensis* form dense stands next to the Wilge River (Figure 6.7). Other weeds in this community include *Solanum incanum, Conyza albida, Gomphrena celosioides, Schkuhria pinnata, Bidens pilosa, Gomphocarpus physocarpus, Verbena bonariensis, Richardia brasiliensis, Pseudognaphalium luteo-album and Cirsium vulgare. Stoebe vulgaris* is also present. *Eragrostis plana* is an unpalatable grass but the



associated *Cynodon dactylon* is well grazed. Overgrazing and seasonal flooding and drying may cause degradation of this grassland. This can be seen in the dominance of weedy forbs and the presence of *Stoebe vulgaris*.



Figure 6.6. *Eragrostis curvula–Eragrostis plana* Moist Degraded Grassland. The line of trees in the background indicates the Wilge River.



Figure 6.7. *Eucalyptus* stands in the *Eragrostis curvula–Eragrostis plana* Moist Degraded Grassland.



The *Eragrostis curvula–Eragrostis plana* Disturbed Moist Grassland corresponds to the *Eragrostis plana* Moist Grassland of Bredenkamp and Brown (2003). This community is restricted to flat plains and floodplains of rivers with moist deep, poorly drained soils. It is located adjacent to wetlands especially in the east and south of the Bankenveld where the rainfall is high. Coetzee (1993) described this community as *Eragrostis gummiflua–Cynodon dactylon* Grassland.

## 12. Acacia dealbata Riverine Woodland.

This community of alien wattle occurs on the banks of the Wilge River. It forms dense stands encroaching into the natural indigenous vegetation along the River, and only a few herbaceous species grow under these trees (Figure 6.8).



Figure 6.8. Acacia dealbata Riverine Woodland.

Species group O represents this community. *Acacia dealbata* is the dominant and diagnostic species. Other diagnostic species include the grass *Panicum maximum*. *Cynodon dactylon* and *Eragrostis inamoena* are also present.



#### 6.3 References

- ACOCKS, J.P.H. 1988. Veld types of South Africa, 3<sup>rd</sup> edition. Memoirs of the Botanical Survey of South Africa 57: 1–146
- BEZUIDENHOUT, H., BREDENKAMP, G.J. & THERON, G.K. 1994. Syntaxonomy of the vegetation of the Fb land type in the western Transvaal grassland, South Africa. South African Journal of Botany 60: 72-80.
- BREDENKAMP, G.J. & THERON, G.K. 1978. A synecological account of the Suikerbosrand Nature Reserve, Part II: The phytosociology of the Ventersdorp geological system. Bothalia 13: 199-216.
- BREDENKAMP, G.J. & VAN ROOYEN, N. 1998. Rocky Highveld Grassland. In: Low, A.B. & Rebelo, A.G. (eds) Vegetation of South Africa, Lesotho and Swaziland. Department of Environmental Affairs and Tourism, Pretoria.
- BREDENKAMP, G.J. & BROWN, L. 2003. A reappraisal of Acocks' Bankenveld: origin and diversity of vegetation types. South African Journal of Botany 69(1): 7–26.
- COETZEE, B.J. 1974. A phytosociological classification of the vegetation of the Jack Scott Nature Reserve. Bothalia 11: 329-347.
- COETZEE, B.J. 1975. A phytosociological classification of the Rustenburg Nature Reserve. Bothalia 11: 561-580.
- COETZEE, J.P. 1993. Phytosociology of the Ba and Ib land types in the Pretoria-Witbank-Heidelberg area. MSc Thesis. University of Pretoria, Pretoria.
- COETZEE, J.P., BREDENKAMP, G.J. & VAN ROOYEN, N. 1995. Plant communities of the Sub-humid Cool Temperate Mountain Bushveld in the Pretoria Witbank Heidelberg area. South African Journal of Botany 61: 114-122
- GROBLER, C.H., BREDENKAMP, G.J. & BROWN, L.R. 2002. Natural woodland vegetation and plant species richness of the urban open spaces in Gauteng, South Africa. Koedoe 45: 19-34.



- MYBURGH, W.J. 1993. Die fitososiologie van die suurgrasveld in die suid-oos Transvaalse Hoëveld. MSc Thesis. University of Pretoria, Pretoria.
- SMIT, C.M., BREDENKAMP, G.J., VAN ROOYEN, N., VAN WYK, A.E. & COMBRINCK, J.M. 1997. Vegetation of the Witbank Nature Reserve and its importance for conservation of threatened Rocky Highveld Grassland. Koedoe 40(2): 85-104.

VAN OUDTSHOORN, F. 2002. Guide to grasses of southern Africa. Briza Publications.

WERGER, M.J.A. & COETZEE, B.J. 1978. The Sudano-Zambezian region. In: Werger MJA (ed) Biogeography and ecology of southern Africa Vol 1. Dr W Junk, The Hague.



# 7 DESCRIPTION OF WETLANDS COMMUNITIES

This chapter describes the wetland communities of Ezemvelo Nature Reserve. Wetlands differ from other plant communities by their waterlogged soil conditions, and the presence of species adapted to this habitat.

## 7.1 Classification

The wetlands of the Ezemvelo Nature Reserve are represented by 36 relevés. The results of the classification are given in a phytosociological table (Table 7.1). The floristic analysis resulted in the identification of 10 wetland communities. These are classified as follows:

- 13. Hyparrhenia tamba–Imperata cylindrica–Paspalum urvillei Dry Disturbed Wetland.
- 14. Ischaemum fasciculatum Wetland.
- 15. Pennisetum macrourum Wetland.
- 16. Typha capensis-Paspalum urvillei Wetland.
- 17. Imperata cylindrica Seepage Wetland.
- 18. Paspalum urvillei-Eragrostis inamoena Mariscus keniensis Narrow Rocky Wetland.
- 19. Leersia hexandra-Eragrostis plana Wetland.
- 20. Floscopa glomerata-Leersia hexandra Drainage Line Wetland.
- 21. Phragmites australis-Thelypteris confluens Tall Dense Wetland.
- 22. Schoenoplectus corymbosus Wetland.

## 7.2 Description of plant communities

The wetlands on the Reserve occur adjacent to rivers, streams and as seepages. The soil is saturated with water and the plants are hydrophilic, i.e. adapted to living in water-saturated conditions. The most common plant species of the wetlands is the grass *Paspalum urvillei*. The number of species occurring within every wetland community is less than in the adjoining grassland and the rocky and woodland communities within the Reserve.



Table 7.1. Phytosociological table of the wetland communities on Ezemvelo Nature Reserve.





## 13. Hyparrhenia tamba–Imperata cylindrica–Paspalum urvillei Dry Disturbed Wetland.

This grass-dominated wetland community (Figure 7.1) occurs on areas adjacent to the terrestrial grassland, on the driest soil conditions of all the wetland communities found on the Reserve. It is represented by five relevés and is characterised by species group A (Table 7.1).



Figure 7.1. *Hyparrhenia tamba–Imperata cylindrica–Paspalum urvillei* Dry Disturbed Wetland.

The grasses *Hyparrhenia tamba* and *Eragrostis chloromelas* are diagnostic species, as well as the sedges *Kyllinga alba* and *Cyperus esculentis* and the forbs *Cleome maculata*, *Conyza albida*, *Cirsium vulgare* and *Helichrysum rugulosum* and the dwarf shrub *Stoebe vulgaris*. Noteworthy is that the forb species, as well as *Stoebe vulgaris* and *Eragrostis chloromelas* can be considered as pioneer or lower successional species, indicating the low successional status of this wetland.

*Hyparrhenia tamba, Imperata cylindrica* and *Paspalum urvillei* are the dominant grasses. Other prominent species include *Hibiscus calyphyllus*, *Verbena bonariensis* and the sedge *Kyllinga alba.* 

Although this vegetation is classified with the wetlands of the Reserve, this vegetation may also be regarded as moist grassland, rather than wetland.



## 14. Ischaemum fasciculatum Wetland.

*Ischaemum fasciculatum* forms dense stands (Figure 7.2) forms dense stands in this wetland community. It occurs next to streams on wet clay soils where and is represented by four relevés.



Figure 7.2. Ischaemum fasciculatum Wetland.

Species group B (Table 7.1) characterises this community. The diagnostic species are the grasses *Ischaemum fasciculatum* and *Miscanthus junceus* and the forbs *Nidorella anomala* and the dwarf shrub *Morella serrata*.

The grass *Ischaemum fasciculatum* forms dense stands and is the dominant species of this community. Another grass species that may be locally present in this community is *Miscanthus junceus*. *Verbena bonariensis* may also be present.

## 15. Pennisetum macrourum Wetland.

The *Pennisetum macrourum* Wetland community occurs in standing water next to shallow streams where the soil type is dark clay. Four relevés represent this community. *Pennisetum macrourum* is the dominant species (Figure 7.3).

Species group C (Table 7.1) is characteristic of this community. The diagnostic species are the grass *Pennisetum macrourum*, the sedge *Mariscus congestus* and the forb *Oldenlandia lancifolia*. Prominent sedges are *Mariscus congestus* and *Mariscus keniensis*.





Figure 7.3. Pennisetum macrourum Wetland.

## 16. Typha capensis–Paspalum urvillei Wetland

This wetland community occurs in standing water, on the edges of water bodies. It is represented by five relevés. *Typha capensis* is very prominent (Figure 7.4).



Figure 7.4. Typha capensis-Paspalum urvillei Wetland.



This community is characterised by species group E (Table 7.1). Diagnostic species are *Typha capensis*, the sedge *Kyllinga alata* and the weedy forb *Verbena brasiliensis*. The dominant species are *Typha capensis* and the grasses *Leersia hexandra* and *Paspalum urvillei*. The prominent herbaceous species are *Persicaria attenuata* and the sedge *Kyllinga alata*.

Smit *et al.* (1997) described this community as *Typha capensis–Agrostis lachnanta* Marshland from the Witbank Nature Reserve.

## 17. Imperata cylindrica Seepage Wetland

This community occurs on somewhat drier conditions on the outer edge of wetland vegetation where the soil is a brown clay loam. It is represented by two relevés.

Species group G (Table 7.1) is characteristic of this community and the only diagnostic species is *Imperata cylindrica* which is also the dominant species (Figure 7.5). Other species include the grass *Paspalum urvillei* and the dwarf shrub *Stoebe vulgaris*.



Figure 7.5. Imperata cylindrica Seepage Wetland.



# 18. *Paspalum urvillei–Eragrostis inamoena–Mariscus keniensis* Narrow Rocky Wetland.

Rocky slopes in or next to a narrow stream in a narrow kloof forms the habitat for this community (Figure 6.6). It is represented by four relevés and characterised by species group H (Table 7.1).

The diagnostic species of this wetland community are the grasses *Eragrostis inamoena* and *Paspalum scrobiculatum* and the sedges *Fimbristylis dichotoma*, *Fuirena pubescens* and *Cyperus denudatus*. The dominant grasses are *Eragrostis inamoena*, *Paspalum urvillei* and *Leersia hexandra*. The dominant sedge is *Mariscus keniensis*. No herbaceous species other than grasses and sedges are found in this community.



Figure 7.6. *Paspalum urvillei–Eragrostis inamoena–Mariscus keniensis* Narrow Rocky Wetland.

## 19. Leersia hexandra-Eragrostis plana Wetland.

This community occurs in clay soil in a standing pool of water. It is represented by a single relevé. Species group J (Table 7.1) is characteristic of this community. The only diagnostic species is *Eragrostis plana*. It is dominated by the two grasses *Leersia hexandra* and *Eragrostis plana*.

The Leersia hexandra–Eragrostis plana Wetland is also described by Coetzee (1993) as Leersia hexandra–Eragrostis plana Wetland. This wetland occurs in permanently water-saturated conditions.



## 20. Floscopa glomerata-Leersia hexandra Drainage Line Wetland.

This community occurs in the water of shallow drainage lines on the Reserve (Figure 7.7). *Floscopa glomerata* is prominent (Figure 7.8). It is represented by five relevés.



Figure 7.7. Leersia hexandra in the foreground and Typha capensis in the background.



Figure 7.8. Floscopa glomerata-Leersia hexandra Drainage Line Wetland.



This community is characterised by species group K (Table 7.1). Diagnostic species are *Floscopa glomerata*, the alien grass *Pennisetum clandestinum* and *Juncus* species and *Pycreus nitidus*. The dominant herbaceous species is *Floscopa glomerata*, *Persicaria lapathifolia* and *Juncus* species. Dominant grasses are *Leersia hexandra*, *Bothriochloa insculpta*, *Agrostis lachnantha* and *Paspalum urvillei* and a prominent sedge is *Schoenoplectus corymbosus*.

## 21. Phragmites australis – Thelypteris confluens Tall Dense Wetland.

This community occurs in the wide, deep streams of the Reserve. It is dominated by tall dense stands of the reed *Phragmites australis* and it is represented by six relevés.

Species group N (Table 7.1) is characteristic of this community. This community is totally dominated by the diagnostic and conspicuous, tall reed *Phragmites australis*. The fern *Thelypteris confluens* is also diagnostic.



Figure 7.9. Phragmites australis-Thelypteris confluens Tall Dense Wetland.

*Phragmites australis* dominated reed communities are widespread in southern Africa, and also found in other parts of the world (Rickey & Anderson 2004). When disturbance takes place or there is a change in the chemical composition of the water or soil or hydrological



regime this species forms a monostand that can eradicate other wetland species (Marks *et al.* 1994).

Bloem (1988) found this community on the Verlorenvalei Nature Reserve north of Dullstroom, Mpumalanga. The community grew in water deeper than 30cm.

## 22. Schoenoplectus corymbosus Wetland.

This sedge dominated community occurs in streams on clay soils. It is totally dominated by the sedge *Schoenoplectus corymbosus* (Figure 7.9), which is also the only diagnostic species.



Figure 7.10. Schoenoplectus corymbosus Wetland.



## 7.3 References

- BLOEM, K.J. 1988. A plantsosiological study of the Verlorenvalei Nature Reserve, Transvaal. MSc Thesis. University of Pretoria, Pretoria.
- COETZEE, J.P. 1993. Phytosociology of the Ba and Ib land types in the Pretoria-Witbank-Heidelberg area. MSc Thesis. University of Pretoria, Pretoria.
- MARKS, M., LAPIN, B. & RANDALL, J. 1994. *Phragmites australis (P. communis)*: Threats, management and monitoring. Natural Areas Journal 14(4): 285-294.
- RICKEY, M.A. & ANDERSON, R.C. 2004. Effects of nitrogen addition on the invasive grass *Phragmites australis* and a native competitor *Spartina pectinata*. Journal of Applied Ecology 41: 888-896.
- SMIT, C.M., BREDENKAMP, G.J., VAN ROOYEN, N., VAN WYK, A.E. & COMBRINCK, J.M. 1997. Vegetation of the Witbank Nature Reserve and its importance for conservation of threatened Rocky Highveld Grassland. Koedoe 40(2): 85-104.



## 8 DISCUSSION

## 8.1 Introduction

The Bankenveld Veld Type consists of a variety of vegetation types and is quite heterogeneous in terms of floristic and plant community composition, even representing different biomes (Bredenkamp & Brown 2003). It is therefore not unusual for the Ezemvelo Nature Reserve to have a large diversity in habitats occurring in a mosaic distribution pattern. The results of this study confirm to the statement of Bredenkamp and Brown (2003) that Bankenveld can be interpreted as "a mosaic of grassland and woodland communities controlled by (micro-) climatic conditions that exist in the topographically heterogeneous landscape". Both the grassland and savanna biomes, as well as the forest biome, contributed to the floristic diversity of the Bankenveld and there is a large overlap in species composition in the grassland and woodland communities, especially on geologically similar substrates (Bredenkamp 1975; Bredenkamp & Theron 1978; Bredenkamp & Brown 2003).

The vegetation of Ezemvelo Nature Reserve includes grassland on the plains, wetlands in the floodplains and streams and woodland vegetation on the slopes of the ridges and hills, while elements of forest may be found in the deep valleys along the Wilge River (Figure 8.1).

The vegetation data was classified using TWINSPAN as discussed in Chapter 4 to produce a first approximation of the plant communities. The large phytosociological table was divided into three separate tables to give a more accurate and easily representable analysis of the plant communities. These tables represent the rocky and woodland communities, the grassland and the wetland. The vegetation of Ezemvelo Nature Reserve was classified into 22 plant communities, indicating the diversity of habitats and floristics within the Reserve. Two of the communities could be subdivided in to two sub-communities. The results of this classification are confirmed by the results obtained through an ordination of the data. The results are ecologically interpretable and confirm and correspond to the results of other studies in the Grassland Biome and Bankenveld Veld Type.

## 8.2 Classification

Applying the Braun-Blanquet phytosociological method, 22 major plant communities could be identified. A schematic representation of the hierarchical classification and the associated environmental characteristics of the plant communities are given in Figure 8.2.



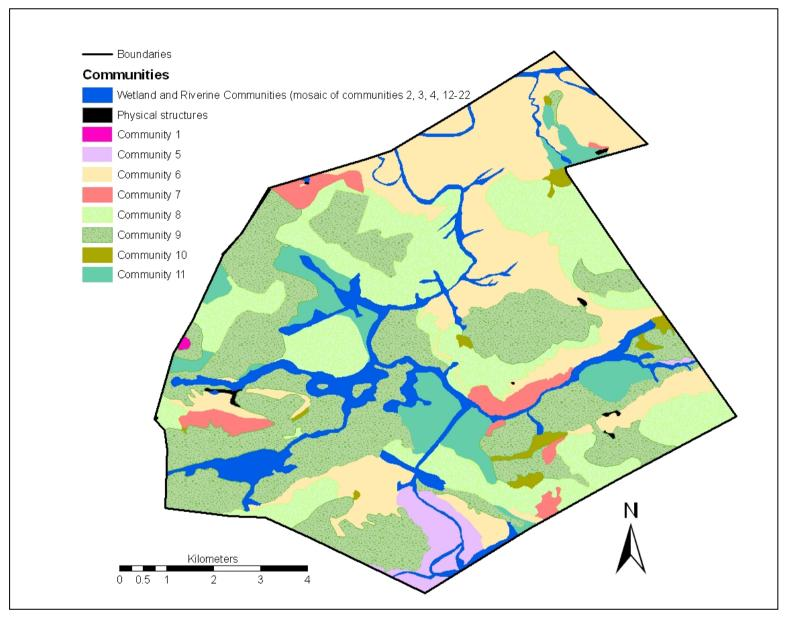


Figure 8.1. Distribution of plant communities on Ezemvelo Nature Reserve.



The first division was between the wetland and terrestrial communities. The wetland differs from the terrestrial communities due to their very specific species composition and their waterlogged habitat conditions. The wetland communities can be divided into deep water communities and shallow water communities.

The first division between the terrestrial communities separated the *Frithia humulis– Microchloa caffra* Quartz Community (Community 1) from the rest of the terrestrial plant communities found on the Reserve. The remaining communities can be divided into woodland and grassland communities. The results of the floristic classification generally correlate well to the differences in physical environmental parameters. The woody vegetation can be divided between vegetation growing on wet, deep soil and vegetation growing on drier, shallow and rocky soil. The grassland vegetation can be divided between dry communities and wet communities.



## Vegetation of the Ezemvelo Nature Reserve

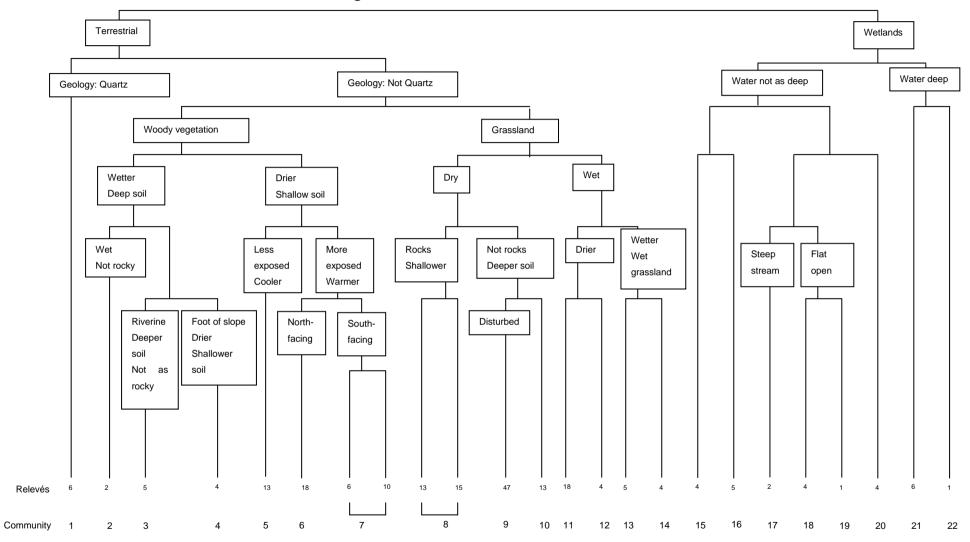


Figure 8.2. Dendrogram illustrating the hierarchical classification of the communities on Ezemvelo Nature Reserve.



#### 8.3 Synoptic Table

The grassland, wetland, as well as rocky and woodland vegetation of Ezemvelo Nature Reserve were analysed and described separately. To determine the floristic relationships between these three different vegetation types (based on growth form, habitat and species composition) a synoptic table of all 22 communities was prepared (Table 8.1). This table shows the floristic relationships between the different communities and simplifies any effort to identify similarities in habitat. Comparisons could indicate how different communities could be grouped together, especially with the aim of management of the Reserve.

The *Combretum erythrophyllum–Panicum maximum* Riverine Woodland (Community 3) and the *Acacia caffra–Celtis africana* Bush Clumps (Community 4) are floristically related (species group E, Table 8.1). This may be ascribed to the deep and organic substrates of these communities.

The Acacia caffra–Celtis africana Bush Clumps (Community 4) is also floristically related to the Burkea africana–Ochna pulchra–Croton gratissimus North-facing Slope Woodland (Community 6) (species group K, Table 8.1). This shows its floristic affinity with the vegetation of the north-facing slopes.

Loudetia simplex–Diheteropogon amplectens Rocky Open Shrubland (Community 7) is related to the Burkea africana–Ochna pulchra–Croton gratissimus North-facing Slope Woodland (Community 6) (species group M, T, U& AC, Table 8.1) and the Heteropyxis natalensis-Pteridium aquilinum Sheltered Woodland (Community 5) (species group N, Table 8.1). This indicates the rocky habitat and the presence of woody trees and shrubs in all communities.

The Loudetia simplex–Trachypogon spicatus Rocky Highveld Grassland (Community 8) is floristically related to the Burkea africana–Ochna pulchra–Croton gratissimus North-facing Slope Woodland (Community 6) and the Loudetia simplex–Diheteropogon amplectens Rocky Open Shrubland (Community 7) (species groups S, T, X & AB Table 8.1). This shows its relation to the rocky communities and confirming a floristic relationship between grassland and savanna communities occurring on similar geological substrates, as was shown by Bredenkamp (1975) and Bredenkamp and Theron (1978). This community is also related to the *Eragrostis curvula–Stoebe vulgaris* Degraded Grassland (Community 9) (species groups W & X, Table 8.1), the Burkea africana-Eragrostis curvula Bush Clumps (community 10)



(species groups AA, AB, AE, AK & BI, Table 8.1) and the *Eragrostis curvula-Eragrostis plana* Moist Degraded Grassland (community 11) (species groups AH, AI & BI, Table 8.1) which is why it was classified with the grasslands.

The *Burkea africana–Eragrostis curvula* Bush Clumps (Community 10) is furthermore also floristically related to the woodland communities (species groups AC, AD, AE, AH & AO, Table 8.1). The *Acacia dealbata* Riverine Woodland is related to the riverine woodland communities (*Combretum erythrophyllum–Panicum maximum* Riverine Woodland (Community 3) and *Acacia caffra–Celtis africana* Bush Clumps (Community 4)) situated on moist deep soil (Species Group AL, AM & AN, Table 8.1).

The wetland communities are related to grassland communities, mostly through the presence of herbaceous species.



Table 8.1. Synoptic table of the communities of the Ezemvelo Nature Reserve.









#### 8.4 Ordination and habitat interpretation

The classification is supported by the results of the DECORANA ordination done by using the programme PCOrd. The ordination provides a further understanding of the vegetation and associated habitat gradients between plant communities (Figure 8.3). The results of an ordination indicate the position of the relevés in a multi-dimensional space, with the relevés that are floristically most similar projected close to each other, while relevés that are very different projected far from each other. The result is therefore a gradient of relevés, with the most different relevés positioned at the poles of the axes and all other relevés positioned somewhere in between.

Although the different communities are largely restricted to specific areas in the ordination diagram, the clustering towards the left hampered interpretation of floristic relationships, and also the relationships between plant communities and environmental factors. Due to the strong discontinuity shown in the ordination diagram, between the *Frithia humulis–Microchloa caffra* Quartz Community and the rest of the communities indicating that these communities are floristically quite different, it was decided to conduct the ordinations of the rest of the communities separately.

A DECORANA ordination (Figure 8.3) of all the relevés except the *Frithia humulis– Microchloa caffra* Quartz Community shows the wetland communities clearly separated from the terrestrial communities. The wetland communities are numbered as Communities 14 and 15 (Communities 15 – 22 were grouped as Community 15 as PCOrd only provides the option of 15 Communities). There is no clear division between these communities but rather a moisture gradient from left to right. The grassland and woodland communities are clustered towards the left. This confirms the statement of Bredenkamp (1975), Bredenkamp & Theron (1975) and Bredenkamp and Brown (2003) that a close affinity exists between certain grassland and bushveld communities, especially if these communities exist on the same geological substrate.

Separate DECORANA ordinations were prepared for the rocky and woodland communities, the grassland communities and the wetland communities (Fig 8.4, 8.5 and 8.6 respectively). These will be discussed separately below. The limited habitat data that was collected were used to interpret the results obtained from the DECORANA ordination.



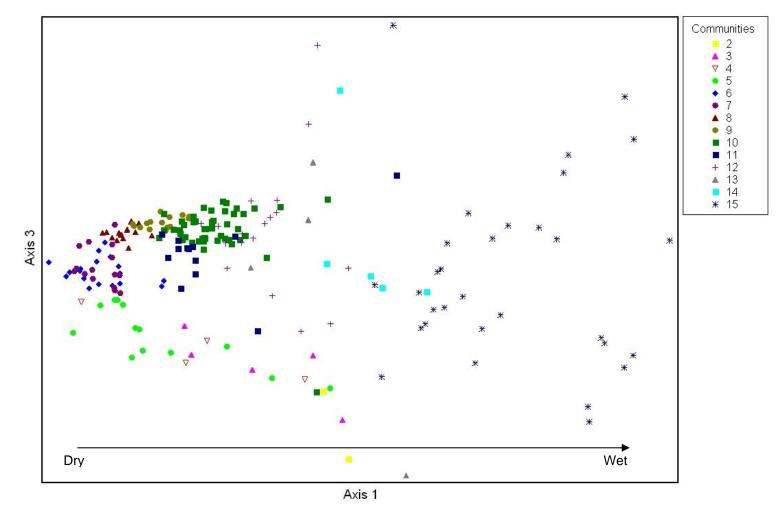


Figure 8.3. DECORANA ordination of all the relevés except the *Frithia humulis–Microchloa caffra* quartz community, with the communities overlain.



## 8.4.1 Rocky and Woodland Communities

The woodlands of the Ezemvelo Nature Reserve are characterised by trees and shrubs. The woody vegetation can be divided into vegetation on the slopes of the ridges and hills and the vegetation on the foot of slopes and along the rivers, where the soil is deeper than on the rocky slopes. The succulent nature and quartz gravelly habitat of the *Frithia humulis–Microchloa caffra* Community on Quartz is completely different from the rest of the vegetation.

The woody and rocky vegetation was divided into seven communities:

- 1. Frithia humulis-Microchloa caffra Community on Quartz.
- 2. Populus X canescens Dense Woodland.
- 3. Combretum erythrophyllum–Panicum maximum Riverine Woodland.
- 4. Acacia caffra-Celtis africana Bush Clumps on Foot of Slopes.
- 5. Heteropyxis natalensis-Pteridium aquilinum Sheltered Woodland.
- 6. Burkea africana–Ochna pulchra–Croton gratissimus North-facing Slope Woodland.
- 7. Loudetia simplex–Diheteropogon amplectens Rocky Open Shrubland.

The floristic data of the woodlands and rocky areas was subjected to DECORANA ordination and the results of this ordination are displayed in Figure 8.4.

The *Frithia humulis–Microchloa caffra* quartz community and *Populus X canescens* Dense Woodland community were omitted from this ordination as they skew the results of the ordination. This disguises the differences between the other relevés. Some discontinuity can be observed between the plant communities; however the general trend is that of an environmental gradient. To the right of the diagram is the *Combretum erythrophyllum–Panicum maximum* Riverine Woodland which occurs on the banks of the Wilge River as well as the *Acacia caffra–Celtis africana* Bush Clump which occurs on the foot of slopes on deeper alluvial soils. Deep, organic soil forms the habitat for both these communities.



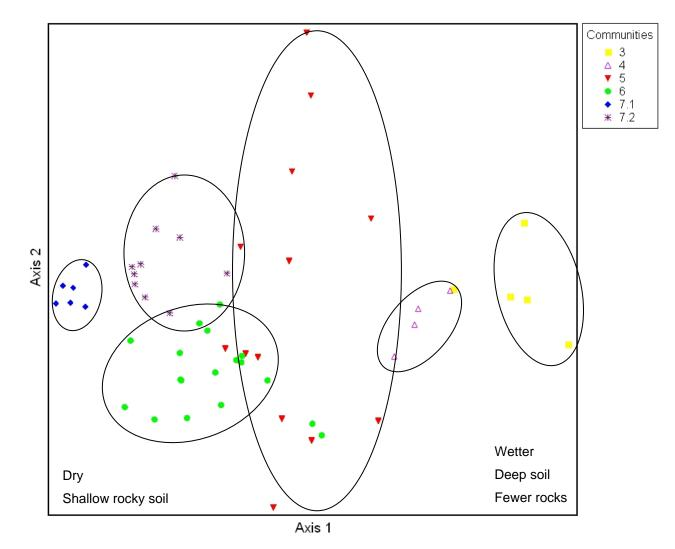


Figure 8.4. DECORANA ordination of the woodland and rocky communities of Ezemvelo Nature Reserve.



The Loudetia simplex–Diheteropogon amplectens Rocky Highveld Grassland occurs on the left of the diagram. This sub-community occurs on rock sheets with shallow soil. The Burkea africana–Ochna pulchra–Croton gratissimus North-facing Slope Woodland and Loudetia simplex–Protea caffra South-facing Open Shrubland is situated to the right of the Loudetia simplex–Diheteropogon amplectens Rocky Highveld Grassland. This community and sub-community differ from the Loudetia simplex–Diheteropogon amplectens Rocky Highveld Grassland by preferring to be situated between boulders and on steeper slopes.

The *Heteropyxis natalensis–Pteridium aquilinum* Sheltered Woodland is situated in the middle of the ordination diagram. It is very diverse in species and its location on the Ezemvelo Nature Reserve. To the top of the diagram are the relevés dominated by *Pteridium aquilinum*.

The first axis denotes soil depth and rockiness of which two groups of communities can be distinguished: the communities occurring in the deep soil near the rivers and the communities that occur on the slopes and crest of the Reserve, where shallow soil can be found between the boulders.

## 8.4.2 Grassland Communities

The grassland communities occur on the exposed plains and hill crests of the Reserve. They are situated on the areas with deeper soil and less rockiness than the rocky and woodland communities and prefer areas drier than the wetlands. This vegetation type is dominated by grasses and forbs although shrubs and trees also occur. These trees occur localised in specific habitats. For example, *Burkea africana* occurs on the deep red sandy soil near the foot of hills and *Acacia dealbata* and *Eucalyptus camaldudensis* near the rivers. Grass species that are common throughout the Ezemvelo Nature Reserve grassland are *Eragrostis curvula, Elionurus muticus, Setaria sphacelata* and *Melinis repens*.

The grassland vegetation can be divided in the following five communities: 8. *Loudetia simplex–Trachypogon spicatus* Rocky Highveld Grassland Major Community



- 8.1 Rhus magalismontana-Loudetia simplex Rocky Grassland
- 8.2. Loudetia simplex-Elionurus muticus Mixed Grassland
- 9. Eragrostis curvula-Stoebe vulgaris Degraded Grassland
- 10. Burkea africana-Eragrostis curvula Bush Clumps
- 11. Eragrostis curvula-Eragrostis plana Moist Degraded Grassland
- 12. Acacia dealbata Riverine Woodland

The floristic data of the grasslands were subjected to DECORANA ordination and the results of this ordination are displayed in Figures 8.5. Some relevés were omitted from this ordination as they cause the rest of the relevés to cluster together which prevents any interpretation of the differences between the relevés. These relevés are numbers 111, 114, 151, 171 185, 189 and 201. After removal of the relevés it was found that the communities are more or less grouped together with a general trend of a moisture and rockiness environmental gradient.

The Loudetia simplex–Trachypogon spicatus Rocky Grassland is situated to the right of the diagram. The soil of this community is shallow and plants establish between the rock sheets. The *Eragrostis curvula–Cynodon dactylon* Moist Degraded Grassland and *Burkea africana-Eragrostis curvula* Bush Clumps occur to the left of the diagram. Both of these communities occur on deeper soil without rocks. Therefore it can be concluded that environmental gradient on the first axis is associated with soil depth and rockiness. The relevés to the bottom of the diagram is located in a wet habitat contrary to the relevés to the top of the diagram in a drier habitat.



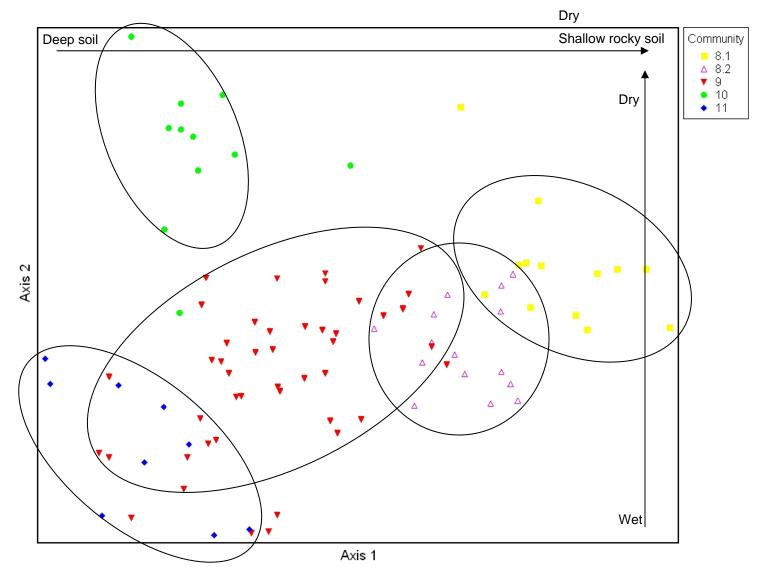


Figure 8.5. DECORANA ordination of the grassland communities of Ezemvelo Nature Reserve, with the communities overlaid.



#### 8.4.3 Wetland Communities

The wetlands on Ezemvelo Nature Reserve are characterised by sedges and hydrophillic grasses. It is found on floodplains and around the streams and rivers on the Reserve. It is difficult to interpret differences between these communities ecologically and to link them to differences in environmental characteristics.

Ten wetland communities were identified on the Ezemvelo Nature Reserve:

- 13. Hyparrhenia tamba–Imperata cylindrica–Paspalum urvillei Dry Disturbed Wetland.
- 14. Ischaemum fasciculatum Wetland.
- 15. Pennisetum macrourum Wetland.
- 16. Typha capensis-Paspalum urvillei Wetland.
- 17. Imperata cylindrica Seepage Wetland.
- 18. Paspalum urvillei–Eragrostis inamoena–Mariscus keniensis Narrow Rocky Wetland.
- 19. Leersia hexandra-Eragrostis plana Wetland.
- 20. Floscopa glomerata-Leersia hexandra Drainage Line Wetland.
- 21. Phragmites australis-Thelypteris confluens Tall Dense Wetland.
- 22. Schoenoplectus corymbosus Wetland.

On the left of the diagram (Figure 8.6) are the *Hyparrhenia tamba–Imperata cylindrica– Paspalum urvillei* Dry Disturbed Wetland and the *Ischaemum fasciculatum* Wetland. During the classification these two communities were grouped with the grasslands. However, their environmental characteristics and species composition corresponds more with the wetlands and therefore they are described as wetlands. To the right of the diagram are the *Phragmites australis–Thelypteris confluens* Tall Dense Wetland and all the other communities are grouped towards the centre of the diagram.

The ordination represents a gradient from the left of the diagram, which is moist grassland, to the right of the diagram, which represents wet, deeper streams. This is representative of the environmental conditions present on Ezemvelo Nature Reserve. It is interesting to note that the wetland communities are widely scattered over the ordination diagram indicating large floristic differences between them. Wetland communities are often dominated by a single or only a few species, with a low species richness, resulting in totally different communities with little shared relationships. This confirms the results of Bloem (1988) and Cilliers & Bredenkamp (2003).



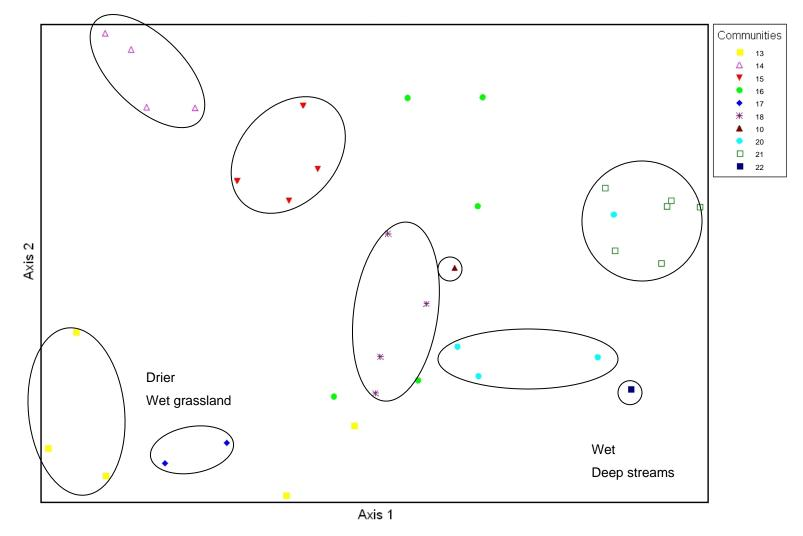


Figure 8.6. DECORANA ordination of the wetland communities on Ezemvelo Nature Reserve.



#### 8.5 References

- BLOEM, K.J. 1988. A plantsosiological study of the Verlorenvalei Nature Reserve, Transvaal. MSc Thesis. University of Pretoria, Pretoria.
- BREDENKAMP, G.J. 1975. 'n Plantsosiologiese studie van die Suikerbosrandnatuurreservaat. MSc Thesis. University of Pretoria, Pretoria.
- BREDENKAMP, G.J. & THERON, G.K. 1978. A synecological account of the Suikerbosrand Nature Reserve, Part II: The phytosociology of the Ventersdorp geological system. Bothalia 13: 199-216.
- BREDENKAMP, G.J. & BROWN, L. 2003. A reappraisal of Acocks' Bankenveld: origin and diversity of vegetation types. South African Journal of Botany 69(1): 7–26.
- CILLIERS, S.S. & BREDENKAMP, G.J. 2003. Vegetation of inland endorheic pans in the North-West Province, South Africa. Phytocoenologia 33: 289-308.



# 9 CONCLUSION

A plant community consists of a combination of abiotic factors such as soil, rockiness and climate and biotic factors such as plant and animal species composition with each element influencing another. Therefore a plant community can be seen as an ecosystem and these should be managed effectively to ensure the future well-being of the organisms. The plant communities of the Ezemvelo Nature Reserve were identified, described and ecologically interpreted, resulting in a detailed vegetation map. Therefore, the objectives of the study were satisfactorily attained. The information gained in this thesis will contribute to the information available for managing the Reserve and will aid in the development of a game management plan, including carrying capacity and management of grazing.

The Braun-Blaunquet approach proved to be an accurate and effective way to identify and classify plant communities based on their floristics. An ordination was successfully used to confirm and refine the classification and to determine any environmental gradients. All plant communities could be related to specific environmental conditions and the communities are therefore floristically and ecologically distinguishable and interpretable. Most of the plant communities identified in this study were also described from other localities.

The vegetation of Ezemvelo Nature Reserve is typical of Bankenveld/Rocky Highveld Grassland veld type (Acocks 1988; Bredenkamp & Van Rooyen 1998) although some grassland communities correspond to the *Cymbopogon–Themeda* veld type (Acocks 1988). The results of this study confirm to the statement of Bredenkamp and Brown (2003) that Bankenveld can be interpreted as a mosaic of grassland and woodland communities in a topographically heterogeneous landscape with heterogeneous microclimatic conditions. Floristic elements of the grassland, savanna and forest biomes are present on the Reserve which confirms the statement of Bredenkamp (1975), Bredenkamp & Theron (1978) and Bredenkamp & Brown (2003) that there is a large overlap in the species composition of grassland and woodland communities, especially on geologically similar substrates.

As large areas of the Reserve, specifically the ridges, Wilge River and wetlands, are in a good condition and provide habitat for many plant and animal species, the future management and conservation of Ezemvelo Nature Reserve are important. It is recommended that the numerous alien and invasive species such as *Populus x canescens* and *Eucalyptus camaldudensis* on the Reserve be eradicated, with follow-up measures to ensure the veld returns to its natural condition. It is also recommended that the optimal



stocking rates for the Reserve be determined to prevent overgrazing and further degradation of degraded areas and future degradation in the natural vegetation.



#### 9.1 References

- ACOCKS, J.P.H. 1988. Veld types of South Africa, 3<sup>rd</sup> edition. Memoirs of the Botanical Survey of South Africa 57: 1–146.
- BREDENKAMP, G.J. 1975. 'n Plantsosiologiese studie van die Suikerbosrandnatuurreservaat. MSc Thesis. University of Pretoria, Pretoria.
- BREDENKAMP, G.J. & THERON, G.K. 1978. A synecological account of the Suikerbosrand Nature Reserve, Part I: The phytosociology of the Witwatersrand geological system. Bothalia 12: 513-529.
- BREDENKAMP, G.J. & VAN ROOYEN, N. 1998. Rocky Highveld Grassland. In: Low, A.B. & Rebelo, A.G. (eds) Vegetation of South Africa, Lesotho and Swaziland. Department of Environmental Affairs and Tourism, Pretoria.
- BREDENKAMP, G.J. & BROWN, L. 2003. A reappraisal of Acocks' Bankenveld: origin and diversity of vegetation types. South African Journal of Botany 69(1): 7–26.



# **10 REFERENCES**

- ACOCKS, J.P.H. 1988. Veld types of South Africa, 3<sup>rd</sup> edition. Memoirs of the Botanical Survey of South Africa 57: 1–146.
- ANDERSON, J.M. (ed). 2001. Towards Gondwana Alive, Vol 1. Assoc. eds. Berger, L., De Wit, M., Fatti, L.P., Holm, E., Rubidge, B., Smith, G., Thackeray, F. & Van Wyk, B. Gondwana Alive Society, Pretoria.
- BEHR, C.M. & BREDENKAMP, G.J. 1988. A phytosociological classification of the vegetation of the Witwatersrand National Botanic Garden. South African Journal of Botany 54: 525-533.
- BESTER, S.P. 1998. Vegetation and flora of the Southern Drakensberg escarpment and adjacent areas. M.Sc.Thesis. University of Pretoria, Pretoria.
- BEZUIDENHOUT, H. 1988. 'n Plantsosiologiese studie van die Mooirivieropvangsgebied Transvaal. MSc Thesis. Potchefstroom University for Higher Christian Education, Potchefstroom.
- BEZUIDENHOUT, H., BREDENKAMP, G.J. & ELSENBROEK, J.H. 1988. Die plantegroei van die alkaligraniet en aangrensende kwartsiet in die Vredefortkoepel noordwes van Parys. Suid-Afrikaanse Tydskrif vir Natuurwetenskap en Tegnologie 7: 4-9.
- BEZUIDENHOUT, H. & BREDENKAMP, G.J. 1991. The vegetation of the Bc Land Type in the western Transvaal grassland, South Africa. Phytocoenologia 19: 497-518.
- BEZUIDENHOUT, H. 1993. Syntaxonomy and Synecology of Western Transvaal grasslands. PhD Thesis. University of Pretoria, Pretoria.
- BEZUIDENHOUT, H., BREDENKAMP, G.J. & THERON, G.K. 1994a. A Braun-Blanquet reclassification of the Bankenveld grassland in the Lichtenburg area, south-western Transvaal. South African Journal of Botany 60: 297-305.



- BEZUIDENHOUT, H., BREDENKAMP, G.J. & THERON, G.K. 1994b. Syntaxonomy of the vegetation of the Fb land type in the western Transvaal grassland, South Africa. South African Journal of Botany 60: 72-80.
- BLOEM, K.J. 1988. A plantsosiological study of the Verlorenvalei Nature Reserve, Transvaal. MSc Thesis. University of Pretoria, Pretoria.
- BOND, W.J. & MIDGLEY, G.F. 2000. A proposed CO<sub>2</sub>-controlled mechanism of woody plant invasion in grasslands and savannas. Global Change Biology 6:865-869.
- BREDENKAMP, G.J. 1975. 'n Plantsosiologiese studie van die Suikerbosrandnatuurreservaat. MSc Thesis. University of Pretoria, Pretoria.
- BREDENKAMP, G.J. & THERON, G.K. 1978. A synecological account of the Suikerbosrand Nature Reserve, Part I: The phytosociology of the Witwatersrand geological system. Bothalia 12: 513-529.
- BREDENKAMP, G.J. & THERON, G.K. 1978. A synecological account of the Suikerbosrand Nature Reserve, Part II: The phytosociology of the Ventersdorp geological system. Bothalia 13: 199-216.
- BREDENKAMP, G.J. 1982. 'n Plantekologiese studie van die Manyeleti-Wildtuin. DSc Thesis. University of Pretoria, Pretoria.
- BREDENKAMP, G.J. & VAN ROOYEN, N. 1998. Rocky Highveld Grassland. In: Low, A.B. & Rebelo, A.G. (eds) Vegetation of South Africa, Lesotho and Swaziland. Department of Environmental Affairs and Tourism, Pretoria.
- BREDENKAMP, G.J. & BROWN, L. 1998a. A vegetation assessment of the open spaces in the Western Metropolitan Local Council area. Ekotrust CC, pp. 1-54.
- BREDENKAMP, G.J. & BROWN, L. 1998b. A vegetation Assessment of open spaces in the northern areas of the Northern Metropolitan Local Council. Ekotrust CC, pp. 1-60.
- BREDENKAMP, G.J. 1999. Grassland. In: Knobel, J (ed). The magnificent natural heritage of South Africa. Sunbird Publishing.



- BREDENKAMP, G. J. 2001. Vegetation more than just a species list! IAIA Newsletter 2001.
- BREDENKAMP, G.J. & Brown, L. 2001. Vegetation A reliable ecological basis for environmental planning. Urban Greenfile, Nov/Dec 2001.
- BREDENKAMP, G.J., SPADA, F. & KAZMIERCZAK, E. 2002. On the origin of northern and southern hemisphere grasslands. Plant Ecology 163: 209-229.
- BREDENKAMP, G.J. & BROWN, L. 2003. A reappraisal of Acocks' Bankenveld: origin and diversity of vegetation types. South African Journal of Botany 69(1): 7–26.
- BREYTENBACH, P.J.J. 1991. The phytosociology of the Villiers-Grootvlei area. MSc Thesis. University of Pretoria, Pretoria.
- BUCKLE, C. 1996. Weather and climate in Africa. Longman, England.
- BURGOYNE, P.M. 1995. Phytosociology of the north-eastern Transvaal high mountain grasslands. MSc Thesis. University of Pretoria, Pretoria.
- CALLAGHAN, C.C. & BRANDL, G. 1991. Excursion guide to the Waterberg Group and Blouberg Formation. Conference on Precambrian Sedimentary Basins of Southern Africa. Geological Society of South Africa.
- CILLIERS, S.S. & BREDENKAMP, G.J. 2003. Vegetation of inland endorheic pans in the North-West Province, South Africa. Phytocoenologia 33: 289-308.
- CERLING, T.E., HARRIS, J.M., MACFADDEN, B.J., LEAKEY, M.G., QUADE, J, EISENMANN, V. & EHLERINGER, J.R. 1997. Global vegetation change through the Miocene/Pliocene boundary. Nature 389:153-158.
- CODD, L.E.W. 1949. The application of ecology to agricultural problems in South Africa. In statement and communication of the Africa Regional Scientific Conference, 17-18 October 1949, Johannesburg.
- COETZEE, B.J. 1974. A phytosociological classification of the vegetation of the Jack Scott Nature Reserve. Bothalia 11: 329-347.



- COETZEE, B.J. 1975. A phytosociological classification of the Rustenburg Nature Reserve. Bothalia 11: 561-580.
- COETZEE, B.J., VAN DER MEULEN, F., ZWANZIGER, S., GONSALVES, P. & WEISSER, P.J. 1976. A phytosociological classification of the Nylsvley nature Reserve. Bothalia 12:137-160.
- COETZEE, J.P. 1993. Phytosociology of the Ba and Ib land types of the Pretoria-Witbank-Heidelberg area. MSc Thesis. University of Pretoria, Pretoria.
- COETZEE, J.P., BREDENKAMP, G.J. & VAN ROOYEN, N. 1995. Plant communities of the Sub-humid Cool Temperate Mountain Bushveld in the Pretoria-Witbank-Heidelberg area. South African Journal of Botany 61: 114-122.
- COWLING, R.M., RICHARDSON, D.M. & PIERCE, S.M. (eds). 2003. Vegetation of Southern Africa. Cambridge University Press.
- COWLING, R.M., KNIGHT, A.T., FAITH. D.P., FERRIER, S., LOMBARD, A.T., DRIVER, A., ROUGET, M., MAZE, K & DESMET, P.G. 2004. Nature Conservation requires more than a passion for species. Conservation Biology 18(6): 1674-1676.
- DAUBENMIRE, R. 1968. Plant Communities. A textbook of plant synecology. Harper & Row, New York.
- DE FREY, W.H. 1999. Phytosociology of the Mpumalanga high altitude grasslands. MSc Thesis. University of Pretoria, Pretoria.
- DU PREEZ, P.J. 1991. A syntaxonomical and synecological study of the vegetation of the southern and eastern Orange free State and related areas with special reference to Korannaberg. PhD Thesis. University of Orange Free State, Bloemfontein.
- ECKHARDT, H.C. 1993. A synecological study of the vegetation of the north-eastern Orange Free State. MSc Thesis. University of Pretoria, Pretoria.
- ECKHARDT, H.C. 1998. Vegetation ecology of the northern KwaZulu-Natal grasslands. PhD Thesis. University of Pretoria, Pretoria



- ELLERY, W.N. 1994. The vegetation ecology of Melville Koppies Nature Reserve and Louw Geldenhuys View Site: Proposals for their Management. Botanical Society of South Africa, Johannesburg Branch.
- FULS, E.R. 1993. Vegetation ecology of the northern Orange Free State. PhD Thesis. University of Pretoria. Pretoria.
- FULS, E.R., BREDENKAMP, G.J., VAN ROOYEN, N. & THERON, G.K. 1993. The physical environment and major plant communities of the Heilbron-Lindley-Warden-Villiers area, northern Orange Free State. South African Journal of Botany 59: 345-359.
- GAUCH, H.G. 1982. Multivariate analysis in community ecology. Cambridge University Press, New York.
- GEOLOGICAL SURVEY OF SOUTH AFRICA. 1961. Geological maps of 2528D (Bronkhorstspruit) and sheet 2529C (Witbank). The Geological Survey of South Africa.
- GERMISHUIZEN, C. & MEYER, N.L (eds). 2003. Plants of southern Africa: an annotated checklist. Strelitzia 14. National Botanical Institute, Pretoria.
- GROBLER, C.H. 2000. The vegetation ecology of urban open space in Gauteng. MSc Thesis. University of Pretoria, Pretoria.
- GROBLER, C.H., BREDENKAMP, G.J. & BROWN, L.R. 2002. Natural woodland vegetation and plant species richness of the urban open spaces in Gauteng, South Africa. Koedoe 45: 19-34.
- GROBLER, C.H., BREDENKAMP, G.J. & BROWN, L.R. 2006. Primary grassland communities of urban open spaces in Gauteng, South Africa. South African Journal of Botany 72: 367-377.
- HENDERSON, L. 2001. Alien Weeds and Invasive Plants. A complete guide to declared weeds and invaders in South Africa. Plant Protection Research Institute. Agricultural Research Council. Plant Protection Research Institute Handbook No. 12.



- HENNEKENS, S.M. & SCHAMINEE, J.H.J. 2001. TURBOVEG, a comprehensive data base management system for vegetation data. Journal of Vegetation Science 12:589-591.
- HENNEKENS, S.M. 1996a. TURBOVEG: A Software Package for Vegetation Data Input and Management. IDLO, Wageningen.
- HENNEKENS, S.M. 1996b. MEGATAB: A Software Package for Constructing Phytosociological Tables. IDLO, Wageningen.
- HILL, M.O. 1979a. TWINSPAN: A Fortran Programme for arranging multivariate data in an ordered two-way table by classification of the individuals and attributes. Cornell Ecology Programme. Ecology and Systematics. Cornell University, Ithaca, New York.
- HILL, M.O. 1979b. DECORANA: A Fortran programme for detrended correspondence analysis and reciprocal averaging. Cornell University. Ithaca, New York.
- HOARE, D.B. 1997. Syntaxonomy and synecology of the grasslands of the southern parts of the Eastern Cape. MSc Thesis. University of Pretoria, Pretoria.
- JANECKE, B.B. 2002. Vegetation ecology of Soetdorings Nature Reserve, Pan Grassland and Karroid communities. MSc Thesis. University of the Free State, Bloemfontein.
- KEELEY, J.E. & RUNDEL, P.W. 2005. Fire and the Miocene expansion of C<sub>4</sub> grasslands. Ecology Letters 8: 683-690.
- KENT, M. & COKER, P. 2000. Vegetation Descriptions and Analysis, A Practical Approach. John Wiley & Sons, Chishester.
- KERR, R.A. 2001. How grasses got the upper hand. Science 293: 1572-1573.
- KOOIJ, M.S. 1990. A phytosociological survey of the vegetation of the north-western Orange Free State. MSc Thesis. University of Pretoria, Pretoria.
- LAND TYPE SURVEY STAFF. 1987. Land Types of the maps 2526 Rustenburg, 2528 Pretoria. Memoirs on the Agricultural Natural Resources of South Africa No. 8.



- LOUW, W.J. 1951. An ecological account of the vegetation of the Potchefstroom area. Botanical Survey Memoir 24: 1-105.
- LOW, A.B. & REBELO, A.G. (eds). 1998. Vegetation of South Africa, Lesotho and Swaziland. Department of Environmental Affairs and Tourism, Pretoria.
- MAHANYELE, P.J. 2001. A geophysical interpretation of 2529CC Witbank 1:50 000 Sheet. Council of Geoscience. Report No: 2001-0104.
- MALAN, P.W. 1998. Vegetation ecology of the southern Free State. PhD Thesis. University of the Orange Free State, Bloemfontein.
- MARKS, M., LAPIN, B. & RANDALL, J. 1994. *Phragmites australis (P. communis)*: Threats, management and monitoring. Natural Areas Journal 14(4): 285-294.
- MATTHEWS, W.S. 1991. Phytosociology of the North-eastern Mountain Sourveld. MSc Thesis. University of Pretoria, Pretoria.
- McCUNE, B. & MEFFORD, M.J. 1999. Multivariate analysis of ecological data. Version 4.0. MjM Software, Gleneden Beach, Oregon, USA.
- MUCINA, L., RUTHERFORD, M.C. & POWRIE, L. 2005. Vegetation map of South Africa, Lesotho and Swaziland. Strelitzia, in press.
- MUELLER-DOMBOIS, D. & ELLENBERG, H. 1974. Aims and Methods of Vegetation Ecology. Wiley, New York.
- MULLER, M.E. 2002. The phytosociology of the central Free State. MSc Thesis. University of the Free State, Bloemfontein.
- MYBURGH, W.J. 1993. Die fitososiologie van die suurgrasveld in die suid-oos Transvaalse Hoëveld. MSc Thesis. University of Pretoria, Pretoria.
- NEKE, K.S. & DU PLESSIS, M.A. 2004. The threat of transformation: quantifying the vulnerability of grasslands in South Africa. Conservation Biology 18(2): 466-477.



- O'CONNOR, T.G. & BREDENKAMP, G.J. 2003. Grassland. In: Cowling, R.M., Richardson, D.M. & Pierce, S.M. (eds). Vegetation of southern Africa. Cambridge University Press.
- PERKINS, L. 1997. Aspects of the syntaxonomy and synecology of the grasslands of southern KwaZulu-Natal. MSc Thesis. University of Pretoria, Pretoria.
- PFAB, M.F. & VICTOR, J.E. (2002). Threatened plants of Gauteng, South Africa. South African Journal of Botany 68: 370-375.
- PHAMPHE, A.R. 2003. Phytosociology of Transkei grasslands. MSc Thesis. University of Pretoria, Pretoria.
- POOLEY, E. 1998. A field guide to wild flowers KwaZulu-Natal and the Eastern Region. Natal Flora Publications Trust, Durban.
- REYERS, B., FAIRBANKS, D.H.K., VAN JAARSVELD, A.S. & THOMPSON, M. 2001. Priority areas for the conservation of South African vegetation: A course filter approach. Diversity and Distributions 7:77-96.
- RICKEY, M.A. & ANDERSON, R.C. 2004. Effects of nitrogen addition on the invasive grass *Phragmites australis* and a native competitor *Spartina pectinata*. Journal of Applied Ecology 41: 888-896.
- ROBBESON, R.A.J. 1998. Phytosociology of northwestern KwaZulu-Natal. MSc Thesis. University of Pretoria, Pretoria.
- RUTHERFORD, M.C. & WESTFALL, R.H. 1986. The biomes of Southern Africa an objective categorization. Memoirs of the Botanical Survey of South Africa. 51: 1–98.
- SCHULZE, R.E. 2003. Climate. In: Cowling, R.M., Richardson, D.M. & Pierce, S.M. (eds). Vegetation of southern Africa. Cambridge University Press.
- SCOTT, L., ANDERSON, H.M. & ANDERSON, J.M. 2003. Vegetation History. In: Cowling, R.M., Richardson, D.M. & Pierce, S.M. (eds). Vegetation of southern Africa. Cambridge University Press.



- SMIT, C.M., BREDENKAMP, G.J., VAN ROOYEN, N., VAN WYK, A.E. & COMBRINCK, J.M. 1997. Vegetation of the Witbank Nature Reserve and its importance for conservation of threatened Rocky Highveld Grassland. Koedoe 40(2): 85-104.
- SNYMAN, C.P. (ed). 1996. Geologie vir Suid-Afrika. Volume 1. Departement Geologie, Universiteit van Pretoria.
- SOUTH AFRICAN COMMITTEE FOR STRATIGRAPHY (SACS). 1980. Lithostratigraphy of the Republic of South Africa, South West Africa/Namibia, and the Republics of Bophuthatswana, Transkei and Venda. Handbook of the Geological Survey of Sough Africa No. 8.
- THERON, G.K. 1973. 'n Ekologiese Studie van die Plantegroei van die Loskopdamnatuurreservaat. DSc Thesis. University of Pretoria, Pretoria.
- TURNER, B.J. 1989. A phytosociological study of the south-eastern Transvaal Highveld Grasslands. MSc Thesis. University of Pretoria, Pretoria.
- TYSON, P.D. & PRESTON-WHYTE, R.A. 2000. The weather and climate of southern Africa. Oxford University Press Southern Africa, Cape Town.
- VAN DER MEULEN, F. 1979. Plant sociology of the western Transvaal Bushveld South Africa: A syntaxonomic and synecological study. Dissertationes Botanicae 49:192.
- VAN OUDTSHOORN, F. 2002. Guide to grasses of southern Africa. Briza Publications.
- VAN ROOYEN, N. 1983. Die plantegroei van die Roodeplaatdam-natuurreservaat II: Die plantgemeenskappe. South African Journal of Botany 2:115-125.
- VAN ROOYEN, N. 2002. Habitat evaluation. In: Bothma, J, Du P. (ed). Game Ranch Management. 4<sup>th</sup> edition. Van Schaik Publishers, Pretoria.
- VAN WYK, S. 1983. 'n Plantekologiese studie van die Abe Bailey-natuurreservaat. MSc Thesis. Potchefstroomse Universiteit vir Christelike Hoër Onderwys, Potchefstroom.
- VAN WYK, B. & MALAN, S. 1997. Field Guide to the Wild Flowers of the Highveld. Struik Publishers, Cape Town.



- VAN WYK, B. & VAN WYK , P. 1997. Field guide to the trees of southern Africa. Struik Publishers, Cape Town.
- VAN WYK, A.E. & SMITH, G.F. 2001. Regions of Floristic Endemism in Southern Africa. Umdaus Press, Hatfield.
- VILJOEN, M.J. & REIMOLD, W.U. 1999. An introduction to South Africa's geological and mining heritage. The Geological Society of South Africa and Mintek.
- VISSER, H.N., SPIES, J.J., FOURIE, G.P., VILJOEN, J.J., SöHNGE, A.P.G. & VENTER, F.A. 1961. Die geologie van die gebied tussen Middelburg and Cullinan, Transvaal. Explanation for the sheet 2528D (Bronkhorstspruit) and sheet 2529C (Witbank). The Geological Survey of South Africa.
- WERGER, M.J.A. 1974. On concepts and techniques applied in the Zürich-Montpellier method of vegetation survey. Bothalia 11: 309–323.
- WERGER, M.J.A. & COETZEE, B.J. 1978. The Sudano-Zambezian region. In: Werger MJA (ed) Biogeography and ecology of southern Africa Vol 1. Dr W Junk, The Hague.
- WESTFALL, R.H., VAN ROOYEN, N. & THERON G.K. 1985. The plant ecology of the farm Groothoek Thabazimbi District II: Classification. Bothalia 15:655-688.
- WESTHOFF, V. & VAN DER MAAREL, E. 1973. The Braun-Blanquet approach. In: R.H. Whittaker, Handbook of vegetation science. The Hague: Junk.



# SUMMARY

#### The vegetation ecology of Ezemvelo Nature Reserve, Bronkhorstspruit, South Africa

by

Barbara Anna Swanepoel

Supervisor: Prof. Dr. G.J. Bredenkamp

Department of Botany University of Pretoria

## **Magister Scientia**

A vegetation survey, based on plant communities, was conducted on the 11 000 ha Ezemvelo Nature Reserve, which is located in the Bankenveld veld type. The aim of the study was to identify, describe and ecologically interpret the plant communities of Ezemvelo Nature Reserve.

The study area was stratified into homogeneous vegetation units and sample plots were placed in a random stratified manner within the different units. The floristic composition and habitat information were recorded in 210 sample plots according to the Braun-Blaunquet method. The data was captured in the TURBOVEG database and classified using the TWINSPAN numerical classification algorithm. The resulting phytosociological tables were compiled and organised using the MEGATAB computerised table management programme. The data was also subjected to a Detrended Correspondence Analysis (DECORANA) processed by the PCOrd numerical ordination programme to confirm the results of the classification and show any environmental gradients controlling the existence and distribution patterns of the different plant communities.

Twenty-two major plant communities and 4 sub-communities were identified, described, and ecologically interpreted. The location of the communities is indicated on a map compiled by means of GIS. The plant communities on the Reserve are distributed in a mosaic of woodlands, grasslands and wetlands, based on the heterogeneous habitats created by the variations in topography.



# ACKNOWLEDGEMENTS

- I honour and praise the Lord for giving me the opportunity and ability to study a part of His astonishing creation.
- Prof George Bredenkamp, thank you for encouragement, friendship, sharing of your knowledge and for believing in me. You are truly a mentor, friend and father to me.
- Pa en Ma, dankie vir alles wat julle vir my opvoeding gedoen en opgeoffer het. Dankie vir julle onselfsugtige liefde en vir die geskenk van lewe.
- Marius Jacobs, thank you for being my best friend and keeping me sane. Thank you for understanding and motivating me through tough times. And most of all: Thank you carrying my field bag through the Reserve and me through the mud.
- Ina Venter, you are my friend and inspiration. Thank you for helping me every time I was baffled. Completing this thesis would have been much more difficult without you.
- My colleagues, Jacolette Adam, Mieke Barry, Jean Jacobs, Lebo Moiloa and Ina Venter. Thank you for your patience, understanding, encouragement and friendship. I appreciate you all very much. Jean, thanks for all the time spent reading my thesis and discussing my spelling and grammar.
- The students and employees of the Botany Department. Thank you for your help with fieldwork, plant identification and data analysis. Thanks for keeping up my morale.
  Special thanks: Miranda Deutschländer, Lizandé Kellerman, Nadine Broodryk, Magda Nel and Dr Veldie van Greuning.
- To the Oppenheimer family, Duncan MacFadyen and the employees of Ezemvelo Nature Reserve. Thank you for friendliness, a place to sleep and repairing my flat tyres. Chantel Helm, thanks for sharing your data, experience and food.



# SPECIES LIST

# PTERIDOPHYTA

ANEMIACEAE

Mohria caffrorum (L.) Desv.

DENNSTAEDTIACEAE

Pteridium aquilinum (L.) Kuhn

## PTERIDACEAE

Cheilanthes hirta Sw.

Cheilanthes involuta (Sw.) Schelpe & N.C.Anthony

Cheilanthes viridis (Forssk.) Sw.

Pellaea calomelanos (Sw.) Link

#### SELAGINELLACEAE

Selaginella dregei (C.Presl) Hieron.

THELYPTERIDACEAE

Thelypteris confluens (Thunb.) Morton

# **GYMNOSPERMS**

# ZAMIACEAE

Encephalartos middelburgensis Vorster, Robbertse & S. van der Westh.

# **ANGIOSPERMS**

## ACANTHACEAE

Chaetacanthu burchellii Nees

Chaetacanthus costatus Nees

Crabbea angustifolia Nees

Hypoestes forskaolii (Vahl) R.Br.

Isoglossa grantii C.B.Clarke



Justicia anagalloides (Nees) T.Anderson

## AMARANTHACEAE

Achyranthes aspera L. Ageratum conyzoides L. Celosia L. Gomphrena celosioides Mart. Kyphocarpa angustifolia (Moq.) Lopr.

## AMARYLLIDACEAE

Boophone disticha (L.f.) Herb. Crinum graminicola I.Verd. Haemanthus humilis Jacq. Scadoxus puniceus (L.) Friis & Nordal

# ANACARDIACEAE

Lannea discolor (Sond.) Engl. Lannea edulis (Sond.) Engl. Ozoroa paniculosa (Sond.) R.Fern & A.Fern. Rhus dentata Thunb. Rhus gracillima Engl. Rhus lancea L.f. Rhus leptodictya Diels Rhus magalismontana Sond. Rhus pyroides Burch. Rhus rigida Mill. var. rigida Rhus zeyheri Sond.

## ANTHERICACEAE

Anthericum L. Chlorophytum fasciculatum (Baker) Kativu

## AQUIFOLIACEAE

Ilex mitis (L.) Radlk.

#### APIACEAE

Ciclospermum leptophyllum (Pers.) Sprague



#### APOCYNACEAE

Ancylobotrys capensis (Oliv.) Pichon Brachystelma rubellum (E.Mey.) Peckover Cryptolepis oblongifolia (Meisn.) Schltr. Diplorhynchus condylocarpon (Müll.Arg.) Pichon Gomphocarpus fruticosus (L.) Aiton f. Gomphocarpus glaucophyllus Schltr. Gomphocarpus physocarpus E.Mey. Pachycarpus schinzianus (Schltr.) N.E.Br. Pentarrhinum insipidum E.Mey. Raphionacme hirsuta (E.Mey.) R.A.Dyer ex E.Phillips Vinca major L.

#### ARACEAE

Stylochaeton natalensis Schott

#### ARALIACEAE

Cussonia paniculata Eckl. & Zeyh. Cussonia spicata Thunb. Cussonia transvaalensis Reyneke

## ASPARAGACEAE

Asparagus L.

Asparagus africanus Lam. Asparagus falcatus L.

Asparagus suaveolens Burch.

Asparagus virgatus Baker

## ASPHODELACEAE

Aloe L.

Aloe marlothii A.Berger

Aloe verecunda Pole Evans

Trachyandra Kunth

## ASTERACEAE

Acanthosperm glabratum (DC.) Wild



Artemisia afra Jacq. ex Willd. Bidens bipinnata L. Bidens pilosa L. Brachylaena rotundata S.Moore Cirsium vulgare (Savi) Ten. Conyza albida Spreng. Conyza podocephala DC. Dicoma anomala Sond. Dicoma macrocephala DC.

Acanthosperm hispidum DC.

Felicia muricata (Thunb.) Nees

Gamochaeta pennsylvanica (Willd.) Cabrera

Garuleum woodii Schinz

Gazania Gaertn

Geigeria burkei Harv.

Gerbera jamesonii Bolus ex Adlam

Helichrysum aureonitens Sch.Bip.

Helichrysum callicomum Harv.

Helichrysum nudifolium (L.) Less.

Helichrysum rotundatum Harv.

Helichrysum rugulosum Less.

Helichrysum setosum Harv.

Hypochaeris radicata L.

Lactuca inermis Forssk.

Lopholaena coriifolia (Sond.) E.Phillips & C.A.Sm.

Nidorella anomala Steetz

Nidorella hottentotica DC.

Schistostephium crataegifolium (DC.) Fenzl ex Harv.

Schistostephium heptalobum (DC.) Oliv. & Hiern

Schkuhria pinnata (Lam.) Cabrera

Senecio barbertonicus Klatt

Senecio inaequidens DC.

Senecio inornatus DC.

Senecio isatideus DC.

Senecio oxyriifolius DC.

Senecio venosus Harv.

Seriphium plumosum L.



Sonchus L. Tagetes minuta L Ursinia nana DC. Vernonia galpinii Klatt Vernonia natalensis Oliv. & Hiern Vernonia oligocephala (DC.) Sch.Bip. ex Walp. Vernonia poskeana Vatke & Hildebr. Zinnia peruviana (L.) L.

#### BRASSICACEAE

Cycloptychis virgata (Thunb.) E.Mey. ex Sond. Lepidium africanum (Burm.f.) DC.

#### BUDDLEJACEAE

Buddleja salviifolia (L.) Lam. Nuxia congesta R.Br. ex Fresen.

## CACTACEAE

Cereus jamacaru DC. Opuntia ficus-indica (L.) Mill.

## CAMPANULACEAE

Wahlenbergia undulata (L.f.) A.DC.

#### CAPPARACEAE

Cleome maculata (Sond.) Szyszyl.

Cleome monophylla L.

Cleome rubella Burch.

#### CARYOPHYLLACEAE

Dianthus mooiensis F.N.Williams Pollichia campestris Aiton

#### CELASTRACEAE

Gymnosporia buxifolia (L.) Szyszyl.

Gymnosporia polyacantha (Sond.) Szyszyl.

Gymnosporia tenuispina (Sond.) Szyszyl.



Maytenus undata (Thunb.) Blakelock

## CELTIDACEAE

Celtis africana Burm.f.

#### CHENOPODIACEAE

Chenopodium album L.

## CHRYSOBALANACEAE

Parinari capensis Harv.

#### COMBRETACEAE

Combretum apiculatum Sond. Combretum erythrophyllum (Burch.) Sond. Combretum molle R.Br. ex G.Don Combretum zeyheri Sond. Terminalia sericea Burch. ex DC.

#### COMMELINACEAE

Commelina africana L. Commelina benghalensis L. Commelina eckloniana Kunth Commelina erecta L. Commelina L. Cyanotis speciosa (L.f.) Hassk. Floscopa glomerata (Willd. ex Schult. & Schult.f.) Hassk.

## CONVOLVULACEAE

Convolvulus L. Ipomoea obscura (L.) Ker Gawl. Ipomoea ommaneyi Rendle Ipomoea pellita Hallier f. Ipomoea purpurea (L.) Roth Xenostegia tridentata (L.) D.F.Austin & Staples

CRASSULACEAE

Crassula capitella Thunb.



Crassula L. Crassula lanceolata (Eckl. & Zeyh.) Endl. ex Walp. Crassula setulosa Harv. Crassula swaziensis Schönland Kalanchoe paniculata Harv. Kalanchoe thyrsiflora Harv.

## CUCURBITACEAE

Cucumis hirsutus Sond. Cucumis L. Cucumis zeyheri Sond.

# CYPERACEAE

- Bulbostylis hispidula (Vahl) R.W.Haines
- Coleochloa setifera (Ridl.) Gilly
- Cyperus congestus Vahl
- Cyperus denudatus L.f.
- Cyperus esculentus L.
- Cyperus keniensis Kük.
- Cyperus margaritaceus Vahl
- Cyperus obtusiflorus Vahl
- Cyperus rotundus L.
- Cyperus rupestris Kunth
- Cyperus sphaerospermus Schrad.
- Fimbristylis dichotoma (L.) Vahl
- Fuirena pubescens (Poir.) Kunth
- Kyllinga alata Nees
- Kyllinga alba Nees
- Pycreus nitidus (Lam.) J.Raynal
- Rhynchospora holoschoenoides (Rich.) Herter
- Schoenoplectus corymbosus (Roth ex Roem. & Schult.) J.Raynal
- Schoenoplectus muricinux (C.B.Clarke) J.Raynal

#### DICHAPETALACEAE

Dichapetalum cymosum (Hook.) Engl.



#### DIPSACACEAE

Scabiosa columbaria L.

## EBENACEAE

Diospyros lycioides Desf. Diospyros whyteana (Hiern) F.White Euclea crispa (Thunb.) Gürke Euclea undulata Thunb.

#### ERIOSPERMACEAE

Eriospermum flagelliforme

## EUPHORBIACEAE

Acalypha angustata Sond. Acalypha glabrata Thunb. Acalypha villicaulis Hochst. Clutia pulchella L. Croton gratissimus Burch. Dalechampia capensis A.Spreng. Jatropha L. Phyllanthus maderaspatensis L. Phyllanthus parvulus Sond.

Spirostachys africana Sond.

Tragia rupestris Sond.

## FABACEAE

Abrus precatorius L. subsp. africanus Verdc. Acacia ataxacantha DC. Acacia caffra (Thunb.) Willd. Acacia dealbata Link Acacia karroo Hayne Acacia mearnsii De Wild. Burkea africana Hook. Chamaecrista mimosoides (L.) Greene Crotalaria L. Crotalaria sphaerocarpa Perr. ex DC. Elephantorrhiza burkei Benth.



- Elephantorrhiza elephantina (Burch.) Skeels
- Eriosema cordatum E.Mey
- Eriosema salignum E.Mey.
- Erythrina lysistemon Hutch.
- Indigofera adenoides Baker f.
- Indigofera comosa N.E.Br.
- Indigofera filipes Benth. ex Harv.
- Indigofera oxytropis Benth. ex Harv.
- Indigofera spicata Forssk.
- Lotononis foliosa Bolus
- Mundulea sericea (Willd.) A.Chev.
- Neorautanenia ficifolius (Benth.) C.A.Sm.
- Ophrestia H.M.L.Forbes
- Pearsonia sessilifolia (Harv.) Dummer
- Rhynchosia monophylla Schltr.
- Rhynchosia nitens Benth.
- Rhynchosia totta (Thunb.) DC.
- Rhynchosia venulosa (Hiern) K.Schum.
- Sphenostylis angustifolia Sond.
- Tephrosia longipes Meisn.
- Tephrosia lupinifolia DC.
- Tephrosia rhodesica Baker f.
- Vigna vexillata (L.) A.Rich.
- Zornia linearis E.Mey.
- Zornia milneana Mohlenbr.

## FLACOURTIACEAE

- Dovyalis caffra (Hook.f. & Harv.) Hook.f. Dovyalis zeyheri (Sond.) Warb.
- Scolopia zeyheri (Nees) Harv.

## GENTIANACEAE

Chironia purpurascens (E.Mey.) Benth. & Hook.f. Sebaea bojeri Griseb. Sebaea longicaulis Schinz



#### GERANIACEAE

Pelargonium luridum (Andrews) Sweet

## HETEROPYXIDACEAE

Heteropyxis natalensis Harv.

## HYACINTHACEAE

Dipcadi viride (L.) Moench Ledebouria marginata (Baker) Jessop Ledebouria ovatifolia (Baker) Jessop Ledebouria revoluta (L.f.) Jessop

#### HYPOXIDACEAE

Hypoxis argentea Harv. ex Baker Hypoxis iridifolia Baker Hypoxis multiceps Buchinger ex Baker Hypoxis rigidula Baker

#### HYPERICACEAE

Hypericum aethiopicum Thunb. Hypericum lalandii Choisy

## ICACINACEAE

Apodytes dimidiata E.Mey. ex Arn. subsp. dimidiata

#### IRIDACEAE

Anomatheca Ker Gawl. Gladiolus dalenii Van Geel Gladiolus ecklonii Lehm. Gladiolus elliotii Baker Hesperantha grandiflora G.J.Lewis

## JUNCACEAE

Juncus L.

#### LAMIACEAE

Becium obovatum (E.Mey. ex Benth.) N.E.Br.



Clerodendrum glabrum E.Mey. Clerodendrum triphyllum = Rotheca hirsute Hemizygia pretoriae (Gürke) M.Ashby Leonotis leonurus (L.) R.Br. Leonotis ocymifolia (Burm.f.) Iwarsson Leucas glabrata (Vahl) Sm. Plectranthus madagascariensis (Pers.) Benth. Pycnostachys reticulata (E.Mey.) Benth. Salvia L. Stachys natalensis Hochst. Tetradenia riparia (Hochst.) Codd

# LOBELIACEAE

Cyphia stenopetala Diels Monopsis decipiens (Sond.) Thulin

# LORANTHACEAE

Tapinanthus (Blume) Rchb.

## MALPIGHIACEAE

Sphedamnocarpus pruriens (A.Juss.) Szyszyl. Triaspis hypericoides (DC.) Burch.

## MALVACEAE

Hibiscus aethiopicus L. Hibiscus calyphyllus Cav. Hibiscus cannabinus L. Hibiscus engleri K.Schum. Hibiscus pusillus Thunb. Pavonia burchellii (DC.) R.A.Dyer Pavonia transvaalensis (Ulbr.) A.Meeuse Sida alba L. Sida dregei Burtt Davy

MELIACEAE

Melia azedarach L.



# MESEMBRYANTHEMACEAE

MESEMBRYANTHEMACEAE Frithia humilis Burgoyne	
Phyllobolus congestus (L.Bolus) Gerbaulet	
Limeum viscosum (J.Gay) Fenzl	MOLLUGINACEAE
Ficus ingens (Miq.) Miq.	MORACEAE
Myrothamnus flabellifolius Welw.	MYROTHAMNACEAE
Myrsine africana L.	MYRSINACEAE
Morella serrata (Lam.) Killick	MYRICACEAE
Eucalyptus camaldulensis Dehnh.	MYRTACEAE
Ochna pulchra Hook.	OCHNACEAE
Ximenia caffra Sond.	OLACEAE
Ludwigia palustris (L.) Elliott	ONAGRACEAE
Bonatea speciosa (L.f.) Willd.	ORCHIDACEAE
	OROBANCHACEAE

Striga elegans Benth.



## OXALIDACEAE

Oxalis corniculata L. Oxalis depressa Eckl. & Zeyh. Oxalis obliquifolia Steud. ex Rich.

# PEDALIACEAE

Ceratotheca triloba (Bernh.) Hook.f. Dicerocaryum eriocarpum (Decne.) Abels Sesamum triphyllum Welw. ex Asch.

# PITTOSPORACEAE

Pittosporum viridiflorum Sims

## PLANTAGINACEAE

Plantago L.

# POACEAE

Agrostis lachnantha Nees

Alloteropsis semialata (R.Br.) Hitchc.

Andropogon chinensis (Nees) Merr.

Andropogon eucomus Nees

Andropogon huillensis Rendle

Andropogon schirensis A.Rich.

Aristida bipartita (Nees) Trin. & Rupr.

Aristida congesta Roem. & Schult.

Aristida congesta Roem. & Schult.

Aristida diffusa Trin.

Aristida stipitata Hack.

Aristida transvaalensis Henrard

Arundinella nepalensis Trin.

Bewsia biflora (Hack.) Gooss.

Bothriochloa insculpta (A.Rich.) A.Camus

Brachiaria serrata (Thunb.) Stapf

Cymbopogon excavatus (Hochst.) Stapf ex Burtt Davy

Cymbopogon nardus (L.) Rendle

Cymbopogon pospischilii (K.Schum.) C.E. Hubb.

Cynodon dactylon (L.) Pers.



Digitaria eriantha Steud. Digitaria monodactyla (Nees) Stapf Diheteropogon amplectens (Nees) Clayton Echinochloa pyramidalis (Lam.) Hitchc. & Chase Eleusine coracana (L.) Gaertn. Elionurus muticus (Spreng.) Kuntze Enneapogon scoparius Stapf Eragrostis chloromelas Steud. Eragrostis curvula (Schrad.) Nees Eragrostis gummiflua Nees Eragrostis inamoena K.Schum. Eragrostis lappula Nees Eragrostis lehmanniana Nees Eragrostis nindensis Ficalho & Hiern Eragrostis plana Nees Eragrostis racemosa (Thunb.) Steud. Eragrostis rigidior Pilg. Eragrostis superba Peyr. Eulalia villosa (Thunb.) Nees Eustachys paspaloides (Vahl) Lanza & Mattei Harpochloa falx (L.f.) Kuntze Heteropogon contortus (L.) Roem. & Schult. Hyparrhenia filipendula (Hochst.) Stapf Hyparrhenia hirta (L.) Stapf Hyparrhenia tamba (Steud.) Stapf Imperata cylindrica (L.) Raeusch. Ischaemum fasciculatum Brongn. Leersia hexandra Sw. Loudetia simplex (Nees) C.E.Hubb. Melinis nerviglumis (Franch.) Zizka Melinis repens (Willd.) Zizka Microchloa caffra Nees Miscanthus capensis (Nees) Andersson Miscanthus junceus (Stapf) Pilg. Monocymbium ceresiiforme (Nees) Stapf Panicum coloratum L. Panicum dregeanum Nees



Panicum maximum Jacq. Panicum natalense Hochst. Paspalum dilatatum Poir. Paspalum distichum L. Paspalum scrobiculatum L. Paspalum urvillei Steud. Pennisetum clandestinum Hochst. ex Chiov. Pennisetum macrourum Trin. Pennisetum sphacelatum (Nees) T.Durand & Schinz Perotis patens Gand. Phragmites australis (Cav.) Steud. Pogonarthria squarrosa (Roem. & Schult.) Pilg. Schizachyrium jeffreysii (Hack.) Stapf Schizachyrium sanguineum (Retz.) Alston Setaria lindenbergiana (Nees) Stapf Setaria sphacelata (Schumach.) Moss Sporobolus africanus (Poir.) Robyns & Tournay Sporobolus festivus A.Rich. Sporobolus pectinatus Hack. Themeda triandra Forssk. Trachypogon spicatus (L.f.) Kuntze Tragus berteronianus Schult. Tricholaena monachne (Trin.) Stapf & C.E.Hubb. Trichoneura grandiglumis (Nees) Ekman Triraphis andropogonoides (Steud.) E.Phillips Tristachya biseriata Stapf Tristachya leucothrix Nees Tristachya rehmannii Hack. Urelytrum agropyroides (Hack.) Hack.

## POLYGALACEAE

Polygala hottentotta C.Presl

Polygala transvaalensis Chodat

Polygala uncinata E.Mey. ex Meisn.

## POLYGONACEAE

Oxygonum dregeanum Meisn.



Oxygonum sinuatum (Hochst. & Steud. ex Meisn.) Dammer Persicaria attenuata (R.Br.) Soják Persicaria decipiens (R.Br.) Wilson Persicaria lapathifolia (L.) Gray

#### PORTULACACEAE

Portulaca oleracea L. Portulaca quadrifida L.

#### PROTEACEAE

Faurea saligna Harv. Protea caffra Meisn. Protea welwitschii Engl.

#### RHAMNACEAE

Rhamnus prinoides L'Hér. Ziziphus mucronata Willd.

#### RANUNCULACEAE

Clematis brachiata Thunb.

## ROSACEAE

Leucosidea sericea Eckl. & Zeyh.

#### RUBIACEAE

Agathisanthemum bojeri Klotzsch

Anthospermum hispidum hispidulum E.Mey. ex Sond.

Canthium gilfillanii (N.E.Br.) O.B.Mill.

Canthium mundianum Cham. & Schltdl.

Fadogia homblei De Wild.

Kohautia amatymbica Eckl. & Zeyh.

Kohautia caespitosa Schnizl.

Kohautia cynanchica DC.

Kohautia virgata (Willd.) Bremek.

Oldenlandia herbacea (L.) Roxb.

Oldenlandia lancifolia (Schumach.) DC.

Pachystigma pygmaeum (Schltr.) Robyns



- Pavetta zeyheri Sond. Pentanisia angustifolia (Hochst.) Hochst. Pygmaeothamnus zeyheri (Sond.) Robyns Richardia brasiliensis Gomes Rothmannia capensis Thunb. Spermacoce natalensis Hochst. Tricalysia lanceolata (Sond.) Burtt Davy Vangueria cyanescens Robyns Vangueria infausta Burch.
- Vangueria parvifolia Sond.

#### RUTACEAE

Vepris lanceolata (Lam.) G.Don Vepris reflexa I.Verd. Zanthoxylum capense (Thunb.) Harv.

## SALICACEAE

Populus X canescens (Aiton) Sm.

## SANTALACEAE

Osyris lanceolata Hochst. & Steud. Thesium utile A.W.Hill

## SAPINDACEAE

Pappea capensis Eckl. & Zeyh.

#### SAPOTACEAE

Englerophytum magalismontanum (Sond.) T.D.Penn. Mimusops zeyheri Sond.

#### SCROPHULARIACEAE

Hebenstretia angolensis Rolfe Jamesbrittenia Kuntze Nemesia fruticans (Thunb.) Benth. Selago densiflora Rolfe Sutera Roth Zaluzianskya elongata Hilliard & B.L.Burtt



#### SOLANACEAE

Datura stramonium L. Solanum lichtensteinii Willd. Solanum mauritianum Scop. Solanum nigrum L. Solanum retroflexum Dunal Solanum retroflexum Dunal Solanum seaforthianum Andrews Solanum sisymbrifolium Lam.

## STERCULIACEAE

Dombeya rotundifolia (Hochst.) Planch. Hermannia depressa N.E.Br. Hermannia lancifolia Szyszyl.

## STRYCHNACEAE

Strychnos madagascariensis Poir. Strychnos pungens Soler.

## TILIACEAE

Corchorus asplenifolius Burch. Grewia occidentalis L. Triumfetta L.

## THYMELAEACEAE

Gnidia caffra (Meisn.) Gilg Gnidia capitata L.f. Gnidia sericocephala (Meisn.) Gilg ex Engl.

## TYPHACEAE

Typha capensis (Rohrb.) N.E.Br.

#### VELLOZIACEAE

Xerophyta retinervis Baker Xerophyta viscosa Baker



## VERBENACEAE

Chascanum hederaceum (Sond.) Moldenke

Lantana camara L.

Lantana rugosa Thunb.

Verbena bonariensis L.

Verbena brasiliensis Vell.

# VISCACEAE

Viscum L.

# VITACEAE

Cyphostemma setosum (Roxb.) Alston Rhoicissus tridentata (L.f.) Wild & R.B.Drumm.

# ZYGOPHYLLACEAE

Tribulus zeyheri Sond.